Federal Communications Commission 445 12<sup>th</sup> Street, S.W.

Washington, D. C. 20554

November 9, 2000

This is an unofficial announcement of Commission action. Release of the full text of a Commission order constitutes official action. See MCI v. FCC. 515 F 2d 385 (D.C. Circ 1974).

FOR IMMEDIATE RELEASE

NEWS MEDIA CONTACT: Mike Balmoris at (202) 418-0253 Email: mbalmori@fcc.gov

News media Information 202 / 418-0500

Fax-On-Demand 202 / 418-2830 Internet: http://www.fcc.gov

TTY 202 / 418-2555

ftp.fcc.gov

#### FEDERAL-STATE JOINT BOARD STAFF RELEASES MONITORING REPORT

#### Comprehensive Report Tracks Trends Related to Universal Service

Washington, D.C. – The staff of the Federal-State Joint Board on universal service has released its most recent Monitoring Report on Universal Service. This report reflects information on the telephone industry filed with the Federal Communications Commission (FCC) through September 11, 2000.

The Report released today details the various universal service support mechanisms, which are projected to amount to over \$4.5 billion in 2000. The report presents current data in each of the eleven subject categories selected for monitoring, and includes the following information in each category:

- 1) **Industry revenues and contributions** Industry revenues grew 9% in 1999, with the most rapid growth being for wireless services (32%) and competitive local exchange carriers (61%), and the slowest growth for incumbent local exchange carriers (4%) and toll service (3%);
- 2) **Low income support** Lifeline support grew 5% in 1999 and Link Up support decreased 20%;
- 3) **High cost support** Two new high cost support mechanisms have been implemented since October 1999: the forward-looking high cost model support (projected at \$219 million in 2000) and the interstate access universal service support (projected at \$325 million in 2000);
- 4) **Schools and libraries support** Schools and libraries are making substantial use of their available support, with commitments totalling nearly \$2 billion for the second year of the program (July 1999 June 2000);
- 5) **Rural health care support** The demand for rural health care support has grown to \$5.4 million committed in the second year of the program (July 1999 June 2000);
- 6) **Subscribership and penetration** The percentage of households subscribing to telephone service reached an all-time high of 94.6% in March 2000;
- 7) **Rates and price indices** Overall telephone rates increased 0.4% in 1999, which is less than the general rate of inflation (2.7%), with increases in local rates being offset by decreases in toll rates;

- 8) **Network usage and growth** Telephone usage continues to grow steadily (9% in 1998), with the largest growth rate in recent years being for local calls (11%);
- 9) **Quality of service** The data show noticeable differences in the quality of service among carriers;
- 10) **Infrastructure** The most rapid growth of infrastructure has been for fiber digital carrier transmission (1999 growth rate of fiber working channels was 31%); and,
- 11) **Revenues, expenses and investment** For the larger local exchange carriers, percentage of net income that is attributable to interstate (33% on average in 1999) is greater than the interstate share of revenues (27%) or expenses (25%).

A monitoring program was established in the mid-1980's, at the recommendation of the separations Joint Board, to track trends related to universal service and related matters. Since then, the Joint Board staff has prepared Monitoring Reports at least once a year -- a compendium of hundreds of pages of statistical data on subscribership and penetration, loop costs, separations factors, universal service fund payments, etc. In 1998 the publication of this report was changed from the separations Joint Board staff to the universal service Joint Board staff, and the frequency was increased to twice a year. This is the third Monitoring Report from the universal service Joint Board staff.

The Monitoring Report is unique in that it is the only document that includes information on every local telephone company in the nation. The FCC has not imposed any new reporting burdens on any company to generate the information. Instead it uses data which the National Exchange Carrier Association collects for its own needs, data from the Bureau of Labor Statistics and other organizations, and publicly available ARMIS submissions. Another characteristic of the monitoring reports is that they are staff reports. They are not intended to be policy documents and contain only enough text to describe the tables.

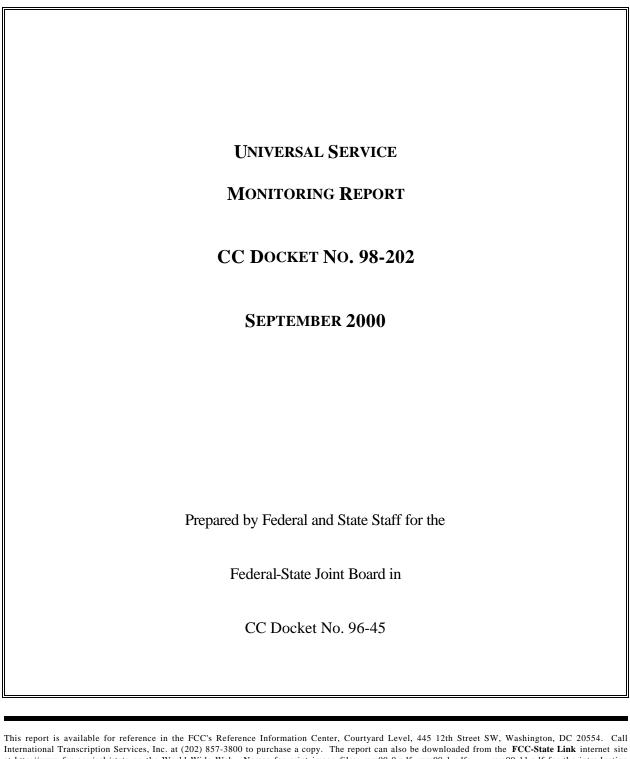
A copy of the Report is available for inspection in the FCC's Reference Information Center, Courtyard Level, 445 12th Street, SW. The Report can be downloaded by section from the **FCC-State Link** internet site, which can be reached at http://www.fcc.gov/ccb/stats on the World Wide Web. Names for print image files: mrs00-0.pdf, mrs00-1.pdf, ..., mrs00-11.pdf for the introduction and each section separately. Names for condensed files in word processor (Word 97) and spreadsheet (Lotus 123 .wk4 or Excel 97) formats: mrs00-0.zip, mrs00-1.zip, ..., mrs00-11.zip.

Copies of the Report are available for purchase from the Commission's duplicating contractor, International Transcription Service, Inc. (ITS) at (202) 857-3800.

-FCC-

Common Carrier contact: Alexander Belinfante at (202) 418-0944; TTY (202) 418-0484.

CC Docket No. 98-202



This report is available for reference in the FCC's Reference Information Center, Courtyard Level, 445 12th Street SW, Washington, DC 20554. Call International Transcription Services, Inc. at (202) 857-3800 to purchase a copy. The report can also be downloaded from the FCC-State Link internet site at http://www.fcc.gov/ccb/stats on the World Wide Web. Names for print image files: mrs00-0.pdf, mrs00-1.pdf, ..., mrs00-11.pdf for the introduction and each section separately. Names for compressed files in word processor (Word 97) and spreadsheet (Excel 97 or Lotus 123 .wk4) formats: mrs00-0.zip, mrs00-1.zip, ..., mrs00-11.zip.

# Table of Contents

Index of Tables and Charts	2 to 4
Introduction and Summary	5 to 7
Service List	8 to 13
1. Industry Revenues and Contributions	1-1 to 1-26
2. Low-Income Support	2-1 to 2-85
3. High-Cost Support	3-1 to 3-115
4. Schools and Libraries Support	4-1 to 4-13
5. Rural Health Care Support	5-1 to 5-7
6. Subscribership and Penetration	6-1 to 6-81
7. Rates and Price Indices	7-1 to 7-30
8. Network Usage and Growth	8-1 to 8-114
9. Quality of Service	9-1 to 9-15
10. Infrastructure	10-1 to 10-23
11. Revenues, Expenses and Investment	11-1 to 11-28

# Index of Tables and Charts

Access Charges - Per Line	Table 7.14
Access Charges - Per Line - By Carrier	Table 7.16
· · · · · · · · · · · · · · · · · · ·	Table 7.15
Access Charges - Per Minute - By Carrier	Table 7.17
Consumer Price Indices - Annual Levels	Chart 7.1
Consumer Price Indices - Annual Rates of Change	Chart 7.2
Consumer Price Indices - Annual Rates of Change - Components	Chart 7.3
Consumer Price Indices - Average Annual Changes	Table 7.1
Consumer Price Indices - Monthly	Table 7.4
Consumer Price Indices - Monthly - New	Table 7.5
Contribution Base Revenue by Program	Table 1.4
Customer Perception Surveys - Percentage of Customers Dissatisfied	Table 9.4
Customer Perception Surveys - Sample Sizes	Table 9.5
Expenses and Taxes	Table 11.2
Expenses - Total Operating	Table 11.9
Factors - Interstate DEM – Unweighted	Table 8.11
Factors - Interstate DEM – Weighted	Table 8.12
High-Cost Loop Payment Formulas	Table 3.1
High-Cost Loop Payment History	Table 3.2
High-Cost Loop Payment Projections - by Study Area	Table 3.12
High-Cost Programs Fund Size Projections	Table 3.9
High-Cost Support Payment Projections - Non-Rural by State	Table 3.11
High-Cost Support Payment Projections - Non-Rural by Study Area	Table 3.16
High-Cost Support Payment Projections - Total by State	Table 3.10
High-Cost Support Payment Projections - Total by Study Area	Table 3.15
Income - Net	Table 11.5
Installation, Maintenance, and Customer Complaints	Table 9.1
Investment - Average Net	Table 11.6
Investment - Gross	Table 11.3
Investment - Other	Table 11.13
Investment - Plant	Table 11.12
Investment - Reserves	Table 11.4
Lifeline Assistance - Payments - by State	Table 2.6
Lifeline Assistance - Payments - by Study Area	Table 2.7
Lifeline Assistance - Subscribers - by State	Table 2.5
Lifeline Monthly Support by State	Table 2.1
Lines - Total	Table 8.4
Line Usage per Day	Table 8.5
Link Up Assistance - Payments - by State	Table 2.9
Link Up Assistance - Payments - by Study Area	Table 2.10
Link Up Assistance - Subscribers - by State	Table 2.8
Local Switching Support - Payment History	Table 3.8

# Index of Tables and Charts

Local Switching Support - Payment Projections - by Study Area	Table 3.14
Long Term Support - Payment History	Table 3.7
Long Term Support - Payment Projections - by Study Area	Table 3.13
Low Income Program Dollars by State	Table 2.2
Low Income Program Dollars by Study Area	Table 2.3
Low Income Programs Fund Size Projections	Table 2.4
Minutes - Dial Equipment - Interstate	Table 8.9
Minutes - Dial Equipment - Local	Table 8.7
Minutes - Dial Equipment - State Toll	Table 8.8
Minutes - Dial Equipment - Summary	Table 8.3
Minutes - Dial Equipment - Total	Table 8.10
Minutes of Use - Interstate Access – By Study Area	Table 8.6
Minutes of Use - Interstate Access – By Tier	Table 8.1
Minutes of Use - Interstate Access – Total	Table 8.2
Non-operating Items - Total	Table 11.10
Other Operating Income or Loss	Table 11.8
Penetration - Households	Chart 6.1
Penetration - Individual Adults	Chart 6.8
Penetration by Household Size	Table 6.6
Penetration by Household Size - Critical Values	Table 6.12
Penetration by Household Size - Chart	Chart 6.5
Penetration by Householder's Age	Table 6.7
Penetration by Householder's Age - Critical Values	Table 6.13
Penetration by Householder's Age - Chart	Chart 6.6
Penetration by Income	Table 6.5
Penetration by Income - Chart	Chart 6.4
Penetration by Income - Adjusted for Inflation	Chart 6.9
Penetration by Income by State - Adjusted for Inflation	Table 6.9
Penetration by Income by State - Sample Sizes	Table 6.15
Penetration by Income - Critical Values	Table 6.11
Penetration by Labor Force Status	Table 6.8
Penetration by Labor Force Status - Critical Values	Table 6.14
Penetration by Labor Force Status - Chart	Chart 6.7
Penetration by State	Table 6.4
Penetration by State - Changes	Table 6.2
Penetration by State - Changes - Impact of Do Not Disconnect Policies	Table 6.3
Penetration by State - Changes - Map	Chart 6.3
Penetration by State - Critical Values	Table 6.10
Penetration by State - Map	Chart 6.2
Penetration - Effect of Do Not Disconnect Policies – Price Variables Excluded	Table 6.14
Penetration - Effect of Do Not Disconnect Policies - Price Variables Included	Table 6.13
Pool - NECA - Common Line	Table 3.5

# Index of Tables and Charts

Pool - NECA - Traffic Sensitive	Table 3.6
Price Indices - Annual Changes	Table 7.2
Price Indices - Local and Toll Service - Annual Changes	Table 7.3
Producer Price Indices	Table 7.6
Rates - Business - Key System	Table 7.9
Rates - Business - PBX	Table 7.10
Rates - Business - Single Line	Table 7.8
Rates - Interstate Long Distance - Business	Table 7.12
Rates - Interstate Long Distance - Residential	Table 7.11
Rates - Residential	Table 7.7
Revenues by Type of Carrier	Table 1.8
Revenue from Telecommunications Service Provided for Resale	Table 1.5
Revenue from Telecommunications Service Provided to End Users	Table 1.6
Revenue per Minute - Average	Table 7.13
Revenues and Other Operating Items	Table 11.1
Revenues - Net	Table 11.7
Revenue - Total	Table 1.7
Rural Health Care Funding Commitments by State	Table 5.1
Rural Health Care – Net Revenue by State	Table 5.2
Schools and Libraries Fund Disbursements by Service Provider Type	Table 4.3
Schools and Libraries Funding Commitments by State and Type of Applicant	Table 4.1
Schools and Libraries Funding Commitments by State and Type of Service	Table 4.2
Schools and Libraries Mechanism - Net Revenue by State	Table 4.4
State Code Reference	Table 8.13
Study Area Waiver Limitations - HCL - Applied to 2000	Table 3.4
Study Area Waiver Limitations - HCL - Ended in 2000	Table 3.3
Subscribership - Effect of Do Not Disconnect Policies in Place for 60 Months	Table 6.15
Subscribership - Effect of Do Not Disconnect Policies in Place for 120 Months	Table 6.16
Subscribership - United States	Table 6.1
Switch Downtime and Trunk Blocking	Table 9.2
Switch Downtime Causes	Table 9.3
Switching Systems	Table 10.1
Taxes	Table 11.11
Telecommunications Revenue - by Service	Table 1.2
Telecommunications Revenue - by Type of Carrier	Table 1.3
Telecommunications Revenue - Total	Table 1.1
Transmission Systems	Table 10.2
Universal Service Program Requirements and Fund Factors	Table 1.9

## Universal Service Monitoring Report CC Docket No. 98-202 September 2000

### Introduction and Summary

This is the fourth report in a series of reports prepared by federal and state staff members for the Federal-State Joint Board in CC Docket No. 96-45 (Universal Service Joint Board). These reports contain information designed to monitor the impact of various universal service support mechanisms, and the methods used to finance them. These mechanisms were adopted by the Federal Communications Commission (Commission), based on recommendations from the Universal Service Joint Board. These reports are part of a monitoring program created by the Commission in 1997<sup>1</sup> to replace a similar program in CC Docket No. 87-339 that resulted in a series of nineteen Monitoring Reports. The current program incorporates most of the information that was collected under the previous program, and also new materials from the reports of the administrator of the universal service support mechanisms, the Universal Service Administrative Company (USAC). To enhance our monitoring ability, we have created an open docket<sup>2</sup>, which allows data, materials, comments, and studies to be submitted by any interested party at any time.

The monitoring program has proven to be valuable, not only as a report on the effects of our regulatory policies, but also as a complete census of all incumbent local exchange carriers. Because smaller carriers generally are exempt from most Commission reporting requirements, the Monitoring Report incorporates data from several sources, including the National Exchange Carrier Association (NECA) and USAC. NECA, at the direction of the Commission, collects information in order to administer the access charge pools and to provide information to USAC to help administer the Universal Service Fund. USAC also collects information from all eligible carriers to administer the universal service support mechanisms. The Monitoring Report, therefore, contains the only available comprehensive data on all incumbent local exchange carriers, containing data on such matters as the number of telephone lines, calling volumes, and certain types of costs.

This report presents data for the eleven subject categories selected for monitoring. The first section provides information on the contributions to the universal service support mechanisms and industry revenues, on which those contributions are now based. The next four sections provide information on the various support mechanisms: low income support; high cost support; schools and libraries support; and rural health care support. The remaining six sections provide information on matters that might be affected by the support mechanisms: subscribership and penetration; rates and price indices; network usage and growth; quality of service; infrastructure; and revenues, expenses and investment.

Because the Monitoring Report is published twice a year and some of the information published

<sup>1</sup> Federal-State Joint Board on Universal Service, CC Docket No. 96-45, Report and Order, FCC 97-157, para. 869 (released May 8, 1997).

<sup>2</sup> CC Docket No. 98-202.

is filed only once a year, not all tables are published in every issue. We recommend that users keep the two latest issues to be certain they have all the latest information. In this report we only include tables for which we have new information, except for a few summary tables. The following are highlights of some of the material in this report. Section 1 provides an update on contributions to the universal service support mechanisms, and the industry revenues on which they are based. Section 2 includes the latest data on the Lifeline and Link-Up America programs. Section 3 includes the most recent projected payments for all of the high cost support programs, based on the quarterly reports from USAC. Section 4 includes updated data on the schools and libraries support. Section 5 includes updated data on the rural health care support. Section 6 includes the most recent Census data on subscribership from the Current Population Survey. It also includes data on telephone penetration by income by state. Section 7 includes updated Consumer Price Index and Producer Price Index data and other updated rate information. Section 8 includes the latest NECA data on access minutes, dial equipment minutes, and separations factors. Section 9 includes updated data on the quality of service from the Commission's Automated Reporting Management Information System (ARMIS) reports. Section 10 includes updated data on infrastructure from the ARMIS reports. Section 11 includes the latest information on revenues, expenses and investment from the ARMIS reports.

This report is based on information available to us as of September 11, 2000. This entire report is available electronically through the **FCC-State Link** internet site, which can be reached at http://www.fcc.gov/ccb/stats on the World Wide Web. It is available in both page image (.pdf) format and in a compressed (.zip) format, which, when unzipped yields word processing and spreadsheet files. In addition, information received well in advance of the next Monitoring Report will be made available on an interim basis in separate staff reports or in raw data files (such as most NECA filings used in the Monitoring Report) on the internet site. In addition, the ARMIS data are available on the ARMIS internet site, which can be reached at http://www.fcc.gov/ccb/armis/db/.

For ease of public reference, we ask that parties submitting materials for this docket provide a duplicate copy to the FCC's Reference Information Center,<sup>3</sup> where copies of all materials filed in the docket are available for public reference.

6

<sup>3</sup> Courtyard Level, 445 12th Street SW, Washington, DC 20554.

This report has been prepared by the federal staff listed below and reviewed by the state staff listed below. These staff members can be contacted for further information:

General Information: Alexander Belinfante (Federal) (202) 418-0944

Peyton Wynns (Federal) (202) 418-0942

Industry Revenues and Contributions: Jim Lande (Federal) (202) 418-0948

Greg Fogleman (Florida) (850) 413-6574

Low-Income Support: Laurence Povich (Federal) (202) 418-0953

Suzanne McCrary (Federal) (202) 418-0941 Philip McClelland (Pennsylvania) (717) 783-5048

Charles Bolle (Nevada) (775) 687-6070

High-Cost Support: Alexander Belinfante (Federal) (202) 418-0944

Rowland Curry (Texas) (512) 936-7246 Tom Wilson (Washington) (360) 664-1293

Schools and Libraries Support: Craig Stroup (Federal) (202) 418-0989

Susan Stevens Miller (Maryland) 410-767-8036

Rural Health Care Support: Craig Stroup (Federal) (202) 418-0989

Peter Bluhm (Vermont) (802) 828-2358

Subscribership and Penetration: Alexander Belinfante (Federal) (202) 418-0944

Earl Poucher (Florida) (850) 487-8242

Rates and Price Indices: Tracy Waldon (Federal) (202) 418-0957

Phil Cheilik (Federal) (202) 418-0939 Joel Shifman (Maine) (207) 287-1381

Network Usage and Growth: Jim Zolnierek (Federal) now at Illinois CC

Alan Feldman (Federal) (202) 418-0943 Mary Newmeyer (Alabama) (334) 242-2968 Michele Farris (South Dakota) (605) 773-6335

Quality of Service: Jonathan Kraushaar (Federal) (202) 418-0947

Carl Johnson (New York) (518) 486-2832

Infrastructure: Jonathan Kraushaar (Federal) (202) 418-0947

Lori Kenyon (Alaska) (907) 263-2123

Revenues, Expenses and Investment: Katie Rangos (Federal) (202) 418-0954

Barbara Meisenheimer (Missouri) (573) 751-5567

#### SERVICE LIST

All items filed in CC Docket No. 87-339 must be filed with the Secretary, Federal Communications Commission, 1919 M Street, NW, Room 222, Washington, D.C. 20554, and the following Commissioners and staff members (email addresses of staff members follow their mailing addresses):

#### DOCKET NO. 96-45 JOINT BOARD MEMBERS

Commissioner Susan Ness Federal Communications Commission 445 12th Street SW, Room 8-B115 Washington, DC 20554

Commissioner Harold Furchtgott-Roth Federal Communications Commission 445 12th Street SW, Room 8-A302 Washington, DC 20554

Commissioner Laska Schoenfelder South Dakota Public Utilities Commission State Capitol 500 East Capitol Street Pierre, SD 57501-5070

Commissioner Bob Rowe Montana Public Service Commission 1701 Prospect Ave. P. O. Box 202601 Helena, MT 59620-2601 Commissioner Gloria Tristani Federal Communications Commission 445 12th Street SW, Room 8-C302 Washington, DC 20554

Chair G. Nannette Thompson Regulatory Commission of Alaska 1016 West 6<sup>th</sup> Ave., Suite 400 Anchorage, AK 99501-1963

Chairman Patrick H. Wood III Texas Public Utility Commission 1701 North Congress Ave. P. O. Box 13326 Austin, TX 78711-3326

Public Counsel Martha Hogerty Missouri Office of Public Counsel 301 West High St., Suite 250 P. O. Box 7800 Jefferson City, MO 65102

### DOCKET NO. 96-45 FEDERAL-STATE JOINT BOARD STAFF

Greg Fogleman Florida Public Service Commission 2540 Shumard Oak Boulevard Tallahassee, FL 32399-0850 gfoglema@psc.state.fl.us

Carl Johnson New York Public Service Commission 3 Empire State Plaza Albany, NY 12223-1350 caj@dps.state.ny.us Earl Poucher Florida Office of the Public Counsel 111 West Madison, Room 812 Tallahassee, FL 32399-1400 poucher.earl@leg.state.fl.us

Mary Newmeyer Alabama Public Service Commission 100 N. Union Street, Ste. 800 Montgomery, AL 36104 mnewmeyer@psc.state.al.us Rowland Curry
Texas Public Utility Commission
1701 North Congress Ave.
P. O. Box 13326
Austin, TX 78701
rowland.curry@puc.state.tx.us

Joel Shifman
Maine Public Utilities Commission
242 State Street
State House Station 18
Augusta, ME 04333-0018
joel.shifman@ state.me.us

Charles Bolle Nevada Public Utilities Commission 1150 East Williams Street Carson City, NV 89701-3105 cbolle@govmail.state.nv.us

Susan Stevens Miller Maryland Public Service Commission 6 Paul Street, 16th Floor Baltimore, MD 21202-6806 smiller@psc.state.md.us

Brad Ramsay NARUC 1101 Vermont Ave. NW, Suite 200 Washington, DC 20005 ramsay@naruc.org

Tom Wilson Washington Utilities and Transportation Commission 1300 Evergreen Park Drive, SW P. O. Box 47250 Olympia, WA 98504-7250 tomw@wutc.wa.gov

Peter Bluhm Vermont Public Service Board Drawer 20 112 State Street, 4th Floor Montpelier, VT 05620-2701 pbluhm@psb.state.vt.us

Michele Farris
South Dakota Public Utilities Commission
State Capitol
500 East Capitol Street
Pierre, SD 57501-5070
michele.farris@state.sd.us

Barbara Meisenheimer Missouri Office of Public Counsel 301 West High St., Suite 250 Jefferson City, MO 65102 bmeisenh@mail.state.mo.us

Lori Kenyon Regulatory Commission of Alaska 1016 West 6th Avenue, Suite 400 Anchorage, AK 99501-1963 lorraine\_kenyon@rca.state.ak.us

Philip McClelland Pennsylvania Office of Consumer Advocate 555 Walnut Street, 5th Floor Harrisburg, PA 17101-1923 pmcclelland@paoca.org Katherine Schroder, Chief Accounting Policy Division Common Carrier Bureau Federal Communications Commission 445 12th Street SW, Room 5-A423 Washington, DC 20554 kschrode@fcc.gov

Bryan Clopton Accounting Policy Division Common Carrier Bureau Federal Communications Commission 445 12th Street SW, Room 5-A465 Washington, DC 20554 bclopton@fcc.gov

Steve Burnett
Accounting Policy Division
Common Carrier Bureau
Federal Communications Commission
445 12th Street SW, Room 5-B418
Washington, DC 20554
sburnett@fcc.gov

William Cox Accounting Policy Division Common Carrier Bureau Federal Communications Commission 445 12th Street SW, Room 5-B530 Washington, DC 20554 wcox@fcc.gov

Katie King
Accounting Policy Division
Common Carrier Bureau
Federal Communications Commission
445 12th Street SW, Room 5-B544
Washington, DC 20554
kking@fcc.gov

Sharon Webber, Deputy Chief Accounting Policy Division Common Carrier Bureau Federal Communications Commission 445 12th Street SW, Room 5-A425 Washington, DC 20554 swebber@fcc.gov

Ted Burmeister
Accounting Policy Division
Common Carrier Bureau
Federal Communications Commission
445 12th Street SW, Room 5-B541
Washington, DC 20554
tburmeis@fcc.gov

Andrew Firth
Accounting Policy Division
Common Carrier Bureau
Federal Communications Commission
445 12th Street SW, Room 5-A505
Washington, DC 20554
afirth@fcc.gov

Gene Fullano
Accounting Policy Division
Common Carrier Bureau
Federal Communications Commission
445 12th Street SW, Room 5-A623
Washington, DC 20554
gfullano@fcc.gov

Linda Chang Accounting Policy Division Common Carrier Bureau Federal Communications Commission 445 12th Street SW, Room 5-B552 Washington, DC 20554 lchang@fcc.gov Robert Loube Accounting Policy Division Common Carrier Bureau Federal Communications Commission 445 12th Street SW, Room 5-B524 Washington, DC 20554 rloube@fcc.gov

Mark Nadel
Accounting Policy Division
Common Carrier Bureau
Federal Communications Commission
445 12th Street SW, Room 5-B551
Washington, DC 20554
mnadel@fcc.gov

Praveen Goyal
Accounting Policy Division
Common Carrier Bureau
Federal Communications Commission
445 12th Street SW, Room 5-B448
Washington, DC 20554
pgoyal@fcc.gov

Paul Garnett
Accounting Policy Division
Common Carrier Bureau
Federal Communications Commission
445 12th Street SW, Room 5-A623
Washington, DC 20554
pgarnett@fcc.gov

Jordan Goldstein Office of Commissioner Ness Federal Communications Commission 445 12th Street SW, Room 8-B115 Washington, DC 20554 jgoldste@fcc.gov Ruthanne Mayfield Accounting Policy Division Common Carrier Bureau Federal Communications Commission 445 12th Street SW, Room 5-A525 Washington, DC 20554 rmayfiel@fcc.gov

Richard D. Smith Accounting Policy Division Common Carrier Bureau Federal Communications Commission 445 12th Street SW, Room 5-B448 Washington, DC 20554 rdsmith@fcc.gov

William Scher
Accounting Policy Division
Common Carrier Bureau
Federal Communications Commission
445 12th Street SW, Room 5-B550
Washington, DC 20554
wscher@fcc.gov

Rebecca Beynon Office of Commissioner Furchtgott-Roth Federal Communications Commission 445 12th Street SW, Room 8-A302 Washington, DC 20554 rbeynon@fcc.gov

Sarah Whitesell
Office of Commissioner Tristani
Federal Communications Commission
445 12th Street SW, Room 8-C302
Washington, DC 20554
swhitese@fcc.gov

#### OTHER FEDERAL STAFF

Alexander Belinfante
Industry Analysis Division
Common Carrier Bureau
Federal Communications Commission
445 12th Street SW, Room 6-A132
Washington, DC 20554
abelinfa@fcc.gov

Jonathan Kraushaar Industry Analysis Division Common Carrier Bureau Federal Communications Commission 445 12th Street SW, Room 6-A262 Washington, DC 20554 jkrausha@fcc.gov

Suzanne McCrary Industry Analysis Division Common Carrier Bureau Federal Communications Commission 445 12th Street SW, Room 6-A220 Washington, DC 20554 smccrary@fcc.gov

Katie Rangos Industry Analysis Division Common Carrier Bureau Federal Communications Commission 445 12th Street SW, Room 6-A162 Washington, DC 20554 krangos@fcc.gov

Craig Stroup Industry Analysis Division Common Carrier Bureau Federal Communications Commission 445 12th Street SW, Room 6-A104 Washington, DC 20554 cstroup@fcc.gov Peyton L. Wynns, Chief Industry Analysis Division Common Carrier Bureau Federal Communications Commission 445 12th Street SW, Room 6-A224 Washington, DC 20554 pwynns@fcc.gov

Jim Lande Industry Analysis Division Common Carrier Bureau Federal Communications Commission 445 12th Street SW, Room 6-A134 Washington, DC 20554 jlande@fcc.gov

Laurence Povich
Industry Analysis Division
Common Carrier Bureau
Federal Communications Commission
445 12th Street SW, Room 6-A130
Washington, DC 20554
lpovich@fcc.gov

Alan Feldman, Deputy Chief Industry Analysis Division Common Carrier Bureau Federal Communications Commission 445 12th Street SW, Room 6-A223 Washington, DC 20554 afeldman@fcc.gov

Tracy Waldon Industry Analysis Division Common Carrier Bureau Federal Communications Commission 445 12th Street SW, Room 6-A144 Washington, DC 20554 twaldon@fcc.gov Phil Cheilik Industry Analysis Division Common Carrier Bureau Federal Communications Commission 445 12th Street SW, Room 6-A160 Washington, DC 20554 pcheilik@fcc.gov

### 1. Industry Revenues and Contributions

Virtually all providers of telecommunications service are currently required to file the Form 499-A. Telecommunications Reporting Worksheets are not filed directly with the FCC but rather with the Universal Service Administrative Company (USAC), the data collection agent for the Form 499-A. By June 2000, the Form 499-A database contained whole-year 1999 data for 4,491 filers. In some cases, the 1999 revenue data are estimated due to late or inadequate filings by some service providers.

In the Form 499-A, each filer is required to report total, interstate and international revenues in two broad categories: service provided to Universal Service Worksheet filers for resale (carrier's carrier); and, service to de minimis filers and end users (end user). Filers must provide further breakdowns of local, wireless, and toll services. The Form 499-A requires each filer to categorize itself using one of the following categories:<sup>1</sup>

- Competitive Access Provider (CAP) or Competitive Local Exchange Carrier (CLEC)
- Cellular, Personal Communications Service (PCS) and Specialized Mobile Radio (SMR) Wireless Telephony Service Provider
- Incumbent Local Exchange Carrier (ILEC)
- Interexchange Carrier (IXC)
- Local Reseller
- Operator Service Provider (OSP)
- Other Local Service Provider
- Other Mobile Service Provider
- Other Toll Service Provider
- Paging and Messaging Service Provider
- Payphone Provider
- Private Service Provider
- Pre-paid Calling Card Provider
- Satellite Service Provider
- Shared-Tenant Service Provider
- Specialized Mobile Radio Dispatch
- Toll Reseller
- Wireless Data Service Provider

Fewer filer categories were listed on prior-year worksheets. In a few cases, filer categories were combined for tabulation purposes.

Filers were instructed to report the amounts actually billed to customers. This means that filers should report revenues net of discounts, but without making any adjustments to reflect

The detailed definitions of the filer categories are contained in the Form 499-A detailed filing instructions, ( <a href="http://www.fcc.gov/Forms/Form499-A/499a.pdf">http://www.fcc.gov/Forms/Form499-A/499a.pdf</a>).

uncollectible revenues or international settlement payments. Most filers should be able to report revenues in this manner using information contained in their corporate books of account. Some filers, however, have no business or regulatory requirements to record intrastate or international revenues separately from interstate revenues or to use the detailed revenue categories contained in the worksheets. In accordance with the worksheet instructions, many filers used safe harbor percentages to estimate the interstate portion of wireless revenues. Further, some filers reported unlikely amounts or amounts in unlikely categories. The totals reflect some corrections based on supplemental filer information. Nonetheless, desegregated data are likely to be less accurate than industry totals.

The revenue tables presented herein are based on information published in *Telecommunications Industry Revenues:* 1999, which is available at <a href="http://www.fcc.gov/ccb/stats">http://www.fcc.gov/ccb/stats</a>.

Table 1.1 shows the major components of telecommunications revenues for 1999. Tables 1.2 and 1.3 compare 1999 revenues with revenues for prior years. Revenue data shown for 1992 through 1996 are derived from information filed on Telecommunications Relay Service (TRS) worksheets. Revenue data for 1997 and 1998 are derived from a combination of TRS worksheet and Universal Service worksheet data. These worksheets were replaced by the Form 499-A, which were filed for the first time on April 1, 2000. Table 1.4 illustrates how data from the Form 499-A are used to develop funding bases for the universal service, TRS, North American Numbering Plan Administration and local number portability contribution mechanisms.

Table 1.2 provides historic data for several categories of revenue. Because of reporting changes, data for 1997 through 1999 are not entirely consistent with data for prior years. For example, special access revenues were included with other access revenues prior to 1997 but are included with local private line services since then. Similarly, through 1996, filers reported as other local and mobile revenues substantial amounts of customer premises, billing and collection and other types of revenues that are excluded from contributions to the universal service support mechanisms. These revenues are now reported as non-telecommunications revenues. Table 1.2 contains estimates of the amounts of non-telecommunications revenues that had been reported in prior years. Based on staff estimates, the 1996 telecommunications revenues reported on TRS Worksheets would have been \$10.5 billion lower if revenues had been reported using current instructions.

Table 1.2 contains significant revisions to previously published data for non-operator switched toll and other toll data. Many filers erroneously reported substantial amounts of switched service revenues as other toll revenues. Each year, the amounts are reexamined and some may be reclassified based on staff research. Even so, the other toll category probably continues to contain some switched revenues, perhaps significant amounts in some years.

In 1997, filers were required to include inside wiring maintenance revenues as part of local exchange revenues. In 1998, filers were instructed to report these revenues as non-telecommunications service revenues. The local exchange service revenue data in Table 1.2 would

show a greater increase from 1997 to 1998 if the same reporting instructions had been used for each year.

Table 1.3 provides historic revenues for several classes of filers. Changes in reporting are relatively unimportant for toll carriers and for local service competitors. As explained above, however, the 1996 data contain about \$10.5 billion of non-telecommunications revenues, almost all of which were reported by incumbent local exchange carriers (ILECs) and wireless carriers. The local exchange service revenue data in Table 1.3 would show a greater increase from 1997 to 1998 if the same reporting instructions for inside wiring maintenance revenues had been used for each year.

Revenue data for individual filers are not available to the public. However, Tables 1.5 through 1.8 present detailed industry roll-ups by types of revenues and by types of filers. Table 1.5 provides a detailed breakout for each of the Form 499-A revenue categories used to report services provided to other filers for resale. Table 1.6 provides a detailed breakdown for each of the revenue categories used to report telecommunications service provided to end users. Table 1.7 combines data from Tables 1.5 and 1.6 with data on non-telecommunications revenues to develop total industry revenue data. Table 1.8 provides less detailed information, but for a greater breakdown by types of filers. The revenue categories presented in Tables 1.5 through 1.7 are explained in the Form 499-A filing instructions, which can be found on the FCC's website http://www.fcc.gov/formpage.html.

### Program Requirements and Contribution Factors

On a quarterly basis, USAC submits funding requirements to the Commission for each of the Universal Service Mechanisms (currently High Cost, Low Income, Schools and Libraries, Interstate Access, and Rural Health Care). For each program, USAC submits its anticipated funding needs with the Commission 60 days before the beginning of the quarter.

Tables 1.9a and 1.9b show program information for 1999 and 2000 respectively. The tables show anticipated revenue requirements to cover program demand, administrative costs, interest income (which offsets revenue requirements) and periodic true-ups for all Universal Service programs. Periodic true-ups occur for a variety of reasons, including the fact that actual receipts could differ from billings. Also, because not all the money that had been set aside for first-year commitments to Schools and Libraries will be disbursed, "periodic true-ups" for the Schools and Libraries mechanism include any application of balance from prior periods.<sup>3</sup> On September 8,

The mechanism was created in *Access Charge Reform, Preice Cap Performance Review for Local Exchange Carriers, Low-Volume Long Distance Users, Federal-State Joint Board on Universal Service, Sixth Report and Order in CC Docket Nos.* 96-262 and 94-1, Report and Order in CC Docket No. 99-249, Eleventh Report and Order in CC Docket No. 96-45, FCC 00-193 (rel. May 31, 2000), paras. 185-233.

<sup>3</sup> Commission rules require that unused funds be credited back to contributors. This is done

2000, the Commission released proposed contribution factor for the fourth quarter of 2000 that accounts for the last of the (expected) unused balance from the first funding period.<sup>4</sup>

The Universal Service Administrator also collects and tabulates end user revenue data from the industry. Carriers submit revenue information to USAC using FCC Form 499. Carriers file first half of year revenue data on September 1. This information is used to determine contributions for the first two quarters of the following year. Carriers then file whole year data on the following March 31. First half-year data are then subtracted from the whole-year data, and the result — estimated second half revenue data — is used to bill contributions to be made in the third and fourth quarters. The Common Carrier Bureau takes these revenue figures and the program requirements submitted by USAC, and releases proposed fund factors on a quarterly basis. If, after 14 days, the Commission takes no action regarding the proposed contribution factors, the factors become effective.

On July 30, 1999, a three-judge panel of the United States Court of Appeals for the Fifth Circuit issued an opinion that altered some of the methodological calculations used by the Commission in its determination of Universal Service contribution factors. Contributions could no longer be partly based on the intrastate revenues of universal service contributors. Further, some international revenues were to be treated differently.

On September 9, 1999, the Commission filed a motion with the Court, which in part asked the Court to stay application of its mandate until the first quarter of 2000. This motion allowed the Commission to release fourth quarter contribution factors that were based the Commission's earlier application of the rules.<sup>5</sup> The court's ruling, released on September 28, 1999 mandated that the Commission not apply the existing fourth-quarter contribution factors on or after November 1, 1999.

Before October 8, 1999, the Commission released two separate fund factors: one factor for the Schools and Libraries mechanism and the Rural Health Care Mechanism, and another factor for the High-cost and Low Income mechanisms. The separate factors reflected the Commission's position that contributions for the funds should be based on different sets of revenues. In light of the court decision, all of the Universal Service Mechanisms are now based on interstate end-user revenue. Interstate end-user revenue includes most international service end-user revenue. Excluded are revenues from calls that both originate and terminate in foreign points,

through reducing future fund factors to account for the unused revenue. See 47 CFR § 54.507.

- 4 Proposed Fourth Quarter 2000 Universal Service Contribution Factor. CC Docket No. 96-45, DA 00-2065.
- 5 Thus, the Schools and Libraries contribution factor was multiplied by intrastate, interstate and international end-user revenue.

and international revenue from carriers whose interstate end-user revenue represents 8% or less of their combined interstate and international end-user revenue.

Because all Universal Service Mechanisms are now based on the same revenue base, only one fund factor is needed. The first unified factor was released on October 8, 1999, and was applied to November and December revenues.<sup>6</sup>

By a recent order on access charges,<sup>7</sup> the FCC has created a new Universal Service mechanism called Interstate Access. The mechanism makes explicit \$650 million worth of subsidies that were implicit within the previous access charges. The mechanism became effective on July 1, 2000. Reflecting this, Table 1.9b shows the relevant information for the Interstate Access mechanism starting in the third quarter of 2000.

Tables 1.9a and 1.9b also show the contribution bases for the fund factors. If all carriers provided correct data on the filing dates, end user revenue totals would be the same for the first two and last two quarters of each year. The revenue totals each quarter change because of late filings and corrections. The Commission takes the reported contribution base and reduces them by 1% to reflect the fact that some contributions will prove uncollectable. The result is the contribution base, which roughly equals the quarterly total program requirement divided by half of the half-year contribution base figure.

Carrier quarterly contributions to these support mechanisms are determined by multiplying the appropriate fund factor times one half of that carrier's end user revenue for that half year. For instance, consider a carrier's contribution into the Schools and Libraries mechanism and Rural Health Care mechanism for the second quarter of 1999. That carrier's contribution would be calculated by multiplying .0057 times one half of the amount of the end user revenue that it billed in the second half of 1998 for intrastate, interstate and international telecommunications services. The carrier's contribution into High Cost and Low Income mechanisms for the second quarter of 1999 would be calculated by multiplying .0305 times one half of its interstate and international telecommunications services billed in the first half of 1998.

7 See In re Access Charge Reform, Price Cap Performance Review for Local Exchange Carriers, Low-Volume Long Distance users, Federal-State Joint Board on Universal Service, FCC 00-193 (rel. May 31, 2000).

Proposed Fourth Quarter 1999 Universal Service Contribution Factor for November and December 1999. CC Docket No. 96-45, DA 99-2109.

Table 1.1: Total Telecommunications Industry Revenue: 1999 \* Reported on FCC Form 499-A Telecommunications Reporting Worksheets

	Carrier's Carrier Revenues **	End-User Revenues **	Total
Local Service Wireless Service Toll Service	\$33,156 4,652 14,934	\$78,608 43,843 93,311	48,495
Total	52,742	215,763	268,505
Service Reported as: Intrastate Interstate and International ***	22,293 30,449	134,919 80,844	157,212 111,293
Total	\$52,742	\$215,763	\$268,505

Source: Industry Analysis Division *Telecommunications Industry Revenues: 1999* Note: Detail may not add to totals due to rounding.

- \* Data include revenues for de minimis filers as well as for other carriers who are exempt from universal service contribution requirements.
- \*\* Carrier's carrier revenue is reported on the Form 499-A as sales to other universal service contributors for resale. This includes, for example, access services that local exchange carriers provide to toll carriers. Sales to de minimis carriers, customers, governments, non-profits and any other non-contributors are treated as end-user revenue. Filers contribute to the universal service funding mechanisms based on their end-user revenues.
- \*\*\* Revenues from calls that both originate and terminate in foreign points are reported as enduser revenue, but are not included in the universal service contribution base. Tables 5 through 8 show breakouts between interstate and international revenues based on Form 499-A filings. CFR §43.61 international traffic data reports appear to provide more reliable data for international revenues but do not provide the type of breakouts found herein.

#### Table 1.2: Telecommunications Industry Revenue by Service

(Amounts Shown in Millions)

		TRS Data Universal Service & TRS Data							
	1992	1993	1994	1995	1996	1997	1998	1999	
Local Exchange Pay Telephone *	\$39,235	\$40,176	\$42,245	\$45,194	\$48,717	\$53,771 2,182	\$59,245 2,536	\$62,840 2,218	
Local Private Line **	1,049	1,088	1,138	1,226	1,616	8,282	10,403	12,914	
Other Local *** Subscriber Line Charges **	7,687	8,002	8,302	10,428	10,543	2,847 8,327	2,179 11,052	4,601 10,826	
Access **	29,353	30,832	32,759	33,911	35,641	21,423	18,449	18,105	
Universal Service Surcharges on Local Service Bills ****							103	260	
Additional Revenues From TRS Worksheets						595	595		
Total Local Service	77,324	80,098	84,443	90,759	96,516	97,426	104,563	111,764	
Wireless Service	7,285	10,237	14,293	18,759	26,049	32,760	36,240	48,117	
Universal Service Surcharges on Wireless Service Bills ****							345	379	
Additional Revenues From TRS Worksheets						189	189		
Total Wireless Service	7,285	10,237	14,293	18,759	26,049	32,950	36,775	48,495	
Operator *	9,465	10,772	10,539	11,170	10,975	12,002	12,205	10,049	
Non-Operator Switched Toll	54,448	60,591	61,468	65,217	73,751	72,059	74,168	78,389	
Long Distance Private Line Other Long Distance	7,783 4,048	8,067 3,095	9,043 3,428	9,719 3,523	10,665 4,299	10,504 4,695	11,952 3,386	13,169 3,656	
Universal Service Surcharges on Toll Service Bills ****							1,810	2,983	
Additional Revenues From TRS Worksheets						1,532	1,532		
Total Toll Service	75,744	82,525	84,478	89,629	99,691	100,793	105,055	108,246	
Non-Telecommunications Formerly Reported as Other									
Local and Wireless ***	(729)	(1,024)	(1,429)	(1,876)	(2,605)				
Total Telecommunications ***	153,409	165,342	174,890	190,076	211,782	231,168	246,392	268,505	
Non-Telecommunications ***	729	1,024	1,429	1,876	2,605	25,633	27,944	33,144	
Total Reported Revenues	160,353	172,860	183,214	199,147	222,256	256,801	272,019	301,648	
Service Reported as:	00.504	05 000	404 470	444.047	405.044	400.054	440.400	457.040	
Intrastate *** Interstate and International	88,594 71,030	95,903 75,933	101,173 80,611	111,047 86,224	125,244 94,407	133,654 97,514	142,108 104,284	157,212 111,293	
Total Telecommunications ***	\$159,624	\$171,836	\$181,785	\$197,271	\$219,651	\$231,168	\$246,392	\$268,505	

Note: Data for 1992 through 1996 summarized from FCC Form 431 TRS Worksheets. Data for 1997 and 1998 primarily based on FCC Form 457 Universal Service Worksheets, with data from 1997 TRS Worksheets used for service providers not required to file a Universal Service Worksheet. Data for 1999 summarized from FCC Form 499-A Telecommunications Reporting Worksheets, which replaced both the Form 431 and the Form 457. Some data for prior years have been revised. Detail may not add to totals due to rounding.

- \* TRS filers generally reported pay telephone revenue as local service revenue, access revenue or operator toll revenue. The Universal Service and Form 499-A worksheets contain a separate category for payphone coin revenue. Starting in 1997, payphone revenue includes payphone compensation received from toll carriers.
- \*\* TRS Worksheet filers generally reported special access revenue as access revenue. Reporting changes implemented with the Universal Service Worksheet explain the increase in local private line revenue and the fall in access revenue shown for 1997. TRS Worksheet filers included subscriber line charges with other access charges. Universal Service Worksheet filers report subscriber line charges in a separate category. The increase from 1997 to 1998 represents PICC charges levied by ILECs as well as \$1.2 billion of PICC pass-through charges levied by toll carriers.
- \*\*\* Significant amounts of enhanced service, billing and collection, CPE and other non-telecommunications revenues were reported in the TRS mobile and other local service categories through 1996. Universal Service Worksheet filers report these revenues in the non-telecommunications category. For prior years, the amounts of non-telecommunications revenue reported as mobile and other local revenue were estimated as 70% of the amounts that Tier 1 ILECs reported in ARMIS as miscellaneous and nonregulated revenues (currently account 5200 + account 5280) and 10% of amounts reported as mobile service revenue.
- \*\*\*\* Charges on end-user bills identified as recovering state or federal universal service contributions are reported separately from local, wireless and toll revenue. Reported amounts are apportioned between local, wireless and toll service based on the proportions of local, wireless and toll intrastate and interstate revenue by type of carrier.

Table 1.3: Telecommunications Revenue Reported by Type of Carrier (Amounts Shown in Millions)

		TRS	Vorkshee	Universa & TRS	Form 499-A Data			
Service Provider Category *	1992	1993	1994	1995	1996	1997	1998	1999
Incumbent Local Exchange Carriers **	\$91,584	\$95,228	\$98,431	\$102,820	\$107,905	\$105,154	\$108,234	\$112,216
Competitive Access Providers (CAPs) and Competitive Local Exchange Carriers (CLECs) Local Resellers Other Local Exchange Carriers Private Carriers Shared-Tenant Service Providers	69	191	281	623	1,011	1,919 206 157 112 87	3,348 410 36 147 93	5,652 511 171 87 87
Competitors of ILECs	69	191	281	623	1,011	2,481	4,034	6,508
Fixed Local Service Providers	91,835	95,595	99,011	103,792	109,273	107,634	112,268	118,725
Payphone Providers	183	175	300	349	357	933	1,101	1,213
Wireless Telephony Including Cellular, Personal Communications Service (PCS) and SMR Telephony Carriers** Paging & Messaging Service** Specialized Mobile Radio (SMR) Dispatch	6,718	9,215	13,259	17,208	23,778	29,944 2,861	33,139 3,161	46,513 3,232 186
Wireless Data Service Providers Other Mobile Service Providers	670	964	938	1,419	2,121	225	731	63 159
Wireless Service Providers	7,387	10,179	14,197	18,627	25,900	33,030	37,032	50,152
Interexchange Carriers (IXCs) Operator Service Providers (OSPs) Pre-paid Calling Card Providers Satellite Service Carriers Toll Resellers Other Toll Carriers	57,341 558 1,293 2,186	61,118 695 1,869 711	66,381 536 2,840 709	70,938 500 16 4,220 773	79,057 461 238 6,564 577	79,080 603 519 1,011 8,010 348	83,443 590 888 475 9,885 710	87,570 337 866 280 9,211 150
Toll Service Providers	61,378	64,393	70,466	76,447	86,896	89,570	95,992	98,414
Non-Telecommunications Revenue in Prior Year Data ** Other Adjustments ***	(6,944)	(7,518) 2,693	(8,324)	(9,071) 280	(10,474)	0	0	0
Total Telecommunications Revenue	\$153,409	\$165,342	\$174,890	\$190,076	\$211,782	\$231,168	\$246,392	\$268,505

<sup>\*</sup> Filers are asked to select for themselves a service provider category that best describes their operations. The choices have changed over the years. For example, most satellite service providers identified themselves as other toll carriers in their 1997 TRS worksheets because there was no separate category for satellite service providers.

<sup>\*\*</sup> Significant amounts of enhanced service, billing and collection, CPE and other non-telecommunications revenues were reported on TRS worksheets by incumbent local exchange carriers (ILECs) and wireless carriers through 1996. Universal Service Worksheet filers report these revenues in the non-telecommunications category. For prior years, the amounts of non-telecommunications revenue reported as mobile and other local revenue were estimated as 70% of the amounts that Tier 1 ILECs reported in ARMIS as miscellaneous and nonregulated revenues (currently account 5200 + account 5280) and 10% of amounts reported as mobile service revenue.

<sup>\*\*\*</sup> Other adjustments include some amounts withheld to preserve confidentiality and revisions made after the initial publication of the data.

Table 1.4: Contribution Base\* Revenues By Program: 1999

		1999
	Revenues subject to universal service contribution	
	Interstate and international end-user revenue	\$80,844
less	revenue for international - to - international service	983
less	international revenue excluded where interstate toll represents less than 8% combined interstate and international revenue	333
less	interstate and international revenue for 2,708 filers who are de minimis or otherwise exempt from universal service support requirements	<u>143</u>
equals		79,38
	Revenues subject to TRS contribution	
	Interstate and international end-user revenues	80,844
less	interstate and international revenues for 160 filers who claim to be exempt from interstate telecommunications relay service (TRS) contribution requirements	98
less	interstate and international revenues for service provided for resale but reported as end user because it was provided to carriers that do not contribute to universal service support mechanisms	<u>5:</u>
equals		80,69
	Revenues subject to NANPA contribution	
	Total telecommunications service end-user revenues (including intrastate, interstate and internation	215,76
less	telecommunications revenues for 538 filers who claim to be exempt from North American Numberin Plan Administration (NANPA) contribution requirements	76
less	telecommunications revenues for service provided for resale but reported as end user because it was provided to carriers that do not contribute to universal service support mechanisms	<u>16</u>
equals		214,83
	Revenues subject to LNP contribution	
	Total telecommunications service end-user revenues (including intrastate, interstate and internation	215,76
less	telecommunications revenues for 537 filers who claim to be exempt from local number portability administration (LNP) contribution requirements	762
less	telecommunications revenues for service provided for resale but reported as end user because it was provided to carriers that do not contribute to universal service support mechanisms	<u>16</u>
equals		\$214,83

This table shows how contribution bases differ for different programs and provides relative magnitudes, but does not provide the actual amounts used for determining contribution amounts. Amounts shown represent the amounts contained in the Form 499-A database at a point in time. The universal service administrator continues to receive additional and corrected filings. Exempt amounts were based on the filer certification statement contained in the Form 499-A filings. The fund administrators use carrier type, revenue type and additional information requested from filers to review exemption claims (and in some instances, failure to make claims.) The universal service fund administrator bills delinquent filers based on estimated revenue and therefore can include estimated revenue amounts in contribution base amounts. As a result of these factors, actual contribution bases have been based on slightly different amounts than those shown. Note also that universal service contribution factors are set quarterly. Factors for the first and second calendar quarters are based on revenues reported for the first half of the prior calendar year. Factors for the third and fourth quarter are based on revenues reported for the second half of the prior calendar year. Local number portability contribution amounts are determined by region of the country rather than on a nationwide basis.

Table 1.5: Revenue from Telecommunications Service Provided for Resale\*\*: 1999

Data from FCC Form 499-A			nal Bell Operating Cor ent Local Exchange C		(			
Line		Intrastate	Interstate International	Total	Intrastate	Interstate	International	Total
Fixed I 303 a	Monthly service, local calling, connection charges, vertical features, and other local exchange service including subscriber line and PICC charges to IXCs Provided as unbundled network elements	\$263	\$409	\$672	\$30	\$6	*	\$35
b	Provided under other arrangements	<u>1,319</u>	<u>970</u>	<u>2,289</u>	<u>241</u>	<u>521</u>	*	<u>762</u>
	Total line 303	1,582	1,380	2,961	270	527	*	797
304 a	Per-minute charges for originating or terminating calls Provided under state or federal access tariff	2,742	4,011	6,753	3,289	2,787	6	6,081
b	Provided as unbundled network elements or other contract arrangement	<u>1,404</u>	<u>1,637</u>	<u>3,041</u>	<u>783</u>	<u>454</u>	*	<u>1,237</u>
	Total line 304	4,146	5,648	9,793	4,071	3,241	6	7,318
305	Local private line & special access	368	4,866	5,235	316	1,148	*	1,463
306	Payphone compensation from toll carriers	212	*	212	11	6	*	17
307	Other local telecommunications service revenues	492	72	563	49	10		60
308	Universal service support revenue received from federal or state sources	250	186	435	362	957	1	1,320
	Total fixed local service provided for resale	7,049	12,151	19,200	5,080	5,888	7	10,975
	service (including wireless telephony, paging & messaging, ner mobile services)							
309	Monthly, activation, and message charges except toll	55		55	3	4		7
	Total mobile service provided for resale	55		55	3	4		7
<u>Toll se</u> 310	Nice Operator and toll calls with alternative billing arrangements (credit card, collect, international call-back, etc.)	*	*	*	5	*	*	5
311	Ordinary long distance (MTS, customer toll-free 800/888/877 service, associated monthly account maintenance, PICC pass-through, and switched services not reported above)	71	2	73	38	7	*	46
312	Long distance private line services	18		18	7	2		9
313	Satellite services				*			*
314	All other long distance services	20	2	23	8	1	*	9
	Total toll service provided for resale	109	4	114	59	10	*	69
	Total service provided for resale (carrier's carrier)	\$7,213	\$12,155	\$19,368	\$5,142	\$5,902	\$7	\$11,051

<sup>\*</sup> Denotes values greater than \$0 but less than \$500,000.

<sup>\*\*</sup> Includes service provided to other contributors to federal universal service support mechanisms. Excludes service provided to firms that are de minimis or otherwise exempt from federal universal service support mechanisms.

Table 1.5: Revenue from Telecommunications Service Provided for Resale\*\*: 1999

Continued

(Amounts Shown in Millions)

Data	from FCC Form 499-A	F		and Other Competitor	s		Payphone Providers				
Line		Intrastate	Interstate	International	Total	Intrastate	Interstate	International	Total		
Fixed I 303 a	Monthly service, local calling, connection charges, vertical features, and other local exchange service including subscriber line and PICC charges to IXCs Provided as unbundled network elements	\$68	\$4	*	\$72						
b	Provided under other arrangements	<u>265</u>	<u>77</u>		<u>343</u>						
	Total line 303	333	81	*	414						
304 a	Per-minute charges for originating or terminating calls Provided under state or federal access tariff	294	172	1	466						
b	Provided as unbundled network elements or other contract arrangement	<u>332</u>	<u>41</u>	*	<u>374</u>						
	Total line 304	626	213	1	840						
305	Local private line & special access	429	229	*	658	*	2	*	2		
306	Payphone compensation from toll carriers	10	2	*	13	228	77	4	309		
307	Other local telecommunications service revenues	60	66		126	14	2	*	16		
308	Universal service support revenue received from federal or state sources	5	2		7	*	*		*		
	Total fixed local service provided for resale	1,464	594	1	2,058	243	80	4	327		
	service (including wireless telephony, paging & messaging, ner mobile services)										
309	Monthly, activation, and message charges except toll	1	*		1	1	*		2		
	Total mobile service provided for resale	1	*		1	1	*		2		
<u>Toll se</u> 310	Operator and toll calls with alternative billing arrangements (credit card, collect, international call-back, etc.)	36	*	*	36	1	1	*	2		
311	Ordinary long distance (MTS, customer toll-free 800/888/877 service, associated monthly account maintenance, PICC pass-through, and switched services not reported above)	20	27	3	51	*	*	*	*		
312	Long distance private line services	39	43	1	84	*	*		*		
313	Satellite services	*	4	2	6						
314	All other long distance services	1	1		3	*	*	*	*		
	Total toll service provided for resale	97	76	6	180	2	1	*	2		
	Total service provided for resale (carrier's carrier)	\$1,561	\$670	\$7	\$2,238	\$245	\$81	\$4	\$331		

<sup>\*</sup> Denotes values greater than \$0 but less than \$500,000.

<sup>\*\*</sup> Includes service provided to other contributors to federal universal service support mechanisms. Excludes service provided to firms that are de minimis or otherwise exempt from federal universal service support mechanisms.

Table 1.5: Revenue from Telecommunications Service Provided for Resale\*\*: 1999

Continued

(Amounts Shown in Millions)

		(	nown in Mil	,					
Data	from FCC Form 499-A	Cellul	Cellular, PCS and SMR Wireless Telephony			Other Wireless			
Line		Intrastate	Interstate	International	Total	Intrastate	Interstate	nternational	Total
Fixed II 303 a	Monthly service, local calling, connection charges, vertical features, and other local exchange service including subscriber line and PICC charges to IXCs Provided as unbundled network elements	\$34	*	*	\$34				
b	Provided under other arrangements	<u>10</u>	<u>1</u>	*	<u>11</u>	*	*		*
	Total line 303	44	1	*	45	*	*		*
304 a	Per-minute charges for originating or terminating calls Provided under state or federal access tariff	4	*	*	4	*	*		*
b	Provided as unbundled network elements or other contract arrangement	<u>18</u>	*		<u>18</u>	<u>1</u>	*		<u>2</u>
	Total line 304	22	*	*	22	2	*		2
305	Local private line & special access	*			*	*			*
306	Payphone compensation from toll carriers	1			1	*	*		*
307	Other local telecommunications service revenues	*			*				
308	Universal service support revenue received from federal or state sources	173	1		174				
	Total fixed local service provided for resale	240	3	*	243	2	*		2
	service (including wireless telephony, paging & messaging, ner mobile services)								
309	Monthly, activation, and message charges except toll	3,735	218	8	3,961	491	99	*	590
	Total mobile service provided for resale	3,735	218	8	3,961	491	99	*	590
<u>Toll se</u> 310	Operator and toll calls with alternative billing arrangements (credit card, collect, international call-back, etc.)	1	*	*	1				
311	Ordinary long distance (MTS, customer toll-free 800/888/877 service, associated monthly account maintenance, PICC pass-through, and switched services not reported above)	263	267	6	536	*	*	*	1
312	Long distance private line services	1	1	*	2	*	*		*
313	Satellite services					*	*		*
314	All other long distance services	9	4		13				
	Total toll service provided for resale	273	272	6	552	*	*	*	1
	Total service provided for resale (carrier's carrier)	\$4,248	\$493	\$14	\$4,755	\$493	\$99	*	\$593

<sup>\*</sup> Denotes values greater than \$0 but less than \$500,000.

<sup>\*\*</sup> Includes service provided to other contributors to federal universal service support mechanisms. Excludes service provided to firms that are de minimis or otherwise exempt from federal universal service support mechanisms.

Table 1.5: Revenue from Telecommunications Service Provided for Resale\*\*: 1999

Continued

(Amounts Shown in Millions)

		(Amounts Snown in Millions)							
Data	from FCC Form 499-A		Toll Ca	arriers		Total All Filers			
Line		Intrastate	Interstate	International	Total	Intrastate	Interstate	International	Total
Fixed Id 303 a	ocal service  Monthly service, local calling, connection charges, vertical features, and other local exchange service including subscriber line and PICC charges to IXCs  Provided as unbundled network elements	\$4	*	*	\$4	\$398	\$419	\$1	\$818
b	Provided under other arrangements	143	<u>3</u>	*	<u>146</u>	1,978	<u>1,572</u>	*	<u>3,551</u>
	Total line 303	147	3	*	150	2,376	1,992	1	4,368
304 a	Per-minute charges for originating or terminating calls Provided under state or federal access tariff	62	30	2	94	6,391	7,000	8	13,399
b	Provided as unbundled network elements or other contract arrangement	<u>26</u>	<u>9</u>		<u>35</u>	<u>2,564</u>	<u>2,142</u>	*	<u>4,706</u>
	Total line 304	88	39	2	129	8,955	9,141	9	18,105
305	Local private line & special access	18	36	*	54	1,132	6,281	*	7,412
306	Payphone compensation from toll carriers	2	*	*	2	464	85	4	554
307	Other local telecommunications service revenues	5	1	*	6	620	151	*	771
308	Universal service support revenue received from federal or state sources	10	*	*	10	800	1,146	1	1,946
	Total fixed local service provided for resale	269	80	2	352	14,346	18,795	15	33,156
	service (including wireless telephony, paging & messaging, ner mobile services)								
309	Monthly, activation, and message charges except toll	37	*	*	37	4,323	321	8	4,652
	Total mobile service provided for resale	37	*	*	37	4,323	321	8	4,652
<u>Toll sea</u> 310	Operator and toll calls with alternative billing arrangements (credit card, collect, international call-back, etc.)	73	143	36	252	116	145	36	296
311	Ordinary long distance (MTS, customer toll-free 800/888/877 service, associated monthly account maintenance, PICC pass-through, and switched services not reported above)	2,012	3,448	3,946	9,407	2,406	3,751	3,956	10,112
312	Long distance private line services	519	1,401	162	2,082	585	1,447	163	2,195
313	Satellite services	3	27	6	36	3	31	8	42
314	All other long distance services	476	859	907	2,242	515	867	907	2,289
	Total toll service provided for resale	3,083	5,878	5,057	14,018	3,624	6,241	5,069	14,934
	Total service provided for resale (carrier's carrier)	\$3,390	\$5,958	\$5,059	\$14,406	\$22,293	\$25,357	\$5,092	\$52,742

<sup>\*</sup> Denotes values greater than \$0 but less than \$500,000.

<sup>\*\*</sup> Includes service provided to other contributors to federal universal service support mechanisms. Excludes service provided to firms that are de minimis or otherwise exempt from federal universal service support mechanisms.

Table 1.6: Revenue from Telecommunications Service Provided to End Users: 1999 (Amounts Shown in Millions)

Data from FCC Form 499-A			nal Bell Operating Cor pent Local Exchange C	C				
Line		Intrastate	Interstate International	Total	Intrastate	Interstate	International	Total
<u>Fixed I</u> 404	Monthly service, local calling, connection charges, vertical features, and other local exchange service charges except for federally tariffed subscriber line charges and PICC charges	\$41,852	\$6	\$41,858	\$11,897	\$15	*	\$11,913
405	Tariffed subscriber line charges and PICC charges levied by a local exchange carrier on a no-PIC customer	<u>145</u>	<u>8,141</u>	<u>8,285</u>	<u>103</u>	<u>2,263</u>	*	<u>2,366</u>
	Total local exchange (line 404 + line 405)	41,996	8,147	50,143	12,001	2,278	*	14,279
406	Local private line and special access service	2,152	1,546	3,699	524	120	*	643
407	Payphone coin revenues	713	1	713	290	1	*	290
408	Other local telecommunications service revenues	3,508	62	3,570	155	19	*	174
	Line 403 surcharges on fixed local service **	119	68	187	30	*		30
	Total fixed local service provided to end users	48,488	9,824	58,312	12,998	2,418	*	15,416
	service (including wireless telephony, paging & messaging, and nobile services)							
409	Monthly and activation charges	50		50	87	1		88
410	Message charges including roaming, but excluding toll charges	61		61	6	1		7
	Line 403 surcharges on mobile service **				*			*
	Total mobile service provided to end users	111		111	93	2		95
Toll sei	<u>vice</u>							
411	Prepaid calling card (including card sales to customers and non-carrier distributors) reported at face value of cards	18		18	1	1	*	2
412	International calls that both originate and terminate in foreign points						*	*
413	Operator and toll calls with alternative billing arrangements (credit card, collect, international callback, etc.) other than revenue reported on Line 412	313	4	318	36	6	*	42
414	Ordinary long distance (MTS, customer toll-free 800/888/877 service, associated monthly account maintenance, PICC pass-through, and other switched services not reported above)	4,863	188	5,051	1,180	76	*	1,256
415	Long distance private line services	888	11	899	140	2		142
416	Satellite services				*			*
417	All other long distance services	51	1	52	47	6	*	53
	Line 403 surcharges on toll service **	13	3	16	15	*		15
	Total toll service provided to end users	6,146	208	6,353	1,419	91	*	1,511
	Total telecommunications service provided to end users	\$54,745	\$10,031	\$64,776	\$14,510	\$2,511	\$1	\$17,021

<sup>\*</sup> Denotes values greater than \$0 but less than \$500,000.

<sup>\*\*</sup> charges or other amounts on bills identified as recovering state or federal universal service contributions.

Table 1.6: Revenue from Telecommunications Service Provided to End Users: 1999

Continued

Data from FCC Form 499-A Line		F		and Other Competitors	s	Payphone Providers			
		Intrastate	Interstate	International	Total	Intrastate	Interstate	International	Total
<u>Fixed I</u> 404	ocal service  Monthly service, local calling, connection charges, vertical features, and other local exchange service charges except for federally tariffed subscriber line charges and PICC charges	\$1,536	\$96	\$1	\$1,632	*			*
405	Tariffed subscriber line charges and PICC charges levied by a local exchange carrier on a no-PIC customer	<u>9</u>	<u>121</u>	<u>2</u>	<u>133</u>				
	Total local exchange (line 404 + line 405)	1,545	217	3	1,765	*			*
406	Local private line and special access service	777	350	*	1,127	16	1	*	16
407	Payphone coin revenues	36	2	*	38	511	23	*	535
408	Other local telecommunications service revenues	61	4	*	65	10	1	*	11
	Line 403 surcharges on fixed local service **	11	15	*	26	*	*		*
	Total fixed local service provided to end users	2,429	588	4	3,021	537	25	*	562
	service (including wireless telephony, paging & messaging, and nobile services)								
409	Monthly and activation charges	12	1	*	13	1	*		1
410	Message charges including roaming, but excluding toll charges	5	*		5	*	*		*
	Line 403 surcharges on mobile service **	*	*		*	1	*		2
	Total mobile service provided to end users	17	1	*	18	3	*		3
Toll se	· · · · · · · · · · · · · · · · · · ·								
411	Prepaid calling card (including card sales to customers and non-carrier distributors) reported at face value of cards	*	*	*	1	6	10	1	17
412	International calls that both originate and terminate in foreign points			34	34				
413	Operator and toll calls with alternative billing arrangements (credit card, collect, international callback, etc.) other than revenue reported on Line 412	27	82	5	114	243	55	*	298
414	Ordinary long distance (MTS, customer toll-free 800/888/877 service, associated monthly account maintenance, PICC pass-through, and other switched services not reported above)	271	511	54	836	1	1	*	2
415	Long distance private line services	47	136	4	187	*	*		*
416	Satellite services	6	14	14	34				
417	All other long distance services	4	5	*	9	*	*	*	*
	Line 403 surcharges on toll service **	6	11	1	18	1	1	*	1
	Total toll service provided to end users	362	759	112	1,232	251	66	1	319
	Total telecommunications service provided to end users	\$2,807	\$1,348	\$115	\$4,270	\$790	\$91	\$2	\$883

Denotes values greater than \$0 but less than \$500,000.

charges or other amounts on bills identified as recovering state or federal universal service contributions.

Table 1.6: Revenue from Telecommunications Service Provided to End Users: 1999

Continued

Data from FCC Form 499-A		Cellular, PCS and SMR Wireless				Other Wireless				
			Teleph	ony						
Line		Intrastate	Interstate In	nternational	Total	Intrastate	Interstate	nternational	Total	
Fixed   404	Monthly service, local calling, connection charges, vertical features, and other local exchange service charges except for federally tariffed subscriber line charges and PICC charges	\$55	\$2		\$57	\$2	*		\$2	
405	Tariffed subscriber line charges and PICC charges levied by a local exchange carrier on a no-PIC customer		<u>1</u>		<u>1</u>		*		*	
	Total local exchange (line 404 + line 405)	55	3		58	2	*		3	
406	Local private line and special access service	*			*	*			*	
407	Payphone coin revenues	*	*		*	*	*		*	
408	Other local telecommunications service revenues	2	*		2	2	1		3	
	Line 403 surcharges on fixed local service **	*	*		*	*			*	
	Total fixed local service provided to end users	58	3		61	5	1		5	
	service (including wireless telephony, paging & messaging, and nobile services)									
409	Monthly and activation charges	20,299	2,002	33	22,333	2,347	313	7	2,667	
410	Message charges including roaming, but excluding toll charges	15,332	1,920	33	17,285	182	109	5	297	
	Line 403 surcharges on mobile service **	230	87	*	318	31	17	*	48	
	Total mobile service provided to end users	35,860	4,009	66	39,936	2,560	440	12	3,012	
<u>Toll se</u> <b>411</b>	rvice Prepaid calling card (including card sales to customers and non-carrier distributors) reported at	84	11	*	95	*	*	*	*	
412	face value of cards International calls that both originate and terminate in			5	5			1	1	
413	foreign points  Operator and toll calls with alternative billing arrangements (credit card, collect, international callback, etc.) other than revenue reported on Line 412	15	1	2	18	*	3		3	
414	Ordinary long distance (MTS, customer toll-free 800/888/877 service, associated monthly account maintenance, PICC pass-through, and other switched services not reported above)	883	641	10	1,534	13	7	*	21	
415	Long distance private line services	11	15	2	28	1	*		1	
416	Satellite services					1	2		3	
417	All other long distance services	6	5	*	11	*	*	*	*	
	Line 403 surcharges on toll service **	7	63	*	70	*	1	*	1	
	Total toll service provided to end users	1,005	737	19	1,762	15	13	1	29	
	Total telecommunications service provided to end users	\$36,923	\$4,750	\$85	\$41,758	\$2,579	\$454	\$14	\$3,046	

Denotes values greater than \$0 but less than \$500,000.

charges or other amounts on bills identified as recovering state or federal universal service contributions.

Table 1.6: Revenue from Telecommunications Service Provided to End Users: 1999

Continued

Data from FCC Form 499-A		Toll Carriers				Total All Filers				
Line		Intrastate	Interstate	International	Total	Intrastate	Interstate	International	Total	
<u>Fixed I</u> 404	Monthly service, local calling, connection charges, vertical features, and other local exchange service charges except for federally tariffed subscriber line charges and PICC charges	\$1,050	\$12	\$2	\$1,064	\$56,391	\$131	\$3	\$56,526	
405	Tariffed subscriber line charges and PICC charges levied by a local exchange carrier on a no-PIC customer	*	<u>41</u>		<u>42</u>	<u>257</u>	<u>10,567</u>	2	<u>10,826</u>	
	Total local exchange (line 404 + line 405)	1,050	53	2	1,105	56,649	10,698	6	67,353	
406	Local private line and special access service	13	3	*	17	3,483	2,019	*	5,502	
407	Payphone coin revenues	87	1	1	89	1,636	28	1	1,664	
408	Other local telecommunications service revenues	5	1	*	5	3,742	88	*	3,830	
	Line 403 surcharges on fixed local service **	14	2	*	17	174	86	*	260	
	Total fixed local service provided to end users	1,169	60	3	1,232	65,683	12,919	7	78,608	
	service (including wireless telephony, paging & messaging, and nobile services)									
409	Monthly and activation charges	373	29	*	402	23,168	2,345	40	25,553	
410	Message charges including roaming, but excluding toll charges	236	21	*	257	15,822	2,051	38	17,911	
	Line 403 surcharges on mobile service **	7	4	*	11	270	108	1	379	
	Total mobile service provided to end users	616	53	*	669	39,260	4,505	79	43,843	
<i>Toll se</i> <b>411</b>	rvice Prepaid calling card (including card sales to customers and non-carrier distributors) reported at face value of cards	230	579	534	1,343	339	601	535	1,476	
412	International calls that both originate and terminate in foreign points			943	943			983	983	
413	Operator and toll calls with alternative billing arrangements (credit card, collect, international callback, etc.) other than revenue reported on Line 412	2,048	3,385	1,067	6,501	2,683	3,537	1,074	7,295	
414	Ordinary long distance (MTS, customer toll-free 800/888/877 service, associated monthly account maintenance, PICC pass-through, and other switched services not reported above)	16,041	33,340	10,197	59,577	23,252	34,764	10,262	68,277	
415	Long distance private line services	1,775	7,172	771	9,718	2,862	7,336	777	10,974	
416	Satellite services	127	83	20	230	134	100	34	267	
417	All other long distance services	221	483	230	933	329	500	230	1,058	
	Line 403 surcharges on toll service **	338	2,446	78	2,862	379	2,525	79	2,983	
	Total toll service provided to end users	20,779	47,488	13,839	82,107	29,976	49,362	13,973	93,311	
	Total telecommunications service provided to end users	\$22,565	\$47,601	\$13,843	\$84,008	\$134,919	\$66,785	\$14,059	\$215,763	

Denotes values greater than \$0 but less than \$500,000.

charges or other amounts on bills identified as recovering state or federal universal service contributions.

## Table 1.7: Total Revenue: 1999

(Amounts Shown in Millions)

Data 1	from FCC Form 499-A	Regional Bell Operating Company Incumbent Local Exchange Carriers			(			
Line		Intrastate	Interstate Internationa	l Total	Intrastate	Interstate	International	Total
	Fixed local service other than payphone [Lines 303, 304, 305, 307, 308, 404, 405, 406, 408, and a portion of 403**]	\$54,612	\$21,974	\$76,586	\$17,777	\$8,299	\$7	\$26,084
	Payphone [Lines 306 and 407]	925	1	925	301	7	*	307
	Mobile service [Lines 309, 409, 410, and a portion of 403**]	166		166	96	6		102
	Toll service [Lines 310, 311, 312, 313, 314, 411, 412, 413, 414, 415, 416, 417, and a portion of 403**]	6,255	212	6,467	1,478	100	1	1,579
	Total telecommunications service revenues	61,958	22,186	84,144	19,652	8,412	8	28,072
	Total telecommunications service provided for resale (from Table 1.5)	7,213	12,155	19,368	5,142	5,902	7	11,051
	Total telecommunications service provided to end users (from Table 1.6)	<u>54,745</u>	<u>10,031</u>	<u>64,776</u>	<u>14,510</u>	<u>2,511</u>	<u>1</u>	<u>17,021</u>
	Total telecommunications service revenues	61,958	22,186	84,144	19,652	8,412	8	28,072
418	Enhanced services, inside wiring maintenance, billing and collection, customer premises equipment, published directory, dark fiber, Internet and non-telecommunications service revenues			7,499				4,630
419	Gross billed revenues from all sources			\$91,643				\$32,702

<sup>\*</sup> Denotes values greater than \$0 but less than \$500,000.

<sup>\*\*</sup> charges or other amounts on bills identified as recovering state or federal universal service contributions.

## Table 1.7: Total Revenue: 1999

Continued

(Amounts Shown in Millions)

Data from FCC Form 499-A			CLECS and Other Fixed Local Competitors				Payphone Providers				
Line		Intrastate	Interstate	International	Total	Intrastate	Interstate	International	Total		
	Fixed local service other than payphone [Lines 303, 304, 305, 307, 308, 404, 405, 406, 408, and a portion of 403**]	\$3,847	\$1,177	\$4	\$5,028	\$40	\$5	*	\$45		
	Payphone [Lines 306 and 407]	46	5	*	51	739	100	4	843		
	Mobile service [Lines 309, 409, 410, and a portion of 403**]	18	1	*	18	4	*		4		
	Toll service [Lines 310, 311, 312, 313, 314, 411, 412, 413, 414, 415, 416, 417, and a portion of 403**]	459	835	118	1,412	252	67	1	321		
	Total telecommunications service revenues	4,369	2,018	122	6,508	1,035	172	6	1,213		
	Total telecommunications service provided for resale (from Table 1.5)	1,561	670	7	2,238	245	81	4	331		
	Total telecommunications service provided to end users (from Table 1.6)	<u>2,807</u>	<u>1,348</u>	<u>115</u>	<u>4,270</u>	<u>790</u>	<u>91</u>	<u>2</u>	<u>883</u>		
	Total telecommunications service revenues	4,369	2,018	122	6,508	1,035	172	6	1,213		
418	Enhanced services, inside wiring maintenance, billing and collection, customer premises equipment, published directory, dark fiber, Internet and non-telecommunications service revenues				1,345				26		
419	Gross billed revenues from all sources				\$7,853				\$1,240		

<sup>\*</sup> Denotes values greater than \$0 but less than \$500,000.

<sup>\*\*</sup> charges or other amounts on bills identified as recovering state or federal universal service contributions.

#### Table 1.7: Total Revenue: 1999

Continued

(Amounts Shown in Millions)

Data	from FCC Form 499-A	Cellular, PCS and SMR Wirele Telephony			eless	Other Wireless			
Line		Intrastate	Interstate	International	Total	Intrastate	Interstate	International	Total
	Fixed local service other than payphone [Lines 303, 304, 305, 307, 308, 404, 405, 406, 408, and a portion of 403**]	\$297	\$6	*	\$303	\$6	\$1		\$7
	Payphone [Lines 306 and 407]	1	*		1	*	*		*
	Mobile service [Lines 309, 409, 410, and a portion of 403**]	39,595	4,227	74	43,896	3,051	538	13	3,602
	Toll service [Lines 310, 311, 312, 313, 314, 411, 412, 413, 414, 415, 416, 417, and a portion of 403**]	1,279	1,010	25	2,314	15	14	1	30
	Total telecommunications service revenues	41,171	5,243	99	46,513	3,072	553	14	3,639
	Total telecommunications service provided for resale (from Table 1.5)	4,248	493	14	4,755	493	99	*	593
	Total telecommunications service provided to end users (from Table 1.6)	<u>36,923</u>	<u>4,750</u>	<u>85</u>	<u>41,758</u>	<u>2,579</u>	<u>454</u>	<u>14</u>	<u>3,046</u>
	Total telecommunications service revenues	41,171	5,243	99	46,513	3,072	553	14	3,639
418	Enhanced services, inside wiring maintenance, billing and collection, customer premises equipment, published directory, dark fiber, Internet and non-telecommunications service revenues				5,791				2,015
419	Gross billed revenues from all sources				\$52,304				\$5,654

<sup>\*</sup> Denotes values greater than \$0 but less than \$500,000.

<sup>\*\*</sup> charges or other amounts on bills identified as recovering state or federal universal service contributions.

## Table 1.7: Total Revenue: 1999

Continued

(Amounts Shown in Millions)

Data	from FCC Form 499-A	(Amounts S		arriers		Total All Filers				
Line		Intrastate	Interstate	International	Total	Intrastate	Interstate	International	Total	
	Fixed local service other than payphone [Lines 303, 304, 305, 307, 308, 404, 405, 406, 408, and a portion of 403**]	\$1,350	\$138	\$5	\$1,493	\$77,928	\$31,601	\$17	\$109,546	
	Payphone [Lines 306 and 407]	89	1	1	91	2,100	113	5	2,218	
	Mobile service [Lines 309, 409, 410, and a portion of 403**]	653	53	*	707	43,583	4,825	87	48,495	
	Toll service [Lines 310, 311, 312, 313, 314, 411, 412, 413, 414, 415, 416, 417, and a portion of 403**]	23,863	53,366	18,896	96,124	33,600	55,603	19,042	108,246	
	Total telecommunications service revenues	25,954	53,558	18,902	98,414	157,212	92,142	19,151	268,505	
	Total telecommunications service provided for resale (from Table 1.5)	3,390	5,958	5,059	14,406	22,293	25,357	5,092	52,742	
	Total telecommunications service provided to end users (from Table 1.6)	22,565	47,601	13,843	84,008	134,919	66,785	14,059	215,763	
	Total telecommunications service revenues	25,954	53,558	18,902	98,414	157,212	92,142	19,151	268,505	
418	Enhanced services, inside wiring maintenance, billing and collection, customer premises equipment, published directory, dark fiber, Internet and non-telecommunications service revenues				11,839				33,144	
419	Gross billed revenues from all sources				\$110,253				\$301,648	

Note: Amounts may not add to totals due to rounding.

 $<sup>^{\</sup>ast}$  Denotes values greater than \$0 but less than \$500,000.

<sup>\*\*</sup> charges or other amounts on bills identified as recovering state or federal universal service contributions.

Table 1.8: Revenues By Type of Carrier: 1999

(Amounts Shown in Millions)

Data from FCC Form 499-A		ecommunica Provided fo		rice		ecommunica rovided to E		
	Fixed Local	Mobile	Toll	Total	Fixed Local	Mobile	Toll	Total
Regional Bell Operating Companies	\$19,200	\$55	\$113	\$19,368	\$58,312	\$111	\$6,353	\$64,776
Other Incumbent Local Exchange Carriers (ILECs)	10.975	<u>7</u>	<u>69</u>	<u>11,051</u>	<u>15,416</u>	<u>95</u>	<u>1,511</u>	17,021
Total ILECs	30,175	62	182	30,419	73,728	206	7,864	81,797
Competitive Access Providers (CAPs) and Competitive Local Exchange Carriers (CLECs)	1,956		125	2,081	2,600	8	964	3,571
Local Resellers	45		9	54	351	5	101	457
Private Service Providers	9	*	28	36	16	5	115	135
Shared-Tenant Service Providers	*			*	44		42	87
Other Local Service Providers	<u>48</u>	<u>1</u>	<u>18</u>	<u>67</u>	<u>10</u>	*	<u>10</u>	<u>20</u>
Total Local Competitors	2,058	1	179	2,238	3,021	18	1,232	4,270
Fixed Local Service Providers	32,233	63	362	32,657	76,748	223	9,096	86,067
Payphone Service Providers	327	2	2	331	562	3	318	883
Wireless Telephony Including Cellular, Personal Communications Service (PCS) and SMR Telephony Carriers	243	3,961	552	4,755	61	39,936	1,761	41,758
Paging & Messaging Service Providers	2	575	1	577	5	2,636	15	2,655
Specialized Mobile Radio (SMR) Dispatch	*	*	*	*	*	184	1	185
Wireless Data and Other Mobile Service Providers		15	*	15	*	192	14	206
Wireless Service Providers	245	4,551	553	5,348	66	42,947	1,791	44,804
Interexchange Carriers (IXCs)	304	*	11,497	11,801	1,033	339	74,398	75,769
Operator Service Providers (OSPs)	9		9	19	5		313	318
Pre-paid Calling Card Providers	1		108	109	1		756	757
Satellite			19	19		*	261	261
Toll Reseller	17	37	2,289	2,344	192	330	6,345	6,868
Other Toll Carriers	20	*	95	115	2	*	33	35
Toll Service Providers	352	37	14,017	14,406	1,232	669	82,106	84,008
All Filers	\$33,156	\$4,652	\$14,934	\$52,742	\$78,608	\$43,843	\$93,311	\$215,763

Note: Amounts may not add to totals due to rounding.

<sup>\*</sup> Denotes values greater than \$0 but less than \$500,000.

<sup>\*\*</sup> Telecommunications service provided for resale consists of service provided to other contributors to federal universal service support mechanisms. Service provided to firms that are de minimis under or exempt from federal universal service support mechanisms are reported as end-user service.

Table 1-8: Revenues By Type of Carrier: 1999

#### Continued

(Amounts Shown in Millions)

Data from FCC Form 499-A	Potential Universal	Te	lecommuni	cations Ser	vice Reven	ue	Other Revenue	Total
	Service Contribution Base ***	Intrastate	Interstate	International to International	Other International	Total	***	
Regional Bell Operating Companies	\$10,031	\$61,958	\$22,186			\$84,144	\$7,499	\$91,643
Other Incumbent Local Exchange Carriers (ILECs)	2,511	<u>19.652</u>	8,412	*	<u>8</u>	28,072	4,630	32,702
Total ILECs	12,542	81,610	30,598	*	8	112,216	12,128	124,344
Competitive Access Providers (CAPs) and Competitive Local Exchange Carriers (CLECs)	1,200	3,833	1,766	2	52	5,652	808	6,460
Local Resellers	83	389	82	30	10	511	101	613
Private Service Providers	103	50	105	*	17	171	308	479
Shared-Tenant Service Providers	35	52	25		10	87	50	137
Other Local Service Providers	8	<u>46</u>	<u>39</u>	<u>2</u>	1	<u>87</u>	<u>78</u>	<u>165</u>
Total Local Competitors	1,429	4,369	2,017	34	89	6,508	1,345	7,853
Fixed Local Service Providers	13,972	85,979	32,616	34	97	118,725	13,473	132,198
Payphone Service Providers	93	1,035	172		6	1,213	26	1,240
Wireless Telephony Including Cellular, Personal Communications Service (PCS) and SMR Telephony Carriers	4,830	41,171	5,243	5	94	46,513	5,791	52,304
Paging & Messaging Service Providers	339	2,802	424		7	3,232	1,686	4,918
Specialized Mobile Radio (SMR) Dispatch	9	176	9	*	*	186	248	434
Wireless Data and Other Mobile Service Providers	118	94	120	1	6	221	80	302
Wireless Service Providers	5,296	44,244	5,796	6	107	50,152	7,805	57,958
Interexchange Carriers (IXCs)	55,486	22,312	49,098	870	15,290	87,570	5,828	93,399
Operator Service Providers (OSPs)	166	155	158		23	337	43	380
Pre-paid Calling Card Providers	654	133	318	4	412	866	78	945
Satellite	99	123	97	39	21	280	4,856	5,136
Toll Reseller	4,091	3,199	3,855	13	2,145	9,211	800	10,012
Other Toll Carriers	5	33	32	17	67	150	233	383
Toll Service Providers	60,500	25,954	53,558	943	17,959	98,414	11,839	110,253
All Filers	\$79,861	\$157,212	\$92,142	\$983	\$18,168	\$268,505	\$33,144	\$301,648

Note: Amounts may not add to totals due to rounding.

<sup>\*</sup> Denotes values greater than \$0 but less than \$500,000.

<sup>\*\*</sup> Telecommunications service provided for resale consists of service provided to other contributors to federal universal service support mechanisms. Service provided to firms that are de minimis under or exempt from federal universal service support mechanisms are reported as end-user service.

<sup>\*\*\*</sup> Excluding international-to-international revenue reported on line 412 but not excluding international revenue where interstate toll represents less than 8% of combined interstate and international end-user revenue and not excluding revenue from filers who are de minimis or otherwise exempt from contributing.

<sup>\*\*\*\*</sup> Carriers report non-telecommunications service revenue on line 418. This category includes enhanced services, inside wiring maintenance, billing and collection, customer premises equipment, published directory dark fiber, Internet and other non-telecommunications service revenue

Table 1.9a: Universal Service Program Requirements and Fund Factors for 1999

(Dollar amounts shown in millions)

				1999		
	First Quarter	Second * Quarter	Third Quarter	Fourth Quarter Oct. Nov. & Dec.	Fourth Quarter Total	year
igh Cost and Low Income Support Mechanisms						
	Based on first					
Interstate and international end user revenues	Rever			on second half 1998 Rev		
Reported contribution base revenues	\$37,062	\$36,979	\$38,366		\$38,204	\$150,61
Adjustment for uncollectibles	1.0%	1.0%	1.0%		1.0%	
Contribution base at the time the factor was calculated	\$36,691	\$36,609	\$37,982		\$37,822	\$149,10
Projections of demand and administration expenses at the time the fund factors were adopted						
High Cost						
Program demand	\$439.1	\$433.3	\$432.8		\$432.2	\$1,7
Administrative	\$2.2	\$1.1	\$1.2		\$1.4	<b>4</b> . , .
Interest income	(\$0.9)	(\$0.6)	(\$0.5)		(\$0.6)	(
Periodic True-ups		\$5. <u>4</u>	(\$1.2)		\$0.7	
Total	\$440.4	\$439.2	\$432.3		\$433.7	\$1,7
Low Income						
Program demand	\$144.0	\$124.8	\$122.7		\$122.3	\$5
Administrative	\$0.5	\$0.5	\$0.5		\$0.2	, ,
Interest income	(\$0.7)	(\$0.8)	(\$0.8)		(\$0.8)	(
Periodic True-ups	ļ <del></del>	(\$5.0)	\$2.8		(\$9.4)	(\$
Total	\$143.8	\$119.5	\$125.2		\$112.4	\$50
Total High Cost and Low Income	\$584.2	\$558.7	\$557.5		\$546.1	\$2,246
Contribution factor	0.0318	0.0305	0.0294	0.02887 0.058995***		
Contribution factor times 1/2 of contribution base	\$583.4	\$558.3	\$558.4	\$182.0		
chools, Libraries & Rural Health Support Mechanisms						
	Based on first					
Local, Interstate and International End User Revenue	Reven			on second half 1998 Rev		
Reported contribution base revenues	\$98,510	\$98,672	\$100,947		\$101,214	\$202,1
Adjustment for uncollectibles	1.0%	1.0%	1.0%		1.0%	
Contribution base at the time the factor was calculated	\$97,525	\$97,685	\$99,938		\$100,202	\$200,1
Projections of demand and administration expenses						
at the time the fund factors were adopted						
Schools & Libraries						
Program demand	\$319.9	\$318.2	\$555.7		\$562.5	\$1,1
Administrative	\$10.2	\$6.8	\$6.8		\$7.1	\$
Interest income	<u>(\$5.1)</u>	(\$35.4)	(\$8.0)		(\$2.7)	(\$
Periodic True-ups		<u>(\$5.8)</u>	<u>(\$14.8)</u>		<u>(\$10.7)</u>	(\$
Total **	\$325.0	\$283.8	\$539.7		\$556.2	\$1,0
Rural Health						
Program demand	\$0.0	\$0.0	\$0.0		\$3.3	
Administrative	\$0.0	\$0.0	\$0.0		\$0.8	
Interest income	<u>\$0.0</u>	(\$3.3)	(\$0.4)		(\$0.0)	(
	i	(\$0.5)	(\$0.3)		<u>\$0.1</u>	(
Periodic True-ups	1				<b>ሰ</b> ላ ጋ	
	\$0.0	(\$3.8)	(\$0.7)		\$4.2	
Periodic True-ups	\$0.0 \$325.0	(\$3.8) \$280.0	(\$0.7) \$539.0		\$560.3	\$1,0
Periodic True-ups Total **				0.011 ***		\$1,0

<sup>\*</sup> Billings shown for second quarter represent projected billings. Actual requirements approved for payment shown for the second quarter represent actual amounts through June 11.

<sup>\*\*</sup> In some cases the total represents a capped amount rather than the sum of the projected requirements.

<sup>\*\*\*</sup> As a result of the U.S. District Court decision, only one fund factor is required, because now contributions to each program are based on the same set of revenues.

Table 1.9b: Universal Service Program Requirements and Fund Factors for 2000

(Dollar amounts shown in millions)

		·	2000		
	First Quarter	Second Quarter	Third Quarter	Fourth Quarter	year
All Support Mechanisms					
Projections of demand and administration expenses					
at the time the fund factors were adopted					
High Cost					
Program demand	\$498.13	\$487.69	\$485.86	\$494.62	\$1,966.30
Administrative	\$1.00	\$1.36	\$1.20	\$1.31	\$4.86
Interest income	-\$.60	-\$.60	-\$.60	-\$1.40	-\$3.20
Periodic True-ups	-\$3.31	\$6.56	-\$21.62	\$3.23	-\$15.14
Program Total	\$495.21	\$495.01	\$464.84	\$497.76	\$1,952.82
Low Income					
Program demand	\$128.71	\$125.71	\$133.06	\$164.04	\$551.51
Administrative	\$.32	\$.35	\$.27	\$.30	\$1.23
Interest income	-\$.53	-\$.53	-\$.53	-\$.78	-\$2.37
Periodic True-ups	-\$4.12	\$.84	\$1.25	-\$11.61	-\$13.63
Program Total	\$124.38	\$126.36	\$134.06	\$151.94	\$536.74
Schools & Libraries					
Program demand	\$552.71	\$555.23	\$554.85	\$552.49	\$2,215.29
Administrative	\$9.79	\$7.27	\$7.65	\$10.01	\$34.71
Interest income	-\$6.91	-\$13.90	-\$15.93	-\$16.09	-\$52.83
Periodic True-ups*	-\$63.67	-\$67.66	-\$189.99	-\$173.38	-\$494.70
Program Total	\$491.91	\$480.94	\$356.58	\$373.03	\$1,702.47
Interstate Access					
Program demand			\$162.50	\$162.50	\$325.00
Administrative	Progran	n began	\$.25	\$.14	\$0.38
Interest income	3rd quar	ter 2000	\$.00	\$.00	\$0.00
Periodic True-ups			\$.00	\$.00	\$0.00
Program Total			\$162.75	\$162.64	\$325.38
Rural Health					
Program demand	\$2.23	\$3.34	\$4.63	\$2.53	\$12.73
Administrative	\$.77	\$.86	\$.57	\$1.13	\$3.32
Interest income	-\$.04	-\$.01	-\$.01	-\$.01	-\$0.07
Periodic True-ups	-\$.46	-\$.09	-\$5.20	-\$.81	-\$6.56
Program Total	\$2.50	\$4.10	-\$.01	\$2.83	\$9.42
Grand Total	\$1,114.00	\$1,106.42	\$1,118.22	\$1,188.20	\$4,526.83
		rst half 1999	Based on sec	ond half 1999	
Applicable interstate and international end user revenues		enue	Rev	enue	
Reported contribution base revenues	38,352.36	39,216.25	40,806.16	42,344.23	NA
Adjustment for uncollectibles	0.01	0.01	0.01	0.01	NA
Contribution base at the time the factor was calculated	37,968.84	38,824.09	40,398.10	41,920.79	NA
Contribution factor	0.058770	0.057101	0.055360	0.056688	NA
Contribution factor times 1/2 of contribution base	1,115.71	1,108.45	1,118.22	1,188.20	\$4,530.58

<sup>\*</sup> For the Schools & Libraries mechanism, Periodic True-ups includes application of unused fund balance from prior periods.

# 2. Low Income Support

In 1984, the Commission, in conjunction with the states and local telephone companies, established a Lifeline program designed to promote universal service by providing low-income individuals with discounts on the monthly cost of telephone service, <sup>1</sup> and it expanded that program in 1985.<sup>2</sup> In 1987, the Commission adopted Link Up America, designed to help low income households pay the initial costs of commencing service.<sup>3</sup> In the Telecommunications Act of 1996 (1996 Act), <sup>4</sup> Congress did not direct the Commission to take any particular actions on Lifeline and Link Up, <sup>5</sup> but the Federal-State Joint Board created by the 1996 Act recommended expanding Lifeline and Link Up rules and the May 1997 Universal Service Order adopted expanded rules.<sup>6</sup> In June 2000 the Commission further expanded the Lifeline and Link Up programs to address the particularly dire needs of those living on Indian reservations.<sup>7</sup>

- 3 MTS and WATS Market Structure, and Amendment of Part 67 of the Commission's Rules and Establishment of a Joint Board, Report and Order, CC Docket Nos. 78-72 and 80-286, 2 FCC Rcd 2953 (rel. May 19, 1987), Memorandum Opinion and Order on Reconsideration, 3 FCC Rcd 4543 (rel. July 12, 1988).
- Telecommunications Act of 1996, Pub. L. No. 104-104, 110 Stat. 56 (1996 Act), *codified at* 47 U.S.C. §§ 151 *et seq*. We refer to the Communications Act of 1934, as amended, as "the Communications Act" or "the Act" or "the 1934 Act."
- 5 See 47 U.S.C. § 254(j).

Federal-State Joint Board on Universal Service, Report and Order, CC Docket No. 96-45, FCC 97-157, 12 FCC Rcd 8776, 8952-94, paras. 326-409 (1997) (1997 Universal Service Order), as corrected by Federal-State Joint Board on Universal Service, Errata, CC Docket No. 96-45, FCC 97-157 (rel. June 4, 1997), appeal pending in Texas Office of Public Utility Counsel v. FCC and USA, No. 97-60421 (5th Cir. 1997).

7 Federal-State Joint Board on Universal Service; Promoting Deployment and Subscribership in Unserved and Underserved Areas, Including Tribal and Insular, XXth Report and Order And Memorandum Opinion & Order, CC Docket No. 96-45, Released

See MTS and WATS Market Structure, and Amendment of Part 67 of the Commission's Rules and Establishment of a Joint Board, Recommended Decision, CC Docket Nos. 78-72 and 80-286, 49 Fed. Reg. 48325 (rel. Nov. 23, 1984) (recommending the adoption of federal lifeline assistance measures); MTS and WATS Market Structure, and Amendment of Part 67 of the Commission's Rules and Establishment of a Joint Board, Decision and Order, CC Docket Nos. 78-72 and 80-286, FCC 84-637, 50 Fed. Reg. 939 (rel. Dec. 28, 1984) (adopting the Joint Board's recommendation).

<sup>2</sup> MTS and WATS Market Structure, and Amendment of Part 67 of the Commission's Rules and Establishment of a Joint Board, Decision and Order, CC Docket Nos. 78-72 and 80-286, FCC 85-643, 51 Fed. Reg. 1371 (rel. Dec. 27, 1985).

The Link Up America program, which supports affordable connection to the network, has added 9.4 million telephone subscribers since 1987. In 1999, an estimated 5.6 million subscribers paid reduced local rates under the low income provisions of the Lifeline programs.

The Commission's rules are designed to satisfy the 1996 Act's mandates that rates be "affordable" and access should be provided to "low-income consumers" in all regions of the nation. They also make the contribution and distribution of low-income support competitively and technologically neutral by requiring equitable and nondiscriminatory contributions from all providers of interstate telecommunications services, and by allowing all eligible telecommunications carriers to receive support for offering Lifeline and Link Up service.

Eligibility for Lifeline and Link Up. In states that provide state Lifeline support, Lifeline and Link Up are available to all subscribers who meet those state standards. Although states have some latitude in selecting means tests, state commissions must establish narrowly targeted qualification criteria that are based solely on income or factors directly related to income for its low-income residents to be eligible for Lifeline and Link Up. In addition, a state with eligible residents of Tribal lands must ensure that its qualification criteria are reasonably designed to apply to eligible residents of Tribal lands within the state. To receive Lifeline and Link Up in a state that does not mandate state Lifeline support, a consumer must certify that they participate in one of the following five programs: Medicaid; food stamps; Supplemental Security Income (SSI); federal public housing assistance; or the Low-Income Home Energy Assistance Program (LIHEAP). In such states, carriers must obtain signed statements from consumers certifying that the consumer receives benefits from one of these programs, identifying the particular program and agreeing to notify the carrier if that consumer ceases to participate in the program or programs.

Eligible subscribers, living on federally recognized Indian reservations, qualify to receive federal Lifeline support if they certify that they receive benefits from one of the five national programs; or from one of four additional federal assistance programs: Bureau of Indian Affairs (BIA) general assistance, Tribally administered Temporary Assistance for Needy Families (TANF), National School Lunch Program's free lunch program, or Head Start (meeting the income qualifying standard); or based on the state eligibility standard. <sup>12</sup>

June 30, 2000.

- 8 1997 Universal Service Order, 12 FCC Rcd 8776, 8968-73. Also 47 U.S.C. § 254(d), (e).
- 9 47 C.F.R. § 54.409(a).
- 10 47 C.F.R. § 54.409(b).
- 11 47 C.F.R. § 54.409(b).
- 12 47 C.F.R. § 54.409(c).

<u>Lifeline Support.</u> Under the Commission's rules, there are four tiers of federal Lifeline support. The first tier represents a waiver of the federal subscriber line charge, which increased from \$3.50 to a maximum of \$4.35 per month on July 1, 2000.<sup>13</sup> All eligible subscribers receive first tier support. Second tier support is a \$1.75 per month reduction in the basic local rate, and it is available if all relevant non-federal regulatory authorities approve such a reduction, <sup>14</sup> which all states have done.

The third tier of federal support is based on the amount of additional state support mandated by the relevant state or otherwise provided by carriers. Federal support is available to match half the non-federal support provided, up to a maximum of \$1.75 in federal support to match \$3.50 in non-federal support, assuming that the carrier has all necessary approvals to pass on the full amount of this total support in discounts to subscribers.<sup>15</sup>

Eligible subscribers living on federally recognized Indian reservations also qualify to receive a fourth tier of Lifeline support if they meet the eligibility standards described above. Tier four support provides up to an additional \$25 per month towards reducing basic local service rates to \$1 per month. This enhanced support should bring basic rates down to \$1 for most Lifeline customers on reservations.

<u>Link Up Support.</u> The Commission's Link Up program provides qualified low-income individuals with a federally-financed 50% discount (up to a maximum \$30 discount) on initial connection charges. In addition, these subscribers can choose to schedule deferred payments of up to \$200 over a one year period, with the customary interest charges financed by federal support.

In addition to \$30 support on the first \$60 in initial connection charges, eligible residents of federally recognized Indian reservations can receive support to fully cover any charges between \$60 and \$130, representing up to a maximum of \$100 discounts on initial connection charges of \$130 or more.

<u>Services</u>. Basic service must include, at a minimum: single-party service, voice grade access to the public switched telephone network, Dual Tone Multifrequency signaling or its functional digital equivalent, access to emergency services, access to operator services, access to interexchange service, access to directory assistance, and toll limitation. The federal program compensates eligible telecommunications carriers for toll-limitation based on the carrier's incremental cost of providing toll-limitation services.<sup>16</sup>

14 47 C.F.R. § 54.403(a)(2).

15 47 C.F.R. § 54.403(a)(3).

16 1997 Universal Service Order, 12 FCC Rcd 8776, 8981 at para. 386.

<sup>13 47</sup> C.F.R. § 54.403(a)(1).

Advertising. Carriers offering Lifeline and Link Up are also required to publicize the availability of those programs "in a manner reasonably designed to reach those most likely to qualify for support."

<u>Support Mechanism.</u> The federal portion of the program is funded by the federal universal service support mechanisms which include contributions from all interstate telecommunications carriers and providers of interstate telecommunications, including payphone aggregators and private network operators that offer service to others for a fee on a non-common carrier basis. These carriers and service providers may pass on the expenses of these charges to their customers. The federal programs, in the past, included matching local rate reductions approved by state utility commissions. States are no longer required to provide matching reductions.

The FCC monitors subscriber participation and telephone usage to determine program benefits and costs. Historical tables for subscribership and carrier payments by state can be downloaded by section from the FCC-State Link internet site, which can be reached on the World Wide Web at <a href="http://www.fcc.gov/ccb/stats">http://www.fcc.gov/ccb/stats</a>.

Table 2.1 reports Lifeline monthly support by state or jurisdiction as of June 2000. The table shows both federal and state support, and indicates the additional contribution from the federal program to reduce local rates where states have authorized statewide or carrier specific intrastate local rate reductions. Table 2.1 indicates both the federal and state combined "minimum" local rate reduction. This table does not reflect changes in support that will result from the implementation of the CALLS order. <sup>19</sup>

Table 2.2 reports Low Income support, by state or jurisdiction, for Lifeline and Link Up payments between January 1998 and December 1999. Projected program payments for 2000 as reported in *State-By-State Telephone and Universal Service* are included in the table. Total carrier payments data include local rate reductions for the Presubscribed Interexchange Carrier Charges (PICCs), and the carrier's incremental cost of providing toll-limitation services (TLS) in each state or jurisdiction.

<sup>17 47</sup> C.F.R. §§ 54.405(b), 54.411(d).

<sup>18 1997</sup> Universal Service Order, 12 FCC Rcd 8776, 9218 at para. 869; See Common Carrier Bureau Seeks Comment on Program to Monitor Impacts of Universal Service Support Mechanisms, Public Notice, CC Docket No. 96-45, DA 98-580, IAD File No. 98-101 (rel. Apr. 24, 1998).

Access Charge Reform, Price Cap Performance Review for Local Exchange Carriers, Low-Volume Long Distance Users, Federal-State Joint Board on Universal Service, Sixth Report and Order in CC Docket Nos. 96-262 and 94-1, Report and Order in CC Docket No. 99-249, Eleventh Report and Order in CC Docket No. 96-45, FCC 00-193 (released May 31, 2000) (CALLS Order).

- Table 2.3 reports total Lifeline and Link Up payments in 1999, for state or jurisdiction at the study area level. Local rate reductions for the PICCs, and the carrier's incremental cost of providing TLS are reported for 1999 by carrier USAC ID and Serving Area code identification. The serving area codes identify where more than one carrier provides Lifeline and Link Up assistance in the study area.
- Table 2.4 provides Universal Service Administrative Company (USAC) quarterly support estimates for the Federal universal service programs in 2000. The low income support components include: Lifeline Assistance; Link Up; Incremental Toll Limitation; PICC Reimbursement; Prior Period Adjustments and Administrative Expenses.
- Table 2.5 reports annual historical Lifeline subscribership data by state or jurisdiction from program inception through 1999. The first column combines data from 1985 through 1995, and reflects current adjusted state or jurisdiction totals.
- Tables 2.6, 2.7, 2.9 and 2.10 explain National Exchange Carrier Association (NECA) and USAC Grand Totals. (1) The data represents actual amounts reported by local exchange carriers. These payments are final and not subject to further adjustment. (2) Payments are subject to change, and reflect the settlements adjustment periods.
- Table 2.6 reports annual historical Lifeline payments to carriers in each state, and or jurisdiction and shows total reimbursements to each state or jurisdiction. The report provides Lifeline support totals for payments made to subscribers through local rate discounts. The payments shown in these tables include TLS and PICC data; however, these tables do not include state or local rate contributions.
- Table 2.7 reports historical Lifeline support payments by study area for the years 1984 to 1999. Lifeline support payments between 1984 and 1995 are aggregated in the first column and reflect state data where states and carriers offered local rate discounts to low income households.
- Table 2.8 reports historical subscriber participation in the Link Up program. The subscribership data monitors annual state connection assistance statistics for 1988 through 1999. Link Up program participation was first certified in 1987. Historical data for 1987 through 1994 is reported in the first column, and includes state and carrier data from those states that participated in the program in those years.
- Table 2.9 reports historical payments to carriers participating in the Link Up program, and reflects reimbursements to carriers in each state. Historical time-series data provide a total of payments made to carriers as a result of rate discounts passed on to subscribers provided by the Link Up connection assistance programs. Payments in the first column reflect payments made to carriers between 1986 and 1995. The payments shown in these tables (1988-1999) do not include state or local rate contributions.
- Table 2.10 reports annual historical data for the Link Up connection assistance payments by study area to carriers in each state or jurisdiction. The Link Up program includes connection discounts reflected in the reimbursements to local carriers.

TABLE 2.1
LIFELINE MONTHLY SUPPORT BY STATE OR JURISDICTION
(As of June 2000)

STATE OR	BASIC FEDERAL	ADDITIONAL STATE	FEDERAL	TOTAL FEDERAL	TOTAL FEDERAL AND STATE
JURISDICTION	SUPPORT	SUPPORT	MATCH	SUPPORT	SUPPORT
ALABAMA ALASKA	\$6.10 6.10	\$3.50 3.50	\$1.75 1.75	\$7.85 7.85	\$11.35 11.35
AMERICAN SAMOA	6.10	0.00	0.00	6.10	6.10
ARIZONA	6.10	3.50	1.14	7.24	10.74
ARKANSAS	6.10	0.00	0.00	6.10	6.10
CALIFORNIA	6.10	3.50	1.75	7.85	11.35
COLORADO	6.10	3.50	1.75	7.85	11.35
CONNECTICUT	6.10	1.17	0.58	6.68	7.85
DELAWARE	6.10	0.00	0.00	6.10	6.10
DISTRICT OF COLUMBIA	6.10	3.50	1.75	7.85	11.35
FLORIDA	6.10	3.50	1.75	7.85	11.35
GEORGIA	6.10	3.50	1.75	7.85	11.35
GUAM	6.10	3.50	1.75	7.85	11.35
HAWAII	6.10	0.00	0.00	6.10	6.10
IDAHO	6.10	3.50	1.75	7.85	11.35
ILLINOIS	6.10	1.50	0.75	6.85	8.35
INDIANA	6.10	0.00	0.00	6.10	6.10
IOWA	6.10	0.00	0.00	6.10	6.10
KANSAS	6.10	3.50	1.75	7.85	11.35
KENTUCKY	6.10	3.50	1.75	7.85	11.35
LOUISIANA	6.10	0.00	0.00	6.10	6.10
MAINE	6.10	3.50	1.75	7.85	11.35
MARYLAND	6.10	3.50	1.75	7.85	11.35
MASSACHUSETTS	6.10	6.00	1.75	7.85	13.85
MICHIGAN	6.10	2.00	1.00	7.10	9.10
MINNESOTA	6.10	0.00	0.00	6.10	6.10
MISSISSIPPI	6.10	3.50	1.75	7.85	11.35
MISSOURI	6.10	0.00	0.00	6.10	6.10
MONTANA	6.10	3.50	1.75	7.85	11.35
NEBRASKA	6.10	3.50	1.75	7.85	11.35
NEVADA	6.10	3.50	1.75	7.85	11.35
NEW HAMPSHIRE	6.10	0.00	0.00	6.10	6.10
NEW JERSEY	6.10	0.00	0.00	6.10	6.10
NEW MEXICO	6.10	3.50	1.75	7.85	11.35
NEW YORK	6.10	3.50	1.75	7.85	11.35
NORTH CAROLINA	6.10	3.50	1.75	7.85	11.35
NORTH DAKOTA	6.10	3.50	1.75	7.85	11.35
NORTHERN MARIANA ISLANDS	6.10	0.00	0.00	6.10	6.10
OHIO	6.10	0.00	0.00	6.10	6.10
OKLAHOMA	6.10	1.17	0.58	6.68	7.85
OREGON DENNICYLYANIA	6.10	3.50	1.75	7.85	11.35
PENNSYLVANIA	6.10	2.50	1.25	7.35	9.85
PUERTO RICO	6.10	0.00	0.00	6.10	6.10
RHODE ISLAND	6.10	3.50	1.75	7.85	11.35
SOUTH CAROLINA SOUTH DAKOTA	6.10	3.50	1.75	7.85	11.35
TENNESSEE	6.10 6.10	0.00 3.50	0.00	6.10	6.10
TEXAS	6.10 6.10	3.50 3.50	1.75 1.75	7.85 7.85	11.35 11.35
UTAH	6.10 6.10	3.50 3.50	1.75	7.85 7.85	11.35
VERMONT	6.10	3.50	1.75	7.85 7.85	11.35
VIRGINIA	6.10	3.50	1.75	7.85	11.35
VIRGINIA VIRGIN ISLANDS	6.10	3.50 7.05	1.75	7.85 7.85	14.90
WASHINGTON	6.10	3.50	1.75	7.85 7.85	14.90
WASHINGTON WEST VIRGINIA	6.10	2.00	1.75	7.65 7.10	9.10
WISCONSIN	6.10	2.00	1.75	7.10	9.85
WYOMING	6.10	3.50	1.75	7.85 7.85	11.35
VV I OIVIII VO	0.10	0.00	1.75	7.00	11.00

SOURCE: Universal Service Administrative Company.

### TABLE 2.2 LOW INCOME PROGRAM DOLLARS JANUARY 1998 - DECEMBER 1999

State or			Full Year 1998				Fi	ıll Year 1999		
Jurisdiction	LIFELINE	LINKUP	TLS	PICC	TOTAL	LIFELINE	LINKUP	TLS	PICC	TOTAL
Alabama	\$1,430,879	\$37,868	\$2,119	\$16,305	\$1,487,171	\$1,557,532	\$28,862	\$2,175	\$24,324	\$1,612,893
Alaska	191,004	18,647	14,584	60	224,295	343,088	24,134	29,075	468	396,765
American Samoa	8,167	3,660	0	0	11,827	26,893	20,820	0	0	47,713
Arizona	1,591,648	12,473	13,621	1,018	1,618,760	1,610,440	104,539	69,449	32,668	1,817,096
Arkansas	579,956	142,354	2,837	3,140	728,287	584,481	101,090	2,315	7,596	695,482
California	241,532,502	28,645,433	2,077,337	762,996	273,018,268	246,167,903	24,062,256	2,268,441	1,056,418	273,555,018
Colorado	1,833,994	44,545	18,578	8,345	1,905,462	2,015,395	22,506	37,514	24,531	2,099,946
Connecticut	3,611,946	201,089	27,447	21,318	3,861,800	3,906,470	149,399	20,515	21,397	4,097,781
Delaware	23,198	2,376	´ 0	0	25,574	38,185	1,116	0	0	39,301
District of Columbia	0	0	0	0	0	876,337	430	0	0	876,767
Florida	10,286,854	196,450	10,707	70,479	10,564,490	10,912,125	188,296	16,581	108,367	11,225,369
Georgia	6,129,384	204,709	8,052	49,896	6,392,041	6,208,424	167,716	10,594	89,634	6,476,368
Guam	18,061	3,521	0	0	21,582	68,177	12,304	0	0	80,481
Hawaii	551,000	145,251	0	150	696,401	797,072	229,187	3,520	5,033	1,034,812
Idaho	571,493	11,539	3,877	997	587,906	1,262,404	16,003	24,355	17,510	1,320,272
Illinois	1,838,226	318,391	995	17,291	2,174,903	3,236,331	332,878	2,085	46,739	3,618,033
Indiana	783,774	103,940	1,533	9,888	899,135	1,204,767	127,536	2,801	23,700	1,358,804
Iowa	148,518	29,421	11,232	1,816	190,987	384,304	21,526	15,981	8,880	430,691
Kansas	337,249	26,737	993	1,984	366,963	465,671	28,662	2,279	6,927	503,539
Kentucky	305,764	143,852	4,200	5,307	459,123	2,003,447	177,708	6,176	22,909	2,210,240
Louisiana	366,776	74,074	1,433	10,857	453,140	656,464	26,208	1,985	22,518	707,175
Maine	5,299,276	477,470	19,660	19,402	5,815,808	5,638,439	574,671	8,086	56,742	6,277,938
Maryland	317,814	30,336	0	0	348,150	326,288	21,760	0	0	348,048
Massachusetts	13,572,243	108,720	0	55,882	13,736,845	14,086,751	186,067	0	121,091	14,393,909
Michigan	9,678,929	384,073	8,773	73,502	10,145,277	9,919,319	405,932	9,234	116,681	10,451,166
Minnesota	3,530,029	15,793	3,233	932	3,549,987	3,454,217	6,078	10,887	5,864	3,477,046
Mississippi	876,569	38,302	1,234	9,295	925,400	1,114,842	24,647	2,003	19,577	1,161,069
Missouri	545,925	83,766	2,683	2,494	634,868	740,625	18,640	4,310	9,566	773,141
Montana	665,529	22,356	10,524	1,942	700,351	799,430	20,819	18,141	5,368	843,758
Nebraska	603,067	8,584	12,640	3,411	627,702	785,419	18,270	15,183	8,670	827,542
Nevada	214,291	1,902	410	13	216,616	747,742	55,557	2,562	3,716	809,577
New Hampshire	161,489	26,155	0	873	188,517	327,542	26,750	0	4,414	358,706
New Jersey	317,378	22,502	330	0	340,210	404,504	10,043	353	0	414,900
New Mexico	2,517,906	116,668	70,603	31,716	2,736,893	2,727,055	114,301	80,826	67,548	2,989,730
New York	53,807,308	5,480,654	74	969,427	60,257,463	50,317,664	1,470,599	3,613	1,151,456	52,943,332
North Carolina	2,427,274	38,545	2,416	13,365	2,481,600	3,720,999	51,344	5,429	29,075	3,806,847
North Dakota	861,146	23,026	10,603	4,525	899,300	883,264	16,357	15,270	9,695	924,586
Northern Mariana Islands	10,659	5,887	0	0	16,546	30,391	11,435	0	0	41,826
Ohio	5,270,380	322,012	21,328	99,255	5,712,975	6,896,400	393,276	22,875	179,122	7,491,673
Oklahoma	104,566	47,878	883	1,077	154,404	164,922	30,271	1,110	2,776	199,079
Oregon	2,351,543	46,222	19,739	10,286	2,427,790	2,436,631	39,955	20,675	26,542	2,523,803
Pennsylvania	1,741,674	1,257,631	90	800	3,000,195	3,010,097	1,039,848	28	1,852	4,051,825
Puerto Rico	587,156	68,116	0	0	655,272	1,064,389	31,208	0	0	1,095,597
Rhode Island	3,753,152	29,878	0	23,846	3,806,876	3,851,306	26,478	0	47,055	3,924,839
South Carolina	1,798,292	42,591	6,134	21,106	1,868,123	1,696,546	39,047	10,849	28,275	1,774,717
South Dakota	656,428	29,490	14,889	3,267	704,074	712,401	22,401	9,546	9,547	753,895
Tennessee	1,863,198	78,322	1,364	10,249	1,953,133	2,486,641	107,929	7,151	28,748	2,630,469
Texas	17,082,669	2,244,255	173,804	368,228	19,868,956	19,356,458	2,322,352	203,308	758,432	22,640,550
Utah	1,665,232	36,078	24,856	9,186	1,735,352	1,614,110	25,779	31,234	18,343	1,689,466
Vermont	2,211,542	24,174	487	2,958	2,239,161	2,391,146	26,545	2,779	8,533	2,429,003
Virgin Islands	49,229	2,005	0	0	51,234	40,225	1,004	0	0	41,229
Virginia	1,788,279	183,002	478	627	1,972,386	1,856,164	140,954	751	1,250	1,999,119
Washington	4,059,632	417,353	89,905	33,236	4,600,126	4,780,543	424,654	105,612	74,014	5,384,823
West Virginia	367,951	8,966	0	23	376,940	382,514	12,814	871	99	396,298
Wisconsin	2,716,154	378,824	3,037	48,748	3,146,763	3,798,596	450,177	4,985	75,728	4,329,486
Wyoming	92,881	338	456	127	93,802	111,837	893	794	393	113,917
TOTALS	\$415,707,183	\$42,468,204	\$2,700,178	\$2,801,645	\$463,677,210	\$437,001,327	\$34,012,031	\$3,114,306	\$4,389,791	\$478,517,455

NOTE: These dollars represent submitted claims to USAC for the time period January 1998 through April 21,2000, including true-ups reported to date. District of Columbia has reported data to USAC for the entire period in question, but has not, as of yet, been compensated for 1998 due to the fact that Eligible Telecommunications Carrier (ETC) status has not been granted retroactive to January 1998. Similarly, Nevada Bell began reporting Lifeline payments starting January 1999.

STUDY AREA	NAME	LIFELINE \$	LINKUP \$	TLS \$	PICC \$	TOTAL \$
	ALABAMA					
250302	ALLTEL ALABAMA	10,882	254	62	0	11,198
	BELLSOUTH TELECOM - AL	1,234,855	20,708	2,113		1,281,414
	BLOUNTSVILLE TEL. CO., INC.	6,382	0	2,110		6,382
	BRINDLEE MOUNTAIN TEL. CO.	18,935	0	0	0	18,935
	BUTLER TEL. CO., INC.	7,203	0	0	0	7,203
250285	CASTLEBERRY TEL. CO., INC.	4,578	190	0	0	4,768
250281	CONTEL SOUTH-AL DBA GTE SYSTEMS OF SOUTH-AL	29,654	2,575	0	155	32,384
	FARMERS TEL. COOP., INCAL	44,380	0	0	0	44,380
250306	FRONTIER COMM. OF AL, INC.	12,179	89	0	85	12,353
250301	FRONTIER COMM. OF LAMAR COUNTY, INC.	1,456	30	0	0	1,486
250318	FRONTIER COMM. OF THE SOUTH, INC.	9,956	0	0	153	10,109
250296	GOSHEN TEL. CO.	21	0	0	0	21
250297	GROVE HILL TEL. CO., INC.	232	0	0	0	232
250293	GTE SOUTH INCAL	42,608	3,833	0	193	46,634
250298	GULF TEL. COAL	10,014	60	0	0	10,074
	HAYNEVILLE TEL. CO., INC.	13,370	194	0	0	13,564
	HOPPER TEL. CO., INC.	11,172	646	0	0	11,818
	MILLRY TEL. CO., INC.	25,508	121	0	0	25,629
	MON-CRE TEL. COOP. INC.	5,957	182	0	0	6,139
	NEW HOPE TEL. COOP., INCAL	9,214	0	0	0	9,214
	OAKMAN TEL. CO., INC.	1,495	0	0	0	1,495
250312	OTELCO TEL (ONEONTA TEL. CO., INC.)	12,194	0	0	0	12,194
	PEOPLES TEL. CO.	23,404	0	0	0	23,404
	PINE BELT TEL. CO.	3,442	0	0	0	3,442
250316	RAGLAND TEL. CO.	2,135	0	0	0	2,135
250317	ROANOKE TEL. CO., INC.	3,241	0	0	_	3,241
250322	UNION SPRINGS TEL. CO.	19,383	0	0	0	19,383
,	ALABAMA TOTALS	1,563,850	28,882	2,175	24,324	1,619,231
	ALASKA					
613000	ACS, INC. dba ANCHORAGE TELEPHONE UTILITY	147,098	1,453	0	0	148,551
613017	ALASKA TELEPHONE COMPANY	1,593	30	0	0	1,623
613003	BRISTOL BAY TELEPHONE COOP. INC.	5,732	25			,
			35	561	0	6,328
613004	BUSH-TELL INC.	707	19	561 0	0	
613004 613005	BUSH-TELL INC. CIRCLE UTILITIES	707 104	19 0	0	0	6,328 726 104
613004 613005 613006	BUSH-TELL INC. CIRCLE UTILITIES COPPER VALLEY TEL. COOP. INC.	707 104 6,412	19 0 571	0	0 0 0	6,328 726 104 9,212
613004 613005 613006 613007	BUSH-TELL INC. CIRCLE UTILITIES COPPER VALLEY TEL. COOP. INC. CORDOVA TELEPHONE COOPERATIVE, INC.	707 104 6,412 879	19 0 571 0	0 0 2,229 0	0 0 0 0	6,328 726 104 9,212 879
613004 613005 613006 613007 613009	BUSH-TELL INC. CIRCLE UTILITIES COPPER VALLEY TEL. COOP. INC. CORDOVA TELEPHONE COOPERATIVE, INC. GTE ALASKA INCORPORATED	707 104 6,412 879 13,752	19 0 571 0 2,105	0 0 2,229 0 0	0 0 0 0 468	6,328 726 104 9,212 879 16,325
613004 613005 613006 613007 613009 613011	BUSH-TELL INC. CIRCLE UTILITIES COPPER VALLEY TEL. COOP. INC. CORDOVA TELEPHONE COOPERATIVE, INC. GTE ALASKA INCORPORATED INTERIOR TELEPHONE COMPANY INC.	707 104 6,412 879 13,752 1,628	19 0 571 0 2,105	0 0 2,229 0 0	0 0 0 0 468 0	6,328 726 104 9,212 879 16,325 1,628
613004 613005 613006 613007 613009 613011 613013	BUSH-TELL INC. CIRCLE UTILITIES COPPER VALLEY TEL. COOP. INC. CORDOVA TELEPHONE COOPERATIVE, INC. GTE ALASKA INCORPORATED INTERIOR TELEPHONE COMPANY INC. KETCHIKAN PUBLIC UTILITIES	707 104 6,412 879 13,752 1,628 7,302	19 0 571 0 2,105 0 1,060	0 0 2,229 0 0	0 0 0 468 0	6,328 726 104 9,212 879 16,325 1,628 8,991
613004 613005 613006 613007 613009 613011 613013 613015	BUSH-TELL INC. CIRCLE UTILITIES COPPER VALLEY TEL. COOP. INC. CORDOVA TELEPHONE COOPERATIVE, INC. GTE ALASKA INCORPORATED INTERIOR TELEPHONE COMPANY INC. KETCHIKAN PUBLIC UTILITIES MATANUSKA TELEPHONE ASSOC., INC.	707 104 6,412 879 13,752 1,628 7,302 37,955	19 0 571 0 2,105 0 1,060 4,178	0 0 2,229 0 0 0 629	0 0 0 468 0 0	6,328 726 104 9,212 879 16,325 1,628 8,991 42,133
613004 613005 613006 613007 613009 613011 613013 613015 613016	BUSH-TELL INC. CIRCLE UTILITIES COPPER VALLEY TEL. COOP. INC. CORDOVA TELEPHONE COOPERATIVE, INC. GTE ALASKA INCORPORATED INTERIOR TELEPHONE COMPANY INC. KETCHIKAN PUBLIC UTILITIES MATANUSKA TELEPHONE ASSOC., INC. MUKLUK TEL. COMPANY, INC.	707 104 6,412 879 13,752 1,628 7,302 37,955 1,351	19 0 571 0 2,105 0 1,060 4,178	0 0 2,229 0 0 0 629 0	0 0 0 468 0 0	6,328 726 104 9,212 879 16,325 1,628 8,991 42,133 1,351
613004 613005 613006 613007 613009 613011 613013 613015 613016 613026	BUSH-TELL INC. CIRCLE UTILITIES COPPER VALLEY TEL. COOP. INC. CORDOVA TELEPHONE COOPERATIVE, INC. GTE ALASKA INCORPORATED INTERIOR TELEPHONE COMPANY INC. KETCHIKAN PUBLIC UTILITIES MATANUSKA TELEPHONE ASSOC., INC. MUKLUK TEL. COMPANY, INC. NORTH COUNTRY TELEPHONE COMPANY	707 104 6,412 879 13,752 1,628 7,302 37,955 1,351	19 0 571 0 2,105 0 1,060 4,178 0	0 0 2,229 0 0 0 629 0	0 0 0 468 0 0 0	6,328 726 104 9,212 879 16,325 1,628 8,991 42,133 1,351
613004 613005 613006 613007 613009 613011 613013 613015 613016 613026 613018	BUSH-TELL INC. CIRCLE UTILITIES COPPER VALLEY TEL. COOP. INC. CORDOVA TELEPHONE COOPERATIVE, INC. GTE ALASKA INCORPORATED INTERIOR TELEPHONE COMPANY INC. KETCHIKAN PUBLIC UTILITIES MATANUSKA TELEPHONE ASSOC., INC. MUKLUK TEL. COMPANY, INC. NORTH COUNTRY TELEPHONE COMPANY NUSHAGAK TELEPHONE COOPERATIVE, INC.	707 104 6,412 879 13,752 1,628 7,302 37,955 1,351 14	19 0 571 0 2,105 0 1,060 4,178 0 0	0 0 2,229 0 0 0 629 0 0	0 0 0 468 0 0 0	6,328 726 104 9,212 879 16,325 1,628 8,991 42,133 1,351 14 4,095
613004 613005 613006 613007 613009 613011 613013 613015 613016 613026 613018 613008	BUSH-TELL INC. CIRCLE UTILITIES COPPER VALLEY TEL. COOP. INC. CORDOVA TELEPHONE COOPERATIVE, INC. GTE ALASKA INCORPORATED INTERIOR TELEPHONE COMPANY INC. KETCHIKAN PUBLIC UTILITIES MATANUSKA TELEPHONE ASSOC., INC. MUKLUK TEL. COMPANY, INC. NORTH COUNTRY TELEPHONE COMPANY NUSHAGAK TELEPHONE COOPERATIVE, INC. PTI COMMUNICATIONS OF ALASKA, INC.	707 104 6,412 879 13,752 1,628 7,302 37,955 1,351 14 4,053 15,815	19 0 571 0 2,105 0 1,060 4,178 0 0 42 750	0 0 2,229 0 0 0 629 0 0 0	0 0 0 468 0 0 0	6,328 726 104 9,212 879 16,325 1,628 8,991 42,133 1,351 14 4,095 16,565
613004 613005 613006 613007 613009 613011 613013 613015 613016 613026 613018 613008 613028	BUSH-TELL INC. CIRCLE UTILITIES COPPER VALLEY TEL. COOP. INC. CORDOVA TELEPHONE COOPERATIVE, INC. GTE ALASKA INCORPORATED INTERIOR TELEPHONE COMPANY INC. KETCHIKAN PUBLIC UTILITIES MATANUSKA TELEPHONE ASSOC., INC. MUKLUK TEL. COMPANY, INC. NORTH COUNTRY TELEPHONE COMPANY NUSHAGAK TELEPHONE COOPERATIVE, INC. PTI COMMUNICATIONS OF ALASKA, INC. SUMMIT TEL & TEL CO OF ALASKA	707 104 6,412 879 13,752 1,628 7,302 37,955 1,351 14 4,053 15,815	19 0 571 0 2,105 0 1,060 4,178 0 0 42 750	0 0 2,229 0 0 0 629 0 0 0 0	0 0 0 468 0 0 0 0	6,328 726 104 9,212 879 16,325 1,628 8,991 42,133 1,351 14 4,095 16,565 56
613004 613005 613006 613007 613009 613011 613013 613015 613016 613026 613018 613008 613028 613010	BUSH-TELL INC. CIRCLE UTILITIES COPPER VALLEY TEL. COOP. INC. CORDOVA TELEPHONE COOPERATIVE, INC. GTE ALASKA INCORPORATED INTERIOR TELEPHONE COMPANY INC. KETCHIKAN PUBLIC UTILITIES MATANUSKA TELEPHONE ASSOC., INC. MUKLUK TEL. COMPANY, INC. NORTH COUNTRY TELEPHONE COMPANY NUSHAGAK TELEPHONE COOPERATIVE, INC. PTI COMMUNICATIONS OF ALASKA, INC. SUMMIT TEL & TEL CO OF ALASKA TEL UTIL NORTHLAND (GLACIER STATE TELEPHONE CO)	707 104 6,412 879 13,752 1,628 7,302 37,955 1,351 4,053 15,815 56 17,980	19 0 571 0 2,105 0 1,060 4,178 0 0 42 750 0 660	0 0 2,229 0 0 0 629 0 0 0 0	0 0 0 468 0 0 0 0 0	6,328 726 104 9,212 879 16,325 1,628 8,991 42,133 1,351 14 4,095 16,565 56
613004 613005 613006 613007 613009 613011 613013 613015 613016 613026 613018 613008 613028 613010 613012	BUSH-TELL INC. CIRCLE UTILITIES COPPER VALLEY TEL. COOP. INC. CORDOVA TELEPHONE COOPERATIVE, INC. GTE ALASKA INCORPORATED INTERIOR TELEPHONE COMPANY INC. KETCHIKAN PUBLIC UTILITIES MATANUSKA TELEPHONE ASSOC., INC. MUKLUK TEL. COMPANY, INC. NORTH COUNTRY TELEPHONE COMPANY NUSHAGAK TELEPHONE COOPERATIVE, INC. PTI COMMUNICATIONS OF ALASKA, INC. SUMMIT TEL & TEL CO OF ALASKA TEL UTIL NORTHLAND (GLACIER STATE TELEPHONE CO) TEL UTIL OF AK (JUNEAU & DOUGLAS TELEPHONE CO)	707 104 6,412 879 13,752 1,628 7,302 37,955 1,351 4,053 15,815 56 17,980 1,566	19 0 571 0 2,105 0 1,060 4,178 0 0 42 750 0 660 30	0 0 2,229 0 0 0 629 0 0 0 0 0	0 0 0 468 0 0 0 0 0	6,328 726 104 9,212 879 16,325 1,628 8,991 42,133 1,351 14 4,095 16,565 56 18,640 1,596
613004 613005 613006 613007 613009 613011 613013 613015 613016 613026 613018 613008 613028 613010 613012 613020	BUSH-TELL INC. CIRCLE UTILITIES COPPER VALLEY TEL. COOP. INC. CORDOVA TELEPHONE COOPERATIVE, INC. GTE ALASKA INCORPORATED INTERIOR TELEPHONE COMPANY INC. KETCHIKAN PUBLIC UTILITIES MATANUSKA TELEPHONE ASSOC., INC. MUKLUK TEL. COMPANY, INC. NORTH COUNTRY TELEPHONE COMPANY NUSHAGAK TELEPHONE COOPERATIVE, INC. PTI COMMUNICATIONS OF ALASKA, INC. SUMMIT TEL & TEL CO OF ALASKA TEL UTIL NORTHLAND (GLACIER STATE TELEPHONE CO) TEL UTIL OF AK (JUNEAU & DOUGLAS TELEPHONE CO) TEL UTIL OF NORTHLAND (SITKA TELEPHONE COMPANY)	707 104 6,412 879 13,752 1,628 7,302 37,955 1,351 4,053 15,815 56 17,980 1,566 1,825	19 0 571 0 2,105 0 1,060 4,178 0 0 42 750 0 660 30	0 0 2,229 0 0 0 629 0 0 0 0 0	0 0 0 468 0 0 0 0 0 0	6,328 726 104 9,212 879 16,325 1,628 8,991 42,133 1,351 14 4,095 16,565 56 18,640 1,596 1,855
613004 613005 613006 613007 613009 613011 613013 613015 613016 613026 613018 613008 613028 613010 613012 613020 613022	BUSH-TELL INC. CIRCLE UTILITIES COPPER VALLEY TEL. COOP. INC. CORDOVA TELEPHONE COOPERATIVE, INC. GTE ALASKA INCORPORATED INTERIOR TELEPHONE COMPANY INC. KETCHIKAN PUBLIC UTILITIES MATANUSKA TELEPHONE ASSOC., INC. MUKLUK TEL. COMPANY, INC. NORTH COUNTRY TELEPHONE COMPANY NUSHAGAK TELEPHONE COOPERATIVE, INC. PTI COMMUNICATIONS OF ALASKA, INC. SUMMIT TEL & TEL CO OF ALASKA TEL UTIL NORTHLAND (GLACIER STATE TELEPHONE CO) TEL UTIL OF AK (JUNEAU & DOUGLAS TELEPHONE CO) TEL UTIL OF NORTHLAND (SITKA TELEPHONE COMPANY) TELEPHONE UTILITIES OF ALASKA	707 104 6,412 879 13,752 1,628 7,302 37,955 1,351 4,053 15,815 56 17,980 1,566 1,825	19 0 571 0 2,105 0 1,060 4,178 0 0 42 750 0 660 30 30	0 0 2,229 0 0 0 629 0 0 0 0 0 0	0 0 0 468 0 0 0 0 0 0	6,328 726 104 9,212 879 16,325 1,628 8,991 42,133 1,351 14 4,095 16,565 56 18,640 1,596 1,855 14
613004 613005 613006 613007 613009 613011 613013 613015 613016 613026 613018 613008 613028 613010 613012 613020	BUSH-TELL INC. CIRCLE UTILITIES COPPER VALLEY TEL. COOP. INC. CORDOVA TELEPHONE COOPERATIVE, INC. GTE ALASKA INCORPORATED INTERIOR TELEPHONE COMPANY INC. KETCHIKAN PUBLIC UTILITIES MATANUSKA TELEPHONE ASSOC., INC. MUKLUK TEL. COMPANY, INC. NORTH COUNTRY TELEPHONE COMPANY NUSHAGAK TELEPHONE COOPERATIVE, INC. PTI COMMUNICATIONS OF ALASKA, INC. SUMMIT TEL & TEL CO OF ALASKA TEL UTIL NORTHLAND (GLACIER STATE TELEPHONE CO) TEL UTIL OF AK (JUNEAU & DOUGLAS TELEPHONE CO) TEL UTIL OF NORTHLAND (SITKA TELEPHONE COMPANY)	707 104 6,412 879 13,752 1,628 7,302 37,955 1,351 4,053 15,815 56 17,980 1,566 1,825	19 0 571 0 2,105 0 1,060 4,178 0 0 42 750 0 660 30	0 0 2,229 0 0 0 629 0 0 0 0 0	0 0 0 468 0 0 0 0 0 0	6,328 726 104 9,212 879 16,325 1,628 8,991 42,133 1,351 14 4,095 16,565 56 18,640 1,596 1,855
613004 613005 613006 613007 613009 613011 613013 613015 613016 613026 613018 613008 613028 613010 613012 613020 613022 613023	BUSH-TELL INC. CIRCLE UTILITIES COPPER VALLEY TEL. COOP. INC. CORDOVA TELEPHONE COOPERATIVE, INC. GTE ALASKA INCORPORATED INTERIOR TELEPHONE COMPANY INC. KETCHIKAN PUBLIC UTILITIES MATANUSKA TELEPHONE ASSOC., INC. MUKLUK TEL. COMPANY, INC. NORTH COUNTRY TELEPHONE COMPANY NUSHAGAK TELEPHONE COOPERATIVE, INC. PTI COMMUNICATIONS OF ALASKA, INC. SUMMIT TEL & TEL CO OF ALASKA TEL UTIL NORTHLAND (GLACIER STATE TELEPHONE CO) TEL UTIL OF AK (JUNEAU & DOUGLAS TELEPHONE CO) TEL UTIL OF NORTHLAND (SITKA TELEPHONE COMPANY) TELEPHONE UTILITIES OF ALASKA UNITED UTILITIES INC.	707 104 6,412 879 13,752 1,628 7,302 37,955 1,351 4,053 15,815 56 17,980 1,566 1,825 14 76,300	19 0 571 0 2,105 0 1,060 4,178 0 0 42 750 0 660 30 30 0 13,020	0 0 2,229 0 0 0 629 0 0 0 0 0 0	0 0 0 468 0 0 0 0 0 0 0	6,328 726 104 9,212 879 16,325 1,628 8,991 42,133 1,351 14 4,095 16,565 56 18,640 1,596 1,855 14
613004 613005 613006 613007 613009 613011 613013 613015 613016 613026 613018 613028 613010 613012 613020 613022 613023	BUSH-TELL INC. CIRCLE UTILITIES COPPER VALLEY TEL. COOP. INC. CORDOVA TELEPHONE COOPERATIVE, INC. GTE ALASKA INCORPORATED INTERIOR TELEPHONE COMPANY INC. KETCHIKAN PUBLIC UTILITIES MATANUSKA TELEPHONE ASSOC., INC. MUKLUK TEL. COMPANY, INC. NORTH COUNTRY TELEPHONE COMPANY NUSHAGAK TELEPHONE COOPERATIVE, INC. PTI COMMUNICATIONS OF ALASKA, INC. SUMMIT TEL & TEL CO OF ALASKA TEL UTIL NORTHLAND (GLACIER STATE TELEPHONE CO) TEL UTIL OF AK (JUNEAU & DOUGLAS TELEPHONE CO) TEL UTIL OF NORTHLAND (SITKA TELEPHONE COMPANY) TELEPHONE UTILITIES OF ALASKA UNITED UTILITIES INC. YUKON TELEPHONE COMPANY, INC.	707 104 6,412 879 13,752 1,628 7,302 37,955 1,351 4,053 15,815 56 17,980 1,566 1,825 14 76,300 899	19 0 571 0 2,105 0 1,060 4,178 0 0 42 750 0 660 30 30 0 13,020 151	0 0 2,229 0 0 0 629 0 0 0 0 0 0 0 25,656	0 0 0 468 0 0 0 0 0 0 0 0 0 0 0	6,328 726 104 9,212 879 16,325 1,628 8,991 42,133 1,351 14 4,095 16,565 56 18,640 1,596 1,855 14 114,976 1,050

STUDY	NAME	LIFFLINE	LINIZUD ¢	TICC	PICC \$	TOTAL ¢
AREA	NAME AMERICAN SAMOA TOTAL	26,893	20,820	TLS \$	0	TOTAL \$ 47,713
	AMERICAN SAMOA TOTAL	20,033	20,020	U	U	41,713
	ARIZONA					
452171	ARIZONA TEL. CO.	152	0	0	0	152
452175	CENTURY TELEPHONE OF SOUTHWEST, INCAZ	532	0	0	0	532
454426	CITIZENS UTILITIES CO. DBA CITIZENS-ARIZONA	63,181		160	1	64,812
452172	CITIZENS UTILITIES RURAL COMPANY INC.	175,928		26,939	27	202,894
452302	CONTEL OF CALIFORNIA - ARIZONA	4,275	6,150	0	26	10,451
452176 452200	COPPER VALLEY TEL. FORT MOJAVE TELECOMMUNICATIONS, INC.	4,065 736		0	0	5,283 736
452200 452179	GILA RIVER TELECOMMUNICATIONS, INC.	4,439		0	0	4,439
454449	NAVAJO COMMUNICATIONS CO INC-AZ	24,284		692	46	25,382
452169	SAN CARLOS APACHE TELECOMM	8,114		0	0	16,574
452174	SOUTHWESTERN TEL. CO.	1,692	129	0	0	1,821
453334	TABLE TOP TELEPHONE COMPANY, INC.	2,163		0	0	2,163
455101	US WEST - AZ	1,326,806		41,658	32,568	1,495,987
452176	VALLEY TELEPHONE COOPERATIVE INC-AZ	2,187	257	0	0	2,444
	ARIZONA TOTALS	1,618,554	112,999	69,449	32,668	1,833,670
	ARKANSAS					
401691	ALLTEL ARKANSAS, INC.	15,563	1,656	0	0	17,219
401692	ARKANSAS TELEPHONE COMPANY	332	0	0	0	332
401697	CENTRAL ARKANSAS TEL. COOP INC.	203	0	0	0	203
401705	CENTURY TELEPHONE OF ARKANSAS, INC.	11,924	·	0	0	13,190
401711	CENTURY TELEPHONE OF MOUNTAIN HOME, INC.	7,971	961	0	0	8,932
401720	CENTURY TELEPHONE OF REDFIELD, INC.	291	64	0	0	355
401727	CENTURY TELEPHONE OF SOUTH ARKANSAS, INC.	305	0	0	0	305
401698 401790	CLEVELAND CTY TEL. CO. CONTEL KS DBA GTE SYSTEMS OF ARKANSAS	72 8,228		0	0 37	72 8,988
401790	CONTEL RS DBA GTE STSTEMS OF ARKANSAS  CONTEL OF AR, INC. DBA GTE ARKANSAS	29,118		0	95	30,531
401699	DECATUR TELEPHONE CO INC- ARKANSAS	15		0	0	15
401722	E. RITTER TELEPHONE COMPANY	11,241		0	0	11,253
402080	GTE SOUTHWEST INC ARKANSAS	83,428	3,029	0	315	86,772
401709	MADISON COUNTY TEL. CO. INC.	150	30	0	0	180
401718	PRAIRIE GROVE TELEPHONE COMPANY	140	0	0	0	140
401724	SOUTHWEST ARKANSAS TEL. COOP. INC.	953	0	0	0	953
405211	SOUTHWESTERN BELL-ARKANSAS	406,004	91,966	2,315	7,149	507,434
401726	TRI-COUNTY TEL. CO. INCAR	6,762		0	0	6,804
401733	YELCOT TEL. CO.,INC.	1,781	23	0	0	1,804
	ARKANSAS TOTALS	584,481	101,090	2,315	7,596	695,482
	CALIFORNIA					
542301	CALAVERAS TELEPHONE COMPANY	16,791	1,373	0	0	18,164
542311	CAL-ORE TEL CO (CALIFORNIA-OREGON TELEPHONE CO)	65,250		0	0	72,799
544342	CITIZENS TELECOMMUNICATIONS CO. OF TUOLUMNE	91,860		492	64	96,082
543402	CITIZENS TELECOMMUNICATIONS OF GOLDEN STATE	245,764	1	2,506	161	262,135
542308 542302	CITIZENS UTILITIES CO. OF CALIF. CONTEL OF CALIFORNIA - CALIFORNIA	1,108,120 5,093,468		25,840 0	577 15,328	1,134,537 5,779,815
542313	DUCOR TELEPHONE COMPANY	30,394		0	13,320	32,591
542315	EVANS TELEPHONE COMPANY	190,960		0	0	213,280
542318	FORESTHILL TELEPHONE COMPANY	12,870		0	0	13,769
542319	GTE CALIFORNIA - CA	42,215,072		0	107,164	48,025,122
542344	GTE WEST COAST - CALIFORNIA	167,537		0	199	176,974
542321	HAPPY VALLEY TELEPHONE COMPANY	65,361	·	0	0	67,111
542322	HORNITOS TELEPHONE COMPANY	7,028	125	0	0	7,153
542324	KERMAN TELEPHONE COMPANY	179,115		0	0	193,002
545170	PACIFIC BELL	195,320,960		2,237,449		215,891,160
542346	PINNACLES TELEPHONE COMPANY	1,190		0	0	1,310
542334	ROSEVILLE TELEPHONE COMPANY	738,886	103,280	2,154	0	844,320

STUDY						
AREA	NAME	LIFELINE \$	LINKUP \$	TLS \$	PICC \$	TOTAL \$
542338	SIERRA TELEPHONE COMPANY, INC.	334,893	29,152	0	0	364,045
	THE PONDEROSA TELEPHONE COMPANY	80,731		0	0	87,506
	THE SISKIYOU TELEPHONE CO.	90,067	4,049	0		
542343	THE VOLCANO TELEPHONE COMPANY	83,232		0	O	89,531
	WINTERHAVEN TELEPHONE COMPANY	41,881	-,	0	_	
	CALIFORNIA TOTALS	246,181,430	24,003,254	2,268,441	1,056,418	273,509,543
	COLORADO					
	BIG SANDY TELECOM, INC.	1,085		0		, , , , , , , , , , , , , , , , , , ,
	BIJOU TEL COOPERATIVE ASSOC. INC	1,022		0	_	1,022
	BLANCA TELEPHONE CO.	1,974		0		, , , , , , , , , , , , , , , , , , ,
	CENTURY TELEPHONE OF COLORADO, INC.	3,859		0	_	· · · · · · · · · · · · · · · · · · ·
	CENTURYTEL OF EAGLE	155,319		0	_	, , , , , , , , , , , , , , , , , , ,
462204	COLUMBINE ACQ CORP DBA COLUMBINE TELECOM CO	2,429	0	0	0	2,429
462184	DELTA COUNTY TELE-COMM INC.	10,806		0		11,046
462186	EASTERN SLOPE RURAL TEL ASSN INC	4,865	170	0	0	5,035
462187	EL PASO COUNTY MUTUAL TEL CO	4,284	132	0	0	4,416
462188	FARMERS TEL CO, INC COLORADO	499	60	0	0	559
	HAXTUN TELEPHONE COMPANY	2,289		0	0	2,289
462193	NUCLA-NATURITA TEL. CO.	1,344		0	0	
462194	NUNN TEL. COMPANY	231	0	0	О	
	PEETZ COOP. TEL. CO.	168		0		
	PHILLIPS COUNTY TEL. CO.	844		0	_	
	PINE DRIVE TEL. CO.	315		0	-	
	PLAINS COOPERATIVE TEL. ASSOC. INC.	2,156		0	_	
	ROGGEN TELEPHONE COOPERATIVE CO.	84		0		
	STRASBURG TEL. CO.	889	-	0	_	-
	SUNFLOWER TELEPHONE CO.,INC CO	182		0	_	
	THE RYE TELEPHONE CO. INC.	1,495		0	_	
	US WEST - CO				_	
	WIGGINS TEL. ASSOC.	1,818,964 308		37,514 0		1,902,606 308
402209	WIGGINS TEL. ASSOC.	300	0	U	0	300
	COLORADO TOTALS	2,015,411	22,506	37,514	24,531	2,099,962
	CONNECTICUT					
135200	SOUTHERN NEW ENGLAND TEL.	4,287,490	166,257	22,820	23,963	4,500,530
132454	THE WOODBURY TEL. CO.	10,651	40	0	0	10,691
	CONNECTICUT TOTALS	4,298,141	166,297	22,820	23,963	4,511,221
	DELAWARE					
565010	BELL ATLANTIC - DE	38,185	1,116	0	0	39,301
	DELAWARE TOTALS	38,185	1,116	0	0	39,301
	DISTRICT OF COLUMBIA					
575020	BELL ATLANTIC - DC	876,337	430	0	0	876,767
	DISTRICT OF COLUMBIA TOTALS	876,337	430	0	0	876,767
	FLORIDA					
	ALLTEL FLORIDA, INC.	50,860		5,781		· · · · · · · · · · · · · · · · · · ·
	BELLSOUTH TELECOM - FL	8,744,264	97,591	8,639	96,818	8,947,312
	FRONTIER COMM. OF THE SOUTH-FL	3,387	0	0	52	3,439
	GTC dba GT COM/FLORALA TEL CO - FL	1,415	0	0	0	1,415
210329	GTC dba GT COM/GULFTEL. COFL	23,281		0	0	25,921
210339	GTC dba GT COM/ST. JOSEPH TEL. AND TEL. CO.	28,341		0	0	31,108
	GTE FLORIDA,INC.	1,594,444		0	11,497	1,675,084
	NORTHEAST FLORIDA TEL. CO., INC.	12,873		2,161		
	QUINCY TEL. COFL DIV.	6,947				7,223

STUDY AREA	NAME	LIFELINE \$	LINKUP \$	TLS \$	PICC \$	TOTAL \$
210341	SPRINT/UNITED TEL. CO. OF FLORIDA	446,313		0	0	451,700
	FLORIDA TOTALS	10,912,125	188,296	16,581	108,367	11,225,369
		,,,,,,,,,		,		,,,
222027	GEORGIA	122,148	2.004	10	0	105 140
223037 220357	ALLTEL GEORGIA COMMUNICATIONS CORP. ALLTEL GEORGIA, INC.	26,034	,	10 0	0	125,149 26,630
225192	BELLSOUTH TELECOM - GA	5,969,784		7,911	-	6,226,408
220346	BLUE RIDGE TEL. CO.	2,717	,	0	· ·	2,717
220347	BRANTLEY TEL. CO., INC.	6,244		0	0	6,516
220348	BULLOCH CNTY. RURAL TEL. COOP., INC.	421	0	0	0	421
220351	CAMDEN TEL. & TEL. CO., INCGA	2,574	203	0	0	2,777
220355	CITIZENS TEL. CO., INCGA	1,187		0	0	1,787
220356	COASTAL UTILITIES, INC.	10,878		2,214	0	13,768
220362	FRONTIER COMM. OF FAIRMOUNT, INC.	1,489		0	11	1,500
220387	FRONTIER COMM. OF GEORGIA, INC.	2,197		0		2,197
223036	GEORGIA ALLTEL TELECOM	51,074		0	0 0	51,620
220364 220365	GEORGIA TEL. CORP. GLENWOOD TEL. CO.	1,951 339	0 36	0	-	1,951 375
220368	HART TEL. CO.	2,112		0	0	2,316
220300	NELSON-BALL GROUND TEL. CO.	730		0	0	730
220377	PINELAND TEL. COOP.	2,505		0	-	3,767
220378	PLANTERS RURAL TEL. COOP., INC.	30		0	0	857
220380	PROGRESSIVE RURAL TEL. COOP., INC.	0	72	0	0	72
220338	QUINCY TEL. COGA DIV.	256		0	0	344
220382	RINGGOLD TEL. CO.	2,325	184	459	0	2,968
220386	STANDARD TEL. CO.	1,104		0	0	1,104
220392	WAVERLY HALL TEL. CO., INC.	325	69	0	0	394
	GEORGIA TOTALS	6,208,424	167,716	10,594	89,634	6,476,368
	GUAM					
663800	GUAM TELEPHONE AUTHORITY	68,177	12,304	0	0	80,481
	GUAM TOTALS	68,177	12,304	0	0	80,481
	HAWAII					
623100	GTE HAWAIIAN TEL. CO. INC.	797,072	229,187	3,520	5,033	1,034,812
	HAWAII TOTALS	797,072	229,187	3,520	5,033	1,034,812
	IDAHO					
472213	ALBION TEL. CO. INC. dba ATC COMMUNICATIONS	13,862	0	0	0	13,862
472215	CAMBRIDGE TEL. CO.,INCID	2,072		105	0	2,207
472225	CENTURY TELEPHONE OF IDAHO	9,083		0	0	9,112
472223	CENTURYTEL OF THE GEM STATE - ID	2,562		0	0	2,590
474427	CITIZENS TELECOMMUNICATIONS COMPANY OF IDAHO	51,614		692	17	53,143
472295 472215	COLUMBINE dba TETON COUNCIL TELEPHONE	3,906		0	0	3,906
472213	CUSTER TEL. COOPERATIVE INC.	3,836 2,842		114 0	0 0	4,016 2,842
472232	DIRECT COMMUNICATIONS ROCKLAND	812	0	0	0	812
472221	FARMERS MUTUAL TEL CO LTD ID	8,099	-	0	0	8,339
472220	FILER MUTUAL TELEPHONE COMPANY - ID	4,858		0	0	4,883
472222	FREMONT TELECOM CO.	19,310		0	0	19,420
472416	GTE NORTHWEST INC IDAHO	216,249		0	731	220,602
472423	INLAND TELEPHONE COMPANY - ID	496		0	0	522
472227	MUD LAKE TEL. COOP. INC. ASSOC.	1,933		0	0	1,933
472230	POTLATCH TELEPHONE COMPANY INC.	3,035		0	0	3,035
472231	PROJECT MUTUAL TEL. COOP. ASSN.	25,151	0	2,695	0	27,846
472233	RURAL TELEPHONE COMPANY - ID	147	0	0	0	147
472295	SILVER STAR TEL. CO. INCID	637	0	0	0	637

STUDY			1 BUZUE A	TI 0 A	DIOC A	TOTAL #
AREA	NAME	LIFELINE \$	LINKUP \$	TLS \$	PICC \$	TOTAL \$
472234	TROY TELEPHONE COMPANY	1,019		0	-	1,019
475103	US WEST - ID	807,275		20,581	16,762	853,258
475162	US WEST - ID (PACIFIC NORTHWEST BELL - ID)	85,939	2,393	168	0	88,500
	IDAHO TOTALS	1,264,737	16,029	24,355	17,510	1,322,631
	ILLINOIS					
340976	ADAMS TEL. COOP.	2,053	11	0	0	2,064
340978	ALHAMBRA-GRANTFORK TEL. CO.	476	18	0	0	494
345070	AMERITECH - IL (ILLINOIS BELL TEL. CO.)	2,520,800	294,408	2,080	45,531	2,862,819
340983	CAMBRIDGE TEL. COIL	308	0	0	0	308
340984	CASS COUNTY TEL. CO.	1,728	0	0	0	1,728
341009	C-R TEL. CO.	403	0	0	0	403
340993	CROSSVILLE TEL. CO.	699	0	0	0	699
341003	EGYPTIAN TEL. COOP. ASSN.	787	0	0	0	787
341004	EL PASO TEL. CO.	220	0	0	0	220
340998	FRONTIER COMM. OF DEPUE, INC.	529	0	0	0	529
341038	FRONTIER COMM. OF ILLINOIS, INC.	609	0	0	10	619
341011	FRONTIER COMM. OF LAKESIDE, INC.	174	0	0	0	174
341061	FRONTIER COMM. OF MT. PULASKI, INC.	133	0	0	0	133
341067	FRONTIER COMM. OF ORION, INC.	234	0	0	0	234
341055	FRONTIER COMMMIDLAND, INC.	1,966	0	0	6	1,972
341073	FRONTIER COMMPRAIRIE, INC.	201	0	0	0	201
341079	FRONTIER COMMSCHUYLER, INC.	3,079	0	0	37	3,116
341057	GALLATIN RIVER COMMUNICATIONS L.L.C.	62,413	5,318	0	0	67,731
341016	GENESEO TEL. CO.	876	40	0	0	916
341017	GLASFORD TEL. CO.	459	0	0	0	459
341020	GRAFTON TEL. CO.	692	14	0	0	706
341023 341036	GRIDLEY TEL. CO. GTE NORTH - IL (CONTEL)	367	4 252	0	0 210	375
341036	GTE NORTH, INCIL	96,912 370,283	4,352 17,559	0		101,474 388,731
343035	GTE SOUTH, INCIL	19,327	654	0	56	20,037
341024	HAMILTON COUNTY TEL. COOP.	555	120	0	0	675
341024	HARRISONVILLE TEL. CO.	9,752	121	0	0	9,873
341029	HENRY COUNTY TEL. CO.	311	60	0	0	371
341032	HOME TEL. COST. JACOB	128	0	0	0	128
341037	ILLINOIS CONS. TEL. CO.	116,601	9,516	0	0	126,117
341043	LA HARPE TEL. CO.	1,156	7	0	0	1,163
341049	MADISON TEL. CO.	340	0	0	0	340
341050	MARSEILLES TEL. CO. OF MARS.	1,045	64	0	0	1,109
341047	MCDONOUGH TEL. COOP., INC.	4,896	127	0	0	5,023
341048	MCNABB TEL. CO.	181	0	5	0	186
341053	METAMORA TEL. CO.	840	40	0	0	880
341054	MID CENTURY TEL. COOP., INC.	1,125	158	0	0	1,283
341058	MONTROSE MUTUAL TEL. CO.	1,075	40	0	0	1,115
341060	MOULTRIE INDEPENDENT TEL. CO.	588	0	0	0	588
341062	NEW WINDSOR TEL. CO.	450		0	0	450
341065	ODIN TEL. EXCHANGE, INC.	1,944	33	0	0	1,977
341075	REYNOLDS TEL. CO.	10	12	0	0	22
341025	SHAWNEE TEL. CO.	3,294	18	0	0	3,312
341087	VIOLA HOME TEL. CO.	125	0	0	0	125
341088	WABASH TEL. COOP., INC.	6,403	180	0	0	6,583
	ILLINOIS TOTALS	3,236,547	332,878	2,085	46,739	3,618,249
	INDIANA					
325080	AMERITECH - IN (INDIANA BELL TEL. CO.)	1,021,384	111,463	2,208	23,379	1,158,434
320744	CAMDEN TEL. CO., INCIN	211	0	0	0	211
320747	CENTURY TELEPHONE OF CENTRAL INDIANA, INC.	67	0	0	0	67
320801	CENTURY TELEPHONE OF ODON, INC.	62	0	0	0	62
320753	CLAY CTY. RURAL TEL. COOP., INC.	845	0	0	0	845

STUDY						
AREA	NAME	LIFELINE \$	LINKUP \$	TLS \$	PICC \$	TOTAL \$
320776	COMM. CORP. OF INDIANA	551	0	0	-	551
320779	CONTEL OF INDIANA, INC. DBA GTE IN	34,934	1,161	0		36,181
323034	CONTEL OF SOUTH, INC. DBA GTE SYSTEMS OF IN	1,068	35	0	3	1,106
320759	DAVIESS-MARTIN CTY. RURAL TEL. CORP. d/b/a RTC COMMUN	277	0	0	_	277
320750	FRONTIER COMM. OF THORNTOWN, INC.	195	0	0	-	195
320828	FRONTIER COMM. OF THORNTOWN, INC.	345	0	0	_	345
320771	GEETINGSVILLE TEL. CO., INC.	50	7	0	0	57
320772 320775	GTE NORTH, INCIN	83,542	12,618	0	_	96,392
320775	HANCOCK RURAL TEL. CORP. d/b/a HANCOCK TELECOM HOME TEL. CO. OF PITTSBORO, INC.	475 277	12 0	24	0	511
320777	HOME TEL. CO., INC.	140	0	0	-	277 140
320778	LIGONIER TEL. CO.	563	0	0	0	563
320790	MONON TEL. CO., INC.	2,028	240	0	0	2,268
320797	NEW PARIS TEL., INC.	121	0	0	1	121
320800	NORTHWESTERN INDIANA TEL. CO., INC.	1,202	78	0	1	1,280
320807	PERRY-SPENCER RURAL TEL. COOP., INC.	879	98	68		1,230
320813	PULASKI-WHITE RURAL TEL. COOP., INC.	234	30	00	0	264
320815	ROCHESTER TEL. CO., INC.	4,231	323	501	0	5,055
320818	SMITHVILLE TEL. CO., INC.	5,523	1,163	0	0	6,686
320819	SOUTHEASTERN INDIANA RURAL TEL. COOP., INC.	992	70	0	0	1,062
320829	TIPTON TEL. CO., INC.	212	0	0	-	212
320832	UNITED TEL. CO. OF INDIANA, INC.	43,053	177	0	1	43,230
320834	WASH. CTY. RURAL TEL. COOP., INC.	1,037	50	0	0	1,087
320837	WEST POINT TEL. CO., INC.	78	0	0	0	78
320839	YEOMAN TEL. CO., INC.	207	11	0	0	218
320033	TEOMAN TEE. GO., ING.	207		U	U	210
	INDIANA TOTALS	1,204,783	127,536	2,801	23,700	1,358,820
	IOWA					
351346	ACE TEL. ASSNIA	574	9	0	0	583
351106	ALPINE COMMUNICATIONS, L.C.	647	68	0		715
351098	ARCADIA TEL. COOP.	455	0	0	0	455
351105	AYRSHIRE FMRS. MUT. TEL. CO.	220	30	50	0	300
351108	BARNES CITY COOP. TEL. CO.	60	0	0	0	60
351112	BREDA TEL. COOP.	756	0	0	0	756
351115	BUTLER-BREMER MUT. TEL. CO.	96	0	0	0	96
351118	CASCADE TEL. CO.	625	40	0	0	665
351126	CENTURY TEL. OF CHESTER, INC.	96	0	0	0	96
351115	CLARKSVILLE TEL. CO.	354	0	0	0	354
351134	COLO TEL. CO.	182	0	0	0	182
351790	CONTEL OF KS, INC., DBA GTE SYSTEMS OF IA	12,910	562	0	59	13,531
351137	COON VALLEY COOP. TEL. ASSN., INC.	389	0	0	0	389
351141	CORN BELT TEL. CO.	900	1,440	870	0	3,210
351146	CUMBERLAND TEL. CO.	177	0	0	0	177
351147	DANVILLE MUT. TEL. CO.	376	10	0		386
351149	DEFIANCE TEL. CO.	98	0	0	-	98
351153	DUNKERTON TEL. COOP., INC.	242	0	0	-	242
351156	EAST BUCHANAN TEL. COOP.	5	16	0	1	21
351162	FARMERS COOP. TEL. CODYSART	172	0	0	-	172
351168	FARMERS MUTUAL COOP TEL CO- HARLAN	217	0	0	-	217
351172	FARMERS MUTUAL TEL. CONORA SPRINGS	449	0	0	-	449
351174	FARMERS MUTUAL TEL. COSTANTON	425	425	0	-	850
351173	FARMERS MUTUAL TEL. COOPSHELLSBURG	382	0	0	_	382
351175	FARMERS TEL. COBATAVIA	137	4	0	-	141
351177	FARMERS TEL. CORICEVILLE	132	0	0		132
351127	FRONTIER COMM. OF IOWA, INC.	13,132	0	0		13,325
351888	GRAND RIVER MUT. TEL. CORPIA	2,829	95	0	_	2,924
351195	GRISWOLD COOP. TEL. CO.	464	0	0	-	464
351207	GTE MIDWEST - IA (CONTEL)	14,662	792	0		15,514
351186	GTE NORTH, INCIA	21,381	1,330	0	-	22,739
351199	HAWKEYE TEL. CO.	292	0	0	0	292

STUDY						
AREA	NAME	LIFELINE \$	LINKUP \$	TLS \$	PICC \$	TOTAL \$
351297	HEART OF IOWA COMM., INC.	4,422	330	845	0	5,597
351297	HEART OF IOWA TEL. CO.	1,398	165	230	0	1,793
351096	HEARTLAND TELECOMM CO. OF IOWA	1,732	68	0	0	1,800
351202	HOSPERS TEL. EXCHANGE, INC.	72	10	0	0	82
351203	HUBBARD COOP. TEL. ASSN.	25	0	0	0	25
351206	IAMO TEL. COIA	60	0	0	0	60
351212	JEFFERSON TEL. COIA	5,976	340	0	0	6,316
351214	KALONA COOP. TEL. CO.	532	32	0	0	564
351220	LA PORTE CITY TEL. CO.	15	25	0	0	40
351223	LAUREL TEL. CO., INC.	55	13	0	0	68
351229	LOST NATION-ELWOOD TEL. CO.	115	0	17	0	132
351424	MABEL COOP. TEL. COIA	580	0	0	0	580
351235	MANILLA TEL. CO.	5	0	0	0	5
351237	MARNE & ELK HORN TEL. CO.	902	0	0	0	902
351241	MECHANICSVILLE TEL. CO.	55	0	0	0	55
351251	MEDIAPOLIS TEL. CO.	60	0	0	0	60
351187	MID-IOWA TEL. CO.	101	64	0	0	165
351245	MINBURN TEL. CO.	318	8	0	0	326
351158	MINBURN TELECOMM (formerly FRONTIER COMMSCHUYLER)	186	0	0	0	186
351247	MODERN COOP. TEL. CO.	60	0	0	0	60
351252	MUTUAL TEL. CO.	723	0	0	0	723
351230	NORTHEAST IOWA TEL. CO.	297	0	0	0	297
351259	NORTHERN IOWA TEL. CO.	60	0	0	0	60
351260	NORTHWEST IOWA TEL. CO., INC.	232	38	0	0	270
351262	NORWAY RURAL TEL. CO.	60	0	0	0	60
351264	OLIN TEL. CO., INC.	82	5	0	0	87
351266	ORAN MUTUAL TEL. CO.	20	0	0	0	20
351271	PANORA COOP. TEL. ASSN., INC.	1,532	0	0	0	1,532
351271	PEOPLES TEL. COIA	10	8	0	0	1,332
351273	PRAIRIE TEL. CO., INC.	479	0	0	0	479
351280	RINGSTED TEL. CO.	479	0	0	0	47.9
351280	ROCKWELL COOP. TEL. ASSN.	166	0	0	0	166
351284	RUTHVEN TEL. EXCH. CO.	138	0	0	0	138
351285	SAC COUNTY MUTUAL TEL. CO.	1,144	0	0	0	1,144
351203	SCHALLER TEL. CO.	684	0	0	0	684
351291	SCRANTON TEL. CO.	1,126	90	0	0	1,216
351294	SHELL ROCK TEL. CO.	1,120	90	0	0	1,210
351295	SOUTH CENTRAL COMM. INC.	558	106	0	0	664
351298	SOUTH SLOPE COOP. TEL. CO.	222	0	-	0	
351296	STRATFORD MUTUAL TEL. CO.	60	0	0	0	222 60
		60	0	0	0	60
351304	SWISHER TEL. CO.	60	-	-	_	
351309	TERRIL TEL. COOP		0	0	0	60
351114	THE BURT TEL. CO.	607	48	0	0	655
351129	THE CITIZENS MUTUAL TEL. CO.	579	110	0	0	689
351310	TITONKA TEL. CO.	121	0	0	0	121
355141	US WEST - IA	277,227	14,773	13,294	8,540	313,834
351319	VAN BUREN TEL. CO., INC.	0	3	0	0	3
351320	VAN HORNE COOP. TEL. CO.	40	0	0	0	40
351324	VILLISCA FARMERS TEL. CO.	1,853	107	0	0	1,960
351328	WEBSTER-CALHOUN COOP. TEL. ASSN.	1,764	30	0	0	1,794
351329	WELLMAN COOP. TEL. ASSN.	294	0	0	0	294
351331	WEST IOWA TEL. CO.	1,694	125	644	0	2,463
351332	WEST LIBERTY TEL. CO.	862	180	0	0	1,042
351334	WESTERN IOWA TEL. ASSN.	726	19	31	0	776
351337	WINNEBAGO COOP. TEL. ASSNIA	462	8	0	0	470
	IOWA TOTALS	384,624	21,526	15,981	8,880	431,011
	KANSAS					
411746	BLUE VALLEY TELEPHONE COMPANY	133	0	0	0	133
411835	BLUESTEM TEL. CO.	237	24	0	0	261

STUDY						
AREA	NAME	LIFELINE \$	LINKUP \$	TLS \$	PICC \$	TOTAL \$
411756	COLUMBUS TELEPHONE COMPANY	2,486	0	0	0	2,486
411777	GOLDEN BELT TELEPHONE ASSN. INC.	1,151	0	0	0	1,151
411791	LA HARPE TELEPHONE COMPANY INC.	126	0	0	0	126
411801	MADISON TEL. CO. INC KS	448	60	0	0	508
411809	MUTUAL TELEPHONE COMPANY	36		0	0	36
411814	PEOPLES MUTUAL TEL. COKS	266		0	0	266
411817	PIONEER TELEPHONE ASSOCIATION INC.	10		0	0	10
411820	RAINBOW TEL COOPERATIVE ASSN INC.	408	8	0	0	416
411826	RURAL TEL. SERVICE CO.,INC.	1,419		0	0	1,419
411827	IS & T TEL. COOP. ASSN.	1,419	0	0	0	1,419
411831	SOUTH CENTRAL TEL. ASSN. INCKS	135	0	0	0	135
411833	SOUTHERN KANSAS TEL. CO.,INC.	1,541	0	0	0	1,541
415214	SOUTHERN KANSAS TEL. CO.,INC.	443,354	-	2,279	6,927	480,448
411835	SUNFLOWER TEL. CO.,INC.	476		0	0	476
411957	THE UTC OF MO DBA UTC OF SE. KS	1,891	19	0	0	1,910
411839	TRI-COUNTY TEL. ASSN. INCKS	366		0	0	366
411842	UNITED TELEPHONE CO OF KS	6,069	595	0	0	6,664
411317	UNITED TELEPHONE COMPANY OF EASTERN KANSAS	4,881	68	0	0	4,949
411845	WAMEGO TELEPHONE COMPANY INC.	77	0	0	0	77
	KANSAS TOTALS	465,671	28,662	2,279	6,927	503,539
	KENTUCKY					
260402	ALLTEL KENTUCKY, INC.	14,537	801	0	0	15,338
260396	BALLARD RURAL TEL. COOP. CORP., INC.	8,859		0	0	9,080
265182	BELLSOUTH TELECOM - KY	1,153,677		1,819	21,482	1,291,007
260398	BRANDENBURG TEL. CO., INC.	9,475		608	21,402	11,033
265061	CINCINNATI BELL-KY	73,843		1,941	0	81,871
260401	DUO COUNTY TEL. COOP., INC.	49,489		1,941		
		,	,	-	0	50,879
260406	FOOTHILLS RURAL TEL. COOP. CORP., INC.	40,598		1,808	0 0	42,776
260408	GEARHEART COMM. dba COALFIELDS (HAROLD TEL. CO.)	12,096		0	-	12,954
260410	GTE SOUTH - KY (CONTEL)	137,463		0	432	153,031
260407	GTE SOUTH, INCKY	311,543	-	0	995	341,743
260411	LESLIE COUNTY TEL. CO., INC.	35,754	2,512	0	0	38,266
260412	LEWISPORT TEL. CO., INC.	647	179	0	0	826
260413	LOGAN TEL. COOP., INC.	6,806		0	0	6,806
260414	MOUNTAIN RURAL TEL. COOP. CORP., INC.	41,972		0	0	42,620
260415	PEOPLES RURAL TEL. COOP. CORP.	53,386	-	0	0	57,334
260417	SALEM TEL. CO.	1,910		0	0	1,921
260418	SOUTH CENTRAL RURAL TEL. COOP. CORP., INC.	24,948		0	0	25,803
260419	THACKER/GRIGSBY TEL. CO., INC.	16,588	341	0	0	16,929
260421	WEST KY. RURAL TEL. COOP. CORP., INC.	9,856	167	0	0	10,023
	KENTUCKY TOTALS	2,003,447	177,708	6,176	22,909	2,210,240
	LOUISIANA					
275183	BELLSOUTH TELECOM - LA	633,724	22,331	1,985	22,518	680,558
270425	CAMERON TEL. COLA	594	0	0	0	594
270426	CAMPTI-PLEASANT HILL TEL. CO.	257	0	0	0	257
270440	CENTURY TEL. CO. OF EAST LA	463		0	0	463
270423	CENTURY TEL. OF CENTRAL LA, INC.	2,274	0	0	0	2,274
270427	CENTURY TEL. OF CHATHAM, INC.	53	-	0	0	53
270434	CENTURY TEL. OF EVANGELINE, INC.	6,019		0	0	6,187
270436	CENTURY TEL. OF NORTH LOUISIANA. INC.	388		0	0	416
270431	CENTURY TEL. OF NORTHWEST LA, INC.	798		0	0	798
270424	CENTURY TEL. OF SOUTHEAST LA, INC.	1,119		0	0	1,119
270424	CENTURY TEL. OF SOUTHWEST LA, INC.	670		0	0	720
270442	CENTURY TELEPHONE OF RINGGOLD, INC.	262		0	0	262
270439	DELCAMBRE TEL. CO.	1,859		0	0	2,834
270428	EAST ASCENSION TEL. CO.	764		0	0	2,034 764
270429	ELIZABETH TEL. CO., INC.	1,321	90	0	0	
Z1U43U	LLIZADE ITI IEL. CO., INC.	1,321	90	U	U	1,411

STUDY						
AREA	NAME	LIFELINE \$	LINKUP \$	TLS \$	PICC \$	TOTAL \$
270432	KAPLAN TEL. CO.	0	37	0	0	37
270433	LAFOURCHE TEL. CO.	502	180	0	0	682
270435	NORTHEAST LOUISIANA TEL. CO., INC.	121	0	0	0	121
270438	RESERVE TEL. CO.	5,376	2,349	0	0	7,725
	LOUISIANA TOTALS	656,564	26,208	1,985	22,518	707,275
	MAINE					
105111	BELL ATLANTIC -MAINE	4,751,950	546,857	0	56,742	5,355,549
100002	BRYANT POND TEL. CO.	3,873	160	0	0	4,033
	CHINA TEL. CO.	24,605	378	175	0	25,158
100005	COBBOSSEECONTEE TEL. CO.	3,731	232	0	0	3,963
100015	COMMUNITY SERVICE TEL. CO.	64,121	1,094	4,800	0	70,015
100010	HAMPDEN TEL. CO.	18,634	238	0	0	18,872
100011	HARTLAND & ST. ALBANS TEL. CO.	38,857	793	0	0	39,650
100007	ISLAND TEL. CO.	1,799	27	0	0	1,826
100003	LINCOLNVILLE TEL. CO.	4,425	0	0	0	4,425
100025	MAINE TELEPHONE	67,935	2,836	381	0	71,152
103315	MID MAINE TELECOM, INC.	51,471		2,346	0	56,617
	NORTHLAND TEL. CO. OF MAINE	211,238		. 0	0	221,206
	OXFORD COUNTY TEL. & TELE. CO.	46,526		0	0	47,127
	OXFORD TEL. CO.	27,485		0	0	28,241
	PINE TREE TEL. & TELE. CO.	18,387		0	0	18,387
	SACO RIVER TEL. & TELE. CO.	29,023		0	0	29,342
	SIDNEY TELEPHONE	7,408		0		7,800
	SOMERSET TEL. CO.	88,109		0	0	91,233
	STANDISH TEL. CO.	55,328		384	0	56,916
	TIDEWATER TELECOMMUNICATIONS	41,595		0	0	43,267
	UNION RIVER TEL. CO.	5,817		0		5,852
	UNITY TEL. CO., INC.	52,005		0	0	52,005
	WARREN TEL. CO.			0	0	8,554
	WEST PENOBSCOT TEL. & TEL. CO.	8,418 23,653		0	-	24,134
	MAINE TOTALS	5,646,393	574,103	8,086	56,742	6,285,324
	MARYLAND				_	
	ARMSTRONG TEL. CO. OF MD	60	16	0	0	76
185030	BELL ATLANTIC - MARYLAND	326,228	21,744	0	0	347,972
	MARYLAND TOTALS	326,288	21,760	0	0	348,048
	MASSACHUSETTS					
	BELL ATLANTIC - MA	14,081,459		0	121,091	14,388,617
110036	GRANBY TEL. & TELE. COMA	4,452	0	0	0	4,452
110037	RICHMOND TEL. CO.	840	0	0	0	840
	MASSACHUSETTS TOTALS	14,086,751	186,067	0	121,091	14,393,909
1	MICHIGAN					
	ACE TEL. CO. OF MI, INC.	15,739		0	0	16,114
	ALLENDALE TEL. CO.	2,190		0	0	2,190
	AMERITECH - MI (MICHIGAN BELL TEL. CO.)	8,925,434		8,415	115,779	9,443,756
	BARAGA TEL. CO.	15,379		155	0	15,556
	BARRY COUNTY TEL. CO.	4,581	14	0	0	4,595
	BLANCHARD TEL. ASSOC., INC.	1,428		0	0	1,436
	BLOOMINGDALE TEL. CO.	1,435	0	664	0	2,099
310683	CARR TEL. CO.	2,664	0	0	0	2,664
	CENTURY TEL. MIDWEST, INC.	27,253	120	0	0	27,373
310702	CENTURY TEL. OF MICHIGAN, INC.	73,200	297	0	0	73,497
	CENTURY TELEPHONE OF NORTHERN MICHIGAN, INC.	4,492	36	0	0	4,528
310689	CENTURYTEL OF UPPER MICHIGAN	24,791	80	0	0	24,871

STUDY AREA	NAME	LIFELINE \$	LINKUP \$	TLS \$	PICC \$	TOTAL \$
310685	CHATHAM TEL. COMI	6,355	24	0	0	6,379
310680	CHIPPEWA COUNTY TEL. CO.	1,734	0	0	-	1,734
310688	CLIMAX TEL. CO.	442	0	0		442
310672	COMM. CORP. OF MICHIGAN	1,858	0	0	0	1,858
313033	CONTEL OF SOUTH, INC. DBA GTE SYSTEMS OF MI (formerly ALL	41,673	692	0	-	42,404
310691	DEERFIELD FARMERS TEL. CO.	1,961	0	0		1,961
310692	DRENTHE TEL. CO.	72	0	0		72
310682	FRONTIER COMM. OF MICHIGAN, INC.	17,069	0	0	9	17,078
310695	GTE NORTH, INCMI	686,740	9,501	0	854	697,095
310713	HIAWATHA TEL. CO.	10,323	226	0	0	10,549
310677	ISLAND TEL. CO.	289	0	0	0	289
310703	KALEVA TEL. CO.	5,194	0	0	0	5,194
310708	LENNON TEL. CO.	1,465	0	0	0	1,465
310711	MIDWAY TEL. CO.	1,661	0	0	0	1,661
310717	ONTONAGON COUNTY TEL. CO.	15,351	35	0	0	15,386
310721	PIGEON TEL. CO.	3,488	0	0	0	3,488
310725	SAND CREEK TEL. CO.	1,358	0	0	0	1,358
310726	SHIAWASSEE TEL. CO.	6,693	0	0	0	6,693
310728	SPRINGPORT TEL. CO.	1,658	0	0	0	1,658
310732	UPPER PENINSULA TEL. CO.	13,175	306	0	0	13,481
310734	WALDRON TEL. CO.	2,873	77	0	0	2,950
310735	WESTPHALIA TEL. CO.	336	0	0	0	336
310737	WINN TEL. CO.	1,098	0	0	0	1,098
310738	WOLVERINE TEL. CO.	11,656	0	0	0	11,656
	MICHIGAN TOTALS	9,933,108	405,941	9,234	116,681	10,464,964
	MINNESOTA					
361346	ACE TEL. ASSNMN	11,483	0	0	0	11,483
361374	ARROWHEAD COMM. CORP.	389	0	0	0	389
361350	ARVIG TEL. CO.	20,018	0	0	0	20,018
361356	BENTON COOP. TEL. CO.	4,032	0	0	0	4,032
361357	BLACKDUCK TEL. CO.	3,353	0	0	0	3,353
361358	BLUE EARTH VALLEY TEL. CO.	11,661	0	0	0	11,661
361362	BRIDGEWATER TEL. CO.	8,849	10	0	0	8,859
361365	CALLAWAY TEL. CO.	928	0	0	0	928
361440	CANNON VALLEY TELECOM, INC.	1,865	0	0	0	1,865
361445	CENTURYTEL OF MN	47,298	38	0	0	47,336
361425	CHRISTENSEN dba MADELIA TELEPHONE COMPANY	5,393	40	0	0	5,433
361353	CITY OF BARNESVILLE TEL. CO.	2,929	0	0	0	2,929
361370	CLARA CITY TEL. EXCH. CO.	3,204	0	0	0	3,204
361372	CLEMENTS TEL. CO.	144	0	0		144
361373	CONSOLIDATED TEL. COMN	7,245	0	0	1	7,245
361140	CONTEL OF MN, INC., DBA GTE MN	119,284	1,408	0		120,946
361499	CROSSLAKE TELEPHONE COMPANY	751	0	0	1	751
361380	DELAVAN TEL. CO.	153	0	0		153
361381	DUNNELL TEL. CO., INC.	99	0	0	-	99
361383	EAGLE VALLEY TEL. CO.	1,379	48	0	_	1,427
361385	EAST OTTER TAIL TEL. CO.	25,008	390	0		25,398
361384	EASTON TEL. CO.	157	0	0	-	157
361386	ECKLES TEL. CO.	4,291	0	0	0	4,291
361387	EMILY COOP. TEL. CO.	2,162	0	0		2,162
361389	FARMERS MUTUAL TEL. COBELLINGHAM	2,051	0	0	1	2,051
361390	FEDERATED TEL. COOP.	5,247	0	0		5,247
361391	FELTON TEL. CO., INC.	996	0	0		996
361367	FRONTIER COMM. OF MINNESOTA, INC.	68,079	0	0		68,227
361395	GARDEN VALLEY TEL. CO.	52,580	0	0	-	52,580
361396	GARDONVILLE COOP. TEL. ASSN.	3,267	0	0	_	3,267
361399	GRANADA TEL. CO.	152	0	0		152
361186	GTE NORTH, INCMN	1,628	21	0		1,649
361401	HALSTAD TEL. CO.	2,685	0	0	0	2,685

STUDY						
AREA	NAME	LIFELINE \$	LINKUP \$	TLS \$	PICC \$	TOTAL \$
361403	HANCOCK TEL. COMN	1,329	0	0	0	1,329
	HARMONY TEL. CO.	1,931	0	0	0	1,931
361408	HOME TEL. COMN	2,084	0	0	0	2,084
361409	HUTCHINSON TELEPHONE COMPANY	12,619	0	0	0	12,619
361654	INTERSTATE TELECOMMUNICATIONS COOP., INCMN	4,317	5	0	0	4,322
361412	KASSON & MANTORVILLE TEL. CO.	3,441	0	0	0	3,441
361414	LAKEDALE TELEPHONE COMPANY	7,662	21	0	0	7,683
361419	LISMORE COOPERATIVE TELEPHONE CO.	606		0	0	606
361422	LONSDALE TELEPHONE COMPANY	2,079	60	0	0	2,139
	LORETEL SYSTEMS, INC.	22,167	0	0	0	22,167
	LOWRY TELEPHONE COMPANY	1,689		0	0	1,689
	MABEL COOPERATIVE TELEPHONE CO MN	1,352	0	0	0	1,352
361426	MANCHESTER-HARTLAND TELEPHONE CO.	439	0	0	0	439
	MANKATO CITIZENS TELEPHONE CO.	37,280		0	0	37,544
	MELROSE TELEPHONE COMPANY	20,833		0	0	20,833
	MID STATE TELEPHONE COMPANY	12,712	73	0	0	12,785
	MID-COMMUNICATIONS, INC.	11,142	0	0	0	11,142
	MIDSTATE TEL dba K M P TELEPHONE COMPANY	2,695		0	0	2,695
	MIDWEST TEL. CO.	7,178		0	0	7,178
361437	MINNESOTA LAKE TELEPHONE COMPANY	1,509	0	0	0	1,509
	MINNESOTA VALLEY TEL. CO. INC.	1,202	0	0	0	1,202
361442	NEW ULM TELECOM, INC.	11,446	0	0	0	11,446
361500	NORTHERN TELEPHONE COMPANY OF MN	167	0	0	0	167
361448	OSAKIS TELEPHONE COMPANY	5,801	22	0	0	5,823
361450	PARK REGION MUTUAL TEL. CO.	3,315	0	0	0	3,315
361451	PAUL BUNYAN RURAL TEL. COOP.	10,574		0	0	10,583
361453	PEOPLES TELEPHONE COMPANY - MN	3,612	0	0	0	3,612
361454	PINE ISLAND TELEPHONE COMPANY	1,521	9	0	0	1,530
361472	REDWOOD COUNTY TEL. CO.	4,113	0	0	0	4,113
361474	ROTHSAY TELEPHONE COMPANY INC.	329	0	0	0	329
361475	RUNESTONE TEL. ASSN.	5,539	0	0	0	5,539
361476	SACRED HEART TEL. CO.	973	0	0	0	973
361479	SCOTT RICE TEL. CO.	5,255	0	0	0	5,255
361482	SHERBURNE COUNTY RURAL TEL. CO.	6,400	0	0	0	6,400
361483	SLEEPY EYE TEL. CO.	4,259	0	0	0	4,259
361485	SPRING GROVE COOP TEL CO	3,628	0	0	0	3,628
361487	STARBUCK TEL. CO.	5,266	0	0	0	5,266
361491	TWIN VALLEY-ULEN TEL CO INC.	9,310	0	0	0	9,310
361456	UNITED TELEPHONE CO OF MINN	84,773	136	0	0	84,909
361494	UPSALA COOPERATIVE TELEPHONE ASSN.	1,192	0	0	0	1,192
365142	US WEST - MN	2,660,042	3,516	10,887	5,462	2,679,907
361495	VALLEY TEL. COMN	3,513	0	0	0	3,513
361501	WEST CENTRAL TELEPHONE ASSN.	10,255	0	0	0	10,255
361502	WESTERN TELEPHONE COMPANY	4,283	0	0	0	4,283
361505	WIKSTROM TELEPHONE COMPANY INC.	25,233	0	0	0	25,233
361348	WILDERNESS VALLEY TEL. CO.	132	0	0	0	132
361337	WINNEBAGO COOP. TEL. ASSNMN	611	8	0	0	619
361507	WINSTED TELEPHONE COMPANY	802	0	0	0	802
361508	WINTHROP TEL. CO.	695	0	0	0	695
361510	WOODSTOCK TELEPHONE COMPANY	3,152		0	0	3,152
361515	ZUMBROTA TELEPHONE COMPANY	3,609	0	0	0	3,609
	MINNESOTA TOTALS	3,454,826	6,078	10,887	5,864	3,477,655
	MISSISSIPPI					
280453	ALLTEL MISSISSIPPI, INC.	2,417	740	283	0	3,440
	BAY SPRINGS TEL. CO., INC.	801	0	0	0	801
285184	BELLSOUTH TELECOM - MS	1,101,669	23,639	1,720	19,577	1,146,605
	BRUCE TEL. COMS	269		0	0	329
	CALHOUN CITY TEL. CO., INC.	206		0	0	221
280458	CENTURY TEL. OF NORTH MISSISSIPPI, INC.	1,683	88	0	0	1,771

STUDY						
AREA	NAME	LIFELINE \$	LINKUP \$	TLS \$	PICC \$	TOTAL \$
280452	DELTA TEL. CO., INC.	325		0	_	355
280454	FRANKLIN TEL. CO., INCMS	3,416		0	-	3,461
280460	FRONTIER COMM. OF MISSISSIPPI, INC.	3,727	0	0	_	3,727
280456	GEORGETOWN TELE. CO., INC.	167	0	0	_	167
280467	SMITHVILLE TEL. CO.	20	30	0	_	50
283301	SOUTHEAST MISSISSIPPI TEL. CO.	142	0	0	0	142
	MISSISSIPPI TOTALS	1,114,842	24,647	2,003	19,577	1,161,069
	MISSOURI					
421885	ALLTEL MISSOURI INC.	4,059	214	0	0	4,273
420463	BPS TELEPHONE CO.	5,076	185	0	0	5,261
421865	CITIZENS TELEPHONE CO - MISSOURI	207	26	34	0	267
421922	CONTEL OF MO, INC. DBA GTE MISSOURI	36,078	829	0	61	36,968
421846	CONTEL SYSTEMS MO DBA GTE SYSTEMS OF MO	16,826	320	0	28	17,174
421882	FIDELITY TELEPHONE COMPANY	1,740	391	0	0	2,131
421886	GOODMAN TEL. CO.	150	0	0	0	150
421888	GRAND RIVER MUTUAL TEL CORP - MO	467	21	0	0	488
421186	GTE NORTH INC MISSOURI	14,206	297	1	8	14,512
421789	KS STATE TEL. DBA GTE OF EASTERN MISSOURI	318	0	0	0	318
421917	MID-MISSOURI TELEPHONE CO.	10	0	0	0	10
421931	MODERN TELECOM. CO.	265	20	0	0	285
421928	NEW LONDON TEL. CO.	113	45	0	0	158
421931	NORTHEAST MISSOURI RURAL TEL. CO.	118	0	0	0	118
421866	OZARK TELEPHONE COMPANY	510	0	0	0	510
421936	PEACE VALLEY TELEPHONE CO.	253	12	0	0	265
421945	SENECA TEL. CO.	10	0	0	0	10
425213	SOUTHWESTERN BELL-MISSOURI	654,329	15,476	4,275	9,469	683,549
421949	STEELVILLE TEL. EXCH. INC.	114	0	0	0	114
421957	UNITED TELEPHONE CO. OF MISSOURI	5,776	804	0	0	6,580
	MISSOURI TOTALS	740,625	18,640	4,310	9,566	773,141
	MONTANA					
482255	3-RIVERS TEL. COOPERATIVE INC.	24,095	, ,	7,155		32,929
482235	BLACKFOOT TEL. COOPERATIVE INC.	10,374		265	0	10,833
483310	CENTRAL MONTANA COMMUNICATIONS, INC.	11,158		0	_	11,776
482249	CENTURYTEL OF MONTANA	76,507		0	_	81,309
484322	CITIZENS TELECOMMUNICATIONS CO. OF MONTANA	21,781	416	60		22,258
483308	CLARK FORK TELECOMMUNICATIONS, INC.	12,950		357	0	14,262
482241	HOT SPRINGS TEL. CO.	2,408		0	-	2,444
482242	INTERBEL TEL. COOPERATIVE INC.	1,218	0	0		1,218
482244	LINCOLN TEL. CO. INC.	1,029		0		1,029
482246	MID-RIVERS TEL. COOPERATIVE INC.	15,757		2	0	15,759
482247	NEMONT TELEPHONE COOP MONTANA	28,666		875		31,062
482250	PROJECT TEL. CO.	5,616		155		6,005
482251	RANGE TEL. COOP INCMT	4,295		0	0	4,995
482252	RONAN TEL. CO.	9,233		0	_	9,857
482254	SOUTHERN MONTANA TEL. CO.	252		0	0	252
482257 485104	TRIANGLE TEL. COOPERATIVE ASSN. INC. US WEST - MONTANA	10,843 564,620		9,274	0 5,367	11,905 587,239
100104		800.802	20,819			
	MONTANA TOTALS	800,802	∠0,819	18,143	5,368	845,132
074500	NEBRASKA	070 055	0.40=			070 761
371568	ALLTEL (ALIANT)	256,699	<i>'</i>	6,351	1,345	273,590
371516	ARAPAHOE TELEPHONE COMPANY	3,135		0	0	3,202
371517	ARLINGTON TELEPHONE COMPANY	365		0	0	365
372455	BENKELMAN TELEPHONE COMPANY INC.	1,393		0	0	1,393
371524	BLAIR TELEPHONE COMPANY	5,191	14	0	0	5,205
371526	CAMBRIDGE TELEPHONE COMPANY - NE	1,990	0	0	0	1,990

STUDY AREA	NAME	LIFELINE \$	LINKUP \$	TLS \$	PICC \$	TOTAL \$
			· ·			
371531	CLARKS TELEPHONE COMPANY	620	-	0	-	620
371530 371532	CONSOLIDATED TELCO, INC. CONSOLIDATED TELEPHONE COMPANY- NE	933	0 20	0	0 0	933
371534	ICOZAD TELEPHONE COMPANY	2,308		0	0	2,328
371534 371536	CURTIS TELEPHONE COMPANY	3,708 1,670		0	0	3,729
371536		1,670	0	0	0	1,690 44
371537 371540	DALTON TEL. CO.,INC. DILLER TELEPHONE COMPANY	725	0	0	0	725
371540 371542	LEASTERN NEBRASKA TELEPHONE COMPANY	3,416	-	0	0	3,458
371542	ELSIE COMMUNICATIONS	3,410	0	0	0	
371516	EUSTIS TELEPHONE EXCHANGE INC.	132	0	0	0	60 132
371545	GLENWOOD TELEPHONE MEMBERSHIP CORP.	2,050	-	0	0	2,059
371577	GREAT PLAINS COMMUNICATIONS, INC.	51,488		0	0	51,838
371377	GTE NORTH INC NEBRASKA	44,593		0	88	45,733
371155	HAMILTON TELEPHONE COMPANY	5,301	36	0	0	5,337
371556	HARTINGTON TEL. CO.	652		0	0	652
371557	HARTMAN TELEPHONE EXCHANGES INC.	152	0	0	0	152
371558	HEMINGFORD COOP. TELEPHONE COMPANY	660	0	0	0	660
371559	HENDERSON CO-OP TELEPHONE COMPANY	461	0	0	0	461
371561	HERSHEY COOPERATIVE TELEPHONE CO	316	18	0	0	334
371561	HOME TEL. CO. OF NE	619	0	0	0	619
371563	HOOPER TELEPHONE COMPANY	1,052	0	0	0	1,052
371565	K & M TELEPHONE COMPANY INC.	795	0	0	0	795
371567	KEYSTONE-ARTHUR TELEPHONE COMPANY	182	0	0	0	182
371576	NEBCOM INC.	3,987	0	0	0	3,987
371576	NEBRASKA CENTRAL TELEPHONE COMPANY	11,017		0	0	11,105
371574	INORTHEAST NEBRASKA TELEPHONE COMPANY	7,246		0	0	7,261
371581	PIERCE TELEPHONE COMPANY	1,039	0	0	0	1,039
371582	PLAINVIEW TELEPHONE COMPANY INC.	1,565	-	0	0	1,565
371586	ROCK COUNTY TEL. CO.	883		0	0	883
371591	SOUTHEAST NEBRASKA TEL. CO.	8,759	350	300	0	9,409
371592	STANTON TELECOM	967	0	0	0	967
371525	THREE RIVER TELCO	2,378	-	0	0	2,378
371595	UNITED TELEPHONE CO. OF THE WEST-NE	15,154		0	0	16,347
375143	US WEST - NE	340,883	4,803	8,532	7,237	361,455
371597	WAUNETA TEL. CO.	868	19	0,002	0	887
07 1007	Whome in the cost		10	Ü	Ü	007
	NEBRASKA TOTALS	785,456	17,312	15,183	8,670	826,621
	NEVADA					
552348	CENTRAL TELEPHONE COMPANY - NEVADA	216,023	0	0	0	216,023
552349	CHURCHILL CO. TEL. & TEL. SYSTEM	9,472		80		10,131
554431	CITIZENS TELECOM OF NEVADA - NORTH	6,519		174	0	7,009
554432	CITIZENS TELECOM OF NEVADA - SOUTH	1,696		0	0	1,711
552302	CONTEL OF CALIFORNIA - NEVADA	9,215		0	33	13,088
553304	HUMBOLDT TELEPHONE COMPANY	1,203		0	0	1,327
552351	LINCOLN COUNTY TELEPHONE SYSTEM INC.	2,612	153	0	0	2,765
552353	MOAPA VALLEY TELEPHONE COMPANY	2,120		0	0	2,404
555173	NEVADA BELL	498,280	50,134	2,308	3,683	554,405
552356	RIO VIRGIN TELEPHONE COMPANY	602	112	0	0	714
	NEVADA TOTALS	747,742	55,557	2,562	3,716	809,577
	NEW HAMPSHIRE					
125113	BELL ATLANTIC - NH	313,589	26,407	0	4,414	344,410
120039	GRANITE STATE TEL., INC.	1,570	-	0	0	1,570
120035	KEARSARGE TEL. CO.	1,105		0	0	1,160
123321	MCTA, INC.	6,992		0	0	7,184
120047	MERRIMACK COUNTY TEL. CO.	3,551	18	0	0	3,569
120049	UNION TEL. CO.	735	78	0	0	813
	NEW HAMPSHIDE TOTALS	207 540	26 750	•	4 44 4	250 700
<u> </u>	NEW HAMPSHIRE TOTALS	327,542	26,750	0	4,414	358,706

0 0 0 0 816 0 235 0 0 72 0 0 66,425 0 0	28,787 1,664 414,900 1,700 4,688 115,916 32,416 60,735 31,008 7,519 14,321 3,984 16,909 21,462 2,639,342 1,492
0 0 0 816 0 235 0 0 72 0 0 66,425 0	28,787 1,664 414,900 1,700 4,688 115,916 32,416 60,735 31,008 7,519 14,321 3,984 16,909 21,462 2,639,342 1,492 38,238
0 0 0 816 0 235 0 0 72 0 0 66,425 0	28,787 1,664 414,900 1,700 4,688 115,916 32,416 60,735 31,008 7,519 14,321 3,984 16,909 21,462 2,639,342 1,492 38,238
0 0 0 816 0 235 0 0 72 0 0 66,425 0	1,664 414,900 1,700 4,688 115,916 32,416 60,735 31,008 7,519 14,321 3,984 16,909 21,462 2,639,342 1,492 38,238
0 0 816 0 235 0 0 72 0 0 66,425 0	1,700 4,688 115,916 32,416 60,735 31,008 7,519 14,321 3,984 16,909 21,462 2,639,342 1,492 38,238
0 816 0 235 0 0 72 0 0 66,425 0 0	4,688 115,916 32,416 60,735 31,008 7,519 14,321 3,984 16,909 21,462 2,639,342 1,492 38,238
0 816 0 235 0 0 72 0 0 66,425 0 0	4,688 115,916 32,416 60,735 31,008 7,519 14,321 3,984 16,909 21,462 2,639,342 1,492 38,238
0 816 0 235 0 0 72 0 0 66,425 0 0	4,688 115,916 32,416 60,735 31,008 7,519 14,321 3,984 16,909 21,462 2,639,342 1,492 38,238
0 235 0 0 72 0 0 66,425 0 0	115,916 32,416 60,735 31,008 7,519 14,321 3,984 16,909 21,462 2,639,342 1,492 38,238
235 0 0 72 0 0 66,425 0 0	32,416 60,735 31,008 7,519 14,321 3,984 16,909 21,462 2,639,342 1,492 38,238
0 0 72 0 0 0 66,425 0 0	31,008 7,519 14,321 3,984 16,909 21,462 2,639,342 1,492 38,238
0 72 0 0 0 66,425 0 0	7,519 14,321 3,984 16,909 21,462 2,639,342 1,492 38,238
72 0 0 0 66,425 0 0	14,321 3,984 16,909 21,462 2,639,342 1,492 38,238
0 0 0 66,425 0 0	3,984 16,909 21,462 2,639,342 1,492 38,238
66,425 0 0 66,425 0 0	16,909 21,462 2,639,342 1,492 38,238
0 66,425 0 0 6 <b>7,548</b>	21,462 2,639,342 1,492 38,238
66,425 0 0 6 <b>7,548</b>	2,639,342 1,492 38,238
0 0 <b>67,548</b>	1,492 38,238
6 <b>7,548</b>	38,238
·	
·	, ,
1	
0	84,943
0	
Ö	5,432
0	
1,075,678	49,753,693
0	,
_	,
_	,
-	22,241 5,865
-	- ,
	- ,
	29,188
0	
0	
0	,
0	11,314
	9,893
	9,914
	22,041
	61,453 7,372
	,
0	
0	4,012
0	
0	,
0	15,957
_	-,
_	,
	,
	,
	0 0 1,075,678 0 0 0 0 0 32 19 0 0 0 0 0 0 83 393 49 20 75,182 0 0

STUDY						
AREA	NAME	LIFELINE \$	LINKUP \$	TLS \$	PICC \$	TOTAL \$
150112	ONTARIO TEL. CO., INC.	6,066	185	0		6,251
150114	ORISKANY FALLS TEL. CORP.	2,517	0	0		2,517
150116	PATTERSONVILLE TEL. CONY	1,669	60	0		1,729
150118	PORT BYRON TEL. CO.	9,926		0	_	9,958
150125	STATE TEL. CO.	19,228		0	_	19,228
150084	TACONIC TEL. CORP.	48,869		0		49,959
150129	TOWNSHIP TEL. CO., INC.	9,426		0	_	9,728
150131	TRUMANSBURG HOME TEL. CO.	8,600		0	_	9,354
150133	VERNON TEL. CO., INC.	3,822		0		3,822
150135	WARWICK VALLEY TEL. CONY	3,346	0	0	0	3,346
	NEW YORK TOTALS	50,318,021	1,470,599	3,613	1,151,456	52,943,689
	NORTH CAROLINA					
230476	ALLTEL CAROLINA, INCNORTH	137,002	4,395	2,224		143,621
230468	ATLANTIC TEL. MEMB. CORP.	16,387	0	0	_	16,387
230469	BARNARDSVILLE TEL. CO.	5,217	0	0	_	5,217
235193	BELLSOUTH TELECOM - NC	1,675,889		2,488		1,729,983
230470	CAROLINA TEL. & TEL. CO.	1,215,494		0		1,223,545
230471	CENTRAL TEL. CONC	162,645	-	0	_	164,753
230473	CITIZENS TEL. CONC	19,033		0	_	19,563
230478	ELLERBE TEL. CO.	7,770		208		8,434
230509	GTE SOUTH - NC (CONTEL)	173,525	-	0		180,854
230479	GTE SOUTH, INCNC	70,625	3,598	0	_	74,720
230483	LEXCOM TEL. CO.	11,452	304	0	_	11,756
230485	MEBTEL, INC.	7,364		0		7,364
230491	NORTH STATE TEL. CONC	32,732	272	0	_	33,004
230497	PIEDMONT TEL. MEMB. CORP.	861	0	0	_	861
230495	RANDOLPH TEL. CO.	1,222	0	0		1,222
230496	RANDOLPH TEL. MEMB. CORP.	3,135		0		3,135
230498	SALUDA MOUNTAIN TEL. CO.	1,082	0	0	_	1,082
230500	SERVICE TEL. CO.	1,687	12	0	_	1,699
230501	SKYLINE TEL. MEMB. CORP.	48,636		0	-	49,065
230502	STAR TEL. MEMB. CORP.	29,561	387	509		30,457
230503	SURRY TEL. MEMB. CORP.	9,380		0	-	9,380
230474	THE CONCORD TEL. CO.	73,353		0		73,738
230505	TRI-COUNTY TEL. MEMB. CORPNC	924	18	0	_	942
230510 230511	WILKES TEL. MEMB. CORP. YADKIN VALLEY TEL. MEMB. CORP.	6,608 9,415		0	_	6,608 9,457
	NORTH CAROLINA TOTALS	3,720,999	51,344	5,429	29,075	3,806,847
	NORTH BAKOTA					
381604	NORTH DAKOTA BEK COMMUNICATIONS COOPERATIVE	6,927	0	3	0	6,930
381604	BEK COMMUNICATIONS COOPERATIVE	11,447	0	3 6		11,453
381607	CONSOLIDATED TELCOM	20,853		0		21,357
381610	DAKOTA CENTRAL TELECOM I INC.	6,334		0		6,334
381610	DAKOTA CENTRAL TELECOMMUNICATIONS COOPERATIVE	3,391	0	0		3,391
381611	DICKEY RURAL COMMUNICATIONS	22,834		0	_	22,854
381611	DICKEY RURAL TEL COOP.	5,027	0	0		5,027
381615	GRIGGS COUNTY TELEPHONE COMPANY	4,413	_	0		4,451
381616	INTER-COMMUNITY TEL. CO. II	1,894		0	_	1,929
381616	INTER-COMMUNITY TELEPHONE COMPANY	2,149		0		2,149
381638	MIDSTATE COMMUNICATIONS INC.	2,143	20	0		2,143
381617	MIDSTATE COMMUNICATIONS INC.	3,026		0		3,046
381622	MOORE & LIBERTY TELEPHONE COMPANY	2,132		0		2,132
382247	NEMONT TELEPHONE COOPERATIVE - ND	97	0	0		2,132
381623	NOONAN FARMERS TELEPHONE COMPANY	480	0	0		480
381447	NORTH DAKOTA TELEPHONE COMPANY	47,869	_	0		49,994
381625	NORTH DAKOTA TELEPHONE COMPANY NORTHWEST COMMUNICATIONS COOPERATIVE	8,649		0		49,994 8,679
381630	POLAR COMMUNICATIONS MUTUAL AID CORP	8,123	13	0		8,136
501030	I OLAN COMMUNICATIONS MICTORL AID CORP	0,123	13	U	l U	0,130

STUDY						
AREA	NAME	LIFELINE \$	LINKUP \$	TLS \$	PICC \$	TOTAL \$
381614	POLAR TELECOMMUNICATIONS, INC.	2,060	0	0	0	2,060
381631	RED RIVER RURAL TEL. ASSN.	2,120	0	0	0	2,120
381631	RED RIVER TELECOM	6,933		0	0	6,933
381632	RESERVATION TELEPHONE COOPERATIVE	18,186		0	0	18,186
383303	SRT COMMUNICATIONS, INC.	68,079		0	0	68,995
381636	TURTLE MOUNTAIN COMMUNICATIONS	54,446		0	0	54,491
381636	UNITED TELEPHONE MUTUAL AID CORP.	7,076		0	0	7,076
385144	US WEST - ND	573,370		15,261	9,695	610,917
	NORTH DAKOTA TOTALS	890,826	16,357	15,270	9,695	932,148
	NODTHED WAR DANA IOLANDO					
050700	NORTHERN MARIANA ISLANDS	20.204	44 405	0	0	44.000
653700	MICRONESIAN TELECOM. CORP.	30,391	11,435	0	0	41,826
	NORTHERN MARIANA ISLANDS TOTAL	30,391	11,435	0	0	41,826
	оню					
300665	ALLTEL OHIO, INC.	58,758	5,646	3,591	0	67,995
305150	AMERITECH - OH (OHIO BELL TEL. CO.)	5,398,292	-	1,386	177,264	5,884,803
300585	ARCADIA TEL. CO.	238	0	0,000	0	238
300588	AYERSVILLE TEL. CO.	125	0	0	0	125
300590	BENTON RIDGE TEL. CO.	147	9	0	0	156
300630	CENTURY TEL. CO. OF OHIO	38,626		0	0	38,626
300597	CHILLICOTHE TEL. CO.	93,400		0	0	106,140
305062	CINCINNATI BELL-OHIO	240,704		14,990		302,681
300606	CONNEAUT TEL. CO.	5,665		0	0	5,702
300607	CONTINENTAL TEL. CO. OF OHIO	1,172		0	0	1,206
300609	DOYLESTOWN TEL. CO.	3,152		0	0	3,257
300614	FORT JENNINGS TEL. CO.	60		0	0	60
300615	GTE NORTH, INCOH	474,864		0	1,858	480,824
300613	LITTLE MIAMI COMM. CORP.	1,997	, 0	0	0	1,997
300598	MCCLURE TEL. CO.	731	30	0	0	761
300634	MINFORD TEL. CO., INC.	8,178	1,523	0	0	9,701
300645	OAKWOOD TEL. CO.	669		0	0	675
300649	ORWELL TEL. CO.	2,201	160	0	0	2,361
300656	SHERWOOD MUTUAL TEL. ASSOC.	144	20	0	0	164
300658	SYCAMORE TEL. CO.	60	0	0	0	60
300659	TELEPHONE SERVICE CO.	62	506	0	0	568
300586	THE ARTHUR MUTUAL TEL. CO.	434	0	0	0	434
300594	THE CHAMPAIGN TEL. CO.	15,623	2,171	0	0	17,794
300612	THE FARMERS MUTUAL TEL. COOKOLONA, OH	30	0	0	0	30
300644	THE NOVA TEL. CO.	748	0	0	0	748
300650	THE OTTOVILLE MUTUAL TEL. CO.	137	0	0	0	137
300661	UNITED TEL. CO. OF OHIO	498,115	7,112	0	0	505,227
300662	VANLUE TEL. CO.	179	12	0	0	191
300664	WABASH MUTUAL TEL. CO.	150	0	0	0	150
300666	WESTERN RESERVE TEL. CO.	60,134	4,968	2,908	0	68,010
	OHIO TOTALS	6,904,795	394,029	22,875	179,122	7,500,821
	OKLAHOMA					
431965	ALLTEL OKLAHOMA, INC.	1,070	127	0	0	1,197
431968	BEGGS TELEPHONE COMPANY	72	0	0	0	72
431969	BIXBY TELEPHONE CO.	1,154	0	0	0	1,154
431977	CENTRAL OKLAHOMA TELEPHONE CO.	12	6	0	0	18
431979	CHEROKEE TELEPHONE CO.	700	0	0	0	700
431981	CHOUTEAU TELEPHONE CO.	178	0	0	0	178
431982	CIMARRON TEL. CO.	24	0	0	0	24
431985	CROSS TELEPHONE CO.	30	84	0	0	114
431988	DOBSON TELEPHONE CO.	6	0	0	0	6
432080	GTE SOUTHWEST INC OKLAHOMA	9,063	2,596	0	39	11,698

STUDY						
AREA	NAME	LIFELINE \$	LINKUP \$	TLS \$	PICC \$	TOTAL \$
431704	LAVACA TELEPHONE CO OK	72	0	0	0	72
432006	MCLOUD TELEPHONE CO.	90	0	0	0	90
432010	MID-AMERICA TELINC.	36	13	0	0	49
432011	OKLAHOMA ALLTEL, INC.	939	234	0	0	1,173
431984	OKLAHOMA COMMUNICATION SYSTEMS INC.	631	29	0	0	660
432013	OKLAHOMA TELEPHONE & TELEGRAPH INC.	146	0	0	0	146
432017	PINE TELEPHONE CO INC- OK	509	Ö	0	0	509
432018	PIONEER TEL. COOP. INC.	6,945	39	256	0	7,240
432020	POTTAWATOMIE TELEPHONE CO.	34	0	230	0	34
435215	ISOUTHWESTERN BELL-OKLAHOMA	144,696	-	910	_	
430215	SOUTHWESTERN BELL-OKLAHOWA	144,090	27,143	910	2,737	175,486
	OKLAHOMA TOTALS	166,407	30,271	1,166	2,776	200,620
	OREGON					
532359	BEAVER CREEK COOPERATIVE TEL. CO.	1,302	0	0	0	1,302
532362	CANBY TELEPHONE ASSOCIATION	5,950	27	0	0	5,977
532371	CASCADE UTILITIES INC.	9,212	126	0	0	9,338
532361	CENTURYTEL OF E. OREGON	90,230	3,331	0	0	93,561
533401	CITIZENS TELECOMMUNICATIONS COMPANY OF OREGON	37,557	924	302	65	38,848
532364	COLTON TELEPHONE COMPANY	399	8	0	0	407
532369	EAGLE TELEPHONE SYSTEM INC.	385	60	0	0	445
532416	GTE NORTHWEST INC OREGON	365,168	9,570	0	1,500	376,238
532376	HELIX TELEPHONE COMPANY	140	0,570	0	0,500	140
532377	HOME TELEPHONE COMPANY	1,636	89	0	0	1,725
	MALHEUR HOME TELEPHONE COMPANY			-	_	
532456		18,704	1,513	326	181	20,724
532383	MOLALLA TELEPHONE COMPANY	5,218	39	0	0	5,257
532384	MONITOR COOPERATIVE TELEPHONE CO	532	0	0	0	532
532385	MONROE TELEPHONE COMPANY	588	0	0	0	588
532386	MT. ANGEL TELEPHONE COMPANY	2,492	150	0	0	2,642
532387	NEHALEM TELEPHONE AND TELEGRAPH	2,219	28	0	0	2,247
532388	NORTH STATE TELEPHONE COMPANY - OR	350	0	0	0	350
532389	OREGON TELEPHONE CORPORATION	973	8	0	0	981
532390	OREGON-IDAHO UTILITIES, INC.	55	17	0	0	72
532391	PEOPLES TELEPHONE CO OR	784	0	0	0	784
532392	PINE TELEPHONE SYSTEM INC OR	778	0	0	0	778
532393	PIONEER TELEPHONE COOPERATIVE	16,015	215	0	0	16,230
532375	ROOME TELECOMMUNICATIONS INC.	210	0	0	0	210
532397	SCIO MUTUAL TEL. ASSOCIATION	1,323	23	0	0	1,346
532399	STAYTON COOP. TEL CO	10,647	155	0	0	10,802
532378	TRANS-CASCADES TELEPHONE COMPANY	336	0	0	0	336
532400	UNITED TELEPHONE CO OF THE NW - OR	89,474	2,252	0	0	91,726
535163	US WEST - OR	1,774,157	21,420	20,047	24,796	1,840,420
	OREGON TOTALS	2,436,834	39,955	20,675	26,542	2,524,006
	PENNSYLVANIA					
170176	ALLTEL PENNSYLVANIA,INC.	66,520	29,121	0	0	95,641
170195	ARMSTRONG TEL. CO. NORTH	867	74	0	0	941
170189	ARMSTRONG TEL. COPA	1,281	8	0	0	1,289
175000	BELL OF PENNSYLVANIA	2,727,326	-	0	0	3,705,486
170151	BUFFALO VALLEY TEL. CO.	1,242	102	0	0	1,344
170151	CITIZENS TEL. CO. OF KECKSBURG	1,123		0	0	1,123
170156	DENVER AND EPHRATA TEL. & TEL. CO.	9,514	1,110	28	0	10,652
170149	FRONTIER COMM. OF BREEZEWOOD, INC.	281	0	0	0	281
170152	FRONTIER COMM. OF CANTON, INC.	1,241	30	0	32	1,303
170168	FRONTIER COMM. OF PA, INC.	1,379		0	17	1,426
170178	FRONTIER COMMLAKEWOOD, INC.	155	0	0	0	155
170194	FRONTIER COMMOSWAYO RIVER, INC.	1,219	20	0	11	1,250
170201	GTE NORTH - PA (QUAKER STATE)	4,654	1,975	0	15	6,644
170169	GTE NORTH INCPA	116,946		0	1,684	135,162
170170	GTE NORTH INCPA (CONTEL)	5,956	2,778	0	93	8,827

STUDY AREA	NAME	LIFELINE \$	LINKUP \$	TLS\$	PICC \$	TOTAL \$
170171	HICKORY TEL. CO.	176	0	0	0	176
170177	LACKAWAXEN TEL. CO.	579	22	0	0	601
170179	LAUREL HIGHLAND TEL. CO.	5,188	0	0	0	5,188
170183	MAHANOY & MAHANTONGO TEL. CO.	381	28	0	0	409
170185	MARIANNA-SCENERY HILL TEL. CO.	1,148	0	0	0	1,148
170192	NORTH PENN TEL. CO.	3,655	818	0	0	4,473
170193	NORTH PITTSBURGH TEL. CO.	5,321	125	0	0	5,446
170196	PALMERTON TEL. CO.	1,827	10	0	0	1,837
170197 170200	PENNSYLVANIA TEL. CO. PYMATUNING IND. TEL. CO.	96	0	0	0	96 5 207
170200	SOUTH CANAAN TEL. CO.	3,111 1,231	2,276 321	0	0	5,387 1,552
170204	SUGAR VALLEY TEL. CO.	1,231	30	0	0	207
170200	THE BENTLEYVILLE TEL. CO.	4,015	518	0	0	4,533
170140	THE CONESTOGA TEL. AND TEL. CO.	1,331	105	0	0	1,436
170191	THE NORTH EASTERN PA. TEL. CO.	272	0	0	0	272
170209	UNITED TEL. CO. OF PA	41,885	5,655	0	0	47,540
170215	YUKON-WALTZ TEL. CO.	943	0	0	0	943
	PENNSYLVANIA TOTALS	3,011,040	1,039,848	28	1,852	4,052,768
	PUERTO RICO					
633201	PUERTO RICO TEL. CO.	879,820	27,600	0		907,420
633200	PUERTO RICO TEL. CO CENTRAL	184,569	3,608	0	0	188,177
	PUERTO RICO TOTALS	1,064,389	31,208	0	0	1,095,597
	RHODE ISLAND					
585114	BELL ATLANTIC - RI	3,851,306	26,478	0	47,055	3,924,839
	RHODE ISLAND TOTALS	3,851,306	26,478	0	47,055	3,924,839
	SOUTH CAROLINA					
240517	ALLTEL SOUTH CAROLINA, INC.	11,881	788	386	0	13,055
245194	BELLSOUTH TELECOM - SC	1,473,695	14,569	2,514	28,031	1,518,809
240515	CHESNEE TEL. CO.	3,624	622	814	0	5,060
240516	CHESTER TEL. COSC	6,700	0	0	0	6,700
240520 240521	FARMERS TEL. COOP., INC-SC FORT MILL TEL. CO.	19,445 7,740	778 930	0 775	0	20,223 9,445
240521	GTE SOUTH - SC (CONTEL)	2,622	365	0	10	2,997
240479	GTE SOUTH INCSC	28,134	4,064	0	234	32,432
240524	HEATH SPRINGS TEL. CO.	627	6	115	0	748
240527	HOME TEL. CO., INCSC	14,018		0	_	14,018
240528	HORRY TEL. COOP. INC.	28,677	7,410	0	0	36,087
240531	LANCASTER TEL. CO.	19,700	3,451	2,855	0	26,006
240532	LOCKHART TEL. CO., INC.	307	0	0	0	307
240533	MCCLELLANVILLE TEL. CO., INC.	711	0	0	0	711
240535	NORWAY TEL. CO., INC.	483	15	0	0	498
240539	PBT TELECOM, INC. (POND BRANCH TEL. CO.)	3,433	462	537	0	4,432
240538	PIEDMONT RURAL TEL. COOP.	475	414	0	0	889
240541	RIDGEWAY TEL. CO., INC.	479	0	0 050	0	479
240542	ROCK HILL TEL. CO.	25,270	2,528	2,853	0	30,651
240546 240544	SANDHILL TEL. COOP., INC. ST. STEPHEN TEL. CO.	14,739 695	353 0	0	0	15,092 695
240544	UNITED TEL. CO. OF THE CAROLINAS	28,736	2,217	0	0	30,953
240550	WEST CAROLINA RURAL TEL. COOP.	2,343	45	0	0	2,388
240551	WILLISTON TEL. CO.	2,012	30	0	0	2,042
	SOUTH CAROLINA TOTALS	1,696,546	39,047	10,849	28,275	1,774,717
	SOUTH DAKOTA					
391664	ACCENT COMMUNICATIONS	3,488	25	0	0	3,513

STUDY						
AREA	NAME	LIFELINE \$	LINKUP \$	TLS \$	PICC \$	TOTAL \$
391640	ARMOUR INDEPENDENT TELEPHONE CO.	1,453	0	0	0	1,453
391642	BALTIC TELECOM COOPERATIVE	1,255	24	0	0	1,279
391649	BERESFORD MUNICIPAL TEL. CO.	1,366	0	0	0	1,366
391640	BRIDGEWATER-CANISTOTA INDEPENDENT TEL. CO.	1,993	9	0	0	2,002
391647	CHEYENNE RIVER SIOUX TRIBAL TEL AUTH	15,952	3,891	0	0	19,843
391650	CITY OF BROOKINGS MUNICIPAL TEL. DEPT.	15,607	292	0	0	15,899
391653	CITY OF FAITH MUNICIPAL TEL CO	549	0	0	0	549
391652	DAKOTA TELECOMMUNICATIONS GROUP, INC.	10,770	190	0	0	10,960
	EAST PLAINS TELECOM	2,348	0	0	0	2,348
391659	GOLDEN WEST TELECOMM. COOP, INC.	32,009	305	363	0	32,677
391661	HANSON COMM dba MCCOOK TELECOM	1,888	173	0	0	2,061
	HANSON COUNTY TELEPHONE COMPANY	1,041	80	0	0	1,121
	INTERSTATE TELECOMMUNICATIONS COOP., INC.	18,831	153	0	0	18,984
391664	JAMES VALLEY COOPERATIVE TEL CO	1,932	25	0	0	1,957
391666	JEFFERSON TELEPHONE COMPANY - SD	529	0	0	0	529
	KADOKA TELEPHONE COMPANY	2,611	75	0	0	2,686
	KENNEBEC TELEPHONE COMPANY			265	0	
	MCCOOK COOPERATIVE TELEPHONE CO.	1,199	105 64		0	1,569
		1,292		0		1,356
	MIDSTATE TELEPHONE COMPANY	7,673	69	0	0	7,742
	MT. RUSHMORE TEL. CO.	9,942	0	0	0	9,942
	RC COMMUNICATIONS	4,643	125	0	0	4,768
391674	ROBERTS COUNTY TEL. COOP. ASSN.	801	0	0	0	801
391676	SANBORN TEL. COOP.	6,794	130	0	0	6,924
391676	SANCOM	7,994	58	0	0	8,052
391657	SPLITROCK PROPERTIES	4,270	26	33	0	4,329
391657	SPLITROCK TELECOM COOPERATIVE INC.	3,287	30	38	0	3,355
391689	STATELINE TELECOMM. INC.	7,644	0	0	0	7,644
391679	STOCKHOLM-STRANDBURG TEL. CO.	1,097	0	0	0	1,097
391680	SULLY BUTTES TELEPHONE COOP. INC.	24,154	679	0	0	24,833
391682	TRI-COUNTY TELCOM, INC.	1,209	9	0	0	1,218
391684	UNION TELEPHONE COMPANY	1,355	9	0	0	1,364
395145	US WEST - SD	463,487	15,641	6,760	9,547	495,435
391685	VALLEY TELECOMM. COOP. ASSN.,INC.	7,820	0	0	0	7,820
391686	VIVIAN TELEPHONE COMPANY	42,109	229	2,087	0	44,425
391689	WEST RIVER COOPERATIVE TEL. CO.	2,076	0	0	0	2,076
391688	WESTERN TELEPHONE COMPANY	1,517	10	0	0	1,527
	SOUTH DAKOTA TOTALS	713,985	22,426	9,546	9,547	755,504
	TENNESSEE					
290280	ARDMORE TEL. CO., INC.	12,418	0	0	0	12,418
295185	BELLSOUTH TELECOM - TN	1,755,235	84,859	2,494	28,745	1,871,333
	BEN LOMAND RURAL TEL. COOP., INC.	18,166	2,072	0	0	20,238
290554	BLEDSOE TEL. COOP.	3,754	922	0	0	4,676
290552	CENTURY TEL. OF ADAMSVILLE, INC.	5,912	270	0	0	6,182
290557	CENTURY TEL. OF CLAIBORNE, INC.	15,374	623	0	0	15,997
290574	CENTURY TEL. OF OOLTEWAH-COLLEGEDALE,INC.	1,215	161	0	0	1,376
290580	CITIZENS TELECOM OF THE VOLUNTEER STATE, LLC	14,229	960	571	1	15,761
294336	CITIZENS UTILITIES DBA CITIZENS OF TENN	75,166	9,128	4,086	2	88,382
290559	CONCORD TEL. EXCHANGE, INC.	291	. 0	. 0	0	291
290561	CROCKETT TEL., INC.	686	0	0	0	686
290562	DEKALB TEL. COOP, INC.	4,074	638	0	0	4,712
	HIGHLAND TEL. COOP., INCTN	50,900	559	0	0	51,459
	HUMPHREY'S COUNTY TEL. CO.	146	0	0	0	146
290570	LORETTO TEL. CO., INC.	2,982	709	0	0	3,691
	MILLINGTON TEL. CO., INC.	886	15	0	0	901
	NORTH CENTRAL TEL. COOP., INC.	11,989	515	0	0	12,504
290576	PEOPLES TEL. CO., INC.	168		0	0	168
290578	TELLICO TEL. CO., INC.	21,351	525	0	0	21,876
290575	TENNESSEE TEL. CO.	41,377	277	0	0	41,654
290567	UNITED INTER-MOUNTAIN TEL. COTN	449,225	5,696	0	0	454,921
230301	DIVITED HATEIV-MICONALVINA LEE, CO114	<del>-+3</del> ,223	3,090	U	U	7J4,3Z I

STUDY AREA	NAME	LIFELINE \$	LINKUP \$	TLS \$	PICC \$	TOTAL \$
290583	WEST TENNESSEE TEL. CO., INC.	553	0	0	0	553
290584	YORKVILLE TEL. COOP., INC.	544	0	0	0	544
	TENNESSEE TOTALS	2,486,641	107,929	7,151	28,748	2,630,469
	TEXAS					
442090	ALENCO COMMUNICATIONS, INC.	119	0	0	0	119
442039	BIG BEND TELEPHONE COMPANY INC.	27,181	85	1,570	0	28,836
442038	BLOSSOM TELEPHONE COMPANY	1,554	0	0	0	1,554
442040	BRAZORIA TEL. CO.	1,827	84	0	0	1,911
442041	BRAZOS TELEPHONE COOPERATIVE INC.	7,520	1,258	295	0	9,073
440425	CAMERON TELEPHONE COMPANY - TEXAS	182	30	0	0	212
442046	CAP ROCK TELEPHONE COOPERATIVE, INC.	3,072	379	4	0	3,455
442114	CENTRAL TELEPHONE COMPANY OF TEXAS	65,863	0	0	0	65,863
442052	CENTRAL TEXAS TELEPHONE CO-OP. INC.	1,981	300	0	0	2,281
442101	CENTURY TELEPHONE OF LAKE DALLAS, INC.	431	0	0	0	431
442117 442140	CENTURY TELEPHONE OF PORT ARANSAS, INC. CENTURY TELEPHONE OF SAN MARCOS, INC.	16 9,462	0	0	0	16 9,462
442059	COLORADO VALLEY TELEPHONE CO-OP. INC.	3,647	44	0	0	3,691
442060	COMANCHE COUNTY TEL COMPANY INC.	1,428	0	0	0	1,428
442065	CUMBY TELEPHONE COOPERATIVE INC.	207	0	0	0	207
442066	DELL TELEPHONE CO-OP. INC TX	252	0	0	0	252
442262	E.N.M.R. TEL. COOP.,INCTX	245	0	0	0	245
442070	ETEX TELEPHONE COOPERATIVE INC.	3,738	0	0	0	3,738
442071	FIVE AREA TELEPHONE CO-OP. INC.	584	22	29	0	635
442072	FORT BEND TELEPHONE COMPANY	3,564	320	0	0	3,884
442076	GANADO TELEPHONE COMPANY INC.	2,072	64	0	0	2,136
442080	GTE SOUTHWEST INC TEXAS	299,806	15,192	0	1,316	316,314
442154	GTE SOUTHWEST INC TX (CONTEL)	101,761	3,880	0	287	105,928
442083	GUADALUPE VALLEY TEL CO-OP. INC.	727	51	0	0	778
442086	HILL COUNTRY TELEPHONE CO-OP. INC.	497	0	42	0	539
442093	INDUSTRY TELEPHONE COMPANY	546	0	0	0	546
442097	KERRVILLE TELEPHONE COMPANY	23,778	1,165	0	0	24,943
442103	LA WARD TELEPHONE EXCHANGE INC.	266	0	0	0	266
442107	LIVINGSTON TELEPHONE COMPANY	4,081	0	0	0	4,081
442112	MID-PLAINS RURAL TEL. CO-OP. INC.	643	31	0	0	674
442043	NORTH TEXAS TELEPHONE COMPANY	273	0	0	0	273
442131	POKA-LAMBRO TELEPHONE COOPERATIVE, INC.	1,044	0	0	0	1,044
442134	RIVIERA TELEPHONE COMPANY INC.	1,792	150	0	0	1,942
442141	SANTA ROSA TEL. COOP.,INC.	653	0	0	0	653
442135	SOUTHWEST TEXAS TELEPHONE COMPANY	1,460	0	0	0	1,460
445216	SOUTHWESTERN BELL-TEXAS	18,432,470	2,290,227	199,689		
442151	TAYLOR TEL. CO-OP.,INC.	1,306	351	294	0	1,951
442153	TEXAS-ALLTEL, INC.	10,877	12	0	0	10,889
442109 442084	TXU COMMUNICATIONS (LUFKIN-CONROE TELEPHONE EXCH) UNITED TELEPHONE CO. OF TEXAS INC.	159,717	6,070	0	0	165,787
442064 442159	VALLEY TELEPHONE CO-OP. INC TX	162,344 9,014	677 1,632	784	0	163,021 11,430
442139	WEST PLAINS TELECOM.	7,961	303	601	0	8,865
442166	WEST TEXAS RURAL TEL. CO-OP. INC.	536	25	001	0	561
442168	WES-TEX TELEPHONE CO-OP.	241	20	0	0	241
442170	XIT RURAL TELEPHONE CO-OP. INC.	84	0	0	0	84
	TEXAS TOTALS	19,356,822	2,322,352	203,308	758,432	22,640,914
	UТАH					
503032	BEAR LAKE COMMUNICATIONS	88	26	0	0	114
502284	BEEHIVE TELEPHONE CO., INC., UT	280	210	0	0	490
502277	CENTRAL UTAH TEL. INC.	565	65	0	0	630
504429	CITIZENS TELECOMMUNICATIONS COMPANY OF UTAH	49,668	624	97	2	50,391
502278	EMERY TELEPHONE	3,243	10	0	0	3,253
502282	MANTI TELEPHONE COMPANY	4,802	277	113	0	5,192

504449 N 502283 S	NAME NAVAJO COMMUNICATIONS CO INC-UT	LIFELINE \$	LINKUP \$	TLS \$	PICC \$	
502283 S		200	-			TOTAL \$
		268	18	9	0	295
	SKYLINE TELECOM	3,119	26	0	0	3,145
	JINTAH BASIN TEL. ASSN. INC.	5,952	19	608	0	6,579
505107 U	JS WEST - UT	1,546,636	24,529	30,431	18,341	1,619,937
U	JTAH TOTALS	1,614,621	25,804	31,258	18,343	1,690,026
v	/ERMONT					
	BELL ATLANTIC - VT	2,025,534	25,479	0	8,533	2,059,546
140053 F	FRANKLIN TEL. COVT	6,622	0	24	0	6,646
	LUDLOW TEL. CO.	16,081	22	0	0	16,103
	NORTHFIELD TEL. CO.	22,603	41	0	0	22,644
	NORTHLAND TEL. CO. OF VERMONT	49,823	580	0	0	50,403
	PERKINSVILLE TEL. CO.	6,414	17	0	0	6,431
	SHOREHAM TEL. CO., INC.	27,118	0	0	0	27,118
	FOPSHAM TEL. CO., INC.	13,721	0	0	0	13,721
	/ERMONT TELEPHONE COMPANY, INC.	132,881	391	0	0	133,272
140069 W	NAITSFIELD/FAYSTON TEL. CO.	90,349	15	2,755	0	93,119
v	/ERMONT TOTALS	2,391,146	26,545	2,779	8,533	2,429,003
v	/IRGIN ISLANDS					
643300 V	/IRGIN ISLANDS TELEPHONE CORPORATION	40,225	1,004	0	0	41,229
v	/IRGIN ISLANDS TOTALS	40,225	1,004	0	0	41,229
l v	/IRGINIA					
	AMELIA TEL. CORP.	7,821	0	0	0	7,821
	BELL ATLANTIC - VA	605,388	123,049	19	0	728,456
	BUGGS ISLAND TEL. COOP.	5,954	73	0	0	6,027
	CENTRAL TEL. CO. OF VA	480,844	4,674	0	0	485,518
	CITIZENS TEL. COOPVA	19,236	441	0	0	19,677
	CLIFTON FORGE WAYNESBORO TEL. CO.	37,168	400	0	0	37,568
	GTE SOUTH - VA (CONTEL)	194,088	5,980	0	1,009	201,077
	GTE SOUTH, INCVA	69,079	1,860	0	241	71,180
	HIGHLAND TEL. COOPVA	924	0	0	0	924
	MOUNTAIN GROVE-WILLIAMSVILLE TEL. CO.	1,080	0	0	0	1,080
	NEW CASTLE TEL. CO.	3,173	30	0	0	3,203
	NEW HOPE TEL CO VA	222	0	0	0	222
	PEMBROKE TEL. COOP.	3,324	51	0	0	3,375
	PEOPLES MUTUAL TEL. COVA	13,888	334	732	0	14,954
	SCOTT COUNTY TEL. COOP. INC.	14,743	191	0	0	14,934
	SHENANDOAH TEL. CO.	14,007	251	0	0	14,258
190567 U	JNITED INTER-MOUNTAIN TEL. COVA	384,328	3,620	0	0	387,948
190253 V	/IRGINIA TEL. CO.	1,415	0	0	0	1,415
v	/IRGINIA TOTALS	1,856,682	140,954	751	1,250	1,999,637
v	NASHINGTON					
522404 A	ASOTIN TELEPHONE COMPANY - WA	3,013	888	0	0	3,901
	CENTURYTEL OF COWICHE	1,782	50	0	0	1,832
522412 E	ELLENSBURG TELEPHONE COMPANY	29,355	3,689	0	0	33,044
	GTE NORTHWEST INC WA (CONTEL)	131,069	15,981	0	704	147,754
522416 G	GTE NORTHWEST INC WASHINGTON	714,505	89,733	0	4,001	808,239
	HOOD CANAL TELEPHONE COMPANY	590	0	0	0	590
	NLAND TELEPHONE COMPANY - WA	3,033	97	0	0	3,130
522426 K	KALAMA TELEPHONE COMPANY	1,826	16	0	0	1,842
	LEWIS RIVER TELEPHONE COMPANY INC.	4,480	25	0	0	4,505
522431 N	MASHELL TELECOM INC.	4,659	119	0	0	4,778
522430 N	MCDANIEL TELEPHONE COMPANY	6,472	232	0	0	6,704
522418 P	PEND OREILLE TELEPHONE COMPANY	6,931	0	0	0	6,931

	NAME	LIFELINE \$	LINKUP \$	TLS \$	PICC \$	TOTAL \$
522437 F	PIONEER TELEPHONE COMPANY	1,391	0	0	0	1,391
	ST. JOHN TELEPHONE CO.	171	Ö	0	0	171
	TELEPHONE UTILITIES OF WA INC.	169,404	12,886	0	0	182,290
	TENINO TEL. CO.	2,896	85	0	0	2,981
	TOLEDO TELEPHONE COMPANY INC.	2,658	139	0	0	2,797
	UNITED TELEPHONE CO OF THE NW - WA	106,991	1,863	0	Ö	108,854
	US WEST - WA (PACIFIC NORTHWEST BELL-WA)	3,563,517	297,371	103,068	69,309	4,033,265
522451	WESTERN WAHKIAKUM COUNTY TEL COMPANÝ	1,495	80	0	Ó	1,575
	WHIDBEY TEL. CO.	7,704	646	0	0	8,350
	YCOM NETWORKS, INC. (YELM TELEPHONE COMPANY)	18,890	833	2,544	0	22,267
,	WASHINGTON TOTALS	4,782,832	424,733	105,612	74,014	5,387,191
	WEST VIRGINIA					
	ARMSTRONG TEL. CONORTHERN	716	0	0	0	716
	ARMSTRONG TEL. COWV	701	0	0	0	701
	BELL ATLANTIC - WV	292,199	7,182	3	0	299,384
	CITIZENS MOUNTAIN STATE TEL. CO.	11,484	1,072	237	96	12,889
	CITIZENS UTILITIES CO. DBA CITIZENS OF W VA	42,741	2,560	430	1	45,732
	CITIZENS UTILITIES CO. DBA CITIZENS OF W VA - RURAL	34,346	2,000	201	2	36,549
200277	WEST SIDE TEL. COWV	327	0	0	0	327
,	WEST VIRGINIA TOTALS	382,514	12,814	871	99	396,298
	WISCONSIN					
	AMERITECH - WI (WISCONSIN BELL)	2,843,963	420,077	4,985	74,905	3,343,930
	AMERY TELCOM, INC.	3,838	977	0	0	4,815
	AMHERST TEL. CO.	1,839	60	0	0	1,899
	BADGER TELECOM, INC.	15,368	490	0	0	15,858
	BALDWIN TELCOM., INC.	1,835	454	0	0	2,289
	BAYLAND TEL, INC.	1,423	0	0	0	1,423
	BELMONT TEL. CO.	115	0	0	0	115
	BLACK EARTH TEL. CO.	749	50	0	0	799
	BLOOMER TEL. CO.	1,841	0	0	0	1,841
	BONDUEL TEL. CO.	1,228	20	0	0	1,248
	BRUCE TEL. CO., INC.	190	36	0	0	226
	BURLINGTON BRIGHTON & WHEATLAND TEL.	306	0	0	0	306
	CENTRAL STATE TEL. CO.	8,413	317	0	0	8,730
	CENTURYTEL OF FAIRWATER-BRANDON-ALTO, INC.	767	0	0	0	767
	CENTURYTEL OF FORESTVILLE, INC.	2,821	26	0	0	2,847
	CENTURYTEL OF LARSEN-READFIELD, INC. CENTURYTEL OF MONROE COUNTY, INC.	994 13,578	0 234	0	0 0	994 13,812
	CENTURYTEL OF MONROE COUNTY, INC. CENTURYTEL OF NORTHERN WISCONSIN, INC.	16,546	52	0	0	16,598
	CENTURYTEL OF NORTHWEST WISCONSIN, INC.	28,029	383	0	0	28,412
	CENTURYTEL OF NORTHWEST WISCONSIN, INC.	5,990	75	0	0	6,065
	CENTURYTEL OF THE MIDWEST - KENDALL	185,122	7,398	0	0	192,520
	CENTURYTEL OF THE MIDWEST - WI (CASCO)	444	7,530	0	0	447
	CENTURYTEL OF THE MIDWEST - WI (CENCOM)	28,585	547	0	0	29,132
	CENTURYTEL OF THE MIDWEST - WI/NORTH-WEST	51,310	1,177	0	0	52,487
	CENTURYTEL OF THE MIDWEST - WI/PLATTEVILLE	3,644	124	0	0	3,768
	CENTURYTEL OF THE MIDWEST - WI/THORP	4,008	87	0	0	4,095
	CENTURYTEL OF THE MIDWEST - WI/WAYSIDE	4,793	95	0	0	4,888
	CENTURYTEL OF WISCONSIN, INC.	53,572	1,041	0	0	54,613
	CHEQUAMEGON TEL. COOP., INC.	2,797	628	0	0	3,425
	CHIBARDUN TEL. COOP., INC.	220	20	0	0	240
	CITIZENS TEL. COOP., INCWI	1,019	31	0	0	1,050
	CLEAR LAKE TEL. CO., INCWI	331	10	0	0	341
	COCHRANE COOP. TEL. CO.	477	10	0	0	487
	COON VALLEY FARMERS TEL. CO., INC.	1,766	15	0	0	1,781
	CRANDON TEL. CO.	1,700	207	0	0	2,033
	CTC TELCOM, INC. (subs. Of CHIBARDON TEL COOP)	1,551	232	0	0	1,783

STUDY				=: 0 4		
AREA	NAME	LIFELINE \$	LINKUP \$	TLS \$	PICC \$	TOTAL \$
330872	CUBA CITY TEL. EXCH. CO.	294		0	0	294
330875	DICKEYVILLE TEL. CO.	145	0	0	0	145
330914	EASTCOAST TELECOM, INC.	1,633	40	0	0	1,673
330879	FARMERS IND. TEL. COWI	552	88	0	0	640
330880	FARMERS TEL. COWI	2,198		0	0	2,256
330912	FRONTIER COMM. OF MONDOVI, INC.	1,187	0	0	0	1,187
330967	FRONTIER COMM. OF VIROQUA, INC. FRONTIER COMM. OF WISCONSIN, INC.	2,753	0	0	0 92	2,753
330964 330944	FRONTIER COMM. OF WISCONSIN, INC.	12,721 1,267	0	0	92	12,813
330944	GRANTLAND TELECOM, INC.	2,919	350	0	0	1,267 3,269
330886	GTE NORTH INCWI	368,228		0		375,869
330889	HAGER TELECOM, INC.	288	· ·	0	0	288
330891	HEADWATERS TEL. CO.	553	73	0	0	626
330892	HILLSBORO TEL. CO., INC.	3,930	155	0	0	4,085
330936	INDIANHEAD TEL. CO.	1,679		0	0	1,699
330899	LA VALLE TEL. COOP.	2,131	30	0	0	2,161
330896	LAKEFIELD TEL. CO.	224	0	0	0	224
330900	LEMONWEIR VALLEY TEL. CO.	2,389	-	0	0	2,438
330902	LUCK TEL. CO.	1,157		0	0	1,181
330905	MANAWA TEL. CO.	1,588		0	0	1,588
330908	MARQUETTE-ADAMS TEL. COOP., INC.	1,599		0	0	1,863
330881	MID-PLAINS TEL., INC.	2,064		0	0	2,234
330909	MIDWAY TEL. CO.	6,378		0	0	6,467
330910	MILLTOWN MUTUAL TEL. CO.	2,265	96	0	0	2,361
330915	MOSINEE TEL. CO.	923	25	0	0	948
330916	MOUNT HOREB TEL. CO.	2,268	217	0	0	2,485
330917	MOUNT VERNON TEL. CO.	2,209	232	0	0	2,441
330918	NELSON TEL. COOP.	4,620	86	0	0	4,706
330920	NIAGARA TEL. CO.	4,574	175	0	0	4,749
330938	NORTHEAST TEL. CO.	3,665	26	0	0	3,691
330937	PRICE COUNTY TEL. CO.	1,875		0	0	2,235
330940	RHINELANDER TEL. CO.	3,670	518	0	0	4,188
330941	RIB LAKE TEL. CO.	187	0	0	0	187
330942	RICHLAND-GRANT TEL. COOP., INC.	8,464	575	0	0	9,039
330943	RIVERSIDE TELECOM, INC.	2,183		0	0	2,293
330945	SCANDINAVIA TEL. CO.	2,777	40	0	0	2,817
330946	SHARON TEL. CO.	197	0	0	0	197
330949	SIREN TEL. CO., INC.	719	266	0	0	985
330951	SOMERSET TEL. CO., INC.	252	0	0	0	252
330952	SOUTHEAST TEL. CO. OF WIS., INC.	1,465	34	0	0	1,499
330953	SPRING VALLEY TEL. CO., INC.	850 5 044	95	0	-	945
330955 330954	STATE LONG DISTANCE TEL. CO. STOCKBRIDGE & SHERWOOD TEL. CO.	5,044 1,334	1,164 74	0	0 0	6,208 1,408
330958	TENNEY TEL. CO.	1,899		0	0	2,060
330960	TRI-COUNTY TEL. COOP., INCWI	3,160		0	0	3,276
330962	UNION TEL. CO.	1,064		0	0	1,197
330963	UTELCO, INC.	10,249		0	0	11,094
330966	VERNON TEL. COOP.	2,965		0	0	2,965
330968	WAUNAKEE TEL. CO.	677	110	0	0	787
330971	WEST WISCONSIN TELCOM COOP., INC.	714		0	0	819
330973	WITTENBERG TEL. CO.	2,420		0	0	2,459
330974	WOOD COUNTY TEL. CO.	18,153		0	0	19,644
	WISCONSIN TOTALS	3,800,017		4,985	75,728	4,331,019
		3,000,017	730,209	4,505	13,120	7,551,019
	WYOMING					
512290	ALL WEST COMMUNICATIONS-WY	15	0	0	0	15
512299	CENTURYTEL OF WYOMING	643		0	0	685
512291	DUBOIS TELEPHONE EXCHANGE INC.	441	0	0	0	441
512251	RANGE TEL. COOPERATIVE INCWY	474		0	0	499
512251	RT COMMUNICATIONS	5,264	0	0	0	5,264

STUDY			L INIICI ID A	T1 0 0	DIGG A	TOTAL 0
AREA	NAME	LIFELINE \$	LINKUP \$	TLS \$	PICC \$	TOTAL \$
512295	SILVER STAR TEL. CO WY	70	0	0	0	70
512296	TCT WEST	4,284	0	0	0	4,284
512296	TRI-COUNTY TEL. ASSN. INCWY	476	0	0	0	476
512297	UNION TELEPHONE CO.	945	0	0	0	945
511595	UNITED TELEPHONE CO. OF THE WEST-WY	17,794	65	0	0	17,859
515108	US WEST - WY	81,431	761	794	393	83,379
	WYOMING TOTALS	111,837	893	794	393	113,917
	Grand Total	437,473,298	33,977,910	3,116,693	4,392,357	478,960,258

Table 2.4
Federal Low Income Programs Fund Size Projections for 1999 and 2000 (in Millions of Dollars)

Low Income Programs	Total 1998	Total 1999	Total 2000	1st Quarter - 2000	2nd Quarter - 2000	3rd Quarter - 2000	4th Quarter - 2000
Lifeline Assistance	\$415.7	\$437.5	\$510.2	\$117.6	\$114.7	\$122.9	\$155.0
Link-Up	42.5	34.0	34.8	9.1	9.1	8.2	8.4
Incremental Toll Limitation	2.7	3.1	3.2	0.9	0.8	0.8	0.7
PICC Reimbursement	2.8	4.4	3.4	1.1	1.1	1.2	0.0
Prior Period True-ups	0.0	0.0	-13.3	-3.8	0.8	1.3	-11.6
Administrative Expenses	1.7	2.1	1.2	0.3	0.3	0.3	0.3
Less Interest Income	-3.2	-4.4	-2.3	-0.5	-0.5	-0.5	-0.8
Total Low Income Programs	\$462.2	\$476.7	\$537.0	\$124.7	\$126.3	\$134.1	\$151.9

Note: Detail may not match totals because of necessary rounding.

Source: USAC quarterly filings: November 2, 1999; January 30, 2000; May 2, 2000 (amended June 2, 2000); and August 2, 2000.

TABLE 2.5
LIFELINE ASSISTANCE - SUBSCRIBERS BY STATE OR JURISDICTION

STATE OR JURISDICTION	1988	1989	1990	1991	1992	1993	1994	1995	1996	1997*	1998**	1999**
ALABAMA	0	0	0	0	0	0	0	2,648	11,052	14,346	17,201	18,676
ALASKA	0	0	0	0	0	0	887	1,445	1,684	1,761	2,530	4,169
AMERICAN SAMOA	0	0	0	0	0	0	0	0	0	0	156	427
ARIZONA	5,431	5,959	6,723	6,214	5,748	7,587	9,146	9,820	10,679	9,438	21,461	22,118
ARKANSAS	5,618	6,262	6,703	7,295	7,479	7,370	6,859	7,988	9,730	8,926	8,870	8,843
CALIFORNIA	1,310,277	1,467,859	1,578,458	1,792,884	2,000,234	2,327,740	2,534,160	2,817,982	3,032,960	3,000,571	3,105,856	3,157,704
COLORADO	17,281	0	9,897	17,871	20,110	18,814	18,136	16,992	22,195	22,452	21,950	23,995
CONNECTICUT	0	0	0	0	0	15,294	50,510	62,982	62,610	61,683	59,547	61,437
DELAWARE	0	0	0	0	0	0	0	0	0	0	368	606
DISTRICT OF COLUMBIA	2,952	2,964	2,894	2,866	5,422	12,344	11,572	10,252	9,888	7,580	0	10,593
FLORIDA	0	0	0	0	0	0	61,442	108,431	134,258	129,723	131,749	130,210
GEORGIA	0	0	0	31,681	58,497	67,112	72,548	79,545	79,606	75,341	73,660	74,604
GUAM	0	0	0	0	0	0	0	0	0	0	313	905
HAWAII	6,025	6,378	6,081	5,950	5,862	6,005	6,200	6,444	6,731	6,465	9,008	12,590
IDAHO	7,962	7,861	8,186	8,411	8,149	8,212	7,090	7,347	7,526	7,408	6,907	14,780
ILLINOIS	0	0	0	0	0	26	0	0	0	0	29,103	49,347
INDIANA	0	0	0	0	0	0	0	0	0	0	12,439	19,058
IOWA	0	0	0	0	0	0	0	0	0	0	2,460	6,105
KANSAS	0	0	0	0	0	0	0	0	0	0	4,260	5,591
KENTUCKY	0	26	0	0	0	0	0	0	0	0	5,044	23,604
LOUISIANA MAINE	31,752	0 33,308	0 44,392	53,020	_	70,029	0 68,482	0 62,949	0 61,177	0 63,553	5,838	10,435
MARYLAND	2,948	2,930	,		63,411		5,226	4,663	4,028	3,964	63,407 3,784	67,401
		2,930	5,465	5,203	5,395	5,228			,		,	3,885
MASSACHUSETTS MICHIGAN	0	41,121	87,285 66,053	131,635 96,044	143,216 116,398	160,221 130,586	165,723 138,870	167,182 135,599	162,384 131,786	156,294 129,337	161,657 129,208	167,699
MINNESOTA	22,386	45,625	57,529	57,075	51,151	55,380	59,431	51,089	48,494	47,575	49,073	132,432 54,787
MISSISSIPPI	22,300	45,625	0 0	2,153	2,405	4,493	8,438	9,717	9,282	8,321	10,471	13,370
MISSOURI	16,064	15,187	14,639	16,980	17,295	17,356	15,807	13,897	11,272	10,368	7,885	10,709
MONTANA	4,589	5,023	5,507	5,405	5,698	6,617	6,744	6,813	8,031	7,613	7,963	9,570
NEBRASKA	7,505	0,023	0,507	0,400	0,030	0,017	0,744	0,013	0,031	0	9,650	11,255
NEVADA	1,665	4,497	5,702	5,748	6,339	7,528	8,927	9,408	8,472	9,284	3,438	10,551
NEW HAMPSHIRE	0	0	0	0	0	0	0	0	0	0	2,581	5,205
NEW JERSEY	0	0	0	0	0	0	0	0	0	0	6,037	6,434
NEW MEXICO	10,692	11,722	12,770	15,190	18,660	28,742	32,244	28,380	30,075	30,314	30,816	32,823
NEW YORK	197,339	271,386	327,808	393,684	456,174	522,684	592,705	705,871	756,657	698,267	703,001	657,267
NORTH CAROLINA	16,438	15,852	14,996	15,812	21,208	23,496	23,446	22,791	23,086	22,595	29,640	44,434
NORTH DAKOTA	2	0	10,037	10,610	10,664	10,029	9,411	8,657	7,146	7,369	10,895	11,329
NORTHERN MARIANA ISLANDS	0	0	0	0	0	0	0	0	0	0	192	494
OHIO	7,504	15,420	14,885	15,712	33,450	44,801	47,126	54,706	58,392	60,366	69,358	95,666
OKLAHOMA	0	0	0	0	0	0	0	0	532	532	1,521	2,401
OREGON	49,632	22,330	21,551	23,064	25,229	28,305	30,475	35,820	34,804	31,213	27,953	28,928
PENNSYLVANIA	0	0	0	0	0	0	0	0	4,797	7,114	23,202	39,511
PUERTO RICO	0	0	0	0	0	0	0	0	0	0	10,168	16,895
RHODE ISLAND	12,854	14,017	15,757	23,765	26,906	38,672	39,992	40,835	42,524	43,881	45,066	46,244
SOUTH CAROLINA	0	0	0	0	0	0	0	10,624	16,498	18,386	22,222	21,091
SOUTH DAKOTA	4,019	4,657	4,764	4,924	5,018	5,076	3,561	3,690	3,718	3,708	10,698	11,403
TENNESSEE	0	0	0	0	18,749	20,419	20,721	19,934	19,926	18,819	22,915	30,264
TEXAS	11,878	21,055	33,698	48,453	96,405	103,232	136,352	165,609	190,095	193,444	210,672	236,432
UTAH	16,262	14,746	16,006	21,565	27,717	28,379	28,157	26,930	24,088	22,625	20,096	19,237
VERMONT	15,599	17,013	18,044	20,661	21,895	22,973	24,322	25,624	24,791	25,356	26,475	28,464
VIRGIN ISLANDS	0	0	0	0	0	316	594	253	296	471	567	402
VIRGINIA	12,129	14,895	16,201	17,365	19,143	21,293	22,100	20,744	22,180	23,187	22,040	22,305
WASHINGTON	33,372	34,685	49,985	68,235	74,879	85,571	90,148	87,276	84,149	63,965	61,563	61,809
WEST VIRGINIA	6,180	4,930	4,490	4,262	4,115	4,160	4,704	4,230	4,336	5,164	5,320	5,546
WISCONSIN	12	31	7	54,137	55,829	54,576	59,744	58,071	50,714	50,894	42,514	59,332
WYOMING	0	0	0	416	1,366	1,271	1,119	818	776	864	1,113	1,337
NATIONAL TOTAL O	4 000 000	0.407.700	0.400.540	0.004.000	0.440.040	0.074.007	4 400 442	4.04.4.050	E 000 405	5 440 507	E 074 004	5 000 700
NATIONAL TOTALS	1,828,862	2,107,739	2,466,513	2,984,290	3,440,216	3,971,937	4,423,119	4,914,056	5,233,425	5,110,537	5,371,881	5,622,709

<sup>\*</sup> Subscriber data was not actually collected in 1997. USAC used estimated number of subscribers for all states.

<sup>\*\*</sup> Average number of subscribers reported for 1998 and 1999 for companies requesting reimbursement (including true-ups through April 2000. 99% of all eligible companies have reported to USAC for reimbursement at this time.

TABLE 2.6 LIFELINE ASSISTANCE ANNUAL PAYMENTS BY STATE OR JURISDICTION

STATE OR JURISDICTION	1988	1989	1990	1991	1992	1993	1994	1995	1996	1997	1998	1999	CUMULATIVE TOTAL
ALABAMA	0	0	0	0	0	0	0	56,744	372,371	602,521	1,449,303	1,584,031	4,064,970
ALASKA	0	0	0	0	0	0	24,330	55,101	69,116	73,941	205,648	372,631	800,767
AMERICAN SAMOA	0	0	0	0	0	0	0	0	0	0	8,167	26,893	35,060
ARIZONA	140,515	117,744	136,518	127,419	144,290	188,216	307,699	346,595	383,752	396,391	1,606,287	1,712,557	5,607,983
ARKANSAS	168,737	251,116	276,742	301,087	316,837	310,979	295,293	301,808	362,497	374,881	585,933	594,392	4,140,302
CALIFORNIA	20,016,990	29,082,569	32,228,252	36,072,671	40,381,514	47,512,283	52,461,134	57,460,181	62,231,440	63,011,988	244,372,835	249,492,762	934,324,619
COLORADO	559,027	405,491	173,248	751,056	843,519	802,077	775,750	727,801	829,354	942,972	1,860,917	2,077,440	10,748,652
CONNECTICUT	0	0	0	0	0	57,033	1,493,569	2,586,972	2,660,608	2,590,702	3,660,711	3,948,382	16,997,977
DELAWARE	0	0	0	0	0	0	0	0	0	0	23,198	38,185	61,383
DISTRICT OF COLUMBIA	92,964	112,180	99,980	90,500	128,348	312,684	429,396	313,998	293,322	318,368	0	876,337	3,068,077
FLORIDA	0	0	0	0	0	0	1,290,282	4,396,137	5,191,213	5,448,368	10,368,040	11,037,073	37,731,113
GEORGIA	0	0	0	794,088	2,247,925	2,764,461	3,003,777	3,315,787	3,383,638	3,164,320	6,187,332	6,308,652	31,169,980
GUAM	0	0	0	0	0	0	0	0	0	0	18,061	68,177	86,238
HAWAII	106,534	203,052	198,943	186,490	182,555	190,166	196,554	202,107	273,471	271,524	551,150	805,625	3,368,171
IDAHO	237,219	328,732	347,270	358,515	355,127	349,344	328,583	321,830	320,845	311,156	576,367	1,304,269	5,139,257
ILLINOIS	0	0	18	414,457	0	0	0	0	0	0	1,856,512	3,285,155	5,556,142
INDIANA	0	0	0	0	0	0	0	0	0	0	795,195	1,231,268	2,026,463
IOWA	0	0	0	0	0	0	0	0	0	0	161,566	409,165	570,731
KANSAS	0	0	0	0	0	0	0	0	0	38	340,226	474,877	815,141
KENTUCKY	0	0	0	0	0	0	0	0	0	0	315,271	2,032,532	2,347,803
LOUISIANA	0	0	0	0	0	0	0	0	0	0	379,066	680,967	1,060,033
MAINE	955,728	1,324,559	1,720,591	2,165,485	2,605,855	2,902,206	2,959,351	2,652,482	2,737,366	2,669,234	5,338,338	5,703,267	33,734,462
MARYLAND	93,757	120,042	220,346	216,947	213,303	221,574	218,052	211,819	180,079	166,473	317,814	326,288	2,506,494
MASSACHUSETTS	0	0	2,552,254	5,126,895	5,996,798	6,598,801	7,064,939	7,146,757	6,952,050	6,564,336	13,628,125	14,207,842	75,838,797
MICHIGAN	0	433,487	1,348,992	2,163,526	2,742,396	3,081,708	3,351,293	3,288,234	3,203,533	3,104,079	9,761,204	10,045,234	42,523,686
MINNESOTA	452,885	1,658,815	2,256,567	2,416,108	2,258,780	2,295,299	2,332,178	2,170,211	2,080,597	1,998,168	3,534,194	3,470,968	26,924,770
MISSISSIPPI	0	0	0	16,962	29,506	109,841	339,633	399,633	401,106	349,468	887,098	1,136,422	3,669,669
MISSOURI	488,662	633,736	620,605	648,102	711,138	699,011	653,539	590,212	486,547	435,466	551,102	754,501	7,272,621
MONTANA	144,515	192,095	234,696	228,885	234,046	266,870	281,441	290,312	328,627	319,745	677,995	822,939	4,022,166
NEBRASKA	0	0	0	0	0	0	0	0	0	0	619,118	809,272	1,428,390
NEVADA	20,499	113,400	122,289	134,038	147,595	172,658	194,440	206,654	196,662	215,016	214,714	754,020	2,491,985
NEW HAMPSHIRE	0	0	0	0	0	0	0	0	0	0	162,362	331,956	494,318
NEW JERSEY	0	0	0	0	0	0	0	0	0	0	317,708	404,857	722,565
NEW MEXICO	318,373	465,455	528,392	615,450	744,810	1,167,110	1,357,828	1,216,787	1,264,979	1,273,169	2,620,225	2,875,429	14,448,007
NEW YORK	4,104,279	8,917,964	11,253,994	15,649,754	18,295,637	20,970,135	23,844,744	27,188,016	30,924,772	29,327,216	54,776,809	51,472,733	296,726,053
NORTH CAROLINA	521,322	681,469	637,444	647,593	875,130	962,905	1,003,092	922,046	972,403	948,969	2,443,055	3,755,503	14,370,931
NORTH DAKOTA	25	159	299,829	438,302	447,187	421,896	412,255	378,733	333,434	309,496	876,274	908,229	4,825,819
NORTHERN MARIANA ISLANDS	0	0	0	0	0	0	0	0	0	0	10,659	30,391	41,050
OHIO	240,387	643,659	643,996	650,084	1,304,827	1,963,353	2,293,070	2,409,791	2,366,359	2,535,383	5,390,963	7,098,397	27,540,269
OKLAHOMA	0	0	0	0	0	0	0	0	10	900	106,526	168,808	276,244
OREGON	516,432	891,600	894,729	944,221	1,044,746	1,175,398	1,262,606	1,499,920	1,479,004	1,310,954	2,381,568	2,483,848	15,885,026
PENNSYLVANIA	0	0	0	0	0	0	0	0	87,639	298,771	1,742,564	3,011,977	5,140,951
PUERTO RICO	0	0	0	0	0	0	0	0	0	0	587,156	1,064,389	1,651,545
RHODE ISLAND	404,621	571,349	643,660	960,213	1,111,414	1,487,776	1,693,628	1,713,982	1,772,985	1,843,008	3,776,998	3,898,361	19,877,995
SOUTH CAROLINA	0	0	0	0	0	0	0	264,326	647,296	772,226	1,825,532	1,735,670	5,245,050
SOUTH DAKOTA	65,802	190,399	201,953	207,281	211,499	214,402	160,110	156,115	152,834	155,737	674,584	731,494	3,122,210
TENNESSEE	0	0	0	0	506,187	844,079	881,488	837,524	841,342	790,409	1,874,811	2,522,540	9,098,380
TEXAS	126,953	800,535	1,120,002	1,736,759	3,576,193	4,181,609	5,335,092	6,723,118	7,776,103	8,124,667	17,624,701	20,318,198	77,443,930
UTAH	468,875	381,945	609,049	874,025	1,161,879	1,203,870	1,208,738	1,179,200	1,057,483	950,263	1,699,274	1,663,687	12,458,288
VERMONT	486,211	691,848	755,646	858,766	924,333	979,697	1,041,838	1,094,178	1,039,649	1,064,932	2,214,987	2,402,458	13,554,543
VIRGIN ISLANDS	O .	0	0	704.097	792 595	5,753	29,075	22,459	14,293	19,779	49,229	40,225	180,813
VIRGINIA	328,559	599,744	669,972	704,087	782,585	907,400	920,012	912,437	911,374	973,851	1,789,384	1,858,165	11,357,570
WASHINGTON	722,883	858,824	1,474,869	2,199,086	2,524,658	2,997,455	2,966,094	2,813,846	2,743,597	2,686,537	4,182,773	4,960,169	31,130,791
WEST VIRGINIA	169,363	206,163	192,927	181,082	175,309	188,356	206,594	190,638	176,422	216,891	367,974	383,484	2,655,203
WISCONSIN	124	117	234	217,958	482,544	521,821	617,261	676,880	653,204	610,732	2,767,939	3,879,309	10,428,123
WYOMING	0	0	0	5,833	57,652	54,640	49,077	36,101	33,007	36,306	93,464	113,024	479,104
INDUSTRY TOTAL	31.952.241 <sup>1</sup>	50 979 248 <sup>2</sup>	62,464,007 <sup>2</sup>	70 402 725 2	93.766.122 2	100 000 000 2	100 000 005 2	127 277 472 2	140 406 202 2	147 570 254 2	424 200 000 3	444 505 404 3	4 940 299 702
INDUSTRY TOTAL	31,952,241	50,878,248 2	02,404,007	79,103,725 <sup>2</sup>	93,700,122	109,082,866 2	123,283,835 <sup>2</sup>	137,277,472 2	148,186,383 <sup>2</sup>	147,579,351 <sup>2</sup>	421,209,006 <sup>3</sup>	444,505,424 3	1,849,288,702

<sup>1</sup> Amounts are based on local carrier's actuals.
2 Payments are final and not subject to further adjustment.
3 Dollars reported are for companies requesting reimbursement. Approximately 99% have reported at this time. Data includes true-ups submitted through 4/2000. Lifeline dollars for 1998 and 1999 include toll limitation services (TLS) and presubscribed interexchange carrier charges (PICC).

TABLE 2.7 LIFELINE PAYMENTS BY STUDY AREA

STUDY ARE	ANAME	1989	1990	1991	1992	1993	1994	1995	1996	1997	1998	1999	CUMULATIVE TOTAL
	ALABAMA												
250281	CONTEL SOUTH - AL DBA GTE AL	0	0	0	0	0	0	0	227	5,660	20,261	29,809	55,957
250282	BLOUNTSVILLE TEL CO	0	0	0	0	0	0	0	0	2.698	6.168	6,382	15,248
250283	BRINDLEE MOUNTAIN TEL CO	0	0	0	Ô	0	Ö	Õ	1,982	6,636	16,919	18,935	44,472
250284	BUTLER TEL CO	0	0	0	0	0	0	0	0	0	5,019	7,456	12,475
250285	CASTLEBERRY TEL CO	0	0	Ö	0	0	0	0	1,449	1,814	3,423	4,578	11,264
250290	FARMERS TEL COOP - AL	0	0	0	0	0	0	0	9,802	18,895	37,016	44,380	110,093
250293	GTE SOUTH - AL	0	0	0	Ô	0	o O	Õ	457	7,610	29.503	42.801	80,371
250298	GULF TEL CO - AL	0	0	0	0	0	0	0	2,717	5,435	10,123	4,893	23,168
250299	HAYNEVILLE TEL CO	0	0	0	0	0	0	0	1,982	4,654	11,582	13,370	31,588
250300	HOPPER TEL CO INC	0	0	0	0	0	0	0	0	4.232	8.043	11,172	23.447
250301	FRONTIER-LAMAR CNTY	0	0	0	0	0	0	0	210	815	1,211	1,456	3,692
250301	ALLTEL ALABAMA	0	0	0	0	0	0	0	2,252	4,657	10,057	10,944	27,910
250302	MILLRY TEL CO	0	0	0	0	0	0	0	2,939	7,626	21,308	25,508	57,381
250304	MON-CRE TEL COOP INC	0	0	0	0	0	0	0	2,939	1,440	4,186	5,957	11,583
250306	FRONTIER COMMAL	0	0	0	0	0	0	0	2,205	4,974	11,511	12,264	30,954
250308	NEW HOPE TEL COOP - AL	0	0	0	0	0	0	0	2,336	5,141	8,122	9,214	24,813
250306	OAKMAN TEL CO	0	0	0	0	0	0	0	2,336 222	671	1.591	9,214 1,495	3.979
250311	OTELCO TEL (ONEONTA TEL CO)	0	0	0	0	0	0	0	1,036	1,382	10,714	10,997	-,
250312	PEOPLES TEL CO	0	0	0	0	0	0	0	1,036	1,362	18,263	23,404	24,129 41,667
		0	0	•	0	0	0	0	•				
250315	PINE BELT TEL CO	-	-	0	O	-	-	o o	1,688	3,305	3,046	3,442	11,481
250316	RAGLAND TEL CO	0	0	0	0	0	0	0	0	1,594	2,324	2,135	6,053
250317	ROANOKE TEL CO	0	0	0	0	0	0	0	0	0	2,338	3,241	5,579
250318	FRONTIER COMM-SOUTH	0	0	0	0	0	0	0	1,680	3,853	8,709	10,109	24,351
250322	UNION SPRINGS TEL CO	0	0	0	0	0	0	0	3,016	7,880	16,865	19,383	47,144
255181	SO CENTRAL BELL-AL	0	0	0	0	0	0	56,744	336,171	501,549	1,181,001	1,260,706	3,336,171
	ALABAMA TOTALS	0	0	0	0	0	0	56,744	372,371	602,521	1,449,303	1,584,031	4,064,970
	ALASKA												
613000	ACS, INC. d/b/a ANCHORAGE TEL UTILITY	0	0	0	0	0	24,330	55,101	69,116	73,941	132,552	147,098	502,138
613003	BRISTOL BAY TEL COOP	0	0	0	0	0	0	0	0	0	2,218	6,293	8,511
613004	BUSH-TELL INC.	0	0	0	0	0	0	0	0	0	0	707	707
613005	CIRCLE UTILITIES	0	0	0	0	0	0	0	0	0	35	104	139
613006	COPPER VALLEY TEL COOP	0	0	0	0	0	0	0	0	0	1,418	8,641	10,059
613007	CORDOVA TELEPHONE COOP	0	0	0	0	0	0	0	0	0	208	879	1,087
613008	PTI COMM OF ALASKA	0	0	0	0	0	0	0	0	0	6,562	15,815	22,377
613009	GTE ALASKA	0	0	0	0	0	0	0	0	0	1,920	14,273	16,193
613010	TEL UTIL-NORTHLAND (GLACIER STATE)	0	0	0	0	0	0	0	0	0	1,818	17,980	19,798
613011	INTERIOR TEL CO INC	0	0	0	0	0	0	0	0	0	472	1,628	2,100
613012	TEL UTIL OF ALASKA (JUNEAU & DOUGLAS)	0	0	0	0	0	0	0	0	0	151	1,566	1,717
613013	KETCHIKAN PUBLIC UTILITIES	0	0	0	0	0	0	0	0	0	4,784	7,931	12,715
613015	MATANUSKA TEL ASSOC	0	0	0	0	0	0	0	0	0	14,285	37,955	52,240
613016	MUKLUK TEL CO INC	0	0	0	0	0	0	0	0	0	154	1,351	1,505
613017	ALASKA TEL CO	0	0	0	0	0	0	0	0	0	62	1,593	1,655
613018	NUSHAGAK TEL COOP	0	0	0	0	0	0	0	0	0	2,505	4,053	6,558
613020	TEL UTIL-NORTHLAND (SITKA TEL CO)	0	0	0	0	0	0	0	0	0	394	1,825	2,219
613022	TELEPHONE UTILITIES OF ALASKA	0	0	0	0	0	0	0	0	0	0	14	14
613023	UNITED UTILITIES INC	0	0	0	0	0	0	0	0	0	35,668	101,956	137,624
613025	YUKON TEL CO INC	0	0	0	0	0	0	0	0	0	442	899	1,341
613026	NORTH COUNTRY TELEPHONE CO.	0	0	0	0	0	0	0	0	0	0	14	14
613028	SUMMIT TEL & TEL CO OF ALASKA	0	0	0	0	0	0	0	0	0	0	56	56
	ALASKA TOTALS	0	0	0	0	0	24,330	55,101	69,116	73,941	205,648	372,631	800,767
670000	AMERICAN SAMOA	0	0	0	0	0	0	0	0		0.407	00.000	25.222
673900	AMERICAN SAMOA TELECOM AUTHORITY	0	0	0	0	0	0	0	0	0	8,167	26,893	35,060
	AMERICAN SAMOA TOTALS	0	0	0	0	0	0	0	0	0	8,167	26,893	35,060
	ARIZONA												

TABLE 2.7 LIFELINE PAYMENTS BY STUDY AREA

STUDY AREA	A NAME	1989	1990	1991	1992	1993	1994	1995	1996	1997	1998	1999	CUMULATIVE TOTAL
452171	ARIZONA TELEPHONE CO	6	30	55	36	118	106	63	24	24	109	152	723
452171 452172	CITIZENS UTILITIES RURAL CO	3,761	3,379	3,238	3,513	4,440	4,328	4,376	4,215	4,357	167,231	202,894	405,732
452172 452174	SOUTHWESTERN TEL CO	3,761	3,379	3,236	3,513	4,440	4,320	4,370	4,213	4,337	912	1,692	2,643
452174	CENTURY TEL OF THE SW - AZ	6	24	40	58	56	51	60	52	48	287	532	1,214
452175 452176	COPPER VALLEY TEL	0	0	0	0	0	0	0	0	0	2,524	4,065	6,589
452176 452176	VALLEY TEL COOP - AZ	0	0	0	0	0	0	0	0	0	1.172	2,187	3,359
		-		-	-	-	-	-	0	0			
452177	CON. WEST DBA GTE AZ	4,878	5,920	5,641	5,029	9,624	7,693	0	-		1,462	0	40,247
452179	GILA RIVER TELECOMM., INC.	0	0	0	0	0	0	0	0	0	1,462	4,439	5,901
452200	FORT MOJAVE TEL INC	0	0	0	0	0	0	0	0	0	853	736	1,589
452226	MIDVALE - AZ	0	0	0	0	0	0	0	0	0	_ 5	0	
452302	CONTEL CALIF - AZ	705	810	767	775	953	1,034	949	906	764	555	4,301	12,519
453334	TABLE TOP TEL CO	0	0	0	0	0	0	0	0	0	1,805	2,163	3,968
454426	CITIZENS-ARIZONA	0	0	0	0	0	0	0	0	0	58,323	63,342	121,665
454449	NAVAJO COMM CO - AZ	0	0	8	56	96	96	40	0	0	19,012	25,022	44,330
455101	US WEST - AZ	108,349	126,355	117,670	134,823	172,929	294,391	341,107	378,555	391,198	1,352,037	1,401,032	4,818,446
	ARIZONA TOTALS	117,744	136,518	127,419	144,290	188,216	307,699	346,595	383,752	396,391	1,606,287	1,712,557	5,467,468
	ARKANSAS	_				_		_		_			
401691	ALLTEL ARKANSAS INC	0	0	0	0	0	0	0	0	0	5,208	15,563	20,771
401692	ARKANSAS TEL CO INC	0	0	0	0	0	0	0	0	0	123	332	455
401697	CENTRAL ARKANSAS TEL	0	0	0	0	0	0	0	0	0	50	203	253
401698	CLEVELAND COUNTY TEL	0	0	0	0	0	0	0	0	0	22	72	94
401699	DECATUR TELEPHONE CO INC- AR	0	0	0	0	0	0	0	0	0	0	15	15
401705	CENTURYTEL OF ARKANSAS	0	0	0	404	848	960	1,257	1,416	1,586	5,585	11,924	23,980
401709	MADISON COUNTY TEL. CO. INC.	0	0	0	0	0	0	0	0	0	0	150	150
401711	CENTURYTEL OF MOUNTAIN HOME	0	0	0	0	0	0	0	0	0	1,795	7,971	9,766
401718	PRAIRIE GROVE TEL CO	0	0	0	0	0	0	0	0	0	30	140	170
401720	CENTURYTEL OF REDFIELD	0	0	0	0	0	0	0	0	0	28	291	319
401722	E. RITTER TEL CO	0	0	0	0	0	0	0	0	0	8,323	11,241	19,564
401724	SW ARKANSAS TEL COOP	0	0	0	0	0	0	0	0	0	660	953	1,613
401726	TRI-COUNTY TEL CO-AR	0	0	0	Ô	0	0	0	0	0	6,882	6.762	13,644
401727	CENTURY TEL. OF SOUTH AR, INC.	n n	0	0	0	0	0	0	0	0	0,002	305	305
401730	CONTEL AR DBA GTE AR	0	ő	0	0	0	0	3,019	7,787	8,155	23,958	29,213	72,132
401733	YELCOT TEL CO INC	0	0	0	0	0	0	0,015	7,707	0,139	988	1,781	2,769
401733	CONTEL KS DBA GTE AR	0	0	0	0	0	0	446	1,033	1,058	6.763	8.265	17,565
402080	GTE SOUTHWEST - AR	0		0	0	0	0		25,730	,	-,	-,	
405211	SOUTHWESTERN BELL-AR		0	•	•	•	•	26,226		26,884	81,385	83,743	243,968
405211	SOUTHWESTERN BELL-AR	251,116	276,742	301,087	316,433	310,131	294,333	270,860	326,531	337,198	444,133	415,468	3,544,032
	ARKANSAS TOTALS	251,116	276,742	301,087	316,837	310,979	295,293	301,808	362,497	374,881	585,933	594,392	3,971,565
542301	CALIFORNIA CALAVERAS TEL CO	2,853	3,426	3,705	3,973	4,212	4,491	4,233	5,687	6,123	18,278	16,791	73,772
				,	,		,			,	,		
542302	CONTEL OF CALIF - CA	747,339	770,873	830,666	938,044	980,930	970,415	1,052,288	1,298,382	1,487,455	5,258,623	5,108,796	19,443,811
542304	C P NATIONAL CORP-CA	50,811	56,759	64,931	68,222	71,460	74,562	87,778	0	0	0	0	474,523
542308	CITIZENS UTIL OF CA	165,566	183,386	195,675	208,567	214,416	221,092	246,600	276,002	347,419	1,089,802	1,134,537	4,283,062
542311	CAL-ORE TEL CO	10,580	11,103	12,218	12,871	12,775	14,100	13,848	14,581	15,882	64,793	65,250	248,001
542313	DUCOR TELEPHONE	2,631	3,202	3,870	4,211	4,875	5,108	5,552	6,733	7,329	27,486	30,394	101,391
542315	EVANS TEL CO	28,072	31,200	31,009	35,027	40,570	43,971	42,557	49,281	53,631	203,533	190,960	749,811
542318	FORESTHILL TEL CO INC	3,026	3,183	3,074	3,793	3,815	3,765	3,202	3,009	3,375	12,779	0	43,021
542319	GTE CALIFORNIA - CA	4,795,025	5,133,387	5,892,337	5,852,716	6,871,266	7,515,693	8,641,356	9,709,206	10,588,230	43,145,414	42,322,236	150,466,866
542321	HAPPY VALLEY TEL CO	10,265	9,475	9,576	8,951	10,198	12,109	14,354	16,874	17,267	70,852	65,361	245,282
542322	HORNITOS TEL CO	1,478	1,603	1,487	1,157	1,144	1,590	1,913	2,250	2,018	6,712	7,028	28,380
542323	WINTERHAVEN TEL CO	8,215	6,957	7,321	8,036	8,944	9,476	9,767	8,749	8,568	39,558	41,881	157,472
542324	KERMAN TELEPHONE CO	27,986	30,674	32,846	35,197	37,055	38,282	39,984	40,397	48,416	171,532	179,115	681,484
542332	THE PONDEROSA TEL CO	17,839	16,191	16,273	17,302	17,231	15,998	18,276	20,488	20,985	84,082	80,731	325,396
542334	ROSEVILLE TEL CO	83,695	90,749	102,944	131,885	133,722	151,817	167,000	188,976	186,067	755,799	741,040	2,733,694
542338	SIERRA TELEPHONE CO	50,880	56,747	63,102	66,942	72,005	75,866	74,677	77,797	80,052	326,814	334,971	1,279,853
542339	THE SISKIYOU TEL CO	13,619	13,924	14,700	16,726	18,086	18,413	19,781	21,074	21,418	79,002	90,067	326,810
542343	THE VOLCANO TEL CO	11,339	8,374	9,111	10,139	12,654	14,860	15,248	17,332	20,516	80,822	82,497	282,892
542344	GTE WEST COAST - CA	25,857	26,696	29,384	36,846	41,164	42,467	41,821	40,229	43,071	158,823	167,736	654,094
	PINNACLES TEL CO	108	186	196	217	223	201	273	288	300	1,201	1,190	4,383

TABLE 2.7 LIFELINE PAYMENTS BY STUDY AREA

STUDY ARE	A NAME	1989	1990	1991	1992	1993	1994	1995	1996	1997	1998	1999	CUMULATIVE TOTAL
543402	CITIZENS GOLDEN STATE	0	0	0	0	0	0	0	78,527	87,071	305,711	248,431	719,740
544342	CITIZENS TUOLUMNE	23,785	26,148	27,330	28,839	29,776	30,649	30,732	31,299	34,746	120,578	92,416	476,298
545170	PACIFIC BELL	23,001,600	25,744,009	28,720,916	32,891,853	38,925,762	43,196,209	46,928,941	50,324,279	49,932,049	192,350,641	198,491,334	730,507,593
	CALIFORNIA TOTALS	29,082,569	32,228,252	36,072,671	40,381,514	47,512,283	52,461,134	57,460,181	62,231,440	63,011,988	244,372,835	249,492,762	914,307,629
	COLORADO												0
461835	SUNFLOWER TEL - CO	0	0	0	0	0	0	0	0	0	105	182	287
462181	BIJOU TEL COOP ASSOC	0	0	86	657	494	495	393	729	954	973	1,022	5,803
462182	BLANCA TEL CO	0	0	99	681	560	487	435	445	688	1,372	1,974	6,741
462184	DELTA COUNTY TEL CO	0	0	0	0	790	1,692	1,751	2,984	4,482	8,953	10,806	31,458
462185	CENTURYTEL OF EAGLE	0	0	552	1,094	1,056	894	51,283	61,377	68,723	134,950	155,319	475,248
462186	EASTERN SLOPE RURAL TEL ASSN	0	0	0	0	423	1,551	1,485	2,057	2,412	4,352	4,865	17,145
462187	EL PASO COUNTY MUTUAL TEL CO	0	0	674	1,467	1,384	1,333	1,434	1,631	1,794	3,857	4,284	17,858
462188	FARMERS TEL CO - COLORADO	0	0	0	56	78	16	0	0	253	422	499	1,324
462190	HAXTUN TEL CO	0	0	0	0	0	0	0	0	0	2,156	2,123	4,279
462192	BIG SANDY TELECOM	0	0	99	835	535	574	516	554	552	651	1,085	5,401
462193	NUCLA-NATURITA TEL CO	0	0	0	565	495	534	518	460	509	1,092	1,344	5,517
462194	NUNN TEL CO	0	0	0	0	0	0	0	0	0	42	231	273
462196	PEETZ COOP TEL CO	0	0	8	84	81	84	84	84	84	168	168	845
462197	PHILLIPS COUNTY TEL	0	0	46	769	672	626	541	621	864	871	844	5,854
462198	PINE DRIVE TEL CO	0	0	0	0	0	0	0	0	312	301	315	928
462199	PLAINS COOP TEL ASSN	0	0	96	1,336	1,476	846	531	714	875	1,736	2,156	9,766
462201	RICO TEL CO	0	0	0	0	0	0	0	28	48	21	0	97
462202	ROGGEN TEL COOP CO	0	0	0	0	45	42	42	42	41	84	84	380
462203	RYE TEL CO INC	0	0	295	796	751	749	787	833	846	1,140	1,495	7,692
462204	COLUMBINE ACQ CORP	0	0	0	42	655	486	612	756	1,071	1,789	2,579	7,990
462207	STRASBURG TEL CO	0	0	0	0	42	151	121	237	241	519	889	2,200
462208	CENTURYTEL OF COLORADO	0	0	0	0	0	0	0	0	0	2,543	3,859	6,402
462209	WIGGINS TEL. ASSOC.	0	0	0	0	0	0	0	0	0	0	308	308
465102	US WEST - CO	405,491	173,248	749,101	835,137	792,540	765,190	667,268	755,802	858,223	1,692,820	1,881,009	9,575,829
	COLORADO TOTALS	405,491	173,248	751,056	843,519	802,077	775,750	727,801	829,354	942,972	1,860,917	2,077,440	10,189,625
	CONNECTICUT												0
132454	THE WOODBURY TEL CO	0	0	0	0	0	2,286	6,169	6,473	6,107	8,770	10,651	40,456
135200	SOUTHERN NEW ENGLAND TEL	0	0	0	0	57,033	1,491,283	2,580,803	2,654,135	2,584,595	3,651,941	3,937,731	16,957,521
	CONNECTICUT TOTALS	0	0	0	0	57,033	1,493,569	2,586,972	2,660,608	2,590,702	3,660,711	3,948,382	16,997,977
	DELAWARE												
565010	BELL ATLANTIC - DE	0	0	0	0	0	0	0	0	0	23,198	38,185	61,383
	DELAWARE TOTALS	0	0	0	0	0	0	0	0	0	23,198	38,185	61,383
575020	DISTRICT OF COLUMBIA BELL ATLANTIC - DC	112,180	99,980	90,500	128,348	312,684	429,396	313,998	293,322	318,368	0	876,337	2,975,113
010020	DISTRICT OF COLUMBIA TOTALS	112,180	99,980	90,500	128,348	312,684	429,396	313,998	293,322	318,368	0	876,337	2,975,113
		112,100	99,960	90,500	120,340	312,004	429,396	313,996	293,322	310,300	U	0/0,33/	2,975,113
	FLORIDA			_	_	_	_	_	_	_			
210291	GTC, INC. (FLORALA TEL CO)	0	0	0	0	0	0	0	0	0	1,040	1,415	2,455
210318	FRONTIER COMM-SOUTH	0	0	0	0	0	0	0	0	0	2,149	3,439	5,588
210328	GTE FLORIDA INC	0	0	0	0	0	0	65,551	383,481	503,556	1,205,917	1,605,941	3,764,446
210329	GTC, INC. (GULF TEL CO)	0	0	0	0	0	0	0	0	0	10,100	23,281	33,381
210331	INDIANTOWN SYSTEM (ITS TELECOM)	0	0	0	0	0	0	0	161	197	125	15.024	483
210335	NORTHEAST FLORIDA TEL CO	0	0	0	0	0	0	0	0	0	5,048	15,034	20,082
210336 210338	ALLTEL FLORIDA	0	0	0	0	0	0	0	0 328	0 313	10,942 1.785	56,641 6.947	67,583 9.373
210338	QUINCY TEL CO-FL DIV GTC, INC. (ST. JOSEPH TEL)	0	0	0	0	0	0	0	328 0	0	1,785	- , -	9,373 43,351
210339	SPRINT-FLORIDA INC	0	0	0	0	0	0	426	42.335	36,690	15,010	28,341 0	43,351 92,114
Z 10340	SPRINT-FLORIDA INC	0	0	0	0	0	0	3,846	42,335 95,937	116,729	342,664	446,313	1,005,489

TABLE 2.7 LIFELINE PAYMENTS BY STUDY AREA

STUDY ARE	A NAME	1989	1990	1991	1992	1993	1994	1995	1996	1997	1998	1999	CUMULATIVE TOTAL
215191	BELL SOUTH - FL	0	0	0	0	0	1,290,282	4,326,314	4,668,971	4,790,883	8,760,597	8,849,721	32,686,768
	FLORIDA TOTALS	0	0	0	0	0	1,290,282	4,396,137	5,191,213	5,448,368	10,368,040	11,037,073	37,731,113
	GEORGIA												
220324	VALLEY TEL CO	0	0	0	0	0	0	0	152	413	0	0	565
220338	QUINCY TEL CO-GA DIV	0	0	0	0	0	0	0	0	0	97	256	353
220346	BLUE RIDGE TEL CO	0	0	0	0	0	0	0	0	0	438	2,717	3,155
220347	BRANTLEY TEL CO	0	0	0	0	0	0	0	0	0	4627	6,244	10,871
220348 220351	BULLOCH CNTY. RURAL TEL. COOP. CAMDEN TEL. & TEL. CO., INCGA	0	0	0 0	0	0	0	0	0	0	0	421 2,574	421 2,574
220351	CITIZENS TEL CO - GA	0	0	0	0	0	0	0	0	0	456	2,574 1,187	2,574 1,643
220356	COASTAL UTILITIES INC	0	0	0	0	0	0	0	0	0	4.322	13.092	17.414
220357	ALLTEL GEORGIA INC	Ö	Ö	Ö	0	0	0	0	29	1,239	5,911	26,034	33,213
220358	DARIEN TEL CO	0	0	0	0	0	0	0	0	0	15	0	15
220362	FRONTIER COMM OF FAIRMOUNT	0	0	0	0	0	0	0	0	0	1,299	1,500	2,799
220364	GEORGIA TELEPHONE CORP	0	0	0	0	0	0	0	0	0	157	1,951	2,108
220365	GLENWOOD TEL. CO.	0	0	0	0	0	0	0	0	0	0	339	339
220368	HART TEL CO INC	0	0	0	0	0	0	0	0	0	187	2,112	2,299
220371	INTERSTATE TEL CO	0	0	0	0	0	0	0	0	530	0	0	530
220375 220376	NELSON-BALL GROUND TEL CO PEMBROKE TEL CO	0	0 0	0	0	0	0	0	0	0	143 4	730 0	873
220377	PINELAND TEL COOP	0	0	0	0	0	0	0	0	0	606	2,505	3,111
220377	PLANTERS RURAL TEL COOP	0	0	0	0	0	0	0	0	0	4	30	3,111
220380	PROGRESSIVE RURAL TEL COOP	0	0	0	0	0	0	0	0	0	0	0	0
220382	RINGGOLD TEL CO	0	Ō	Ō	Ō	0	Ō	Ō	Ō	0	1,809	2,784	4,593
220386	STANDARD TEL CO	0	0	0	0	0	0	0	0	0	1,012	1,104	2,116
220387	FRONTIER COMM. OF GEORGIA	0	0	0	0	0	0	0	0	0	2,299	2,197	4,496
220392	WAVERLY HALL TEL CO	0	0	0	0	0	0	0	0	0	30	325	355
223036	GEORGIA ALLTEL TELECOM	0	0	0	0	0	0	0	0	0	10,532	51,074	61,606
223037	ALLTEL GEORGIA COMM	0	0	0	0	0	0	0	0	0	33,328	122,158	155,486
225192	BELL SOUTH - GA	0	0	794,088	2,247,925	2,764,461	3,003,777	3,315,787	3,383,457	3,162,138	6,120,056	6,067,318	30,859,007
	GEORGIA TOTALS	0	0	794,088	2,247,925	2,764,461	3,003,777	3,315,787	3,383,638	3,164,320	6,187,332	6,308,652	31,169,980
	GUAM									_			
663800	GUAM TELEPHONE AUTHORITY	0	0	0	0	0	0	0	0	0	18,061	68,177	86,238
	GUAM TOTALS	0	0	0	0	0	0	0	0	0	18,061	68,177	86,238
623100	HAWAII GTE HAWAIIAN TEL. CO	203,052	198,943	186,490	182,555	190,166	196,554	202,107	273,471	271,524	551,150	805,625	3,261,637
020100													
	HAWAII TOTALS	203,052	198,943	186,490	182,555	190,166	196,554	202,107	273,471	271,524	551,150	805,625	3,261,637
472213	IDAHO	617	F00	620	620	500	E70	FOT	220	2.692	E E 77	12.000	27.027
472213 472215	ALBION TEL CO INC CAMBRIDGE TEL CO - ID	617 451	590 691	636 811	636 931	593 875	573 1,018	505 947	336 739	3,682 1,283	5,577 1,559	13,862 2,177	27,607 11,482
472215 472215	COUNCIL TELEPHONE CO	451	091	0	931	8/5	1,018	947	739	1,283	1,559 579	2,177 3,950	4,529
472218	CUSTER TEL COOP	1,029	1,092	1,075	915	1,050	1,091	1,041	971	1,056	1,462	2,842	13,624
472220	FILER MUTUAL TEL CO-ID	1,361	1,411	1,746	1,974	1,700	1,473	1,465	1,337	1,104	420	4,858	18,849
472221	FARMERS MUTUAL TEL LTD - ID	2,716	2,413	2,391	2,180	2,245	2,264	2,406	2,142	1,692	4,235	8,099	32,783
472222	FREMONT TELCOM	0	0	0	0	0	0	0	0	3,156	6,167	19,310	28,633
472223	CENTURYTEL OF THE GEM STATE-ID	1,622	1,628	1,294	1,032	839	993	1,052	1,014	843	1,659	2,562	14,538
472225	CENTURYTEL - ID	4,058	3,458	3,200	3,670	3,798	3,483	3,989	4,067	3,757	6,622	9,083	49,185
472226	MIDVALE TEL EXCH INC	566	612	590	612	697	594	648	699	646	0	0	5,664
472227	MUD LAKE TEL COOP	489	592	628	588	654	709	544	376	384	684	1,933	7,581
472230 472231	POTLATCH TEL CO INC PROJECT MUTUAL TEL COOP ASSN	1,722 7,394	1,663 6.932	1,703 7.872	1,454 8.177	1,306 7.746	1,150 8.743	1,097 8.345	883 7.115	795 6.500	1,582 15,223	3,035 27.846	16,390 111.893
472231	DIRECT COMM ROCKLAND	7,394 309	305	361	352	602	644	6,345 588	7,115 442	420	15,223	27,646 812	5,119
472232	RURAL TEL CO - ID	0	0	385	49	58	48	81	134	121	185	147	1,208
472234	TROY TELEPHONE CO	206	296	336	322	356	320	285	239	199	336	1,019	3,914

TABLE 2.7 LIFELINE PAYMENTS BY STUDY AREA

477422  N.AND TELCO - ID	STUDY AREA	A NAME	1989	1990	1991	1992	1993	1994	1995	1996	1997	1998	1999	CUMULATIVE TOTAL
477426   STENORTHURST INCID   07.303   72.761   72.521   68.165   64.105   30.405   32.763   32.005   32.103	472295	SILVER STAR TEL-ID	458	439	309	282	255	252	329	340	1,072	518	637	4,891
477427 CTUEST STEELCOM 10 0 0 0 0 0 0 0 15 154 168 168 215 81 477427 CTUEST STEELCOM 10 0 0 0 0 0 0 0 14375 33.51	472295	COLUMBINE dba TETON TELECOM	-	0	0	0	0	0	0	0	0		3,906	6,293
## 1791 US WEST, INC 10 MOUNTAIN PELL-ID			67,333	72,761	72,521	68,165	64,105	30,405	32,703				216,980	839,891
#75100 US WEST, INC10 (MOUNTAIN BELL- ID) 24,864			-	•	-	•	U	· ·						786
### ### ### ### ### ### ### ### ### ##			-	•	•	•	•							209,008
ILLNOIS														1,433,043
NUMBER   COOP	475162	U S WEST, INC ID (PACIFIC NW BELL - ID)	213,537	226,884	237,092	235,332	232,184	222,607	209,014	185,236	170,790	36,344	86,107	2,055,127
349778   ADMASTEL COOP		IDAHO TOTALS	328,732	347,270	358,515	355,127	349,344	328,583	321,830	320,845	311,156	576,367	1,304,269	4,902,038
340978   ALHAMBRA GRANTFORK TELCO	240076		0	0	22	0	0	0	0	0	0	967	1.041	0 2,841
34989   CAMBRIDGE TEL COIL   0			•	-		•	•	•	•					767
340984   CASS COUNTY TELEPHONE CO						•			•					508
349985   SPRINTCENTRAL - IL   0			-	-		-	-	-	-	-	-			2,671
349993   CROSSVILLE TELCO			-	-		•	-	-	•	-	-		,	41,077
34998   FRONTIER COMM OFDEPUE   0			•		,	•	ŭ	•	•	-		,	-	1,059
341003   EGYPTIAN COOP ASSN   0   0   56   0   0   0   0   0   0   0   0   0			ū	-		•	•	•	•	•	-			726
341004   EL PASO TEL CO.   0   0   0   0   0   0   0   0   0			Ô	-		0	•	•	0	0	•			968
341009   C-R TEL CO			ū	•		•	•	•	•	•	•			220
341011   FRONTIER COMM OF LAKESIDE   0			0	0		0		0	0					501
341015   STENORTH - IL			0	0	-	0	0	0	0	0	-			273
341016 GENESEO TEL CO 0 0 0 0 0 0 0 0 0 0 0 0 0 0 0 525 876 341020 GRAFTON TEL CO 0 0 0 0 0 0 0 0 0 0 0 0 0 555 459 341020 GRAFTON TEL CO 0 0 0 0 0 0 0 0 0 0 0 0 0 0 0 0 0 0			0	0	72.043	0	0	0	0	0				579,093
341020   GRAPTON TEL CO			0	Ö	,	Ö	0	0	0	0				1,501
341023   GRIDLEY TEL CO	341017	GLASFORD TEL CO	0	0	0	0	0	0	0	0	0	155	459	614
341024   HAMILTON CITY TEL COOP	341020	GRAFTON TEL CO	0	0	0	0	0	0	0	0	0	243	692	935
341024   HAMILTON CITY TEL COOP	341023	GRIDLEY TEL CO	0	0	41	0	0	0	0	0	0	239	367	647
341025   SHAWNEE TELEPHONE CO			0	0	91	0	0	0	0	0	0			675
HENRY COUNTY TEL CO	341025		0	0	322	0	0	0	0	0	0	2,132	3,187	5,641
341032   HOME TEL CO-ST JACOB   0	341026	HARRISONVILLE TEL CO	0	0	0	0	0	0	0	0	0	4,149	9,752	13,901
341036 CONTEL IL DBA GTE IL 0 0 7,550 0 0 0 0 0 0 39,522 97,122 341036 IL CONSOLIDATED TEL 0 0 3,443 0 0 0 0 0 0 55,299 116,601 341038 FRONTIER COMM OF ILLINOIS 0 0 0 0 0 0 0 0 0 0 0 55,299 116,601 341038 FRONTIER COMM OF ILLINOIS 0 0 0 0 0 0 0 0 0 0 0 0 0 0 0 0 0 390 619 341043 LAHARPE TEL CO INC 0 0 0 0 0 0 0 0 0 0 0 0 0 0 0 0 0 0 0	341029	HENRY COUNTY TEL CO	0	0	0	0	0	0	0	0	0	145	311	456
341037   IL CONSOLIDATED TEL   0 0 0 3,443   0 0 0 0 0 0 0 0 55,299   116,601	341032	HOME TEL CO-ST JACOB	0	0	34	0	0	0	0	0	0	35	128	197
341038   FRONTIER COMM OF ILLINOIS   0   0   0   0   0   0   0   0   0	341036	CONTEL IL DBA GTE IL	0	0	7,550	0	0	0	0	0	0	39,522	97,122	144,194
341043   LAHARPE TEL CO INC   0   0   0   0   0   0   0   0   0	341037	IL CONSOLIDATED TEL	0	0	3,443	0	0	0	0	0	0	55,299	116,601	175,343
341047   MCDONQUGH TEL COOP	341038		0	0	0	0	0	0	0	0	0	390	619	1,009
341048   MCNABB TEL CO	341043	LAHARPE TEL CO INC	0	0	0	0	0	0	0	0	0	443	1,156	1,599
341049   MADISON TEL CO	341047	MCDONOUGH TEL COOP	0	0	42	0	0	0	0	0	0	853	4,896	5,791
341050 MARSEILLES TEL CO 0 0 0 0 0 0 0 0 0 0 0 588 1,045 341053 METAMORA TEL CO 0 0 0 154 0 0 0 0 0 0 0 0 0 0 0 0 394 1,125 341054 MID CENTURY TEL COOP 0 0 0 0 0 0 0 0 0 0 0 0 0 0 0 394 1,125 341055 FRONTIER COMM -MIDLAND 0 0 0 0 0 0 0 0 0 0 0 0 0 0 0 0 0 883 1,972 341057 GALLATIN RIVER COMMUNICATIONS 0 0 0 0 0 0 0 0 0 0 0 0 0 0 0 0 0 0 0	341048	MCNABB TEL CO	0	0		0	0	0	0	0	0	50	186	250
341053   METAMORA TEL CO			0	0		0	0	0	0	0	0			592
341054   MID CENTURY TEL COOP   0 0 0 0 0 0 0 0 0 0 0 0 0 394 1,125			0	0		0	0	0	0	0	-			1,839
341055   FRONTIER COMM -MIDLAND   0   0   0   0   0   0   0   0   0			ū	•		•	•	•	•	0	-			1,404
341057   GALLATIN RIVER COMMUNICATIONS   0   0   0   0   0   0   0   0   0			U	U		0	-	-	· ·	U				1,519
341058 MONTROSE MUTUAL TEL 0 0 0 177 0 0 0 0 0 0 0 0 374 1,075 341060 MOULTRIE INDEPENDENT TEL CO 0 0 0 28 0 0 0 0 0 0 0 0 347 588 341061 FRONTIER COMM OF MT PULASKI 0 0 0 0 0 0 0 0 0 0 0 347 588 341062 NEW WINDSOR TEL CO 0 0 0 21 0 0 0 0 0 0 0 0 0 149 450 341065 ODIN TEL EXCHANGE INC 0 0 56 0 0 0 0 0 0 0 0 0 1,336 1,944 341066 ONEIDA TEL EXCHANGE 0 0 7 21 0 0 0 0 0 0 0 0 0 0 0 0 0 0 341067 FRONTIER COMM OF ORION 0 0 28 0 0 0 0 0 0 0 0 0 0 0 0 0 0 341073 FRONTIER COMM OF PRAIRIE 0 0 0 0 0 0 0 0 0 0 0 0 0 0 0 0 0 0 0			-	-		•	-	-	•	-	-		,	2,855
341060 MOULTRIE INDEPENDENT TEL CO 0 0 28 0 0 0 0 0 0 0 0 347 588 341061 FRONTIER COMM OF MT PULASKI 0 0 0 0 0 0 0 0 0 0 0 0 0 83 133 341062 NEW WINDSOR TEL CO 0 0 0 21 0 0 0 0 0 0 0 0 0 149 450 341065 ODIN TEL EXCHANGE INC 0 0 56 0 0 0 0 0 0 0 0 0 1,336 1,944 341066 ONEIDA TEL EXCHANGE 0 7 21 0 0 0 0 0 0 0 0 0 1,336 1,944 341067 FRONTIER COMM OF ORION 0 0 28 0 0 0 0 0 0 0 0 0 0 129 234 341073 FRONTIER COMM OF PRAIRIE 0 0 0 0 0 0 0 0 0 0 0 0 129 234 341075 REYNOLDS TEL CO INC 0 0 0 0 0 0 0 0 0 0 0 0 0 0 0 0 0 0 0			-	-		•	-	-	•	-	-			62,413
341061 FRONTIER COMM OF MT PULASKI 0 0 0 0 0 0 0 0 0 0 0 0 0 0 149 450 341062 NEW WINDSOR TEL CO 0 0 0 0 0 0 0 0 0 0 0 0 149 450 341065 ODIN TEL EXCHANGE INC 0 0 56 0 0 0 0 0 0 0 0 0 1,336 1,944 341066 ONEIDA TEL EXCHANGE 0 7 21 0 0 0 0 0 0 0 0 0 0 0 0 0 0 0 341067 FRONTIER COMM OF ORION 0 0 28 0 0 0 0 0 0 0 0 0 0 0 0 0 0 0 0			•	ŭ		•	ŭ	•	•	ŭ	•		,	1,466
341062         NEW WINDSOR TEL CO         0         0         21         0         0         0         0         0         149         450           341065         ODIN TEL EXCHANGE INC         0         0         56         0         0         0         0         0         0         1,336         1,944           341066         ONEIDA TEL EXCHANGE         0         7         21         0			ū	•		•	•	•	•	•	-			963
341065         ODIN TEL EXCHANGE INC         0         0         56         0         0         0         0         0         0         1,336         1,944           341066         ONEIDA TEL EXCHANGE         0         7         21         0			-	-		•	-	•	•	-	-			216
341066         ONEIDA TEL EXCHANGE         0         7         21         0 <td></td> <td></td> <td>•</td> <td>•</td> <td></td> <td>•</td> <td>•</td> <td>•</td> <td>•</td> <td>•</td> <td>•</td> <td></td> <td></td> <td>620</td>			•	•		•	•	•	•	•	•			620
341067       FRONTIER COMM OF ORION       0       0       28       0       0       0       0       0       0       129       234         341073       FRONTIER COMM OF PRAIRIE       0       0       0       0       0       0       0       0       0       0       0       0       0       25       201         341075       REYNOLDS TEL CO INC       0 <td></td> <td></td> <td>•</td> <td>0</td> <td></td> <td>· ·</td> <td>ŭ</td> <td>•</td> <td>· ·</td> <td>ŭ</td> <td></td> <td></td> <td></td> <td>3,336</td>			•	0		· ·	ŭ	•	· ·	ŭ				3,336
341073         FRONTIER COMM OF PRAIRIE         0			-	7		•	ŭ	•	•	ŭ	-		•	28
341075     REYNOLDS TEL CO INC     0			-	-		•	-	-	•	-	-			391
341079     FRONTIER COMM OF SCHUYLER     0     0     0     0     0     0     0     0     0     0     0     774     3,116       341086     TONICA TEL CO     0     0     0     0     0     0     0     0     0     0     0     25     0       341087     VIOLA HOME TEL CO     0     0     27     0     0     0     0     0     0     82     125       341088     WABASH TEL COOP, INC     0     0     385     0     0     0     0     0     0     0     1,505     6,403       343035     GTE SOUTH - IL     0     0     0     0     0     0     0     0     7,784     19,383			0	•	-	O	•	•	· ·	· ·	•			226
341086     TONICA TEL CO     0     0     20     0			•	-		•	ŭ	•	•	ŭ	-			50
341087     VIOLA HOME TEL CO     0     0     27     0     0     0     0     0     0     0     0     82     125       341088     WABASH TEL COOP, INC     0     0     385     0     0     0     0     0     0     0     0     0     0     1,505     6,403       343035     GTE SOUTH - IL     0     0     0     0     0     0     0     0     0     7,784     19,383			-	•		•	-	-	•	-	-			3,890 45
341088 WABASH TEL COOP, INC 0 0 385 0 0 0 0 0 0 1,505 6,403 343035 GTE SOUTH - IL 0 0 0 0 0 0 0 0 0 7,784 19,383			•	•		•	ŭ	•	•	ŭ	•		•	
343035 GTE SOUTH - IL 0 0 0 0 0 0 0 0 0 7,784 19,383			-	-		-	-	-	-	-	-			234 8,293
			-			· ·	-	· ·	· ·	-				8,293 27.167
			ū	-	•	•	-	-	•	-	-		,	4,455,138
ILLINOIS TOTALS	1	, , ,	0	18	414 457	0	0	0	0	0	0			5,556,142

TABLE 2.7 LIFELINE PAYMENTS BY STUDY AREA

STUDY AREA	A NAME	1989	1990	1991	1992	1993	1994	1995	1996	1997	1998	1999	CUMULATIVE TOTAL
	INDIANA												
320744	CAMDEN TEL CO - IN	0	0	0	0	0	0	0	0	0	184	211	395
320747	CENTURY TEL. OF CENTRAL INDIANA	0	0	0	0	0	0	0	0	0	0	67	67
320750	FRONTIER COMM OF INDIANA	0	0	0	0	0	0	0	0	0	52	195	247
320753	CLAY CTY RURAL TEL COOP	0	0	0	0	0	0	0	0	0	390	845	1,235
320756	CRAIGVILLE TEL CO INC	0	0	0	0	0	0	0	0	0	54	0	54
320759	DAVIESS-MARTIN CTY RURAL dba RTC CON	0	0	0	0	0	0	0	0	0	154	277	431
320771	GEETINGSVILLE TEL. CO., INC.	0	0	0	0	0	0	0	0	0	0	50	50
320772	GTE NORTH - IN	0	0	0	0	0	0	0	0	0	23,331	83,774	107,105
320775	HANCOCK RURAL TEL CORP	0	0	0	0	0	0	0	0	0	210	499	709
320776	COMM CORP OF INDIANA	0	0	0	0	0	0	0	0	0	259	551	810
320777	HOME CO OF PITTSBORO	0	0	0	0	0	0	0	0	0	87	277	364
320778	HOME TEL CO INC-WALDRON	0	0	0	0	0	0	0	0	0	54	140	194
320779	GTE NORTH - IN (CONTEL)	0	0	0	0	0	0	0	0	0	13,075	35,020	48,095
320783	LIGONIER TEL CO	0	0	0	0	0	0	0	0	0	121	563	684
320790	MONON TEL CO	0	0	0	0	0	0	0	0	0	940	2,028	2,968
320797	NEW PARIS TEL., INC.	0	0	0	0	0	0	0	0	0	0	121	121
320800	NORTHWESTERN INDIANA TEL CO	0	0	0	0	0	0	0	0	0	341	1,202	1,543
320801	CENTURY TELEPHONE OF ODON, INC.	0	0	0	0	0	0	0	0	0	0	62	62
320807	PERRY-SPENCER RURAL TEL COOP	Ö	Ö	Ö	Ö	Ö	Ö	Õ	Ö	Ö	470	947	1,417
320813	PULASKI-WHITE RURAL TEL. COOP.	0	0	0	0	0	0	0	0	0	0	234	234
320815	ROCHESTER TEL CO	0	0	0	0	Õ	Ô	Ô	Ô	0	1.397	4.732	6.129
320818	SMITHVILLE TEL CO	0	0	0	0	0	0	0	0	0	2,270	5,523	7,793
320819	SOUTHEASTERN INDIANA RURAL TEL	0	Ô	0	0	Õ	Ô	Ô	Ô	0	673	992	1,665
320828	FRONTIER COMM OF THORNTOWN	0	0	0	0	0	0	0	0	0	111	345	456
320829	TIPTON TEL CO	0	Õ	0	Ô	0	0	Õ	0	Ö	127	212	339
320830	TRI-COUNTY TEL CO	0	0	0	0	0	0	o O	0	0	5	0	5
320832	SPRINT/UNITED - INDIANA	0	0	0	0	0	0	0	0	0	27,637	43,053	70,690
320834	WASHINGTON CTY RURAL TEL COOP	0	0	0	0	0	0	0	0	0	31	1,037	1,068
320837	WEST POINT TEL CO	0	0	0	0	0	0	0	0	0	5	78	83
320839	YEOMAN TELEPHONE CO	0	0	0	0	0	0	0	0	0	173	191	364
323034	CONTEL SOUTH-GTE IN	0	0	0	0	0	0	0	0	0	590	1,071	1,661
325080	AMERITECH (INDIANA BELL TEL CO)	0	Ö	0	0	0	0	0	0	0	722,448	1,046,971	1,769,419
323000		•		-	-	•	-	-	-				
	INDIANA TOTALS	0	0	0	0	0	0	0	0	0	795,195	1,231,268	2,026,463
	IOWA									_		. ===	
351096	HEARTLAND TELECOM OF IOWA	0	0	0	0	0	0	0	0	0	679	1,732	2,411
351098	ARCADIA TEL COOP	0	0	0	0	0	0	0	0	0	544	455	999
351105	AYRSHIRE FARMERS MUTUAL TEL	0	0	0	0	0	0	0	0	0	25	270	295
351106	ALPINE COMMUNICATIONS	0	0	0	0	0	0	0	0	0	285	647	932
351108	BARNES CITY COOP TEL CO	0	0	0	0	0	0	0	0	0	35	_60	95
351112	BREDA TEL COOP	0	0	0	0	0	0	0	0	0	311	756	1,067
351114	THE BURT TEL CO	0	0	0	0	0	0	0	0	0	443	607	1,050
351115	BUTLER-BREMER MUTUAL TEL CO	0	0	0	0	0	0	0	0	0	20	86	106
351115	CLARKSVILLE TEL CO	0	0	0	0	0	0	0	0	0	69	302	371
351118	CASCADE TEL CO	0	0	0	0	0	0	0	0	0	325	625	950
351119	CASEY MUTUAL	0	0	0	0	0	0	0	0	0	89	0	89
351126	CENTURYTEL OF CHESTER	0	0	0	0	0	0	0	0	0	98	96	194
351127	FRONTIER COMM OF IOWA	0	0	0	0	0	0	0	0	0	5,799	13,325	19,124
351129	THE CITIZENS MUTUAL TEL CO	0	0	0	0	0	0	0	0	0	286	579	865
351134	COLO TEL CO	0	0	0	0	0	0	0	0	0	59	182	241
351137	COON VALLEY COOP TEL ASSN	0	0	0	0	0	0	0	0	0	312	389	701
351139	COOPERATIVE TEL CO	0	0	0	0	0	0	0	0	0	20	0	20
351141	CORN BELT TEL CO INC	0	0	0	0	0	0	0	0	0	1,465	1,770	3,235
351146	CUMBERLAND TEL CO	0	0	0	0	0	0	0	0	0	66	177	243
351147	DANVILLE MUTUAL TEL CO	0	0	0	0	0	0	0	0	0	121	376	497
351149	DEFIANCE TEL. CO.	0	0	0	0	0	0	0	0	0	0	98	98
351153	DUNKERTON TEL COOP	0	0	0	0	0	0	0	0	0	43	242	285
351156	EAST BUCHANAN TEL COOP	0	0	0	0	0	0	0	0	0	0	5	5
351158	MINBURN TELECOM (FRONTIER-SCHUYLEF	0	0	0	0	0	0	0	0	0	98	186	284
351162	FARMERS COOP TEL CO - DYSART	0	0	0	0	0	0	0	0	0	37	172	209

TABLE 2.7 LIFELINE PAYMENTS BY STUDY AREA

STUDY AREA		1989	1990	1991	1992	1993	1994	1995	1996	1997	1998	1999	CUMULATIVE TOTAL
351168	FARMERS MUTUAL COOP - HARLAN	0	0	0	0	0	0	0	0	0	53	217	270
351172	FARMERS MUTUAL TEL - NORA SPRINGS	0	0	0	0	0	0	0	0	0	102	449	551
351173	FARMERS MUTUAL COOP - SHELLSBURG	0	0	0	0	0	0	0	0	0	61	382	443
351174	FARMERS MUTUAL TEL - STANTON	0	0	0	0	0	0	0	0	0	201	425	626
351175	FARMERS TEL CO - BATAVIA	0	0	0	0	0	0	0	0	0	0	137	137
351177	FARMERS TEL CO -RICEVILLE	0	0	0	0	0	0	0	0	0	84	132	216
351186	GTE NORTH - IA	0	0	0	0	0	0	0	0	0	11,116	21,409	32,525
351187	MID-IOWA TEL CO	0	0	0	0	0	0	0	0	0	0	101	101
351195	GRISWOLD COOP TEL CO	0	0	0	0	0	0	0	0	0	184	464	648
351199	HAWKEYE TEL CO	0	0	0	0	0	0	0	0	0	121	292	413
351202	HOSPERS TEL. EXCHANGE, INC.	o	0	Ū	· ·	•	ŭ	· ·	•	•	0	72	72 70
351203 351205	HUBBARD COOP TEL ASSN HUXLEY COOP TEL CO	0	0	0	0	0	0	0	0	0	45 210	25 0	210
351205	IAMO TEL CO - IA	0	0	0	0	0	0	0	0	0	24	60	84
351200	GTE MIDWEST - IA (CONTEL)	0	0	0	0	0	0	0	0	0	6,232	14,722	20,954
351207	JEFFERSON TEL CO -IA	0	0	0	0	0	0	0	0	0	4,734	5,976	10,710
351214	KALONA COOP TEL CO	0	0	0	0	0	0	0	0	0	391	532	923
351220	LA PORTE CITY TEL. CO.	Ö	0	Ö	Ö	Ō	0	0	Ö	Ō	0	15	15
351223	LAUREL TEL CO INC	0	0	0	0	0	0	0	0	0	40	55	95
351229	LOST NATION-ELWOOD TEL	Ö	Ō	Ö	Ö	Ō	0	0	Ö	Ō	72	132	204
351230	NORTHEAST IOWA TEL CO	0	0	0	0	0	0	0	0	0	70	297	367
351235	MANILLA TEL CO	0	0	0	0	0	0	0	0	0	33	5	38
351237	MARNE & ELK HORN TEL CO	0	0	0	0	0	0	0	0	0	846	902	1,748
351241	MECHANICSVILLE TEL. CO.	0	0	0	0	0	0	0	0	0	0	55	55
351245	MINBURN TEL CO	0	0	0	0	0	0	0	0	0	282	318	600
351247	MODERN COOP TEL CO	0	0	0	0	0	0	0	0	0	50	60	110
351251	MEDIAPOLIS TEL CO	0	0	0	0	0	0	0	0	0	30	60	90
351252	MUTUAL TEL CO	0	0	0	0	0	0	0	0	0	488	602	1,090
351259	NORTHERN IOWA TEL CO	0	0	0	0	0	0	0	0	0	15	60	75
351260	NORTHWEST IOWA TEL. CO., INC.	0	0	0	0	0	0	0	0	0	0	232	232
351261	NORTHWEST TEL COOP	0	0	0	0	0	0	0	0	0	0	0	0
351262	NORWAY RURAL TEL	0	0	0	0	0	0	0	0	0	40	60	100
351263	OGDEN TEL CO - IA	0	0	0	0	0	0	0	0	0	10	0	10
351264	OLIN TEL CO INC	0	0	0	0	0	0	0	0	0	43	82	125
351266	ORAN MUTUAL TEL CO	0	0	0	0	0	0	0	0	0	50	20	70
351269	PALO COOP TEL ASSN	0	0	0	0	0	0	0	0	0	30	0	30
351271	PANORA COOP TEL ASSN	0	0	0	0	0	0	0	0	0	1,164	1,532	2,696
351273	PEOPLES TEL. COIA	0	0	0	0	0	0	0	0	0	0	10	10
351280	RINGSTED TEL. CO.	0	0	0	0	0	0	0	0	0	0	45	45
351282	ROCKWELL COOP TEL ASSN	0	0	0	0	0	0	0	0	0	38	166	204
351284	RUTHVEN TEL. EXCH. CO.	0	0	0	0	0	0	0	0	0	0	138	138
351285	SAC COUNTY MUTUAL TEL CO	0	0	0	0	0	0	0	0	0	999	1,144	2,143
351291	SCHALLER TEL CO	0	0	0	0	0	0	0	0	0	714	684	1,398
351294	SCRANTON TEL CO	0	0	0	0	0	0	0	0	0	813	1,126	1,939
351295	SHELL ROCK TEL CO	0	0	0	0	0	0	0	0	0	50	132	182
351297	HEART OF IOWA TEL CO	0	0	0	0	0	0	0	0	0	780	1,628	2,408
351297	HEART OF IOWA COMM INC	0	-	ŭ	•	-	0	•	0	0	1,408	5,267	6,675
351298	SOUTH SLOPE COOP TEL	0	0	0	0	0	0	0	0	0	64	222	286
351304	SWISHER TEL CO	0	-	· ·	· ·	•	•	· ·	•	•	25	60	85
351305 351309	STRATFORD MUTUAL TEL CO TERRIL TEL COOP	0	0	0	0	0 0	0	0	0	0	35 30	60 60	95 90
351309	TITONKA TEL CO	0	0	0	0	0	0	0	0	0	30 26	121	
351310	VAN BUREN TEL. CO., INC.	0	0	0	0	0	0	0	0	0	∠6 0	0	147 0
351320	VAN HORNE COOP. TEL. CO.	0	0	0	0	0	0	0	0	0	0	40	40
351320 351324	VAN HORNE COOP. TEL. CO. VILLISCA FARMERS TEL CO	0	0	0	0	0	0	0	0	0	649	1,853	2,502
351328	WEBSTER-CALHOUN COOP TEL ASSN	0	0	0	0	0	0	0	0	0	1,588	1,627	3,215
351329	WELLMAN COOP TEL ASSN	0	0	0	0	0	0	0	0	0	1,566	294	3,215
351329	WEST IOWA TEL CO	0	0	0	0	0	0	0	0	0	1,189	2,338	3,527
351331	WEST LIBERTY TEL CO	0	0	0	0	0	0	0	0	0	385	862	1,247
351334	WESTERN IOWA TEL ASSN	0	0	0	0	0	0	0	0	0	549	757	1,306
351334	WINNEBAGO COOP TEL ASSN - IA	0	0	0	0	0	0	0	0	0	325	462	787
351344	PRAIRIE TEL. CO., INC.	0	0	0	0	0	0	0	0	0	0	479	479

TABLE 2.7 LIFELINE PAYMENTS BY STUDY AREA

STUDY ARE	A NAME	1989	1990	1991	1992	1993	1994	1995	1996	1997	1998	1999	CUMULATIVE TOTAL
351346	ACE TEL ASSN-IA	0	0	0	0	0	0	0	0	0	152	574	726
351424	MABEL COOP. TEL. COIA	0	0	0	0	0	0	0	0	0	0	580	580
351790	CONTEL KS dba GTE IA	0	0	0	0	0	0	0	0	0	6,779	12,969	19,748
351888	GRAND RIVER MUTUAL TEL CORP - IA	0	0	0	0	0	0	0	0	0	727	2,829	3,556
351888	SOUTH CENTRAL COMM INC	0	0	0	0	0	0	0	0	0	274	558	832
355141	US WEST - IA	0	0	0	0	0	0	0	0	0	105,892	299,061	404,953
	IOWA TOTALS	0	0	0	0	0	0	0	0	0	161,566	409,165	570,731
	KANSAS												
411317	SPRINT/UNITED - E KANSAS	0	0	0	0	0	0	0	0	0	3,030	4,881	7,911
411746	BLUE VALLEY TEL CO	0	0	0	0	0	0	0	0	0	58	133	191
411756	COLUMBUS TELEPHONE CO	0	0	0	0	0	0	0	0	0	1,437	2,486	3,923
411777	GOLDEN BELT TEL ASSN	0	0	0	0	0	0	0	0	0	537	1,151	1,688
411780	HAVILAND TEL CO	0	0	0	0	0	0	0	0	8	127	0	135
411788	KANOKLA TELEPHONE ASSOC - KS	0	0	0	0	0	0	0	0	0	105	0	105
411791	LA HARPE TEL. COMPANY INC.	0	0	0	0	0	0	0	0	0	0	126	126
411801	MADISON TEL. CO. INC KS	0	0	0	0	0	0	0	0	Ö	Ō	448	448
411809	MUTUAL TEL CO	0	0	0	0	0	0	0	0	0	50	36	86
411814	PEOPLES MUTUAL TEL. COKS	0	0	0	ñ	Õ	Ô	0	0	Ö	0	266	266
411817	PIONEER TEL ASSN INC	0	0	0	0	0	0	0	0	0	5	10	15
411820	RAINBOW TEL COOP ASSOC	0	0	0	0	0	0	0	0	30	314	408	752
411826	RURAL TEL SERVICE CO	0	0	0	0	0	0	0	0	0	754	1,419	2,173
411827	S & T TEL. COOP. ASSN.	0	0	0	0	0	0	0	0	0	0	161	161
		0	0	0	0	0	0	0	0	0	210	0	210
411829 411831	S & A TEL CO INC SOUTH CENTRAL TEL ASSN - KS	0	0	0	0	0	0	0	0	0	35	135	170
		0	•	-	0	•	•	0	0	-			
411833	SOUTHERN KANSAS TEL	· ·	0	0	U	0	0	0	· ·	0	964	1,541	2,505
411835	SUNFLOWER TEL CO INC	0	0	0	0	0	0	0	0	0	110	476	586
411835	BLUESTEM TEL. CO.	0	0	0	0	0	0	0	0	0	0	237	237
411839	TRI-COUNTY TEL ASSN - KS	0	0	0	0	0	0	0	0	0	152	366	518
411842	SPRINT/UNITED - KANSAS	0	0	0	0	0	0	0	0	0	2,994	6,069	9,063
411845	WAMEGO TELEPHONE COMPANY INC.	0	0	0	0	0	0	0	0	0	0	77	77
411849	WILSON TEL CO INC	0	0	0	0	0	0	0	0	0	14	0	14
411957	UTC OF MO dba UTC OF SE KS	0	0	0	0	0	0	0	0	0	1,026	1,891	2,917
415214	SOUTHWESTERN BELL-KS	0	0	0	0	0	0	0	0	0	328,304	452,560	780,864
	KANSAS TOTALS	0	0	0	0	0	0	0	0	38	340,226	474,877	815,141
	KENTUCKY												
260396	BALLARD RURAL TEL COOP CORP	0	0	0	0	0	0	0	0	0	607	8,859	9,466
260398	BRANDENBURG TEL CO	0	0	0	0	0	0	0	0	0	260	10,083	10,343
260401	DUO COUNTY TEL COOP	0	0	0	0	0	0	0	0	0	3,382	49,489	52,871
260402	ALLTEL KENTUCKY	0	0	0	0	0	0	0	0	0	921	14,537	15,458
260406	FOOTHILLS RURAL COOP	0	0	0	0	0	0	0	0	0	3,726	42,406	46,132
260407	GTE SOUTH - KY	0	0	0	0	0	0	0	0	0	33,798	312,538	346,336
260408	GEARHART COMM dba COALFIELDS	0	0	0	0	0	0	0	0	0	730	12,096	12,826
260410	GTE SOUTH - KY (CONTEL)	0	0	0	0	0	0	0	0	0	13,800	137,895	151,695
260411	LESLIE COUNTY TEL CO	0	0	0	0	0	0	0	0	0	1,874	35,754	37,628
260412	LEWISPORT TEL CO	0	0	0	0	0	0	0	0	0	12	647	659
260413	LOGAN TEL COOP INC.	0	0	0	0	0	0	0	0	0	1,534	6,806	8,340
260414	MOUNTAIN RURAL TEL COOP	0	Ő	0	0	0	0	0	0	0	842	41,972	42,814
260415	PEOPLES RURAL TEL COOP	0	0	0	0	0	0	0	0	0	5,577	53,386	58,963
260417	SALEM TEL CO	0	0	0	0	0	0	0	0	0	0,577	1,910	1,910
260417	SOUTH CENTRAL RURAL TEL COOP	0	0	0	0	0	0	0	0	0	663	24,948	25,611
260416	THACKER/GRIGSBY TEL CO	0	0	0	0	0	0	0	0	0	28	24,946 16,588	16,616
		•	•	·	•	•	•	•	•	-			
260421	WEST KENTUCKY RURAL TEL COOP	0	0	0	0	0	0	0	0	0	2,508	9,856	12,364
265061	CINCINNATI BELL - KY	0	0	0	0	0	0	0	0	0	13,302	75,784	89,086
265182	SO CENTRAL BELL-KY	0	0	0	0	0	0	0	0	0	231,707	1,176,978	1,408,685
	KENTUCKY TOTALS	0	0	0	0	0	0	0	0	0	315,271	2,032,532	2,347,803
	LOUISIANA												

TABLE 2.7 LIFELINE PAYMENTS BY STUDY AREA

STUDY ARE	A NAME	1989	1990	1991	1992	1993	1994	1995	1996	1997	1998	1999	CUMULATIVE TOTAL
270423	CENTURYTEL - CENTRAL LA	0	0	0	0	0	0	0	0	0	163	2,274	2,437
270424	CENTURYTEL - SE LA	0	0	0	0	0	0	0	0	0	15	1,119	1,134
270425	CAMERON TEL CO - LA	0	0	0	0	0	0	0	0	0	355	594	949
270426	CAMPTI-PLEASANT HILL TEL CO	0	0	0	0	0	0	0	0	0	84	179	263
270427	CENTURY TEL. OF CHATHAM, INC.	0	0	0	0	0	0	0	0	0	0	53	53
270428	DELCAMBRE TEL. CO.	0	0	0	0	0	0	0	0	0	392	1,859	2,251
270429	EAST ASCENSION TEL	0	0	0	0	0	0	0	0	0	428	764	1,192
270430	ELIZABETH TEL CO	0	0	0	0	0	0	0	0	0	636	1,321	1,957
270431	CENTURYTEL - NW LA	0	0	0	0	0	0	0	0	0	25	798	823
270432	KAPLAN TEL CO	0	0	0	0	0	0	0	0	0	0	0	0
270433	LAFOURCHE TEL CO	0	0	0	0	0	0	0	0	0	224	502	726
270434	CENTURY TEL - EVANGELINE	0	0	0	0	0	0	0	0	0	563	6,019	6,582
270435	NORTHEAST LOUISIANA	0	0	0	0	0	0	0	0	0	123	99	222
270436	CENTURYTEL - N LA	0	0	0	0	0	0	0	0	0	158	388	546
270438	RESERVE TEL CO	0	0	0	0	0	0	0	0	0	3,366	5,376	8,742
270439	CENTURY TEL - RINGGOLD	0	0	0	0	0	0	0	0	0	61	262	323
270440	CENTURYTEL. CO. OF EAST LA	0	0	0	0	0	0	0	0	0	0	463	463
270442	CENTURYTEL - SW LA	0	0	0	0	0	0	0	0	0	72	670	742
275183	SO CENTRAL BELL-LA	0	0	0	0	0	0	0	0	0	372,401	658,227	1,030,628
	LOUISIANA TOTALS	0	0	0	0	0	0	0	0	0	379,066	680,967	1,060,033
	MAINE												
100002	BRYANT POND TEL CO	1,064	1,309	1,471	1,735	1,993	1,495	1,702	1,213	10,965	5,940	3,873	32,760
100002	OXFORD TEL CO	0	0	0	0	0	0	0	0	0	19,310	27,485	46,795
100003	LINCOLNVILLE TEL CO	922	1,272	1,997	2,793	3,821	3,327	3,414	2,656	25,903	4,190	4,425	54,720
100003	TIDEWATER TELECOM	0	0	0	0	0	0	0	0	0	43,769	41,595	85,364
100004	CHINA TEL CORP	3,034	3,664	5,152	6,380	7,990	8,088	8,878	9,366	10,726	22,645	24,780	110,703
100005	COBBOSSEECONTEE TEL	836	993	1,175	1,549	1,829	1,639	1,953	1,963	1,892	3,258	3,731	20,818
100007	ISLAND TEL CO	53	84	220	218	434	1,315	1,494	1,438	1,171	1,960	1,799	10,186
100010	HAMPDEN TEL CO	2,873	3,721	4,416	7,773	9,340	9,261	10,038	9,163	9,191	18,256	18,634	102,666
100011	HARTLAND & ST ALBANS TEL CO	8,701	10,786	14,798	17,341	21,095	20,378	20,611	20,601	19,868	41,118	38,857	234,154
100015 100019	COMMUNITY SERVICE TEL CO OXFORD COUNTY TEL & TEL	13,149	17,432	21,857	27,867	34,293	31,903 19.698	32,200	30,572	31,759	61,787	68,921	371,740
100019	PINE TREE TEL & TEL	10,493 2,864	13,995 3,884	17,945 7,023	21,403 8,219	24,550 9,082	9,250	22,890 9,305	20,526 8,370	20,664	35,594 15,187	46,526	254,284
100020	SACO RIVER TEL & TEL	2,004 5,275		7,023 12,453	,	9,062 21,247	,	,	6,370 19,210	7,957	,	18,387	99,528 200,908
100022	SOMERSET TEL CO	20,163	8,289 24,700	32,776	16,787 38,315	44,788	18,789 43,416	20,587 46,530	42,321	18,100 42,972	31,148 83,433	29,023 88,109	507,523
100024	STANDISH TEL CO	6.494	9.040	13.502	16.909	19.474	18.983	19,728	20,852	53,421	49,021	55,712	283,136
100025	MAINE TELEPHONE CO	96,039	118,604	178,282	214,595	210,728	124,262	19,720	20,632	03,421	63,303	68,316	1,074,129
100023	UNION RIVER TEL CO	1.440	3,092	2,714	2,514	2,934	3,001	3.242	2.634	2,041	3.584	5,817	33,013
100027	UNITY TEL CO	7,663	10,073	13,728	18,106	21,279	21.158	20,987	22.139	24.463	49.400	44,051	253,047
100023	WARREN TEL CO	2,492	3,855	4,714	5,536	6,283	7,388	7,960	5,750	4,606	8,078	8,418	65,080
100031	WEST PENOBSCOT TEL	5,601	7,141	9,194	9,723	10,912	10,483	11,672	11,820	12,381	24,906	23,653	137,486
103313	NORTHLAND TEL CO - ME	0,001	7,141	9,194	9,723	10,912	0,403	11,072	11,020	87,433	196,646	211,238	495,317
103313	SIDNEY TELEPHONE	0	0	0	0	0	0	0	0	07,433	7,039	7,408	14,447
103315	MID-MAINE TELECOMM	0	0	0	0	0	0	0	0	25,205	58,009	53,817	137,031
103316	MTGI	0	0	0	0	0	74,905	208,851	193,966	14,929	0	0	492,651
105111	BELL ATL NORTH / NE TEL - ME	1,135,403	1,478,657	1,822,068	2,188,092	2,450,134	2,530,612	2,200,440	2,312,806	2,243,587	4,490,757	4,808,692	27,661,248
	MAINE TOTALS	1,324,559	1,720,591	2,165,485	2,605,855	2,902,206	2,959,351	2,652,482	2,737,366	2,669,234	5,338,338	5,703,267	32,778,734
100010	MARYLAND		•	•		•	•	-	•		6-		
180216	ARMSTRONG TEL OF MD	0	0	0	0	0	0	0	0	0	35	60	95
185030	BELL ATLANTIC - MD	120,042	220,346	216,947	213,303	221,574	218,052	211,819	180,079	166,473	317,779	326,228	2,412,642
	MARYLAND TOTALS	120,042	220,346	216,947	213,303	221,574	218,052	211,819	180,079	166,473	317,814	326,288	2,412,737
110036	MASSACHUSETTS GRANBY TEL & TEL -MA	0	0	98	1,238	1,329	1,474	1,701	1,888	1,801	4,074	4,452	18,055
110036	RICHMOND TEL CO	0	0	96	1,236	1,329	1,474	363	255	315	4,074 895	4,452 840	2,860
115112	BELL ATLANTIC NORTH - MA	0	2,552,254	5,126,797	5,995,560	6,597,472	7,063,273	7,144,693	6,949,907	6,562,220	13,623,156	14,202,550	75,817,882
110112	PETE VIEWINO MONTH - IMV	U	2,002,204	5,120,131	0,000,000	0,001,412	1,000,210	7,174,033	0,040,001	0,002,220	10,020,100	17,202,000	10,011,002

TABLE 2.7 LIFELINE PAYMENTS BY STUDY AREA

STUDY ARE		1989	1990	1991	1992	1993	1994	1995	1996	1997	1998	1999	CUMULATIVE TOTAL
	MASSACHUSETTS TOTALS	0	2,552,254	5,126,895	5,996,798	6,598,801	7,064,939	7,146,757	6,952,050	6,564,336	13,628,125	14,207,842	75,838,797
	MICHIGAN												
310669	ALLENDALE TEL CO	0	0	673	830	965	1.032	1.020	890	726	2.215	2.190	10.541
310671	CENTURYTEL - MIDWEST	0	0	4,888	6,140	6,578	6,156	6,996	7,084	7,840	24,274	27,253	97,209
310672	COMM CORP OF MI	0	0	562	968	936	794	812	736	720	2,112	1,858	9,498
310675	BARAGA TEL CO	0	505	5,078	5,555	5,467	5,198	5,213	4,690	4,159	14,523	15,534	65,922
310676	BARRY COUNTY TEL CO	0	0	1,332	1,545	1,595	1,462	1,310	1,234	1,292	4,323	2,975	17,068
310677	ISLAND TEL CO	0	0	66	140	144	114	72	56	54	288	289	1,223
310678	BLANCHARD TEL ASSN INC	0	0	132	459	478	415	327	368	390	1,374	1,428	5,371
310679	BLOOMINGDALE TEL CO	0	0	325	295	398	356	354	376	456	2,517	2,099	7,176
310680 310682	CHIPPEWA COUNTY TEL FRONTIER COMM OF MICHIGAN	0	0	0 4.330	0 5.598	604 5.823	544 5.758	410 5.822	352 5.807	340 5.692	1,347 16.719	1,734 17.078	5,331 72,627
310683	CARR TEL CO	0	0	4,330 598	691	778	773	862	801	824	2,651	2,664	10,642
310685	CHATHAM TEL CO - MI	0	0	1,430	1,858	1,922	1,930	1,952	2,058	2,082	6,263	6,355	25,850
310688	CLIMAX TEL CO	0	0	210	238	164	150	174	178	166	528	442	2,250
310689	CENTURYTEL UPPER MICH	0	0	0	0	0	0	0	0	0	22,870	24,791	47,661
310691	DEERFIELD FARMERS TEL CO	0	0	736	667	722	677	618	618	496	1,706	1,791	8,031
310692	DRENTHE TEL CO	0	0	30	30	29	23	6	6	36	122	48	330
310695	GTE NORTH - MI	0	40,932	217,438	312,066	353,372	328,792	306,144	279,713	255,064	703,736	687,594	3,484,851
310702	CENTURYTEL -MICHIGAN	0	0	13,120	18,066	18,614	17,130	19,294	20,180	21,208	63,866	73,200	264,678
310703 310704	KALEVA TEL CO ACE TEL OF MICHIGAN	0	94 0	1,309 4,890	1,386 5,608	1,417 5,190	1,269 4,768	1,201 4,698	1,405 4,700	1,567 5,197	4,896 15,620	5,194 15,739	19,738 66,410
310704	CENTURYTEL-NORTHERN MI	0	0	1,085	1,554	1,796	1,900	1,692	1,630	1,514	4,612	4,492	20,275
310708	LENNON TEL CO	0	0	199	180	452	700	651	534	532	1,392	1,465	6,105
310711	MIDWAY TEL CO	0	0	518	486	432	389	382	427	466	1,379	1,661	6,140
310713	HIAWATHA TEL CO	0	0	2,854	2,992	3,163	3,004	2,843	2,727	2,637	8,929	10,323	39,472
310714	OGDEN TEL CO	0	0	244	236	208	218	240	230	224	117	0	1,717
310717	ONTONAGAN COUNTY TEL CO	0	0	3,812	3,981	3,949	3,623	3,283	3,612	3,834	12,454	3,594	42,142
310720	PENINSULA TEL CO -MI	0	0	0	0	0	0	0	81	116	0	0	197
310721 310725	PIGEON TEL CO	0	0	912 437	1,220 383	1,304 412	1,156	1,170 356	1,114 427	1,050 383	3,189	3,488	14,603
310725	SAND CREEK TEL CO SHIAWASSEE TEL CO	0	0	437 1,406	383 1,796	2,070	427 2,238	2,304	427 2,142	383 2,118	1,130 6,089	1,126 6,693	5,081 26,856
310728	SPRINGPORT TEL CO	0	4	596	865	762	738	690	575	530	1,247	1,658	7,665
310732	UPPER PENINSULA TEL	0	0	1,337	2,651	3,004	3,088	3,114	3,098	3,254	11,238	13,175	43,959
310734	WALDRON TEL CO	0	0	720	680	591	612	668	611	527	2,519	2,873	9,801
310735	WESTPHALIA TEL	0	0	223	268	319	260	234	216	198	457	336	2,511
310737	WINN TEL CO	0	0	422	539	532	530	516	435	378	940	1,098	5,390
310738	WOLVERINE TEL CO	0	0	2,060	3,062	3,074	3,138	3,060	3,394	3,808	10,944	11,656	44,196
313033	CONTEL SOUTH dba GTE MI	0	0	0	0	2,216	13,544	12,873	14,117	13,534	40,716	41,712	138,712
315090	AMERITECH (MICHIGAN BELL TEL CO)	433,487	1,307,457	1,889,554	2,359,363	2,652,228	2,938,387	2,896,873	2,836,911	2,760,667	8,761,902	9,049,628	37,886,457
	MICHIGAN TOTALS	433,487	1,348,992	2,163,526	2,742,396	3,081,708	3,351,293	3,288,234	3,203,533	3,104,079	9,761,204	10,045,234	42,523,686
	MINNESOTA												
361140	CONTEL MN DBA GTE MN	133,596	171,180	189,281	176,278	305,552	288,831	133,563	122,952	110,219	109,708	119,538	1,860,698
361186	GTE NORTH INC MN	2,662	5,325	5,522	4,432	1,229	4,318	4,301	3,590	2,552	4,495	1,628	40,054
361337	WINNEBAGO COOP TEL ASSN - MN	176	464	694	564	608	722	752	653	510	760	611	6,514
361346	ACE TEL ASSN- MN	10,834	13,267	13,397	14,087	14,656	14,467	14,272	13,983	14,494	24,441	11,483	159,381
361347 361348	ALBANY MUTUAL TEL ASSN WILDERNESS VALLEY TEL CO	2,798 0	4,425 0	4,042 0	3,892 0	4,058 0	4,068 0	3,587 0	3,222 0	2,969 0	0 87	0 121	33,061 208
361350	ARVIG TEL CO	7,597	15,159	13,035	13,390	22,211	22,224	13,556	13,497	12,759	22,123	20,018	175,569
361353	BARNESVILLE TEL CO	1,895	2,502	2,772	2,774	2,863	2,858	2,817	2,467	2,400	3,491	2,929	29,768
361356	BENTON COOP TEL CO	2,925	3,225	3,096	3,218	3,257	3,275	3,237	3,166	3,202	5,789	4,032	38,422
361357	BLACKDUCK TEL CO	2,659	3,155	2,970	2,690	2,612	2,486	2,215	2,146	2,206	4,015	3,353	30,507
361358	BLUE EARTH VALLEY TEL CO	3,449	4,633	3,030	4,073	4,639	5,177	5,116	5,170	5,047	10,095	11,661	62,090
361362	BRIDGEWATER TEL CO	3,965	4,785	5,309	5,551	5,856	5,492	6,027	6,402	6,406	10,319	8,849	68,961
361365	CALLAWAY TEL CO	447	454	357	366	459	534	624	660	636	1,055	928	6,520
361367	FRONTIER COMM - MN	49,203	74,739	72,676	72,796	74,810	76,099	77,572	76,175	73,421	99,995	68,227	815,713
361370 361372	CLARA CITY TEL EXCH. CO CLEMENTS TEL CO	376 106	921 149	2,300 90	2,107 38	2,657 36	2,786 36	2,712 45	2,433 51	2,190 62	3,674 253	3,204 144	25,360 1,010
361372	CONSOLIDATED TEL CO	5.423	6.548	7,163	7,269	7,345	7,065	7,000	6,864	6,779	9,588	7,245	78,289

TABLE 2.7 LIFELINE PAYMENTS BY STUDY AREA

STUDY AREA	A NAME	1989	1990	1991	1992	1993	1994	1995	1996	1997	1998	1999	CUMULATIVE TOTAL
361374	ARROWHEAD COMM CORP	932	1,212	1,064	881	692	531	461	382	380	703	389	7,627
361375	MID-COMMUNICATIONS	4,848	5,527	6,888	6,585	6,978	7,320	7,362	6,914	6,290	8,142	11,142	77,996
361377	DANUBE TEL CO	45	24	77	48	128	248	300	317	300	0	0	1,487
361380	DELAVAN TEL CO	318	438	330	285	288	255	144	161	191	308	153	2,871
361381	DUNNELL TEL CO	10	106	64	36	80	100	84	84	84	153	99	900
361383	EAGLE VALLEY TEL CO	3,155	3,684	3,584	3,466	3,287	3,189	3,252	3,164	3,108	4,829	1,379	36,097
361384	EASTON TEL CO	81	77	66	57	48	151	182	164	112	162	157	1,257
361385	EAST OTTER TAIL TEL	16,474	19,793	19,828	19,929	18,503	19,533	18,793	18,913	20,397	35,900	25,008	233,071
361386	ECKLES TEL CO	512	642	607	1,630	2,292	2,650	2,815	3,018	2,838	5,113	4,291	26,408
361387	EMILY COOP TEL CO	1,092	1,202	1,130	1,065	1,244	1,284	1,306	1,239	1,161	2,311	2,162	15,196
361389	FARMERS MUTUAL TEL- BELLINGHAM	1,596	1,623	1,431	1,306	1,471	1,548	1,455	1,314	1,312	2,470	2,051	17,577
361390	FEDERATED TEL COOP	2,243	2,943	2,631	2,551	2,685	2,576	2,505	2,416	2,316	4,874	5,247	32,987
361391	FELTON TEL CO INC	775	1,013	977	874	958	938	765	599	696	1,177	996	9,768
361395	GARDEN VALLEY TEL CO	38,060	44,658	43,465	39,957	36,956	34,688	32,570	30,990	29,366	57,054	52,580	440,344
361396	GARDONVILLE COOP TEL	2,649	3,037	2,880	2,012	1,923	1,975	1,852	1,905	2,028	4,093	3,267	27,621
361399	GRANADA TEL CO	528	491	283	331	304	240	216	209	158	266	152	3,178
361401	HALSTAD TEL CO	2,353	3,211	3,286	2,913	2,790	2,546	2,220	2,031	2,040	2,986	2,685	29,061
361403	HANCOCK TEL CO	1,038	908	845	779	824	877	923	882	824	1,530	1,329	10,759
361404	HARMONY TEL CO	1,376	1,616	1,949	1,804	1,776	1,650	1,795	1,796	1,742	2,549	1,931	19,984
361405	HILLS TEL CO, INC - MN	223	414	294	294	193	326	359	366	387	0	0	2,856
361408	HOME TEL CO - MN	1,772	2,412	2,086	1,761	1,729	1,749	1,627	1,646	1,474	2,123	2,084	20,463
361409	HUTCHINSON TEL CO	3,207	3,987	4,082	4,193	4,222	4,224	5,242	7,636	7,926	13,728	12,619	71,066
361410	JOHNSON TEL CO	3,650	4,940	4,623	3,769	3,694	3,443	3,770	3,314	2,978	0	0	34,181
361412	KASSON & MANTORVILLE TEL CO	1,563	1,794	2,048	1,835	1,861	1,753	1,930	2,233	2,288	4,105	3,441	24,851
361413	MIDSTATE TEL CO dba KMP TEL CO	1,667	2,068	2,676	2,128	2,127	2,090	2,047	1,754	1,682	3,448	2,695	24,382
361414	LAKEDALE TEL CO	9,337	11,638	12,280	9,706	10,031	10,262	9,789	9,461	9,893	17,838	7,662	117,897
361419 361422	LISMORE COOP TEL CO	140	260	462	371	321	365	315	269	240	530	606	3,879
361422 361423	LONSDALE TEL CO LOWRY TEL CO	1,782 2.105	1,889	1,786	1,516	1,471	1,343	1,331	1,194	1,066	1,959	2,079	17,416
361423 361424	MABEL COOPERATIVE TEL CO - MN	2,105 968	2,975 1,127	2,711 1,399	1,240 1,038	1,240 1,048	1,280 966	1,313 1,010	1,284 1,028	1,203 1,002	1,797 1,351	1,689 1,352	18,837 12,289
361425	CHRISTENSEN COMM dba MADELIA TEL	3,031	3,204	3,026	4,589	2,916	2,762	3,066	2,896	2,900	4,368	5,393	38,151
361426	MANCHESTER-HARTLAND TEL CO	3,031	3,20 <del>4</del> 371	5,026 548	4,569	2,916	384	3,066	2,696	2,900	4,366 468	439	4,262
361427	MANKATO CITIZENS TEL CO	9,112	10,234	11,174	12,146	12,344	13,081	16,529	16,054	16,041	26,081	37,280	180,076
361427	MELROSE TEL CO	17,501	23,713	26,235	20,562	21,145	20,760	20,683	19,981	19,235	30,360	20.833	241,008
361431	MIDWEST TEL CO	3,225	5,390	6,301	5,451	5,760	5,839	5,969	6,310	6,248	10,928	7,178	68,599
361433	MID STATE TEL CO	8,184	11,101	9,843	9,339	9,445	9,786	9,321	8,781	8,459	14,512	12,712	111,483
361437	MINNESOTA LAKE TEL CO	870	960	963	910	860	904	972	1,158	1,191	2,158	1,509	12,455
361439	MINNESOTA VALLEY TEL CO	2,046	2,276	2,539	1,945	1,999	1,914	1,639	1,199	1,184	519	1,202	18,462
361440	CANNON VALLEY TELECOM INC	1,522	1,523	1,006	1,393	1,218	1,384	1,449	1,381	1,196	2,029	1,865	15,966
361442	NEW ULM TELECOMM INC	9,409	12,915	13,122	10,090	11,253	11,772	12,063	11,889	11,164	16,276	11,446	131,399
361443	LORETEL SYSTEMS INC	9,774	14,457	14,528	14,532	14,184	13,840	13,562	13,228	12,546	22,664	22,167	165,482
361445	CENTURYTEL - MN (NORTHLAND dba PTI)	1,155	1,374	1,356	1,357	1,479	1,458	1,469	1,630	6,693	63,454	47,298	128,723
361448	OSAKIS TEL CO	1,532	2,648	3,185	3,008	3,320	3,645	3,771	4,000	4,189	7,916	5,801	43,015
361450	PARK REGION MUTUAL TEL CO	2,400	3,065	4,096	2,446	2,562	2,620	2,752	2,732	2,551	4,311	3,315	32,850
361451	PAUL BUNYAN RURAL TEL COOP	8,254	9,225	9,355	8,120	8,533	8,377	7,884	7,760	7,096	8,920	10,574	94,098
361453	PEOPLES TEL CO - MN	4,376	8,404	4,884	3,836	3,990	3,774	3,407	3,211	2,965	5,436	3,313	47,596
361454	PINE ISLAND TEL CO	1,859	2,344	2,997	2,845	2,969	2,806	2,842	2,711	2,392	3,917	1,521	29,203
361456	SPRINT - MN INC	69,252	87,421	79,313	76,828	86,008	92,416	97,322	71,266	46,774	124,874	84,773	916,247
361472	REDWOOD COUNTY TEL	7,014	10,501	7,473	6,768	6,414	6,249	5,465	5,022	4,788	6,800	4,113	70,607
361474	ROTHSAY TEL CO INC	386	411	409	161	240	274	390	408	311	385	329	3,704
361475	RUNESTONE TEL ASSN	6,069	7,409	6,564	6,130	6,165	6,045	5,702	5,558	5,093	8,233	5,539	68,507
361476	SACRED HEART TEL CO	257	336	644	564	522	533	414	408	395	756	973	5,802
361479	SCOTT RICE TEL CO	1,312	2,145	3,386	2,481	2,579	2,923	3,020	3,060	3,148	5,628	5,255	34,937
361482	SHERBURNE COUNTY RURAL TEL CO	1,791	2,780	3,414	3,108	3,830	4,632	4,901	5,374	5,311	7,408	6,400	48,949
361483	SLEEPY EYE TEL CO	4,778	6,198	5,691	6,020	6,060	5,856	5,478	5,553	5,621	8,114	4,259	63,628
361485	SPRING GROVE COOP TEL CO	396	482	546	1,234	1,884	2,272	2,331	2,256	2,324	1,439	3,329	18,493
361487	STARBUCK TEL CO	1,556	2,008	3,447	3,374	3,678	3,717	3,648	3,612	3,400	6,246	5,266	39,952
361491	TWIN VALLEY-ULEN TELEPHONE CO	6,676	7,888	7,478	7,301	6,741	6,485	6,178	6,107	6,314	11,959	9,310	82,437
361494	UPSALA COOP TEL ASSN	2,793	3,408	3,486	2,534	2,535	2,572	2,482	2,355	2,175	445	1,192	25,977
361495	VALLEY TEL CO - MN	1,326	1,714	1,874	1,393	1,483	1,516	1,551	1,683	1,628	2,895	3,513	20,576
361499	CROSSLAKE TEL CO	415	584	429	398	420	402	452	514	506	877	751	5,748
361500	NORTHERN TEL CO - MN	63	84	84	168	168	196	252	252	245	191	167	1,870

TABLE 2.7 LIFELINE PAYMENTS BY STUDY AREA

STUDY ARE	A NAME	1989	1990	1991	1992	1993	1994	1995	1996	1997	1998	1999	CUMULATIVE TOTAL
361501	WEST CENTRAL TEL	9,143	10,674	11,074	9,464	9,712	9,761	9,309	8,545	7,550	10,694	10,255	106,181
361502	WESTERN TEL CO	3,214	4,211	4,210	2,066	1,758	1,896	1,864	1,760	1,746	3,968	4,283	30,976
361505	WIKSTROM TEL CO INC	13,661	17,808	19,304	16,438	15,935	15,930	15,404	14,330	13,820	23,977	25,233	191,840
361507	WINSTED TEL CO	123	120	168	197	686	918	1,110	1,303	1,047	1,166	802	7,640
361508	WINTHROP TEL	1,573	1,703	2,158	1,580	1,685	1,677	1,796	1,542	1,342	766	695	16,517
361510	WOODSTOCK TEL CO	1,411	1,654	1,607	1,029	1,110	1,270	1,370	1,330	1,186	2,282	3,152	17,401
361512	WOLVERTON TEL CO	0	77	120	121	132	132	124	77	84	0	0	867
361515	ZUMBROTA TEL CO	810	920	1,503	1,217	1,332	1,391	1,547	1,661	2,237	4,229	3,609	20,456
361654	INTERSTATE TELECOM COOP - MN	3,135	3,257	2,688	2,681	2,996	3,096	2,916	2,644	2,577	3,643	4,317	33,950
365142	US WEST - MN	1,104,452	1,532,930	1,682,314	1,574,640	1,462,853	1,504,375	1,502,310	1,458,653	1,420,931	2,581,515	2,676,391	18,501,364
	MINNESOTA TOTALS	1,658,815	2,256,567	2,416,108	2,258,780	2,295,299	2,332,178	2,170,211	2,080,597	1,998,168	3,534,194	3,470,968	26,471,885
000440	MISSISSIPPI												
280446	BAY SPRINGS TEL CO	0	0	0	0	0	0	0	0	0	221	801	1,022
280447	BRUCE TELEPHONE CO - MS	0	0	0	0	0	0	0	0	0	40	269	309
280448	CALHOUN CITY TEL. CO., INC.	0	0	0	0	0	0	0	0	0	0	206	206
280452	DELTA TEL CO	0	0	0	0	0	0	0	0	0	242	325	567
280453	ALLTEL MISSISSIPPI	0	0	0	0	0	0	0	0	0	186	2,700	2,886
280454	FRANKLIN TEL CO - MS	0	0	0	0	0	0	0	0	0	1,815	3,416	5,231
280456	GEORGETOWN TELE. CO., INC.	0	0	0	0	0	0	0	0	0	0	167	167
280458	CENTURYTEL - N MISSISSIPPI	0	0	0	0	0	0	0	0	0	268	1,683	1,951
280460	FRONTIER COMM OF MISSISSIPPI	0	0	0	0	0	0	0	0	0	3,330	3,727	7,057
280462	MOUND BAYOU TEL & COMM.	0	0	0	0	0	0	0	0	0	21	0	21
280467	SMITHVILLE TEL. CO.	0	0	0	0	0	0	0	0	0	0	20	20
283301	SOUTHEAST MISSISSIPPI TEL. CO.	0	0	0	0	0	0	0	0	0	0	142	142
285184	SO CENTRAL BELL-MS	0	0	16,962	29,506	109,841	339,633	399,633	401,106	349,468	880,975	1,122,966	3,650,090
	MISSISSIPPI TOTALS	0	0	16,962	29,506	109,841	339,633	399,633	401,106	349,468	887,098	1,136,422	3,669,669
400.400	MISSOURI	•			•	2	•			004	4.050	F 070	40.500
420463	BPS TEL CO	0	0	0	0	0	0	0	0	604	4,858	5,076	10,538
421186	GTE NORTH - MO	0	0	18,988	34,048	32,484	28,588	4,982	3,059	1,640	8,948	14,215	146,952
421789	KS ST DBA GTE E. MO	0	0	2,416	6,022	9,704	10,573	3,788	1,064	96	251	318	34,232
421846	CONT MO DBA GTE MO	0	0	8,534	22,339	36,416	31,341	13,170	6,692	2,764	10,450	16,854	148,560
421865	CITIZENS TEL HIGGINSVILLE, MO	0	0	0	0	0	0	0	0	0	30	241	271
421866	OZARK TEL CO	0	0	0	0	0	0	0	0	0	606	510	1,116
421882	FIDELITY TEL CO	0	0	0	0	0	0	0	0	0	138	1,740	1,878
421885	ALLTEL MISSOURI	0	0	0	0	0	0	0	0	0	662	4,059	4,721
421886	GOODMAN TEL CO	0	0	0	0	0	0	0	0	0	45	150	195
421888	GRAND RIVER MUTUAL TEL CORP - MO	0	0	0	0	0	0	0	0	0	106	467	573
421917	MID-MISSOURI TELEPHONE CO.	0	0	0	0	0	0	0	0	0	0	10	10
421922	CONTEL MO DBA GTE MO	0	0	24,142	51,229	55,788	57,929	37,904	18,372	8,086	24,282	36,139	313,871
421928	NEW LONDON TEL. CO.	0	0	0	0	0	0	0	0	0	0	113	113
421931	MODERN TELECOMMUNICATIONS	0	0	0	0	0	0	0	0	0	192	118	310
421931	MODERN TELECOM. CO.	0	0	0	0	0	0	0	0	0	0	265	265
421936	PEACE VALLEY TEL CO	0	0	0	0	0	0	0	0	0	119	253	372
421945	SENECA TEL. CO.	0	0	0	0	0	0	0	0	0	0	10	10
421949	STEELVILLE TEL EXCH INC	0	0	0	0	0	0	0	0	0	40	114	154
421957	SPRINT - MISSOURI INC	0	0	0	0	0	0	1,193	1,258	1,370	2,348	5,776	11,945
425213	SOUTHWESTERN BELL-MO	633,736	620,605	594,022	597,500	564,619	525,108	529,175	456,102	420,906	498,027	668,073	6,107,873
	MISSOURI TOTALS	633,736	620,605	648,102	711,138	699,011	653,539	590,212	486,547	435,466	551,102	754,501	6,783,959
	MONTANA												
482235	BLACKFOOT TEL COOP	1,646	2,190	2,461	2,804	2,994	3,251	3,254	3,363	2,995	7,530	10,639	43,127
482241	HOT SPRINGS TEL CO	0	0	0	0	798	1,260	1,078	1,694	1,799	2,233	2,408	11,270
482242	INTERBEL TEL COOP	0	0	0	0	0	0	0	0	0	763	1,218	1,981
482244	LINCOLN TEL CO INC	0	135	138	236	439	443	494	474	428	721	1,029	4,537
482246	MID-RIVERS TEL COOP	1,128	1,403	1,475	1,703	2,029	4,683	5,688	5,985	6,119	13,883	14,385	58,481
482247	NEMONT TEL COOP-MT	30	72	84	141	253	4,595	6,749	6,196	6,036	19,216	29,541	72,913
482249	CENTURYTEL OF MT	0	0	0	0	8,886	21,209	24,979	28,143	26,818	54,292	76,507	240,834

TABLE 2.7 LIFELINE PAYMENTS BY STUDY AREA

STUDY ARE	EA NAME	1989	1990	1991	1992	1993	1994	1995	1996	1997	1998	1999	CUMULATIVE TOTAL
482250	PROJECT TEL CO	0	77	106	139	230	1,085	1,329	988	1,199	3,593	5,771	14,517
482251	RANGE TEL COOP-MT	0	0	0	0	0	88	154	1,072	1,523	3,236	4,295	10,368
482252	RONAN TEL CO	0	0	0	0	0	0	0	0	0	6,958	9,233	16,191
482254	SOUTHERN MONTANA TEL	0	0	0	0	0	0	62	51	12	168	252	545
482255	3 RIVERS TEL COOP	0	0	0	0	0	1,833	4,193	5,866	5,968	19,440	31,250	68,550
482257	TRIANGLE TEL COOP ASSN	0	0	0	0	0	0	0	0	0	3,682	10,843	14,525
482416	GTE NORTHWEST INC-MT	4,282	3,977	3,668	4,201	5,566	5,497	0	0	0	0	0	27,191
483308	CLARK FORK TELECOM	0	0	0	0	0	4,477	4,102	3,693	3,517	8,418	13,307	37,514
483310	CENTRAL MONTANA COMM	0	0	0	0	0	3,392	4,559	4,883	3,184	8,288	11,158	35,464
484322	CITIZENS-MONTANA	0	0	0	0	0	0	11,865	12,173	8,608	14,894	21,842	69,382
485104	US WEST - MT	185,009	226,842	220,953	224,822	245,675	229,628	221,806	254,046	251,539	510,680	579,261	3,150,261
	MONTANA TOTALS	192,095	234,696	228,885	234,046	266,870	281,441	290,312	328,627	319,745	677,995	822,939	3,877,651
	NEBRASKA												0
371186	GTE NORTH - NE	0	0	0	0	0	0	0	0	0	32,597	44,681	77,278
371516	ARAPAHOE TEL CO	0	0	0	0	0	0	0	0	0	2,812	3,135	5,947
371517	ARLINGTON TELEPHONE COMPANY	0	0	0	0	0	0	0	0	0	159	365	524
371518	ELSIE COMMUNICATIONS	0	0	0	0	0	0	0	0	0	10	60	70
371524	BLAIR TELEPHONE COMPANY	0	0	0	0	0	0	0	0	0	2,321	5,191	7,512
371525	3 RIVER TELCO	0	0	0	0	0	0	0	0	0	2,206	2,378	4,584
371526	CAMBRIDGE TELEPHONE CO - NE	0	0	0	0	0	0	0	0	0	1,956	1,990	3,946
371530	CONSOLIDATED TELCO	0	0	0	0	0	0	0	0	0	983	933	1,916
371531	CLARKS TEL CO	0	0	0	0	0	0	0	0	0	436	620	1,056
371532	CONSOLIDATED TEL CO - NE	0	0	0	0	0	0	0	0	0	2,145	2,308	4,453
371534	COZAD TEL CO	0	0	0	0	0	0	0	0	0	1,237	3,708	4,945
371536	CURTIS TEL CO	0	0	0	0	0	0	0	0	0	1,620	1,670	3,290
371537	DALTON TEL. CO.,INC.	0	0	0	0	0	0	0	0	0	0	44	44
371540	DILLER TEL CO	0	0	0	0	0	0	0	0	0	711	725	1,436
371542	EASTERN NEBRASKA TEL CO	0	0	0	0	0	0	0	0	0	2,021	3,416	5,437
371544	ELSIE MUTUAL TEL CO	0	0	0	0	0	0	0	0	0	15	0	15
371545	EUSTIS TEL EXCHANGE	0	0	0	0	0	0	0	0	0	132	132	264
371553	GLENWOOD TEL MEMBERSHIP CORP	0	0	0	0	0	0	0	0	0	1,206	2,050	3,256
371555	HAMILTON TEL CO	0	0	0	0	0	0	0	0	0	5,448	5,301	10,749
371556	HARTINGTON TEL	0	0	0	0	0	0	0	0	0	565	652	1,217
371557	HARTMAN TEL EXCH INC	0	0	0	0	0	0	0	0	0	177	152	329
371558	HEMINGFORD COOP TEL	0	0	0	0	0	0	0	0	0	459	660	1,119
371559	HENDERSON COOP TEL CO	0	0	0	0	0	0	0	0	0	329	424	753
371561	HERSHEY COOP TEL CO	0	0	0	0	0	0	0	0	-	232	316	548
371562 371563	HOME TEL CO - NE	0	0	0	0	0 0	0	0	0	0	624 975	619 1.052	1,243
	HOOPER TEL CO	0	0	0	0	0	0	0	0	0		,	2,027
371565	K & M TEL CO INC	0	O	0	0	· ·	Ü	0	· ·	0	656	795	1,451
371567	KEYSTONE-ARTHUR TEL CO	0	0	0	0	0	0	0	0		66 174 003	182	248
371568 371574	ALLTEL (ALIANT) NEBRASKA CENTRAL TEL CO	0	0	0	0	0	0	0	0	0	174,003 10.285	264,395 11,017	438,398 21,302
		0	0	0	0	0	0	0	0	0	-,	,	
371576	NEBCOM INC NORTHEAST NEBRASKA TELEPHONE	0	0	0	0	0	0	0	0	0	6,368	3,987	10,355 11,257
371576	GREAT PLAINS COMMUNICATIONS	-	-	-	0	-	-	0	-	-	4,011	7,246	,
371577 371581	PIERCE TEL CO	0	0	0	0	0	0	0	0	0	42,177	51,488	93,665
		0	0	0	0	0	0	0	0	0	785	1,039	1,824
371582 371586	PLAINVIEW TEL CO ROCK COUNTY TEL CO	0	0	0	0	0	0	0	0	0	1,181	1,565	2,746
371586	SE NEBRASKA TEL CO	0	0	0	0	0	0	0	0	0	503 7,864	883 9,059	1,386 16,923
371591	SE NEBRASKA TEL CO STANTON TEL CO INC	0	0	0	0	0	0	0	0	0	7,864 831	9,059	1,798
371592	SPRINT/UNITED OF THE WEST - NE	0	0	0	0	0	0	0	0	0			,
371595 371597	WAUNETA TEL CO	0	0	0	0	0	0	0	0	0	11,489 678	15,154 868	26,643 1,546
371597 372455	BENKELMAN TEL CO	0	0	0	0	0	0	0	0	0	1,172	1,393	2,565
372455 375143	US WEST - NE	0	0	0	0	0	0	0	0	0	295,673	356,652	652,325
	NEBRASKA TOTALS	0	0	0	0	0	0	0	0	0	619,118	809,272	1,428,390
	NEVADA												
552302	CONTEL OF CALIF-NV	38	834	1,344	2,094	2,116	1,902	2,051	1,641	1,238	1,273	9,248	23,779

TABLE 2.7 LIFELINE PAYMENTS BY STUDY AREA

													CUMULATIVE
STUDY ARE	ANAME	1989	1990	1991	1992	1993	1994	1995	1996	1997	1998	1999	TOTAL
552348	SPRINT/CENTRAL - NEVADA	61,714	59,155	57,622	57,856	69,874	82,283	85,553	69,916	63,294	195,653	216,023	1,018,943
552349	CHURCHILL COUNTY TEL	0	0	1,210	2,297	4,050	2,951	2,814	2,800	2,506	9,060	9,552	37,240
552351	LINCOLN CTY TEL SYS	0	0	0	0	0	0	0	0	0	633	2,612	3,245
552353	MOAPA VALLEY TEL CO	0	0	0	0	0	0	0	0	0	695	2,120	2,815
552356	RIO VIRGIN TEL CO	0	0	0	0	0	0	0	0	0	126	602	728
553304	HUMBOLDT TEL CO	0	0	0	0	0	0	0	0	0	1,087	1,203	2,290
554431	CITIZENS-NV-NORTH	0	0	0	0	0	0	0	0	0	4,965	6,693	11,658
554432	CITIZENS-NV-SOUTH	0	0	0	0	0	0	0	0	0	1,222	1,696	2,918
555173	NEVADA BELL	51,648	62,300	73,862	85,348	96,618	107,304	116,236	122,305	147,978	0	504,271	1,367,870
	NEVADA TOTALS	113,400	122,289	134,038	147,595	172,658	194,440	206,654	196,662	215,016	214,714	754,020	2,471,486
	NEW HAMPSHIRE						_	_	_				
120039	GRANITE STATE TEL	0	0	0	0	0	0	0	0	0	740	1,570	2,310
120043	DUNBARTON TEL CO	0	0	0	0	0	0	0	0	0	5	0	5
120045	KEARSARGE TEL CO	0	0	0	0	0	0	0	0	0	187	1,105	1,292
120047	MERRIMACK COUNTY TEL	0	0	0	0	0	0	0	0	0	2,501	3,551	6,052
120049	UNION TEL CO	0	0	0	0	0	0	0	0	0	268	735	1,003
123321	MCTA (CONTOOCOOK TELEPHONE CO)	0	0	0	0	0	0	0	0	0	4,236	6,992	11,228
125113	BELL ATLANTIC NORTH - NH	0	0	0	0	0	0	0	0	0	154,425	318,003	472,428
	NEW HAMPSHIRE TOTALS	0	0	0	0	0	0	0	0	0	162,362	331,956	494,318
	NEW JERSEY												
160135	WARWICK VALLEY - NJ	0	0	0	0	0	0	0	0	0	1,418	1,664	3,082
160138	SPRINT/UNITED TEL CO - NJ	0	0	0	0	0	0	0	0	0	8,596	28,719	37,315
165120	BELL ATLANTIC - NJ	0	0	0	0	0	0	0	0	0	307,694	374,474	682,168
	NEW JERSEY TOTALS	0	0	0	0	0	0	0	0	0	317,708	404,857	722,565
	NEW MEXICO												
492080	GTE SOUTHWEST INC-NM	0	0	0	0	0	6,506	40,931	38,896	35,620	49,261	57,480	228,694
492176	VALLEY TEL COOP - NM	0	0	0	0	0	0	0	0	0	590	1,477	2,067
492177	CON. WEST DBA GTE OF THE WEST - NM	20,995	23,405	63,884	97,087	165,775	131,147	56,647	43,895	62,178	93,527	113,691	872,231
492259	BACA VALLEY TEL CO	0	0	0	0	0	0	0	426	620	1,246	1,617	3,909
492262	ENMR TEL COOP INC-NM	0	0	0	0	0	0	0	0	0	23,271	32,416	55,687
492263	LA JICARITA RURAL TEL COOP	0	0	0	0	0	0	0	9,223	10,122	29,078	30,506	78,929
492264	LEACO RURAL TEL COOP	0	0	0	0	0	0	0	0	0	7,107	7,450	14,557
492265	TULAROSA BASIN TEL. CO	0	0	0	0	0	0	0	14,278	11,784	20,671	20,874	67,607
492268	WESTERN NEW MEXICO TEL CO	3,506	4,369	5,488	7,058	9,031	10,965	13,202	15,080	16,953	31,410	36,204	153,266
492270	PENASCO VALLEY TEL COOP	0	0	0	0	0	97 0	1,448 0	1,544	1,874	2,507	3,579	11,049
492272 492274	ROOSEVELT CNTY RURAL TEL COOP CENTURYTEL OF SW - NM	0	0	0	0	0	0	0	179 0	2,181 0	5,048 868	15,539 4,296	22,947 5,164
494449	NAVAJO COMMUN-NM	0	0	0	0	0	0	0	0	0	9,282	4,296 14,083	23,365
495105	US WEST - NM	440,954	500,618	546,078	640,665	992,304	1,209,113	1,104,559	1,141,458	1,131,837	2,346,359	2,536,217	12,590,162
	NEW MEXICO TOTALS	465,455	528,392	615,450	744,810	1,167,110	1,351,322	1,175,856	1,264,979	1,273,169	2,620,225	2,875,429	14,082,197
		,						, , -	, , -				
450074	NEW YORK	4.050	0.045	F 0.40	0.005	0.050	0.000	4 000	4740	4.040	45 5 47	45.050	00.000
150071	ARMSTRONG TEL CO-NY	1,258	3,045	5,343	3,895	3,656	3,939	4,630	4,710	4,919	15,547	15,258	66,200
150072	FRONTIER COMM -AUSABLE VAL	2,930	4,177	5,244	6,292	5,723	7,061	9,145	9,680	7,535	21,771	22,041	101,599
150073	BERKSHIRE TEL CO	989	889	879 141	864 176	976 159	1,125	1,147	1,076	1,642	4,442	6,323	20,352
150076 150077	CASSADAGA TEL CORP CHAMPLAIN TEL CO	150 4.476	82 0	141 0	176 0	158 6.276	205	444 7.960	516 8.038	588	2,300 20.498	2,490 22.098	7,250
150077	CHAUTAUQUA & ERIE TEL CORP	4,476 1,625	1,613	1,669	1,834	6,276 1,981	7,661 2,739	7,960 4,675	8,038 5,881	8,628 5,732	20,498	22,098 21,195	85,635 69,252
150078	CHAUTAUQUA & ERIE TEL CORP CHAZY & WESTPORT TEL CORP	1,708	1,613	1,009	1,834	1,981	2,739 1,686	4,675 1,757	1,718	5,732 1,918	20,308 5,620	21,195 5,539	25,178
150079	CITIZENS HAMMOND NY	300	614	824	1,306	1,409	1,086	1,757	1,718	2,133	5,620 0	5,539	10,832
150081	TACONIC TEL CORP	7,670	7,937	8,712	8,835	12,405	13,914	11,335	16,387	2,133	48,348	48,869	204,614
150085	CROWN POINT TEL CORP	375	7,937 498	602	6,635 894	1,417	13,914	1,590	1,695	20,202	46,346 5,188	40,009	20,216
150088	DELHI TEL CO	727	805	798	769	736	640	859	841	945	3,157	3,183	13,460
150088	DEPOSIT TEL CO	9,731	11,101	12,497	11,830	13,160	17,179	17,940	17,455	15,382	3,137	21,760	148,035
150089	DUNKIRK & FREDONIA TEL CO	489	0	72	1,060	1,148	1,791	2,513	2,395	3,041	11,399	11,314	35,222

TABLE 2.7 LIFELINE PAYMENTS BY STUDY AREA

STUDY AREA	A NAME	1989	1990	1991	1992	1993	1994	1995	1996	1997	1998	1999	CUMULATIVE TOTAL
150092	EDWARDS TEL CO	2,503	2,477	1,577	1,872	1,754	2,224	2,921	3,365	3,481	9,517	9,824	41,515
150093	EMPIRE TEL CORP - NY	3,735	4,535	4,452	4,589	5,425	6,142	6,587	6,381	6,895	9,377	9,026	67,144
150095	FISHERS ISLAND TEL	33	0	0	0	0, 120	0,1.12	0	0	0	0,0.1	0,020	33
150097	GERMANTOWN TEL CO	683	704	789	752	908	997	973	952	913	3,225	3,812	14,708
150099	HANCOCK TEL CO - NY	621	617	606	659	782	985	1,116	1,198	1,101	2,379	4,012	14,076
150100	FRONTIER COMM OF NY	8,750	10,289	11,438	13,706	14,132	15,047	18,037	19,039	15,653	58,465	61,453	246,009
150104	MARGARETVILLE TEL CO	6,750	1,032	11,436	13,700	520	948	894	838	988	2,697	2,818	11,351
150104			,	-	-						,		
	MIDDLEBURGH TEL CO	1,467	1,111	1,534	1,695	1,804	1,952	2,970	3,360	3,310	10,039	9,839	39,081
150106	ALLTEL NY-FULTON	19,416	20,996	22,837	25,263	27,203	28,093	29,534	29,332	28,397	84,027	83,803	398,901
150107	NEWPORT TEL CO	2,486	2,051	2,073	1,391	1,907	1,996	1,924	1,687	1,590	3,037	3,613	23,755
150108	NICHOLVILLE TEL CO	332	459	734	733	1,281	1,750	1,884	1,849	1,883	4,965	4,585	20,455
150109	ALLTEL NY-JAMESTOWN	18,353	20,135	20,622	22,306	22,466	24,659	30,551	31,900	30,505	98,296	98,541	418,334
150110	OGDEN TEL CO - NY	1,799	2,006	2,390	2,717	2,890	2,802	2,999	3,000	3,000	6,831	7,016	37,450
150111	ONEIDA COUNTY RURAL TEL CO	501	1,228	1,630	2,304	2,887	3,526	3,433	3,966	3,412	4,505	2,705	30,097
150112	ONTARIO TEL CO	1,294	1,359	1,326	1,410	1,140	1,402	1,494	1,479	1,490	5,340	6,066	23,800
150113	ALLTEL NY- RED JACKET	1,275	1,184	1,166	1,221	1,316	1,367	1,630	1,782	1,679	5,170	5,387	23,177
150114	ORISKANY FALLS TEL CORP	562	745	474	464	1,331	1,016	880	704	726	2,134	2,517	11,553
150116	PATTERSONVILLE TEL CO - NY	1,024	842	606	692	643	709	668	613	596	1,875	1,669	9,937
150118	PORT BYRON TEL CO	2,323	2,737	2,912	2,851	3,058	1,923	2,719	3,257	3,063	8,683	9,926	43,452
150121	FRONTIER-ROCHESTER	216,951	256,757	305,319	352,773	375,538	366,706	490,785	547,301	534,517	1,374,195	1,442,636	6,263,478
150122	FRONTIER COMM OF SENECA GORHAM	1,682	1,518	1,568	1,540	1,631	1,834	2,409	2,545	1,920	7,336	7,372	31,355
150125	STATE TEL CO	7,296	6,038	5,955	5,994	5,851	4,938	4,908	5,850	6,484	19,884	19,228	92,426
150128	FRONTIER COMM OF SYLVAN LAKE	1,044	1,133	1,321	1,575	1,656	1,606	1,645	1,749	1,681	5,173	5,943	24,526
150129	TOWNSHIP TEL CO	1,151	968	772	1,006	1,760	2,576	2,469	2,680	2,903	6,388	9,426	32,099
150131	TRUMANSBURG HOME TEL CO	1,666	2.046	1.760	1,594	1,900	2,215	2,607	2,771	2.873	8.067	8,600	36,099
150133	VERNON TEL CO	488	1,070	1,378	1,527	1,677	1,321	1,167	794	1,052	3,294	3.822	17,590
150135	WARWICK VALLEY - NY	611	1,031	1,319	1,339	1,332	1,332	1,444	1,550	1,657	3,495	3,346	18,456
154532	CITIZENS OF NY - UPSTATE	0	0	0	0	0	68,518	165,799	133,959	124,306	330,717	320,805	1,144,104
154533	CITIZENS OF NY - RED HOOK	0	0	0	0	0	1,546	3,925	3,440	3,002	9,153	8,806	29,872
154534	CITIZENS OF NY - WESTERN CO	0	0	0	0	0	6,119	14,059	12,035	10,801	29,621	28,718	101,353
155130	BELL ATLANTIC dba NY TEL CO	8,586,874	10,876,925	15,215,138	17,804,661	20,437,185	23,227,796	26,320,114	30,023,164	28,452,551	52,242,584	48,335,911	281.522.903
155130	MANHATTAN TEL CORP dba METROPOLITA	A 0,300,674	10,070,923	13,213,130	17,004,001	20,437,103	23,227,790	20,320,114	0 0	20,432,331	257,762	751,230	1,008,992
155130	MCI METRO ACCESS TRANSMISSION SRV		0	0	0	0	0	0	0	0	0	15,848	15,848
	NEW YORK TOTALS	8,917,964	11,253,994	15,649,754	18,295,637	20,970,135	23,844,744	27,188,016	30,924,772	29,327,216	54,776,809	51,472,733	292,621,774
	NORTH CAROLINA												
230468	ATLANTIC TEL MEMBERSHIP CORP	319	1,309	1,323	1,365	1,666	2,198	2,254	1,792	1,904	2,604	16,387	33,121
230469	BARNARDSVILLE TEL CO	71	70	276	360	382	323	252	259	299	1,714	5,217	9,223
230470	SPRINT/CAROLINA TEL CO	317,421	298,910	310,069	424,073	439,499	433,209	375,760	387,350	371,373	892,969	1,215,494	5,466,127
230471	SPRINT/CENTRAL - NC	29,782	24,718	25,526	30,536	33,264	40,446	39,945	38,478	35,267	92,505	162,645	553,112
230473	CITIZENS TEL CO - NC	4,491	4,323	4,690	4,591	4,772	4,711	4,350	4,197	4,030	9,135	19,033	68,323
230474	CONCORD TEL CO	2,533	2,434	3,292	8,371	11,696	12,879	13,070	16,443	16,162	41,181	73,353	201,414
230476	ALLTEL CAROLINA-NORTH	12,680	9,656	9,582	12,624	13,085	15,423	19,383	22,204	21,745	68,144	139,226	343,752
230478	ELLERBE TEL CO	813	756	774	825	724	628	717	840	835	4,511	7,978	19,401
230479	GTE SOUTH INC - NC	12,300	11,525	3.404	11,373	12,979	14,328	21,352	23,631	20,963	42,744	71.122	245,721
230483	LEXCOM TEL CO	2,904	2,762	2,218	2,426	2,741	2,805	2,250	2,588	2,376	5,593	11,452	40,115
230485	MEBTEL. INC	1,200	1,044	1,169	1,573	1,788	2,311	2,394	2,701	2,854	5,453	7,364	29,851
230491	NORTH STATE TELEPHONE CO	9,003	7,272	6,874	8,247	8,560	8,631	7,682	8,338	2,654 8,754	18,830	32,732	124,923
230494	PINEVILLE TEL CO	9,003	,	39	36	36	36	7,002	o,336 21	0,754	10,030	32,732	255
230494			36								•		
	RANDOLPH TEL CO	312	334	229	370	461	750	1,007	903	791	1,507	1,222	7,886
230496	RANDOLPH MEMBERSHIP CORP	159	131	124	163	370	598	667	849	843	2,374	3,135	9,413
230497	PIEDMONT MEMBERSHIP CORP	306	302	300	252	299	329	220	176	176	385	861	3,606
230498	SALUDA MOUNTAIN TEL CO	57	57	84	132	135	165	208	211	240	621	1,082	2,992
230500	SERVICE TEL CO	667	0	726	644	618	519	440	398	385	861	1,687	6,945
230501	SKYLINE TEL MEMBERSHIP CORP	3,455	4,724	5,152	7,049	8,149	8,424	8,518	10,073	10,153	28,007	48,636	142,340
230502	STAR TEL MEMBERSHIP CORP	1,448	1,706	1,744	4,226	5,414	5,908	8,424	7,840	7,909	16,538	30,070	91,227
230503	SURRY TEL MEMBERSHIP CORP	2,321	2,613	2,761	2,842	3,672	3,833	3,686	3,724	3,593	6,426	9,380	44,851
230505	TRI COUNTY TEL MEMBR CORP - NC	130	141	132	132	150	168	211	216	243	490	924	2,937
230509	CONTEL NC DBA GTE NC	36,302	35,767	36,999	40,454	43,211	43,664	40,488	37,055	34,850	91,099	173,969	613,858
230510	WILKES TEL MEMBERSHIP CORP	722	730	936	1,595	1,807	1,657	1,246	1,091	820	2,268	6,608	19,480
230511	YADKIN VALLEY TEL MEMB CORP	3,126	3,111	3,016	3,427	3,574	3,803	3,602	3,698	3,657	8,078	9,415	48,507

TABLE 2.7 LIFELINE PAYMENTS BY STUDY AREA

STUDY ARE	ANAME	1989	1990	1991	1992	1993	1994	1995	1996	1997	1998	1999	CUMULATIV TOTAL
235193	BELL SOUTH - NC	238,932	223,013	226,154	307,444	363,853	395,346	363,884	397,327	398,747	1,099,018	1,706,511	5,720,22
	NORTH CAROLINA TOTALS	681,469	637,444	647,593	875,130	962,905	1,003,092	922,046	972,403	948,969	2,443,601	3,755,503	13,850,15
	NORTH DAKOTA												
381447	NORTH DAKOTA TEL CO	0	0	0	0	0	0	0	0	190	47,205	47,869	95,26
381604	BEK COMM. COOP	0	0	0	0	0	0	0	0	13,143	4,210	6,930	24,28
381604	BEK COMMUNICATIONS 1 INC	0	0	0	0	0	0	0	0	0	15,850	11,453	27,30
381607	CTC TELECOM	0	0	0	0	0	0	0	0	0	17,335	20,853	38,18
381610 381610	DAKOTA CENTRAL COOP DAKOTA CENTRAL TELECOM 1 INC	0	0	0	0 0	0	0	0	0	3,007 0	2,310 7,833	3,391 6,334	8,70 14,16
381611	DICKEY RURAL COOP	0	0	0	0	0	0	0	0	13,237	7,033 3,165	5,027	21,42
381611	DICKEY RURAL COMMUNICATIONS	0	0	0	0	0	0	0	0	13,237	20.236	20.942	41.17
381614	POLAR TELECOMMUNICATIONS	0	Õ	0	0	0	0	0	0	1,044	2,781	2,060	5,88
381615	GRIGGS COUNTY TEL CO	0	0	0	0	0	0	0	0	1,015	2,963	4,413	8,39
381616	INTER-COMMUNITY TEL	0	0	0	0	0	0	0	0	1,157	1,093	2,149	4,39
381616	INTER-COMMUNITY TEL CO 11	0	0	0	0	0	0	0	0	0	1,723	1,894	3,61
381617	MIDSTATE TEL CO	0	0	0	0	0	0	0	0	0	2,090	3,026	5,11
381622	MOORE & LIBERTY TEL	0	0	0	0	0	0	0	0	308	1,259	1,927	3,49
381623	NOONAN FARMERS TEL CO	0	0	0	0	0	0	0	0	0	270	480	75
381625 381630	NORTHWEST COMM COOP POLAR COMM MUTUAL AID CORP	0	0	0	0 0	0	0 74	0 84	0 73	0 49	6,668 6.326	8,649 8.123	15,31
381630	RED RIVER RURAL TEL	159	218	240	249	540	689	729	2,758	3,854	6,326 1,328	1,987	14,72 12,75
381631	RED RIVER RURAL TEL RED RIVER TELECOM	159	210	240	249	0	009	729	2,756	3,654 0	6,285	6,933	13,21
381632	RESERVATION TEL COOP	0	0	0	0	0	0	0	0	3,549	11,347	18,186	33,08
381636	UNITED TEL MUTUAL AID CORP	ő	ő	Ö	Ö	Ö	Õ	Õ	0	0,040	4,846	6,399	11,24
381636	INTER-COMMUNITY TEL CO 11	0	0	0	0	0	0	0	0	0	38,626	49,791	88,41
381637	W RIVER TELECOM	0	0	0	0	0	0	0	7,436	11,438	12,626	0	31,50
381637	W RIVER COMMUNICATIONS	0	0	0	0	0	0	0	0	0	23,465	0	23,46
381638	MIDSTATE COMM	0	0	0	0	0	0	0	0	1,185	2,844	2,911	6,94
382247	NEMONT TEL COOP-ND	0	0	0	0	0	0	0	0	0	63	97	16
383303	SRT COMM INC	0	0	15,423	43,468	42,334	47,025	44,926	41,854	40,173	68,106	68,079	411,38
385144	US WEST - ND	0	299,611	422,639	403,470	379,022	364,467	332,994	281,313	216,147	563,421	598,326	3,861,41
	NORTH DAKOTA TOTALS	159	299,829	438,302	447,187	421,896	412,255	378,733	333,434	309,496	876,274	908,229	4,825,79
	NORTHERN MARIANA ISLANDS												
653700	MICRONESIAN TELECOM CORP	0	0	0	0	0	0	0	0	0	10,659	30,391	41,05
	NORTHERN MARIANA ISLANDS TOTALS	0	0	0	0	0	0	0	0	0	10,659	30,391	41,05
300585	OHIO ARCADIA TEL CO	0	0	0	0	132	140	172	191	182	192	238	1,24
300586	THE ARTHUR MUTUAL TEL CO	0	0	21	287	437	387	190	195	153	124	434	2,22
300588	AYERSVILLE TEL CO	0	0	41	288	408	315	241	168	48	140	125	1,77
300589	BASCOM MUTUAL TEL CO	0	0	0	36	32	0	0	0	0	0	0	· (
300590	BENTON RIDGE TEL CO	0	0	0	342	213	252	252	244	190	252	147	1,89
300594	THE CHAMPAIGN TEL CO	0	0	1,807	6,701	8,495	10,392	9,779	8,910	9,613	19,300	15,623	90,62
300597	CHILLICOTHE TEL	0	0	6,480	30,822	43,237	40,484	41,268	39,005	37,110	81,672	85,005	405,08
300598	MCCLURE TEL CO	0	0	0	444	373	374	413	491	553	1,127	731	4,50
300604	COLUMBUS GROVE TEL	0	0	198	641	678	677	727	602	601	0	0	4,12
300606	CONNEAUT TEL CO	0	0	0	64	193	138	132	129	125	3,395	5,665	9,84
300607 300609	CONTINENTAL OF OHIO DOYLESTOWN TEL CO	0	0	0 39	0 838	1,633 923	1,502 1,463	1,402 1,792	1,025 2,064	862 2.162	575 4,445	1,172 3,152	8,17 16,87
300609	FARMERS MUTUAL TEL - OKOLONA, OH	0	0	39 0	16	923	1,463	1,792	2,064	2,162 0	4,445 54	3,152	10,0
300612	LITTLE MIAMI COMM. CORP	0	0	0	0	1,188	1,827	1,625	1,383	1,233	1,270	1,997	10,5
300614	FT JENNINGS TEL CO	0	0	0	J	1,100	1,027	1,020	1,000	1,200	45	60	10,3
300615	GTE NORTH - OH	230,970	300,389	231,656	72,532	87,131	272,936	389,992	299,160	211,562	400,873	476,722	2,973,9
300618	GERMANTOWN INDEPENDENT TEL CO	0	0	182	870	845	741	726	680	520	0	0	4,5
300630	CENTURYTEL-OH	432	299	3,210	14,659	24,294	36,693	28,183	23,378	20,499	17,417	38,626	207,6
300633	MIDDLE POINT HOME TEL CO	0	0	0	126	54	48	48	48	36	0	0	3
300634	MINFORD TEL CO	0	0	246	1,225	1,538	2,381	3,039	2,967	3,097	7,462	8,178	30.

TABLE 2.7 LIFELINE PAYMENTS BY STUDY AREA

STUDY AREA		1989	1990	1991	1992	1993	1994	1995	1996	1997	1998	1999	CUMULATIVE TOTAL
300644	THE NOVA TEL CO	0	0	112	416	503	437	300	420	325	550	748	3,811
300645	OAKWOOD TEL CO	0	0	0	854	1,380	942	810	685	545	473	669	6,358
300649	ORWELL TEL CO	0	0	425	1,722	2,166	2,082	1,975	1,814	1,634	3,267	2,201	17,286
300650	THE OTTOVILLE MUTUAL TEL CO	0	0	0	0	0	12	6	25	44	110	137	334
300656	SHERWOOD MUTUAL TEL ASSN	0	0	0	70	191	175	194	218	196	96	144	1,284
300658	SYCAMORE TEL CO	0	0	0							84	60	144
300659	TELEPHONE SERVICE CO	0	0	0	0	34	0	0	1	0	132	62	229
300661	SPRINT/UNITED - OHIO	20,060	13,062	37,151	202,075	324,084	352,880	329,074	310,263	262,081	640,703	498,115	2,989,548
300662	VANLUE TEL CO	0	0	105	220	143	114	58	83	160	179	179	1,241
300663	VAUGHNSVILLE TEL CO	0	0	0	24	87	117	84	11	0	0	0	323
300664	WABASH MUTUAL TEL CO	0	0	44	210	205	267	215	106	84	182	150	1,463
300665	ALLTEL OHIO INC	4,699	2,733	1,730	36,757	60,374	73,877	49,767	48,758	41,624	59,538	62,349	442,206
300666	WESTERN RESERVE TEL	4.978	2.898	1.738	39.637	61,523	69.536	50.287	46,286	47.071	68.083	63.042	455.079
305062	CINCINNATI BELL-OH	9,002	10,127	19,620	72,570	155,627	223,065	237,964	218,905	206,556	127,609	255,694	1,536,739
305150	AMERITECH (OHIO BELL TEL CO)	373,518	314,488	345,279	820,381	1,185,232	1,198,816	1,259,076	1,358,144	1,686,517	3,951,614	5,576,942	18,070,007
	OHIO TOTALS	643,659	643,996	650,084	1,304,827	1,963,353	2,293,070	2,409,791	2,366,359	2,535,383	5,390,963	7,098,397	27,299,882
	OKLAHOMA												
431704	LAVACA TEL CO-OK	0	0	0	0	0	0	0	0	0	18	72	90
431788	KANOKLA TELEPHONE ASSN - OK	0	0	0	0	0	0	0	0	0	37	0	37
431965	ALLTEL OKLAHOMA INC	0	0	0	0	0	0	0	0	0	295	1.070	1,365
431968	BEGGS TEL CO	0	0	0	0	0	0	0	0	0	54	72	126
431969	BIXBY TEL CO	0	0	0	0	0	0	0	0	0	903	1,154	2,057
431977	CENTRAL OKLAHOMA TELEPHONE CO.	0	0	0	0	0	0	0	0	0	0	1,134	12
431979	CHEROKEE TEL CO	0	0	0	0	0	0	0	0	0	263	700	963
431981	CHOUTEAU TEL CO	0	0	0	0	0	0	0	0	0	36	700	36
431982	CIMARRON TEL. CO.	0	0	0	0	0	0	0	0	0	0	24	24
		U	· ·	•	· ·	O	•	· ·	0	•	-		940
431984	OKLAHOMA COMM SYSTEM	0	0	0	0	0	0	0	0	0	309	631	
431985	CROSS TEL CO	0	0	0	0	0	0	0	0	0	0	30	30
431988	DOBSON TEL CO	0	0	0	0	0	0	0	0	0	7	6	13
432006	MCLOUD TEL CO	0	0	0	0	0	0	0	0	0	27	90	117
432010	MID-AMERICA TEL.,INC.	0	0	0	0	0	0	0	0	0	0	36	36
432011	OKLAHOMA ALLTEL, INC	0	0	0	0	0	0	0	0	0	68	939	1,007
432013	OKLAHOMA TELEPHONE & TELEGRAPH INC	0	0	0	0	0	0	0	0	0	0	146	146
432016	PANHANDLE TEL COOP	0	0	0	0	0	0	0	0	0	7	0	7
432016	EAGLENET	0	0	0	0	0	0	0	0	0	42	0	42
432017	PINE TEL CO - OK	0	0	0	0	0	0	0	0	0	86	509	595
432018	PIONEER TEL COOP INC	0	0	0	0	0	0	0	0	0	6,160	5,838	11,998
432020	POTTAWATOMIE TELEPHONE CO.	0	0	0	0	0	0	0	0	0	0	34	34
432080	GTE SOUTHWEST - OK	0	0	0	0	0	0	0	10	900	5,533	9,102	15,545
435215	SOUTHWESTERN BELL-OK	0	0	0	0	0	0	0	0	0	92,681	148,343	241,024
	OKLAHOMA TOTALS	0	0	0	0	0	0	0	10	900	106,526	168,808	276,244
	OREGON												
532226	MIDVALE TEL EXCH -OR	41	48	42	46	40	97	132	132	132	0	0	710
532304	ALLTEL OREGON	12,168	14,925	11,980	13,106	12,835	15,452	10,509	0	0	0	0	90,975
532359	BEAVER CREEK COOP TEL CO	968	629	508	597	584	603	718	916	816	1372	1,302	9,013
532361	CENTURYTEL OF E OREGON	27,105	25,982	26,750	27,254	32,824	33,901	49,931	54,292	46,557	84,390	90,230	499,216
532362	CANBY TEL ASSN	2,748	2,328	2,172	2,633	2,415	2,350	3,342	2,850	2,485	4,998	5,950	34,271
532363	CLEAR CREEK MUTUAL TEL CO	466	368	382	423	435	361	258	221	184	23	0,000	3,121
532364	COLTON TEL CO	413	366	275	440	430	432	436	292	221	370	399	4,074
532369	EAGLE TEL SYSTEMS	418	329	304	139	71	80	210	226	170	273	385	2,605
532371	CASCADE UTIL INC	4,276	2,753	2,650	3,289	3,544	4,113	6,178	5,736	4,976	8,988	9,212	55,715
532371	GERVAIS TEL CO	551	2,753 192	2,630 180	3,269 191	168	4,113 157	250	192	4,976	184	9,212	2,242
532373		244	218									•	2,242 1,899
	ROOME TELECOMM INC			216	204	134	141	144	132	88	168	210	,
532376	HELIX TEL CO	81	84	88	102	40	32	33	36	36	147	140	819
532377	HOME TELEPHONE CO	343	553	563	590	592	594	704	690	725	1,386	1,636	8,376
532378	TRANS-CASCADES TEL CO	0	49	32	11	47	52	84	84	208	343	336	1,246
532383	MOLALLA TEL CO	2,809	2,655	1,698	2,562	2,531	2,680	2,533	2,152	2,268	5,212	5,218	32,318
532384	MONITOR COOP TEL CO	70	47	48	88	132	159	167	92	66	378	532	1,779

TABLE 2.7 LIFELINE PAYMENTS BY STUDY AREA

STUDY ARE	A NAME	1989	1990	1991	1992	1993	1994	1995	1996	1997	1998	1999	CUMULATIVE TOTAL
532385	MONROE TELEPHONE CO	672	420	428	303	256	177	312	272	232	546	588	4,206
532386	MT. ANGEL TEL CO	1,376	1,070	1,125	1,283	1,029	987	1,181	1,281	1,068	1,932	2,492	14,824
532387	NEHALEM TEL & TEL	731	386	271	319	321	608	1,377	1,311	1,079	2,100	2,016	10,519
532388	NORTH STATE TEL CO OR	180	84	84	104	168	289	300	300	300	336	350	2,495
532389	OREGON TEL CORP	864	732	1,358	949	680	676	720	720	720	945	973	9,337
532390	OREGON-IDAHO UTILITY	0	0	0	0	0	0	0	0	0	84	55	139
532391	PEOPLES TEL CO-OR	322	0	0	0	595	617	704	518	345	735	784	4,620
532392	PINE TEL SYSTEM - OR	609	580	460	416	406	266	306	318	321	644	778	5,104
532393	PIONEER TEL COOP	6,805	4,513	4,379	4,562	5,465	6,795	9,182	8,641	7,138	14,872	16,015	88,367
532396	ST PAUL COOP TEL ASSN	240	184	168	108	132	159	212	216	94	0	0	1,513
532397	SCIO MUTUAL TEL ASSN	839	818	693	690	680	856	963	845	795	1,414	1,323	9,916
532399	STAYTON COOP TEL CO	5,053	4,791	4,514	4,731	4,740	4,850	5,113	4,841	4,129	8,527	10,647	61,936
532400	SPRINT/UNITED - NW - OR	36,525	30,819	30,301	31,009	38,447	43,833	54,550	52,217	49,275	89,068	89,474	545,518
532404	ASOTIN TEL - OR	52	0	0	0	0	0	50	48	44	64	0	258
532416	GTE NORTHWEST INC-OR	124,952	119,717	122,876	127,813	143,690	157,652	196,311	216,670	189,669	340,975	366,668	2,106,993
532456	MALHEUR HOME TEL CO	9,367	8,628	9,171	8,074	8,529	8,580	11,127	9,950	9,062	18,263	19,211	119,962
533401	CITIZENS TELECOM OF OREGON	0	0	0	0	0	0	10,370	20,263	19,849	35,792	37,924	124,198
535163	US WEST - OR	650,312	670,461	720,505	812,710	913,438	975,057	1,131,513	1,092,550	967,725	1,757,039	1,819,000	11,510,310
		,	,	,	,	,	,	, ,		ŕ	, ,	,	, ,
	OREGON TOTALS	891,600	894,729	944,221	1,044,746	1,175,398	1,262,606	1,499,920	1,479,004	1,310,954	2,381,568	2,483,848	15,368,594
	PENNSYLVANIA	_	_	_	_	_	_	_	_	_			
170145	THE BENTLEYVILLE TEL	0	0	0	0	0	0	0	0	0	1796	4,015	5,811
170149	FRONTIER COMM OF BREEZEWOOD	0	0	0	0	0	0	0	0	0	115	281	396
170151	BUFFALO VALLEY TEL CO	0	0	0	0	0	0	0	0	0	1286	1,242	2,528
170152	FRONTIER COMM OF CANTON	0	0	0	0	0	0	0	0	0	782	1,273	2,055
170156	CITIZENS - KECKSBURG	0	0	0	0	0	0	0	0	0	737	1,123	1,860
170161	C-TEC CORP/COMMONWEALTH TEL	0	0	0	0	0	0	0	0	0	5,592	0	5,592
170162	THE CONESTOGA TELEPHONE & TEL	0	0	0	0	0	0	0	0	0	673	1,331	2,004
170165	DENVER & EPHRATA TEL & TEL	0	0	0	0	0	0	0	0	0	5,997	9,542	15,539
170168	FRONTIER COMM OF PA	0	0	0	0	0	0	0	0	0	746	1,396	2,142
170169	GTE NORTH INC - PA	0	0	0	0	0	0	0	0	0	67,740	118,630	186,370
170170	CONTEL PA dba GTE PA	0	0	0	0	0	0	0	0	0	3,372	6,049	9,421
170171	HICKORY TEL. CO.	0	0	0	0	0	0	0	0	0	0	176	176
170176	ALLTEL PENNSYLVANIA	0	0	0	0	0	0	0	0	0	32,087	66,520	98,607
170177	LACKAWAXEN TEL CO	0	0	0	0	0	0	0	0	0	324	579	903
170178	FRONTIER COMM -LAKEWOOD	0	0	0	0	0	0	0	0	0	94	155	249
170179	LAUREL HIGHLAND TEL CO	0	0	0	0	0	0	0	0	0	3,598	5,188	8,786
170183	MAHANOY & MAHANTONGO TEL CO	0	0	0	0	0	0	0	0	0	314	381	695
170185	MARIANNA-SCENERY HILL TEL CO	0	0	0	0	0	0	0	0	0	411	1.148	1,559
170189	ARMSTRONG TEL CO-PA	Ō	Ō	0	0	0	Ō	0	0	Ō	847	1,281	2,128
170191	THE NORTH EASTERN PA TEL CO	0	0	0	0	0	0	0	0	0	125	272	397
170192	NORTH PENN TEL CO	0	Ö	Ö	Ö	0	0	Ö	Ö	Ö	1,797	3,655	5,452
170193	NORTH PITTSBURGH TEL CO	0	0	0	0	0	0	0	0	0	3,525	5,321	8,846
170194	FRONTIER COMM -OSWAYO RIVER	0	Ö	Ö	Ö	0	0	Ö	Ö	Ö	762	1,230	1,992
170195	ARMSTRONG TEL NORTH	0	0	0	0	0	0	0	0	0	516	867	1,383
170196	PALMERTON TEL CO	Ö	Ö	0	Õ	ő	0	0	ő	Ö	1,781	1,827	3,608
170197	PENNSYLVANIA TEL CO	0	0	0	0	0	0	0	0	0	65	96	161
170200	PYMATUNING IND TEL CO	Ö	Ö	0	Õ	ő	0	0	ő	Ö	1,674	3.111	4,785
170201	GTE NORTH - PA (QUAKER STATE)	0	0	0	0	0	0	0	0	0	2,269	4,669	6,938
170201	SOUTH CANAAN TEL CO	0	0	0	0	0	0	0	0	0	106	1,231	1,337
170206	SUGAR VALLEY TEL CO	0	0	0	0	0	0	0	0	0	41	177	218
170200	SPRINT/UNITED TEL CO - PA	0	0	0	0	0	0	0	0	0	22,807	41,885	64,692
170203	VENUS TELEPHONE CORP	0	0	0	0	0	0	0	0	0	48	41,000	48
170277	WEST SIDE TEL CO - PA	0	0	0	0	0	0	0	0	0	0	0	- <del>1</del> 0
175000	BELL ATLANTIC - PENNSYLVANIA	0	0	0	0	0	0	0	87,639	298,771	1,580,537	2,727,326	4,694,273
ĺ	PENNSYLVANIA TOTALS	0	0	0	0	0	0	0	87,639	298,771	1,742,564	3,011,977	5,140,951
]	PUERTO RICO												
633200	PRTC-CENTRAL	0	0	0	0	0	0	0	0	0	104,509	184,569	289,078
633201	PUERTO RICO TEL CO	0	0	0	0	0	0	0	0	0	482,647	879,820	1,362,467

TABLE 2.7 LIFELINE PAYMENTS BY STUDY AREA

STUDY ARE	A NAME	1989	1990	1991	1992	1993	1994	1995	1996	1997	1998	1999	CUMULATIVE TOTAL
	PUERTO RICO TOTALS	0	0	0	0	0	0	0	0	0	587,156	1,064,389	1,651,545
505444	RHODE ISLAND	574 040	040.000	000 040	4 4 4 4 4 4 4	4 407 770	4 000 000	4 740 000	4 770 005	4 0 4 2 0 0 0	2.770.000	2 000 204	40 470 074
585114	BELL ATLANTIC - RI	571,349	643,660	960,213	1,111,414	1,487,776	1,693,628	1,713,982	1,772,985	1,843,008	3,776,998	3,898,361	19,473,374
	RHODE ISLAND TOTALS	571,349	643,660	960,213	1,111,414	1,487,776	1,693,628	1,713,982	1,772,985	1,843,008	3,776,998	3,898,361	19,473,374
	SOUTH CAROLINA	_		_	_		_		_				
240479	GTE SOUTH - SC	0	0	0	0	0	0	0	0	0	18,803	28,368	47,171
240506	SPRINT/UNITED CAROLINAS	0	0	0	0	0	0	0	0	0	24,367	28,736	53,103
240515	CHESNEE TEL CO	0	0	0	0	0	0	0	0	0	2,555	4,438	6,993
240516 240517	CHESTER TEL CO - SC ALLTEL SO CAROLINA	0	0	0	0	0	0	0	0	0	6,128	6,700	12,828 17,070
240517	FARMERS TEL COOP - SC	0	0	0	0	0	0	0	0	0	4,803 14,603	12,267 19,445	34,048
240520	FORT MILL TEL CO	0	0	0	0	0	0	0	0	0	7,070	8,515	15,585
240521	HEATH SPRINGS TEL CO	0	0	0	0	0	0	0	0	0	485	742	1,227
240524	CONTEL SC dba GTE SC	0	0	0	0	0	0	0	0	0	1,901	2,632	4,533
240527	HOME TEL CO INC - SC	0	0	0	0	0	0	0	0	0	10,304	14,018	24,322
240528	HORRY TEL COOP	0	0	0	0	0	0	0	0	0	21,805	28,677	50,482
240531	LANCASTER TEL CO	0	0	0	0	0	0	0	0	0	13.222	22.555	35,777
240532	LOCKHART TEL CO INC	0	0	0	0	0	0	Ů.	0	0	284	307	591
240533	MCCLELLANVILLE TEL CO	0	0	0	0	Õ	0	0	0	0	814	711	1,525
240535	NORWAY TEL CO	0	0	0	0	0	0	0	0	0	194	483	677
240536	PALMETTO RURAL TEL COOP	0	0	0	0	0	0	0	0	0	1,045	0	1,045
240538	PIEDMONT RURAL TEL COOP	0	0	0	0	0	0	0	0	0	606	475	1,081
240539	PBT TELECOM, INC. (POND BRANCH TEL CO	0	0	0	0	Õ	0	0	0	0	2,777	3,970	6,747
240541	RIDGEWAY TEL CO	0	0	0	0	0	0	0	0	0	421	479	900
240542	ROCK HILL TEL CO	0	0	0	Ö	0	0	0	0	0	18,960	28,123	47,083
240544	ST STEPHEN TEL CO	0	0	0	0	0	0	0	0	0	620	695	1,315
240546	SANDHILL TEL COOP	0	0	0	0	0	0	0	0	0	12,118	14,739	26,857
240550	WEST CAROLINA RURAL TEL COOP	0	0	0	0	0	0	0	0	0	1,955	2,343	4,298
240551	WILLISTON TEL CO	0	0	0	0	0	0	0	0	0	1,441	2,012	3,453
245194	BELL SOUTH - SC	0	0	0	0	0	0	264,326	647,296	772,226	1,658,251	1,504,240	4,846,339
	SOUTH CAROLINA TOTALS	0	0	0	0	0	0	264,326	647,296	772,226	1,825,532	1,735,670	5,245,050
	SOUTH DAKOTA	_			_								
391640	ARMOUR INDEPENDENT TEL CO	0	0	0	0	0	0	0	266	829	1,185	1,453	3,733
391640	BRIDGEWATER-CANISTOTA INDEP TEL CO	0	0	0	0	0	0	0	0	0	2,122	1,993	4,115
391642	BALTIC TELECOM COOP.	0 0	0	0	0	0	0	0	0	0	1,127	1,255	2,382
391642	EAST PLAINS TELECOM	0	0	0	0	0	0	0	0	0	2,096	2,348	4,444 24,883
391647 391649	CHEYENNE RIVER SIOUX TRIBE TEL BERESFORD MUNICIPAL TEL CO	0	0	0	0	0	0	0	0	0	8,931 1,881	15,952 1,366	3,247
391650	CITY OF BROOKINGS MUNICIPAL TEL	0	0	0	0	0	0	0	0	0	16,422	15,607	32,029
391652	DAKOTA TELECOMM GRP	0	0	0	0	0	0	0	0	0	11,569	10,770	22,339
391653	CITY OF FAITH MUNICIPAL TEL CO	0	0	0	0	0	0	0	0	0	615	549	1,164
391654	INTERSTATE TELECOM COOP	0	0	0	0	0	0	0	6,971	16,669	13,299	18,831	55,770
391654	INTRASTATE TELECOM COOP	0	0	0	0	0	0	0	0,971	10,009	5,044	10,031	5,044
391657	SPLITROCK TELECOM	0	0	0	0	0	0	0	0	1,418	3,331	3,325	8,074
391657	SPLITROCK PROPERTIES	0	0	0	0	0	0	0	0	1,410	4,527	4,303	8,830
391659	GOLDEN WEST TELECOMM COOP	0	0	0	0	0	0	0	0	0	27,975	32,372	60,347
391660	MT RUSHMORE TEL CO	Ö	0	Ö	0	0	0	0	2,155	5,646	10.012	9.942	27.755
391661	HANSON COUNTY TEL CO	Ö	Õ	Ö	Õ	0	0	0	273	924	887	1,041	3,12
391661	HANSON COMM dba MCCOOK	0	0	0	0	0	0	0	0	0	2,009	1,888	3,897
391664	JAMES VALLEY COOP	0	0	0	0	0	0	0	1,358	4,151	2,133	1,481	9,12
391664	ACCENT COMMUNICATIONS	Ö	0	Ö	0	0	0	0	0	0	3,407	2,611	6,018
391666	JEFFERSON TEL CO - SD	Ö	Ő	Ö	ŏ	0	0	0	0	Ő	602	529	1,13
391667	KADOKA TEL CO	Ö	0	0	0	0	0	0	0	0	2,147	2,611	4,758
391668	KENNEBEC TEL CO	0	0	0	0	0	0	0	0	0	943	1,464	2,407
391669	MCCOOK COOP TEL CO	0	0	0	0	0	0	0	0	0	1,321	1,292	2,613

TABLE 2.7 LIFELINE PAYMENTS BY STUDY AREA

STUDY AREA	ANAME	1989	1990	1991	1992	1993	1994	1995	1996	1997	1998	1999	CUMULATIVE TOTAL
391670	MIDSTATE TEL COMPANY	0	0	0	0	0	0	0	585	1,588	7,298	7,673	17,144
391671	MOBRIDGE TELECOMM.	0	0	0	0	0	0	0	1,414	2,652	5,682	0	9,748
391674	ROBERTS COUNTY COOP ASSN	0	0	0	0	0	0	0	889	2,724	752	801	5,166
391674	RC COMMUNICATIONS	0	0	0	0	0	0	0	0	0	4,342	4,643	8,985
391676	SANBORN TEL COOP	0	0	0	0	0	0	0	1,439	3,771	6,794	6,794	18,798
391676	SANCOM	0	0	0	0	0	0	0	0	0	7,783	7,994	15,777
391677	SIOUX VALLEY TEL CO	0	0	0	0	0	0	0	0	0	4,483	0	4,483
391679	STOCKHOLM-STRANDBURG TEL CO	0	0	0	0	0	0	0	300	1,129	2,159	1,097	4,685
391680	SULLY BUTTES TEL COOP	0	0	0	0	0	0	0	3,567	8,744	24,834	24,154	61,299
391682	TRI-COUNTY TELCOM	0	0	0	0	0	0	0	0	0	374	1,209	1,583
391684	UNION TEL CO.	0	0	0	0	0	0	0	0	0	1,315	1,250	2,565
391685	VALLEY TELECOMM. COOP ASSN	0	0	0	0	0	0	0	611	1,671	7,468	7,669	17,419
	VIVIAN TELEPHONE CO	0	0	0	0	0	0	0	2.310	6.998	39,426	44.196	92,930
	WESTERN TEL CO	0	0	0	0	0	0	0	133	252	1,564	1,517	3,466
391689	WEST RIVER COOP TEL CO	0	0	0	0	0	0	0	2,429	5,663	1,792	2,076	11,960
	STATELINE TELECOMM INC	Ö	Ö	0	0	0	0	0	0	0	7,129	7,644	14,773
	US WEST - SD	190,399	201,953	207,281	211,499	214,402	160,110	156,115	128,134	90,908	427,804	479,794	2,468,399
	SOUTH DAKOTA TOTALS	190,399	201,953	207,281	211,499	214,402	160,110	156,115	152,834	155,737	674,584	731,494	3,056,408
	TENNESSEE	,	,	,	,	•	•	•	,	,	,	,	
	ARDMORE TEL CO	0	0	0	0	0	0	0	2,318	5.884	11.326	12.418	31.946
290552	CENTURY - ADAMSVILLE	0	0	0	0	49			,	- ,	2,333	, -	10,895
		0		0	0	49	245 0	551 0	762 0	1,043 0		5,912	
	BEN LOMAND RURAL TEL COOP	o	0	ū	ŭ	ŭ	ŭ	ŭ	ŭ	•	6,741	18,166	24,907
	BLEDSOE TEL COOP	0	0	0	0	0	0	0	0	0	388	3,754	4,142
290557	CENTURY - CLAIBORNE	0	0	0	0	56	245	232	367	437	5,162	15,374	21,873
	CONCORD TEL EXCHANGE	0	0	0	0	0	0	190	155	75	7	291	718
	CROCKETT TEL CO	0	0	0	0	0	0	0	0	0	805	686	1,491
	DEKALB TEL COOP	0	0	0	0	0	0	0	0	0	1,190	4,074	5,264
	HIGHLAND TEL COOP- TN	0	0	0	0	0	0	0	0	0	13,353	50,900	64,253
	HUMPHREYS COUNTY TEL CO	0	0	0	0	0	0	95	102	84	148	146	575
	SPRINT/UNITED - SE INC	0	0	0	42,495	164,965	236,712	268,803	287,468	284,556	505,225	449,225	2,239,449
	LORETTO TEL CO INC	0	0	0	0	0	0	0	0	0	1,064	2,982	4,046
	MILLINGTON TEL CO INC	0	0	0	0	0	0	0	0	0	45	886	931
290573	NORTH CENTRAL COOP	0	0	0	0	0	0	0	0	0	3,242	11,989	15,231
290574	CENTURY - OOLTEWAH-COLLEGEDALE	0	0	0	0	0	18	24	69	112	269	1,215	1,707
290575	TENNESSEE TEL CO	0	0	0	726	4,395	11,493	16,721	17,165	18,058	24,309	41,377	134,244
290576	PEOPLES TEL CO	0	0	0	0	0	0	0	0	0	210	168	378
290578	TELLICO TEL CO	0	0	0	0	1,679	6,366	7,948	8,243	7,761	18,599	21,351	71,947
290579	TWIN LAKES TEL COOP	0	0	0	0	0	0	0	0	0	1,250	0	1,250
290580	CITIZENS TELECOM - VOLUNTEER STATE	0	0	0	0	0	0	0	0	0	7,474	14,801	22,275
290583	WEST TENNESSEE TEL CO	0	0	0	0	0	0	0	0	0	637	553	1,190
290584	YORKVILLE TEL COOP	Ö	Ö	Ö	Ö	Ö	Ö	Ö	Ö	Ö	370	544	914
294336	CUC DBA CITIZENS-TN	0	0	0	0	0	0	0	51	51	53,210	79,254	132,566
295185	SO CENTRAL BELL - TN	0	0	0	462,966	672,935	626,409	542,960	524,642	472,348	1,217,454	1,786,474	6,306,188
	TENNESSEE TOTALS	0	0	0	506,187	844,079	881,488	837,524	841,342	790,409	1,874,811	2,522,540	9,098,380
	TEXAS												
440425	CAMERON TEL CO TEXAS	0	0	0	49	145	209	229	164	183	268	182	1,429
442038	BLOSSOM TEL CO	165	308	377	556	761	771	856	915	992	1,925	1,554	9,180
442039	BIG BEND TEL CO INC	867	904	1,259	3,342	6,414	8,263	9,664	11,346	12,757	26,803	28,751	110,370
442040	BRAZORIA TEL CO	356	437	667	1,225	1,028	921	943	1,179	1,581	1,964	1,827	12,128
	BRAZOS TEL COOP INC	0	12	12	32	12	0	0	0	0	5,297	7,815	13,180
	NORTH TEXAS TEL. CO.	171	234	140	49	3	0	0	Ō	0	357	273	1,227
	CAP ROCK TEL COOP	287	1,431	1,257	1,252	1,157	1,813	2,164	4,369	5,098	2,190	3,076	24.094
	CENTRAL TEXAS TEL COOP INC	867	839	1,023	1,264	1,361	1,554	1,303	3,101	4,246	1,246	1,981	18,785
	COLEMAN COUNTY CO-OP	222	0	1,025	0	1,501	0	0	0,101	0	0	1,501	222
442059	COLORADO VALLEY TEL COOP	900	1.127	1,339	1.871	2,061	2,219	2.169	2,176	2,485	4,466	3,647	24,460
	COMANCHE COUNTY TEL	1,037	1,127	1,681	2,505	2,425	2,219	2,169	2,176	2,806	4,466 861	1,428	24,460
44ZUDU		,	1,297	87	∠,505 206	2,425 190	2,33 <del>4</del> 188	2,290	2,591 269	∠,806 318	0	1,428	21,255 1,492
442061	COMMUNITY TEL CO	0											

TABLE 2.7 LIFELINE PAYMENTS BY STUDY AREA

STUDY ARE	A NAME	1989	1990	1991	1992	1993	1994	1995	1996	1997	1998	1999	CUMULATIVE TOTAL
442066	DELL TEL. COOP - TX	0	0	0	0	0	0	0	0	0	252	252	504
442068	EASTEX TEL COOP INC	4,871	6,184	8,257	11,292	11,828	12,156	12,982	14,207	13,649	0	0	95,426
442069	ELECTRA TELEPHONE CO	473	468	457	728	1,028	1,179	1,010	208	0	0	0	5,551
442070	ETEX TEL COOP INC	2,314	2,892	3,925	6,037	6,178	5,799	6,003	6,972	7,349	2,008	3,388	52,865
442071	FIVE AREA TEL CO-OP	48	116	193	303	237	216	871	4,345	4,598	477	613	12,017
442071	WEST PLAINS TELECOM	0	0	0		0	0	0	0	0	6,448	8,562	15,010
442072	FT BEND TEL CO	730	847	1,329	1,718	1,900	1,922	1,628	1,607	1,825	3,396	3,564	20,466
442076	GANADO TEL CO INC	182	189	274	377	331	393	376	767	876	1,862	2,072	7,699
442080	GTE SOUTHWEST - TX	64,111	156,724	233,166	273,292	118,020	170,808	180,362	153,147	135,728	225,654	301,122	2,012,134
442083 442084	GUADALUPE VALLEY TEL COOP SPRINT/UNITED - TEXAS	508 29,125	10	70	71	84	207	1,465	2,110 93,198	2,300	160	727	7,712
442086	HILL COUNTRY TEL COOP	408	58,502	89,366 997	110,169	117,917	118,171	113,567	1,679	86,673	157,570 593	162,344	1,136,602
442090	ALENCO COMMUNICATIONS	406	584 0	109	1,539 204	1,360 180	1,508 222	1,460 252	1,679	1,663 324	252	539 119	12,330 1,838
442093	INDUSTRY TEL CO	92	162	298	595	639	405	344	459	524 524	525 525	546	4,589
442097	KERRVILLE TEL CO	1,070	1,786	12,622	19,813	23,884	22,832	20,663	18,632	18,313	32,528	23,778	195,921
442101	CENTURY-LAKE DALLAS	21	44	424	360	316	310	20,000	10,032	0,313	644	431	2.550
442103	LAWARD TEL EXCHANGE INC	45	96	105	165	108	99	159	84	153	301	266	1,581
442104	LAKE LIVINGSTON TEL	0	0	0	36	57	52	0	90	70	0	0	305
442105	LIPAN TEL CO	77	32	84	368	384	384	384	340	200	0	0	2,253
442107	LIVINGSTON TEL CO	377	686	2,435	3,370	3,609	3,468	3,842	3,060	3,944	4,592	4,081	33,464
442109	TXU COMMUN. (LUFKIN-CONROE TEL EXCH	8.121	13.027	45.082	75.054	76,393	78.048	75.213	75.452	73.772	138.658	159,717	818.537
442112	MID-PLAINS RURAL TEL COOP	11	0	21	176	120	153	93	334	411	381	643	2,343
442114	SPRINT/CENTRAL TEXAS	6.459	10,880	25,669	42.148	48.812	49,127	41.408	38,401	36,796	75,411	65,863	440,974
442116	MUENSTER TEL CORP-TX	67	90	162	190	255	353	501	438	507	0	0	2,563
442117	CENTURYTEL - PORT ARANSAS	0	0	77	77	77	81	70	43	44	57	16	542
442130	PEOPLES TEL COOP -TX	1,079	1,540	2,065	2,149	2,022	2,086	2,982	3,407	5,002	0	0	22,332
442131	POKA-LAMBRO TEL COOP	291	356	460	736	786	841	647	716	847	1,239	1,044	7,963
442134	RIVIERA TEL CO INC	116	185	243	441	344	287	396	475	465	911	1,792	5,655
442135	SOUTHWEST TEXAS TEL CO	301	806	806	1,029	872	1,068	1,167	1,595	1,606	1,771	1,460	12,481
442140	CENTURYTEL - SAN MARCOS	906	0	3,128	7,479	10,629	10,564	15,591	13,467	10,083	10,853	9,462	92,162
442141	SANTA ROSA TEL COOP	283	194	134	119	179	212	679	797	1,002	887	653	5,139
442143	SOUTH PLAINS TEL	81	0	0	196	666	218	460	576	636	0	0	2,833
442147	SUGAR LAND TEL CO	1,174	1,393	1,750	2,871	3,788	3,575	1,890	0	0	0	0	16,441
442151	TAYLOR TEL COOP INC	514	753	974	1,084	1,016	832	665	964	1,178	497	1,600	10,077
442153	TEXAS-ALLTEL, INC.	1,479	1,355	1,803	3,598	4,429	4,905	2,913	13,324	12,191	12,424	10,877	69,298
442154	GTE SOUTHWEST - TX (CONTEL)	45,608	70,090	100,124	143,582	76,988	73,614	116,038	153,783	147,010	110,094	102,048	1,138,979
442159	VALLEY TEL CO-OP -TX	1,537	2,100	3,158	4,474	4,314	4,583	4,291	5,663	5,933	3,059	9,798	48,910
442166	WEST TEXAS RURAL TEL COOP	16	12	16	88	84	54	48	54 407	156	369	536	1,433
442168	WES-TEX TEL CO-OP XIT RURAL TEL COOP	91 45	176 52	320	492 92	405 120	508	556	497 64	407 62	193 18	241	3,886 776
442170 442262	ENMR TEL COOP INC-NM	45 117	52 70	63 112	92 180	162	92 139	84 168	182	62 213	156	84 245	1,744
445216	SOUTHWESTERN BELL-TX	622,777				3,645,121	4,744,805		7,138,344	7,517,461	16,784,706	19,388,988	70,749,694
445216	SOUTHWESTERN BELL-TA	022,777	780,705	1,188,271	2,846,816	3,645,121	4,744,605	6,091,700	7,130,344	7,517,461	16,764,706	19,300,900	70,749,694
	TEXAS TOTALS	800,535	1,120,002	1,736,759	3,576,193	4,181,609	5,335,092	6,723,118	7,776,103	8,124,667	17,624,701	20,318,198	77,316,977
E00077	UTAH	•	^	0	0	0	•	0	0	•	4.40	505	700
502277	CENTRAL UTAH TEL INC	0	0	0	0	0	0	0	0	0	143	565	708
502278	EMERY TEL	0	0	0	0	0	0	0	0	0	2207	3,243	5,450
502279	GUNNISON TEL CO	0	0	0	0	0	0	0	0	0	60	0	60
502282 502283	MANTI TEL CO SKYLINE TELECOM	0	0	0	0	0	0	0	0	0	2861 2513	4,380	7,241 5,632
502283 502284	BEEHIVE TEL CO INC - UT	0	0	0	0	0	0	0	0	0	2513 14	3,119 280	5,632
502284 502286	SOUTH CENTRAL UTAH TEL ASSN	0	0	0	0	0	0	0	2,719	10,361	1,744	280 0	14,824
502287	UINTAH BASIN TEL ASSN	0	0	0	0	0	0	0	2,719	10,361	3,040	6,560	9,600
502288	ALL WEST COMMUNICATIONS-UT	0	0	0	0	0	0	0	0	0	3,040 7	0,560	9,000
503032	BEAR LAKE COMM	0	0	0	0	0	0	0	0	0	60	88	148
503032	CITIZENS TELECOM-UT	0	0	0	0	0	40,214	59,704	55,426	53,642	48,555	49,767	307,308
504449	NAVAJO COMMUNICATIONS -UT	0	0	0	0	0	0	00,704	0	0	121	277	398
505107	US WEST - UT	381,945	609,049	874,025	1,161,879	1,203,870	1,168,524	1,119,496	999,338	886,260	1,637,949	1,595,408	11,637,743
1													
	UTAH TOTALS	381,945	609,049	874,025	1,161,879	1,203,870	1,208,738	1,179,200	1,057,483	950,263	1,699,274	1,663,687	11,989,413

TABLE 2.7 LIFELINE PAYMENTS BY STUDY AREA

VERNONT   1.000	STUDY AREA	NAME	1989	1990	1991	1992	1993	1994	1995	1996	1997	1998	1999	CUMULATIVE TOTAL
1400SH   DULOW TEL CO		VERMONT												
140081 NORTH/FIELD TELCO	140053	FRANKLIN TEL CO - VT	2,402	1,673	1,834	1,855	1,849	2,233	2,643	2,769	2,644	5,621	6,646	32,169
140062   FERNINSTILLE TEL CO	140058	LUDLOW TEL CO	5,209	6,160	5,634	6,328	6,565	6,916	7,268	6,899	7,464	15,246	16,081	89,770
140068   SPISHAM TEL CO INC	140061	NORTHFIELD TEL CO	6,464	7,824	8,831	10,041	10,309	11,497	11,106	10,088	9,645	19,677	22,603	128,085
14068   TOPSHAMTELO	140062	PERKINSVILLE TEL CO	1,212	1,346	1,472	1,949	1,868	2,008	2,406	2,438	2,464	4,802	6,414	28,379
140089   WATISFIELDFAYSTON TEL CO	140064	SHOREHAM TEL CO INC	5,146	5,905	6,404	7,979	8,965	9,794	10,020	9,780	10,808	23,191	27,118	125,110
140090   CHAMPLAIN VALLEY TELECOM	140068	TOPSHAM TEL CO	3,282	3,621	4,636	5,285	5,146	5,682	5,856	5,483	6,050	11,963	13,721	70,725
140070   CONTELVT DBA GTE VT	140069	WAITSFIELD/FAYSTON TEL CO	2,386	2,805	3,140	3,482	3,573	3,879	3,933	21,679	40,667	9,459	93,104	188,107
143331 NORTHLAND TELCO-VT	140069	CHAMPLAIN VALLEY TELECOM	0	0	0	0	0	0	0	0	0	74,260	0	74,260
143331 NORTH-LAND TEL CO-VT	140070	CONTEL VT DBA GTE VT	65,845	76,628	84,076	90,671	98,581	61,543	0	0	0	0	0	477,344
145115   BELL ATLANTIC NORTH-I-VT   599,902   649,864   742,739   796,743   842,941   894,429   937,463   888,191   903,390   1,981,915   147332   VERMONT TOTALS   691,848   755,646   858,766   924,333   979,697   1,041,838   1,064,178   1,039,649   1,064,932   2,214,967	143331	NORTHLAND TEL CO-VT							0	10,090	20,812	43,775	49,823	124,500
147332   VERMONT TOTALS	143332	WFTAC, INC.	0	0	0	0	0	43,857	113,493	55,904	0	0	0	213,254
VERMONT TOTALS	145115	BELL ATLANTIC NORTH - VT	599,902	649,684	742,739	796,743	842,841	894,429	937,453	888,191	908,390	1,891,915	2,034,067	11,186,354
VIRGIN ISLANDS   VIRGIN ISLANDS TEL CORP	147332	VERMONT TEL CO-VT	0	0	0	0	0	0	0	26,328	55,988	115,078	132,881	330,275
0-10   0   0   0   0   0   0   0   0   0		VERMONT TOTALS	691,848	755,646	858,766	924,333	979,697	1,041,838	1,094,178	1,039,649	1,064,932	2,214,987	2,402,458	13,068,332
VIRGIN ISLANDS TOTALS  0 0 0 0 5,753 29,075 22,469 14,293 19,779 49,229  VIRGINIA  190217 AMELIA TEL CORP  JUGGS ISLAND TEL COOP 1,947 2,067 2,258 2,365 2,121 1,330 1,339 1,358 1,352 4,878 190225 (ILTENS TEL COOP) 1,947 2,067 2,258 2,365 2,121 1,330 1,339 1,358 1,352 4,878 190225 (ILTENS TEL COOP) 1,847 2,067 8,068 8,121 9,748 1,0621 1,0675 1,0509 1,0667 32,945 1,0023														
190217   MRELIA TEL CORP   2,616   1,596   3,224   3,727   4,195   4,312   4,595   4,633   4,994   8,244   190219   BUGGS ISLAND TEL COOP   1,947   2,067   2,258   2,366   2,121   1,330   1,339   1,388   1,352   4,878   190225   CITIZENS TEL COOP- VA   1,862   1,625   1,792   1,972   2,443   2,871   3,515   4,022   4,220   18,144   190226   CITIZENS TEL COOP- VA   1,862   1,625   1,792   1,972   2,443   2,871   3,515   4,022   4,220   18,144   190226   CILITON FORG WAYNESSBORO TEL CO   4,826   5,678   6,988   8,12,158   10,586   10,5875   10,559   10,507   10,607   32,945   190233   CONTEL VA DBA GTE VA   68,173   82,555   88,896   102,689   117,568   109,652   97,787   92,108   92,211   172,209   190238   CONTEL VA DBA GTE VA   68,173   82,555   88,896   102,689   117,568   109,652   97,787   92,108   92,211   172,209   190238   MT GROVE-WILLIAMSVILLE TEL COO   342   296   360   386   472   371   344   301   236   477   190238   MT GROVE-WILLIAMSVILLE TEL CO   295   242   304   333   432   333   362   2,82   260   1,008   190239   NEW HOPE TEL CO - VA   102   0   5   60   60   60   54   60   60   89   190249   NEW HOPE TEL CO - VA   2,134   1,956   2,328   2,567   3,159   3,250   3,363   3,408   3,461   11,072   190249   PEOPLES MUTUAL TEL CO - VA   2,134   1,956   2,328   2,567   3,159   3,250   3,363   3,408   3,461   11,072   190249   ROANOKE & BOTETOURT TEL CO   103   12   0   0   42   70   77   70   84   0   1,003   1,004	643300	VIRGIN ISLANDS TEL CORP	0	0	0	0	5,753	29,075	22,459	14,293	19,779	49,229	40,225	180,813
190217   AMELIA TEL CORP   2.616   1.596   3.224   3.727   4.195   4.512   4.595   4.633   4.994   8.244   190219   BUGGS ISLAND TEL COO   1.947   2.067   2.258   2.365   2.121   1.330   1.339   1.388   1.355   4.022   4.220   18.144   190225   CITIZENS TEL COOP-VA   1.862   1.625   1.792   1.972   2.443   2.671   3.515   4.022   4.220   18.144   190225   CITIZENS TEL COOP-VA   1.862   1.625   1.792   1.972   2.443   2.671   3.515   4.022   4.220   18.144   190225   CONTEL VA DBA GTE VA   68.173   82.555   88.896   102.689   117.568   109.652   97.787   92.108   92.211   172.209   190236   NORTH RIVER TEL COOP   342   296   360   386   472   371   344   301   236   477   190238   MT GROVE-WILLIAMSVILLE TEL CO   295   242   304   333   343   338   340   2.22   2.60   1.008   190239   PMBROKE TEL COO-VA   102   0   5   60   60   60   54   60   60   68   190239   PMBROKE TEL COO-VA   102   0   5   60   60   60   54   60   60   61   190249   PEMBROKE TEL COO-VA   2.134   1.956   2.328   2.567   3.159   3.250   3.363   3.408   3.461   11.072   190236   SCOTT COUNTY TEL COO-V   5.811   5.546   5.584   5.584   5.655   5.854   5.605   5.027   4.892   4.699   4.580   11.623   190249   NEW HOME TEL CO   192   307   311   4.36   651   5.84   4.33   4.33   4.33   4.33   4.34   3.04   2.144   1.00253   190249   NEW HOME TEL CO   192   307   311   4.36   651   5.84   4.33   4.386   4.839   4.384   3.702   3.169   1.2214   1.00253   1.00249   NEW HOME TEL CO   1.02   3.07   311   4.36   651   5.84   4.33   4.386   4.839   4.384   3.702   3.169   1.2214   1.00253   1.00249   NEW HOME TEL CO   1.02   3.07   311   4.36   651   5.84   4.33   4.386   4.839   4.384   3.702   3.169   1.2214   1.00253   1.00249   NEW HOME TEL CO   1.02   3.07   311   4.36   651   5.84   4.33   4.386   4.839   4.386   4.798   4.899   4.580   1.802   1.00253   1.0		VIRGIN ISLANDS TOTALS	0	0	0	0	5,753	29,075	22,459	14,293	19,779	49,229	40,225	180,813
190219   BUGGS ISLAND TEL COOP				. ===									=	
190225 CITIZENS TEL COOP- VA								,	,				7,821	49,957
190226   CLIFTON FORGE WAYNESBORD TEL CO													5,457	26,502
190233   CONTEL VA DBA GTE VA   68,173   82,555   88,866   102,689   117,588   109,652   97,787   92,108   92,211   172,209   190236   NORTH RIVER TEL COOP   144   33   138   140   144   144   367   231   151   167   167   190237   HIGHLAND TEL COOP   342   296   360   386   472   371   344   301   236   477   190238   MT GROVE-WILLAMS VILLE TEL CO   295   242   204   303   362   282   280   1,008   190239   NEW HOPE TEL CO - VA   102   0   5   60   60   60   54   60   60   189   190239   NEW HOPE TEL CO-VA   426   484   570   591   772   878   1,019   1,003   962   3,185   190248   SCOTT COUNTY TEL COOP   5,811   5,101   5,546   5,884   5,405   5,027   4,892   4,699   4,550   11,823   190248   SCOTT COUNTY TEL COO   103   12   0   0   42   70   77   70   84   4,000   190239   NEW HOPE TEL CO   3,057   2,894   2,915   3,438   4,386   4,839   4,384   3,702   3,169   12,214   190259   SHENANDOAH TEL CO   192   307   311   436   651   584   433   641   798   1,480   190254   SPRINT/CENTRAL - VA   123,577   145,193   160,044   186,035   218,655   262,141   243,072   247,508   252,549   497,903   193029   NEW CASTE TEL CO. O   0   0   0   0   0   0   0   0   0			,		,			,					19,236	61,702
190236   NORTH RIVER TEL COOP   144   33   138   140   144   144   367   231   154   167   190238   INGHLAND TEL COOP   342   296   360   386   472   371   344   301   236   477   190238   MT GROVE-WILLIAMSVILLE TEL CO   295   242   304   393   432   393   362   282   280   1,008   190239   NEW HOPE TEL CO -VA   102   0   5   60   60   60   54   60   60   189   190239   NEW HOPE TEL CO -VA   2,134   1,956   2,328   2,567   3,159   3,250   3,363   3,408   3,461   11,072   190248   SCOTIT COUNTY TEL COOP   5,811   5,101   5,546   5,854   5,405   5,027   4,892   4,699   4,580   11,823   190249   ROANOKE & BOTETOURT TEL CO   103   12   0   0   42   70   77   70   84   0   40   190253   NEMANDRAN TEL CO   192   307   311   436   651   584   433   641   798   1,480   190253   NIRSINIA TEL CO   192   307   311   436   651   584   433   641   798   1,480   190549   SPRINT/CENTRAL -VA   16,332   19,372   24,432   25,388   29,161   32,093   31,697   31,558   32,406   60,041   190549   NIRTED INTER-MT-VA   16,332   19,372   24,432   25,388   29,161   32,093   31,697   315,558   32,406   60,041   190549   NIRTED INTER-MT-VA   33,654   114,688   124,755   148,914   174,803   193,179   193,735   206,307   329,918   32,884   32,916   32,938   34,344   3,702   32,99,884   554,841   32,988   32,946   669,041   32,948   32,946   669,041   32,948   32,946   32,948   32,946						- /		- , -	-,				37,168	148,066
190237													195,097	1,218,945
190238   MT GROVE-WILLIAMSVILLE TEL CO   295   242   304   393   432   393   362   282   260   1,008   190239   NEW HOPE TEL CO - VA   102   0   5   60   60   60   54   60   60   60   189   190243   PEMBROKE TEL COOP   426   484   570   591   772   878   1,019   1,003   962   3,185   190244   PEOPLES MUTUAL TEL CO - VA   2,134   1,956   2,328   2,567   3,159   3,250   3,363   3,408   3,461   11,072   190249   ROANOKE & BOTETOURT TEL CO   103   12   0   0   42   70   77   70   84   0   190259   SHENANDOAH TEL CO   3,057   2,994   2,915   3,438   4,386   4,839   4,384   3,702   3,169   1,2214   190253   VIRGINIA TEL CO   192   307   311   436   651   584   433   641   798   1,480   190259   SPRINT/CENTRAL - VA   12,577   145,193   160,044   186,035   218,655   262,141   24,072   247,508   225,498   497,903   190479   GTE SOUTH - VA   16,332   19,372   24,432   25,388   29,161   3,209   31,697   31,558   32,406   60,041   199029   NEW CASTLE TEL CO   0 0 1,236   1,478   1,957   2,312   2,016   2,001   1,954   3,288   195040   BELL ATLANTIC - VA   274,151   285,873   278,005   288,031   331,226   285,885   308,511   296,943   299,884   554,841   VIRGINIA TOTALS   599,744   669,972   704,087   782,585   907,400   920,012   912,437   911,374   973,851   1,789,384   4,778   522404   ASOTIN TEL - WA   274,151   285,873   278,005   288,031   331,226   285,885   308,511   296,943   299,884   554,841   4,778   522404   ASOTIN TEL - WA   274,151   285,873   278,005   288,031   331,226   285,885   308,511   296,943   299,884   554,841   4,778   522404   ASOTIN TEL - WA   274,151   285,873   278,005   288,031   331,226   285,885   308,511   296,943   299,884   554,841   4,778   522404   ASOTIN TEL - WA   274,151   285,873   278,005   288,031   331,226   285,885   308,511   296,943   299,884   554,841   4,778   522404   ASOTIN TEL - WA   274,151   285,873   278,005   288,031   331,226   285,885   308,511   296,943   299,884   554,841   4,778   522404   ASOTIN TEL - WA   274,151   285,873   278,005   288,031   331,831   2,40													0	1,662
190239   NEW HOPE TEL CO - VA   102   0   5   60   60   60   54   60   60   189   190243   190244   PEMBROKE TEL COOP   426   484   570   591   772   878   1,019   1,003   962   3,185   190244   PEOPLES MUTUAL TEL CO - VA   2,134   1,956   2,328   2,567   3,159   3,250   3,363   3,408   3,461   11,072   190248   SCOTT COUNTY TEL COOP   5,811   5,101   5,546   5,864   5,405   5,027   4,892   4,699   4,580   11,823   190259   NEW ROANOKE & BOTETOURITEL CO   103   12   0   0   42   70   77   77   70   84   0.0   190259   SHENANDOAH TEL CO   192   307   311   436   651   5,844   433   641   798   1,214   190259   SHENANDOAH TEL CO   192   307   311   436   651   5,844   433   641   798   1,480   190253   SHENANDOAH TEL CO   192   307   311   436   651   5,844   433   641   798   1,480   190254   SPRINT/CENTRAL - VA   123,577   145,193   160,044   186,035   218,655   262,141   243,072   247,508   252,549   497,903   190479   GTE SOUTH - VA   16,332   19,372   24,432   25,388   29,161   32,093   31,697   31,558   32,406   60,041   190657   UNITED INTER-MT-VA   93,654   114,688   124,755   148,914   174,803   193,179   193,735   206,307   259,910   395,276   193029   NEW CASTLE TEL CO.   0   0   0   0   0   0   0   0   0													924	4,509
190243   PEMBROKE TEL COOP													1,080	5,051
190244   PEOPLES MUTUAL TEL CO - VA					-								201	851
190248   SCOTT COUNTY TEL COOP   5,811   5,101   5,546   5,854   5,405   5,027   4,892   4,899   4,580   11,823     190249   ROANOKE & BOTETOURT TEL CO   103   12   0   0   42   70   77   70   84   0     190250   SHENANDOAH TEL CO   3,057   2,894   2,915   3,438   4,386   4,839   4,384   3,702   3,169   12,214     190253   VIRGINIA TEL CO   192   307   311   436   651   584   433   641   798   1,480     190254   SPRINT/CENTRAL VA   12,3,577   145,193   160,044   186,035   218,655   262,141   243,072   247,508   252,549   497,903     190479   GTE SOUTH - VA   16,332   19,372   24,432   25,388   29,161   32,093   31,697   31,558   32,406   60,041     190567   UNITED INTER-MT-VA   93,654   114,688   124,755   148,914   174,803   193,179   193,735   206,307   259,910   395,276     195040   BELL ATLANTIC - VA   274,151   285,873   278,005   288,031   331,260   285,885   308,511   296,943   299,884   554,841      VIRGINIA TOTALS   599,744   669,972   704,087   782,585   907,400   920,012   912,437   911,374   973,851   1,789,384      WASHINGTON   522400   UNITED INTEL-PHONE CO OF THE NW-WA   0   0   0   0   0   0   0   0   0													3,324	13,214
190249   ROANOKE & BOTETOURT TEL CO			,	,	,	,			,		,		14,620	51,318
190250   SHENANDOAH TEL CO   3,057   2,894   2,915   3,438   4,386   4,839   4,384   3,702   3,169   12,214   190253   VIRGINIA TEL CO   192   307   311   436   651   584   433   641   798   1,480   190254   SPRINIT/CENTRAL - VA   123,577   145,193   160,044   186,035   218,655   262,141   243,072   247,508   252,549   497,903   190479   GTE SOUTH - VA   16,332   19,372   24,432   25,388   29,161   32,093   31,697   31,558   32,406   60,041   190567   UNITED INTER-MT-VA   93,654   114,688   124,755   148,914   174,803   193,179   193,735   206,307   259,910   395,276   193029   NEW CASTLE TEL CO   0 0 0 1,236   1,478   1,957   2,312   2,016   20,001   1,954   3,288   195040   BELL ATLANTIC - VA   274,151   285,873   278,005   288,031   331,226   285,885   308,511   296,943   299,884   554,841    VIRGINIA TOTALS   599,744   669,972   704,087   782,585   907,400   920,012   912,437   911,374   973,851   1,789,384    WASHINGTON   522400   UNITED TELEPHONE CO OF THE NW-WA   0 0 0 0 0 0 0 0 0 0 0 0 0 0 142,775   522404   ASOTIN TEL - WA   211   205   444   933   1,831   2,403   2,385   2,123   2,188   4,478   522408   CENTURYTEL OF WA   354   14,902   40,972   56,893   79,075   106,852   111,799   123,403   123,468   142,478   522410   CENTURYTEL OF COWICHE   37   174   657   763   1,154   1,366   1,587   1,782   1,925   1,697   522412   ELLENSBURG TEL CO   0 0 3,498   8,904   9,711   10,843   8,974   7,567   7,294   7,212   20,428   522416   GTE NORTHWEST INCWA   5,986   58,096   250,341   350,466   451,139   487,976   467,573   514,742   504,605   573,147   522417   HAT ISLAND TEL CO   0 0 0 0 0 0 0 0 0 0 0 0 0 0 0 0 0 0													14,743	73,481
190253   VIRGINIA TEL CO					-	-						•	0	458
190254   SPRINT/CENTRAL - VA   123,577   145,193   160,044   186,035   218,655   262,141   243,072   247,508   252,549   497,903   190479   GTE SOUTH - VA   16,332   19,372   24,432   25,388   29,161   32,093   31,697   31,558   32,406   60,041   190567   UNITED INTER-MT-VA   93,654   114,688   124,755   148,914   174,803   193,179   193,735   206,307   259,910   395,276   193029   NEW CASTLE TEL. CO.													14,007	59,005
190479   GTE SOUTH - VA													1,415	7,248
190567 UNITED INTER-MT-VA 93,654 114,688 124,755 148,914 174,803 193,179 193,735 206,307 259,910 395,276 193029 NEW CASTLE TEL. CO. 0 0 1,236 1,478 1,957 2,312 2,016 2,001 1,954 3,288 195040 BELL ATLANTIC - VA 274,151 285,873 278,005 288,031 331,226 285,885 308,511 296,943 299,884 554,841 VIRGINIA TOTALS 599,744 669,972 704,087 782,585 907,400 920,012 912,437 911,374 973,851 1,789,384 WASHINGTON 522400 UNITED TELEPHONE CO OF THE NW-WA 0 0 0 0 0 0 0 0 0 0 0 0 0 0 142,775 522404 ASOTIN TEL - WA 211 205 444 933 1,831 2,403 2,385 2,123 2,188 4,478 522408 CENTURYTEL OF WA 354 14,902 40,972 56,893 79,075 106,852 111,799 123,403 123,468 142,478 522410 CENTURYTEL OF COWICHE 37 174 657 763 1,154 1,366 1,587 1,782 1,925 1,697 522412 ELLENSBURG TEL CO 0 3,498 8,904 9,711 10,843 8,974 7,567 7,294 7,212 20,428 522416 GTE NORTH-WEST INCWA 5,986 58,096 250,341 350,466 451,139 487,976 467,573 514,742 504,605 573,147 522417 HAT ISLAND TEL CO 0 0 12 0 0 0 0 0 0 0 0 0 0 0 0 0 0 0 0				,			,		,		,		480,844	2,817,521
193029 NEW CASTLE TEL. CO. 0 1,236 1,478 1,957 2,312 2,016 2,001 1,954 3,288 195040 BELL ATLANTIC - VA 274,151 285,873 278,005 288,031 331,226 285,885 308,511 296,943 299,884 554,841 VIRGINIA TOTALS 599,744 669,972 704,087 782,585 907,400 920,012 912,437 911,374 973,851 1,789,384 WASHINGTON 522400 UNITED TELEPHONE CO OF THE NW-WA 0 0 0 0 0 0 0 0 0 0 0 0 142,775 522404 ASOTIN TEL - WA 211 205 444 933 1,831 2,403 2,385 2,123 2,188 4,478 522408 CENTURYTEL OF WA 354 14,902 40,972 56,893 79,075 106,852 111,799 123,403 123,468 142,478 522410 CENTURYTEL OF COWICHE 37 174 657 763 1,154 1,366 1,587 1,782 1,925 1,697 522412 ELLENSBURG TEL CO 0 3,498 8,904 9,711 10,843 8,974 7,567 7,294 7,212 20,428 522416 GTE NORTHWEST INCWA 5,986 58,096 250,341 350,466 451,139 487,976 467,573 514,742 504,605 573,147 522417 HAT ISLAND TEL CO 0 0 0 0 0 0 0 0 0 0 0 0 0 0 0 0 0 0				- , -				- ,					69,320	371,800
195040   BELL ATLANTIC - VA   274,151   285,873   278,005   288,031   331,226   285,885   308,511   296,943   299,884   554,841								,					384,328	2,289,549
WASHINGTON         599,744         669,972         704,087         782,585         907,400         920,012         912,437         911,374         973,851         1,789,384           WASHINGTON           522400         UNITED TELEPHONE CO OF THE NW-WA         0			-	-									3,173 605,407	19,415 3,808,757
522400         UNITED TELEPHONE CO OF THE NW-WA         0         0         0         0         0         0         0         0         0         0         0         0         0         0         142,775           522404         ASOTIN TEL - WA         211         205         444         933         1,831         2,403         2,385         2,123         2,188         4,478           522408         CENTURYTEL OF WA         354         14,902         40,972         56,893         79,075         106,852         111,799         123,403         123,468         142,478           522410         CENTURYTEL OF COWICHE         37         174         657         763         1,154         1,366         1,587         1,782         1,925         1,697           522412         ELLENSBURG TEL CO         0         3,498         8,904         9,711         10,843         8,974         7,567         7,294         7,212         20,428           522416         GTE NORTHWEST INCWA         5,986         58,096         250,341         350,466         451,139         487,976         467,573         514,742         504,605         573,147           522417         HAT ISLAND TEL CO         0         0			,	,	,		,	,	•	•	,	,	1,858,165	11,029,011
522400         UNITED TELEPHONE CO OF THE NW-WA         0         0         0         0         0         0         0         0         0         0         0         0         0         0         0         0         0         142,775           522404         ASOTIN TEL - WA         211         205         444         933         1,831         2,403         2,385         2,123         2,188         4,478           522408         CENTURYTEL OF WA         354         14,902         40,972         56,893         79,075         106,852         111,799         123,403         123,468         142,478           522410         CENTURYTEL OF COWICHE         37         174         657         763         1,154         1,366         1,587         1,782         1,925         1,697           522412         ELLENSBURG TEL CO         0         3,498         8,904         9,711         10,843         8,974         7,567         7,294         7,212         20,428           522416         GTE NORTHWEST INCWA         5,986         58,096         250,341         350,466         451,139         487,976         467,573         514,742         504,605         573,147           522417         HAT			*	,-	,	,	,	-,-	, -	,-	-,	,	,,	,,
522404         ASOTIN TEL - WA         211         205         444         933         1,831         2,403         2,385         2,123         2,188         4,478           522408         CENTURYTEL OF WA         354         14,902         40,972         56,893         79,075         106,852         111,799         123,403         123,468         142,478           522410         CENTURYTEL OF COWICHE         37         174         657         763         1,154         1,366         1,587         1,782         1,925         1,697           522412         ELLENSBURG TEL CO         0         3,498         8,904         9,711         10,843         8,974         7,567         7,294         7,212         20,428           522416         GTE NORTHWEST INCWA         5,986         58,096         250,341         350,466         451,139         487,976         467,573         514,742         504,605         573,147           522417         HAT ISLAND TEL CO         0			0	0	0	0	0	0	0	0	0	140 775	106 004	249,766
522408         CENTURYTEL OF WA         354         14,902         40,972         56,893         79,075         106,852         111,799         123,403         123,468         142,478           522410         CENTURYTEL OF COWICHE         37         174         657         763         1,154         1,366         1,587         1,782         1,925         1,697           522412         ELLENSBURG TEL CO         0         3,498         8,904         9,711         10,843         8,974         7,567         7,294         7,212         20,428           522416         GTE NORTHWEST INCWA         5,986         58,096         250,341         350,466         451,139         487,976         467,573         514,742         504,605         573,147           522417         HAT ISLAND TEL CO         0         3,936           522419			-					-		-			106,991 3,013	249,766
522410         CENTURYTEL OF COWICHE         37         174         657         763         1,154         1,366         1,587         1,782         1,925         1,697           522412         ELLENSBURG TEL CO         0         3,498         8,904         9,711         10,843         8,974         7,567         7,294         7,212         20,428           522416         GTE NORTHWEST INCWA         5,986         58,096         250,341         350,466         451,139         487,976         467,573         514,742         504,605         573,147           522417         HAT ISLAND TEL CO         0         0         12         0         3,936         522418         PEND OREILLE TELEPHONE CO.         0         0         0         0         0         0         0         0         0         0         0         0 </td <td></td> <td></td> <td></td> <td></td> <td></td> <td></td> <td></td> <td>,</td> <td>,</td> <td></td> <td>,</td> <td></td> <td>169,404</td> <td>20,214 969,600</td>								,	,		,		169,404	20,214 969,600
522412         ELLENSBURG TEL CO         0         3,498         8,904         9,711         10,843         8,974         7,567         7,294         7,212         20,428           522416         GTE NORTHWEST INCWA         5,986         58,096         250,341         350,466         451,139         487,976         467,573         514,742         504,605         573,147           522417         HAT ISLAND TEL CO         0         0         12         0         623         0													1,782	12,924
522416         GTE NORTHWEST INCWA         5,986         59,096         250,341         350,466         451,139         487,976         467,573         514,742         504,605         573,147           522417         HAT ISLAND TEL CO         0         0         12         0													29.355	12,924
522417     HAT ISLAND TEL CO     0     0     12     0     <			-	-,		- /							29,355 718,506	4,382,577
522418     PEND OREILLE TELEPHONE CO.     0 <td></td> <td></td> <td>,</td> <td>,</td> <td>,</td> <td></td> <td>,</td> <td></td> <td></td> <td>,</td> <td></td> <td></td> <td>710,506</td> <td>4,362,577</td>			,	,	,		,			,			710,506	4,362,577
522419 HOOD CANAL TEL CO 45 45 136 231 228 357 668 614 499 623 522423 INLAND TEL CO - WA 162 958 1,011 1,358 2,912 3,031 2,062 1,848 1,889 2,593			•				-	-		-		-	•	10,867
522423 INLAND TEL CO - WA 162 958 1,011 1,358 2,912 3,031 2,062 1,848 1,889 2,593			-		-		-	-		-			6,931 590	4,036
													760	4,036 18,584
32742D BALANA CELLA 204 207 204 407 204 207 204 207 207 207 207 207 207 207 207 207 207					,	,	,	,	,	,	,			9,341
													1,826 4.480	9,341 21.833
			•		,	,	,		,	, -	, -	-,	,	,
			-		,			,					6,472	18,189 26,709
522431 MASHELL TELECOM INC 0 293 1,134 1,870 1,997 2,693 3,151 3,575 3,239 4,098 522437 PIONEER TEL CO 103 175 283 366 370 329 313 322 283 932			-					,			,		4,659 1,391	26,709 4,867

TABLE 2.7 LIFELINE PAYMENTS BY STUDY AREA

STUDY AREA	A NAME	1989	1990	1991	1992	1993	1994	1995	1996	1997	1998	1999	CUMULATIVE TOTAL
522442	ST JOHN TELEPHONE & TELEGRAPH	24	58	147	136	152	100	66	92	95	277	155	1,302
522446	TENINO TELEPHONE CO	0	140	505	697	719	553	1,302	2,122	2,303	3,301	2,896	14,538
522447	TOLEDO TEL CO INC	10	210	918	1,463	2,143	1,915	1,531	1,174	1,075	2,095	2,658	15,192
522449	CONTEL NORTHWEST dba GTE WA	17,126	18,521	51,259	67,581	83,941	90,639	122,262	98,158	98,896	85,158	131,773	865,314
522451	WESTERN WAHKIAKUM COUNTY TEL CO	21	318	855	873	809	863	781	683	744	1,034	1,495	8,476
522452	WHIDBEY TEL CO	695	1,030	1,839	2,175	2,407	2,158	1,751	1,651	1,933	7,201	7,704	30,544
522453	YCOM NETWORKS (YELM TELEPHONE CO)	0	1,408	3,367	4,072	4,888	8,843	10,289	12,386	12,539	19,635	21,434	98,861
525161	US WEST - WA	833,795	1,350,469	1,775,818	1,958,004	2,275,356	2,154,781	1,994,488	1,884,680	1,829,096	3,158,705	3,735,894	22,951,086
	WASHINGTON TOTALS	858,824	1,474,869	2,199,086	2,524,658	2,997,455	2,966,094	2,813,846	2,743,597	2,686,537	4,182,773	4,960,169	30,407,908
	WEST VIRGINIA												
200256	ARMSTRONG OF WV	190	450	264	49	100	194	119	243	343	678	701	3,331
200259	HARDY TELECOMMUNICATIONS	0	0	0	0	0	0	0	0	0	54	0	54
200267	ARMSTRONG TEL. CO-NORTHERN	561	1,060	594	0	286	369	313	384	400	774	716	5,457
200271	CITIZENS-MT STATE	8,006	8,704	9,246	9,431	9,706	9,022	1,407	0	0	4,576	11,817	71,915
200276	WAR TEL CO	0	0	0	0	0	0	0	0	0	0	0	0
200277	WEST SIDE TEL-WV	63	0	0	0	0	0	0	0	0	304	327	694
204338	CITIZENS-W VA RURAL	0	0	0	0	0	18,272	18,284	13,128	22,826	30,471	34,549	137,530
204339	CITIZENS-W VA	0	0	0	0	0	12,264	12,280	11,776	24,615	36,177	43,172	140,284
205050	BELL ATLANTIC - WV	197,343	182,713	170,978	165,829	178,264	166,473	158,235	150,891	168,707	294,940	292,202	2,126,575
	WEST VIRGINIA TOTALS	206,163	192,927	181,082	175,309	188,356	206,594	190,638	176,422	216,891	367,974	383,484	2,485,840
	WISCONSIN												
330841	CENTURYTEL-MIDWEST -WI/CENCOM	0	0	0	0	0	472	5,825	4,701	2,634	18,672	28,585	60,889
330842	AMERY TELCOM, INC.	0	0	0	0	0	0	0	0	0	783	3,838	4,621
330843	AMHERST TEL CO	0	0	0	0	0	0	0	0	0	1,562	1,839	3,401
330844	BADGER TELECOM INC	0	0	0	0	0	2,922	8,744	8,438	8,249	15,325	15,368	59,046
330846	BALDWIN TELECOM INC	0	0	0	0	0	0	0	0	0	442	1,835	2,277
330847	BELMONT TEL CO	0	0	0	0	0	0	0	0	0	15	115	130
330849	BLACK EARTH TEL CO	0	0	0	0	0	66	447	359	258	378	749	2,257
330850	BLOOMER TEL CO	0	0	0	0	0	0	0	0	0	170	1,841	2,011
330851	BONDUEL TEL CO	0	0	0	0	0	291	569	710	784	1,297	1,228	4,879
330855	BRUCE TEL. CO., INC.	0	0	0	0	0	0	0	0	0	0	190	190
330856	BURLINGTON BRIGHTON & WHEATLAND	0	0	0	0	0	0	0	0	0	82	306	388
330857	CENTURYTEL-MIDWEST -WI/CASCO	0	0	0	0	0	21	238	200	223	263	444	1,389
330859	CENTRAL STATE TEL CO	0	0	0	0	0	2,894	4,145	4,613	4,167	7,863	8,413	32,095
330860	CHEQUAMEGON TEL COOP INC	0	0	0	0	0	0	0	0	0	857	2,350	3,207
330861	CHIBARDUN TEL COOP	0	0	0	0	0	0	0	0	0	24	220	244
330861	CTC TELCOM, INC	0	0	0	0	0	0	0	0	0	26	1,551	1,577
330863	CITIZENS TEL COOP-WI	0	0	0	0	0	0	0	0	0	508	1,019	1,527
330865	CLEAR LAKE TEL CO-WI	0	0	0	0	0	0	0	0	0	181	331	512
330866	COCHRANE COOP TEL CO	0	0	0	0	0	0	0	0	0	155	477	632
330868	COON VALLEY FARMERS TEL CO	0	0	0	0	0	0	0	0	0	1,647	1,766	3,413
330870	CRANDON TEL CO	0	0	0	0	0	0	0	0	0	814	1,826	2,640
330872	CUBA CITY EXCHANGE	0	0	0	0	Ō	0	0	0	0	75	294	369
330875	DICKEYVILLE TEL CORP	0	0	0	0	0	0	0	0	0	51	145	196
330877	CENTURYTEL- FAIRWATER-BRANDON-ALT(	0	0	0	0	Ō	233	697	1,181	361	461	767	3,700
330879	FARMERS IND TEL CO - WI	0	0	0	0	0	0	0	0	0	118	552	670
330880	FARMERS TEL CO - WI	Ö	0	0	0	0	0	0	Ö	0	1,705	2,198	3,903
330881	MID-PLAINS INC.	0	0	0	0	0	0	0	0	0	3,530	2.064	5,594
330884	CENTURYTEL - FORESTVILLE	Ö	0	0	0	Õ	676	1,258	1,429	1,499	2,664	2,821	10,347
330886	GTE NORTH - WI	0	0	0	0	19,604	141,923	149,778	144,531	210,633	388,880	368,959	1,424,308
330889	HAGER TELECOM INC	ő	Ö	ő	0	0	0	0	0	0	141	288	429
330891	HEADWATERS TEL CO	0	0	0	0	0	0	0	0	0	121	553	674
330892	HILLSBORO TEL CO	0	0	0	0	0	0	0	0	0	3,135	3,930	7,065
330895	CENTURYTEL OF WI	0	0	0	0	0	46	1,296	1,547	1,536	46,012	53,572	104,009
330896	LAKEFIELD TEL CO	0	0	0	0	0	0	1,290	1,547	1,550	127	224	351
330898	CENTURY-LARSEN-READFIELD	0	0	0	0	0	95	413	467	471	1,061	994	3,501
330899	LA VALLE TEL COOP	0	0	0	0	0	95	413	467	0	1,753	1.937	3,690
3.3(1)8(1)(1)													

TABLE 2.7 LIFELINE PAYMENTS BY STUDY AREA

STUDY ARE	A NAME	1989	1990	1991	1992	1993	1994	1995	1996	1997	1998	1999	CUMULATIVE TOTAL
330902	LUCK TEL CO	0	0	0	0	0	0	0	0	0	530	1,157	1,687
330905	MANAWA TEL CO	0	0	0	0	0	0	0	0	0	553	1,472	2,025
330908	MARQUETTE-ADAMS COOP	0	0	0	0	0	0	0	0	0	808	1,599	2,407
330909	MIDWAY TEL CO	0	0	0	0	0	1,155	1,980	1,843	1,594	5,838	6,378	18,788
330910	MILLTOWN MUTUAL TEL	0	0	0	0	0	0	0	0	0	1,205	2,265	3,470
330912	FRONTIER-MONDOVI	0	0	0	0	0	0	0	0	0	700	1,187	1,887
330913	CENTURY-MONROE CTY	0	0	0	0	0	1,040	5,494	6,366	6,678	11,957	13,578	45,113
330914	EASTCOAST TELECOM	0	0	0	0	0	416	523	647	563	882	1,633	4,664
330915	MOSINEE TEL CO	0	0	0	0	0	0	0	0	0	644	923	1,567
330916	MOUNT HOREB TEL CO	0	0	0	0	0	0	0	0	0	910	2,268	3,178
330917	MT VERNON TEL CO	0	Õ	0	0	0	329	535	504	555	1,952	2,209	6,084
330918	NELSON TEL COOP	0	0	0	0	0	0	0	0	0	48	4,620	4,668
330920	NIAGARA TEL CO	Ô	o o	0	0	0	0	0	0	ő	51	4,132	4,183
330922	CENTURYTEL-MIDWEST - WI/NORTHWEST	0	0	0	0	0	978	11,008	8,679	5,595	34,101	51,310	111,671
330924	CENTURYTEL-MIDWEST - KENDALL	0	0	0	0	0	0	0	0,075	0	20,426	185,122	205,548
330925	BAYLAND TEL CO	0	0	0	0	0	0	0	0	0	976	1,423	2,399
330930	GRANTLAND TELECOM	0	0	0	0	0	511	-	1,523	1,448	2,877	2,919	10,519
330930	CENTURYTEL-SOUTHERN WI	0	0	0	0	0		1,241 3.926	1,523 4.254		2,677 5.968	5.990	
330934		•	-	ŭ	ū	-	1,031	-,	, -	3,901	-,	-,	25,070
	CENTURYTEL -MIDWEST -PLATTEVILLE	0	0	0	0	0	22	244	251	379	2,958	3,644	7,498
330936	INDIANHEAD TEL CO	0	0	0	0	0	0	0	0	0	812	1,679	2,491
330937	PRICE COUNTY TEL CO	0	0	0	0	0	0	0	0	0	671	1,737	2,408
330938	NORTHEAST TEL CO	0	0	0	0	0	0	0	0	0	2,694	3,665	6,359
330940	RHINELANDER TEL CO	0	0	0	0	0	0	0	0	0	825	3,670	4,495
330941	RIB LAKE TEL. CO.	0	0	0	0	0	0	0	0	0	0	187	187
330942	RICHLAND-GRANT COOP	0	0	0	0	0	0	0	0	0	8,194	8,464	16,658
330943	RIVERSIDE TELECOM	0	0	0	0	0	427	586	738	714	1,720	2,183	6,368
330944	FRONTIER-ST. CROIX	0	0	0	0	0	0	0	0	0	779	1,267	2,046
330945	SCANDINAVIA TEL CO	0	0	0	0	0	0	0	0	169	1,032	2,777	3,978
330946	SHARON TEL CO	0	0	0	0	0	0	0	0	0	64	197	261
330949	SIREN TEL CO INC	0	0	0	0	0	0	0	0	0	89	719	808
330950	CENTURYTEL - NW WI	117	234	312	252	252	3,416	9,389	10,629	10,858	24,316	28,029	87,804
330951	SOMERSET TEL CO	0	0	0	0	0	0	0	0	0	101	252	353
330952	SOUTHEAST TEL CO WI	0	0	0	0	0	0	0	0	0	850	1,465	2,315
330953	SPRING VALLEY TEL CO	0	0	0	0	0	0	0	0	0	657	850	1,507
330954	STOCKBRIDGE & SHERWOOD TEL CO	0	0	0	0	0	0	135	417	457	771	1,334	3,114
330955	STATE LONG DISTANCE TEL CO	0	0	0	0	0	0	0	0	0	1,971	5,044	7,015
330956	CENTURYTEL - NORTHERN WI	0	0	0	0	0	2,744	7,306	7,424	7,275	15,029	16,546	56,324
330958	TENNEY TEL CO	0	0	0	0	0	127	379	428	506	1,659	1,899	4,998
330959	CENTURYTEL OF MIDWEST-THORP	0	0	0	0	0	19	429	327	284	3,058	4,008	8,125
330960	TRI-COUNTY TEL COOP	0	0	0	0	0	0	0	0	0	2.087	3,160	5,247
330962	UNION TEL CO	0	Ő	0	0	0	0	0	0	0	328	980	1,308
330963	UTELCO INC	0	0	0	0	0	96	2,655	3,073	2,740	9,902	10.249	28,715
330964	FRONTIER COMM -WISCONSIN	0	0	0	0	0	0	2,000	0,075	2,740	7,675	12,813	20,488
330966	VERNON TEL COOP	0	0	0	0	0	0	0	0	0	1,639	2,965	4,604
330967	FRONTIER COMM OF VIROQUA	0	0	0	0	0	0	0	0	0	1,473	2,753	4,004
330968	WAUNAKEE TEL CO	0	0	0	0	0	0	0	0	0	1,473	2,753 677	4,226 821
330968	CENTURYTEL OF MIDWEST-WAYSIDE	0	0	0	0	0	•	459	-		1,898	4,793	7,745
		0	-	0	0	0	39 0		354	202			
330971	W WISCONSIN TELCOM COOP	0	0	0	-	0	-	0	0	0	233	714	947
330973	WITTENBERG TEL CO	0	0	-	0	-	0	0	0	0	2,064	2,420	4,484
330974	WOOD COUNTY TEL CO	0	0	0	0	0	0	0	0	0	11,017	18,153	29,170
335220	AMERITECH (WISCONSIN BELL)	0	0	217,646	482,292	501,965	455,272	457,181	437,571	335,999	2,067,721	2,923,853	7,879,500
	WISCONSIN TOTALS	117	234	217,958	482,544	521,821	617,261	676,880	653,204	610,732	2,768,127	3,879,309	10,428,187
	WYOMING												
511595	SPRINT/UNITED OF WEST - WY	0	0	0	0	0	0	0	0	0	177	17,794	17,971
512251	RANGE TEL COOP - WY	0	0	0	0	0	0	0	0	1,416	294	5,264	6,974
512251	RT COMMUNICATIONS	0	0	0	0	0	0	0	0	0	6,188	474	6,662
512290	ALL WEST COMM INC - WY	0	0	0	0	0	0	0	0	0	20	15	35
512291	DUBOIS TEL EXCHANGE	Ö	0	0	0	0	0	0	0	0	361	441	802
512295	SILVER STAR TEL-WY	0	ő	0	0	0	8	48	48	69	84	70	327
512296	TCT WEST INC	0	0	0	0	0	0	0	0	0	3.486	4,284	7,770

TABLE 2.7 LIFELINE PAYMENTS BY STUDY AREA

													CUMULATIVE
STUDY ARE	ANAME	1989	1990	1991	1992	1993	1994	1995	1996	1997	1998	1999	TOTAL
512296	TRI COUNTY TEL ASSN	0	0	0	0	0	0	1,066	1,088	1,225	392	476	4,247
512297	UNION TEL CO	0	0	0	0	0	0	0	0	0	616	945	1,561
512299	CENTURYTEL OF WY	0	0	0	0	0	0	0	0	28	511	643	1,182
515108	US WEST - WY	0	0	5,833	57,652	54,640	49,069	34,987	31,871	33,568	81,335	82,618	431,573
	WYOMING TOTALS	0	0	5,833	57,652	54,640	49,077	36,101	33,007	36,306	93,464	113,024	479,104
•	GRAND TOTAL	50,878,248 2	62,464,007 2	79,103,725 2	93,766,122 2	109,082,866 2	123,283,835	<sup>2</sup> 137,277,472 <sup>2</sup>	148,186,383	<sup>2</sup> 147,579,351 <sup>2</sup>	<sup>2</sup> 421,209,740 <sup>3</sup>	444,505,424 4	1,817,337,173

<sup>1</sup> Amounts are based on local exchange carrier's actuals.
2 Payments are final and not subject to further adjustment.
3 1998 data consists of Lifeline (\$415,707,183), TLS (\$2,700,178) & PICC charges (\$2,801,645). Payments may be subject to further revision. This data is as of April 2000.
4 1999 data consists of Lifeline (\$437,001,327), TLS (\$3,114,306) & PICC charges (\$4,389,791). Payments are subject to further revision. Data is as of April 2000.

TABLE 2.8
LINK UP ASSISTANCE - SUBSCRIBERS BY STATE OR JURISDICTION

ALASKA AMERICAN SAMOA  0  0  0  0  0  0  0  0  0  0  0  0  0	STATE OR JURISDICTION	1988	1989	1990	1991	1992	1993	1994	1995	1996	1997*	1998**	1999
AMERICAN SAMOA  96 138 416 206 88 257 367 367 906 NA 528 4,866 ARIZANSAS  8,439 4,846 5,240 6,522 7,067 12,082 16,124 8,549 11,577 NA 8,183 5,395 COLORADO  0 0 180 0 0 0 0 0 0 0 0 NA 1,543,016 1,325,595 COLORADO  0 0 0 0 0 0 0 0 0 0 0 0 NA 1,543,016 1,325,595 COLORADO  0 0 0 0 0 0 0 0 0 0 0 0 0 NA 1,543,016 1,325,595 COLORADO  0 0 0 0 0 0 0 0 0 0 0 0 0 0 0 0 0 0 0	ALABAMA	4,314	1,810	1,927	2,182	1,381	736	308	276	362	N/A	2,277	1,590
ARIZONA  895  138  416  520  622  7007  712  712  713  714  715  715  715  715  715  715  715	ALASKA	0	0	0	0	0	0	395	777	732	N/A	917	970
ARKANSAS 8,49 4,846 5,240 6,522 7,067 12,082 15,124 8,549 11,577 NA 8,183 5,395 COLORADO 0 0 180 0 0 0 0 0 0 NA 1,543,016 1,325,995 COLORADO 0 0 0 8 0 0 NA 1,543,016 1,325,995 COLORADO 0 0 0 0 0 0 0 NA 1,543,016 1,325,995 COLORADO 0 0 0 0 0 0 0 0 0 NA 1,543,016 1,325,995 COLORADO 0 0 0 0 0 0 0 0 0 0 0 0 0 0 NA 1,543,016 1,325,995 COLORADO 0 0 0 0 0 0 0 0 0 0 0 0 0 0 0 0 0 0 0	AMERICAN SAMOA	0	0	0	0	0	0	0	0	0	N/A	122	694
CALIFORNIA 0 0 1810 0 0 0 0 0 0 0 0 0 0 0 0 0 0 0	ARIZONA						_	367			N/A	528	4,805
COLDRADO 0 0 0 5865 1.749 1.614 1.257 859 593 2.216 NA 2.2537 1.278 CONNECTICUT 2,970 2,773 3.499 6.661 9,1614 10,316 17,76 18,410 13,934 NA 8,9338 7.378 DELAWARE 0 0 0 0 0 0 0 0 0 0 0 0 0 0 0 0 0 0 0	ARKANSAS	8,439	4,846	-, -	6,522	7,067	12,082	16,124	8,549	11,577		,	5,395
CONNECTICUT  2,970  2,737  3,499  6,661  9,164  0,107  0,0	CALIFORNIA	-	0	180	-	_	0	-	Ū		N/A	1,543,016	1,325,959
DELAWARE  0 0 0 0 0 0 0 0 0 0 0 0 0 0 0 0 0 0 0	COLORADO	-	-		,	,	,			,			1,278
DISTRICT OF COLUMBIA		2,970	,		6,661	9,164	,	17,176	18,410		- 1	,	,
FLORIDA  1.570  3.924  3.342  3.824  4.690  2.811  2.290  1.0363  3.831  N/A  9.799  3.266  GORGIA  0  0  0  0  0  0  0  0  0  0  0  0  0	DELAWARE	•	-	-	-	-	_	-	•		,		62
GEORGIA  O  O  O  O  O  O  O  O  O  O  O  O  O		,						, , , ,					28
GUAM  O  O  O  O  O  O  O  O  O  O  O  O  O	_	,	- , -	- , -	,	,	, -	,	,		- 1	-,	,
HAWAII		-	-	_	,	,	,	,			- 1	,	,
IDAHO		-	-	_	-	_		-	-		- 1	-	
ILLINOIS		-	-		,	,	,	,			- 1	,	,
INDIANA													
IOWA		_	-,		,	_					· ·	,	
KANSAS 942 613 722 582 635 567 493 435 421 N/A 1,385 1,488 KENTUCKY 8,486 6,951 6,693 8,381 1,680 10,963 11,819 13,902 14,173 N/A 7,550 9,139 1.0UISIANA 244 17,186 28,356 18,893 12,992 7,063 4,943 3,275 1,571 N/A 3,911 1,385 MANNE 415 7,244 10,128 12,132 5,576 14,450 19,363 14,4798 20,753 N/A 21,640 25,887 MARYLAND 246 243 4,985 3,540 3,168 2,772 2,837 2,613 2,091 N/A 1,264 908 MASSACHUSETTS 0 0 8,569 4,666 4,661 17,391 19,464 18,601 11,727 N/A 5,664 10,036 MASSACHUSETTS 0 1,559 14,664 4,661 17,391 19,464 18,601 11,727 N/A 5,664 10,036 MICHIGAIN 0 7,572 2,675 3,6539 40,339 36,512 34,640 26,198 20,097 N/A 18,697 19,501 MINNESDTA 123 734 949 787 427 443 1,671 834 832 N/A 1,658 521 MINSISSIPPI 1,110 1,556 1,663 1,369 932 2,371 4,226 4,151 2,974 N/A 4,777 1,150 MINSISSIPPI 1,564 2,067 1,105 840 766 735 1,633 742 627 N/A 4,777 1,150 MINSISSIPPI 1,564 2,067 1,105 840 766 735 1,633 742 627 N/A 4,777 1,150 NEBRASKA 267 438 526 688 878 650 522 466 63 31 N/A 707 1,181 NEVADA 0 79 324 487 562 866 685 708 640 N/A 1,315 1,374 NEW JERSEY 1,251 452 524 580 966 565 567 368 640 N/A 1,315 1,374 NEW JERSEY 1,251 462 524 580 966 565 567 368 640 N/A 1,315 1,374 NEW JERSEY 1,251 462 524 580 966 565 567 367 8640 N/A 1,315 1,374 NEW JERSEY 1,251 462 524 580 966 565 567 367 8640 N/A 1,315 1,374 NEW JERSEY 1,251 462 524 580 966 565 567 367 8640 N/A 1,315 1,374 NEW JERSEY 1,251 462 524 580 966 565 567 367 8640 N/A 1,315 1,374 NEW JERSEY 1,251 462 524 580 966 565 567 367 8640 N/A 1,315 1,374 NEW JERSEY 1,251 462 524 580 966 565 567 367 8640 N/A 1,315 1,374 NEW JERSEY 1,251 462 524 580 966 666 565 567 368 960 N/A 1,466 N/A 1,475 3,984 NEW JERSEY 1,251 462 524 580 966 565 567 367 8640 N/A 1,476 3,984 NEW JERSEY 1,251 462 524 580 966 666 565 567 368 968 N/A 1,466 N/A 1,315 1,374 N/A 1,464 N/A 1,475 3,984 N/A 1,476 N			,	, -	,	,	, -	- ,		,		,	
KENTUCKY 8,496 6,951 6,633 8,931 11,660 10,963 11,819 13,902 14,173 N/A 7,550 9,139 LOUISIANA 244 17,186 228,356 18,693 12,992 7,0763 4,943 3,275 1,571 N/A 3,911 3,358 MAINE 1415 7,244 10,128 12,132 5,576 14,450 19,363 14,798 20,783 N/A 21,640 25,887 MARYLAND 246 246 243 4,985 3,540 3,168 2,772 2,837 2,613 2,091 N/A 1,264 908 MASSACHUSETTS 0 0 8,868 4,366 4,661 17,390 13,946 18,6601 11,777 N/A 5,864 10,038 MICHIGAN 0 7,572 23,675 36,639 40,339 36,512 34,640 26,198 20,097 N/A 18,567 19,501 MINNESOTA 123 734 949 787 427 44,34 1,877 834 832 N/A 1,058 521 MISSISIPPI 1,110 1,558 1,663 1,369 932 2,371 4,236 4,151 2,974 N/A 1,185 75 19,501 N/A 1,185 77 1,150 MONTANA 960 1,624 1,607 1,165 840 766 735 1,633 742 627 N/A 4,777 1,150 MONTANA 960 1,624 1,607 1,167 4,111 1,291 1,253 988 1,909 N/A 1,676 1,539 N/A NEW HAMPSHIRE 2 351 452 524 487 562 868 878 660 522 496 331 N/A 707 1,181 NEW JERSEY 1,251 452 524 580 6,968 878 665 527 866 685 708 640 N/A 1,315 1,374 NEW JERSEY 1,251 452 524 580 6,968 565 567 342 237 N/A 1,042 474 NEW MEMICO 1,534 2,461 3,173 4,178 5,868 596 568 567 342 237 N/A 1,042 474 NEW HAMPSHIRE 2 3 544 8,818 2,41477 290,865 238,865 299,923 237,123 346,069 N/A 1,315 3,394 NORTH CAROLINA 16,899 4,661 2,100 2,348 2,117 1,281 1		,	,		,	,	,	,	,			,	,
LOUISIANA         244         17,186         28,356         18,693         12,992         7,053         4,943         3,275         1,571         N/A         3,911         1,326           MARYLAND         415         7,244         10,128         12,132         5,576         14,450         19,363         14,788         20,733         N/A         21,644         908           MARSACHUSETTS         0         0         8,568         4,366         4,661         17,390         19,464         18,601         11,727         N/A         5,864         10,038           MCHIGAN         0         7,572         23,675         36,639         40,339         36,512         34,640         26,198         20,097         N/A         1,568         1,668         1,369         36,521         34,640         26,198         20,097         N/A         1,568         1,668         1,369         36,522         36,64         4,661         1,739         19,424         4,831         832         N/A         1,058         1,668         1,369         36,22         443         1,871         832         832         N/A         1,058         56,23         460         766         735         1,633         742         627												,	,
MAINE		,	,		,	,	,						
MARYLAND  246					,	,	,	,				,	,
MASSACHUSETTS 0 0 0 8,569 4,366 4,661 17,390 19,464 18,601 11,727 N/A 5,864 10,036 MICHIGAN 0 7,572 23,675 36,639 40,339 36,512 34,640 26,198 20,097 N/A 18,587 19,501 MINNESOTA 123 734 949 787 427 443 1,871 834 832 N/A 1,055 521 MISSISIPPI 1,110 1,556 1,663 1,369 932 2,371 4,236 4,151 2,974 N/A 1,819 1,224 MISSISIPPI 1,110 1,556 1,663 1,369 932 2,371 4,236 4,151 2,974 N/A 1,819 1,224 MISSISIPPI 1,110 1,556 1,663 1,369 932 2,371 4,236 4,151 2,974 N/A 1,819 1,224 MISSISIPPI 1,110 1,157 1,105 MONTANA 960 1,624 1,607 1,157 1,181 1,291 1,253 988 1,909 N/A 1,676 1,539 NEBRASKA 267 438 52,6 688 878 650 522 496 331 N/A 707 1,181 NEVADA 0 79 324 487 562 866 685 708 640 N/A 1,17 3,284 NEW HAMPSHIRE 2 351 407 1,009 1,544 1,805 1,570 1,312 1,246 N/A 1,315 1,374 NEW JERSEY 1,251 452 524 580 696 566 567 342 237 N/A 1,042 474 NEW MEXICO 1,534 2,461 3,173 4,178 5,848 9,963 12,600 12,277 9,171 N/A 7,894 7,588 NEW YORK 274 4,221 18,182 24,177 29,865 238,856 29,922 327,123 346,089 N/A 199,181 5,396 NORTH CAROLINA 16,889 4,661 2,100 2,348 2,175 1,762 1,207 841 569 N/A 2,408 3,237 NORTH DAKOTA 0 0 728 1,582 1,277 1,281 1,281 1,087 1,087 1,087 1,475 3,891 0,160 NORTH CAROLINA 0 0 79 854 1,057 1,838 11,157 18,239 37,191 46,028 40,071 2,938 2,3196 N/A 19,058 2,366 NIA 1,475 3,891 0,160 NIA 1,475 1,479 0,160 NIA 1,479 NIA 1,475 1,479 0,160 NIA 1,470 NIA 1,475 1,479 0,160 NIA 1,475 1,475 1,475 1,475 1,475 1,475		-	,		,	,	,	,	,	,	- 1	,	,
MICHIGAN			-		,	,	,	,	,			,	
MINNESOTA 123 734 949 787 427 443 1,871 834 832 N/A 1,068 521 MINSISSIPPI 1,110 1,558 1,663 1,369 332 2,371 4,236 4,151 2,974 N/A 1,819 1,224 MISSIOURI 1,546 2,067 1,105 840 766 735 1,633 742 627 N/A 1,819 1,224 MISSIOURI 1,546 2,067 1,105 840 766 735 1,633 742 627 N/A 4,777 1,150 MONTANA 960 1,624 1,607 1,157 1,181 1,291 1,253 988 1,909 N/A 1,676 1,539 NEBRASKA 267 438 526 688 878 650 522 496 331 N/A 707 1,181 NEVADA 0 79 324 487 562 866 685 708 640 N/A 1,177 3,284 NEW HAMPSHIRE 2 351 407 1,009 1,544 1,805 1,570 1,312 1,246 N/A 1,315 1,374 NEW JERSEY 1,251 452 524 580 696 565 567 342 237 N/A 1,042 474 NEW MEXICO 1,534 2,461 3,173 4,178 5,848 9,963 12,600 12,277 9,171 N/A 7,884 7,588 NEW YORK 274 44,221 188,182 24,147 290,865 238,865 209,22 37,123 346,089 N/A 199,181 53,961 NORTH CAROLINA 16,889 4,661 2,100 2,348 2,175 1,762 1,207 841 569 N/A 2,408 3,237 NORTH CAROLINA 16,889 4,661 2,100 2,348 2,175 1,762 1,207 841 569 N/A 2,408 3,237 NORTH CAROLINA 0 0 0 0 0 0 0 0 N/A 1,475 3,891 ONLAHOMA 0 0 728 1,582 1,271 1,281 1,087 1,040 1,263 N/A 1,910,88 23,684 NORTHERN MARIANA ISLANDS 0 0 0 728 1,582 1,271 1,281 1,087 1,040 1,260 N/A 3,121 1,479 OREGON 2,427 1,352 3,664 3,657 4,588 6,935 7,144 8,043 7,862 N/A 5,901 4,863 N/A 19,058 365 SOUTH CAROLINA 4,954 3,307 1,535 2,265 1,887 3,914 4,184 1,087 1,040 1,260 N/A 3,121 1,479 OREGON 2,427 1,352 3,664 3,657 4,588 6,335 7,144 8,043 7,862 N/A 5,901 4,863 N/A 19,058 3,064 3,657 4,588 6,335 7,144 8,043 7,562 N/A 5,901 4,863 N/A 19,058 3,064 3,657 4,588 6,335 7,144 8,043 7,562 N/A 5,901 4,863 N/A 19,058 3,064 N/A 1,476 1,476 N/A 1,476 N/A 1,476 1,476 N/A		-	-		,		,	,					
MISSISIPPI 1,110 1,568 1,663 1,369 932 2,371 4,236 4,151 2,974 N/A 1,819 1,224 MISSOURI 1,546 2,067 1,105 840 766 735 1,633 742 627 N/A 4,777 1,150 MONTANA 960 1,624 1,607 1,157 1,181 1,291 1,253 988 1,909 N/A 1,676 1,539 NEBRASKA 267 438 526 688 878 650 522 496 331 N/A 707 1,181 NEVADA 0 0 79 324 4487 562 866 685 708 640 N/A 117 3,284 NEW HAMPSHIRE 2 351 407 1,009 1,544 1,805 1,570 1,312 1,246 N/A 1,315 1,374 NEW JERSEY 1,251 452 524 580 696 565 567 342 237 N/A 1,042 474 NEW JERSEY 1,251 452 524 580 696 565 567 342 237 N/A 1,042 474 NEW MEXICO 1,534 2,461 3,173 4,178 5,848 9,963 12,600 12,277 9,171 N/A 7,894 7,588 NEW YORK 274 44,221 188,182 241,477 290,866 238,856 290,922 377,123 346,089 N/A 199,181 53,961 NORTH CAROLINA 16,889 4,661 2,100 2,348 2,175 1,762 1,207 841 569 N/A 2,408 3,237 NORTH DAKOTA 207 499 313 373 373 398 355 355 220 N/A 1,446 1,026 NORTHERN MARIANA ISLANDE 0 0 0 0 0 0 0 0 0 0 0 0 N/A 1,475 3,891 OKLAHOMA 0 10,857 11,838 11,157 18,239 37,191 46,028 40,071 29,338 23,196 N/A 19,058 23,698 PENNSYLVANIA 2,463 13,702 79,532 85,695 97,585 94,897 100,651 99,105 92,128 N/A 63,713 53,967 PUBERTO RICO 0 2,519 5,523 4,604 8,305 3,864 3,365 4,588 6,335 4,116 3,640 N/A 3,870 1,783 PUBERTORICO 0 2,519 5,523 4,308 3,866 3,138 3,455 4,116 3,640 N/A 3,870 1,783 PUBERTORICO 0 2,519 5,523 4,308 3,866 3,138 3,455 4,116 3,640 N/A 3,870 1,783 PUBERTORICO 0 2,519 5,523 4,308 3,866 3,138 3,455 4,116 3,640 N/A 3,870 1,783 PUBERTORICO 0 1,349 2,073 2,265 1,897 2,113 2,053 1,495 1,158 N/A 2,270 2,052 SOUTH DAKOTA 17,124 15,553 22,567 30,915 41,381 4,4184 66,010 7,221 N/A 63,713 53,967 PUBERTORICO 0 1,349 2,073 2,104 2,217 2,485 2,004 N/A 1,396 N/A 1,910 6,064 PUBERSEE 122 6,613 3,278 5,418 4,126 5,203 5,004 3,561 3,684 N/A 2,270 2,052 5,004 N/A 1,366 1,500 N/A 1,766 1,566 N/A 2,270 2,052 5,004 N/A 1,366 1,500 N/A 1,766 1,566 N/A 2,270 2,052 5,004 N/A 1,462 1,500 N/A 1,766 1,566 N/A 2,270 2,052 5,004 N/A 1,366 1,500 N/A 1,36			,		,	,			,				
MISSOURI 1,546 2,067 1,105 840 766 735 1,633 742 627 N/A 4,777 1,150 MONTANAN 960 1,624 1,607 1,157 1,181 1,291 1,253 988 1,909 N/A 1,676 1,539 NEBRASKA 2267 438 526 688 878 650 522 496 331 N/A 707 1,181 NEVADA 0 0 79 324 487 562 866 685 708 640 N/A 117 3,284 NEW HAMPSHIRE 2 351 407 1,099 1,544 1,805 1,570 1,312 1,246 N/A 1,315 1,374 NEW JERSEY 1,251 452 524 580 696 565 567 342 237 N/A 1,042 474 NEW MEXICO 1,534 2,461 3,173 4,178 5,848 9,963 12,600 12,277 9,171 N/A 7,894 7,588 NEW JERSEY 4,2461 3,173 4,178 5,848 9,963 12,600 12,277 9,171 N/A 7,894 7,588 NORTH CAROLINA 16,889 4,661 2,100 2,348 2,175 1,762 1,207 841 569 N/A 199,181 53,961 NORTH CAROLINA 10,857 11,838 11,157 18,239 37,191 46,028 40,071 29,338 23,196 N/A 1,475 3,891 ONLAHOMA 0 0 728 1,582 1,221 1,246 N/A 1,475 3,891 ONLAHOMA 2,463 13,702 79,532 85,695 97,585 94,897 100,661 99,105 92,128 N/A 63,713 53,967 PUBERTORICO 0 2,514 3,037 1,535 2,265 1,897 2,113 2,053 1,495 1,158 N/A 2,270 1,478 N/A 3,870 1,766 1,565 SOUTH CAROLINA 4,954 3,037 1,535 2,265 1,897 2,113 2,053 1,495 1,158 N/A 2,270 2,052 SOUTH CAROLINA 2,463 13,702 79,532 85,695 97,585 94,897 100,661 99,105 92,128 N/A 63,713 53,967 PUBERTORICO 0 2,514 3,037 1,535 2,265 1,897 2,113 2,053 1,495 1,158 N/A 2,270 2,052 SOUTH CAROLINA 4,954 3,037 1,535 22,265 1,897 2,113 2,053 1,495 1,158 N/A 2,270 2,052 SOUTH CAROLINA 4,954 3,037 1,535 2,265 1,897 2,113 2,053 1,495 1,158 N/A 2,270 2,052 SOUTH CAROLINA 4,954 3,037 1,535 2,265 1,897 2,113 2,053 1,495 1,158 N/A 2,270 2,052 SOUTH CAROLINA 4,954 3,037 1,535 2,265 1,897 2,113 2,053 1,495 1,158 N/A 2,270 2,052 SOUTH CAROLINA 4,954 3,037 1,535 2,265 1,897 2,113 2,053 1,495 1,158 N/A 2,270 2,052 SOUTH CAROLINA 4,954 3,037 1,535 2,265 1,897 2,113 2,053 1,495 1,158 N/A 2,270 2,052 SOUTH CAROLINA 4,954 3,037 1,535 2,265 1,897 2,113 2,053 1,495 1,158 N/A 2,270 2,052 SOUTH CAROLINA 4,954 3,037 1,535 2,265 1,897 2,113 2,053 1,495 1,158 N/A 2,270 2,052 SOUTH CAROLINA 4,954 3,037 1,535 2,265 1,897 2,113 2,053 1,495 1,158 N/A 2,270 2,052 SOUTH CAROLINA 4,954 3,037 1,								,				,	
MONTANAN   960   1,624   1,607   1,157   1,181   1,291   1,253   988   1,909   N/A   1,676   1,539   NEBRASKA   267   438   526   688   878   650   522   496   331   N/A   707   1,181   NEVADA   0   79   324   487   562   866   685   708   640   N/A   117   3,224   NEW HAMPSHIRE   2   351   407   1,009   1,544   1,805   1,570   1,312   1,246   N/A   1,315   1,374   NEW JERSEY   1,251   452   524   580   696   656   567   342   237   N/A   1,042   474   NEW JERSEY   1,251   452   524   580   696   656   567   342   237   N/A   1,042   474   NEW JERSEY   1,251   452   524   580   696   656   567   342   237   N/A   1,042   474   NEW JERSEY   1,251   452   524   580   696   636   565   567   342   237   N/A   1,042   474   NEW JERSEY   1,534   2,461   3,173   4,178   5,848   9,963   12,600   12,277   9,171   N/A   7,894   7,588   NEW JORK   274   44,221   188,182   241,477   290,856   238,856   290,922   327,123   346,089   N/A   199,181   53,961   NORTH DAKOTA   16,889   4,661   2,100   2,348   2,175   1,762   1,207   841   569   N/A   1,446   1,026   0,100   0 0 0 0 0 0 0 0 0 0 0 0 0 0 0 0 0			,				,		-				,
NEBRASKA 267 438 526 688 878 650 522 496 331 N/A 707 1,181 NEVADA 0 79 324 487 562 866 685 708 640 N/A 117 3,284 NEV ADA 0 79 324 487 562 866 685 708 640 N/A 117 3,284 NEW JERSEY 1,251 452 524 580 666 565 567 342 237 N/A 1,042 474 NEW JERSEY 1,251 452 524 580 666 565 567 342 237 N/A 1,042 474 NEW JERSEY 1,251 452 524 580 666 565 567 342 237 N/A 1,042 474 NEW JERSEY 1,534 2,461 3,173 4,178 5,848 9,963 12,600 12,277 9,171 N/A 7,894 7,588 NEW YORK 274 44,221 188,182 241,477 290,856 238,856 290,922 327,123 346,089 N/A 199,181 53,961 NORTH CAROLINA 16,889 4,661 2,100 2,348 2,175 1,762 1,207 841 569 N/A 2,408 3,237 NORTHERN MARIANA ISLANDS 0 0 0 0 0 0 0 0 0 0 0 0 0 0 0 0 0 0 0				,									
NEVADA  NEW HAMPSHIRE  2 351 407 1,009 1,544 1,805 1,570 1,312 1,246 N/A 1,315 1,374 NEW HAMPSHIRE  2 351 407 1,009 1,544 1,805 1,570 1,312 1,246 N/A 1,315 1,375 NEW JERSEY  1,251 452 524 580 696 565 567 342 237 N/A 1,042 474 NEW MEXICO  1,534 2,461 3,173 4,178 5,848 9,963 12,600 12,277 9,171 N/A 7,894 7,588 NEW YORK  NORTH CAROLINA  16,889 4,661 2,100 2,348 2,175 1,762 1,207 841 569 N/A 1,99,181 53,961 NORTH DAKOTA  NORTH DAKOTA  207 499 313 373 337 398 355 355 220 N/A 1,446 1,026 NORTHERN MARIANA ISLANDS  0 0 0 0 0 0 0 0 0 N/A 1,475 3,891 ONLORD NORTHERN MARIANA ISLANDS  0 0 0 0 0 0 0 0 N/A 1,475 3,891 ONLORD NORTHERN MARIANA ISLANDS  0 0 0 0 0 0 0 0 N/A 1,475 3,891 ONLORD NORTHERN MARIANA ISLANDS  0 0 0 0 0 0 0 0 0 N/A 1,475 3,891 ONLORD NORTHERN MARIANA ISLANDS  0 0 0 0 0 0 0 0 0 N/A 1,475 3,891 ONLORD NORTHERN MARIANA ISLANDS  0 0 0 0 0 0 0 0 N/A 1,475 3,891 ONLORD NORTHERN MARIANA ISLANDS  0 0 0 0 0 0 0 0 0 N/A 1,475 3,891 ONLORD NORTHERN MARIANA ISLANDS  0 0 0 0 0 0 0 0 0 N/A 1,475 3,891 ONLORD NORTHERN MARIANA ISLANDS  0 0 0 0 0 0 0 0 0 N/A 3,121 1,479 3,891 ONLORD NORTHERN MARIANA ISLANDS  0 0 0 0 0 0 0 0 0 0 N/A 3,121 1,479 3,891 ONLORD NORTHERN MARIANA ISLANDS  0 0 0 0 0 0 0 0 0 0 N/A 3,121 1,479 1,483 1,483 2,483 1,485 1,486 1,087 1,040 1,260 N/A 3,121 1,479 1,486			,		,	,	,	,		,			,
NEW HAMPSHIRE 1,251 452 524 580 696 565 567 342 237 N/A 1,042 474 NEW JERSEY 1,251 452 524 580 696 565 567 342 237 N/A 1,042 474 NEW MEXICO 1,534 2,461 3,173 4,178 5,848 9,963 12,600 12,277 9,171 N/A 7,894 7,588 NEW YORK 274 44,221 188,182 241,477 290,856 238,856 290,922 327,123 346,089 N/A 199,181 53,961 NORTH CAROLINA NORTH CAROLINA NORTH DAKOTA OF 10,857 11,838 11,157 18,239 37,191 46,028 40,071 29,338 23,196 N/A 19,058 23,698 OKLAHOMA 0 0 728 1,552 1,271 1,281 1,087 1,040 1,260 N/A 3,121 1,479 OREGON PENNSYLVANIA 2,463 13,702 79,532 85,695 97,585 94,897 100,661 99,105 92,128 N/A 63,713 53,967 PUERTO RICO 0 0 2,519 5,523 4,308 3,886 3,138 3,455 4,116 3,640 N/A 3,870 1,783 RICHODE ISLAND 79 584 1,023 960 1,483 2,005 2,808 2,728 2,100 N/A 1,766 1,565 SOUTH CAROLINA 1,764 1,535 2,265 1,887 2,113 2,053 1,495 1,158 N/A 2,270 2,052 SOUTH DAKOTA 1,774 1,875 3,287 VERMONT 1,774 1,875 3,287 VERMONT 1,775 1,762 1,760													
NEW JERSEY 1,251 452 524 580 696 565 567 342 237 N/A 1,042 474 NEW MEXICO 1,534 2,461 3,173 4,178 5,848 9,963 12,600 12,277 9,171 N/A 7,894 7,588 NEW YORK 274 44,221 188,182 241,477 290,856 238,856 290,922 327,123 346,089 N/A 199,181 53,961 NORTH CAROLINA 16,889 4,661 2,100 2,348 2,175 1,762 1,207 841 569 N/A 2,408 3,237 NORTH DAKOTA 207 499 313 373 337 389 355 355 220 N/A 1,446 1,026 NORTHERN MARIANA ISLANDS 0 0 0 0 0 0 0 0 0 0 0 0 N/A 1,475 3,891 NORTHERN MARIANA ISLANDS 0 0 0 0 0 0 0 0 0 0 N/A 1,475 3,891 NORTHERN MARIANA ISLANDS 0 0 0 0 0 0 0 0 0 0 N/A 1,475 3,891 NORTHERN MARIANA ISLANDS 0 0 0 0 0 0 0 0 0 0 N/A 1,475 3,891 NORTHERN MARIANA ISLANDS 0 0 0 0 0 0 0 0 0 0 N/A 1,475 3,891 NORTHERN MARIANA ISLANDS 0 0 0 0 0 0 0 0 0 N/A 1,475 3,891 NORTHERN MARIANA ISLANDS 0 0 0 0 0 0 0 0 0 N/A 1,475 3,891 NORTHERN MARIANA ISLANDS 0 0 0 0 0 0 0 0 0 0 N/A 1,475 3,891 NORTHERN MARIANA ISLANDS 0 0 0 0 0 0 0 0 0 N/A 1,475 3,891 NORTHERN MARIANA ISLANDS 0 0 0 0 0 0 0 0 0 N/A 1,476 3,891 NORTHERN MARIANA ISLANDS 0 0 0 0 0 0 0 0 0 0 N/A 1,476 3,891 NORTHERN MARIANA ISLANDS 0 0 0 0 0 0 0 0 0 0 0 N/A 1,460 N/A 3,121 NORTHERN MARIANA ISLANDS 0 0 0 2,519 5,523 4,308 3,886 3,138 3,455 4,116 3,640 N/A 3,870 N/A 1,783 N/A 1,981 N/A 1													,
NEW MEXICO  1,534  2,461  3,173  4,178  5,848  9,963  12,600  12,277  9,171  N/A  7,894  7,588  NEW YORK  274  44,221  188,182  241,477  290,856  238,856  290,922  327,123  346,089  N/A  199,181  53,961  NORTH DAKOTA  NORTH DAKOTA  NORTH DAKOTA  NORTH MARIANA ISLANDS  0  0  0  0  0  0  0  0  0  0  0  0  0					,	,			,	,			,
NEW YORK													
NORTH CAROLINA  16,889													
NORTH DAKOTA NORTHERN MARIANA ISLANDS 0 0 0 0 0 0 0 0 0 0 0 0 0 0 0 0 0 0 0				_	,		_						
NORTHERN MARIANA ISLANDS O		,	,		,	,	,				- 1	,	
OHIO         10,857 OKLAHOMA         11,838 0         11,157 728         18,239 1,582         37,191 1,271         46,028 1,271         40,071 1,881         29,338 1,087         23,196 1,040         N/A 1,260         N/A 3,121         19,058 1,472         29,698 1,472           OREGON         2,427 1,352         3,664 3,667         3,657 4,588         4,588 6,335         7,144 7,144         8,043 8,043         7,862 7,862         N/A 7,862         N/A 7,862         N/A 8,071 8,762         5,901 8,017         4,863 8,037         1,040 1,0651         99,105 91,065         92,128 91,069         N/A 8,713         53,967 53,870         1,783 1,783         1,783 8,695         94,897 100,651         99,105 91,065         92,128 9,128         N/A 9,128         N/A 8,713         53,967 1,783         1,783 8,695         94,897 100,651         99,105 91,065         92,128 9,100         N/A 9,128         N/A 9,128         N/A 9,178         1,783 8,695 9,4897         100,651 99,105         99,105 9,128         92,128 8,040         N/A 9,118         3,640 9,106         N/A 9,100         N/A 9,100         N/A 9,106         1,783 9,178         1,783 9,188         3,485 9,418         4,116 9,106         3,640 9,106         N/A 9,106         1,766 9,156         1,766 9,156         1,766 9,210         1,766 9,210         1,769 9,210         1,769 9,210         1,769 9,210         1												,	
OKLAHOMA         0         0         728         1,582         1,271         1,281         1,087         1,040         1,260         N/A         3,121         1,479           OREGON         2,427         1,352         3,664         3,657         4,588         6,335         7,144         8,043         7,862         N/A         5,901         4,863           PENNSYLVANIA         2,463         13,702         79,532         85,695         97,585         94,897         100,651         99,105         92,128         N/A         63,713         53,967           PUERTO RICO         0         2,519         5,523         4,308         3,886         3,138         3,455         4,116         3,640         N/A         3,870         1,783           RHODE ISLAND         79         584         1,023         960         1,483         2,002         2,808         2,728         2,100         N/A         1,766         1,565           SOUTH CAROLINA         4,954         3,037         1,535         2,265         1,897         2,113         2,053         1,495         1,158         N/A         2,270         2,052           SOUTH DAKOTA         173         1,038         542         443		-	-	_	-	_	_	-	-		- 1		
OREGON         2,427         1,352         3,664         3,657         4,588         6,335         7,144         8,043         7,862         N/A         5,901         4,863           PENNSYLVANIA         2,463         13,702         79,532         85,695         97,585         94,897         100,651         99,105         92,128         N/A         63,713         53,967           PUERTO RICO         0         2,519         5,523         4,308         3,886         3,138         3,455         4,116         3,640         N/A         3,870         1,783           RHODE ISLAND         79         584         1,023         960         1,483         2,002         2,808         2,728         2,100         N/A         1,766         1,565           SOUTH CAROLINA         4,954         3,037         1,535         2,265         1,897         2,113         2,053         1,495         1,158         N/A         2,270         2,052           SOUTH DAKOTA         173         1,038         542         443         439         362         451         369         221         N/A         2,330         1,698           TENNESSEE         122         6,613         3,278         5,418			,										
PENNSYLVANIA PUERTO RICO Description PENNSYLVANIA PUERTO RICO Description PURIO RICO Description PUERTO RICO Description PUERTO RICO Description PURIO RICO De		·	·		,	,			,			,	
PUERTO RICO  0 2,519 5,523 4,308 3,886 3,138 3,455 4,116 3,640 N/A 3,870 1,783 RHODE ISLAND  79 584 1,023 960 1,483 2,002 2,808 2,728 2,100 N/A 1,766 1,565 SOUTH CAROLINA  4,954 3,037 1,535 2,265 1,897 2,113 2,053 1,495 1,158 N/A 2,270 2,052 SOUTH DAKOTA  TENNESSEE  122 6,613 3,278 5,418 4,126 5,203 5,004 3,561 3,684 N/A 4,190 6,064 TEXAS  17,124 15,553 22,587 30,915 41,381 44,184 66,010 72,210 75,708 N/A 121,794 121,765 UTAH  1,812 1,043 387 1,781 6,286 4,843 3,758 3,525 5,584 N/A 2,880 2,061 VERMONT  0 0 1,349 2,073 2,104 2,217 2,485 2,074 1,396 N/A 1,366 1,500 VIRGINIS LANDS  0 0 0 0 0 0 0 0 38 111 35 13 N/A 199 106 VIRGINIA  5,507 5,957 9,598 14,642 14,523 15,701 15,797 15,847 14,428 N/A 10,261 7,698 WASHINGTON  WASHINGTON  414 0 3,787 30,134 34,413 37,419 43,429 41,462 45,284 N/A 27,780 27,456 WISCONSIN  0 17,555 36,444 40,515 40,942 37,380 34,903 28,209 21,937 N/A 25,933 27,187 WYOMING  0 500 169 95 94 109 82 56 17 N/A 21 50		,	,		,	,			- ,		- 1	,	,
RHODE ISLAND 79 584 1,023 960 1,483 2,002 2,808 2,728 2,100 N/A 1,766 1,565 SOUTH CAROLINA 4,954 3,037 1,535 2,265 1,897 2,113 2,053 1,495 1,158 N/A 2,270 2,052 SOUTH DAKOTA 173 1,038 542 443 439 362 451 369 221 N/A 2,330 1,698 TENNESSEE 122 6,613 3,278 5,418 4,126 5,203 5,004 3,561 3,684 N/A 4,190 6,064 TEXAS 17,124 15,553 22,587 30,915 41,381 44,184 66,010 72,210 75,708 N/A 121,794 121,765 UTAH 1,812 1,043 387 1,781 6,286 4,843 3,758 3,525 5,584 N/A 2,880 2,061 VERMONT 0 0 0 1,349 2,073 2,104 2,217 2,485 2,074 1,396 N/A 1,366 1,500 VIRGIN ISLANDS 0 0 0 0 0 0 0 0 0 0 0 0 0 0 0 0 0 0 0	_	,	,		,	,	,	,	,	,			
SOUTH CAROLINA         4,954         3,037         1,535         2,265         1,897         2,113         2,053         1,495         1,158         N/A         2,270         2,052           SOUTH DAKOTA         173         1,038         542         443         439         362         451         369         221         N/A         2,330         1,698           TENNESSEE         122         6,613         3,278         5,418         4,126         5,203         5,004         3,561         3,684         N/A         4,190         6,064           TEXAS         17,124         15,553         22,587         30,915         41,381         44,184         66,010         72,210         75,708         N/A         121,794         121,765           UTAH         1,812         1,043         387         1,781         6,286         4,843         3,758         3,525         5,584         N/A         121,794         121,765           VERMONT         0         0         1,349         2,073         2,104         2,217         2,485         2,074         1,396         N/A         13,666         1,500           VIRGINISLANDS         0         0         0         0         0		-	,			,	,		,		- 1	,	
SOUTH DAKOTA         173         1,038         542         443         439         362         451         369         221         N/A         2,330         1,698           TENNESSEE         122         6,613         3,278         5,418         4,126         5,203         5,004         3,561         3,684         N/A         4,190         6,064           TEXAS         17,124         15,553         22,587         30,915         41,381         44,184         66,010         72,210         75,708         N/A         121,794         121,765           UTAH         1,812         1,043         387         1,781         6,286         4,843         3,758         3,525         5,584         N/A         2,880         2,061           VERMONT         0         0         1,349         2,073         2,104         2,217         2,485         2,074         1,396         N/A         1,360         1,500           VIRGIN ISLANDS         0         0         0         0         0         38         111         35         13         N/A         199         106           VIRGINIA         5,507         5,957         9,598         14,642         14,523         15,701		-				,	,		,	,	- 1	,	,
TENNESSEE 122 6,613 3,278 5,418 4,126 5,203 5,004 3,561 3,684 N/A 4,190 6,064 TEXAS 17,124 15,553 22,587 30,915 41,381 44,184 66,010 72,210 75,708 N/A 121,794 121,765 UTAH 1,812 1,043 387 1,781 6,286 4,843 3,758 3,525 5,584 N/A 2,880 2,061 VERMONT 0 0 1,349 2,073 2,104 2,217 2,485 2,074 1,396 N/A 1,366 1,500 VIRGIN ISLANDS 0 0 0 0 0 0 38 111 35 13 N/A 199 106 VIRGINIA 5,507 5,957 9,598 14,642 14,523 15,701 15,797 15,847 14,428 N/A 10,261 7,698 WASHINGTON 414 0 3,787 30,134 34,413 37,419 43,429 41,462 45,284 N/A 27,780 27,456 WEST VIRGINIA 4,741 481 327 363 322 586 577 657 997 N/A 488 865 WISCONSIN 0 17,555 36,444 40,515 40,942 37,380 34,903 28,209 21,937 N/A 25,933 27,187 WYOMING 0 500 169 95 94 109 82 56 17 N/A 21 50		,	,	_		_							
TEXAS 17,124 15,553 22,587 30,915 41,381 44,184 66,010 72,210 75,708 N/A 121,794 121,765 UTAH 1,812 1,043 387 1,781 6,286 4,843 3,758 3,525 5,584 N/A 2,880 2,061 VERMONT 0 0 0 1,349 2,073 2,104 2,217 2,485 2,074 1,396 N/A 1,366 1,500 VIRGIN ISLANDS 0 0 0 0 0 0 38 111 35 13 N/A 199 106 VIRGINIA 5,507 5,957 9,598 14,642 14,523 15,701 15,797 15,847 14,428 N/A 10,261 7,698 WASHINGTON 414 0 3,787 30,134 34,413 37,419 43,429 41,462 45,284 N/A 27,780 27,780 WEST VIRGINIA 4,741 481 327 363 322 586 577 657 997 N/A 488 865 WISCONSIN 0 17,555 36,444 40,515 40,942 37,380 34,903 28,209 21,937 N/A 25,933 27,187 WYOMING 0 500 169 95 94 109 82 56 17 N/A 21 50		-	,	-	_			-					,
UTAH         1,812         1,043         387         1,781         6,286         4,843         3,758         3,525         5,584         N/A         2,880         2,061           VERMONT         0         0         1,349         2,073         2,104         2,217         2,485         2,074         1,396         N/A         1,366         1,500           VIRGIN ISLANDS         0         0         0         0         0         38         111         35         13         N/A         199         106           VIRGINIA         5,507         5,957         9,598         14,642         14,523         15,701         15,797         15,847         14,428         N/A         10,261         7,698           WASHINGTON         414         0         3,787         30,134         34,413         37,419         43,429         41,462         45,284         N/A         27,780         27,456           WEST VIRGINIA         4,741         481         327         363         322         586         577         657         997         N/A         488         865           WISCONSIN         0         17,555         36,444         40,515         40,942         37,380	TEXAS	17.124	15.553		,	41.381	,	66.010	,	75.708	N/A	,	,
VERMONT         0         0         1,349         2,073         2,104         2,217         2,485         2,074         1,396         N/A         1,366         1,500           VIRGIN ISLANDS         0         0         0         0         0         38         111         35         13         N/A         199         106           VIRGINIA         5,507         5,957         9,598         14,642         14,523         15,701         15,797         15,847         14,428         N/A         10,261         7,698           WASHINGTON         414         0         3,787         30,134         34,413         37,419         43,429         41,462         45,284         N/A         27,780         27,456           WEST VIRGINIA         4,741         481         327         363         322         586         577         657         997         N/A         488         865           WISCONSIN         0         17,555         36,444         40,515         40,942         37,380         34,903         28,209         21,937         N/A         25,933         27,187           WYOMING         0         500         169         95         94         109         <	UTAH	,	,		,	,	,	,	,		- 1	,	,
VIRGIN ISLANDS         0         38         111         35         13         N/A         199         106           VIRGINIA         5,507         5,957         9,598         14,642         14,523         15,701         15,797         15,847         14,428         N/A         10,261         7,698           WASHINGTON         414         0         3,787         30,134         34,413         37,419         43,429         41,462         45,284         N/A         27,780         27,456           WEST VIRGINIA         4,741         481         327         363         322         586         577         657         997         N/A         488         865           WISCONSIN         0         17,555         36,444         40,515         40,942         37,380         34,903         28,209         21,937         N/A         25,933         27,187           WYOMING         0         500         169         95         94         109 </td <td>-</td> <td>,</td> <td>,</td> <td></td> <td>,</td> <td>,</td> <td>,</td> <td>,</td> <td>,</td> <td>,</td> <td>- 1</td> <td></td> <td>1,500</td>	-	,	,		,	,	,	,	,	,	- 1		1,500
VIRGINIA         5,507         5,957         9,598         14,642         14,523         15,701         15,797         15,847         14,428         N/A         10,261         7,698           WASHINGTON         414         0         3,787         30,134         34,413         37,419         43,429         41,462         45,284         N/A         27,780         27,456           WEST VIRGINIA         4,741         481         327         363         322         586         577         657         997         N/A         488         865           WISCONSIN         0         17,555         36,444         40,515         40,942         37,380         34,903         28,209         21,937         N/A         25,933         27,187           WYOMING         0         500         169         95         94         109         82         56         17         N/A         21         50	VIRGIN ISLANDS			_	,				,				106
WASHINGTON         414         0         3,787         30,134         34,413         37,419         43,429         41,462         45,284         N/A         27,780         27,456           WEST VIRGINIA         4,741         481         327         363         322         586         577         657         997         N/A         488         865           WISCONSIN         0         17,555         36,444         40,515         40,942         37,380         34,903         28,209         21,937         N/A         25,933         27,187           WYOMING         0         500         169         95         94         109         82         56         17         N/A         21         50	VIRGINIA	5,507		9,598	14,642	14,523							7,698
WEST VIRGINIA         4,741         481         327         363         322         586         577         657         997         N/A         488         865           WISCONSIN         0         17,555         36,444         40,515         40,942         37,380         34,903         28,209         21,937         N/A         25,933         27,187           WYOMING         0         500         169         95         94         109         82         56         17         N/A         21         50	WASHINGTON	-,	-,	-,	, -	,	-, -	-, -	- , -	, -	· ·		27,456
WISCONSIN         0         17,555         36,444         40,515         40,942         37,380         34,903         28,209         21,937         N/A         25,933         27,187           WYOMING         0         500         169         95         94         109         82         56         17         N/A         21         50	WEST VIRGINIA		-	-, -	, -	- , -	- ,		, -	,			865
WYOMING 0 500 169 95 94 109 82 56 17 N/A 21 50	WISCONSIN	,	17,555							21,937			27,187
	WYOMING	0	,		,	,	,	,	,	,		,	50
NATIONAL TOTALS 105,758 206,504 513,335 639,645 743,285 737,362 837,964 823,679 808,354 N/A 2.195.611 1.832.812													
	NATIONAL TOTALS	105,758	206,504	513,335	639,645	743,285	737,362	837,964	823,679	808,354	N/A	2,195,611	1,832,812

<sup>\*</sup> Subscriber data was not actually collected in 1997.

<sup>\*\*</sup> Subscribers are reported for January through December 1999 for companies requesting reimbursement. Only 95% of all eligible companies have reported at this time.

TABLE 2.9 LINK UP ASSISTANCE ANNUAL PAYMENTS BY STATE OR JURISDICTION

STATE OR JURISDICTION	1988	1989	1990	1991	1992	1993	1994	1995	1996	1997	1998	1999	CUMULATIV TOTA
ALABAMA	87,561	36,757	41,125	47,246	30,322	16,881	7,021	5,467	6,661	9,738	37,868	28,862	355,509
ALASKA	0	0	0	0	0	0	8,541	16,530	14,673	10,485	18,647	24,134	93,01
AMERICAN SAMOA	N/.	N/A	N/A	N/A	N/A	N/A	N/A	N/A	N/A	N/A	3,660	20,820	24,48
ARIZONA	2,145	2,815	9,260	4,792	2,054	6,000	8,533	23,340	22,359	23,234	12,473	104,539	221,54
ARKANSAS	149,962	92,263	102,651	128,727	152,380	304,253	337,111	164,617	232,383	221,128	142,354	101,090	2,128,91
CALIFORNIA	0	0	0	0	0	0	0	0	0	0	28,645,433	24,062,256	52,707,68
COLORADO	Ō	0	15,586	47,146	43,867	34,417	15,065	10,498	38,773	48,230	44,545	22,506	320,63
CONNECTICUT	56,098	51,674	66,848	125,749	169,970	205,974	386,459	414,224	313,522	256,225	201,089	149,399	2,397,23
DELAWARE	00,000	0.,0.1	0.0,0.0	0	0	0	000,100	126	7.308	8.268	2.376	1,116	19.19
DIST, OF COLUMBIA	15.262	8.955	7.909	7.848	17.611	27.500	22.288	27.760	27.102	27.399	N/A	430	190.06
FLORIDA	29.714	85.917	76,242	82,224	113,225	69,296	73,744	88,707	100.275	87.753	196.450	188,296	1,191,84
GEORGIA	0	0	0	277,968	604,321	461,379	449,418	444,097	330,076	146,239	204,709	167,716	3,085,92
GUAM	0	0	0	0	004,021	0	0	0	0.00,070	0	3,521	12,304	15,82
HAWAII	0	1.968	13.660	14,969	19.168	24.428	33,051	46.507	37.856	34.115	145,251	229,187	600,16
IDAHO	0	839	4.136	5.860	6.407	7.418	10.578	8.985	9.861	18.754	11.539	16.003	100.38
ILLINOIS	0	106.872	628.664	320,216	0,407	555.206	617.419	477,288	282.633	232.685	318.391	332.878	3,872,25
INDIANA	169	36,987			119,317		117,045		40,189			127,536	3,672,25 886,89
			35,646	63,398		112,484		71,478		58,703	103,940		
IOWA	36,369	107,881	115,069	99,478	92,333	81,214	74,162	56,111	40,437	18,771	29,421	21,526	772,77
KANSAS	16,881	11,367	14,320	10,914	11,530	10,673	9,573	8,141	8,429	35,655	26,737	28,662	192,88
KENTUCKY	157,286	168,846	174,698	191,793	245,518	233,258	262,990	263,666	274,776	175,728	143,852	177,708	2,470,11
LOUISIANA	7,318	490,741	838,721	551,215	386,163	210,409	147,015	76,603	38,121	15,288	74,074	26,208	2,861,87
MAINE	4,549	160,899	222,351	271,175	120,532	321,595	430,941	327,363	461,108	522,810	477,470	574,671	3,895,46
MARYLAND	5,304	5,840	118,647	85,142	81,999	71,223	52,782	63,008	50,178	46,278	30,336	21,760	632,49
MASSACHUSETTS	0	0	140,028	76,355	86,415	322,410	366,427	344,862	217,417	131,948	108,720	186,067	1,980,64
MICHIGAN	0	172,430	501,015	761,801	840,265	786,106	720,903	472,243	224,317	477,688	384,073	405,932	5,746,77
MINNESOTA	1,873	11,131	11,455	12,644	12,660	38,742	35,475	8,435	7,622	14,189	15,793	6,078	176,09
MISSISSIPPI	21,273	39,512	29,533	26,277	17,743	45,472	81,156	94,989	67,873	31,033	38,302	24,647	517,81
MISSOURI	32,561	42,064	19,760	14,615	17,047	27,775	23,702	12,190	10,308	9,880	83,766	18,640	312,30
MONTANA	19,715	35,833	35,615	25,154	25,074	26,475	19,726	13,413	24,502	24,304	22,356	20,819	292,98
NEBRASKA	3,453	6,996	7,964	11,267	15,382	11,950	9,001	6,892	5,253	4,391	8,584	18,270	109,40
NEVADA	0	390	3,004	9,338	10,999	15,107	11,838	11,691	13,445	8,605	1,902	55,557	141,87
NEW HAMPSHIRE	40	7,107	8,510	21,420	36,328	44,199	42,146	32,147	30,530	31,583	26,155	26,750	306,91
NEW JERSEY	25,923	9,232	10,755	12,054	14,502	11,745	11,814	8,106	4,995	3,844	22,502	10,043	145,51
NEW MEXICO	38.458	61.605	79.198	107.467	152.371	304.961	262.693	131,859	137.238	128,193	116.668	114,301	1.635.01
NEW YORK	3.386	1,026,301	4.483.514	5,962,604	6,611,528	7,243,113	8,120,361	8,972,155	9.586,748	5.604.194	5,480,654	1,470,599	64,565,15
NORTH CAROLINA	209,615	66,490	31,302	33,805	32,761	24,042	19,718	13,958	9,510	8,720	38,545	51,344	539,81
NORTH DAKOTA	2,672	7,493	5,082	6,182	5,713	6,682	5,534	5,636	3,491	17,922	23,026	16,357	105,79
NORTHERN MARIANA ISLANDS	-,	0	0	0	0	0	0	0	0	0	5,887	11,435	17,32
OHIO	197,143	226,194	204.433	311.997	650.806	775,582	690,334	515,674	394.796	374.183	322.012	393,276	5,056,43
OKLAHOMA	0	0	15,826	35,077	27,986	28,251	23,936	20,142	22.082	33,908	47,878	30,271	285,35
OREGON	33,279	10,643	23,262	22,801	31,834	46,035	54,485	57,728	53,338	51,816	46,222	39,955	471,39
PENNSYLVANIA	48,705	273,123	1,592,565	1,743,115	1,976,702	1,904,903	2,022,887	1,969,372	1,850,064	1,735,564	1,257,631	1,039,848	17,414,47
PUERTO RICO	0,700	44,084	91,784	72,561	65,986	54,826	57,950	69,244	76,381	83,138	68,116	31,208	715,27
RHODE ISLAND	1,187	8,498	14,527	13,634	21,059	28,427	38,416	45,309	35,531	25,226	29,878	26,478	288,17
SOUTH CAROLINA	100.652	62,420	38.303	34,894	36.759	40.434	38,405	30.035	21.851	19.639	42.591	39.047	505,03
SOUTH CAROLINA SOUTH DAKOTA	3,029	18,167	9,368	7,755	7,685	6,349	5,641	4,614	2,765	2,257	29,490	22,401	119,52
TENNESSEE	2,539	137,758	73,824	62,690	69,673	86,711	85,071	89,617	60,589	22,082	78,322	107,929	876,80
TEXAS	496,217	424,313	636,839	591,565	811,837	825,340	1,258,838	1,371,343	1,632,153	1,517,075	2,244,255	2,322,352	14,132,12
UTAH	32,164	18,515	6,870	31,614	111,578	85,963	35,478	32,798	74,404	53,213	36,078	25,779	544,45
VERMONT VIDCINI ISLANDS	0	0	22,132	34,041	34,358	36,314	40,478	34,039	24,863	19,126	24,174	26,545	296,07
VIRGIN ISLANDS	0	0	0	0	0	1,012	2,584	1,001	317	1,392	2,005	1,004	9,31
VIRGINIA	85,198	122,944	173,149	267,462	289,381	323,486	248,128	292,190	269,695	267,013	183,002	140,954	2,662,60
WASHINGTON	7,465	1,179	59,277	467,920	532,652	561,632	668,199	693,528	676,482	623,757	417,353	424,654	5,134,09
WEST VIRGINIA	55,983	8,050	7,002	7,878	7,366	11,983	16,145	15,119	14,508	16,102	8,966	12,814	181,91
WISCONSIN	0	256,423	526,066	581,758	569,079	537,514	490,668	426,278	356,626	370,939	378,836	450,177	4,944,36
WYOMING	0	10,098	3,510	1,865	1,934	2,180	1,449	938	342	400	338	893	23,94
INDUSTRY TOTAL	1.991.148 <sup>1</sup>	4,479,614 <sup>2</sup>	11.351.005 <sup>2</sup>	13.705.470 <sup>2</sup>	15.342.180 <sup>2</sup>	17.019.329 <sup>2</sup>	18.573.322 <sup>2</sup>	18.392.061 <sup>2</sup>	18.246.756 <sup>2</sup>	13.710.810 <sup>2</sup>	42.468.216 <sup>3</sup>	34.012.031 <sup>3</sup>	209,291,942

Amounts are based on local exchange carrier's actuals.
 Payments are final and are not subject to further adjustment.
 Dollars reported are for companies requesting reimbursement. Approximately 99% have reported at this time. Data includes true-ups through 4/2000.

TABLE 2.10 LINKUP PAYMENTS BY STUDY AREA

STUDY AREA	NAME	1988	1989	1990	1991	1992	1993	1994	1995	1996	1997	1998	1999	CUMULATIVE TOTAL
	ALABAMA													
250281	CONTEL AL DBA GTE AL	366	84	44	387	485	1,716	416	521	1,004	2,588	2,752	2,575	12,938
250285	CASTLEBERRY TEL CO	0	0	0	0	0	0	0	0	0	0	120	190	310
250290 250293	FARMERS TEL COOP - AL GTE SOUTH - AL	78 5,014	10 2.870	20 1,982	10 4,220	29 5,499	0 6,432	0 2,299	0 1,138	0 2.026	0 3,044	0 3,418	0 3,833	147 41,775
250298	GULF TEL CO	0,014	2,870	1,962	4,220	0,499	0,432	2,299	1,136	30	3,044	180	40	270
250299	HAYNEVILLE TEL CO	Ö	0	Ö	Ö	Ō	Ö	0	0	0	0	174	194	368
250300	HOPPER TEL CO INC	0	51	17	42	24	0	0	0	305	0	544	646	1,629
250301 250302	FRONTIER-LAMAR CNTY ALLTEL ALABAMA	0 253	0 24	0	0 48	0 24	0 58	0	0 23	0 17	0	0 156	30 254	30 857
250302	MILLRY TEL CO	253	22	216	188	104	104	63	189	272	249	206	121	1,756
250305	MON-CRE TEL COOP INC	0	23	0	0	0	0	0	0	0	0	0	182	205
250306	FRONTIER COMMAL	135	223	0	48	48	0	0	0	0	0	30	89	573
250308 250311	NEW HOPE TEL COOP - AL OAKMAN TEL CO (TDS)	0 56	30 36	0	30 43	0 18	250 0	11 0	0 54	0	30 0	0	0	351 207
250311	OTELCO TEL (formerly ONEONTA TEL CO)	14	0	21	0	0	0	0	0	0	910	0	0	945
250314	PEOPLES TEL CO	35	36	72	0	0	0	0	0	0	0	0	0	143
250315	PINE BELT TEL CO	182	26	130	416	520	182	109	6	0	18	0	0	1,589
250316 250318	RAGLAND TEL CO FRONTIER COMM-SOUTH	0	5 192	0 0	0 518	0 96	0 12	0 180	0 75	0 11	0 75	0	0	5 1,159
250310	UNION SPRINGS TEL CO	84	119	96	35	0	0	0	0	0	0	0	0	334
255181	SO CENTRAL BELL-AL	81,228	32,960	38,497	41,100	23,475	8,040	3,919	3,450	2,970	2,824	30,288	20,708	289,459
	ALABAMA TOTALS	87,561	36,757	41,125	47,246	30,322	16,881	7,021	5,467	6,661	9,738	37,868	28,862	355,509
	ALASKA													
613000	ACS, INC. d/b/a ANCHORAGE TEL UTIL	0	0	0	0	0	0	8,541	16,530	14,673	10,485	8,852	1,453	60,534
613003	BRISTOL BAY TEL COOP	0	0	0	0	0	0	0	0	0	0	18	35	53
613004	BUSH-TELL INC	0	0	0	0	0	0	0	0	0	0	0	19	19
613006 613007	COPPER VALLEY TEL COOP CORDOVA TELEPHONE	0	0	0	0	0	0	0	0	0	0	326 8	571 0	897 8
613008	PTI COMM OF ALASKA	ő	ő	ő	ő	ŏ	ő	ő	ő	ő	ő	630	750	1,380
613009	GTE ALASKA	0	0	0	0	0	0	0	0	0	0	645	2,105	2,750
613010	TEL UTIL. OF NORTHLAND (GLACIER STATE)	0	0	0	0	0	0	0	0	0	0	390	660	1,050
613012 613013	TEL UTIL OF AK (JUNEAU & DOUGLAS TEL CO) KETCHIKAN PUBLIC UT	0	0	0	0	0	0	0	0	0	0	30 140	30 1,060	60 1,200
613015	MATANUSKA TEL ASSOC	ő	ŏ	ő	ő	ŏ	ő	ő	ő	ŏ	ő	4,364	4,178	8,542
613017	ALASKA TEL CO	0	0	0	0	0	0	0	0	0	0	66	30	96
613018 613020	NUSHAGAK TEL COOP TEL UTIL OF NORTHLAND (SITKA TEL CO)	0	0	0	0	0	0	0	0	0	0	154 90	42 30	196 120
613023	UNITED UTILITIES INC	0	0	0	0	0	0	0	0	0	0	2,820	13,020	15,840
613025	YUKON TEL CO INC	0	0	0	0	0	0	0	0	0	0	114	151	265
	ALASKA TOTALS	0	0	0	0	0	0	8,541	16,530	14,673	10,485	18,647	24,134	93,010
673900	AMERICAN SAMOA AMERICAN SAMOA TELECOM AUTHORITY	0	0	0	0	0	0	0	0	0	0	3,660	20,820	24,480
0.0000		-									-			
	AMERICAN SAMOA TOTALS	0	0	0	0	0	0	0	0	0	0	3,660	20,820	24,480
452171	ARIZONA ARIZONA TELEPHONE CO	18	0	0	0	0	0	0	0	0	0	0	0	18
452172	CITIZENS UTILITIES RURAL COMPANY INC	0	ő	ő	ő	ő	ő	ő	Ö	ő	5	ő	ő	5
452174	SOUTHWESTERN TEL CO	0	0	0	0	0	0	0	0	0	0	60	129	189
452176	VALLEY TEL COOP - AZ	0	0	0	0	0	0	0	0	0	0	191	257	448
452176 452302	COPPER VALLEY TEL CONTEL CALIF - AZ	0	0	0	0	0	0	0	0	0	0	769 210	1,218 6,150	1,987 6,360
454426	CITIZENS-ARIZONA	Ö	ő	Ö	Ō	ő	Ö	Ö	15,598	12,969	14,139	360	1,470	44,536
454449	NAVAJO COMM CO - AZ	0	0	0	0	0	0	0	0	0	0	0	360	360
455101	US WEST - AZ	2,127	2,815	9,260	4,792	2,054	6,000	8,533	7,742	9,390	9,090	10,883	94,955	167,641
	ARIZONA TOTALS	2,145	2,815	9,260	4,792	2,054	6,000	8,533	23,340	22,359	23,234	12,473	104,539	221,544
404004	ARKANSAS	4.005	4.075	4.000	4.000	000	770	4.000	4.400	4.700	4 447		4.050	40.040
401691 401692	ALLTEL ARKANSAS INC ARKANSAS TEL CO INC	4,035 430	1,875 110	1,968 0	1,206 332	886 34	778 58	1,006 0	1,196 0	1,733 0	1,447 0	557 24	1,656 0	18,343 988
401692	CENTRAL ARKANSAS TEL	0	32	0	0	0	0	0	0	0	0	18	0	50
401698	CLEVELAND COUNTY TEL	307	157	Ö	60	Ō	30	150	225	60	90	75	0	1,154
401699	DECATUR TEL CO INC	9	0	0	30	0	56	9	0	0	0	0	0	104
401702 401704	SOUTH ARKANSAS TEL LAVACA TEL CO-AR	104 0	40 18	16 0	0	0	0 6	0	0	0	0	0	0	160 24
401704	CENTURY-ARKANSAS	2,538	944	1,300	893	597	813	732	405	420	253	698	1,266	24 10,859

TABLE 2.10 LINKUP PAYMENTS BY STUDY AREA

STUDY ARE	A NAMF	1988	1989	1990	1991	1992	1993	1994	1995	1996	1997	1998	1999	CUMULATIVE TOTAL
401709	MADISON COUNTY TEL	90	10	0	29	58	6	0	0	0	0	0	30	223
401710	MAGAZINE TEL CO	168	0	21	0	0	0	0	0	0	0	0	0	189
401711	CENTURY-MOUNTAIN HOME	1,219	767	706	456	341	309	243	308	96	115	373	961	5,894
401713 401718	NORTH ARKANSAS TEL	386	396 18	109 0	159 0	91 0	48 0	181 0	13 0	0	13 0	0	0	1,396 119
401718	PRAIRIE GROVE TEL CO CENTURY-REDFIELD	101 113	64	16	81	16	0	49	16	0	0	32	64	451
401722	E. RITTER TEL CO	330	203	126	0	12	55	48	77	68	76	131	12	1,138
401724	SW ARKANSAS TEL COOP	118	72	0	332	986	0	0	0	0	0	0	0	1,508
401726	TRI-COUNTY TEL CO-AR	898	324	135	260	311	7	51	129	0	30	30	42	2,217
401727 401729	CENTURY TEL-SOUTH AR WALNUT HILL TEL CO	0 1.560	0 32	0 270	59 0	66 0	22 0	44	0	0	0	0	0	191 1.862
401730	CONTEL AR DBA GTE AR	5,900	934	515	1,001	4,395	36,588	44,863	2,351	1,767	9,951	8,029	1,318	117,612
401733	YELCOT TEL CO INC	414	31	47	46	99	59	51	50	24	23	37	23	904
401790	CONTEL KS DBA GTE AR	4,393	1,047	241	238	751	5,817	7,063	822	880	2,216	2,379	723	26,570
402080 405211	GTE SOUTHWEST - AR SOUTHWESTERN BELL-AR	16,370 110,479	11,645 73,544	4,681 92,500	2,349 121,196	11,377 132,360	103,420 156,181	136,168 146,453	7,150 151,875	4,419 222,916	5,456 201,458	5,331 124,640	3,029 91,966	311,395 1,625,568
	ARKANSAS TOTALS	149,962	92,263	102,651	128,727	152,380	304,253	337,111	164,617	232,383	221,128	142,354	101,090	2,128,919
5 4000 :	CALIFORNIA		•			•		•	•		_	4.4.5	4.0==	
542301 542302	CALAVERAS TEL CO CONTEL OF CALIF	0	0	0	0 0	0	0	0	0	0	0	1,143 871,040	1,373 671,019	2,516 1,542,059
542302 542311	CAL-ORE TEL CO (CALIF-OREGON TEL CO)	0	0	0	0	0	0	0	0	0	0	7,960	7,549	1,542,059
542313	DUCOR TELEPHONE	0	0	0	0	0	0	ő	0	0	0	2,398	2,197	4,595
542315	EVANS TEL CO	0	0	0	0	0	0	0	0	0	0	25,110	22,320	47,430
542318 542319	FORESTHILL TEL CO INC GTE CALIFORNIA - CA	0	0	0	0	0	0	0	0	0	0	107 7,587,791	0 5,702,886	107 13,290,677
542319	HAPPY VALLEY TEL CO	0	0	0	0	0	0	0	0	0	0	3,455	1,750	5,290,677
542322	HORNITOS TEL CO	Ö	ŏ	Ö	Ö	ŏ	Ö	ő	ő	Ö	Ö	201	125	326
542323	WINTERHAVEN TEL CO	0	0	0	0	0	0	0	0	0	0	3,416	3,140	6,556
542324	KERMAN TELEPHONE CO	0	0	0	0	0	0	0	0	0	0	15,805	13,887	29,692
542332 542334	THE PONDEROSA TEL CO ROSEVILLE TEL CO	0	0	0	0	0	0	0	0	0	0	7,044 116,185	6,775 103,280	13,819 219,465
542338	SIERRA TELEPHONE CO	Ö	ő	0	ő	ő	ő	ő	Ö	ő	0	41,710	40,938	82,648
542339	THE SISKIYOU TEL CO	0	0	0	0	0	0	0	0	0	0	3,548	4,049	7,597
542343 542344	VOLCANO TEL CO WEST COAST TEL OF CA	0	0	0	0	0	0	0	0	0	0	10,811 6,782	54,414 9,238	65,225 16,020
542344	PINNACLES TEL CO	0	0	0	0	0	0	0	0	0	0	48	120	16,020
543402	CITIZENS GOLDEN STATE	Ö	ŏ	Ö	Ö	ŏ	Ö	ő	ő	Ö	Ö	8,915	13,704	22,619
544342	CITIZENS TUOLUMNE	0	0	0	0	0	0	0	0	0	0	2,581	3,666	6,247
545170	PACIFIC BELL	0	0	0	0	0	0	0	0	0	0	19,929,383	17,399,826	37,329,209
	CALIFORNIA TOTALS	0	0	0	0	0	0	0	0	0	0	28,645,433	24,062,256	52,707,689
462182	COLORADO BLANCA TEL CO	0	0	0	13	0	0	0	0	0	0	0	0	13
462184	DELTA COUNTY TEL CO	0	0	0	0	183	941	110	20	60	30	100	240	1,684
462185	CENTURYTEL OF EAGLE	0	0	0	0	0	0	0	78	155	822	392	283	1,730
462186 462187	EASTERN SLOPE RURAL TEL ASSN EL PASO COUNTY MUTUAL TEL CO	0	0	0	263 801	2,099 1,477	1,418 0	90 30	60 54	130 55	175 42	145 90	170 132	4,550 2,681
462188	FARMERS TEL CO - COLORADO	Ö	ő	0	0	0	ő	0	0	0	0	0	60	60
462190	HAXTUN TEL CO	0	0	0	0	892	0	0	0	0	0	0	0	892
462192	BIG SANDY TELECOM NUCLA-NATURITA TEL CO	0	0	0	0	0	0	0	25	0	0	0	0	25
462193 462196	PEETZ COOP TEL CO	0	0	0	30 1	60 0	0	0	0	0	0	30 0	0	120
462199	PLAINS COOP TEL ASSN	0	0	ő	Ö	30	30	30	0	0	30	60	0	180
462201	RICO TEL CO	0	0	0	0	0	0	0	0	10	0	0	0	10
462202 462203	ROGGEN TEL COOP CO RYE TEL CO INC	0	0	0	0	0	0 29	0 31	30 11	0	0	0	0	30 71
462203 462204	COLUMBINE ACQ CORP (COLUMBINE TELECON	0	0	0	0	0	29	0	0	0	0	10	0	10
462207	STRASBURG TEL CO	ő	Ō	ő	4	104	117	ő	ő	ő	ő	0	0	225
462208 465102	CENTURYTEL OF CO US WEST - CO	0 0	0 0	0 15,586	0 46,034	0 39,022	0 31,882	0 14,774	0 10,220	0 38,363	0 47,131	176 43,542	24 21,597	200 308,151
	COLORADO TOTALS	0	0	15,586	47,146	43,867	34,417	15,065	10,498	38,773	48,230	44,545	22,506	320,633
	CONNECTICUT													
132454	THE WOODBURY TEL CO	0	0	0	0	160.070	0 205 074	35	90	30	20	160	40	375
135200	SOUTHERN NEW ENGLAND TEL	56,098	51,674	66,848	125,749	169,970	205,974	386,424	414,134	313,492	256,205	200,929	149,359	2,396,856
	CONNECTICUT TOTALS	56,098	51,674	66,848	125,749	169,970	205,974	386,459	414,224	313,522	256,225	201,089	149,399	2,397,231

TABLE 2.10 LINKUP PAYMENTS BY STUDY AREA

STUDY AREA	NAME	1988	1989	1990	1991	1992	1993	1994	1995	1996	1997	1998	1999	CUMULATIVE TOTAL
	DELAWARE													
565010	BELL ATLANTIC - DE	0	0	0	0	0	0	0	126	7,308	8,268	2,376	1,116	19,194
	DELAWARE TOTALS	0	0	0	0	0	0	0	126	7,308	8,268	2,376	1,116	19,194
575020	DISTRICT OF COLUMBIA BELL ATLANTIC - DC	15,262	8,955	7,909	7,848	17,611	27,500	22,288	27,760	27,102	27,399	0	430	190,064
	DISTRICT OF COLUMBIA TOTALS	15,262	8,955	7,909	7,848	17,611	27,500	22,288	27,760	27,102	27,399	0	430	190,064
	FLORIDA													
210318 210328	FRONTIER COMM OF THE SOUTH - FL GTE FLORIDA INC	0 4,747	31 20,734	0 36,973	56 43,382	24 85,688	0 45.057	0 58,373	4 77,045	0 88.595	0 69.700	0 60,406	0 69,143	115 659,843
210328	GTC dba GTCOM (GULF TEL CO - FL)	4,747	20,734	30,973	43,362	00,000	45,057	00,373	77,045	00,595	09,700	5,640	2,640	8,280
210331	INDIANTOWN SYSTEM (ITS TELECOM)	21	21	42	0	2	0	0	0	0	71	0	0	157
210335	NORTHEAST FLORIDA TEL CO	0	0	0	0	0	0		70	325	538	726	2,094	3,753
210336 210338	ALLTEL FLORIDA INC QUINCY TEL CO-FL DIV	44 100	1,133 0	1,097 0	1,176 0	1,675 96	963 187	1,136 384	160 336	180 544	0 16	3,914 464	8,398 276	19,876 2,403
210339	GTC, INC. (ST JOSEPH TEL AND TELE CO)	15	30	0	345	0	1,515	1,440	0	0	0	2,859	2,767	8,971
210340	SPRINT-FLORIDA INC	388	1,748	1,826	1,162	375	1,356	904	2,167	1,580	965	156	0	12,627
210341	UTC OF FLORIDA	6,500	15,653	8,549	11,131	10,659	12,724	6,423	6,785	7,885	13,353	17,554	5,387	122,603
215191	BELL SOUTH - FL	17,899	46,567	27,755	24,972	14,706	7,494	5,084	2,140	1,166	3,110	104,731	97,591	353,215
	FLORIDA TOTALS	29,714	85,917	76,242	82,224	113,225	69,296	73,744	88,707	100,275	87,753	196,450	188,296	1,191,843
	GEORGIA													
220324	VALLEY TEL CO	0	0	0	0	0	134	69	14	0	14	0	0	231
220338	QUINCY TEL CO-GA DIV BRANTLEY TEL CO	0	0	0	0	0	20 0	40 0	60 0	0	0	60	88	268 612
220347 220351	CAMDEN TEL & TEL CO INC - GA	0	0	0	0	0	0	0	0	0	0	340 0	272 203	203
220355	CITIZENS TEL CO - GA	Ö	Ö	ő	ő	ő	600	650	325	975	250	475	600	3,875
220356	COASTAL UTILITIES INC	0	0	0	0	0	0	0	0	0	0	591	676	1,267
220357	ALLTEL GEORGIA INC	0	0	0	0	0	105	2,790	4,712	2,990	1,288	647	596	13,128
220364	GEORGIA TELEPHONE CORP	0	0	0	0	0	22	23	44	39	8	0	0	136
220365 220368	GLENWOOD TEL CO HART TEL CO INC	0	0	0	0	0	0	0	0	0	0	0 166	36 204	36 370
220369	COMSOUTH TELECOMM	0	0	0	0	150	57	0	38	71	30	0	204	346
220371	INTERSTATE TEL CO	Ö	Ö	0	0	0	479	263	511	265	213	0	0	1,731
220376	PEMBROKE TEL CO	0	0	0	39	89	149	45	0	0	27	16	0	365
220377	PINELAND TEL COOP	0	0	0	0	0	0	0	0	0	0	691	1,262	1,953
220378 220379	PLANTERS RURAL TEL COOP PLANT TEL. CO.	0	0	0	0 180	0 30	0 10	0	0	0	0	265 0	827 0	1,092 220
220379	PROGRESSIVE RURAL TEL COOP	0	0	0	0	0	18	24	68	71	142	190	72	585
220381	PUBLIC SERVICE TEL	ő	ő	ő	61	48	24	0	0	0	0	0	0	133
220382	RINGGOLD TEL CO	0	0	0	0	0	0	141	319	752	363	351	184	2,110
220386	STANDARD TEL CO	0	0	0	0	0	0	0	0	0	0	242	0	242
220392	WAVERLY HALL TEL CO	0	0	0	10	0	0	0	0	14	0	41	69	134
223036 223037	GEORGIA ALLTEL TELCO ALLTEL GEORGIA COMMUNICATIONS CORP	0	0	0	0	0	426 2,258	2,581 9,754	1,912 8,922	1,470 7,736	663 6,614	684 3,264	546 2,991	8,282 41,539
225192	BELL SOUTH - GA	0	0	ő	277,678	604,004	457,077	433,038	427,172	315,693	136,627	196,686	159,090	3,007,065
	GEORGIA TOTALS	0	0	0	277,968	604,321	461,379	449,418	444,097	330,076	146,239	204,709	167,716	3,085,923
	GUAM													
663800	GUAM TELEPHONE AUTHORITY	0	0	0	0	0	0	0	0	0	0	3,521	12,304	15,825
	GUAM TOTALS	0	0	0	0	0	0	0	0	0	0	3,521	12,304	15,825
623100	HAWAII GTE HAWAIIAN TEL. CO	0	1.000	12.000	14.060	10.169	24 420	22.054	46 507	27.056	24.115	145.051	220 407	600.460
623100		-	1,968	13,660	14,969	19,168	24,428	33,051	46,507	37,856	34,115	145,251	229,187	600,160
	HAWAII TOTALS	0	1,968	13,660	14,969	19,168	24,428	33,051	46,507	37,856	34,115	145,251	229,187	600,160
472215	IDAHO CAMBRIDGE TEL CO - ID	0	0	0	0	0	0	0	0	0	0	66	30	96
472215	COUNCIL TELEPHONE	0	0	0	0	0	0	0	0	0	0	66	66	132
472220	FILER MUTUAL TEL CO-ID	Ö	Ö	Ö	Ő	Ö	ő	ő	Ö	ő	Ö	0	25	25
472221	FARMERS MUTUAL TEL LTD - ID	0	0	0	0	0	0	0	0	0	0	60	240	300
472222	FREMONT TELCOM	0	0	0	0	0	0	0	0	0	0	22	110	132
472223 472225	CENTURYTEL OF THE GEM STATE-ID CENTURYTEL - ID	0	0	0 29	0 45	0	14 29	0 58	0 58	0 44	65 0	0 30	28 29	107 366
472225 472230	POTLATCH TEL CO INC	0	0	29	45 0	44 0	30	58 68	58 91	44 0	30	30 0	29 0	219

TABLE 2.10 LINKUP PAYMENTS BY STUDY AREA

STUDY AREA	A NAME	1988	1989	1990	1991	1992	1993	1994	1995	1996	1997	1998	1999	CUMULATIVE TOTAL
472231 472233 472234 472416 474427 475103 475162	PROJECT MUTUAL TEL COOP RURAL TEL CO - ID TROY TELEPHONE CO GTE NORTHWEST INC-ID CITIZENS TELECOM-ID U S WEST, INC ID US WEST - ID (PACIFIC NORTHWEST BELL)	0 0 0 0 0	208 0 0 0 0 0 631	0 0 720 0 3,292 95	0 0 0 1,275 0 3,660 880	0 0 7 1,905 0 3,626 825	0 28 1,965 0 4,203 1,149	0 0 0 4,815 587 4,155 895	0 0 0 4,125 547 3,300 864	0 0 0 3,990 44 5,160 623	0 33 0 13,125 133 4,965 403	0 0 0 5,753 116 5,085 341	0 0 0 3,622 820 8,640 2,393	208 33 35 41,295 2,247 46,717 8,468
	IDAHO TOTALS	0	839	4,136	5,860	6,407	7,418	10,578	8,985	9,861	18,754	11,539	16,003	100,380
340976 340978 340983 340983 340993 341003 341009 341011 341015 341016 341023 341023 341024 341025 341026 341023 341032 341032 341036 341037 341053 341054 341055 341055 341057 341058 341057 341058 341057 341058 341077 341088 343035	ILLINOIS ADAMS TEL COOP ALHAMBRA-GRANTFORK TEL CO CAMBRIDGE TEL CO-IL CASS COUNTY TELEPHONE CO SPRINT/CENTRAL - IL CROSSVILLE TEL CO FRONTIER-DEPUE EGYPTIAN COOP ASSN C-R TEL CO FRONTIER OF LAKESIDE GTE NORTH - IL GENESEO TEL CO GRAFTON TEL CO GRAFTON TEL CO GRAFTON TEL CO GRIDLEY TEL CO HAMILTON COUNTY TEL COOP SHAWNEE TELEPHONE CO HARRISONVILLE TEL CO HOME TEL CO-ST JACOB CONTEL IL DBA GTE IL IL CONSOLIDATED TEL FRONTIER OF ILLINOIS LAHARPE TEL CO INC MCDONOUGH TEL COOP MADISON TEL CO MARSEILLES TEL CO METAMORA TEL CO METAMORA TEL CO METAMORA TEL CO MONTROSE MUTUAL TEL MOULTRIE INDEPENDENT TEL CO ODIN TEL EXCHANGE INC FRONTIER-SCHUYLER TONICA TEL CO WABASH TEL CO INC FRONTIER-SCHUYLER TONICA TEL CO WABASH TEL CO INC FRONTIER-SCHUYLER TONICA TEL COO WABASH TEL COOP, INC GTE SOUTH - IL		0 0 0 0 293 0 8 0 0 0 1,094 0 0 0 0 0 24 26 0 0 0 0 238 0 0 0 0 0 0 0 0 0 0 0 0 0 0 0 0 0 0 0	33 5 0 15 386 5 0 43 175 0 15,024 0 0 0 69 96 0 0 54 1,136 782 7 41 10 32 7 7 41 10 0 0 0 0 0 0 0 0 0 0 0 0 0 0 0 0 0	0 0 0 15 243 15 0 26 0 0 8,223 0 0 0 0 0 0 0 0 0 0 0 0 0 0 0 0 0 0		0 0 7 0 349 3 3 0 0 9 30 13,663 7 0 0 0 140 0 0 3,266 1,893 82 0 0 47 0 8 8 8 0 0 0 0 13,266 1,893 0 0 0 0 0 0 0 0 0 0 0 0 0 0 0 0 0 0 0	0 0 0 0 0 3011 0 0 0 0 0 8,695 0 0 0 0 238 0 0 0 238 1,173 1,190 0 0 0 0 0 1,173 1,190 0 0 0 0 0 0 0 0 0 0 0 0 0 0 0 0 0 0	0 0 0 0 0 124 0 0 0 0 0 8,133 0 0 0 0 0 335 0 0 0 2,032 812 0 0 0 0 0 0 0 0 0 0 0 0 0 0 0 0 0 0 0	0 0 0 0 0 0 0 0 0 0 0 0 0 0 0 0 0 0 0	0 0 0 0 46 0 0 0 0 0 5,744 0 0 0 0 30 0 27 0 0 1,273 434 0 0 0 0 0 0 0 0 0 0 0 0 0 0 0 0 0	22 5 34 15 2,012 0 40 0 0 17,152 64 13 0 80 30 72 442 17 0 4,838 7,644 50 21 60 0 112 60 0 0 112 16 107 0 0 0 113 9 0 0 114 15 16 16 16 16 16 16 16 16 16 16 16 16 16	11 18 0 0 0 0 0 0 0 0 0 0 17,559 40 0 14 8 120 18 121 60 0 0 4,352 9,516 0 7 7 127 0 0 64 40 158 0 0 0 158 0 0 0 158 0 0 0 0 0 0 0 0 0 0 0 0 0 0 0 0 0 0 0	666 288 411 415 3,813 23 48 69 184 30 101,137 111 13 14 104 527 192 20,858 23,655 35 371 30 232 258 265 82 25,318 84 103 12 255 54 349 2,608 3,709,585
	ILLINOIS TOTALS	0	106,872	628,664	320,216	0	555,206	617,419	477,288	282,633	232,685	318,391	332,878	3,872,252
320747 320771 320772 320775 320776 320778 320779 320800 320801 320807 320807 320801 320807 320807 320807	INDIANA CENTURYTEL OF CENTRAL INDIANA GEETINGSVILLE TEL CO INC GTE NORTH - IN HANCOCK RURAL TEL CORP COMM CORP OF INDIANA HOME TEL CO INC-WALDRON CONTEL IN dba GTE IN MONON TEL CO NORTHWESTERN INDIANA CENTURY TEL OF ODON PERRY-SPENCER RURAL TEL COOP COMM CORP OF S. INDIANA PULASKI-WHITE RURAL TEL COOP ROCHESTER TEL CO SMITHVILLE TEL CO	0 0 0 0 92 28 0 0 0 0	28 0 6,720 0 29 0 1,901 0 0 0 46 0 38	28 0 10,096 0 0 0 1,596 0 0 23 30 0 0 0	56 0 12,617 0 29 0 1,514 0 0 0 0	0 0 11,781 0 0 0 1,384 0 0 23 0 0 0	0 0 0 6,871 0 0 0 369 0 0 233 28 0 0 0	0 0 2,887 0 0 0 292 0 0 0 0 0	0 0 7,751 0 0 0 591 0 0 0 0 0	0 0 0 4,901 0 0 0 414 0 0 0 0 0	0 0 0 5,473 0 0 0 651 0 0 0 0 0	0 0 10,342 12 22 58 1,178 300 78 0 229 0 0 127 907	0 7 12,618 12 0 0 1,161 240 78 0 98 0 30 323 1,163	112 7 92,057 24 172 86 11,051 540 156 69 385 46 30 488 3,665

TABLE 2.10 LINKUP PAYMENTS BY STUDY AREA

STUDY AREA	A NAME	1988	1989	1990	1991	1992	1993	1994	1995	1996	1997	1998	1999	CUMULATIVE TOTAL
320819	SE INDIANA RURAL TEL COOP	0	30	20	0	0	0	0	0	0	0	230	70	350
320828	FRONTIER-THORNTOWN	0	0	0	0	0	0	0	0	0	0	0	0	0
320832	SPRINT/UNITED - INDIANA	49	1,405	803	696	1,204	1,504	819	650	701	225	481	177	8,714
320834	WASHINGTON CTY RURAL TEL COOP	0	0	0	0	0	0	0	0	0	0	13	50	63
320837 320839	WEST POINT TEL CO YEOMAN TELEPHONE CO	0	0	0	0	0	0	0	0	0	0 0	12 11	0	12 22
323034	CONTEL SOUTH-GTE IN	0	0	0	0	0	18	109	10	19	38	27	11 35	256
325080	AMERITECH (INDIANA BELL TEL CO)	Ö	26,790	22,770	48,318	104,740	103,449	112,808	62,296	33,949	52,091	89,913	111,463	768,587
	INDIANA TOTALS	169	36,987	35,646	63,398	119,317	112,484	117,045	71,478	40,189	58,703	103,940	127,536	886,892
054000	IOWA		•		•			•	•					400
351096 351105	HEARTLAND TELECOM OF IOWA AYRSHIRE FARMERS MUTUAL TEL	0	0	0	0	0	0	0	0	0	0 0	68 15	68 30	136 45
351105	ALPINE COMMUNICATIONS	0	0	0	0	0	0	0	0	0	31	36	68	135
351107	BALDWIN-NASHVILLE TEL CO	26	8	ő	ő	Ö	ő	Ö	Ö	ő	0	0	0	34
351112	BREDA TEL COOP	0	48	0	0	0	0	0	0	0	0	0	0	48
351114	THE BURT TEL CO	8	0	0	0	0	0	15	0	0	0	0	48	71
351118	CASCADE TEL CO	16	0	64	32	48 0	40 0	64	40	64 0	24 0	72	40	504
351125 351127	CENTRAL SCOTT TEL CO FRONTIER OF IOWA	64 806	33 180	0 243	0 161	177	86	0 181	0 124	42	77	0 56	0 0	97 2.133
351127	THE CITIZENS MUTUAL TEL CO	80	240	140	70	230	260	390	270	160	200	170	110	2,133
351132	CLEAR LAKE INDEPEND TEL CO	28	21	0	0	0	0	0	0	0	0	0	0	49
351133	C-M-L TEL COOP ASSN	4	5	4	1	0	0	0	0	0	0	0	0	14
351139	COOPERATIVE TEL CO	0	28	0	21	0	0	0	0	0	0	7	0	56
351141 351146	CORN BELT TEL CO INC CUMBERLAND TEL CO	0	0	0	0	0	0	0	0	0	0 0	1,384 5	1,440 0	2,824
351146	DANVILLE MUTUAL TEL CO	0	0	0	0	0	0	0	10	0	0	10	10	30
351156	EAST BUCHANAN COOP	24	12	4	8	12	36	36	28	16	0	16	16	208
351158	MINBURN TELECOMM (FRONTIER -SCHUYLER)	9	0	0	Ō	0	0	0	0	0	0	0	0	9
351166	FARMERS & MERCHANTS MUTUAL TEL	0	0	15	0	0	0	0	0	0	0	0	0	15
351168	FARMERS MUTUAL COOP - HARLAN	0	9	9	0	0	0	0	0	0	0	9	0	27
351169 351171	FARMERS MUTUAL COOP - MOULTON FARMERS MUTUAL JESUP	16 50	0 10	0	0	0	0 10	0	0	0	0	0	0	16 90
351171	FARMERS MUTUAL TEL - NORA SPRINGS	0	0	0	20 3	0	0	0	0	9	16	8	0	36
351174	FARMERS MUTUAL TEL - STANTON	Ö	ő	ő	ő	Ö	ő	Ö	Ö	ő	0	200	425	625
351175	FARMERS TEL CO - BATAVIA	0	0	0	16	4	19	5	8	4	4	4	4	68
351176	FARMERS TEL CO-ESSEX	0	5	5	0	1	0	0	0	0	0	.0	0	11
351177 351179	FARMERS TEL CO -RICEVILLE FENTON CO-OP TEL CO	0	0	0 12	0	0	0 11	0 14	0	0	0	16 0	0	16 37
351179	GTE NORTH - IA	1,740	2,175	2,836	4,437	2,745	611	1,119	1,243	2,186	842	2,181	1,330	23,445
351187	MID-IOWA TEL CO	0	79	44	122	2,7 .0	82	152	36	50	50	16	64	695
351189	RIVER VALLEY COOP	0	0	6	0	0	0	0	0	0	0	0	0	6
351191	GRAND MOUND COOP TEL	0	0	8	0	0	0	0	0	0	0	0	0	8
351202	HOSPERS TEL EXCH INC	11	0	0	0	11	0	0	0	0	0	0	10 0	32
351205 351206	HUXLEY COOP TEL CO IAMO TEL CO - IA	0	9 10	10	0	0 5	0	0	0	0	0	0 5	0	30
351200	CONTEL IA DBA GTE IA	4,689	3,910	4,339	3,888	4,382	325	2	664	864	339	1,123	792	25,317
351212	JEFFERSON TEL CO -IA	31	30	42	124	137	106	224	255	162	76	390	340	1,917
351214	KALONA COOP TEL	8	0	0	8	0	0	0	0	0	0	70	32	118
351217	KEYSTONE FRMS COOP	0	13	23	0	13	13	13	0	0	0	0	0	75
351220 351223	LA PORTE CITY TEL CO LAUREL TEL CO INC	0	0	0 33	25 38	0 17	0	0	0	0 13	0 0	0 13	25 13	50 127
351223	NORTHEAST IOWA TEL CO	0	0	33 0	0	0	0	0	0	0	0	4	0	4
351232	LYNNVILLE COMMUNITY	ŏ	ő	23	11	11	11	ő	ő	ő	Ö	0	Ö	56
351245	MINBURN TEL CO	0	0	0	0	0	0	0	0	0	0	8	8	16
351246	MINERVA VALLEY TEL	4	4	0	22	17	0	8	0	0	0	0	0	55
351247	MODERN COOP TEL CO	0	0	0	0	0	0	0	0	0	0	20	0	20 20
351248 351251	MONTEZUMA MUTUAL TEL MEDIAPOLIS TEL CO	91	0	20 0	0	0	0	0	0	0	0	0	0 0	20 91
351251	MUTUAL TEL CO	26	0	26	0	0	0	0	0	0	0	8	0	60
351259	NORTHERN IOWA TEL CO	0	26	13	ŏ	ő	ő	ő	ő	ő	ő	ő	Ö	39
351260	NORTHWEST IOWA TEL	0	0	38	19	0	0	0	0	0	0	0	38	95
351261	NORTHWEST TEL COOP	17	27	26	24	45	60	15	0	0	0	15	0	229
351263 351264	OGDEN TEL CO - IA OLIN TEL CO INC	0	5 0	10 0	0	0	0	0	0	0	0	0	0 5	15
351264 351266	ORAN MUTUAL TEL CO	0	0	0	0	0	9	0	0	0	0	18	0	5 27
351269	PALO COOP TEL ASSN	10	ő	ő	0	0	0	5	ő	ő	0	5	0	20
351271	PANORA COOP TEL ASSN	0	Ö	0	Ō	0	9	0	0	0	Ö	Ö	0	9
351273	PEOPLES TEL CO - IA	0	0	0	0	0	0	0	0	0	0	0	8	8
351274	POSTVILLE DBA PTI	0	5 7	0	0	0	0	0	0	0	0	0	0 0	5
351284	RUTHVEN TEL EXCHANGE	U	1	U	U	U	U	U	U	U	U	0	0	/

TABLE 2.10 LINKUP PAYMENTS BY STUDY AREA

STUDY AREA	NAME	1988	1989	1990	1991	1992	1993	1994	1995	1996	1997	1998	1999	CUMULATIVE TOTAL
	SCHALLER TEL CO	0	23	0	0	0	0	15	0	0	0	0	0	38
	SCRANTON TEL CO	0	0	0	0	0	0	0	0	0	0	165	90	255
	HEART OF IOWA TEL CO HEART OF IOWA COMM INC	156 0	208	39 0	26 0	38 0	264 0	340 0	289 0	316 0	229 0	266 660	165 330	2,336 990
	SOUTH SLOPE COOP TEL	10	5	0	0	0	0	0	0	0	0	0	0	15
	COOP TEL EXCHANGE	16	19	8	32	ŏ	24	16	8	ŏ	Ö	Õ	ő	123
	STRATFORD MUTUAL TEL CO	16	0	0	0	0	0	0	0	0	0	0	0	16
	SULLY TEL ASSOC	0	0	0	95	0	0	0	0	0	0	0	0	95
	TERRIL TEL COOP TITONKA TEL CO	24 0	0	0	0	0	0	0	0	0	0	0 8	0	24
	VAN BUREN TEL CO	17	6	0	13	1	0	0	0	0	0	0	3	40
351320	VAN HORNE COOP TEL	0	0	20	6	0	0	0	0	0	0	0	0	26
	VILLISCA FARMERS TEL CO	12	0	21	14	0	54	40	48	27	7	160	107	490
	WEBSTER-CALHOUN COOP TEL ASSN WEST IOWA TEL CO	0 50	180 50	360 138	120 76	10 163	10 140	0 130	0 80	0 50	0 40	40 195	30 125	750 1,237
	WEST LIBERTY TEL CO	60	80	20	60	60	0	40	40	0	0	160	180	700
	WESTERN IOWA TEL ASSN	25	13	0	53	24	38	18	0	12	Ö	6	19	208
	WESTSIDE INDEPENDENT TEL CO	0	0	0	8	0	0	0	0	0	0	0	0	8
	WINNEBAGO COOP TEL ASSN - IA	24	24	8	16	16	8	0	16	0	0	0	8	120
	WOOLSTOCK MUTUAL WYOMING MUTUAL TEL	0 35	0 10	0	0	10 0	0	0	0	0	0	0	0	10 45
	ACE TEL ASSN-IA	9	9	58	36	0	0	0	0	0	0	9	9	130
351405	HILLS TEL CO, INC-IA	Ö	38	0	53	Ō	0	0	0	0	0	0	0	91
	CONTEL KS DBA GTE IA	3,662	3,421	3,721	5,181	4,361	36	2	50	2,143	1,061	1,353	562	25,553
	GRAND RIVER MUTUAL TEL CORP - IA SOUTH CENTRAL COMM INC	103 0	74 0	65 0	147 0	204	147 0	108 0	103 0	139 0	150 0	107 72	95 106	1,442 178
	US WEST - IA	24,392	96,822	102,618	84,492	79,591	78,805	71,210	52,799	34,180	15,625	20,268	14,773	675,575
	IOWA TOTALS	36,369	107,881	115,069	99,478	92,333	81,214	74,162	56,111	40,437	18,771	29,421	21,526	772,772
	KANSAS													
411317	SPRINT/UNITED - E KANSAS	151	128	104	102	64	33	32	15	60	48	80	68	885
411746	BLUE VALLEY TEL CO	0	0	64	42	84	84	84	63	0	0	0	0	421
	COUNCIL GROVE TEL CO	0	0	11	27	9	0	0	0	18	0	0	0	65
	GOLDEN BELT TEL ASSN H & B COMMUNICATIONS	24 0	0	0	0	0 40	0	0	0	0	0 10	0	0	24
	HOME TEL CO	35	0	0	0	0	0	0	0	0	0	0	0	50 35
	J. B. N. TEL CO INC	24	2	0	0	0	0	0	0	0	0	0	0	26
	KANOKLA TELEPHONE ASSN - KS	8	0	16	8	0	0	0	8	0	0	8	0	48
	LA HARPE TEL CO INC MADISON TEL CO INC - KS	0 0	30 0	0	0	0	0	0	0	0	0	0	0 60	30 60
	MUTUAL TEL CO	0	0	0	0	0	0	0	0	0	16	0	0	16
	PEOPLES MUTUAL TEL - KS	32	ŏ	ŏ	Ö	ŏ	ő	Ö	Õ	ŏ	0	Õ	ő	32
411818	CRAW-KAN TEL COOP	94	21	0	0	0	0	0	0	0	0	0	0	115
	RAINBOW TEL COOP	16	0	0	0	0	8	0	0	0	24	16	8	72
	RURAL TEL SERVICE CO SOUTH CENTRAL TEL ASSN - KS	16 8	0	0	0	0	0	0	0	0	0	0	0	16
	SOUTHERN KANSAS TEL	18	26	24	0	0	0	0	0	0	63	0	0	13
	SUNFLOWER TEL CO INC	0	0	0	0	Ö	Ō	0	0	Ō	0	10	0	10
	BLUESTEM TEL CO	0	0	0	0	0	0	0	0	0	0	0	24	24
	TRI-COUNTY TEL ASSN - KS SPRINT/UNITED - KANSAS	23 5,372	0 2,373	0 1,478	0 880	0 1,114	11 706	0 504	0 584	0 686	0 332	0 654	0 595	34 15,278
	SPRINT - MISSOURI INC d/b/a UTC OF SE KS	5,372	2,313	1,478	880 72	1,114	706	504 0	584 0	78	332 0	32	19	15,278
	SOUTHWESTERN BELL-KS	11,060	8,787	12,623	9,783	10,214	9,831	8,953	7,471	7,587	35,162	25,937	27,888	175,296
	KANSAS TOTALS	16,881	11,367	14,320	10,914	11,530	10,673	9,573	8,141	8,429	35,655	26,737	28,662	192,882
	KENTUCKY													,
	BALLARD RURAL TEL COOP CORP BRANDENBURG TEL CO	149 570	14 516	169 581	144 770	351 1,308	275 1.487	153 997	63 949	78 890	79 969	141 739	221 950	1,837
	DUO COUNTY TEL COOP	400	150	320	380	1,308	610	630	949 476	890 440	969 440	739 700	1.390	10,726 6,476
	ALLTEL KENTUCKY	980	254	485	583	1,231	705	555	144	55	110	388	801	6,29
	FOOTHILLS RURAL TEL COOP	0	0	0	0	0	0	0	0	0	0	30	370	400
	GTE SOUTH - KY	26,845	21,979	19,911	19,046	22,412	20,003	40,575	32,918	44,075	37,078	25,977	29,205	340,02
	GEARHART COMM dba COALFIELDS CONTEL KY DBA GTE KY	231 17,447	143 22,279	54 25,122	143 18,036	143 26,443	187 21,248	275 18,441	231 17,266	407 24,458	341 20,260	506 13,136	858 15,136	3,519 239,27
	LESLIE COUNTY TEL CO	2,917	1,513	3,274	2,586	2,121	4,665	3,307	2,586	3,937	3,577	3,183	2,512	36,17
260412	LEWISPORT TEL CO	0	0	0	114	0	0	0,007	0	69	83	99	179	54
260413	LOGAN TEL COOP INC.	84	98	210	238	112	154	98	56	112	56	0	0	1,21
	MOUNTAIN RURAL TEL COOP	489	343	417	559	755	580	431	275	340	295	330	648	5,46
	PEOPLES RURAL TEL COOP	2,314 0	2,267 0	2,029	3,334 16	4,519 12	4,139 23	5,150 25	4,900 6	4,707 95	3,459 52	3,660 6	3,948	44,42

TABLE 2.10 LINKUP PAYMENTS BY STUDY AREA

STUDY AREA	NAME	1988	1989	1990	1991	1992	1993	1994	1995	1996	1997	1998	1999	CUMULATIVE TOTAL
260418 260419 260421 265061 265182	SOUTH CENTRAL RURAL TEL COOP THACKER/GRIGSBY TEL CO WEST KENTUCKY RURAL TEL COOP CINCINNATI BELL - KY BELLSOUTH-KY	1,636 398 342 1,890 100,594	810 475 234 1,698 116,073	1,184 468 77 1,551 118,846	1,771 589 190 3,900 139,394	2,125 934 216 4,797 177,499	911 727 83 6,172 171,289	1,783 580 36 7,398 182,556	1,035 529 27 7,993 194,212	409 558 107 6,708 187,331	881 370 174 8,023 99,481	584 400 159 9,523 84,291	855 341 167 6,087 114,029	13,984 6,369 1,812 65,740 1,685,595
	KENTUCKY TOTALS	157,286	168,846	174,698	191,793	245,518	233,258	262,990	263,666	274,776	175,728	143,852	177,708	2,470,119
270423 270424 270425 270427 270428 270430	LOUISIANA CENTURY TEL - CENTRAL LA CENTURY TEL - SE LA CAMERON TEL CO - LA CENTURY TEL-CHATHAM DELCAMBRE TEL CO ELIZABETH TEL CO	0 0 0 0 0	7,018 4,972 0 23 0	5,610 3,058 0 0 0	5,522 2,684 0 0 0	1,320 1,188 0 110 0	638 264 0 44 0	484 220 0 44 0	132 88 60 0 0	132 44 323 0 0	44 22 30 0 0	66 44 41 0 472 0	0 0 0 0 975 90	20,966 12,584 454 221 1,447 349
270431 270432 270433 270434 270435 270436 270438 270440 270442 275183	CENTURY TEL - NW LA KAPLAN TEL CO LAFOURCHE TEL CO CENTURY - EVANGELINE NORTHEAST LOUISIANA TEL CO CENTURY TEL - N LA RESERVE TEL CO CENTURY OF EAST LA CENTURY TEL - SW LA BELLSOUTH-LA	0 0 0 0 0 58 0 7,260	2,948 235 0 17,468 253 2,398 725 1,056 770 452,875	3,146 152 0 15,312 210 2,618 609 1,584 1,188 805,234	1,958 144 0 11,198 48 1,914 1,189 1,012 1,474 524,072	814 232 0 4,620 20 836 1,943 198 660 374,222	308 164 0 1,430 168 198 1,566 44 220 205,365	220 80 307 1,672 179 176 1,654 198 264 141,517	0 68 744 594 66 110 1,102 22 44 73,453	22 56 69 198 0 22 2,581 66 44 34,425	44 64 115 176 0 0 2,291 22 44 12,436	0 31 150 132 89 22 3,248 0 28 69,751	0 37 180 168 0 28 2,349 0 50 22,331	9,460 1,263 1,565 52,968 1,033 8,322 19,315 4,202 4,786 2,722,941
	LOUISIANA TOTALS	7,318	490,741	838,721	551,215	386,163	210,409	147,015	76,603	38,121	15,288	74,074	26,208	2,861,876
100002 100003 100003 100004 100005 100007 100010 100011 100015 100019 100022 100025 100025 100025 100027 100031 100031 100031 100313 103313 103316 105111	MAINE BRYANT POND TEL CO OXFORD TELECOM LINCOLNVILLE TEL CO TIDEWATER TELECOM CHINA TEL CORP COBBOSSEECONTEE TEL ISLAND TEL CO HAMPDEN TEL CO HAMPDEN TEL CO HARTLAND & ST ALBANS TEL CO CONTEL-ME DBA GTE-ME COMMUNITY SERVICE OXFORD COUNTY TEL SACO RIVER TEL & TEL SOMERSET TEL CO STANDISH TEL CO MAINE TELEPHONE UNION RIVER TEL CO UNITY TEL CO WARREN TEL CO WEST PENOBSCOT TEL NORTHLAND TEL CO - ME SIDNEY TELEPHONE MID-MAINE TELECOMM MTGI BELL ATL NORTH / NE TEL - ME	160 0 0 0 72 0 100 410 2,050 243 568 181 136 175 0 8 30 54 36 2 0 0	60 0 0 0 158 13 0 162 477 4,637 354 570 91 151 298 0 0 0 0 0 0 153,368	80 0 0 0 86 2 0 340 600 9,380 678 871 0 470 459 0 0 0 150 790 0 0 0 0 0 0 0 0 0 0 0 0 0 0 0 0 0	100 0 0 0 135 0 648 740 15,244 1,053 999 0 1,050 756 0 0 120 760 0 0 0 249,560	80 0 0 0 298 260 873 0 8,246 1,551 1,030 930 178 1,478 0 0 0 0 0 0 1,551 1,030 0 0 0 0 0 0 0 0 0 0 0 0 0	80 0 0 0 386 153 0 592 0 2,380 1,729 912 750 0 1,083 0 0 0 0 14 0 0 0 0 0 0 0 0 0 0 0 0 0	100 0 0 0 398 170 0 593 0 2,050 1,516 381 640 0 809 0 0 0 0 0 0 0 0 0 0 0 0 0	100 0 0 0 471 175 0 274 302 0 1,048 642 610 3,645 1,356 0 0 0 378 0 0 16,188 302,174	60 0 0 0 493 280 20 335 366 0 1,057 393 340 3,774 1,128 0 0 0 20 20 20 0 1,057	248 0 2,074 0 505 285 0 27 339 0 1,089 335 240 4,155 3,942 0 0 0 90 221 9,240 0 2,132 1,632 496,256	20 448 0 1,496 480 175 42 10 400 0 972 540 284 2,847 1,105 1,530 0 719 54 257 6,935 280 1,988 0 456,888	160 756 0 1,672 378 232 27 238 793 0 1,094 601 319 3,124 1,204 2,836 35 568 136 481 9,968 392 2,800 0 546,857	1,248 1,204 2,074 3,168 3,860 1,745 89 4,192 4,427 12,384 7,842 4,385 19,530 13,793 4,366 53 1,317 714 3,940 26,143 672 6,920 39,721 3,887,690
	MAINE TOTALS	4,549	160,899	222,351	271,175	120,532	321,595	430,941	327,363	461,108	522,810	477,470	574,671	3,895,464
180216 185030	MARYLAND ARMSTRONG TEL OF MD BELL ATLANTIC - MD	0 5,304	0 5,840	0 118,647	0 85,142	0 81,999	0 71,223	0 52,782	0 63,008	0 50,178	0 46,278	0 30,336	16 21,744	16 632,481
	MARYLAND TOTALS	5,304	5,840	118,647	85,142	81,999	71,223	52,782	63,008	50,178	46,278	30,336	21,760	632,497
115112	MASSACHUSETTS BELL ATLANTIC NORTH - MA	0	0	140,028	76,355	86,415	322,410	366,427	344,862	217,417	131,948	108,720	186,067	1,980,649
	MASSACHUSETTS TOTALS	0	0	140,028	76,355	86,415	322,410	366,427	344,862	217,417	131,948	108,720	186,067	1,980,649
310669 310671 310672	MICHIGAN ALLENDALE TEL CO CENTURY - MIDWEST COMM CORP OF MI	0 0 0	0 0 0	0 0 0	1 119 20	0 31 0	0 32 0	2 96 0	0 120 0	43 48 0	0 53 0	0 84 0	0 120 0	46 703 20

TABLE 2.10 LINKUP PAYMENTS BY STUDY AREA

STUDY AREA	NAME	1988	1989	1990	1991	1992	1993	1994	1995	1996	1997	1998	1999	CUMULATIVE TOTAL
310675	BARAGA TEL CO	0	0	0	15	47	24	0	0	0	11	0	22	119
310676	BARRY COUNTY TEL CO	0	0	0	72	60	0	0	0	0	0	14	14	160
310678	BLANCHARD TEL ASSN INC	0	0	0	16	31	0	8	8	0	0	23	8	94
310680	CHIPPEWA COUNTY TEL	0	0	54	0	0	0	0	0	0	0	0	0	54
310682	FRONTIER-MICHIGAN	0	0	0	0	0	0	0	16 0	30	0	0	0	46
310683 310685	CARR TEL CO CHATHAM TEL CO - MI	0	0	0	71	0	80 0	0	0	0	0	24	24	80 119
310688	CLIMAX TEL CO	0	0	0	28	0	0	14	0	0	0	0	0	42
310689	CENTURY TEL UPPER MICH	0	0	0	0	0	0	0	0	0	0	20	80	100
310691	DEERFIELD FARMERS	0	0	0	0	28	0	0	0	0	0	0	0	28
310695	GTE NORTH - MI	0	0	17,667	87,649	90,098	78,917	45,794	32,859	17,159	11,756	9,882	9,501	401,282
310702 310704	CENTURY-MICHIGAN ACE TEL OF MICHIGAN	0	0	0	270 791	154 648	72 440	72 273	116 372	225 285	105 252	108 243	297 375	1,419 3,679
310705	CENTURY-NORTHERN MI	Ö	ő	0	105	207	327	120	0	0	0	9	36	804
310711	MIDWAY TEL CO	0	0	0	30	98	0	0	0	0	0	0	0	128
310713	HIAWATHA TEL CO	0	0	0	44	54	108	35	103	116	44	112	226	842
310714 310717	OGDEN TEL CO	0	0	0	243 128	0	10 0	0	0 33	0	0	0	0	253 393
310717	ONTONAGAN COUNTY TEL CO PENINSULA TEL CO -MI	0	0	0	128	0	0	60	102	42 26	155 0	9	26 0	188
310721	PIGEON TEL CO	Ö	ő	0	40	ő	0	0	0	0	0	0	0	40
310725	SAND CREEK TEL CO	0	0	0	5	24	0	12	0	0	0	0	0	41
310728	SPRINGPORT TEL CO	0	0	0	63	0	0	0	0	0	0	0	0	63
310732	UPPER PENINSULA TEL	0	0	0	355	628	284	351 44	184 0	143 0	332 0	391	306	2,974
310734 310737	WALDRON TEL CO WINN TEL CO	0	0	0	51 7	57 7	57 0	7	0	0	0	102 0	77 0	388 21
310737	WOLVERINE TEL CO	0	0	0	69	0	0	ó	0	0	0	52	0	121
313033	CONTEL SOUTH dba GTE MI	0	0	0	0	0	39	560	1,195	1,118	1,440	2,224	692	7,268
315090	AMERITECH - MI (MICHIGAN BELL TEL CO)	0	172,430	483,294	671,609	748,093	705,716	673,455	437,135	205,082	463,540	370,776	394,128	5,325,258
	MICHIGAN TOTALS	0	172,430	501,015	761,801	840,265	786,106	720,903	472,243	224,317	477,688	384,073	405,932	5,746,773
004440	MINNESOTA	0.4	40.4	404	400	0.000	04.000	07.704	0.000	4.450	4.770	10.107	4 400	00.700
361140 361186	CONTEL MN DBA GTE MN GTE NORTH INC MN	81 0	464 0	464	409 10	6,009 20	31,680 0	27,791 0	2,363	1,159 0	4,773 0	10,127 136	1,408 21	86,728
361337	WINNEBAGO COOP TEL ASSN - MN	0	0	25 0	0	0	0	0	21 0	0	0	0	8	233
361346	ACE TEL ASSN- MN	Ö	Ö	Ö	ő	Ö	ő	Ö	Ö	18	ő	9	0	27
361350	ARVIG TEL CO	0	0	0	0	0	0	0	0	53	21	11	0	85
361356	BENTON COOP TEL CO	0	0	0	28	0	0	0	0	0	0	0	0	28
361358 361362	BLUE EARTH VALLEY BRIDGEWATER TEL	0	0	0	0	0	0	0	19 0	0	0	0	0 10	19 10
361365	CALLAWAY TEL CO	0	0	0	0	0	18	0	0	0	0	0	0	18
361367	FRONTIER COMM - MN	136	617	146	145	105	42	103	146	52	13	13	Ö	1,518
361373	CONSOLIDATED TEL CO	26	26	0	0	0	0	0	0	0	0	0	0	52
361374	ARROWHEAD COMM CORP	0	0	22	0	0	0	0	0	0	0	0	0	22
361375 361383	MID-COMMUNICATIONS EAGLE VALLEY TEL CO	0	0	0 49	0 74	0 123	0 30	13 24	12 60	49 52	12	0	0 48	86 463
361385	EAST OTTER TAIL TEL	24	0	0	0	0	0	360	240	90	420	1,020	390	2,544
361386	ECKLES TEL CO	0	8	Ō	Ö	0	Ö	0	0	0	0	0	0	8
361405	HILLS TEL CO, INC	0	28	0	0	0	0	0	0	0	0	0	0	28
361408	HOME TEL CO - MN	0	0	0	0	0	0	0	0	0	0	30	0	30
361412 361414	KASSON & MANTORVILLE LAKEDALE TEL CO	0	11 22	0	0 22	0	0	0	0 22	0	0	0	0 21	11 87
361419	LISMORE COOP TEL CO	0	0	0	8	0	0	0	0	0	0	0	0	8
361422	LONSDALE TEL CO	0	0	Ō	Ö	0	Ö	0	Ö	Ō	0	20	60	80
361425	CHRISTENSEN COMMUN. d/b/a MADELIA TEL	0	0	0	0	0	0	0	0	0	0	0	40	40
361427	MANKATO CITIZENS TEL	0	40	82	95	82	84	84	107	222	82	144	264	1,246
361430 361431	MELROSE TEL CO MIDWEST TEL CO	0	40 11	26 0	10 0	0	0	0	0	0	0	13 0	0	89 11
361433	MID STATE TEL CO	0	44	0	0	0	0	0	0	0	0	0	73	117
361437	MINNESOTA LAKE TEL	ō	0	Ö	Ö	ő	Ö	Ö	2	Ö	Ö	Ö	0	2
361443	LORETEL SYSTEMS INC	0	116	30	0	0	0	0	0	0	0	0	0	146
361445	CENTURY TEL - MN (NORTHLAND dba PTI)	0	0	0	12	0	0	0	0	0	2,853	0	38	2,903
361448 361450	OSAKIS TEL CO PARK REGION MUTUAL	0	0	0	0 45	0	0	0 13	0 33	0	0	0	22 0	22 91
361451	PAUL BUNYAN RURAL TEL COOP	0	52	0	0	0	0	0	0	0	0	39	9	100
361453	PEOPLES TEL CO - MN	30	0	Ö	Ö	ő	Ö	Ö	Ö	Ö	Ö	0	Ö	30
361454	PINE ISLAND TEL CO	12	31	0	0	9	0	0	0	0	0	0	9	61
361456	SPRINT - MN INC	144	187	131	202	162	81	192	187	234	69	97	136	1,822
361472 361479	REDWOOD COUNTY TEL SCOTT RICE TEL CO	20 16	0	0	0	6 0	12	0 22	0	0	0	0	0	38 76
361479	SHERBURNE COUNTY RURAL	30	30	0	0	0	16 46	12	22 42	0	0	13	0	76 173
		0	18	ő	0	ñ	0	0	0	ñ	0	0		18

TABLE 2.10 LINKUP PAYMENTS BY STUDY AREA

STUDY AREA	A NAME	1988	1989	1990	1991	1992	1993	1994	1995	1996	1997	1998	1999	CUMULATIVE TOTAL
361499 361501 361505 361508 361512 361654 365142	CROSSLAKE TEL CO WEST CENTRAL TEL WIKSTROM TEL CO INC WINTHROP TEL WOLVERTON TEL CO INTERSTATE TELECOM COOP U S WEST, INC MN	0 8 0 50 0 0 1,296	30 0 0 20 0 0 9,376	0 0 0 0 0 0	0 0 0 0 0 0 11,584	0 0 0 0 11 0 6,133	0 0 0 0 0 0 0 6,733	0 0 0 0 0 0 6,861	30 0 0 0 0 0 0 5,129	0 0 0 0 0 0 5,693	0 0 47 0 0 0 5,896	0 0 0 0 0 0 4,121	0 0 0 0 0 5 3,516	60 8 47 70 11 5 76,818
	MINNESOTA TOTALS	1,873	11,131	11,455	12,644	12,660	38,742	35,475	8,435	7,622	14,189	15,793	6,078	176,097
280446 280447 280448 280452 280453 280454 280455 280458 280460 280462 280467 285184	MISSISSIPPI BAY SPRINGS TEL CO BRUCE TELEPHONE CO - MS CALHOUN CITY TEL CO INC DELTA TEL CO ALLTEL MISSISSIPPI FRANKLIN TEL CO - MS FULTON TEL CO CENTURY - N MISSISSIPPI FRONTIER-MISSISSIPPI MOUND BAYOU TEL & CO SMITHVILLE TEL CO BELLSOUTH-MS	30 0 0 15 0 15 0 152 22 22 0 21,039	30 0 0 0 0 3 0 66 110 52 30 0 39,221	60 0 0 0 159 0 0 396 189 0 0 28,729	0 0 0 0 21 0 506 0 0 25,750	0 0 0 0 84 0 0 143 0 0 17,516	0 0 0 0 14 0 0 44 0 0 0	0 0 0 0 147 0 0 44 0 0 80,965	0 0 0 0 21 0 0 22 0 12 0 94,934	0 0 0 0 0 0 0 22 0 25 0	0 0 0 0 21 0 0 66 0 42 0 30,904	0 0 0 90 91 191 0 132 0 0 37,798	0 60 15 30 740 45 0 88 0 0 30 23,639	120 60 15 135 1,301 251 66 1,573 393 131 30 513,735
	MISSISSIPPI TOTALS	21,273	39,512	29,533	26,277	17,743	45,472	81,156	94,989	67,873	31,033	38,302	24,647	517,810
420463 421186 421759 421759 421846 421859 421865 421874 421882 421885 421888 421890 421901 421901 421917 421922 421927 421928 421931 421931 421932 421936 421936 421936 421936 421937 421936	MISSOURI BPS TEL CO GTE NORTH - MO IAMO TEL CO - MO CRAW-KAN TEL COOP-MO KS ST DBA GTE E. MO CONT MO DBA GTE MO BOURBEUSE TEL CHARITON VALLEY TEL CITIZENS TEL HIGGINSVILLE, MO ELLINGTON TEL CO FIDELITY TEL CO ALLTEL MISSOURI GRAND RIVER MUT-MO GREEN HILLS TEL CORP KINGDOM TELEPHONE CO MID-MISSOURI TEL CO CONTEL MO DBA GTE MO NEW FLORENCE TEL CO MODERN TELECOMMUNICATIONS NE MISSOURI RURAL LATHROP TEL COMPANY PEACE VALLEY TEL CO STELVILLE TEL EXCH INC SPRINT - MISSOURI INC SOUTHWESTERN BELL-MO	0 0 0 1,415 312 14 15 14 0 69 359 67 6 9 8 1,255 0 0 0 8 8 4 0 6 5,607 23,393	0 272 0 0 1,522 383 14 4 20 7 28 865 162 0 0 7 1,712 0 0 0 16 4 0 0 18 8,744 28,286	0 104 10 11 217 277 0 8 0 42 0 531 65 3 0 0 768 20 0 0 0 0 9 5,102 12,593	0 115 0 0 198 180 0 8 0 20 0 0 373 51 1 0 1 844 0 0 0 0 6 3,722 9,096	0 38 0 0 318 174 0 8 6 0 0 0 490 50 0 0 4,246 0 0 0 0 4,246 0 0 0 0 4,246	0 202 0 0 687 240 0 0 0 1 1 0 290 7 0 0 0 15,374 0 0 0 0 0 5 0 0 0 0 0 0 0 0 0 0 0 0 0	0 266 0 0 0 539 178 0 0 0 0 0 290 7 7 0 0 0 10,546 0 0 0	0 2222 0 0 0 191 0 4 4 0 0 0 241 15 0 0 0 737 0 0 0 0 3,510 7,270	0 51 0 0 111 70 0 0 21 0 0 166 29 0 0 0 124 0 0 0 0 3,557 6,279	0 362 0 0 287 0 0 0 0 0 0 164 7 0 0 296 0 0 0 0 0 297	41 691 0 0 25 532 0 0 42 0 240 93 7 0 0 556 0 0 0 1,055 80,484	185 297 0 0 0 320 0 26 0 391 214 21 0 0 0 829 0 12 20 0 0 829	226 2,620 10 11 4,932 3,144 28 47 129 70 728 4,076 488 10 9 16 37,287 20 24 8 12 39 49,056 209,253
	MISSOURI TOTALS	32,561	42,064	19,760	14,615	17,047	27,775	23,702	12,190	10,308	9,880	83,766	18,640	312,308
482235 482241 482244 482246 482247 482250 482251 482252 482255 482255 48236 483308 483308 483310 484322	MONTANA BLACKFOOT TEL COOP HOT SPRINGS TEL CO LINCOLN TEL CO INC MID-RIVERS TEL COOP NEMONT TEL COOP-MT CENTURYTEL OF MT (NW TEL SYSTEM, INC) PROJECT TEL CO RANGE TEL COOP-MT RONAN TEL CO A MT CORP 3 RIVERS TEL COOP TRIANGLE TEL COOP GTE NORTHWEST INC-MT CLARK FORK TELECOM CENTRAL MONTANA CITIZENS-MONTANA	0 0 0 0 0 0 0 0 0 0 0 0	212 0 0 76 0 0 0 0 0 0 0 0 0 0 0 0 0 0 0 0	315 0 0 0 0 0 0 0 0 0 0 0 0 0 0 0 0 0 0 0	275 0 0 0 0 0 0 0 0 0 0 0 0 120 117 0 0	350 0 47 0 0 0 0 0 0 0 0 0	486 49 8 103 0 698 0 0 0 0 258 520 0 0	248 0 0 0 13 0 3,744 36 0 0 51 573 470 321 106 0	291 0 0 64 0 3,885 0 0 0 228 316 0 233 160	553 0 0 281 0 4,296 0 1,225 0 315 457 0 426 0	199 0 0 141 0 3,876 0 800 0 152 267 0 180 1,170 3,859	300 15 0 89 871 3,804 975 552 1,379 600 0 549 636 291	194 36 0 0 1,521 4,802 234 700 624 1,679 1,062 0 955 618	3,423 100 55 767 2,392 25,105 361 3,700 1,176 3,804 2,037 2,664 2,690 5,222

TABLE 2.10 LINKUP PAYMENTS BY STUDY AREA

STUDY AREA	NAME	1988	1989	1990	1991	1992	1993	1994	1995	1996	1997	1998	1999	CUMULATIVE TOTAL
485104	US WEST - MT	19,055	35,525	35,260	24,642	24,178	24,353	14,164	7,801	16,728	13,660	12,204	7,978	235,548
	MONTANA TOTALS	19,715	35,833	35,615	25,154	25,074	26,475	19,726	13,413	24,502	24,304	22,356	20,819	292,986
371186	NEBRASKA GTE NORTH - NE	0	33	638	951	461	175	155	135	119	1,260	2,060	1,052	7,039
371516	ARAPAHOE TEL CO	0	0	0	0	0	0	0	0	0	1,200	51	67	118
371517	ARLINGTON TEL CO	0	Ö	Ō	Ō	Ö	Ō	0	Ō	Ō	0	14	0	14
371524	BLAIR TEL CO	56	0	0	0	0	0	0	0	0	0	84	14	154
371525	3 RIVER TELCO	0	0	0	0	0	0	0	0	0	0	26	0	26
371530 371532	CONSOLIDATED TELCO CONSOLIDATED TEL CO - NE	0	0	0	0	0	0	0	0	0	0	10 20	0 20	10 40
371534	COZAD TEL CO	Ö	ő	Ö	Õ	Ö	ő	ő	ő	Ö	ő	21	21	42
371536	CURTIS TEL CO	0	0	0	0	0	0	0	0	0	0	122	20	142
371542	EASTERN NEBRASKA TEL	56	14	0	0	0	0	0	0	0	0	56	42	168
371553 371555	GLENWOOD TEL MEMBER HAMILTON TEL CO	0	0	0	0	0	0	0	0	0	0 40	18 120	9 36	27 196
371558	HEMINGFORD COOP TEL	0	0	0	0	0	0	0	0	0	0	120		13
371559	HENDERSON COOP TEL CO	Ö	3	Ö	Ö	Ö	ő	Ö	ő	Ö	Ö	0	ő	3
371561	HERSHEY COOP TEL CO	0	0	0	0	0	0	0	40	0	0	21	18	79
371562	HOME TEL CO - NE	0	0	0	0	0	0	0	0	0	0	31	0	31
371563 371565	HOOPER TEL CO K & M TEL CO INC	0	10 0	11 0	0	0	0	0	0	0	0	20 9	0	41
371565	ALLTEL (ALIANT)	1,638	1,921	3,962	5,439	5,702	2,682	2,090	974	669	538	407	10,153	36,175
371574	NEBRASKA CENTRAL TEL	0	0	0	0,400	0	0	0	0	0	0	13	88	101
371576	NORTHEAST NEBRASKA TEL CO	0	0	0	0	0	0	0	0	0	0	0	15	15
371576	NEBCOM	0	0	0	0	0	0	0	0	0	0	30	0	30
371577	GREAT PLAINS COMMUN	0	24	24	0	0	0	0	0	0	0	616	350	1,014
371581 371582	PIERCE TEL CO PLAINVIEW TEL	0	0	0	0	0	0	5 0	5 0	0	0	0 36	0	10 36
371586	ROCK COUNTY TEL	0	Ö	Ö	0	Ö	0	0	0	0	14	14	0	28
371591	SE NEBRASKA TEL CO	36	99	63	135	63	54	50	80	10	20	330	350	1,290
371592	STANTON TELECOM INC	0	0	0	0	0	0	0	0	0	0	10	0	10
371595	SPRINT/UNITED OF WEST	906 0	1,353 0	666 0	1,172 0	987 0	719 0	1,241	725 0	519 0	409	1,080 0	1,193	10,970
371597 375143	WAUNETA TEL CO US WEST - NE	761	3,539	2,600	3,570	8,169	8,320	0 5,460	4,933	3,936	2,124	3,352	19 4,803	19 51,567
070140	NEBRASKA TOTALS	3,453	6,996	7,964	11,267	15,382	11,950	9,001	6,892	5,253	4,391	8,584	18,270	109,403
	NEVADA	3,433	0,550	7,304	11,207	10,002	11,330	3,001	0,032	5,255	4,551	0,304	10,270	103,403
552223	GEM STATE UTIL-NV	0	41	0	0	0	0	0	0	0	0	0	0	41
552302	CONTEL OF CALIF-NV	0	40	660	780	760	440	320	319	0	0	180	3,840	7,339
552304	ALLTEL NEVADA-NORTH	0	0	0	0	0	66	87	109	0	Ō	0	0	262
552348	SPRINT/CENTRAL - NEVADA	0	170	327	854	1,250	5,035	4,779	4,981	6,436	4,325	0	0	28,157
552349	CHURCHILL COUNTY TEL	0	0	0	529	1,105	1,032	910	616	668	440	755 454	579	6,634
552351 552353	LINCOLN CTY TEL SYS MOAPA VALLEY TEL CO	0	0 139	0 58	0 174	0 230	0 48	0 48	0 62	0 42	0 41	154 265	153 284	307 1,391
552356	RIO VIRGIN TEL CO	0	0	0	0	0	0	0	0	0	0	27	112	139
553304	HUMBOLDT TEL CO	0	0	Ö	0	0	Ō	Ō	Ö	0	Ō	290	124	414
554431	CITIZENS-NV-NORTH	0	0	0	0	0	0	0	0	18	34	217	316	585
554432	CITIZENS-NV-SOUTH NEVADA BELL	0	0	0	7 001	0	0	0	0	4 6,277	0 3,765	14	15	33 96,574
555173		•		1,959	7,001	7,654	8,486	5,694	5,604			0	50,134	
	NEVADA TOTALS	0	390	3,004 0	9,338 0	10,999 0	15,107	11,838	11,691	13,445	8,605	1,902	55,557	141,876
120039	NEW HAMPSHIRE GRANITE STATE TEL	0	40	0	0	0	0	0	0	0	0	32	0	72
120039	CONTEL NH DBA GTE NH	0	102	39	107	480	24	29	0	0	0	0	0	781
120045	KEARSARGE TEL CO	Õ	0	0	12	0	0	0	Ö	ő	ő	11	55	78
120047	MERRIMACK COUNTY TEL	0	0	0	0	0	0	0	0	0	0	26	18	44
120049	UNION TEL CO	0	15	0	0	0	0	0	0	0	0	52	78 103	145
123321 125113	MCTA INC BELL ATLANTIC NORTH - NH	40	0 6,950	0 8,471	21,301	0 35,848	44,175	42,117	0 32,147	30,530	0 31,583	312 25,722	192 26,407	504 305,291
	NEW HAMPSHIRE TOTALS	40	7,107	8,510	21,420	36,328	44,199	42,146	32,147	30,530	31,583	26,155	26,750	306,915
	NEW JERSEY													
160135	WARWICK VALLEY - NJ	0	16	0	0	0	0	0	0	0	0	0	0	16
160138	SPRINT/UNITED TEL CO - NJ BELL ATLANTIC - NJ	72 25.951	36	66	140	159	237	153	89 9.017	39 4 056	68 3,776	114	68	1,241 144,258
165120		25,851	9,180	10,689	11,914	14,343	11,508	11,661	8,017	4,956		22,388	9,975	
	NEW JERSEY TOTALS	25,923	9,232	10,755	12,054	14,502	11,745	11,814	8,106	4,995	3,844	22,502	10,043	145,515

TABLE 2.10 LINKUP PAYMENTS BY STUDY AREA

STUDY AREA	NAME	1988	1989	1990	1991	1992	1993	1994	1995	1996	1997	1998	1999	CUMULATIVE TOTAL
	NEW MEXICO						<u> </u>				<u> </u>			
492080	GTE SOUTHWEST INC-NM	0	0	1,234	3,997	6,440	5,472	1,379	6,430	4,205	10,149	13,490	3,255	56,051
492176	VALLEY TEL COOP - NM	0	0	0	0	0	0	0	0	0	0	43	15	58
492177 492259	CON. WEST DBA GTE NM BACA VALLEY TEL CO	420 0	480 0	1,410 0	5,460 0	11,460 0	104,016 0	92,253 0	944 0	1,264 72	1,460 15	939 15	2,225 83	222,331 185
492263	LA JICARITA RURAL TEL COOP	ő	Ö	Ö	ő	ő	Ö	ő	ő	167	123	408	502	1,200
492264	LEACO RURAL TEL COOP	0	0	0	0	0	0	0	0	0	0	387	69	456
492265 492268	TULAROSA BASIN TEL. WESTERN NEW MEXICO TEL CO	0 38	0	0 304	0 435	0 521	0 698	0 893	0 1.561	38 1,681	392 1,382	447 1,539	588 2,034	1,465 11,086
492270	PENASCO VALLEY COOP	0	0	0	0	0	0	0	209	121	299	440	405	1,474
492272	ROOSEVELT CNTY RURAL	0	0	0	0	0	0	0	0	0	625	1,571	1,370	3,566
492274 494449	CENTURYTEL OF SW - NM NAVAJO COMMUN-NM	0	0	0	0	0	0	0	0 0	0	63 0	166 8	392 238	621 246
495105	US WEST - NM	38,000	61,125	76,250	97,575	133,950	194,775	168,168	122,715	129,690	113,685	97,215	103,125	1,336,273
	NEW MEXICO TOTALS	38,458	61,605	79,198	107,467	152,371	304,961	262,693	131,859	137,238	128,193	116,668	114,301	1,635,012
150071	NEW YORK ARMSTRONG TEL CO-NY	19	82	1,428	882	1,188	1,200	1,893	2,913	2,785	2,812	3,038	1,807	20,047
150073	BERKSHIRE TEL CO	0	5	0	0	0	0	0	0	0	0	0	0	5
150077	CHAMPLAIN TEL CO	0	0	4,352	5,875	6,345	539	0	0	0	0	0	0	17,111
150078 150079	CHAUTAUQUA & ERIE CHAZY & WESTPORT	0 24	1,022 78	2,457 30	3,119 54	3,381 50	3,460 70	4,043 49	2,518 87	1,461 564	1,295 490	1,241 471	1,046 326	25,043 2,293
150081	CITIZENS HAMMOND NY	16	0	40	0	0	0	0	0	0	0	0	0	56
150084	TACONIC TEL CORP	11	27	181	159	306	1,813	2,632	2,306	2,016	1,178	1,150	1,090	12,869
150088 150089	DELHI TEL CO DEPOSIT TEL CO	0 60	0 270	12 945	0 1,099	0 1,392	12 2,119	49 2,483	186 3,678	350 2,995	237 2,060	65 0	52 995	963 18,096
150092	EDWARDS TEL CO	0	0	0	8	0	2,113	0	0,070	0	0	ő	69	77
150093	EMPIRE TEL CORP	80	22	105	86	636	943	963	1,193	1,188	1,403	1,331	888	8,838
150097 150099	GERMANTOWN TEL CO HANCOCK TEL CO	0 186	0	0 137	0 88	0 28	0 24	0 24	0 24	4 42	4 38	0	35 0	43 591
150100	FRONTIER COMM OF NY	0	90	0	0	0	0	0	0	0	0	0	0	90
150104	MARGARETVILLE TEL CO	0	0	0	0	0	0	0	0	0	0	21	9	30
150106 150107	ALLTEL NY-FULTON NEWPORT TEL CO	0	0 40	0 170	2,710 254	3,742 1,214	2,464 578	1,070 363	3,922 526	671 277	453 275	1,002 282	1,140 78	17,174 4,057
150107	NICHOLVILLE TEL CO	0	85	296	816	425	255	289	119	136	150	294	322	3,187
150109	ALLTEL NY-JAMESTOWN	0	.0	0	2,291	3,624	2,153	1,888	4,897	2,397	762	1,134	1,331	20,477
150111 150112	ONEIDA COUNTY RURAL ONTARIO TEL CO	0	17 0	41 25	120 57	138 88	253 88	147 276	219 242	230 240	326 179	199 180	72 185	1,762 1,560
150112	ALLTEL NY- RED JACKET	0	0	0	77	106	15	61	45	0	0	0	45	349
150114	ORISKANY FALLS TEL	0	222	0	0	0	0	0	0	. 0	0		0	222
150116 150118	PATTERSONVILLE TEL PORT BYRON TEL CO	0	60 0	121 0	103 0	103	19 0	103 0	123 114	116 84	125 80	117 68	60 32	1,050 378
150121	FRONTIER-ROCHESTER	2,870	20,442	59,905	78,880	98,809	99,411	65,291	54,803	36,614	33,169	34,001	38,036	622,231
150122	FRONTIER-SENECA GORHAM	120	191	0	0	0	_ 1	0	0	0	0	0	0	312
150129 150131	TOWNSHIP TEL CO TRUMANSBURG HOME TEL	0	27 112	0 409	54 207	29 55	705 97	660 178	885 149	1,050 231	875 715	500 978	302 754	5,087 3,885
154532	CITIZENS OF NY - UPSTATE	ő	0	0	0	0	0	775	897	371	1,033	3,504	3,366	9,946
154533	CITIZENS OF NY - RED HOOK	0	0	0	0	0	0	60	0	20	79	40	198	397
154534 155130	CITIZENS OF NY - WESTERN CO BELL ATLANTIC dba NY TEL CO	0	0 1,003,509	0 4,412,860	0 5,865,665	0 6,489,869	0 7,126,894	11 8,037,053	80 8,892,229	45 9,532,861	146 5,556,310	334 5,430,704	470 1,417,782	1,086 63,765,736
155130	MCIMETRO ACCESS TRANSMISSION SVCES	ő	0	0	0	0,400,000	0	0,007,000	0	0	0	0	109	109
	NEW YORK TOTALS	3,386	1,026,301	4,483,514	5,962,604	6,611,528	7,243,113	8,120,361	8,972,155	9,586,748	5,604,194	5,480,654	1,470,599	64,565,157
230468	NORTH CAROLINA ATLANTIC MEMBERSHIP	0	0	0	0	0	0	0	0	0	0	22	0	22
230400	SPRINT/CAROLINA TEL CO	161,357	44,935	19,574	22,309	20,763	13,909	7,449	4,025	2,268	913	6,676	8,051	312,229
230471	SPRINT/CENTRAL - NC	6,659	3,179	1,699	1,706	1,652	1,441	1,114	1,520	1,574	1,612	1,755	2,108	26,019
230473 230474	CITIZENS TEL CO - NC CONCORD TEL CO	354 299	305 119	313 97	684 32	778 32	666 64	475 75	403 48	201 0	127 0	201 256	530 385	5,037 1,407
230476	ALLTEL CAROLINA-NO	853	665	574	651	603	874	484	20	70	116	1,578	4,395	10,883
230478	ELLERBE TEL CO	30	0	10	1	2	1	1	0	0	0	505	456	1,006
230479 230483	GTE SOUTH INC - NC LEXCOM TEL CO	2,450 442	1,745 215	2,380 117	2,971 117	4,310 141	3,582 150	4,039 235	2,777 75	1,261 33	1,630 43	3,248 44	3,598 304	33,991 1,916
230485	MEBTEL, INC	69	33	0	0	0	0	0	0	0	0	10	0	112
230491	NORTH STATE TELEPHONE CO	216	39	6	32	72	40	0	23	15	16	64	272	795
230494	PINEVILLE TEL CO	42	0	0	0	0	0	0	0	0	0	0	0	42
230496 230500	RANDOLPH MEMBERSHIP SERVICE TEL CO	40 12	0 12	10 0	0 0	0 0	0 15	0 0	0 0	0	0	0	0 12	50 51
230501	SKYLINE MEMBERSHIP	247	241	46	132	103	97	82	182	64	66	189	429	1,878

TABLE 2.10 LINKUP PAYMENTS BY STUDY AREA

STUDY AREA	NAME	1988	1989	1990	1991	1992	1993	1994	1995	1996	1997	1998	1999	CUMULATIVE TOTAL
230502	STAR TEL MEMBERSHIP CORP	168	204	96	84	99	48	77	120	192	52	60	387	1,587
230503	SURRY MEMBERSHIP	0	0	0	0	0	0	0	0	0	0	30	0	30
230505 230509	TRI-COUNTY TEL MEMB CORP - NC CONTEL NC DBA GTE NC	0 546	0 1,725	0 1,334	0 1,441	0 1,051	0 1,628	0 2,964	0 2,362	0 2,353	0 3,560	0 6,928	18 6,885	18 32,777
230511	YADKIN VALLEY TEL MEMB CORP	0	0	0	0	0	0	0	0	2,333	0,300	273	42	315
235193	BELLSOUTH-NC	35,831	13,073	5,046	3,645	3,155	1,527	2,723	2,403	1,479	585	16,706	23,472	109,645
	NORTH CAROLINA TOTALS	209,615	66,490	31,302	33,805	32,761	24,042	19,718	13,958	9,510	8,720	38,545	51,344	539,810
381447	NORTH DAKOTA NORTH DAKOTA TEL CO	228	286	515	589	713	500	152	342	228	13,332	2,128	2,125	21,138
381509	WOLVERTON TEL CO	0	0	0	14	0	0	0	0	0	0	2,120	2,123	14
381604	BEK COMM. COOP	59	0	0	0	0	0	0	0	0	64	0	0	123
381607 381610	CONSOLIDATED TELCOM DAKOTA CENTRAL COOP	0	0	13 22	0	0	25 0	0	25 0	0	0 81	480 30	504 0	1,047 133
381610	DAKOTA CENTRAL TELECOM 1 INC	0	0	0	0	0	0	0	0	0	0	90	0	90
381611	DICKEY RURAL COOP	0	0	0	0	0	0	0	0	0	1,575	0	0	1,575
381611 381614	DICKEY RURAL COMMUNICATIONS	0	0	0	0	0	0	0	0	0	0	0	20 0	20
381614	POLAR TELECOMMUNICATIONS GRIGGS COUNTY TEL CO	0	0	0	0	0	0	0	0	0	100	0	38	100 38
381616	INTER-COMMUNITY TEL CO II	Ö	Ö	ő	ő	Ö	Ö	Ö	Ö	Ö	Ő	ő	35	35
381617	MIDSTATE TEL CO	0	0	0	0	0	0	0	0	0	0	30	20	50
381622 381625	MOORE & LIBERTY TEL NORTHWEST COMM COOP	25 0	0	0	12 0	0	0	0	0	0	39 0	0 10	0 30	76 40
381630	POLAR COMM MUTUAL AID CORP	21	24	12	99	53	34	68	52	58	0	38	13	472
381631	RED RIVER RURAL TEL	0	0	0	0	0	0	0	0	0	0	9	0	9
381632	RESERVATION TEL COOP	89 0	231 0	195 0	36 0	202	249	36 0	90	54	0	0	0	1,182 680
381636 381636	UNITED TEL MUTUAL AID CORP TURTLE MOUNTAIN COMMUNICATIONS	0	0	0	0	126 0	229 0	0	113 0	167 0	45 0	0	45	45
381637	W RIVER TELECOM	Ö	Ö	ő	ő	Ö	Ö	Ö	Ö	Ö	16	ő	0	16
381638	MIDSTATE COMM	0	0	0	0	0	0	0	0	0	0	0	20	20
383303 385144	SRT COMM INC US WEST - ND	0 2,250	7 6,945	65 4,260	1,544 3,888	1,311 3,308	2,158 3,487	2,096 3,182	1,728 3,286	953 2,031	794 1,876	1,469 18,742	916 12,591	13,041 65,846
363144	NORTH DAKOTA TOTALS	2,672	7,493	5,082	6,182	5,713	6,682	5,534	5,636	3,491	17,922	23,026	16,357	105,790
	NORTHERN MARIANA ISLANDS	2,072	7,400	0,002	0,102	0,710	0,002	0,004	0,000	0,401	17,522	20,020	10,001	100,700
653700	MICRONESIAN TELECOM CORP	0	0	0	0	0	0	0	0	0	0	5,887	11,435	17,322
	NORTHERN MARIANA ISLANDS TOTALS	0	0	0	0	0	0	0	0	0	0	5,887	11,435	17,322
300586	OHIO THE ARTHUR MUTUAL	27	0	0	0	0	0	0	0	0	0	0	0	27
300588	AYERSVILLE TEL CO	0	0	0	51	23	0	0	99	100	24	92	0	389
300589	BASCOM MUTUAL TEL CO	Ö	Ö	Ö	0	30	Ö	Ö	0	0	0	0	ő	30
300590	BENTON RIDGE TEL CO	0	0	0	0	0	0	0	0	0	0	0	9	9
300594 300597	CHAMPAIGN TEL CO THE CHILLICOTHE TEL	0 1,516	809	0 1,027	640 6,640	1,343 13,521	1,462 14,365	1,656 12,600	1,361 12,820	1,380 11,270	1,805 12,283	2,421 15,585	2,171 11,987	14,239 114,423
300598	MCCLURE TEL CO	0	0	0	0,040	419	115	80	25	30	40	45	30	784
300606	CONNEAUT TEL CO	0	0	0	0	0	0	0	0	0	0	95	37	132
300607 300609	CONTINENTAL OF OHIO DOYLESTOWN TEL CO	0	0	0	27 0	0 195	0 90	0 270	0 180	0 180	0 60	432 225	34 105	493 1,305
300609	FARMERS MUTUAL TEL	0	0	0	0	30	0	0	0	0	0	0	0	30
300613	LITTLE MIAMI COMM.	176	46	0	62	0	0	0	0	0	0	0	0	284
300615	GTE NORTH - OH CENTURYTEL-OH	65,757	83,081	56,072	65,479	45,312	26,681	24,924	32,375	12,397	7,906	26,478	4,102	450,564
300630 300634	MINFORD TEL CO	132 0	579 598	335 1,004	4,706 998	9,694 2,229	13,120 1,470	13,433 652	9,740 444	10,191 408	10,170 949	0 1,224	0 1,523	72,100 11,499
300645	OAKWOOD TEL CO	52	26	15	312	362	56	0	0	0	0	0	6	829
300649	ORWELL TEL CO	0	0	0	60	298	240	320	480	230	260	180	160	2,228
300650 300656	THE OTTOVILLE MUTUAL TEL CO SHERWOOD MUTUAL TEL ASSN	0	20 0	0	0	0	0	8 0	0	16 0	0	8 70	0 20	52 97
300658	SYCAMORE TEL CO	0	0	0	15	0	0	0	0	0	0	0	0	15
300659	TELEPHONE SERVICE CO	0	0	0	0	. 34	84	180	172	211	484	713	506	2,384
300661 300662	SPRINT/UNITED - OHIO VANLUE TEL CO	3,658 0	6,128 0	6,694 0	20,880 180	74,169 0	79,797 90	66,646 0	48,580 0	35,031 0	27,913	16,526 0	7,112 12	393,134 282
300662	WABASH MUTUAL TEL CO	0	0	0	180 0	130	90 76	61	0	0	0	0 20	12 0	282 287
300665	ALLTEL OHIO INC	1,419	1,263	356	797	0	0	0	Ö	0	ő	2,422	5,646	11,903
300666	WESTERN RESERVE TEL	1,803	1,902	1,130	519	0	0	0	0	0	0	2,607	4,968	12,929
305062 305150	CINCINNATI BELL-OH AMERITECH - OH (OHIO BELL TEL CO)	1,368 121,235	1,855 129,887	2,146 135,654	6,301 204,330	35,389 467,621	55,121 582,815	60,812 508,692	50,001 359,397	39,785 283,567	34,159 278,130	58,761 194,108	46,987 307,861	392,685 3,573,297
	OHIO TOTALS	197,143	226,194	204,433	311,997	650,806	775,582	690,334	515,674	394,796	374,183	322,012	393,276	5,056,430

TABLE 2.10 LINKUP PAYMENTS BY STUDY AREA

STUDY AREA	A NAME	1988	1989	1990	1991	1992	1993	1994	1995	1996	1997	1998	1999	CUMULATIVE TOTAL
431704 431788 431965 431977 431981 431984 431985 432010 432011 432016 432016 432018 432022 432080 432141 435215	OKLAHOMA  LAVACA TEL CO-OK d/b/a PINNACLE KANOKLA TELEPHONE - OK ALLTEL OKLAHOMA INC CENTRAL OKLAHOMA TEL CO CHEROKEE TEL CO CHOUTEAU TEL CO OKLAHOMA COMM SYSTEM CROSS TEL CO MID-AMERICA TEL INC OKLAHOMA ALLTEL, INC PANHANDLE TEL COOP EAGLENET PIONEER TEL COOP INC SALINA-SPAVINAW TEL GTE SOUTHWEST - OK SANTA ROSA TEL COOP SOUTHWESTERN BELL-OK	0 0 0 0 0 0 0 0 0 0	0 0 0 0 0 0 0 0 0	0 0 112 0 0 0 0 42 0 276 18 0 0 728	0 0 333 0 0 0 0 331 56 0 1,255 108 0 0 0 671 0	0 0 140 0 0 0 30 42 0 689 53 0 0 0 151 26	0 0 42 0 0 0 0 60 15 0 784 0 0 0 0 386 0	0 0 354 0 0 0 24 0 0 1,288 17 0 0 0 2 2 2	0 0 141 0 0 0 69 0 1,084 52 0 0 88 2,881 0	0 0 163 0 0 0 40 0 0 353 221 0 0 42 4,789 0	0 0 99 0 0 0 40 0 204 205 0 0 42 16,290 0 17,028	11 16 63 0 28 11 20 14 0 74 18 120 67 0 24,227	0 0 0 127 6 0 0 29 84 13 234 0 0 39 0 2,596	11 16 1,574 6 28 11 643 253 13 6,241 692 120 106 177 52,721 22 222,724
433213	OKLAHOMA TOTALS	0	0	15,826	35,077	27,986	28,251	23,936	20,142	22,082	33,908	47,878	30,271	285,357
532304 532369 532361 532363 532363 532364 532375 532376 532377 532378 532384 532385 532386 532387 532387 532387 532387 532387 532387 532387 532389 532390 532391 532392 532393 532394 532394 532395 532397 532397 532397 532397 532397 532397 532397 532397 532397 532397 532397 532400 532416 532416 532416 533401 535163	OREGON ALLTEL OREGON BEAVER CREEK COOP CENTURYTEL OF E OREGON CANBY TEL ASSN CLEAR CREEK MUTUAL TEL CO COLTON TEL CO EAGLE TEL SYSTEMS CASCADE UTIL INC ROOME TELECOMM INC HELIX TEL CO HOME TELECOMM INC HELIX TEL CO HOME TELECOMM INC HELIX TEL CO MONITOR COOP TEL MONROE TELEPHONE CO MT. ANGEL TEL CO MONITOR COOP TEL MONROE TELEPHONE CO MT. ANGEL TEL CO OREGON TEL COO OREGON TEL COOP OREGON-IDAHO UTILITY PEOPLES TEL CO-OR PINE TEL SYSTEM PIONEER TEL COOP ST PAUL COOP ASSN SCIO MUTUAL TEL ASSN STAYTON COOP TEL CO GTEN STAYTON COOP GT PAUL COOP GT P	176 0 466 18 0 0 97 0 0 0 0 0 0 0 0 0 0 10 8 0 10 0 27,480 27 0 3,762	275 15 2,088 18 14 0 0 139 0 0 0 0 36 0 0 0 0 0 0 139 0 0 139 100 139 2,089 109 1,600 138 0 3,918	440 4,290 16 14 0 0 28 0 0 0 0 54 0 0 30 0 0 0 30 0 0 0 30 0 0 30 0 0 30 0 0 30 0 0 0 0 0 0 0 0 0 0 0 0 0	514 0 3,264 9 14 0 0 175 0 0 0 0 0 12 0 0 0 0 0 10 18 0 0 0 0 10 10 10 10 10 10 10 10 10 10 1	500 1,535 27 1 0 10 162 0 0 12 0 93 15 0 0 0 62 0 0 0 30 0 0 5 30 0 0 5 5 0 0 0 0 0 0 0 0 0 0 0 0 0	737 0 1,314 27 13 8 4 147 0 0 24 0 0 84 0 0 90 0 8 8 0 0 0 0 160 0 0 160 0 0 9,555 287 0 0 27,384	1,084 0 1,347 36 0 8 0 219 15 0 24 4 78 15 14 60 0 0 152 17 0 11 7,026 0 12,477 637 0 31,170	550 0 1,001 36 0 0 0 206 0 3 54 168 155 29 0 0 0 0 0 0 0 150 0 0 150 0 0 150 0 0 0 150 0 0 0 150 0 0 0 0 0 0 0 0 0 0 0 0 0	0 0 1,227 18 0 0 0 124 0 0 0 188 62 15 0 0 0 0 0 0 0 0 0 0 0 0 0 0 0 0 0 0	0 0 1,827 9 0 0 0 41 0 0 89 14 39 0 0 0 0 0 0 0 0 0 0 14 15 0 0 0 0 0 0 0 0 0 0 0 0 0 0 0 0 0 0	0 0 1,555 81 0 8 0 138 0 0 14 120 0 0 24 0 0 0 120 0 0 9,885 1,343 714 27,438	0 0 3,331 27 0 8 8 60 126 0 0 89 0 0 150 28 0 0 0 215 0 0 215 2,252 2,252 0 9,570 1,513 9,24 21,420	4,276 15 23,245 322 566 32 74 1,602 15 3 310 3822 589 74 28 900 28 150 17 78 5 5 1,126 11 114 1,199 43,308 109 108,612 6,305 3,924 274,461
	OREGON TOTALS PENNSYLVANIA	33,279	10,643	23,262	22,801	31,834	46,035	54,485	57,728	53,338	51,816	46,222	39,955	471,398
170145 170149 170151 170152 170156 170157 170161 170162 170168 170168 170170 170170	THE BENTLEYVILLE TEL FRONTIER-BREEZEWOOD BUFFALO VALLEY TEL FRONTIER-CANTON CITIZENS - KECKSBURG CITIZENS UTIL OF PA C-TEC CORP/COMMONWEALTH TEL CONESTOGA TELEPHONE & TEL DENVER & EPHRATA (D & E TELEPHONE) FRONTIER-PA GTE NORTH INC - PA CONTEL PA DBA GTE PA HICKORY TEL CO	37 18 0 0 0 285 569 38 222 0 0 0	69 0 0 0 756 1,510 23 149 0 1,578 0	252 0 0 0 1,801 7,995 271 786 66 10,176 0	173 0 0 0 1,986 8,344 212 886 11 10,441 0	286 0 0 0 1,535 8,273 38 1,719 0 15,534 1,874	402 0 0 0 1,992 7,558 130 1,325 0 41,121 2,786	936 0 0 0 1,596 5,640 253 1,742 0 44,391 1,821	737 0 0 0 0 2,185 5,426 911 1,842 0 56,670 2,012	657 0 0 0 0 0 3,749 1,032 983 0 41,177 3,775	521 0 0 0 0 0 3,433 746 416 0 28,373 3,522	451 40 190 160 32 0 2,028 240 2,670 180 22,773 6,112	518 0 102 30 0 0 0 105 1,110 30 16,532 2,778	5,036 58 292 190 32 12,136 54,525 3,999 13,850 287 288,766 24,680

TABLE 2.10 LINKUP PAYMENTS BY STUDY AREA

	STUDY AREA	NAME	1988	1989	1990	1991	1992	1993	1994	1995	1996	1997	1998	1999	CUMULATIVE TOTAL
ACCAMAZENTELO	170175		0	0	0	11	0	0	0	0	0	0	0	0	11
FROMTIER-LANGE-VORDING   0   12   22   0   0   0   0   0   0   0   0			1,539	1,102		3,335	2,515	2,237	3,202	13,353	14,026	14,910	21,008		109,359
17918    AMANDY'S MAMANTOKOCO   0   0   0   0   0   0   0   0   0							-	-				0			33
							-		-		-	0	-		36
ARRESTICASTELL COPA			-					•	-		-	0			242 20
				•			•	•				0			128
1770    1770				-			-	22		-	-	66			376
170796   FRONTIER-GOWNOTORYN   8   80   140   211   191   226   52   168   124   157   0   22   22   170797						1,040	1,233	1,112	798	958	1,233	836			10,069
1775												•			486
1771000   PALMERTONIELCO   20 0 1 10 46 10 20 10 0 0 10 50 10   10 10 10   10 10   10			-	80				296				157	•		1,454
170107    PRINSTLYAMIA TELCO				0	-	-	•	20	-	-	-	10			133 186
17/1000   PMARTHWINE DEL COTE N PA				-								8			8
170200   SQUITH (ANNAM TELL CO				76	57	38	38	601	1,987	1,643	2,206	2,651	2,811		14,479
170000   SUGAR VALEF TE.CO			0	0	0	0	455	1,052	1,498	1,691	2,010	2,740			14,716
1772019			·	•			•	•	ū	-					446
17200   VENUS TELEPHONE   30			•	•		•	•	•	•	•		•			94
PENNYLVANIA TOTALS					17,014										246,360 132
PENNSYLVANIA TOTALS								•			•	•	•		16,611,649
### PIESTO RICO ### PIESTO RICO ### PIESTO RICO															
SS3200   PRTC - CENTRAL   0			40,703	273,123	1,592,505	1,743,113	1,970,702	1,904,903	2,022,007	1,909,372	1,000,004	1,733,304	1,237,031	1,039,046	17,414,479
PUERTO RICO TOTALS	622200		0	0	0	0	0	0	0	0.500	17 151	12.000	11 112	2 600	54,852
RHODE ISLAND   1,187															660,426
Septimal		PUERTO RICO TOTALS	0	44,084	91,784	72,561	65,986	54,826	57,950	69,244	76,381	83,138	68,116	31,208	715,278
September   Sept		PHODE ISLAND													
SOUTH CAROLINA   13,313   10,921   8,431   6,569   8,591   12,625   11,591   8,632   10,102   9,074   6,348   4,064   11,002   11,003   10,005   11,003   10,005   14,000	585114		1,187	8,498	14,527	13,634	21,059	28,427	38,416	45,309	35,531	25,226	29,878	26,478	288,170
240479 GTE SOUTH - SC		RHODE ISLAND TOTALS	1,187	8,498	14,527	13,634	21,059	28,427	38,416	45,309	35,531	25,226	29,878	26,478	288,170
240479 GTE SOUTH - SC		SOUTH CAROLINA													
240506 SPRINTFUNITED CAROLINAS 11,203 13,013 10,730 10,754 12,650 14,078 14,610 7,820 1,897 144 3,068 2,217 10 240515 CHESNEE TEL CO 0 0 0 0 0 0 0 0 0 0 0 0 0 0 0 0 0 0	240479		13.313	10.921	8.431	6.569	8.591	12.625	11.591	8.632	10.102	9.074	6.348	4.064	110,261
240515 CHESTER TELCO 0 0 0 0 0 0 0 0 0 0 0 0 0 0 0 0 0 0 0															102,184
ALITELS OCARCUINA 674 485 45 14 152 131 32 0 35 14 316 788 2 240520 FARMERS TEL COOP 2,352 1,785 1,718 843 1,122 1,706 776 876 852 715 778 778 778 778 1 240521 FORT MILL TEL COO 106 142 89 53 88 142 160 89 36 18 807 930 2 240524 FORT MILL TEL CO 0 106 142 89 53 88 142 160 89 36 18 807 930 2 240524 FORT MILL TEL CO 0 0 0 0 0 0 0 0 0 0 0 0 0 6 6 6 240526 CONTEL SC dba GTE SC 0 0 57 114 98 95 210 162 348 515 713 716 365 2 240524 FORT MILL TEL COO 0 6,600 6,400 5,000 0 0 0 0 0 0 0 0 0 0 0 0 0 0 0 0		CHESNEE TEL CO		-	-	-	-	•	-	0	-	0			816
240520 FARMERS TEL COOP					•	•	•	•	•	ū	•	•	•		152
240521 FORT MILL TEL CO 106 142 89 53 88 142 160 89 36 18 807 930 240524 HEATH SPRINGS TEL CO 0 0 0 0 0 0 0 0 0 0 0 0 0 0 0 6 6 6 6										-					2,686
240524 HEATH SPRINGS TEL CO 0 0 0 0 0 0 0 0 0 0 0 0 0 0 6 6 6 240525 CONTEL SC das GTE SC 0 57 114 98 95 210 162 348 515 703 766 365 240526 CONTEL SC das GTE SC 0 57 114 98 95 210 162 348 515 703 766 365 240527 HOME TEL CO INC - SC 418 165 0 0 0 0 0 0 0 0 0 0 0 0 0 0 0 0 0 0 0															13,671 2,660
240526 CONTEL SC dbs GTE SC 0 57 114 98 95 210 162 348 515 713 716 365 240527 HOME TELC OINC- SC 418 165 0 0 0 0 0 0 0 0 0 0 0 0 0 0 0 0 0 0 0															2,000
240528 HORRY TEL COOP 6,600 6,480 4,890 5,150 6,180 6,000 6,145 3,800 3,360 4,880 7,620 7,410 6 2,40531 LANCASTER TEL CO 1,018 998 948 948 809 948 1,017 771 527 1,334 2,611 3,451 1,240532 LOCKHART TEL CO INC 0 0 0 0 0 0 0 0 0 0 0 0 0 0 0 0 0 0 0			ő	57	114	98	95	210	162	348	515	713	716		3,393
LANCASTER TEL CO			418									0			583
LOCKHART TELCO INC															68,315
240533 MCCLELLANVILLE TEL 0 0 0 0 0 0 0 0 0 0 0 0 0 0 0 0 0 0 13 30 0 0 240535 NORWAY TEL CO 0 0 0 0 0 0 0 0 0 0 0 0 0 0 0 0 0 0															15,380
240535 NORWAY TEL CO			-			-					-	•	-	-	43
240536 PALMETTO RURAL COOP 109 56 32 0 0 0 0 0 0 0 0 0 0 0 0 0 0 0 2 0			-	•	-	-	•	•	-	-	•			-	65
240538 PIEDMONT RURAL TEL COOP 333 223 224 280 280 252 336 420 532 588 443 414 240539 POND BRANCH TELC Od/b/a/ PBT TELECOM 289 514 0 0 0 0 0 0 0 0 0 0 0 0 0 0 472 462 240542 ROCK HILL TEL CO 55 766 466 330 303 265 390 317 39 177 2,028 2,528 240544 ST STEPHEN TEL CO 55 16 0 8 0 16 174 16 0 0 0 0 0 0 38 353 240550 WEST CAROLINA RURAL 351 165 160 0 8 0 16 174 16 0 0 0 0 38 353 240550 WEST CAROLINA RURAL 351 165 150 135 165 209 90 165 105 90 117 45 240546 WILLISTON TEL CO 2 218 155 84 97 0 50 50 324 238 59 39 30 245194 BELLSOUTH - SC 62,724 26,358 10,212 9,615 6,324 4,432 2,872 6,457 3,563 2,020 16,660 14,569 16 SOUTH DAKOTA  391640 BRIDGEWATER-CANISTOTA INDEP 0 0 0 0 0 0 0 0 0 0 0 0 0 0 0 0 0 0 0						-	Ö	Ö	-	-		-	-		197
240542 ROCK HILL TEL CO 627 766 466 330 303 265 390 317 39 177 2,028 2,528 240544 ST STEPHEN TEL CO 55 16 0 8 0 16 174 16 0 0 0 0 0 0 338 353 240550 WEST CAROLINA RURAL 351 165 150 135 165 209 90 165 105 90 117 45 240551 WILLISTON TEL CO 218 155 84 97 0 50 324 238 59 39 30 245194 BELLSOUTH - SC 62,724 26,538 10,212 9,615 6,324 4,432 2,872 6,457 3,563 2,020 16,660 14,569 160 245194 BELLSOUTH - SC 62,724 26,538 10,212 9,615 6,324 4,432 2,872 6,457 3,563 2,020 16,660 14,569 160 245194 BELLSOUTH - SC 62,724 26,358 10,212 9,615 6,324 4,432 2,872 6,457 3,563 2,020 16,660 14,569 160 245194 BELLSOUTH - SC 62,724 26,358 10,212 9,615 6,324 4,432 2,872 6,457 3,563 2,020 16,660 14,569 160 245194 BELLSOUTH - SC 62,724 26,358 10,212 9,615 6,324 4,432 2,872 6,457 3,563 2,020 16,660 14,569 160 245194 BELLSOUTH - SC 62,724 26,358 10,212 9,615 6,324 4,432 2,872 6,457 3,563 2,020 16,660 14,569 160 245194 BELLSOUTH - SC 62,724 26,358 10,212 9,615 6,324 4,432 2,872 6,457 3,563 2,020 16,660 14,569 160 245194 BELLSOUTH - SC 62,724 26,358 10,212 9,615 6,324 4,432 2,872 6,457 3,563 2,020 16,660 14,569 160 245194 BELLSOUTH - SC 62,724 26,358 10,212 9,615 6,324 4,432 2,872 6,457 3,563 2,020 16,660 14,569 160 245194 BELLSOUTH - SC 62,724 26,358 10,212 9,615 6,324 4,432 2,872 6,457 3,563 2,020 16,660 14,569 160 245194 BELLSOUTH - SC 62,724 26,358 10,212 9,615 6,324 4,432 2,872 6,457 3,563 2,020 16,660 14,569 160 2,450 2,4					224	280	280	252	336	420	532	588			4,325
240544   ST STEPHEN TEL CO   55   16															1,737
240546 SANDHILL TEL COOP 145 86 161 0 0 0 0 0 0 0 0 0 0 338 353 240550 WEST CAROLINA RURAL 351 165 150 135 165 209 90 165 105 90 117 45 240551 WILLISTON TEL CO 218 155 84 97 0 50 50 324 238 59 39 30 245194 BELLSOUTH - SC 62,724 26,358 10,212 9,615 6,324 4,432 2,872 6,457 3,563 2,020 16,660 14,569 16: SOUTH CAROLINA TOTALS 100,652 62,420 38,303 34,894 36,759 40,434 38,405 30,035 21,851 19,639 42,591 39,047 50 20 20 20 20 20 20 20 20 20 20 20 20 20															8,236
240550   WEST CAROLINA RURAL   351   165   150   135   165   209   90   165   105   90   117   45					-	-	•					•	•	•	285 1,083
240551 WILLISTON TEL CO															1,787
245194 BELLSOUTH - SC 62,724 26,358 10,212 9,615 6,324 4,432 2,872 6,457 3,563 2,020 16,660 14,569 16  SOUTH CAROLINA TOTALS 100,652 62,420 38,303 34,894 36,759 40,434 38,405 30,035 21,851 19,639 42,591 39,047 50  SOUTH DAKOTA  391640 BRIDGEWATER-CANISTOTA INDEP 0 0 0 0 0 0 0 0 0 0 0 0 0 0 0 0 0 0 9  391642 BALTIC TELECOM COOP. 0 0 0 0 0 0 0 0 0 0 0 0 0 0 0 0 0 0 0															1,344
SOUTH DAKOTA   391640   BRIDGEWATER-CANISTOTA INDEP   0 0 0 0 0 0 0 0 0 0 0 0 0 0 0 0 9					10,212	9,615	6,324					2,020		14,569	165,806
391640         BRIDGEWATER-CANISTOTA INDEP         0         0         0         0         0         0         0         0         0         0         9           391642         BALTIC TELECOM COOP.         0		SOUTH CAROLINA TOTALS	100,652	62,420	38,303	34,894	36,759	40,434	38,405	30,035	21,851	19,639	42,591	39,047	505,030
391642         BALTIC TELECOM COOP.         0 <td>204040</td> <td></td> <td>0</td> <td></td> <td>6</td> <td>•</td> <td>6</td> <td>_</td> <td>•</td> <td>•</td> <td>•</td> <td>•</td> <td>•</td> <td>•</td> <td>•</td>	204040		0		6	•	6	_	•	•	•	•	•	•	•
391642         EAST PLAINS TELECOM         0 <td></td> <td></td> <td>-</td> <td>-</td> <td>-</td> <td>-</td> <td>-</td> <td>•</td> <td>-</td> <td>-</td> <td>-</td> <td>-</td> <td>-</td> <td></td> <td>9</td>			-	-	-	-	-	•	-	-	-	-	-		9
391647         CHEYENNE RIVER SIOUX TRIBAL TEL AUTH         0			•	0 0	-	-	•	0	•	ŭ	-	•			32
391650 CITY OF BROOKINGS MUNICIPAL TEL DEPT 0 0 0 0 0 0 0 0 0 0 0 0 298 292 391652 DAKOTA TELECOMM GRP 0 0 0 0 0 0 0 0 0 0 0 89 190 391654 INTERSTATE TELECOM COOP 0 0 0 0 0 0 140 153			-	0	-	-	-	0	0	0	-	0			5,892
391652 DAKOTA TELECOMM GRP 0 0 0 0 0 0 0 0 0 0 0 0 89 190 391654 INTERSTATE TELECOM COOP 0 0 0 0 0 0 0 0 0 140 153			-	ŏ	-	-	-	ŏ	ő	ŏ	-	ő			590
	391652	DAKOTA TELECOMM GRP	-	0			-	-				0	89	190	279
391657 SPLITROCK TELECOM 0 0 0 0 0 0 0 534 0 30	391654 391657	INTERSTATE TELECOM COOP SPLITROCK TELECOM	0	-	0	0	-	0	0	0	0	0 534	140	153 30	293 564

TABLE 2.10 LINKUP PAYMENTS BY STUDY AREA

STUDY AREA	NAME	1988	1989	1990	1991	1992	1993	1994	1995	1996	1997	1998	1999	CUMULATIVE TOTAL
371657	SPLITROCK PROPERTIES	0	0	0	0	0	0	0	0	0	0	8	26	34
391659	GOLDEN WEST TELECOMM	0	0	0	0	0	0	0	0	0	0	132	305	437
391661	HANSON COUNTY TEL CO	0	0	0	0	0	0	0	0	0	0	0	80	80
391661	HANSON COMM dba MCCOOK	0	0	0	0	0	0	0	0	0	0	32	173	205
391664	JAMES VALLEY COOP	0	0	0	0	0	0	0	0	0	25	0	25	50
391664	ACCENT COMMUNICATIONS	0	0	0	0	0	0	0	0	0	0	75	0	75
391667	KADOKA TEL	0	0	0	0	0	0	0	0	0	0	210	75	285
391668	KENNEBEC TEL CO	0	0	0	0	0	0	0	0	0	0	30	105	135
391669 391670	MCCOOK COOP TEL CO MIDSTATE COMMUNICATIONS	0	0	0	0	0	0	0	0	0	0	16 114	64 69	80 183
391671	WEST RIVER TELECOMM. COOP (MOBRIDGE)	0	0	0	0	0	0	0	0	0	38	0	09	38
391674	ROBERTS COUNTY COOP	0	0	0	0	0	0	0	0	0	0	39	0	39
391674	RC COMMUNICATIONS	Ö	Ō	Ö	Ö	Õ	Ō	Ō	Ö	Ō	Ö	112	125	237
391676	SANBORN TEL COOP	0	0	0	0	0	0	0	0	0	0	50	130	180
391676	SANCOM	0	0	0	0	0	0	0	0	0	0	180	58	238
391680	SULLY BUTTES TEL	0	0	0	0	0	0	0	0	0	0	501	679	1,180
391682	TRI-COUNTY TELCOM	0	0	0	0	0	0	0	0	0	0	9	9	18
391684	UNION TELEPHONE COMPANY	0	0	0	0	0	0	0	0	0	0	0	9	9
391685	VALLEY TELECOMM.	0	0	0	0	0	0	0	0	0	0	59	0	59
391686 391688	VIVIAN TELEPHONE CO WESTERN TEL	0	0	0	0	0	0	0	0	0	0	263 30	229 10	492 40
391688	STATELINE TELECOMM INC	0	0	0	0	0	0	0	0	0	0	90	10	90
395145	US WEST - SD	3,029	18,167	9,368	7,755	7,685	6,349	5,641	4,614	2,765	1,660	24,940	15,641	107,614
000110	SOUTH DAKOTA TOTALS	3,029	18,167	9,368	7,755	7,685	6,349	5,641	4,614	2,765	2,257	29,490	22,401	119,521
	TENNESSEE	0,020	10,107	0,000	1,700	7,000	0,040	0,041	4,014	2,700	2,201	25,450	22,401	110,021
290280	ARDMORE TEL CO	14	14	220	0	0	0	0	0	0	0	0	0	248
290552	CENTURY - ADAMSVILLE	0	216	198	234	270	126	90	90	72	90	54	270	1,710
290553	BEN LOMAND RURAL TEL COOP	0	405	72	144	541	336	430	460	462	356	1,317	2,072	6,595
290554	BLEDSOE TEL COOP	0	367	48	103	0	0	0	0	0	0	42	922	1,482
290557	CENTURY - CLAIBORNE	Ö	197	320	257	242	153	91	75	105	75	241	623	2,379
290559	CONCORD TEL EXCHANGE	0	25	23	37	0	0	0	34	13	0	0	0	132
290561	CROCKETT TEL CO	16	81	0	0	0	0	0	0	0	0	0	0	97
290562	DEKALB TEL COOP	0	466	194	241	462	409	171	117	93	16	231	638	3,038
290565	HIGHLAND TEL COOP- TN	2,471	1,639	983	1,612	940	916	766	973	624	592	288	559	12,363
290567	SPRINT/UNITED - SE INC	0	62,577	42,502	49,104	60,285	77,233	74,479	82,798	54,492	9,597	5,759	5,696	524,522
290570 290571	LORETTO TEL CO INC MILLINGTON TEL CO INC	0	31 0	9	0	0	0	0	0	0	0	326 0	709	1,075 30
290573	NORTH CENTRAL COOP	38	187	261	209	250	19	0	20	26	15 112	630	15 515	2,267
290574	CENTURY - OOLTEWAH-COLLEGEDALE	0	23	0	0	0	0	0	23	0	23	46	161	2,207
290575	TENNESSEE TEL CO	0	959	354	162	96	457	1,065	567	493	340	137	277	4,907
290577	ALLTEL TENNESSEE	Ö	621	800	877	734	704	398	30	0	0	0	0	4.164
290578	TELLICO TEL CO	Ö	99	179	76	13	838	818	588	637	613	621	525	5,007
290579	TWIN LAKES TEL COOP	0	777	113	26	25	0	0	0	0	0	360	0	1,301
290580	CITIZENS-VOLUNTEER STATE	0	0	0	0	0	0	0	23	71	42	210	960	1,306
290584	YORKVILLE TEL COOP	0	10	0	20	0	0	0	0	0	0	0	0	30
294336	CITIZENS UTILITIES dba CITIZENS-TN	0	0	0	0	0	0	3,192	1,852	602	437	2,288	9,128	17,499
295185	BELLSOUTH - TN	0	69,064	27,548	9,588	5,815	5,520	3,571	1,967	2,899	9,774	65,772	84,859	286,377
	TENNESSEE TOTALS	2,539	137,758	73,824	62,690	69,673	86,711	85,071	89,617	60,589	22,082	78,322	107,929	876,805
	TEXAS	_		_	_	_		_	_		_	_	_	
440425	CAMERON TEL CO TEXAS	0	0	0	0	0	0	0	0	18	0	0	30	48
442038	BLOSSOM TEL CO	0	0	26	0	0	0	0	0	0	0	0	0	26
442039	BIG BEND TEL CO INC	0	0	0	0	50	2,466	421	115	90	80	85	85	3,392
442040 442041	BRAZORIA TEL CO BRAZOS TEL COOP INC	0	0	0 40	0	0 31	1,231	1,926 0	1,774 0	1,714 0	1,138 0	165 1,299	84 1,258	8,032 2,628
442043	NORTH TEXAS TEL. CO.	0	0	0	0	12	100	150	158	154	287	1,299	1,256	2,626 861
442046	CAP ROCK TEL COOP	0	0	0	0	0	0	0	0	0	0	192	379	571
442052	CENTRAL TEXAS TEL COOP INC	0	0	0	0	0	240	0	0	243	468	60	300	1,311
442059	COLORADO VALLEY TEL	ő	ő	ŏ	ő	ő	0	ő	ŏ	0	0	0	44	44
442060	COMANCHE COUNTY TEL	0	0	0	0	0	0	0	0	0	7	0	0	7
442066	DELL TEL. CO-OP - TX	0	0	0	0	0	0	0	0	0	60	0	0	60
442068	EASTEX TEL COOP INC	0	642	1,340	2,021	3,233	4,508	5,249	4,591	5,058	3,911	0	0	30,553
442071	WEST PLAINS TELECOMM	0	0	0	0	0	0	0	0	0	0	422	303	725
442071	FIVE AREA TEL CO-OP	0	6	30	0	43	0	11	53	259	196	22	22	642
442072	FT BEND TEL CO INC	0	0	0	0	0	0	0	0	0	0	524	320	844
442076 442080	GANADO TEL CO INC	0	U 47 472	20.964	0	10.761	0	0	20.653	22 697	0 ee 040	112	64 15 102	176
44ZU8U	GTE SOUTHWEST - TX	62,376	47,473	30,864 0	26,262 0	19,761 0	296 0	462 0	29,653 149	23,687 88	65,848 12	69,236 37	15,192	391,110 364
442083	GUADALUPE VALLEY TEL	20											51	

TABLE 2.10 LINKUP PAYMENTS BY STUDY AREA

STUDY AREA	NAME	1988	1989	1990	1991	1992	1993	1994	1995	1996	1997	1998	1999	CUMULATIVE TOTAL
442086 442093	HILL COUNTRY TEL COOP	0	198 0	0 7	0	0	0 448	0	0 418	0 398	0	96 0	0	294 2,114
442093	INDUSTRY TEL CO KERRVILLE TEL CO	0	0	407	1,692	1,731	1,723	460 1,856	1,228	1,059	383 940	804	1,165	12,605
442101	CENTURY-LAKE DALLAS	ő	Ö	0	0	19	123	99	0	0	0	0	0	241
442104	LAKE LIVINGSTON TEL	0	0	0	0	0	4	0	0	0	0	0	0	4
442107	LIVINGSTON TEL CO	0	448	0	0	0	0	0	0	0	6	0	0	454
442109 442112	LUFKIN-CONROE TEL (dba TXU COMMUN TEL) MID-PLAINS RURAL TEL	280 27	3,636 27	3,777 0	8,109 0	9,568 10	8,475 11	7,309 0	7,926 0	7,831 0	6,424	5,740 11	6,070 31	75,145 117
442112	SPRINT/CENTRAL TEXAS	575	230	2,503	446	1,041	1,498	1,673	1,416	1,416	1,416	149	0	12,363
442130	PEOPLES TEL COOP -TX	0	0	0	0	12	160	220	372	328	321	0	ő	1,413
442131	POKA-LAMBRO TEL COOP	15	0	30	0	0	0	0	0	0	0	0	0	45
442134	RIVIERA TEL CO INC	0	120	30	120	154	136	0	0	0	139	142	150	991
442135 442140	SOUTHWEST TEXAS TEL CENTURY - SAN MARCOS	0	0 1,199	0	0	0	0	0	0	0	0	19 0	0	19 1,199
442141	SANTA ROSA TEL COOP	0	0	0	0	0	0	0	0	0	0	12	0	1,133
442143	SOUTH PLAINS TEL	Ō	162	0	0	0	0	0	Ö	0	0	0	0	162
442147	SUGAR LAND TEL CO	501	383	0	0	0	0	0	0	0	0	0	0	884
442151 442153	TAYLOR TEL COOP INC	68 0	0	0	0	26	0	0	9	0	0	16 31	351	470
442154	TEXAS-ALLTEL, INC. CONTEL TX DBA GTE TX	80	3.740	0 5,660	9,800	20,040	12 170	47	10	812 70	511 20	4,282	12 3.880	1,378 47,799
442159	VALLEY TEL CO-OP -TX	723	1,022	0,000	0	0	0	0	0	0	0	611	1,632	3,988
442166	WEST TEXAS RURAL TEL	0	10	0	0	0	0	0	33	0	25	25	25	118
442168	WES-TEX TEL CO-OP	0	38	0	0	0	10	0	10	0	0	0	0	58
442262 445216	ENMR TEL COOP-TX SOUTHWESTERN BELL-TX	0 419,700	0 360,180	0 576,845	0 520,064	0 733,808	0 782,692	0 1,225,036	0 1,312,076	14 1,578,962	0 1,432,995	0 2,159,763	0 2,290,227	14 13,392,348
443210	TEXAS TOTALS	496,217	424,313	636,839	591,565	811,837	825,340	1,258,838	1,371,343	1,632,153	1,517,075	2,139,763	2,322,352	14,132,127
		490,217	424,313	030,039	591,565	011,037	025,340	1,250,050	1,371,343	1,032,133	1,517,075	2,244,255	2,322,352	14,132,127
502277	UTAH CENTRAL UTAH TEL INC	0	0	0	0	0	0	0	0	0	0	26	65	91
502277	EMERY TEL	0	0	0	0	0	0	0	0	0	0	0	10	10
502282	MANTI TEL CO	Ō	0	0	0	0	0	0	Ö	0	0	Ō	252	252
502283	SKYLINE TELECOM	0	0	0	0	0	0	0	0	323	1,656	38	26	2,043
502284	BEEHIVE TEL CO INC - UT	0	0	0	0	0	0	0	0	0	0	0	210	210
502286 502287	SOUTH CENTRAL UTAH TEL ASSN UINTAH BASIN TEL ASSN	0	0	0	0	0	0	1,747 0	4,142 0	2,300	0	125 68	0 19	8,314 87
503032	BEAR LAKE COMM	ŏ	ő	ŏ	ő	ŏ	ŏ	ő	ŏ	ő	ő	0	26	26
504429	CITIZENS TELECOM-UT	0	0	0	0	0	0	216	300	240	508	216	624	2,104
504449	NAVAJO COMMUN-UT	0	0	0	0	0	0	0	0	0	0	0	18	18
505107	US WEST - UT	32,164	18,515	6,870	31,614	111,578	85,963	33,515	28,356	71,541	51,049	35,605	24,529	531,299
	UTAH TOTALS	32,164	18,515	6,870	31,614	111,578	85,963	35,478	32,798	74,404	53,213	36,078	25,779	544,454
140053	VERMONT FRANKLIN TEL CO - VT	0	0	0	0	18	53	43	22	19	45	6	0	206
140058	LUDLOW TEL CO	0	0	55	0	0	0	0	11	0	30	0	22	118
140061	NORTHFIELD TEL CO	0	0	12	54	43	0	0	0	7	14	12	41	183
140062 140064	PERKINSVILLE TEL CO SHOREHAM TEL CO INC	0	0	0 46	0 174	0	0 18	0 22	0 18	0 67	0 71	17 50	17 0	34 572
140064	TOPSHAM TEL CO	0	0	24	0	106 0	10	0	10	0	0	0	0	24
140069	WAITSFIELD/FAYSTON TEL CO	ő	ő	0	0	ő	ő	Ō	ő	ő	ő	ő	15	15
140070	CONTEL VT DBA GTE VT	0	0	791	1,470	1,023	502	458	0	0	0	0	0	4,244
143331	NORTHLAND TEL CO-VT WFTAC, INC.	0	0	0	0	0	0	0	0	233	466	338 0	580 0	1,617
143332 145115	WETAC, INC. BELL ATLANTIC NORTH - VT	0	0	21,204	32,343	33,168	35,741	80 39,875	242 33,746	296 24,060	0 18,170	23,362	25,479	618 287,148
147332	VERMONT TEL CO-VT	0	0	0	0	0	0	0	0	181	330	389	391	1,291
	VERMONT TOTALS	0	0	22,132	34,041	34,358	36,314	40,478	34,039	24,863	19,126	24,174	26,545	296,070
0.40000	VIRGIN ISLANDS	0	0				4.040	0.504	4.004	247	4 000	0.005	4.004	0.045
643300	VIRGIN ISLANDS	0	0	0	0	0	1,012	2,584	1,001	317	1,392	2,005	1,004	9,315
	VIRGIN ISLANDS TOTALS	0	0	0	0	0	1,012	2,584	1,001	317	1,392	2,005	1,004	9,315
190217	VIRGINIA AMELIA TEL CORP	359	362	168	364	291	477	688	138	473	143	0	0	3,463
190217	BUGGS ISLAND COOP	10	22	38	69	42	102	103	40	116	82	121	73	818
190225	CITIZENS TEL COOP- VA	110	110	80	170	327	402	626	1,231	838	745	678	441	5,758
190226	CLIFTON FORGE WAYNESBORO	1,129	544	768	520	654	452	430	407	266	201	172	400	5,943
190233	CONTEL VA DBA GTE VA	10,824	9,340	10,239	12,646	12,727	9,535	7,270	4,364	2,856	9,230	14,936	5,980	109,947
190237 190238	HIGHLAND TEL COOP MT GROVE-WILLIAMSVILLE	6 0	12 0	0 18	0	0 18	0 88	0	0	0	0	0 29	0	18 153

TABLE 2.10 LINKUP PAYMENTS BY STUDY AREA

STUDY AREA	NAME	1988	1989	1990	1991	1992	1993	1994	1995	1996	1997	1998	1999	CUMULATIVE TOTAL
190239 190243	NEW HOPE TEL CO - VA (SWITCHBOARD ASSC PEMBROKE TEL COOP	173 0	114 24	0 16	0 21	0 40	0 46	0 43	0 52	0 34	0 40	0 55	0 51	287 422
190244	PEOPLES MUTUAL TEL	268	141	330	176	181	246	130	259	176	61	346	334	2,648
190248	SCOTT COUNTY COOP	802	493	556	438	463	153	289	298	180	151	106	191	4,120
190249	ROANOKE & BOTETOURT	168	73	22	0	0	0	0	0	0	0	. 0	0	263
190250 190253	SHENANDOAH TEL CO VIRGINIA TEL CO	290	284 25	306 15	433 6	564 0	722 0	910 0	615 0	785 0	582 0	415 0	251 0	6,157 46
190253	SPRINT/CENTRAL - VA	16.233	9,663	5,778	5,259	5,947	6,028	7,439	11,095	11,490	10,862	4,220	4,674	98,688
190479	GTE SOUTH - VA	2,983	2,938	2,428	2,774	3,341	2,702	2,283	1,841	1,312	2,294	3,060	1,860	29,816
190567	UNITED INTER-MT-VA	14,362	11,282	12,387	12,040	15,678	18,815	19,268	21,399	11,190	421	3,783	3,620	144,245
193029 195040	NEW CASTLE TEL. CO. BELL ATLANTIC - VA	0 37,481	0 87,517	0 140,000	122 232,424	59 249,049	178 283,540	237 208,412	133 250,318	135 239,844	75 242,126	0 155,081	30 123,049	969 2,248,841
	VIRGINIA TOTALS	85,198	122,944	173,149	267,462	289,381	323,486	248,128	292,190	269,695	267,013	183,002	140,954	2,662,602
522400	WASHINGTON SPRINT / UTC OF THE NW-WA	0	0	0	8,425	9,839	10,503	11,577	9,106	9,415	6,078	1,239	1,863	68,045
522400	ASOTIN TEL - WA	110	109	0	0,425	467	298	530	314	436	139	428	888	3,719
522408	CENTURYTEL OF WA	0	0	7,755	12,869	13,579	13,207	14,684	17,096	18,710	16,230	13,472	12,886	140,488
522410	CENTURYTEL OF COWICHE	66	143	0	0	0	0	0	0	0	0	0	50	259
522412	ELLENSBURG TEL CO GTE NORTHWEST INCWA	0 6.754	0	0 0	0 0	1,128 0	2,706 0	2,767 0	3,522 42,995	2,662	3,027	3,372	3,689	22,873 421,196
522416 522419	HOOD CANAL TEL CO	6,754 20	0	0	0	0	0	0	42,995 0	88,336 0	106,978 0	86,400 0	89,733 0	421,196
522423	INLAND TEL CO - WA	515	864	Ö	0	Ö	Ō	Ō	0	Ö	Ö	141	18	1,538
522426	KALAMA TEL CO	0	0	0	0	0	0	0	0	0	0	0	16	16
522427 522430	LEWIS RIVER TEL CO MCDANIEL TEL CO	0	0	0	0 260	0 264	0 212	0 276	10 366	45 127	45 209	71 229	25 232	196 2,175
522430	MASHELL TELECOM INC	0	0	0	210	223	159	258	385	212	209	119	119	1,906
522437	PIONEER TEL CO	ő	ŏ	Ö	7	0	0	0	0	0	0	0	0	7
522446	TENINO TELEPHONE CO	0	0	0	120	86	62	130	124	130	69	78	85	884
522447 522449	TOLEDO TEL CO INC CONTEL NORTHWEST dba GTE WA	0	63 0	0	0 8,366	199 14,711	272 207	222 273	259 7,738	370 15,370	198 22,466	139 18,996	139 15,981	1,861 104,108
522449	WESTERN WAHKIAKUM	0	0	0	0,300	14,711	48	64	7,736	72	64	10,990	15,961	490
522452	WHIDBEY TEL CO	ő	ŏ	Ö	304	259	405	393	271	329	273	434	646	3,314
522453 525161	YELM TEL CO d/b/a YCOM NETWORKS US WEST - WA	0	0	0 51,522	873 436,484	945 490,952	1,188 532,365	1,245 635,780	1,290 609,972	1,223 539,045	873 466,887	1,062 291,093	833 297,371	9,532 4,351,471
323101	WASHINGTON TOTALS	7,465	1,179	59,277	467,920	532,652	561,632	668,199	693,528	676,482	623,757	417,353	424,654	5,134,098
	WEST VIRGINIA													
200256	ARMSTRONG OF WV	0	24	0	0	104	103	0	0	0	0	0	0	231
200259	HARDY TELECOMMUNICATIONS	30	0	0	0	0	0	0	0	0	0	0	0	30
200267 200270	ARMSTRONG TEL. CO-NORTHERN MOUNTAIN STATE TEL	48 544	544	22 248	0 434	540	0 260	176	0 192	0	0	0	0	70 2,938
200270	CITIZENS-MT STATE	0	0	0	0	0	0	0	112	400	392	160	1,072	2,136
200276	WAR TEL CO	280	0	0	0	0	0	0	0	0	0	0	0	280
200277	WEST SIDE TEL-WV	84	0	0	0	0	0	0	0	0	0	0	0	84
204338 204339	CITIZENS-W VA RURAL CITIZENS-W VA	0	0	0	0	0	0	48 2,628	59 2,669	36 104	98 217	440 680	2,000 2,560	2,681 8,858
205050	BELL ATLANTIC - WV	54,997	7,482	6,732	7,444	6,722	11,620	13,293	12,087	13,968	15,395	7,686	7,182	164,608
	WEST VIRGINIA TOTALS	55,983	8,050	7,002	7,878	7,366	11,983	16,145	15,119	14,508	16,102	8,966	12,814	181,916
330841	WISCONSIN CENTURYTEL-MIDWEST -WI/CENCOM	0	0	0	0	0	0	134	809	470	372	1,516	547	3,848
330842	AMERY TELCOM, INC.	0	ő	0	0	0	0	0	0	0	0	291	977	1,268
330843	AMHERST TEL CO	Ō	0	Ō	0	0	0	0	0	0	0	86	60	146
330844	BADGER TELECOM INC	0	0	0	0	0	0	1,056	655	763	680	458	490	4,102
330846 330849	BALDWIN TELECOM INC BLACK EARTH TEL CO	0	0	0	0 0	0	0	0 46	0 135	0 69	0	268 11	454 50	722 311
330851	BONDUEL TEL CO	0	0	0	0	0	0	137	69	182	167	86	20	661
330855	BRUCE TEL CO	0	0	0	0	0	0	0	0	0	0	0	36	36
330856 330857	BURLINGTON B&W CENTURYTEL-MIDWEST -WI/CASCO	0	0	0	0	0	0	0	44 101	44 0	22 0	11 31	0	121 135
330857	CENTURY FEL-MIDWEST -WI/CASCO CENTRAL STATE TEL CO	0	0	0	0	0	0	676	964	290	153	81	3 317	2,481
330860	CHEQUAMEGON TEL COOP	ő	ő	ő	ő	ő	ő	0	0	0	0	252	556	808
330861	CHIBARDUN TEL COOP	0	0	0	0	0	0	0	0	0	0	25	20	45
330861	CTC TELCOM	0	0	0	0	0	0	0	0	0	0	0	232	232
330863 330865	CITIZENS TEL COOP-WI CLEAR LAKE TEL CO-WI	0 0	0	0	0 0	0 0	0	0	0	0 0	0	103 10	31 10	134 20
330866	COCHRANE COOP TEL CO	0	0	0	0	0	0	0	0	0	0	0	10	10
330868	COON VALLEY FARMERS	0	0	0	0	0	0	0	0	0	0	11	15	26

TABLE 2.10 LINKUP PAYMENTS BY STUDY AREA

STUDY AREA	NAME	1988	1989	1990	1991	1992	1993	1994	1995	1996	1997	1998	1999	CUMULATIVE TOTAL
330870	CRANDON TEL CO	0	0	0	0	0	0	0	0	0	0	222	207	429
330872	CUBA CITY EXCHANGE	0	0	0	0	0	0	0	0	0	0	32	0	32
330875	DICKEYVILLE TEL CORP	0	0	0	0	0	0	0	0	0	0	8	0	8
330877	CENTURYTEL- FAIRWATER-BRANDON-ALTO	0	0	0	0	0	0	137	463	30	30	0	0	660
330879 330880	FARMERS IND TEL CO - WI FARMERS TEL CO - WI	0	0	0	0	0	0	0	0	0	0	64 52	88 58	152 110
330881	MID-PLAINS INC.	0	0	0	0	0	0	0	548	373	483	242	170	1,816
330884	CENTURYTEL - FORESTVILLE	Ö	ő	ő	Ö	ő	Ö	ő	151	165	180	69	26	591
330886	GTE NORTH - WI	0	0	11,364	22,433	13,279	6,998	3,167	4,137	3,628	6,048	5,395	6,910	83,359
330889	HAGER TELECOM INC	0	0	0	0	0	0	0	0	0	0	30	0	30
330891 330892	HEADWATERS TEL CO HILLSBORO TEL CO	0 0	0	0	0	0	0	0	0	0	0	16 98	73 155	89 253
330895	CENTURY- WI	0	0	0	0	0	0	0	3,773	2,374	2,003	1,962	1,041	11,153
330898	CENTURY-LARSEN-REDFIELD	Ö	Ō	0	Ō	Ō	0	0	13	0	13	0	0	26
330899	LA VALLE TEL COOP	0	0	0	0	0	0	0	0	0	0	60	30	90
330900	LEMONWEIR VALLEY TEL	0	0	0	0	0	0	0	0	0	0	. 4	49	53
330902 330905	LUCK TEL CO	0	0	0	0	0	0	0	0	0	0	141 22	24 0	165 22
330908	MANAWA TEL CO MARQUETTE-ADAMS COOP	0	0	0	0	0	0	0	0	0	0	318	264	582
330909	MIDWAY TEL CO	Ö	ő	ő	0	0	0	227	254	146	56	72	89	844
330910	MILLTOWN MUTUAL TEL	0	Ö	0	0	Ö	0	0	0	0	0	95	96	191
330913	CENTURY-MONROE CTY	0	0	0	0	0	0	0	929	686	535	840	234	3,224
330914 330915	EASTCOAST TELECOM THE MOSINEE TEL CO	0	0	0	0	0	0	289	151 0	146	0	30 49	40 25	656 74
330915	MOUNT HOREB TEL CO	0	0	0	0	0	0	0	0	0	0	49 90	25 217	307
330917	MT VERNON TEL CO	0	0	0	0	0	0	255	326	277	368	362	232	1,820
330918	NELSON TEL COOP	Ö	Ō	Ō	Ō	Ö	0	0	0	0	0	30	86	116
330920	NIAGARA TEL CO	0	0	0	0	0	0	0	0	0	0	4	175	179
330922	CENTURYTEL-MIDWEST - WI/NORTHW	0	0	0	0	0	0	246	1,919	690	493	2,799	1,177	7,324
330924 330930	CENTURYTEL-MIDWEST - KENDALL GRANTLAND TELECOM	0	0	0	0	0	0	0 640	0 610	0 830	0 572	1 364	7,398 350	7,399 3,366
330931	CENTURYTEL-SOUTHERN WI	0	0	0	0	0	0	327	614	685	607	112	75	2,420
330934	CENTURYTEL -MIDWEST -PLATTEVILLE	Ö	Ō	0	Ō	Ō	0	0	55	17	168	308	124	672
330936	INDIANHEAD TEL CO	0	0	0	0	0	0	0	0	0	0	0	20	20
330937	PRICE COUNTY TEL CO	0	0	0	0	0	0	0	0	0	0	186	320	506
330938 330940	NORTHEAST TEL CO RHINELANDER TEL CO	0	0	0	0	0	0	0	0	0	0	81 365	26 518	107 883
330942	RICHLAND-GRANT COOP	Ö	ő	ő	0	0	0	0	ő	Ö	0	1,080	575	1,655
330943	RIVERSIDE TELECOM	0	0	0	0	0	0	260	110	191	110	110	110	891
330945	SCANDINAVIA TEL CO	0	0	0	0	0	0	83	173	15	50	56	40	417
330946	SHARON TEL CO	0	0	0	0	0	0	0	0	0	0	30	0	30
330949 330950	SIREN TEL CO INC CENTURYTEL - NW WI	0	0	0	0	0	0	0	0 1,348	0 866	0 491	86 1,009	266 383	352 4,097
330952	SOUTHEAST TEL CO WI	0	0	0	0	0	0	0	0	0	0	1,009	34	51
330953	SPRING VALLEY TEL CO	0	0	0	0	0	0	0	0	0	0	80	95	175
330954	STOCKBRIDGE & SHERWOOD TEL CO	0	0	0	0	0	0	0	0	123	65	61	74	323
330955	STATE LONG DISTANCE	0	0	0	0	0	0	0	0	0	0	957	1,164	2,121
330956 330958	CENTURYTEL - NORTHERN WI TENNEY TEL CO	0	0	0	0	0	0	0 138	762 276	501 381	478 138	222 155	52 161	2,015 1,249
330959	CENTURYTEL OF MIDWEST-THORP	0	0	0	0	0	0	16	79	50	52	282	87	566
330960	TRI-COUNTY TEL COOP	Ö	Ō	Ō	Ō	Ö	0	0	0	0	0	90	116	206
330962	UNION TEL CO	0	0	0	0	0	0	0	0	0	0	78	133	211
330963	UTELCO INC	0	0	0	0	0	0	0	0	0	0	710	845	1,555
330968 330970	WAUNAKEE TEL CO CENTURYTEL OF MIDWEST-WAYSIDE	0	0	0	0	0	0	0 32	0 328	0 33	0 69	80 104	110 95	190 661
330971	W WISCONSIN TELCOM	0	0	0	0	0	0	0	0	0	09	154	105	259
330973	WITTENBERG TEL CO	Ö	ŏ	ő	ő	Ö	Ö	Ö	Ö	Õ	ő	95	39	134
330974	WOOD COUNTY TEL CO	0	0	0	0	0	0	0	0	0	0	1,963	1,491	3,454
335220	AMERITECH - WI (WISCONSIN BELL)	0	256,423	514,702	559,325	555,800	530,516	482,802	406,482	342,601	356,536	353,642	420,077	4,778,906
	WISCONSIN TOTALS	0	256,423	526,066	581,758	569,079	537,514	490,668	426,278	356,626	370,939	378,824	450,177	4,944,352
511595	WYOMING SPRINT/UNITED OF THE WEST - WY	0	174	374	174	199	137	41	8	0	0	119	65	1,291
512251	RANGE TEL COOP - WY	0	0	0	0	0	0	0	0	0	98	25	25	148
512295	SILVER STAR TEL-WY	0	0	0	0	0	0	20	0	0	0	0	0	20
512299 515108	CENTURYTEL OF WY US WEST - WY	0	0 9,924	0 3,136	0 1,691	0 1,735	0 2,043	0 1,388	24 906	36 306	14 288	14 180	42 761	130 22,358
2.3.00	WYOMING TOTALS	0	10,098	3,510	1,865	1,934	2,180	1,449	938	342	400	338	893	23,947

#### **TABLE 2.10** LINKUP PAYMENTS BY STUDY AREA

STUDY AREA NAME	1988	1989	1990	1991	1992	1993	1994	1995	1996	1997	1998	1999	CUMULATIVE TOTAL
GRAND TOTALS	1,991,148 <sup>1</sup>	4,479,614 <sup>2</sup>	11,351,005 <sup>2</sup>	13,705,470 <sup>2</sup>	15,342,180 <sup>2</sup>	17,019,329 <sup>2</sup>	18,573,322 <sup>2</sup>	18,392,061 <sup>2</sup>	18,246,756 <sup>2</sup>	13,710,810 <sup>2</sup>	42,468,204 <sup>3</sup>	34,012,031 4	209,291,952

<sup>1</sup> Amounts are based on local exchange carrier's actuals.
2 Payments are final and not subject to further adjustment.
3 1998 data consists of Link-Up dollars only and may be subject to further revision. This data is as of April 2000.
4 1999 data consists of Link-Up dollars only and is subject to further revision. This data is as of April 2000.

### 3. <u>High-Cost Support</u>

The high-cost support mechanisms enable areas with very high costs to recover some of these costs from the support mechanisms, leaving a smaller remainder of the costs to be recovered through end-user rates. In this manner, the high-cost support mechanisms are intended to hold down rates and thereby further one of the most important goals of federal and state regulation -- the preservation and advancement of universal telephone service. This section of the report outlines the high-cost support mechanisms and provides data for these mechanisms. There currently are five high-cost support mechanisms. These include three existing mechanisms for embedded high-cost loop (HCL) support, Long-Term Support (LTS), and Local Switching Support (LSS). Two new mechanisms have been added since our last report. These are the forward-looking high cost model support and the interstate access universal service support.

HCL support deals with non-traffic sensitive (NTS) "local loop costs" -- a term that refers to the costs of outside telephone wires, poles, and other facilities that link each telephone customer's premises to the public switched telephone network. NTS costs are allocated between the state and interstate jurisdictions because all local loops can be used for making and receiving both intrastate and interstate telephone calls. Historically, the interstate allocation was made using the Subscriber Plant Factor (SPF). This factor is now 25% for all companies. The average cost per loop, however, varies significantly among LECs. The expense adjustment allows those study areas with an average unseparated cost per loop that exceeds 115% of the national average to allocate an additional portion of their NTS costs to the interstate jurisdiction and to have those costs recovered by HCL support. Table 3.1 shows the percentages of additional allocation of NTS costs to the interstate jurisdiction.

This was formerly referred to as the Universal Service Fund, and still bears that name in the Commission rules. It is now referred to as high cost loop support to avoid confusion with the new, more comprehensive universal service support mechanisms that the Commission developed to implement the 1996 Act. See 47 CFR § 36.601.

The Subscriber Plant Factor is defined in section 36.154 (e) of the Commission's rules. It was frozen in 1981 and then transitioned to 25% between 1985 and 1993, subject to the limitations in section 36.154 (f) of the Commission's rules.

- A study area is usually an operating company's operations in one state. Holding companies may own multiple operating companies and thus have multiple study areas in a state. Study area boundaries were frozen as of November 15, 1984. Any subsequent change requires a Commission waiver of this freeze.
- In January 1988, high-cost assistance was retargeted to increase benefits to small and medium sized LECs. This retargeting took the form of changes in the additional interstate cost allocation for such LECs. The old and new high-cost formulas are compared in Table 3.1 of the Monitoring Reports in CC Docket No. 87-339.
- For example, suppose the national average cost per loop is \$240 and a company with 10,000 loops has a cost per loop of \$420, or 175% of the national average. Then for the portion of their costs between \$276 (115% of the national average) and \$360 (150% of the national

HCL support was implemented during a period in which the basic interstate allocation of loop costs was shifted from a level based on the historical SPF to the present flat allocation factor of 25%. Both of these changes were phased in between 1985 and 1993.

Table 3.2 shows the actual payments that have been made through HCL support since its inception. The first column indicates the year in which the NTS costs were incurred. The second column indicates the year in which HCL support payments were made. The third column indicates the amount of those payments, based on the product of the transition factor shown in the fourth column and the full amounts (calculated from the formulas in Table 3.1) shown in the fifth column. The last two columns of the table show the annual growth rates in the actual payments and the full transition payments based on the payment formulas. Any deviations in HCL support amounts shown in Table 3.2 from amounts reported elsewhere are due to subsequent quarterly data revisions and true-ups.

In December 1993, the Commission, at the recommendation of the Joint Board in CC Docket 80-286, imposed a cap on HCL support payments. The cap is indexed to the rate of growth in the national total of working exchange loops. It is being implemented by adjusting the national average cost per loop used to calculate each study area's high-cost assistance (using the current formula from Table 3.1) from the true average value to whatever base value is required to achieve the cap. For 1998 payments, the cap was achieved by adjusting the base value cost per loop from the national average of \$247.34 to \$248.82. A further limitation on the size of the fund was implemented on January 1, 1998, by limiting the amount of allowed corporate operations expenses. In addition, some study areas have had the amount of HCL support payments capped as a condition of Commission approval of mergers or sales or acquisitions of exchanges. Those study areas are listed in Table 3.3 (study areas that had limits in 1999 but do not have them in 2000) and Table 3.4 (study areas that have limits in 2000). These study areas were ones for which there were limits as of July 2000. However, on August 3, 2000, the Common Carrier Bureau adopted an order removing all remaining caps for individual study areas, retroactive to January 1, 2000.

On May 7, 1997, the Commission extended the current high-cost support mechanisms for rural carriers at least until January 1, 2001, and for other carriers until January 1, 1999. The implementation

average) they would receive 65% of those costs [.65 times (\$360 - \$276) = \$54.60], plus they would receive 75% of their costs over \$360 [.75 times (\$420 - \$360) = \$45], resulting in HCL support totaling \$99.60 per loop, or \$996,000 total support.

- The cap is in section 36.601(c) of the Commission's rules. It is calculated as if all companies are participating in HCL, including the non-rural companies now covered by the forward-looking cost model. The amount of the payments for 1996 was below the cap.
- The limitations are specified in section 36.621(a)(4) of the Commission's rules.
- 8 Petitions for Waiver Concerning the Definition of "Study Area" Contained in Part 36 Appendix-Glossary of the Commission's Rules, Order, CC Docket No. 96-45 (released August 4, 2000).
- 9 Federal-State Joint Board on Universal Service, Report and Order, released May 8, 1997,

date for the forward-looking cost models for non-rural LECs was subsequently delayed until January 1, 2000. For non-rural carriers, the current support mechanisms have now been replaced with new ones using forward-looking costs instead of embedded costs. On November 23, 1998, the Federal-State Joint Board on Universal Service (Joint Board) recommended that a forward-looking cost model should be used to determine federal support, but that the Commission should continue to measure costs at a study area level, rather than at a more disaggregated level that had previously been recommended. They also made other recommendations regarding the shared jurisdictional responsibility for high cost support and a provision to hold states harmless, so that no non-rural carrier will receive less federal high-cost assistance than the amount it would receive from explicit federal support mechanisms. Many of these other recommendations were adopted by the Commission on May 27, 1999. At the same time, the Commission sought further comment on whether costs should be measured at the study area level.

On October 21, 1999, based on recommendations from the Joint Board, the Commission adopted a new high-cost support mechanism for non-rural carriers.<sup>12</sup> The new mechanism is based on the forward-looking costs of providing supported services<sup>13</sup> as determined by the Commission's cost model.<sup>14</sup> For each state, the cost model calculates the wire center average forward-looking cost per line incurred by non-rural carriers to provide supported services. These wire center average costs are then averaged at the statewide level to determine the statewide average forward-looking cost per line. The forward-looking support mechanism provides support to non-rural carriers in those states that have a

para. 203-204.

- 10 Federal-State Joint Board on Universal Service, CC Docket No. 96-45, Second Recommended Decision, FCC 98J-7 (released November 25, 1998).
- 11 Federal-State Joint Board on Universal Service, CC Docket No. 96-45, Seventh Report & Order and Thirteenth Order on Reconsideration, FCC 99-119 (released May 28, 1999).
- 12 *High-Cost Methodology Order*, FCC 99-306.
- The services eligible for federal universal service support are listed in section 54.101 of the Commission's rules. 47 C.F.R. § 54.101.
- The cost model consists of: (1) a model platform, which contains a series of fixed assumptions about network design and engineering; and (2) input values for the model platform, such as the cost of network components, e.g., cables and switches, as well as various capital cost parameters. The Commission adopted the model platform in the *Platform Order* released in October 1998. *Federal-State Joint Board on Universal Service*, CC Docket No. 96-45, *Forward-Looking Mechanism for High-Cost Support for Non-Rural LECs*, CC Docket No. 97-160, Fifth Report and Order, 13 FCC Rcd 21323 (1998) (*Platform Order*). The Commission adopted input values in the *Inputs Order* released in November 1999. *Federal-State Joint Board on Universal Service*, CC Docket No. 96-45, *Forward-Looking Mechanism for High-Cost Support for Non-Rural LECs*, CC Docket No. 97-160, Tenth Report and Order, FCC 99-304 (rel. Nov. 2, 1999) (*Inputs Order*).

statewide average forward-looking cost per line greater than the national benchmark, which is set at 135 percent of the national average forward-looking cost per line.<sup>15</sup>

After determining the total amount of forward-looking support provided to non-rural carriers in a particular state, the support is then targeted to individual wire centers that have forward-looking costs in excess of the benchmark.<sup>16</sup> Under the targeting approach, the amount of support provided to a non-rural carrier serving a particular wire center depends on the relative costs in that wire center and the number of lines served by the carrier. By comparing the relative costs in various above-benchmark wire centers, the targeting approach enables the Commission to provide greater amounts of support to carriers serving lines in wire centers with costs further above the benchmark. Thus, unlike providing a uniform per line statewide support amount, the targeting approach provides support in an amount commensurate with the cost of service, thereby encouraging carriers to serve high-cost areas.

The Commission also adopted a transitional "hold-harmless" measure to prevent rate shocks and disruptions in state rate designs when the new mechanism takes effect. As adopted, no non-rural telephone company would receive less support than it received under the existing embedded HCL support mechanism during the transition period. The Joint Board has recommended that interim hold-harmless support be phased down beginning January 1, 2001.<sup>17</sup> Additionally, state commissions must certify by October 1, 2000 that carriers are eligible to receive hold-harmless support amounts in 2001.

LTS is related to interstate non-traffic sensitive costs. LTS provides support to the members of the National Exchange Carrier Association (NECA) common line pool, to allow them to charge a below-cost carrier common line (CCL) rate that is uniform for all companies in the pool. Prior to 1989, all LECs were required to be part of the NECA common line (CL) pool, and CCL rates were uniform nationwide. On April 1, 1989, companies were permitted to withdraw from the NECA CL pool and provide jurisdictionally specific CCL access charges.<sup>18</sup>

To reduce disparities in CCL rates among LECs after companies were permitted to withdraw from the CL pool, two support mechanisms were set up. Transitional support consisted of payments from low-cost companies that withdrew from the pool to high-cost companies that withdrew from the

High-Cost Methodology Order, FCC 99-306 at paras. 10 and 55. The forward-looking support mechanism provides support for all intrastate costs that exceed the benchmark. High-Cost Methodology Order, FCC 99-306 at paras. 60 - 63. Intrastate costs account for 76 percent of all forward-looking costs estimated by the model. High-Cost Methodology Order, FCC 99-306 at para. 63. Therefore, the forward-looking mechanism provides support for 76 percent of the forward-looking costs that exceed the benchmark. High-Cost Methodology Order, FCC 99-306 at para. 63.

<sup>16</sup> *High-Cost Methodology Order*, FCC 99-306 at paras. 68-76.

<sup>17</sup> See *Federal-State Joint Board on Universal Service*, CC Docket No. 96-45, Recommended Decision, FCC 00J-1 (released June 30, 2000.)

See previous Monitoring Reports for a detailed list of which companies are no longer in the NECA CL pool.

pool. The transition period has ended. Long term support (LTS) originally consisted of payments to the NECA CL pool from companies that withdrew from the NECA CL pool. Companies remaining in the NECA pool have identical CCL rates, which were formerly equal to the average CCL rate of the price cap companies. Effective January 1, 1998, the funds for LTS now come from the new federal universal service support mechanisms. At the same time, the NECA pool rate no longer was made equal to the average price cap rate. Rather, the amount of LTS that a NECA pool member is eligible to receive in 1998 is the 1997 level of LTS (the difference between 1997 CCL revenue requirements and the sum of 1997 CCL revenues using the NECA pool rate and 1997 subscriber line charge revenues) multiplied by the rate of growth of the national average NTS cost per loop.

Nationwide pool results provided by NECA for 1999 are shown in Tables 3.5 and 3.6. Table 3.5 summarizes the CL pool revenues and expenses for the year 1999, as well as a comparison with the corresponding figures for 1998. Table 3.6 has comparable figures for NECA's voluntary traffic sensitive pool.

Table 3.7 provides a history of LTS payments. The data are based on the annual NECA NTS pool report (see Table 3.5) from February of the following year.

LSS is related to traffic sensitive local switching costs. The local switching support is now recovered through the universal service support mechanisms, rather than through higher traffic-sensitive access charges. Until 1997, this support was based on dial equipment minute (DEM) weighting. LSS provides support to LECs with study areas of 50,000 or fewer access lines, to help defray the higher switching costs of small LECs. The portion of these costs that are normally allocated to interstate is determined by the ratio of interstate to total dial equipment minutes, known as the DEM factor. However, local exchange carrier study areas with 50,000 access lines or fewer had that portion multiplied by a weighting factor, which was determined by the number of access lines in the study area. The resulting weighted DEM factor (which was not permitted to exceed .85) allowed these study areas to recover a greater portion of their local switching costs from interexchange carriers in the form of higher access charges.

Beginning in 1998, the LSS factor is calculated as the difference between the 1996 weighted DEM factor and the 1996 unweighted DEM factor. It is subject to the limit that the sum of the DEM factor and the LSS factor shall not exceed .85. Also, if the number of lines has increased since 1996 across one of the limit values of 10,000 or 20,000 or 50,000 lines, the 1996 weighted DEM factor used for computing the LSS factor is adjusted to reflect the weighting factor appropriate for the new number of lines. Table 3.8 provides a history of LSS payments since 1993.

On May 31, 2000, the Commission established an explicit interstate access universal service support mechanism for price cap carriers to replace the implicit support previously collected through

The weighting factors, which became effective in 1993, are shown in Table 3.6 of the December 1998 and June 1999 Monitoring Reports.

The weighted and unweighted DEM factors are shown in section 8 of this report.

interstate access charges.<sup>21</sup> Like LTS, the purpose of this new mechanism is to provide explicit support to ensure reasonably affordable interstate rates. This is in contrast to the Commission's other high-cost support mechanisms, which provide support to enable states to ensure reasonably affordable and comparable intrastate rates. The new mechanism provides support to carriers serving lines in areas where they are unable to recover their permitted revenues from the newly revised subscriber line charges. The support is fixed at an aggregate annual amount of \$650 million. It is targeted to the density zones that have the greatest need for it. It is provided on a portable, per-line basis. It is available on a competitively neutral basis to any eligible telecommunications carrier serving a supported customer, regardless of the technology used by that carrier. Because of the newness of this mechanism, no data are yet available for it.

Each of the universal service support mechanisms are administered by the Universal Service Administrative Company (USAC), an independent subsidiary of NECA. As part of its administration of these support mechanisms, USAC files quarterly reports with the Commission. These reports include quarterly projections of the amounts to be paid for each program, along with true-ups (differences between actual payments and projections) for prior periods, administrative expenses and interest income. The report for the second quarter of 2000 was filed on February 1, 2000; the report for the third quarter of 2000 was filed on May 2, 2000; and the report for the fourth quarter of 2000 was filed on August 2, 2000. Table 3.9 summarizes the annual amounts for the high-cost programs for 1998 through 2000 and the quarterly amounts for 2000. Table 3.10 provides a summary by state of the total amounts for 2000 of these projected payments. These values are based on the filing for the fourth quarter, which includes revisions for the first three quarters. The values in this table do not take into account the new non-rural support mechanisms. Table 3.11 provides preliminary estimates, by state, of the high cost support using the new non-rural forward-looking high cost model support mechanism, along with the hold-harmless support.

The next four tables in this section are data for individual study areas. Tables 3.12 through 3.15 are derived from the quarterly USAC filings. Table 3.12 has High Cost Loop Support payments. The

Access Charge Reform, Price Cap Performance Review for Local Exchange Carriers, Low-Volume Long Distance Users, Federal-State Joint Board on Universal Service, Sixth Report and Order in CC Docket Nos. 96-262 and 94-1, Report and Order in CC Docket No. 99-249, Eleventh Report and Order in CC Docket No. 96-45, FCC 00-193 (released May 31, 2000) (CALLS Order).

The filing dates for projections for previous quarters can be found in the June 1999 Monitoring Report.

These are based on Exhibit 3 of the October 1997 report, Appendix M5 of the August 2000 report, and Exhibit 5 of the other reports. The third quarter 2000 amount for interstate access support was provided in the text of a June 2, 2000 revised filing.

The estimates for the new high cost model support are based on filings for the first and third quarters on May 2, 2000 and for the second and fourth quarters on August 2, 2000. The hold-harmless and rural support amounts are calculated from the quarterly data in Table 3.15.

values in this table are based on embedded costs and do not take into account the new non-rural support mechanisms. Table 3.13 has Long Term Support payments. Table 3.14 has Local Switching Support payments. Table 3.15 has the total support payments for all three programs. Each of these tables contains the annual amounts projected for 1998, 1999, and 2000 and the quarterly amounts projected for the four quarters of 2000. Table 3.14 shows the actual payments after true-ups for 1998 as well as the latest projections for that year, and the difference between the two. The 1998 totals in Table 3.15 incorporate the actual payments for that year from Table 3.14. Table 3.16 provides preliminary estimates, by study area, of the high cost support using the new non-rural forward-looking high cost model support mechanism, along with the hold-harmless support.<sup>25</sup>

\_

The apparent anomaly of and US West-Wyoming getting both high-cost model support and hold-harmless support is the result of the hold-harmless amount being greater in the first quarter and the model amount being greater for the rest of the year. The difference between the high cost model totals in Tables 3.11 and 3.16 are due to the cost model support amounts being smaller than the hold-harmless amounts for US West-Wyoming and GTE South-Kentucky in the first quarter. Table 3.11 reflects the actual support using the model, while Table 3.16 reflects what the model support would have been if there had not been hold-harmless support.

Table 3.1

# Embedded High-Cost Loop Fund Formulas (Used Since 1988)

Cost Range as % of National Average

% Expense Adjustment within Range

Study Areas with Over 200,000 Loops

0% - 115%	0%
115% - 160%	10%
160% - 200%	30%
200% - 250%	60%
250% and above	75%

Study Areas with 200,000 Loops or Fewer

0% - 115%	0%
115% - 150%	65%
150% and above	75%

Beginning January 1, 2000, these are only applicable to rural companies and to hold-harmless support for non-rural companies.

Table 3.2

Universal Service High Cost Loop Fund Payment History

Year Costs	Payment	Actual	Transition	Projected Payments	Annual G	rowth In
Incurred	Year	Payments	Factor	at Full Transition	Payments	Full Transition
1984	1986	\$55,626,903	1/8	\$445,015,224		
1985	1987	\$125,691,874	1/4	\$502,767,496	125.96%	12.98%
1986	1988	\$183,268,189	3/8	\$488,715,171	45.81%	-2.79%
1987	1989	\$264,553,840	1/2	\$529,107,680	44.35%	8.27%
1987	1990	\$339,176,069	5/8	\$542,681,710	28.21%	2.57%
		. , ,		, , ,		
1989	1991	\$484,814,443	3/4	\$646,419,257	42.94%	19.12%
1990	1992	\$609,361,768	7/8	\$696,413,449	25.69%	7.73%
1991	1993	\$705,121,573	1	\$705,121,573	15.71%	1.25%
1992	1994	\$725,434,165	1	\$761,523,851	2.88%	8.00%
1993	1995	\$749,546,328	1	\$805,562,633	3.32%	5.78%
1994	1996	\$762,697,762	1	\$762,697,762	1.75%	-5.32%
1995	1997	\$793,564,270	1	\$816,228,224	4.05%	7.02%
1996	1998	\$827,282,022	1	\$865,779,880	4.25%	6.07%
1997	1999	\$864,137,436	1	\$929,535,267	4.45%	7.36%
1998	2000	\$893,786,856	1	\$1,026,499,393	3.43%	10.43%

Notes: Payments for 1986 though 1997 are final and not subject to further adjustment.

Payments for 1998 through 2000 are as of the June 2000 settlement cycle and subject to change due to the 24-month settlements adjustment window.

Payments for 1994, 1995, and 1997 through 2000 are limited by the USF Cap. Amounts shown in the Projected Payments at Full Transition column are before application of the USF Cap.

Payments for 1996 were also limited by the USF Cap. However, since the USF Cap limit was \$776,942,246, there was no impact on actual payments. Amount in the Projected Payments at Full Transition column are actual payments.

Payments for 2000 are calculated as if all non-rural companies have only hold-harmless support, and not forward-looking cost support.

Table 3.3
Study Areas Waiver Limitations Ended Effective January 1, 2000

		MO&O	USF Lim	it or
SAC	SA Name	Released	Maximum II	ncrease
452176	Valley Tel. Coop. 1	2/21/95	Max Increase	\$0
452226	Midvale Tel. Exchange <sup>2</sup>	2/21/95	Max Increase	\$0
453334	Table Top Tel. <sup>3</sup>	2/21/95	USF Limit	\$219,292
420463	BPS Tel. Co. <sup>4</sup>	1/17/96	USF Limit	\$207,535
381604	BEK Comm. Coop. 5	4/4/96	USF Limit	\$407,534
381607	Consolidated Tel. Coop. 6	4/4/96	USF Limit	\$900,294
381610	Dakota Central Telecomm. Coop. 7	4/4/96	USF Limit	\$312,079
381616	Inter-Community Tel.8	4/4/96	USF Limit	\$311,304
381632	Reservation Tel. Coop. 9	4/4/96	USF Limit	\$371,679
381637	West River Telecomm. Coop. 10	4/4/96	USF Limit	\$2,171,800
391676	Sanborn Tel. Coop. 11	4/11/96	USF Limit	\$0

See U S WEST Communications, Inc., Copper Valley Telephone, Inc., Midvale Telephone Exchange and Table Top Telephone Company, Memorandum Opinion and Order, 10 FCC Rcd 3373, 3376 (1995).

<sup>2</sup> Id.

<sup>3</sup> Id.

<sup>4</sup> See BPS Telephone Company, Cass County Telephone Company, GTE Midwest Incorporated, and Ozark Telephone Company, Inc., Memorandum Opinion and Order, 11 FCC Rcd 1815, 1818 (1996).

See BEK Communications I, Inc., CTC Communications, Inc.; Dakota Central Telecom I, Inc.; Dickey Rural Communications, Inc.; Dickey Rural Telephone Cooperative, Gilby Telephone Company, Griggs County Telephone Company, Inter-Community Telephone Company II, Inc., Moore & Liberty Telephone Company, North Dakota Telephone Company, Northwest Communications Cooperative, Red River Telecom, Inc., RTC II, Inc., Turtle Mountain Communications, Inc., U S West Communications, Inc., United Telephone Mutual Aid Cooperative, West River Communications, Inc. and York Telephone Company, Memorandum Opinion and Order, 11 FCC Rcd 10855, 10865 (1996).

<sup>6</sup> Id.

<sup>7</sup> Id.

<sup>8</sup> Id.

<sup>9</sup> Id.

<sup>10</sup> Id.

See Accent Communications, Inc., Armour Independent Telephone Company, Bridgewater-Canistota Independent Telephone Company, Dakota Cooperative Telecommunications, Inc., Dakota Telecommunications Systems, Inc., Fort Randall Telephone Company, Golden West Telephone Properties, Inc., G.W.S., Inc., Hanson (cont.)

Table 3.3
Study Areas Waiver Limitations Ended Effective January 1, 2000

391679	Stockholm-Stranburg Tel. <sup>12</sup>	4/11/96	USF Limit	\$113,874
391680	Sully Buttes Tel. Coop. 13	4/11/96	USF Limit	\$222,510
391685	Valley Telecomm. Coop. 14	4/11/96	USF Limit	\$0
140069	Waitsfield-Fayston Tel. Co. 15	6/14/96	USF Limit	\$1,819,419
143331	Northland Tel. Co. 16	6/14/96	USF Limit	\$547,800
502286	So. Central Utah <sup>17</sup>	6/14/96	USF Limit	\$367,051
492264	Leaco Rural Tel. Coop. 18	7/11/96	USF Limit	\$616,053
492265	Tularosa Basin Tel. Co. 19	7/11/96	USF Limit	\$148,700
472213	Albion Tel. Co. 20	8/29/96	USF Limit	\$713,951

Communications, Inc., Hanson Communications, Inc., d/b/a McCook Telecom. Hanson County Telephone, Inc., Heartland Communications, Inc., Interstate Telecommunications Cooperative, Inc., Intrastate Telephone Company, Inc., James Valley Cooperative Telephone Company, Kennebec Telephone Company, Inc., McCook Cooperative Telephone Company, Midstate Telephone Company, Mobridge Telecommunications Company; RC Communications, Inc.; Roberts County Telephone Cooperative Association; Sanborn Telephone Cooperative, Sancom, Inc., Splitrock Properties, Inc., Splitrock Telecom Cooperative, Inc., State Line Telecommunications, Inc., Stockholm-Strandburg Telephone Co., Sully Buttes Telephone Cooperative, Inc., U S West Communications, Inc., Valley Cable & Satellite Communications, Inc., Valley Telecommunications Cooperative Association, Inc., Venture Communications, Inc., West River Cooperative Telephone Company, West River Telecommunications Cooperative and Western Telephone Company, Memorandum Opinion and Order, 11 FCC Rcd 11513, 11528 (1996).

- 12 Id.
- 13 Id.
- 14 Id.
- See Champlain Valley Telecom, Inc., Northland Telephone Company of Vermont, and Vermont Telephone Company, Inc., Memorandum Opinion and Order, 11 FCC Rcd 7111, 7119 (1996).
- 16 Id
- See Skyline Telecom., South Central Telephone Association, Inc., and U S WEST Communications, Inc., Memorandum Opinion and Order, 11 FCC Rcd 7097, 7101 (1996)..
- See Leaco Rural Telephone Cooperative, Inc., Roosevelt County Rural Telephone Cooperative, Inc., Tularosa Basin Telephone Company, Inc., and U S WEST Communications, Inc., Memorandum Opinion and Order, 11 FCC Rcd 8066, 8072 (1996).
- 19 Id.

Table 3.3
Study Areas Waiver Limitations Ended Effective January 1, 2000

472215	Cambridge Tel. Co. 21	8/29/96	USF Limit	\$310,748
472222	Fremont Tel. Co. 22	8/29/96	USF Limit	\$1,268,662
472226	Midvale Tel. Exch. <sup>23</sup>	8/29/96	USF Limit	\$350,367
472232	Rockland Tel. Co. 24	8/29/96	USF Limit	\$454,213

3 - 12

1

See Albion Telephone Co., Cambridge Telephone Co., Inc. Fremont Telcom Co., Midvale Telephone Exchange, Inc., Rockland Telephone Co., Inc., and U S WEST Communications, Inc., Memorandum Opinion and Order, 11 FCC Rcd 10138, 10142 (1996).

<sup>21</sup> Id.

<sup>22</sup> Id.

<sup>23</sup> Id.

<sup>24</sup> Id.

Table 3.4
Study Areas Waiver Limitations Applied To 2000 Expense Adjustment Payments

		MO&O	USF Limit or	
SAC	SA Name	Released	Maximum	Increase
462209	Wiggins Tel. Assoc. <sup>25</sup>	8/10/93	Max Increase	\$10,000
553304	Humboldt Tel. <sup>26</sup>	9/14/94	Max Increase	\$381,768
351337	Winnebago Coop. Tel. Assoc. <sup>27</sup>	12/1/94	Max Increase	\$1,000
432018	Pioneer Tel. Coop. 28	12/1/94	Max Increase	\$1,197,540
613023	United Utilities <sup>29</sup>	12/1/94	Max Increase	\$81,042
542308	Citizens Utilities- CA <sup>30</sup>	12/6/94	Max Increase	\$839,796
462185	Eagle Tel. <sup>31</sup>	1/5/95	Max Increase	\$18,100,000
442071	Five Area Tel. Coop. 32	6/30/95	USF Limit	\$1,102,682
442046	Cap Rock Tel. Coop. 33	7/10/95	USF Limit	\$364,881
442141	Santa Rosa Tel. Coop. 34	8/7/95	Max Increase	\$0
442041	Brazos Tel. Coop. 35	8/8/95	Max Increase	\$0

See U S WEST Communications, Inc. and Wiggins Telephone Association, Memorandum Opinion and Order, 8 FCC Rcd 6229, 6230 (1993).

1

See Nevada Bell and Oregon-Idaho Utilities, Inc., Memorandum Opinion and Order, 9 FCC Rcd 5236, 5238 (1994).

See GTE Midwest Incorporated and Winnebago Cooperative Telephone Association, Memorandum Opinion and Order, 9 FCC Rcd 7789, 7791 (1994).

See GTE Southwest Incorporated and Pioneer Telephone Cooperative, Inc., Memorandum Opinion and Order, 9 FCC Rcd 7785, 7787 (1994).

See United Utilities, Inc., Memorandum Opinion and Order, 9 FCC Rcd 7793, 7794 (1994).

See Citizens Utilities Company, GTE Northwest Incorporated and GTE California Incorporated, Memorandum Opinion and Order, 10 FCC Rcd 47, 49 (1994).

See U S WEST Communications, Inc., and Eagle Telecommunications, Inc., Memorandum Opinion and Order, 10 FCC Rcd 1771, 1775 (1995).

<sup>32</sup> See GTE Southwest Incorporated, Five Area Telephone Cooperative, Inc. and West Plains Telecommunications, L.L.C., Memorandum Opinion and Order, 10 FCC Rcd 13246, 13249 (1994).

<sup>33</sup> See GTE Southwest Incorporated and Cap Rock Telephone Company, Inc., Memorandum Opinion and Order, 10 FCC Rcd 7602, 7604 (1994).

<sup>34</sup> See GTE Southwest Incorporated and Santa Rosa Telephone Cooperative, Inc., Memorandum Opinion and Order, 11 FCC Rcd 3245, 3249 (1995).

See GTE Southwest Incorporated, Brazos Telecommunications, Inc. and Brazos Telephone Cooperative, Inc., Memorandum Opinion and Order, 11 FCC Rcd 5536, 5541 (1995).

Table 3.4
Study Areas Waiver Limitations Applied To 2000 Expense Adjustment Payments

532361	Tel. Util. of Eastern Oregon <sup>36</sup>	8/11/95	USF Limit	\$11,518,848
522408	Tel. Util. of WA <sup>37</sup>	8/11/95	USF Limit	\$14,547,292
420472	Cass County Tel. Co. 38	1/17/96	USF Limit	\$1,626,277
421866	Ozark Tel. Co. 39	1/17/96	USF Limit	\$530,480
442046	Cap Rock <sup>40</sup>	4/2/96	USF Limit	\$480,112
442052	Central Texas <sup>41</sup>	4/2/96	USF Limit	\$2,044,066
442076	Ganado Tel. <sup>42</sup>	4/2/96	USF Limit	\$632,666
442083	Guadalupe Valley Tel. <sup>43</sup>	4/2/96	USF Limit	\$2,219,416
442090	Alenco Comm. 44	4/2/96	USF Limit	\$880,041
442112	Mid-Plains Rural Tel. Coop. 45	4/2/96	USF Limit	\$689,559
442130	Peoples Tel. Coop. 46	4/2/96	USF Limit	\$1,031,005
381447	North Dakota Tel. <sup>47</sup>	4/4/96	USF Limit	\$303,861

36 See U S WEST Communications, Inc., Pacific Telecom, Inc. and Telephone Utilities of Eastern Oregon, Inc., Memorandum Opinion and Order, 10 FCC Rcd

9996, 9998 (1995).

37 See U S WEST Communications, Inc., Pacific Telecom, Inc. and Telephone Utilities of Washington, Inc., Memorandum Opinion and Order, 10 FCC Rcd 10570, 10572 (1995).

- See BPS Telephone Company, Cass County Telephone Company, GTE Midwest Incorporated, and Ozark Telephone Company, Inc., Memorandum Opinion and Order, 11 FCC Rcd 1815, 1818 (1996).
- 39 Id.
- See Alenco Communications, Inc., Cap Rock Telephone Cooperative, Inc., Central Texas Telephone Cooperative, Inc., Contel of Texas, Inc., Ganado Telephone Co., Inc., GTE Southwest Incorporated, Guadalupe Valley Telephone Cooperative, Inc., Mid-Plains Rural Telephone Cooperative, Inc. and Peoples Telephone Cooperative, Inc., Memorandum Opinion and Order, 11 FCC Rcd 11477, 11482 (1996).
- 41 Id.
- 42 Id.
- 43 Id.
- 44 Id.
- 45 Id.
- 46 Id.
- See BEK Communications I, Inc., CTC Communications, Inc.; Dakota Central Telecom I, Inc.; Dickey Rural Communications, Inc.; Dickey Rural Telephone Cooperative, Gilby Telephone Company, Griggs County Telephone Company, Inter-Community Telephone Company II, Inc., Moore & Liberty Telephone Company, North Dakota Telephone Company, Northwest Communications Cooperative, Red River Telecom, Inc., RTC II, Inc., Turtle Mountain

(cont.)

Table 3.4
Study Areas Waiver Limitations Applied To 2000 Expense Adjustment Payments

381611	Dickey Rural Tel. <sup>48</sup>	4/4/96	USF Limit	\$350,780
381614	Gilby Tel. Co. 49	4/4/96	USF Limit	\$63,716
381615	Griggs County Tel. <sup>50</sup>	4/4/96	USF Limit	\$0
381622	Moore & Liberty Tel. <sup>51</sup>	4/4/96	USF Limit	\$2,979
381625	Northwest Comm. Coop. 52	4/4/96	USF Limit	\$171,807
381631	Red River Rural Tel. <sup>53</sup>	4/4/96	USF Limit	\$84,313
381636	United Tel. Mutual Aid Coop. 54	4/4/96	USF Limit	\$0
381638	York Tel. <sup>55</sup>	4/4/96	USF Limit	\$0
391640	Armour Independent Tel. <sup>56</sup>	4/11/96	USF Limit	\$0
391643	Golden West Comm. <sup>57</sup>	4/11/96	USF Limit	\$0

Communications, Inc., U S West Communications, Inc., United Telephone Mutual Aid Cooperative, West River Communications, Inc. and York Telephone Company, Memorandum Opinion and Order, 11 FCC Rcd 10855, 10865 (1996).

- 48 Id.
- 49 Id.
- 50 Id.
- 51 Id.
- 52 Id.
- 53 Id.
- 54 Id.
- 55 Id.

See Accent Communications, Inc., Armour Independent Telephone Company, 56 Bridgewater-Canistota Independent Telephone Company, Dakota Cooperative Telecommunications, Inc., Dakota Telecommunications Systems, Inc., Fort Randall Telephone Company, Golden West Telephone Properties, Inc., G.W.S., Inc., Hanson Communications, Inc., Hanson Communications, Inc. d/b/a McCook Telecom, Hanson County Telephone, Inc., Heartland Communications, Inc., Interstate Telecommunications Cooperative, Inc., Intrastate Telephone Company, Inc., James Valley Cooperative Telephone Company, Kennebec Telephone Company, Inc., McCook Cooperative Telephone Company, Midstate Telephone Company, Mobridge Telecommunications Company; RC Communications, Inc.; Roberts County Telephone Cooperative Association; Sanborn Telephone Cooperative, Sancom, Inc., Splitrock Properties, Inc., Splitrock Telecom Cooperative, Inc., State Line Telecommunications, Inc., Stockholm-Strandburg Telephone Co., Sully Buttes Telephone Cooperative, Inc., U S West Communications, Inc., Valley Cable & Communications, Inc., Valley Telecommunications Cooperative Association, Inc., Venture Communications, Inc., West River Cooperative Telephone Company, West River Telecommunications Cooperative and Western Telephone Company, Memorandum Opinion and Order, 11 FCC Rcd 11513, 11528 (1996).

Table 3.4
Study Areas Waiver Limitations Applied To 2000 Expense Adjustment Payments

001054	T T	4 /11 /00	TICE I · ·	ό0
391654	Interstate Telecomm. Coop. 58	4/11/96	USF Limit	\$0
391657	Splitrock Telecomm. Coop. 59	4/11/96	USF Limit	\$0
391660	Mt. Rushmore Tel. <sup>60</sup>	4/11/96	USF Limit	\$0
391661	Hanson County Tel. <sup>61</sup>	4/11/96	USF Limit	\$0
391664	James Valley Tel. Coop. 62	4/11/96	USF Limit	\$178,020
391668	Kennebec Tel. <sup>63</sup>	4/11/96	USF Limit	\$178,410
391670	Midstate Tel. <sup>64</sup>	4/11/96	USF Limit	\$60,558
391671	Mobridge Telcomm. 65	4/11/96	USF Limit	\$0
391674	Roberts County Tel. Coop. 66	4/11/96	USF Limit	\$104,190
391688	Western Tel. <sup>67</sup>	4/11/96	USF Limit	\$31,765
391689	West River Coop. Tel. <sup>68</sup>	4/11/96	USF Limit	\$265,007
421931	Northeast Missouri Rural Tel. <sup>69</sup>	4/22/96	USF Limit	\$367,769
147332	Vermont Tel. <sup>70</sup>	6/14/96	USF Limit	\$1,045,558
411835	Sunflower Tel. <sup>71</sup>	6/14/96	USF Limit	\$1,286,392
502283	Skyline Tel. <sup>72</sup>	6/14/96	USF Limit	\$0
1	1	1	1	

57 Id.

58 Id.

59 Id.

60 Id.

61 Id.

62 Id.

63 Id.

64 Id.

65 Id. 66 Id.

67 Id.

68 Id.

- 69 See GTE Midwest Incorporated, Modern Telecommunications Company and Northeast Missouri Rural Telephone Company, Memorandum Opinion and Order, 11 FCC Rcd 11553, 11562 (1996).
- See Champlain Valley Telecom, Inc., Northland Telephone Company of Vermont, and Vermont Telephone Company, Inc., Memorandum Opinion and Order, 11 FCC Rcd 7111, 7119 (1996).
- See Bluestem Telephone Company, MJD Communications, Inc., and United Telephone Company of Eastern Kansas, Memorandum Opinion and Order, 11 FCC Rcd 7130 (1996). Sunflower and Bluestem merged into one study area. Sunflower Telephone is referenced in this waiver order.

Table 3.4
Study Areas Waiver Limitations Applied To 2000 Expense Adjustment Payments

492272	Roosevelt County Rural Coop. 73	7/11/96	USF Limit	\$857,130
411875	J.B.N. Tel. <sup>74</sup>	7/17/96	USF Limit	\$1,184,180
472231	Project Mutual <sup>75</sup>	8/12/96	USF Limit	\$0
411827	S & T Tel. Coop. <sup>76</sup>	8/30/96	USF Limit	\$2,842,836
411777	Golden Belt Tel. Assn. <sup>77</sup>	10/25/96	USF Limit	\$260,426
452169	San Carlos Apache Telecom. Util. <sup>78</sup>	11/8/96	USF Limit	\$1,079,602
452191	Accipiter Comm. <sup>79</sup>	11/14/96	USF Limit	\$604,383
371516	Arapahoe Tel. Co. 80	11/15/96	USF Limit	\$155,517
371574	Nebraska Central Tel. Co. 81	11/15/96	USF Limit	\$206,064
371577	Great Plains Comm., Inc.82	11/15/96	USF Limit	\$1,230,848

- See Skyline Telecom., South Central Telephone Association, Inc., and U S WEST Communications, Inc., Memorandum Opinion and Order, 11 FCC Rcd 7097, 7101 (1996).
- See Leaco Rural Telephone Cooperative, Inc., Roosevelt County Rural Telephone Cooperative, Inc., Tularosa Basin Telephone Company, Inc., and U S WEST Communications, Inc., Memorandum Opinion and Order, 11 FCC Rcd 8066, 8072 (1996)...
- See J.B.N. Telephone Company, Inc. and United Telephone Company of Eastern Kansas, Memorandum Opinion and Order, 11 FCC Rcd 8619, 8623 (1996).
- See Farmers Mutual Telephone Company, Project Mutual Telephone Cooperative Association, Inc., and U S WEST Communications, Inc., Memorandum Opinion and Order, 11 FCC Rcd 9380, (1996).
- See Golden Belt Telephone Association, Inc., S&T Communications of Dighton, Inc., S&T Telephone Cooperative Association, Inc., United Telephone Company of Southcentral Kansas, and United Telephone Company of Kansas, Memorandum Opinion and Order, 11 FCC Rcd 10165, 10170 (1996).
- See Golden Belt Telephone Association, Inc., S&T Communications of Dighton, Inc., S&T Telephone Cooperative Association, Inc., United Telephone Company of Southcentral Kansas, and United Telephone Company of Kansas, Memorandum Opinion and Order, 11 FCC Rcd 14409, ¶13, n. 26 (1996).
- See San Carlos Apache Telecommunications Utility, Inc., Memorandum Opinion and Order, 11 FCC Rcd 14591, ¶ 14, n. 28 (1996).
- See Accipiter Communications, Inc. and U S WEST Communications, Inc., Memorandum Opinion and Order, 11 FCC Rcd 14962, 14967 (1996).
- See Arapahoe Telephone Company, Great Plains Communications, Inc., Nebraska Central Telephone Company, Northeast Nebraska Telephone Company, and U S WEST Communications, Inc., AAD 96-59, DA 96-1894, Memorandum Opinion and Order (rel. Nov. 15, 1996).
- 81 Id.
- 82 Id.

Table 3.4
Study Areas Waiver Limitations Applied To 2000 Expense Adjustment Payments

522418	Pend Oreille Tel. Co. 83	1/10/97	USF Limit	\$808,463
100003	Lincolnville Tel. Co. 84	2/3/97	USF Limit	\$549,442
100025	Standish Tel. Co. 85	2/3/97	USF Limit	\$1,222,475
103313	Northland Tel. Co. of Maine <sup>86</sup>	2/3/97	USF Limit	\$1,692,050
103315	Mid Maine Telecom., Inc.87	2/3/97	USF Limit	\$543,639
351106	Alpine Comm. <sup>88</sup>	2/14/97	USF Limit	\$224,391
351888	Grand River Mutual Tel. Co. 89	2/14/97	USF Limit	\$0
472295	Silver Star Tel. Co., Inc ID <sup>90</sup>	3/12/97	USF Limit	\$1,338,773

\_

<sup>83</sup> See Pend Oreille Telephone Company, Inc. and GTE Northwest, Inc., Memorandum Opinion and Order, 12 FCC Rcd 63, ¶¶ 9,12 and n. 21 (1997).

See Bryant Pond Telephone Company, Lincolnville Telephone Company, Maine Telephone Company, Mid-Maine Telecom, Inc., Northland Telephone Company of Maine, Inc., Oxford West Telephone Company, Sidney Telephone Company, Standish Telephone Company, and Tidewater Telecom, Inc., Memorandum Opinion and Order, 12 FCC Rcd 1479, ¶¶ 11, 17 (1997).

<sup>85</sup> Id.

<sup>86</sup> Id.

<sup>87</sup> Id.

See Alpine Communications, L.C., Butler-Bremer Mutual Telephone Company, Clarksville Telephone Company, Dumont Telephone Company, Grand River Mutual Telephone Corporation, Heartland Telecommunications Company of Iowa, Hickory Tech Corporation, South Central Communications, Inc., Universal Communications, Inc., and U S WEST Communications, Inc., Memorandum Opinion and Order, 12 FCC Rcd 2367, ¶ 12, n. 32 (1997).

<sup>89</sup> Id

See Columbine Telephone Company, Inc., Silver Star Telephone Company, Inc., and U S WEST Communications, Inc., Memorandum Opinion and Order, 12 FCC Rcd 3622, ¶ 14 (1997).

### TABLE 3.5

## NATIONAL EXCHANGE CARRIER ASSOCIATION, INC. SUMMARY OF COMMON LINE POOL RESULTS

	Pool Yea	Percentage Change	
Line Item (Note 1)	1998	1999	(Note 3)
Carrier Common Line (CCL) Earned Revenues			
Premium	289,781,794	342,386,900	18.15%
Non-Premium	1,164,668	687,683	-40.95%
Special Access Surcharge	577,643	600,914	4.03%
CCL Net Realized Uncollectibles	43,816	36,888	-15.81%
CCL Net Earned Revenue	291,480,289	343,638,609	17.89%
End User Net Earned Revenue (Note 4)	492,650,517	527,554,053	7.08%
Total Common Line Net Earned Revenues	784,130,806	871,192,662	11.10%
Long Term Support	472,564,542	472,774,206	0.04%
Total Common Line Revenues	1,256,695,348	1,343,966,868	6.94%
NECA Administrative Costs	20,958,188	21,174,330	1.03%
Average Schedule Company Settlements	257,671,676	266,331,000	3.36%
Common Line Expenses and other Taxes	669,720,791	743,963,990	11.09%
Common Line Adjusted Federal Income Tax	75,965,504	65,857,983	-13.31%
Total Common Line Expenses	1,024,316,159	1,097,327,303	7.13%
Common Line Residue for Distribution (Note 5)	232,379,189	246,639,565	6.14%
Common Line Average Net Investment	1,888,151,194	1,945,221,547	3.02%
Common Line Residue Ratio (Note 6)	12.31%	12.68%	3.02%

- Note 1: All of the individual line items include some estimates and are subject to further adjustments under current NECA procedures.
- Note 2: The Pool Year is the calendar year. The 1998 Pool Year data is reported as of February 28, 1999. The 1999 Pool Year data is reported as of February 29, 2000.
- Note 3: Year to year changes are affected by changes in the number of companies participating in NECA tariffs, sales and acquisitions of assets by participating companies, average schedule to cost conversions, and mid-year tariff changes in rate levels.
- Note 4: Amount includes End User SLC Waiver Revenue for NECA Tariff participants.
- Note 5: Residue for Distribution is Total Revenues less Total Expenses.
- Note 6: Residue Ratio is calculated by dividing the amount of Residue for Distribution by the amount of Average Net Investment and multiplying by 100.

TABLE 3.6

NATIONAL EXCHANGE CARRIER ASSOCIATION, INC. SUMMARY OF TRAFFIC SENSITIVE POOL RESULTS

	Pool Year	Percentage	
Line Item (Note 1)	1998	1999	Change (Note 3)
Traffic Sensitive Earned Revenue (Note 6)	670,033,859	664,721,851	-0.79%
Local Switching Support (Note 6)	295,469,997	278,294,099	-5.81%
Traffic Sensitive Net Realized Uncollectibles	131,731	98,489	-25.23%
Traffic Sensitive Net Earned Revenue	965,372,125	942,917,461	-2.33%
Total Traffic Sensitive Revenues	965,372,125	942,917,461	-2.33%
NECA Administrative Costs	15,448,417	15,713,016	1.71%
Average Schedule Company Settlements	407,032,066	369,582,395	-9.20%
Traffic Sensitive Expenses & Other Taxes	375,207,475	407,479,535	8.60%
Traffic Sensitive Adjusted Federal Income Tax	34,771,047	30,555,428	-12.12%
Total Traffic Sensitive Expenses	832,459,005	823,330,374	-1.10%
Traffic Sensitive Residue For Distribution (Note 4)	132,913,120	119,587,087	-10.03%
Traffic Sensitive Average Net Investment	874,544,818	905,415,933	3.53%
Traffic Sensitive Residue Ratio (Note 5)	15.20%	13.21%	-13.09%

- Note 1: All of the individual line items include some estimates and are subject to further adjustments under current NECA procedures.
- Note 2: The Pool Year is the calendar year. The 1998 Pool Year data is reported as of February 28, 1999. The 1999 Pool Year data is reported as of February 29, 2000.
- Note 3: Year to year changes are affected by changes in the number of companies participating in NECA tariffs, sales and acquisitions of assets by participating companies, average schedule to cost conversions, and mid-year tariff changes in rate levels.
- Note 4: Residue for Distribution is Total Revenues less Total Expenses.
- Note 5: Residue Ratio is calculated by dividing the amount of Residue for Distribution by the amount of Average Net Investment and multiplying by 100.

Table 3.7

Long Term Support Payment History

Payment Year	Payments (\$ Millions)	Annual Growth In Payments
	(+)	
1989	\$235.7	
1990	\$262.6	11.40%
1991	\$271.7	3.49%
1992	\$305.7	12.51%
1993	\$322.7	5.53%
1994	\$346.6	7.44%
1995	\$382.3	10.27%
1996	\$425.6	11.35%
1997	\$469.5	10.31%
1998	\$476.3	1.45%
1999	\$473.2	-0.66%
2000	\$479.1	1.26%

Notes:

Payments for 1989 though 1992 and 1994 through 1997 are as reported by NECA as of the end of February of the following year.

Payments for 1989 are for nine months only (program began April 1).

Payments for 1993 are as subsequently revised by NECA.

Payments for 1998 and 1999 are latest revisions provided by USAC.

Payments for 2000 are projections provided by USAC.

Table 3.8

Local Switching Support Payment History

Payment	Payments	Annual Growth
Year	(\$ Millions)	In Payments
1993	\$311.0	
1994	\$303.9	-2.28%
1995	\$325.3	7.04%
1996	\$348.0	6.98%
1997	\$350.6	0.75%
1998	\$387.3	10.46%
1999	\$382.9	-1.13%
2000	\$390.8	2.08%

Notes:

Payments for 1993 - 1997 are estimates of DEM weighting impacts.

Payments for 1993 are as estimated in the May 1996 Monitoring Report in CC Docket No. 87-339.

For companies not in NECA's common line and traffic sensitive pools, an estimate was developed using the study area specific 4th quarter 1998 Local Switching Support amounts. The 1998 levels were reduced by 5% per year to determine the 1994 - 1997 amounts.

Payments for 1998 and 1999 are latest revisions provided by USAC.

Payments for 2000 are projections provided by USAC.

Table 3.9

High-Cost Programs Fund Size Projections and Prior Year Actuals (in Millions of Dollars)

Programs	Total 1998	Total 1999	Total 2000	1st Quarter 2000	2nd Quarter 2000	3rd Quarter 2000	4th Quarter 2000
High Cost Loop Support	827.3	864.1	897.8	223.6	224.0	224.6	225.7
Long Term Support	476.3	473.2	479.1	119.8	119.7	119.8	119.9
Local Switching Support	387.3	382.9	390.0	97.3	97.3	97.6	97.7
Incremental Support under the Forward-Looking Mechanism	-	-	199.4	57.5	46.7	43.9	51.4
Interstate Access Support	-	-	325.0	-	-	162.5	162.5
Prior Period True-ups	-	-	-15.1	-3.3	6.6	-21.6	3.2
Administrative Expenses	4.8	7.1	5.1	1.0	1.4	1.3	1.4
Interest Income	-5.1	-2.7	-3.2	-0.6	-0.6	-0.6	-1.4
Total	1690.6	1724.7	2278.1	495.2	495.0	627.4	660.4

Note: Details may not appear to add to totals due to rounding

Table 3.10
Total Projected High Cost Support Payments for 2000 by State

State or Jurisdiction	USF High Cost Loop Support	Long Term Support	Local Switching Support	Total High Cost Support
ALABAMA	\$22,450,089	\$7,334,976	\$6,553,500	\$36,338,565
ALASKA	\$38,841,252	\$16,954,464	\$15,444,060	\$71,239,776
AMERICAN SAMOA	\$0	\$258,360	\$332,736	\$591,096
ARIZONA	\$19,901,646	\$3,111,216	\$10,326,636	\$33,339,498
ARKANSAS	\$46,308,642	\$15,393,852	\$7,767,324	\$69,469,818
CALIFORNIA	\$28,553,226	\$13,271,160	\$7,454,040	\$49,278,426
COLORADO	\$28,096,014	\$12,112,248	\$4,030,632	\$44,238,894
CONNECTICUT	\$0	\$162,960	\$722,796	\$885,756
DELAWARE	\$0	\$0	\$0	\$0
DISTRICT OF COLUMBIA	\$0	\$0	\$0	\$0
FLORIDA	\$10,582,068	\$5,321,388	\$3,755,964	\$19,659,420
GEORGIA	\$42,690,783	\$17,862,864	\$12,907,368	\$73,461,015
GUAM	\$1,319,388	\$1,946,412	\$0	\$3,265,800
HAWAII	\$378,648	\$158,700	\$785,712	\$1,323,060
IDAHO	\$18,866,496	\$3,459,084	\$6,609,252	\$28,934,832
ILLINOIS	\$6,703,692	\$6,212,292	\$11,883,972	\$24,799,956
INDIANA	\$4,920,684	\$5,134,140	\$9,039,756	\$19,094,580
IOWA	\$4,380,924	\$7,237,440	\$15,022,572	\$26,640,936
KANSAS KENTUCKY	\$38,856,396 \$9,725,148	\$11,451,864	\$13,598,664	\$63,906,924
LOUISIANA	\$43,967,160	\$4,899,432 \$16,729,284	\$4,965,276 \$6,710,328	\$19,589,856
MAINE	\$6,038,088	\$6,008,532	\$7,473,528	\$67,406,772 \$19,520,148
MARYLAND	\$0,030,088	\$91,332	\$460,944	\$552,276
MASSACHUSETTS	\$21,444	\$102,228	\$470,220	\$593,892
MICHIGAN	\$21,790,575	\$9,821,136	\$7,869,024	\$39,480,735
MINNESOTA	\$16,597,788	\$12,154,464	\$17,304,876	\$46,057,128
MISSISSIPPI	\$21,248,580	\$5,075,832	\$3,802,020	\$30,126,432
MISSOURI	\$39,819,414	\$10,660,200	\$8,184,984	\$58,664,598
MONTANA	\$25,776,324	\$10,009,296	\$9,331,704	\$45,117,324
NEBRASKA	\$8,071,248	\$3,861,012	\$11,089,044	\$23,021,304
NEVADA	\$4,419,954	\$916,380	\$6,354,036	\$11,690,370
NEW HAMPSHIRE	\$1,146,768	\$1,512,012	\$4,892,580	\$7,551,360
NEW JERSEY	\$0	\$0	\$970,056	\$970,056
NEW MEXICO	\$18,575,949	\$6,159,972	\$9,122,412	\$33,858,333
NEW YORK	\$14,991,570	\$6,806,316	\$18,517,740	\$40,315,626
NORTH CAROLINA	\$10,576,887	\$12,053,268	\$5,934,828	\$28,564,983
NORTH DAKOTA	\$7,991,145	\$5,982,072	\$10,478,196	\$24,451,413
NORTHERN MARIANA ISLANDS	\$2,456,736	\$0	\$727,284	\$3,184,020
OHIO	\$5,822,097	\$5,213,316	\$4,654,416	\$15,689,829
OKLAHOMA	\$32,956,974	\$16,412,304	\$13,178,088	\$62,547,366
OREGON PENNSYLVANIA	\$22,444,113 \$1,094,916	\$9,253,548	\$7,365,696	\$39,063,357
PUERTO RICO	\$1,094,916 \$51,969,894	\$14,136,852 \$91,621,539	\$7,010,208 \$0	\$22,241,976 \$143,591,433
RHODE ISLAND	\$0	\$0	\$0 \$0	\$143,391,433
SOUTH CAROLINA	\$20,181,882	\$11,098,404	\$10,728,084	\$42,008,370
SOUTH DAKOTA	\$5,946,252	\$5,040,072	\$9,934,260	\$20,920,584
TENNESSEE	\$11,913,090	\$10,393,116	\$7,549,956	\$29,856,162
TEXAS	\$69,832,119	\$29,650,692	\$18,153,096	\$117,635,907
UTAH	\$3,907,836	\$1,488,012	\$5,367,252	\$10,763,100
VERMONT	\$3,728,442	\$2,388,756	\$4,835,772	\$10,952,970
VIRGIN ISLANDS	\$16,946,640	\$7,206,216	\$0	\$24,152,856
VIRGINIA	\$4,368,888	\$3,342,300	\$4,096,092	\$11,807,280
WASHINGTON	\$23,499,126	\$13,267,908	\$5,845,440	\$42,612,474
WEST VIRGINIA	\$18,559,623	\$1,061,352	\$3,533,544	\$23,154,519
WISCONSIN	\$17,633,034	\$12,832,080	\$22,103,028	\$52,568,142
WYOMING	\$16,673,574	\$4,500,960	\$5,583,684	\$26,758,218
INDUSTRY	\$893,543,226	\$479,133,615	\$390,832,680	\$1,763,509,521

The values in this table do not take into account the new non-rural support mechanisms.

Table 3.11
Projected High Cost Support Using the New Non-Rural Support Mechanisms

	ИОИ	I-RURAL COMPANI	ES	RURAL	TOTAL
	New High		Total	Projected	Projected
STATE OR JURISDICTION	Cost Model	Hold-Harmless	Projected	Support	High Cost
	Support	Support	Support	Amount	Support
ALABAMA	51,743,655	=	51,743,655	27,076,944	78,820,599
ALASKA	-	-	-	71,239,776	71,239,776
AMERICAN SAMOA	-	-	-	591,096	591,096
ARIZONA	-	-	-	33,339,498	33,339,498
ARKANSAS	-	3,100,323	3,100,323	66,369,495	69,469,818
CALIFORNIA	-	6,175,854	6,175,854	43,102,572	49,278,426
COLORADO	-	1,264,752	1,264,752	42,974,142	44,238,894
CONNECTICUT	-	=	-	885,756	885,756
DELAWARE	=	=	-	-	-
DISTRICT OF COLUMBIA	-	-	-	-	-
FLORIDA	-	-	-	19,659,420	19,659,420
GEORGIA	-	-	-	73,461,015	73,461,015
GUAM	-	-	-	3,265,800	3,265,800
HAWAII	-	-	-	1,323,060	1,323,060
IDAHO	-	-	-	28,934,832	28,934,832
ILLINOIS	-	-	-	24,799,956	24,799,956
INDIANA	-	121,674	121,674	18,972,906	19,094,580
IOWA	-	-	-	26,640,936	26,640,936
KANSAS	-	-	-	63,906,924	63,906,924
KENTUCKY	1,212,109	769,140	1,981,249	18,591,753	20,573,002
LOUISIANA	-	-	-	67,406,772	67,406,772
MAINE	10,775,773	-	10,775,773	19,520,148	30,295,921
MARYLAND	-	-	-	552,276	552,276
MASSACHUSETTS	-	-	-	593,892	593,892
MICHIGAN	-	495,153	495,153	38,985,582	39,480,735
MINNESOTA	-	-	-	46,057,128	46,057,128
MISSISSIPPI	103,707,452	-	103,707,452	23,385,303	127,092,755
MISSOURI	-	10,446,939	10,446,939	48,217,659	58,664,598
MONTANA	1,541,525	-	1,541,525	44,582,064	46,123,589
NEBRASKA	-	-	-	23,021,304	23,021,304
NEVADA	-	-	-	11,690,370	11,690,370
NEW HAMPSHIRE	-	-	-	7,551,360	7,551,360
NEW JERSEY	-	-	-	970,056	970,056
NEW MEXICO	-	2,340,885	2,340,885	31,517,448	33,858,333
NEW YORK	-	4 007 040	4 007 040	40,315,626	40,315,626
NORTH CAROLINA	-	4,007,043	4,007,043	24,557,940	28,564,983
NORTH DAKOTA	-	-	-	24,451,413	24,451,413
NORTHERN MARIANA ISLANDS	-	-	-	3,184,020	3,184,020
OHIO	-	- 770 700	770 700	15,689,829	15,689,829
OKLAHOMA	-	770,766	770,766	61,776,600	62,547,366
OREGON PENNSYLVANIA	-	-	-	39,063,357	39,063,357
PUERTO RICO	-	143,591,433	142 501 422	22,241,976	22,241,976
	-	143,591,433	143,591,433	-	143,591,433
RHODE ISLAND	-	4 240 040	4 240 040	-	42 000 270
SOUTH CAROLINA	-	4,349,010	4,349,010	37,659,360	42,008,370
SOUTH DAKOTA	-	-	-	20,920,584	20,920,584
TENNESSEE	-	1 126 100	1 426 400	29,856,162	29,856,162
TEXAS UTAH	-	1,436,400	1,436,400	116,199,507	117,635,907
	- 45 402 507	-	- 45 402 507	10,763,100	10,763,100
VERMONT VIDGIN ISLANDS	15,103,587	-	15,103,587	10,621,179	25,724,766
VIRGIN ISLANDS	-	4 457 000	1 457 000	24,152,856	24,152,856
VIRGINIA	-	1,457,808	1,457,808	10,349,472	11,807,280
WASHINGTON	-	-	24 224 265	42,612,474	42,612,474
WEST VIRGINIA	31,234,865	-	31,234,865	22,134,636	53,369,501
WISCONSIN WYOMING	- 3,612,180	- 1,362,354	4,974,534	52,568,142 22,451,988	52,568,142 27,426,522
VV I CIVIII VO	5,012,100	1,302,334	7,074,004	22,731,300	21,420,022
TOTAL INDUSTRY	218,931,146	181,689,534	400,620,680	1,560,757,464	1,961,378,144

Table 3.12 High Cost Loop Payment Projections By Study Area

Study Area		1998	1999	2000	2000	2000	2000	2000
ID Code	Study Area Name	Total	Total	Total	1st Quarter	2nd Quarter	3rd Quarter	4th Quarter
TOTAL	ALABAMA	\$21,947,616	\$21,762,696	\$22,450,089	\$5,149,662	\$5,496,807	\$5,901,810	\$5,901,810
250281	CONTEL AL DBA GTE AL	\$3,176,162	\$4,156,152	\$3,132,975	\$440,136	\$793,095	\$949,872	\$949,872
250282	BLOUNTSVILLE TEL CO	\$576,591	\$507,840	\$588,048	\$147,012	\$147,012	\$147,012	\$147,012
250283	BRINDLEE MOUNTAIN	\$0	\$0	\$0	\$0	\$0	\$0	\$0
250284	BUTLER TEL CO	\$1,213,000	\$1,267,074	\$593,484	\$148,371	\$148,371	\$148,371	\$148,371
250285	CASTLEBERRY TEL CO	\$2,826	\$8,880	\$10,956	\$2,739	\$2,739	\$2,739	\$2,739
250286	NATIONAL OF ALABAMA	\$10,140	\$36,240	\$42,996	\$10,749	\$10,749	\$10,749	\$10,749
250290	FARMERS TEL COOP -AL	\$265,305	\$597,840	\$981,780	\$245,445	\$245,445	\$245,445	\$245,445
250293	GTE SOUTH INC AL	\$8,918,950	\$6,818,904	\$6,128,646	\$1,667,844	\$1,662,030	\$1,399,386	\$1,399,386
250295	GRACEBA TOTAL COMM	\$0	\$0	\$0	\$0	\$0	\$0	\$0
250298	GULF TEL CO - AL	\$0	\$0	\$1,761,768	\$185,007	\$185,007	\$695,877	\$695,877
250299	HAYNEVILLE TEL CO	\$177,695	\$317,172	\$317,436	\$79,359	\$79,359	\$79,359	\$79,359
250300	HOPPER TEL. CO INC	\$851,931	\$906,948	\$911,772	\$227,943	\$227,943	\$227,943	\$227,943
250301	FRONTIER-LAMAR CNTY	\$2,718	\$6,276	\$12,312	\$3,078	\$3,078	\$3,078	\$3,078
250302	ALLTEL ALABAMA	\$2,404,691	\$2,502,966	\$2,549,580	\$637,395	\$637,395	\$637,395	\$637,395
250304	MILLRY TEL CO	\$1,036,228	\$1,109,328	\$1,124,496	\$281,124	\$281,124	\$281,124	\$281,124
250305	MON-CRE TEL COOP	\$297,560	\$331,944	\$299,016	\$74,754	\$74,754	\$74,754	\$74,754
250306	FRONTIER COMMAL	\$128,168	\$94,068	\$226,704	\$56,676	\$56,676	\$56,676	\$56,676
250307	MOUNDVILLE TEL CO	\$0	\$0	\$0	\$0	\$0	\$0	\$0
250308	NEW HOPE TEL COOP	\$0	\$0	\$0	\$0	\$0	\$0	\$0
250311	OAKMAN TEL CO (TDS)	\$20,021	\$51,600	\$59,412	\$14,853	\$14,853	\$14,853	\$14,853
250312	OTELCO TELEPHONE LLC	\$0	\$0	\$0	\$0	\$0	\$0	\$0
250314	PEOPLES TEL CO	\$1,458,604	\$1,968,144	\$2,044,572	\$511,143	\$511,143	\$511,143	\$511,143
250315	PINE BELT TEL CO	\$535,095	\$442,248	\$427,332	\$106,833	\$106,833	\$106,833	\$106,833
250316	RAGLAND TEL CO	\$330,570	\$294,840	\$397,092	\$99,273	\$99,273	\$99,273	\$99,273
250317	ROANOKE TEL CO	\$0 \$535.505	\$0	\$0 \$015,413	\$0	\$0 \$202.853	\$0	\$0
250318	FRONTIER COMM-SOUTH	\$535,505	\$335,928	\$815,412	\$203,853	\$203,853	\$203,853	\$203,853
250322	UNION SPRINGS TEL CO	\$5,856	\$8,304	\$24,300	\$6,075	\$6,075	\$6,075	\$6,075
255181	SO CENTRAL BELL-AL	\$0	\$0	\$0	\$0	\$0	\$0	\$0
TOTAL	ALASKA	\$31,963,777	\$36,946,791	\$38,841,252	\$9,710,313	\$9,710,313	\$9,710,313	\$9,710,313
613000	ALASKA COMM. SYS-ATU	\$0	\$0	\$0	\$0	\$0	\$0	\$0
613001	ARCTIC SLOPE TEL	\$526,877	\$497,364	\$609,132	\$152,283	\$152,283	\$152,283	\$152,283
613002	BETTLES TEL CO INC	\$33,420	\$60,408	\$53,280	\$13,320	\$13,320	\$13,320	\$13,320
613003	BRISTOL BAY TEL COOP	\$281,913	\$355,584	\$340,404	\$85,101	\$85,101	\$85,101	\$85,101
613004	BUSH-TELL INC.	\$210,457	\$226,224	\$202,680	\$50,670	\$50,670	\$50,670	\$50,670
613005	CIRCLE UTILITIES	\$11,851	\$9,012	\$9,012	\$2,253	\$2,253	\$2,253	\$2,253
613006	COPPER VALLEY TEL	\$1,680,532	\$2,409,384	\$2,780,424	\$695,106	\$695,106	\$695,106	\$695,106
613007	CORDOVA TEL COOP	\$150,263	\$235,488	\$257,856	\$64,464	\$64,464	\$64,464	\$64,464
613008	PTI COMMALASKA	\$1,328,851	\$1,502,082	\$1,960,908	\$490,227	\$490,227	\$490,227	\$490,227
613009	GTE ALASKA INC.	\$0	\$0	\$0	\$0	\$0	\$0	\$0
613010	GLACIER STATE TEL CO	\$10,862,513	\$11,425,488	\$10,945,608	\$2,736,402	\$2,736,402	\$2,736,402	\$2,736,402
613011	INTERIOR TEL CO INC	\$1,191,526	\$1,852,179	\$2,119,860	\$529,965	\$529,965	\$529,965	\$529,965
613012	JUNEAU & DOUGLAS TEL	\$36,696	\$0	\$0	\$0	\$0	\$0	\$0
613013	KETCHIKAN PUBLIC UT	\$262,486	\$332,136	\$937,128	\$234,282	\$234,282	\$234,282	\$234,282
613015	MATANUSKA TEL ASSOC	\$10,740,141	\$12,365,256	\$13,174,032	\$3,293,508	\$3,293,508	\$3,293,508	\$3,293,508
613016	MUKLUK TEL CO INC	\$398,167	\$586,545	\$676,392	\$169,098	\$169,098	\$169,098	\$169,098
613017	ALASKA TEL CO	\$278,896	\$137,772	\$157,020	\$39,255	\$39,255	\$39,255	\$39,255
613018	NUSHAGAK TEL COOP	\$359,345	\$366,504	\$367,104	\$91,776	\$91,776	\$91,776	\$91,776
613019	OTZ TEL COOPERATIVE	\$389,932	\$612,180	\$727,776	\$181,944	\$181,944	\$181,944	\$181,944
613020	SITKA TELEPHONE CO	\$1,293,965	\$2,016,525	\$1,671,696	\$417,924	\$417,924	\$417,924	\$417,924
613022	TEL UTIL OF ALASKA	\$0	\$0	\$0	\$0	\$0	\$0	\$0
613023	UNITED UTILITIES INC	\$1,595,208	\$1,642,752	\$1,490,076	\$372,519	\$372,519	\$372,519	\$372,519
613025	YUKON TEL CO INC	\$112,267	\$129,276	\$104,376	\$26,094	\$26,094	\$26,094	\$26,094
	NORTH COUNTRY TEL CO	\$24,023	\$14,724	\$15,012	\$3,753	\$3,753	\$3,753	\$3,753
613028	SUMMIT TEL & TEL -AK	\$194,447	\$169,908	\$241,476	\$60,369	\$60,369	\$60,369	\$60,369
TOTAL	AMERICAN SAMOA TELECOMM	\$0 \$0	\$0	\$0 \$0	\$0 \$0	\$0 \$0	\$0 \$0	\$0
673900	AMERICAN SAMOA TELECOMM	\$0	\$0	\$0	\$0	\$0	\$0	\$0
TOTAL	ARIZONA	\$19,492,163	\$18,633,267	\$19,901,646	\$4,835,160	\$4,912,794	\$5,076,846	\$5,076,846
452169	SAN CARLOS APACHE	\$6,609	\$316,194	\$748,794	\$84,795	\$130,491	\$266,754	\$266,754
452171	ARIZONA TELEPHONE CO	\$549,113	\$729,588	\$669,780	\$167,445	\$167,445	\$167,445	\$167,445
452171	CITIZENS UTILITIES	\$5,793,221	\$5,164,248	\$4,640,964	\$1,160,241	\$1,160,241	\$1,160,241	\$1,160,241
452172	TOHONO O'ODHAM UTIL.	\$274,153	\$237,576	\$601,668	\$1,160,241	\$1,160,241	\$1,160,241	\$1,160,241
452173	SOUTHWESTERN TEL CO	\$274,153	\$318,084	\$369,777	\$61,494	\$91,077	\$108,603	\$108,603
452174	CENTURYTEL SW-AZ	\$182,258	\$181,176	\$218,532	\$54,633	\$54,633	\$54,633	\$54,633
452175	VALLEY TEL COOP-AZ	\$1,153,068	\$1,007,964	\$1,718,064	\$429,516	\$429,516	\$429,516	\$429,516
452170	GILA RIVER TELECOM.	\$965,481	\$1,334,739	\$1,718,004	\$313,767	\$313,767	\$313,767	\$313,767
452179	ACCIPITER COMM.	\$128,635	\$231,096	\$436,719	\$102,282	\$104,637	\$114,900	\$114,900
	FORT MOJAVE TEL, INC	\$289,942	\$305,574	\$268,452	\$67,113	\$67,113	\$67,113	\$67,113
	MIDVALE-AZ	\$165,276	\$122,700	\$328,140	\$82,035	\$82,035	\$82,035	\$82,035
702220	ARIZONA (CONT.)	ψ100,210	Ψ122,100	ψ020,170	Ψ02,000	Ψ02,000	Ψ02,000	Ψ02,000
452302	CONTEL CALIF - AZ	\$562,827	\$81,660	\$407,028	\$101,757	\$101,757	\$101,757	\$101,757
	TABLE TOP TEL CO	\$302,327	\$219,288	\$629,028	\$157,257	\$157,257	\$157,257	\$157,257
454426	CITIZENS-ARIZONA	\$3,380,909	\$4,504,104	\$4,851,924	\$1,212,981	\$1,212,981	\$1,212,981	\$1,212,981
	NAVAJO COMMUN-AZ	\$2,445,450	\$2,212,176	\$2,757,708	\$689,427	\$689,427	\$689,427	\$689,427
	U S WEST, INC AZ	\$3,087,043	\$1,667,100	\$0	\$0	\$0	\$0	\$0
.30.01		\$3,007,040	Ţ.,557,100	\$5	Ψ	Ψ	Ψ	ΨΟ
TOTAL	ARKANSAS	\$46,089,633	\$51,027,561	\$46,308,642	\$11,363,382	\$11,430,222	\$11,757,519	\$11,757,519
	ALLTEL ARKANSAS INC	\$8,582,631	\$9,909,816	\$9,481,116	\$2,370,279	\$2,370,279	\$2,370,279	
		. ,,	. , ,	. , ,	. ,,	. ,,=	,=	. ,,

Table 3.12 High Cost Loop Payment Projections By Study Area

		High Cos						
Study Area		1998 Total	1999 Total	2000 Total	2000	2000	2000	2000
ID Code	Study Area Name	Total	Total	Total	1st Quarter	2nd Quarter	3rd Quarter	4th Quarter
401692	ARKANSAS TEL CO	\$114,721	\$284,808	\$400,320	\$96,663	\$96,663	\$103,497	\$103,497
401697	CENTRAL ARKANSAS TEL	\$242,167	\$236,136	\$281,760	\$70,440	\$70,440	\$70,440	\$70,440
401698	CLEVELAND COUNTY TEL	\$366,437	\$478,497	\$432,144	\$108,036	\$108,036	\$108,036	\$108,036
	DECATUR TEL CO INC	\$21,734	\$21,567	\$12,102	\$2,730	\$2,730	\$3,321	\$3,321
401702	SOUTH ARKANSAS TEL	\$203,880	\$413,883	\$415,164	\$103,791	\$103,791	\$103,791	\$103,791
401704	LAVACA TEL CO-AR	\$0	\$0	\$0	\$0	\$0	\$0	\$0
	CENTURYTEL- ARKANSAS	\$5,848,092	\$6,467,724	\$7,014,609	\$1,736,292	\$1,739,121	\$1,769,598	\$1,769,598
401709	MADISON COUNTY TEL MAGAZINE TEL CO	\$255,568	\$335,112	\$287,640	\$71,910	\$71,910	\$71,910	\$71,910
401710 401711	CENTURYTEL-MTN HOME	\$27,317 \$2,264,176	\$24,660 \$2,619,396	\$27,636 \$3,334,767	\$6,909 \$780,615	\$6,909 \$813,180	\$6,909 \$870,486	\$6,909 \$870,486
401711	MOUNTAIN VIEW TEL CO	\$2,264,176	\$95,412	\$110,832	\$27,708	\$27,708	\$27,708	\$27,708
401713	NORTH ARKANSAS TEL	\$2,571,436	\$2,626,068	\$2,668,284	\$667,071	\$667,071	\$667,071	\$667,071
	PRAIRIE GROVE TEL CO	\$0	\$0	\$0	\$0	\$0	\$0	\$0
401720	CENTURYTEL-REDFIELD	\$225,453	\$294,402	\$334,218	\$73,737	\$73,737	\$93,372	\$93,372
401721	RICE BELT TEL CO	\$56,587	\$32,964	\$36,000	\$9,000	\$9,000	\$9,000	\$9,000
	E RITTER TEL CO	\$57,600	\$103,668	\$118,236	\$29,559	\$29,559	\$29,559	\$29,559
401724	SW ARKANSAS TEL COOP	\$1,531,904	\$1,448,772	\$1,332,744	\$333,186	\$333,186	\$333,186	\$333,186
401726	TRI-COUNTY TEL CO-AR	\$834,750	\$946,692	\$1,169,268	\$292,317	\$292,317	\$292,317	\$292,317
401727	CENTURYTEL-SOUTH AR	\$634,922	\$796,572	\$635,937	\$156,780	\$157,833	\$160,662	\$160,662
401729 401730	WALNUT HILL TEL CO CONTEL AR DBA GTE AR	\$2,344,126 \$5,773,748	\$2,246,616 \$7,702,236	\$2,490,180 \$3,197,976	\$622,545 \$799,494	\$622,545 \$799,494	\$622,545 \$799,494	\$622,545 \$799,494
401730	YELCOT TEL CO INC	\$420,512	\$387.816	\$439.008	\$109,752	\$109,752	\$109,752	\$199,494 \$109.752
401733	YELL COUNTY TEL CO	\$369,818	\$509,988	\$641,592	\$160,398	\$160,398	\$160,398	\$160,398
401790	CONTEL KS DBA GTE AR	\$0	\$0	\$213,816	\$53,454	\$53,454	\$53,454	\$53,454
402080	GTE SOUTHWEST INC-AR	\$8,076,149	\$9,194,220	\$8,025,294	\$1,908,501	\$1,908,501	\$2,104,146	\$2,104,146
403031	SCOTT COUNTY TEL CO	\$118,757	\$124,476	\$107,676	\$26,919	\$26,919	\$26,919	\$26,919
405211	SOUTHWESTERN BELL-AR	\$5,120,049	\$3,726,060	\$3,100,323	\$745,296	\$775,689	\$789,669	\$789,669
TOTAL	CALIFORNIA	\$28,886,748	\$30,136,113	\$28,553,226	\$7,136,103	\$7.046.420	\$7.200.24E	\$7 000 0 4F
542301	CALAVERAS TEL CO	\$28,886,748	\$575,100	\$760,896	\$190.224	\$7,016,433 \$190,224	\$7,200,345 \$190.224	\$7,200,345 \$190,224
542301	CONTEL OF CALIFORNIA	\$2,555,488	\$575,100 \$55,140	\$700,890	\$190,224	\$190,224	\$190,224	\$190,224
	CITIZENS UTIL OF CA	\$6,169,673	\$9,117,492	\$9,062,268	\$2,265,567	\$2,265,567	\$2,265,567	\$2,265,567
542311	CAL-ORE TELEPHONE CO	\$661,725	\$528,732	\$436,104	\$109,026	\$109,026	\$109,026	\$109,026
542313	DUCOR TELEPHONE CO	\$293,352	\$414,816	\$527,640	\$131,910	\$131,910	\$131,910	\$131,910
542315	EVANS TEL CO.	\$878,956	\$796,800	\$539,400	\$134,850	\$134,850	\$134,850	\$134,850
542318	FORESTHILL TEL CO.	\$500,701	\$436,524	\$497,604	\$124,401	\$124,401	\$124,401	\$124,401
542319	GTC OF CALIFORNIA	\$0	\$0	\$0	\$0	\$0	\$0	\$0
542321	HAPPY VALLEY TEL CO	\$1,089,472	\$1,133,328	\$1,158,699	\$282,900	\$291,933	\$291,933	\$291,933
	HORNITOS TEL CO	\$321,357	\$380,436	\$343,236	\$85,809	\$85,809	\$85,809	\$85,809
542323 542324	WINTERHAVEN TEL. CO. KERMAN TELEPHONE CO	\$440,994 \$260,326	\$438,993 \$401,964	\$451,809 \$384,360	\$110,448 \$96,090	\$113,787 \$96,090	\$113,787 \$96,090	\$113,787 \$96,090
542324	THE PONDEROSA TEL CO	\$3,162,810	\$3,101,664	\$3,510,864	\$877,716	\$877,716	\$877,716	\$877,716
542334	ROSEVILLE TEL CO	\$1,365,007	\$1,079,436	\$1,491,318	\$379,905	\$247,863	\$431,775	\$431,775
542338	SIERRA TELEPHONE CO	\$2,940,689	\$2,960,748	\$2,560,560	\$640,140	\$640,140	\$640,140	\$640,140
542339	THE SISKIYOU TEL CO	\$1,807,174	\$1,567,020	\$1,666,152	\$416,538	\$416,538	\$416,538	\$416,538
542343	THE VOLCANO TEL CO	\$1,223,044	\$1,600,500	\$1,323,432	\$330,858	\$330,858	\$330,858	\$330,858
542344	WEST COAST TEL OF CA	\$1,211,956	\$1,323,072	\$273,864	\$68,466	\$68,466	\$68,466	\$68,466
542346	PINNACLES TEL CO	\$155,858	\$167,712	\$188,136	\$47,034	\$47,034	\$47,034	\$47,034
543402	CITIZENS GOLDN STATE	\$1,391,666	\$1,913,796	\$1,707,864	\$426,966	\$426,966	\$426,966	\$426,966
544342	CITIZENS TUOLUMNE	\$1,788,092	\$2,142,840	\$1,669,020	\$417,255	\$417,255	\$417,255	\$417,255
545170	PACIFIC BELL	\$0	\$0	\$0	\$0	\$0	\$0	\$0
TOTAL	COLORADO	\$29.084.089	\$28,273,371	\$28,096,014	\$7,134,336	\$6,863,640	\$7,049,019	\$7,049,019
461835	SUNFLOWER TEL - CO	\$90,681	\$176,220	\$126,990	\$29,679	\$29,679	\$33,816	\$33,816
462178	AGATE TEL CO	\$22,116	\$15,060	\$15,552	\$3,888	\$3,888	\$3,888	\$3,888
	BIJOU TEL COOP ASSOC	\$0	\$0	\$80,538	\$18,897	\$20,547	\$20,547	\$20,547
	BLANCA TEL CO	\$271,957	\$270,576	\$311,280	\$77,820	\$77,820	\$77,820	\$77,820
	DELTA COUNTY TEL CO	\$626,735	\$1,096,578	\$1,087,764	\$271,941	\$271,941	\$271,941	\$271,941
462185	CENTURYTEL OF EAGLE	\$18,391,973	\$18,507,024	\$18,507,024	\$4,626,756	\$4,626,756	\$4,626,756	\$4,626,756
	EASTERN SLOPE RURAL	\$237,060	\$221,766	\$240,636	\$60,159	\$60,159	\$60,159	\$60,159
462187 462188	EL PASO COUNTY TEL FARMERS TEL CO - CO	\$125,448 \$155,889	\$164,304 \$146,868	\$184,008 \$186,672	\$46,002 \$46,668	\$46,002 \$46,668	\$46,002 \$46,668	\$46,002 \$46,668
	HAXTUN TEL CO	\$155,889	\$146,868	\$186,672	\$46,668 \$95,325	\$46,668 \$95,325	\$46,668 \$95,325	\$46,668 \$95,325
-JZ 13U	COLORADO (CONT.)	ψ171,700	Ψ201,330	ψου 1,000	ψυυ,υΖυ	ψυυ,υΖυ	ψυυ,υΖυ	ψυυ,υΖΌ
462192	BIG SANDY TELECOM	\$301,898	\$228,696	\$259,068	\$64,767	\$64,767	\$64,767	\$64,767
402132		0.00 -00		\$182,748	\$45,687	\$45,687	\$45,687	\$45,687
	NUCLA-NATURITA TEL	\$186,538	\$208,260	\$102,740				
462193 462194	NUNN TEL CO	\$127,999	\$147,627	\$189,564	\$47,391	\$47,391	\$47,391	
462193 462194 462195	NUNN TEL CO SOUTH PARK TEL. CO.	\$127,999 \$260,649	\$147,627 \$279,204	\$189,564 \$302,559	\$68,202	\$77,985	\$47,391 \$78,186	\$78,186
462193 462194 462195 462196	NUNN TEL CO SOUTH PARK TEL. CO. PEETZ COOP TEL CO	\$127,999 \$260,649 \$73,816	\$147,627 \$279,204 \$62,388	\$189,564 \$302,559 \$65,172	\$68,202 \$16,293	\$77,985 \$16,293	\$47,391 \$78,186 \$16,293	\$47,391 \$78,186 \$16,293
462193 462194 462195 462196 462197	NUNN TEL CO SOUTH PARK TEL. CO. PEETZ COOP TEL CO PHILLIPS COUNTY TEL	\$127,999 \$260,649 \$73,816 \$0	\$147,627 \$279,204 \$62,388 \$0	\$189,564 \$302,559 \$65,172 \$0	\$68,202 \$16,293 \$0	\$77,985 \$16,293 \$0	\$47,391 \$78,186 \$16,293 \$0	\$78,186 \$16,293 \$0
462193 462194 462195 462196 462197 462198	NUNN TEL CO SOUTH PARK TEL. CO. PEETZ COOP TEL CO PHILLIPS COUNTY TEL PINE DRIVE TEL CO	\$127,999 \$260,649 \$73,816 \$0 \$3,474	\$147,627 \$279,204 \$62,388 \$0 \$12,288	\$189,564 \$302,559 \$65,172 \$0 \$14,268	\$68,202 \$16,293 \$0 \$3,567	\$77,985 \$16,293 \$0 \$3,567	\$47,391 \$78,186 \$16,293 \$0 \$3,567	\$78,186 \$16,293 \$0 \$3,567
462193 462194 462195 462196 462197 462198 462199	NUNN TEL CO SOUTH PARK TEL. CO. PEETZ COOP TEL CO PHILLIPS COUNTY TEL PINE DRIVE TEL CO PLAINS COOP TEL ASSN	\$127,999 \$260,649 \$73,816 \$0 \$3,474 \$649,585	\$147,627 \$279,204 \$62,388 \$0 \$12,288 \$736,116	\$189,564 \$302,559 \$65,172 \$0 \$14,268 \$785,784	\$68,202 \$16,293 \$0 \$3,567 \$196,446	\$77,985 \$16,293 \$0 \$3,567 \$196,446	\$47,391 \$78,186 \$16,293 \$0 \$3,567 \$196,446	\$78,186 \$16,293 \$0 \$3,567 \$196,446
462193 462194 462195 462196 462197 462198 462199 462201	NUNN TEL CO SOUTH PARK TEL. CO. PEETZ COOP TEL CO PHILLIPS COUNTY TEL PINE DRIVE TEL CO PLAINS COOP TEL ASSN RICO TEL CO	\$127,999 \$260,649 \$73,816 \$0 \$3,474 \$649,585 \$18,431	\$147,627 \$279,204 \$62,388 \$0 \$12,288 \$736,116 \$26,832	\$189,564 \$302,559 \$65,172 \$0 \$14,268 \$785,784 \$19,476	\$68,202 \$16,293 \$0 \$3,567 \$196,446 \$4,869	\$77,985 \$16,293 \$0 \$3,567 \$196,446 \$4,869	\$47,391 \$78,186 \$16,293 \$0 \$3,567 \$196,446 \$4,869	\$78,186 \$16,293 \$0 \$3,567 \$196,446 \$4,869
462193 462194 462195 462196 462197 462198 462199 462201 462202	NUNN TEL CO SOUTH PARK TEL. CO. PEETZ COOP TEL CO PHILLIPS COUNTY TEL PILL DRIVE TEL CO PLAINS COOP TEL ASSN RICO TEL CO ROGGEN TEL COOP CO	\$127,999 \$260,649 \$73,816 \$0 \$3,474 \$649,585 \$18,431 \$162,110	\$147,627 \$279,204 \$62,388 \$0 \$12,288 \$736,116 \$26,832 \$147,624	\$189,564 \$302,559 \$65,172 \$0 \$14,268 \$785,784 \$19,476 \$150,324	\$68,202 \$16,293 \$0 \$3,567 \$196,446 \$4,869 \$37,581	\$77,985 \$16,293 \$0 \$3,567 \$196,446 \$4,869 \$37,581	\$47,391 \$78,186 \$16,293 \$0 \$3,567 \$196,446 \$4,869 \$37,581	\$78,186 \$16,293 \$0 \$3,567 \$196,446 \$4,869 \$37,581
462193 462194 462195 462196 462197 462198 462199 462201 462202 462203	NUNN TEL CO SOUTH PARK TEL. CO. PEETZ COOP TEL CO PHILLIPS COUNTY TEL PINE DRIVE TEL CO PLAINS COOP TEL ASSN RICO TEL CO ROGGEN TEL COOP CO RYE TELEPHONE CO	\$127,999 \$260,649 \$73,816 \$0 \$3,474 \$649,585 \$18,431 \$162,110 \$452,901	\$147,627 \$279,204 \$62,388 \$0 \$12,288 \$736,116 \$26,832 \$147,624 \$532,560	\$189,564 \$302,559 \$65,172 \$00 \$14,268 \$785,784 \$19,476 \$150,324 \$707,730	\$68,202 \$16,293 \$0 \$3,567 \$196,446 \$4,869 \$37,581 \$175,386	\$77,985 \$16,293 \$0 \$3,567 \$196,446 \$4,869 \$37,581 \$175,386	\$47,391 \$78,186 \$16,293 \$00 \$3,567 \$196,446 \$4,869 \$37,581 \$178,479	\$78,186 \$16,293 \$0 \$3,567 \$196,446 \$4,869 \$37,581
462193 462194 462195 462196 462197 462198 462199 462201 462202 462203 462204	NUNN TEL CO SOUTH PARK TEL. CO. PEETZ COOP TEL CO PHILLIPS COUNTY TEL PILL DRIVE TEL CO PLAINS COOP TEL ASSN RICO TEL CO ROGGEN TEL COOP CO	\$127,999 \$260,649 \$73,816 \$0 \$3,474 \$649,585 \$18,431 \$162,110	\$147,627 \$279,204 \$62,388 \$0 \$12,288 \$736,116 \$26,832 \$147,624	\$189,564 \$302,559 \$65,172 \$0 \$14,268 \$785,784 \$19,476 \$150,324	\$68,202 \$16,293 \$0 \$3,567 \$196,446 \$4,869 \$37,581	\$77,985 \$16,293 \$0 \$3,567 \$196,446 \$4,869 \$37,581	\$47,391 \$78,186 \$16,293 \$0 \$3,567 \$196,446 \$4,869 \$37,581	\$78,186 \$16,293 \$0 \$3,567 \$196,446 \$4,869 \$37,581 \$178,479 \$149,208
462193 462194 462195 462196 462197 462198 462199 462201 462202 462203 462204 462206	NUNN TEL CO SOUTH PARK TEL. CO. PEETZ COOP TEL CO PHILLIPS COUNTY TEL PINE DRIVE TEL CO PLAINS COOP TEL ASSN RICO TEL CO ROGGEN TEL COOP CO RYE TELEPHONE CO COLUMBINE ACQ CORP	\$127,999 \$260,649 \$73,816 \$0 \$3,474 \$649,585 \$18,431 \$162,110 \$452,901 \$347,946	\$147,627 \$279,204 \$62,388 \$0 \$12,288 \$736,116 \$26,832 \$147,624 \$532,560 \$655,875	\$189,564 \$302,559 \$65,172 \$0 \$14,268 \$785,784 \$19,476 \$150,324 \$707,730 \$585,525	\$68,202 \$16,293 \$0 \$3,567 \$196,446 \$4,869 \$37,581 \$175,386 \$137,901	\$77,985 \$16,293 \$0 \$3,567 \$196,446 \$4,869 \$37,581 \$175,386 \$149,208	\$47,391 \$78,186 \$16,293 \$0 \$3,567 \$196,446 \$4,869 \$37,581 \$178,479 \$149,208	\$78,186 \$16,293 \$0 \$3,567 \$196,446 \$4,869 \$37,581 \$178,479 \$149,208
462193 462194 462195 462196 462197 462198 462199 462201 462202 462203 462204 462206 462207 462208	NUNN TEL CO SOUTH PARK TEL. CO. PEETZ COOP TEL CO PHILLIPS COUNTY TEL PINE DRIVE TEL CO PLAINS COOP TEL ASSN RICO TEL CO ROGGEN TEL COOP CO RYE TELEPHONE CO COLUMBINE ACQ CORP STONEHAM COOP TEL CO STRASBURG TEL CO CENTURYTEL-COLORADO	\$127,999 \$260,649 \$73,816 \$0 \$3,474 \$649,585 \$18,431 \$162,110 \$452,901 \$347,946 \$18,851 \$249,982 \$1,802,793	\$147,627 \$279,204 \$62,388 \$0 \$12,288 \$736,116 \$26,832 \$147,624 \$532,560 \$655,875 \$13,476 \$276,897 \$2,073,960	\$189,564 \$302,559 \$65,177 \$0 \$14,268 \$785,784 \$19,476 \$150,324 \$707,730 \$585,525 \$13,656 \$272,880 \$2,044,368	\$68,202 \$16,293 \$00 \$3,567 \$196,446 \$4,869 \$37,581 \$175,386 \$137,901 \$3,414 \$68,220 \$505,020	\$77,985 \$16,293 \$00 \$3,567 \$196,446 \$4,869 \$37,581 \$175,386 \$149,208 \$3,414 \$68,220 \$505,020	\$47,391 \$78,186 \$16,293 \$3,567 \$196,446 \$4,869 \$37,581 \$178,479 \$149,208 \$3,414 \$68,220 \$517,164	\$78,186 \$16,293 \$0 \$3,567 \$196,446 \$4,869 \$37,581 \$178,479 \$149,208 \$3,414 \$68,220 \$517,164
462193 462194 462195 462196 462197 462198 462199 462201 462202 462203 462204 462206 462207 462208 462208	NUNN TEL CO SOUTH PARK TEL. CO. PEETZ COOP TEL CO PHILLIPS COUNTY TEL PINE DRIVE TEL CO PLAINS COOP TEL ASSN RICO TEL CO ROGGEN TEL COOP CO RYE TELEPHONE CO COLUMBINE ACQ CORP STONEHAM COOP TEL CO STRASBURG TEL CO	\$127,999 \$260,649 \$73,816 \$0 \$3,474 \$649,585 \$18,431 \$162,110 \$452,901 \$347,946 \$18,851 \$249,982	\$147,627 \$279,204 \$62,388 \$0 \$12,288 \$736,116 \$26,832 \$147,624 \$532,560 \$655,875 \$13,476 \$276,897 \$2,073,960 \$85,284	\$189,564 \$302,559 \$65,172 \$0 \$14,268 \$785,784 \$19,476 \$150,324 \$707,730 \$585,525 \$13,656 \$272,880 \$2,044,368 \$103,680	\$68,202 \$16,293 \$3,567 \$196,446 \$4,869 \$37,581 \$175,386 \$137,901 \$3,414 \$68,220	\$77,985 \$16,293 \$0 \$3,567 \$196,446 \$4,869 \$37,581 \$175,386 \$149,208 \$3,414 \$68,220	\$47,391 \$78,186 \$16,293 \$0 \$3,567 \$196,446 \$4,869 \$37,581 \$178,479 \$149,208 \$3,414 \$68,220 \$517,164 \$25,920	\$78,186

Table 3.12 High Cost Loop Payment Projections By Study Area

Study Area		1998	1999	2000	2000	2000	2000	2000
ID Code	Study Area Name	Total	Total	Total	1st Quarter	2000 2nd Quarter	3rd Quarter	4th Quarter
465102	U S WEST, INC CO	\$4,155,464	\$1,973,628	\$1,264,752	\$453,363	\$159,927	\$325,731	\$325,731
TOTAL	CONNECTICUT	\$0	\$0	\$0	\$0	\$0	\$0	\$0
132454	THE WOODBURY TEL CO	\$0	\$0 \$0	\$0 \$0	\$0 \$0	\$0 \$0	\$0 \$0	\$0 \$0
135200	SOUTHERN NEW ENGLAND	\$0	\$0	\$0	\$0	\$0	\$0	\$0
TOTAL	DELAWARE	\$0	\$0	\$0	\$0	\$0	\$0	\$0
565010	DIAMOND STATE TEL	\$0	\$0	\$0	\$0	\$0	\$0	\$0
TOTAL 575020	DISTRICT OF COLUMBIA C & P TEL CO OF WASH	\$0 \$0	\$0 \$0	\$0 \$0	\$0 \$0	\$0 \$0	\$0 \$0	\$0 \$0
		•	•	* -	•		• •	•
TOTAL 210291	FLORIDA GTC, INC.	\$11,300,827 \$365,735	\$9,800,268 \$332,148	\$10,582,068 \$297,192	\$2,645,517 \$74,298	\$2,645,517 \$74,298	\$2,645,517 \$74,298	\$2,645,517 \$74,298
210231	FRONTIER COMM-SOUTH	\$160,447	\$150,216	\$441,996	\$110,499	\$110,499	\$110,499	\$110,499
210328	GTE FLORIDA INC.	\$440,114	\$0	\$0	\$0	\$0	\$0	\$0
210329	GTC, INC.	\$622,225	\$583,872	\$161,952	\$40,488	\$40,488	\$40,488	\$40,488
210330	VISTA-UNITED TELCOM	\$1,783,332	\$2,085,468	\$3,697,044	\$924,261	\$924,261	\$924,261	\$924,261
210331	ITS TELECOMM. SYS.	\$786,003	\$808,488	\$839,004	\$209,751	\$209,751	\$209,751	\$209,751
210335 210336	NORTHEAST FLORIDA ALLTEL FLORIDA INC.	\$954,310 \$2,328,182	\$926,412 \$2,662,320	\$1,034,724 \$2,474,424	\$258,681 \$618,606	\$258,681 \$618,606	\$258,681 \$618,606	\$258,681 \$618,606
210338	QUINCY TEL CO-FL DIV	\$403,241	\$559,152	\$733,824	\$183,456	\$183,456	\$183,456	\$183,456
210339	GTC, INC.	\$2,418,638	\$1,692,192	\$901,908	\$225,477	\$225,477	\$225,477	\$225,477
210341	SPRINT-FLORIDA, INC.	\$0	\$0	\$0	\$0	\$0	\$0	\$0
215191	SOUTHERN BELL-FL	\$1,038,600	\$0	\$0	\$0	\$0	\$0	\$0
TOTAL 220324	GEORGIA VALLEY TEL CO	\$41,660,333 \$0	\$37,700,325 \$0	\$42,690,783 \$0	\$10,431,519 \$0	\$10,655,574 \$0	\$10,801,845 \$0	\$10,801,845 \$0
220324	QUINCY TEL CO-GA DIV	\$104,778	\$110,298	\$106,752	\$26,688	\$26,688	\$26,688	\$26,688
	ALMA TEL CO	\$717,227	\$913,092	\$810,660	\$202,665	\$202,665	\$202,665	\$202,665
	BLUE RIDGE TEL CO	\$0	\$0	\$0	\$0	\$0	\$0	\$0
	BRANTLEY TEL CO	\$730,227	\$758,424	\$734,724	\$183,681	\$183,681	\$183,681	\$183,681
220348 220351	BULLOCH COUNTY RURAL CAMDEN TEL & TEL CO	\$738,592 \$15,242	\$664,524 \$174,504	\$671,172 \$0	\$167,793 \$0	\$167,793 \$0	\$167,793 \$0	\$167,793 \$0
220351	CHICKAMAUGA TEL CORP	\$13,242	\$174,304	\$0 \$0	\$0 \$0	\$0 \$0	\$0 \$0	\$0
220355	CITIZENS TEL CO - GA	\$719,036	\$711,396	\$818,664	\$204,666	\$204,666	\$204,666	\$204,666
220356	COASTAL UTILITIES	\$1,854,636	\$1,272,756	\$1,421,328	\$355,332	\$355,332	\$355,332	\$355,332
220357	ALLTEL GEORGIA INC.	\$5,047,935	\$5,882,277	\$6,220,998	\$1,523,421	\$1,565,859	\$1,565,859	\$1,565,859
220358 220360	DARIEN TEL CO ELLIJAY TEL CO	\$999,932	\$692,316 \$1,854,708	\$765,552 \$2,277,240	\$191,388 \$560,310	\$191,388 \$560,310	\$191,388 \$560,310	\$191,388
220360	FRONTIER-FAIRMOUNT	\$1,857,463 \$374,427	\$1,854,708 \$410,688	\$2,277,240 \$378,720	\$569,310 \$94,680	\$569,310 \$94,680	\$569,310 \$94,680	\$569,310 \$94,680
220364	GEORGIA TEL CORP	\$0	\$0	\$0	\$0	\$0	\$0	\$0
220365	GLENWOOD TEL CO	\$3,138	\$10,344	\$12,564	\$3,141	\$3,141	\$3,141	\$3,141
220368	HART TEL CO	\$719,694	\$298,608	\$744,144	\$186,036	\$186,036	\$186,036	\$186,036
220369	COMSOUTH TELECOMM INTERSTATE TEL CO	\$511,483	\$637,308	\$540,348	\$135,087	\$135,087	\$135,087	\$135,087
220371 220375	NELSON-BALL GROUND	\$0 \$0	\$0 \$0	\$0 \$0	\$0 \$0	\$0 \$0	\$0 \$0	\$0 \$0
	PEMBROKE TEL CO	\$598,746	\$592,872	\$697,284	\$174,321	\$174,321	\$174,321	\$174,321
220377	PINELAND TEL COOP	\$663,729	\$927,228	\$983,400	\$245,850	\$245,850	\$245,850	\$245,850
220378	PLANTERS RURAL COOP	\$748,178	\$957,408	\$946,692	\$236,673	\$236,673	\$236,673	\$236,673
	PLANT TEL. CO.	\$1,154,162	\$991,896	\$1,313,052	\$328,263	\$328,263	\$328,263	\$328,263
	PROGRESSIVE RURAL PUBLIC SERVICE TEL	\$19,899 \$2,658,062	\$69,144 \$2,831,028	\$80,916 \$3,288,141	\$20,229 \$719,742	\$20,229 \$758,619	\$20,229 \$904.890	\$20,229 \$904,890
	RINGGOLD TEL CO	\$0	\$0	\$428,220	\$7 19,742	\$142,740	\$142,740	\$142,740
	GEORGIA (CONT.)	7.	**	<b>V</b> ,	**	<b>*</b> · · · · · · · · · · · · · · · · · · ·	<b>*</b> · · · · · · · · · · · · · · · · · · ·	<del>•••••••••••••••••••••••••••••••••••••</del>
	STANDARD TEL CO	\$5,807,574	\$6,538,632	\$10,495,044	\$2,623,761	\$2,623,761	\$2,623,761	\$2,623,761
	FRONTIER OF GEORGIA	\$0 \$0	\$0 \$0	\$0 \$0	\$0 \$0	\$0 \$0	\$0 \$0	\$0 \$0
220389 220392	TRENTON TEL CO WAVERLY HALL TEL CO	\$0 \$264,788	\$0 \$297,492	\$0 \$328,188	\$0 \$82,047	\$0 \$82,047	\$0 \$82,047	\$0 \$82,047
	WILKES TEL & ELC CO	\$386,678	\$460,920	\$555,888	\$138,972	\$138,972	\$138,972	\$138,972
220395	ACCUCOMM TELECOMM.	\$0	\$0	\$0	\$0	\$0	\$0	\$0
223036	GEORGIA ALLTEL TELCO	\$4,006,824	\$4,789,458	\$5,375,880	\$1,343,970	\$1,343,970	\$1,343,970	\$1,343,970
223037	ALLTEL GEORGIA COMM.	\$2,874,713	\$2,970,396	\$2,695,212	\$673,803	\$673,803	\$673,803	\$673,803
	SOUTHERN BELL-GA	\$8,083,170	\$1,882,608	\$0	\$0	\$0	\$0	\$0
TOTAL 663800	GUAM GUAM TEL. AUTH.	\$0 \$0	\$426,276 \$426,276	\$1,319,388 \$1,319,388	\$329,847 \$329,847	\$329,847 \$329.847	\$329,847 \$329,847	\$329,847 \$329,847
		•			, ,	*,-	. ,	
TOTAL	HAWAII	\$0	\$360,492	\$378,648	\$94,662	\$94,662	\$94,662	\$94,662
623021 623100	SANDWICH ISLES COMM. GTE HAWAIIAN TEL. CO	\$0 \$0	\$360,492 \$0	\$378,648 \$0	\$94,662 \$0	\$94,662 \$0	\$94,662 \$0	\$94,662 \$0
TOTAL	IDAHO	\$19,505,787	\$19,705,794	\$18,866,496	\$4,716,624	\$4,716,624	\$4,716,624	\$4,716,624
472213	ALBION TEL CO INC	\$338,110	\$713,952	\$1,031,172	\$257,793	\$257,793	\$257,793	\$257,793
	CAMBRIDGE TEL CO	\$238,590	\$310,752	\$310,092	\$77,523	\$77,523	\$77,523	\$77,523
	CUSTER TEL COOP	\$204,455	\$232,656	\$416,544	\$104,136	\$104,136	\$104,136	\$104,136
	FILER MUTUAL TEL -ID	\$0 \$0	\$0 \$0	\$0 \$0	\$0 \$0	\$0 \$0	\$0 \$0	\$0 \$0
	FARMERS MUTUAL TEL FREMONT TELCOM	\$0 \$452,265	\$0 \$928,470	\$0 \$1,064,256	\$0 \$266,064	\$0 \$266,064	\$0 \$266,064	\$0 \$266,064
	CENTURY-GEM STATE-ID	\$357,665	\$430,902	\$510,708	\$127,677	\$127,677	\$127,677	\$127,677

Table 3.12 High Cost Loop Payment Projections By Study Area

Study Area ID Code	Study Area Nama	1998 Total	1999 Total	2000 Total	2000 1st Quarter	2000 2nd Quarter	2000 3rd Quarter	2000 4th Quarter
ID Code	Study Area Name	I otai	lotai	I otal	1st Quarter	2nd Quarter	3rd Quarter	4th Quarter
	MIDVALE TEL EXCH INC	\$385,928	\$350,364	\$418,128	\$104,532	\$104,532	\$104,532	\$104,532
	MUD LAKE TEL COOP	\$107,657	\$46,872	\$52,008	\$13,002	\$13,002	\$13,002	\$13,002
472230 472231	POTLATCH TEL CO INC PROJECT MUTUAL TEL	\$176,830 \$0	\$173,076 \$0	\$170,208 \$0	\$42,552 \$0	\$42,552 \$0	\$42,552 \$0	\$42,552 \$0
472231	DIRECT COMM-ROCKLAND	\$174,136	\$414,672	\$363,684	\$90,921	\$90,921	\$90,921	\$90,921
472233	RURAL TEL CO - ID	\$210,934	\$210,240	\$245,088	\$61,272	\$61,272	\$61,272	\$61,272
472234	TROY TELEPHONE CO	\$19,305	\$93,738	\$63,276	\$15,819	\$15,819	\$15,819	\$15,819
472295	SILVER STAR TEL- ID	\$252,391	\$873,876	\$1,288,236	\$322,059	\$322,059	\$322,059	\$322,059
472416	GTE NORTHWEST INC-ID	\$9,705,187	\$8,145,912	\$6,554,700	\$1,638,675	\$1,638,675	\$1,638,675	\$1,638,675
472423 474427	INLAND TEL-ID CITIZENS TELECOM-ID	\$229,792 \$3,570,394	\$208,800 \$4,680,048	\$206,844 \$4,226,088	\$51,711 \$1,056,522	\$51,711 \$1,056,522	\$51,711 \$1,056,522	\$51,711 \$1,056,522
	U S WEST, INC ID	\$630,069	\$0	\$0	\$0	\$0	\$0	\$0
475162	U S WEST, INC ID	\$871,648	\$315,132	\$446,604	\$111,651	\$111,651	\$111,651	\$111,651
TOTAL	ILLINOIS	\$5,717,032	\$20,580,132	\$6,703,692	\$1,675,923	\$1,675,923	\$1,675,923	\$1,675,923
340976	ADAMS TEL COOP	\$261,960	\$137,472	\$152,208	\$38,052	\$38,052	\$38,052	\$38,052 \$12,774
340978 340983	ALHAMBRA-GRANTFORK CAMBRIDGE TEL CO -IL	\$61,188 \$5,703	\$64,020 \$18,768	\$51,096 \$24,372	\$12,774 \$6,093	\$12,774 \$6,093	\$12,774 \$6,093	\$12,774 \$6,093
340984	CASS COUNTY TEL CO	\$76,095	\$149,676	\$125,388	\$31,347	\$31,347	\$31,347	\$31,347
340990	CLARKSVILLE MUTUAL	\$24,152	\$14,520	\$14,640	\$3,660	\$3,660	\$3,660	\$3,660
340993	CROSSVILLE TEL CO	\$3,561	\$12,780	\$14,784	\$3,696	\$3,696	\$3,696	\$3,696
340998	FRONTIER-DEPUE	\$3,225	\$11,508	\$14,196	\$3,549	\$3,549	\$3,549	\$3,549
341003 341004	EGYPTIAN COOP ASSN EL PASO TEL CO	\$441,542 \$55,960	\$511,284 \$126,504	\$532,092 \$97.428	\$133,023 \$24,357	\$133,023 \$24,357	\$133,023 \$24,357	\$133,023 \$24,357
	C-R TEL CO	\$265,806	\$307,008	\$396,732	\$24,357 \$99,183	\$99,183	\$24,357 \$99,183	\$24,357 \$99,183
341011	FRONTIER OF LAKESIDE	\$2,072	\$0	\$0	\$0	\$0	\$0	\$0
341012	FLAT ROCK TEL CO-OP	\$0	\$0	\$0	\$0	\$0	\$0	\$0
341015	GTE NORTH INC IL	\$0	\$0	\$0	\$0	\$0	\$0	\$0
341016 341017	GENESEO TEL CO GLASFORD TEL CO	\$0 \$69	\$0 \$0	\$0 \$1,044	\$0 \$261	\$0 \$261	\$0 \$261	\$0 \$261
341017	GRAFTON TEL CO	\$122,684	\$166,368	\$161,760	\$40,440	\$40,440	\$40,440	\$40,440
341021	GRANDVIEW MUTUAL TEL	\$20,726	\$14,424	\$14,748	\$3,687	\$3,687	\$3,687	\$3,687
341023	GRIDLEY TEL CO	\$69,503	\$57,156	\$30,264	\$7,566	\$7,566	\$7,566	\$7,566
	HAMILTON COUNTY COOP	\$141,890	\$73,644	\$81,180	\$20,295	\$20,295	\$20,295	\$20,295
341025	SHAWNEE TELEPHONE CO	\$0	\$71,088	\$174,000	\$43,500	\$43,500	\$43,500	\$43,500
341026 341029	HARRISONVILLE TEL CO HENRY COUNTY TEL CO	\$969,939 \$6,702	\$1,211,364 \$23,844	\$1,413,552 \$28,332	\$353,388 \$7,083	\$353,388 \$7,083	\$353,388 \$7,083	\$353,388 \$7,083
341029	HOME TEL CO-ST JACOB	\$382,005	\$503,316	\$533,904	\$133,476	\$133,476	\$133,476	\$133,476
341036	CONTEL IL DBA GTE IL	\$0	\$0	\$0	\$0	\$0	\$0	\$0
341037	IL CONSOLIDATED TEL	\$841,625	\$0	\$0	\$0	\$0	\$0	\$0
341038	FRONTIER OF ILLINOIS	\$215,231	\$76,524	\$31,140	\$7,785	\$7,785	\$7,785	\$7,785
341041 341043	KINSMAN MUTUAL TEL	\$20,190 \$65,751	\$14,544	\$14,964	\$3,741	\$3,741	\$3,741 \$83,679	\$3,741
341045	LA HARPE TEL CO LEAF RIVER TEL CO	\$61,933	\$353,616 \$123,996	\$334,716 \$140,952	\$83,679 \$35,238	\$83,679 \$35,238	\$35,238	\$83,679 \$35,238
341046	LEONORE MUTUAL TEL	\$23,579	\$15,180	\$15,528	\$3,882	\$3,882	\$3,882	\$3,882
	ILLINOIS (CONT.)							
	MCDONOUGH TEL COOP	\$220,612	\$134,088	\$148,116	\$37,029	\$37,029	\$37,029	\$37,029
	MCNABB TEL CO MADISON TEL CO	\$18,117 \$410,235	\$37,860 \$534.768	\$48,096 \$698,016	\$12,024	\$12,024	\$12,024	\$12,024
	MARSEILLES TEL CO	\$410,235	\$534,766 \$0	\$098,016	\$174,504 \$0	\$174,504 \$0	\$174,504 \$0	\$174,504 \$0
	METAMORA TEL CO	\$0	\$0 \$0	\$0	\$0	\$0 \$0	\$0 \$0	\$0
	MID CENTURY TEL COOP	\$254,608	\$140,760	\$155,916	\$38,979	\$38,979	\$38,979	\$38,979
	FRONTIER-MIDLAND	\$324,770	\$313,284	\$264,192	\$66,048	\$66,048	\$66,048	\$66,048
	GALLATIN RIVER COMM.	\$0	\$14,458,296	\$0	\$0	\$0	\$0	\$0
	MONTROSE MUTUAL TEL MOULTRIE INDEPENDENT	\$4,610 \$13,482	\$16,452 \$379,800	\$12,012 \$429,708	\$3,003 \$107,427	\$3,003 \$107,427	\$3,003 \$107,427	\$3,003 \$107,427
341060	FRONTIER-MT. PULASKI	\$13,462	\$379,800 \$0	\$429,708 \$0	\$107,427	\$107,427	\$107,427	\$107,427
	NEW WINDSOR TEL CO	\$5,230	\$12,9 <b>7</b> 2	\$14,844	\$3,711	\$3,711	\$3,711	\$3,711
341065	ODIN TEL EXCH INC	\$207,242	\$288,960	\$382,572	\$95,643	\$95,643	\$95,643	\$95,643
341066	ONEIDA TEL EXCHANGE	\$0	\$0	\$0	\$0	\$0	\$0	\$0
	FRONTIER-ORION	\$0 \$0	\$0 \$0	\$0 \$0	\$0 \$0	\$0 \$0	\$0 \$0	\$0 \$0
341073 341075	FRONTIER-PRAIRIE REYNOLDS TEL CO, INC	\$0 \$7,769	\$0 \$12,960	\$0 \$14,616	\$0 \$3,654	\$0 \$3,654	\$0 \$3,654	\$0 \$3,654
	FRONTIER-SCHUYLER	\$0	\$51,216	\$14,616	\$3,034	\$3,034	\$3,034	\$3,034
341086	TONICA TEL CO	\$9,776	\$12,804	\$14,520	\$3,630	\$3,630	\$3,630	\$3,630
	VIOLA HOME TEL CO	\$3,336	\$11,676	\$13,944	\$3,486	\$3,486	\$3,486	\$3,486
	WABASH TEL COOP, INC	\$0	\$0 \$0	\$0	\$0	\$0 \$0	\$0	\$0
341091 341092	WOODHULL COMMUNITY STELLE TEL CO	\$0 \$18,267	\$0 \$14,004	\$0 \$14,076	\$0 \$3,519	\$0 \$3,519	\$0 \$3,519	\$0 \$3,519
341092 341093	YATES CITY TEL CO	\$18,267 \$75,887	\$14,004 \$101,628	\$14,076 \$94,044	\$3,519	\$3,519	\$3,519	\$3,519
	GTE SOUTH-IL	\$0	\$0	\$0	\$0	\$0	\$0	\$0
345070	ILLINOIS BELL TEL CO	\$0	\$0	\$0	\$0	\$0	\$0	\$0
TOTAL	INDIANA	\$2,922,762	\$3,191,424	\$4,920,684	\$1,180,215	\$1,186,713	\$1,276,878	\$1,276,878
	BLOOMINGDALE HOME	\$75,703	\$144,708	\$195,132	\$48,783	\$48,783	\$48,783	\$48,783
	CAMDEN TEL CO - IN	\$20,568 \$866 293	\$38,964 \$798 228	\$44,400 \$802,002	\$11,100 \$199,212	\$11,100 \$199,212	\$11,100 \$201 789	\$11,100 \$201,789
	CENTURYTEL-CENTR IN	\$866,293 \$0	\$798,228 \$0	\$802,002 \$0	\$199,212 \$0	\$199,212 \$0	\$201,789 \$0	\$201,789 \$0
	IERONTIER OF INDIANA			ΨU	ΨU	ΨU	ΨU	
320750	FRONTIER OF INDIANA CITIZENS TEL CORP		\$0			\$1.692	\$1.692	
320750 320751		\$1,725 \$132,788		\$6,768 \$258,936	\$1,692 \$64,734	\$1,692 \$64,734	\$1,692 \$64,734	\$1,692 \$64,734

Table 3.12 High Cost Loop Payment Projections By Study Area

Study Area		1998	1999	2000	2000	2000	2000	2000
ID Code	Study Area Name	Total	Total	Total	1st Quarter	2nd Quarter	3rd Quarter	4th Quarter
15 0000	ciday / ii ca i iame	7014.	. 0.0.	. 014.	rot Quarto.	2110 Quartor	ora quarto.	nii Quartor
320759	DAVIESS-MARTIN RURAL	\$325,690	\$170,364	\$300,768	\$75,192	\$75,192	\$75,192	\$75,192
	GEETINGSVILLE TEL CO	\$12,083	\$12,600	\$14,676	\$3,669	\$3,669	\$3,669	\$3,669
	GTE NORTH INC IN	\$0	\$0	\$121,674	\$0	\$0	\$60,837	\$60,837
320775	HANCOCK RURAL CORP	\$0	\$0	\$388,140	\$97,035	\$97,035	\$97,035	\$97,035
320776	COMM CORP OF INDIANA	\$909,183	\$1,010,298	\$1,235,724	\$297,639	\$299,973	\$319,056	\$319,056
	HOME CO OF PITTSBORO	\$0	\$0	\$0	\$0	\$0	\$0	\$0
320778	HOME TEL CO INC	\$0	\$0	\$0	\$0	\$0	\$0	\$0
320779	CONTEL-IN DBA GTE IN	\$0	\$0	\$0	\$0	\$0	\$0	\$0
320783	LIGONIER TEL CO	\$0	\$0	\$0	\$0	\$0	\$0	\$0
320788	MERCHANTS & FARMERS	\$101,755	\$96,732	\$91,380	\$22,845	\$22,845	\$22,845	\$22,845
320790	MONON TEL CO	\$0	\$0	\$0	\$0	\$0	\$0	\$0
320792	MULBERRY COOP TEL CO	\$0	\$0	\$0	\$0	\$0	\$0	\$0
320796	NEW LISBON TEL CO	\$3,228	\$10,944	\$12,924	\$3,231	\$3,231	\$3,231	\$3,231
320797	NEW PARIS TEL INC	\$144,351	\$176,232	\$114,192	\$28,548	\$28,548	\$28,548	\$28,548
320800	NORTHWESTERN INDIANA	\$0	\$43,956	\$360,780	\$90,195	\$90,195	\$90,195	\$90,195
320801	CENTURYTEL OF ODON	\$186,274	\$254,202	\$349,008	\$80,295	\$84,459	\$92,127	\$92,127
	PERRY-SPENCER RURAL	\$18,078	\$54,372	\$67,152	\$16,788	\$16,788	\$16,788	\$16,788
320809	COMM CORP OF S. IN	\$11,050	\$38,436	\$44,148	\$11,037	\$11,037	\$11,037	\$11,037
320813	PULASKI-WHITE RURAL	\$4,803	\$12,612	\$17,676	\$4,419	\$4,419	\$4,419	\$4,419
	ROCHESTER TEL CO	\$0	\$0	\$0	\$0	\$0	\$0	\$0
	S & W TEL CO	\$12,083	\$12,336	\$14,076	\$3,519	\$3,519	\$3,519	\$3,519
	SMITHVILLE TEL CO	\$0	\$0	\$0	\$0	\$0	\$0	\$0
	SE INDIANA RURAL	\$75,441	\$69,108	\$77,148	\$19,287	\$19,287	\$19,287	\$19,287
	SUNMAN TEL CO	\$0	\$0	\$315,492	\$78,873	\$78,873	\$78,873	\$78,873
	SWAYZEE TEL CO	\$1,941	\$5,112	\$7,836	\$1,959	\$1,959	\$1,959	\$1,959
	SWEETSER RURAL TEL	\$0	\$0	\$0	\$0	\$0	\$0	\$0
	FRONTIER-THORNTOWN	\$0	\$0	\$0	\$0	\$0	\$0	\$0
	TIPTON TEL CO	\$0	\$0	\$0	\$0	\$0	\$0	\$0
	TRI-COUNTY TEL CO	\$12,915	\$43,320	\$51,636	\$12,909	\$12,909	\$12,909	\$12,909
	UTC OF INDIANA	\$0	\$0	\$0	\$0	\$0	\$0	\$0
	WASHINGTON CTY RURAL	\$0	\$0	\$0	\$0	\$0	\$0	\$0
	WEST POINT TEL CO	\$3,486	\$12,564	\$14,640	\$3,660	\$3,660	\$3,660	\$3,660
	YEOMAN TEL CO, INC	\$372	\$0	\$2,640	\$660	\$660	\$660	\$660
	CONTEL SOUTH-GTE IN	\$0	\$0	\$0	\$0	\$0	\$0	\$0
325080	INDIANA BELL TEL CO	\$0	\$0	\$0	\$0	\$0	\$0	\$0
TOTAL	1014/4	<b>#5.000.004</b>	<b>40 744 700</b>	<b>*</b> 4.000.004	<b>04 000 045</b>	04 000 045	04 400 547	01 100 517
_	IOWA AMANA COLONIES TEL	\$5,682,281 \$0	\$3,714,780 \$0	\$4,380,924 \$39,000	\$1,080,945 \$9,750	\$1,080,945 \$9,750	\$1,109,517 \$9,750	\$1,109,517 \$9,750
	ANDREW TEL CO INC	\$19,339	\$10,812	\$12,084	\$3,021	\$3,021	\$3,021	\$3,021
	ARCADIA TEL CO	\$20,124	\$10,404	\$11,376	\$2,844	\$2,844	\$2,844	\$2,844
351008								
351101	ATKINS TEL CO, INC	\$4,435	\$12,792	\$14,760	\$3,690	\$3,690	\$3,690	\$3,690
351101 351105	ATKINS TEL CO, INC AYRSHIRE FARMERS MUT	\$4,435 \$17,864	\$12,792 \$19,860	\$14,760 \$28,428	\$3,690 \$7,107	\$3,690 \$7,107	\$3,690 \$7,107	\$3,690 \$7,107
351101 351105 351106	ATKINS TEL CO, INC AYRSHIRE FARMERS MUT ALPINE COMM.	\$4,435 \$17,864 \$0	\$12,792 \$19,860 \$210,864	\$14,760 \$28,428 \$224,388	\$3,690 \$7,107 \$56,097	\$3,690 \$7,107 \$56,097	\$3,690 \$7,107 \$56,097	\$3,690 \$7,107 \$56,097
351101 351105 351106 351107	ATKINS TEL CO, INC AYRSHIRE FARMERS MUT ALPINE COMM. BALDWIN-NASHVILLE	\$4,435 \$17,864 \$0 \$20,784	\$12,792 \$19,860 \$210,864 \$10,104	\$14,760 \$28,428 \$224,388 \$11,268	\$3,690 \$7,107 \$56,097 \$2,817	\$3,690 \$7,107 \$56,097 \$2,817	\$3,690 \$7,107 \$56,097 \$2,817	\$3,690 \$7,107 \$56,097 \$2,817
351101 351105 351106 351107 351108	ATKINS TEL CO, INC AYRSHIRE FARMERS MUT ALPINE COMM. BALDWIN-NASHVILLE BARNES CITY COOP	\$4,435 \$17,864 \$0 \$20,784 \$24,023	\$12,792 \$19,860 \$210,864 \$10,104 \$14,868	\$14,760 \$28,428 \$224,388 \$11,268 \$15,120	\$3,690 \$7,107 \$56,097 \$2,817 \$3,780	\$3,690 \$7,107 \$56,097 \$2,817 \$3,780	\$3,690 \$7,107 \$56,097 \$2,817 \$3,780	\$3,690 \$7,107 \$56,097 \$2,817 \$3,780
351101 351105 351106 351107 351108 351110	ATKINS TEL CO, INC AYRSHIRE FARMERS MUT ALPINE COMM. BALDWIN-NASHVILLE BARNES CITY COOP BERNARD TEL CO INC	\$4,435 \$17,864 \$0 \$20,784 \$24,023 \$46,506	\$12,792 \$19,860 \$210,864 \$10,104 \$14,868 \$101,076	\$14,760 \$28,428 \$224,388 \$11,268 \$15,120 \$113,904	\$3,690 \$7,107 \$56,097 \$2,817 \$3,780 \$28,476	\$3,690 \$7,107 \$56,097 \$2,817 \$3,780 \$28,476	\$3,690 \$7,107 \$56,097 \$2,817 \$3,780 \$28,476	\$3,690 \$7,107 \$56,097 \$2,817 \$3,780 \$28,476
351101 351105 351106 351107 351108 351110 351112	ATKINS TEL CO, INC AYRSHIRE FARMERS MUT ALPINE COMM. BALDWIN-NASHVILLE BARNES CITY COOP BERNARD TEL CO INC BREDA TEL COOP	\$4,435 \$17,864 \$0 \$20,784 \$24,023 \$46,506 \$55,803	\$12,792 \$19,860 \$210,864 \$10,104 \$14,868 \$101,076 \$33,444	\$14,760 \$28,428 \$224,388 \$11,268 \$15,120 \$113,904 \$37,200	\$3,690 \$7,107 \$56,097 \$2,817 \$3,780 \$28,476 \$9,300	\$3,690 \$7,107 \$56,097 \$2,817 \$3,780 \$28,476 \$9,300	\$3,690 \$7,107 \$56,097 \$2,817 \$3,780 \$28,476 \$9,300	\$3,690 \$7,107 \$56,097 \$2,817 \$3,780 \$28,476 \$9,300
351101 351105 351106 351107 351108 351110 351112 351113	ATKINS TEL CO, INC AYRSHIRE FARMERS MUT ALPINE COMM. BALDWIN-NASHVILLE BARNES CITY COOP BERNARD TEL CO INC BREDA TEL COOP BROOKLYN MUTUAL TEL	\$4,435 \$17,864 \$0 \$20,784 \$24,023 \$46,506 \$55,803 \$0	\$12,792 \$19,860 \$210,864 \$10,104 \$14,868 \$101,076 \$33,444	\$14,760 \$28,428 \$224,388 \$11,268 \$15,120 \$113,904 \$37,200 \$0	\$3,690 \$7,107 \$56,097 \$2,817 \$3,780 \$28,476 \$9,300 \$0	\$3,690 \$7,107 \$56,097 \$2,817 \$3,780 \$28,476 \$9,300 \$0	\$3,690 \$7,107 \$56,097 \$2,817 \$3,780 \$28,476 \$9,300 \$0	\$3,690 \$7,107 \$56,097 \$2,817 \$3,780 \$28,476 \$9,300
351101 351105 351106 351107 351108 351110 351112 351113 351114	ATKINS TEL CO, INC AYRSHIRE FARMERS MUT ALPINE COMM. BALDWIN-NASHVILLE BARNES CITY COOP BERNARD TEL CO INC BREDA TEL COOP BROOKLYN MUTUAL TEL THE BURT TEL CO	\$4,435 \$17,864 \$0 \$20,784 \$24,023 \$46,506 \$55,803 \$0 \$14,749	\$12,792 \$19,860 \$210,864 \$10,104 \$14,868 \$101,076 \$33,444 \$0 \$12,216	\$14,760 \$28,428 \$224,388 \$11,268 \$15,120 \$113,904 \$37,200 \$0 \$13,752	\$3,690 \$7,107 \$56,097 \$2,817 \$3,780 \$28,476 \$9,300 \$0 \$3,438	\$3,690 \$7,107 \$56,097 \$2,817 \$3,780 \$28,476 \$9,300 \$0 \$3,438	\$3,690 \$7,107 \$56,097 \$2,817 \$3,780 \$28,476 \$9,300 \$0 \$3,438	\$3,690 \$7,107 \$56,097 \$2,817 \$3,780 \$28,476 \$9,300 \$0 \$3,438
351101 351105 351106 351107 351108 351110 351112 351113 351114 351115	ATKINS TEL CO, INC AYRSHIRE FARMERS MUT ALPINE COMM. BALDWIN-NASHVILLE BARNES CITY COOP BERNARD TEL CO INC BREDA TEL COOP BROOKLYN MUTUAL TEL	\$4,435 \$17,864 \$0 \$20,784 \$24,023 \$46,506 \$55,803 \$0 \$14,749 \$10,724	\$12,792 \$19,860 \$210,864 \$10,104 \$14,868 \$101,076 \$33,444 \$0 \$12,216 \$49,008	\$14,760 \$28,428 \$224,388 \$11,268 \$15,120 \$113,904 \$37,200 \$0 \$13,752 \$57,408	\$3,690 \$7,107 \$56,097 \$2,817 \$3,780 \$28,476 \$9,300 \$0 \$3,438 \$14,352	\$3,690 \$7,107 \$56,097 \$2,817 \$3,780 \$28,476 \$9,300 \$0 \$3,438 \$14,352	\$3,690 \$7,107 \$56,097 \$2,817 \$3,780 \$28,476 \$9,300 \$0 \$3,438 \$14,352	\$3,690 \$7,107 \$56,097 \$2,817 \$3,780 \$28,476 \$9,300 \$0 \$3,438 \$14,352
351101 351105 351106 351107 351108 351110 3511112 351112 351113 351114 351115 351118	ATKINS TEL CO, INC AYRSHIRE FARMERS MUT ALPINE COMM.  BALDWIN-NASHVILLE BARNES CITY COOP BERNARD TEL CO INC BREDA TEL COOP BROOKLYN MUTUAL TEL THE BURT TEL CO BUTLER-BREMER MUTUAL CASCADE TEL CO	\$4,435 \$17,864 \$0 \$20,784 \$24,023 \$46,506 \$55,803 \$0 \$14,749 \$10,724 \$6,384	\$12,792 \$19,860 \$210,864 \$10,104 \$14,868 \$101,076 \$33,444 \$0 \$12,216 \$49,008 \$21,480	\$14,760 \$28,428 \$224,388 \$11,268 \$15,120 \$113,904 \$37,200 \$37,200 \$57,408 \$25,308	\$3,690 \$7,107 \$56,097 \$2,817 \$3,780 \$28,476 \$9,300 \$0 \$3,438 \$14,352 \$6,327	\$3,690 \$7,107 \$56,097 \$2,817 \$3,780 \$28,476 \$9,300 \$0 \$3,438 \$14,352 \$6,327	\$3,690 \$7,107 \$56,097 \$2,817 \$3,780 \$28,476 \$9,300 \$0 \$3,438 \$14,352 \$6,327	\$3,690 \$7,107 \$56,097 \$2,817 \$3,780 \$28,476 \$9,300 \$0 \$3,438 \$14,352 \$6,327
351101 351105 351106 351107 351108 351110 351112 351112 351114 351115 351118 351119	ATKINS TEL CO, INC AYRSHIRE FARMERS MUT ALPINE COMM. BALDWIN-NASHVILLE BARNES CITY COOP BERNARD TEL CO INC BREDA TEL COOP BROOKLYN MUTUAL TEL THE BURT TEL CO BUTLER-BREMER MUTUAL	\$4,435 \$17,864 \$0 \$20,784 \$24,023 \$46,506 \$55,803 \$0 \$14,749 \$10,724	\$12,792 \$19,860 \$210,864 \$10,104 \$14,868 \$101,076 \$33,444 \$0 \$12,216 \$49,008	\$14,760 \$28,428 \$224,388 \$11,268 \$15,120 \$113,904 \$37,200 \$0 \$13,752 \$57,408	\$3,690 \$7,107 \$56,097 \$2,817 \$3,780 \$28,476 \$9,300 \$0 \$3,438 \$14,352	\$3,690 \$7,107 \$56,097 \$2,817 \$3,780 \$28,476 \$9,300 \$0 \$3,438 \$14,352	\$3,690 \$7,107 \$56,097 \$2,817 \$3,780 \$28,476 \$9,300 \$0 \$3,438 \$14,352	\$3,690 \$7,107 \$56,097 \$2,817 \$3,780 \$28,476 \$9,300 \$0 \$3,438 \$14,352
351101 351105 351106 351107 351108 351110 351112 351113 351114 351115 351118 351119 351119	ATKINS TEL CO, INC AYRSHIRE FARMERS MUT ALPINE COMM. BALDWIN-NASHVILLE BARNES CITY COOP BERNARD TEL CO INC BREDA TEL COOP BROOKLYN MUTUAL TEL THE BURT TEL CO BUTLER-BREMER MUTUAL CASCADE TEL CO CASEY MUTUAL TEL CO	\$4,435 \$17,864 \$0 \$20,784 \$24,023 \$46,506 \$55,803 \$0 \$14,749 \$10,724 \$6,384 \$13,959	\$12,792 \$19,860 \$210,864 \$10,104 \$14,868 \$101,076 \$33,444 \$0 \$12,216 \$49,008 \$21,480 \$12,240	\$14,760 \$28,428 \$224,388 \$11,268 \$15,120 \$13,904 \$37,200 \$0 \$13,752 \$57,408 \$25,308 \$13,716	\$3,690 \$7,107 \$56,097 \$2,817 \$3,780 \$28,476 \$9,300 \$0 \$3,438 \$14,352 \$6,327 \$3,429	\$3,690 \$7,107 \$56,097 \$2,817 \$3,780 \$28,476 \$9,300 \$0 \$3,438 \$14,352 \$6,327 \$3,429	\$3,690 \$7,107 \$56,097 \$2,817 \$3,780 \$28,476 \$9,300 \$0 \$3,438 \$14,352 \$6,327 \$3,429	\$3,690 \$7,107 \$56,097 \$2,817 \$3,780 \$28,476 \$9,300 \$0 \$3,438 \$14,352 \$6,327 \$3,429
351101 351105 351106 351107 351108 351110 351112 351113 351114 351115 351118 351119 351121 351121	ATKINS TEL CO, INC AYRSHIRE FARMERS MUT ALPINE COMM. BALDWIN-NASHVILLE BARNES CITY COOP BERNARD TEL CO INC BREDA TEL COOP BROOKLYN MUTUAL TEL THE BURT TEL CO BUTLER-BREMER MUTUAL CASCADE TEL CO CASEY MUTUAL TEL CO CENTER JUNCTION TEL	\$4,435 \$17,864 \$0 \$20,784 \$24,023 \$46,506 \$55,803 \$0 \$14,749 \$10,724 \$6,384 \$13,959 \$23,693	\$12,792 \$19,860 \$210,864 \$10,104 \$14,868 \$101,076 \$33,444 \$0 \$12,216 \$49,008 \$21,480 \$12,240 \$15,216	\$14,760 \$28,428 \$224,388 \$11,268 \$15,120 \$113,904 \$37,200 \$0 \$13,752 \$57,408 \$25,308 \$13,776 \$15,552	\$3,690 \$7,107 \$56,097 \$2,817 \$3,780 \$28,476 \$9,300 \$0 \$3,438 \$14,352 \$6,327 \$3,429 \$3,888	\$3,690 \$7,107 \$56,097 \$2,817 \$3,780 \$28,476 \$9,300 \$0 \$3,438 \$14,352 \$6,327 \$3,429 \$3,888	\$3,690 \$7,107 \$56,097 \$2,817 \$3,780 \$28,476 \$9,300 \$0 \$3,438 \$14,352 \$6,327 \$3,429 \$3,888	\$3,690 \$7,107 \$56,097 \$2,817 \$3,780 \$28,476 \$9,300 \$0 \$3,438 \$14,352 \$6,327 \$3,429 \$3,888
351101 351105 351106 351107 351108 351110 351112 351113 351114 351115 351118 351119 3511121 351125 351126	ATKINS TEL CO, INC AYRSHIRE FARMERS MUT ALPINE COMM. BALDWIN-NASHVILLE BARNES CITY COOP BERNARD TEL CO INC BREDA TEL COOP BROOKLYN MUTUAL TEL THE BURT TEL CO BUTLER-BREMER MUTUAL CASCADE TEL CO CASEY MUTUAL TEL CO CENTER JUNCTION TEL CENTRAL SCOTT TEL CO	\$4,435 \$17,864 \$0 \$20,784 \$24,023 \$46,506 \$55,803 \$0 \$14,749 \$10,724 \$6,384 \$13,959 \$23,693 \$0	\$12,792 \$19,860 \$210,864 \$10,104 \$14,868 \$101,076 \$33,444 \$0 \$12,216 \$49,008 \$21,480 \$12,240 \$15,216	\$14,760 \$28,428 \$224,388 \$11,268 \$15,120 \$113,904 \$37,200 \$0 \$13,752 \$57,408 \$25,308 \$13,756 \$15,552	\$3,690 \$7,107 \$56,097 \$2,817 \$3,780 \$28,476 \$9,300 \$0 \$3,438 \$14,352 \$6,327 \$3,429 \$3,888 \$0	\$3,690 \$7,107 \$56,097 \$2,817 \$3,780 \$28,476 \$9,300 \$0 \$3,438 \$14,352 \$6,327 \$3,429 \$3,888 \$0	\$3,690 \$7,107 \$56,097 \$2,817 \$3,780 \$28,476 \$9,300 \$0 \$3,438 \$14,352 \$6,327 \$3,429 \$3,888 \$0	\$3,690 \$7,107 \$56,097 \$2,817 \$3,780 \$28,476 \$9,300 \$0 \$3,438 \$14,352 \$6,327 \$3,429 \$3,888 \$0
351101 351105 351106 351107 351108 351110 351112 351113 351114 351115 351118 351119 351121 351125 351126 351127	ATKINS TEL CO, INC AYRSHIRE FARMERS MUT ALPINE COMM.  BALDWIN-NASHVILLE BARNES CITY COOP BERNARD TEL CO INC BREDA TEL COOP BROOKLYN MUTUAL TEL THE BURT TEL CO BUTLER-BREMER MUTUAL CASCADE TEL CO CASEY MUTUAL TEL CO CENTER JUNCTION TEL CENTRAL SCOTT TEL CO CENTURYTEL-CHESTER	\$4,435 \$17,864 \$0 \$20,784 \$24,023 \$46,506 \$55,803 \$14,749 \$10,724 \$6,384 \$13,959 \$23,693 \$0 \$42,189	\$12,792 \$19,860 \$210,864 \$10,104 \$14,868 \$101,076 \$33,444 \$0 \$12,216 \$49,008 \$21,480 \$12,240 \$15,216 \$0 \$29,472	\$14,760 \$28,428 \$224,38 \$11,268 \$15,120 \$113,904 \$37,200 \$0 \$13,752 \$57,408 \$25,308 \$13,716 \$15,552 \$0 \$30,168	\$3,690 \$7,107 \$56,097 \$2,817 \$3,780 \$28,476 \$9,300 \$0 \$3,438 \$14,352 \$6,327 \$3,429 \$3,888 \$0 \$7,542	\$3,690 \$7,107 \$56,097 \$2,817 \$3,780 \$28,476 \$9,300 \$0 \$3,438 \$14,352 \$6,327 \$3,429 \$3,888 \$0 \$7,542	\$3,690 \$7,107 \$56,097 \$2,817 \$3,780 \$28,476 \$9,300 \$0 \$3,438 \$14,352 \$6,327 \$3,429 \$3,888 \$0 \$7,542	\$3,690 \$7,107 \$56,097 \$2,817 \$3,780 \$28,476 \$9,300 \$0 \$3,438 \$14,352 \$6,327 \$3,429 \$3,888 \$0 \$7,542
351101 351105 351106 351107 351108 351110 351112 351113 351114 351115 351118 351119 351121 351125 351126 351127 351129	ATKINS TEL CO, INC AYRSHIRE FARMERS MUT ALPINE COMM. BALDWIN-NASHVILLE BARNES CITY COOP BERNARD TEL CO INC BREDA TEL COOP BROOKLYN MUTUAL TEL THE BURT TEL CO BUTLER-BREMER MUTUAL CASCADE TEL CO CASEY MUTUAL TEL CO CENTER JUNCTION TEL CENTRAL SCOTT TEL CO CENTURYTEL-CHESTER FRONTIER OF IOWA	\$4,435 \$17,864 \$0 \$20,784 \$24,023 \$46,506 \$55,803 \$0 \$14,749 \$10,724 \$6,384 \$13,959 \$23,693 \$0 \$42,189 \$0	\$12,792 \$19,860 \$210,864 \$10,104 \$14,868 \$101,076 \$33,444 \$0 \$12,216 \$49,008 \$21,480 \$12,240 \$15,216 \$0 \$29,472	\$14,760 \$28,428 \$224,388 \$11,268 \$15,120 \$113,904 \$37,200 \$0 \$13,752 \$57,408 \$25,308 \$13,716 \$15,552 \$0 \$0 \$30,168	\$3,690 \$7,107 \$56,097 \$2,817 \$3,780 \$28,476 \$9,300 \$0 \$3,438 \$14,352 \$6,327 \$3,429 \$3,888 \$0 \$7,542 \$0	\$3,690 \$7,107 \$56,097 \$2,817 \$3,780 \$28,476 \$9,300 \$0 \$3,438 \$14,352 \$6,327 \$3,429 \$3,888 \$0 \$7,542 \$0	\$3,690 \$7,107 \$56,097 \$2,817 \$3,780 \$28,476 \$9,300 \$0 \$3,438 \$14,352 \$6,327 \$3,429 \$3,888 \$0 \$7,542 \$0	\$3,690 \$7,107 \$56,097 \$2,817 \$3,780 \$28,476 \$9,300 \$3,438 \$14,352 \$6,327 \$3,429 \$3,888 \$0 \$7,542
351101 351105 351106 351107 351108 351110 351112 351114 351115 351118 351118 351119 351121 351125 351126 351127 351129 351130	ATKINS TEL CO, INC AYRSHIRE FARMERS MUT ALPINE COMM. BALDWIN-NASHVILLE BARNES CITY COOP BERNARD TEL CO INC BREDA TEL COOP BROOKLYN MUTUAL TEL THE BURT TEL CO BUTLER-BREMER MUTUAL CASCADE TEL CO CASEY MUTUAL TEL CO CENTURY EL CO CENTURY EL CO CENTURY EL CO CENTURYTEL-CHESTER FRONTIER OF IOWA THE CITIZENS MUTUAL	\$4,435 \$17,864 \$0 \$20,784 \$24,023 \$46,506 \$55,803 \$0 \$14,749 \$10,724 \$6,384 \$13,959 \$23,693 \$0 \$42,189 \$0 \$16,839	\$12,792 \$19,860 \$210,864 \$10,104 \$14,868 \$101,076 \$33,444 \$0 \$12,216 \$49,008 \$21,480 \$12,240 \$15,216 \$0 \$29,472 \$0 \$59,400	\$14,760 \$28,428 \$224,388 \$11,268 \$15,120 \$13,7200 \$0 \$13,752 \$57,408 \$25,308 \$13,716 \$15,552 \$0 \$30,168 \$0 \$71,232	\$3,690 \$7,107 \$56,097 \$2,817 \$3,780 \$28,476 \$9,300 \$0 \$3,438 \$14,352 \$6,327 \$3,429 \$3,888 \$0 \$7,542 \$0 \$17,808	\$3,690 \$7,107 \$56,097 \$2,817 \$3,780 \$28,476 \$9,300 \$3,438 \$14,352 \$6,327 \$3,429 \$3,888 \$0 \$7,542 \$0 \$17,808	\$3,690 \$7,107 \$56,097 \$2,817 \$3,780 \$28,476 \$9,300 \$0 \$3,438 \$14,352 \$6,327 \$3,429 \$3,888 \$0 \$7,542 \$0 \$17,808	\$3,690 \$7,107 \$56,097 \$2,817 \$3,780 \$28,476 \$9,300 \$3,438 \$14,352 \$6,327 \$3,429 \$3,888 \$0 \$7,542 \$0 \$17,808
351101 351105 351106 351107 351108 351110 351112 351113 351114 351115 351118 351119 351121 351125 351126 351127 351129 351129 351130 351132	ATKINS TEL CO, INC AYRSHIRE FARMERS MUT ALPINE COMM. BALDWIN-NASHVILLE BARNES CITY COOP BERNARD TEL CO INC BREDA TEL COOP BROOKLYN MUTUAL TEL THE BURT TEL CO BUTLER-BREMER MUTUAL CASCADE TEL CO CASEY MUTUAL TEL CO CENTER JUNCTION TEL CENTRAL SCOTT TEL CO CENTURYTEL-CHESTER FRONTIER OF IOWA THE CITIZENS MUTUAL CLARENCE TEL CO	\$4,435 \$17,864 \$0 \$20,784 \$24,023 \$46,506 \$55,803 \$0 \$14,749 \$10,724 \$6,384 \$13,959 \$23,693 \$0 \$42,189 \$0 \$16,839 \$3,204	\$12,792 \$19,860 \$210,864 \$10,104 \$14,868 \$101,076 \$33,444 \$0 \$12,216 \$49,008 \$21,480 \$12,240 \$15,216 \$0 \$29,472 \$0 \$59,400 \$10,704	\$14,760 \$28,428 \$224,388 \$11,268 \$15,120 \$113,904 \$37,200 \$13,752 \$57,408 \$25,308 \$13,716 \$15,552 \$0 \$30,168 \$0 \$71,232 \$12,960	\$3,690 \$7,107 \$56,097 \$2,817 \$3,780 \$28,476 \$9,300 \$3,438 \$14,352 \$6,327 \$3,429 \$3,888 \$0 \$7,542 \$0 \$17,808 \$3,240	\$3,690 \$7,107 \$56,097 \$2,817 \$3,780 \$28,476 \$9,300 \$3,438 \$14,352 \$6,327 \$3,429 \$3,888 \$0 \$7,542 \$0 \$17,808 \$3,240	\$3,690 \$7,107 \$56,097 \$2,817 \$3,780 \$28,476 \$9,300 \$3,438 \$14,352 \$6,327 \$3,429 \$3,888 \$0 \$7,542 \$5 \$17,808 \$3,240	\$3,690 \$7,107 \$56,097 \$2,817 \$3,780 \$28,476 \$9,300 \$3,438 \$14,352 \$6,327 \$3,429 \$3,888 \$0 \$7,542 \$0
351101 351105 351106 351107 351108 351110 351112 351113 351114 351115 351118 351119 351121 351125 351126 351127 351129 351130 351132 351133	ATKINS TEL CO, INC AYRSHIRE FARMERS MUT ALPINE COMM. BALDWIN-NASHVILLE BARNES CITY COOP BERNARD TEL CO INC BREDA TEL COOP BROOKLYN MUTUAL TEL THE BURT TEL CO BUTLER-BREMER MUTUAL CASCADE TEL CO CASEY MUTUAL TEL CO CENTER JUNCTION TEL CENTRAL SCOTT TEL CO CENTURYTEL-CHESTER FROMTIER OF IOWA THE CITIZENS MUTUAL CLARENCE TEL CO CLEAR LAKE INDEPEND	\$4,435 \$17,864 \$0 \$20,784 \$24,023 \$46,506 \$55,803 \$0 \$14,749 \$10,724 \$6,384 \$13,959 \$23,693 \$0 \$42,189 \$0 \$16,839 \$3,204 \$0	\$12,792 \$19,860 \$210,864 \$10,104 \$14,868 \$101,076 \$33,444 \$0 \$12,216 \$49,008 \$21,480 \$12,240 \$15,216 \$0 \$29,472 \$0 \$59,400 \$10,704 \$0	\$14,760 \$28,428 \$224,388 \$11,268 \$15,120 \$113,904 \$37,200 \$0 \$13,752 \$57,408 \$25,308 \$13,716 \$15,552 \$0 \$30,168 \$0 \$71,232 \$12,960 \$0	\$3,690 \$7,107 \$56,097 \$2,817 \$3,780 \$28,476 \$9,300 \$0 \$3,438 \$14,352 \$6,327 \$3,429 \$3,888 \$0 \$7,542 \$0 \$17,808 \$3,240	\$3,690 \$7,107 \$56,097 \$2,817 \$3,780 \$28,476 \$9,300 \$3,438 \$14,352 \$6,327 \$3,429 \$3,888 \$0 \$7,542 \$0 \$17,808 \$3,240 \$0	\$3,690 \$7,107 \$56,097 \$2,817 \$3,780 \$28,476 \$9,300 \$0 \$3,438 \$14,352 \$6,327 \$3,429 \$3,888 \$0 \$7,542 \$0 \$17,808 \$3,240	\$3,690 \$7,107 \$56,097 \$2,817 \$3,780 \$28,476 \$9,300 \$3,438 \$14,352 \$6,327 \$3,429 \$3,888 \$0 \$7,542 \$0 \$17,808 \$3,240
351101 351105 351106 351107 351108 351110 351112 351113 351114 351115 351118 351119 351121 351126 351127 351129 351129 351130 351132 351133 351134	ATKINS TEL CO, INC AYRSHIRE FARMERS MUT ALPINE COMM.  BALDWIN-NASHVILLE BARNES CITY COOP BERNARD TEL CO INC BREDA TEL COOP BROOKLYN MUTUAL TEL THE BURT TEL CO BUTLER-BREMER MUTUAL CASCADE TEL CO CASEY MUTUAL TEL CO CENTER JUNCTION TEL CENTRAL SCOTT TEL CO CENTURYTEL-CHESTER FRONTIER OF IOWA THE CITIZENS MUTUAL CLARENCE TEL CO CLEAR LAKE INDEPEND C-M-L TEL COOP ASSN	\$4,435 \$17,864 \$0 \$20,784 \$24,023 \$46,506 \$55,803 \$0 \$11,749 \$10,724 \$6,384 \$13,959 \$23,693 \$0 \$42,189 \$0 \$16,839 \$3,204 \$0 \$96,466	\$12,792 \$19,860 \$210,864 \$10,104 \$14,868 \$101,076 \$33,444 \$0 \$12,246 \$49,008 \$21,480 \$12,240 \$15,216 \$0 \$29,472 \$0 \$59,400 \$10,704 \$0 \$54,180	\$14,760 \$28,428 \$224,38 \$11,268 \$11,268 \$15,120 \$113,904 \$37,200 \$0 \$13,762 \$57,408 \$25,308 \$13,716 \$15,552 \$0 \$30,168 \$0 \$71,232 \$12,960 \$0 \$56,100	\$3,690 \$7,107 \$56,097 \$2,817 \$3,780 \$28,476 \$9,300 \$3,438 \$14,352 \$6,327 \$3,429 \$3,888 \$0 \$7,542 \$0 \$17,808 \$3,240 \$0 \$14,025	\$3,690 \$7,107 \$56,097 \$2,817 \$3,780 \$28,476 \$9,300 \$3,438 \$14,352 \$6,327 \$3,429 \$3,888 \$0 \$7,542 \$0 \$17,808 \$3,240 \$0 \$14,025	\$3,690 \$7,107 \$56,097 \$2,817 \$3,780 \$28,476 \$9,300 \$0 \$3,438 \$14,352 \$6,327 \$3,429 \$3,888 \$0 \$7,542 \$0 \$17,808 \$3,240 \$0 \$14,025	\$3,690 \$7,107 \$56,097 \$2,817 \$3,780 \$28,476 \$9,300 \$3,438 \$14,352 \$6,327 \$3,429 \$3,888 \$0 \$7,542 \$0 \$17,808 \$3,240 \$0 \$14,025
351101 351105 351106 351106 351107 351110 351112 351113 351114 351115 351118 351119 351121 351125 351126 351127 351129 351130 351132 351132 351133 351134 351134	ATKINS TEL CO, INC AYRSHIRE FARMERS MUT ALPINE COMM. BALDWIN-NASHVILLE BARNES CITY COOP BERNARD TEL CO INC BREDA TEL COOP BROOKLYN MUTUAL TEL THE BURT TEL CO BUTLER-BREMER MUTUAL CASCADE TEL CO CASEY MUTUAL TEL CO CENTER JUNCTION TEL CENTRAL SCOTT TEL CO CENTURYTEL-CHESTER FRONTIER OF IOWA THE CITIZENS MUTUAL CLARENCE TEL CO CLEAR LAKE INDEPEND C-M-L TEL COOP ASSN COLO TEL CO	\$4,435 \$17,864 \$0 \$20,784 \$24,023 \$46,506 \$55,803 \$0 \$14,749 \$10,724 \$6,384 \$13,959 \$23,693 \$0 \$42,189 \$0 \$16,839 \$3,204 \$0 \$96,466 \$3,489	\$12,792 \$19,860 \$210,864 \$10,104 \$14,868 \$101,076 \$33,444 \$0 \$12,216 \$49,008 \$21,480 \$12,240 \$15,216 \$0 \$29,472 \$0 \$59,400 \$10,704 \$0 \$54,180 \$12,624	\$14,760 \$28,428 \$224,388 \$11,268 \$15,120 \$113,904 \$37,200 \$0 \$13,752 \$57,408 \$25,308 \$13,716 \$15,552 \$0 \$30,168 \$0 \$71,232 \$12,960 \$0 \$56,100 \$14,640	\$3,690 \$7,107 \$56,097 \$2,817 \$3,780 \$28,476 \$9,300 \$3,438 \$14,352 \$6,327 \$3,429 \$3,888 \$0 \$7,542 \$0 \$17,808 \$3,240 \$0 \$14,025 \$3,660	\$3,690 \$7,107 \$56,097 \$2,817 \$3,780 \$28,476 \$9,300 \$3,438 \$14,352 \$6,327 \$3,429 \$3,888 \$0 \$7,542 \$0 \$17,808 \$3,240 \$0 \$14,025 \$3,660	\$3,690 \$7,107 \$56,097 \$2,817 \$3,780 \$28,476 \$9,300 \$0 \$3,438 \$14,352 \$6,327 \$3,429 \$3,888 \$0 \$7,542 \$0 \$17,808 \$3,240 \$0 \$14,025 \$3,660	\$3,690 \$7,107 \$56,097 \$2,817 \$3,780 \$28,476 \$9,300 \$3,438 \$14,352 \$6,327 \$3,429 \$3,888 \$0 \$7,542 \$0 \$17,808 \$3,240 \$0 \$14,025 \$3,660
351101 351105 351106 351107 351108 351110 3511112 3511113 351114 351115 351118 351119 351121 351126 351127 351129 351130 351132 351133 351133 351133 351133 351133	ATKINS TEL CO, INC AYRSHIRE FARMERS MUT ALPINE COMM. BALDWIN-NASHVILLE BARNES CITY COOP BERNARD TEL CO INC BREDA TEL COOP BROOKLYN MUTUAL TEL THE BURT TEL CO BUTLER-BREMER MUTUAL CASCADE TEL CO CASEY MUTUAL TEL CO CENTURYTEL-CHESTER FRONTIER OF IOWA THE CITIZENS MUTUAL CLARENCE TEL CO CLEAR LAKE INDEPEND C-M-L TEL COOP ASSN COLO TEL CO COON CREEK TEL CO	\$4,435 \$17,864 \$0 \$20,784 \$24,023 \$46,506 \$55,803 \$0 \$14,749 \$10,724 \$6,384 \$13,959 \$23,693 \$0 \$42,189 \$0 \$16,839 \$3,204 \$96,466 \$3,489 \$4,238	\$12,792 \$19,860 \$210,864 \$10,104 \$14,868 \$101,076 \$33,444 \$0 \$12,216 \$49,008 \$21,480 \$12,240 \$15,216 \$0 \$29,472 \$0 \$59,400 \$10,704 \$0 \$54,180 \$12,624 \$12,624 \$12,948	\$14,760 \$28,428 \$224,388 \$11,268 \$15,120 \$113,904 \$37,200 \$0 \$13,752 \$57,408 \$25,308 \$13,716 \$15,552 \$0 \$30,168 \$0 \$71,232 \$12,960 \$0 \$56,100 \$14,640 \$14,856	\$3,690 \$7,107 \$56,097 \$2,817 \$3,780 \$28,476 \$9,300 \$3,438 \$14,352 \$6,327 \$3,429 \$3,888 \$0 \$7,542 \$0 \$17,808 \$3,240 \$0 \$14,025 \$3,660 \$3,714	\$3,690 \$7,107 \$56,097 \$2,817 \$3,780 \$28,476 \$9,300 \$3,438 \$14,352 \$6,327 \$3,429 \$3,888 \$0 \$7,542 \$0 \$17,808 \$3,240 \$0 \$14,025 \$3,660 \$3,714	\$3,690 \$7,107 \$56,097 \$2,817 \$3,780 \$28,476 \$9,300 \$3,438 \$14,352 \$6,327 \$3,429 \$3,888 \$0 \$7,542 \$0 \$17,808 \$3,240 \$0 \$14,025 \$3,660 \$3,714	\$3,690 \$7,107 \$56,097 \$2,817 \$3,780 \$28,476 \$9,300 \$3,438 \$14,352 \$6,327 \$3,429 \$3,888 \$0 \$7,542 \$0 \$17,808 \$3,240 \$14,025 \$3,660 \$3,714
351101 351105 351106 351107 351108 351110 351112 351113 351114 351115 351118 351119 351121 351125 351126 351127 351129 351130 351132 351133 351134 351134 351137 351137	ATKINS TEL CO, INC AYRSHIRE FARMERS MUT ALPINE COMM.  BALDWIN-NASHVILLE BARNES CITY COOP BERNARD TEL CO INC BREDA TEL COOP BROOKLYN MUTUAL TEL THE BURT TEL CO BUTLER-BREMER MUTUAL CASCADE TEL CO CASEY MUTUAL TEL CO CENTER JUNCTION TEL CENTRAL SCOTT TEL CO CENTURYTEL-CHESTER FRONTIER OF IOWA THE CITIZENS MUTUAL CLARENCE TEL CO CLEAR LAKE INDEPEND C-M-L TEL COOP ASSN COLO TEL CO COON CREEK TEL CO COON CREEK TEL CO COON CREEK TEL CO	\$4,435 \$17,864 \$20,784 \$24,023 \$46,506 \$55,803 \$0 \$14,749 \$10,724 \$6,384 \$13,959 \$23,693 \$0 \$42,189 \$0 \$16,839 \$3,204 \$0 \$96,466 \$3,489 \$4,238 \$41,512	\$12,792 \$19,860 \$210,864 \$10,104 \$14,868 \$101,076 \$33,444 \$0 \$12,216 \$49,008 \$21,480 \$12,240 \$15,216 \$0 \$29,472 \$0 \$59,400 \$10,704 \$0 \$54,180 \$12,624 \$12,948 \$20,316	\$14,760 \$28,428 \$224,388 \$11,268 \$15,120 \$113,904 \$37,200 \$0 \$13,752 \$57,408 \$25,308 \$13,716 \$15,552 \$0 \$30,168 \$0 \$71,232 \$12,960 \$0 \$56,100 \$14,856 \$22,092	\$3,690 \$7,107 \$56,097 \$2,817 \$3,780 \$28,476 \$9,300 \$3,438 \$14,352 \$6,327 \$3,429 \$3,888 \$0 \$7,542 \$0 \$17,808 \$3,240 \$0 \$14,025 \$3,660 \$3,714 \$5,523	\$3,690 \$7,107 \$56,097 \$2,817 \$3,780 \$28,476 \$9,300 \$0 \$3,438 \$14,352 \$6,327 \$3,429 \$3,888 \$0 \$7,542 \$0 \$17,808 \$3,240 \$0 \$14,025 \$3,660 \$3,714 \$5,523	\$3,690 \$7,107 \$56,097 \$2,817 \$3,780 \$28,476 \$9,300 \$0 \$3,438 \$14,352 \$6,327 \$3,429 \$3,888 \$0 \$7,542 \$0 \$17,808 \$3,240 \$0 \$14,025 \$3,660 \$3,714 \$5,523	\$3,690 \$7,107 \$56,097 \$2,817 \$3,780 \$28,476 \$9,300 \$3,438 \$14,352 \$6,327 \$3,429 \$3,888 \$0 \$7,542 \$0 \$17,808 \$3,240 \$0 \$14,025 \$3,660 \$3,714
351101 351105 351106 351107 351108 351110 351112 351113 351114 351115 351118 351119 351127 351129 351129 351129 351130 351132 351133 351134 351136 351137 351139 351139	ATKINS TEL CO, INC AYRSHIRE FARMERS MUT ALPINE COMM. BALDWIN-NASHVILLE BARNES CITY COOP BERNARD TEL CO INC BREDA TEL COOP BROOKLYN MUTUAL TEL THE BURT TEL CO BUTLER-BREMER MUTUAL CASCADE TEL CO CASEY MUTUAL TEL CO CENTER JUNCTION TEL CENTRAL SCOTT TEL CO CENTURYTEL-CHESTER FRONTIER OF IOWA THE CITIZENS MUTUAL CLARENCE TEL CO CLEAR LAKE INDEPEND C-M-L TEL COOP ASSN COLO TEL CO COON CREEK TEL CO COON VALLEY COOP TEL COOPERATIVE TEL CO	\$4,435 \$17,864 \$20,784 \$24,023 \$46,506 \$55,803 \$0 \$14,749 \$10,724 \$6,384 \$13,959 \$23,693 \$0 \$42,189 \$0 \$16,839 \$3,204 \$0 \$96,466 \$3,489 \$4,238 \$4,238	\$12,792 \$19,860 \$210,864 \$10,104 \$14,868 \$101,076 \$33,444 \$0 \$12,240 \$15,216 \$0 \$29,472 \$0 \$59,400 \$10,704 \$0 \$54,180 \$12,624 \$12,624 \$12,624 \$12,948 \$20,316 \$43,980	\$14,760 \$28,428 \$224,388 \$11,268 \$15,120 \$113,904 \$37,200 \$0 \$13,752 \$57,408 \$25,308 \$13,716 \$15,552 \$0 \$30,168 \$0 \$71,232 \$12,960 \$0 \$56,100 \$14,640 \$14,640 \$14,640 \$14,646 \$14,640 \$14,646	\$3,690 \$7,107 \$56,097 \$2,817 \$3,780 \$28,476 \$9,300 \$0 \$3,438 \$14,352 \$6,327 \$3,429 \$3,888 \$0 \$7,542 \$0 \$17,808 \$3,240 \$0 \$14,025 \$3,660 \$3,714 \$5,523 \$12,342	\$3,690 \$7,107 \$56,097 \$2,817 \$3,780 \$28,476 \$9,300 \$0 \$3,438 \$14,352 \$6,327 \$3,429 \$3,888 \$0 \$7,542 \$0 \$17,808 \$3,240 \$0 \$14,025 \$3,660 \$3,714 \$5,523 \$12,342	\$3,690 \$7,107 \$56,097 \$2,817 \$3,780 \$28,476 \$9,300 \$0 \$3,438 \$14,352 \$6,327 \$3,429 \$3,888 \$0 \$7,542 \$0 \$17,808 \$17,808 \$3,240 \$0 \$14,025 \$3,660 \$3,714 \$5,523 \$12,342	\$3,690 \$7,107 \$56,097 \$2,817 \$3,780 \$28,476 \$9,300 \$3,438 \$14,352 \$6,327 \$3,429 \$3,888 \$0 \$7,542 \$0 \$17,808 \$3,240 \$0 \$14,025 \$3,660 \$3,714 \$5,523 \$12,342
351101 351105 351106 351107 351108 351110 3511112 3511115 351114 351115 351119 351121 351125 351126 351127 351129 351130 351132 351133 351134 351134 351137 351139 3511314 351141	ATKINS TEL CO, INC AYRSHIRE FARMERS MUT ALPINE COMM. BALDWIN-NASHVILLE BARNES CITY COOP BERNARD TEL CO INC BREDA TEL COOP BROOKLYN MUTUAL TEL THE BURT TEL CO BUTLER-BREMER MUTUAL CASCADE TEL CO CASEY MUTUAL TEL CO CENTER JUNCTION TEL CENTRAL SCOTT TEL CO CENTURYTEL-CHESTER FRONTIER OF IOWA THE CITIZENS MUTUAL CLARENCE TEL CO CLEAR LAKE INDEPEND C-M-L TEL COOP ASSN COLO TEL CO COON CREEK TEL CO COON CREEK TEL CO COOP TEL COOPERATIVE TEL CO COON BELT TEL CO CORN BELT TEL CO	\$4,435 \$17,864 \$20,784 \$24,023 \$46,506 \$55,803 \$0 \$14,749 \$10,724 \$6,384 \$13,959 \$23,693 \$0 \$42,189 \$0 \$16,839 \$3,204 \$0 \$96,466 \$3,489 \$4,238 \$41,512 \$77,192 \$3,348 \$16,675 \$2,166	\$12,792 \$19,860 \$210,864 \$10,104 \$14,868 \$101,076 \$33,444 \$0 \$12,216 \$49,008 \$21,480 \$12,240 \$15,216 \$0 \$29,472 \$0 \$59,400 \$10,704 \$10,704 \$12,624 \$12,948 \$20,316 \$43,980 \$12,132	\$14,760 \$28,428 \$224,38 \$11,268 \$11,268 \$15,120 \$113,904 \$37,200 \$0 \$13,762 \$57,408 \$25,308 \$13,716 \$15,552 \$0 \$30,168 \$0 \$71,232 \$12,960 \$14,640 \$14,656 \$22,092 \$49,368 \$13,704	\$3,690 \$7,107 \$56,097 \$2,817 \$3,780 \$28,476 \$9,300 \$0 \$3,438 \$14,352 \$6,327 \$3,429 \$3,888 \$0 \$7,542 \$0 \$17,808 \$3,240 \$3,3660 \$3,714 \$5,523 \$12,342 \$3,426	\$3,690 \$7,107 \$56,097 \$2,817 \$3,780 \$28,476 \$9,300 \$0 \$3,438 \$14,352 \$6,327 \$3,429 \$3,888 \$0 \$7,542 \$0 \$17,808 \$3,240 \$3,660 \$3,714 \$5,523 \$12,342 \$3,426	\$3,690 \$7,107 \$56,097 \$2,817 \$3,780 \$28,476 \$9,300 \$0 \$3,438 \$14,352 \$6,327 \$3,429 \$3,888 \$0 \$7,542 \$0 \$17,808 \$3,240 \$0 \$14,025 \$3,660 \$3,714 \$5,523 \$12,342 \$3,426	\$3,690 \$7,107 \$56,097 \$2,817 \$3,780 \$28,476 \$9,300 \$3,438 \$14,352 \$6,327 \$3,429 \$3,888 \$0 \$7,542 \$0 \$17,808 \$3,240 \$3,660 \$3,714 \$5,523 \$12,342 \$3,426
351101 351105 351106 351107 351108 351110 3511112 351114 351115 351118 351119 351121 351125 351126 351127 351129 351130 351132 351133 351133 351134 351136 351137 351139 35113146 351141	ATKINS TEL CO, INC AYRSHIRE FARMERS MUT ALPINE COMM. BALDWIN-NASHVILLE BARNES CITY COOP BERNARD TEL CO INC BREDA TEL COOP BROOKLYN MUTUAL TEL THE BURT TEL CO BUTLER-BREMER MUTUAL CASCADE TEL CO CASEY MUTUAL TEL CO CENTER JUNCTION TEL CENTRAL SCOTT TEL CO CENTURYTEL-CHESTER FRONTIER OF IOWA THE CITIZENS MUTUAL CLARENCE TEL CO CLEAR LAKE INDEPEND C-M-L TEL COOP ASSN COLO TEL CO COON CREEK TEL CO COON VALLEY COOP TEL COOPERATIVE TEL CO CORN BELT TEL CO CUMBERLAND TEL CO CUMBERLAND TEL CO	\$4,435 \$17,864 \$0 \$20,784 \$24,023 \$46,506 \$55,803 \$0 \$14,749 \$10,724 \$6,384 \$13,959 \$23,693 \$0 \$42,189 \$0 \$16,839 \$3,204 \$0 \$96,466 \$3,489 \$4,238 \$41,512 \$77,192 \$3,348 \$16,675	\$12,792 \$19,860 \$210,864 \$10,104 \$14,868 \$101,076 \$33,444 \$0 \$12,216 \$49,008 \$21,480 \$12,240 \$15,216 \$0 \$29,472 \$0 \$59,400 \$10,704 \$0 \$54,180 \$12,624 \$12,948 \$20,316 \$43,980 \$12,132 \$11,856	\$14,760 \$28,428 \$224,388 \$11,268 \$15,120 \$113,904 \$37,200 \$0 \$13,752 \$57,408 \$25,308 \$13,716 \$15,552 \$0 \$30,168 \$0 \$71,232 \$12,960 \$0 \$14,640 \$14,856 \$22,092 \$49,368 \$13,704 \$13,236	\$3,690 \$7,107 \$56,097 \$2,817 \$3,780 \$28,476 \$9,300 \$3,438 \$14,352 \$6,327 \$3,429 \$3,888 \$0 \$7,542 \$0 \$17,808 \$3,240 \$3,240 \$3,240 \$3,240 \$3,240 \$3,240 \$3,240 \$3,240 \$3,240 \$3,240 \$3,240 \$3,242 \$3,309	\$3,690 \$7,107 \$56,097 \$2,817 \$3,780 \$28,476 \$9,300 \$3,438 \$14,352 \$6,327 \$3,429 \$3,888 \$0 \$7,542 \$0 \$17,808 \$3,240 \$0 \$14,025 \$3,660 \$3,714 \$5,523 \$12,342 \$3,426 \$3,309	\$3,690 \$7,107 \$56,097 \$2,817 \$3,780 \$28,476 \$9,300 \$0 \$3,438 \$14,352 \$6,327 \$3,429 \$3,888 \$0 \$7,542 \$0 \$17,808 \$3,240 \$0 \$14,025 \$3,660 \$3,714 \$5,523 \$12,342 \$3,426 \$3,309	\$3,690 \$7,107 \$56,097 \$2,817 \$3,780 \$28,476 \$9,300 \$3,438 \$14,352 \$6,327 \$3,429 \$3,888 \$0 \$7,542 \$0 \$17,808 \$3,240 \$3,240 \$3,660 \$3,714 \$5,523 \$12,342 \$3,426 \$3,309
351101 351105 351106 351107 351108 351110 351111 3511113 351114 351115 351118 351119 351121 351125 351126 351127 351129 351130 351132 351134 351134 351137 351139 351131	ATKINS TEL CO, INC AYRSHIRE FARMERS MUT ALPINE COMM. BALDWIN-NASHVILLE BARNES CITY COOP BERNARD TEL CO INC BREDA TEL COOP BROOKLYN MUTUAL TEL THE BURT TEL CO BUTLER-BREMER MUTUAL CASCADE TEL CO CASEY MUTUAL TEL CO CENTER JUNCTION TEL CENTRAL SCOTT TEL CO CENTURYTEL-CHESTER FRONTIER OF IOWA THE CITIZENS MUTUAL CLARENCE TEL CO CLEAR LAKE INDEPEND C-M-L TEL COOP ASSN COLO TEL CO COON CREEK TEL CO COON CREEK TEL CO COON VALLEY COOP TEL COOPERATIVE TEL CO CORN BELT TEL CO CUMBERLAND TEL CO DANVILLE MUTUAL TEL	\$4,435 \$17,864 \$20,784 \$24,023 \$46,506 \$55,803 \$0 \$14,749 \$10,724 \$6,384 \$13,959 \$23,693 \$0 \$42,189 \$0 \$16,839 \$3,204 \$0 \$96,466 \$3,489 \$4,238 \$41,512 \$77,192 \$3,348 \$16,675 \$2,166	\$12,792 \$19,860 \$210,864 \$10,104 \$14,868 \$101,076 \$33,444 \$0 \$12,216 \$49,008 \$21,480 \$15,216 \$0 \$29,472 \$0 \$59,400 \$10,704 \$0 \$54,180 \$12,624 \$12,948 \$20,316 \$43,980 \$12,132 \$11,856 \$5,580	\$14,760 \$28,428 \$224,388 \$11,268 \$15,120 \$113,904 \$37,200 \$0 \$13,752 \$57,408 \$25,308 \$13,716 \$15,552 \$0 \$30,168 \$0 \$71,232 \$12,960 \$0 \$56,100 \$14,856 \$22,092 \$49,368 \$13,704 \$13,236 \$8,232	\$3,690 \$7,107 \$56,097 \$2,817 \$3,780 \$28,476 \$9,300 \$0 \$3,438 \$14,352 \$6,327 \$3,429 \$3,888 \$0 \$7,542 \$0 \$17,808 \$3,240 \$0 \$14,025 \$3,660 \$3,714 \$5,523 \$12,342 \$3,426 \$3,309 \$2,058	\$3,690 \$7,107 \$56,097 \$2,817 \$3,780 \$28,476 \$9,300 \$0 \$3,438 \$14,352 \$6,327 \$3,429 \$3,888 \$0 \$7,542 \$0 \$17,808 \$3,240 \$0 \$14,025 \$3,660 \$3,714 \$5,523 \$12,342 \$3,426 \$3,309 \$2,058	\$3,690 \$7,107 \$56,097 \$2,817 \$3,780 \$28,476 \$9,300 \$3,438 \$14,352 \$6,327 \$3,429 \$3,888 \$0 \$7,542 \$0 \$17,808 \$3,240 \$0 \$14,025 \$3,660 \$3,714 \$5,523 \$12,342 \$3,426 \$3,309 \$2,058	\$3,690 \$7,107 \$56,097 \$2,817 \$3,780 \$28,476 \$9,300 \$3,438 \$14,352 \$6,327 \$3,429 \$3,888 \$0 \$7,542 \$3,660 \$14,025 \$3,660 \$3,714 \$5,523 \$12,342 \$3,426 \$3,309 \$2,058
351101 351105 351106 351107 351108 351110 351112 351113 351114 351115 351121 351126 351127 351129 351129 351129 351130 351132 351133 351134 351136 351137 351139 351139 351131 351146 351147 351149 351149 351150 351150	ATKINS TEL CO, INC AYRSHIRE FARMERS MUT ALPINE COMM. BALDWIN-NASHVILLE BARNES CITY COOP BERNARD TEL CO INC BREDA TEL COOP BROOKLYN MUTUAL TEL THE BURT TEL CO BUTLER-BREMER MUTUAL CASCADE TEL CO CASEY MUTUAL TEL CO CENTER JUNCTION TEL CENTRAL SCOTT TEL CO CENTURYTEL-CHESTER FROMTIER OF IOWA THE CITIZENS MUTUAL CLARENCE TEL CO CLEAR LAKE INDEPEND C-M-L TEL COOP ASSN COLO TEL CO COON CREEK TEL CO COON VALLEY COOP TEL COOPERATIVE TEL CO COMN BELT TEL CO CUMBERLAND TEL CO DANVILLE MUTUAL TEL DEFIANCE TEL CO	\$4,435 \$17,864 \$0 \$20,784 \$24,023 \$46,506 \$55,803 \$0 \$14,749 \$10,724 \$6,384 \$13,959 \$23,693 \$0 \$42,189 \$0 \$16,839 \$3,204 \$0 \$96,466 \$3,489 \$4,459 \$4,	\$12,792 \$19,860 \$210,864 \$10,104 \$14,868 \$101,076 \$33,444 \$0 \$12,216 \$49,008 \$21,480 \$12,240 \$15,216 \$0 \$29,472 \$0 \$59,400 \$10,704 \$0 \$54,180 \$12,624 \$12,948 \$20,316 \$43,980 \$12,132 \$11,856 \$5,580 \$10,212	\$14,760 \$28,428 \$224,388 \$11,268 \$15,120 \$113,904 \$37,200 \$0 \$13,752 \$57,408 \$25,308 \$13,716 \$15,552 \$0 \$30,168 \$0 \$71,232 \$12,960 \$0 \$56,100 \$14,640 \$14,856 \$22,092 \$49,368 \$13,704 \$13,236 \$13,704 \$13,236 \$13,704 \$13,236 \$13,704 \$13,236 \$13,704	\$3,690 \$7,107 \$56,097 \$2,817 \$3,780 \$28,476 \$9,300 \$3,438 \$14,352 \$6,327 \$3,429 \$3,888 \$0 \$7,542 \$0 \$17,808 \$3,240 \$0 \$14,025 \$3,660 \$3,614 \$5,523 \$12,342 \$3,426 \$3,309 \$2,058 \$2,565	\$3,690 \$7,107 \$56,097 \$2,817 \$3,780 \$28,476 \$9,300 \$3,438 \$14,352 \$6,327 \$3,429 \$3,888 \$0 \$7,542 \$0 \$17,808 \$3,240 \$0 \$14,025 \$3,660 \$3,714 \$5,523 \$12,342 \$3,426 \$3,309 \$2,058 \$2,565	\$3,690 \$7,107 \$56,097 \$2,817 \$3,780 \$28,476 \$9,300 \$0 \$3,438 \$14,352 \$6,327 \$3,429 \$3,888 \$0 \$7,542 \$0 \$17,808 \$3,240 \$0 \$14,025 \$3,600 \$3,714 \$5,523 \$12,342 \$3,426 \$3,309 \$2,058 \$2,565	\$3,690 \$7,107 \$56,097 \$2,817 \$3,780 \$28,476 \$9,300 \$3,438 \$14,352 \$6,327 \$3,429 \$3,888 \$0 \$7,542 \$0 \$17,808 \$3,240 \$0 \$14,025 \$3,660 \$3,714 \$5,523 \$12,342 \$3,426 \$3,309 \$2,058 \$2,565
351101 351105 351106 351107 351108 351110 351112 351113 351114 351115 351121 351126 351127 351129 351129 351130 351134 351134 351136 351134 351136 351137 351139 351139 351141 351146 351147 351149 351149 351150 351150	ATKINS TEL CO, INC AYRSHIRE FARMERS MUT ALPINE COMM. BALDWIN-NASHVILLE BARNES CITY COOP BERNARD TEL CO INC BREDA TEL COOP BROOKLYN MUTUAL TEL THE BURT TEL CO BUTLER-BREMER MUTUAL CASCADE TEL CO CASEY MUTUAL TEL CO CENTER JUNCTION TEL CENTRAL SCOTT TEL CO CENTURYTEL-CHESTER FRONTIER OF IOWA THE CITIZENS MUTUAL CLARENCE TEL CO CLEAR LAKE INDEPEND C-M-L TEL COOP ASSN COLO TEL CO COON CREEK TEL CO COON VALLEY COOP TEL COOPERATIVE TEL CO COMBELT TEL CO DANVILLE MUTUAL TEL DEFIANCE TEL CO DANVILLE MUTUAL TEL DEFIANCE TEL CO DIXON TEL CO D	\$4,435 \$17,864 \$20,784 \$24,023 \$46,506 \$55,803 \$14,749 \$10,724 \$6,384 \$13,959 \$23,693 \$0 \$42,189 \$0 \$16,833 \$3,204 \$0 \$96,466 \$3,489 \$4,238 \$4,238 \$4,512 \$77,192 \$3,348 \$16,675 \$2,166 \$22,003 \$4,855	\$12,792 \$19,860 \$210,864 \$10,104 \$14,868 \$101,076 \$33,444 \$40 \$12,240 \$15,216 \$49,008 \$21,480 \$12,240 \$15,216 \$0 \$29,472 \$0 \$59,400 \$10,704 \$0 \$54,180 \$12,624 \$12,948 \$20,316 \$43,980 \$12,132 \$11,856 \$5,580 \$10,212 \$12,936	\$14,760 \$28,428 \$224,38 \$11,268 \$15,120 \$113,904 \$37,200 \$0 \$13,752 \$57,408 \$25,308 \$13,776 \$15,552 \$0 \$30,168 \$0 \$71,232 \$12,960 \$0 \$56,100 \$14,640 \$	\$3,690 \$7,107 \$56,097 \$2,817 \$3,780 \$28,476 \$9,300 \$0 \$3,438 \$14,352 \$6,327 \$3,429 \$3,888 \$0 \$7,542 \$0 \$17,808 \$3,240 \$0 \$14,025 \$3,660 \$3,714 \$5,523 \$12,342 \$3,309 \$2,058 \$2,565 \$3,714	\$3,690 \$7,107 \$56,097 \$2,817 \$3,780 \$28,476 \$9,300 \$0 \$3,438 \$14,352 \$6,327 \$3,429 \$3,888 \$0 \$7,542 \$0 \$17,808 \$3,240 \$0 \$14,025 \$3,660 \$3,714 \$5,523 \$12,342 \$3,309 \$2,058 \$2,565 \$3,714	\$3,690 \$7,107 \$56,097 \$2,817 \$3,780 \$28,476 \$9,300 \$0 \$3,438 \$14,352 \$6,327 \$3,429 \$3,888 \$0 \$7,542 \$0 \$17,808 \$3,240 \$3,3690 \$14,025 \$3,660 \$3,714 \$5,523 \$12,342 \$3,309 \$2,058 \$2,058 \$2,565 \$3,714	\$3,690 \$7,107 \$2,817 \$2,817 \$9,300 \$3,438 \$14,352 \$6,327 \$3,429 \$3,888 \$3,240 \$0 \$17,542 \$3,660 \$17,542 \$3,660 \$3,714 \$5,523 \$12,342 \$3,426 \$3,309 \$2,058 \$2,565 \$3,714
351101 351105 351106 351107 351108 351110 3511112 351114 351115 351118 351119 351121 351126 351129 351129 351130 351132 351133 351133 351134 351136 351137 351139 351141 351149 351149 351149 351149 351149 351149 351149 351150 351149 351150	ATKINS TEL CO, INC AYRSHIRE FARMERS MUT ALPINE COMM. BALDWIN-NASHVILLE BARNES CITY COOP BERNARD TEL CO INC BREDA TEL COOP BROOKLYN MUTUAL TEL THE BURT TEL CO BUTLER-BREMER MUTUAL CASCADE TEL CO CASEY MUTUAL TEL CO CENTER JUNCTION TEL CENTRAL SCOTT TEL CO CENTURYTEL-CHESTER FRONTIER OF IOWA THE CITIZENS MUTUAL CLARENCE TEL CO CLEAR LAKE INDEPEND C-M-L TEL COOP ASSN COLO TEL CO COON CREEK TEL CO COON CREEK TEL CO COON FEEK TEL CO COON BELT TEL CO CUMBERLAND TEL CO DANVILLE MUTUAL TEL DEFIANCE TEL CO DIXON TEL CO DUMONT TEL CO DUMONT TEL CO	\$4,435 \$17,864 \$0 \$20,784 \$24,023 \$46,506 \$55,803 \$14,749 \$10,724 \$6,384 \$13,959 \$23,693 \$0 \$42,189 \$0 \$16,839 \$3,204 \$0 \$96,466 \$3,489 \$41,238 \$41,512 \$77,192 \$3,348 \$16,675 \$2,166 \$22,003 \$4,855 \$3,480	\$12,792 \$19,860 \$210,864 \$10,104 \$14,868 \$101,076 \$33,444 \$0 \$12,216 \$49,008 \$21,480 \$12,240 \$15,216 \$0 \$29,472 \$0 \$59,400 \$10,704 \$12,624 \$12,948 \$20,316 \$43,980 \$11,856 \$5,580 \$10,212 \$12,936 \$23,256	\$14,760 \$28,428 \$224,38 \$11,268 \$11,268 \$15,120 \$113,904 \$37,200 \$0 \$13,752 \$57,408 \$25,308 \$13,716 \$15,552 \$0 \$30,168 \$0 \$71,232 \$12,960 \$14,640 \$14,856 \$22,092 \$49,368 \$13,704 \$13,236 \$8,232 \$10,260 \$14,856 \$28,620	\$3,690 \$7,107 \$56,097 \$2,817 \$3,780 \$28,476 \$9,300 \$3,438 \$14,352 \$6,327 \$3,429 \$3,888 \$0 \$7,542 \$0 \$17,808 \$3,240 \$3,714 \$5,523 \$12,342 \$3,426 \$3,309 \$2,058 \$2,565 \$3,714	\$3,690 \$7,107 \$56,097 \$2,817 \$3,780 \$28,476 \$9,300 \$0 \$3,438 \$14,352 \$6,327 \$3,429 \$3,888 \$0 \$7,542 \$0 \$17,808 \$3,240 \$3,660 \$3,714 \$5,523 \$12,342 \$3,426 \$3,309 \$2,058 \$2,565 \$3,714	\$3,690 \$7,107 \$56,097 \$2,817 \$3,780 \$28,476 \$9,300 \$0 \$3,438 \$14,352 \$6,327 \$3,429 \$3,888 \$0 \$7,542 \$0 \$17,808 \$3,240 \$3,660 \$3,714 \$5,523 \$12,342 \$3,309 \$2,058 \$2,565 \$3,714	\$3,690 \$7,107 \$56,097 \$2,817 \$3,780 \$9,300 \$3,438 \$14,352 \$6,327 \$3,429 \$3,888 \$0 \$7,542 \$0 \$17,808 \$3,240 \$3,240 \$3,714 \$5,523 \$12,342 \$3,426 \$3,360 \$3,714 \$5,523 \$12,565 \$3,714 \$5,523 \$1,7155 \$3,620
351101 351105 351106 351108 351110 3511112 3511113 351114 351115 351118 351119 351121 351126 351127 351129 351130 351132 351133 351133 351134 351137 351139 351141 351146 351147 351149 351150 351152 351152	ATKINS TEL CO, INC AYRSHIRE FARMERS MUT ALPINE COMM. BALDWIN-NASHVILLE BARNES CITY COOP BERNARD TEL CO INC BREDA TEL COOP BOOKLYN MUTUAL TEL THE BURT TEL CO BUTLER-BREMER MUTUAL CASCADE TEL CO CASEY MUTUAL TEL CO CENTER JUNCTION TEL CENTRAL SCOTT TEL CO CENTER JUNCTION TEL CENTRAL SCOTT TEL CO CENTIER OF IOWA THE CITIZENS MUTUAL CLARENCE TEL CO CLEAR LAKE INDEPEND C-M-L TEL COOP ASSN COLO TEL CO COON CREEK TEL CO COON VALLEY COOP TEL COOPERATIVE TEL CO CUMBERLAND TEL CO DANVILLE MUTUAL TEL DEFIANCE TEL CO DIXON TEL CO DUMONT TEL CO DUMONT TEL CO DUMONT TEL CO DUNKERTON TEL CO	\$4,435 \$17,864 \$20,784 \$24,023 \$46,506 \$55,803 \$0 \$14,749 \$10,724 \$6,384 \$13,959 \$23,693 \$0 \$42,189 \$0 \$16,839 \$3,204 \$0 \$96,466 \$3,489 \$4,238 \$41,512 \$77,192 \$3,348 \$16,675 \$2,166 \$22,003 \$4,855 \$3,480 \$3,483	\$12,792 \$19,860 \$210,864 \$10,104 \$14,868 \$101,076 \$33,444 \$0 \$12,216 \$49,008 \$21,480 \$15,216 \$0 \$29,472 \$0 \$59,400 \$10,704 \$0 \$54,180 \$12,624 \$12,948 \$20,316 \$43,980 \$12,132 \$11,856 \$5,580 \$10,212 \$12,936 \$12,128	\$14,760 \$28,428 \$224,388 \$11,268 \$15,120 \$113,904 \$37,200 \$0 \$13,752 \$57,408 \$25,308 \$13,716 \$15,552 \$0 \$30,168 \$0 \$71,232 \$12,960 \$0 \$56,100 \$14,656 \$22,092 \$49,368 \$13,704 \$13,236 \$8,232 \$10,260 \$14,4856 \$22,620 \$14,496	\$3,690 \$7,107 \$56,097 \$2,817 \$3,780 \$28,476 \$9,300 \$3,438 \$14,352 \$6,327 \$3,429 \$3,888 \$0 \$7,542 \$0 \$17,808 \$3,240 \$0 \$14,025 \$3,660 \$3,714 \$5,523 \$12,342 \$3,426 \$3,309 \$2,058 \$2,565 \$3,714 \$7,155 \$3,624	\$3,690 \$7,107 \$56,097 \$2,817 \$3,780 \$28,476 \$9,300 \$3,438 \$14,352 \$6,327 \$3,429 \$3,888 \$0 \$7,542 \$0 \$17,808 \$3,240 \$0 \$14,025 \$3,660 \$3,714 \$5,523 \$12,342 \$3,426 \$3,309 \$2,058 \$2,565 \$3,714 \$7,155 \$3,624	\$3,690 \$7,107 \$56,097 \$2,817 \$3,780 \$28,476 \$9,300 \$30 \$3,438 \$14,352 \$6,327 \$3,429 \$3,888 \$0 \$7,542 \$0 \$17,808 \$3,240 \$0 \$14,025 \$3,660 \$3,714 \$5,523 \$12,342 \$3,426 \$3,309 \$2,058 \$2,565 \$3,714 \$7,155 \$3,624	\$3,690 \$7,107 \$56,097 \$2,817 \$3,780 \$9,300 \$3,438 \$14,352 \$6,327 \$3,429 \$3,888 \$0 \$7,542 \$0 \$17,808 \$3,240 \$3,240 \$3,714 \$5,523 \$12,342 \$3,426 \$3,309 \$2,058 \$2,565 \$3,624 \$10,806
351101 351105 351106 351107 351108 351110 351112 351113 351114 351115 351119 351121 351126 351127 351129 351130 351132 351133 351134 351134 351137 351139 351131 351141 351146 351147 351149 351150 351150 351150 351152	ATKINS TEL CO, INC AYRSHIRE FARMERS MUT ALPINE COMM.  BALDWIN-NASHVILLE BARNES CITY COOP BERNARD TEL CO INC BREDA TEL COOP BROOKLYN MUTUAL TEL THE BURT TEL CO BUTLER-BREMER MUTUAL CASCADE TEL CO CASEY MUTUAL TEL CO CENTER JUNCTION TEL CENTRAL SCOTT TEL CO CENTURYTEL-CHESTER FRONTIER OF IOWA THE CITIZENS MUTUAL CLARENCE TEL CO CLEAR LAKE INDEPEND C-M-L TEL COOP ASSN COLO TEL CO COON CREEK TEL CO COON CREEK TEL CO COON VALLEY COOP TEL COOPERATIVE TEL CO CUMBERLAND TEL CO DIXON TEL CO DIXON TEL CO DIXON TEL CO DIXON TEL CO DUNNERTON TEL COOP EAST BUCHANAN COOP	\$4,435 \$17,864 \$20,784 \$24,023 \$46,506 \$55,803 \$0 \$14,749 \$10,724 \$6,384 \$13,959 \$23,693 \$0 \$42,189 \$0 \$16,839 \$3,204 \$3,489 \$4,238 \$41,512 \$77,192 \$3,348 \$16,675 \$2,166 \$22,003 \$4,855 \$3,489 \$3,483 \$3,0777	\$12,792 \$19,860 \$210,864 \$10,104 \$14,868 \$101,076 \$33,444 \$0 \$12,216 \$49,008 \$21,480 \$12,240 \$15,216 \$0 \$59,472 \$0 \$59,472 \$0 \$59,472 \$10,704 \$12,624 \$12,948 \$20,316 \$43,980 \$12,132 \$11,856 \$5,580 \$10,212 \$12,936 \$23,256 \$12,588 \$38,220	\$14,760 \$28,428 \$224,388 \$11,268 \$15,120 \$113,904 \$37,200 \$0 \$13,752 \$57,408 \$25,308 \$13,716 \$15,552 \$0 \$30,168 \$0 \$71,232 \$12,960 \$0 \$56,100 \$14,856 \$22,092 \$49,368 \$13,704 \$13,236 \$12,960 \$14,856 \$22,092 \$49,368 \$13,704 \$13,236 \$8,232 \$10,260 \$14,856 \$28,620 \$14,496 \$43,224	\$3,690 \$7,107 \$56,097 \$2,817 \$3,780 \$28,476 \$9,300 \$3,438 \$14,352 \$6,327 \$3,429 \$3,888 \$0 \$7,542 \$0 \$17,808 \$3,240 \$0 \$14,025 \$3,660 \$3,714 \$5,523 \$12,342 \$3,426 \$3,309 \$2,058 \$2,565 \$3,714 \$7,155 \$3,624 \$10,806	\$3,690 \$7,107 \$56,097 \$2,817 \$3,780 \$28,476 \$9,300 \$3,438 \$14,352 \$6,327 \$3,429 \$3,888 \$0 \$7,542 \$0 \$17,808 \$3,240 \$0 \$14,025 \$3,660 \$3,714 \$5,523 \$12,342 \$3,429 \$3,309 \$2,058 \$2,565 \$3,714 \$7,155 \$3,624 \$10,806	\$3,690 \$7,107 \$56,097 \$2,817 \$3,780 \$28,476 \$9,300 \$0 \$3,438 \$14,352 \$6,327 \$3,429 \$3,888 \$0 \$7,542 \$0 \$17,808 \$3,240 \$0 \$14,025 \$3,660 \$3,614 \$5,523 \$12,342 \$3,426 \$3,309 \$2,058 \$2,565 \$3,714 \$7,155 \$3,624 \$10,806	\$3,690 \$7,107 \$56,097 \$2,817 \$3,780 \$28,476 \$9,300 \$3,438 \$14,352 \$6,327 \$3,429 \$3,888 \$3,240 \$17,502 \$3,660 \$3,714 \$5,523 \$12,342 \$3,426 \$3,309 \$2,058 \$2,058 \$3,714 \$7,155 \$3,624 \$10,806 \$5,997
351101 351105 351106 351108 351110 351111 351112 351113 351115 351118 351119 351126 351127 351129 351129 351130 351132 351133 351134 351136 351137 351139 351141 351146 351147 351149 351150 351152 351153	ATKINS TEL CO, INC AYRSHIRE FARMERS MUT ALPINE COMM. BALDWIN-NASHVILLE BARNES CITY COOP BERNARD TEL CO INC BREDA TEL COOP BROOKLYN MUTUAL TEL THE BURT TEL CO BUTLER-BREMER MUTUAL CASCADE TEL CO CASEY MUTUAL TEL CO CENTER JUNCTION TEL CENTRAL SCOTT TEL CO CENTURYTEL-CHESTER FRONTIER OF IOWA THE CITIZENS MUTUAL CLARENCE TEL CO CLEAR LAKE INDEPEND C-M-L TEL COOP ASSN COLO TEL CO COON CREEK TEL CO CON VALLEY COOP TEL COOPERATIVE TEL CO CUMBERLAND TEL CO DANVILLE MUTUAL TEL DEFIANCE TEL CO DIXON TEL CO DUMONT TEL CO DUMONT TEL CO DUNKERTON TEL COOP EAST BUCHANAN COOP ELLSWORTH COOP	\$4,435 \$17,864 \$24,023 \$46,506 \$55,803 \$0 \$14,749 \$10,724 \$6,384 \$13,959 \$23,693 \$0 \$42,189 \$0 \$16,839 \$3,204 \$0 \$96,466 \$3,489 \$4,238 \$41,512 \$77,192 \$3,348 \$16,675 \$2,166 \$22,003 \$4,855 \$3,480 \$3,483 \$3,483 \$3,483 \$3,483 \$3,483 \$3,483 \$3,483 \$3,483 \$3,483 \$3,483 \$3,483 \$3,483 \$3,483 \$3,483 \$3,483 \$3,483 \$3,483 \$3,483	\$12,792 \$19,860 \$210,864 \$10,104 \$14,868 \$101,076 \$33,444 \$0 \$12,240 \$15,246 \$0 \$29,472 \$0 \$59,400 \$10,704 \$0 \$54,180 \$12,624 \$12,948 \$20,316 \$43,980 \$12,132 \$11,856 \$5,580 \$10,212 \$11,936 \$23,256 \$12,588 \$33,220 \$21,324	\$14,760 \$28,428 \$224,388 \$11,268 \$15,120 \$113,904 \$37,200 \$0 \$13,752 \$57,408 \$25,308 \$13,716 \$15,552 \$0 \$30,168 \$0 \$71,232 \$12,960 \$0 \$56,100 \$14,640 \$14,856 \$22,092 \$49,368 \$13,704 \$13,236 \$8,232 \$10,260 \$14,856 \$28,620 \$14,496 \$443,224 \$23,988	\$3,690 \$7,107 \$56,097 \$2,817 \$3,780 \$28,476 \$9,300 \$0 \$3,438 \$14,352 \$6,327 \$3,429 \$3,888 \$0 \$7,542 \$0 \$17,808 \$3,240 \$0 \$14,025 \$3,660 \$3,714 \$5,523 \$12,342 \$3,426 \$3,309 \$2,058 \$2,058 \$3,714 \$7,155 \$3,624 \$10,806 \$5,997	\$3,690 \$7,107 \$56,097 \$2,817 \$3,780 \$28,476 \$9,300 \$0 \$3,438 \$14,352 \$6,327 \$3,429 \$3,888 \$0 \$7,542 \$0 \$17,808 \$3,240 \$0 \$14,025 \$3,360 \$3,3714 \$5,523 \$12,342 \$3,426 \$3,309 \$2,058 \$2,058 \$3,714 \$7,155 \$3,624 \$10,806 \$5,997	\$3,690 \$7,107 \$56,097 \$2,817 \$3,780 \$28,476 \$9,300 \$0 \$3,438 \$14,352 \$6,327 \$3,429 \$3,888 \$0 \$7,542 \$0 \$17,808 \$3,240 \$0 \$14,025 \$3,660 \$3,714 \$5,523 \$12,342 \$3,426 \$3,309 \$2,058 \$2,565 \$3,714 \$7,155 \$3,624 \$10,806 \$5,997	\$3,690 \$7,107 \$55,097 \$2,817 \$3,780 \$28,476 \$9,300 \$0,33,438 \$14,352 \$6,327 \$3,429 \$3,888 \$3,840 \$5,523 \$12,342 \$3,466 \$3,714 \$5,523 \$12,342 \$3,426 \$3,309 \$2,058 \$2,565 \$3,714 \$7,155 \$3,624 \$10,806 \$5,997 \$18,756
351101 351105 351106 351107 351108 351110 351112 351113 351114 351115 351121 351126 351127 351129 351129 351130 351134 351134 351136 351137 351139 351131 351140 351147 351149 351150 351152 351153 351153 351153 351153 351153	ATKINS TEL CO, INC AYRSHIRE FARMERS MUT ALPINE COMM.  BALDWIN-NASHVILLE BARNES CITY COOP BERNARD TEL CO INC BREDA TEL COOP BROOKLYN MUTUAL TEL THE BURT TEL CO BUTLER-BREMER MUTUAL CASCADE TEL CO CASEY MUTUAL TEL CO CENTER JUNCTION TEL CENTRAL SCOTT TEL CO CENTURYTEL-CHESTER FRONTIER OF IOWA THE CITIZENS MUTUAL CLARENCE TEL CO CLEAR LAKE INDEPEND C-M-L TEL COOP EASN COLO TEL CO COON CREEK TEL CO COON CREEK TEL CO COMBELT TEL CO DANVILLE MUTUAL TEL DEFIANCE TEL CO DIXON TEL CO DUMONT TEL CO EAST BUCHANAN COOP ELLSWORTH COOP ASSN MINBURN TEL CO	\$4,435 \$17,864 \$20,784 \$24,023 \$46,506 \$55,803 \$10,724 \$6,384 \$13,959 \$23,693 \$0 \$42,189 \$0 \$16,839 \$3,204 \$0 \$96,466 \$3,489 \$4,238 \$4,238 \$4,15,12 \$77,192 \$3,348 \$16,675 \$2,166 \$22,003 \$24,855 \$3,483 \$30,777 \$39,880 \$0	\$12,792 \$19,860 \$210,864 \$10,104 \$14,868 \$101,076 \$33,444 \$0 \$12,216 \$49,008 \$21,480 \$12,240 \$15,216 \$0 \$29,472 \$0 \$59,400 \$10,704 \$0 \$54,180 \$12,624 \$12,948 \$20,316 \$43,980 \$12,132 \$11,856 \$5,580 \$10,212 \$12,936 \$23,256 \$12,588 \$38,220 \$21,324 \$0	\$14,760 \$28,428 \$224,388 \$11,268 \$11,268 \$15,120 \$113,904 \$37,200 \$0 \$13,762 \$57,408 \$25,308 \$13,776 \$15,552 \$0 \$30,168 \$0 \$71,232 \$12,960 \$0 \$56,100 \$14,640 \$14,856 \$22,092 \$49,368 \$13,704 \$13,236 \$8,232 \$10,260 \$14,856 \$28,620 \$14,496 \$43,224 \$23,988 \$37,512	\$3,690 \$7,107 \$56,097 \$2,817 \$3,780 \$28,476 \$9,300 \$0 \$3,438 \$14,352 \$6,327 \$3,429 \$3,888 \$0 \$7,542 \$0 \$17,808 \$3,240 \$14,025 \$3,660 \$3,714 \$5,523 \$12,342 \$3,309 \$2,058 \$2,565 \$3,714 \$7,155 \$3,624 \$10,806 \$5,997 \$0	\$3,690 \$7,107 \$56,097 \$2,817 \$3,780 \$28,476 \$9,300 \$0 \$3,438 \$14,352 \$6,327 \$3,429 \$3,888 \$3,240 \$17,808 \$3,7542 \$0 \$17,808 \$3,240 \$3,660 \$3,714 \$5,523 \$12,342 \$3,426 \$3,309 \$2,058 \$2,565 \$3,714 \$7,155 \$3,624 \$10,806 \$5,997 \$0	\$3,690 \$7,107 \$56,097 \$2,817 \$3,780 \$28,476 \$9,300 \$0 \$3,438 \$14,352 \$6,327 \$3,429 \$3,888 \$0 \$7,542 \$0 \$17,808 \$3,240 \$0 \$17,808 \$3,240 \$12,342 \$3,660 \$3,714 \$5,523 \$12,342 \$3,426 \$3,309 \$2,058 \$2,565 \$3,714 \$7,155 \$3,624 \$10,806 \$5,997 \$18,756	\$3,690 \$7,107 \$56,097 \$2,817 \$3,780 \$9,300 \$3,438 \$14,352 \$6,327 \$3,429 \$3,888 \$3,240 \$17,808 \$3,240 \$3,240 \$3,240 \$3,240 \$3,360 \$3,714 \$5,523 \$1,2,342 \$3,426 \$3,309 \$2,058 \$2,565 \$3,714 \$7,155 \$3,624 \$10,806 \$5,997 \$18,756 \$7,350
351101 351105 351106 351108 351110 351112 3511113 351114 351115 351119 351126 351127 351126 351127 351128 351130 351132 351133 351133 351134 351137 351139 351141 351149 351147 351149 351150 351152 351153 351156 351157 351156 351157 351158	ATKINS TEL CO, INC AYRSHIRE FARMERS MUT ALPINE COMM. BALDWIN-NASHVILLE BARNES CITY COOP BERNARD TEL CO INC BREDA TEL COOP BROOKLYN MUTUAL TEL THE BURT TEL CO BUTLER-BREMER MUTUAL CASCADE TEL CO CASEY MUTUAL TEL CO CENTER JUNCTION TEL CENTRAL SCOTT TEL CO CENTURYTEL-CHESTER FRONTIER OF IOWA THE CITIZENS MUTUAL CLARENCE TEL CO COON CREEK TEL CO COON CREEK TEL CO COON CREEK TEL CO COON VALLEY COOP TEL COOPERATIVE TEL CO COMBELT TEL CO DIXON TEL CO DUMONT TEL CO DUMONT TEL CO DUMONT TEL CO DUMONT TEL CO PEAST BUCHANAN COOP ELLSWORTH COOP EAST BUCHANAN COOP ELLSWORTH COOP FARMERS & BUSINESSME	\$4,435 \$17,864 \$0 \$20,784 \$24,023 \$46,506 \$55,803 \$10,724 \$6,384 \$13,959 \$23,693 \$0 \$42,189 \$0 \$16,839 \$3,204 \$0 \$96,466 \$3,489 \$41,238 \$41,512 \$77,192 \$3,348 \$16,675 \$2,166 \$22,003 \$4,855 \$3,480 \$3,483 \$30,777 \$39,880 \$0 \$15,135	\$12,792 \$19,860 \$210,864 \$10,104 \$14,868 \$101,076 \$33,444 \$0 \$12,216 \$49,008 \$21,480 \$12,240 \$15,216 \$0 \$29,472 \$0 \$59,400 \$10,704 \$0 \$54,180 \$12,624 \$12,948 \$20,316 \$43,980 \$12,132 \$11,856 \$5,580 \$10,212 \$12,936 \$33,220 \$21,234 \$0 \$22,256 \$12,588 \$33,220 \$21,324 \$0 \$25,860	\$14,760 \$28,428 \$224,388 \$11,268 \$15,120 \$113,904 \$37,200 \$0 \$13,752 \$57,408 \$25,308 \$13,716 \$15,552 \$0 \$30,168 \$0 \$71,232 \$12,960 \$0 \$56,100 \$14,656 \$22,092 \$49,368 \$13,704 \$13,236 \$8,232 \$10,260 \$14,856 \$22,092 \$49,368 \$13,704 \$13,236 \$8,232 \$10,260 \$14,496 \$43,224 \$23,988 \$37,512 \$29,400	\$3,690 \$7,107 \$56,097 \$2,817 \$3,780 \$28,476 \$9,300 \$3,438 \$14,352 \$6,327 \$3,429 \$0 \$17,508 \$3,240 \$0 \$17,808 \$3,240 \$0 \$14,025 \$3,660 \$3,714 \$5,523 \$12,342 \$3,426 \$3,714 \$5,523 \$12,342 \$3,426 \$3,714 \$5,523 \$12,342 \$3,426 \$3,714 \$5,523 \$12,342 \$3,426 \$3,714 \$5,523 \$12,342 \$3,426 \$3,714 \$5,523 \$12,342 \$3,426 \$3,714 \$5,523 \$12,342 \$3,426 \$3,714 \$5,523 \$12,342 \$3,426 \$3,714 \$5,523 \$12,342 \$3,426 \$3,714 \$5,523 \$12,342 \$3,426 \$3,714 \$5,523 \$12,342 \$3,426 \$3,714 \$5,523 \$12,342 \$3,426 \$3,714 \$5,523 \$12,342 \$3,426 \$3,714 \$5,523 \$12,342 \$3,426 \$3,714 \$5,523 \$12,342 \$3,426 \$3,714 \$5,523 \$12,342 \$3,426 \$3,426 \$3,714 \$5,523 \$12,342 \$3,426 \$3,426 \$3,714 \$5,523 \$12,342 \$3,426 \$3,714 \$5,523 \$12,342 \$3,426 \$3,714 \$5,523 \$12,342 \$3,426 \$3,426 \$3,426 \$3,426 \$3,426 \$3,714 \$5,523 \$12,342 \$3,426 \$2,565 \$3,714 \$1,626 \$1,715 \$3,624 \$10,806 \$5,997 \$10,806 \$5,997 \$10,806 \$5,997 \$10,806 \$5,997 \$10,806 \$5,997 \$10,806 \$5,997 \$10,806 \$5,997 \$10,806 \$5,997 \$10,806 \$5,997 \$10,806 \$5,997 \$10,806 \$5,997 \$10,806 \$5,997 \$10,806 \$10,80	\$3,690 \$7,107 \$56,097 \$2,817 \$3,780 \$28,476 \$9,300 \$3,438 \$14,352 \$6,327 \$3,429 \$0 \$17,542 \$0 \$17,808 \$3,240 \$0 \$14,025 \$3,660 \$3,714 \$5,523 \$12,342 \$3,309 \$2,565 \$3,714 \$5,523 \$12,342 \$3,309 \$2,565 \$3,714 \$5,523 \$12,342 \$3,309 \$2,565 \$3,714 \$5,523 \$12,342 \$3,309 \$2,565 \$3,714 \$5,523 \$12,342 \$3,426 \$3,714 \$5,523 \$12,342 \$3,426 \$3,714 \$5,523 \$12,342 \$3,426 \$3,714 \$5,523 \$12,342 \$3,426 \$3,714 \$5,523 \$12,342 \$3,426 \$3,714 \$5,523 \$12,342 \$3,426 \$3,714 \$5,523 \$12,342 \$3,426 \$3,714 \$5,523 \$12,342 \$3,426 \$3,714 \$5,523 \$12,342 \$3,426 \$3,714 \$5,523 \$12,342 \$3,426 \$3,714 \$5,523 \$12,342 \$3,426 \$3,714 \$5,523 \$12,342 \$3,426 \$3,714 \$5,523 \$12,342 \$3,426 \$3,714 \$5,523 \$12,342 \$3,426 \$3,714 \$5,523 \$12,342 \$3,426 \$3,714 \$5,523 \$12,342 \$3,426 \$3,714 \$5,523 \$12,342 \$3,426 \$3,714 \$5,523 \$12,342 \$3,426 \$2,565 \$3,714 \$5,523 \$12,342 \$3,624 \$10,806 \$5,997 \$0,000 \$1,00	\$3,690 \$7,107 \$56,097 \$2,817 \$3,780 \$28,476 \$9,300 \$3,438 \$14,352 \$6,327 \$3,429 \$3,888 \$0 \$7,542 \$0 \$17,808 \$3,240 \$0 \$14,025 \$3,660 \$3,714 \$5,523 \$12,342 \$3,426 \$3,714 \$5,523 \$12,342 \$3,426 \$3,714 \$5,523 \$12,342 \$3,426 \$3,714 \$5,523 \$12,342 \$3,426 \$3,714 \$5,523 \$12,342 \$3,426 \$3,714 \$5,523 \$12,342 \$3,426 \$3,714 \$5,523 \$12,342 \$3,426 \$3,714 \$5,523 \$12,342 \$3,426 \$3,714 \$5,523 \$12,342 \$3,426 \$3,714 \$5,523 \$12,342 \$3,426 \$3,714 \$5,523 \$12,342 \$3,426 \$3,714 \$5,523 \$12,342 \$3,426 \$3,714 \$5,523 \$12,342 \$3,426 \$3,714 \$5,523 \$12,342 \$3,426 \$3,714 \$5,523 \$12,342 \$3,426 \$3,714 \$5,523 \$12,342 \$3,426 \$3,426 \$3,714 \$5,523 \$12,342 \$3,426 \$3,714 \$5,523 \$12,342 \$3,426 \$3,714 \$5,523 \$12,342 \$3,426 \$3,426 \$3,714 \$5,523 \$12,342 \$3,426 \$3,426 \$3,426 \$3,426 \$3,426 \$3,714 \$5,523 \$12,342 \$12,565 \$3,714 \$1,715 \$3,624 \$10,806 \$5,997 \$18,756 \$7,350 \$17,350	\$3,690 \$7,107 \$56,097 \$2,817 \$3,780 \$9,300 \$3,438 \$14,352 \$6,327 \$3,429 \$3,888 \$0 \$7,542 \$0 \$17,808 \$3,240 \$3,240 \$3,240 \$3,714 \$5,523 \$12,342 \$3,426 \$3,362 \$4,715 \$5,523 \$12,342 \$3,426 \$3,362 \$1,714 \$5,523 \$1,714 \$5,715 \$1,71
351101 351105 351106 351107 351108 351110 351112 351114 351115 351118 351119 351121 351126 351127 351123 351123 351130 351132 351133 351134 351136 351137 351139 351141 351146 351147 351150 351150 351150 351150 351150 351150 351151	ATKINS TEL CO, INC AYRSHIRE FARMERS MUT ALPINE COMM. BALDWIN-NASHVILLE BARNES CITY COOP BERNARD TEL CO INC BREDA TEL COOP BROOKLYN MUTUAL TEL THE BURT TEL CO BUTLER-BREMER MUTUAL CASCADE TEL CO CASEY MUTUAL TEL CO CENTER JUNCTION TEL CENTRAL SCOTT TEL CO CENTER JUNCTION TEL CENTRAL SCOTT TEL CO CENTIRYTEL-CHESTER FRONTIER OF IOWA THE CITIZENS MUTUAL CLARENCE TEL CO CLEAR LAKE INDEPEND C-M-L TEL COOP ASSN COLO TEL CO COON CREEK TEL CO COON CREEK TEL CO COON VALLEY COOP TEL COOPERATIVE TEL CO CUMBERLAND TEL CO DIXON TEL CO DIXON TEL CO DUMONT TEL CO DUMONT TEL CO DUMONT TEL CO DUMONT TEL CO DUNKERTON TEL COOP EAST BUCHANAN COOP ELLSWORTH COOP TEL FARMERS & BUSINESSME FARMERS COOP TEL CO	\$4,435 \$17,864 \$20,784 \$24,023 \$46,506 \$55,803 \$0 \$14,749 \$10,724 \$6,384 \$13,959 \$23,693 \$0 \$42,189 \$0 \$16,839 \$3,204 \$0 \$96,466 \$3,489 \$4,238 \$41,512 \$77,192 \$3,348 \$16,675 \$2,166 \$22,003 \$4,855 \$3,480 \$3,483 \$30,777 \$39,880 \$0 \$15,135 \$6,990	\$12,792 \$19,860 \$210,864 \$10,104 \$14,868 \$101,076 \$33,444 \$0 \$12,216 \$49,008 \$21,480 \$15,216 \$0 \$29,472 \$0 \$59,400 \$10,704 \$0 \$54,180 \$12,624 \$12,948 \$20,316 \$43,980 \$12,132 \$11,856 \$5,580 \$10,212 \$12,936 \$23,256 \$12,588 \$38,220 \$21,324 \$3 \$25,860 \$25,356	\$14,760 \$28,428 \$224,388 \$11,268 \$15,120 \$113,904 \$37,200 \$0 \$13,752 \$57,408 \$25,308 \$13,716 \$15,552 \$0 \$30,168 \$0 \$71,232 \$12,960 \$0 \$56,100 \$14,856 \$22,092 \$49,368 \$13,704 \$13,236 \$22,092 \$49,368 \$31,704 \$14,856 \$22,092 \$49,368 \$31,704 \$13,236 \$42,322 \$10,260 \$14,856 \$22,092 \$49,368 \$31,704 \$13,236 \$32,328 \$10,260 \$14,856 \$22,092 \$49,368 \$31,704 \$13,236 \$32,3988 \$37,512 \$29,400 \$29,400	\$3,690 \$7,107 \$56,097 \$2,817 \$3,780 \$28,476 \$9,300 \$3,438 \$14,352 \$6,327 \$3,429 \$3,888 \$0 \$7,542 \$0 \$17,808 \$3,240 \$0 \$14,025 \$3,660 \$3,714 \$5,523 \$12,342 \$3,426 \$3,3714 \$5,523 \$12,342 \$3,426 \$3,3714 \$5,523 \$12,342 \$3,426 \$3,3714 \$5,523 \$12,342 \$3,426 \$3,714 \$5,523 \$12,342 \$3,426 \$3,714 \$5,523 \$12,342 \$3,426 \$3,714 \$5,523 \$12,342 \$3,426 \$3,309 \$2,058 \$2,565 \$3,714 \$7,155 \$3,624 \$10,806 \$5,997 \$0 \$7,350 \$7,350	\$3,690 \$7,107 \$56,097 \$2,817 \$3,780 \$28,476 \$9,300 \$0 \$3,438 \$14,352 \$6,327 \$3,429 \$3,888 \$0 \$7,542 \$0 \$17,808 \$3,240 \$3,240 \$3,660 \$3,714 \$5,523 \$12,342 \$3,426 \$3,3714 \$5,523 \$12,342 \$3,426 \$3,3714 \$5,523 \$12,342 \$3,426 \$3,714 \$5,523 \$12,342 \$3,426 \$3,714 \$5,523 \$12,342 \$3,426 \$3,714 \$5,523 \$12,342 \$3,426 \$3,714 \$5,523 \$12,342 \$3,426 \$3,714 \$5,523 \$12,342 \$3,426 \$3,714 \$5,523 \$12,342 \$3,426 \$3,714 \$5,523 \$12,342 \$3,426 \$3,714 \$5,523 \$12,342 \$3,426 \$3,3714 \$5,523 \$12,342 \$3,426 \$3,3714 \$7,155 \$3,624 \$10,806 \$5,997 \$7,350 \$7,350	\$3,690 \$7,107 \$56,097 \$2,817 \$3,780 \$28,476 \$9,300 \$0 \$3,438 \$14,352 \$6,327 \$3,429 \$3,888 \$0 \$7,542 \$0 \$17,808 \$3,240 \$0 \$14,025 \$3,660 \$3,714 \$5,523 \$12,342 \$3,426 \$3,714 \$5,523 \$12,342 \$3,456 \$3,714 \$5,523 \$12,342 \$3,456 \$3,714 \$5,523 \$12,342 \$3,456 \$3,714 \$5,523 \$12,342 \$3,456 \$3,714 \$7,155 \$3,660 \$3,714 \$7,155 \$3,664 \$7,7350 \$7,350	\$3,690 \$7,107 \$56,097 \$2,817 \$3,780 \$28,476 \$9,300 \$3,438 \$14,352 \$6,327 \$3,429 \$3,888 \$0 \$7,542 \$0 \$17,808 \$3,240 \$3,660 \$3,714 \$5,523 \$12,342 \$3,426 \$3,309 \$2,058 \$2,565 \$3,714 \$7,155 \$3,624 \$10,806 \$5,997 \$18,756
351101 351105 351106 351108 351110 3511112 351113 351114 351115 351118 351119 351126 351127 351129 351129 351130 351132 351134 351134 351136 351137 351139 351141 351146 351147 351149 351150 351152 351153 351150 351152 351153	ATKINS TEL CO, INC AYRSHIRE FARMERS MUT ALPINE COMM.  BALDWIN-NASHVILLE BARNES CITY COOP BERNARD TEL CO INC BREDA TEL COOP BROOKLYN MUTUAL TEL THE BURT TEL CO BUTLER-BREMER MUTUAL CASCADE TEL CO CASEY MUTUAL TEL CO CENTER JUNCTION TEL CENTRAL SCOTT TEL CO CENTURYTEL-CHESTER FROMTIER OF IOWA THE CITIZENS MUTUAL CLARENCE TEL CO COON CREEK TEL CO COON VALLEY COOP TEL COOPERATIVE TEL CO CONN BELT TEL CO COMN BELT TEL CO DUMMERTAND TEL CO DUMMERT CO DUNKERTON TEL CO DUNKERTON TEL CO DUNKERTON TEL CO EAST BUCHANAN COOP ELLSWORTH COOP EAST BUCHANAN COOP ELLSWORTH COOP TEL CO FARMERS & BUSINESSME FARMERS COOP TEL CO FARMERS & MERCHANTS	\$4,435 \$17,864 \$20,784 \$24,023 \$46,506 \$55,803 \$0 \$14,749 \$10,724 \$6,384 \$13,959 \$23,693 \$0 \$42,189 \$0 \$16,839 \$3,204 \$0 \$96,466 \$3,489 \$4,238 \$41,512 \$77,192 \$3,348 \$16,675 \$2,166 \$22,003 \$4,855 \$3,483 \$30,777 \$39,880 \$0 \$15,135 \$6,990 \$3,243	\$12,792 \$19,860 \$210,864 \$10,104 \$14,868 \$101,076 \$33,444 \$0 \$12,216 \$49,008 \$21,480 \$12,246 \$0 \$29,472 \$0 \$59,400 \$10,704 \$0 \$54,180 \$12,624 \$12,948 \$20,316 \$43,980 \$12,132 \$11,856 \$5,580 \$10,212 \$12,936 \$23,256 \$12,588 \$38,220 \$21,324 \$0 \$25,366 \$11,376	\$14,760 \$28,428 \$224,388 \$11,268 \$15,120 \$113,904 \$37,200 \$0 \$13,752 \$57,408 \$25,308 \$13,752 \$0 \$30,168 \$0 \$71,232 \$12,960 \$0 \$56,100 \$14,640 \$14,856 \$22,092 \$49,368 \$13,704 \$13,236 \$8,232 \$10,260 \$14,856 \$28,620 \$14,496 \$44,224 \$23,988 \$37,512 \$29,400 \$13,596	\$3,690 \$7,107 \$56,097 \$2,817 \$3,780 \$28,476 \$9,300 \$3,438 \$14,352 \$6,327 \$3,429 \$3,888 \$0 \$7,542 \$0 \$17,808 \$3,240 \$0 \$14,025 \$3,660 \$3,614 \$5,523 \$12,342 \$3,426 \$3,309 \$2,058 \$2,565 \$3,714 \$7,155 \$3,624 \$10,806 \$5,997 \$0 \$7,350 \$7,350 \$7,350 \$7,350	\$3,690 \$7,107 \$56,097 \$2,817 \$3,780 \$28,476 \$9,300 \$3,438 \$14,352 \$6,327 \$3,429 \$3,888 \$0 \$7,542 \$0 \$17,808 \$3,240 \$0 \$14,025 \$3,660 \$3,3714 \$5,523 \$12,342 \$3,426 \$3,309 \$2,058 \$2,565 \$3,714 \$7,155 \$3,624 \$10,806 \$5,997 \$0 \$7,350 \$7,350 \$7,350 \$3,399	\$3,690 \$7,107 \$56,097 \$2,817 \$3,780 \$28,476 \$9,300 \$0 \$3,438 \$14,352 \$6,327 \$3,429 \$3,888 \$0 \$7,542 \$0 \$17,808 \$3,240 \$0 \$14,025 \$3,660 \$3,714 \$5,523 \$12,342 \$3,426 \$3,309 \$2,058 \$2,565 \$3,714 \$7,155 \$3,624 \$10,806 \$5,997 \$18,756 \$7,350 \$7,350 \$7,350 \$3,399	\$3,690 \$7,107 \$56,097 \$2,817 \$3,780 \$28,476 \$9,300 \$3,438 \$14,352 \$6,327 \$3,429 \$3,888 \$0 \$7,542 \$0 \$17,808 \$3,240 \$0 \$14,025 \$3,660 \$3,714 \$5,523 \$12,342 \$3,426 \$3,309 \$2,058 \$2,565 \$3,714 \$7,155 \$3,624 \$10,806 \$5,997 \$18,756 \$7,350 \$7,350 \$7,350 \$7,350 \$7,350 \$7,350 \$3,399
351101 351105 351106 351107 351108 351110 351112 351113 351114 351115 351118 351119 351127 351126 351127 351129 351130 351132 351133 351134 351136 351137 351139 351141 351146 351152 351153 351153 351153 351153 351150 351152 351153 351156 351160 351162 351163	ATKINS TEL CO, INC AYRSHIRE FARMERS MUT ALPINE COMM. BALDWIN-NASHVILLE BARNES CITY COOP BERNARD TEL CO INC BREDA TEL COOP BROOKLYN MUTUAL TEL THE BURT TEL CO BUTLER-BREMER MUTUAL CASCADE TEL CO CASEY MUTUAL TEL CO CENTER JUNCTION TEL CENTRAL SCOTT TEL CO CENTURYTEL-CHESTER FRONTIER OF IOWA THE CITIZENS MUTUAL CLARENCE TEL CO CLEAR LAKE INDEPEND C-M-L TEL COOP ASSN COLO TEL CO COON CREEK TEL CO COON VALLEY COOP TEL COOPERATIVE TEL CO DUMBERLAND TEL CO DIXON TEL CO DUMONT TEL CO DUMONT TEL CO DUMONT TEL CO DUNKERTON TEL COOP EAST BUCHANAN COOP ELLSWORTH COOP SSN MINBURN TEL CO FARMERS & BUSINESSME FARMERS COOP TEL CO FARMERS & MERCHANTS FARMERS MUTUAL COOP	\$4,435 \$17,864 \$20,784 \$24,023 \$46,506 \$55,803 \$14,749 \$10,724 \$6,384 \$13,959 \$23,693 \$0 \$42,189 \$0 \$16,833 \$3,204 \$0 \$96,466 \$3,489 \$4,238 \$41,512 \$77,192 \$3,348 \$16,675 \$2,166 \$22,003 \$4,855 \$3,480 \$3,483 \$3,483 \$15,695	\$12,792 \$19,860 \$210,864 \$10,104 \$14,868 \$101,076 \$33,444 \$0 \$12,216 \$49,008 \$21,480 \$12,240 \$15,216 \$0 \$29,472 \$0 \$59,400 \$10,704 \$0 \$54,180 \$12,624 \$12,948 \$20,316 \$43,980 \$12,132 \$11,856 \$5,580 \$10,212 \$12,936 \$23,256 \$11,586 \$12,588 \$38,220 \$21,324 \$0 \$25,860 \$25,356 \$11,376 \$69,120	\$14,760 \$28,428 \$224,388 \$11,268 \$11,268 \$15,120 \$113,904 \$37,200 \$0 \$13,762 \$57,408 \$25,308 \$13,776 \$15,552 \$0 \$30,168 \$0 \$71,232 \$12,960 \$0 \$56,100 \$14,640 \$14,856 \$22,092 \$49,368 \$13,704 \$13,536 \$8,232 \$10,260 \$14,856 \$28,620 \$14,456 \$28,620 \$14,456 \$228,928 \$49,368 \$13,704 \$13,536 \$8,232 \$10,260 \$14,856 \$22,092 \$49,368 \$13,704 \$13,536 \$8,232 \$10,260 \$14,856 \$228,620 \$14,856 \$228,620 \$14,856 \$228,620 \$14,856 \$228,620 \$14,856 \$228,620 \$14,856 \$228,9400 \$13,596 \$43,224	\$3,690 \$7,107 \$56,097 \$2,817 \$3,780 \$28,476 \$9,300 \$0 \$3,438 \$14,352 \$6,327 \$3,429 \$3,888 \$0 \$77,542 \$0 \$17,808 \$3,240 \$3,369 \$14,025 \$3,660 \$3,714 \$5,523 \$12,342 \$3,426 \$3,309 \$2,058 \$2,565 \$3,714 \$7,155 \$3,624 \$10,806 \$5,997 \$0 \$7,350 \$7,350 \$7,350 \$7,350 \$7,350 \$7,350 \$7,350 \$7,350 \$7,350 \$7,350 \$17,991	\$3,690 \$7,107 \$56,097 \$2,817 \$3,780 \$28,476 \$9,300 \$0 \$3,438 \$14,352 \$6,327 \$3,429 \$3,888 \$0 \$7,542 \$0 \$17,808 \$3,240 \$3,369 \$3,714 \$5,523 \$12,342 \$3,426 \$3,309 \$2,058 \$2,565 \$3,714 \$7,155 \$3,624 \$1,006 \$7,350	\$3,690 \$7,107 \$56,097 \$2,817 \$3,780 \$28,476 \$9,300 \$0 \$3,438 \$14,352 \$6,327 \$3,429 \$3,888 \$0 \$7,542 \$0 \$17,808 \$3,240 \$3,3600 \$3,714 \$5,523 \$12,342 \$3,426 \$3,309 \$2,058 \$2,565 \$3,714 \$7,155 \$3,624 \$1,005 \$1,105 \$2,058 \$2,565 \$3,714 \$7,155 \$3,624 \$1,005 \$	\$3,690 \$7,107 \$56,097 \$2,817 \$3,780 \$28,476 \$9,300 \$3,438 \$14,352 \$6,327 \$3,429 \$3,888 \$0 \$7,542 \$0 \$17,808 \$3,240 \$0 \$14,025 \$3,660 \$3,714 \$5,523 \$12,342 \$3,426 \$3,309 \$2,058 \$2,565 \$3,714 \$7,155 \$3,624 \$10,806 \$7,350

Table 3.12 High Cost Loop Payment Projections By Study Area

351174 351175	Study Area Name	1998 Total	1999 Total	2000 Total	2000	2000	2000	2000
351174 351175	,			IUlai	1st Quarter	2nd Quarter	3rd Quarter	4th Quarter
351174 351175								
351175	FARMERS MUTUAL COOP	\$10,434	\$51,528	\$58,920	\$14,730	\$14,730	\$14,730	\$14,730
	FARMERS MUTUAL TEL FARMERS TEL CO - BAT	\$54,365 \$15,921	\$33,540 \$11,940	\$36,708 \$13,272	\$9,177 \$3,318	\$9,177 \$3,318	\$9,177 \$3,318	\$9,177 \$3,318
	FARMERS TEL CO-ESSEX	\$3,363	\$11,940 \$12,576	\$13,272	\$3,516 \$3,537	\$3,516 \$3,537	\$3,537	\$3,510 \$3,537
	FARMERS TEL CO-RICE	\$60,251	\$48,012	\$53,016	\$13,254	\$13,254	\$13,254	\$13,254
351179	FENTON CO-OP TEL CO	\$19,668	\$10,896	\$12,204	\$3,051	\$3,051	\$3,051	\$3,051
351186	GTE NORTH INC IA	\$1,556,978	\$0	\$0	\$0	\$0	\$0	\$0
351187	MID-IOWA TEL CO	\$13,357	\$25,968	\$29,640	\$7,410	\$7,410	\$7,410	\$7,410
	GOLDFIELD TEL CO	\$5,080	\$12,984	\$14,820	\$3,705	\$3,705	\$3,705	\$3,705
	RIVER VALLEY COOP	\$21,767	\$25,416	\$28,572	\$7,143	\$7,143	\$7,143	\$7,143
	GRAND MOUND COOP TEL	\$6,578	\$12,984	\$14,748	\$3,687	\$3,687	\$3,687	\$3,687
	GRISWOLD CO-OP TEL HAWKEYE TEL CO	\$40,987 \$11,338	\$51,108 \$12,552	\$57,564 \$14,064	\$14,391 \$3,516	\$14,391 \$3,516	\$14,391 \$3,516	\$14,391 \$3,516
	HOSPERS TEL EXCH INC	\$3,441	\$12,332	\$14,604	\$3,651	\$3,651	\$3,651	\$3,651
	HUBBARD COOP ASSN	\$3,174	\$11,292	\$13,164	\$3,291	\$3,291	\$3,291	\$3,291
	HUXLEY COOP TEL CO	\$6,084	\$20,820	\$24,348	\$6,087	\$6,087	\$6,087	\$6,087
	IAMO TEL CO - IA	\$48,052	\$26,952	\$27,336	\$6,834	\$6,834	\$6,834	\$6,834
	CONTEL IA DBA GTE IA	\$0	\$0	\$0	\$0	\$0	\$0	\$0
	INTERSTATE 35 TEL CO	\$56,493	\$33,672	\$37,836	\$9,459	\$9,459	\$9,459	\$9,459
351212	JEFFERSON TEL CO -IA	\$0	\$0	\$0	\$0	\$0	\$0	\$0
351213	JORDAN SOLDIER VLY	\$20,124	\$10,536	\$11,508	\$2,877	\$2,877	\$2,877	\$2,877
	KALONA COOP TEL CO	\$0 \$60,003	\$0 \$31,668	\$0 \$35,244	\$0 \$8.811	\$0 \$8.811	\$0 \$8.811	\$0 \$9.911
	KEYSTONE FRMS COOP LA PORTE CITY TEL CO	\$60,003 \$4,668	\$31,668 \$14,148	\$35,244 \$20,148	\$8,811 \$5,037	\$8,811 \$5,037	\$8,811 \$5,037	\$8,811 \$5,037
	LA MOTTE TEL CO	\$3,561	\$14,146 \$12,804	\$20,146 \$14,820	\$3,705	\$3,705	\$3,705	\$3,705
	LAUREL TEL CO, INC	\$21,099	\$9,996	\$11,352	\$2,838	\$2,838	\$2,838	\$2,838
	LEHIGH VALLEY COOP	\$49,135	\$49,932	\$56,388	\$14,097	\$14,097	\$14,097	\$14,097
	IOWA (CONT.)							
351228	LONE ROCK CO-OP TEL	\$21,521	\$9,480	\$10,704	\$2,676	\$2,676	\$2,676	\$2,676
	LOST NATION-ELWOOD	\$7,659	\$28,032	\$106,428	\$21,699	\$21,699	\$31,515	\$31,515
	NORTHEAST IOWA TEL	\$14,071	\$38,844	\$44,568	\$11,142	\$11,142	\$11,142	\$11,142
	LYNNVILLE TEL. CO.	\$21,072	\$9,984	\$11,268	\$2,817	\$2,817	\$2,817	\$2,817
	MANILLA TEL CO MARNE & ELK HORN TEL	\$5,883 \$76,288	\$12,984 \$43,788	\$14,784 \$48,540	\$3,696 \$12,135	\$3,696 \$12,135	\$3,696 \$12,135	\$3,696 \$12,135
	MARTELLE COOP ASSN	\$21,225	\$9,684	\$10,848	\$2,712	\$2,712	\$2,712	\$2,712
	MASSENA TEL CO	\$40,355	\$21,000	\$23,136	\$5,784	\$5,784	\$5,784	\$5,784
	MECHANICSVILLE TEL	\$3,102	\$10,728	\$13,116	\$3,279	\$3,279	\$3,279	\$3,279
	MILES COOP TEL ASSN	\$3,453	\$12,444	\$14,508	\$3,627	\$3,627	\$3,627	\$3,627
351243	MILLER TEL CO - IA	\$21,511	\$14,748	\$14,892	\$3,723	\$3,723	\$3,723	\$3,723
351245	MINBURN TEL CO	\$14,158	\$12,228	\$13,692	\$3,423	\$3,423	\$3,423	\$3,423
	MINERVA VALLEY TEL	\$36,062	\$22,788	\$25,764	\$6,441	\$6,441	\$6,441	\$6,441
	MODERN COOP TEL CO	\$94,747	\$50,604	\$51,504	\$12,876	\$12,876	\$12,876	\$12,876
	MONTEZUMA MUTUAL TEL	\$21,549	\$9,660	\$0	\$0	\$0	\$0	\$0
	MUTUAL TEL CO MEDIAPOLIS TEL CO	\$3,762 \$10,461	\$12,792 \$27,716	\$14,820	\$3,705	\$3,705	\$3,705	\$3,705 \$10,971
	MUTUAL TEL CO	\$10,461	\$37,716 \$0	\$43,884 \$0	\$10,971 \$0	\$10,971 \$0	\$10,971 \$0	\$10,971
	NORTH ENGLISH COOP	\$3,123	\$11,040	\$13,392	\$3,348	\$3,348	\$3,348	\$3,348
	NORTHERN IOWA TEL CO	\$127,370	\$79,164	\$87,612	\$21,903	\$21,903	\$21,903	\$21,903
	NORTHWEST IOWA TEL	\$0	\$0	\$0	\$0	\$0	\$0	\$0
351261	NORTHWEST TEL COOP	\$85,338	\$40,764	\$43,752	\$10,938	\$10,938	\$10,938	\$10,938
351262	NORWAY RURAL TEL CO	\$3,923	\$12,864	\$14,808	\$3,702	\$3,702	\$3,702	\$3,702
	OGDEN TEL CO - IA	\$0	\$0	\$0	\$0	\$0	\$0	\$0
	OLIN TEL CO, INC	\$33,569	\$23,268	\$26,052	\$6,513	\$6,513	\$6,513	\$6,513
	ONSLOW COOP TEL ASSN	\$23,162	\$11,304	\$12,864	\$3,216	\$3,216	\$3,216	\$3,216
	ORAN MUTUAL TEL CO	\$22,755 \$14,227	\$10,704 \$12,372	\$11,112 \$12,716	\$2,778 \$3,430	\$2,778	\$2,778	\$2,778
	PALO COOP TEL ASSN PALMER MUTUAL TEL CO	\$14,227 \$20,816	\$12,372 \$9,900	\$13,716 \$10,872	\$3,429 \$2,718	\$3,429 \$2,718	\$3,429 \$2,718	\$3,429 \$2,718
	PANORA COOP TEL ASSN	\$20,810	\$9,900	\$10,872	\$0	\$0	\$0	\$2,710
	PEOPLES TEL CO - IA	\$3,057	\$10,200	\$12,612	\$3,153	\$3,153	\$3,153	\$3,153
	CENTURYTEL-POSTVILLE	\$0	\$0	\$0	\$0	\$0	\$0	\$0
	PRAIRIEBURG TEL CO	\$24,041	\$13,260	\$13,848	\$3,462	\$3,462	\$3,462	\$3,462
	PRESTON TEL CO	\$12,537	\$25,980	\$29,604	\$7,401	\$7,401	\$7,401	\$7,401
	RADCLIFFE TEL CO	\$8,430	\$12,768	\$14,412	\$3,603	\$3,603	\$3,603	\$3,603
	READLYN TEL CO	\$3,336	\$11,880	\$13,956	\$3,489	\$3,489	\$3,489	\$3,489
	RINGSTED TEL CO	\$15,981	\$12,036	\$13,500 \$45,240	\$3,375	\$3,375	\$3,375	\$3,375
	ROCKWELL COOP ASSN ROYAL TEL CO	\$81,744 \$12,868	\$40,920 \$12,456	\$45,240 \$13,920	\$11,310 \$3,480	\$11,310 \$3,480	\$11,310 \$3,480	\$11,310 \$3,480
	RUTHVEN TEL EXCHANGE	\$3,210	\$12,456 \$10,476	\$13,920 \$12,492	\$3,480 \$3,123	\$3,480 \$3,123	\$3,480 \$3,123	\$3,480 \$3,123
	SAC COUNTY MUTUAL	\$15,475	\$25,764	\$29,304	\$7,326	\$7,326	\$7,326	\$7,326
	SCHALLER TEL CO	\$61,989	\$48,252	\$54,132	\$13,533	\$13,533	\$13,533	\$13,533
351292	SEARSBORO TEL CO	\$47,658	\$29,904	\$30,336	\$7,584	\$7,584	\$7,584	\$7,584
	SHARON TEL CO	\$13,953	\$25,968	\$29,496	\$7,374	\$7,374	\$7,374	\$7,374
	SCRANTON TEL CO	\$9,258	\$12,852	\$14,484	\$3,621	\$3,621	\$3,621	\$3,621
	SHELL ROCK TEL CO	\$1,935	\$5,352	\$8,028	\$2,007	\$2,007	\$2,007	\$2,007
	HEART OF IOWA COOP	\$148,556	\$69,972	\$79,536	\$19,884	\$19,884	\$19,884	\$19,884
	SOUTH SLOPE COOP TEL	\$0	\$0	\$0 \$27,430	\$0 \$0.357	\$0 \$0.357	\$0 \$0.357	\$0 00.25
	SOUTHWEST TEL EXCH	\$69,978 \$426	\$36,480	\$37,428 \$2,412	\$9,357	\$9,357 \$603	\$9,357 \$603	\$9,357 \$603
	SPRINGVILLE COOP TEL COOP TEL EXCHANGE	\$426 \$40,067	\$0 \$21,216	\$2,412 \$23,112	\$603 \$5,778	\$603 \$5,778	\$603 \$5,778	\$603 \$5,778
	SWISHER TEL CO	\$3,339	\$21,216 \$11,436	\$12,948	\$3,776 \$3,237	\$3,237	\$3,776 \$3,237	\$3,237
351304	,	ψυ,υυυ	Ψ11,700	\$14,400	\$3,600	\$3,600	\$3,600	\$3,600

Table 3.12 High Cost Loop Payment Projections By Study Area

Study Area		1998	1999	2000	2000	2000	2000	2000
ID Code	Study Area Name	Total	Total	Total	1st Quarter	2nd Quarter	3rd Quarter	4th Quarter
351306	SULLY TEL ASSOC	\$19,699	\$25,488	\$28,848	\$7,212	\$7,212	\$7,212	\$7,212
351307	SUPERIOR TEL COOP	\$24,135	\$14,352	\$14,784	\$3,696	\$3,696	\$3,696	\$3,696
351308	TEMPLETON TEL CO	\$18,630	\$11,004	\$12,180	\$3,045	\$3,045	\$3,045	\$3,045
351309	TERRIL TEL CO	\$11,613	\$12,588	\$14,028	\$3,507	\$3,507	\$3,507	\$3,507
351310	TITONKA TEL CO	\$6,644	\$12,996	\$14,808	\$3,702	\$3,702	\$3,702	\$3,702
351316	UNITED FARMERS TEL	\$17,971	\$432	\$0	\$0	\$0	\$0	\$0
351319	VAN BUREN TEL CO	\$88,412	\$73,356	\$82,440	\$20,610	\$20,610	\$20,610	\$20,610
351320	VAN HORNE COOP TEL	\$4,238	\$12,960	\$14,640	\$3,660	\$3,660	\$3,660	\$3,660
351322	VENTURA TEL CO, INC	\$8,211	\$12,864	\$14,736	\$3,684	\$3,684	\$3,684	\$3,684
351324	VILLISCA FARMERS TEL	\$11,229	\$25,980	\$29,688	\$7,422	\$7,422	\$7,422	\$7,422
351326	WALNUT TEL CO, INC	\$3,297	\$11,400	\$13,560	\$3,390	\$3,390	\$3,390	\$3,390
351327	WEBB-DICKENS TEL	\$4,271	\$0	\$0	\$0	\$0	\$0	\$0
	WEBSTER-CALHOUN COOP	\$334,962	\$160,908	\$176,676	\$44,169	\$44,169	\$44,169	\$44,169
351328	WELLMAN COOP TEL				\$44,169	. ,	\$44,169	
		\$0	\$0 \$05.704	\$0		\$0 \$40.500	-	\$0
351331	WEST LIBERTY TEL CO	\$19,041	\$65,784	\$78,144	\$19,536	\$19,536	\$19,536	\$19,536
	WEST LIBERTY TEL CO	\$0	\$0	\$0	\$0	\$0	\$0	\$0
351334	WESTERN IOWA ASSN	\$127,552	\$95,988	\$108,000	\$27,000	\$27,000	\$27,000	\$27,000
351335	WESTSIDE INDEPENDENT	\$19,465	\$10,596	\$11,508	\$2,877	\$2,877	\$2,877	\$2,877
	IOWA (CONT.)							
351336	WILTON TEL CO	\$0	\$0	\$0	\$0	\$0	\$0	\$0
351337	WINNEBAGO COOP ASSN	\$250,094	\$190,524	\$215,460	\$53,865	\$53,865	\$53,865	\$53,865
351342	WOOLSTOCK MUTUAL	\$22,551	\$10,836	\$11,124	\$2,781	\$2,781	\$2,781	\$2,781
351343	WYOMING MUTUAL TEL	\$3,441	\$12,492	\$14,808	\$3,702	\$3,702	\$3,702	\$3,702
351344	PRAIRIE TEL CO	\$55,803	\$33,480	\$35,196	\$8,799	\$8,799	\$8,799	\$8,799
351346	ACE TEL ASSN-IA	\$83,357	\$141,096	\$233,748	\$58,437	\$58,437	\$58,437	\$58,437
351405	HILLS TEL CO, INC-IA	\$154,200	\$65,328	\$76,608	\$19,152	\$19,152	\$19,152	\$19,152
351424	MABEL COOP TEL-IA	\$63,445	\$29,604	\$32,748	\$8,187	\$8,187	\$8,187	\$8,187
351790	CONTEL KS DBA GTE IA	\$0	\$0	\$0	\$0	\$0	\$0	\$0
351888	GRAND RIVER MUT-IA	\$0	\$0	\$0	\$0	\$0	\$0	\$0
355141	U S WEST, INC IA	\$0 \$0	\$0 \$0	\$0 \$0	\$0 \$0	\$0 \$0	\$0 \$0	\$0 \$0
333141	O O WEOT, INO IA	ΨΟ	ΨΟ	ΨΟ	ΨΟ	ΨΟ	ΨΟ	ΨΟ
TOTAL	KANSAS	\$36,263,126	\$39,362,535	\$38,856,396	\$9,419,331	\$9,720,075	\$9,858,495	\$9,858,495
411317	UNITED OF EASTERN KS	\$10,759,195			\$2,214,351		\$2,193,942	\$2,193,942
			\$10,452,132	\$8,960,751		\$2,358,516		
411746	BLUE VALLEY TEL CO	\$465,544	\$795,342	\$1,458,342	\$357,669	\$358,791	\$370,941	\$370,941
411756	COLUMBUS TELEPHONE	\$0	\$0	\$0	\$0	\$0	\$0	\$0
411758	COUNCIL GROVE TEL CO	\$0	\$0	\$0	\$0	\$0	\$0	\$0
411761	CUNNINGHAM TEL CO	\$283,759	\$560,052	\$693,000	\$173,250	\$173,250	\$173,250	\$173,250
411764	ELKHART TEL CO INC	\$73,737	\$67,164	\$54,732	\$13,683	\$13,683	\$13,683	\$13,683
411777	GOLDEN BELT TEL ASSN	\$234,892	\$219,696	\$154,542	\$32,424	\$33,420	\$44,349	\$44,349
411778	GORHAM TEL CO	\$48,112	\$29,604	\$30,276	\$7,569	\$7,569	\$7,569	\$7,569
411780	HAVILAND TEL CO	\$242,199	\$126,804	\$140,448	\$35,112	\$35,112	\$35,112	\$35,112
411781	H & B COMMUNICATIONS	\$163,125	\$170,844	\$126,768	\$31,692	\$31,692	\$31,692	\$31,692
411782	HOME TEL CO	\$277,388	\$403,128	\$327,912	\$81,978	\$81,978	\$81,978	\$81,978
411785	J. B. N. TEL CO INC	\$1,215,169	\$1,184,184	\$1,184,184	\$296,046	\$296,046	\$296,046	\$296,046
411788	KANOKLA TEL ASSN-KS	\$310,857	\$762,126	\$1,402,815	\$323,685	\$343,218	\$367,956	\$367,956
411791	LA HARPE TEL CO INC	\$16,897	\$11,520	\$12,648	\$3,162	\$3,162	\$3,162	\$3,162
	MADISON TEL CO INC	\$207,395	\$209.892	\$201,324	\$50,331	\$50,331	\$50.331	\$50,331
411807	MOKAN DIAL INC-KS	\$619,979	\$856,536	\$962,472	\$240,618	\$240,618	\$240,618	\$240,618
411808	MOUNDRIDGE TEL CO	\$469,204	\$601,620	\$561,252	\$140,313	\$140,313	\$140,313	\$140,313
411809	MUTUAL TEL CO	\$35,096		\$35,496				\$10,812
			\$19,572	. ,	\$6,678	\$7,194	\$10,812	
	PEOPLES MUTUAL TEL	\$449,576	\$512,622	\$605,415	\$137,082	\$156,111	\$156,111	\$156,111
	PIONEER TEL ASSN INC	\$2,152,101	\$2,450,424	\$2,153,892	\$538,473	\$538,473	\$538,473	\$538,473
	CRAW-KAN TEL COOP	\$0	\$208,608	\$464,925	\$101,298	\$121,209	\$121,209	\$121,209
411820	RAINBOW TEL COOP	\$187,277	\$94,668	\$98,256	\$24,564	\$24,564	\$24,564	\$24,564
411826	RURAL TEL SERVICE CO	\$2,998,708	\$3,035,232	\$3,984,372	\$978,639	\$978,639	\$1,013,547	\$1,013,547
411827	S & T TEL COOP ASSN	\$1,582,645	\$1,630,233	\$2,041,848	\$501,159	\$499,185	\$520,752	\$520,752
	S & A TEL CO INC	\$578,349	\$598,188	\$600,324	\$150,081	\$150,081	\$150,081	\$150,081
411831	S. CENTRAL TEL - KS	\$1,119,124	\$1,337,892	\$1,037,676	\$259,419	\$259,419	\$259,419	\$259,419
411833	SOUTHERN KANSAS TEL	\$1,001,256	\$1,406,787	\$1,567,419	\$367,998	\$399,807	\$399,807	\$399,807
411835	SUNFLOWER TEL CO	\$1,219,066	\$1,286,388	\$1,286,388	\$321,597	\$321,597	\$321,597	\$321,597
411839	TRI-COUNTY TEL ASSN	\$294,017	\$138,156	\$141,516	\$35,379	\$35,379	\$35,379	\$35,379
411840	TWIN VALLEY TEL INC	\$233,580	\$171,732	\$173,736	\$43,434	\$43,434	\$43,434	\$43,434
411841	UNITED TEL ASSN	\$861,967	\$1,002,864	\$1,393,851	\$342,507	\$350,448	\$350,448	\$350,448
411842	UTC OF KANSAS	\$6,990,763	\$7,867,404	\$5,859,114	\$1,324,365	\$1,382,061	\$1,576,344	\$1,576,344
411845	WAMEGO TEL CO INC	\$0	\$0	\$0	\$0	\$0	\$0	\$0
	WHEAT STATE TEL, INC	\$299,746	\$413,301	\$335,334	\$83,433	\$83,433	\$84,234	\$84,234
411849	WILSON TEL CO INC	\$399,349	\$316,620	\$401,112	\$100,278	\$100,278	\$100,278	\$100,278
411852	ZENDA TEL COMPANY	\$49,031	\$38,460	\$45,840	\$100,278	\$100,278	\$100,278	\$100,276
411957	UTC-MO DBA UTC-SE KS	\$49,031 \$0	\$36,460 \$0	\$45,640 \$0	\$11, <del>4</del> 60 \$0	\$11,460 \$0	\$11,460 \$0	\$11,460
412030	TOTAH TELEPHONE CO	\$424,024	\$382,740	\$358,416	\$89,604	\$89,604	\$89,604	\$89,604
415214	SOUTHWESTERN BELL-KS	\$424,024 \$0	\$362,740 \$0	\$356,416 \$0	\$69,604 \$0	\$69,604 \$0	\$69,604 \$0	\$09,004
410214	OCCITIVALOTEKIN DELL-NO	ΦΟ	ΦΟ	ΦΟ	ΦU	ΦΟ	ΦΟ	Φ0
TOTAL	KENTHOKY	¢11 1 10 11	¢0.404.400	¢0.705.440	¢0 400 700	¢0 570 740	¢0 400 047	¢0 400 047
TOTAL	KENTUCKY	\$14,146,447	\$9,484,428	\$9,725,148	\$2,186,796	\$2,573,718	\$2,482,317	\$2,482,317
	BALLARD RURAL COOP	\$20,280	\$69,012	\$82,200	\$20,550	\$20,550	\$20,550	\$20,550
	BRANDENBURG TEL CO	\$0	\$0	\$0	\$0	\$0	\$0	\$0
	DUO COUNTY TEL COOP	\$0	\$0	\$1,210,293	\$0	\$403,431	\$403,431	\$403,431
260402	ALLTEL KENTUCKY	\$55,749	\$0	\$0	\$0	\$0	\$0	\$0
	FOOTHILLS RURAL COOP	\$0	\$0	\$0	\$0	\$0	\$0	\$0
	GTE SOUTH INC KY	\$1,077,250	\$545,748	\$769,140	\$226,704	\$241,992	\$150,222	\$150,222
260408	GEARHEART-COALFIELDS	\$0	\$0	\$0	\$0	\$0	\$0	\$0
260410	CONTEL KY DBA GTE KY	\$9,414,429	\$6,807,864	\$5,735,916	\$1,433,979	\$1,433,979	\$1,433,979	\$1,433,979
		-	·-				-	

Table 3.12 High Cost Loop Payment Projections By Study Area

Study Area ID Code	Study Area Name	1998 Total	1999 Total	2000 Total	2000 1st Quarter	2000 2nd Quarter	2000 3rd Quarter	2000 4th Quarter
ID COUC	Olddy Area Name	Total	Total	Total	13t Quarter	Zila Quarter	ord Quarter	-til Qualter
260411	LESLIE COUNTY TEL CO	\$1,188,549	\$1,298,664	\$1,401,684	\$350,421	\$350,421	\$350,421	\$350,421
260412	LEWISPORT TEL CO	\$0	\$0	\$0	\$0	\$0	\$0	\$0
260413 260414	LOGAN TEL. COOP. INC MOUNTAIN RURAL COOP	\$11,610 \$0	\$28,308 \$0	\$45,012 \$0	\$11,253 \$0	\$11,253 \$0	\$11,253 \$0	\$11,253 \$0
260414	PEOPLES RURAL COOP	\$0 \$0	\$0 \$0	\$0 \$0	\$0 \$0	\$0 \$0	\$0 \$0	\$0
260417	SALEM TEL CO	\$0	\$0	\$0	\$0	\$0	\$0	\$0
260418	SOUTH CENTRAL RURAL	\$0	\$0	\$0	\$0	\$0	\$0	\$0
260419	THACKER/GRIGSBY TEL	\$4,596	\$0	\$18,732	\$4,683	\$4,683	\$4,683	\$4,683
260421	WEST KENTUCKY RURAL KENTUCKY (CONT.)	\$55,695	\$190,152	\$233,208	\$58,302	\$58,302	\$58,302	\$58,302
265061	CINCINNATI BELL-KY	\$0	\$0	\$2,139	\$2,139	\$0	\$0	\$0
265182	SO CENTRAL BELL-KY	\$2,318,288	\$544,680	\$226,824	\$78,765	\$49,107	\$49,476	\$49,476
			·	·	·	•		
TOTAL	LOUISIANA	\$41,626,484	\$40,947,558	\$43,967,160	\$10,905,081	\$10,987,905	\$11,037,087	\$11,037,087
270423 270424	CENTURYTEL-CENTR LA CENTURYTEL-SE LA	\$4,946,701 \$2,591,712	\$5,099,232 \$2,316,942	\$5,277,180 \$2,527,116	\$1,305,957 \$631,779	\$1,311,993 \$631,779	\$1,329,615 \$631,779	\$1,329,615 \$631,779
270424	CAMERON TEL CO - LA	\$1,719,150	\$1,709,928	\$1,538,712	\$384,678	\$384,678	\$384,678	\$384,678
270426	CAMPTI-PLEASANT HILL	\$17,308	\$51,564	\$59,352	\$14,838	\$14,838	\$14,838	\$14,838
270427	CENTURYTEL-CHATHAM	\$1,444,409	\$1,827,060	\$2,117,088	\$521,442	\$531,882	\$531,882	\$531,882
270428	DELCAMBRE TEL CO	\$0	\$0	\$0	\$0	\$0	\$0	\$0
270429	EAST ASCENSION TEL	\$2,343,279	\$2,670,156	\$3,222,924	\$805,731	\$805,731	\$805,731	\$805,731
270430 270431	ELIZABETH TEL CO CENTURYTEL-NW LA	\$1,133,880 \$2,425,633	\$1,125,720 \$2,625,792	\$1,372,080 \$3,127,284	\$343,020 \$781,821	\$343,020 \$781,821	\$343,020 \$781,821	\$343,020 \$781,821
270431	KAPLAN TEL CO	\$0	\$0	\$0	\$0	\$0	\$0	\$0
270433	LAFOURCHE TEL CO	\$1,732,617	\$1,839,576	\$1,664,184	\$416,046	\$416,046	\$416,046	\$416,046
270434	CENTURYTEL-EVANGELIN	\$11,253,121	\$12,141,966	\$13,491,417	\$3,341,361	\$3,383,352	\$3,383,352	\$3,383,352
270435	NORTHEAST LOUISIANA	\$407,653	\$464,088	\$646,416	\$161,604	\$161,604	\$161,604	\$161,604
270436	CENTURY NORTH LA	\$2,720,582	\$2,962,074	\$3,073,098	\$762,591	\$770,169	\$770,169	\$770,169
270438 270439	RESERVE TEL CO CENTURYTEL-RINGGOLD	\$528 \$387,553	\$30,444 \$412,464	\$22,932 \$442,476	\$5,733 \$110,619	\$5,733 \$110,619	\$5,733 \$110,619	\$5,733 \$110,619
270440	CENTURYTEL - EAST LA	\$1,254,596	\$1,327,764	\$1,271,442	\$312,675	\$314,649	\$322,059	\$322,059
270441	STAR TEL CO	\$2,007,613	\$1,433,904	\$1,406,826	\$341,808	\$341,808	\$361,605	\$361,605
270442	CENTURYTEL-SW LA	\$2,873,469	\$2,908,884	\$2,706,633	\$663,378	\$678,183	\$682,536	\$682,536
275183	SO CENTRAL BELL-LA	\$2,366,681	\$0	\$0	\$0	\$0	\$0	\$0
TOTAL	MAINE	\$5,142,391	\$5,254,710	\$6,038,088	\$1,506,858	\$1,508,610	\$1,511,310	\$1,511,310
100002	BRYANT POND TEL CO	\$4,931	\$86,136	\$252,612	\$63,153	\$63,153	\$63,153	\$63,153
100003	LINCOLNVILLE TEL CO	\$0	\$0	\$0	\$0	\$0	\$0	\$0
100004	CHINA TEL CORP	\$99,726	\$102,528	\$226,560	\$56,640	\$56,640	\$56,640	\$56,640
100005	COBBOSSEECONTEE TEL	\$3,447	\$12,384	\$14,532	\$3,633	\$3,633	\$3,633	\$3,633
100007 100010	ISLAND TEL CO HAMPDEN TEL CO	\$175,602 \$0	\$182,886 \$0	\$211,080 \$0	\$50,106 \$0	\$51,858 \$0	\$54,558 \$0	\$54,558 \$0
100010	HARTLAND & ST ALBANS	\$260,632	\$188,016	\$131,484	\$32,871	\$32,871	\$32,871	\$32,871
100015	COMMUNITY SERVICE	\$0	\$0	\$0	\$0	\$0	\$0	\$0
100019	OXFORD COUNTY TEL	\$17,634	\$56,016	\$67,944	\$16,986	\$16,986	\$16,986	\$16,986
100020	PINE TREE TEL & TEL	\$0	\$0	\$0	\$0	\$0	\$0	\$0
100022	SACO RIVER TEL & TEL	\$0	\$0	\$0	\$0	\$0	\$0	\$0
100024 100025	SOMERSET TEL CO STANDISH TEL CO	\$1,040,934 \$353,172	\$1,066,125 \$382,464	\$1,127,940 \$641,640	\$281,985 \$160,410	\$281,985 \$160,410	\$281,985 \$160,410	\$281,985 \$160,410
100023	UNION RIVER TEL CO	\$304,248	\$441,696	\$460,620	\$115,155	\$115,155	\$115,155	\$115,155
100029	UNITY TEL CO., INC.	\$201,297	\$309,732	\$487,812	\$121,953	\$121,953	\$121,953	\$121,953
100031	WARREN TEL CO	\$141,548	\$107,175	\$85,728	\$21,432	\$21,432	\$21,432	\$21,432
	WEST PENOBSCOT TEL	\$87,628	\$83,868	\$94,452	\$23,613	\$23,613	\$23,613	\$23,613
103313 103315	NORTHLAND TEL CO-ME MID MAINE TELECOM	\$2,171,800	\$1,692,048	\$1,692,048	\$423,012 \$135,909	\$423,012	\$423,012 \$135,909	\$423,012
	NEW ENGLAND TEL-ME	\$125,877 \$153,916	\$543,636 \$0	\$543,636 \$0	\$135,909 \$0	\$135,909 \$0	\$135,909 \$0	\$135,909 \$0
.30111	The state of the s	\$100,010	Ψ	ΨΟ	ΨΟ	ΨΟ	ΨΟ	Ψ
TOTAL	MARYLAND	\$0	\$0	\$0	\$0	\$0	\$0	\$0
180216	ARMSTRONG TEL OF MD	\$0	\$0	\$0	\$0	\$0	\$0	\$0
185030	C & P TEL CO OF MD	\$0	\$0	\$0	\$0	\$0	\$0	\$0
TOTAL	MASSACHUSETTS	\$6,686	\$48,060	\$21,444	\$5,361	\$5,361	\$5,361	\$5,361
110036	GRANBY TEL & TEL -MA	\$0,080	\$48,000	\$21,444	\$5,361	\$0,361	\$5,361	\$0,361
110037	RICHMOND TEL CO	\$6,686	\$48,060	\$21,444	\$5,361	\$5,361	\$5,361	\$5,361
115112	NEW ENGLAND TEL-MA	\$0	\$0	\$0	\$0	\$0	\$0	\$0
TOTAL	MICHICANI	£40,000,054	\$46.70E.0E.1	PO4 700 575	DE 004 100	ØE 404 000	DE 040 747	<b>₽</b> E 0.40 7.4−
TOTAL 310669	MICHIGAN ALLENDALE TEL CO	\$13,982,051 \$0	\$16,785,951 \$0	\$21,790,575 \$0	\$5,624,193 \$0	\$5,484,888 \$0	\$5,340,747 \$0	\$5,340,747 \$0
310669	CENTURY TEL. MIDWEST	\$2,759,547	\$3,828,672	\$5,252,568	\$1,298,988	\$1,298,988	\$1,327,296	\$1,327,296
310672	COMM CORP OF MI	\$114,177	\$302,904	\$348,300	\$87,075	\$87,075	\$87,075	\$87,075
310675	BARAGA TEL CO	\$0	\$0	\$0	\$0	\$0	\$0	\$0
310676	BARRY COUNTY TEL CO	\$0	\$0	\$0	\$0	\$0	\$0	\$0
310677	ISLAND TEL CO	\$366,118	\$299,124	\$300,600	\$75,150	\$75,150	\$75,150	\$75,150
310678 310679	BLANCHARD TEL ASSN BLOOMINGDALE TEL CO	\$0 \$544,920	\$0 \$564,888	\$0 \$428,688	\$0 \$107,172	\$0 \$107,172	\$0 \$107,172	\$0 \$107,172
310679	CHIPPEWA COUNTY TEL	\$544,920 \$219,478	\$266,820	\$258,264	\$64,566	\$64,566	\$64,566	\$64,566
310682	FRONTIER-MICHIGAN	\$0	\$0	\$0	\$0	\$0	\$0	\$0
310683	CARR TEL CO	\$26,645	\$12,108	\$69,456	\$17,364	\$17,364	\$17,364	\$17,364
310685	CHATHAM TEL CO - MI	\$353,278	\$394,104	\$441,024	\$110,256	\$110,256	\$110,256	\$110,256
310688 310689	CENTURYTEL LIDRER MI	\$0 \$0	\$0 \$714 Q84	\$0 \$2,032,908	\$0 \$508,227	\$0 \$508,227	\$0 \$508,227	\$0 \$508,227
310009	CENTURYTEL-UPPER MI	<b>⊅</b> 0	\$714,984	φ∠,∪3∠, <del>9</del> U8	φ::U0,22 <i>1</i>	φυU0,ZZ/	φυυο,227	φυυο,227

Table 3.12 High Cost Loop Payment Projections By Study Area

Study Area ID Code	Study Area Name	1998 Total	1999 Total	2000 Total	2000 1st Quarter	2000 2nd Quarter	2000 3rd Quarter	2000 4th Quarter
ID Code	,	Total	Total	Total	13t Quarter	Zilu Quartei	Siù Quartei	4III Quarter
310691	MICHIGAN (CONT.) DEERFIELD FARMERS	\$714,535	¢1 010 276	\$1,053,540	\$263,385	\$262.20E	\$263,385	\$263,38
310691	DRENTHE TEL CO	\$714,535	\$1,010,376 \$12,324	\$1,053,540 \$14,472	\$263,385	\$263,385 \$3,618	\$263,385 \$3,618	\$263,38 \$3,61
310694	FARMERS DBA CHAPIN	\$3,643	\$12,960	\$14,844	\$3,711	\$3,711	\$3,711	\$3,71
310695	GTE NORTH INC MI	\$2,038,987	\$586,272	\$495,153	\$317,229	\$177,924	\$0	\$
310702 310703	CENTURY OF MICHIGAN KALEVA TEL CO	\$2,991,900 \$25,726	\$3,836,568 \$51,924	\$5,730,660 \$59,352	\$1,432,665 \$14,838	\$1,432,665 \$14,838	\$1,432,665 \$14,838	\$1,432,66 \$14,83
310703	ACE TEL OF MICHIGAN	\$95,295	\$192,420	\$209,472	\$52,251	\$52,251	\$52,485	\$14,63 \$52,48
310705	CENTURY-NORTHN MICH.	\$0	\$0	\$0	\$0	\$0	\$0	\$
310708	LENNON TEL CO	\$0	\$0	\$0	\$0	\$0	\$0	\$
310711 310713	MIDWAY TEL CO HIAWATHA TEL CO	\$180,309 \$800,330	\$244,956 \$824,904	\$257,796 \$703,200	\$64,449 \$175,800	\$64,449 \$175,800	\$64,449 \$175,800	\$64,44 \$175,80
310713	OGDEN TEL CO	\$29,086	\$19,464	\$18,108	\$4,527	\$4,527	\$4,527	\$4,52
310717	ONTONAGON COUNTY TEL	\$0	\$223,296	\$371,268	\$92,817	\$92,817	\$92,817	\$92,81
310720	PENINSULA TEL CO -MI	\$0	\$0	\$209,088	\$52,272	\$52,272	\$52,272	\$52,27
310721 310725	PIGEON TEL CO SAND CREEK TEL CO	\$241,436 \$813	\$250,596 \$1,560	\$333,732 \$4,800	\$83,433 \$1,200	\$83,433 \$1,200	\$83,433 \$1,200	\$83,43 \$1,20
310726	SHIAWASSEE TEL CO	\$199,389	\$448,770	\$555,318	\$136,209	\$136,209	\$141,450	\$141,45
310728	SPRINGPORT TEL CO	\$65,209	\$54,792	\$74,976	\$18,744	\$18,744	\$18,744	\$18,74
310732 310734	UPPER PENINSULA TEL WALDRON TEL CO	\$1,999,490 \$0	\$2,157,888	\$2,044,512	\$511,128	\$511,128	\$511,128	\$511,12
310734	WESTPHALIA TEL CO	\$2,490	\$138,744 \$6,120	\$156,804 \$9,012	\$39,201 \$2,253	\$39,201 \$2,253	\$39,201 \$2,253	\$39,20 \$2,25
310737	WINN TEL CO	\$205,773	\$217,092	\$194,400	\$48,600	\$48,600	\$48,600	\$48,60
310738	WOLVERINE TEL CO	\$0	\$111,321	\$148,260	\$37,065	\$37,065	\$37,065	\$37,06
313033 315090	CONTEL-SOUTH DBA GTE MICHIGAN BELL TEL CO	\$0 \$0	\$0 \$0	\$0 \$0	\$0 \$0	\$0 \$0	\$0 \$0	\$ \$
		·	•		·		•	
TOTAL 361140	MINNESOTA CONTEL MN DBA GTE MN	\$8,924,455 \$0	\$11,760,009 \$0	\$16,597,788 \$0	\$3,941,097 \$0	\$4,168,029 \$0	\$4,244,331 \$0	\$4,244,33 \$
361186	GTE NORTH INC MN	\$9,026	\$0	\$169,836	\$42,459	\$42,459	\$42,459	\$42,45
361337	WINNEBAGO COOP ASSN	\$96,516	\$56,220	\$56,796	\$14,199	\$14,199	\$14,199	\$14,19
361346 361347	ACE TEL ASSN-MN ALBANY MUTUAL ASSN	\$0 \$6,783	\$0 \$19,140	\$0 \$26,676	\$0 \$6,669	\$0 \$6,669	\$0 \$6,669	\$ \$6,66
361348	WILDERNESS VALLEY	\$0,783	\$19,140	\$12,060	\$3,015	\$3,015	\$3,015	\$3,01
361350	ARVIG TEL CO	\$220,878	\$934,884	\$1,168,824	\$292,206	\$292,206	\$292,206	\$292,20
361353	CITY OF BARNESVILLE	\$1,512	\$3,072	\$6,108	\$1,527	\$1,527	\$1,527	\$1,52
361356 361357	BENTON COOP TEL CO BLACKDUCK TEL CO	\$16,995 \$61,651	\$60,228 \$49,296	\$70,404 \$89,616	\$17,601 \$22,404	\$17,601 \$22,404	\$17,601 \$22,404	\$17,60 \$22,40
361358	BLUE EARTH VALLEY	\$15,075	\$40,428	\$58,680	\$14,670	\$14,670	\$14,670	\$14,67
361362	BRIDGEWATER TEL CO	\$0	\$0	\$0	\$0	\$0	\$0	\$
361365	CALLAWAY TEL CO	\$22,003	\$10,212	\$10,512	\$2,628	\$2,628	\$2,628	\$2,62
361367 361370	FRONTIER-MINNESOTA CLARA CITY TEL EXCH	\$0 \$69,935	\$0 \$90,576	\$0 \$79,884	\$0 \$19,971	\$0 \$19,971	\$0 \$19,971	\$ \$19,97
361372	CLEMENTS TEL CO	\$24,161	\$14,280	\$14,448	\$3,612	\$3,612	\$3,612	\$3,61
361373	CONSOLIDATED TEL CO	\$32,379	\$108,432	\$126,132	\$31,533	\$31,533	\$31,533	\$31,53
361374 361375	ARROWHEAD COMM CORP MID-COMMUNICATIONS	\$185,151	\$191,928	\$223,260	\$52,260	\$52,260	\$59,370	\$59,37
361375	DELAVAN TEL CO	\$36,093 \$20,011	\$125,016 \$10,596	\$149,448 \$11,352	\$37,362 \$2,838	\$37,362 \$2,838	\$37,362 \$2,838	\$37,36 \$2,83
361381	DUNNELL TEL CO	\$22,551	\$9,768	\$10,776	\$2,694	\$2,694	\$2,694	\$2,69
361383	EAGLE VALLEY TEL CO	\$3,683	\$12,816	\$89,100	\$21,636	\$21,636	\$22,914	\$22,91
361384 361385	EASTON TEL CO EAST OTTER TAIL TEL	\$22,589 \$0	\$9,468 \$133,200	\$10,836 \$1,371,912	\$2,709 \$342,978	\$2,709 \$342,978	\$2,709 \$342,978	\$2,70 \$342,97
	ECKLES TEL CO	\$0 \$0	\$133,200	\$1,371,912	\$342,978	\$342,978	\$342,978	\$342,9 <i>1</i>
361387	EMILY COOP TEL CO	\$34,028	\$105,996	\$102,588	\$25,647	\$25,647	\$25,647	\$25,64
361389	FARMERS MUTUAL TEL	\$86,252	\$37,716	\$41,328	\$10,332	\$10,332	\$10,332	\$10,33
361390 361391	FEDERATED TEL COOP FELTON TEL CO. INC.	\$147,513 \$86,183	\$67,272 \$96,504	\$75,072 \$78,948	\$18,768 \$18,825	\$18,768 \$18,825	\$18,768 \$20,649	\$18,76 \$20,64
361395	GARDEN VALLEY TEL CO	\$0,103	\$175,260	\$122,064	\$30,516	\$30,516	\$30,516	\$30,51
361396	GARDONVILLE COOP TEL	\$13,485	\$48,264	\$55,764	\$13,941	\$13,941	\$13,941	\$13,94
361399	GRANADA TEL CO	\$39,094	\$37,596 \$152,724	\$30,618 \$155,244	\$7,278	\$7,278	\$8,031	\$8,03
361401 361403	HALSTAD TEL CO FEDERATED UTILITIES	\$233,812 \$3,450	\$152,724 \$12,432	\$155,244 \$14,508	\$38,811 \$3,627	\$38,811 \$3,627	\$38,811 \$3,627	\$38,81 \$3,62
361404	HARMONY TEL CO	\$25,287	\$24,840	\$28,080	\$7,020	\$7,020	\$7,020	\$7,02
361405	HILLS TEL CO, INC	\$72,460	\$41,724	\$42,852	\$10,713	\$10,713	\$10,713	\$10,71
361408 361409	HOME TEL CO - MN	\$17,112	\$38,952 \$0	\$44,544 \$0	\$11,136 \$0	\$11,136	\$11,136 \$0	\$11,13 \$
361409 361410	HUTCHINSON TEL CO JOHNSON TEL CO	\$0 \$508,733	\$0 \$603,468	\$0 \$629,784	\$0 \$157,446	\$0 \$157,446	\$0 \$157,446	\$ \$157,44
361412	KASSON & MANTORVILLE	\$0	\$0	\$0	\$0	\$0	\$0	\$107,1
361413	MID STATE DBA KMP	\$40,473	\$50,868	\$57,480	\$14,370	\$14,370	\$14,370	\$14,37
361414 361419	LAKEDALE TEL CO LISMORE COOP TEL CO	\$0 \$20,046	\$0 \$10,572	\$0 \$11,736	\$0 \$2,934	\$0 \$2,934	\$0 \$2,934	\$ \$2,93
361422	LONSDALE TEL CO	\$20,046	\$10,572	\$11,736	\$2,934 \$0	\$2,934 \$0	\$2,934 \$0	\$2,93 \$
	MINNESOTA (CONT.)					·	·	·
361423	LOWRY TEL CO	\$3,255	\$11,328	\$13,464	\$3,366	\$3,366	\$3,366	\$3,36
361424 361425	MABEL COOP TEL - MN CHRISTENSEN-MADELIA	\$36,648 \$0	\$22,644 \$0	\$25,332 \$0	\$6,333 \$0	\$6,333 \$0	\$6,333 \$0	\$6,33 \$
	MANCHESTER-HARTLAND	\$42,083	\$20,352	\$0 \$22,704	\$5,676	\$5,676	\$5,676	\$5,67
361427	MANKATO CITIZENS TEL	\$0	\$0	\$0	\$0	\$0	\$0	\$
	MELROSE TEL CO	\$5,562	\$0	\$23,100	\$5,775	\$5,775	\$5,775	\$5,77
361431	MIDWEST TEL CO	\$16,324	\$51,456 \$189,168	\$59,184 \$199,008	\$14,796 \$49,752	\$14,796 \$49,752	\$14,796 \$49,752	\$14,79 \$49,75

Table 3.12 High Cost Loop Payment Projections By Study Area

Study Area ID Code	Study Area Name	1998 Total	1999 Total	2000 Total	2000 1st Quarter	2000 2nd Quarter	2000 3rd Quarter	2000 4th Quarter
361437	MINNESOTA LAKE TEL	\$8,430	\$12,960	\$14,712	\$3,678	\$3,678	\$3,678	\$3,678
361439	MINNESOTA LAKE TEL MINNESOTA VALLEY TEL	\$59,276	\$31,980	\$35,556	\$8,889	\$8,889	\$8,889	\$8,889
361440	CANNON VLY TELECOM	\$35,989	\$51,312	\$58,152	\$14,538	\$14,538	\$14,538	\$14,538
361442	NEW ULM TELECOM, INC	\$0	\$0	\$0	\$0	\$0	\$0	\$0
361443	LORETEL SYSTEMS, INC	\$13,248	\$31,956	\$0	\$0	\$0	\$0	\$0
361445	CENTURYTEL-MINNESOTA	\$3,318	\$2,108,808	\$5,301,576	\$1,231,848	\$1,318,518	\$1,375,605	\$1,375,605
361448	OSAKIS TEL CO	\$0	\$0	\$0	\$0	\$0	\$0	\$0
361450	PARK REGION MUTUAL	\$20,790	\$74,772	\$86,112	\$21,528	\$21,528	\$21,528	\$21,528
361451	PAUL BUNYAN RURAL	\$661,025	\$562,392	\$521,964	\$130,491	\$130,491	\$130,491	\$130,491
361453	PEOPLES TEL CO - MN PINE ISLAND TEL CO	\$465,390	\$504,372	\$570,168	\$142,542	\$142,542	\$142,542 \$51,732	\$142,542
361454 361456	UTC OF MINNESOTA	\$150,344 \$3,559,765	\$140,181 \$3,036,048	\$190,428 \$1,732,824	\$43,482 \$433,206	\$43,482 \$433,206	\$51,732 \$433,206	\$51,732 \$433,206
361472	REDWOOD COUNTY TEL	\$78,933	\$129,696	\$1,732,824	\$37,002	\$37,002	\$37,002	\$37,002
361474	ROTHSAY TEL CO, INC	\$9,110	\$12,792	\$14,460	\$3,615	\$3,615	\$3,615	\$3,615
361475	RUNESTONE TEL ASSN	\$123,219	\$111,132	\$127,728	\$31,932	\$31,932	\$31,932	\$31,932
361476	SACRED HEART TEL CO	\$9,408	\$12,792	\$14,400	\$3,600	\$3,600	\$3,600	\$3,600
361479	SCOTT RICE TEL CO	\$0	\$0	\$0	\$0	\$0	\$0	\$0
361482	SHERBURNE CTY RURAL	\$0	\$0	\$0	\$0	\$0	\$0	\$0
361483	SLEEPY EYE TEL CO	\$144,527	\$14,664	\$133,752	\$33,438	\$33,438	\$33,438	\$33,438
361485	SPRING GROVE COOP	\$10,938	\$25,968	\$29,520	\$7,380	\$7,380	\$7,380	\$7,380
361487	STARBUCK TEL CO	\$0	\$0	\$0	\$0	\$0	\$0	\$(
361491 361494	TWIN VALLEY-ULEN TEL UPSALA COOP TEL ASSN	\$584,277 \$2,574	\$820,452 \$7,932	\$1,154,688 \$10,332	\$288,672 \$2,583	\$288,672 \$2,583	\$288,672 \$2,583	\$288,672 \$2,583
361494	VALLEY TEL CO - MN	\$2,574 \$32,950	\$7,932 \$23,148	\$10,332 \$25.788	\$2,583 \$6,447	\$2,583 \$6,447	\$2,583 \$6,447	\$2,58. \$6,44
361499	CROSSLAKE TEL CO	\$32,950	\$23,146	\$25,788	\$0,447 \$0	\$0,447	\$0,447	\$0,44
361500	NORTHERN TEL CO - MN	\$11,851	\$9,312	\$9,012	\$2,253	\$2,253	\$2,253	\$2,25
361501	WEST CENTRAL TEL	\$17,115	\$61,176	\$492,894	\$18,027	\$158,289	\$158,289	\$158,289
361502	WESTERN TEL CO	\$1,629	\$0	\$5,976	\$1,494	\$1,494	\$1,494	\$1,494
361505	WIKSTROM TEL CO, INC	\$359,979	\$189,180	\$209,304	\$52,326	\$52,326	\$52,326	\$52,326
361507	WINSTED TEL CO	\$0	\$0	\$0	\$0	\$0	\$0	\$0
361508	WINTHROP TEL CO	\$1,185	\$1,428	\$4,704	\$1,176	\$1,176	\$1,176	\$1,176
361510	WOODSTOCK TEL CO	\$114,771	\$53,652	\$57,240	\$14,310	\$14,310	\$14,310	\$14,310
361512 361515	WOLVERTON TEL CO	\$24,123	\$14,604	\$14,820	\$3,705	\$3,705	\$3,705	\$3,705
361654	ZUMBROTA TEL CO INTERSTATE TELECOMM.	\$0 \$24,827	\$0 \$38,604	\$0 \$43,608	\$0 \$10,902	\$0 \$10,902	\$0 \$10,902	\$0,902 \$10,902
365142	U S WEST, INC MN	\$0	\$30,004	\$0	\$10,902	\$10,902	\$10,902	\$10,902
0001.12	0 0 11201, 11101 11111	<b>4</b> 5	Ψ.	Ψ*	Ψ0	Ψ0	Ψ*	Ψ
TOTAL	MISSISSIPPI	£40,000,570	040 004 000	A	ΦE 404 000	<b>AF 000 000</b>	\$5,405,553	\$5,405,553
		\$18,338,576	\$18,334,038	\$21,248,580	\$5,134,806	\$5,302,668		
280446	BAY SPRINGS TEL CO	\$1,738,249	\$1,594,788	\$1,634,664	\$408,666	\$408,666	\$408,666	\$408,666
280446 280447	BAY SPRINGS TEL CO BRUCE TEL CO - MS	\$1,738,249 \$0	\$1,594,788 \$0	\$1,634,664 \$55,704	\$408,666 \$13,926	\$408,666 \$13,926	\$408,666 \$13,926	\$408,666 \$13,926
280446 280447 280448	BAY SPRINGS TEL CO BRUCE TEL CO - MS CALHOUN CITY TEL CO	\$1,738,249 \$0 \$0	\$1,594,788 \$0 \$368,091	\$1,634,664 \$55,704 \$601,608	\$408,666 \$13,926 \$140,805	\$408,666 \$13,926 \$147,447	\$408,666 \$13,926 \$156,678	\$408,666 \$13,926 \$156,678
280446 280447 280448 280451	BAY SPRINGS TEL CO BRUCE TEL CO - MS CALHOUN CITY TEL CO DECATUR TEL CO -MS	\$1,738,249 \$0 \$0 \$0	\$1,594,788 \$0 \$368,091 \$0	\$1,634,664 \$55,704 \$601,608 \$0	\$408,666 \$13,926 \$140,805 \$0	\$408,666 \$13,926 \$147,447 \$0	\$408,666 \$13,926 \$156,678 \$0	\$408,666 \$13,926 \$156,678
280446 280447 280448 280451 280452	BAY SPRINGS TEL CO BRUCE TEL CO - MS CALHOUN CITY TEL CO DECATUR TEL CO -MS DELTA TEL CO	\$1,738,249 \$0 \$0 \$0 \$0 \$836,765	\$1,594,788 \$0 \$368,091 \$0 \$1,028,520	\$1,634,664 \$55,704 \$601,608 \$0 \$1,500,444	\$408,666 \$13,926 \$140,805 \$0 \$375,111	\$408,666 \$13,926 \$147,447 \$0 \$375,111	\$408,666 \$13,926 \$156,678 \$0 \$375,111	\$408,666 \$13,926 \$156,678 \$0 \$375,111
280446 280447 280448 280451 280452 280453	BAY SPRINGS TEL CO BRUCE TEL CO - MS CALHOUN CITY TEL CO DECATUR TEL CO -MS DELTA TEL CO ALLTEL MISSISSIPPI	\$1,738,249 \$0 \$0 \$0 \$0 \$836,765 \$1,195,758	\$1,594,788 \$0 \$368,091 \$0 \$1,028,520 \$1,375,263	\$1,634,664 \$55,704 \$601,608 \$0 \$1,500,444 \$1,717,095	\$408,666 \$13,926 \$140,805 \$0 \$375,111 \$399,936	\$408,666 \$13,926 \$147,447 \$0 \$375,111 \$439,053	\$408,666 \$13,926 \$156,678 \$0 \$375,111 \$439,053	\$408,666 \$13,926 \$156,678 \$0 \$375,111 \$439,050
280446 280447 280448 280451 280452	BAY SPRINGS TEL CO BRUCE TEL CO - MS CALHOUN CITY TEL CO DECATUR TEL CO - MS DELTA TEL CO ALLTEL MISSISSIPPI FRANKLIN TEL CO - MS	\$1,738,249 \$0 \$0 \$0 \$0 \$836,765	\$1,594,788 \$0 \$368,091 \$0 \$1,028,520	\$1,634,664 \$55,704 \$601,608 \$0 \$1,500,444	\$408,666 \$13,926 \$140,805 \$0 \$375,111 \$399,936 \$622,896	\$408,666 \$13,926 \$147,447 \$0 \$375,111	\$408,666 \$13,926 \$156,678 \$0 \$375,111	\$408,666 \$13,926 \$156,678 \$( \$375,111 \$439,053 \$622,896
280446 280447 280448 280451 280452 280453 280454	BAY SPRINGS TEL CO BRUCE TEL CO - MS CALHOUN CITY TEL CO DECATUR TEL CO -MS DELTA TEL CO ALLTEL MISSISSIPPI	\$1,738,249 \$0 \$0 \$0 \$0 \$836,765 \$1,195,758 \$1,139,600	\$1,594,788 \$0 \$368,091 \$0 \$1,028,520 \$1,375,263 \$1,329,576	\$1,634,664 \$55,704 \$601,608 \$0 \$1,500,444 \$1,717,095 \$2,491,584	\$408,666 \$13,926 \$140,805 \$0 \$375,111 \$399,936	\$408,666 \$13,926 \$147,447 \$0 \$375,111 \$439,053 \$622,896	\$408,666 \$13,926 \$156,678 \$0 \$375,111 \$439,053 \$622,896	\$408,666 \$13,926 \$156,676 \$6 \$375,11 \$439,05 \$622,896
280446 280447 280448 280451 280452 280453 280454 280455	BAY SPRINGS TEL CO BRUCE TEL CO - MS CALHOUN CITY TEL CO DECATUR TEL CO - MS DELTA TEL CO ALLTEL MISSISSIPPI FRANKLIN TEL CO - MS FULTON TEL CO	\$1,738,249 \$0 \$0 \$0 \$0 \$836,765 \$1,195,758 \$1,139,600 \$0	\$1,594,788 \$0 \$368,091 \$0 \$1,028,520 \$1,375,263 \$1,329,576 \$0	\$1,634,664 \$55,704 \$601,608 \$0 \$1,500,444 \$1,717,095 \$2,491,584 \$0	\$408,666 \$13,926 \$140,805 \$0 \$375,111 \$399,936 \$622,896 \$0	\$408,666 \$13,926 \$147,447 \$0 \$375,111 \$439,053 \$622,896 \$0	\$408,666 \$13,926 \$156,678 \$0 \$375,111 \$439,053 \$622,896 \$0	\$408,666 \$13,926 \$156,678 \$( \$375,11 \$439,053 \$622,896 \$( \$65,87
280446 280447 280448 280451 280452 280453 280454 280455 280456	BAY SPRINGS TEL CO BRUCE TEL CO - MS CALHOUN CITY TEL CO DECATUR TEL CO - MS DELTA TEL CO ALLTEL MISSISSIPPI FRANKLIN TEL CO - MS FULTON TEL CO GEORGETOWN TEL CO	\$1,738,249 \$0 \$0 \$0 \$0 \$836,765 \$1,195,758 \$1,139,600 \$0 \$115,960	\$1,594,788 \$0 \$368,091 \$0 \$1,028,520 \$1,375,263 \$1,329,576 \$0 \$312,276	\$1,634,664 \$55,704 \$601,608 \$0 \$1,500,444 \$1,717,095 \$2,491,584 \$0 \$263,484	\$408,666 \$13,926 \$140,805 \$0 \$375,111 \$399,936 \$622,896 \$0 \$65,871	\$408,666 \$13,926 \$147,447 \$0 \$375,111 \$439,053 \$622,896 \$0 \$65,871	\$408,666 \$13,926 \$156,678 \$0 \$375,111 \$439,053 \$622,896 \$0 \$65,871	\$408,666 \$13,926 \$156,676 \$( \$375,111 \$439,052 \$622,896 \$( \$65,87' \$38,853
280446 280447 280448 280451 280452 280453 280454 280455 280456 280457 280458 280460	BAY SPRINGS TEL CO BRUCE TEL CO - MS CALHOUN CITY TEL CO DECATUR TEL CO - MS DELTA TEL CO ALLTEL MISSISSIPPI FRANKLIN TEL CO - MS FULTON TEL CO GEORGETOWN TEL CO LAKESIDE TEL. CO. CENTURYTEL - N. MISS FRONTIER-MISSISSIPPI	\$1,738,249 \$0 \$0 \$0 \$836,765 \$1,195,758 \$1,139,600 \$0 \$115,960 \$110,058 \$2,793,138 \$0	\$1,594,788 \$0 \$368,091 \$1,028,520 \$1,375,263 \$1,329,576 \$0 \$312,276 \$131,844 \$3,344,184	\$1,634,664 \$55,704 \$601,608 \$0,500,444 \$1,717,095 \$2,491,584 \$0 \$263,484 \$155,412 \$4,121,775 \$0	\$408,666 \$13,926 \$140,805 \$375,111 \$399,936 \$622,896 \$0 \$65,871 \$38,853 \$942,291	\$408,666 \$13,926 \$147,447 \$375,111 \$439,053 \$622,896 \$0 \$65,871 \$38,853 \$1,012,386	\$408,666 \$13,926 \$156,678 \$375,111 \$439,053 \$622,896 \$0 \$65,871 \$38,853 \$1,083,549 \$0	\$408,666 \$13,926 \$156,676 \$375,11' \$439,05' \$622,896 \$65,87' \$38,85' \$1,083,546
280446 280447 280448 280451 280452 280453 280454 280455 280456 280457 280458 280460 280461	BAY SPRINGS TEL CO BRUCE TEL CO - MS CALHOUN CITY TEL CO DECATUR TEL CO - MS DELTA TEL CO ALLTEL MISSISSIPPI FRANKLIN TEL CO - MS FULTON TEL CO GEORGETOWN TEL CO LAKESIDE TEL. CO. CENTURYTEL - N. MISS FRONTIER-MISSISSIPPI NOXAPATER TEL CO	\$1,738,249 \$0 \$0 \$0 \$0 \$836,765 \$1,195,758 \$1,139,600 \$0 \$115,960 \$110,058 \$2,793,138 \$0 \$283,542	\$1,594,788 \$0 \$368,091 \$1,028,520 \$1,375,263 \$1,329,576 \$0 \$312,276 \$131,844 \$3,344,184 \$0 \$246,360	\$1,634,664 \$55,704 \$601,608 \$0,\$1,500,444 \$1,717,095 \$2,491,584 \$0 \$263,484 \$155,412 \$4,121,775 \$0 \$135,324	\$408,666 \$13,926 \$140,805 \$375,111 \$399,936 \$622,896 \$0 \$65,871 \$38,853 \$942,291 \$0 \$33,831	\$408,666 \$13,926 \$147,447 \$375,111 \$439,053 \$622,896 \$0 \$65,871 \$38,853 \$1,012,386 \$0 \$33,831	\$408,666 \$13,926 \$156,678 \$375,111 \$439,053 \$622,896 \$0 \$65,871 \$38,853 \$1,083,549 \$0 \$33,831	\$408,666 \$13,926 \$156,676 \$375,111 \$439,053 \$622,896 \$0 \$65,871 \$38,855 \$1,083,545 \$33,831
280446 280447 280448 280451 280452 280453 280454 280455 280456 280457 280458 280460 280461	BAY SPRINGS TEL CO BRUCE TEL CO - MS CALHOUN CITY TEL CO DECATUR TEL CO -MS DELTA TEL CO ALLTEL MISSISSIPPI FRANKLIN TEL CO - MS FULTON TEL CO GEORGETOWN TEL CO LAKESIDE TEL. CO. CENTURYTEL - N. MISS FRONTIER-MISSISSIPPI NOXAPATER TEL CO MOUND BAYOU TEL & CO	\$1,738,249 \$0 \$0 \$0 \$836,765 \$1,195,758 \$1,139,600 \$115,960 \$110,058 \$2,793,138 \$0 \$283,542 \$2,526	\$1,594,788 \$0 \$368,091 \$0 \$1,028,520 \$1,375,263 \$1,329,576 \$0 \$312,276 \$131,844 \$3,344,184 \$3,344,184 \$3,446,360 \$8,460	\$1,634,664 \$55,704 \$601,608 \$0 \$1,500,444 \$1,717,095 \$2,491,584 \$0 \$263,484 \$155,412 \$4,121,775 \$3 \$135,324 \$10,608	\$408,666 \$13,926 \$140,805 \$0 \$375,111 \$399,936 \$622,896 \$0 \$65,871 \$38,853 \$942,291 \$33,831 \$2,652	\$408,666 \$13,926 \$147,447 \$0 \$375,111 \$439,053 \$622,896 \$0 \$65,871 \$38,853 \$1,012,386 \$0 \$0 \$33,831 \$2,652	\$408,666 \$13,926 \$156,678 \$0 \$375,111 \$439,053 \$622,896 \$0 \$65,871 \$38,853 \$1,083,549 \$33,831 \$2,652	\$408,666 \$13,926 \$156,676 \$375,11* \$439,05 \$622,896 \$65,87* \$38,85 \$1,083,544 \$33,83* \$2,65
280446 280447 280448 280451 280452 280453 280454 280455 280456 280457 280456 280460 280461 280466	BAY SPRINGS TEL CO BRUCE TEL CO - MS CALHOUN CITY TEL CO DECATUR TEL CO -MS DELTA TEL CO ALLTEL MISSISSIPPI FRANKLIN TEL CO - MS FULTON TEL CO GEORGETOWN TEL CO LAKESIDE TEL. CO. CENTURYTEL - N. MISS FRONTIER-MISSISSIPPI NOXAPATER TEL CO MOUND BAYOU TEL & CO SLEDGE TEL CO	\$1,738,249 \$0 \$0 \$0 \$836,765 \$1,195,758 \$1,139,600 \$110,058 \$2,793,138 \$0 \$283,542 \$2,526 \$192,309	\$1,594,788 \$0 \$368,091 \$0 \$1,028,520 \$1,375,263 \$1,329,576 \$312,276 \$131,844 \$3,344,184 \$0 \$246,360 \$8,460 \$224,184	\$1,634,664 \$55,704 \$601,608 \$0 \$1,500,444 \$1,717,095 \$2,491,584 \$263,484 \$155,412 \$4,121,775 \$0 \$135,324 \$10,608 \$253,248	\$408,666 \$13,926 \$140,805 \$0 \$375,111 \$399,936 \$622,896 \$6 \$65,871 \$38,853 \$942,291 \$0 \$33,831 \$2,652 \$63,312	\$408,666 \$13,926 \$147,447 \$0 \$375,111 \$439,053 \$622,896 \$0 \$65,871 \$38,853 \$1,012,386 \$0 \$33,831 \$2,652 \$63,312	\$408,666 \$13,926 \$156,678 \$0 \$375,111 \$439,053 \$622,896 \$6 \$65,871 \$38,853 \$1,083,549 \$0 \$33,831 \$2,652 \$63,312	\$408,66 \$13,92 \$156,67 \$375,11 \$439,05 \$622,89 \$ \$65,87 \$38,85 \$1,083,54 \$33,83 \$2,65 \$63,31
280446 280447 280448 280451 280452 280453 280454 280455 280455 280456 280460 280460 280461 280462 280466 280467	BAY SPRINGS TEL CO BRUCE TEL CO - MS CALHOUN CITY TEL CO DECATUR TEL CO - MS DELTA TEL CO ALLTEL MISSISSIPPI FRANKLIN TEL CO - MS FULTON TEL CO GEORGETOWN TEL CO LAKESIDE TEL. CO. CENTURYTEL - N. MISS FRONTIER-MISSISSIPPI NOXAPATER TEL CO MOUND BAYOU TEL & CO SLEDGE TEL CO SMITHVILLE TEL CO	\$1,738,249 \$0 \$0 \$0 \$836,765 \$1,195,758 \$1,139,600 \$115,960 \$110,058 \$2,793,138 \$0 \$283,542 \$2,526 \$192,309 \$2,058	\$1,594,788 \$0 \$368,091 \$0 \$1,028,520 \$1,375,263 \$1,329,576 \$0 \$312,276 \$131,844 \$3,344,184 \$0 \$246,360 \$244,360 \$224,184 \$6,528	\$1,634,664 \$55,704 \$601,608 \$0 \$1,500,444 \$1,717,095 \$2,491,584 \$0 \$263,484 \$155,412 \$4,121,775 \$0 \$135,324 \$10,608 \$253,248 \$9,012	\$408,666 \$13,926 \$140,805 \$5 \$375,111 \$399,936 \$622,896 \$0 \$65,871 \$38,853 \$942,291 \$0 \$33,831 \$2,652 \$63,312 \$2,253	\$408,666 \$13,926 \$147,447 \$0 \$375,111 \$439,053 \$622,896 \$0 \$65,871 \$38,853 \$1,012,386 \$0 \$33,831 \$2,652 \$63,312 \$2,253	\$408,666 \$13,926 \$156,678 \$8 \$375,111 \$439,053 \$622,896 \$0 \$65,871 \$38,853 \$1,083,549 \$0 \$33,831 \$2,652 \$63,312 \$2,253	\$408,666 \$13,92( \$156,67( \$375,11' \$439,05: \$622,89( \$65,87' \$38,85' \$1,083,54( \$33,83' \$2,65; \$63,31' \$2,25:
280446 280447 280448 280451 280452 280452 280455 280455 280456 280456 280460 280461 280462 280466 280467 280467 283301	BAY SPRINGS TEL CO BRUCE TEL CO - MS CALHOUN CITY TEL CO DECATUR TEL CO - MS DELTA TEL CO ALLTEL MISSISSIPPI FRANKLIN TEL CO - MS FULTON TEL CO GEORGETOWN TEL CO LAKESIDE TEL. CO. CENTURYTEL - N. MISS FRONTIER-MISSISSIPPI NOXAPATER TEL CO MOUND BAYOU TEL & CO SLEDGE TEL CO SMITHVILLE TEL CO SOUTHEAST MS TEL CO	\$1,738,249 \$0 \$0 \$0 \$0 \$836,765 \$1,195,758 \$1,139,600 \$115,960 \$110,058 \$2,793,138 \$0 \$283,542 \$2,526 \$192,309 \$2,058 \$1,008,119	\$1,594,788 \$0 \$368,091 \$1,028,520 \$1,375,263 \$1,329,576 \$0 \$312,276 \$131,844 \$3,344,184 \$0 \$246,360 \$244,184 \$6,528 \$1,354,320	\$1,634,664 \$55,704 \$601,608 \$1,500,444 \$1,717,095 \$2,491,584 \$0 \$263,484 \$155,412 \$4,121,775 \$0 \$135,324 \$10,608 \$253,248 \$9,012 \$1,545,741	\$408,666 \$13,926 \$140,805 \$375,111 \$399,936 \$622,896 \$0 \$65,871 \$38,853 \$942,291 \$0 \$33,831 \$2,652 \$63,312 \$2,253 \$371,208	\$408,666 \$13,926 \$147,447 \$7 \$375,111 \$439,053 \$622,896 \$0 \$65,871 \$38,853 \$1,012,386 \$0 \$33,831 \$2,652 \$63,312 \$2,253 \$385,785	\$408,666 \$13,926 \$156,678 \$375,111 \$439,053 \$622,896 \$0 \$65,871 \$38,853 \$1,083,549 \$0 \$33,831 \$2,652 \$63,312 \$2,253 \$394,374	\$408,66i \$13,92i \$156,67i \$375,11 \$439,05: \$622,89i \$65,87 \$38,85: \$1,083,54i \$33,83 \$2,65: \$63,31; \$2,25: \$394,37i
280446 280447 280448 280451 280452 280453 280455 280455 280456 280457 280458 280460 280460 280462 280460 280461 280461 280462	BAY SPRINGS TEL CO BRUCE TEL CO - MS CALHOUN CITY TEL CO DECATUR TEL CO - MS DELTA TEL CO ALLTEL MISSISSIPPI FRANKLIN TEL CO - MS FULTON TEL CO GEORGETOWN TEL CO LAKESIDE TEL. CO. CENTURYTEL - N. MISS FRONTIER-MISSISSIPPI NOXAPATER TEL CO MOUND BAYOU TEL & CO SLEDGE TEL CO SMITHVILLE TEL CO	\$1,738,249 \$0 \$0 \$0 \$836,765 \$1,195,758 \$1,139,600 \$115,960 \$110,058 \$2,793,138 \$0 \$283,542 \$2,526 \$192,309 \$2,058	\$1,594,788 \$0 \$368,091 \$0 \$1,028,520 \$1,375,263 \$1,329,576 \$0 \$312,276 \$131,844 \$3,344,184 \$0 \$246,360 \$244,360 \$224,184 \$6,528	\$1,634,664 \$55,704 \$601,608 \$0 \$1,500,444 \$1,717,095 \$2,491,584 \$0 \$263,484 \$155,412 \$4,121,775 \$0 \$135,324 \$10,608 \$253,248 \$9,012	\$408,666 \$13,926 \$140,805 \$5 \$375,111 \$399,936 \$622,896 \$0 \$65,871 \$38,853 \$942,291 \$0 \$33,831 \$2,652 \$63,312 \$2,253	\$408,666 \$13,926 \$147,447 \$0 \$375,111 \$439,053 \$622,896 \$0 \$65,871 \$38,853 \$1,012,386 \$0 \$33,831 \$2,652 \$63,312 \$2,253	\$408,666 \$13,926 \$156,678 \$8 \$375,111 \$439,053 \$622,896 \$0 \$65,871 \$38,853 \$1,083,549 \$0 \$33,831 \$2,652 \$63,312 \$2,253	\$408,666 \$13,921 \$156,676 \$375,11* \$439,05: \$622,896 \$65,87* \$38,85: \$1,083,54! \$2,65: \$63,31: \$2,25: \$394,37* \$1,701,59*
280446 280447 280448 280451 280452 280453 280455 280455 280456 280457 280458 280460 280460 280462 280460 280461 280461 280462	BAY SPRINGS TEL CO BRUCE TEL CO - MS CALHOUN CITY TEL CO DECATUR TEL CO - MS DELTA TEL CO ALLTEL MISSISSIPPI FRANKLIN TEL CO - MS FULTON TEL CO GEORGETOWN TEL CO LAKESIDE TEL. CO. CENTURYTEL - N. MISS FRONTIER-MISSISSIPPI NOXAPATER TEL CO MOUND BAYOU TEL & CO SLEDGE TEL CO SOUTHEAST MS TEL CO SO CENTRAL BELL-MS	\$1,738,249 \$0 \$0 \$0 \$0 \$836,765 \$1,195,758 \$1,139,600 \$110,058 \$2,793,138 \$0 \$283,542 \$2,526 \$192,309 \$2,058 \$1,008,119 \$8,917,541	\$1,594,788 \$0 \$368,091 \$0 \$1,028,520 \$1,375,263 \$1,329,576 \$0 \$312,276 \$131,844 \$3,344,184 \$3,344,184 \$246,360 \$246,360 \$244,184 \$6,528 \$1,354,320 \$7,000,044	\$1,634,664 \$55,704 \$601,608 \$0 \$1,500,444 \$1,717,095 \$2,491,584 \$0 \$263,484 \$155,412 \$4,121,775 \$0 \$135,324 \$10,608 \$253,248 \$9,012 \$1,545,741 \$6,741,129	\$408,666 \$13,926 \$140,805 \$0 \$375,111 \$399,936 \$622,896 \$0 \$65,871 \$38,853 \$942,291 \$0 \$33,831 \$2,652 \$63,312 \$2,253 \$371,208 \$1,650,258	\$408,666 \$13,926 \$147,447 \$0 \$375,111 \$439,053 \$622,896 \$0 \$65,871 \$38,853 \$1,012,386 \$0 \$33,831 \$2,652 \$63,312 \$2,253 \$385,785 \$1,687,689	\$408,666 \$13,926 \$156,678 \$0 \$375,111 \$439,053 \$622,896 \$0 \$65,871 \$38,853 \$1,083,549 \$0 \$33,831 \$2,652 \$63,312 \$2,253 \$394,374 \$1,701,591	\$408,666 \$13,921 \$156,676 \$375,11* \$439,05; \$622,896 \$65,87* \$38,85; \$1,083,544 \$2,65; \$63,31; \$2,25; \$394,374 \$1,701,59*
280446 280447 280448 280451 280452 280453 280455 280455 280457 280458 280460 280461 280462 280466 280467 283301 285184 287449	BAY SPRINGS TEL CO BRUCE TEL CO - MS CALHOUN CITY TEL CO DECATUR TEL CO - MS DELTA TEL CO ALLTEL MISSISSIPPI FRANKLIN TEL CO - MS FULTON TEL CO GEORGETOWN TEL CO LAKESIDE TEL. CO. CENTURYTEL - N. MISS FRONTIER-MISSISSIPPI NOXAPATER TEL CO MOUND BAYOU TEL & CO SLEDGE TEL CO SOUTHEAST MS TEL CO SO CENTRAL BELL-MS MYRTLE TEL CO MISSOURI	\$1,738,249 \$0 \$0 \$0 \$836,765 \$1,195,758 \$1,139,600 \$115,960 \$110,058 \$2,793,138 \$0 \$283,542 \$2,526 \$192,309 \$2,058 \$1,008,119 \$8,917,541 \$2,952	\$1,594,788 \$0 \$368,091 \$1,028,520 \$1,375,263 \$1,329,576 \$312,276 \$131,844 \$3,344,184 \$0 \$246,360 \$2,24,184 \$6,528 \$1,354,320 \$7,000,044 \$9,600	\$1,634,664 \$55,704 \$601,608 \$0 \$1,500,444 \$1,717,095 \$2,491,584 \$0 \$263,484 \$155,412 \$4,121,775 \$0 \$135,324 \$10,608 \$253,248 \$9,012 \$1,545,741 \$6,741,129 \$11,748	\$408,666 \$13,926 \$140,805 \$0 \$375,111 \$399,936 \$622,896 \$0 \$65,871 \$38,853 \$942,291 \$0 \$33,831 \$2,652 \$63,312 \$2,253 \$371,208 \$1,650,258 \$2,937	\$408,666 \$13,926 \$147,447 \$0 \$375,111 \$439,053 \$622,896 \$0 \$65,871 \$38,853 \$1,012,386 \$0 \$33,831 \$2,652 \$63,312 \$2,253 \$385,785 \$1,687,689 \$2,937	\$408,666 \$13,926 \$156,678 \$0 \$375,111 \$439,053 \$622,896 \$0 \$65,871 \$38,853 \$1,083,549 \$0 \$33,831 \$2,652 \$63,312 \$2,253 \$394,374 \$1,701,591 \$2,937	\$408,666 \$13,926 \$156,676 \$375,111 \$439,053 \$622,896 \$05,871 \$38,853 \$1,083,546 \$33,831 \$2,655 \$63,312 \$2,253 \$394,374 \$1,701,591 \$2,937
280446 280447 280448 280451 280452 280452 280455 280456 280456 280460 280461 280462 280466 280467 283301 285184 287449	BAY SPRINGS TEL CO BRUCE TEL CO - MS CALHOUN CITY TEL CO DECATUR TEL CO - MS DELTA TEL CO ALLTEL MISSISSIPPI FRANKLIN TEL CO - MS FULTON TEL CO GEORGETOWN TEL CO LAKESIDE TEL. CO. CENTURYTEL - N. MISS FRONTIER-MISSISSIPPI NOXAPATER TEL CO MOUND BAYOU TEL & CO SLEDGE TEL CO SOUTHEAST MS TEL CO SOUTHEAST MS TEL CO SO CENTRAL BELL-MS MYRTLE TEL CO MISSOURI BPS TEL CO	\$1,738,249 \$0 \$0 \$0 \$836,765 \$1,195,758 \$1,139,600 \$115,960 \$110,058 \$2,793,138 \$0 \$283,542 \$2,526 \$192,309 \$2,058 \$1,008,119 \$8,917,541 \$2,952 \$29,578,017 \$110,382	\$1,594,788 \$0 \$368,091 \$0 \$1,028,520 \$1,375,263 \$1,329,576 \$0 \$312,276 \$131,844 \$3,344,184 \$3,344,184 \$6,528 \$1,354,320 \$7,000,044 \$9,600 \$33,166,833 \$106,932	\$1,634,664 \$55,704 \$601,608 \$1,500,444 \$1,717,095 \$2,491,584 \$0 \$263,484 \$155,412 \$4,121,775 \$0 \$135,324 \$10,608 \$253,248 \$9,012 \$1,545,741 \$6,741,129 \$11,748	\$408,666 \$13,926 \$140,805 \$375,111 \$399,936 \$622,896 \$0 \$65,871 \$38,853 \$942,291 \$0 \$33,831 \$2,652 \$63,312 \$2,253 \$371,208 \$1,650,258 \$2,937 \$9,635,670 \$110,232	\$408,666 \$13,926 \$147,447 \$375,111 \$439,053 \$622,896 \$0 \$65,871 \$38,853 \$1,012,386 \$0 \$33,831 \$2,652 \$63,312 \$2,253 \$385,785 \$1,687,689 \$2,937 \$10,346,028 \$137,001	\$408,666 \$13,926 \$156,678 \$0 \$375,111 \$439,053 \$622,896 \$0 \$65,871 \$38,853 \$1,083,549 \$0 \$33,831 \$2,652 \$63,312 \$2,253 \$394,374 \$1,701,591 \$2,937	\$408,666 \$13,92( \$156,67( \$375,11' \$439,05: \$622,89( \$65,87' \$33,83' \$2,65: \$1,083,54( \$33,83' \$2,65: \$33,437' \$394,37' \$2,93' \$9,918,85(
280446 280447 280448 280451 280452 280453 280455 280455 280457 280458 280460 280460 280461 280462 280462 280464 280467 283301 285318 287449	BAY SPRINGS TEL CO BRUCE TEL CO - MS CALHOUN CITY TEL CO DECATUR TEL CO - MS DELTA TEL CO ALLTEL MISSISSIPPI FRANKLIN TEL CO - MS FULTON TEL CO GEORGETOWN TEL CO LAKESIDE TEL. CO. CENTURYTEL - N. MISS FRONTIER-MISSISSIPPI NOXAPATER TEL CO MOUND BAYOU TEL & CO SLEDGE TEL CO SOUTHEAST MS TEL CO SO CENTRAL BELL-MS MYRTLE TEL CO MISSOURI BPS TEL CO CASS COUNTY TEL CO	\$1,738,249 \$0 \$0 \$0 \$0 \$836,765 \$1,195,758 \$1,139,600 \$110,058 \$2,793,138 \$2,823,542 \$2,526 \$192,309 \$2,058 \$1,008,119 \$8,917,541 \$2,952 \$29,578,017 \$110,382 \$152,796	\$1,594,788 \$0 \$368,091 \$0 \$1,028,520 \$1,375,263 \$1,329,576 \$0 \$312,276 \$131,844 \$3,344,184 \$3,344,184 \$6,528 \$1,354,320 \$7,000,044 \$9,600 \$33,166,833 \$106,932 \$927,585	\$1,634,664 \$55,704 \$601,608 \$0 \$1,500,444 \$1,717,095 \$2,491,584 \$0 \$263,484 \$155,412 \$4,121,775 \$135,324 \$10,608 \$253,248 \$9,012 \$1,545,741 \$6,741,129 \$11,748 \$39,819,414 \$548,937 \$1,626,276	\$408,666 \$13,926 \$140,805 \$0 \$375,111 \$399,936 \$622,896 \$0 \$65,871 \$38,853 \$942,291 \$33,831 \$2,652 \$63,312 \$2,253 \$371,208 \$1,650,258 \$2,937 \$9,635,670 \$110,232 \$406,569	\$408,666 \$13,926 \$147,447 \$0 \$375,111 \$439,053 \$622,896 \$0 \$65,871 \$38,853 \$1,012,386 \$0 \$33,831 \$2,652 \$63,312 \$2,253 \$385,785 \$1,687,689 \$2,937 \$10,346,028 \$137,001 \$406,569	\$408,666 \$13,926 \$156,678 \$0 \$375,111 \$439,053 \$622,896 \$0 \$65,871 \$38,853 \$1,083,549 \$33,831 \$2,652 \$63,312 \$2,253 \$394,374 \$1,701,591 \$2,937 \$9,918,858 \$150,852 \$406,569	\$408,666 \$13,92( \$156,67) \$375,11' \$439,05' \$622,89( \$65,87' \$38,85' \$1,083,54' \$2,65' \$63,31' \$2,25' \$394,37' \$1,701,59' \$2,93' \$9,918,85i \$150,85' \$406,566
280446 280447 280448 280451 280452 280453 280455 280455 280456 280457 280466 280466 280467 283046 283466 283466 28	BAY SPRINGS TEL CO BRUCE TEL CO - MS CALHOUN CITY TEL CO DECATUR TEL CO - MS DELTA TEL CO ALLTEL MISSISSIPPI FRANKLIN TEL CO - MS FULTON TEL CO GEORGETOWN TEL CO LAKESIDE TEL. CO. CENTURYTEL - N. MISS FRONTIER-MISSISSIPPI NOXAPATER TEL CO MOUND BAYOU TEL & CO SETEN TEL CO SOUTHEAST MS TEL CO SO CENTRAL BELL-MS MYRTLE TEL CO MISSOURI BPS TEL CO CASS COUNTY TEL CO GTE NORTH INC MO	\$1,738,249 \$0 \$0 \$0 \$836,765 \$1,195,758 \$1,139,600 \$110,058 \$2,793,138 \$0 \$283,542 \$2,526 \$192,309 \$2,058 \$1,008,119 \$8,917,541 \$2,952 \$29,578,017 \$110,382 \$152,796 \$1,354,799	\$1,594,788 \$0 \$368,091 \$0 \$1,028,520 \$1,375,263 \$1,329,576 \$312,276 \$131,844 \$3,344,184 \$0,00 \$246,360 \$244,184 \$6,528 \$1,354,320 \$7,000,044 \$9,600 \$33,166,833 \$106,932 \$927,585 \$4,040,088	\$1,634,664 \$55,704 \$601,608 \$0 \$1,500,444 \$1,717,095 \$2,491,584 \$0 \$263,484 \$155,412 \$4,121,775 \$0 \$135,324 \$10,608 \$253,248 \$9,012 \$1,545,741 \$6,741,129 \$11,748 \$39,819,414 \$548,937 \$1,626,276 \$6,758,685	\$408,666 \$13,926 \$140,805 \$0 \$375,111 \$399,936 \$622,896 \$0 \$65,871 \$38,853 \$942,291 \$0 \$33,831 \$2,652 \$63,312 \$2,253 \$371,208 \$1,650,258 \$2,937 \$9,635,670 \$110,232 \$406,569 \$1,413,006	\$408,666 \$13,926 \$147,447 \$0 \$375,111 \$439,053 \$622,896 \$0 \$65,871 \$38,853 \$1,012,386 \$0 \$33,831 \$2,652 \$63,312 \$2,253 \$385,785 \$1,687,689 \$2,937 \$10,346,028 \$137,001 \$406,569 \$1,848,303	\$408,666 \$13,926 \$156,678 \$0 \$375,111 \$439,053 \$622,896 \$0 \$65,871 \$38,853 \$1,083,549 \$0 \$33,831 \$2,652 \$63,312 \$2,253 \$394,374 \$1,701,591 \$2,937 \$9,918,858 \$150,852 \$406,569 \$1,748,688	\$408,666 \$13,924 \$156,676 \$375,11* \$439,053 \$622,896 \$65,87* \$38,853 \$1,083,544 \$33,83* \$2,652 \$63,312 \$2,252 \$394,374 \$1,701,59* \$2,933 \$9,918,856 \$150,855 \$406,566 \$1,748,688
280446 280447 280448 280451 280452 280453 280455 280455 280457 280458 280460 280461 280462 280466 280467 283301 285184 287449	BAY SPRINGS TEL CO BRUCE TEL CO - MS CALHOUN CITY TEL CO DECATUR TEL CO -MS DELTA TEL CO -MS DELTA TEL CO ALLTEL MISSISSIPPI FRANKLIN TEL CO - MS FULTON TEL CO GEORGETOWN TEL CO LAKESIDE TEL. CO. CENTURYTEL - N. MISS FRONTIER-MISSISSIPPI NOXAPATER TEL CO MOUND BAYOU TEL & CO SLEDGE TEL CO SMITHVILLE TEL CO SO CENTRAL BELL-MS MYRTLE TEL CO MISSOURI BPS TEL CO CASS COUNTY TEL CO GTE NORTH INC MO IAMO TEL CO - MS	\$1,738,249 \$0 \$0 \$0 \$0 \$836,765 \$1,195,758 \$1,139,600 \$110,058 \$2,793,138 \$2,823,542 \$2,526 \$192,309 \$2,058 \$1,008,119 \$8,917,541 \$2,952 \$29,578,017 \$110,382 \$152,796	\$1,594,788 \$0 \$368,091 \$0 \$1,028,520 \$1,375,263 \$1,329,576 \$0 \$312,276 \$131,844 \$3,344,184 \$3,344,184 \$6,528 \$1,354,320 \$7,000,044 \$9,600 \$33,166,833 \$106,932 \$927,585	\$1,634,664 \$55,704 \$601,608 \$0 \$1,500,444 \$1,717,095 \$2,491,584 \$0 \$263,484 \$155,412 \$4,121,775 \$135,324 \$10,608 \$253,248 \$9,012 \$1,545,741 \$6,741,129 \$11,748 \$39,819,414 \$548,937 \$1,626,276	\$408,666 \$13,926 \$140,805 \$0 \$375,111 \$399,936 \$622,896 \$0 \$65,871 \$38,853 \$942,291 \$33,831 \$2,652 \$63,312 \$2,253 \$371,208 \$1,650,258 \$2,937 \$9,635,670 \$110,232 \$406,569	\$408,666 \$13,926 \$147,447 \$0 \$375,111 \$439,053 \$622,896 \$0 \$65,871 \$38,853 \$1,012,386 \$0 \$33,831 \$2,652 \$63,312 \$2,253 \$385,785 \$1,687,689 \$2,937 \$10,346,028 \$137,001 \$406,569	\$408,666 \$13,926 \$156,678 \$0 \$375,111 \$439,053 \$622,896 \$0 \$65,871 \$38,853 \$1,083,549 \$33,831 \$2,652 \$63,312 \$2,253 \$394,374 \$1,701,591 \$2,937 \$9,918,858 \$150,852 \$406,569	\$408,666 \$13,92( \$156,67) \$375,11' \$439,05' \$622,89( \$65,87' \$38,85' \$1,083,54' \$2,65' \$63,31' \$2,25' \$394,37' \$1,701,59' \$2,93' \$9,918,85i \$150,85' \$406,566
280446 280447 280448 280451 280452 280453 280455 280455 280457 280458 280460 280461 280462 280467 283301 285184 287449 TOTAL 420463 420472 421186 421206	BAY SPRINGS TEL CO BRUCE TEL CO - MS CALHOUN CITY TEL CO DECATUR TEL CO - MS DELTA TEL CO ALLTEL MISSISSIPPI FRANKLIN TEL CO - MS FULTON TEL CO GEORGETOWN TEL CO LAKESIDE TEL. CO. CENTURYTEL - N. MISS FRONTIER-MISSISSIPPI NOXAPATER TEL CO MOUND BAYOU TEL & CO SUITHVILLE TEL CO SOUTHEAST MS TEL CO SO CENTRAL BELL-MS MYRTLE TEL CO MISSOURI BPS TEL CO CASS COUNTY TEL CO GTE NORTH INC MO IMOSOURI (CONT.)	\$1,738,249 \$0 \$0 \$0 \$836,765 \$1,195,758 \$1,139,600 \$115,960 \$110,058 \$2,793,138 \$0 \$283,542 \$2,526 \$192,309 \$2,058 \$1,008,119 \$8,917,541 \$2,952 \$2,952 \$2,952 \$2,952 \$2,952 \$2,952 \$2,578,017 \$110,382 \$1,52,796 \$1,354,799 \$86,786	\$1,594,788 \$0 \$368,091 \$1,028,520 \$1,375,263 \$1,329,576 \$312,276 \$131,844 \$3,344,184 \$0 \$246,360 \$2,24,184 \$6,528 \$1,354,320 \$7,000,044 \$9,600 \$33,166,833 \$106,932 \$927,585 \$4,040,088 \$38,076	\$1,634,664 \$55,704 \$601,608 \$0 \$1,500,444 \$1,717,095 \$2,491,584 \$0 \$263,484 \$155,412 \$4,121,775 \$0 \$135,324 \$10,608 \$253,248 \$9,012 \$1,545,741 \$6,741,129 \$11,748 \$39,819,414 \$548,937 \$1,626,276 \$6,758,685 \$41,748	\$408,666 \$13,926 \$140,805 \$0 \$375,111 \$399,936 \$622,896 \$0 \$65,871 \$38,853 \$942,291 \$0 \$33,831 \$2,652 \$63,312 \$2,253 \$371,208 \$1,650,258 \$2,937 \$9,635,670 \$110,232 \$406,569 \$1,413,006 \$10,437	\$408,666 \$13,926 \$147,447 \$0 \$375,111 \$439,053 \$622,896 \$0 \$65,871 \$38,853 \$1,012,386 \$0 \$33,831 \$2,652 \$63,312 \$2,253 \$385,785 \$1,687,689 \$2,937 \$10,346,028 \$137,001 \$406,569 \$1,848,303 \$10,437	\$408,666 \$13,926 \$156,678 \$0 \$375,111 \$439,053 \$622,896 \$0 \$65,871 \$38,853 \$1,083,549 \$0 \$33,831 \$2,652 \$63,312 \$2,253 \$394,374 \$1,701,591 \$2,937 \$9,918,858 \$150,852 \$406,569 \$1,748,688 \$10,437	\$408,66 \$13,92 \$156,67 \$375,11 \$439,05 \$622,89 \$65,87 \$38,85 \$1,083,54 \$33,83 \$2,655 \$33,43 \$2,25 \$394,37 \$1,701,59 \$2,93 \$9,918,85 \$150,85 \$150,85 \$17,48,68 \$10,43
280446 280447 280448 280445 280451 280452 280453 280455 280457 280458 280460 280461 280462 280466 280467 28301 285184 287449 TOTAL 420463 420472 421186 421759	BAY SPRINGS TEL CO BRUCE TEL CO - MS CALHOUN CITY TEL CO DECATUR TEL CO - MS DELTA TEL CO ALLTEL MISSISSIPPI FRANKLIN TEL CO - MS FULTON TEL CO GEORGETOWN TEL CO LAKESIDE TEL. CO. CENTURYTEL - N. MISS FRONTIER-MISSISSIPPI NOXAPATER TEL CO MOUND BAYOU TEL & CO SMITHVILLE TEL CO SOUTHEAST MS TEL CO SO CENTRAL BELL-MS MYRTLE TEL CO MISSOURI BPS TEL CO CASS COUNTY TEL CO GTE NORTH INC MO IAMO TEL CO - MO MISSOURI (CONT.) CRAW-KAN TEL COOP-MO	\$1,738,249 \$0 \$0 \$0 \$0 \$836,765 \$1,195,758 \$1,139,600 \$110,058 \$2,793,138 \$2,793,138 \$2,526 \$192,309 \$2,058 \$1,008,119 \$8,917,541 \$2,952 \$29,578,017 \$110,382 \$152,796 \$1,354,799 \$1,354,799 \$1,354,799 \$1,354,799 \$1,354,799 \$1,354,799 \$1,354,799	\$1,594,788 \$0 \$368,091 \$0 \$1,028,520 \$1,375,263 \$1,329,576 \$0 \$312,276 \$131,844 \$3,344,184 \$3,344,184 \$6,528 \$1,354,320 \$7,000,044 \$9,600 \$33,166,833 \$106,932 \$927,585 \$4,040,088 \$38,076 \$68,880	\$1,634,664 \$55,704 \$601,608 \$0 \$1,500,444 \$1,717,095 \$2,491,584 \$0 \$263,484 \$155,412 \$4,121,775 \$135,324 \$10,608 \$253,248 \$9,012 \$1,545,741 \$6,741,129 \$11,748 \$39,819,414 \$548,937 \$1,626,276 \$6,758,685 \$41,748	\$408,666 \$13,926 \$140,805 \$0 \$375,111 \$399,936 \$622,896 \$0 \$65,871 \$38,853 \$942,291 \$0 \$33,831 \$2,652 \$63,312 \$2,253 \$371,208 \$1,650,258 \$2,937 \$9,635,670 \$110,232 \$406,569 \$1,413,006 \$10,437	\$408,666 \$13,926 \$147,447 \$0 \$375,111 \$439,053 \$622,896 \$0 \$65,871 \$38,853 \$1,012,386 \$0 \$0 \$33,831 \$2,652 \$63,312 \$2,253 \$385,785 \$1,687,689 \$2,937 \$10,346,028 \$137,001 \$406,569 \$1,848,303 \$10,437 \$19,185	\$408,666 \$13,926 \$156,678 \$0 \$375,111 \$439,053 \$622,896 \$0 \$65,871 \$38,853 \$1,083,549 \$0 \$33,831 \$2,652 \$63,312 \$2,253 \$394,374 \$1,701,591 \$2,937 \$9,918,858 \$150,852 \$406,569 \$1,748,688 \$10,437	\$408,66 \$13,92 \$156,67, \$375,11 \$439,05; \$622,89 \$65,87 \$38,85; \$1,083,54; \$2,25; \$63,31; \$2,25; \$394,37; \$1,701,59 \$2,93; \$150,85; \$406,56; \$1,748,68; \$10,43;
280446 280447 280448 2804451 280452 280453 280454 280457 280456 280466 280466 280466 280467 283301 285184 287449 287449 287449	BAY SPRINGS TEL CO BRUCE TEL CO - MS CALHOUN CITY TEL CO DECATUR TEL CO - MS DELTA TEL CO - MS DELTA TEL CO ALLTEL MISSISSIPPI FRANKLIN TEL CO - MS FULTON TEL CO GEORGETOWN TEL CO LAKESIDE TEL. CO. CENTURYTEL - N. MISS FRONTIER-MISSISSIPPI NOXAPATER TEL CO MOUND BAYOU TEL & CO SLEDGE TEL CO SOUTHEAST MS TEL CO SO CENTRAL BELL-MS MYRTLE TEL CO MISSOURI BPS TEL CO CASS COUNTY TEL CO GTE NORTH INC MO IAMO TEL CO - MO MISSOURI (CONT.) CRAW-KAN TEL COOP-MO KS ST DBA GTE E. MO	\$1,738,249 \$0 \$0 \$0 \$0 \$836,765 \$1,195,758 \$1,139,600 \$110,058 \$2,793,138 \$0 \$283,542 \$2,526 \$192,309 \$2,058 \$1,008,119 \$8,917,541 \$2,952 \$29,578,017 \$110,382 \$152,796 \$1,354,799 \$86,786	\$1,594,788 \$0 \$368,091 \$0 \$1,028,520 \$1,375,263 \$1,329,576 \$0 \$312,276 \$131,844 \$3,344,184 \$3,344,184 \$6,528 \$1,354,320 \$7,000,044 \$9,600 \$33,166,833 \$106,932 \$927,585 \$4,040,088 \$38,076	\$1,634,664 \$55,704 \$601,608 \$0 \$1,500,444 \$1,717,095 \$2,491,584 \$155,412 \$4,121,775 \$135,324 \$10,608 \$253,248 \$9,012 \$1,545,741 \$6,741,129 \$11,748 \$39,819,414 \$548,937 \$1,626,276 \$6,758,685 \$41,748	\$408,666 \$13,926 \$140,805 \$0 \$375,111 \$399,936 \$622,896 \$0 \$65,871 \$38,853 \$942,291 \$2,652 \$63,312 \$2,253 \$371,208 \$1,650,258 \$2,937 \$9,635,670 \$110,232 \$406,569 \$1,413,006 \$10,437	\$408,666 \$13,926 \$147,447 \$0 \$375,111 \$439,053 \$622,896 \$0 \$65,871 \$38,853 \$1,012,386 \$0 \$33,831 \$2,652 \$63,312 \$2,253 \$385,785 \$1,687,689 \$2,937 \$10,346,028 \$11,37,001 \$406,569 \$1,848,303 \$10,437	\$408,666 \$13,926 \$156,678 \$0 \$375,111 \$439,053 \$622,896 \$0 \$65,871 \$38,853 \$1,083,549 \$0 \$33,831 \$2,652 \$63,312 \$2,253 \$394,374 \$1,701,591 \$2,937 \$9,918,858 \$150,852 \$406,569 \$1,748,688 \$10,437	\$408,66 \$13,92 \$156,67 \$375,11 \$439,05 \$622,89 \$65,87 \$38,85 \$1,083,54 \$33,83 \$2,25 \$63,31 \$2,25 \$394,37 \$1,701,59 \$2,93 \$9,918,85 \$406,56 \$1,748,68 \$10,43
280446 280447 280448 280445 280451 280452 280453 280455 280457 280458 280460 280461 280462 280466 280467 28301 285184 287449 TOTAL 420463 420472 421186 421759	BAY SPRINGS TEL CO BRUCE TEL CO - MS CALHOUN CITY TEL CO DECATUR TEL CO - MS DELTA TEL CO ALLTEL MISSISSIPPI FRANKLIN TEL CO - MS FULTON TEL CO GEORGETOWN TEL CO LAKESIDE TEL. CO. CENTURYTEL - N. MISS FRONTIER-MISSISSIPPI NOXAPATER TEL CO MOUND BAYOU TEL & CO SMITHVILLE TEL CO SOUTHEAST MS TEL CO SO CENTRAL BELL-MS MYRTLE TEL CO MISSOURI BPS TEL CO CASS COUNTY TEL CO GTE NORTH INC MO IAMO TEL CO - MO MISSOURI (CONT.) CRAW-KAN TEL COOP-MO	\$1,738,249 \$0 \$0 \$0 \$0 \$836,765 \$1,195,758 \$1,139,600 \$110,058 \$2,793,138 \$2,793,138 \$2,526 \$192,309 \$2,058 \$1,008,119 \$8,917,541 \$2,952 \$29,578,017 \$110,382 \$152,796 \$1,354,799 \$1,354,799 \$1,354,799 \$1,354,799 \$1,354,799 \$1,354,799 \$1,354,799	\$1,594,788 \$0 \$368,091 \$0 \$1,028,520 \$1,375,263 \$1,329,576 \$0 \$312,276 \$131,844 \$3,344,184 \$3,344,184 \$6,528 \$1,354,320 \$7,000,044 \$9,600 \$33,166,833 \$106,932 \$927,585 \$4,040,088 \$38,076 \$68,880	\$1,634,664 \$55,704 \$601,608 \$0 \$1,500,444 \$1,717,095 \$2,491,584 \$0 \$263,484 \$155,412 \$4,121,775 \$135,324 \$10,608 \$253,248 \$9,012 \$1,545,741 \$6,741,129 \$11,748 \$39,819,414 \$548,937 \$1,626,276 \$6,758,685 \$41,748	\$408,666 \$13,926 \$140,805 \$0 \$375,111 \$399,936 \$622,896 \$0 \$65,871 \$38,853 \$942,291 \$0 \$33,831 \$2,652 \$63,312 \$2,253 \$371,208 \$1,650,258 \$2,937 \$9,635,670 \$110,232 \$406,569 \$1,413,006 \$10,437	\$408,666 \$13,926 \$147,447 \$0 \$375,111 \$439,053 \$622,896 \$0 \$65,871 \$38,853 \$1,012,386 \$0 \$0 \$33,831 \$2,652 \$63,312 \$2,253 \$385,785 \$1,687,689 \$2,937 \$10,346,028 \$137,001 \$406,569 \$1,848,303 \$10,437 \$19,185	\$408,666 \$13,926 \$156,678 \$0 \$375,111 \$439,053 \$622,896 \$0 \$65,871 \$38,853 \$1,083,549 \$0 \$33,831 \$2,652 \$63,312 \$2,253 \$394,374 \$1,701,591 \$2,937 \$9,918,858 \$150,852 \$406,569 \$1,748,688 \$10,437	\$408,66 \$13,92 \$156,67 \$375,11 \$439,05 \$622,89 \$65,87 \$38,85 \$1,083,54 \$33,83 \$2,65 \$63,31 \$2,25 \$394,37 \$1,701,59 \$2,93 \$9,918,85 \$10,685 \$10,43 \$10,43
280446 280447 280448 2804451 280452 280453 280455 280455 280456 280456 280466 280466 280466 280466 280467 283301 285184 287449 TOTAL 420463 420472 421186 421206	BAY SPRINGS TEL CO BRUCE TEL CO - MS CALHOUN CITY TEL CO DECATUR TEL CO - MS DELTA TEL CO - MS DELTA TEL CO ALLTEL MISSISSIPPI FRANKLIN TEL CO - MS FULTON TEL CO GEORGETOWN TEL CO LAKESIDE TEL. CO. CENTURYTEL - N. MISS FRONTIER-MISSISSIPPI NOXAPATER TEL CO MOUND BAYOU TEL & CO SLEDGE TEL CO SMITHVILLE TEL CO SOUTHEAST MS TEL CO SO CENTRAL BELL-MS MYRTLE TEL CO MISSOURI BPS TEL CO CASS COUNTY TEL CO GTE NORTH INC MO IAMO TEL CO - MO MISSOURI (CONT.) CRAW-KAN TEL COOP-MO KS ST DBA GTE E. MO MOKAN DIAL INC-MO	\$1,738,249 \$0 \$0 \$0 \$836,765 \$1,195,758 \$1,139,600 \$110,058 \$2,793,138 \$0 \$283,542 \$2,526 \$192,309 \$2,058 \$1,008,119 \$8,917,541 \$2,952 \$29,578,017 \$110,382 \$152,796 \$1,354,799 \$86,786	\$1,594,788 \$0 \$368,091 \$0 \$1,028,520 \$1,375,263 \$1,329,576 \$312,276 \$131,844 \$3,344,184 \$0 \$246,360 \$246,360 \$224,184 \$6,528 \$1,354,320 \$7,000,044 \$9,600 \$33,166,833 \$106,932 \$927,585 \$4,040,088 \$38,076	\$1,634,664 \$55,704 \$601,608 \$0 \$1,500,444 \$1,717,095 \$2,491,584 \$0 \$263,484 \$155,412 \$4,121,775 \$0 \$135,324 \$10,608 \$253,248 \$9,012 \$1,545,741 \$6,741,129 \$11,748 \$39,819,414 \$548,937 \$1,626,276 \$6,758,685 \$41,748	\$408,666 \$13,926 \$140,805 \$0 \$375,111 \$399,936 \$622,896 \$0 \$65,871 \$38,853 \$942,291 \$0 \$33,831 \$2,652 \$63,312 \$2,253 \$371,208 \$1,650,258 \$2,937 \$9,635,670 \$110,232 \$406,569 \$1,413,006 \$10,437	\$408,666 \$13,926 \$147,447 \$0 \$375,111 \$439,053 \$622,896 \$0 \$65,871 \$38,853 \$1,012,386 \$0 \$33,831 \$2,652 \$63,312 \$2,253 \$385,785 \$1,687,689 \$2,937 \$10,346,028 \$137,001 \$406,569 \$1,848,303 \$10,437	\$408,666 \$13,926 \$156,678 \$0 \$375,111 \$439,053 \$622,896 \$0 \$65,871 \$38,853 \$1,083,549 \$0 \$33,831 \$2,652 \$63,312 \$2,253 \$394,374 \$1,701,591 \$2,937 \$9,918,858 \$150,852 \$406,569 \$1,748,688 \$10,437	\$408,66 \$13,92 \$156,67 \$375,11 \$439,05 \$622,89 \$55,83 \$35,83 \$1,083,54 \$33,83 \$2,65 \$63,31 \$2,25 \$394,37 \$1,701,59 \$2,93 \$9,918,85 \$150,85 \$406,56 \$1,748,68 \$10,43 \$19,18 \$125,40 \$53,63 \$619,68
280446 280447 280448 280445 280453 280454 280455 280456 280457 280458 280460 280461 280461 280461 285466 280467 283301 285184 287449 TOTAL 420472 421186 421759 421789 421789 421846	BAY SPRINGS TEL CO BRUCE TEL CO - MS CALHOUN CITY TEL CO DECATUR TEL CO - MS DELTA TEL CO - MS DELTA TEL CO ALLTEL MISSISSIPPI FRANKLIN TEL CO - MS FULTON TEL CO GEORGETOWN TEL CO LAKESIDE TEL. CO. CENTURYTEL - N. MISS FRONTIER-MISSISSIPPI NOXAPATER TEL CO MOUND BAYOU TEL & CO SLEDGE TEL CO SMITHVILLE TEL CO SO CENTRAL BELL-MS MYRTLE TEL CO MISSOURI BPS TEL CO CASS COUNTY TEL CO GTE NORTH INC MO IAMO TEL CO - MO MISSOURI (CONT.) CRAW-KAN TEL COOP-MO KS ST DBA GTE E. MO MOKAN DIAL INC-MO CONT MO DBA GTE MO CONT MO DBA GTE MO	\$1,738,249 \$0 \$0 \$0 \$836,765 \$1,195,758 \$1,139,600 \$110,058 \$2,793,138 \$0 \$283,542 \$2,526 \$192,309 \$2,058 \$1,008,119 \$8,917,541 \$2,952 \$29,578,017 \$110,332 \$152,796 \$1,354,799 \$86,786	\$1,594,788 \$0 \$368,091 \$1,028,520 \$1,375,263 \$1,375,263 \$1,329,576 \$312,276 \$131,844 \$3,344,184 \$0 \$246,360 \$224,184 \$6,528 \$1,354,320 \$7,000,044 \$9,600 \$33,166,833 \$106,932 \$927,585 \$4,040,088 \$38,076	\$1,634,664 \$55,704 \$601,608 \$0 \$1,500,444 \$1,717,095 \$2,491,584 \$155,412 \$4,121,775 \$0 \$135,324 \$10,608 \$253,248 \$9,012 \$1,545,741 \$6,741,129 \$11,748 \$39,819,414 \$548,937 \$1,626,276 \$6,758,685 \$41,748	\$408,666 \$13,926 \$140,805 \$0 \$375,111 \$399,936 \$622,896 \$0 \$65,871 \$38,853 \$942,291 \$0 \$33,831 \$2,652 \$63,312 \$2,253 \$371,208 \$1,650,258 \$2,937 \$9,635,670 \$110,232 \$406,569 \$1,413,006 \$10,437	\$408,666 \$13,926 \$147,447 \$0 \$375,111 \$439,053 \$622,896 \$0 \$65,871 \$38,853 \$1,012,386 \$0 \$33,831 \$2,662 \$63,312 \$2,253 \$385,785 \$1,687,689 \$2,937 \$10,346,028 \$137,001 \$406,569 \$1,848,303 \$10,437	\$408,666 \$13,926 \$156,678 \$0 \$375,111 \$439,053 \$622,896 \$0 \$65,871 \$38,853 \$1,083,549 \$0 \$33,831 \$2,652 \$63,312 \$2,253 \$394,374 \$1,701,591 \$2,937 \$9,918,858 \$150,852 \$406,569 \$1,748,688 \$10,437 \$19,185 \$125,400 \$53,637 \$619,683	\$408,66 \$13,92 \$156,67 \$375,11 \$439,05 \$622,89 \$65,87 \$38,85 \$1,083,54 \$33,83 \$2,65 \$63,31 \$2,25 \$394,37 \$1,701,59 \$2,93 \$9,918,85 \$406,56 \$1,748,68 \$10,43 \$19,18 \$125,40 \$53,63 \$61,68 \$33,66
280446 280447 280448 2804451 280452 280453 280455 280455 280456 280457 280466 280467 283046 280466 280467 283301 285184 287449 287449 28186 421206 421759 421759 421789 421866 421866 421866	BAY SPRINGS TEL CO BRUCE TEL CO - MS CALHOUN CITY TEL CO DECATUR TEL CO - MS DELTA TEL CO - MS DELTA TEL CO ALLTEL MISSISSIPPI FRANKLIN TEL CO - MS FULTON TEL CO GEORGETOWN TEL CO LAKESIDE TEL. CO. CENTURYTEL - N. MISS FRONTIER-MISSISSIPPI NOXAPATER TEL CO MOUND BAYOU TEL & CO SLEDGE TEL CO SMITHVILLE TEL CO SO CENTRAL BELL-MS MYRTLE TEL CO MISSOURI BPS TEL CO CASS COUNTY TEL CO GTE NORTH INC MO IAMO TEL CO - MO MISSOURI CONT.) CRAW-KAN TEL COOP-MO KS ST DBA GTE E. MO MOKAN DIAL INC-MO CONT MO DBA GTE MO ALMA TEL CO CHARITON VALLEY TEL CITIZENS TEL CO - MO	\$1,738,249 \$0 \$0 \$0 \$0 \$836,765 \$1,195,758 \$1,139,600 \$110,058 \$2,793,138 \$0 \$2,835,42 \$2,526 \$192,309 \$2,058 \$1,008,119 \$8,917,541 \$2,952 \$29,578,017 \$110,382 \$152,796 \$1,354,799 \$86,786 \$1,354,799 \$86,786 \$1,354,799 \$1	\$1,594,788 \$0 \$368,091 \$1,028,520 \$1,375,263 \$1,329,576 \$312,276 \$131,844 \$3,344,184 \$6,528 \$1,354,320 \$7,000,044 \$9,600 \$33,166,833 \$106,932 \$927,585 \$4,040,088 \$38,076 \$68,880 \$604,728 \$235,056 \$1,974,768 \$10,899 \$3,211,704 \$584,892	\$1,634,664 \$55,704 \$601,608 \$0 \$1,500,444 \$1,717,095 \$2,491,584 \$0 \$263,484 \$155,412 \$4,121,775 \$0 \$135,324 \$10,608 \$253,248 \$9,012 \$1,545,741 \$6,741,129 \$11,748 \$39,819,414 \$548,937 \$1,626,276 \$6,758,685 \$41,748 \$76,740 \$501,600 \$214,548 \$2,478,732 \$12,240 \$3,434,100 \$603,756	\$408,666 \$13,926 \$140,805 \$0 \$375,111 \$399,936 \$622,896 \$0 \$65,871 \$38,853 \$942,291 \$2,652 \$63,312 \$2,253 \$371,208 \$1,650,258 \$2,937 \$9,635,670 \$110,232 \$406,569 \$1,413,006 \$10,437 \$19,185 \$125,400 \$53,637 \$619,683 \$3,083 \$3,083 \$1,650,258 \$1,650,258 \$1,650,258 \$1,650,258 \$1,650,258 \$1,650,258 \$1,650,258 \$1,650,258 \$1,650,258 \$1,650,258 \$1,650,258 \$1,650,258 \$1,650,258 \$1,650,258 \$1,650,258 \$1,650,258 \$1,650,258 \$1,650,258	\$408,666 \$13,926 \$147,447 \$0 \$375,111 \$439,053 \$622,896 \$0 \$65,871 \$38,853 \$1,012,386 \$0 \$33,831 \$2,652 \$63,312 \$2,253 \$385,785 \$1,687,689 \$2,937 \$10,346,028 \$1,848,303 \$10,437 \$19,185 \$125,400 \$53,637 \$619,683 \$3,080 \$1,685 \$	\$408,666 \$13,926 \$156,678 \$0 \$375,111 \$439,053 \$622,896 \$0 \$65,871 \$38,853 \$1,083,549 \$33,831 \$2,652 \$63,312 \$2,253 \$394,374 \$1,701,591 \$2,937 \$9,918,858 \$150,852 \$406,569 \$1,748,688 \$10,437 \$19,185 \$125,400 \$53,637 \$619,683 \$3,083 \$3,083 \$1,761,939	\$408,66 \$13,92 \$156,67 \$375,11 \$439,05 \$622,89 \$65,87 \$38,85 \$1,083,54 \$33,83 \$2,65 \$63,31 \$2,25 \$394,37 \$1,701,59 \$2,93 \$9,918,85 \$10,85 \$406,56 \$1,748,68 \$10,43 \$19,18 \$125,40 \$53,63 \$619,68 \$3,06 \$858,52 \$150,93
280446 280447 280448 2804451 280452 280453 280455 280456 280456 280466 280466 280466 280466 280466 280466 280466 280466 280467 283301 285184 287449 277AL 420472 421186 421206 421789 421789 421866 421866 421866	BAY SPRINGS TEL CO BRUCE TEL CO - MS CALHOUN CITY TEL CO DECATUR TEL CO - MS DELTA TEL CO ALLTEL MISSISSIPPI FRANKLIN TEL CO - MS FULTON TEL CO GEORGETOWN TEL CO LAKESIDE TEL. CO. CENTURYTEL - N. MISS FRONTIER-MISSISSIPPI NOXAPATER TEL CO MOUND BAYOU TEL & CO SLEDGE TEL CO SMITHVILLE TEL CO SOUTHEAST MS TEL CO SO CENTRAL BELL-MS MYRTLE TEL CO MISSOURI BPS TEL CO CASS COUNTY TEL CO GTE NORTH INC MO IAMO TEL CO - MO MISSOURI (CONT.) CRAW-KAN TEL COOP-MO KS ST DBA GTE E. MO MOKAN DIAL INC-MO CONT MO DBA GTE MO ALMA TEL CO CHARITON VALLEY TEL CITIZENS TEL CO - MO OZARK TEL CO	\$1,738,249 \$0 \$0 \$0 \$0 \$836,765 \$1,195,758 \$1,139,600 \$110,058 \$2,793,138 \$0 \$283,542 \$2,526 \$192,309 \$2,058 \$1,008,119 \$8,917,541 \$2,952 \$152,796 \$1,354,799 \$86,786 \$1,08,133 \$624,780 \$1,08,175 \$110,382 \$152,796 \$1,354,799 \$86,786 \$1,354,799 \$86,786 \$1,936 \$1,	\$1,594,788 \$0 \$368,091 \$1,028,520 \$1,375,263 \$1,329,576 \$312,276 \$131,844 \$3,344,184 \$6,528 \$1,354,320 \$7,000,044 \$9,600 \$33,166,833 \$106,932 \$927,585 \$4,040,088 \$38,076 \$68,880 \$68,880 \$604,728 \$235,056 \$1,974,768 \$10,896 \$3,211,704 \$584,892 \$146,352	\$1,634,664 \$55,704 \$601,608 \$0 \$1,500,444 \$1,717,095 \$2,491,584 \$155,412 \$4,121,775 \$0 \$135,324 \$10,608 \$253,248 \$9,012 \$1,545,741 \$6,741,129 \$11,748 \$39,819,414 \$548,937 \$1,626,276 \$6,758,685 \$41,748 \$76,740 \$501,600 \$214,548 \$2,478,732 \$12,240 \$3,434,100 \$603,756 \$429,726	\$408,666 \$13,926 \$140,805 \$0 \$375,111 \$399,936 \$622,896 \$0 \$65,871 \$38,853 \$942,291 \$0 \$33,831 \$2,652 \$63,312 \$2,253 \$371,208 \$1,650,258 \$2,937 \$9,635,670 \$110,232 \$406,569 \$1,413,006 \$10,437 \$19,185 \$125,400 \$53,637 \$619,683 \$3,060 \$858,525 \$150,939 \$82,242	\$408,666 \$13,926 \$147,447 \$0 \$375,111 \$439,053 \$622,896 \$0 \$65,871 \$38,853 \$1,012,386 \$0 \$33,831 \$2,652 \$63,312 \$2,253 \$385,785 \$1,687,689 \$2,937 \$10,346,028 \$137,001 \$406,569 \$1,848,303 \$10,437 \$19,185 \$125,400 \$53,637 \$619,683 \$3,060 \$858,525 \$150,939 \$82,242	\$408,666 \$13,926 \$156,678 \$0 \$375,111 \$439,053 \$622,896 \$0 \$65,871 \$38,853 \$1,083,549 \$0 \$33,831 \$2,652 \$63,312 \$2,253 \$394,374 \$1,701,591 \$2,937 \$9,918,858 \$150,852 \$406,569 \$1,748,688 \$10,437 \$19,185 \$125,400 \$53,637 \$619,683 \$3,060 \$858,525 \$150,939 \$132,621	\$408,66 \$13,92 \$156,67 \$375,11 \$439,05 \$622,89 \$65,87 \$38,85 \$1,083,54 \$33,83 \$2,65 \$63,31 \$2,25 \$394,37 \$1,701,59 \$2,93 \$9,918,85 \$10,85 \$406,56 \$1,748,68 \$10,43 \$125,40 \$53,63 \$619,68 \$3,06 \$858,52 \$150,93 \$132,62
280446 280447 280448 2804451 280452 280453 280455 280456 280457 280458 280460 280460 280461 280462 280466 280467 283301 285184 287449 TOTAL 420463 421759 421789 421789 421864 421866 421864 421866 421874	BAY SPRINGS TEL CO BRUCE TEL CO - MS CALHOUN CITY TEL CO DECATUR TEL CO - MS DELTA TEL CO - MS DELTA TEL CO ALLTEL MISSISSIPPI FRANKLIN TEL CO - MS FULTON TEL CO GEORGETOWN TEL CO LAKESIDE TEL. CO. CENTURYTEL - N. MISS FRONTIER-MISSISSIPPI NOXAPATER TEL CO MOUND BAYOU TEL & CO SLEDGE TEL CO SMITHVILLE TEL CO SO CENTRAL BELL-MS MYRTLE TEL CO MISSOURI BPS TEL CO CASS COUNTY TEL CO GTE NORTH INC MO IAMO TEL CO - MO MISSOURI (CONT.) CRAW-KAN TEL COOP-MO KS ST DBA GTE E. MO MOKAN DIAL INC-MO CONT MO DBA GTE MO ALMA TEL CO CHARITON VALLEY TEL CITIZENS TEL CO - MO OZARK TEL CO ELLINGTON TEL CO	\$1,738,249 \$0 \$0 \$0 \$0 \$0 \$836,765 \$1,195,758 \$1,139,600 \$115,960 \$110,058 \$2,793,138 \$0 \$283,542 \$2,526 \$192,309 \$2,058 \$1,008,119 \$8,917,541 \$2,952 \$29,578,017 \$110,382 \$152,796 \$1,354,799 \$86,786 \$1,354,799 \$86,786 \$1,354,799 \$86,786 \$1,354,799 \$1,544,799 \$1,5	\$1,594,788 \$0 \$368,091 \$1,028,520 \$1,375,263 \$1,375,263 \$1,329,576 \$131,844 \$3,344,184 \$3,344,184 \$6,528 \$1,354,320 \$7,000,044 \$9,600 \$33,166,833 \$106,932 \$927,585 \$4,040,088 \$38,076 \$68,880 \$604,728 \$1,974,768 \$10,896 \$1,974,768 \$10,896 \$3,211,704 \$584,892 \$146,352 \$50,172	\$1,634,664 \$55,704 \$601,608 \$0 \$1,500,444 \$1,717,095 \$2,491,584 \$155,412 \$4,121,775 \$0 \$135,324 \$10,608 \$253,248 \$9,012 \$1,545,741 \$6,741,129 \$11,748 \$39,819,414 \$548,937 \$1,626,276 \$6,758,685 \$41,748 \$2,478,732 \$12,240 \$3,434,100 \$603,756 \$429,726 \$60,804	\$408,666 \$13,926 \$140,805 \$0 \$375,111 \$399,936 \$622,896 \$0 \$65,871 \$38,853 \$942,291 \$0 \$33,831 \$2,652 \$63,312 \$2,253 \$371,208 \$1,650,258 \$2,937 \$9,635,670 \$110,232 \$406,569 \$1,413,006 \$10,437 \$19,185 \$125,400 \$53,637 \$619,683 \$3,060 \$858,525 \$150,939 \$82,242 \$15,201	\$408,666 \$13,926 \$147,447 \$0 \$375,111 \$439,053 \$622,896 \$0 \$65,871 \$38,853 \$1,012,386 \$0 \$33,831 \$2,652 \$63,312 \$2,253 \$385,785 \$1,687,689 \$2,937 \$10,346,028 \$137,001 \$406,569 \$1,848,303 \$10,437 \$19,185 \$125,400 \$53,637 \$619,683 \$3,060 \$858,525 \$150,939 \$82,242 \$15,201	\$408,666 \$13,926 \$156,678 \$0 \$375,111 \$439,053 \$622,896 \$0 \$65,871 \$38,853 \$1,083,549 \$0 \$33,831 \$2,652 \$63,312 \$2,253 \$394,374 \$1,701,591 \$2,937 \$9,918,858 \$150,852 \$406,569 \$1,748,688 \$10,437 \$19,185 \$125,400 \$858,525 \$150,683 \$33,060 \$858,525 \$150,939 \$132,621 \$15,201	\$408,66 \$13,92 \$156,67 \$375,11 \$439,05 \$622,89 \$65,87 \$38,85 \$1,083,54 \$33,83 \$2,65 \$63,31 \$2,25 \$394,37 \$1,701,59 \$2,93 \$9,918,85 \$150,85 \$406,56 \$1,748,68 \$10,43 \$1125,40 \$53,63 \$619,68 \$3,06 \$858,52 \$150,93 \$132,62 \$15,20
280446 280447 280448 2804451 280452 280453 280455 280456 280457 280458 280460 280461 280462 280466 280467 283301 285184 287449 TOTAL 420463 420472 421186 421759 421789 421897 421860 421864 421864 421864 421874 421874 421874 421874 421874 421876	BAY SPRINGS TEL CO BRUCE TEL CO - MS CALHOUN CITY TEL CO DECATUR TEL CO - MS DELTA TEL CO ALLTEL MISSISSIPPI FRANKLIN TEL CO - MS FULTON TEL CO GEORGETOWN TEL CO LAKESIDE TEL. CO. CENTURYTEL - N. MISS FRONTIER-MISSISSIPPI NOXAPATER TEL CO MOUND BAYOU TEL & CO SITHAT TEL CO SOUTHEAST MS TEL CO SOUTHEAST MS TEL CO SO CENTRAL BELL-MS MYRTLE TEL CO MISSOURI BPS TEL CO CASS COUNTY TEL CO GTE NORTH INC MO IAMO TEL CO - MO MISSOURI (CONT.) CRAW-KAN TEL COOP-MO KS ST DBA GTE E. MO MOKAN DIAL INC-MO CONT MO DBA GTE MO ALMA TEL CO CHARITON VALLEY TEL CITIZENS TEL CO FARBER TEL CO FARBER TEL CO FARBER TEL CO	\$1,738,249 \$0 \$0 \$0 \$0 \$836,765 \$1,195,758 \$1,139,600 \$110,058 \$2,793,138 \$0 \$283,542 \$2,526 \$192,309 \$2,058 \$1,008,119 \$8,917,541 \$2,952 \$29,578,017 \$110,382 \$152,796 \$1,354,799 \$86,786 \$1,354,799 \$86,786 \$1,354,799 \$1,	\$1,594,788 \$0 \$368,091 \$0 \$1,028,520 \$1,375,263 \$1,329,576 \$131,844 \$3,344,184 \$3,344,184 \$6,528 \$1,354,320 \$7,000,044 \$9,600 \$33,166,833 \$106,932 \$927,585 \$4,040,088 \$38,076 \$68,880 \$604,728 \$235,056 \$1,974,766 \$1,974,766 \$1,974,766 \$1,974,768 \$1,058,800 \$3,211,704 \$584,892 \$146,352 \$50,172 \$12,408	\$1,634,664 \$55,704 \$601,608 \$0 \$1,500,444 \$1,717,095 \$2,491,584 \$0 \$263,484 \$155,412 \$4,121,775 \$135,324 \$10,608 \$253,248 \$9,012 \$1,545,741 \$6,741,129 \$11,748 \$39,819,414 \$548,937 \$1,626,276 \$6,758,685 \$41,748 \$76,740 \$501,600 \$214,548 \$2,478,732 \$1,240 \$3,434,100 \$603,756 \$429,726 \$60,804 \$13,524	\$408,666 \$13,926 \$140,805 \$0 \$375,111 \$399,936 \$622,896 \$0 \$65,871 \$38,853 \$942,291 \$2,652 \$63,312 \$2,652 \$63,312 \$2,253 \$371,208 \$1,650,258 \$2,2937 \$9,635,670 \$110,232 \$406,569 \$1,413,006 \$10,437 \$19,185 \$125,400 \$53,637 \$619,683 \$619,683 \$82,242 \$15,201 \$3,381	\$408,666 \$13,926 \$147,447 \$0 \$375,111 \$439,053 \$622,896 \$0 \$65,871 \$38,853 \$1,012,386 \$0 \$33,831 \$2,652 \$63,312 \$2,253 \$385,785 \$1,687,689 \$2,937 \$10,346,028 \$1,348,303 \$10,437 \$19,185 \$125,400 \$53,637 \$19,185 \$125,400 \$53,637 \$19,185 \$125,400 \$53,637 \$19,185 \$125,400 \$53,637 \$19,185 \$125,400 \$53,637 \$19,185 \$125,400 \$53,637 \$19,185 \$125,400 \$53,637 \$13,080 \$53,637 \$15,093 \$82,242 \$15,201 \$33,881	\$408,666 \$13,926 \$156,678 \$0 \$375,111 \$439,053 \$622,896 \$0 \$65,871 \$38,853 \$1,083,549 \$2,652 \$63,312 \$2,253 \$394,374 \$1,701,591 \$2,937 \$9,918,858 \$150,852 \$406,569 \$1,748,688 \$10,437 \$19,185 \$125,400 \$53,637 \$619,638 \$150,638 \$1	\$408,66 \$13,92 \$156,67 \$ \$375,11 \$439,05 \$622,89 \$65,87 \$33,83 \$1,083,54 \$33,83 \$2,65 \$63,31 \$2,25 \$394,37 \$1,701,59 \$2,93 \$9,918,85 \$406,56 \$1,748,68 \$10,43 \$150,85
280446 280447 280448 2804451 280452 280453 280455 280456 280457 280458 280460 280461 280466 280467 283301 285184 287449 281866 421759 421759 421789 421866 421866 421866 421876	BAY SPRINGS TEL CO BRUCE TEL CO - MS CALHOUN CITY TEL CO DECATUR TEL CO - MS DELTA TEL CO - MS DELTA TEL CO ALLTEL MISSISSIPPI FRANKLIN TEL CO - MS FULTON TEL CO GEORGETOWN TEL CO LAKESIDE TEL. CO. CENTURYTEL - N. MISS FRONTIER-MISSISSIPPI NOXAPATER TEL CO MOUND BAYOU TEL & CO SLEDGE TEL CO SOUTHEAST MS TEL CO SOUTHEAST MS TEL CO SO CENTRAL BELL-MS MYRTLE TEL CO MISSOURI BPS TEL CO CASS COUNTY TEL CO GTE NORTH INC MO IAMO TEL CO - MO MISSOURI (CONT.) CRAW-KAN TEL COOP-MO KS ST DBA GTE E. MO MOKAN DIAL INC-MO CONT MO DBA GTE MO ALMA TEL CO CHARITON VALLEY TEL CITIZENS TEL CO FARBER TEL CO FARBER TEL CO FARBER TEL CO FIDELITY TEL CO FIDELITY TEL CO	\$1,738,249 \$0 \$0 \$0 \$0 \$836,765 \$1,195,758 \$1,139,600 \$115,960 \$110,058 \$2,793,138 \$0 \$283,542 \$2,526 \$192,309 \$2,058 \$1,008,119 \$8,917,541 \$2,952 \$29,578,017 \$110,382 \$152,796 \$1,354,799 \$86,786 \$108,133 \$624,780 \$71,936 \$3,622,268 \$19,339 \$2,672,291 \$399,701 \$158,805 \$103,346 \$23,982 \$758,834	\$1,594,788 \$0 \$368,091 \$0 \$1,028,520 \$1,375,263 \$1,329,576 \$0 \$312,276 \$131,844 \$3,344,184 \$6,528 \$1,354,320 \$7,000,044 \$9,600 \$33,166,833 \$106,932 \$927,585 \$4,040,088 \$38,076 \$68,880 \$604,728 \$235,056 \$1,974,768 \$1,0896 \$3,211,704 \$584,892 \$1,074,768 \$3,91,1704 \$584,892 \$1,040,352 \$50,172 \$12,408 \$539,136	\$1,634,664 \$55,704 \$601,608 \$0 \$1,500,444 \$1,717,095 \$2,491,584 \$0 \$263,484 \$155,412 \$4,121,775 \$0 \$135,324 \$10,608 \$253,248 \$9,012 \$1,545,741 \$6,741,129 \$11,748 \$39,819,414 \$548,937 \$1,626,276 \$6,758,685 \$41,748 \$76,740 \$501,600 \$214,548 \$2,478,732 \$12,240 \$3,434,100 \$603,756 \$429,726 \$60,804 \$13,524 \$284,544	\$408,666 \$13,926 \$140,805 \$0 \$375,111 \$399,936 \$622,896 \$0 \$65,871 \$38,853 \$942,291 \$2,652 \$63,312 \$2,253 \$371,208 \$1,650,258 \$2,2937 \$9,635,670 \$110,232 \$406,569 \$1,413,006 \$10,437 \$19,185 \$125,400 \$53,637 \$619,683 \$33,831 \$125,400 \$53,637 \$619,683 \$33,831 \$125,400 \$10,437	\$408,666 \$13,926 \$147,447 \$0 \$375,111 \$439,053 \$622,896 \$0 \$65,871 \$38,853 \$1,012,386 \$0 \$33,831 \$2,652 \$63,312 \$2,253 \$385,785 \$1,687,689 \$2,937 \$10,346,028 \$137,001 \$406,569 \$1,848,303 \$10,437 \$19,185 \$125,400 \$53,637 \$619,683 \$30,680 \$858,525 \$150,939 \$82,242 \$15,201 \$3,381 \$71,136	\$408,666 \$13,926 \$156,678 \$0 \$375,111 \$439,053 \$622,896 \$0 \$65,871 \$38,853 \$1,083,549 \$2,652 \$63,312 \$2,253 \$394,374 \$1,701,591 \$2,937 \$9,918,858 \$150,852 \$406,569 \$1,748,688 \$10,437 \$19,185 \$125,400 \$53,637 \$619,683 \$36,060 \$858,525 \$150,939 \$132,621 \$15,201 \$3,381 \$71,136	\$408,66 \$13,92 \$156,67 \$375,11 \$439,05 \$622,89 \$65,87 \$38,85 \$1,083,54 \$33,83 \$2,65 \$63,31 \$2,25 \$334,37 \$1,701,59 \$2,93 \$9,918,85 \$150,85 \$406,56 \$1,748,68 \$10,43 \$19,18 \$125,40 \$53,63 \$31,62 \$15,09 \$15,0
280446 280447 280448 2804451 280452 280453 280455 280456 280457 280458 280460 280466 280467 283046 280467 28331 285184 220472 421486 421206 280466 280467 283301 285184 287449	BAY SPRINGS TEL CO BRUCE TEL CO - MS CALHOUN CITY TEL CO DECATUR TEL CO - MS DELTA TEL CO - MS DELTA TEL CO ALLTEL MISSISSIPPI FRANKLIN TEL CO - MS FULTON TEL CO GEORGETOWN TEL CO LAKESIDE TEL. CO. CENTURYTEL - N. MISS FRONTIER-MISSISSIPPI NOXAPATER TEL CO MOUND BAYOU TEL & CO SEDGE TEL CO SMITHVILLE TEL CO SOUTHEAST MS TEL CO SO CENTRAL BELL-MS MYRTLE TEL CO MISSOURI BPS TEL CO CASS COUNTY TEL CO GTE NORTH INC MO IAMO TEL CO - MO MISSOURI BOSOURI CONT.) CRAW-KAN TEL COOP-MO KS ST DBA GTE E. MO MOKAN DIAL INC-MO CONT MO DBA GTE MO ALMA TEL CO CHARITON VALLEY TEL CITIZENS TEL CO - MO OZARK TEL CO ELLINGTON TEL CO FARBER TEL CO FARBER TEL CO FIDELITY TEL CO ALLTEL MISSOURI	\$1,738,249 \$0 \$0 \$0 \$0 \$836,765 \$1,195,758 \$1,139,600 \$110,058 \$2,793,138 \$0 \$283,542 \$2,526 \$192,309 \$2,058 \$1,008,119 \$8,917,541 \$8,917,541 \$2,952 \$29,578,017 \$110,382 \$152,796 \$1,354,799 \$86,786 \$108,133 \$624,780 \$71,936 \$3,622,268 \$19,339 \$2,672,291 \$399,701 \$158,805 \$103,346 \$23,982 \$758,834 \$4,848,554	\$1,594,788 \$0 \$368,091 \$1,028,520 \$1,375,263 \$1,329,576 \$312,276 \$131,844 \$3,344,184 \$6,528 \$1,354,320 \$7,000,044 \$9,600 \$33,166,833 \$106,932 \$927,585 \$4,040,088 \$38,076 \$68,880 \$604,728 \$235,056 \$1,974,768 \$10,932	\$1,634,664 \$55,704 \$601,608 \$0 \$1,500,444 \$1,717,095 \$2,491,584 \$0 \$263,484 \$155,412 \$4,121,775 \$10,608 \$253,248 \$9,012 \$1,545,741 \$6,741,129 \$11,748 \$39,819,414 \$548,937 \$1,626,276 \$6,758,685 \$41,748 \$76,740 \$501,600 \$214,548 \$2,478,732 \$12,240 \$3,434,100 \$603,756 \$429,726 \$60,804 \$13,524 \$284,544 \$6,692,946	\$408,666 \$13,926 \$140,805 \$0 \$375,111 \$399,936 \$622,896 \$0 \$65,871 \$38,853 \$942,291 \$2,652 \$63,312 \$2,253 \$371,208 \$1,650,258 \$2,937 \$9,635,670 \$110,232 \$406,569 \$1,413,006 \$10,437 \$19,185 \$125,400 \$53,637 \$619,683 \$3,060 \$858,525 \$150,939 \$82,242 \$15,201 \$3,381 \$771,136 \$1,651,722	\$408,666 \$13,926 \$147,447 \$0 \$375,111 \$439,053 \$622,896 \$0 \$65,871 \$38,853 \$1,012,386 \$0 \$33,831 \$2,652 \$63,312 \$2,253 \$385,785 \$1,687,689 \$1,848,303 \$10,437 \$19,185 \$1,254,00 \$53,637 \$619,683 \$3,060 \$858,525 \$150,939 \$82,242 \$15,201 \$3,381 \$71,136 \$1,680,408	\$408,666 \$13,926 \$156,678 \$0 \$375,111 \$439,053 \$622,896 \$62,871 \$38,853 \$1,083,549 \$3,383 \$1,083,549 \$2,652 \$63,312 \$2,253 \$394,374 \$1,701,591 \$2,937 \$9,918,858 \$150,852 \$406,569 \$1,748,688 \$10,437 \$19,185 \$125,400 \$53,637 \$619,683 \$3,060 \$858,525 \$150,939 \$132,621 \$15,201 \$3,381 \$71,136 \$1,680,408	\$408,66 \$13,92 \$156,67 \$375,11 \$439,05 \$622,89 \$65,87 \$38,85 \$1,083,54 \$33,83 \$2,25 \$63,31 \$2,25 \$33,83 \$1,701,59 \$2,93 \$9,918,85 \$150,85 \$406,56 \$1,748,68 \$10,43 \$15,40 \$53,63 \$619,68 \$3,30 \$15,20 \$3,33 \$132,62 \$15,20 \$3,33 \$132,62 \$15,20 \$3,33 \$113,62 \$1,113 \$1,680,40
280446 280447 280448 2804451 280452 280453 280455 280456 280457 280458 280460 280461 280462 280466 280467 283301 285184 287449 TOTAL 420472 421789 421789 421807 421866 421866 421864 421865 421876 421885 421885 421885 421886	BAY SPRINGS TEL CO BRUCE TEL CO - MS CALHOUN CITY TEL CO DECATUR TEL CO - MS DELTA TEL CO - MS DELTA TEL CO ALLTEL MISSISSIPPI FRANKLIN TEL CO - MS FULTON TEL CO GEORGETOWN TEL CO LAKESIDE TEL. CO. CENTURYTEL - N. MISS FRONTIER-MISSISSIPPI NOXAPATER TEL CO MOUND BAYOU TEL & CO SLEDGE TEL CO SMITHVILLE TEL CO SOUTHEAST MS TEL CO SO CENTRAL BELL-MS MYRTLE TEL CO MISSOURI BPS TEL CO GASS COUNTY TEL CO GTE NORTH INC MO IAMO TEL CO - MO MISSOURI (CONT.) CRAW-KAN TEL COOP-MO KS ST DBA GTE E. MO MOKAN DIAL INC-MO CONT MO DBA GTE MO ALMA TEL CO CHARITON VALLEY TEL CITIZENS TEL CO - MO OZARK TEL CO FARBER TEL CO FIDELITY TEL CO ALLTEL MISSOURI GOODMAN TEL CO ALLTEL MISSOURI GOODMAN TEL CO	\$1,738,249 \$0 \$0 \$0 \$0 \$836,765 \$1,195,758 \$1,139,600 \$110,058 \$2,793,138 \$0 \$283,542 \$2,526 \$192,309 \$2,058 \$1,008,119 \$8,917,541 \$2,952 \$152,796 \$1,354,799 \$86,786 \$108,133 \$624,780 \$71,936 \$3,622,268 \$193,39,701 \$158,805 \$103,346 \$23,982 \$758,834 \$4,848,554 \$195,290	\$1,594,788 \$0 \$368,091 \$0 \$1,028,520 \$1,375,263 \$1,329,576 \$312,276 \$131,844 \$3,344,184 \$3,344,184 \$6,528 \$1,354,320 \$7,000,044 \$9,600 \$33,166,833 \$106,932 \$927,585 \$4,040,088 \$38,076 \$68,880 \$68,880 \$68,800 \$235,056 \$1,974,768 \$10,896 \$3,211,704 \$584,892 \$146,352 \$50,172 \$12,408 \$539,136 \$6,344,304 \$146,196	\$1,634,664 \$55,704 \$601,608 \$0 \$1,500,444 \$1,717,095 \$2,491,584 \$155,412 \$4,121,775 \$0 \$135,324 \$10,608 \$253,248 \$9,012 \$1,545,741 \$6,741,129 \$11,748 \$39,819,414 \$548,937 \$1,626,276 \$6,758,685 \$41,748 \$76,740 \$501,600 \$214,548 \$2,478,732 \$12,240 \$3,434,100 \$603,756 \$429,726 \$60,804 \$13,525 \$284,544 \$6,692,946 \$178,356	\$408,666 \$13,926 \$140,805 \$0 \$375,111 \$399,936 \$622,896 \$622,896 \$33,853 \$942,291 \$0 \$33,831 \$2,652 \$63,312 \$2,253 \$371,208 \$1,650,258 \$2,937 \$9,635,670 \$110,232 \$406,569 \$1,413,006 \$10,437 \$19,185 \$125,400 \$53,637 \$619,683 \$3,060 \$155,637 \$155,637 \$15	\$408,666 \$13,926 \$147,447 \$0 \$375,111 \$439,053 \$622,896 \$0 \$65,871 \$38,853 \$1,012,386 \$0 \$33,831 \$2,652 \$63,312 \$2,253 \$385,785 \$1,687,689 \$2,937 \$10,346,028 \$137,001 \$406,569 \$1,848,303 \$10,437 \$19,185 \$125,400 \$53,637 \$619,683 \$3,060 \$55,637 \$619,683 \$3,060 \$55,637 \$619,683 \$3,060 \$55,637 \$619,683 \$3,060 \$55,637 \$619,683 \$3,060 \$55,637 \$619,683 \$3,060 \$55,637 \$619,683 \$3,060 \$55,637 \$619,683 \$3,060 \$55,637 \$619,683 \$3,060 \$55,637 \$619,683 \$3,060 \$55,637 \$619,683 \$3,060 \$55,637 \$619,683 \$3,060 \$55,637 \$619,683 \$3,060 \$55,637 \$619,683 \$3,060 \$55,637 \$619,683 \$3,060 \$55,637 \$619,683 \$3,060 \$55,637 \$619,683 \$3,060 \$55,637 \$619,683 \$3,060 \$55,525 \$150,939 \$62,242 \$15,201 \$3,381 \$71,136 \$1,680,408 \$44,589	\$408,666 \$13,926 \$156,678 \$0 \$375,111 \$439,053 \$622,896 \$0 \$65,871 \$38,853 \$1,083,549 \$0 \$33,831 \$2,652 \$63,312 \$2,253 \$394,374 \$1,701,591 \$2,937 \$9,918,858 \$150,852 \$406,569 \$1,748,688 \$10,437 \$19,185 \$125,400 \$53,300 \$53,500 \$53,300 \$53,500 \$53	\$408,66 \$13,92 \$156,67; \$375,11 \$439,05; \$622,89 \$7 \$38,85; \$1,083,54; \$1,701,59 \$2,25; \$394,37; \$1,701,59 \$2,93; \$150,85; \$406,56; \$1,748,68; \$10,43; \$150,85; \$150,93; \$150,85; \$150,93; \$150,
280446 280447 280448 2804451 280452 280453 280455 280455 280456 280457 280466 280461 280462 280466 280467 280463 420472 421186 421206 421759 421789 421789 421807 421864 421865 421864 421864 421864 421874 421876 421886 421886 421887	BAY SPRINGS TEL CO BRUCE TEL CO - MS CALHOUN CITY TEL CO DECATUR TEL CO - MS DELTA TEL CO - MS DELTA TEL CO ALLTEL MISSISSIPPI FRANKLIN TEL CO - MS FULTON TEL CO GEORGETOWN TEL CO LAKESIDE TEL. CO. CENTURYTEL - N. MISS FRONTIER-MISSISSIPPI NOXAPATER TEL CO MOUND BAYOU TEL & CO SITTURYTEL - STORM SOUTHEAST MS TEL CO SOUTHEAST MS TEL CO SO CENTRAL BELL-MS MYRTLE TEL CO MISSOURI BPS TEL CO CASS COUNTY TEL CO GTE NORTH INC MO IAMO TEL CO - MO MISSOURI (CONT.) CRAW-KAN TEL COOP-MO KS ST DBA GTE E. MO MOKAN DIAL INC-MO CONT MO DBA GTE MO ALMA TEL CO CHARITON VALLEY TEL CITIZENS TEL CO - MO OZARK TEL CO FARBER TEL CO FIDELITY TEL CO GRANBY TEL CO - MO GOODMAN TEL CO GRANBY TEL CO - MO GOODMAN TEL CO GRANBY TEL CO - MO	\$1,738,249 \$0 \$0 \$0 \$0 \$836,765 \$1,195,758 \$1,139,600 \$110,058 \$2,793,138 \$0 \$283,542 \$2,526 \$192,309 \$2,058 \$1,008,119 \$8,917,541 \$2,952 \$29,578,017 \$110,382 \$152,796 \$1,354,799 \$86,786 \$1,354,799 \$86,786 \$1,354,799 \$1,	\$1,594,788 \$0 \$368,091 \$1,028,520 \$1,375,263 \$1,329,576 \$131,844 \$3,344,184 \$3,344,184 \$6,528 \$1,354,320 \$7,000,044 \$9,600 \$33,166,833 \$106,932 \$927,585 \$4,040,088 \$38,076 \$1,700,044 \$1,000,0	\$1,634,664 \$55,704 \$601,608 \$0 \$1,500,444 \$1,717,095 \$2,491,584 \$0 \$263,484 \$155,412 \$4,121,775 \$135,324 \$10,608 \$253,248 \$9,012 \$1,545,741 \$6,741,129 \$11,748 \$39,819,414 \$548,937 \$1,626,276 \$6,758,685 \$41,748 \$76,740 \$501,600 \$214,548 \$2,478,732 \$12,240 \$3,434,100 \$603,756 \$429,726 \$60,804 \$13,524 \$284,544 \$6,692,446 \$178,356	\$408,666 \$13,926 \$140,805 \$0 \$375,111 \$399,936 \$622,896 \$0 \$65,871 \$38,853 \$942,291 \$0 \$33,831 \$2,652 \$63,312 \$2,253 \$371,208 \$1,650,258 \$2,937 \$9,635,670 \$110,232 \$406,569 \$1,413,006 \$10,437 \$19,185 \$125,400 \$53,637 \$619,683 \$3,060 \$858,525 \$150,939 \$82,242 \$15,201 \$3,381 \$71,136 \$1,651,722 \$44,589 \$0	\$408,666 \$13,926 \$147,447 \$0 \$375,111 \$439,053 \$622,896 \$0 \$65,871 \$38,853 \$1,012,386 \$0 \$0 \$33,831 \$2,652 \$63,312 \$2,253 \$385,785 \$1,687,689 \$2,937 \$10,346,028 \$137,001 \$406,569 \$1,848,303 \$10,437 \$19,185 \$125,400 \$53,637 \$619,683 \$3,060 \$858,525 \$150,939 \$82,242 \$15,201 \$3,381 \$71,136 \$1,680,408 \$44,589 \$0	\$408,666 \$13,926 \$156,678 \$0 \$375,111 \$439,053 \$622,896 \$0 \$65,871 \$38,853 \$1,083,549 \$0 \$33,831 \$2,652 \$63,312 \$2,253 \$394,374 \$1,701,591 \$2,937 \$9,918,858 \$150,852 \$406,569 \$1,748,688 \$10,437 \$19,185 \$125,400 \$53,637 \$619,683 \$3,060 \$858,525 \$150,932 \$132,621 \$132,621 \$132,621 \$132,621 \$132,621 \$132,621 \$132,621 \$132,621 \$132,621 \$132,621 \$132,621 \$132,621 \$144,589 \$0	\$408,66 \$13,92 \$156,67,67 \$375,11 \$439,05 \$622,89 \$65,87 \$38,85 \$1,083,54 \$33,83 \$2,65 \$63,31 \$2,25 \$394,37,\$1,701,59 \$2,93 \$9,918,85 \$406,56 \$1,748,68 \$10,43 \$150,85 \$10,85 \$10,85 \$150,85 \$150,85 \$150,85 \$150,85 \$150,85 \$150,85 \$150,85 \$150,85 \$17,48,68 \$10,43 \$19,18 \$125,40 \$13,06 \$13,06 \$13,06 \$13,06 \$13,06 \$13,06 \$15,09 \$150,09
280446 280447 280448 280445 280452 280453 280455 280456 280457 280458 280460 280461 280461 280462 280466 280467 283301 285184 287449 2775 421789 421789 421789 421866 421866 421866 421874 421866 421874 421886	BAY SPRINGS TEL CO BRUCE TEL CO - MS CALHOUN CITY TEL CO DECATUR TEL CO - MS DELTA TEL CO - MS DELTA TEL CO ALLTEL MISSISSIPPI FRANKLIN TEL CO - MS FULTON TEL CO GEORGETOWN TEL CO LAKESIDE TEL. CO. CENTURYTEL - N. MISS FRONTIER-MISSISSIPPI NOXAPATER TEL CO MOUND BAYOU TEL & CO SLEDGE TEL CO SMITHVILLE TEL CO SOUTHEAST MS TEL CO SO CENTRAL BELL-MS MYRTLE TEL CO MISSOURI BPS TEL CO GASS COUNTY TEL CO GTE NORTH INC MO IAMO TEL CO - MO MISSOURI (CONT.) CRAW-KAN TEL COOP-MO KS ST DBA GTE E. MO MOKAN DIAL INC-MO CONT MO DBA GTE MO ALMA TEL CO CHARITON VALLEY TEL CITIZENS TEL CO - MO OZARK TEL CO FARBER TEL CO FIDELITY TEL CO ALLTEL MISSOURI GOODMAN TEL CO ALLTEL MISSOURI GOODMAN TEL CO	\$1,738,249 \$0 \$0 \$0 \$0 \$836,765 \$1,195,758 \$1,139,600 \$110,058 \$2,793,138 \$0 \$283,542 \$2,526 \$192,309 \$2,058 \$1,008,119 \$8,917,541 \$2,952 \$152,796 \$1,354,799 \$86,786 \$108,133 \$624,780 \$71,936 \$3,622,268 \$193,39,701 \$158,805 \$103,346 \$23,982 \$758,834 \$4,848,554 \$195,290	\$1,594,788 \$0 \$368,091 \$0 \$1,028,520 \$1,375,263 \$1,329,576 \$312,276 \$131,844 \$3,344,184 \$3,344,184 \$6,528 \$1,354,320 \$7,000,044 \$9,600 \$33,166,833 \$106,932 \$927,585 \$4,040,088 \$38,076 \$68,880 \$68,880 \$68,800 \$235,056 \$1,974,768 \$10,896 \$3,211,704 \$584,892 \$146,352 \$50,172 \$12,408 \$539,136 \$6,344,304 \$146,196	\$1,634,664 \$55,704 \$601,608 \$0 \$1,500,444 \$1,717,095 \$2,491,584 \$155,412 \$4,121,775 \$0 \$135,324 \$10,608 \$253,248 \$9,012 \$1,545,741 \$6,741,129 \$11,748 \$39,819,414 \$548,937 \$1,626,276 \$6,758,685 \$41,748 \$76,740 \$501,600 \$214,548 \$2,478,732 \$12,240 \$3,434,100 \$603,756 \$429,726 \$60,804 \$13,525 \$284,544 \$6,692,946 \$178,356	\$408,666 \$13,926 \$140,805 \$0 \$375,111 \$399,936 \$622,896 \$622,896 \$33,853 \$942,291 \$0 \$33,831 \$2,652 \$63,312 \$2,253 \$371,208 \$1,650,258 \$2,937 \$9,635,670 \$110,232 \$406,569 \$1,413,006 \$10,437 \$19,185 \$125,400 \$53,637 \$619,683 \$3,060 \$155,637 \$155,637 \$15	\$408,666 \$13,926 \$147,447 \$0 \$375,111 \$439,053 \$622,896 \$0 \$65,871 \$38,853 \$1,012,386 \$0 \$33,831 \$2,652 \$63,312 \$2,253 \$385,785 \$1,687,689 \$2,937 \$10,346,028 \$137,001 \$406,569 \$1,848,303 \$10,437 \$19,185 \$125,400 \$53,637 \$619,683 \$3,060 \$55,637 \$619,683 \$3,060 \$55,637 \$619,683 \$3,060 \$55,637 \$619,683 \$3,060 \$55,637 \$619,683 \$3,060 \$55,637 \$619,683 \$3,060 \$55,637 \$619,683 \$3,060 \$55,637 \$619,683 \$3,060 \$55,637 \$619,683 \$3,060 \$55,637 \$619,683 \$3,060 \$55,637 \$619,683 \$3,060 \$55,637 \$619,683 \$3,060 \$55,637 \$619,683 \$3,060 \$55,637 \$619,683 \$3,060 \$55,637 \$619,683 \$3,060 \$55,637 \$619,683 \$3,060 \$55,637 \$619,683 \$3,060 \$55,637 \$619,683 \$3,060 \$55,525 \$150,939 \$62,242 \$15,201 \$3,381 \$71,136 \$1,680,408 \$44,589	\$408,666 \$13,926 \$156,678 \$0 \$375,111 \$439,053 \$622,896 \$0 \$65,871 \$38,853 \$1,083,549 \$0 \$33,831 \$2,652 \$63,312 \$2,253 \$394,374 \$1,701,591 \$2,937 \$9,918,858 \$150,852 \$406,569 \$1,748,688 \$10,437 \$19,185 \$125,400 \$53,300 \$53,500 \$53,300 \$53,500 \$53	\$408,66 \$13,92 \$156,67 \$375,11 \$439,05 \$622,89 \$65,87 \$38,85 \$1,083,54 \$33,83 \$2,65 \$63,31 \$2,25 \$394,37 \$1,701,59 \$2,93 \$9,918,85 \$150,85 \$406,56 \$1,748,68 \$10,43 \$150,65 \$1,748,68 \$10,43 \$150,65 \$1,748,68 \$10,43 \$150,65 \$1,748,68 \$10,43 \$150,65 \$150,65 \$1,748,68 \$10,43 \$150,65 \$1,748,68 \$10,43 \$150,65 \$1,748,68 \$10,43 \$150,65 \$1,748,68 \$10,43 \$10,4

Table 3.12 High Cost Loop Payment Projections By Study Area

ID Code	Study Area Name	1998 Total	1999 Total	2000 Total	2000 1st Quarter	2000 2nd Quarter	2000 3rd Quarter	2000 4th Quarter
	,							
421900	KLM TEL CO	\$75,620	\$44,532	\$49,728	\$12,432	\$12,432	\$12,432	\$12,432
421901 421908	KINGDOM TELEPHONE CO LE-RU TELEPHONE CO	\$871,228 \$488,616	\$714,768 \$512,328	\$701,760 \$729,420	\$175,440 \$182,355	\$175,440 \$182,355	\$175,440 \$182,355	\$175,440 \$182,355
421908	MCDONALD COUNTY TEL	\$5,952	\$618,756	\$469,164	\$117,291	\$117,291	\$117,291	\$102,330
	MARK TWAIN RURAL TEL	\$1,281,101	\$1,263,492	\$1,233,156	\$308,289	\$308,289	\$308,289	\$308,289
421917	MID-MISSOURI TEL CO	\$610,521	\$1,492,164	\$2,041,800	\$510,450	\$510,450	\$510,450	\$510,450
	MILLER TEL CO - MO	\$1,911	\$6,336	\$9,216	\$2,304	\$2,304	\$2,304	\$2,304
421922	CONTEL MO DBA GTE MO	\$5,962,455	\$2,612,100	\$3,688,254	\$979,488	\$1,196,814	\$755,976	\$755,976
421927	NEW FLORENCE TEL CO	\$14,681	\$12,348	\$13,560	\$3,390	\$3,390	\$3,390	\$3,390
	NEW LONDON TEL CO	\$131,469	\$159,270	\$176,190	\$43,602	\$44,196	\$44,196	\$44,196
	HOLWAY TEL CO	\$202,504	\$302,604	\$266,688	\$66,672	\$66,672	\$66,672	\$66,672
	NE MISSOURI RURAL	\$230,466	\$503,148	\$367,764	\$91,941	\$91,941	\$91,941	\$91,94
421932 421934	LATHROP TEL COMPANY ORCHARD FARM TEL CO	\$0 \$205,861	\$0 \$147,096	\$0 \$132,732	\$0 \$33,183	\$0 \$33,183	\$0 \$33,183	\$( \$33,18
421934	OREGON FARMERS MUT	\$1,110	\$1,476	\$5,724	\$1,431	\$1,431	\$1,431	\$1,43
421936	PEACE VALLEY TEL CO	\$16,897	\$11,424	\$13,020	\$3,255	\$3,255	\$3,255	\$3,25
421942	ROCK PORT TEL CO	\$6,249	\$21,804	\$44,172	\$11,043	\$11,043	\$11,043	\$11,04
421945	SENECA TEL CO	\$0	\$0	\$0	\$0	\$0	\$0	\$
421949	STEELVILLE TEL EXCH	\$737,476	\$1,067,112	\$1,265,916	\$316,479	\$316,479	\$316,479	\$316,47
421951	STOUTLAND TEL CO	\$325,057	\$549,138	\$732,606	\$181,887	\$183,573	\$183,573	\$183,57
421957	UTC OF MISSOURI	\$1,795,980	\$1,800,456	\$1,567,794	\$367,422	\$367,422	\$416,475	\$416,47
425213	SOUTHWESTERN BELL-MO	\$0	\$0	\$0	\$0	\$0	\$0	\$
TOTAL	MONTANA	\$23,467,678	\$25,146,267	\$25,776,324	\$6,564,849	\$6,365,445	\$6,423,015	\$6,423,01
	BLACKFOOT TEL COOP	\$1,269,068	\$1,413,828	\$2,016,960	\$504,240	\$504,240	\$504,240	\$504,24
482241	HOT SPRINGS TEL CO	\$138,868	\$216,204	\$192,876	\$48,219	\$48,219	\$48,219	\$48,21
482242	INTERBEL TEL COOP	\$1,490,591	\$1,465,308	\$1,485,756	\$371,439	\$371,439	\$371,439	\$371,43
482244	LINCOLN TEL CO INC	\$0	\$10,044	\$63,012	\$15,753	\$15,753	\$15,753	\$15,75
	MID-RIVERS TEL COOP	\$3,366,319	\$3,459,675	\$3,528,468	\$882,117	\$882,117	\$882,117	\$882,11
	NEMONT TEL COOP-MT	\$2,199,087	\$2,137,248	\$2,302,248	\$575,562	\$575,562	\$575,562	\$575,56
	NORTHERN TEL COOP	\$398,354	\$496,128	\$488,976	\$122,244	\$122,244	\$122,244	\$122,24
482249	CENTURYTEL-MONTANA	\$745,541	\$682,236	\$868,272	\$216,378	\$216,378	\$217,758	\$217,75
482250 482251	PROJECT TEL CO RANGE TEL COOP-MT	\$1,019,873 \$1,286,745	\$1,230,996 \$1,141,128	\$1,140,372 \$1,144,932	\$285,093 \$286,233	\$285,093 \$286,233	\$285,093 \$286,233	\$285,09 \$286,23
482252	RONAN TEL CO	\$1,280,745	\$1,141,120	\$1,144,932	\$280,233	\$280,233	\$280,233	\$200,23
482254	SOUTHERN MONTANA TEL	\$282,052	\$333,864	\$282,024	\$70,506	\$70,506	\$70,506	\$70,50
	3-RIVERS TEL COOP	\$3,541,313	\$3,581,028	\$3,985,332	\$977,031	\$977,031	\$1,015,635	\$1,015,63
482257	TRIANGLE TEL COOP	\$290,184	\$336,720	\$343,320	\$85,830	\$85,830	\$85,830	\$85,83
483308	CLARK FORK TELECOM	\$2,755,968	\$3,153,924	\$3,780,132	\$945,033	\$945,033	\$945,033	\$945,03
483310	CENTRAL MONTANA	\$2,200,454	\$2,184,708	\$2,255,004	\$563,751	\$563,751	\$563,751	\$563,75
484322	CITIZENS-MONTANA	\$1,170,066	\$1,615,536	\$1,363,380	\$340,845	\$340,845	\$340,845	\$340,84
485104	U S WEST, INC MT	\$1,313,197	\$1,687,692	\$535,260	\$274,575	\$75,171	\$92,757	\$92,75
				\$535,260 \$8,071,248	\$274,575 \$1,891,446	\$75,171 \$2,010,168	\$92,757 \$2,084,817	\$92,757 \$2,084,817
TOTAL 371186	U S WEST, INC MT	\$1,313,197	\$1,687,692 \$6,645,498 \$0	·	·		\$2,084,817 \$0	
TOTAL 371186 371516	U S WEST, INC MT  NEBRASKA GTE NORTH INC NE ARAPAHOE TEL CO	\$1,313,197 \$6,281,317 \$0 \$51,920	\$1,687,692 \$6,645,498 \$0 \$155,520	\$8,071,248 \$0 \$155,520	\$1,891,446 \$0 \$38,880	\$2,010,168 \$0 \$38,880	\$2,084,817 \$0 \$38,880	\$2,084,81 \$ \$38,88
TOTAL 371186 371516 371517	U S WEST, INC MT  NEBRASKA GTE NORTH INC NE ARAPAHOE TEL CO ARLINGTON TEL CO	\$1,313,197 \$6,281,317 \$0 \$51,920 \$154,462	\$1,687,692 \$6,645,498 \$0 \$155,520 \$111,204	\$8,071,248 \$0 \$155,520 \$156,372	\$1,891,446 \$0 \$38,880 \$39,093	\$2,010,168 \$0 \$38,880 \$39,093	\$2,084,817 \$0 \$38,880 \$39,093	\$2,084,81 \$ \$38,88 \$39,09
TOTAL 371186 371516 371517 371518	U S WEST, INC MT  NEBRASKA GTE NORTH INC NE ARAPAHOE TEL CO ARLINGTON TEL CO ELSIE COMM., INC.	\$1,313,197 \$6,281,317 \$0 \$51,920 \$154,462 \$35,768	\$1,687,692 \$6,645,498 \$0 \$155,520 \$111,204 \$60,480	\$8,071,248 \$0 \$155,520 \$156,372 \$249,348	\$1,891,446 \$0 \$38,880 \$39,093 \$62,337	\$2,010,168 \$0 \$38,880 \$39,093 \$62,337	\$2,084,817 \$0 \$38,880 \$39,093 \$62,337	\$2,084,81 \$ \$38,88 \$39,09 \$62,33
TOTAL 371186 371516 371517 371518 371524	U S WEST, INC MT  NEBRASKA GTE NORTH INC NE ARAPAHOE TEL CO ARLINGTON TEL CO ELSIE COMM., INC. BLAIR TEL CO	\$1,313,197 \$6,281,317 \$0 \$51,920 \$154,462 \$35,768 \$0	\$1,687,692 \$6,645,498 \$0 \$155,520 \$111,204 \$60,480 \$0	\$8,071,248 \$0 \$155,520 \$156,372 \$249,348 \$0	\$1,891,446 \$0 \$38,880 \$39,093 \$62,337 \$0	\$2,010,168 \$0 \$38,880 \$39,093 \$62,337 \$0	\$2,084,817 \$0 \$38,880 \$39,093 \$62,337 \$0	\$2,084,81 \$ \$38,88 \$39,09 \$62,33 \$
TOTAL 371186 371516 371517 371518 371524 371525	U S WEST, INC MT  NEBRASKA GTE NORTH INC NE ARAPAHOE TEL CO ARLINGTON TEL CO ELSIE COMM., INC. BLAIR TEL CO THREE RIVER TELCO	\$1,313,197 \$6,281,317 \$0 \$51,920 \$154,462 \$35,768 \$0 \$144,895	\$1,687,692 \$6,645,498 \$0 \$155,520 \$111,204 \$60,480 \$0 \$119,976	\$8,071,248 \$0 \$155,520 \$156,372 \$249,348 \$0 \$186,324	\$1,891,446 \$0 \$38,880 \$39,093 \$62,337 \$0 \$46,581	\$2,010,168 \$0 \$38,880 \$39,093 \$62,337 \$0 \$46,581	\$2,084,817 \$0 \$38,880 \$39,093 \$62,337 \$0 \$46,581	\$2,084,81 \$ \$38,88 \$39,09 \$62,33 \$ \$46,58
TOTAL 371186 371516 371517 371518 371524 371525 371526	U S WEST, INC MT  NEBRASKA GTE NORTH INC NE ARAPAHOE TEL CO ARLINGTON TEL CO ELSIE COMM., INC. BLAIR TEL CO THREE RIVER TELCO CAMBRIDGE TEL CO -NE	\$1,313,197 \$6,281,317 \$0 \$51,920 \$154,462 \$35,768 \$0 \$144,895 \$260,496	\$1,687,692 \$6,645,498 \$0 \$155,520 \$111,204 \$60,480 \$0 \$119,976 \$237,624	\$8,071,248 \$0 \$155,520 \$156,372 \$249,348 \$0 \$186,324 \$251,364	\$1,891,446 \$0 \$38,880 \$39,093 \$62,337 \$0 \$46,581 \$62,841	\$2,010,168 \$0 \$38,880 \$39,093 \$62,337 \$0 \$46,581 \$62,841	\$2,084,817 \$0 \$38,880 \$39,093 \$62,337 \$0 \$46,581 \$62,841	\$2,084,81 \$ \$38,88 \$39,09 \$62,33 \$ \$46,58
TOTAL 371186 371516 371517 371518 371524 371525 371526 371530	U S WEST, INC MT  NEBRASKA GTE NORTH INC NE ARAPAHOE TEL CO ARLINGTON TEL CO ELSIE COMM., INC. BLAIR TEL CO THREE RIVER TELCO CAMBRIDGE TEL CO -NE CONSOLIDATED TELCO	\$1,313,197 \$6,281,317 \$0 \$51,920 \$154,462 \$35,768 \$0 \$144,895 \$260,496 \$103,778	\$1,687,692 \$6,645,498 \$0 \$155,520 \$111,204 \$60,480 \$0 \$119,976 \$237,624 \$50,580	\$8,071,248 \$0 \$155,520 \$156,372 \$249,348 \$0 \$186,324 \$251,364 \$56,172	\$1,891,446 \$0 \$38,880 \$39,093 \$62,337 \$0 \$46,581 \$62,841 \$14,043	\$2,010,168 \$0 \$38,880 \$39,093 \$62,337 \$0 \$46,581 \$62,841 \$14,043	\$2,084,817 \$0 \$38,880 \$39,093 \$62,337 \$0 \$46,581 \$62,841 \$14,043	\$2,084,81 \$38,88 \$39,09 \$62,33 \$46,58 \$62,84 \$14,04
TOTAL 371186 371516 371517 371518 371524 371525 371526 371530 371531	U S WEST, INC MT  NEBRASKA GTE NORTH INC NE ARAPAHOE TEL CO ARLINGTON TEL CO ELSIE COMM., INC. BLAIR TEL CO THREE RIVER TELCO CAMBRIDGE TEL CO -NE CONSOLIDATED TELCO CLARKS TEL CO	\$1,313,197 \$6,281,317 \$0 \$51,920 \$154,462 \$35,768 \$0 \$144,895 \$260,496 \$103,778 \$151,487	\$1,687,692 \$6,645,498 \$0 \$155,520 \$111,204 \$60,480 \$0 \$119,976 \$237,624 \$50,580 \$144,756	\$8,071,248 \$0 \$155,520 \$156,372 \$249,348 \$0 \$186,324 \$251,364 \$56,172 \$176,640	\$1,891,446 \$0 \$38,880 \$39,093 \$62,337 \$0 \$46,581 \$62,841 \$14,043 \$44,160	\$2,010,168 \$0 \$38,880 \$39,093 \$62,337 \$0 \$46,581 \$62,841 \$14,043 \$44,160	\$2,084,817 \$0 \$38,880 \$39,093 \$62,337 \$0 \$46,581 \$62,841 \$14,043 \$44,160	\$2,084,81 \$38,88 \$39,09 \$62,33 \$46,58 \$62,84 \$14,04
TOTAL 371186 371516 371517 371518 371524 371525 371526 371530 371531	U S WEST, INC MT  NEBRASKA GTE NORTH INC NE ARAPAHOE TEL CO ARLINGTON TEL CO ELSIE COMM., INC. BLAIR TEL CO THREE RIVER TELCO CAMBRIDGE TEL CO -NE CONSOLIDATED TELCO	\$1,313,197 \$6,281,317 \$0 \$51,920 \$154,462 \$35,768 \$0 \$144,895 \$260,496 \$103,778	\$1,687,692 \$6,645,498 \$0 \$155,520 \$111,204 \$60,480 \$0 \$119,976 \$237,624 \$50,580	\$8,071,248 \$0 \$155,520 \$156,372 \$249,348 \$0 \$186,324 \$251,364 \$56,172	\$1,891,446 \$0 \$38,880 \$39,093 \$62,337 \$0 \$46,581 \$62,841 \$14,043	\$2,010,168 \$0 \$38,880 \$39,093 \$62,337 \$0 \$46,581 \$62,841 \$14,043	\$2,084,817 \$0 \$38,880 \$39,093 \$62,337 \$0 \$46,581 \$62,841 \$14,043	\$2,084,81 \$38,88 \$39,09 \$62,33 \$46,58 \$62,84 \$14,04
TOTAL 371186 371516 371517 371518 371524 371525 371526 371526 371531 371531 371532	U S WEST, INC MT  NEBRASKA GTE NORTH INC NE ARAPAHOE TEL CO ARLINGTON TEL CO ELSIE COMM., INC. BLAIR TEL CO THREE RIVER TELCO CAMBRIDGE TEL CO -NE CONSOLIDATED TELCO CLARKS TEL CO CONSOLIDATED TEL CO NEBRASKA (CONT.) COZAD TEL CO	\$1,313,197 \$6,281,317 \$0 \$51,920 \$154,462 \$35,768 \$0 \$144,895 \$260,496 \$103,778 \$151,487 \$361,762	\$1,687,692 \$6,645,498 \$0 \$155,520 \$111,204 \$60,480 \$0 \$119,976 \$237,624 \$50,580 \$144,756 \$208,272	\$8,071,248 \$0 \$155,520 \$156,372 \$249,348 \$0 \$186,324 \$251,364 \$56,172 \$176,640 \$213,072	\$1,891,446 \$0 \$38,880 \$39,093 \$62,337 \$0 \$46,581 \$62,841 \$14,043 \$44,160 \$53,268	\$2,010,168 \$0 \$38,880 \$39,093 \$62,337 \$0 \$46,581 \$62,841 \$14,043 \$44,160 \$53,268	\$2,084,817 \$0 \$38,880 \$39,093 \$62,337 \$0 \$46,581 \$62,841 \$14,043 \$44,160 \$53,268	\$2,084,81 \$38,88 \$39,09 \$62,33 \$46,58 \$62,84 \$14,04 \$44,16 \$53,26
TOTAL 371186 371516 371516 371517 371524 371525 371526 371530 371531 371532 371534 371534	U S WEST, INC MT  NEBRASKA GTE NORTH INC NE ARAPAHOE TEL CO ARLINGTON TEL CO ELSIE COMM., INC. BLAIR TEL CO THREE RIVER TELCO CAMBRIDGE TEL CO -NE CONSOLIDATED TELCO CLARKS TEL CO CONSOLIDATED TEL CO NEBRASKA (CONT.) COZAD TEL CO CURTIS TEL CO	\$1,313,197 \$6,281,317 \$0 \$51,920 \$154,462 \$35,768 \$0 \$144,895 \$260,496 \$103,778 \$151,487 \$361,762	\$1,687,692 \$6,645,498 \$0 \$155,520 \$111,204 \$60,480 \$0 \$119,976 \$237,624 \$50,580 \$144,756 \$208,272	\$8,071,248 \$0 \$155,520 \$156,372 \$249,348 \$0 \$186,324 \$251,364 \$56,172 \$176,640 \$213,072	\$1,891,446 \$0 \$38,880 \$39,093 \$62,337 \$0 \$46,581 \$62,841 \$14,043 \$44,160 \$53,268	\$2,010,168 \$0 \$38,880 \$39,093 \$62,337 \$0 \$46,581 \$62,841 \$14,043 \$44,160 \$53,268	\$2,084,817 \$0 \$38,880 \$39,093 \$62,337 \$0 \$46,581 \$62,841 \$14,043 \$44,160 \$53,268	\$2,084,81 \$38,88 \$39,09 \$62,33 \$46,58 \$62,84 \$14,04 \$44,16 \$53,26
TOTAL 371186 371516 371517 371518 371524 371525 371526 371530 371531 371532	U S WEST, INC MT  NEBRASKA GTE NORTH INC NE ARAPAHOE TEL CO ARLINGTON TEL CO ELSIE COMM., INC. BLAIR TEL CO THREE RIVER TELCO CAMBRIDGE TEL CO - NE CONSOLIDATED TELCO CLARKS TEL CO CONSOLIDATED TEL CO NEBRASKA (CONT.) COZAD TEL CO CURTIS TEL CO DALTON TEL CO, INC	\$1,313,197 \$6,281,317 \$0 \$51,920 \$154,462 \$35,768 \$0 \$144,895 \$260,496 \$103,778 \$151,487 \$361,762	\$1,687,692 \$6,645,498 \$0 \$155,520 \$111,204 \$60,480 \$0 \$119,976 \$237,624 \$50,580 \$144,756 \$208,272 \$0 \$354,432 \$337,800	\$8,071,248 \$0 \$155,520 \$155,520 \$156,372 \$249,348 \$0 \$186,324 \$251,364 \$56,172 \$176,640 \$213,072 \$0 \$353,172 \$332,640	\$1,891,446 \$0 \$38,880 \$39,093 \$62,337 \$0 \$46,581 \$62,841 \$14,043 \$44,160 \$53,268 \$0 \$88,293 \$83,160	\$2,010,168 \$0 \$38,880 \$39,093 \$62,337 \$0 \$46,581 \$62,841 \$14,043 \$44,160 \$53,268 \$0 \$88,293 \$83,160	\$2,084,817 \$0 \$38,880 \$39,093 \$62,337 \$0 \$46,581 \$62,841 \$14,043 \$44,160 \$53,268	\$2,084,81 \$38,88 \$39,09 \$62,33 \$46,58 \$62,84 \$14,04 \$44,16 \$53,26
TOTAL 371186 371516 371517 371518 371524 371525 371526 371530 371531 371532 371534 371534 371534 371534 371537 371540	U S WEST, INC MT  NEBRASKA GTE NORTH INC NE ARAPAHOE TEL CO ARLINGTON TEL CO ELSIE COMM., INC. BLAIR TEL CO THREE RIVER TELCO CAMBRIDGE TEL CO -NE CONSOLIDATED TELCO CLARKS TEL CO CONSOLIDATED TEL CO NEBRASKA (CONT.) COZAD TEL CO CURTIS TEL CO DALTON TEL CO, INC DILLER TEL CO	\$1,313,197 \$6,281,317 \$0 \$51,920 \$154,462 \$35,768 \$0 \$144,895 \$260,496 \$103,778 \$151,487 \$361,762	\$1,687,692 \$6,645,498 \$0 \$155,520 \$111,204 \$60,480 \$0 \$119,976 \$237,624 \$50,580 \$144,756 \$208,272	\$8,071,248 \$0 \$155,520 \$156,372 \$249,348 \$0 \$186,324 \$251,364 \$56,172 \$176,640 \$213,072 \$0 \$353,172 \$332,640 \$36,552	\$1,891,446 \$0 \$38,880 \$39,093 \$62,337 \$0 \$46,581 \$62,841 \$14,043 \$44,160 \$53,268 \$0 \$88,293 \$83,160 \$9,138	\$2,010,168 \$0 \$38,880 \$39,093 \$62,337 \$0 \$46,581 \$62,841 \$14,043 \$44,160 \$53,268 \$0 \$88,293 \$83,160 \$9,138	\$2,084,817 \$0 \$38,880 \$39,093 \$62,337 \$0 \$46,581 \$14,043 \$44,160 \$53,268 \$0 \$88,293 \$83,160 \$9,138	\$2,084,81 \$38,88 \$39,09 \$62,33 \$46,58 \$62,84 \$14,04 \$44,16 \$53,26 \$88,29 \$83,16 \$9,13
TOTAL 371186 371186 371517 371518 371524 371525 371526 371530 371531 371532 371534 371536 371537 371540 371542	U S WEST, INC MT  NEBRASKA GTE NORTH INC NE ARAPAHOE TEL CO ARLINGTON TEL CO ELSIE COMM., INC. BLAIR TEL CO THREE RIVER TELCO CAMBRIDGE TEL CO -NE CONSOLIDATED TELCO CLARKS TEL CO CONSOLIDATED TEL CO NEBRASKA (CONT.) COZAD TEL CO CURTIS TEL CO DALTON TEL CO, INC DILLER TEL CO EASTERN NEBRASKA TEL	\$1,313,197 \$6,281,317 \$0 \$51,920 \$154,462 \$35,768 \$0 \$144,895 \$260,496 \$103,778 \$151,487 \$361,762 \$0 \$311,844 \$252,793 \$41,976 \$256,451	\$1,687,692 \$6,645,498 \$0 \$155,520 \$111,204 \$60,480 \$0 \$119,976 \$237,624 \$50,580 \$144,756 \$208,272 \$0 \$354,432 \$337,800 \$29,292 \$257,328	\$8,071,248 \$0 \$155,520 \$156,372 \$249,348 \$0 \$186,324 \$251,364 \$56,172 \$176,640 \$213,072 \$0 \$353,172 \$332,640 \$36,552 \$440,940	\$1,891,446 \$0 \$38,880 \$39,093 \$62,337 \$0 \$46,581 \$62,841 \$14,043 \$44,160 \$53,268 \$0 \$88,293 \$83,160 \$9,138 \$110,235	\$2,010,168 \$0 \$38,880 \$39,093 \$62,337 \$0 \$46,581 \$62,841 \$14,043 \$44,160 \$53,268 \$88,293 \$83,160 \$9,138 \$110,235	\$2,084,817 \$0 \$38,880 \$39,093 \$62,337 \$0 \$46,581 \$62,841 \$14,043 \$44,160 \$53,268 \$0 \$88,293 \$83,160 \$9,138 \$110,235	\$2,084,81 \$38,88 \$39,09 \$62,33 \$46,58 \$62,84 \$14,04 \$44,16 \$53,26 \$88,29 \$83,16 \$9,13
TOTAL 371186 371516 371517 371518 371524 371526 371530 371531 371532 371532 371534 371536 371537 371542 371542 371545	U S WEST, INC MT  NEBRASKA GTE NORTH INC NE ARAPAHOE TEL CO ARLINGTON TEL CO ELSIE COMM., INC. BLAIR TEL CO THREE RIVER TELCO CAMBRIDGE TEL CO - NE CONSOLIDATED TELCO CLARKS TEL CO CONSOLIDATED TEL CO NEBRASKA (CONT.) COZAD TEL CO CURTIS TEL CO DALTON TEL CO, INC DILLER TEL CO EASTERN NEBRASKA TEL EUSTIS TEL EXCHANGE	\$1,313,197 \$6,281,317 \$0 \$51,920 \$154,462 \$35,768 \$0 \$144,895 \$260,496 \$103,778 \$151,487 \$361,762 \$0 \$311,844 \$252,793 \$41,976 \$256,451 \$12,548	\$1,687,692 \$6,645,498 \$0 \$155,520 \$111,204 \$60,480 \$119,976 \$237,624 \$50,580 \$144,756 \$208,272 \$0 \$354,432 \$337,800 \$29,292 \$257,328 \$12,540	\$8,071,248 \$0 \$155,520 \$156,372 \$249,348 \$0 \$186,324 \$251,364 \$56,172 \$176,640 \$213,072 \$0 \$353,172 \$332,640 \$36,552 \$440,940 \$14,136	\$1,891,446 \$0 \$38,880 \$39,093 \$62,337 \$0 \$46,581 \$62,841 \$14,043 \$44,160 \$53,268 \$0 \$88,293 \$83,160 \$9,138 \$110,235 \$3,534	\$2,010,168 \$0 \$38,880 \$39,093 \$62,337 \$0 \$46,581 \$62,841 \$14,043 \$44,160 \$53,268 \$0 \$88,293 \$83,160 \$9,138 \$110,235 \$3,534	\$2,084,817 \$0 \$38,880 \$39,093 \$62,337 \$0 \$46,581 \$62,841 \$14,043 \$44,160 \$53,268 \$0 \$88,293 \$83,160 \$9,138 \$110,235 \$3,534	\$2,084,81 \$38,88 \$39,09 \$62,33 \$46,58 \$62,84 \$14,04 \$44,16 \$53,26 \$88,29 \$83,16 \$9,13 \$110,23 \$3,53
TOTAL 371186 371516 371517 371518 371524 371525 371526 371530 371531 371532 371534 371536 371537 371540 371545 371553	U S WEST, INC MT  NEBRASKA GTE NORTH INC NE ARAPAHOE TEL CO ARLINGTON TEL CO ELSIE COMM., INC. BLAIR TEL CO THREE RIVER TELCO CAMBRIDGE TEL CO -NE CONSOLIDATED TELCO CLARKS TEL CO CONSOLIDATED TEL CO NEBRASKA (CONT.) COZAD TEL CO CURTIS TEL CO DALTON TEL CO, INC DILLER TEL CO EASTERN NEBRASKA TEL EUSTIS TEL EXCHANGE GLENWOOD TEL MEMBER	\$1,313,197 \$6,281,317 \$0 \$51,920 \$154,462 \$35,768 \$0 \$144,895 \$260,496 \$103,778 \$151,487 \$361,762 \$0 \$311,844 \$252,793 \$41,976 \$256,451 \$12,548 \$154,644	\$1,687,692 \$6,645,498 \$0 \$155,520 \$111,204 \$60,480 \$19,976 \$237,624 \$50,580 \$144,756 \$208,272 \$0 \$354,432 \$337,800 \$29,292 \$257,328 \$12,540 \$209,376	\$8,071,248  \$0 \$155,520 \$156,372 \$249,348 \$0 \$186,324 \$251,364 \$56,172 \$176,640 \$213,072  \$0 \$353,172 \$332,640 \$36,552 \$440,940 \$14,136 \$147,372	\$1,891,446 \$0 \$38,880 \$39,093 \$62,337 \$0 \$46,581 \$62,841 \$14,043 \$44,160 \$53,268 \$0 \$88,293 \$83,160 \$9,138 \$110,235 \$3,534 \$36,843	\$2,010,168 \$0 \$38,880 \$39,093 \$62,337 \$0 \$46,581 \$62,841 \$14,043 \$44,160 \$53,268 \$0 \$88,293 \$83,160 \$9,138 \$110,235 \$3,534 \$36,843	\$2,084,817 \$0 \$38,880 \$39,093 \$62,337 \$0 \$46,581 \$62,841 \$14,043 \$44,160 \$53,268 \$0 \$88,293 \$83,160 \$9,138 \$110,235 \$3,534 \$36,843	\$2,084,81 \$38,88 \$39,09 \$62,33 \$46,58 \$62,84 \$14,04 \$44,16 \$53,26 \$88,29 \$83,16 \$9,13 \$110,23 \$3,53
TOTAL 371186 371516 371517 371518 371524 371525 371526 371530 371531 371532  371534 371534 371534 371540 371542 3715453 3715543 371555	U S WEST, INC MT  NEBRASKA GTE NORTH INC NE ARAPAHOE TEL CO ARLINGTON TEL CO ELSIE COMM., INC. BLAIR TEL CO THREE RIVER TELCO CAMBRIDGE TEL CO -NE CONSOLIDATED TELCO CLARKS TEL CO CONSOLIDATED TEL CO NEBRASKA (CONT.) COZAD TEL CO CURTIS TEL CO DALTON TEL CO, INC DILLER TEL CO EASTERN NEBRASKA TEL EUSTIS TEL EXCHANGE GLENWOOD TEL MEMBER HAMILTON TEL CO	\$1,313,197 \$6,281,317 \$0 \$51,920 \$154,462 \$35,768 \$0 \$144,895 \$260,496 \$103,778 \$151,487 \$361,762 \$0 \$311,844 \$252,793 \$41,976 \$256,451 \$12,548 \$154,644 \$31,482	\$1,687,692 \$6,645,498 \$0 \$155,520 \$111,204 \$60,480 \$0 \$119,976 \$237,624 \$50,580 \$144,756 \$208,272 \$0 \$354,432 \$337,800 \$29,292 \$257,328 \$12,540 \$209,376 \$113,748	\$8,071,248  \$0 \$155,520 \$156,372 \$249,348 \$0 \$186,324 \$251,364 \$56,172 \$176,640 \$213,072  \$0 \$353,172 \$332,640 \$36,552 \$440,940 \$14,136 \$147,372 \$131,400	\$1,891,446 \$38,880 \$38,903 \$62,337 \$0 \$46,581 \$62,841 \$14,043 \$44,160 \$53,268 \$0 \$88,293 \$83,160 \$9,138 \$110,235 \$3,534 \$36,843 \$32,850	\$2,010,168 \$0 \$38,880 \$39,093 \$62,337 \$0 \$46,581 \$62,841 \$14,043 \$44,160 \$53,268 \$0 \$88,293 \$83,160 \$9,138 \$110,235 \$3,534 \$36,843 \$32,850	\$2,084,817 \$0 \$38,880 \$39,093 \$62,337 \$0 \$46,581 \$62,841 \$14,043 \$44,160 \$53,268 \$0 \$88,293 \$83,160 \$9,138 \$110,235 \$3,534 \$36,843 \$32,850	\$2,084,81 \$38,88 \$39,09 \$62,33 \$46,58 \$62,84 \$14,04 \$44,16 \$53,26 \$88,29 \$83,16 \$9,13 \$110,23 \$3,53 \$3,63 \$32,85
TOTAL 371186 371518 371517 371518 371524 371525 371526 371530 371531 371532 371534 371534 371534 371540 371542 371555 371555 371556	U S WEST, INC MT  NEBRASKA GTE NORTH INC NE ARAPAHOE TEL CO ARLINGTON TEL CO ELSIE COMM., INC. BLAIR TEL CO THREE RIVER TELCO CAMBRIDGE TEL CO -NE CONSOLIDATED TELCO CLARKS TEL CO CONSOLIDATED TEL CO NEBRASKA (CONT.) COZAD TEL CO CURTIS TEL CO CURTIS TEL CO DALTON TEL CO, INC DILLER TEL CO EASTERN NEBRASKA TEL EUSTIS TEL EXCHANGE GLENWOOD TEL MEMBER HAMILTON TEL CO HARTINGTON TEL CO	\$1,313,197  \$6,281,317  \$0 \$51,920 \$154,462 \$35,768 \$0 \$144,895 \$260,496 \$103,778 \$151,487 \$361,762   \$0 \$311,844 \$252,793 \$41,976 \$256,451 \$12,548 \$154,644 \$31,482 \$0	\$1,687,692 \$6,645,498 \$0 \$155,520 \$111,204 \$60,480 \$0 \$119,976 \$237,624 \$50,580 \$144,756 \$208,272 \$334,432 \$337,800 \$29,292 \$257,328 \$12,540 \$209,376 \$113,748	\$8,071,248  \$0 \$155,520 \$156,372 \$249,348 \$0 \$186,324 \$251,364 \$56,172 \$176,640 \$213,072  \$332,640 \$36,552 \$440,940 \$14,136 \$147,372 \$131,400 \$0	\$1,891,446 \$38,880 \$38,880 \$39,093 \$62,337 \$0 \$46,581 \$62,841 \$14,043 \$44,160 \$53,268 \$0 \$88,293 \$83,160 \$9,138 \$110,235 \$3,534 \$36,843 \$32,850 \$0	\$2,010,168 \$38,880 \$39,093 \$62,337 \$0 \$46,581 \$62,841 \$14,043 \$44,160 \$53,268 \$0 \$88,293 \$83,160 \$9,138 \$110,235 \$3,534 \$36,843 \$36,843 \$32,850 \$0	\$2,084,817 \$0 \$38,880 \$39,093 \$62,337 \$0 \$46,581 \$62,841 \$14,043 \$44,160 \$53,268 \$0 \$88,293 \$83,160 \$9,138 \$110,235 \$3,534 \$36,843 \$32,850 \$0	\$2,084,81 \$38,88 \$39,09 \$62,33 \$46,58 \$62,84 \$14,04 \$44,16 \$53,26 \$88,29 \$83,16 \$9,13 \$110,23 \$3,53 \$36,84 \$32,88
TOTAL 371186 371516 371517 371518 371524 371526 371530 371531 371532 371534 371536 371537 371556 371553 3715553 3715553 3715553 3715556 371557	U S WEST, INC MT  NEBRASKA GTE NORTH INC NE ARAPAHOE TEL CO ARLINGTON TEL CO ELSIE COMM., INC. BLAIR TEL CO THREE RIVER TELCO CAMBRIDGE TEL CO -NE CONSOLIDATED TELCO CLARKS TEL CO CONSOLIDATED TEL CO NEBRASKA (CONT.) COZAD TEL CO CURTIS TEL CO DALTON TEL CO, INC DILLER TEL CO EASTERN NEBRASKA TEL EUSTIS TEL EXCHANGE GLENWOOD TEL MEMBER HAMILTON TEL CO	\$1,313,197 \$6,281,317 \$0 \$51,920 \$154,462 \$35,768 \$0 \$144,895 \$260,496 \$103,778 \$151,487 \$361,762 \$0 \$311,844 \$252,793 \$41,976 \$256,451 \$12,548 \$154,644 \$31,482	\$1,687,692 \$6,645,498 \$0 \$155,520 \$111,204 \$60,480 \$0 \$119,976 \$237,624 \$50,580 \$144,756 \$208,272 \$0 \$354,432 \$337,800 \$29,292 \$257,328 \$12,540 \$209,376 \$113,748	\$8,071,248  \$0 \$155,520 \$156,372 \$249,348 \$0 \$186,324 \$251,364 \$56,172 \$176,640 \$213,072  \$0 \$353,172 \$332,640 \$36,552 \$440,940 \$14,136 \$147,372 \$131,400	\$1,891,446 \$38,880 \$38,903 \$62,337 \$0 \$46,581 \$62,841 \$14,043 \$44,160 \$53,268 \$0 \$88,293 \$83,160 \$9,138 \$110,235 \$3,534 \$36,843 \$32,850	\$2,010,168 \$0 \$38,880 \$39,093 \$62,337 \$0 \$46,581 \$62,841 \$14,043 \$44,160 \$53,268 \$0 \$88,293 \$83,160 \$9,138 \$110,235 \$3,534 \$36,843 \$32,850	\$2,084,817 \$0 \$38,880 \$39,093 \$62,337 \$0 \$46,581 \$62,841 \$14,043 \$44,160 \$53,268 \$0 \$88,293 \$83,160 \$9,138 \$110,235 \$3,534 \$36,843 \$32,850	\$2,084,81 \$38,88 \$39,09 \$62,33 \$46,58 \$62,84 \$14,04 \$44,16 \$53,26 \$88,29 \$83,16 \$9,13 \$110,23 \$3,53 \$36,84 \$32,85 \$26,37
TOTAL 371186 371516 371517 371518 371524 371526 371530 371531 371532 371534 371536 371537 371542 371553 371553 371555 371555 371555 371555	U S WEST, INC MT  NEBRASKA GTE NORTH INC NE ARAPAHOE TEL CO ARLINGTON TEL CO ELSIE COMM., INC. BLAIR TEL CO THREE RIVER TELCO CAMBRIDGE TEL CO -NE CONSOLIDATED TELCO CLARKS TEL CO CONSOLIDATED TEL CO CONSOLIDATED TEL CO CONSOLIDATED TEL CO ONEBRASKA (CONT.) COZAD TEL CO CURTIS TEL CO DALTON TEL CO, INC DILLER TEL CO EASTERN NEBRASKA TEL EUSTIS TEL EXCHANGE GLENWOOD TEL MEMBER HAMILTON TEL CO HARTINGTON TEL CO HARTINGTON TEL CO HARTMAN TEL EXCH INC	\$1,313,197 \$6,281,317 \$0 \$51,920 \$154,462 \$35,768 \$0 \$144,895 \$260,496 \$103,778 \$151,487 \$361,762 \$0 \$311,844 \$252,793 \$41,976 \$256,451 \$12,548 \$154,644 \$31,482 \$0 \$125,015	\$1,687,692 \$6,645,498 \$0 \$155,520 \$111,204 \$60,480 \$0 \$119,976 \$237,624 \$50,580 \$144,756 \$208,272 \$0 \$354,432 \$337,800 \$29,292 \$257,328 \$12,540 \$209,376 \$113,748 \$0 \$127,464	\$8,071,248 \$0 \$155,520 \$156,372 \$249,348 \$0 \$186,324 \$251,364 \$56,172 \$176,640 \$213,072  \$0 \$332,640 \$36,552 \$440,940 \$14,136 \$147,372 \$131,400 \$0 \$105,516	\$1,891,446 \$0 \$38,880 \$39,093 \$62,337 \$0 \$46,581 \$14,043 \$44,160 \$53,268 \$0 \$88,293 \$83,160 \$9,138 \$110,235 \$3,534 \$36,843 \$32,850 \$0 \$26,379	\$2,010,168 \$0 \$38,880 \$39,093 \$62,337 \$0 \$46,581 \$14,043 \$44,160 \$53,268 \$0 \$88,293 \$83,160 \$9,138 \$110,235 \$3,534 \$36,843 \$32,850 \$0 \$26,379	\$2,084,817 \$0 \$38,880 \$39,093 \$62,337 \$0 \$46,581 \$62,841 \$14,043 \$44,160 \$53,268 \$0 \$88,293 \$83,160 \$9,138 \$110,235 \$3,534 \$36,843 \$32,850 \$0 \$26,379	\$2,084,81 \$38,88 \$39,09 \$62,33 \$46,58 \$62,84 \$14,04 \$44,16 \$53,26 \$88,29 \$83,16 \$9,13
TOTAL 371186 371186 371517 371518 371524 371525 371530 371531 371532  371532  371534 371536 371537 371545 371553 371555 371556 371555 371556 371557 371556	U S WEST, INC MT  NEBRASKA GTE NORTH INC NE ARAPAHOE TEL CO ARLINGTON TEL CO ELSIE COMM., INC. BLAIR TEL CO THREE RIVER TELCO CAMBRIDGE TEL CO -NE CONSOLIDATED TELCO CLARKS TEL CO CONSOLIDATED TEL CO NEBRASKA (CONT.) COZAD TEL CO CURTIS TEL CO DALTON TEL CO, INC DILLER TEL CO EASTERN NEBRASKA TEL EUSTIS TEL EXCHANGE GLENWOOD TEL MEMBER HAMILTON TEL CO HARTINGTON TEL CO HARTMAN TEL EXCH INC HEMINGFORD COOP TEL	\$1,313,197 \$6,281,317 \$0 \$51,920 \$154,462 \$35,768 \$0 \$144,895 \$260,496 \$103,778 \$151,487 \$361,762 \$0 \$311,844 \$252,793 \$41,976 \$256,451 \$12,548 \$154,644 \$31,482 \$0 \$125,015 \$75,593	\$1,687,692  \$6,645,498 \$0 \$155,520 \$111,204 \$60,480 \$0 \$119,976 \$237,624 \$50,580 \$144,756 \$208,272  \$0 \$354,432 \$337,800 \$29,292 \$257,328 \$12,540 \$209,376 \$113,748 \$0 \$127,464 \$110,304	\$8,071,248 \$0 \$155,520 \$156,372 \$249,348 \$0 \$186,324 \$251,364 \$56,172 \$176,640 \$213,072 \$0 \$353,172 \$332,640 \$36,552 \$440,940 \$14,136 \$147,372 \$131,400 \$0 \$105,516 \$505,836	\$1,891,446 \$0 \$38,880 \$39,093 \$62,337 \$0 \$46,581 \$62,841 \$14,043 \$44,160 \$53,268 \$0 \$88,293 \$83,160 \$9,138 \$110,235 \$3,534 \$36,843 \$32,850 \$0 \$26,379 \$28,071	\$2,010,168 \$0 \$38,880 \$39,093 \$62,337 \$0 \$46,581 \$62,841 \$14,043 \$44,160 \$53,268 \$0 \$88,293 \$83,160 \$9,138 \$110,235 \$3,534 \$36,843 \$32,850 \$0 \$26,379 \$121,827	\$2,084,817 \$0 \$38,880 \$39,093 \$62,337 \$0 \$46,581 \$62,841 \$14,043 \$44,160 \$53,268 \$0 \$88,293 \$83,160 \$9,138 \$110,235 \$3,534 \$36,843 \$32,850 \$0 \$26,379 \$177,969	\$2,084,81 \$38,88 \$39,09 \$62,33 \$46,58 \$62,84 \$14,04 \$44,16 \$53,26 \$88,29 \$83,16 \$9,13 \$110,23 \$3,53 \$36,84 \$32,85 \$26,37 \$177,96
TOTAL 371186 371516 371517 371518 371524 371525 371526 371530 371531 371532  371532  371537 371540 371545 371555 371556 371557 371558 371557 371558 371557 371558	U S WEST, INC MT  NEBRASKA GTE NORTH INC NE ARAPAHOE TEL CO ARLINGTON TEL CO ELSIE COMM., INC. BLAIR TEL CO THREE RIVER TELCO CAMBRIDGE TEL CO -NE CONSOLIDATED TELCO CLARKS TEL CO CONSOLIDATED TEL CO NEBRASKA (CONT.) COZAD TEL CO CURTIS TEL CO DALTON TEL CO, INC DILLER TEL CO EASTERN NEBRASKA TEL EUSTIS TEL EXCHANGE GLENWOOD TEL MEMBER HAMILTON TEL CO HARTINGTON TEL CO HARTINGTON TEL CO HARTMAN TEL EXCH INC HEMINGFORD COOP TEL	\$1,313,197 \$6,281,317 \$0 \$51,920 \$154,462 \$35,768 \$0 \$144,895 \$260,496 \$103,778 \$151,487 \$361,762 \$0 \$311,844 \$252,793 \$41,976 \$256,451 \$112,548 \$154,644 \$31,482 \$0 \$125,015 \$75,593 \$2,256	\$1,687,692 \$6,645,498 \$0 \$155,520 \$111,204 \$60,480 \$0 \$119,976 \$237,624 \$50,580 \$144,756 \$208,272 \$0 \$354,432 \$337,800 \$29,292 \$257,328 \$12,540 \$209,376 \$113,748 \$0 \$127,464 \$110,304 \$6,396	\$8,071,248  \$0 \$155,520 \$156,372 \$249,348 \$0 \$186,324 \$251,364 \$56,172 \$176,640 \$213,072  \$0 \$353,172 \$332,640 \$36,552 \$440,940 \$14,136 \$147,372 \$131,400 \$0 \$0 \$105,516 \$505,836 \$8,916	\$1,891,446 \$0 \$38,880 \$39,093 \$62,337 \$0 \$46,581 \$62,841 \$14,043 \$44,160 \$53,268 \$0 \$88,293 \$83,160 \$9,138 \$110,235 \$3,534 \$36,843 \$32,850 \$0 \$26,379 \$28,071 \$2,229	\$2,010,168 \$0 \$38,880 \$39,093 \$62,337 \$0 \$46,581 \$62,841 \$14,043 \$44,160 \$53,268 \$0 \$88,293 \$83,160 \$9,138 \$110,235 \$3,534 \$36,843 \$32,850 \$0 \$26,379 \$121,827 \$2,229	\$2,084,817 \$0 \$38,880 \$39,093 \$62,337 \$0 \$46,581 \$62,841 \$14,043 \$44,160 \$53,268 \$0 \$88,293 \$83,160 \$9,138 \$110,235 \$3,534 \$36,843 \$32,850 \$0 \$26,379 \$177,969 \$2,229	\$2,084,81 \$38,88 \$39,09 \$62,33 \$46,58 \$62,84 \$14,04 \$44,16 \$53,26 \$88,29 \$83,16 \$9,13 \$110,23 \$3,53 \$36,84 \$32,85 \$26,37 \$177,96
TOTAL 371186 371186 371517 371518 371524 371526 371530 371531 371532 371534 371536 371537 371545 371553 371555 371556 371557 371558 371558 371558 371558 371558 371559 371561	U S WEST, INC MT  NEBRASKA GTE NORTH INC NE ARAPAHOE TEL CO ARLINGTON TEL CO ELSIE COMM., INC. BLAIR TEL CO THREE RIVER TELCO CAMBRIDGE TEL CO - NE CONSOLIDATED TELCO CLARKS TEL CO CONSOLIDATED TEL CO CONSOLIDATED TEL CO CONSOLIDATED TEL CO ONEBRASKA (CONT.) COZAD TEL CO CURTIS TEL CO DALTON TEL CO, INC DILLER TEL CO EASTERN NEBRASKA TEL EUSTIS TEL EXCHANGE GLENWOOD TEL MEMBER HAMILTON TEL CO HARTINGTON TEL CO HARTINGTON TEL CO HARTINGTON TEL CO HEMINGFORD COOP TEL HENDERSON CO-OP TEL HENDERSON CO-OP TEL HERSHEY COOP TEL HOOPER TEL CO	\$1,313,197  \$6,281,317  \$0 \$51,920 \$154,462 \$35,768 \$0 \$144,895 \$260,496 \$103,778 \$151,487 \$361,762  \$0 \$311,844 \$252,793 \$41,976 \$256,451 \$12,548 \$154,644 \$31,482 \$0 \$125,015 \$75,593 \$2,256 \$3,141 \$35,502 \$9,974	\$1,687,692 \$6,645,498 \$0 \$155,520 \$111,204 \$60,480 \$0 \$119,976 \$237,624 \$50,580 \$144,756 \$208,272  \$0 \$354,432 \$337,800 \$29,292 \$257,328 \$12,540 \$209,376 \$113,748 \$10,304 \$6,396 \$10,884 \$23,676 \$25,860	\$8,071,248 \$0 \$155,520 \$156,372 \$249,348 \$0 \$186,324 \$251,364 \$56,172 \$176,640 \$213,072  \$0 \$335,3172 \$332,640 \$36,552 \$440,940 \$14,136 \$147,372 \$131,400 \$0 \$105,516 \$505,836 \$8,916 \$13,284 \$26,748 \$29,712	\$1,891,446 \$0 \$38,880 \$39,093 \$62,337 \$0 \$46,581 \$62,841 \$14,043 \$44,160 \$53,268  \$0 \$88,293 \$83,160 \$9,138 \$110,235 \$3,534 \$36,843 \$32,850 \$0 \$26,379 \$28,071 \$2,229 \$3,321 \$6,687 \$7,428	\$2,010,168 \$0 \$38,880 \$39,093 \$62,337 \$0 \$46,581 \$62,841 \$14,043 \$44,160 \$53,268 \$0 \$88,293 \$83,160 \$9,138 \$110,235 \$3,534 \$36,843 \$32,850 \$0 \$26,379 \$121,827 \$2,229 \$3,321 \$6,687 \$7,428	\$2,084,817 \$0 \$38,880 \$39,093 \$62,337 \$0 \$46,581 \$62,841 \$14,043 \$44,160 \$53,268 \$0 \$88,293 \$83,160 \$9,138 \$110,235 \$3,534 \$36,843 \$32,850 \$0 \$26,379 \$177,969 \$2,229 \$3,321 \$6,687 \$7,428	\$2,084,81 \$38,88 \$39,09 \$62,33 \$46,58 \$62,84 \$14,04 \$44,16 \$53,26 \$88,29 \$83,16 \$9,13 \$110,23 \$3,53 \$36,84 \$32,85 \$26,37 \$177,96 \$2,22 \$3,32 \$6,68 \$7,42
TOTAL 371186 371186 371517 371518 371524 371525 371530 371531 371532 371534 371532 371534 371535 371553 371555 371556 371556 371557 371558 371558 371558 3715563 371563	U S WEST, INC MT  NEBRASKA GTE NORTH INC NE ARAPAHOE TEL CO ARLINGTON TEL CO ELSIE COMM., INC. BLAIR TEL CO THREE RIVER TELCO CAMBRIDGE TEL CO -NE CONSOLIDATED TELCO CLARKS TEL CO CONSOLIDATED TEL CO NEBRASKA (CONT.) COZAD TEL CO CURTIS TEL CO DALTON TEL CO, INC DILLER TEL CO EASTERN NEBRASKA TEL EUSTIS TEL EXCHANGE GLENWOOD TEL MEMBER HAMILTON TEL CO HARTMAN TEL EXCH INC HEMINGFORD COOP TEL HENDERSON CO-OP TEL HERSHEY COOP TEL HOOPER TEL CO K & M TEL CO, INC	\$1,313,197  \$6,281,317  \$0 \$51,920 \$154,462 \$35,768 \$0 \$144,895 \$260,496 \$103,778 \$151,487 \$361,762  \$0 \$311,844 \$252,793 \$41,976 \$256,451 \$12,548 \$154,644 \$31,462 \$0 \$125,015 \$75,593 \$2,256 \$3,141 \$35,502 \$9,974 \$41,294	\$1,687,692  \$6,645,498 \$0 \$155,520 \$111,204 \$60,480 \$119,976 \$237,624 \$50,580 \$144,756 \$208,272  \$0 \$354,432 \$337,800 \$29,292 \$257,328 \$12,540 \$209,376 \$113,748 \$0 \$127,464 \$110,304 \$6,396 \$10,884 \$23,676 \$25,860 \$20,724	\$8,071,248 \$0 \$155,520 \$156,372 \$249,348 \$0 \$186,324 \$251,364 \$56,172 \$176,640 \$213,072 \$0 \$353,172 \$332,640 \$36,552 \$440,940 \$14,136 \$147,372 \$131,400 \$0 \$105,516 \$505,836 \$8,916 \$13,284 \$26,748 \$29,712 \$22,620	\$1,891,446 \$0 \$38,880 \$39,093 \$62,337 \$0 \$46,581 \$62,841 \$14,043 \$44,160 \$53,268 \$0 \$88,293 \$83,160 \$9,138 \$110,235 \$3,534 \$36,843 \$32,850 \$0 \$26,379 \$28,071 \$2,229 \$3,321 \$6,687 \$7,428 \$5,655	\$2,010,168 \$0 \$38,880 \$39,093 \$62,337 \$0 \$46,581 \$62,841 \$14,043 \$44,160 \$53,268 \$0 \$88,293 \$83,160 \$9,138 \$110,235 \$3,534 \$36,843 \$32,850 \$0 \$26,379 \$121,827 \$2,229 \$3,321 \$6,687 \$7,428 \$5,655	\$2,084,817 \$0 \$38,880 \$39,093 \$62,337 \$0 \$46,581 \$62,841 \$14,043 \$44,160 \$53,268 \$0 \$88,293 \$83,160 \$9,138 \$110,235 \$3,534 \$36,843 \$32,850 \$0 \$26,379 \$177,969 \$2,229 \$3,321 \$6,687 \$7,428 \$5,655	\$2,084,81 \$38,88 \$39,09 \$62,33 \$46,58 \$62,84 \$14,04 \$44,16 \$53,26 \$88,29 \$83,16 \$9,13 \$110,23 \$3,53 \$36,84 \$32,85 \$26,37 \$177,96 \$2,22 \$3,32 \$6,68 \$7,42 \$5,65
TOTAL 371186 371186 371517 371518 371524 371525 371530 371531 371532  371534 371532  371534 371535 371555 371555 371556 371557 371556 371557 371563 371556 371557 371563 371556 371557 371563 371563	U S WEST, INC MT  NEBRASKA GTE NORTH INC NE ARAPAHOE TEL CO ARLINGTON TEL CO ELSIE COMM., INC. BLAIR TEL CO THREE RIVER TELCO CAMBRIDGE TEL CO - NE CONSOLIDATED TEL CO CLARKS TEL CO CONSOLIDATED TEL CO CURTIS TEL CO CURTIS TEL CO CURTIS TEL CO CURTIS TEL CO CASTERN NEBRASKA TEL EUSTIS TEL EXCHANGE GLENWOOD TEL MEMBER HAMILTON TEL CO HARTINGTON TEL CO HARTINGTON TEL CO HARTMAN TEL EXCH INC HEMINGFORD COOP TEL HENDERSON CO-OP TEL HERSHEY COOP TEL CO HOME TEL CO K & M TEL CO, INC KEYSTONE-ARTHUR TEL	\$1,313,197  \$6,281,317  \$0  \$51,920 \$154,462 \$35,768 \$0 \$144,895 \$260,496 \$103,778 \$151,487 \$361,762  \$0  \$311,844 \$252,793 \$41,976 \$256,451 \$12,548 \$154,644 \$31,482 \$15,548 \$155,644 \$31,482 \$15,548 \$155,644 \$31,482 \$125,015 \$75,593 \$2,256 \$3,141 \$35,502 \$9,974 \$41,294 \$118,202	\$1,687,692  \$6,645,498 \$0 \$155,520 \$111,204 \$60,480 \$0 \$119,976 \$237,624 \$50,580 \$144,756 \$208,272  \$334,432 \$337,800 \$29,292 \$257,328 \$12,540 \$209,376 \$113,748 \$0 \$127,464 \$110,304 \$6,396 \$10,884 \$23,676 \$25,860 \$20,724 \$119,016	\$8,071,248  \$0 \$155,520 \$156,372 \$249,348 \$0 \$186,324 \$251,364 \$56,172 \$176,640 \$213,072  \$0 \$353,172 \$332,640 \$36,552 \$440,940 \$14,136 \$147,372 \$131,400 \$0 \$0 \$105,516 \$505,836 \$8,916 \$13,284 \$226,748 \$22,712 \$22,620 \$162,336	\$1,891,446 \$0 \$38,880 \$39,093 \$62,337 \$0 \$46,581 \$62,841 \$14,043 \$44,160 \$53,268  \$0 \$88,293 \$83,160 \$9,138 \$110,235 \$3,534 \$36,843 \$32,850 \$0 \$26,379 \$28,071 \$2,229 \$3,321 \$6,687 \$7,428 \$5,655 \$40,584	\$2,010,168 \$0 \$38,880 \$39,093 \$62,337 \$0 \$46,581 \$62,841 \$14,043 \$44,160 \$53,268 \$0 \$88,293 \$83,160 \$9,138 \$110,235 \$3,534 \$36,843 \$32,850 \$0 \$26,379 \$121,827 \$2,229 \$3,321 \$6,687 \$7,428 \$5,655 \$40,584	\$2,084,817 \$0 \$38,880 \$39,093 \$62,337 \$0 \$46,581 \$62,841 \$14,043 \$44,160 \$53,268 \$0 \$88,293 \$83,160 \$9,138 \$110,235 \$3,534 \$36,843 \$32,850 \$0 \$26,379 \$177,969 \$2,229 \$3,321 \$6,687 \$7,428 \$5,655 \$40,584	\$2,084,81 \$38,88 \$39,09 \$62,33 \$46,58 \$62,84 \$14,04 \$44,16 \$53,26 \$88,29 \$83,16 \$9,13 \$110,23 \$3,53 \$36,84 \$32,85 \$26,37 \$177,96 \$2,22 \$3,32 \$6,68 \$7,42 \$5,66 \$40,58
TOTAL 371186 371187 371518 371524 371525 371526 371530 371531 371532 371534 371537 371536 371537 371553 371553 371553 371556 371557 371558 371556 371557 371558 371557 371558	U S WEST, INC MT  NEBRASKA GTE NORTH INC NE ARAPAHOE TEL CO ARLINGTON TEL CO ELSIE COMM., INC. BLAIR TEL CO THREE RIVER TELCO CAMBRIDGE TEL CO -NE CONSOLIDATED TELCO CLARKS TEL CO CONSOLIDATED TEL CO NEBRASKA (CONT.) COZAD TEL CO CURTIS TEL CO CURTIS TEL CO CURTIS TEL CO DILLER TEL CO EASTERN NEBRASKA TEL EUSTIS TEL EXCHANGE GLENWOOD TEL MEMBER HAMILTON TEL CO HARTINGTON TEL CO HARTINGTON TEL CO HARTINGTON TEL CO HARTINGTON TEL CO HARTHAN TEL EXCHINC HEMINGFORD COOP TEL HERSHEY COOP TEL HERSHEY COOP TEL HCOME TEL CO K & M TEL CO, INC KEYSTONE-ARTHUR TEL ALIANT COMM. CO.	\$1,313,197  \$6,281,317  \$0 \$51,920 \$154,462 \$35,768 \$0 \$144,895 \$260,496 \$103,778 \$151,487 \$361,762  \$0 \$311,844 \$252,793 \$441,976 \$256,451 \$12,548 \$154,644 \$31,482 \$0 \$125,015 \$75,593 \$2,256 \$3,141 \$35,502 \$9,974 \$41,294 \$118,202 \$0	\$1,687,692  \$6,645,498 \$0 \$155,520 \$111,204 \$60,480 \$0 \$119,976 \$237,624 \$50,580 \$144,756 \$208,272  \$337,800 \$29,292 \$257,328 \$12,540 \$209,376 \$113,748 \$0 \$127,464 \$110,304 \$6,396 \$10,884 \$23,676 \$25,860 \$20,724 \$119,016	\$8,071,248 \$0 \$155,520 \$156,372 \$249,348 \$0 \$186,324 \$251,364 \$56,172 \$176,640 \$213,072 \$332,640 \$346,552 \$440,940 \$14,136 \$147,372 \$131,400 \$0 \$105,516 \$505,836 \$8,916 \$13,284 \$26,748 \$29,712 \$22,620 \$162,336 \$0	\$1,891,446 \$0 \$38,880 \$39,093 \$62,337 \$0 \$46,581 \$62,841 \$14,043 \$44,160 \$53,268 \$88,293 \$83,160 \$9,138 \$110,235 \$3,534 \$36,843 \$32,850 \$0 \$26,379 \$28,071 \$2,229 \$3,321 \$6,687 \$7,428 \$5,655 \$40,584	\$2,010,168 \$0 \$38,880 \$39,093 \$62,337 \$0 \$46,581 \$14,043 \$44,160 \$53,268 \$88,293 \$83,160 \$9,138 \$110,235 \$3,534 \$36,843 \$32,850 \$0 \$26,379 \$121,827 \$2,229 \$3,321 \$6,687 \$7,428 \$5,655 \$40,584	\$2,084,817 \$0 \$38,880 \$39,093 \$62,337 \$0 \$46,581 \$62,841 \$14,043 \$44,160 \$53,268  \$88,293 \$83,160 \$9,138 \$110,235 \$3,534 \$36,843 \$32,850 \$0 \$26,379 \$177,969 \$2,229 \$3,321 \$6,687 \$7,428 \$5,655 \$40,584	\$2,084,81 \$38,88 \$39,09 \$62,33 \$46,55 \$62,84 \$14,04 \$44,16 \$53,26 \$88,22 \$83,16 \$9,13 \$110,23 \$3,55 \$36,84 \$32,85 \$26,37 \$177,96 \$2,22 \$3,33 \$6,66 \$7,42 \$5,65 \$40,55
TOTAL 371186 371516 371517 371518 371524 371526 371530 371531 371532 371534 371536 371537 371545 371553 371556 371557 371558 371558 371559 371562 371563 371563 371563 371563 371564 37157	U S WEST, INC MT  NEBRASKA GTE NORTH INC NE ARAPAHOE TEL CO ARLINGTON TEL CO ELSIE COMM., INC. BLAIR TEL CO THREE RIVER TELCO CAMBRIDGE TEL CO -NE CONSOLIDATED TELCO CLARKS TEL CO CONSOLIDATED TEL CO NEBRASKA (CONT.) COZAD TEL CO CURTIS TEL CO DALTON TEL CO, INC DILLER TEL CO EASTERN NEBRASKA TEL EUSTIS TEL EXCHANGE GLENWOOD TEL MEMBER HAMILTON TEL CO HARTINGTON TEL CO HARTMAN TEL EXCH INC HEMINGFORD CO-OP TEL HENDERSON CO-OP TEL HENDERSON CO-OP TEL HOOPER TEL CO K & M TEL CO, INC K W TEL K TEL CO K W TEL CO K W TEL K TEL CO K W TEL CO K W TEL K TEL CO K W TEL K TEL	\$1,313,197  \$6,281,317  \$0 \$51,920 \$154,462 \$35,768 \$0 \$144,895 \$260,496 \$103,778 \$151,487 \$361,762  \$0 \$311,844 \$252,793 \$441,976 \$256,451 \$12,548 \$154,644 \$31,482 \$0 \$125,015 \$75,593 \$2,256 \$3,141 \$35,502 \$9,974 \$41,294 \$118,202 \$0 \$311,559	\$1,687,692  \$6,645,498  \$0 \$155,520 \$111,204 \$60,480 \$0 \$119,976 \$237,624 \$50,580 \$144,756 \$208,272  \$0 \$354,432 \$337,800 \$29,292 \$257,328 \$12,540 \$209,376 \$113,748 \$0 \$127,464 \$110,304 \$6,396 \$10,884 \$23,676 \$25,860 \$20,724 \$119,016 \$0 \$206,064	\$8,071,248 \$0 \$155,520 \$156,372 \$249,348 \$0 \$186,324 \$251,364 \$56,172 \$176,640 \$213,072  \$0 \$332,640 \$36,552 \$440,940 \$14,136 \$147,372 \$131,400 \$0 \$105,516 \$505,836 \$8,916 \$13,284 \$26,748 \$29,712 \$22,620 \$162,336 \$0 \$206,064	\$1,891,446 \$0 \$38,880 \$39,093 \$62,337 \$0 \$46,581 \$62,841 \$14,043 \$44,160 \$53,268 \$88,293 \$83,160 \$9,138 \$110,235 \$3,534 \$36,843 \$32,850 \$0 \$26,379 \$28,071 \$2,229 \$3,321 \$6,687 \$7,428 \$5,655 \$40,584 \$0 \$51,516	\$2,010,168 \$0 \$38,880 \$39,093 \$62,337 \$0 \$46,581 \$14,043 \$44,160 \$53,268 \$88,293 \$83,160 \$9,138 \$110,235 \$3,534 \$36,843 \$32,850 \$0 \$26,379 \$121,827 \$2,229 \$3,321 \$6,687 \$7,428 \$5,655 \$40,584 \$0 \$51,516	\$2,084,817 \$0 \$38,880 \$39,093 \$62,337 \$0 \$46,581 \$14,043 \$44,160 \$53,268 \$8,293 \$83,160 \$9,138 \$110,235 \$3,534 \$36,843 \$32,850 \$26,379 \$177,969 \$2,229 \$3,321 \$6,687 \$7,428 \$5,655 \$40,584 \$0 \$51,516	\$2,084,81 \$38,88 \$39,09 \$62,33 \$46,58 \$62,84 \$14,04 \$44,16 \$53,26 \$83,16 \$9,13 \$110,23 \$3,53 \$36,84 \$32,85 \$2,22 \$3,32 \$5,66 \$7,42 \$5,66 \$40,58
TOTAL 371186 371186 371517 371518 371524 371526 371530 371531 371532 371532 371534 371536 371553 371553 371555 371555 371556 371556 371556 371567 371567 371567 371568	U S WEST, INC MT  NEBRASKA GTE NORTH INC NE ARAPAHOE TEL CO ARLINGTON TEL CO ELSIE COMM., INC. BLAIR TEL CO THREE RIVER TELCO CAMBRIDGE TEL CO - NE CONSOLIDATED TELCO CLARKS TEL CO CONSOLIDATED TEL CO CONSOLIDATED TEL CO ONEBRASKA (CONT.) COZAD TEL CO CURTIS TEL CO DALTON TEL CO, INC DILLER TEL CO EASTERN NEBRASKA TEL EUSTIS TEL EXCHANGE GLENWOOD TEL MEMBER HAMILTON TEL CO HARTINGTON TEL CO HARTIMAN TEL EXCH INC HEMINGFORD COOP TEL HENDERSON CO-OP TEL HENDERSON CO-OP TEL HENDERSON CO-OP TEL ONME TEL CO ONS M TEL CO, INC KEYSTONE-ARTHUR TEL ALIANT COMM. CO. NEBRASKA CENTRAL TEL NORTHEAST NEBRASKA	\$1,313,197  \$6,281,317  \$0 \$51,920 \$154,462 \$35,768 \$0 \$144,895 \$260,496 \$103,778 \$151,487 \$361,762  \$0 \$311,844 \$252,793 \$41,976 \$256,451 \$12,548 \$154,644 \$31,482 \$0 \$125,015 \$75,593 \$2,256 \$3,141 \$35,502 \$9,974 \$41,294 \$118,202 \$0 \$311,559 \$238,658	\$1,687,692  \$6,645,498  \$0 \$155,520 \$111,204 \$60,480 \$0 \$119,976 \$237,624 \$50,580 \$144,756 \$208,272  \$0 \$354,432 \$337,800 \$29,292 \$257,328 \$12,540 \$209,376 \$113,748 \$10,304 \$6,396 \$110,304 \$6,396 \$10,884 \$23,676 \$25,860 \$20,724 \$119,016 \$0 \$206,064 \$211,332	\$8,071,248 \$0 \$155,520 \$156,372 \$249,348 \$0 \$186,324 \$251,364 \$56,172 \$176,640 \$213,072  \$0 \$3353,172 \$332,640 \$36,552 \$440,940 \$14,136 \$147,372 \$131,400 \$0 \$105,516 \$505,836 \$8,916 \$13,284 \$26,748 \$22,712 \$22,620 \$162,336 \$0 \$206,064 \$235,080	\$1,891,446 \$0 \$38,880 \$39,093 \$62,337 \$0 \$46,581 \$62,841 \$14,043 \$44,160 \$53,268  \$0 \$88,293 \$83,160 \$9,138 \$110,235 \$3,534 \$36,843 \$32,850 \$0 \$26,379 \$28,071 \$2,229 \$3,321 \$6,687 \$7,428 \$5,655 \$40,584 \$0 \$51,516 \$58,770	\$2,010,168 \$0 \$38,880 \$39,093 \$62,337 \$0 \$46,581 \$62,841 \$14,043 \$44,160 \$53,268 \$0 \$88,293 \$83,160 \$9,138 \$110,235 \$3,534 \$36,843 \$32,850 \$0 \$26,379 \$121,827 \$2,229 \$3,321 \$6,687 \$7,428 \$5,655 \$40,584 \$0 \$51,516 \$58,770	\$2,084,817 \$0 \$38,880 \$39,093 \$62,337 \$0 \$46,581 \$62,841 \$14,043 \$44,160 \$53,268 \$0 \$88,293 \$83,160 \$9,138 \$110,235 \$3,534 \$36,843 \$32,850 \$0 \$26,379 \$177,969 \$2,229 \$3,321 \$6,687 \$7,428 \$5,655 \$40,584 \$0 \$0 \$51,516 \$58,770	\$2,084,81 \$38,88 \$39,09 \$62,33 \$46,58 \$62,84 \$14,04 \$44,16 \$53,26 \$88,29 \$83,16 \$9,13 \$110,23 \$3,53 \$36,84 \$32,85 \$26,37 \$177,96 \$2,22 \$6,68 \$7,42 \$5,65 \$40,58 \$51,51 \$58,77
TOTAL 371186 371186 371517 371518 371524 371525 371530 371531 371532  371534 371532  371534 371535 371555 371556 371556 371557 371556 371556 371567 371568 371576 371576	U S WEST, INC MT  NEBRASKA GTE NORTH INC NE ARAPAHOE TEL CO ARLINGTON TEL CO ELSIE COMM., INC. BLAIR TEL CO THREE RIVER TELCO CAMBRIDGE TEL CO - NE CONSOLIDATED TEL CO CLARKS TEL CO CONSOLIDATED TEL CO CURTIS TEL CO HARTINGTON TEL CO HARTMAN TEL EXCH INC HEMINGFORD COOP TEL HENDERSON CO-OP TEL HENDERSON	\$1,313,197  \$6,281,317  \$0 \$51,920 \$154,462 \$35,768 \$0 \$144,895 \$260,496 \$103,778 \$151,487 \$361,762  \$0 \$311,844 \$252,793 \$41,976 \$256,451 \$12,548 \$154,644 \$31,482 \$0 \$125,015 \$75,593 \$2,256 \$3,141 \$35,502 \$9,974 \$41,294 \$118,202 \$0 \$311,559 \$238,658 \$1,048,318	\$1,687,692  \$6,645,498 \$0 \$155,520 \$111,204 \$60,480 \$0 \$119,976 \$237,624 \$50,580 \$144,756 \$208,272  \$0 \$354,432 \$337,800 \$29,292 \$257,328 \$12,540 \$209,376 \$113,748 \$0 \$112,7464 \$110,304 \$6,396 \$10,884 \$23,676 \$25,860 \$20,724 \$119,016 \$0 \$206,064 \$211,332 \$1,166,004	\$8,071,248 \$0 \$155,520 \$156,372 \$249,348 \$0 \$186,324 \$251,364 \$56,172 \$176,640 \$213,072 \$0 \$3353,172 \$332,640 \$36,522 \$440,940 \$14,136 \$147,372 \$131,400 \$0 \$105,516 \$505,836 \$8,916 \$13,284 \$26,748 \$29,712 \$22,620 \$162,336 \$0 \$0 \$206,064 \$235,080 \$1,230,852	\$1,891,446 \$0 \$38,880 \$39,093 \$62,337 \$0 \$46,581 \$62,841 \$14,043 \$44,160 \$53,268 \$0 \$88,293 \$83,160 \$9,138 \$110,235 \$3,534 \$36,843 \$32,850 \$0 \$26,379 \$28,071 \$2,229 \$3,321 \$6,687 \$7,428 \$5,655 \$40,584 \$0 \$51,516 \$58,770 \$307,713	\$2,010,168 \$0 \$38,880 \$39,093 \$62,337 \$0 \$46,581 \$62,841 \$14,043 \$44,160 \$53,268 \$0 \$88,293 \$83,160 \$9,138 \$110,235 \$3,534 \$36,843 \$32,850 \$0 \$26,379 \$121,827 \$2,229 \$3,321 \$6,687 \$7,428 \$5,655 \$40,584 \$0 \$51,516 \$58,770 \$307,713	\$2,084,817 \$0 \$38,880 \$39,093 \$62,337 \$0 \$46,581 \$62,841 \$14,043 \$44,160 \$53,268 \$0 \$88,293 \$83,160 \$9,138 \$110,235 \$3,534 \$36,843 \$32,850 \$0 \$26,379 \$177,969 \$2,229 \$3,321 \$6,687 \$7,428 \$5,655 \$40,584 \$0 \$51,516 \$58,770 \$307,713	\$2,084,81 \$38,88 \$39,09 \$62,33 \$46,58 \$62,84 \$14,04 \$44,16 \$53,26 \$88,29 \$83,16 \$9,13 \$110,23 \$3,53 \$36,84 \$32,85 \$26,37 \$177,96 \$2,22 \$3,32 \$6,68 \$7,42 \$5,65 \$40,58 \$51,51 \$58,77
TOTAL 371186 3711816 371517 371518 371524 371526 371530 371531 371532 371534 371534 371536 371537 371536 371557 371558 371556 371557 371558 371563 371563 371563 371563 371563 371563 371563 371563 371563 371563 371563 371563	U S WEST, INC MT  NEBRASKA GTE NORTH INC NE ARAPAHOE TEL CO ARLINGTON TEL CO ELSIE COMM., INC. BLAIR TEL CO THREE RIVER TELCO CAMBRIDGE TEL CO -NE CONSOLIDATED TELCO CLARKS TEL CO CONSOLIDATED TEL CO NEBRASKA (CONT.) COZAD TEL CO CURTIS TEL CO CURTIS TEL CO CURTIS TEL CO CURTIS TEL CO HARTINGTON TEL CO DILLER TEL CO DALTON TEL CO, INC DILLER TEL CO CASTERN NEBRASKA TEL EUSTIS TEL EXCHANGE GLENWOOD TEL MEMBER HAMILTON TEL CO HARTINGTON TEL CO HARTMAN TEL EXCH INC HENDERSON CO-OP TEL HERSHEY COOP TEL HERSHEY COOP TEL CO HOME TEL CO K & M TEL CO, INC K & M TEL CO, INC K & M TEL CO, INC KEYSTONE-ARTHUR TEL ALIANT COMM. CO. NEBRASKA CENTRAL TEL NORTHEAST NEBRASKA GREAT PLAINS COMMUN PIERCE TEL CO	\$1,313,197  \$6,281,317  \$0 \$51,920 \$154,462 \$35,768 \$0 \$144,895 \$260,496 \$103,778 \$151,487 \$361,762   \$0 \$311,844 \$252,793 \$41,976 \$256,451 \$12,548 \$154,644 \$31,482 \$0 \$125,015 \$75,593 \$2,256 \$3,141 \$35,502 \$9,974 \$41,294 \$118,202 \$0 \$311,559 \$238,658 \$1,048,318 \$5,538	\$1,687,692  \$6,645,498 \$0 \$155,520 \$111,204 \$60,480 \$0 \$119,976 \$237,624 \$50,580 \$144,756 \$208,272  \$337,800 \$29,292 \$257,328 \$12,540 \$209,376 \$113,748 \$0 \$127,464 \$110,304 \$6,396 \$25,860 \$20,724 \$119,016 \$0 \$206,064 \$211,332 \$1,166,004 \$17,880	\$8,071,248 \$0 \$155,520 \$156,372 \$249,348 \$0 \$186,324 \$251,364 \$56,172 \$176,640 \$213,072 \$332,640 \$36,552 \$440,940 \$14,136 \$147,372 \$131,400 \$105,516 \$505,836 \$8,916 \$13,284 \$26,748 \$29,712 \$22,620 \$162,336 \$0 \$206,064 \$235,080 \$1,230,852 \$22,944	\$1,891,446 \$0 \$38,880 \$39,093 \$62,337 \$0 \$46,581 \$62,841 \$14,043 \$44,160 \$53,268 \$0 \$88,293 \$83,160 \$9,138 \$110,235 \$3,534 \$36,843 \$32,850 \$0 \$26,379 \$28,071 \$2,229 \$3,321 \$6,687 \$7,428 \$5,655 \$40,584 \$0 \$51,516 \$58,770 \$307,713	\$2,010,168 \$0 \$38,880 \$39,093 \$62,337 \$0 \$46,581 \$14,043 \$44,160 \$53,268 \$0 \$88,293 \$33,160 \$9,138 \$110,235 \$3,534 \$36,843 \$32,850 \$0 \$26,379 \$121,827 \$2,229 \$3,321 \$6,687 \$7,428 \$5,655 \$40,584 \$0 \$51,516 \$58,770 \$307,713	\$2,084,817 \$0 \$38,880 \$39,093 \$62,337 \$0 \$46,581 \$62,841 \$14,043 \$44,160 \$53,268 \$0 \$88,293 \$83,160 \$9,138 \$110,235 \$3,534 \$36,843 \$32,850 \$0 \$26,379 \$177,969 \$2,229 \$3,321 \$6,687 \$7,428 \$5,655 \$40,584 \$0 \$51,516 \$58,770 \$307,713 \$5,736	\$2,084,81  \$38,88 \$39,09 \$62,33 \$46,55 \$62,84 \$14,04 \$44,16 \$53,26 \$88,22 \$83,16 \$9,13 \$110,23 \$3,53 \$36,84 \$32,88 \$26,37 \$177,96 \$2,22 \$3,33 \$66,66 \$7,44 \$5,66 \$40,56 \$40,55 \$51,51 \$58,77 \$307,77
TOTAL 371186 371516 371517 371518 371524 371526 371530 371531 371532 371534 371536 371537 371542 371553 371556 371557 371558 371556 371557 371568 37157 371568 37157 37157 371578 371578 371578 371578 371578	U S WEST, INC MT  NEBRASKA GTE NORTH INC NE ARAPAHOE TEL CO ARLINGTON TEL CO ELSIE COMM., INC. BLAIR TEL CO THREE RIVER TELCO CAMBRIDGE TEL CO -NE CONSOLIDATED TELCO CLARKS TEL CO CONSOLIDATED TEL CO NEBRASKA (CONT.) COZAD TEL CO CURTIS TEL CO DALTON TEL CO, INC DILLER TEL CO EASTERN NEBRASKA TEL EUSTIS TEL EXCHANGE GLENWOOD TEL MEMBER HAMILTON TEL CO HARTMAN TEL EXCH INC HEMINGFORD COOP TEL HERSHEY COOP TEL HERSHEY COOP TEL HERSHEY COOP TEL HCS OF NE HOOPER TEL CO K & M TEL CO, INC KEYSTONE-ARTHUR TEL ALIANT COMM. CO. NEBRASKA CENTRAL TEL NORTHEAST NEBRASKA GREAT PLAINS COMMUN PIERCE TEL CO PLAINVIEW TEL CO	\$1,313,197  \$6,281,317  \$0 \$51,920 \$154,462 \$35,768 \$0 \$144,895 \$260,496 \$103,778 \$151,487 \$361,762  \$0 \$311,844 \$252,793 \$441,976 \$256,451 \$12,548 \$154,644 \$31,482 \$0 \$125,015 \$75,593 \$2,256 \$3,141 \$35,502 \$9,974 \$41,294 \$118,202 \$0 \$311,559 \$238,658 \$1,048,318 \$5,538 \$723	\$1,687,692  \$6,645,498 \$0 \$155,520 \$111,204 \$60,480 \$0 \$119,976 \$237,624 \$50,580 \$144,756 \$208,272  \$0 \$354,432 \$337,800 \$29,292 \$257,328 \$12,540 \$209,376 \$113,748 \$0 \$127,464 \$110,304 \$6,396 \$20,724 \$119,016 \$0 \$206,064 \$211,332 \$1,166,004 \$17,880 \$1,188	\$8,071,248 \$0 \$155,520 \$156,372 \$249,348 \$0 \$186,324 \$251,364 \$56,172 \$176,640 \$213,072 \$332,640 \$36,552 \$440,940 \$14,136 \$147,372 \$131,400 \$105,516 \$505,836 \$8,916 \$13,284 \$26,748 \$29,712 \$22,620 \$162,336 \$0 \$206,064 \$235,080 \$1,230,852 \$22,944 \$4,500	\$1,891,446 \$0 \$38,880 \$39,093 \$62,337 \$0 \$46,581 \$62,841 \$14,043 \$44,160 \$53,268 \$88,293 \$83,160 \$9,138 \$110,235 \$3,534 \$36,843 \$32,850 \$26,379 \$28,071 \$2,229 \$3,321 \$3,534 \$5,655 \$40,584 \$5,655 \$40,584 \$5,655 \$40,584 \$55,655 \$40,584 \$51,516 \$58,770 \$307,713 \$51,736 \$51,736 \$51,736	\$2,010,168 \$0 \$38,880 \$39,093 \$62,337 \$0 \$46,581 \$14,043 \$44,160 \$53,268 \$88,293 \$83,160 \$9,138 \$110,235 \$3,534 \$36,843 \$32,850 \$9,138 \$111,235 \$3,534 \$36,843 \$32,850 \$56,687 \$7,428 \$5,655 \$40,584 \$5,655 \$40,584 \$5,655 \$40,584 \$5,736 \$51,516 \$58,770 \$307,713 \$5,736 \$1,125	\$2,084,817 \$0 \$38,880 \$39,093 \$62,337 \$0 \$46,581 \$14,043 \$44,160 \$53,268 \$88,293 \$83,160 \$9,138 \$110,235 \$3,534 \$36,843 \$32,850 \$177,969 \$2,229 \$3,321 \$5,655 \$40,584 \$5,655 \$40,584 \$50 \$51,516 \$58,770 \$307,713 \$5,736 \$1,125	\$2,084,81 \$38,88 \$39,09 \$62,33 \$46,58 \$62,84 \$14,04 \$44,16 \$53,26 \$83,16 \$9,13 \$110,23 \$3,53 \$36,84 \$32,85 \$26,37 \$177,96 \$2,22 \$3,33 \$40,58 \$51,51 \$51,51 \$51,51 \$51,51 \$55,73 \$51,51
TOTAL 371186 371186 371517 371518 371524 371526 371530 371531 371532 371534 371536 371537 371542 371545 371556 371557 371558 3715563 3715563 371562 371563 371563 371563 371565 371567 371577 371588 371577 371588	U S WEST, INC MT  NEBRASKA GTE NORTH INC NE ARAPAHOE TEL CO ARLINGTON TEL CO ELSIE COMM., INC. BLAIR TEL CO THREE RIVER TELCO CAMBRIDGE TEL CO -NE CONSOLIDATED TELCO CLARKS TEL CO CONSOLIDATED TEL CO NEBRASKA (CONT.) COZAD TEL CO CURTIS TEL CO CURTIS TEL CO CURTIS TEL CO CURTIS TEL CO HARTINGTON TEL CO DILLER TEL CO DALTON TEL CO, INC DILLER TEL CO CASTERN NEBRASKA TEL EUSTIS TEL EXCHANGE GLENWOOD TEL MEMBER HAMILTON TEL CO HARTINGTON TEL CO HARTMAN TEL EXCH INC HENDERSON CO-OP TEL HERSHEY COOP TEL HERSHEY COOP TEL CO HOME TEL CO K & M TEL CO, INC K & M TEL CO, INC K & M TEL CO, INC KEYSTONE-ARTHUR TEL ALIANT COMM. CO. NEBRASKA CENTRAL TEL NORTHEAST NEBRASKA GREAT PLAINS COMMUN PIERCE TEL CO	\$1,313,197  \$6,281,317  \$0 \$51,920 \$154,462 \$35,768 \$0 \$144,895 \$260,496 \$103,778 \$151,487 \$361,762   \$0 \$311,844 \$252,793 \$41,976 \$256,451 \$12,548 \$154,644 \$31,482 \$0 \$125,015 \$75,593 \$2,256 \$3,141 \$35,502 \$9,974 \$41,294 \$118,202 \$0 \$311,559 \$238,658 \$1,048,318 \$5,538	\$1,687,692  \$6,645,498 \$0 \$155,520 \$111,204 \$60,480 \$0 \$119,976 \$237,624 \$50,580 \$144,756 \$208,272  \$337,800 \$29,292 \$257,328 \$12,540 \$209,376 \$113,748 \$0 \$127,464 \$110,304 \$6,396 \$25,860 \$20,724 \$119,016 \$0 \$206,064 \$211,332 \$1,166,004 \$17,880	\$8,071,248 \$0 \$155,520 \$156,372 \$249,348 \$0 \$186,324 \$251,364 \$56,172 \$176,640 \$213,072 \$332,640 \$36,552 \$440,940 \$14,136 \$147,372 \$131,400 \$105,516 \$505,836 \$8,916 \$13,284 \$26,748 \$29,712 \$22,620 \$162,336 \$0 \$206,064 \$235,080 \$1,230,852 \$22,944	\$1,891,446 \$0 \$38,880 \$39,093 \$62,337 \$0 \$46,581 \$62,841 \$14,043 \$44,160 \$53,268 \$0 \$88,293 \$83,160 \$9,138 \$110,235 \$3,534 \$36,843 \$32,850 \$0 \$26,379 \$28,071 \$2,229 \$3,321 \$6,687 \$7,428 \$5,655 \$40,584 \$0 \$51,516 \$58,770 \$307,713	\$2,010,168 \$0 \$38,880 \$39,093 \$62,337 \$0 \$46,581 \$14,043 \$44,160 \$53,268 \$0 \$88,293 \$33,160 \$9,138 \$110,235 \$3,534 \$36,843 \$32,850 \$0 \$26,379 \$121,827 \$2,229 \$3,321 \$6,687 \$7,428 \$5,655 \$40,584 \$0 \$51,516 \$58,770 \$307,713	\$2,084,817 \$0 \$38,880 \$39,093 \$62,337 \$0 \$46,581 \$62,841 \$14,043 \$44,160 \$53,268 \$0 \$88,293 \$83,160 \$9,138 \$110,235 \$3,534 \$36,843 \$32,850 \$0 \$26,379 \$177,969 \$2,229 \$3,321 \$6,687 \$7,428 \$5,655 \$40,584 \$0 \$51,516 \$58,770 \$307,713 \$5,736	\$2,084,81 \$38,88 \$39,09 \$62,33 \$46,58 \$62,84 \$14,04 \$44,16 \$53,26 \$88,29 \$83,16 \$9,13 \$110,22 \$3,53 \$36,84 \$26,37 \$177,96 \$2,22 \$3,32 \$6,68 \$7,42

Table 3.12 High Cost Loop Payment Projections By Study Area

		High Cos						
Study Area		1998	1999	2000	2000	2000	2000	2000
ID Code	Study Area Name	Total	Total	Total	1st Quarter	2nd Quarter	3rd Quarter	4th Quarter
371592	STANTON TEL CO, INC	\$242,137	\$225,648	\$229,368	\$57,342	¢57.242	¢57.242	\$57,342
371592	UTC OF THE WEST-NE	\$242,137	\$225,646 \$19,674	\$611,304	\$17,342 \$124,848	\$57,342 \$149,814	\$57,342 \$168,321	\$168,321
371597	WAUNETA TEL CO	\$342,432	\$400,416	\$378,780	\$94,695	\$94,695	\$94,695	\$94,695
372455	BENKELMAN TEL CO	\$295,814	\$437,616	\$455,292	\$113,823	\$113,823	\$113,823	\$113,823
375143	U S WEST, INC NE	\$0	\$0	\$0	\$0	\$0	\$0	\$0
TOTAL	NEVADA	\$3,252,723	\$4,236,792	\$4,419,954	\$1,103,403	\$1,103,403	\$1,106,574	\$1,106,574
552220	FILER MUTUAL TEL -NV	\$0	\$0	\$0 \$04,470	\$0 \$40.700	\$0 \$40.700	\$0	\$0
552223 552233	CENTURY-GEM STATE-NV RURAL TEL CO - NV	\$60,357 \$339,628	\$44,484	\$61,470 \$345,588	\$13,782 \$86,397	\$13,782 \$86,397	\$16,953 \$86,397	\$16,953 \$86,397
552284	BEEHIVE TEL CO - NV	\$60,837	\$318,696 \$4,188	\$345,566 \$44,172	\$11,043	\$11,043	\$11,043	\$11,043
552302	CONTEL OF CALIF-NV	\$0	\$0	\$0	\$0	\$0	\$0	\$0
552348	CENTEL OF NV	\$0	\$0	\$0	\$0	\$0	\$0	\$0
552349	CHURCHILL COUNTY TEL	\$1,138,236	\$1,119,708	\$1,675,692	\$418,923	\$418,923	\$418,923	\$418,923
552351	LINCOLN CTY TEL SYS	\$77,578	\$25,524	\$18,960	\$4,740	\$4,740	\$4,740	\$4,740
552353	MOAPA VALLEY TEL CO.	\$0	\$0	\$0	\$0	\$0	\$0	\$0
552356	RIO VIRGIN TEL CO	\$28,694	\$0	\$0	\$0	\$0	\$0	\$0
553304	HUMBOLDT TEL CO	\$340,953	\$381,768	\$381,768	\$95,442	\$95,442	\$95,442	\$95,442
554431 554432	CITIZENS-NV-NORTH CITIZENS-NV-SOUTH	\$1,206,441 \$0	\$2,332,884 \$9,540	\$1,764,252 \$128,052	\$441,063 \$32,013	\$441,063 \$32,013	\$441,063 \$32,013	\$441,063 \$32,013
555173	NEVADA BELL	\$0 \$0	\$9,540 \$0	\$128,032	\$32,013	\$32,013	\$32,013	\$32,013
333173	NEVADA BEEL	ΨΟ	ΨΟ	ΨΟ	ΨΟ	ΨΟ	ΨΟ	ΨΟ
TOTAL	NEW HAMPSHIRE	\$2,473,619	\$1,648,044	\$1,146,768	\$286,692	\$286,692	\$286,692	\$286,692
120038	BRETTON WOODS TEL CO	\$16,167	\$0	\$0	\$0	\$0	\$0	\$0
120039	GRANITE STATE TEL	\$402,241	\$521,280	\$497,712	\$124,428	\$124,428	\$124,428	\$124,428
120042	DIXVILLE TEL CO	\$21,582	\$12,288	\$14,772	\$3,693	\$3,693	\$3,693	\$3,693
120043	DUNBARTON TEL CO	\$0	\$0 \$505.334	\$0 \$224 576	\$0 \$01.144	\$0 \$01.144	\$0 \$01.144	\$0 \$04.444
120045 120047	KEARSARGE TEL CO MERRIMACK COUNTY TEL	\$456,419 \$141,065	\$505,224 \$39,624	\$324,576 \$103,332	\$81,144 \$25,833	\$81,144 \$25,833	\$81,144 \$25,833	\$81,144 \$25,833
120047	UNION TEL CO	\$141,065	\$39,624 \$0	\$103,332	\$25,833 \$0	\$25,833 \$0	\$25,833 \$0	\$25,833 \$0
120043	WILTON TEL CO - NH	\$0 \$0	\$0 \$0	\$0	\$0 \$0	\$0	\$0 \$0	\$0
123321	MCTA, INC.	\$636,776	\$569,628	\$206,376	\$51,594	\$51,594	\$51,594	\$51,594
125113	NEW ENGLAND TEL-NH	\$799,369	\$0	\$0	\$0	\$0	\$0	\$0
TOTAL	NEW JERSEY	\$2,012,385	\$0	\$0	\$0	\$0	\$0	\$0
160135	WARWICK VALLEY-NJ	\$0	\$0 \$0	\$0 \$0	\$0 \$0	\$0 \$0	\$0 \$0	\$0
160138 165120	UNITED TEL - NJ, INC NEW JERSEY BELL	\$2,012,385 \$0	\$0 \$0	\$0 \$0	\$0 \$0	\$0 \$0	\$0 \$0	\$0 \$0
103120	NEW JERSET BELL	Φ0	Φ0	φU	φυ	φU	φυ	φU
TOTAL	NEW MEXICO	\$19,260,613	\$20,890,752	\$18,575,949	\$4,962,096	\$4,612,293	\$4,500,780	\$4,500,780
TOTAL 492066	NEW MEXICO DELL TEL CO-OP - NM	\$19,260,613 \$469,445	\$20,890,752 \$459,804	\$18,575,949 \$492,012	\$4,962,096 \$123,003	\$4,612,293 \$123,003	\$4,500,780 \$123,003	\$4,500,780 \$123,003
492066 492080	DELL TEL CO-OP - NM GTE SOUTHWEST INC-NM	\$469,445 \$0	\$459,804 \$0	\$492,012 \$0	\$123,003 \$0	\$123,003 \$0	\$123,003 \$0	\$123,003 \$0
492066 492080 492176	DELL TEL CO-OP - NM GTE SOUTHWEST INC-NM VALLEY TEL COOP - NM	\$469,445 \$0 \$537,440	\$459,804 \$0 \$414,708	\$492,012 \$0 \$502,776	\$123,003 \$0 \$125,694	\$123,003 \$0 \$125,694	\$123,003 \$0 \$125,694	\$123,003 \$0 \$125,694
492066 492080 492176 492177	DELL TEL CO-OP - NM GTE SOUTHWEST INC-NM VALLEY TEL COOP - NM CON. WEST DBA GTE NM	\$469,445 \$0 \$537,440 \$2,695,665	\$459,804 \$0 \$414,708 \$2,440,368	\$492,012 \$0 \$502,776 \$1,314,588	\$123,003 \$0 \$125,694 \$328,647	\$123,003 \$0 \$125,694 \$328,647	\$123,003 \$0 \$125,694 \$328,647	\$123,003 \$0 \$125,694 \$328,647
492066 492080 492176	DELL TEL CO-OP - NM GTE SOUTHWEST INC-NM VALLEY TEL COOP - NM CON. WEST DBA GTE NM BACA VALLEY TEL CO	\$469,445 \$0 \$537,440	\$459,804 \$0 \$414,708	\$492,012 \$0 \$502,776	\$123,003 \$0 \$125,694	\$123,003 \$0 \$125,694	\$123,003 \$0 \$125,694	\$123,003 \$0 \$125,694
492066 492080 492176 492177 492259	DELL TEL CO-OP - NM GTE SOUTHWEST INC-NM VALLEY TEL COOP - NM CON. WEST DBA GTE NM BACA VALLEY TEL CO NEW MEXICO (CONT.)	\$469,445 \$0 \$537,440 \$2,695,665 \$354,590	\$459,804 \$0 \$414,708 \$2,440,368 \$388,116	\$492,012 \$0 \$502,776 \$1,314,588 \$400,812	\$123,003 \$0 \$125,694 \$328,647 \$100,203	\$123,003 \$0 \$125,694 \$328,647 \$100,203	\$123,003 \$0 \$125,694 \$328,647 \$100,203	\$123,003 \$0 \$125,694 \$328,647 \$100,203
492066 492080 492176 492177	DELL TEL CO-OP - NM GTE SOUTHWEST INC-NM VALLEY TEL COOP - NM CON. WEST DBA GTE NM BACA VALLEY TEL CO	\$469,445 \$0 \$537,440 \$2,695,665	\$459,804 \$0 \$414,708 \$2,440,368	\$492,012 \$0 \$502,776 \$1,314,588	\$123,003 \$0 \$125,694 \$328,647	\$123,003 \$0 \$125,694 \$328,647 \$100,203	\$123,003 \$0 \$125,694 \$328,647	\$123,003 \$0 \$125,694 \$328,647 \$100,203
492066 492080 492176 492177 492259	DELL TEL CO-OP - NM GTE SOUTHWEST INC-NM VALLEY TEL COOP - NM CON. WEST DBA GTE NM BACA VALLEY TEL CO NEW MEXICO (CONT.) ENMR TEL COOP INC-NM	\$469,445 \$0 \$537,440 \$2,695,665 \$354,590 \$2,871,467	\$459,804 \$0 \$414,708 \$2,440,368 \$388,116 \$3,247,368	\$492,012 \$0 \$502,776 \$1,314,588 \$400,812 \$2,888,496	\$123,003 \$0 \$125,694 \$328,647 \$100,203	\$123,003 \$0 \$125,694 \$328,647 \$100,203	\$123,003 \$0 \$125,694 \$328,647 \$100,203	\$123,003 \$0 \$125,694 \$328,647 \$100,203
492066 492080 492176 492177 492259 492262 492263 492264 492265	DELL TEL CO-OP - NM GTE SOUTHWEST INC-NM VALLEY TEL COOP - NM CON. WEST DBA GTE NM BACA VALLEY TEL CO NEW MEXICO (CONT.) ENMR TEL COOP INC-NM LA JICARITA RURAL	\$469,445 \$0 \$537,40 \$2,695,665 \$354,590 \$2,871,467 \$407,682 \$623,402 \$140,305	\$459,804 \$0 \$414,708 \$2,440,368 \$388,116 \$3,247,368 \$417,672	\$492,012 \$0 \$502,776 \$1,314,588 \$400,812 \$2,888,496 \$490,548	\$123,003 \$0 \$125,694 \$328,647 \$100,203 \$722,124 \$122,637	\$123,003 \$0 \$125,694 \$328,647 \$100,203 \$722,124 \$122,637 \$198,993 \$158,685	\$123,003 \$0 \$125,694 \$328,647 \$100,203 \$722,124 \$122,637	\$123,003 \$0 \$125,694 \$328,647 \$100,203 \$722,124 \$122,637 \$198,993 \$158,685
492066 492080 492176 492177 492259 492262 492263 492264 492265 492268	DELL TEL CO-OP - NM GTE SOUTHWEST INC-NM VALLEY TEL COOP - NM CON. WEST DBA GTE NM BACA VALLEY TEL CO NEW MEXICO (CONT.) ENMR TEL COOP INC-NM LA JICARITA RURAL LEACO RURAL TEL COOP TULAROSA BASIN TEL. WESTERN NEW MEXICO	\$469,445 \$0 \$537,440 \$2,695,665 \$354,590 \$2,871,467 \$407,682 \$623,402 \$140,305 \$3,207,997	\$459,804 \$0 \$414,708 \$2,440,368 \$388,116 \$3,247,368 \$417,672 \$616,056 \$148,704 \$3,190,488	\$492,012 \$0 \$502,776 \$1,314,588 \$400,812 \$2,888,496 \$490,548 \$795,972 \$634,740 \$3,037,896	\$123,003 \$0 \$125,694 \$328,647 \$100,203 \$722,124 \$122,637 \$198,993 \$158,685 \$759,474	\$123,003 \$0 \$125,694 \$328,647 \$100,203 \$722,124 \$122,637 \$198,993 \$158,685 \$759,474	\$123,003 \$0 \$125,694 \$328,647 \$100,203 \$722,124 \$122,637 \$198,993 \$158,685 \$759,474	\$123,003 \$0 \$125,694 \$328,647 \$100,203 \$722,124 \$122,637 \$198,993 \$158,685 \$759,474
492066 492080 492176 492177 492259 492262 492263 492264 492265 492268 492270	DELL TEL CO-OP - NM GTE SOUTHWEST INC-NM VALLEY TEL COOP - NM CON. WEST DBA GTE NM BACA VALLEY TEL CO NEW MEXICO (CONT.) ENMR TEL COOP INC-NM LA JICARITA RURAL LEACO RURAL TEL COOP TULAROSA BASIN TEL. WESTERN NEW MEXICO PENASCO VALLEY TEL	\$469,445 \$0 \$537,440 \$2,695,665 \$354,590 \$2,871,467 \$407,682 \$623,402 \$140,305 \$3,207,997 \$1,682,320	\$459,804 \$0 \$414,708 \$2,440,368 \$388,116 \$3,247,368 \$417,672 \$616,056 \$148,704 \$3,190,488 \$1,912,860	\$492,012 \$0 \$502,776 \$1,314,588 \$400,812 \$2,888,496 \$490,548 \$795,972 \$634,740 \$3,037,896 \$2,157,684	\$123,003 \$0 \$125,694 \$328,647 \$100,203 \$722,124 \$122,637 \$198,993 \$158,685 \$759,474 \$535,911	\$123,003 \$0 \$125,694 \$328,647 \$100,203 \$722,124 \$122,637 \$198,993 \$158,685 \$759,474 \$540,591	\$123,003 \$0 \$125,694 \$328,647 \$100,203 \$722,124 \$122,637 \$198,993 \$158,685 \$759,474 \$540,591	\$123,003 \$0 \$125,694 \$328,647 \$100,203 \$722,124 \$122,637 \$198,993 \$158,685 \$759,474 \$540,591
492066 492080 492176 492177 492259 492263 492264 492265 492268 492270 492272	DELL TEL CO-OP - NM GTE SOUTHWEST INC-NM VALLEY TEL COOP - NM CON. WEST DBA GTE NM BACA VALLEY TEL CO NEW MEXICO (CONT.) ENMR TEL COOP INC-NM LA JICARITA RURAL LEACO RURAL TEL COOP TULAROSA BASIN TEL. WESTERN NEW MEXICO PENASCO VALLEY TEL ROOSEVELT CNTY RURAL	\$469,445 \$0 \$537,440 \$2,695,665 \$354,590 \$2,871,467 \$407,682 \$623,402 \$140,302 \$3,207,997 \$1,682,320 \$523,590	\$459,804 \$0 \$414,708 \$2,440,368 \$388,116 \$3,247,368 \$417,672 \$616,056 \$148,704 \$3,190,488 \$1,912,860 \$497,904	\$492,012 \$0 \$502,776 \$1,314,588 \$400,812 \$2,888,496 \$490,548 \$795,972 \$634,740 \$3,037,896 \$2,157,684 \$652,128	\$123,003 \$0 \$125,694 \$328,647 \$100,203 \$722,124 \$122,637 \$198,993 \$158,685 \$759,474 \$535,911 \$163,032	\$123,003 \$0 \$125,694 \$328,647 \$100,203 \$722,124 \$122,637 \$198,993 \$158,685 \$759,474 \$540,591 \$163,032	\$123,003 \$0 \$125,694 \$328,647 \$100,203 \$722,124 \$122,637 \$198,993 \$158,685 \$759,474 \$540,591 \$163,032	\$123,003 \$0 \$125,694 \$328,647 \$100,203 \$722,124 \$122,637 \$198,993 \$158,685 \$759,474 \$540,591 \$163,032
492066 492080 492176 492177 492259 492262 492263 492264 492265 492268 492272 492272	DELL TEL CO-OP - NM GTE SOUTHWEST INC-NM VALLEY TEL COOP - NM CON. WEST DBA GTE NM BACA VALLEY TEL CO NEW MEXICO (CONT.) ENMR TEL COOP INC-NM LA JICARITA RURAL LEACO RURAL TEL COOP TULAROSA BASIN TEL. WESTERN NEW MEXICO PENASCO VALLEY TEL ROOSEVELT CNTY RURAL CENTURYTEL SW-NM	\$469,445 \$537,440 \$2,695,665 \$354,590 \$2,871,467 \$407,682 \$623,402 \$140,305 \$3,207,997 \$1,682,320 \$523,590 \$947,364	\$459,804 \$0 \$414,708 \$2,440,368 \$388,116 \$3,247,368 \$417,672 \$616,056 \$148,704 \$3,190,488 \$1,912,860 \$497,904 \$1,125,696	\$492,012 \$0 \$502,776 \$1,314,588 \$400,812 \$2,888,496 \$490,548 \$795,972 \$634,740 \$3,037,896 \$2,157,684 \$652,128 \$1,339,812	\$123,003 \$0 \$125,694 \$328,647 \$100,203 \$722,124 \$122,637 \$198,993 \$158,685 \$759,474 \$535,911 \$163,032 \$334,953	\$123,003 \$0 \$125,694 \$328,647 \$100,203 \$722,124 \$122,637 \$198,993 \$158,685 \$759,474 \$540,591 \$163,032 \$334,953	\$123,003 \$0 \$125,694 \$328,647 \$100,203 \$722,124 \$122,637 \$198,993 \$158,685 \$759,474 \$540,591 \$163,032 \$334,953	\$123,003 \$00 \$125,694 \$328,647 \$100,203 \$722,124 \$122,637 \$198,993 \$158,685 \$759,474 \$540,591 \$163,032 \$334,953
492066 492080 492176 492177 492259 492263 492264 492265 492268 492270 492272	DELL TEL CO-OP - NM GTE SOUTHWEST INC-NM VALLEY TEL COOP - NM CON. WEST DBA GTE NM BACA VALLEY TEL CO NEW MEXICO (CONT.) ENMR TEL COOP INC-NM LA JICARITA RURAL LEACO RURAL TEL COOP TULAROSA BASIN TEL. WESTERN NEW MEXICO PENASCO VALLEY TEL ROOSEVELT CNTY RURAL CENTURYTEL SW-NM NAVAJO COMMUN-NM	\$469,445 \$537,440 \$2,695,665 \$354,590 \$2,871,467 \$407,682 \$623,402 \$140,305 \$3,207,997 \$1,682,320 \$523,590 \$947,364 \$1,609,440	\$459,804 \$0 \$414,708 \$2,440,368 \$388,116 \$3,247,368 \$417,672 \$616,056 \$148,704 \$3,190,488 \$1,912,860 \$497,904 \$1,125,696 \$1,606,992	\$492,012 \$0 \$502,776 \$1,314,588 \$400,812 \$2,888,496 \$490,548 \$795,972 \$634,740 \$3,037,896 \$2,157,684 \$652,128 \$1,339,812 \$1,527,600	\$123,003 \$0 \$125,694 \$328,647 \$100,203 \$722,124 \$122,637 \$198,993 \$158,685 \$759,474 \$535,911 \$163,032 \$334,953 \$381,900	\$123,003 \$0 \$125,694 \$328,647 \$100,203 \$722,124 \$122,637 \$198,993 \$158,685 \$759,474 \$540,591 \$163,032	\$123,003 \$0 \$125,694 \$328,647 \$100,203 \$722,124 \$122,637 \$198,993 \$158,685 \$759,474 \$540,591 \$163,032 \$334,953 \$381,900	\$123,003 \$0 \$125,694 \$328,647 \$100,203 \$722,124 \$122,637 \$198,993 \$158,685 \$759,474 \$540,591 \$163,032 \$334,953 \$381,900
492066 492080 492176 492177 492259 492262 492263 492264 492265 492270 492272 492274 494449	DELL TEL CO-OP - NM GTE SOUTHWEST INC-NM VALLEY TEL COOP - NM CON. WEST DBA GTE NM BACA VALLEY TEL CO NEW MEXICO (CONT.) ENMR TEL COOP INC-NM LA JICARITA RURAL LEACO RURAL TEL COOP TULAROSA BASIN TEL. WESTERN NEW MEXICO PENASCO VALLEY TEL ROOSEVELT CNTY RURAL CENTURYTEL SW-NM	\$469,445 \$537,440 \$2,695,665 \$354,590 \$2,871,467 \$407,682 \$623,402 \$140,305 \$3,207,997 \$1,682,320 \$523,590 \$947,364	\$459,804 \$0 \$414,708 \$2,440,368 \$388,116 \$3,247,368 \$417,672 \$616,056 \$148,704 \$3,190,488 \$1,912,860 \$497,904 \$1,125,696	\$492,012 \$0 \$502,776 \$1,314,588 \$400,812 \$2,888,496 \$490,548 \$795,972 \$634,740 \$3,037,896 \$2,157,684 \$652,128 \$1,339,812	\$123,003 \$0 \$125,694 \$328,647 \$100,203 \$722,124 \$122,637 \$198,993 \$158,685 \$759,474 \$535,911 \$163,032 \$334,953	\$123,003 \$0 \$125,694 \$328,647 \$100,203 \$722,124 \$122,637 \$198,993 \$158,685 \$759,474 \$540,591 \$163,032 \$334,953 \$381,900	\$123,003 \$0 \$125,694 \$328,647 \$100,203 \$722,124 \$122,637 \$198,993 \$158,685 \$759,474 \$540,591 \$163,032 \$334,953	\$123,003 \$0 \$125,694 \$328,647 \$100,203 \$722,124 \$122,637 \$198,993 \$158,685 \$759,474 \$540,591 \$163,032 \$334,953
492066 492080 492176 492177 492259 492263 492264 492265 492268 492270 492272 4924449 495105	DELL TEL CO-OP - NM GTE SOUTHWEST INC-NM VALLEY TEL COOP - NM CON. WEST DBA GTE NM BACA VALLEY TEL CO NEW MEXICO (CONT.) ENMR TEL COOP INC-NM LA JICARITA RURAL LEACO RURAL TEL COOP TULAROSA BASIN TEL. WESTERN NEW MEXICO PENASCO VALLEY TEL ROOSEVELT CNTY RURAL CENTURYTEL SW-NM NAVAJO COMMUN-NM U S WEST, INC NM	\$469,445 \$0 \$537,440 \$2,695,665 \$354,590 \$2,871,467 \$407,682 \$623,402 \$140,305 \$3,207,997 \$1,682,320 \$523,590 \$947,364 \$1,609,440 \$3,189,906	\$459,804 \$0 \$414,708 \$2,440,368 \$388,116 \$3,247,368 \$417,672 \$616,056 \$148,704 \$3,190,488 \$1,912,860 \$497,904 \$1,125,696 \$1,606,992 \$4,424,016	\$492,012 \$0 \$502,776 \$1,314,588 \$400,812 \$2,888,496 \$490,548 \$795,972 \$634,740 \$3,037,896 \$2,157,684 \$652,128 \$1,339,812 \$1,527,600 \$2,340,885	\$123,003 \$0 \$125,694 \$328,647 \$100,203 \$722,124 \$122,637 \$198,993 \$158,685 \$759,474 \$535,911 \$163,032 \$334,953 \$381,900 \$906,840	\$123,003 \$0 \$125,694 \$328,647 \$100,203 \$722,124 \$122,637 \$198,993 \$158,685 \$759,474 \$540,591 \$163,032 \$334,953 \$381,900 \$552,357	\$123,003 \$0 \$125,694 \$328,647 \$100,203 \$722,124 \$122,637 \$198,993 \$158,685 \$759,474 \$540,591 \$163,032 \$334,953 \$381,900 \$440,844 \$3,748,626	\$123,003 \$125,694 \$328,647 \$100,203 \$722,124 \$122,637 \$198,993 \$158,685 \$759,474 \$540,591 \$163,032 \$334,953 \$381,900 \$440,844 \$3,748,626
492066 492080 492176 492177 492259 492262 492263 492264 492265 492268 492270 492272 492274 494449 495105	DELL TEL CO-OP - NM GTE SOUTHWEST INC-NM VALLEY TEL COOP - NM CON. WEST DBA GTE NM BACA VALLEY TEL CO NEW MEXICO (CONT.) ENMR TEL COOP INC-NM LA JICARITA RURAL LEACO RURAL TEL COOP TULAROSA BASIN TEL. WESTERN NEW MEXICO PENASCO VALLEY TEL ROOSEVELT CNTY RURAL CENTURYTEL SW-NM NAVAJO COMMUN-NM U S WEST, INC NM  NEW YORK ARMSTRONG TEL CO-NY	\$469,445 \$537,440 \$2,695,665 \$354,590 \$2,871,467 \$407,682 \$623,402 \$140,305 \$3,207,997 \$1,682,320 \$523,590 \$947,364 \$1,609,440 \$3,189,906 \$10,664,865 \$201,903	\$459,804 \$0 \$414,708 \$2,440,368 \$388,116 \$3,247,368 \$417,672 \$616,056 \$148,704 \$3,190,488 \$1,912,860 \$497,904 \$1,125,696 \$1,606,992 \$4,424,016 \$13,228,377 \$289,920	\$492,012 \$0 \$502,776 \$1,314,588 \$400,812 \$2,888,496 \$490,548 \$795,972 \$634,740 \$3,037,896 \$2,157,684 \$652,128 \$1,339,812 \$1,527,600 \$2,340,885 \$14,991,570 \$365,568	\$123,003 \$0 \$125,694 \$328,647 \$100,203 \$722,124 \$122,637 \$198,993 \$158,685 \$759,474 \$535,911 \$163,032 \$334,953 \$381,900 \$906,840 \$3,745,692 \$91,392	\$123,003 \$0 \$125,694 \$328,647 \$100,203 \$722,124 \$122,637 \$198,993 \$158,685 \$759,474 \$540,591 \$163,032 \$334,953 \$381,900 \$552,357 \$3,748,626 \$91,392	\$123,003 \$0 \$125,694 \$328,647 \$100,203 \$722,124 \$122,637 \$198,993 \$158,685 \$759,474 \$540,591 \$163,032 \$334,953 \$381,900 \$440,844 \$3,748,626 \$91,392	\$123,003 \$5,09 \$125,694 \$328,647 \$100,203 \$722,124 \$122,637 \$198,993 \$158,685 \$759,474 \$540,591 \$163,032 \$334,953 \$381,900 \$440,844 \$3,748,626 \$91,392
492066 492080 492176 492177 492259 492262 492263 492264 492270 492272 492274 494449 495105 TOTAL 150071 150072	DELL TEL CO-OP - NM GTE SOUTHWEST INC-NM VALLEY TEL COOP - NM CON. WEST DBA GTE NM BACA VALLEY TEL CO NEW MEXICO (CONT.) ENMR TEL COOP INC-NM LA JICARITA RURAL LEACO RURAL TEL COOP TULAROSA BASIN TEL. WESTERN NEW MEXICO PENASCO VALLEY TEL ROOSEVELT CNTY RURAL CENTURYTEL SW-NM NAVAJO COMMUN-NM U S WEST, INC NM  NEW YORK ARMSTRONG TEL CO-NY FRONTIER-AUSABLE VAL	\$469,445 \$37,440 \$2,695,665 \$354,590 \$2,871,467 \$407,682 \$623,402 \$140,305 \$3,207,997 \$1,682,320 \$523,590 \$947,364 \$1,609,440 \$3,189,906 \$10,664,865 \$201,903 \$139,590	\$459,804 \$0 \$414,708 \$2,440,368 \$388,116 \$3,247,368 \$417,672 \$616,056 \$148,704 \$3,190,488 \$1,912,860 \$497,904 \$1,125,696 \$1,606,992 \$4,424,016 \$13,228,377 \$289,920 \$133,224	\$492,012 \$0 \$502,776 \$1,314,588 \$400,812 \$2,888,496 \$490,548 \$795,972 \$634,740 \$3,037,896 \$2,157,684 \$652,128 \$1,339,812 \$1,527,600 \$2,340,885 \$14,991,570 \$365,568 \$414,624	\$123,003 \$0 \$125,694 \$328,647 \$100,203 \$722,124 \$122,637 \$198,993 \$158,685 \$759,474 \$535,911 \$163,032 \$334,953 \$381,900 \$906,840 \$3,745,692 \$91,392 \$103,656	\$123,003 \$0 \$125,694 \$328,647 \$100,203 \$722,124 \$122,637 \$198,993 \$158,685 \$759,474 \$540,591 \$163,032 \$334,953 \$381,900 \$552,357 \$3,748,626 \$91,392 \$103,656	\$123,003 \$0 \$125,694 \$328,647 \$100,203 \$722,124 \$122,637 \$198,993 \$158,685 \$759,474 \$540,591 \$163,032 \$334,953 \$381,900 \$440,844 \$3,748,626 \$91,392 \$103,656	\$123,003 \$00 \$125,694 \$328,647 \$100,203 \$722,124 \$122,637 \$198,993 \$158,685 \$759,474 \$540,591 \$163,032 \$334,953 \$381,900 \$440,844 \$3,748,626 \$91,392 \$103,656
492066 492080 492176 492177 492259 492262 492263 492264 492270 492272 492274 492449 495105 TOTAL 150071 150072 150073	DELL TEL CO-OP - NM GTE SOUTHWEST INC-NM VALLEY TEL COOP - NM CON. WEST DBA GTE NM BACA VALLEY TEL CO NEW MEXICO (CONT.) ENMR TEL COOP INC-NM LA JICARITA RURAL LEACO RURAL TEL COOP TULAROSA BASIN TEL. WESTERN NEW MEXICO PENASCO VALLEY TEL ROOSEVELT CNTY RURAL CENTURYTEL SW-NM NAVAJO COMMUN-NM U S WEST, INC NM  NEW YORK ARMSTRONG TEL CO-NY FRONTIER-AUSABLE VAL BERKSHIRE TEL CORP	\$469,445 \$0 \$537,440 \$2,695,665 \$354,590 \$2,871,467 \$407,682 \$623,402 \$140,305 \$3,207,997 \$1,682,320 \$523,590 \$947,364 \$1,609,440 \$3,189,906 \$10,664,865 \$201,903 \$139,590 \$0	\$459,804 \$0 \$414,708 \$2,440,368 \$388,116 \$3,247,368 \$417,672 \$616,056 \$148,704 \$3,190,488 \$1,912,860 \$497,904 \$1,125,696 \$1,606,992 \$4,424,016 \$13,228,377 \$289,920 \$133,224 \$0	\$492,012 \$0 \$502,776 \$1,314,588 \$400,812 \$2,888,496 \$490,548 \$795,972 \$634,740 \$3,037,896 \$2,157,684 \$652,128 \$1,339,812 \$1,527,600 \$2,340,885 \$14,991,570 \$365,568 \$414,624	\$123,003 \$0 \$125,694 \$328,647 \$100,203 \$722,124 \$122,637 \$198,993 \$158,685 \$759,474 \$535,911 \$163,032 \$334,953 \$381,900 \$906,840 \$3,745,692 \$91,392 \$103,656 \$0	\$123,003 \$0 \$125,694 \$328,647 \$100,203 \$722,124 \$122,637 \$198,993 \$158,685 \$759,474 \$540,591 \$163,032 \$334,953 \$381,900 \$552,357 \$3,748,626 \$91,392 \$103,656 \$0	\$123,003 \$0 \$125,694 \$328,647 \$100,203 \$722,124 \$122,637 \$198,993 \$158,685 \$759,474 \$540,591 \$163,032 \$334,953 \$381,900 \$440,844 \$3,748,626 \$91,392 \$103,656 \$0	\$123,003 \$00 \$125,694 \$328,647 \$100,203 \$722,124 \$122,637 \$198,993 \$158,685 \$759,474 \$540,591 \$163,032 \$334,953 \$381,900 \$440,844 \$3,748,626 \$91,392 \$103,656 \$0
492066 492080 492176 492177 492259 492263 492263 492264 492265 492270 492272 492274 494449 495105 TOTAL 150071 150073 150076	DELL TEL CO-OP - NM GTE SOUTHWEST INC-NM VALLEY TEL COOP - NM CON. WEST DBA GTE NM BACA VALLEY TEL CO NEW MEXICO (CONT.) ENMR TEL COOP INC-NM LA JICARITA RURAL LEACO RURAL TEL COOP TULAROSA BASIN TEL. WESTERN NEW MEXICO PENASCO VALLEY TEL ROOSEVELT CNTY RURAL CENTURYTEL SW-NM NAVAJO COMMUN-NM U S WEST, INC NM  NEW YORK ARMSTRONG TEL CO-NY FRONTIER-AUSABLE VAL BERKSHIRE TEL CORP CASSADAGA TEL CORP	\$469,445 \$37,440 \$2,695,665 \$354,590 \$2,871,467 \$407,682 \$623,402 \$140,305 \$3,207,997 \$1,682,320 \$523,590 \$947,364 \$1,609,440 \$3,189,906 \$10,664,865 \$201,903 \$139,590 \$0	\$459,804 \$0 \$414,708 \$2,440,368 \$388,116 \$3,247,368 \$417,672 \$616,056 \$148,704 \$3,190,488 \$1,912,860 \$497,904 \$1,125,696 \$1,606,992 \$4,424,016 \$13,228,377 \$289,920 \$133,224 \$0 \$0	\$492,012 \$0 \$502,776 \$1,314,588 \$400,812 \$2,888,496 \$490,548 \$795,972 \$634,740 \$3,037,896 \$2,157,684 \$652,128 \$1,339,812 \$1,527,600 \$2,340,885 \$14,991,570 \$365,568 \$414,624 \$0 \$0	\$123,003 \$0 \$125,694 \$328,647 \$100,203 \$722,124 \$122,637 \$198,993 \$158,685 \$759,474 \$535,911 \$163,032 \$334,953 \$381,900 \$906,840 \$3,745,692 \$91,392 \$103,656 \$0 \$0	\$123,003 \$0 \$125,694 \$328,647 \$100,203 \$722,124 \$122,637 \$198,993 \$158,685 \$759,474 \$540,591 \$163,032 \$334,953 \$381,900 \$552,357 \$3,748,626 \$91,392 \$103,656 \$0 \$0	\$123,003 \$0 \$125,694 \$328,647 \$100,203 \$722,124 \$122,637 \$198,993 \$158,685 \$759,474 \$540,591 \$163,032 \$334,953 \$381,900 \$440,844 \$3,748,626 \$91,392 \$103,656 \$0 \$0	\$123,003 \$125,694 \$328,647 \$100,203 \$722,124 \$122,637 \$198,993 \$158,685 \$759,474 \$540,591 \$163,032 \$334,953 \$381,900 \$440,844 \$3,748,626 \$91,392 \$103,656 \$0 \$0
492066 492080 492176 492177 492259 492263 492264 492265 492268 492272 492272 492272 494449 495105 TOTAL 150071 150073 150076 150077	DELL TEL CO-OP - NM GTE SOUTHWEST INC-NM VALLEY TEL COOP - NM CON. WEST DBA GTE NM BACA VALLEY TEL CO NEW MEXICO (CONT.) ENMR TEL COOP INC-NM LA JICARITA RURAL LEACO RURAL TEL COOP TULAROSA BASIN TEL. WESTERN NEW MEXICO PENASCO VALLEY TEL ROOSEVELT CNTY RURAL CENTURYTEL SW-NM NAVAJO COMMUN-NM U S WEST, INC NM  NEW YORK ARMSTRONG TEL CO-NY FRONTIER-AUSABLE VAL BERKSHIRE TEL CORP CASSADAGA TEL CORP CHAMPLAIN TEL CO	\$469,445 \$537,440 \$2,695,665 \$354,590 \$2,871,467 \$407,682 \$623,402 \$140,305 \$3,207,997 \$1,682,320 \$523,590 \$947,364 \$1,609,440 \$3,189,906 \$10,664,865 \$201,903 \$139,590 \$0 \$0 \$336,716	\$459,804 \$0 \$414,708 \$2,440,368 \$388,116 \$3,247,368 \$417,672 \$616,056 \$148,704 \$3,190,488 \$1,912,860 \$497,904 \$1,125,696 \$1,606,992 \$4,424,016 \$13,228,377 \$289,920 \$133,224 \$0 \$0 \$2,281,125	\$492,012 \$0 \$502,776 \$1,314,588 \$400,812 \$2,888,496 \$490,548 \$795,972 \$634,740 \$3,037,896 \$2,157,684 \$652,128 \$1,339,812 \$1,527,600 \$2,340,885 \$414,991,570 \$365,568 \$414,624 \$0 \$0 \$2,180,844	\$123,003 \$0 \$125,694 \$328,647 \$100,203 \$722,124 \$122,637 \$198,993 \$158,685 \$759,474 \$535,911 \$163,032 \$334,953 \$381,900 \$906,840 \$3,745,692 \$91,392 \$103,656 \$0 \$0 \$545,211	\$123,003 \$0 \$125,694 \$328,647 \$100,203 \$722,124 \$122,637 \$198,993 \$158,685 \$759,474 \$540,591 \$163,032 \$334,953 \$381,900 \$552,357 \$3,748,626 \$91,392 \$103,656 \$0 \$0 \$545,211	\$123,003 \$0 \$125,694 \$328,647 \$100,203 \$722,124 \$122,637 \$198,993 \$158,685 \$759,474 \$540,591 \$163,032 \$334,953 \$381,900 \$440,844 \$3,748,626 \$91,392 \$103,656 \$0 \$0 \$0 \$545,211	\$123,003 \$00 \$125,694 \$328,647 \$100,203 \$722,124 \$122,637 \$198,993 \$158,685 \$759,474 \$540,591 \$163,032 \$334,953 \$381,900 \$440,844 \$3,748,626 \$91,392 \$103,656 \$0 \$0 \$545,211
492066 492080 492176 492177 492259 492263 492263 492264 492265 492270 492272 492274 494449 495105 TOTAL 150071 150073 150076	DELL TEL CO-OP - NM GTE SOUTHWEST INC-NM VALLEY TEL COOP - NM CON. WEST DBA GTE NM BACA VALLEY TEL CO NEW MEXICO (CONT.) ENMR TEL COOP INC-NM LA JICARITA RURAL LEACO RURAL TEL COOP TULAROSA BASIN TEL. WESTERN NEW MEXICO PENASCO VALLEY TEL ROOSEVELT CNTY RURAL CENTURYTEL SW-NM NAVAJO COMMUN-NM U S WEST, INC NM  NEW YORK ARMSTRONG TEL CO-NY FRONTIER-AUSABLE VAL BERKSHIRE TEL CORP CASSADAGA TEL CORP	\$469,445 \$537,440 \$2,695,665 \$354,590 \$2,871,467 \$407,682 \$623,402 \$140,305 \$3,207,997 \$1,682,320 \$523,590 \$947,364 \$1,609,440 \$3,189,906 \$10,664,865 \$201,903 \$139,590 \$0 \$0 \$336,716 \$0	\$459,804 \$0 \$414,708 \$2,440,368 \$388,116 \$3,247,368 \$417,672 \$616,056 \$148,704 \$3,190,488 \$1,912,860 \$497,904 \$1,125,696 \$1,606,992 \$4,424,016 \$13,228,377 \$289,920 \$133,224 \$0 \$0	\$492,012 \$0 \$502,776 \$1,314,588 \$400,812 \$2,888,496 \$490,548 \$795,972 \$634,740 \$3,037,896 \$2,157,684 \$652,128 \$1,339,812 \$1,527,600 \$2,340,885 \$14,991,570 \$365,568 \$414,624 \$0 \$0 \$2,180,844 \$0	\$123,003 \$0 \$125,694 \$328,647 \$100,203 \$722,124 \$122,637 \$198,993 \$158,685 \$759,474 \$535,911 \$163,032 \$334,953 \$381,900 \$906,840 \$3,745,692 \$91,392 \$103,656 \$0 \$0	\$123,003 \$0 \$125,694 \$328,647 \$100,203 \$722,124 \$122,637 \$198,993 \$158,685 \$759,474 \$540,591 \$163,032 \$334,953 \$381,900 \$552,357 \$3,748,626 \$91,392 \$103,656 \$0 \$0 \$545,211	\$123,003 \$0 \$125,694 \$328,647 \$100,203 \$722,124 \$122,637 \$198,993 \$158,685 \$759,474 \$540,591 \$163,032 \$334,953 \$381,900 \$440,844 \$3,748,626 \$91,392 \$103,656 \$0 \$0 \$545,211 \$0	\$123,003 \$125,694 \$328,647 \$100,203 \$722,124 \$122,637 \$198,993 \$158,685 \$759,474 \$540,591 \$163,032 \$334,953 \$381,900 \$440,844 \$3,748,626 \$91,392 \$103,656 \$0 \$545,211 \$0
492066 492080 492176 492177 492259 492262 492263 492264 492265 492270 492272 492274 494449 495105 TOTAL 150071 150072 150073 150076 150077	DELL TEL CO-OP - NM GTE SOUTHWEST INC-NM VALLEY TEL COOP - NM CON. WEST DBA GTE NM BACA VALLEY TEL CO NEW MEXICO (CONT.) ENMR TEL COOP INC-NM LA JICARITA RURAL LEACO RURAL TEL COOP TULAROSA BASIN TEL. WESTERN NEW MEXICO PENASCO VALLEY TEL ROOSEVELT CNTY RURAL CENTURYTEL SW-NM NAVAJO COMMUN-NM U S WEST, INC NM  NEW YORK ARMSTRONG TEL CO-NY FRONTIER-AUSABLE VAL BERKSHIRE TEL CORP CASSADAGA TEL CORP CHAMPLAIN TEL CO CHAUTAUQUA & ERIE	\$469,445 \$537,440 \$2,695,665 \$354,590 \$2,871,467 \$407,682 \$623,402 \$140,305 \$3,207,997 \$1,682,320 \$523,590 \$947,364 \$1,609,440 \$3,189,906 \$10,664,865 \$201,903 \$139,590 \$0 \$0 \$336,716	\$459,804 \$00 \$414,708 \$2,440,368 \$388,116 \$3,247,368 \$417,672 \$616,056 \$148,704 \$3,190,488 \$1,912,860 \$497,904 \$1,125,696 \$1,606,992 \$4,424,016 \$13,228,377 \$289,920 \$133,224 \$0 \$0 \$2,281,125 \$0	\$492,012 \$0 \$502,776 \$1,314,588 \$400,812 \$2,888,496 \$490,548 \$795,972 \$634,740 \$3,037,896 \$2,157,684 \$652,128 \$1,339,812 \$1,527,600 \$2,340,885 \$414,991,570 \$365,568 \$414,624 \$0 \$0 \$2,180,844	\$123,003 \$0 \$125,694 \$328,647 \$100,203 \$722,124 \$122,637 \$198,993 \$158,685 \$759,474 \$535,911 \$163,032 \$334,953 \$381,900 \$906,840 \$3,745,692 \$91,392 \$103,656 \$0 \$0 \$545,211	\$123,003 \$0 \$125,694 \$328,647 \$100,203 \$722,124 \$122,637 \$198,993 \$158,685 \$759,474 \$540,591 \$163,032 \$334,953 \$381,900 \$552,357 \$3,748,626 \$91,392 \$103,656 \$0 \$0 \$545,211	\$123,003 \$0 \$125,694 \$328,647 \$100,203 \$722,124 \$122,637 \$198,993 \$158,685 \$759,474 \$540,591 \$163,032 \$334,953 \$381,900 \$440,844 \$3,748,626 \$91,392 \$103,656 \$0 \$0 \$0 \$545,211	\$123,003 \$00 \$125,694 \$328,647 \$100,203 \$722,124 \$122,637 \$198,993 \$158,685 \$759,474 \$540,591 \$163,032 \$334,953 \$381,900 \$440,844 \$3,748,626 \$91,392 \$103,656 \$0 \$0 \$545,211
492066 492080 492176 492177 492259 492262 492263 492264 492270 492272 492274 494449 495105 TOTAL 150071 150072 150073 150078 150079	DELL TEL CO-OP - NM GTE SOUTHWEST INC-NM VALLEY TEL COOP - NM CON. WEST DBA GTE NM BACA VALLEY TEL CO NEW MEXICO (CONT.) ENMR TEL COOP INC-NM LA JICARITA RURAL LEACO RURAL TEL COOP TULAROSA BASIN TEL. WESTERN NEW MEXICO PENASCO VALLEY TEL ROOSEVELT CNTY RURAL CENTURYTEL SW-NM NAVAJO COMMUN-NM U S WEST, INC NM  NEW YORK ARMSTRONG TEL CO-NY FRONTIER-AUSABLE VAL BERKSHIRE TEL CORP CASSADAGA TEL CORP CHAMPLAIN TEL CO CHAUTAUQUA & ERIE CHAZY & WESTPORT	\$469,445 \$0 \$537,440 \$2,695,665 \$354,590 \$2,871,467 \$407,682 \$623,402 \$140,305 \$3,207,997 \$1,682,320 \$523,590 \$947,364 \$1,609,440 \$3,189,906 \$10,664,865 \$201,903 \$139,590 \$0 \$336,716 \$0 \$287,997	\$459,804 \$0 \$414,708 \$2,440,368 \$388,116 \$3,247,368 \$417,672 \$616,056 \$148,704 \$3,190,488 \$1,912,860 \$497,904 \$1,125,696 \$1,606,992 \$4,424,016 \$13,228,377 \$289,920 \$133,224 \$0 \$0 \$2,281,125 \$0 \$443,064 \$1,396,044 \$0	\$492,012 \$0 \$502,776 \$1,314,588 \$400,812 \$2,888,496 \$490,548 \$795,972 \$634,740 \$3,037,896 \$2,157,684 \$652,128 \$1,339,812 \$1,527,600 \$2,340,885 \$14,991,570 \$365,568 \$414,624 \$0 \$0 \$2,180,844 \$0 \$457,464	\$123,003 \$0 \$125,694 \$328,647 \$100,203 \$722,124 \$122,637 \$198,993 \$158,685 \$759,474 \$535,911 \$163,032 \$334,953 \$381,900 \$906,840 \$3,745,692 \$91,392 \$103,656 \$0 \$0 \$545,211 \$0 \$114,366	\$123,003 \$0 \$125,694 \$328,647 \$100,203 \$722,124 \$122,637 \$198,993 \$158,685 \$759,474 \$540,591 \$163,032 \$334,963 \$381,900 \$552,357 \$3,748,626 \$91,392 \$103,656 \$0 \$0 \$0 \$14,366	\$123,003 \$0 \$125,694 \$328,647 \$100,203 \$722,124 \$122,637 \$198,993 \$158,685 \$759,474 \$540,591 \$163,032 \$334,953 \$381,900 \$440,844 \$3,748,626 \$91,392 \$103,656 \$0 \$0 \$545,211 \$0 \$114,366 \$314,043	\$123,003 \$125,694 \$328,647 \$100,203 \$722,124 \$122,637 \$198,993 \$158,685 \$759,474 \$540,591 \$163,032 \$334,953 \$381,900 \$440,844 \$3,748,626 \$91,392 \$103,656 \$0 \$0 \$545,211 \$0 \$114,366 \$314,043
492066 492080 492176 492177 492259  492262 492263 492264 492265 492268 492272 492274 494449 495105  TOTAL 150071 150072 150073 150076 150077 150084 150084	DELL TEL CO-OP - NM GTE SOUTHWEST INC-NM VALLEY TEL COOP - NM CON. WEST DBA GTE NM BACA VALLEY TEL CO NEW MEXICO (CONT.) ENMR TEL COOP INC-NM LA JICARITA RURAL LEACO RURAL TEL COOP TULAROSA BASIN TEL. WESTERN NEW MEXICO PENASCO VALLEY TEL ROOSEVELT CNTY RURAL CENTURYTEL SW-NM NAVAJO COMMUN-NM U S WEST, INC NM  NEW YORK ARMSTRONG TEL CO-NY FRONTIER-AUSABLE VAL BERKSHIRE TEL CORP CASSADAGA TEL CORP CHAMPLAIN TEL CO CHAUTAUQUA & ERIE CHAZY & WESTPORT CITIZENS HAMMOND NY TACONIC TEL CORP CROWN POINT TEL CORP	\$469,445 \$537,440 \$2,695,665 \$354,590 \$2,871,467 \$407,682 \$623,402 \$140,305 \$3,207,997 \$1,682,320 \$523,590 \$947,364 \$1,609,440 \$3,189,906 \$10,664,865 \$201,903 \$139,590 \$0 \$336,716 \$0 \$287,997 \$1,111,785 \$487,753	\$459,804 \$0 \$414,708 \$2,440,368 \$388,116 \$3,247,368 \$417,672 \$616,056 \$148,704 \$3,190,488 \$1,912,860 \$497,904 \$1,125,696 \$1,606,992 \$4,424,016 \$13,228,377 \$289,920 \$133,224 \$0 \$0 \$2,281,125 \$0 \$443,064 \$1,396,044 \$1,396,044 \$0 \$440,988	\$492,012 \$0 \$502,776 \$1,314,588 \$400,812 \$2,888,496 \$490,548 \$795,972 \$634,740 \$3,037,896 \$2,157,684 \$652,128 \$1,339,812 \$1,527,600 \$2,340,885 \$14,991,570 \$365,568 \$414,624 \$0 \$2,180,844 \$0 \$457,464 \$1,256,172 \$0 \$411,516	\$123,003 \$0 \$125,694 \$328,647 \$100,203 \$722,124 \$122,637 \$198,993 \$158,685 \$759,474 \$535,911 \$163,032 \$334,953 \$381,900 \$906,840 \$3,745,692 \$91,392 \$103,656 \$0 \$0 \$545,211 \$0 \$114,366 \$314,043 \$0 \$102,879	\$123,003 \$0 \$125,694 \$328,647 \$100,203 \$722,124 \$122,637 \$198,993 \$158,685 \$759,474 \$540,591 \$163,032 \$334,953 \$381,900 \$552,357 \$3,748,626 \$91,392 \$103,656 \$0 \$0 \$545,211 \$0 \$114,366 \$114,366 \$314,043 \$0 \$102,879	\$123,003 \$0 \$125,694 \$328,647 \$100,203 \$722,124 \$122,637 \$198,993 \$158,685 \$759,474 \$540,591 \$163,032 \$334,953 \$381,900 \$440,844 \$3,748,626 \$91,392 \$103,656 \$0 \$0 \$545,211 \$0 \$114,366 \$314,043 \$0 \$102,879	\$123,003 \$125,694 \$328,647 \$100,203 \$722,124 \$122,637 \$198,993 \$158,685 \$759,474 \$540,591 \$163,032 \$334,953 \$381,900 \$440,844 \$3,748,626 \$91,392 \$103,656 \$0 \$0 \$545,211 \$0 \$114,366 \$114,364 \$114,364 \$114,364
492066 492080 492176 492177 492259 492262 492263 492264 492265 492270 492272 492274 494449 495105 TOTAL 150071 150072 150073 150076 150077 150078 150081 150084 150085 150088	DELL TEL CO-OP - NM GTE SOUTHWEST INC-NM VALLEY TEL COOP - NM CON. WEST DBA GTE NM BACA VALLEY TEL CO NEW MEXICO (CONT.) ENMR TEL COOP INC-NM LA JICARITA RURAL LEACO RURAL TEL COOP TULAROSA BASIN TEL. WESTERN NEW MEXICO PENASCO VALLEY TEL ROOSEVELT CNTY RURAL CENTURYTEL SW-NM NAVAJO COMMUN-NM U S WEST, INC NM  NEW YORK ARMSTRONG TEL CO-NY FRONTIER-AUSABLE VAL BERKSHIRE TEL CORP CASSADAGA TEL CORP CHAMPLAIN TEL CO CHAUTAUQUA & ERIE CHAZY & WESTPORT CITIZENS HAMMOND NY TACONIC TEL CORP CROWN POINT TEL CORP DELHI TEL CO	\$469,445 \$0 \$537,440 \$2,695,665 \$354,590 \$2,871,467 \$407,682 \$623,402 \$140,305 \$3,207,997 \$1,682,320 \$523,590 \$947,364 \$1,609,440 \$3,189,906 \$10,664,865 \$201,903 \$139,590 \$0 \$336,716 \$0 \$287,997 \$1,111,785 \$0 \$487,753 \$0	\$459,804 \$00 \$414,708 \$2,440,368 \$388,116 \$3,247,368 \$417,672 \$616,056 \$148,704 \$3,190,488 \$1,912,860 \$497,904 \$1,125,696 \$1,606,992 \$4,424,016 \$13,228,377 \$289,920 \$133,224 \$0 \$0 \$2,281,125 \$0 \$443,064 \$1,396,044 \$1,396,044 \$0 \$440,988 \$0	\$492,012 \$0 \$502,776 \$1,314,588 \$400,812 \$2,888,496 \$490,548 \$795,972 \$634,740 \$3,037,896 \$2,157,664 \$652,128 \$1,339,812 \$1,527,600 \$2,340,885 \$14,991,570 \$365,568 \$414,624 \$0 \$2,180,844 \$0 \$457,464 \$1,256,172 \$0 \$411,516 \$0	\$123,003 \$0 \$125,694 \$328,647 \$100,203 \$722,124 \$122,637 \$198,993 \$158,685 \$759,474 \$535,911 \$163,032 \$334,953 \$381,900 \$906,840 \$3,745,692 \$91,392 \$103,656 \$0 \$0 \$545,211 \$0 \$114,366 \$314,043 \$0 \$102,879 \$0	\$123,003 \$0 \$125,694 \$328,647 \$100,203 \$722,124 \$122,637 \$198,993 \$158,685 \$759,474 \$540,591 \$163,032 \$334,953 \$381,900 \$552,357 \$3,748,626 \$91,392 \$103,656 \$0 \$0 \$545,211 \$0 \$114,366 \$314,043 \$0 \$102,879	\$123,003 \$0 \$125,694 \$328,647 \$100,203 \$722,124 \$122,637 \$198,993 \$158,685 \$759,474 \$540,591 \$163,032 \$334,953 \$381,900 \$440,844 \$3,748,626 \$91,392 \$103,656 \$0 \$0 \$545,211 \$0 \$114,366 \$314,043 \$3,140,849 \$0 \$102,879	\$123,003 \$125,694 \$328,647 \$100,203 \$722,124 \$122,637 \$198,993 \$158,685 \$759,474 \$540,591 \$163,032 \$334,953 \$381,900 \$440,844 \$3,748,626 \$91,392 \$103,656 \$0 \$545,211 \$0 \$114,366 \$314,043 \$102,879 \$0
492066 492080 492176 492177 492259 492262 492263 492264 492270 492272 492274 494449 495105 TOTAL 150076 150077 150078 150078 150081 150084 150088 150088	DELL TEL CO-OP - NM GTE SOUTHWEST INC-NM VALLEY TEL COOP - NM CON. WEST DBA GTE NM BACA VALLEY TEL CO NEW MEXICO (CONT.) ENMR TEL COOP INC-NM LA JICARITA RURAL LEACO RURAL TEL COOP TULAROSA BASIN TEL. WESTERN NEW MEXICO PENASCO VALLEY TEL ROOSEVELT CNTY RURAL CENTURYTEL SW-NM NAVAJO COMMUN-NM U S WEST, INC NM  NEW YORK ARMSTRONG TEL CO-NY FRONTIER-AUSABLE VAL BERKSHIRE TEL CORP CASSADAGA TEL CORP CHAMPLAIN TEL CO CHAUTAUQUA & ERIE CHAZY & WESTPORT CITIZENS HAMMOND NY TACONIC TEL CORP CROWN POINT TEL CORP DELHI TEL CO DEPOSIT TEL CO	\$469,445 \$37,40 \$2,695,665 \$354,590 \$2,871,467 \$407,682 \$623,402 \$140,305 \$3,207,997 \$1,682,320 \$523,590 \$947,364 \$1,609,440 \$3,189,906 \$10,664,865 \$201,903 \$139,590 \$0 \$36,716 \$0 \$287,997 \$1,111,785 \$0 \$487,753 \$0 \$495,218	\$459,804 \$0 \$414,708 \$2,440,368 \$388,116 \$3,247,368 \$417,672 \$616,056 \$148,704 \$3,190,488 \$1,912,860 \$497,904 \$1,125,696 \$1,606,992 \$4,424,016 \$133,228,377 \$289,920 \$133,224 \$0 \$0 \$2,281,125 \$0 \$443,064 \$1,396,044 \$1,396,044 \$0 \$440,988 \$0 \$376,020	\$492,012 \$0 \$502,776 \$1,314,588 \$400,812 \$2,888,496 \$490,548 \$795,972 \$634,740 \$3,037,896 \$2,157,684 \$652,128 \$1,327,600 \$2,340,885 \$14,991,570 \$365,568 \$414,624 \$0 \$0 \$2,180,844 \$1,256,172 \$0 \$411,516 \$0 \$329,796	\$123,003 \$0 \$125,694 \$328,647 \$100,203 \$722,124 \$122,637 \$198,993 \$158,685 \$759,474 \$535,911 \$163,032 \$334,963 \$381,900 \$906,840 \$3,745,692 \$91,392 \$103,656 \$0 \$0 \$545,211 \$0 \$114,366 \$314,043 \$0 \$102,879 \$0 \$82,449	\$123,003 \$0 \$125,694 \$328,647 \$100,203 \$722,124 \$122,637 \$198,993 \$158,685 \$759,474 \$540,591 \$163,032 \$334,963 \$381,900 \$552,357 \$3,748,626 \$91,392 \$103,656 \$0 \$0 \$545,211 \$0 \$114,366 \$314,043 \$0 \$102,879 \$0 \$82,449	\$123,003 \$0 \$125,694 \$328,647 \$100,203 \$722,124 \$122,637 \$198,993 \$158,685 \$759,474 \$540,591 \$163,032 \$334,953 \$381,900 \$440,844 \$3,748,626 \$91,392 \$103,656 \$0 \$0 \$114,366 \$314,043 \$0 \$102,879 \$0 \$82,449	\$123,003 \$500 \$125,694 \$328,647 \$100,203 \$722,124 \$122,637 \$198,993 \$158,685 \$759,474 \$540,591 \$163,032 \$334,953 \$381,900 \$440,844 \$3,748,626 \$91,392 \$103,656 \$0 \$545,211 \$0 \$114,366 \$314,043 \$102,879 \$0 \$82,449
492066 492080 492176 492177 492259  492262 492263 492264 492265 492268 492270 492272 492274 494449 495105  TOTAL 150071 150078 150078 150078 150079 150081 150084 150089 150089	DELL TEL CO-OP - NM GTE SOUTHWEST INC-NM VALLEY TEL COOP - NM CON. WEST DBA GTE NM BACA VALLEY TEL CO NEW MEXICO (CONT.) ENMR TEL COOP INC-NM LA JICARITA RURAL LEACO RURAL TEL COOP TULAROSA BASIN TEL. WESTERN NEW MEXICO PENASCO VALLEY TEL ROOSEVELT CNTY RURAL CENTURYTEL SW-NM NAVAJO COMMUN-NM U S WEST, INC NM  NEW YORK ARMSTRONG TEL CO-NY FRONTIER-AUSABLE VAL BERKSHIRE TEL CORP CASSADAGA TEL CORP CHAMPLAIN TEL CO CHAUTAUQUA & ERIE CHAZY & WESTPORT CITIZENS HAMMOND NY TACONIC TEL CORP CROWN POINT TEL COP DELHI TEL CO DEPOSIT TEL CO DUNKIRK & FREDONIA	\$469,445 \$0 \$537,440 \$2,695,665 \$354,590 \$2,871,467 \$407,682 \$623,402 \$140,305 \$3,207,997 \$1,682,320 \$947,364 \$1,609,440 \$3,189,906 \$10,664,865 \$201,903 \$139,590 \$0 \$336,716 \$0 \$287,997 \$1,111,785 \$0 \$487,753 \$0 \$495,218	\$459,804 \$0 \$414,708 \$2,440,368 \$388,116 \$3,247,368 \$417,672 \$616,056 \$148,704 \$3,190,488 \$1,912,860 \$497,904 \$1,125,696 \$1,606,992 \$4,424,016 \$13,228,377 \$289,920 \$133,224 \$0 \$0 \$443,064 \$1,396,044 \$0 \$440,988 \$376,020 \$0	\$492,012 \$0 \$502,776 \$1,314,588 \$400,812 \$2,888,496 \$490,548 \$795,972 \$634,740 \$3,037,896 \$2,157,684 \$652,128 \$1,339,812 \$1,527,600 \$2,340,885 \$414,991,570 \$365,568 \$414,624 \$0 \$0 \$2,180,844 \$0 \$457,464 \$1,256,172 \$0 \$411,516 \$0 \$329,796 \$0	\$123,003 \$0 \$125,694 \$328,647 \$100,203 \$722,124 \$122,637 \$198,993 \$158,685 \$759,474 \$535,911 \$163,032 \$334,953 \$381,900 \$906,840 \$3,745,692 \$91,392 \$103,656 \$0 \$0 \$545,211 \$0 \$114,366 \$314,043 \$0 \$102,879 \$0 \$82,449	\$123,003 \$0 \$125,694 \$328,647 \$100,203 \$722,124 \$122,637 \$198,993 \$158,685 \$759,474 \$540,591 \$163,032 \$334,953 \$381,900 \$552,357 \$3,748,626 \$91,392 \$103,656 \$0 \$0 \$143,656 \$0 \$143,656 \$0 \$143,656 \$0 \$143,656 \$0 \$143,656 \$0 \$143,656 \$0 \$143,656 \$0 \$143,656 \$0 \$143,656 \$0 \$143,656 \$0 \$143,656 \$0 \$143,656 \$0 \$143,656 \$0 \$143,656 \$144,666 \$	\$123,003 \$0 \$125,694 \$328,647 \$100,203 \$722,124 \$122,637 \$198,993 \$158,685 \$759,474 \$540,591 \$163,032 \$334,953 \$381,900 \$440,844 \$3,748,626 \$91,392 \$103,656 \$0 \$0 \$545,211 \$0 \$144,866 \$314,043 \$314,043 \$0 \$102,879 \$0 \$82,449	\$123,003 \$125,694 \$328,647 \$100,203 \$722,124 \$122,637 \$198,993 \$158,685 \$759,474 \$540,591 \$163,032 \$334,953 \$381,900 \$440,844 \$3,748,626 \$91,392 \$103,656 \$0 \$0 \$143,656 \$102,879 \$102,879 \$82,449
492066 492080 492176 492177 492259  492262 492263 492264 492265 492268 492272 492272 492274 494449 495105  TOTAL 150071 150072 150078 150078 150079 150081 150084 150088 150089 150091	DELL TEL CO-OP - NM GTE SOUTHWEST INC-NM VALLEY TEL COOP - NM CON. WEST DBA GTE NM BACA VALLEY TEL CO NEW MEXICO (CONT.) ENMR TEL COOP INC-NM LA JICARITA RURAL LEACO RURAL TEL COOP TULAROSA BASIN TEL. WESTERN NEW MEXICO PENASCO VALLEY TEL ROOSEVELT CNTY RURAL CENTURYTEL SW-NM NAVAJO COMMUN-NM U S WEST, INC NM  NEW YORK ARMSTRONG TEL CO-NY FRONTIER-AUSABLE VAL BERKSHIRE TEL CORP CASSADAGA TEL CORP CHAUTAUQUA & ERIE CHAZY & WESTPORT CITIZENS HAMMOND NY TACONIC TEL CORP CROWN POINT TEL COP DELHI TEL CO DEPOSIT TEL CO DUNKIRK & FREDONIA EDWARDS TEL CO	\$469,445 \$537,440 \$2,695,665 \$354,590 \$2,871,467 \$407,682 \$623,402 \$140,305 \$3,207,997 \$1,682,320 \$523,590 \$947,364 \$1,609,440 \$3,189,906 \$10,664,865 \$201,903 \$139,590 \$0 \$336,716 \$0 \$287,997 \$1,111,785 \$0 \$487,753 \$0 \$495,218 \$0 \$402,122	\$459,804 \$00 \$414,708 \$2,440,368 \$388,116 \$3,247,368 \$417,672 \$616,056 \$148,704 \$3,190,488 \$1,912,860 \$497,904 \$1,125,696 \$1,606,992 \$4,424,016 \$13,228,377 \$289,920 \$133,224 \$0 \$0 \$2,281,125 \$443,064 \$1,396,044 \$1,396,044 \$1,396,044 \$1,396,044 \$1,396,040 \$1,376,020 \$0 \$376,020 \$0 \$972,126	\$492,012 \$0 \$502,776 \$1,314,588 \$400,812 \$2,888,496 \$490,548 \$795,972 \$634,740 \$3,037,896 \$2,157,684 \$652,128 \$1,339,812 \$1,527,600 \$2,340,885 \$14,991,570 \$365,568 \$414,624 \$0 \$2,180,844 \$50 \$457,464 \$1,256,172 \$0 \$411,516 \$0 \$329,796 \$0 \$1,153,272	\$123,003 \$0 \$125,694 \$328,647 \$100,203 \$722,124 \$122,637 \$198,993 \$158,685 \$759,474 \$535,911 \$163,032 \$334,953 \$381,900 \$906,840 \$3,745,692 \$91,392 \$103,656 \$0 \$0 \$545,211 \$0 \$114,366 \$314,043 \$0 \$102,879 \$0 \$82,449 \$0 \$288,318	\$123,003 \$0 \$125,694 \$328,647 \$100,203 \$722,124 \$122,637 \$198,993 \$158,685 \$759,474 \$540,591 \$163,032 \$334,953 \$381,900 \$552,357 \$3,748,626 \$91,392 \$103,656 \$0 \$0 \$144,366 \$314,043 \$0 \$102,879 \$0 \$82,449 \$0 \$288,318	\$123,003 \$0 \$125,694 \$328,647 \$100,203 \$722,124 \$122,637 \$198,993 \$158,685 \$759,474 \$540,591 \$163,032 \$334,953 \$381,900 \$440,844 \$3,748,626 \$91,392 \$103,656 \$0 \$0 \$545,211 \$0 \$114,366 \$314,043 \$0 \$102,879 \$0 \$82,449 \$0 \$288,318	\$123,003 \$125,694 \$328,647 \$100,203 \$722,124 \$122,637 \$198,993 \$158,685 \$759,474 \$540,591 \$163,032 \$334,953 \$381,900 \$440,844 \$3,748,626 \$91,392 \$103,656 \$0 \$545,211 \$0 \$114,366 \$314,043 \$0 \$102,879 \$0 \$82,449 \$0 \$288,318
492066 492080 492176 492177 492259  492262 492263 492264 492265 492268 492270 492272 494449 495105  TOTAL 150071 150072 150078 150079 150081 150084 150085 150088 150092 150093	DELL TEL CO-OP - NM GTE SOUTHWEST INC-NM VALLEY TEL COOP - NM CON. WEST DBA GTE NM BACA VALLEY TEL CO NEW MEXICO (CONT.) ENMR TEL COOP INC-NM LA JICARITA RURAL LEACO RURAL TEL COOP TULAROSA BASIN TEL. WESTERN NEW MEXICO PENASCO VALLEY TEL ROOSEVELT CNTY RURAL CENTURYTEL SW-NM NAVAJO COMMUN-NM U S WEST, INC NM  NEW YORK ARMSTRONG TEL CO-NY FRONTIER-AUSABLE VAL BERKSHIRE TEL CORP CASSADAGA TEL CORP CHAMPLAIN TEL CO CHAUTAUQUA & ERIE CHAZY & WESTPORT CITIZENS HAMMOND NY TACONIC TEL CORP CROWN POINT TEL CORP DELHI TEL CO DEPOSIT TEL CO DUNKIRK & FREDONIA EDWARDS TEL CO EMPIRE TEL CORP	\$469,445 \$537,440 \$2,695,665 \$354,590 \$2,871,467 \$407,682 \$623,402 \$140,305 \$3,207,997 \$1,682,320 \$523,590 \$947,364 \$1,609,440 \$3,189,906 \$10,664,865 \$201,903 \$139,590 \$0 \$336,716 \$0 \$287,997 \$1,111,785 \$0 \$487,753 \$0 \$495,218 \$0 \$495,218	\$459,804 \$00 \$414,708 \$2,440,368 \$388,116 \$3,247,368 \$417,672 \$616,056 \$148,704 \$3,190,488 \$1,912,860 \$497,904 \$1,125,696 \$1,606,992 \$4,424,016 \$13,228,377 \$289,920 \$133,224 \$0 \$0 \$2,281,125 \$0 \$443,064 \$1,396,044 \$1,396,044 \$1,396,044 \$1,396,044 \$1,396,045 \$1,406	\$492,012 \$0 \$502,776 \$1,314,588 \$400,812 \$2,888,496 \$490,548 \$795,972 \$634,740 \$3,037,896 \$2,157,684 \$652,128 \$1,339,812 \$1,527,600 \$2,340,885 \$414,624 \$0 \$2,180,844 \$0 \$457,464 \$1,256,172 \$0 \$141,516 \$0 \$322,796 \$0 \$1,153,272 \$50,700	\$123,003 \$0 \$125,694 \$328,647 \$100,203 \$722,124 \$122,637 \$198,993 \$158,685 \$759,474 \$535,911 \$163,032 \$334,953 \$381,900 \$906,840 \$91,392 \$103,656 \$0 \$545,211 \$0 \$114,366 \$314,043 \$114,366 \$314,043 \$0 \$102,879 \$0 \$288,318 \$12,675	\$123,003 \$0 \$125,694 \$328,647 \$100,203 \$722,124 \$122,637 \$198,993 \$158,685 \$759,474 \$540,591 \$163,032 \$334,953 \$381,900 \$552,357 \$3,748,626 \$91,392 \$103,656 \$0 \$0 \$114,366 \$314,043 \$114,043 \$0 \$102,879 \$0 \$288,318 \$12,675	\$123,003 \$0 \$125,694 \$328,647 \$100,203 \$722,124 \$122,637 \$198,993 \$158,685 \$759,474 \$540,591 \$163,032 \$334,953 \$381,900 \$440,844 \$3,748,626 \$91,392 \$103,656 \$0 \$0 \$545,211 \$0 \$114,366 \$314,043 \$114,366 \$314,043 \$0 \$102,879 \$0 \$288,318 \$12,675	\$123,003 \$125,694 \$328,647 \$100,203 \$722,124 \$122,637 \$198,993 \$158,685 \$759,474 \$540,591 \$163,032 \$334,953 \$381,900 \$440,844 \$3,748,626 \$91,392 \$103,656 \$0 \$545,211 \$0 \$114,366 \$314,043 \$102,879 \$0 \$82,449 \$288,318 \$12,675
492066 492080 492176 492177 492259  492262 492263 492264 492265 492268 492272 492272 492274 494449 495105  TOTAL 150071 150072 150078 150078 150079 150081 150084 150088 150089 150091	DELL TEL CO-OP - NM GTE SOUTHWEST INC-NM VALLEY TEL COOP - NM CON. WEST DBA GTE NM BACA VALLEY TEL CO NEW MEXICO (CONT.) ENMR TEL COOP INC-NM LA JICARITA RURAL LEACO RURAL TEL COOP TULAROSA BASIN TEL. WESTERN NEW MEXICO PENASCO VALLEY TEL ROOSEVELT CNTY RURAL CENTURYTEL SW-NM NAVAJO COMMUN-NM U S WEST, INC NM  NEW YORK ARMSTRONG TEL CO-NY FRONTIER-AUSABLE VAL BERKSHIRE TEL CORP CASSADAGA TEL CORP CHAUTAUQUA & ERIE CHAZY & WESTPORT CITIZENS HAMMOND NY TACONIC TEL CORP CROWN POINT TEL COP DELHI TEL CO DEPOSIT TEL CO DUNKIRK & FREDONIA EDWARDS TEL CO	\$469,445 \$537,440 \$2,695,665 \$354,590 \$2,871,467 \$407,682 \$623,402 \$140,305 \$3,207,997 \$1,682,320 \$523,590 \$947,364 \$1,609,440 \$3,189,906 \$10,664,865 \$201,903 \$139,590 \$0 \$336,716 \$0 \$287,997 \$1,111,785 \$0 \$487,753 \$0 \$495,218 \$0 \$402,122	\$459,804 \$00 \$414,708 \$2,440,368 \$388,116 \$3,247,368 \$417,672 \$616,056 \$148,704 \$3,190,488 \$1,912,860 \$497,904 \$1,125,696 \$1,606,992 \$4,424,016 \$13,228,377 \$289,920 \$133,224 \$0 \$0 \$2,281,125 \$443,064 \$1,396,044 \$1,396,044 \$1,396,044 \$1,396,044 \$1,396,040 \$1,376,020 \$0 \$376,020 \$0 \$972,126	\$492,012 \$0 \$502,776 \$1,314,588 \$400,812 \$2,888,496 \$490,548 \$795,972 \$634,740 \$3,037,896 \$2,157,684 \$652,128 \$1,339,812 \$1,527,600 \$2,340,885 \$14,991,570 \$365,568 \$414,624 \$0 \$2,180,844 \$50 \$457,464 \$1,256,172 \$0 \$411,516 \$0 \$329,796 \$0 \$1,153,272	\$123,003 \$0 \$125,694 \$328,647 \$100,203 \$722,124 \$122,637 \$198,993 \$158,685 \$759,474 \$535,911 \$163,032 \$334,953 \$381,900 \$906,840 \$3,745,692 \$91,392 \$103,656 \$0 \$0 \$545,211 \$0 \$114,366 \$314,043 \$0 \$102,879 \$0 \$82,449 \$0 \$288,318	\$123,003 \$0 \$125,694 \$328,647 \$100,203 \$722,124 \$122,637 \$198,993 \$158,685 \$759,474 \$540,591 \$163,032 \$334,953 \$381,900 \$552,357 \$3,748,626 \$91,392 \$103,656 \$0 \$0 \$144,366 \$314,043 \$0 \$102,879 \$0 \$82,449 \$0 \$288,318	\$123,003 \$0 \$125,694 \$328,647 \$100,203 \$722,124 \$122,637 \$198,993 \$158,685 \$759,474 \$540,591 \$163,032 \$334,953 \$381,900 \$440,844 \$3,748,626 \$91,392 \$103,656 \$0 \$0 \$545,211 \$0 \$114,366 \$314,043 \$0 \$102,879 \$0 \$82,449 \$0 \$288,318	\$123,003 \$125,694 \$328,647 \$100,203 \$722,124 \$122,637 \$198,993 \$158,685 \$759,474 \$540,591 \$163,032 \$334,953 \$381,900 \$440,844 \$3,748,626 \$91,392 \$103,656 \$0 \$545,211 \$0 \$114,366 \$314,043 \$0 \$102,879 \$0 \$82,449 \$0 \$288,318
492066 492080 492176 492177 492259  492262 492263 492264 492265 492274 494449 495105  TOTAL 150071 150076 150077 150078 150081 150081 150084 150088 150089 150091 150092 150093 150095	DELL TEL CO-OP - NM GTE SOUTHWEST INC-NM VALLEY TEL COOP - NM CON. WEST DBA GTE NM BACA VALLEY TEL CO NEW MEXICO (CONT.) ENMR TEL COOP INC-NM LA JICARITA RURAL LEACO RURAL TEL COOP TULAROSA BASIN TEL. WESTERN NEW MEXICO PENASCO VALLEY TEL ROOSEVELT CNTY RURAL CENTURYTEL SW-NM NAVAJO COMMUN-NM U S WEST, INC NM  NEW YORK ARMSTRONG TEL CO-NY FRONTIER-AUSABLE VAL BERKSHIRE TEL CORP CASSADAGA TEL CORP CHAMPLAIN TEL CO CHAUTAUQUA & ERIE CHAZY & WESTPORT CITIZENS HAMMOND NY TACONIC TEL CORP CROWN POINT TEL CORP DELHI TEL CO DUNKIRK & FREDONIA EDWARDS TEL CO EMPIRE TEL CORP FISHERS ISLAND TEL	\$469,445 \$537,440 \$2,695,665 \$354,590 \$2,871,467 \$407,682 \$623,402 \$140,305 \$3,207,997 \$1,682,320 \$523,590 \$947,364 \$1,609,440 \$3,189,906 \$10,664,865 \$201,903 \$139,590 \$0 \$336,716 \$0 \$287,997 \$1,111,785 \$0 \$487,753 \$0 \$495,218 \$0 \$402,122 \$188,476 \$0	\$459,804 \$00 \$414,708 \$2,440,368 \$388,116 \$3,247,368 \$417,672 \$616,056 \$148,704 \$3,190,488 \$1,912,860 \$497,904 \$1,125,696 \$1,606,992 \$4,424,016 \$133,228,377 \$289,920 \$133,224 \$0 \$0 \$2,281,125 \$0 \$443,064 \$1,396,044 \$1,396,044 \$0 \$440,988 \$0 \$376,020 \$972,126 \$122,028 \$0	\$492,012 \$0 \$502,776 \$1,314,588 \$400,812 \$2,888,496 \$490,548 \$795,972 \$634,740 \$3,037,896 \$2,157,684 \$652,128 \$1,339,812 \$1,527,600 \$2,340,885 \$14,991,570 \$365,568 \$414,624 \$0 \$2,180,844 \$0 \$457,464 \$1,256,172 \$0 \$411,516 \$0 \$329,796 \$0 \$1,153,272 \$50,700 \$0	\$123,003 \$0 \$125,694 \$328,647 \$100,203 \$722,124 \$122,637 \$198,993 \$158,685 \$759,474 \$535,911 \$163,032 \$334,953 \$381,900 \$906,840 \$3,745,692 \$91,392 \$103,656 \$0 \$0 \$545,211 \$0 \$114,366 \$314,043 \$0 \$102,879 \$0 \$82,449 \$0 \$288,318 \$12,675 \$0	\$123,003 \$0 \$125,694 \$328,647 \$100,203 \$722,124 \$122,637 \$198,993 \$158,685 \$759,474 \$540,591 \$163,032 \$334,953 \$381,900 \$552,357 \$3,748,626 \$91,392 \$103,656 \$0 \$0 \$114,366 \$314,043 \$0 \$114,366 \$314,043 \$0 \$102,879 \$0 \$82,449 \$0 \$288,318 \$12,675 \$0	\$123,003 \$0 \$125,694 \$328,647 \$100,203 \$722,124 \$122,637 \$198,993 \$158,685 \$759,474 \$540,591 \$163,032 \$334,953 \$381,900 \$440,844 \$3,748,626 \$91,392 \$103,656 \$0 \$0 \$545,211 \$0 \$114,366 \$314,043 \$0 \$102,879 \$0 \$82,449 \$0 \$288,318 \$12,675 \$0	\$123,003 \$125,694 \$328,647 \$100,203 \$722,124 \$122,637 \$198,993 \$158,685 \$759,474 \$540,591 \$163,032 \$334,953 \$381,900 \$440,844 \$3,748,626 \$91,392 \$103,656 \$0 \$545,211 \$0 \$114,366 \$314,043 \$114,366 \$314,043 \$102,879 \$0 \$82,449 \$0 \$288,318 \$12,675
492066 492080 492176 492177 492259  492262 492263 492264 492265 492268 492270 492272 492274 494449 495105  TOTAL 150071 150072 150078 150079 150084 150084 150089 150091 150092 150093 150097 150099 150100	DELL TEL CO-OP - NM GTE SOUTHWEST INC-NM VALLEY TEL COOP - NM CON. WEST DBA GTE NM BACA VALLEY TEL CO NEW MEXICO (CONT.) ENMR TEL COOP INC-NM LA JICARITA RURAL LEACO RURAL TEL COOP TULAROSA BASIN TEL. WESTERN NEW MEXICO PENASCO VALLEY TEL ROOSEVELT CNTY RURAL CENTURYTEL SW-NM NAVAJO COMMUN-NM U S WEST, INC NM  NEW YORK ARMSTRONG TEL CO-NY FRONTIER-AUSABLE VAL BERKSHIRE TEL CORP CASSADAGA TEL COP CHAMPLAIN TEL CO CHAUTAUQUA & ERIE CHAZY & WESTPORT CITIZENS HAMMOND NY TACONIC TEL CORP CROWN POINT TEL CORP DELHI TEL CO DEPOSIT TEL CO DEPOSIT TEL CO DEMIRE TEL CORP FISHERS ISLAND TEL GERMANTOWN TEL CO HANCOCK TEL CO FRONTIER COMM OF NY	\$469,445 \$537,440 \$2,695,665 \$354,590 \$2,871,467 \$407,682 \$623,402 \$140,305 \$3,207,997 \$1,682,320 \$523,590 \$947,364 \$1,609,440 \$3,189,906 \$10,664,865 \$201,903 \$139,590 \$0 \$336,716 \$0 \$287,997 \$1,111,785 \$0 \$487,753 \$0 \$487,753 \$0 \$495,218 \$0 \$764,832 \$167,584 \$194,252	\$459,804 \$00 \$414,708 \$2,440,368 \$388,116 \$3,247,368 \$417,672 \$616,056 \$148,704 \$3,190,488 \$1,912,860 \$497,904 \$1,125,696 \$1,606,992 \$4,424,016 \$13,228,377 \$289,920 \$133,224 \$0 \$0 \$2,281,125 \$0 \$443,064 \$1,396,044 \$1,396,044 \$1,396,044 \$1,396,045 \$0 \$376,020 \$376,020 \$972,126 \$122,028 \$0 \$737,280 \$109,332 \$0	\$492,012 \$0 \$502,776 \$1,314,588 \$400,812 \$2,888,496 \$490,548 \$795,972 \$634,740 \$3,037,896 \$2,157,684 \$652,128 \$1,339,812 \$1,527,600 \$2,340,885 \$414,624 \$0 \$414,624 \$0 \$417,566,172 \$0 \$411,516 \$0 \$3,22,796 \$0 \$1,153,272 \$50,700 \$0 \$761,748 \$98,220 \$0	\$123,003 \$0 \$125,694 \$328,647 \$100,203 \$722,124 \$122,637 \$198,993 \$158,685 \$759,474 \$535,911 \$163,032 \$334,953 \$381,900 \$906,840 \$3,745,692 \$91,392 \$103,656 \$0 \$545,211 \$0 \$114,366 \$314,043 \$0 \$102,879 \$0 \$24,449 \$0 \$12,675 \$0 \$190,437 \$24,555 \$0	\$123,003 \$0 \$125,694 \$328,647 \$100,203 \$722,124 \$122,637 \$198,993 \$158,685 \$759,474 \$540,591 \$163,032 \$334,953 \$381,900 \$552,357 \$3,748,626 \$91,392 \$103,656 \$0 \$141,366 \$314,043 \$14,043 \$102,879 \$0 \$24,555 \$0 \$190,437 \$24,555 \$0	\$123,003 \$0 \$125,694 \$328,647 \$100,203 \$722,124 \$122,637 \$198,993 \$158,685 \$759,474 \$540,591 \$163,032 \$334,953 \$381,900 \$440,844 \$3,748,626 \$91,392 \$103,656 \$0 \$0 \$545,211 \$0 \$114,366 \$314,043 \$314,043 \$0 \$102,879 \$0 \$24,555 \$0 \$190,437 \$24,555 \$0	\$123,003 \$125,694 \$328,647 \$100,203 \$722,124 \$122,637 \$198,993 \$158,685 \$759,474 \$540,591 \$163,032 \$334,953 \$381,900 \$440,844 \$3,748,626 \$91,392 \$103,656 \$0 \$545,211 \$0 \$114,366 \$314,043 \$102,879 \$0 \$288,318 \$12,675 \$0 \$190,437 \$24,555
492066 492080 492176 492177 492259  492262 492263 492264 492265 492268 492270 492272 492274 494449 495105  TOTAL 150071 150078 150078 150081 150081 150088 150089 150092 150093 150097 150099 150100 150104	DELL TEL CO-OP - NM GTE SOUTHWEST INC-NM VALLEY TEL COOP - NM CON. WEST DBA GTE NM BACA VALLEY TEL CO NEW MEXICO (CONT.) ENMR TEL COOP INC-NM LA JICARITA RURAL LEACO RURAL TEL COOP TULAROSA BASIN TEL. WESTERN NEW MEXICO PENASCO VALLEY TEL ROOSEVELT CNTY RURAL CENTURYTEL SW-NM NAVAJO COMMUN-NM U S WEST, INC NM  NEW YORK ARMSTRONG TEL CO-NY FRONTIER-AUSABLE VAL BERKSHIRE TEL CORP CASSADAGA TEL CORP CHAMPLAIN TEL CO CHAUTAUQUA & ERIE CHAZY & WESTPORT CITIZENS HAMMOND NY TACONIC TEL CORP CROWN POINT TEL CO DEPOSIT TEL CO DUNKIRK & FREDONIA EDWARDS TEL CO EMPIRE TEL CORP FISHERS ISLAND TEL GERMANTOWN TEL CO HANCOCK TEL CO FRONTIER COMM OF NY MARGARETVILLE TEL CO	\$469,445 \$37,440 \$2,695,665 \$354,590 \$2,871,467 \$407,682 \$623,402 \$140,305 \$3,207,997 \$1,682,320 \$523,590 \$947,364 \$1,609,440 \$3,189,906 \$10,664,865 \$201,903 \$139,590 \$0 \$336,716 \$0 \$287,997 \$1,111,785 \$0 \$487,753 \$0 \$495,218 \$0 \$495,218 \$0 \$764,832 \$167,584 \$194,252 \$269,375	\$459,804 \$00 \$414,708 \$2,440,368 \$388,116 \$3,247,368 \$417,672 \$616,056 \$148,704 \$3,190,488 \$1,912,860 \$497,904 \$1,125,696 \$1,606,992 \$4,424,016 \$13,228,377 \$289,920 \$133,224 \$00 \$2,281,125 \$0 \$443,064 \$1,396,044 \$1,396,044 \$0 \$440,988 \$0 \$376,020 \$972,126 \$122,028 \$0 \$737,280 \$109,332 \$0 \$191,880	\$492,012 \$0 \$502,776 \$1,314,588 \$400,812 \$2,888,496 \$490,548 \$795,972 \$634,740 \$3,037,896 \$2,157,684 \$652,128 \$1,339,812 \$1,527,600 \$2,340,885 \$14,991,570 \$365,568 \$414,624 \$0 \$2,180,844 \$0 \$457,464 \$1,256,172 \$0 \$329,796 \$0 \$1,153,272 \$50,700 \$761,748 \$98,220 \$0 \$126,084	\$123,003 \$0 \$125,694 \$328,647 \$100,203 \$722,124 \$122,637 \$198,993 \$158,685 \$759,474 \$535,911 \$163,032 \$334,953 \$381,900 \$906,840 \$3,745,692 \$91,392 \$103,656 \$0 \$0 \$545,211 \$0 \$114,366 \$314,043 \$0 \$102,879 \$0 \$22,449 \$0 \$288,318 \$12,675 \$0 \$31,521	\$123,003 \$0 \$125,694 \$328,647 \$100,203 \$722,124 \$122,637 \$198,993 \$158,685 \$759,474 \$540,591 \$163,032 \$334,953 \$381,900 \$552,357 \$3,748,626 \$91,392 \$103,656 \$91,392 \$103,656 \$0 \$0 \$545,211 \$0 \$114,366 \$314,043 \$0 \$102,879 \$0 \$24,555 \$0 \$3190,437 \$24,555 \$0 \$31,521	\$123,003 \$0 \$125,694 \$328,647 \$100,203 \$722,124 \$122,637 \$198,993 \$158,685 \$759,474 \$540,591 \$163,032 \$334,953 \$381,900 \$440,844 \$3,748,626 \$91,392 \$103,656 \$0 \$0 \$545,211 \$0 \$114,366 \$314,043 \$0 \$102,879 \$0 \$24,555 \$0 \$190,437 \$24,555 \$0 \$31,521	\$123,003 \$125,694 \$328,647 \$100,203 \$722,124 \$122,637 \$198,993 \$158,685 \$759,474 \$540,591 \$163,032 \$334,953 \$381,900 \$440,844 \$3,748,626 \$91,392 \$103,656 \$0 \$545,211 \$0 \$114,366 \$314,043 \$314,043 \$32,449 \$0 \$288,318 \$12,675 \$0 \$190,437 \$24,555 \$0 \$31,521
492066 492080 492176 492277 492259  492262 492263 492264 492265 492274 494449 495105  TOTAL 150071 150072 150073 150076 150077 150081 150081 150084 150089 150091 150092 150093 150097 150099 150100 150100 150100	DELL TEL CO-OP - NM GTE SOUTHWEST INC-NM VALLEY TEL COOP - NM CON. WEST DBA GTE NM BACA VALLEY TEL CO NEW MEXICO (CONT.) ENMR TEL COOP INC-NM LA JICARITA RURAL LEACO RURAL TEL COOP TULAROSA BASIN TEL. WESTERN NEW MEXICO PENASCO VALLEY TEL ROOSEVELT CNTY RURAL CENTURYTEL SW-NM NAVAJO COMMUN-NM U S WEST, INC NM  NEW YORK ARMSTRONG TEL CO-NY FRONTIER-AUSABLE VAL BERKSHIRE TEL CORP CASSADAGA TEL CORP CHAMPLAIN TEL CO CHAUTAUQUA & ERIE CHAZY & WESTPORT CITIZENS HAMMOND NY TACONIC TEL CORP CROWN POINT TEL CO DEPOSIT TEL CO DUNKIRK & FREDONIA EDWARDS TEL CO EMPIRE TEL CORP FISHERS ISLAND TEL GERMANTOWN TEL CO HANCOCK TEL CO HANCOCK TEL CO MIDDLEBURGH TEL CO MIDDLEBURGH TEL CO MIDDLEBURGH TEL CO MIDDLEBURGH TEL CO	\$469,445 \$37,440 \$2,695,665 \$354,590 \$2,871,467 \$407,682 \$623,402 \$140,305 \$3,207,997 \$1,682,320 \$523,590 \$947,364 \$1,609,440 \$3,189,906 \$10,664,865 \$201,903 \$139,590 \$0 \$336,716 \$0 \$287,997 \$1,111,785 \$0 \$4487,753 \$0 \$495,218 \$0 \$495,218 \$0 \$402,122 \$188,476 \$0 \$764,832 \$167,584 \$194,252 \$269,375 \$111,715	\$459,804 \$0 \$414,708 \$2,440,368 \$388,116 \$3,247,368 \$417,672 \$616,056 \$148,704 \$3,190,488 \$1,912,860 \$497,904 \$1,125,696 \$1,606,992 \$4,424,016 \$133,228,377 \$289,920 \$133,224 \$0 \$0 \$2,281,125 \$0 \$443,064 \$1,396,044 \$1,396,044 \$1,396,044 \$1,396,044 \$1,396,020 \$376,020 \$972,126 \$122,028 \$0 \$737,280 \$109,332 \$0 \$191,880 \$191,880 \$191,880 \$187,248	\$492,012 \$0 \$502,776 \$1,314,588 \$4400,812  \$2,888,496 \$490,548 \$795,972 \$634,740 \$3,037,896 \$2,157,684 \$652,128 \$1,339,812 \$1,527,600 \$2,340,885  \$14,991,570 \$365,568 \$414,624 \$0 \$0 \$2,180,844 \$1,256,172 \$0 \$411,516 \$0 \$329,796 \$0 \$11,153,272 \$50,700 \$0 \$761,748 \$98,220 \$0 \$0 \$126,084 \$74,718	\$123,003 \$00 \$125,694 \$328,647 \$100,203 \$722,124 \$122,637 \$198,993 \$158,685 \$759,474 \$535,911 \$163,032 \$334,953 \$381,900 \$906,840 \$3,745,692 \$91,392 \$103,656 \$0 \$0 \$14,366 \$314,043 \$0 \$102,879 \$0 \$248,318 \$12,675 \$0 \$190,437 \$24,555 \$0 \$31,521 \$16,479	\$123,003 \$00 \$125,694 \$328,647 \$100,203 \$722,124 \$122,637 \$198,993 \$158,685 \$759,474 \$540,591 \$163,032 \$334,953 \$381,900 \$552,357 \$3,748,626 \$91,392 \$103,656 \$0 \$0 \$114,366 \$314,043 \$0 \$102,879 \$0 \$248,318 \$12,675 \$0 \$190,437 \$24,555 \$0 \$31,521 \$19,413	\$123,003 \$0 \$125,694 \$328,647 \$100,203 \$722,124 \$122,637 \$198,993 \$158,685 \$759,474 \$540,591 \$163,032 \$334,953 \$381,900 \$440,844 \$3,748,626 \$91,392 \$103,656 \$0 \$0 \$545,211 \$0 \$114,366 \$314,043 \$0 \$102,879 \$0 \$82,449 \$0 \$0 \$282,318 \$12,675 \$0 \$190,437 \$24,555 \$0 \$30 \$31,521 \$19,413	\$123,003 \$125,694 \$328,647 \$100,203 \$722,124 \$122,637 \$198,993 \$158,685 \$759,474 \$540,591 \$163,032 \$334,953 \$381,900 \$440,844 \$3,748,626 \$91,392 \$103,656 \$0 \$141,366 \$314,043 \$0 \$102,879 \$0 \$288,318 \$12,675 \$0 \$190,437 \$24,555 \$0 \$31,521 \$19,413
492066 492080 492176 4922177 492259  492262 492263 492264 492265 492265 492272 492274 494449 495105  TOTAL 150071 150078 150077 150078 150079 150081 150081 150084 150085 150089 150091 150092 150093 150097 150097 150097 150099 150100 150100 150106	DELL TEL CO-OP - NM GTE SOUTHWEST INC-NM VALLEY TEL COOP - NM CON. WEST DBA GTE NM BACA VALLEY TEL CO NEW MEXICO (CONT.) ENMR TEL COOP INC-NM LA JICARITA RURAL LEACO RURAL TEL COOP TULAROSA BASIN TEL. WESTERN NEW MEXICO PENASCO VALLEY TEL ROOSEVELT CNTY RURAL CENTURYTEL SW-NM NAVAJO COMMUN-NM U S WEST, INC NM  NEW YORK ARMSTRONG TEL CO-NY FRONTIER-AUSABLE VAL BERKSHIRE TEL CORP CASSADAGA TEL CORP CHAMPLAIN TEL CO CHAUTAUQUA & ERIE CHAZY & WESTPORT CITIZENS HAMMOND NY TACONIC TEL CORP CROWN POINT TEL CO DEPOSIT TEL CO DUNKIRK & FREDONIA EDWARDS TEL CO EMPIRE TEL CORP FISHERS ISLAND TEL GERMANTOWN TEL CO HANCOCK TEL CO FRONTIER COMM OF NY MARGARETVILLE TEL CO	\$469,445 \$37,440 \$2,695,665 \$354,590 \$2,871,467 \$407,682 \$623,402 \$140,305 \$3,207,997 \$1,682,320 \$523,590 \$947,364 \$1,609,440 \$3,189,906 \$10,664,865 \$201,903 \$139,590 \$0 \$336,716 \$0 \$287,997 \$1,111,785 \$0 \$487,753 \$0 \$495,218 \$0 \$495,218 \$0 \$764,832 \$167,584 \$194,252 \$269,375	\$459,804 \$00 \$414,708 \$2,440,368 \$388,116 \$3,247,368 \$417,672 \$616,056 \$148,704 \$3,190,488 \$1,912,860 \$497,904 \$1,125,696 \$1,606,992 \$4,424,016 \$13,228,377 \$289,920 \$133,224 \$00 \$2,281,125 \$0 \$443,064 \$1,396,044 \$1,396,044 \$0 \$440,988 \$0 \$376,020 \$972,126 \$122,028 \$0 \$737,280 \$109,332 \$0 \$191,880	\$492,012 \$0 \$502,776 \$1,314,588 \$400,812 \$2,888,496 \$490,548 \$795,972 \$634,740 \$3,037,896 \$2,157,684 \$652,128 \$1,339,812 \$1,527,600 \$2,340,885 \$14,991,570 \$365,568 \$414,624 \$0 \$2,180,844 \$0 \$457,464 \$1,256,172 \$0 \$329,796 \$0 \$1,153,272 \$50,700 \$761,748 \$98,220 \$0 \$126,084	\$123,003 \$0 \$125,694 \$328,647 \$100,203 \$722,124 \$122,637 \$198,993 \$158,685 \$759,474 \$535,911 \$163,032 \$334,953 \$381,900 \$906,840 \$3,745,692 \$91,392 \$103,656 \$0 \$0 \$545,211 \$0 \$114,366 \$314,043 \$0 \$102,879 \$0 \$22,449 \$0 \$288,318 \$12,675 \$0 \$31,521	\$123,003 \$0 \$125,694 \$328,647 \$100,203 \$722,124 \$122,637 \$198,993 \$158,685 \$759,474 \$540,591 \$163,032 \$334,953 \$381,900 \$552,357 \$3,748,626 \$91,392 \$103,656 \$91,392 \$103,656 \$0 \$0 \$545,211 \$0 \$114,366 \$314,043 \$0 \$102,879 \$0 \$24,555 \$0 \$3190,437 \$24,555 \$0 \$31,521	\$123,003 \$0 \$125,694 \$328,647 \$100,203 \$722,124 \$122,637 \$198,993 \$158,685 \$759,474 \$540,591 \$163,032 \$334,953 \$381,900 \$440,844 \$3,748,626 \$91,392 \$103,656 \$0 \$0 \$545,211 \$0 \$114,366 \$314,043 \$0 \$102,879 \$0 \$24,555 \$0 \$190,437 \$24,555 \$0 \$31,521	\$123,003 \$125,694 \$328,647 \$100,203 \$722,124 \$122,637 \$198,993 \$158,685 \$759,474 \$540,591 \$163,032 \$334,953 \$381,900 \$440,844 \$3,748,626 \$91,392 \$103,656 \$0 \$545,211 \$0 \$114,366 \$314,043 \$34,943 \$32,449 \$0 \$288,318 \$12,675 \$0 \$0 \$3190,437 \$24,555 \$0 \$0 \$31,521

Table 3.12 High Cost Loop Payment Projections By Study Area

Study Area		1998	1999	2000	2000	2000	2000	2000
ID Code	Study Area Name	Total	Total	Total	1st Quarter	2nd Quarter	3rd Quarter	4th Quarter
150108	NICHOLVILLE TEL CO	\$707,246	\$728,010	\$821,136	\$205,284	\$205,284	\$205,284	\$205,284
	ALLTEL NY-JAMESTOWN	\$0	\$0	\$0	\$0	\$0	\$0	\$0
	OGDEN TEL CO	\$0	\$0	\$0	\$0	\$0	\$0	\$0
150111	ONEIDA COUNTY RURAL	\$593,223	\$572,784	\$683,568	\$170,892	\$170,892	\$170,892	\$170,892
	ONTARIO TEL CO ALLTEL NY-RED JACKET	\$0 \$0	\$0 \$0	\$0 \$0	\$0 \$0	\$0 \$0	\$0 \$0	\$0 \$0
	ORISKANY FALLS TEL	\$2,190	\$12,867	\$14,208	\$3,552	\$3,552	\$3,552	\$3,552
	PATTERSONVILLE TEL	\$7,186	\$25,104	\$44,592	\$11,148	\$11,148	\$11,148	\$11,148
150118	PORT BYRON TEL CO	\$764,764	\$760,224	\$579,444	\$144,861	\$144,861	\$144,861	\$144,861
150121	FRONTIER-ROCHESTER	\$0	\$0	\$0	\$0	\$0	\$0	\$0
	FRONTIER-SENECA GORH STATE TEL CO	\$0 \$0	\$0 \$0	\$0 \$0	\$0 \$0	\$0 \$0	\$0 \$0	\$0 \$0
	FRONTIER-SYLVAN LAKE	\$223,176	\$0 \$0	\$99.180	\$24.795	\$24,795	\$24.795	\$24,795
	TOWNSHIP TEL CO	\$53,472	\$678,507	\$970,620	\$242,655	\$242,655	\$242,655	\$242,655
150131	TRUMANSBURG HOME TEL	\$184,912	\$173,136	\$305,064	\$76,266	\$76,266	\$76,266	\$76,266
150133	VERNON TEL CO	\$4,479	\$0	\$9,912	\$2,478	\$2,478	\$2,478	\$2,478
	WARWICK VALLEY-NY	\$0	\$0	\$0	\$0	\$0	\$0	\$0
	CITIZENS TELECOM-NY CITIZENS-RED HOOK	\$705,963 \$0	\$918,012 \$0	\$1,423,896 \$0	\$355,974 \$0	\$355,974 \$0	\$355,974 \$0	\$355,974 \$0
154534	CITIZENS-RED HOOK CITIZENS-WEST. CNTY	\$2,067,831	\$1,233,672	\$1,721,712	\$430,428	\$430,428	\$430,428	ъо \$430,428
	NEW YORK TEL CO	\$0	\$0	\$0	\$0	\$0	\$0	\$0
	NORTH CAROLINA	\$21,836,970	\$14,360,850	\$10,576,887	\$2,989,440	\$2,616,195	\$2,485,626	\$2,485,626
230468 230469	ATLANTIC MEMBERSHIP BARNARDSVILLE TEL CO	\$0 \$233.353	\$0 \$310,974	\$0 \$269,736	\$0 \$67,434	\$0 \$67.434	\$0 \$67,434	\$0 \$67,434
	CAROLINA TEL & TEL	\$233,353 \$0	\$310,974	\$269,736	\$67,434 \$0	\$67,434 \$0	\$67,434 \$0	\$67,434 \$0
	CENTEL OF NC	\$206,608	\$0	\$0	\$0	\$0	\$0	\$0
230473	CITIZENS TEL CO	\$1,934,492	\$2,312,028	\$1,956,600	\$489,150	\$489,150	\$489,150	\$489,150
	CONCORD TEL CO	\$0	\$0	\$0	\$0	\$0	\$0	\$0
	ALLTEL CAROLINA-NO ELLERBE TEL CO	\$1,263,890	\$0 ©0	\$0 \$0	\$0 \$0	\$0 \$0	\$0 \$0	\$0
	GTE SOUTH INC - NC	\$0 \$0	\$0 \$0	\$0 \$897,363	\$0 \$208,338	\$0 \$209,889	\$0 \$239,568	\$0 \$239,568
230483	LEXCOM TELEPHONE CO.	\$3,580,735	\$3,825,582	\$4,200,768	\$1,050,192	\$1,050,192	\$1,050,192	\$1,050,192
	MEBTEL, INC.	\$0	\$0	\$0	\$0	\$0	\$0	\$0
	NORTH STATE TEL CO	\$0	\$0	\$0	\$0	\$0	\$0	\$0
	PINEVILLE TEL CO	\$0	\$0	\$0	\$0	\$0	\$0	\$0
	NORTH CAROLINA (CONT.)  RANDOLPH TEL CO	\$0	\$0	\$0	\$0	\$0	\$0	\$0
	RANDOLPH MEMBERSHIP	\$0	\$0	\$0	\$0 \$0	\$0 \$0	\$0 \$0	\$0 \$0
	PIEDMONT MEMBERSHIP	\$0	\$0	\$0	\$0	\$0	\$0	\$0
230498	SALUDA MOUNTAIN TEL	\$291,798	\$280,050	\$257,880	\$64,470	\$64,470	\$64,470	\$64,470
230500	SERVICE TEL CO	\$873	\$0	\$2,676	\$669	\$669	\$669	\$669
230501 230502	SKYLINE MEMBERSHIP STAR MEMBERSHIP CORP	\$0 \$587,892	\$0 \$696,060	\$0 \$776,028	\$0 \$194,007	\$0 \$194,007	\$0 \$194,007	\$0 \$194,007
	SURRY MEMBERSHIP	\$367,692	\$090,000	\$0	\$194,007	\$194,007	\$194,007	\$194,007
	TRI COUNTY TEL MEMBR	\$5,340	\$13,416	\$21,876	\$5,469	\$5,469	\$5,469	\$5,469
230509	CONTEL NC DBA GTE NC	\$7,064,079	\$4,207,020	\$695,292	\$535,044	\$160,248	\$0	\$0
230510	WILKES MEMBERSHIP	\$1,359,245	\$1,572,228	\$1,498,668	\$374,667	\$374,667	\$374,667	\$374,667
	YADKIN VALLEY TEL	\$0	\$0	\$0 \$0	\$0 \$0	\$0 \$0	\$0 \$0	\$0
235193	SOUTHERN BELL-NC	\$5,308,664	\$1,143,492	\$0	\$0	\$0	\$0	\$0
TOTAL	NORTH DAKOTA	\$5,074,893	\$5,063,664	\$7,991,145	\$1,917,987	\$1,939,146	\$2,067,006	\$2,067,006
381447	NORTH DAKOTA TEL CO	\$193,612	\$303,864	\$303,864	\$75,966	\$75,966	\$75,966	\$75,966
	WOLVERTON TEL CO	\$47,702	\$30,024	\$30,660	\$7,665	\$7,665	\$7,665	\$7,665
	ABSARAKA COOP TEL CO	\$12,492	\$9,600	\$10,128	\$2,532	\$2,532	\$2,532	\$2,532
	BEK COMM. COOP. CONSOLIDATED COOP	\$379,111 \$942,178	\$407,532 \$900,300	\$1,414,371 \$1,923,774	\$350,958 \$464,040	\$354,471 \$481,686	\$354,471 \$489,024	\$354,471 \$489,024
	DAKOTA CENTRAL COOP	\$366,353	\$312,084	\$1,923,774 \$547,134	\$76.032	\$76,032	\$197,535	\$469,024 \$197,535
	DICKEY RURAL COOP	\$518,020	\$275,352	\$302,274	\$76,032	\$76,032	\$75,105	\$75,105
381614	POLAR TELECOMM.	\$95,518	\$50,304	\$55,560	\$13,890	\$13,890	\$13,890	\$13,890
381615	laniaga agunturuttu ag	\$17,234		\$0	\$0	\$0	\$0	\$0
	GRIGGS COUNTY TEL CO		\$0		·			
381616	INTER-COMMUNITY TEL	\$233,478	\$311,304	\$549,864	\$137,493	\$137,493	\$137,439	
381616 381617	INTER-COMMUNITY TEL MIDSTATE TEL CO	\$233,478 \$94,899	\$311,304 \$91,200	\$549,864 \$64,872	\$137,493 \$16,218	\$137,493 \$16,218	\$16,218	\$16,218
381616 381617 381622	INTER-COMMUNITY TEL MIDSTATE TEL CO MOORE & LIBERTY TEL	\$233,478 \$94,899 \$13,765	\$311,304 \$91,200 \$2,976	\$549,864 \$64,872 \$2,976	\$137,493 \$16,218 \$744	\$137,493 \$16,218 \$744	\$16,218 \$744	\$16,218 \$744
381616 381617 381622 381623	INTER-COMMUNITY TEL MIDSTATE TEL CO	\$233,478 \$94,899	\$311,304 \$91,200	\$549,864 \$64,872	\$137,493 \$16,218	\$137,493 \$16,218	\$16,218	\$16,218 \$744 \$3,429
381616 381617 381622 381623 381625 381630	INTER-COMMUNITY TEL MIDSTATE TEL CO MOORE & LIBERTY TEL NOONAN FARMERS TEL NORTHWEST COMM COOP POLAR COMM MUT AID	\$233,478 \$94,899 \$13,765 \$24,041 \$271,102 \$0	\$311,304 \$91,200 \$2,976 \$11,376 \$160,404 \$0	\$549,864 \$64,872 \$2,976 \$13,716 \$171,804 \$0	\$137,493 \$16,218 \$744 \$3,429 \$42,951 \$0	\$137,493 \$16,218 \$744 \$3,429 \$42,951 \$0	\$16,218 \$744 \$3,429 \$42,951 \$0	\$16,218 \$744 \$3,429 \$42,951 \$0
381616 381617 381622 381623 381625 381630 381631	INTER-COMMUNITY TEL MIDSTATE TEL CO MOORE & LIBERTY TEL NOONAN FARMERS TEL NORTHWEST COMM COOP POLAR COMM MUT AID RED RIVER RURAL TEL	\$233,478 \$94,899 \$13,765 \$24,041 \$271,102 \$0 \$140,078	\$311,304 \$91,200 \$2,976 \$11,376 \$160,404 \$0 \$84,312	\$549,864 \$64,872 \$2,976 \$13,716 \$171,804 \$0 \$84,312	\$137,493 \$16,218 \$744 \$3,429 \$42,951 \$0 \$21,078	\$137,493 \$16,218 \$744 \$3,429 \$42,951 \$0 \$21,078	\$16,218 \$744 \$3,429 \$42,951 \$0 \$21,078	\$16,218 \$744 \$3,429 \$42,951 \$0 \$21,078
381616 381617 381622 381623 381625 381630 381631 381632	INTER-COMMUNITY TEL MIDSTATE TEL CO MOORE & LIBERTY TEL NOONAN FARMERS TEL NORTHWEST COMM COOP POLAR COMM MUT AID RED RIVER RURAL TEL RESERVATION TEL COOP	\$233,478 \$94,899 \$13,765 \$24,041 \$271,102 \$0 \$140,078 \$387,501	\$311,304 \$91,200 \$2,976 \$11,376 \$160,404 \$0 \$84,312 \$371,676	\$549,864 \$64,872 \$2,976 \$13,716 \$171,804 \$0 \$84,312 \$657,204	\$137,493 \$16,218 \$744 \$3,429 \$42,951 \$0 \$21,078 \$164,301	\$137,493 \$16,218 \$744 \$3,429 \$42,951 \$0 \$21,078 \$164,301	\$16,218 \$744 \$3,429 \$42,951 \$0 \$21,078 \$164,301	\$16,218 \$744 \$3,429 \$42,951 \$0 \$21,078 \$164,301
381616 381617 381622 381623 381625 381630 381631 381632 381636	INTER-COMMUNITY TEL MIDSTATE TEL CO MOORE & LIBERTY TEL NOONAN FARMERS TEL NORTHWEST COMM COOP POLAR COMM MUT AID RED RIVER RURAL TEL RESERVATION TEL COOP UNITED TEL MUTUAL	\$233,478 \$94,899 \$13,765 \$24,041 \$271,102 \$0 \$140,078 \$387,501 \$39,936	\$311,304 \$91,200 \$2,976 \$11,376 \$160,404 \$0 \$84,312 \$371,676 \$0	\$549,864 \$64,872 \$2,976 \$13,716 \$171,804 \$0 \$84,312 \$657,204 \$0	\$137,493 \$16,218 \$744 \$3,429 \$42,951 \$0 \$21,078 \$164,301 \$0	\$137,493 \$16,218 \$744 \$3,429 \$42,951 \$0 \$21,078 \$164,301 \$0	\$16,218 \$744 \$3,429 \$42,951 \$0 \$21,078 \$164,301 \$0	\$16,218 \$744 \$3,429 \$42,951 \$0 \$21,078 \$164,301
381616 381617 381622 381623 381625 381630 381631 381632 381636 381637	INTER-COMMUNITY TEL MIDSTATE TEL CO MOORE & LIBERTY TEL NOONAN FARMERS TEL NORTHWEST COMM COOP POLAR COMM MUT AID RED RIVER RURAL TEL RESERVATION TEL COOP	\$233,478 \$94,899 \$13,765 \$24,041 \$271,102 \$0 \$140,078 \$387,501 \$39,936 \$1,096,334	\$311,304 \$91,200 \$2,976 \$11,376 \$160,404 \$0 \$84,312 \$371,676	\$549,864 \$64,872 \$2,976 \$13,716 \$171,804 \$0 \$84,312 \$657,204	\$137,493 \$16,218 \$744 \$3,429 \$42,951 \$0 \$21,078 \$164,301	\$137,493 \$16,218 \$744 \$3,429 \$42,951 \$0 \$21,078 \$164,301 \$0 \$454,155	\$16,218 \$744 \$3,429 \$42,951 \$0 \$21,078 \$164,301	\$16,218 \$744 \$3,429 \$42,951 \$0 \$21,078 \$164,301 \$0 \$454,155
381616 381617 381622 381623 381625 381630 381631 381632 381636 381637 381638	INTER-COMMUNITY TEL MIDSTATE TEL CO MOORE & LIBERTY TEL NOONAN FARMERS TEL NORTHWEST COMM COOP POLAR COMM MUT AID RED RIVER RURAL TEL RESERVATION TEL COOP UNITED TEL MUTUAL W. RIVER TELECOM.	\$233,478 \$94,899 \$13,765 \$24,041 \$271,102 \$0 \$140,078 \$387,501 \$39,936	\$311,304 \$91,200 \$2,976 \$11,376 \$160,404 \$0 \$84,312 \$371,676 \$0 \$1,565,916	\$549,864 \$64,872 \$2,976 \$13,716 \$171,804 \$0 \$84,312 \$657,204 \$0 \$1,816,620	\$137,493 \$16,218 \$744 \$3,429 \$42,951 \$0 \$21,078 \$164,301 \$0 \$454,155	\$137,493 \$16,218 \$744 \$3,429 \$42,951 \$0 \$21,078 \$164,301 \$0	\$16,218 \$744 \$3,429 \$42,951 \$0 \$21,078 \$164,301 \$0 \$454,155	\$16,218 \$744 \$3,429 \$42,951 \$0 \$21,078 \$164,301 \$0 \$454,155
381616 381617 381622 381623 381625 381630 381631 381632 381636 381637 381638 382247 383303	INTER-COMMUNITY TEL MIDSTATE TEL CO MOORE & LIBERTY TEL NOONAN FARMERS TEL NOOTHWEST COMM COOP POLAR COMM MUT AID RED RIVER RURAL TEL RESERVATION TEL COOP UNITED TEL MUTUAL W. RIVER TELECOM. MIDSTATE COMM. NEMONT TEL COOP - ND SRT COMMUNICATIONS	\$233,478 \$94,899 \$13,765 \$24,041 \$271,102 \$0 \$140,078 \$387,501 \$39,936 \$1,096,334 \$6,784 \$58,508 \$136,247	\$311,304 \$91,200 \$2,976 \$11,376 \$160,404 \$0 \$84,312 \$371,676 \$0 \$1,565,916 \$0 \$41,616 \$133,824	\$549,864 \$64,872 \$2,976 \$13,716 \$171,804 \$0 \$84,312 \$657,204 \$0 \$1,816,620 \$0 \$42,012	\$137,493 \$16,218 \$744 \$3,429 \$42,951 \$0 \$21,078 \$164,301 \$0 \$454,155 \$0 \$10,503 \$0	\$137,493 \$16,218 \$744 \$3,429 \$42,951 \$0 \$21,078 \$164,301 \$0 \$454,155 \$0 \$10,503 \$0	\$16,218 \$744 \$3,429 \$42,951 \$0 \$21,078 \$164,301 \$0 \$454,155 \$0 \$10,503 \$0	\$16,218 \$744 \$3,429 \$42,951 \$0 \$21,078 \$164,301 \$0 \$454,155 \$0 \$10,503
381616 381617 381622 381623 381625 381630 381631 381632 381636 381637 381638 382247 383303	INTER-COMMUNITY TEL MIDSTATE TEL CO MOORE & LIBERTY TEL NOONAN FARMERS TEL NORTHWEST COMM COOP POLAR COMM MUT AID RED RIVER RURAL TEL RESERVATION TEL COOP UNITED TEL MUTUAL W. RIVER TELECOM. MIDSTATE COMM. NEMONT TEL COOP - ND	\$233,478 \$94,899 \$13,765 \$24,041 \$271,102 \$0 \$140,078 \$387,501 \$39,936 \$1,096,334 \$6,784 \$58,508	\$311,304 \$91,200 \$2,976 \$11,376 \$160,404 \$0 \$84,312 \$371,676 \$0 \$1,565,916 \$0 \$41,616	\$549,864 \$64,872 \$2,976 \$13,716 \$171,804 \$0 \$84,312 \$657,204 \$0 \$1,816,620 \$0 \$42,012	\$137,493 \$16,218 \$744 \$3,429 \$42,951 \$0 \$21,078 \$164,301 \$0 \$454,155 \$0 \$10,503	\$137,493 \$16,218 \$744 \$3,429 \$42,951 \$0 \$21,078 \$164,301 \$5 \$0 \$454,155	\$16,218 \$744 \$3,429 \$42,951 \$0 \$21,078 \$164,301 \$0 \$454,155 \$0 \$10,503	\$16,218 \$744 \$3,429 \$42,951 \$0 \$21,078 \$164,301 \$0 \$454,155 \$0 \$10,503
381616 381617 381622 381623 381625 381630 381631 381632 381636 381637 381638 382247 383303 385144	INTER-COMMUNITY TEL MIDSTATE TEL CO MOORE & LIBERTY TEL NOONAN FARMERS TEL NORTHWEST COMM COOP POLAR COMM MUT AID RED RIVER RURAL TEL RESERVATION TEL COOP UNITED TEL MUTUAL W. RIVER TELECOM. MIDSTATE COMM. NEMONT TEL COOP - ND SRT COMMUNICATIONS U S WEST, INC ND	\$233,478 \$94,899 \$13,765 \$24,041 \$271,102 \$0 \$140,0781 \$387,501 \$39,936 \$1,096,334 \$6,784 \$58,508 \$136,247	\$311,304 \$91,200 \$2,976 \$11,376 \$160,404 \$0 \$84,312 \$371,676 \$0 \$1,565,916 \$0 \$41,616 \$133,824	\$549,864 \$64,872 \$2,976 \$13,716 \$171,804 \$0 \$84,312 \$657,204 \$0 \$1,816,620 \$0 \$42,012 \$0 \$0	\$137,493 \$16,218 \$744 \$3,429 \$42,951 \$0 \$21,078 \$164,301 \$0 \$454,155 \$0 \$10,503 \$0	\$137,493 \$16,218 \$744 \$3,429 \$42,951 \$0 \$21,078 \$164,301 \$0 \$454,155 \$0 \$10,503 \$0	\$16,218 \$744 \$3,429 \$42,951 \$0 \$21,078 \$164,301 \$0 \$454,155 \$0 \$10,503 \$0	\$16,218 \$744 \$3,429 \$42,951 \$0 \$21,078 \$164,301 \$0 \$454,155 \$0 \$10,503 \$0
381616 381617 381622 381623 381625 381630 381631 381632 381636 381637 381638 382247 383303 385144	INTER-COMMUNITY TEL MIDSTATE TEL CO MOORE & LIBERTY TEL NOONAN FARMERS TEL NORTHWEST COMM COOP POLAR COMM MUT AID RED RIVER RURAL TEL RESERVATION TEL COOP UNITED TEL MUTUAL W. RIVER TELECOM. MIDSTATE COMM. NEMONT TEL COOP - ND SRT COMMUNICATIONS U S WEST, INC ND	\$233,478 \$94,899 \$13,765 \$24,041 \$271,102 \$0 \$140,078 \$387,501 \$39,936 \$1,096,334 \$6,784 \$58,508 \$136,247 \$0	\$311,304 \$91,200 \$2,976 \$11,376 \$160,404 \$0 \$84,312 \$371,676 \$0 \$1,565,916 \$0 \$41,616 \$133,824 \$0	\$549,864 \$64,872 \$2,976 \$13,716 \$171,804 \$0 \$84,312 \$657,204 \$0 \$1,816,620 \$0 \$42,012 \$0 \$0	\$137,493 \$16,218 \$744 \$3,429 \$42,951 \$0 \$21,078 \$164,301 \$0 \$454,155 \$0 \$10,503 \$0 \$0	\$137,493 \$16,218 \$744 \$3,429 \$42,951 \$0 \$21,078 \$164,301 \$0 \$454,155 \$0 \$10,503 \$0 \$0	\$16,218 \$744 \$3,429 \$42,951 \$0 \$21,078 \$164,301 \$0 \$454,155 \$0 \$10,503 \$0 \$0	\$137,439 \$16,218 \$744 \$3,429 \$42,951 \$0 \$21,078 \$164,301 \$0 \$454,155 \$0 \$10,503 \$0 \$0
381616 381617 381622 381623 381625 381630 381631 381632 381636 381637 381638 382247 383303 385144	INTER-COMMUNITY TEL MIDSTATE TEL CO MOORE & LIBERTY TEL NOONAN FARMERS TEL NORTHWEST COMM COOP POLAR COMM MUT AID RED RIVER RURAL TEL RESERVATION TEL COOP UNITED TEL MUTUAL W. RIVER TELECOM. MIDSTATE COMM. NEMONT TEL COOP - ND SRT COMMUNICATIONS U S WEST, INC ND	\$233,478 \$94,899 \$13,765 \$24,041 \$271,102 \$0 \$140,0781 \$387,501 \$39,936 \$1,096,334 \$6,784 \$58,508 \$136,247	\$311,304 \$91,200 \$2,976 \$11,376 \$160,404 \$0 \$84,312 \$371,676 \$0 \$1,565,916 \$0 \$41,616 \$133,824	\$549,864 \$64,872 \$2,976 \$13,716 \$171,804 \$0 \$84,312 \$657,204 \$0 \$1,816,620 \$0 \$42,012 \$0 \$0	\$137,493 \$16,218 \$744 \$3,429 \$42,951 \$0 \$21,078 \$164,301 \$0 \$454,155 \$0 \$10,503 \$0	\$137,493 \$16,218 \$744 \$3,429 \$42,951 \$0 \$21,078 \$164,301 \$0 \$454,155 \$0 \$10,503 \$0	\$16,218 \$744 \$3,429 \$42,951 \$0 \$21,078 \$164,301 \$0 \$454,155 \$0 \$10,503 \$0	\$16,218 \$744 \$3,429 \$42,951 \$0 \$21,078 \$164,301 \$0 \$454,155 \$0 \$10,503 \$0
381616 381617 381622 381623 381625 381630 381631 381632 381636 381637 381638 382247 383303 385144 TOTAL 653700	INTER-COMMUNITY TEL MIDSTATE TEL CO MOORE & LIBERTY TEL NOONAN FARMERS TEL NORTHWEST COMM COOP POLAR COMM MUT AID RED RIVER RURAL TEL RESERVATION TEL COOP UNITED TEL MUTUAL W. RIVER TELECOM. MIDSTATE COMM. NEMONT TEL COOP - ND SRT COMMUNICATIONS U S WEST, INC ND	\$233,478 \$94,899 \$13,765 \$24,041 \$271,102 \$0 \$140,078 \$387,501 \$39,936 \$1,096,334 \$6,784 \$58,508 \$136,247 \$0	\$311,304 \$91,200 \$2,976 \$11,376 \$160,404 \$0 \$84,312 \$371,676 \$0 \$1,565,916 \$0 \$41,616 \$133,824 \$0	\$549,864 \$64,872 \$2,976 \$13,776 \$177,804 \$0 \$84,312 \$657,204 \$0 \$1,816,620 \$0 \$42,012 \$0 \$2,456,736 \$2,456,736	\$137,493 \$16,218 \$744 \$3,429 \$42,951 \$0 \$21,078 \$164,301 \$0 \$454,155 \$0 \$10,503 \$0 \$0	\$137,493 \$16,218 \$744 \$3,429 \$42,951 \$0 \$21,078 \$164,301 \$0 \$454,155 \$0 \$10,503 \$0 \$614,184 \$614,184	\$16,218 \$744 \$3,429 \$42,951 \$0 \$21,078 \$164,301 \$0 \$454,155 \$0 \$10,503 \$0 \$0	\$16,218 \$744 \$3,429 \$42,951 \$0 \$21,078 \$164,301 \$0 \$454,155 \$0 \$10,503 \$0 \$614,184 \$614,184

Table 3.12 High Cost Loop Payment Projections By Study Area

300586   THE ARTHUR MUTUAL   \$297   \$50   \$5.0									
Section   Sect									2000
200688   AYERSWILLETEL CO	ID Code	Study Area Name	Total	Total	Total	1st Quarter	2nd Quarter	3rd Quarter	4th Quarter
200686   AVERSYMLETEL CO	300586	THE ARTHUR MUTUAL	\$297	\$0	\$0	\$0	\$0	\$0	\$0
3000099   BASCOM MUTUAL TEL CO									\$1,494
3000694   CHAPAPAIGN TEL CO									\$3,714
DOODSF   THE CHAMPAIGN TELCO   50   50   50   50   50   50   50   5	300590	BENTON RIDGE TEL CO	\$54,902	\$34,164	\$38,220	\$9,555	\$9,555	\$9,555	\$9,555
3000999   THE CHILLICOTHE TEL CO									\$3,057
									\$0
200606   COLLINEUS GROVE TEL   S0   S0   S0   S0   S0   S0   S0   S									\$931,659
				. ,			. ,		\$39,054
			1						\$0 \$0
			1						\$31,914
300613   INTILE MIAMICOMM,									\$0
300616   GRANATIONN INDEPEND   50   50   50   50   50   50   50   5			\$25,919		\$59,232	\$14,808	\$14,808	\$14,808	\$14,808
300616   GTENORTHINC. OH	300613	LITTLE MIAMI COMM.	\$380,012	\$373,512	\$414,252	\$103,563	\$103,563	\$103,563	\$103,563
300619   GERNANTOWN INDEPEND   S0   S0   S0   S0   S0   S0   S0   S									\$3,333
300619   GLANDORF TEL CO				-					\$0
300625   KALIDA TEL CO			1						\$0
300630   CENTURYTEL OF OHIO   S0   S0   S0   S0   S0   S0   S0   S									\$3,000 \$0
300633   MIDDLE POINT HOME			1						\$0 \$0
3000639   MINFORD TEL CO									\$3,612
300693   THE NEW KNOXVILLE			,				. ,		\$0
300644   THE NOVA TEL CO			1						\$1,545
300696   ORWELL TEL CO	300644	THE NOVA TEL CO			\$234,132	\$58,533			\$58,533
300660   OTTOVILLE MUTUAL									\$1,113
OHIO (CONT.)									\$231,249
300651   PATTERSONVILLE TEL   \$18,252   \$11,424   \$12,372   \$3,003   \$3,093   \$3,093   \$3,093   \$3,095   \$3,0065   \$1,006   \$1,006   \$1,006   \$1,006   \$1,006   \$1,006   \$1,006   \$3,661   \$3,661   \$3,661   \$3,661   \$3,661   \$3,661   \$3,661   \$3,661   \$3,609   \$35,409   \$35,409   \$35,409   \$35,409   \$35,409   \$35,409   \$35,409   \$35,409   \$30,608   \$1,006   \$1,008   \$1,	300650		\$9,330	\$25,716	\$29,496	\$7,374	\$7,374	\$7,374	\$7,374
300665   RINGEVILLE TEL CO	300651	, ,	\$18.252	\$11 A2A	¢12 272	\$3 UO3	¢3 UO3	<b>¢3 UO3</b>	\$3,093
300656   SHERWOOD MUTUAL TEL   S1275   S636   S4.032   S1.006   S1.006   S35.409   S35.409   S35.409   S35.409   S35.409   S0   S0   S0   S0   S0   S0   S0									\$3,093 \$3,651
300688   SYCAMORE TEL CO									\$1,008
300669   TELEPHONE SERVICE   S0   S0   S0   S0   S0   S0   S0   S									\$35,409
300662   VANLUETEL CO		TELEPHONE SERVICE							\$0
300668   VAUGHINSVILLE TEL CO   \$20,300   \$10,500   \$11,868   \$2,967   \$3,150   \$3,150   \$30684   MABASH MUTUAL TEL CO   \$3,345   \$10,104   \$12,600   \$3,150   \$3,150   \$3,150   \$30685   \$41,010   MC   \$0   \$0   \$0   \$0   \$0   \$0   \$0   \$	300661	UTC OF OHIO		\$0	\$0	\$0	\$0	\$0	\$0
300668   WABASH MUTUAL TEL CO   \$3,345   \$10,104   \$12,600   \$3,150   \$3,150   \$30668   WESTERN RESERVE TEL   \$0   \$0   \$0   \$0   \$0   \$0   \$0   \$									\$3,588
300666									\$2,967
300666   WESTERN RESERVE TEL   \$0   \$0   \$0   \$0   \$0   \$0   \$0   \$									\$3,150
300682									\$0 \$0
3050622			1	-					\$0 \$414
TOTAL   OKLAHOMA									\$0
TOTAL   OKLAHOMA			1						\$0
431704   LAVACA TEL CO-OK   \$0   \$0   \$0   \$0   \$0   \$0   \$10   \$431788   KANOKLA TEL ASSN-OK   \$216,302   \$287,907   \$718,473   \$173,355   \$179,148   \$182,985   \$383,904   \$383,904   \$389,640   \$97,410			* -	•	* -	* -	* -	* -	**
431788   KANOKLA TEL ASSN-OK   \$216,302   \$287,907   \$718,473   \$173,355   \$179,148   \$182,985   \$431831   \$1.520,000   \$389,904   \$389,904   \$389,904   \$389,904   \$389,904   \$389,904   \$389,904   \$389,904   \$389,904   \$389,904   \$389,904   \$389,906   \$3130,841   \$1,310,841   \$1,310,841   \$1									\$8,080,458
431831   S. CENTRAL TEL - OK   \$287,340   \$383,904   \$399,640   \$97,410   \$97,410   \$410,641   \$41965   ALLTEL OKLAHOMA INC   \$4,590,687   \$5,181,093   \$5,243,364   \$13,10,841   \$1,310,			1						\$0
431966   ALLTEL OKLAHOMA INC   \$4,590,687   \$5,181,093   \$5,243,364   \$1,310,841									\$182,985
431966   ATLAS TEL CO					. ,			, .	\$97,410 \$1,310,841
431968   BEGGS TEL CO									\$72,066
431969   BIXBY TEL CO									\$0
431976   CANDIAN VALLEY TEL   \$242,750   \$264,624   \$287,076   \$71,769   \$71,769   \$431976   CARNEGIE TEL CO INC   \$114,789   \$129,960   \$187,524   \$46,881   \$46,881   \$46,881   \$431977   CENTRAL OKLAHOMA TEL   \$529,245   \$494,916   \$559,992   \$139,998   \$139,99			1	-					\$176,118
431977		<b>-</b>	A	<b>.</b>	*				\$71,769
431979   CHEROKEE TEL CO			\$114,789	\$129,960	\$187,524			\$46,881	\$46,881
431980   CHICKASAW TEL CO									\$139,998
431981   CHOUTEAU TEL CO									\$0
431982									\$503,973 \$234,003
431984   OKLAHOMA COMM SYSTEM   \$1,689,346   \$1,532,343   \$1,587,096   \$396,774   \$396,774   431985   CROSS TEL CO									\$234,003 \$162,366
431985					, .				\$396,774
431988   DOBSON TEL CO									\$726,147
431994         GRAND TEL CO INC         \$115,108         \$317,844         \$346,788         \$86,697         \$86,697         \$86,697           431995         HINTON TEL CO         \$396,637         \$349,836         \$311,796         \$77,949         \$77,949         \$77,949           432008         MCLOUD TEL CO         \$1,009,811         \$552,852         \$394,620         \$98,655         \$35,522         \$3,552 </td <td></td> <td></td> <td> ,</td> <td></td> <td>. , ,</td> <td>. ,</td> <td></td> <td>,</td> <td>\$337,521</td>			,		. , ,	. ,		,	\$337,521
432006         MCLOUD TEL CO         \$1,009,811         \$55,852         \$394,620         \$98,655         \$98,655         \$99,655           432008         MEDICINE PARK TEL CO         \$3,447         \$12,132         \$14,208         \$3,552         \$3,			\$115,108		\$346,788	\$86,697	\$86,697		\$86,697
432008         MEDICINE PARK TEL CO         \$3,447         \$12,132         \$14,208         \$3,552         \$3,552         \$3,552           432010         MID-AMERICA TEL INC         \$646,198         \$575,970         \$617,148         \$154,287         \$154,287         \$154,287           432011         OKLAHOMA ALLTEL, INC         \$3,041,102         \$3,331,848         \$3,273,516         \$818,379         \$818,379         \$818,379         \$818,379         \$818,379         \$818,379         \$146,130 </td <td></td> <td></td> <td></td> <td></td> <td>* - ,</td> <td></td> <td></td> <td></td> <td>\$77,949</td>					* - ,				\$77,949
432010         MID-AMERICA TEL INC         \$646,198         \$575,970         \$617,148         \$154,287         \$154,287         \$154,287           432011         OKLAHOMA ALLTEL, INC         \$3,041,102         \$3,331,848         \$3,273,516         \$818,379         \$818,379         \$818,379           432013         OKLAHOMA TEL & TEL         \$492,767         \$653,628         \$584,520         \$146,130         \$146,130         \$146,130         \$146,130         \$146,130         \$146,130         \$146,130         \$146,130         \$146,130         \$173,682         \$1									\$98,655
432011         OKLAHOMA ALLTEL, INC         \$3,041,102         \$3,331,848         \$3,273,516         \$818,379         \$818,379         \$818,379           432013         OKLAHOMA TEL & TEL         \$492,767         \$653,628         \$584,520         \$146,130         \$146,130         \$146,130           432014         OKLAHOMA WESTERN TEL         \$564,894         \$517,452         \$694,728         \$173,682         \$									\$3,552
432013         OKLAHOMA TEL & TEL         \$492,767         \$655,628         \$584,520         \$146,130         \$146,130         \$146,130           432014         OKLAHOMA WESTERN TEL         \$564,894         \$517,452         \$694,728         \$173,682         \$136,641         \$106,614         \$106,614         \$106,614         \$106,614         \$106,614 </td <td></td> <td></td> <td></td> <td></td> <td></td> <td></td> <td></td> <td></td> <td>\$154,287</td>									\$154,287
432014         OKLAHOMA WESTERN TEL         \$564,894         \$517,452         \$694,728         \$173,682         \$173,682           432016         PANHANDLE TEL COOP         \$1,188,319         \$1,178,628         \$1,347,372         \$336,843         \$336,843         \$336,843           432017         PINE TELEPHONE CO         \$388,907         \$359,376         \$426,456         \$106,614         \$106,614         \$106,614           432018         PIONEER TEL COOP INC         \$3,585,971         \$3,667,872         \$3667,872         \$916,968         \$916,968         \$916,968         \$916,968         \$916,968         \$916,968         \$198,156		•		. , ,					\$818,379 \$146,130
432016         PANHANDLE TEL COOP         \$1,188,319         \$1,176,628         \$1,347,372         \$336,843         \$336,843         \$336,843           432017         PINE TELEPHONE CO         \$388,907         \$359,376         \$426,456         \$106,614         \$106,614         \$106,614           432018         PIONEER TEL COOP INC         \$3,585,971         \$3,667,872         \$916,968         \$916,968         \$916,968           432020         POTTAWATOMIE TEL CO         \$563,686         \$639,288         \$792,624         \$198,156         \$198,156         \$198,156           432022         SALINA-SPAVINAW TEL         \$748,337         \$771,600         \$883,020         \$220,755         \$220,755         \$220,755         \$220,755         \$420,205         \$72,084         \$73,176         \$18,294         \$18,294         \$18,294         \$18,294         \$12,759         \$12,759         \$12,759         \$12,759         \$12,759         \$12,759         \$12,759         \$12,042         \$12,042         \$12,042         \$12,042         \$12,042         \$12,042         \$12,401         \$124,401         \$124,401         \$124,401         \$124,401         \$124,401									\$173,682
432017         PINE TELEPHONE CO         \$388,907         \$359,376         \$426,456         \$106,614         \$106,614         \$106,614           432018         PIONEER TEL COOP INC         \$3,585,971         \$3,667,872         \$3,667,872         \$916,968         \$916,968         \$916,968           432020         POTTAWATOMIE TEL CO         \$563,686         \$639,288         \$792,624         \$198,156         \$198,156         \$198,156           432022         SALINA-SPAVINAW TEL         \$748,337         \$771,600         \$883,020         \$220,755         \$220,755         \$220,755         \$220,755         \$432025         \$WOKLAHOMA TEL CO         \$60,839         \$48,666         \$51,036         \$12,759         \$12,759         \$12,759         \$12,759         \$12,759         \$12,042         \$12,042         \$12,042         \$12,042         \$12,042         \$12,042         \$12,042         \$12,401         \$124,401         \$124,401         \$124,401         \$124,401         \$124,401         \$124,401         \$124,401         \$124,401         \$124,401         \$124,401						. ,			\$336,843
432018         PIONEER TEL COOP INC         \$3,585,971         \$3,667,872         \$3,667,872         \$916,968         \$916,968           432020         POTTAWATOMIE TEL CO         \$563,686         \$639,288         \$792,624         \$198,156         \$198,156           432022         SALINA-SPAVINAW TEL         \$748,337         \$771,600         \$883,020         \$220,755         \$220,755           432023         SHIDLER TEL CO         \$120,805         \$72,084         \$73,176         \$18,294         \$18,294         \$18,294           432025         SW OKLAHOMA TEL CO         \$60,839         \$48,666         \$51,036         \$12,759         \$12,759         \$12,759           432029         TERRAL TEL CO         \$67,703         \$67,764         \$48,168         \$12,042         \$12,042         \$12,042           432030         TOTAH TELEPHONE CO         \$427,157         \$417,420         \$497,604         \$124,401         \$124,401         \$124,401									\$106,614
432022         SALINA-SPAVINAW TEL         \$748,337         \$771,600         \$883,020         \$220,755         \$220,755         \$220,755           432023         SHIDLER TEL CO         \$120,805         \$72,084         \$73,176         \$18,294         \$18,294         \$18,294           432025         SW OKLAHOMA TEL CO         \$60,839         \$48,666         \$51,036         \$12,759         \$12,759         \$12,759           432029         TERRAL TEL CO         \$67,703         \$67,764         \$48,168         \$12,042         \$12,042         \$12,042           432030         TOTAH TELEPHONE CO         \$427,157         \$417,420         \$497,604         \$124,401         \$124,401         \$124,401	432018								\$916,968
432023         SHIDLER TEL CO         \$120,805         \$72,084         \$73,176         \$18,294         \$18,294         \$18,294           432025         SW OKLAHOMA TEL CO         \$60,839         \$48,666         \$51,036         \$12,759         \$12,759         \$12,759           432029         TERRAL TEL CO         \$67,703         \$67,764         \$48,168         \$12,042         \$12,042         \$12,042           432030         TOTAH TELEPHONE CO         \$427,157         \$417,420         \$497,604         \$124,401         \$124,401         \$124,401		POTTAWATOMIE TEL CO	\$563,686		\$792,624	\$198,156			\$198,156
432025         SW OKLAHOMA TEL CO         \$60,839         \$48,666         \$51,036         \$12,759         \$12,759         \$12,759           432029         TERRAL TEL CO         \$67,703         \$67,764         \$48,168         \$12,042         \$12,042         \$12,042           432030         TOTAH TELEPHONE CO         \$427,157         \$417,420         \$497,604         \$124,401         \$124,401         \$124,401					. ,				\$220,755
432029   TERRAL TEL CO									\$18,294
432030   TOTAH TELEPHONE CO   \$427,157   \$417,420   \$497,604   \$124,401   \$124,401   \$124,401									\$12,759
									\$12,042 \$124,401
TOEOUS									\$124,401 \$41,175
432034 WYANDOTTE TEL CO \$238,800 \$273,111 \$258,372 \$64,593 \$64,593 \$64,593									\$64,593
432080 GTE SOUTHWEST INC-OK \$1,663,704 \$0 \$770,766 \$64,992 \$705,774 \$0									\$0

Table 3.12 High Cost Loop Payment Projections By Study Area

Study Area		1998	1999	2000	2000	2000	2000	2000
ID Code	Study Area Name	Total	Total	Total	1st Quarter	2nd Quarter	3rd Quarter	4th Quarter
		4			4		4	
432141	SANTA ROSA TEL COOP	\$71,151	\$38,028	\$38,700	\$9,675	\$9,675	\$9,675	\$9,675
435215	SOUTHWESTERN BELL-OK	\$0	\$0	\$0	\$0	\$0	\$0	\$0
TOTAL	OREGON	\$18,563,458	\$20,200,665	\$22,444,113	\$5,537,946	\$5,610,357	\$5,647,905	\$5,647,905
532226	MIDVALE TEL EXCH -OR	\$125,809	\$99,360	\$128,568	\$32,142	\$32,142	\$32,142	\$32,142
532359	BEAVER CREEK COOP	\$443,911	\$490,488	\$750,321	\$141,231	\$182,268	\$213,411	\$213,411
532361	CENTURYTEL-EA OREGON	\$10,150,004	\$11,295,459	\$11,518,848	\$2,879,712	\$2,879,712	\$2,879,712	\$2,879,712
532362	CANBY TEL ASSN	\$0	\$0	\$0	\$0	\$0	\$0	\$0
532363	CLEAR CREEK MUTUAL	\$555,846	\$556,740	\$716,307	\$166,245	\$183,354	\$183,354	\$183,354
532364	COLTON TEL CO	\$294,459	\$336,912	\$504,780	\$126,195	\$126,195	\$126,195	\$126,195
532369	EAGLE TEL SYSTEMS	\$188,931	\$183,348	\$207,228	\$51,807	\$51,807	\$51,807	\$51,807
532371	CASCADE UTIL INC	\$59,151	\$22,644	\$103,164	\$25,791	\$25,791	\$25,791	\$25,791
532373	GERVAIS TELEPHONE CO	\$2,346	\$3,816	\$22,092	\$5,523	\$5,523	\$5,523	\$5,523
532375	ROOME TELECOMM INC	\$192,144	\$220,164	\$177,672	\$44,418	\$44,418	\$44,418	\$44,418
532376	HELIX TEL CO.	\$139,654	\$165,540	\$163,776	\$40,944	\$40,944	\$40,944	\$40,944
	HOME TELEPHONE CO	\$42,438	\$27,846	\$33,108	\$8,277	\$8,277	\$8,277	\$8,277
532378	TRANS-CASCADES TEL	\$190,351	\$161,028	\$155,592	\$38,898	\$38,898	\$38,898	\$38,898
532383	MOLALLA TEL CO.	\$860,706	\$1,148,004	\$1,245,897	\$308,286	\$312,537	\$312,537	\$312,537
	OREGON (CONT.)							
532384	MONITOR COOP TEL	\$101,006	\$122,016	\$116,856	\$29,214	\$29,214	\$29,214	\$29,214
532385	MONROE TELEPHONE CO.	\$65,065	\$132,060	\$131,676	\$32,919	\$32,919	\$32,919	\$32,919
532386	MT. ANGEL TEL CO.	\$0	\$0	\$0	\$0	\$0	\$0	\$0
532387	NEHALEM TEL & TEL	\$0	\$0	\$0	\$0	\$0	\$0	\$0
532388	NORTH STATE TEL CO.	\$15,956	\$10,152	\$19,296	\$4,824	\$4,824	\$4,824	\$4,824
532389	OREGON TEL CORP	\$84,840	\$120,144	\$200,304	\$50,076	\$50,076	\$50,076	\$50,076
532390	OREGON-IDAHO UTIL.	\$1,113,523	\$1,150,116	\$1,137,492	\$284,373	\$284,373	\$284,373	\$284,373
532391	PEOPLES TEL CO OR	\$0	\$0	\$0	\$0	\$0	\$0	\$0
532392	PINE TEL SYSTEM INC.	\$359,377	\$381,684	\$371,424	\$92,856	\$92,856	\$92,856	\$92,856
532393	PIONEER TEL COOP	\$632,486	\$1,067,652	\$2,256,228	\$553,344	\$563,358	\$569,763	\$569,763
532396	ST PAUL COOP ASSN	\$6,508	\$12,984	\$14,832	\$3,708	\$3,708	\$3,708	\$3,708
532397	SCIO MUTUAL TEL ASSN	\$354,890	\$487,572	\$568,728	\$142,182	\$142,182	\$142,182	\$142,182
532399	STAYTON COOP TEL CO	\$0	\$0	\$0	\$0	\$0	\$0	\$0
532400	UTC OF THE NW - OR	\$0	\$0	\$0	\$0	\$0	\$0	\$0
532404	ASOTIN TEL - OR	\$100,125	\$107,592	\$113,952	\$28,488	\$28,488	\$28,488	\$28,488
532416	GTE NORTHWEST INC-OR	\$0	\$0	\$0	\$0	\$0	\$0	\$0
532456	MALHEUR HOME TEL CO	\$544,844	\$448,332	\$521,532	\$130,383	\$130,383	\$130,383	\$130,383
533401	CITIZENS-OREGON	\$1,135,220	\$1,449,012	\$1,264,440	\$316,110	\$316,110	\$316,110	\$316,110
535163	U S WEST, INC OR	\$803,868	\$0	\$0	\$0	\$0	\$0	\$0
<b>=0=41</b>	DE1010101010101	21 222 222	****		*****	****	A0=0 =00	****
TOTAL	PENNSYLVANIA	\$1,383,836	\$901,374	\$1,094,916	\$273,729	\$273,729	\$273,729	\$273,729
170145	THE BENTLEYVILLE TEL	\$0	\$0	\$0	\$0	\$0	\$0	\$0
170145 170149	THE BENTLEYVILLE TEL FRONTIER-BREEZEWOOD	\$0 \$92,273	\$0 \$43,080	\$0 \$34,032	\$0 \$8,508	\$0 \$8,508	\$0 \$8,508	\$0 \$8,508
170145 170149 170151	THE BENTLEYVILLE TEL FRONTIER-BREEZEWOOD BUFFALO VALLEY TEL	\$0 \$92,273 \$0	\$0 \$43,080 \$0	\$0 \$34,032 \$0	\$0 \$8,508 \$0	\$0 \$8,508 \$0	\$0 \$8,508 \$0	\$0 \$8,508 \$0
170145 170149 170151 170152	THE BENTLEYVILLE TEL FRONTIER-BREEZEWOOD BUFFALO VALLEY TEL FRONTIER-CANTON	\$0 \$92,273 \$0 \$27,156	\$0 \$43,080 \$0 \$0	\$0 \$34,032 \$0 \$0	\$0 \$8,508 \$0 \$0	\$0 \$8,508 \$0 \$0	\$0 \$8,508 \$0 \$0	\$0 \$8,508 \$0 \$0
170145 170149 170151 170152 170156	THE BENTLEYVILLE TEL FRONTIER-BREEZEWOOD BUFFALO VALLEY TEL FRONTIER-CANTON CITIZENS - KECKSBURG	\$0 \$92,273 \$0 \$27,156 \$0	\$0 \$43,080 \$0 \$0 \$0	\$0 \$34,032 \$0 \$0 \$0	\$0 \$8,508 \$0 \$0 \$0	\$0 \$8,508 \$0 \$0 \$0	\$0 \$8,508 \$0 \$0 \$0	\$0 \$8,508 \$0 \$0 \$0
170145 170149 170151 170152 170156 170161	THE BENTLEYVILLE TEL FRONTIER-BREEZEWOOD BUFFALO VALLEY TEL FRONTIER-CANTON CITIZENS - KECKSBURG COMMONWEALTH TEL ENT	\$0 \$92,273 \$0 \$27,156 \$0 \$0	\$0 \$43,080 \$0 \$0 \$0 \$0	\$0 \$34,032 \$0 \$0 \$0 \$0	\$0 \$8,508 \$0 \$0 \$0 \$0	\$0 \$8,508 \$0 \$0 \$0 \$0	\$0 \$8,508 \$0 \$0 \$0 \$0	\$0 \$8,508 \$0 \$0 \$0
170145 170149 170151 170152 170156 170161 170162	THE BENTLEYVILLE TEL FRONTIER-BREEZEWOOD BUFFALO VALLEY TEL FRONTIER-CANTON CITIZENS - KECKSBURG COMMONWEALTH TEL ENT THE CONESTOGA TEL	\$0 \$92,273 \$0 \$27,156 \$0 \$0 \$0	\$0 \$43,080 \$0 \$0 \$0 \$0 \$0	\$0 \$34,032 \$0 \$0 \$0 \$0 \$0	\$0 \$8,508 \$0 \$0 \$0 \$0 \$0	\$0 \$8,508 \$0 \$0 \$0 \$0 \$0	\$0 \$8,508 \$0 \$0 \$0 \$0 \$0	\$0 \$8,508 \$0 \$0 \$0 \$0 \$0
170145 170149 170151 170152 170156 170161 170162 170165	THE BENTLEYVILLE TEL FRONTIER-BREEZEWOOD BUFFALO VALLEY TEL FRONTIER-CANTON CITIZENS - KECKSBURG COMMONWEALTH TEL ENT THE CONESTOGA TEL DENVER & EPHRATA	\$0 \$92,273 \$0 \$27,156 \$0 \$0 \$0	\$0 \$43,080 \$0 \$0 \$0 \$0 \$0 \$0	\$0 \$34,032 \$0 \$0 \$0 \$0 \$0 \$0	\$0 \$8,508 \$0 \$0 \$0 \$0 \$0 \$0	\$0 \$8,508 \$0 \$0 \$0 \$0 \$0 \$0	\$0 \$8,508 \$0 \$0 \$0 \$0 \$0 \$0	\$0 \$8,508 \$0 \$0 \$0 \$0 \$0
170145 170149 170151 170152 170156 170161 170162 170165 170168	THE BENTLEYVILLE TEL FRONTIER-BREEZEWOOD BUFFALO VALLEY TEL FRONTIER-CANTON CITIZENS - KECKSBURG COMMONWEALTH TEL ENT THE CONESTOGA TEL DENVER & EPHRATA FRONTIER-PA	\$0 \$92,273 \$0 \$27,156 \$0 \$0 \$0 \$0	\$0 \$43,080 \$0 \$0 \$0 \$0 \$0 \$0	\$0 \$34,032 \$0 \$0 \$0 \$0 \$0 \$0 \$0	\$0 \$8,508 \$0 \$0 \$0 \$0 \$0 \$0	\$0 \$8,508 \$0 \$0 \$0 \$0 \$0 \$0	\$0 \$8,508 \$0 \$0 \$0 \$0 \$0 \$0	\$0 \$8,508 \$0 \$0 \$0 \$0 \$0
170145 170149 170151 170152 170156 170161 170162 170165 170168 170169	THE BENTLEYVILLE TEL FRONTIER-BREEZEWOOD BUFFALO VALLEY TEL FRONTIER-CANTON CITIZENS - KECKSBURG COMMONWEALTH TEL ENT THE CONESTOGA TEL DENVER & EPHRATA FRONTIER-PA GTE NORTH INC PA	\$0 \$92,273 \$0 \$27,156 \$0 \$0 \$0 \$0 \$0	\$0 \$43,080 \$0 \$0 \$0 \$0 \$0 \$0 \$0	\$0 \$34,032 \$0 \$0 \$0 \$0 \$0 \$0 \$0	\$0 \$8,508 \$0 \$0 \$0 \$0 \$0 \$0 \$0	\$0 \$8,508 \$0 \$0 \$0 \$0 \$0 \$0 \$0	\$0 \$8,508 \$0 \$0 \$0 \$0 \$0 \$0 \$0	\$0 \$8,508 \$0 \$0 \$0 \$0 \$0 \$0
170145 170149 170151 170152 170156 170161 170162 170165 170168 170169 170170	THE BENTLEYVILLE TEL FRONTIER-BREEZEWOOD BUFFALO VALLEY TEL FRONTIER-CANTON CITIZENS - KECKSBURG COMMONWEALTH TEL ENT THE CONESTOGA TEL DENVER & EPHRATA FRONTIER-PA GTE NORTH INC PA CONTEL PA DBA GTE PA	\$0 \$92,273 \$0 \$27,156 \$0 \$0 \$0 \$0 \$0	\$0 \$43,080 \$0 \$0 \$0 \$0 \$0 \$0 \$0	\$0 \$34,032 \$0 \$0 \$0 \$0 \$0 \$0 \$0 \$0	\$0 \$8,508 \$0 \$0 \$0 \$0 \$0 \$0 \$0 \$0	\$0 \$8,508 \$0 \$0 \$0 \$0 \$0 \$0 \$0 \$0	\$0 \$8,508 \$0 \$0 \$0 \$0 \$0 \$0 \$0	\$0 \$8,508 \$0 \$0 \$0 \$0 \$0 \$0 \$0
170145 170149 170151 170152 170156 170161 170162 170165 170168 170169 170170 170171	THE BENTLEYVILLE TEL FRONTIER-BREEZEWOOD BUFFALO VALLEY TEL FRONTIER-CANTON CITIZENS - KECKSBURG COMMONWEALTH TEL ENT THE CONESTOGA TEL DENVER & EPHRATA FRONTIER-PA GTE NORTH INC PA CONTEL PA DBA GTE PA HICKORY TEL CO	\$0 \$92,273 \$0 \$27,156 \$0 \$0 \$0 \$0 \$0 \$0 \$0	\$0 \$43,080 \$0 \$0 \$0 \$0 \$0 \$0 \$0 \$0	\$0 \$34,032 \$0 \$0 \$0 \$0 \$0 \$0 \$0 \$0 \$0	\$0 \$8,508 \$0 \$0 \$0 \$0 \$0 \$0 \$0 \$0 \$0	\$0 \$8,508 \$0 \$0 \$0 \$0 \$0 \$0 \$0 \$0	\$0 \$8,508 \$0 \$0 \$0 \$0 \$0 \$0 \$0 \$0	\$0 \$8,508 \$0 \$0 \$0 \$0 \$0 \$0 \$0 \$0
170145 170149 170151 170152 170156 170161 170162 170165 170168 170169 170170 170171	THE BENTLEYVILLE TEL FRONTIER-BREEZEWOOD BUFFALO VALLEY TEL FRONTIER-CANTON CITIZENS - KECKSBURG COMMONWEALTH TEL ENT THE CONESTOGA TEL DENVER & EPHRATA FRONTIER-PA GTE NORTH INC PA CONTEL PA DBA GTE PA HICKORY TEL CO IRONTON TEL CO	\$0 \$92,273 \$0 \$27,156 \$0 \$0 \$0 \$0 \$0 \$0 \$0 \$0	\$0 \$43,080 \$0 \$0 \$0 \$0 \$0 \$0 \$0 \$0 \$0	\$0 \$34,032 \$0 \$0 \$0 \$0 \$0 \$0 \$0 \$0 \$0 \$0	\$0 \$8,508 \$0 \$0 \$0 \$0 \$0 \$0 \$0 \$0 \$0	\$0 \$8,508 \$0 \$0 \$0 \$0 \$0 \$0 \$0 \$0 \$0	\$0 \$8,508 \$0 \$0 \$0 \$0 \$0 \$0 \$0 \$0 \$0	\$0 \$8,508 \$0 \$0 \$0 \$0 \$0 \$0 \$0 \$0
170145 170149 170159 170156 170161 170162 170165 170168 170169 170170 170171 170175	THE BENTLEYVILLE TEL FRONTIER-BREEZEWOOD BUFFALO VALLEY TEL FRONTIER-CANTON CITIZENS - KECKSBURG COMMONWEALTH TEL ENT THE CONESTOGA TEL DENVER & EPHRATA FRONTIER-PA GTE NORTH INC PA CONTEL PA DBA GTE PA HICKORY TEL CO IRONTON TEL CO ALLTEL PENNSYLVANIA	\$0 \$92,273 \$0 \$27,156 \$0 \$0 \$0 \$0 \$0 \$0 \$0 \$0 \$0 \$0 \$0 \$286,199	\$0 \$43,080 \$0 \$0 \$0 \$0 \$0 \$0 \$0 \$0 \$0 \$0	\$0 \$34,032 \$0 \$0 \$0 \$0 \$0 \$0 \$0 \$0 \$0 \$0	\$0 \$8,508 \$0 \$0 \$0 \$0 \$0 \$0 \$0 \$0 \$0 \$0 \$0 \$0 \$0	\$0 \$8,508 \$0 \$0 \$0 \$0 \$0 \$0 \$0 \$0 \$0 \$0	\$0 \$8,508 \$0 \$0 \$0 \$0 \$0 \$0 \$0 \$0 \$0	\$0 \$8,508 \$0 \$0 \$0 \$0 \$0 \$0 \$0 \$0 \$0
170145 170149 170151 170152 170156 170161 170162 170165 170168 170170 170171 170175 170176	THE BENTLEYVILLE TEL FRONTIER-BREEZEWOOD BUFFALO VALLEY TEL FRONTIER-CANTON CITIZENS - KECKSBURG COMMONWEALTH TEL ENT THE CONESTOGA TEL DENVER & EPHRATA FRONTIER-PA GTE NORTH INC PA CONTEL PA DBA GTE PA HICKORY TEL CO IRONTON TEL CO ALLTEL PENNSYLVANIA LACKAWAXEN TEL CO	\$0 \$92,273 \$0 \$27,156 \$0 \$0 \$0 \$0 \$0 \$0 \$0 \$0 \$0 \$0 \$286,199 \$47,120	\$0 \$43,080 \$0 \$0 \$0 \$0 \$0 \$0 \$0 \$0 \$0 \$0	\$0 \$34,032 \$0 \$0 \$0 \$0 \$0 \$0 \$0 \$0 \$0 \$0 \$0 \$0 \$0	\$0 \$8,508 \$0 \$0 \$0 \$0 \$0 \$0 \$0 \$0 \$0 \$0 \$0 \$0 \$0	\$0 \$8,508 \$0 \$0 \$0 \$0 \$0 \$0 \$0 \$0 \$0 \$0 \$0	\$0 \$8,508 \$0 \$0 \$0 \$0 \$0 \$0 \$0 \$0 \$0 \$0 \$0	\$0 \$8,508 \$0 \$0 \$0 \$0 \$0 \$0 \$0 \$0 \$0 \$0 \$0 \$0 \$0
170145 170149 170151 170152 170156 170161 170162 170168 170169 170170 170171 170175 170176 170177	THE BENTLEYVILLE TEL FRONTIER-BREEZEWOOD BUFFALO VALLEY TEL FRONTIER-CANTON CITIZENS - KECKSBURG COMMONWEALTH TEL ENT THE CONESTOGA TEL DENVER & EPHRATA FRONTIER-PA GTE NORTH INC PA CONTEL PA DBA GTE PA HICKORY TEL CO IRONTON TEL CO ALLTEL PENNSYLVANIA LACKAWAXEN TEL CO FRONTIER-LAKEWOOD	\$0 \$92,273 \$0 \$27,156 \$0 \$0 \$0 \$0 \$0 \$0 \$0 \$0 \$286,199 \$47,120	\$0 \$43,080 \$0 \$0 \$0 \$0 \$0 \$0 \$0 \$0 \$0 \$0	\$0 \$34,032 \$0 \$0 \$0 \$0 \$0 \$0 \$0 \$0 \$0 \$0 \$0 \$0 \$0	\$0 \$8,508 \$0 \$0 \$0 \$0 \$0 \$0 \$0 \$0 \$0 \$0 \$0 \$0 \$0	\$0 \$8,508 \$0 \$0 \$0 \$0 \$0 \$0 \$0 \$0 \$0 \$0 \$0 \$0 \$0	\$0 \$8,508 \$0 \$0 \$0 \$0 \$0 \$0 \$0 \$0 \$0 \$0 \$0 \$0	\$0 \$8,508 \$0 \$0 \$0 \$0 \$0 \$0 \$0 \$0 \$0 \$0 \$0 \$0 \$0
170145 170149 170151 170152 170156 170161 170162 170165 170168 170169 170170 170171 170175 170176 170177	THE BENTLEYVILLE TEL FRONTIER-BREEZEWOOD BUFFALO VALLEY TEL FRONTIER-CANTON CITIZENS - KECKSBURG COMMONWEALTH TEL ENT THE CONESTOGA TEL DENVER & EPHRATA FRONTIER-PA GTE NORTH INC PA CONTEL PA DBA GTE PA HICKORY TEL CO IRONTON TEL CO ALLTEL PENNSYLVANIA LACKAWAXEN TEL CO FRONTIER-LAKEWOOD LAUREL HIGHLAND TEL	\$0 \$92,273 \$0 \$27,156 \$0 \$0 \$0 \$0 \$0 \$0 \$0 \$0 \$0 \$286,199 \$47,120 \$0	\$0 \$43,080 \$0 \$0 \$0 \$0 \$0 \$0 \$0 \$0 \$0 \$0 \$0	\$0 \$34,032 \$0 \$0 \$0 \$0 \$0 \$0 \$0 \$0 \$0 \$0 \$0 \$0 \$0	\$0 \$8,508 \$0 \$0 \$0 \$0 \$0 \$0 \$0 \$0 \$0 \$0 \$0 \$0 \$0	\$0 \$8,508 \$0 \$0 \$0 \$0 \$0 \$0 \$0 \$0 \$0 \$0 \$0 \$0 \$0	\$0 \$8,508 \$0 \$0 \$0 \$0 \$0 \$0 \$0 \$0 \$0 \$0 \$0 \$0 \$0	\$0 \$8,508 \$0 \$0 \$0 \$0 \$0 \$0 \$0 \$0 \$0 \$0 \$0 \$0 \$0
170145 170149 170159 170156 170161 170162 170165 170168 170169 170170 170177 170177 170177 170177 170178	THE BENTLEYVILLE TEL FRONTIER-BREEZEWOOD BUFFALO VALLEY TEL FRONTIER-CANTON CITIZENS - KECKSBURG COMMONWEALTH TEL ENT THE CONESTOGA TEL DENVER & EPHRATA FRONTIER-PA GTE NORTH INC PA CONTEL PA DBA GTE PA HICKORY TEL CO IRONTON TEL CO ALLTEL PENNSYLVANIA LACKAWAXEN TEL CO FRONTIER-LAKEWOOD LAUREL HIGHLAND TEL MAHANOY & MAHANTONGO	\$0 \$92,273 \$0 \$27,156 \$0 \$0 \$0 \$0 \$0 \$0 \$0 \$0 \$0 \$0 \$0 \$0 \$0	\$0 \$43,080 \$0 \$0 \$0 \$0 \$0 \$0 \$0 \$0 \$0 \$0 \$0 \$0 \$0	\$0 \$34,032 \$0 \$0 \$0 \$0 \$0 \$0 \$0 \$0 \$0 \$0 \$0 \$0 \$0	\$0 \$8,508 \$0 \$0 \$0 \$0 \$0 \$0 \$0 \$0 \$0 \$0 \$0 \$0 \$0	\$0 \$8,508 \$0 \$0 \$0 \$0 \$0 \$0 \$0 \$0 \$0 \$0 \$0 \$0 \$0	\$0 \$8,508 \$0 \$0 \$0 \$0 \$0 \$0 \$0 \$0 \$0 \$0 \$0 \$0 \$0	\$0 \$8,508 \$0 \$0 \$0 \$0 \$0 \$0 \$0 \$0 \$0 \$0 \$0 \$0 \$0
170145 170149 170159 170156 170161 170162 170165 170168 170169 170170 170171 170175 170177 170178 170179 170178 170179	THE BENTLEYVILLE TEL FRONTIER-BREEZEWOOD BUFFALO VALLEY TEL FRONTIER-CANTON CITIZENS - KECKSBURG COMMONWEALTH TEL ENT THE CONESTOGA TEL DENVER & EPHRATA FRONTIER-PA GTE NORTH INC PA CONTEL PA DBA GTE PA HICKORY TEL CO IRONTON TEL CO ALLTEL PENNSYLVANIA LACKAWAXEN TEL CO FRONTIER-LAKEWOOD LAUREL HIGHLAND TEL MAHANOY & MAHANTONGO MARIANNA - SCENERY	\$0 \$92,273 \$0 \$27,156 \$0 \$0 \$0 \$0 \$0 \$0 \$0 \$0 \$0 \$0 \$0 \$0 \$0	\$0 \$43,080 \$0 \$0 \$0 \$0 \$0 \$0 \$0 \$0 \$0 \$0 \$0 \$0 \$0	\$0 \$34,032 \$0 \$0 \$0 \$0 \$0 \$0 \$0 \$0 \$0 \$0 \$0 \$0 \$0	\$0 \$8,508 \$0 \$0 \$0 \$0 \$0 \$0 \$0 \$0 \$0 \$0 \$0 \$0 \$0	\$0 \$8,508 \$0 \$0 \$0 \$0 \$0 \$0 \$0 \$0 \$0 \$0 \$0 \$0 \$0	\$0 \$8,508 \$0 \$0 \$0 \$0 \$0 \$0 \$0 \$0 \$0 \$14,046 \$0 \$0 \$14,046	\$0 \$8,508 \$0 \$0 \$0 \$0 \$0 \$0 \$0 \$0 \$0 \$0 \$0 \$0 \$0
170145 170149 170151 170152 170156 170161 170162 170165 170169 170170 170171 170175 170176 170177 170178 170178 170178 170183 170185	THE BENTLEYVILLE TEL FRONTIER-BREEZEWOOD BUFFALO VALLEY TEL FRONTIER-CANTON CITIZENS - KECKSBURG COMMONWEALTH TEL ENT THE CONESTOGA TEL DENVER & EPHRATA FRONTIER-PA GTE NORTH INC PA CONTEL PA DBA GTE PA HICKORY TEL CO IRONTON TEL CO ALLTEL PENNSYLVANIA LACKAWAXEN TEL CO FRONTIER-LAKEWOOD LAUREL HIGHLAND TEL MAHANOY & MAHANTONGO MARIANNA - SCENERY ARMSTRONG TEL CO-PA	\$0 \$92,273 \$0 \$27,156 \$0 \$0 \$0 \$0 \$0 \$0 \$0 \$0 \$0 \$0 \$0 \$0 \$0	\$0 \$43,080 \$0 \$0 \$0 \$0 \$0 \$0 \$0 \$0 \$0 \$0 \$0 \$0 \$0	\$0 \$34,032 \$0 \$0 \$0 \$0 \$0 \$0 \$0 \$0 \$0 \$0 \$0 \$0 \$0	\$0 \$8,508 \$0 \$0 \$0 \$0 \$0 \$0 \$0 \$0 \$0 \$0 \$0 \$0 \$0	\$0 \$8,508 \$0 \$0 \$0 \$0 \$0 \$0 \$0 \$0 \$0 \$14,046 \$0 \$37,491 \$0 \$45,705	\$0 \$8,508 \$0 \$0 \$0 \$0 \$0 \$0 \$0 \$0 \$0 \$14,046 \$0 \$37,491 \$0 \$45,705	\$0 \$8,508 \$0 \$0 \$0 \$0 \$0 \$0 \$0 \$0 \$0 \$0 \$0 \$0 \$0
170145 170149 170151 170152 170156 170161 170162 170168 170169 170170 170171 170175 170177 170178 170179 170183 170185 170189	THE BENTLEYVILLE TEL FRONTIER-BREEZEWOOD BUFFALO VALLEY TEL FRONTIER-CANTON CITIZENS - KECKSBURG COMMONWEALTH TEL ENT THE CONESTOGA TEL DENVER & EPHRATA FRONTIER-PA GTE NORTH INC PA CONTEL PA DBA GTE PA HICKORY TEL CO IRONTON TEL CO ALLTEL PENNSYLVANIA LACKAWAXEN TEL CO FRONTIER-LAKEWOOD LAUREL HIGHLAND TEL MAHANOY & MAHANTONGO MARIANNA - SCENERY ARMSTRONG TEL CO-PA NORTH EASTERN PA TEL	\$0 \$92,273 \$0 \$27,156 \$0 \$0 \$0 \$0 \$0 \$0 \$0 \$0 \$0 \$0 \$0 \$0 \$1286,199 \$47,120 \$0 \$121,324 \$0 \$121,324 \$0 \$0 \$143,001 \$0	\$0 \$43,080 \$0 \$0 \$0 \$0 \$0 \$0 \$0 \$0 \$0 \$0 \$0 \$0 \$0	\$0 \$34,032 \$0 \$0 \$0 \$0 \$0 \$0 \$0 \$0 \$0 \$0 \$0 \$0 \$0	\$0 \$8,508 \$0 \$0 \$0 \$0 \$0 \$0 \$0 \$0 \$0 \$0 \$0 \$0 \$0	\$0 \$8,508 \$0 \$0 \$0 \$0 \$0 \$0 \$0 \$0 \$0 \$0 \$0 \$0 \$0	\$0 \$8,508 \$0 \$0 \$0 \$0 \$0 \$0 \$0 \$0 \$0 \$0 \$0 \$0 \$0	\$0 \$8,508 \$0 \$0 \$0 \$0 \$0 \$0 \$0 \$0 \$0 \$0 \$0 \$0 \$0
170145 170149 170151 170152 170156 170161 170162 170165 170168 170169 170170 170171 170175 170176 170177 170178 170183 170185 170189 170191 170192	THE BENTLEYVILLE TEL FRONTIER-BREEZEWOOD BUFFALO VALLEY TEL FRONTIER-CANTON CITIZENS - KECKSBURG COMMONWEALTH TEL ENT THE CONESTOGA TEL DENVER & EPHRATA FRONTIER-PA GTE NORTH INC PA CONTEL PA DBA GTE PA HICKORY TEL CO IRONTON TEL CO ALLTEL PENNSYLVANIA LACKAWAXEN TEL CO FRONTIER-LAKEWOOD LAUREL HIGHLAND TEL MAHANOY & MAHANTONGO MARIANNA - SCENERY ARMSTRONG TEL CO-PA NORTH EASTERN PA TEL NORTH PENN TEL CO	\$0 \$92,273 \$0 \$27,156 \$0 \$0 \$0 \$0 \$0 \$0 \$0 \$0 \$0 \$0 \$0 \$0 \$286,199 \$47,120 \$0 \$121,324 \$0 \$143,001 \$0 \$143,001	\$0 \$43,080 \$0 \$0 \$0 \$0 \$0 \$0 \$0 \$0 \$0 \$0 \$0 \$0 \$0	\$0 \$34,032 \$0 \$0 \$0 \$0 \$0 \$0 \$0 \$0 \$0 \$0 \$0 \$0 \$0	\$0 \$8,508 \$0 \$0 \$0 \$0 \$0 \$0 \$0 \$0 \$0 \$0 \$0 \$0 \$0	\$0 \$8,508 \$0 \$0 \$0 \$0 \$0 \$0 \$0 \$0 \$0 \$0 \$0 \$0 \$0	\$0 \$8,508 \$0 \$0 \$0 \$0 \$0 \$0 \$0 \$0 \$0 \$0 \$14,046 \$0 \$0 \$37,491 \$0 \$45,705 \$0	\$0 \$8,508 \$0 \$0 \$0 \$0 \$0 \$0 \$0 \$0 \$0 \$0 \$0 \$0 \$0
170145 170149 170159 170156 170161 170162 170166 170168 170170 170170 170177 170177 170177 170178 170179 170183 170189 170191 170191	THE BENTLEYVILLE TEL FRONTIER-BREEZEWOOD BUFFALO VALLEY TEL FRONTIER-CANTON CITIZENS - KECKSBURG COMMONWEALTH TEL ENT THE CONESTOGA TEL DENVER & EPHRATA FRONTIER-PA GTE NORTH INC PA CONTEL PA DBA GTE PA HICKORY TEL CO IRONTON TEL CO ALLTEL PENNSYLVANIA LACKAWAXEN TEL CO FRONTIER-LAKEWOOD LAUREL HIGHLAND TEL MAHANOY & MAHANTONGO MARIANNA - SCENERY ARMSTRONG TEL CO-PA NORTH PENN TEL CO NORTH PENN TEL CO NORTH PENN TEL CO	\$0 \$92,273 \$0 \$27,156 \$0 \$0 \$0 \$0 \$0 \$0 \$0 \$0 \$0 \$0 \$0 \$0 \$0	\$0 \$43,080 \$0 \$0 \$0 \$0 \$0 \$0 \$0 \$0 \$0 \$0 \$0 \$0 \$0	\$0 \$34,032 \$0 \$0 \$0 \$0 \$0 \$0 \$0 \$0 \$0 \$0 \$0 \$0 \$149,964 \$0 \$182,820 \$0 \$182,820 \$0 \$0	\$0 \$8,508 \$0 \$0 \$0 \$0 \$0 \$0 \$0 \$0 \$0 \$0 \$0 \$0 \$0	\$0 \$8,508 \$0 \$0 \$0 \$0 \$0 \$0 \$0 \$0 \$0 \$0 \$0 \$0 \$0	\$0 \$8,508 \$0 \$0 \$0 \$0 \$0 \$0 \$0 \$0 \$0 \$14,046 \$0 \$0 \$37,491 \$0 \$45,705 \$37,491 \$0 \$45,705 \$0 \$135,420	\$0 \$8,508 \$0 \$0 \$0 \$0 \$0 \$0 \$0 \$0 \$0 \$0 \$0 \$0 \$14,046 \$0 \$37,491 \$0 \$45,705 \$37,491 \$0 \$45,705 \$0 \$135,420
170145 170149 170151 170152 170166 170161 170162 170165 170168 170170 170171 170175 170176 170177 170178 170179 170183 170189 170191 170192 170193 170193	THE BENTLEYVILLE TEL FRONTIER-BREEZEWOOD BUFFALO VALLEY TEL FRONTIER-CANTON CITIZENS - KECKSBURG COMMONWEALTH TEL ENT THE CONESTOGA TEL DENVER & EPHRATA FRONTIER-PA GTE NORTH INC PA CONTEL PA DBA GTE PA HICKORY TEL CO IRONTON TEL CO ALLTEL PENNSYLVANIA LACKAWAXEN TEL CO FRONTIER-LAKEWOOD LAUREL HIGHLAND TEL MAHANOY & MAHANTONGO MARIANNA - SCENERY ARMSTRONG TEL CO-PA NORTH PENT TEL CO NORTH PITTSBURGH TEL FRONTIER-OSWAYO RIVR	\$0 \$92,273 \$0 \$27,156 \$0 \$0 \$0 \$0 \$0 \$0 \$0 \$0 \$0 \$0 \$0 \$0 \$0	\$0 \$43,080 \$0 \$0 \$0 \$0 \$0 \$0 \$0 \$0 \$0 \$0 \$0 \$0 \$0	\$0 \$34,032 \$0 \$0 \$0 \$0 \$0 \$0 \$0 \$0 \$0 \$0 \$0 \$0 \$0	\$0 \$8,508 \$0 \$0 \$0 \$0 \$0 \$0 \$0 \$0 \$0 \$0 \$0 \$0 \$0	\$0 \$8,508 \$0 \$0 \$0 \$0 \$0 \$0 \$0 \$0 \$0 \$0 \$0 \$0 \$0	\$0 \$8,508 \$0 \$0 \$0 \$0 \$0 \$0 \$0 \$0 \$0 \$14,046 \$0 \$0 \$37,491 \$0 \$45,705 \$0 \$135,420	\$0 \$8,508 \$0 \$0 \$0 \$0 \$0 \$0 \$0 \$0 \$0 \$0 \$0 \$0 \$0
170145 170149 170151 170152 170156 170161 170162 170165 170169 170170 170171 170175 170176 170177 170178 170179 170183 170185 170191 170192 170193 170194 170195	THE BENTLEYVILLE TEL FRONTIER-BREEZEWOOD BUFFALO VALLEY TEL FRONTIER-CANTON CITIZENS - KECKSBURG COMMONWEALTH TEL ENT THE CONESTOGA TEL DENVER & EPHRATA FRONTIER-PA GTE NORTH INC PA CONTEL PA DBA GTE PA HICKORY TEL CO IRONTON TEL CO ALLTEL PENNSYLVANIA LACKAWAXEN TEL CO FRONTIER-LAKEWOOD LAUREL HIGHLAND TEL MAHANOY & MAHANTONGO MARIANNA - SCENERY ARMSTRONG TEL CO-PA NORTH PATSENTEN NORTH PENN TEL CO NORTH PITTSBURGH TEL FRONTIER-OSWAYO RIVR ARMSTRONG TEL NORTH	\$0 \$92,273 \$0 \$27,156 \$0 \$0 \$0 \$0 \$0 \$0 \$0 \$0 \$0 \$0 \$0 \$0 \$121,324 \$0 \$121,324 \$0 \$143,001 \$0 \$493,558 \$0 \$0 \$0 \$0 \$0 \$0 \$0 \$0 \$0 \$0 \$0 \$0 \$0	\$0 \$43,080 \$0 \$0 \$0 \$0 \$0 \$0 \$0 \$0 \$0 \$0 \$0 \$0 \$0	\$0 \$34,032 \$0 \$0 \$0 \$0 \$0 \$0 \$0 \$0 \$0 \$0 \$0 \$0 \$0	\$0 \$8,508 \$0 \$0 \$0 \$0 \$0 \$0 \$0 \$0 \$0 \$0 \$0 \$0 \$0	\$0 \$8,508 \$0 \$0 \$0 \$0 \$0 \$0 \$0 \$0 \$0 \$0 \$0 \$0 \$0	\$0 \$8,508 \$0 \$0 \$0 \$0 \$0 \$0 \$0 \$0 \$0 \$14,046 \$0 \$37,491 \$0 \$45,705 \$0 \$135,420 \$0 \$0	\$0 \$8,508 \$0 \$0 \$0 \$0 \$0 \$0 \$0 \$0 \$0 \$0 \$0 \$14,046 \$0 \$0 \$17,491 \$0 \$135,420 \$0 \$135,420 \$0 \$0 \$135,420
170145 170149 170151 170152 170156 170161 170162 170168 170169 170170 170171 170175 170177 170178 170179 170183 170189 170192 170193 170194 170195 170196	THE BENTLEYVILLE TEL FRONTIER-BREEZEWOOD BUFFALO VALLEY TEL FRONTIER-CANTON CITIZENS - KECKSBURG COMMONWEALTH TEL ENT THE CONESTOGA TEL DENVER & EPHRATA FRONTIER-PA GTE NORTH INC PA CONTEL PA DBA GTE PA HICKORY TEL CO IRONTON TEL CO ALLTEL PENNSYLVANIA LACKAWAXEN TEL CO FRONTIER-LAKEWOOD LAUREL HIGHLAND TEL MAHANOY & MAHANTONGO MARIANNA - SCENERY ARMSTRONG TEL CO-PA NORTH PENN TEL CO NORTH PITSBURGH TEL FRONTIER-OSWAYO RIVR ARMSTRONG TEL NORTH PALMERTON TEL CO	\$0 \$92,273 \$0 \$27,156 \$0 \$0 \$0 \$0 \$0 \$0 \$0 \$0 \$0 \$0 \$286,199 \$47,120 \$0 \$121,324 \$0 \$121,324 \$0 \$143,001 \$0 \$493,558 \$0 \$0 \$0 \$0 \$0 \$0 \$0 \$0 \$0 \$0 \$0 \$0 \$0	\$0 \$43,080 \$0 \$0 \$0 \$0 \$0 \$0 \$0 \$0 \$0 \$0 \$0 \$0 \$0	\$0 \$34,032 \$0 \$0 \$0 \$0 \$0 \$0 \$0 \$0 \$0 \$0 \$0 \$0 \$0	\$0 \$8,508 \$0 \$0 \$0 \$0 \$0 \$0 \$0 \$0 \$0 \$0 \$0 \$0 \$0	\$0 \$8,508 \$0 \$0 \$0 \$0 \$0 \$0 \$0 \$0 \$0 \$0 \$0 \$0 \$0	\$0 \$8,508 \$0 \$0 \$0 \$0 \$0 \$0 \$0 \$0 \$0 \$0 \$0 \$0 \$0	\$0 \$8,508 \$0 \$0 \$0 \$0 \$0 \$0 \$0 \$0 \$0 \$14,046 \$0 \$37,491 \$0 \$45,705 \$0 \$135,420 \$0 \$0 \$3,579 \$0
170145 170149 170159 170151 170156 170161 170162 170168 170169 170170 170177 170177 170178 170179 170183 170189 170191 170192 170193 170194 170195 170196 170197	THE BENTLEYVILLE TEL FRONTIER-BREEZEWOOD BUFFALO VALLEY TEL FRONTIER-CANTON CITIZENS - KECKSBURG COMMONWEALTH TEL ENT THE CONESTOGA TEL DENVER & EPHRATA FRONTIER-PA GTE NORTH INC PA CONTEL PA DBA GTE PA HICKORY TEL CO IRONTON TEL CO ALLTEL PENNSYLVANIA LACKAWAXEN TEL CO FRONTIER-LAKEWOOD LAUREL HIGHLAND TEL MAHANOY & MAHANTONGO MARIANNA - SCENERY ARMSTRONG TEL CO-PA NORTH EASTERN PA TEL NORTH PENN TEL CO NORTH PITTSBURGH TEL FRONTIER-OSWAYO RIVR ARMSTRONG TEL NORTH PALMERTON TEL CO PENNSYLVANIA TEL CO	\$0 \$92,273 \$0 \$27,156 \$0 \$0 \$0 \$0 \$0 \$0 \$0 \$0 \$0 \$286,199 \$47,120 \$0 \$121,324 \$0 \$143,001 \$0 \$493,558 \$0 \$493,558 \$0 \$0 \$0 \$0 \$0 \$0 \$0 \$0 \$0 \$0 \$0 \$0 \$0	\$0 \$43,080 \$0 \$0 \$0 \$0 \$0 \$0 \$0 \$0 \$0 \$0 \$0 \$0 \$0	\$0 \$34,032 \$0 \$0 \$0 \$0 \$0 \$0 \$0 \$0 \$0 \$0 \$0 \$0 \$0	\$0 \$8,508 \$0 \$0 \$0 \$0 \$0 \$0 \$0 \$0 \$0 \$0 \$0 \$0 \$14,046 \$0 \$0 \$135,491 \$0 \$135,490 \$0 \$135,490 \$0 \$0 \$0 \$0 \$0 \$0 \$0 \$0 \$0 \$0 \$0 \$0 \$0	\$0 \$8,508 \$0 \$0 \$0 \$0 \$0 \$0 \$0 \$0 \$0 \$0 \$14,046 \$0 \$0 \$135,491 \$0 \$135,491 \$0 \$135,490 \$0 \$0 \$0 \$0 \$0 \$0 \$0 \$0 \$0 \$0 \$0 \$0 \$0	\$0 \$8,508 \$0 \$0 \$0 \$0 \$0 \$0 \$0 \$0 \$0 \$14,046 \$0 \$37,491 \$0 \$45,705 \$0 \$135,420 \$0 \$0 \$0 \$0 \$0 \$0 \$0 \$0 \$0 \$0 \$0 \$0 \$0	\$0 \$8,508 \$0 \$0 \$0 \$0 \$0 \$0 \$0 \$0 \$0 \$0 \$14,046 \$0 \$0 \$137,491 \$0 \$135,420 \$135,420 \$0 \$0 \$0 \$0 \$0 \$0 \$0 \$0 \$0 \$0 \$0 \$0 \$0
170145 170149 170159 170156 170161 170162 170165 170165 170169 170170 170171 170175 170177 170178 170179 170183 170189 170191 170192 170193 170194 170195 170196 170197 170196	THE BENTLEYVILLE TEL FRONTIER-BREEZEWOOD BUFFALO VALLEY TEL FRONTIER-CANTON CITIZENS - KECKSBURG COMMONWEALTH TEL ENT THE CONESTOGA TEL DENVER & EPHRATA FRONTIER-PA GTE NORTH INC PA CONTEL PA DBA GTE PA HICKORY TEL CO IRONTON TEL CO ALLTEL PENNSYLVANIA LACKAWAXEN TEL CO FRONTIER-LAKEWOOD LAUREL HIGHLAND TEL MAHANOY & MAHANTONGO MARIANNA - SCENERY ARMSTRONG TEL CO-PA NORTH EASTERN PA TEL NORTH PENN TEL CO NORTH PENN TEL CO NORTH PITTSBURGH TEL FRONTIER-OSWAYO RIVR ARMSTRONG TEL NORTH PALMERTON TEL CO PENNSYLVANIA TEL CO PENNSYLVANIA TEL CO PENNSYLVANIA TEL CO	\$0 \$92,273 \$0 \$27,156 \$0 \$0 \$0 \$0 \$0 \$0 \$0 \$0 \$286,199 \$47,120 \$0 \$121,324 \$0 \$143,001 \$0 \$48,689 \$9,922 \$0 \$3 \$3 \$5	\$0 \$43,080 \$0 \$0 \$0 \$0 \$0 \$0 \$0 \$0 \$0 \$0 \$0 \$0 \$0	\$0 \$34,032 \$0 \$0 \$0 \$0 \$0 \$0 \$0 \$0 \$0 \$0 \$56,184 \$0 \$0 \$149,964 \$0 \$182,820 \$0 \$0 \$149,964 \$0 \$0 \$149,964 \$0 \$0 \$0 \$0 \$0 \$0 \$0 \$0 \$0 \$0 \$0 \$0 \$0	\$0 \$8,508 \$0 \$0 \$0 \$0 \$0 \$0 \$0 \$0 \$0 \$0 \$14,046 \$0 \$37,491 \$0 \$45,705 \$0 \$135,420 \$0 \$0 \$0 \$0 \$0 \$0 \$0 \$0 \$0 \$0 \$0 \$0 \$0	\$0 \$8,508 \$0 \$0 \$0 \$0 \$0 \$0 \$0 \$0 \$0 \$14,046 \$0 \$37,491 \$0 \$45,705 \$0 \$135,420 \$0 \$0 \$0 \$0 \$0 \$0 \$0 \$0 \$0 \$0 \$0 \$0 \$0	\$0 \$8,508 \$0 \$0 \$0 \$0 \$0 \$0 \$0 \$0 \$14,046 \$0 \$0 \$37,491 \$0 \$45,705 \$0 \$135,420 \$0 \$0 \$0 \$0 \$0 \$0 \$0 \$0 \$0 \$0 \$0 \$0 \$0	\$0 \$8,508 \$0 \$0 \$0 \$0 \$0 \$0 \$0 \$0 \$0 \$0 \$14,046 \$0 \$37,491 \$0 \$45,705 \$0 \$135,420 \$0 \$0 \$0 \$0 \$0 \$0 \$0 \$0 \$0 \$0 \$0 \$0 \$0
170145 170149 170151 170152 170156 170161 170162 170165 170168 170170 170171 170175 170176 170177 170178 170178 170179 170183 170189 170191 170192 170193 170194 170195 170196 170197 170197	THE BENTLEYVILLE TEL FRONTIER-BREEZEWOOD BUFFALO VALLEY TEL FRONTIER-CANTON CITIZENS - KECKSBURG COMMONWEALTH TEL ENT THE CONESTOGA TEL DENVER & EPHRATA FRONTIER-PA GTE NORTH INC PA CONTEL PA DBA GTE PA HICKORY TEL CO IRONTON TEL CO ALLTEL PENNSYLVANIA LACKAWAXEN TEL CO FRONTIER-LAKEWOOD LAUREL HIGHLAND TEL MAHANOY & MAHANTONGO MARIANNA - SCENERY ARMSTRONG TEL CO-PA NORTH EASTERN PA TEL NORTH PENN TEL CO NORTH PITTSBURGH TEL FRONTIER-OSWAYO RIVR ARMSTRONG TEL NORTH PALMERTON TEL CO PENNSYLVANIA TEL CO PENNSYLVANIA TEL CO PYMATUNING IND TEL GTE NORTH, INC PA	\$0 \$92,273 \$0 \$27,156 \$0 \$0 \$0 \$0 \$0 \$0 \$0 \$0 \$0 \$0 \$0 \$0 \$0	\$0 \$43,080 \$0 \$0 \$0 \$0 \$0 \$0 \$0 \$0 \$0 \$0 \$0 \$183,666 \$0 \$143,460 \$389,676 \$0 \$40,284 \$12,696 \$0 \$0	\$0 \$34,032 \$0 \$0 \$0 \$0 \$0 \$0 \$0 \$0 \$0 \$0 \$0 \$0 \$0	\$0 \$8,508 \$0 \$0 \$0 \$0 \$0 \$0 \$0 \$0 \$0 \$0 \$0 \$14,046 \$0 \$37,491 \$0 \$45,705 \$0 \$135,420 \$0 \$0 \$0 \$0 \$0 \$0 \$0 \$0 \$0 \$0 \$0 \$0 \$0	\$0 \$8,508 \$0 \$0 \$0 \$0 \$0 \$0 \$0 \$0 \$0 \$14,046 \$0 \$37,491 \$0 \$45,705 \$0 \$135,420 \$0 \$0 \$0 \$0 \$0 \$0 \$0 \$0 \$0 \$0 \$0 \$0 \$0	\$0 \$8,508 \$0 \$0 \$0 \$0 \$0 \$0 \$0 \$0 \$0 \$14,046 \$0 \$37,491 \$0 \$45,705 \$0 \$135,420 \$0 \$0 \$0 \$0 \$0 \$0 \$0 \$0 \$0 \$0 \$0 \$0 \$0	\$0 \$8,508 \$0 \$0 \$0 \$0 \$0 \$0 \$0 \$0 \$0 \$0 \$14,046 \$0 \$0 \$37,491 \$0 \$45,705 \$0 \$135,420 \$0 \$0 \$0 \$0 \$0 \$0 \$0 \$0 \$0 \$0 \$0 \$0 \$0
170145 170149 170151 170152 170156 170161 170162 170165 170169 170170 170171 170175 170176 170177 170178 170179 170183 170192 170193 170194 170195 170196 170197 170200 170201 170201	THE BENTLEYVILLE TEL FRONTIER-BREEZEWOOD BUFFALO VALLEY TEL FRONTIER-CANTON CITIZENS - KECKSBURG COMMONWEALTH TEL ENT THE CONESTOGA TEL DENVER & EPHRATA FRONTIER-PA GTE NORTH INC PA CONTEL PA DBA GTE PA HICKORY TEL CO IRONTON TEL CO ALLTEL PENNSYLVANIA LACKAWAXEN TEL CO FRONTIER-LAKEWOOD LAUREL HIGHLAND TEL MAHANOY & MAHANTONGO MARIANNA - SCENERY ARMSTRONG TEL CO-PA NORTH PENN TEL CO NORTH PITTSBURGH TEL FRONTIER-OSWAYO RIVR ARMSTRONG TEL NORTH PALMERTON TEL CO PENNSYLVANIA TEL CO PENNSYLVANIA TEL CO PYMATUNING IND TEL GTE NORTH, INC PA SOUTH CANAAN TEL CO	\$0 \$92,273 \$0 \$27,156 \$0 \$0 \$0 \$0 \$0 \$0 \$0 \$0 \$0 \$0 \$0 \$0 \$0	\$0 \$43,080 \$0 \$0 \$0 \$0 \$0 \$0 \$0 \$0 \$0 \$0 \$0 \$0 \$183,666 \$143,460 \$0 \$1443,460 \$0 \$142,696 \$0 \$0 \$0 \$0 \$0 \$0 \$0 \$0 \$0 \$0 \$0 \$0 \$0	\$0 \$34,032 \$0 \$0 \$0 \$0 \$0 \$0 \$0 \$0 \$0 \$0 \$0 \$0 \$0	\$0 \$8,508 \$0 \$0 \$0 \$0 \$0 \$0 \$0 \$0 \$0 \$0 \$0 \$0 \$0	\$0 \$8,508 \$0 \$0 \$0 \$0 \$0 \$0 \$0 \$0 \$0 \$0 \$14,046 \$0 \$37,491 \$0 \$45,705 \$0 \$135,420 \$0 \$0 \$0 \$0 \$0 \$0 \$0 \$0 \$0 \$0 \$0 \$0 \$0	\$0 \$8,508 \$0 \$0 \$0 \$0 \$0 \$0 \$0 \$0 \$0 \$14,046 \$0 \$37,491 \$0 \$45,705 \$0 \$135,420 \$0 \$0 \$0 \$0 \$0 \$0 \$0 \$0 \$0 \$0 \$0 \$0 \$0	\$0 \$8,508 \$0 \$0 \$0 \$0 \$0 \$0 \$0 \$0 \$0 \$14,046 \$0 \$0 \$37,491 \$0 \$135,420 \$0 \$135,420 \$0 \$0 \$0 \$0 \$0 \$0 \$0 \$0 \$0 \$0 \$0 \$0 \$0
170145 170149 170152 170156 170161 170162 170168 170169 170170 170177 170177 170177 170178 170179 170183 170185 170189 170191 170192 170193 170194 170195 170196 170197 170200 170201 170204 170204	THE BENTLEYVILLE TEL FRONTIER-BREEZEWOOD BUFFALO VALLEY TEL FRONTIER-CANTON CITIZENS - KECKSBURG COMMONWEALTH TEL ENT THE CONESTOGA TEL DENVER & EPHRATA FRONTIER-PA GTE NORTH INC PA CONTEL PA DBA GTE PA HICKORY TEL CO IRONTON TEL CO ALLTEL PENNSYLVANIA LACKAWAXEN TEL CO FRONTIER-LAKEWOOD LAUREL HIGHLAND TEL MAHANOY & MAHANTONGO MARIANNA - SCENERY ARMSTRONG TEL CO-PA NORTH EASTERN PA TEL NORTH PENN TEL CO NORTH PITTSBURGH TEL FRONTIER-OSWAYO RIVR ARMSTRONG TEL NORTH PALMERTON TEL CO PENNSYLVANIA TEL CO PYMATUNING IND TEL GTE NORTH, INC PA SOUTH CANAAN TEL CO SUGAR VALLEY TEL CO	\$0 \$92,273 \$0 \$27,156 \$0 \$0 \$0 \$0 \$0 \$0 \$0 \$0 \$0 \$0 \$0 \$0 \$0	\$0 \$43,080 \$0 \$0 \$0 \$0 \$0 \$0 \$0 \$0 \$0 \$0 \$0 \$0 \$0	\$0 \$34,032 \$0 \$0 \$0 \$0 \$0 \$0 \$0 \$0 \$0 \$0 \$0 \$0 \$0	\$0 \$8,508 \$0 \$0 \$0 \$0 \$0 \$0 \$0 \$0 \$0 \$14,046 \$0 \$0 \$37,491 \$0 \$45,705 \$0 \$135,420 \$0 \$0 \$0 \$0 \$0 \$0 \$0 \$0 \$0 \$0 \$0 \$0 \$0	\$0 \$8,508 \$0 \$0 \$0 \$0 \$0 \$0 \$0 \$0 \$0 \$14,046 \$0 \$0 \$37,491 \$0 \$45,705 \$0 \$135,420 \$0 \$0 \$0 \$0 \$0 \$0 \$0 \$0 \$0 \$0 \$0 \$0 \$0	\$0 \$8,508 \$0 \$0 \$0 \$0 \$0 \$0 \$0 \$0 \$0 \$14,046 \$0 \$37,491 \$7 \$0 \$45,705 \$0 \$135,420 \$0 \$0 \$0 \$0 \$0 \$0 \$0 \$0 \$0 \$0 \$0 \$0 \$0	\$0 \$8,508 \$0 \$0 \$0 \$0 \$0 \$0 \$0 \$0 \$0 \$14,046 \$0 \$0 \$137,491 \$0 \$135,420 \$0 \$135,420 \$0 \$0 \$0 \$135,420 \$0 \$0 \$0 \$14,046
170145 170149 170159 170156 170161 170162 170166 170168 170170 170170 170177 170177 170178 170179 170183 170189 170192 170193 170194 170195 170196 170197 170196 170197 170196 170197 170200 170201 170206 170206	THE BENTLEYVILLE TEL FRONTIER-BREEZEWOOD BUFFALO VALLEY TEL FRONTIER-CANTON CITIZENS - KECKSBURG COMMONWEALTH TEL ENT THE CONESTOGA TEL DENVER & EPHRATA FRONTIER-PA GTE NORTH INC PA CONTEL PA DBA GTE PA HICKORY TEL CO IRONTON TEL CO ALLTEL PENNSYLVANIA LACKAWAXEN TEL CO FRONTIER-LAKEWOOD LAUREL HIGHLAND TEL MAHANOY & MAHANTONGO MARIANNA - SCENERY ARMSTRONG TEL CO-PA NORTH EASTERN PA TEL NORTH PENN TEL CO NORTH PENN TEL CO NORTH PITTSBURGH TEL FRONTIER-OSWAYO RIVR ARMSTRONG TEL NORTH PALMERTON TEL CO PENNSYLVANIA TEL CO PENNSYLVANIA TEL CO SUGAR VALLEY TEL CO UTC OF PENNSYLVANIA	\$0 \$92,273 \$0 \$27,156 \$0 \$0 \$0 \$0 \$0 \$0 \$0 \$0 \$0 \$286,199 \$47,120 \$0 \$121,324 \$0 \$143,001 \$0 \$493,558 \$0 \$493,558 \$0 \$143,001 \$0 \$0 \$143,001 \$0 \$0 \$143,001 \$0 \$0 \$0 \$0 \$0 \$0 \$0 \$0 \$0 \$0 \$0 \$0 \$0	\$0 \$43,080 \$0 \$0 \$0 \$0 \$0 \$0 \$0 \$0 \$0 \$0 \$0 \$0 \$0	\$0 \$34,032 \$0 \$0 \$0 \$0 \$0 \$0 \$0 \$0 \$0 \$0 \$56,184 \$0 \$149,964 \$0 \$182,820 \$0 \$541,680 \$0 \$143,316 \$0 \$0 \$0 \$0 \$0 \$0 \$0 \$0 \$0 \$0 \$0 \$0 \$0	\$0 \$8,508 \$0 \$0 \$0 \$0 \$0 \$0 \$0 \$0 \$0 \$0 \$14,046 \$0 \$0 \$135,420 \$135,420 \$0 \$135,420 \$0 \$0 \$0 \$0 \$0 \$0 \$0 \$0 \$0 \$0 \$0 \$0 \$0	\$0 \$8,508 \$0 \$0 \$0 \$0 \$0 \$0 \$0 \$0 \$0 \$14,046 \$0 \$0 \$37,491 \$0 \$45,705 \$0 \$135,420 \$0 \$0 \$0 \$0 \$0 \$0 \$0 \$0 \$0 \$0 \$0 \$0 \$0	\$0 \$8,508 \$0 \$0 \$0 \$0 \$0 \$0 \$0 \$0 \$14,046 \$0 \$37,491 \$0 \$45,705 \$0 \$135,420 \$0 \$0 \$135,420 \$0 \$0 \$0 \$0 \$0 \$0 \$0 \$0 \$0 \$0 \$0 \$0 \$0	\$0 \$8,508 \$0 \$0 \$0 \$0 \$0 \$0 \$0 \$0 \$0 \$14,046 \$0 \$37,491 \$0 \$45,705 \$0 \$135,420 \$0 \$0 \$0 \$0 \$0 \$0 \$0 \$0 \$0 \$0 \$0 \$0 \$0
170145 170149 170151 170152 170166 170161 170162 170168 170169 170170 170171 170175 170176 170177 170178 170179 170183 170189 170191 170192 170193 170194 170195 170196 170197 170196 170197 170197 170198	THE BENTLEYVILLE TEL FRONTIER-BREEZEWOOD BUFFALO VALLEY TEL FRONTIER-CANTON CITIZENS - KECKSBURG COMMONWEALTH TEL ENT THE CONESTOGA TEL DENVER & EPHRATA FRONTIER-PA GTE NORTH INC PA CONTEL PA DBA GTE PA HICKORY TEL CO IRONTON TEL CO ALLTEL PENNSYLVANIA LACKAWAXEN TEL CO FRONTIER-LAKEWOOD LAUREL HIGHLAND TEL MAHANOY & MAHANTONGO MARIANNA - SCENERY ARMSTRONG TEL CO-PA NORTH EASTERN PA TEL NORTH PENN TEL CO NORTH PITTSBURGH TEL FRONTIER-OSWAYO RIVR ARMSTRONG TEL NORTH PALMERTON TEL CO PENNSYLVANIA TEL CO PENNSYLVANIA TEL CO PYMATUNING IND TEL GTE NORTH, INC PA SOUTH CANAAN TEL CO SUGAR VALLEY TEL CO UTC OF PENNSYLVANIA VENUS TEL CORP	\$0 \$92,273 \$0 \$27,156 \$0 \$0 \$0 \$0 \$0 \$0 \$0 \$0 \$0 \$0 \$0 \$0 \$0	\$0 \$43,080 \$0 \$0 \$0 \$0 \$0 \$0 \$0 \$0 \$0 \$0 \$0 \$0 \$0	\$0 \$34,032 \$0 \$0 \$0 \$0 \$0 \$0 \$0 \$0 \$0 \$0 \$0 \$56,184 \$0 \$0 \$149,964 \$0 \$182,820 \$0 \$144,964 \$0 \$182,820 \$0 \$0 \$0 \$0 \$0 \$0 \$0 \$0 \$0 \$0 \$0 \$0 \$0	\$0 \$8,508 \$0 \$0 \$0 \$0 \$0 \$0 \$0 \$0 \$0 \$0 \$0 \$14,046 \$0 \$37,491 \$0 \$45,705 \$0 \$135,420 \$0 \$0 \$0 \$0 \$0 \$0 \$0 \$0 \$0 \$0 \$0 \$0 \$0	\$0 \$8,508 \$0 \$0 \$0 \$0 \$0 \$0 \$0 \$0 \$0 \$14,046 \$0 \$37,491 \$0 \$45,705 \$0 \$135,420 \$0 \$135,420 \$0 \$0 \$0 \$0 \$0 \$0 \$0 \$0 \$0 \$0 \$0 \$0 \$0	\$0 \$8,508 \$0 \$0 \$0 \$0 \$0 \$0 \$0 \$0 \$0 \$14,046 \$0 \$0 \$37,491 \$0 \$45,705 \$0 \$135,420 \$0 \$0 \$0 \$135,420 \$0 \$0 \$0 \$0 \$0 \$0 \$0 \$0 \$0 \$0 \$0 \$0 \$0	\$0 \$8,508 \$0 \$0 \$0 \$0 \$0 \$0 \$0 \$0 \$0 \$0 \$14,046 \$0 \$37,491 \$0 \$45,705 \$0 \$135,420 \$0 \$0 \$0 \$0 \$0 \$0 \$0 \$0 \$0 \$0 \$0 \$0 \$0
170145 170149 170151 170152 170156 170161 170162 170165 170169 170170 170171 170175 170176 170177 170178 170179 170183 170191 170192 170193 170194 170195 170196 170197 170200 170201 170204 170209 170210 170210	THE BENTLEYVILLE TEL FRONTIER-BREEZEWOOD BUFFALO VALLEY TEL FRONTIER-CANTON CITIZENS - KECKSBURG COMMONWEALTH TEL ENT THE CONESTOGA TEL DENVER & EPHRATA FRONTIER-PA GTE NORTH INC PA CONTEL PA DBA GTE PA HICKORY TEL CO IRONTON TEL CO ALLTEL PENNSYLVANIA LACKAWAXEN TEL CO FRONTIER-LAKEWOOD LAUREL HIGHLAND TEL MAHANOY & MAHANTONGO MARIANNA - SCENERY ARMSTRONG TEL CO-PA NORTH EASTERN PA TEL NORTH PENN TEL CO NORTH PITTSBURGH TEL FRONTIER-OSWAYO RIVR ARMSTRONG TEL NORTH PALMERTON TEL CO PENNSYLVANIA TEL CO PYMATUNING IND TEL GTE NORTH, INC PA SOUTH CANAAN TEL CO SUGAR VALLEY TEL CO UTC OF PENNSYLVANIA VENUS TEL COPP YUKON - WALTZ TEL CO	\$0 \$92,273 \$0 \$27,156 \$0 \$0 \$0 \$0 \$0 \$0 \$0 \$0 \$0 \$0 \$0 \$0 \$0	\$0 \$43,080 \$0 \$0 \$0 \$0 \$0 \$0 \$0 \$0 \$0 \$0 \$0 \$0 \$0	\$0 \$34,032 \$0 \$0 \$0 \$0 \$0 \$0 \$0 \$0 \$0 \$0 \$0 \$0 \$0	\$0 \$8,508 \$0 \$0 \$0 \$0 \$0 \$0 \$0 \$0 \$0 \$0 \$0 \$0 \$0	\$0 \$8,508 \$0 \$0 \$0 \$0 \$0 \$0 \$0 \$0 \$0 \$0 \$14,046 \$0 \$37,491 \$0 \$45,705 \$0 \$135,420 \$0 \$0 \$135,420 \$0 \$0 \$0 \$0 \$0 \$0 \$0 \$0 \$0 \$0 \$0 \$0 \$0	\$0 \$8,508 \$0 \$0 \$0 \$0 \$0 \$0 \$0 \$0 \$0 \$14,046 \$0 \$37,491 \$0 \$45,705 \$0 \$135,420 \$0 \$0 \$135,420 \$0 \$0 \$0 \$0 \$0 \$0 \$0 \$0 \$0 \$0 \$0 \$0 \$0	\$0 \$8,508 \$0 \$0 \$0 \$0 \$0 \$0 \$0 \$0 \$0 \$0 \$14,046 \$0 \$37,491 \$0 \$45,705 \$0 \$135,420 \$0 \$0 \$0 \$0 \$0 \$0 \$0 \$0 \$0 \$0 \$0 \$0 \$0
170145 170149 170149 170151 170152 170156 170161 170162 170165 170168 170170 170171 170175 170176 170177 170178 170179 170183 170192 170193 170194 170195 170196 170197 170200 170201 170209 170210 170210 170215 170215 170217	THE BENTLEYVILLE TEL FRONTIER-BREEZEWOOD BUFFALO VALLEY TEL FRONTIER-CANTON CITIZENS - KECKSBURG COMMONWEALTH TEL ENT THE CONESTOGA TEL DENVER & EPHRATA FRONTIER-PA GTE NORTH INC PA CONTEL PA DBA GTE PA HICKORY TEL CO IRONTON TEL CO ALLTEL PENNSYLVANIA LACKAWAXEN TEL CO FRONTIER-LAKEWOOD LAUREL HIGHLAND TEL MAHANOY & MAHANTONGO MARIANNA - SCENERY ARMSTRONG TEL CO-PA NORTH EASTERN PA TEL NORTH PENN TEL CO NORTH PITTSBURGH TEL FRONTIER-OSWAYO RIVR ARMSTRONG TEL NORTH PALMERTON TEL CO PENNSYLVANIA TEL CO PYMATUNING IND TEL GTE NORTH, INC PA SOUTH CANAAN TEL CO SUGAR VALLEY TEL CO WEST SIDE TEL CO-PA	\$0 \$92,273 \$0 \$27,156 \$0 \$0 \$0 \$0 \$0 \$0 \$0 \$0 \$0 \$0 \$0 \$0 \$0	\$0 \$43,080 \$0 \$0 \$0 \$0 \$0 \$0 \$0 \$0 \$0 \$0 \$0 \$0 \$0	\$0 \$34,032 \$0 \$0 \$0 \$0 \$0 \$0 \$0 \$0 \$0 \$0 \$0 \$0 \$0	\$0 \$8,508 \$0 \$0 \$0 \$0 \$0 \$0 \$0 \$0 \$0 \$0 \$0 \$0 \$0	\$0 \$8,508 \$0 \$0 \$0 \$0 \$0 \$0 \$0 \$0 \$0 \$0 \$14,046 \$0 \$135,420 \$135,420 \$0 \$135,420 \$0 \$135,420 \$0 \$135,420 \$0 \$135,420	\$0 \$8,508 \$0 \$0 \$0 \$0 \$0 \$0 \$0 \$0 \$0 \$0 \$0 \$14,046 \$0 \$37,491 \$7 \$0 \$45,705 \$0 \$135,420 \$0 \$0 \$135,420 \$0 \$0 \$0 \$0 \$0 \$0 \$0 \$0 \$0 \$0 \$0 \$0 \$0	\$0 \$8,508 \$0 \$0 \$0 \$0 \$0 \$0 \$0 \$0 \$0 \$0 \$14,046 \$0 \$0 \$137,491 \$0 \$45,705 \$0 \$135,420 \$0 \$0 \$135,420 \$0 \$0 \$135,420 \$0 \$135,420 \$0 \$135,420 \$0 \$135,420 \$0 \$135,420 \$0 \$135,420 \$0 \$135,420 \$0 \$135,420 \$0 \$135,420 \$0 \$135,420 \$0 \$135,420 \$0 \$135,420 \$0 \$135,420 \$0 \$135,420 \$0 \$135,420 \$0 \$135,420 \$0 \$135,420 \$0 \$0 \$0 \$0 \$0 \$0 \$0 \$0 \$0 \$0 \$0 \$0 \$0
170145 170149 170151 170152 170156 170161 170162 170165 170169 170170 170171 170175 170176 170177 170178 170179 170183 170191 170192 170193 170194 170195 170196 170197 170200 170201 170204 170209 170210 170210	THE BENTLEYVILLE TEL FRONTIER-BREEZEWOOD BUFFALO VALLEY TEL FRONTIER-CANTON CITIZENS - KECKSBURG COMMONWEALTH TEL ENT THE CONESTOGA TEL DENVER & EPHRATA FRONTIER-PA GTE NORTH INC PA CONTEL PA DBA GTE PA HICKORY TEL CO IRONTON TEL CO ALLTEL PENNSYLVANIA LACKAWAXEN TEL CO FRONTIER-LAKEWOOD LAUREL HIGHLAND TEL MAHANOY & MAHANTONGO MARIANNA - SCENERY ARMSTRONG TEL CO-PA NORTH EASTERN PA TEL NORTH PENN TEL CO NORTH PITTSBURGH TEL FRONTIER-OSWAYO RIVR ARMSTRONG TEL NORTH PALMERTON TEL CO PENNSYLVANIA TEL CO PYMATUNING IND TEL GTE NORTH, INC PA SOUTH CANAAN TEL CO SUGAR VALLEY TEL CO UTC OF PENNSYLVANIA VENUS TEL COPP YUKON - WALTZ TEL CO	\$0 \$92,273 \$0 \$27,156 \$0 \$0 \$0 \$0 \$0 \$0 \$0 \$0 \$0 \$0 \$0 \$0 \$0	\$0 \$43,080 \$0 \$0 \$0 \$0 \$0 \$0 \$0 \$0 \$0 \$0 \$0 \$0 \$0	\$0 \$34,032 \$0 \$0 \$0 \$0 \$0 \$0 \$0 \$0 \$0 \$0 \$0 \$0 \$0	\$0 \$8,508 \$0 \$0 \$0 \$0 \$0 \$0 \$0 \$0 \$0 \$0 \$0 \$0 \$0	\$0 \$8,508 \$0 \$0 \$0 \$0 \$0 \$0 \$0 \$0 \$0 \$0 \$14,046 \$0 \$37,491 \$0 \$45,705 \$0 \$135,420 \$0 \$0 \$135,420 \$0 \$0 \$0 \$0 \$0 \$0 \$0 \$0 \$0 \$0 \$0 \$0 \$0	\$0 \$8,508 \$0 \$0 \$0 \$0 \$0 \$0 \$0 \$0 \$0 \$14,046 \$0 \$37,491 \$0 \$45,705 \$0 \$135,420 \$0 \$0 \$135,420 \$0 \$0 \$0 \$0 \$0 \$0 \$0 \$0 \$0 \$0 \$0 \$0 \$0	\$0 \$8,508 \$0 \$0 \$0 \$0 \$0 \$0 \$0 \$0 \$0 \$0 \$0 \$0 \$0
170145 170149 170149 170151 170152 170166 170161 170162 170168 170170 170171 170175 170177 170178 170178 170179 170183 170189 170191 170192 170193 170196 170197 170196 170197 170196 170197 170197 170198	THE BENTLEYVILLE TEL FRONTIER-BREEZEWOOD BUFFALO VALLEY TEL FRONTIER-CANTON CITIZENS - KECKSBURG COMMONWEALTH TEL ENT THE CONESTOGA TEL DENVER & EPHRATA FRONTIER-PA GTE NORTH INC PA CONTEL PA DBA GTE PA HICKORY TEL CO IRONTON TEL CO ALLTEL PENNSYLVANIA LACKAWAXEN TEL CO FRONTIER-LAKEWOOD LAUREL HIGHLAND TEL MAHANOY & MAHANTONGO MARIANNA - SCENERY ARMSTRONG TEL CO-PA NORTH EASTERN PA TEL NORTH PENN TEL CO NORTH PENN TEL CO PONTHER-OSWAYO RIVR ARMSTRONG TEL CO-PA NORTH EASTERN PA TEL FRONTIER-OSWAYO RIVR ARMSTRONG TEL CO PENNSYLVANIA TEL CO PYMATUNING IND TEL GTE NORTH, INC PA SOUTH CANAAN TEL CO SUGAR VALLEY TEL CO WEST SIDE TEL CO-PA BELL OF PENNSYLVANIA	\$0 \$92,273 \$0 \$27,156 \$0 \$0 \$0 \$0 \$0 \$0 \$0 \$0 \$0 \$286,199 \$47,120 \$0 \$121,324 \$0 \$143,001 \$0 \$493,558 \$0 \$493,558 \$0 \$143,001 \$0 \$143,001 \$0 \$143,001 \$0 \$143,001 \$0 \$143,001 \$0 \$143,001 \$0 \$143,001 \$0 \$143,001 \$0 \$143,001 \$0 \$143,001 \$0 \$143,001 \$0 \$143,001 \$0 \$0 \$143,001 \$0 \$0 \$143,001 \$0 \$0 \$143,001 \$0 \$0 \$0 \$143,001 \$0 \$0 \$0 \$0 \$0 \$0 \$0 \$0 \$0 \$0 \$0 \$0 \$0	\$0 \$43,080 \$0 \$0 \$0 \$0 \$0 \$0 \$0 \$0 \$0 \$0 \$0 \$0 \$0	\$0 \$34,032 \$0 \$0 \$0 \$0 \$0 \$0 \$0 \$0 \$0 \$0 \$0 \$56,184 \$0 \$0 \$149,964 \$0 \$182,820 \$0 \$541,680 \$0 \$0 \$14,316 \$0 \$0 \$0 \$0 \$0 \$0 \$0 \$0 \$0 \$0 \$0 \$0 \$0	\$0 \$8,508 \$0 \$0 \$0 \$0 \$0 \$0 \$0 \$0 \$0 \$0 \$0 \$0 \$0	\$0 \$8,508 \$0 \$0 \$0 \$0 \$0 \$0 \$0 \$0 \$0 \$0 \$14,046 \$0 \$37,491 \$0 \$45,705 \$0 \$135,420 \$0 \$135,420 \$0 \$135,420 \$0 \$135,420 \$0 \$0 \$0 \$0 \$0 \$0 \$0 \$0 \$0 \$0 \$0 \$0 \$0	\$0 \$8,508 \$0 \$0 \$0 \$0 \$0 \$0 \$0 \$0 \$0 \$14,046 \$0 \$0 \$37,491 \$0 \$45,705 \$0 \$135,420 \$0 \$135,420 \$0 \$0 \$1,579 \$0 \$0 \$0 \$0 \$0 \$0 \$0 \$0 \$0 \$0 \$0 \$0 \$0	\$0 \$8,508 \$0 \$0 \$0 \$0 \$0 \$0 \$0 \$0 \$0 \$0 \$0 \$14,046 \$0 \$37,491 \$0 \$45,705 \$0 \$135,420 \$0 \$0 \$0 \$0 \$0 \$14,046 \$0 \$0 \$0 \$0 \$0 \$0 \$0 \$0 \$0 \$0 \$0 \$0 \$0
170145 170149 170149 170151 170152 170166 170161 170162 170168 170170 170171 170175 170176 170177 170178 170179 170183 170189 170191 170192 170193 170194 170195 170196 170197 170200 170201 170204 170209 170201 170207 170207 170207 170207 170207 170207 170208	THE BENTLEYVILLE TEL FRONTIER-BREEZEWOOD BUFFALO VALLEY TEL FRONTIER-CANTON CITIZENS - KECKSBURG COMMONWEALTH TEL ENT THE CONESTOGA TEL DENVER & EPHRATA FRONTIER-PA GTE NORTH INC PA CONTEL PA DBA GTE PA HICKORY TEL CO IRONTON TEL CO ALLTEL PENNSYLVANIA LACKAWAXEN TEL CO FRONTIER-LAKEWOOD LAUREL HIGHLAND TEL MAHANOY & MAHANTONGO MARIANNA - SCENERY ARMSTRONG TEL CO-PA NORTH EASTERN PA TEL NORTH PENN TEL CO NORTH PITTSBURGH TEL FRONTIER-OSWAYO RIVR ARMSTRONG TEL NORTH PALMERTON TEL CO PENNSYLVANIA TEL CO PENNSYLVANIA TEL CO SUGAR VALLEY TEL CO UTC OF PENNSYLVANIA VENUS TEL CORP YUKON - WALTZ TEL CO WEST SIDE TEL CO-PA BELL OF PENNSYLVANIA	\$0 \$92,273 \$0 \$27,156 \$0 \$0 \$0 \$0 \$0 \$0 \$0 \$0 \$0 \$0 \$286,199 \$47,120 \$0 \$121,324 \$0 \$143,001 \$0 \$4493,558 \$0 \$493,558 \$0 \$143,051 \$0 \$143,051 \$0 \$143,051 \$0 \$143,051 \$0 \$143,051 \$0 \$143,051 \$0 \$143,051 \$0 \$0 \$143,051 \$0 \$0 \$143,051 \$0 \$0 \$143,051 \$0 \$0 \$143,051 \$0 \$0 \$143,051 \$0 \$0 \$0 \$0 \$0 \$0 \$143,051 \$0 \$0 \$0 \$0 \$0 \$0 \$0 \$0 \$0 \$0 \$0 \$0 \$0	\$0 \$43,080 \$0 \$0 \$0 \$0 \$0 \$0 \$0 \$0 \$0 \$0 \$0 \$0 \$0	\$0 \$34,032 \$0 \$0 \$0 \$0 \$0 \$0 \$0 \$0 \$0 \$0 \$0 \$0 \$0	\$0 \$8,508 \$0 \$0 \$0 \$0 \$0 \$0 \$0 \$0 \$0 \$0 \$0 \$0 \$0	\$0 \$8,508 \$0 \$0 \$0 \$0 \$0 \$0 \$0 \$0 \$0 \$0 \$14,046 \$0 \$0 \$37,491 \$0 \$45,705 \$0 \$135,420 \$0 \$135,420 \$0 \$135,420 \$0 \$135,420 \$0 \$0 \$0 \$0 \$0 \$0 \$0 \$0 \$0 \$0 \$0 \$0 \$0	\$0 \$8,508 \$0 \$0 \$0 \$0 \$0 \$0 \$0 \$0 \$0 \$0 \$14,046 \$0 \$0 \$37,491 \$0 \$45,705 \$0 \$135,420 \$0 \$0 \$135,420 \$0 \$0 \$0 \$135,420 \$0 \$0 \$0 \$0 \$0 \$0 \$0 \$0 \$0 \$0 \$0 \$0 \$0	\$0 \$8,508 \$0 \$0 \$0 \$0 \$0 \$0 \$0 \$0 \$0 \$0 \$0 \$0 \$0
170145 170149 170149 170151 170152 170156 170161 170162 170165 170168 170170 170171 170175 170176 170177 170178 170179 170183 170191 170192 170193 170194 170196 170197 170200 170200 170200 170200 170200 170200 170210 170210 170210 170210 170210 170210 170277 175000	THE BENTLEYVILLE TEL FRONTIER-BREEZEWOOD BUFFALO VALLEY TEL FRONTIER-CANTON CITIZENS - KECKSBURG COMMONWEALTH TEL ENT THE CONESTOGA TEL DENVER & EPHRATA FRONTIER-PA GTE NORTH INC PA CONTEL PA DBA GTE PA HICKORY TEL CO IRONTON TEL CO ALLTEL PENNSYLVANIA LACKAWAXEN TEL CO FRONTIER-LAKEWOOD LAUREL HIGHLAND TEL MAHANOY & MAHANTONGO MARIANNA - SCENERY ARMSTRONG TEL CO-PA NORTH PENN TEL CO NORTH PITTSBURGH TEL FRONTIER-OSWAYO RIVR ARMSTRONG TEL NORTH PALMERTON TEL CO PENNSYLVANIA TEL CO PENNSYLVANIA TEL CO THE STERN TEL CO THE STE	\$0 \$92,273 \$0 \$27,156 \$0 \$0 \$0 \$0 \$0 \$0 \$0 \$0 \$0 \$0 \$0 \$0 \$0	\$0 \$43,080 \$0 \$0 \$0 \$0 \$0 \$0 \$0 \$0 \$0 \$0 \$0 \$0 \$0	\$0 \$34,032 \$0 \$0 \$0 \$0 \$0 \$0 \$0 \$0 \$0 \$0 \$0 \$0 \$0	\$0 \$8,508 \$0 \$0 \$0 \$0 \$0 \$0 \$0 \$0 \$0 \$0 \$0 \$0 \$14,046 \$0 \$37,491 \$0 \$45,705 \$0 \$135,420 \$0 \$0 \$135,420 \$0 \$0 \$1,135,420 \$0 \$0 \$0 \$1,135,420 \$0 \$0 \$0 \$0 \$0 \$0 \$1,135,420 \$0 \$0 \$0 \$0 \$0 \$0 \$0 \$0 \$0 \$0 \$0 \$0 \$0	\$0 \$8,508 \$0 \$0 \$0 \$0 \$0 \$0 \$0 \$0 \$0 \$0 \$0 \$14,046 \$0 \$37,491 \$0 \$45,705 \$0 \$135,420 \$0 \$0 \$135,420 \$0 \$1,958 \$0 \$0 \$0 \$1,156,420 \$0 \$0 \$0 \$0 \$0 \$0 \$0 \$0 \$0 \$0 \$0 \$0 \$0	\$0 \$8,508 \$0 \$0 \$0 \$0 \$0 \$0 \$0 \$0 \$0 \$0 \$0 \$14,046 \$14,046 \$0 \$37,491 \$0 \$45,705 \$0 \$135,420 \$0 \$0 \$135,420 \$0 \$0 \$135,420 \$0 \$0 \$135,420 \$0 \$0 \$14,046 \$0 \$0 \$0 \$0 \$0 \$0 \$0 \$0 \$0 \$0 \$0 \$0 \$0	\$0 \$8,508 \$0 \$0 \$0 \$0 \$0 \$0 \$0 \$0 \$0 \$0 \$0 \$0 \$14,046 \$0 \$37,491 \$0 \$45,705 \$0 \$135,420 \$0 \$0 \$135,420 \$0 \$0 \$14,046 \$0 \$0 \$14,046 \$0 \$0 \$14,046 \$0 \$0 \$14,046 \$0 \$0 \$14,046 \$0 \$0 \$14,046 \$0 \$0 \$14,046 \$0 \$0 \$14,046 \$0 \$0 \$14,046 \$0 \$0 \$14,046 \$0 \$0 \$14,046 \$0 \$0 \$14,046 \$0 \$0 \$14,046 \$0 \$0 \$0 \$0 \$0 \$0 \$0 \$0 \$0 \$0 \$0 \$0 \$0
170145 170149 170149 170152 170156 170161 170162 170168 170169 170170 170177 170177 170178 170179 170183 170189 170191 170192 170193 170194 170195 170196 170200 170201 170204 170209 170210 170215 170200 170215 170277 175000	THE BENTLEYVILLE TEL FRONTIER-BREEZEWOOD BUFFALO VALLEY TEL FRONTIER-CANTON CITIZENS - KECKSBURG COMMONWEALTH TEL ENT THE CONESTOGA TEL DENVER & EPHRATA FRONTIER-PA GTE NORTH INC PA CONTEL PA DBA GTE PA HICKORY TEL CO IRONTON TEL CO ALLTEL PENNSYLVANIA LACKAWAXEN TEL CO FRONTIER-LAKEWOOD LAUREL HIGHLAND TEL MAHANOY & MAHANTONGO MARIANNA - SCENERY ARMSTRONG TEL CO-PA NORTH EASTERN PA TEL NORTH PENN TEL CO NORTH PITTSBURGH TEL FRONTIER-OSWAYO RIVR ARMSTRONG TEL NORTH PALMERTON TEL CO PENNSYLVANIA TEL CO PENNSYLVANIA TEL CO SUGAR VALLEY TEL CO UTC OF PENNSYLVANIA VENUS TEL CORP YUKON - WALTZ TEL CO WEST SIDE TEL CO-PA BELL OF PENNSYLVANIA	\$0 \$92,273 \$0 \$27,156 \$0 \$0 \$0 \$0 \$0 \$0 \$0 \$0 \$0 \$0 \$286,199 \$47,120 \$0 \$121,324 \$0 \$143,001 \$0 \$4493,558 \$0 \$493,558 \$0 \$143,051 \$0 \$143,051 \$0 \$143,051 \$0 \$143,051 \$0 \$143,051 \$0 \$143,051 \$0 \$143,051 \$0 \$0 \$143,051 \$0 \$0 \$143,051 \$0 \$0 \$143,051 \$0 \$0 \$143,051 \$0 \$0 \$143,051 \$0 \$0 \$0 \$0 \$0 \$0 \$143,051 \$0 \$0 \$0 \$0 \$0 \$0 \$0 \$0 \$0 \$0 \$0 \$0 \$0	\$0 \$43,080 \$0 \$0 \$0 \$0 \$0 \$0 \$0 \$0 \$0 \$0 \$0 \$0 \$0	\$0 \$34,032 \$0 \$0 \$0 \$0 \$0 \$0 \$0 \$0 \$0 \$0 \$0 \$0 \$0	\$0 \$8,508 \$0 \$0 \$0 \$0 \$0 \$0 \$0 \$0 \$0 \$0 \$0 \$0 \$0	\$0 \$8,508 \$0 \$0 \$0 \$0 \$0 \$0 \$0 \$0 \$0 \$0 \$14,046 \$0 \$0 \$37,491 \$0 \$45,705 \$0 \$135,420 \$0 \$135,420 \$0 \$135,420 \$0 \$135,420 \$0 \$0 \$0 \$0 \$0 \$0 \$0 \$0 \$0 \$0 \$0 \$0 \$0	\$0 \$8,508 \$0 \$0 \$0 \$0 \$0 \$0 \$0 \$0 \$0 \$0 \$14,046 \$0 \$0 \$37,491 \$0 \$45,705 \$0 \$135,420 \$0 \$0 \$135,420 \$0 \$0 \$0 \$135,420 \$0 \$0 \$0 \$0 \$0 \$0 \$0 \$0 \$0 \$0 \$0 \$0 \$0	\$0 \$8,508 \$0 \$0 \$0 \$0 \$0 \$0 \$0 \$0 \$0 \$0 \$0 \$0 \$14,046 \$0 \$37,491 \$0 \$45,705 \$0 \$135,420 \$0 \$0 \$0 \$0 \$14,046 \$0 \$0 \$14,046 \$0 \$0 \$14,046 \$0 \$0 \$14,046 \$0 \$0 \$14,046 \$0 \$0 \$14,046 \$0 \$0 \$14,046 \$0 \$0 \$0 \$0 \$0 \$0 \$0 \$0 \$0 \$0 \$0 \$0 \$0

Table 3.12 High Cost Loop Payment Projections By Study Area

TOTAL   SHIGOD ISLAND TELE-RI   S0   S0   S0   S0   S0   S0   S0   S			· ·		Projections by St				
BORDON   LAMBDA OPERATIONS   \$0   \$23.007   \$20.0070   \$20.216   \$47,346   \$67.006   \$57.006   \$70.006		_							
TOTAL   RHODE ISLAND   TEL. PN   S0   S0   S0   S0   S0   S0   S0   S	ID Code	Study Area Name	Total	Total	Total	1st Quarter	2nd Quarter	3rd Quarter	4th Quarter
SSPITE   SPACE   SPA	639002	LAMBDA OPERATIONS	\$0	\$23,076	\$209,760	\$28,218	\$47,346	\$67,098	\$67,098
TOTAL   SOUTH CARCUINA   \$22,800.00   \$21,004.125   \$20,101.802   \$5,004.00   \$4,079.040   \$5,004.105   \$6,004.105   \$6,004.105   \$20,004.10									\$0
200700   CTE SOLUTI-INC SC   \$926.165   \$0   \$0   \$30	585114	NEW ENGLAND TEL - RI	\$0	\$0	\$0	\$0	\$0	\$0	\$0
200700   CTE SOLUTI-INC SC   \$926.165   \$0   \$0   \$30	TOTAL	SOLITH CAROLINA	\$22 690 E00	¢21 004 125	¢20 101 002	\$5.024.504	¢4 070 046	¢E 004 166	\$E 004 166
240000   TO OF THE CAROLINAS   \$2,804,802   \$2,707/02   \$1,107,144   \$318,707   \$2,16,777   \$339,771   \$339,									\$5,064,100
SOUTH CANCELLAN (LOT)   S.   1.078.71   S.   1.386.800   S.   3.49.444   S.   S.   S.   S.   S.   S.   S.				-					
SAMPLE   CHESINEE TELL CO   S0   S0   S0   S0   S0   S0   S0   S									\$337,371
2409167   ALTEL SO CAROLINA   \$911.79   \$996.01   \$303.150   \$50   \$50   \$24.036   \$		SOUTH CAROLINA (CONT.)							
240172   ALLTEL SO CARCUINA   \$011,978   \$980,001   \$214,902   \$240,307   \$324,030   \$340,308   \$									\$0
240202   PARMERS TEL COOP   \$2.011.778   \$3.071.548   \$41.991.04   \$1.090.776   \$1.039.776   \$1.039.776   \$3.047.761   \$									\$0
240521   FORT MILLTEL CO					. ,	. ,		,	,
240523									
240526    HEATH SPRINGS TEL COD   \$912   \$9 0   \$9 0   \$9 0   \$9 0   \$143,856   \$143,8									
2406229   HOME TEL CO									\$0
240528   HORRY TEL COOP	240526	CONTEL-SC DBA GTE SC	\$0	\$0	\$575,460	\$143,865	\$143,865	\$143,865	\$143,865
240532   LONCASTER TEL CO   S781,109   \$798,708   \$840,372   \$210,093   \$210,093   \$210,093   \$210,093   \$240532   \$40533   MCCLELLANVILLE TEL   \$459,369   \$535,500   \$485,346   \$120,195   \$122,19						. ,	\$268,734		\$268,734
240933   LOCKHART TELL CO INC									\$0
240535   MOCLELLANULE TEL									
240536   NORWAYTEL CO									
240536   PALMETTO RURAL COOP							. ,		
240539   PICDMONT RURAL COOP   S1.10.437   S1.139.200   S1.145.136   S286.244   S286.2									
240569   POND BRANCH TELCO									\$0
240541   RIDGEWAY TEL CO									\$286,284
240546   STSTEPHEN TELCO	240541	RIDGEWAY TEL CO	\$0	\$0	\$0	\$0	\$0	\$0	\$0
240556   SANDHILL TEL COOP   \$0   \$0   \$0   \$0   \$0   \$0   \$240550   WILLISTON TEL CO   \$583,8699   \$772,248   \$790,044   \$197,082   \$197,082   \$197,940   \$1197,940   \$1197,942   \$1086,5591   \$197,942   \$1086,5591   \$197,942   \$1097,940   \$1197,940   \$1197,942   \$1086,5591   \$197,942   \$1097,940   \$1197,942   \$1097,940   \$1197,942   \$1097,940   \$1197,942   \$1097,940   \$1197,940   \$1197,942   \$1097,940   \$1197,940   \$1197,942   \$1097,940   \$1197									\$174,993
240550   WIST CAROLINA RURAL   \$0   \$333,172   \$1.018,524   \$254,631   \$254,631   \$254,631   \$254,631   \$245									\$0
240551   WILLISTON TELCO									
245194   SOUTHERN BELL-SC   \$8,846,938   \$5,191,896   \$4,349,010   \$1,167,471   \$1,086,579   \$1,047,480   \$				. ,		. ,	. ,		
TOTAL   SOUTH DAKOTA									
391640   ARMOUR INDEPENDENT   \$12,725   \$50   \$50   \$50   \$50   \$30   \$30   \$31642   BALITO TELECOM COOP   \$6,759   \$64,356   \$73,244   \$18,221   \$18,321   \$18,221   \$18,221   \$18,221   \$18,221   \$18,221   \$18,221   \$18,221   \$18,221   \$18,221   \$18,221   \$18,221   \$18,221	2.0.0.	00011121111 2222 00	ψο,ο το,οσο	ψο, το τ,σσσ	ψ.,σ.σ,σ.σ	<b>\$</b> 1,101,111	ψ1,000,010	<b>\$1,011,100</b>	ψ.,σ.,,.σσ
391642   BALTIC TELECOM COOP	TOTAL	SOUTH DAKOTA	\$3,160,201	\$4,236,408	\$5,946,252	\$1,486,563	\$1,486,563	\$1,486,563	\$1,486,563
391647   CHEYENNE RIVER SIOUX   \$280.672   \$436.344   \$426.096   \$106.524   \$106.524   \$106.524   \$306.525   \$306.525			\$12,725	\$0		\$0	\$0	\$0	\$0
391649   BERESFORD MUNICIPAL   \$795   \$0   \$2,016   \$504   \$504   \$504   \$504   \$30650   \$319650   \$0   \$0   \$0   \$0   \$0   \$0   \$0									\$18,321
391650   CITY OF BROOKINGS   S0   S0   S0   S0   S0   S0   S0									
391652   DAKOTA TELECOMM GRP   3383,733   \$382,208   \$1,312,200   \$328,050   \$328,050   \$328,050   \$328,050   \$328,050   \$328,050   \$328,050   \$328,050   \$328,050   \$328,050   \$328,050   \$328,050   \$328,050   \$328,050   \$338,042   \$33									
391653   CITY OF FAITH MUNIC   \$19,382   \$11,064   \$12,168   \$3,042   \$3,									
391654   INTERSTATE TELECOMM									
391657   SPLITROCK TELECOM									\$0
391660   MT RUSHMORE TEL									\$0
Second   S	391659	GOLDEN WEST TELECOMM	\$1,048,216	\$1,174,260	\$1,301,928	\$325,482	\$325,482	\$325,482	\$325,482
391664   JAMES VALLEY COOP   \$255,444   \$133,236   \$146,784   \$36,696   \$36,696   \$36,696   \$36,696   \$316,496   \$316,4									\$0
391666   JEFFERSON TEL CO -SD									
331667   XADOKA TELEPHONE CO									
391668   KENNEBEC TEL CO									
391669   MCCOOK COOP TEL CO		l		<b>.</b>	<b>.</b>			_i_'	
391670   MIDSTATE TEL COMPANY   \$116,587   \$60,564   \$60,564   \$15,141   \$									\$15,465
391674   ROBERTS COUNTY COOP   \$145,944   \$100,512   \$103,608   \$25,902   \$25,902   \$25,902   \$325,902   \$31676   \$340,713   \$49,713	391670	MIDSTATE TEL COMPANY	\$116,587	\$60,564	\$60,564				\$15,141
391676   SANBORN TEL COOP   \$0   \$0   \$0   \$198,852   \$49,713   \$49,713   \$49,713   \$49,713   \$391677   \$10UX VALLEY TEL. CO   \$27,921   \$101,529   \$117,492   \$29,373   \$29,3				-		\$0	\$0	\$0	\$0
391677   SIOUX VALLEY TEL. CO   \$27,921   \$101,592   \$117,492   \$29,373   \$29,373   \$29,373   \$391679   \$100,000   \$23,726   \$73,980   \$88,892   \$17,223									\$25,902
391679   STOCKHOLM-STRANDBURG   \$23,726   \$73,980   \$68,892   \$17,223   \$17,223   \$17,223   \$115,127   \$157,020   \$10,845,426   \$217,036   \$67,59   \$73,764				-	. ,		. ,		
391680   SULLY BUTTES TEL   \$223,144   \$222,516   \$634,980   \$158,745   \$158,745   \$158,745   \$158,745   \$3168,745   \$31682   TRI-COUNTY TELCOM   \$47,653   \$25,476   \$27,036   \$6,759   \$6,759   \$6,759   \$6,759   \$6,759   \$6,759   \$6,759   \$391684   UNION TEL CO.									
391682   TRI-COUNTY TELCOM							. ,		
391684   UNION TEL CO.			,		. ,	. ,		, .	\$6,759
391685   VALLEY TELECOMM.   \$0   \$0   \$383,052   \$95,763   \$95,763   \$95,763   \$95,763   \$95,763   \$95,763   \$95,763   \$91,764   \$73,7									\$6,966
391688 WESTERN TEL CO. \$51,667 \$31,764 \$31,764 \$7,941 \$7,941 \$7,941 391689 WEST RIVER COOP \$235,367 \$265,008 \$265,008 \$66,252									\$95,763
391689   WEST RIVER COOP   \$235,367   \$265,008   \$66,252   \$66,252   \$66,252   \$66,252   \$66,252   \$395145   U S WEST, INC SD   \$0   \$0   \$0   \$0   \$0   \$0   \$0   \$									\$73,764
395145   U S WEST, INC SD									\$7,941
TOTAL TENNESSEE \$8,152,076 \$10,845,426 \$11,913,090 \$2,875,803 \$2,977,389 \$3,029,949 \$3,029,949 \$2,90520 ARDMORE TEL CO \$816,384 \$469,068 \$566,544 \$141,636 \$141,636 \$141,636 \$141,636 \$141,636 \$141,636 \$290552 CENTURYTEL-ADAMSVILL \$1,435,574 \$1,514,784 \$1,770,720 \$426,006 \$441,198 \$451,758 \$451,758 \$290553 BEN LOMAND RURAL \$0 \$0 \$0 \$0 \$0 \$0 \$0 \$0 \$0 \$0 \$0 \$0 \$0									
290280         ARDMORE TEL CO         \$816,384         \$469,068         \$566,544         \$141,636	J95145	U 3 WEST, INC SD	\$0	\$0	\$0	\$0	\$0	\$0	\$0
290280         ARDMORE TEL CO         \$816,384         \$469,068         \$566,544         \$141,636	TOTAL	TENNESSEE	\$8,152,076	\$10.845 426	\$11,913 090	\$2.875.803	\$2,977 389	\$3,029 949	\$3.029 949
290552         CENTURYTEL-ADAMSVILL         \$1,435,574         \$1,514,784         \$1,770,720         \$426,006         \$441,198         \$451,758         \$451,758           290553         BEN LOMAND RURAL         \$0				. , ,		. , ,			\$141,636
290554         BLEDSOE TEL COOP         \$0         \$0         \$0         \$0         \$0         \$0           290557         CENTURY-CLAIBORNE         \$931,424         \$1,209,588         \$1,509,177         \$354,375         \$373,194         \$390,804         \$390,804           290559         CONCORD TEL EXCHANGE         \$0         \$0         \$0         \$0         \$0         \$0           290561         CROCKETT TEL CO         \$0         \$0         \$0         \$0         \$0         \$0           290562         DEKALB TEL COOP         \$542,439         \$2,471,748         \$2,094,348         \$523,587         \$523,587         \$523,587         \$523,587           290565         HIGHLAND TEL COOP-TN         \$0         \$0         \$0         \$0         \$0         \$0         \$0           290566         HUMPHREY'S COUNTY         \$0         \$183,087         \$201,588         \$50,397         \$50,397         \$50,397         \$50,397           290567         UNITED INTER-MT-TN         \$0         \$0         \$0         \$0         \$0         \$0         \$0	290552	CENTURYTEL-ADAMSVILL							\$451,758
290557         CENTURY-CLAIBORNE         \$931,424         \$1,209,588         \$1,509,177         \$354,375         \$373,194         \$390,804         \$390,804           290559         CONCORD TEL EXCHANGE         \$0         <									\$0
290559         CONCORD TEL EXCHANGE         \$0         \$									\$0
290561         CROCKETT TEL CO         \$0 <td></td> <td></td> <td></td> <td>. , ,</td> <td>. , ,</td> <td></td> <td>. ,</td> <td></td> <td>\$390,804</td>				. , ,	. , ,		. ,		\$390,804
290562 290565 190566 290566 290567         DEKALB TEL COOP HIGHLAND TEL COOP-TN         \$542,439 0         \$2,471,748 0         \$2,094,348 0         \$523,587 0         \$523,587 0         \$523,587 0         \$523,587 0         \$523,587 0         \$523,587 0         \$				-					\$0 \$0
290565         HIGHLAND TEL COOP-TN         \$0         \$									
290566         HUMPHREY'S COUNTY         \$0         \$183,087         \$201,588         \$50,397         \$50,397         \$50,397         \$50,397         \$0				. , ,	. , ,		. ,		\$523,567 \$0
290567   UNITED INTER-MT-TN				-					\$50,397
290570   LORETTO TEL CO   \$7,683   \$15,108   \$30,324   \$7,581   \$7,581   \$7,581   \$7,581									\$0
	290570	LORETTO TEL CO	\$7,683	\$15,108	\$30,324	\$7,581	\$7,581	\$7,581	\$7,581

Table 3.12 High Cost Loop Payment Projections By Study Area

TENNESSEE CONT.  50 55 \$4,174 \$1,005 \$34,074 \$36,056 \$3,000 \$3,00	Study Area		1998	1999	2000	2000	2000	2000	2000
2000773   DRILLINGTONTEL CO	ID Code	Study Area Name	Total	Total	Total	1st Quarter	2nd Quarter	3rd Quarter	4th Quarter
		TENNESSEE (CONT.)							
290577   CHILDYTEL-COLIEWH	290571		\$0	\$0	\$4.104	\$1.026	\$1.026	\$1.026	\$1,026
									\$362,598
200576   POPICES FIEL CO									\$0
2900767   TELLICOTEL CO	290575		\$1,432,008	\$1,887,756	\$1,684,236	\$418,626	\$418,626	\$423,492	\$423,492
200079   TWIN LAKES TEL COOP	290576	PEOPLES TEL CO	\$0	\$0	\$0	\$0	\$0	\$0	\$0
200888   UTIZENS-VOLUNTEER   SO									\$115,116
299681   UTCO FT N   S0				. ,					\$111,201
290683   WEST TENNESSEE TEL   \$5.700   \$9.4446   \$3.022   \$58,690   \$14,151   \$1,151   \$1,200684   ORNOLLE TEL COOP   \$40,196   \$3.022   \$58,690   \$14,151   \$1,151   \$1,200685   OLIC DBA CITIZENSTN   \$1,300,600   \$1,101,100   \$1,505,022   \$308,823   \$398,823   \$398,823   \$398,823   \$305,055   \$0.0007874   \$1,000									\$32,286
290964    ORKYILLE TEL COOP   549/195   550/292   556,004   514/151   514/151   514/151   514/151   50   50   50   50   50   50   50									\$0
294336   SUC DRA CHIZENS-TIN   S1,380,000   \$1,161,180   \$0 \$ \$0 \$ \$0 \$ \$0 \$ \$0 \$ \$0 \$ \$0 \$									\$5,493 \$14,151
295165   SO. CENTRAL BELL-TN   SO   SO   SO   SO   SO   SO									\$398,823
TOTAL   TEXAS   \$75,837,849   \$73,724,368   \$89,832,119   \$17,264,667   \$17,484,018   \$17,641,702   \$17,442,008   \$44,009   \$14,000   \$160,000   \$167,104   \$50,000   \$50,000   \$50,4770   \$54,770   \$64,770									\$0
440203   BIOSONITEL CO	200.00	00.02	<b>\$</b>	<b>Q</b> 0	Ψ0	Ψ0	Ψ0	Ψ	40
142093   BLOSSOM TEL CO	TOTAL	TEXAS	\$75,837,949	\$73,724,388	\$69,832,119	\$17,264,697	\$17,484,018	\$17,541,702	\$17,541,702
442049 BIGS END TEL CO INC	440425	CAMERON TEL CO TEXAS	\$101,909	\$187,104	\$259,080	\$64,770	\$64,770	\$64,770	\$64,770
442040   BRAZORIA TEL CO				\$0			\$0	\$0	\$0
442043   SACROS TEL COOP INC   \$486,024   \$495,672   \$499,131   \$97,560   \$100,893   \$150,393   \$4204442043   \$442045   \$20441   \$442065   \$2044068   \$514,072   \$497,22   \$49,722   \$42057   \$2044068   \$514,076   \$514,017   \$511,017   \$511,017   \$511,017   \$511,017   \$511,017   \$511,017   \$511,017   \$511,017   \$511,017   \$511,017   \$511,017   \$511,017   \$511,017   \$511,017   \$511,017   \$511,017   \$511,017   \$511,017   \$511,017   \$514,017   \$44,006   \$									\$1,008,906
442063   CORTHIEARS TEL. CO.   \$31,841   \$34,288   \$27,144   \$6.786   \$6.786   \$6.786   \$42066   CAPPOCK TEL. COOP   \$1,976,589   \$2,044,088   \$51,017   \$511,017   \$511,017   \$142057   COLORADO VALLEY TEL   \$1,234,137   \$1,321,236   \$1,363,332   \$409,083   \$409,083   \$409,083   \$442060   COLORADO VALLEY TEL   \$1,234,137   \$1,321,236   \$30,864   \$30,864   \$30,864   \$30,864   \$42060   COLORADO VALLEY TEL   \$1,234,137   \$1,321,236   \$30,864   \$30,864   \$30,864   \$30,864   \$42060   COLORADO VALLEY TEL   \$1,234,137   \$1,321,236   \$30,864   \$30,864   \$30,864   \$30,864   \$42060   COLORADO VALLEY TEL   \$1,234,137   \$1,321,236   \$30,8766   \$74,424   \$74,424   \$442066   COLORADO VALLEY TEL   \$1,134,137   \$1,321,236   \$30,864   \$30,864   \$30,864   \$42066   COLORADO VALLEY TEL   \$1,234,137   \$1,321,236   \$30,766   \$74,424   \$74,424   \$74,426   \$442066   COLORADO VALLEY TEL   \$2,320,134   \$1,208,160   \$1,227   \$1,021,227   \$1									\$434,946
44206  CAP ROCK TEL COOP									\$150,339
44205   CENTRAL TEXAS CO-OP					. ,				\$6,786 \$49,722
442095   COLEMAN COUNTY CO-OP   \$381,442   \$353,876   \$678,924   \$169,731   \$169,731   \$42099   COLORADO VALLEY TEL   \$324,137   \$332,1236   \$163,0332   \$490,908   \$409,908   \$409,908   \$409,908   \$4409,908   \$409,908   \$409,908   \$4409,908   \$409,908   \$409,908   \$4409,909   \$44									\$511,017
442090   COLORADO VALLEY TEL   \$1,234,137   \$1,321,320   \$1,636,332   \$409,083   \$409,083   \$400,083   \$402000   \$206,0796   \$337,266   \$297,566   \$74,424   \$74,424   \$74,424   \$74,424   \$74,426   \$200,087   \$200,097									\$169,731
442060   COMANCHE COUNTY TEL   \$93,641   \$164,172   \$123,456   \$30,864   \$30,864   \$74,426   \$74,4266   \$161,116   \$100,000									\$409,083
442065   COMMUNITY TEL CO				. , ,					\$30,864
442066   CULMEY TEL COOP INC   \$110,848   \$81,228   \$79,716   \$139,292   \$19,929   \$19,929   \$42064   \$42066   DELL'TEL COOP INC   \$3,383,270   \$3,298,148   \$4,084,909   \$1,021,227   \$2,021,021,021,021   \$2,021,021,021   \$2,021,021,021   \$2,021,021,021   \$2,021,021,021   \$2,021,021,021   \$2,021,021,021   \$2,021,021,021   \$2,021,021,021   \$2,021,021,021   \$2,021,021,021   \$2,021,021,021   \$2,021,021,021   \$2,021,021,021   \$2,021,021,021,021   \$2,021,021,021   \$2,021,021,021,021   \$2,021,021,021,021,021,021,021,021,021,02									\$74,424
442066   DELL TEL CO-OP-TX									\$19,929
442090   ELECTRA TELEPHONE CO					. ,				\$303,906
442071   FIVE AREA TELCOOP   NC   \$429,269   \$50,375   \$62,137   \$532,137   \$532,137   \$532,137   \$54,42071   \$700   \$646,762   \$20,866,601   \$345,264   \$308,616   \$108,816   \$108,816   \$97,026   \$420,220   \$420,273   \$600   \$426,269   \$208,560   \$435,264   \$108,816   \$108,816   \$97,026   \$420,230   \$420,273   \$600   \$646,762   \$331,527   \$331,068   \$338,104   \$87,026   \$97,026   \$97,026   \$97,026   \$98,026   \$99,026   \$	442068								\$1,021,227
442071   FIVE AREA TEL CO-OP   4429.269   \$613,740   \$409,260   \$86,601   \$101,613   \$110,523   \$142072   FORT BEND TEL CO   \$546,762   \$238,560   \$435,264   \$108,816   \$108,816   \$108,816   \$108,416   \$442073   \$340,400   \$110,740   \$317,643   \$538,986   \$388,104   \$570,26   \$570,26   \$970,26   \$970,26   \$44208   \$44208   \$163,416   \$44208   \$160,611   \$140,400   \$1594,336   \$158,816   \$158,166   \$158	442069	ELECTRA TELEPHONE CO	\$840,869	\$836,484	\$895,548	\$223,887	\$223,887	\$223,887	\$223,887
442072   PORT BEND TEL CO	442070	ETEX TEL COOP INC	\$1,575,020	\$2,018,496	\$2,128,548	\$532,137	\$532,137	\$532,137	\$532,137
442078   GANADO TELEPHONE CO	442071	FIVE AREA TEL CO-OP	\$429,269	\$613,740	\$409,260	\$86,601	\$101,613	\$110,523	\$110,523
442096   GANADO TELEPHONE CO   \$317.643   \$538,968   \$632.664   \$158,166			\$646,792	\$298,560	\$435,264	\$108,816	\$108,816	\$108,816	\$108,816
442080   GTE SOUTHWEST INC-TX									\$97,026
442098   GLADALUPE VALLEY TEL   \$2.237.371   \$2.219.412   \$52.19.412   \$554.853   \$554.853   \$554.853   \$42084   UTC OF TEXAS INC   \$21.267.144   \$318.813.204   \$318.652.861   \$44.713.77   \$4.681.872   \$34.749.606   \$4.42086   HILL COUNTRY CO-OP   \$1.594.336   \$1.536.780   \$1.417.488   \$354.372									\$158,166
442094   UTC OF TEXAS INC				-					\$0
442098   HILL COUNTRY CO-OP									\$554,853
442090   ALENCO COMMUNICATION   \$906.343   \$880.044   \$820.011   \$220.011   \$220.011   \$242091   \$183.191									\$4,749,606
442091   ETS TEL CO, INC.   \$289,520   \$395,832   \$652,764   \$183,191   \$163,191   \$42093   INDUSTRY TEL CO   \$478,184   \$488,072   \$386,532   \$96,633   \$96,633   \$96,633   \$396,633   \$42097   \$42101   \$24007									\$354,372
442093   INDUSTRY TEL CO									\$220,011 \$163,191
442107   KERRVILLE TEL CO									\$96,633
442101   CENTURYTEL-LK DALLAS   \$1,360,332   \$1,239,888   \$1,088,112   \$272,028   \$272,028   \$272,028   \$42103   LAKE LIVINGSTON TEL   \$524,115   \$575,904   \$500,196   \$125,049   \$125,0									\$24,021
442103   A. WARD TEL EXCHANGE   \$262,294   \$326,820   \$295,224   \$73,806   \$73,806   \$73,806   442104   LAKE LIVINGSTON TEL   \$524,115   \$575,904   \$500,196   \$125,049   \$125,049   \$125,049   \$125,049   \$426,007   \$125,049   \$125,045   \$125,049   \$125,049   \$125,045   \$125,049   \$125,045   \$125,049   \$125,045   \$125,049   \$125,045   \$125,045   \$125,045   \$125									\$272,028
442104   LAKE LIVINGSTON TEL   \$524,115   \$575,904   \$500,196   \$125,049   \$125,049   \$124,049   \$125,049			. , ,				. ,	. ,	\$73,806
442105   LIPAN TEL CO				* /					\$125,049
442109	442105								\$99,297
442112         MID-PLAINS RURAL TEL         \$530,264         \$571,740         \$565,320         \$141,330         \$142,401         \$241,341         \$31,411,342         \$244,413         \$316,52         \$313,6152	442107	LIVINGSTON TEL CO	\$0	\$0	\$0	\$0	\$0	\$0	\$0
442114   CENTEL OF TEXAS   \$3,564,838   \$4,794,720   \$401,982   \$140,820   \$112,716   \$74,223   \$3,42116   \$42116   \$42117   \$822,838   \$983,976   \$947,697   \$223,674   \$241,341   \$241,341   \$42117   \$42117   \$256,862   \$254,820   \$827,952   \$66,163   \$66,163   \$78,813   \$42130   \$PEOPLES TEL COOP - TX   \$1,019,839   \$1,031,004   \$1,031,004   \$257,751   \$257,751   \$257,751   \$42131   \$POKA-LAMBRO TEL COOP   \$751,947   \$507,588   \$544,608   \$136,152   \$136,	442109	LUFKIN-CONROE TEL EX	\$4,865,795	\$4,764,648	\$3,074,088	\$768,522	\$768,522	\$768,522	\$768,522
442116         MUENSTER TEL CORP-TX         \$828,383         \$983,976         \$947,697         \$223,674         \$241,341         \$241,341         \$342117         \$242117         \$256,852         \$254,820         \$287,952         \$65,163         \$65,163         \$78,813         \$342130         \$257,751         \$257,252,85         \$256,4520         \$257,652,852         \$257,651         \$257,252,					\$565,320		\$141,330	\$141,330	\$141,330
442117   CENTURYTEL-PORT ARAN   \$256,852   \$254,820   \$287,952   \$65,163   \$65,163   \$78,813   \$1,042   \$1,04			. , ,						\$74,223
442130         PEOPLES TEL COOP -TX         \$1,019,839         \$1,031,004         \$257,751         \$257,751         \$257,751         \$257,751         \$36,152         \$442131         POKA-LAMBRO TEL COOP         \$751,947         \$507,588         \$544,608         \$136,152         \$136,152         \$36,152         \$42134         RIVIERA TEL CO INC         \$369,788         \$515,433         \$37,972         \$89,493         \$89,493         \$89,493         \$49,493         \$442135         \$50UTHWEST TEXAS TEL         \$1,117,442         \$1,464,060         \$1,426,344         \$356,586         \$356									\$241,341
442131									\$78,813
442134         RIVIERA TEL CO INC         \$369,788         \$515,433         \$357,972         \$89,493         \$89,493         \$89,493         \$42135         \$3000000000000000000000000000000000000			. , ,		. , ,				\$257,751
442135         SOUTHWEST TEXAS TEL         \$1,117,442         \$1,464,060         \$1,426,344         \$356,586         \$366,286         \$366,286         \$36,286         \$36,286				. ,					\$136,152 \$89,493
442140         CENTURYTEL-SAN MARCO         \$852,897         \$780,732         \$897,537         \$196,821         \$229,014         \$235,851         \$342141           442141         SANTA ROSA TEL COOP         \$391,276         \$461,028         \$467,040         \$116,760         \$16,760         \$16,760         \$16,760         \$16,760         \$16,760         \$16,760         \$16,760									\$89,493 \$356,586
442141         SANTA ROSA TEL COOP         \$391,276         \$461,028         \$467,040         \$116,760         \$116,760         \$116,760         \$42143         \$0UTH PLAINS TEL         \$149,873         \$127,992         \$90,852         \$22,713         \$22,712         \$24,021,04         \$398,076         \$99,519					. , ,				\$235,851
442143         SOUTH PLAINS TEL         \$149,873         \$127,992         \$90,852         \$22,713         \$22,713         \$22,713         \$242147         \$100 August 10 Aug									\$116,760
442147         SUGAR LAND TEL CO         \$0         \$0         \$0         \$0         \$0         \$0         \$0         \$0         \$0         \$0         \$0         \$0         \$42150         \$442150         \$436,220         \$409,044         \$398,076         \$99,519         \$96,602         \$67,602         \$67,602         \$67,602         \$67,602         \$67,602         \$67,602         \$67,602         \$67,602         \$67,602         \$67,602         \$67,602         \$67,602         \$67,602         \$61,002,41									\$22,713
442150         TATUM TEL CO         \$436,220         \$409,044         \$398,076         \$99,519         \$99,519         \$99,519           442151         TAYLOR TEL CO-OP INC         \$815,326         \$286,320         \$270,408         \$67,602         \$67,602         \$67,602         \$67,602         \$42153         \$15,326         \$286,320         \$270,408         \$67,602         \$67,60							. ,		\$0
442151         TAYLOR TEL CO-OP INC         \$815,326         \$286,320         \$270,408         \$67,602         \$67,602         \$67,602         \$67,602         \$42153         TEXAS-ALLTEL, INC.         \$2,702,059         \$2,595,936         \$2,861,220         \$715,305         \$									\$99,519
442153         TEXAS-ALLTEL, INC.         \$2,702,059         \$2,595,936         \$2,861,220         \$715,305         \$715,305         \$715,305         \$715,305         \$175,205         \$175,205         \$175,205         \$175,20									\$67,602
442159         VALLEY TEL CO-OP -TX         \$4,326,828         \$3,980,724         \$4,021,104         \$1,005,276         \$1,005,276         \$1,005,276         \$1,005,276         \$4,021,104         \$1,005,276         \$									\$715,305
442166         WEST TEXAS RURAL TEL         \$945,726         \$1,001,499         \$1,256,736         \$314,184         \$314,184         \$314,184         \$314,184         \$42168         WES-TEX TEL CO-OP         \$303,285         \$202,128         \$292,812         \$73,203									\$224,889
442168         WES-TEX TEL CO-OP         \$303,285         \$202,128         \$292,812         \$73,203         \$73,203         \$73,203         \$42170         \$1,170,109         \$1,170,109         \$1,136,340         \$1,212,468         \$303,117 <td></td> <td></td> <td></td> <td></td> <td>. , ,</td> <td></td> <td></td> <td></td> <td>\$1,005,276</td>					. , ,				\$1,005,276
442170         XIT RURAL TEL CO-OP         \$1,170,109         \$1,130,340         \$1,212,468         \$303,117         \$303,1									\$314,184
442262         ENMR TEL COOP-TX         \$0         \$0         \$0         \$0         \$0           TEXAS (CONT.)									\$73,203
TEXAS (CONT.)  445216 SOUTHWESTERN BELL-TX \$0 \$0 \$0 \$0 \$0 \$0 \$0 \$0 \$0 \$0 \$0 \$0 \$0									\$303,117
445216         SOUTHWESTERN BELL-TX         \$0         \$	442262		\$0	\$0	\$0	\$0	\$0	\$0	\$0
449001         W. T. SERVICES, INC         \$0	445010	, ,	0.0	0.0	0.0	0.0	0.0	<b></b>	<b>^</b> -
449002         XIT TELECOM & TECH         \$0<									\$0 \$0
TOTAL UTAH \$2,981,619 \$3,936,468 \$3,907,836 \$976,959 \$976,959 \$976,959 \$502277 CENTRAL UTAH TEL INC \$130,644 \$160,044 \$174,108 \$43,527 \$43,527 \$43,527 \$502278 EMERY TELEPHONE \$0 \$24,816 \$0 \$0 \$0 \$0 \$0		T							\$0 \$0
502277         CENTRAL UTAH TEL INC         \$130,644         \$160,044         \$174,108         \$43,527         \$43,527         \$43,527         \$02278         EMERY TELEPHONE         \$0         \$0         \$0         \$0         \$0         \$0	449002	ATT TELECONI & TECH	\$0	\$0	Φ0	Φ0	Φ0	Φ0	\$0
502277         CENTRAL UTAH TEL INC         \$130,644         \$160,044         \$174,108         \$43,527         \$43,527         \$43,527         \$02278         EMERY TELEPHONE         \$0         \$0         \$0         \$0         \$0         \$0	TOTAL	UTAH	\$2 981 619	\$3 936 468	\$3,907,836	\$976 959	\$976 959	\$976 959	\$976,959
502278 EMERY TELEPHONE \$0 \$24,816 \$0 \$0 \$0 \$0 \$0									\$43,527
									\$0
002219  GOINNISON IELCO		GUNNISON TEL CO	\$0	\$0	\$0	\$0	\$0	\$0	\$0

Table 3.12 High Cost Loop Payment Projections By Study Area

Study Area		1998	1999	2000	2000	2000	2000	2000
ID Code	Study Area Name	Total	Total	Total	1st Quarter	2nd Quarter	3rd Quarter	4th Quarter
502282	MANTI TEL CO	\$0	\$0	\$0	\$0	\$0	\$0	\$(
502283	SKYLINE TELECOM	\$19,241	\$0	\$0	\$0	\$0	\$0	\$
502284	BEEHIVE TEL CO - UT	\$375,800	\$52,488	\$138,888	\$34,722	\$34,722	\$34,722	\$34,72
502286	SOUTH CENTRAL UTAH	\$52,053	\$367,056	\$356,388	\$89,097	\$89,097	\$89,097	\$89,09
502287	UINTAH BASIN TEL	\$774,379	\$962,844	\$875,664	\$218,916	\$218,916	\$218,916	\$218,91
502288	ALL WEST COMM-UT	\$203,345	\$204,132	\$216,504	\$54,126	\$54,126	\$54,126	\$54,12
503032	BEAR LAKE COMM	\$79,310	\$112,068	\$105,948	\$26,487	\$26,487	\$26,487	\$26,48
504429	CITIZENS TELECOM-UT	\$1,176,636	\$1,900,116	\$1,808,676	\$452,169	\$452,169	\$452,169	\$452,16
504449	NAVAJO COMMUN-UT	\$170,211	\$152,904	\$231,660	\$57,915	\$57,915	\$57,915	\$57,91
505107	U S WEST, INC UT	\$0	\$0	\$0	\$0	\$0	\$0	\$
TOTAL	VERMONT	\$4,144,186	\$4,274,688	\$3,728,442	\$963,285	\$956,583	\$904,287	\$904,28
140053	FRANKLIN TEL CO - VT	\$3,483	\$12.624	\$14,424	\$3,606	\$3,606	\$3,606	\$3,60
140058	LUDLOW TEL CO	\$0	\$0	\$0	\$0	\$0	\$0	\$
140061	NORTHFIELD TEL CO	\$0	\$13,836	\$19,671	\$4,416	\$5,085	\$5,085	\$5,08
140062	PERKINSVILLE TEL CO	\$79,535	\$72,072	\$14,736	\$3,684	\$3,684	\$3,684	\$3,68
140064	SHOREHAM TEL CO INC.	\$44,375	\$77,844	\$87,612	\$21,903	\$21,903	\$21,903	\$21,90
140068	TOPSHAM TEL CO	\$9,266	\$11,424	\$5,256	\$1,314	\$1,314	\$1,314	\$1,31
140069	WAITSFIELD/FAYSTON	\$667,399	\$1,130,736	\$1,289,184	\$322,296	\$322,296	\$322,296	\$322,29
143331	NORTHLAND TEL. CO-VT	\$596,147	\$547,800	\$920,208	\$220,512	\$220,512	\$239,592	\$239,59
145115	NEW ENGLAND TEL-VT	\$1,943,441	\$1,362,792	\$331,791	\$124,164	\$116,793	\$45,417	\$45,41
147332	VERMONT TEL. CO-VT	\$800,539	\$1,045,560	\$1,045,560	\$261,390	\$261,390	\$261,390	\$261,39
TOTAL	VIRGIN ISLANDS	\$11,315,559	\$15,871,584	\$16,946,640	\$4,236,660	\$4,236,660	\$4,236,660	\$4,236,66
643300	VIRGIN ISLANDS TEL	\$11,315,559	\$15,871,584	\$16,946,640	\$4,236,660	\$4,236,660	\$4,236,660	\$4,236,66
TOTAL	VIRGINIA AMELIA TEL CORP	\$4,780,376 \$436,711	\$4,687,887	\$4,368,888	\$953,760 \$147,330	\$1,201,122 \$1,47,330	\$1,107,003 \$1,47,330	\$1,107,003 \$147,33
190217 190219	BUGGS ISLAND COOP	\$436,711 \$0	\$560,253 \$0	\$589,320 \$0	\$147,330 \$0	\$147,330 \$0	\$147,330 \$0	\$147,33 \$
190219	BURKE'S GARDEN TEL	\$22,054	\$15,024	\$15,192	\$3,798	\$3,798	\$3,798	φ \$3,79
190225	CITIZENS TEL COOP	\$0	\$0	\$0	\$0	\$0,790	\$0 \$0	Ψ5,75
190226	CLIFTON FORGE WAYNES	\$0	\$0 \$0	\$0	\$0 \$0	\$0 \$0	\$0	\$
190233	CONTEL VA DBA GTE VA	\$280,447	\$0	\$0	\$0	\$0	\$0	\$
190236	NORTH RIVER TEL COOP	\$2,466	\$7,356	\$9,696	\$2,424	\$2,424	\$2,424	\$2,42
190237	HIGHLAND TEL COOP	\$47,463	\$36,156	\$39,984	\$9,996	\$9,996	\$9,996	\$9,99
190238	MT GROVE-WILLIAMSVIL	\$108,447	\$47,532	\$52,176	\$13,044	\$13,044	\$13,044	\$13,04
190239	NEW HOPE TEL CO - VA	\$3,006	\$9,792	\$12,012	\$3,003	\$3,003	\$3,003	\$3,00
190243	PEMBROKE TEL COOP	\$0	\$0	\$0	\$0	\$0	\$0	\$
190244	PEOPLES MUTUAL TEL	\$0	\$0	\$0	\$0	\$0	\$0	\$
190248	SCOTT COUNTY COOP	\$14,886	\$45,876	\$64,332	\$16,083	\$16,083	\$16,083	\$16,08
190249	ROANOKE & BOTETOURT	\$531,276	\$749,580	\$705,312	\$176,328	\$176,328	\$176,328	\$176,32
190250	SHENANDOAH TEL CO	\$0	\$0	\$0	\$0	\$0	\$0	\$1
190253	VIRGINIA TEL CO	\$0	\$0	\$0	\$0	\$0	\$0	\$
190254	CENTEL OF VIRGINIA	\$1,395,827	\$1,184,748	\$1,457,808	\$225,990	\$473,352	\$379,233	\$379,23
190479 190567	GTE SOUTH INC VA	\$1,586,104 \$0	\$1,650,516 \$0	\$1,089,876	\$272,469	\$272,469	\$272,469 \$0	\$272,469 \$0
190567	UNITED INTER-MT-VA NEW CASTLE TEL. CO.	\$351,690	\$381,054	\$0 \$333,180	\$0 \$83,295	\$0 \$83,295	\$83,295	\$83,29
195029	C & P TEL CO OF VA	\$351,690	\$361,054 \$0	\$333,160 \$0	\$63,295 \$0	\$63,∠95 \$0	\$63,295 \$0	\$03,29 \$
1000-10	0 41 122 00 01 171	Ψ0	ΨΟ	ΨΟ	ΨΟ	ΨΟ	ΨΟ	Ψ
TOTAL	WASHINGTON	\$23,442,891	\$23,979,768	\$23,499,126	\$5,856,180	\$5,863,488	\$5,889,729	\$5,889,72
522400	UTC OF THE NW-WA	\$1,249,035	\$1,181,616	\$240,624	\$47,970	\$47,970	\$72,342	\$72,34
522404	ASOTIN TEL - WA	\$258,950	\$299,712	\$230,160 \$14,547,288	\$57,540	\$57,540	\$57,540	\$57,54
522408 522410	CENTURYTEL-WASHINGTO CENTURYTEL-COWICHE	\$14,971,325 \$137,011	\$14,547,288 \$288,321	\$14,547,266 \$151,956	\$3,636,822 \$37,989	\$3,636,822 \$37,989	\$3,636,822 \$37,989	\$3,636,82 \$37,98
522410	ELLENSBURG TEL CO	\$137,011	\$200,321	\$933,444	\$233.361	\$233,361	\$233,361	\$233.36
	GTE NORTHWEST INC-WA	\$399,272	\$0 \$0	\$933,444 \$0	\$233,361 \$0	\$233,361 \$0	\$233,361	\$233,36 \$
0ZZ41h			\$4,512	\$10,908	\$2,727	\$2,727	\$2,727	\$2,72
522416 522417		\$5.918	Ψ.,∪.∠	+ . 0,000	~-,·-/	Ψ-,·-/		
522416 522417 522418	HAT ISLAND TEL CO PEND OREILLE TEL.	\$5,918 \$0	\$773.256	\$750,912	\$187,728	\$187.728	\$187.728	\$187.72
522417	HAT ISLAND TEL CO		\$773,256 \$179,184	\$750,912 \$177,780	\$187,728 \$44,445	\$187,728 \$44,445	\$187,728 \$44,445	
522417 522418	HAT ISLAND TEL CO PEND OREILLE TEL.	\$0		, .	. ,			\$44,44
522417 522418 522419	HAT ISLAND TEL CO PEND OREILLE TEL. HOOD CANAL TEL CO	\$0 \$166,294	\$179,184	\$177,780	\$44,445	\$44,445	\$44,445	\$44,44 \$144,67
522417 522418 522419 522423	HAT ISLAND TEL CO PEND OREILLE TEL. HOOD CANAL TEL CO INLAND TEL CO -WA	\$0 \$166,294 \$587,277	\$179,184 \$605,760	\$177,780 \$578,688	\$44,445 \$144,672	\$44,445 \$144,672	\$44,445 \$144,672	\$44,44 \$144,67 \$111,27
522417 522418 522419 522423 522426	HAT ISLAND TEL CO PEND OREILLE TEL. HOOD CANAL TEL CO INLAND TEL CO -WA KALAMA TEL CO LEWIS RIVER TEL CO MCDANIEL TEL CO	\$0 \$166,294 \$587,277 \$386,967	\$179,184 \$605,760 \$375,648	\$177,780 \$578,688 \$445,092	\$44,445 \$144,672 \$111,273	\$44,445 \$144,672 \$111,273	\$44,445 \$144,672 \$111,273	\$44,44 \$144,67 \$111,27 \$23,01
522417 522418 522419 522423 522426 522427 522430	HAT ISLAND TEL CO PEND OREILLE TEL. HOOD CANAL TEL CO INLAND TEL CO -WA KALAMA TEL CO LEWIS RIVER TEL CO MCDANIEL TEL CO WASHINGTON (CONT.)	\$0 \$166,294 \$587,277 \$386,967 \$0 \$2,004	\$179,184 \$605,760 \$375,648 \$170,175 \$0	\$177,780 \$578,688 \$445,092 \$87,660 \$0	\$44,445 \$144,672 \$111,273 \$20,481 \$0	\$44,445 \$144,672 \$111,273 \$21,147 \$0	\$44,445 \$144,672 \$111,273 \$23,016 \$0	\$44,44 \$144,67 \$111,27 \$23,01
522417 522418 522419 522423 522426 522427 522430	HAT ISLAND TEL CO PEND OREILLE TEL. HOOD CANAL TEL CO INLAND TEL CO -WA KALAMA TEL CO LEWIS RIVER TEL CO MCDANIEL TEL CO WASHINGTON (CONT.) MASHELL TELECOM INC	\$0 \$166,294 \$587,277 \$386,967 \$0 \$2,004	\$179,184 \$605,760 \$375,648 \$170,175 \$0	\$177,780 \$578,688 \$445,092 \$87,660 \$0	\$44,445 \$144,672 \$111,273 \$20,481 \$0	\$44,445 \$144,672 \$111,273 \$21,147 \$0 \$211,836	\$44,445 \$144,672 \$111,273 \$23,016 \$0 \$211,836	\$44,44 \$144,67 \$111,27 \$23,01 \$ \$211,83
522417 522418 522419 522423 522426 522427 522430 522431 522437	HAT ISLAND TEL CO PEND OREILLE TEL. HOOD CANAL TEL CO INLAND TEL CO -WA KALAMA TEL CO LEWIS RIVER TEL CO MCDANIEL TEL CO WASHINGTON (CONT.) MASHELL TELECOM INC PIONEER TEL CO	\$166,294 \$587,277 \$386,967 \$0 \$2,004 \$650,678 \$150,821	\$179,184 \$605,760 \$375,648 \$170,175 \$0 \$687,816 \$178,872	\$177,780 \$578,688 \$445,092 \$87,660 \$0 \$847,344 \$210,612	\$44,445 \$144,672 \$111,273 \$20,481 \$0 \$211,836 \$52,653	\$44,445 \$144,672 \$111,273 \$21,147 \$0 \$211,836 \$52,653	\$44,445 \$144,672 \$111,273 \$23,016 \$0 \$211,836 \$52,653	\$44,44 \$144,67 \$111,27 \$23,01 \$ \$211,83 \$52,65
522417 522418 522419 522423 522426 522427 522430	HAT ISLAND TEL CO PEND OREILLE TEL. HOOD CANAL TEL CO INLAND TEL CO -WA KALAMA TEL CO LEWIS RIVER TEL CO MCDANIEL TEL CO WASHINGTON (CONT.) MASHELL TELECOM INC	\$0 \$166,294 \$587,277 \$386,967 \$0 \$2,004	\$179,184 \$605,760 \$375,648 \$170,175 \$0	\$177,780 \$578,688 \$445,092 \$87,660 \$0	\$44,445 \$144,672 \$111,273 \$20,481 \$0	\$44,445 \$144,672 \$111,273 \$21,147 \$0 \$211,836	\$44,445 \$144,672 \$111,273 \$23,016 \$0 \$211,836	\$44,44 \$144,67 \$111,27 \$23,01 \$ \$211,83 \$52,65 \$19,48
522417 522418 522419 522423 522426 522427 522430 522431 522437 522442	HAT ISLAND TEL CO PEND OREILLE TEL. HOOD CANAL TEL CO INLAND TEL CO -WA KALAMA TEL CO LEWIS RIVER TEL CO MCDANIEL TEL CO WASHINGTON (CONT.) MASHELL TELECOM INC PIONEER TEL CO ST JOHN TEL CO	\$0 \$166,294 \$587,277 \$386,967 \$0 \$2,004 \$650,678 \$150,821 \$95,749	\$179,184 \$605,760 \$375,648 \$170,175 \$0 \$687,816 \$178,872 \$87,540	\$177,780 \$578,688 \$445,092 \$87,660 \$0 \$847,344 \$210,612 \$77,940	\$44,445 \$144,672 \$111,273 \$20,481 \$0 \$211,836 \$52,653 \$19,485	\$44,445 \$144,672 \$111,273 \$21,147 \$0 \$211,836 \$52,653 \$19,485	\$44,445 \$144,672 \$111,273 \$23,016 \$0 \$211,836 \$52,653 \$19,485	\$187,72 \$44,44 \$144,67 \$111,27 \$23,01 \$ \$211,83 \$52,65 \$19,48 \$109,71 \$163,91
522417 522418 522419 522423 522426 522427 522430 522431 522437 522442 522446	HAT ISLAND TEL CO PEND OREILLE TEL. HOOD CANAL TEL CO INLAND TEL CO -WA KALAMA TEL CO LEWIS RIVER TEL CO MCDANIEL TEL CO WASHINGTON (CONT.) MASHELL TELECOM INC PIONEER TEL CO ST JOHN TEL CO TENINO TELEPHONE CO	\$166,294 \$587,277 \$386,967 \$0 \$2,004 \$650,678 \$150,821 \$95,749 \$211,075	\$179,184 \$605,760 \$375,648 \$170,175 \$0 \$687,816 \$178,872 \$87,540 \$416,976	\$177,780 \$578,688 \$445,092 \$87,660 \$0 \$847,344 \$210,612 \$77,940 \$438,840	\$44,445 \$144,672 \$111,273 \$20,481 \$0 \$211,836 \$52,653 \$19,485 \$109,710	\$44,445 \$144,672 \$111,273 \$21,147 \$0 \$211,836 \$52,653 \$19,485 \$109,710	\$44,445 \$144,672 \$111,273 \$23,016 \$0 \$211,836 \$52,653 \$19,485 \$109,710	\$44,44 \$144,67 \$111,27 \$23,01 \$ \$211,83 \$52,65 \$19,48 \$109,71
522417 522418 522419 522423 522426 522427 522430 522431 522437 522442 522446 522447	HAT ISLAND TEL CO PEND OREILLE TEL. HOOD CANAL TEL CO INLAND TEL CO -WA KALAMA TEL CO LEWIS RIVER TEL CO MCDANIEL TEL CO WASHINGTON (CONT.) MASHELL TELECOM INC PIONEER TEL CO ST JOHN TEL CO TENINO TELEPHONE CO TOLEDO TELEPHONE CO	\$0 \$166,294 \$587,277 \$386,967 \$0 \$2,004 \$650,678 \$150,821 \$95,749 \$211,075 \$368,550	\$179,184 \$605,760 \$375,648 \$170,175 \$0 \$687,816 \$178,872 \$87,540 \$416,976 \$593,028	\$177,780 \$578,688 \$445,092 \$87,660 \$0 \$847,344 \$210,612 \$77,940 \$438,840 \$655,644	\$44,445 \$144,672 \$111,273 \$20,481 \$0 \$211,836 \$52,653 \$19,485 \$109,710 \$163,911	\$44,445 \$144,672 \$111,273 \$21,147 \$0 \$211,836 \$52,653 \$19,485 \$109,710 \$163,911	\$44,445 \$144,672 \$111,273 \$23,016 \$0 \$211,836 \$52,653 \$19,485 \$109,710 \$163,911	\$44,44 \$144,67 \$111,27 \$23,01 \$ \$211,83 \$52,65 \$19,48 \$109,71 \$163,91
522417 522418 522419 522423 522426 522427 522430 522431 522437 522442 522446 522447 522449	HAT ISLAND TEL CO PEND OREILLE TEL. HOOD CANAL TEL CO INLAND TEL CO -WA KALAMA TEL CO LEWIS RIVER TEL CO MCDANIEL TEL CO WASHINGTON (CONT.) MASHELL TELECOM INC PIONEER TEL CO ST JOHN TEL CO TENINO TELEPHONE CO TOLEDO TELEPHONE CO CONTEL NW DBA GTE-WA	\$166,294 \$587,277 \$386,967 \$0 \$2,004 \$650,678 \$150,821 \$95,749 \$211,075 \$368,550 \$1,405,629	\$179,184 \$605,760 \$375,648 \$170,175 \$0 \$687,816 \$178,872 \$87,540 \$416,976 \$593,028 \$429,036	\$177,780 \$578,688 \$445,092 \$87,660 \$0 \$847,344 \$210,612 \$77,940 \$438,840 \$655,644	\$44,445 \$144,672 \$111,273 \$20,481 \$0 \$211,836 \$52,653 \$19,485 \$109,710 \$163,911 \$0	\$44,445 \$144,672 \$111,273 \$21,147 \$0 \$211,836 \$52,653 \$19,485 \$109,710 \$163,911 \$0	\$44,445 \$144,672 \$111,273 \$23,016 \$0 \$211,836 \$52,653 \$19,485 \$109,710 \$163,911	\$44,44 \$144,67 \$111,27 \$23,01 \$211,83 \$52,65 \$19,48 \$109,71 \$163,91 \$235,57
522417 522418 522419 522423 522426 522427 522430 522431 522437 522437 522446 522447 522449 522451	HAT ISLAND TEL CO PEND OREILLE TEL. HOOD CANAL TEL CO INLAND TEL CO -WA KALAMA TEL CO LEWIS RIVER TEL CO MCDANIEL TEL CO WASHINGTON (CONT.) MASHELL TELECOM INC PIONEER TEL CO ST JOHN TEL CO TENINO TELEPHONE CO TOLEDO TELEPHONE CO CONTEL NW DBA GTE-WA WESTERN WAHKIAKUM	\$0 \$166,294 \$587,277 \$386,967 \$0 \$2,004 \$650,678 \$150,821 \$95,749 \$211,075 \$368,550 \$1,405,629 \$861,899	\$179,184 \$605,760 \$375,648 \$170,175 \$0 \$687,816 \$178,872 \$87,540 \$416,976 \$593,028 \$429,036 \$971,040	\$177,780 \$578,688 \$445,092 \$87,660 \$0 \$847,344 \$210,612 \$77,940 \$438,840 \$655,644 \$0 \$935,646	\$44,445 \$144,672 \$111,273 \$20,481 \$0 \$211,836 \$52,653 \$19,485 \$109,710 \$163,911 \$0 \$228,930	\$44,445 \$144,672 \$111,273 \$21,147 \$0 \$211,836 \$52,653 \$19,485 \$109,710 \$163,911 \$0 \$235,572	\$44,445 \$144,672 \$111,273 \$23,016 \$0 \$211,836 \$52,653 \$19,485 \$109,710 \$163,911 \$0 \$235,572	\$44,44 \$144,67 \$111,27 \$23,01 \$ \$211,83 \$52,65 \$19,48 \$109,71 \$163,91 \$235,57 \$446,23
522417 522418 522419 522423 522426 522427 522430 522437 522443 522447 522442 522447 522449 522451 522451 522453 522453 522453	HAT ISLAND TEL CO PEND OREILLE TEL. HOOD CANAL TEL CO INLAND TEL CO -WA KALAMA TEL CO LEWIS RIVER TEL CO MCDANIEL TEL CO WASHINGTON (CONT.)  MASHELL TELECOM INC PIONEER TEL CO ST JOHN TEL CO TENINO TELEPHONE CO TOLEDO TELEPHONE CO CONTEL NW DBA GTE-WA WESTERN WAHKIAKUM WHIDBEY TEL CO. YELM TELEPHONE CO U S WEST, INC WA	\$166,294 \$587,277 \$386,967 \$0 \$2,004 \$650,678 \$150,821 \$95,749 \$211,075 \$368,550 \$1,405,629 \$861,899 \$1,034,348 \$500,090	\$179,184 \$605,760 \$375,648 \$170,175 \$0 \$687,816 \$178,872 \$87,540 \$416,976 \$593,028 \$429,036 \$971,040 \$1,630,080 \$559,908 \$0	\$177,780 \$578,688 \$445,092 \$87,660 \$0 \$847,344 \$210,612 \$77,940 \$438,840 \$655,644 \$0 \$935,646 \$1,784,952 \$393,636 \$0	\$44,445 \$144,672 \$111,273 \$20,481 \$0 \$211,836 \$52,653 \$119,485 \$109,710 \$163,911 \$0 \$228,930 \$446,238 \$98,409 \$0	\$44,445 \$144,672 \$111,273 \$21,147 \$0 \$211,836 \$52,653 \$19,485 \$109,710 \$163,911 \$0 \$235,572 \$446,238 \$98,409 \$0	\$44,445 \$144,672 \$111,273 \$23,016 \$0 \$211,836 \$52,653 \$19,485 \$109,710 \$163,911 \$0 \$235,572 \$446,238 \$98,409 \$0	\$44,44 \$144,67 \$111,27 \$23,01 \$211,83 \$52,65 \$19,48 \$109,71 \$163,91 \$235,57 \$446,23 \$98,40
522417 522418 522419 522423 522426 522427 522430 522437 522442 522442 522442 522445 522445 522445 522453 522453 522453 522453	HAT ISLAND TEL CO PEND OREILLE TEL. HOOD CANAL TEL CO INLAND TEL CO -WA KALAMA TEL CO LEWIS RIVER TEL CO MCDANIEL TEL CO WASHINGTON (CONT.) MASHELL TELECOM INC PIONEER TEL CO ST JOHN TEL CO TENINO TELEPHONE CO TOLEDO TELEPHONE CO CONTEL NW DBA GTE-WA WESTERN WAHKIAKUM WHIDBEY TEL CO. YELM TELEPHONE CO	\$0 \$166,294 \$587,277 \$386,967 \$0 \$2,004 \$650,678 \$150,821 \$95,749 \$211,075 \$368,550 \$1,405,629 \$861,899 \$1,034,348 \$500,090 \$0	\$179,184 \$605,760 \$375,648 \$170,175 \$0 \$687,816 \$178,872 \$87,540 \$416,976 \$593,028 \$429,036 \$971,040 \$1,630,080 \$559,908	\$177,780 \$578,688 \$445,092 \$87,660 \$0 \$847,344 \$210,612 \$77,940 \$438,840 \$655,644 \$0 \$935,646 \$1,784,952 \$393,636	\$44,445 \$144,672 \$111,273 \$20,481 \$0 \$211,836 \$52,653 \$19,485 \$109,710 \$163,911 \$0 \$228,930 \$446,238 \$98,409	\$44,445 \$144,672 \$111,273 \$21,147 \$0 \$211,836 \$52,653 \$19,485 \$109,710 \$163,911 \$0 \$235,572 \$446,238 \$98,409	\$44,445 \$144,672 \$111,273 \$23,016 \$0 \$211,836 \$52,653 \$19,485 \$109,710 \$163,911 \$0 \$235,572 \$446,238 \$98,409	\$44,44 \$144,67 \$111,27 \$23,01 \$211,83 \$52,65 \$19,48 \$109,71 \$163,91 \$235,57 \$446,23 \$98,40
522417 522418 522418 522426 522427 522430 522437 522437 522442 522446 522446 522451 522452 522451 522452 522451 522452 522453 522453 5229001 529002	HAT ISLAND TEL CO PEND OREILLE TEL. HOOD CANAL TEL CO INLAND TEL CO -WA KALAMA TEL CO LEWIS RIVER TEL CO MCDANIEL TEL CO WASHINGTON (CONT.) MASHELL TELECOM INC PIONEER TEL CO ST JOHN TEL CO TENINO TELEPHONE CO TOLEDO TELEPHONE CO CONTEL NW DBA GTE-WA WESTERN WAHKIAKUM WHIDBEY TEL CO. YELM TELEPHONE CO U S WEST, INC WA MCDANIEL CELLULAR TEL MCDANIEL CELLULAR TEL	\$0 \$166,294 \$587,277 \$386,967 \$0 \$2,004 \$650,678 \$150,821 \$95,749 \$211,075 \$368,550 \$1,405,629 \$861,899 \$1,034,348 \$500,090 \$0 \$0	\$179,184 \$605,760 \$375,648 \$170,175 \$0 \$687,816 \$178,872 \$87,540 \$416,976 \$593,028 \$429,036 \$971,040 \$1,630,080 \$559,908 \$0	\$177,780 \$578,688 \$445,092 \$87,660 \$0 \$8445,092 \$87,660 \$0 \$210,612 \$77,940 \$438,840 \$655,644 \$0 \$935,646 \$1,784,952 \$393,636 \$0 \$0 \$0	\$44,445 \$144,672 \$111,273 \$20,481 \$0 \$211,836 \$52,653 \$19,485 \$109,710 \$163,911 \$0 \$228,930 \$446,238 \$98,409 \$0 \$0 \$0	\$44,445 \$144,672 \$111,273 \$21,147 \$0 \$211,836 \$52,653 \$19,485 \$109,710 \$163,911 \$0 \$235,572 \$446,238 \$98,409 \$0 \$0 \$0	\$44,445 \$144,672 \$111,273 \$23,016 \$0 \$211,836 \$52,653 \$19,485 \$109,710 \$163,911 \$0 \$235,572 \$446,238 \$98,409 \$0 \$0 \$0	\$44,44 \$144,67 \$111,27 \$23,01 \$211,83 \$52,65 \$19,48 \$109,71 \$163,91 \$235,57 \$446,23 \$98,44
522417 522418 522419 522423 522426 522427 522430 522437 522442 522446 522446 522445 522452 522452 522453 52561 529001 529002 529003	HAT ISLAND TEL CO PEND OREILLE TEL. HOOD CANAL TEL CO INLAND TEL CO -WA KALAMA TEL CO LEWIS RIVER TEL CO MCDANIEL TEL CO WASHINGTON (CONT.) MASHELL TELECOM INC PIONEER TEL CO ST JOHN TEL CO TENINO TELEPHONE CO TOLEDO TELEPHONE CO CONTEL NW DBA GTE-WA WESTERN WAHKIAKUM WHIDBEY TEL CO. YELM TELEPHONE CO U S WEST, INC WA MCDANIEL CELLULAR TEL MCDANIEL CELLULAR TEL YAKIMA MSA LTD	\$0 \$166,294 \$587,277 \$386,967 \$0 \$2,004 \$650,678 \$150,821 \$95,749 \$211,075 \$368,550 \$1,405,629 \$861,899 \$1,034,348 \$500,090 \$0 \$0 \$0	\$179,184 \$605,760 \$375,648 \$170,175 \$0 \$687,816 \$178,872 \$87,540 \$416,976 \$593,028 \$429,036 \$971,040 \$1,630,080 \$559,908 \$0 \$0 \$0	\$177,780 \$578,688 \$445,092 \$87,660 \$0 \$847,344 \$210,612 \$77,940 \$438,840 \$655,644 \$0 \$935,646 \$1,784,952 \$393,636 \$0 \$0 \$0	\$44,445 \$144,672 \$111,273 \$20,481 \$0 \$211,836 \$52,653 \$19,485 \$109,710 \$163,911 \$0 \$228,930 \$446,238 \$98,409 \$0 \$0 \$0	\$44,445 \$144,672 \$111,273 \$21,147 \$0 \$211,836 \$52,653 \$19,485 \$109,710 \$163,911 \$0 \$235,572 \$446,238 \$98,409 \$0 \$0 \$0	\$44,445 \$144,672 \$111,273 \$23,016 \$0 \$211,836 \$52,653 \$19,485 \$109,710 \$163,911 \$0 \$235,572 \$446,238 \$98,409 \$0 \$0 \$0	\$44,44 \$144,67 \$111,27 \$23,01 \$ \$211,83 \$52,65 \$19,48 \$109,71 \$163,91 \$235,57 \$446,23 \$98,40
522417 522418 522418 522423 522426 522427 522430 522437 522442 522446 522446 522449 522451 522452 522453 522453 522453 52265161 529002	HAT ISLAND TEL CO PEND OREILLE TEL. HOOD CANAL TEL CO INLAND TEL CO -WA KALAMA TEL CO LEWIS RIVER TEL CO MCDANIEL TEL CO WASHINGTON (CONT.) MASHELL TELECOM INC PIONEER TEL CO ST JOHN TEL CO TENINO TELEPHONE CO TOLEDO TELEPHONE CO CONTEL NW DBA GTE-WA WESTERN WAHKIAKUM WHIDBEY TEL CO. YELM TELEPHONE CO U S WEST, INC WA MCDANIEL CELLULAR TEL MCDANIEL CELLULAR TEL	\$0 \$166,294 \$587,277 \$386,967 \$0 \$2,004 \$650,678 \$150,821 \$95,749 \$211,075 \$368,550 \$1,405,629 \$861,899 \$1,034,348 \$500,090 \$0 \$0	\$179,184 \$605,760 \$375,648 \$170,175 \$0 \$687,816 \$178,872 \$87,540 \$416,976 \$593,028 \$429,036 \$971,040 \$1,630,080 \$559,908 \$0 \$0	\$177,780 \$578,688 \$445,092 \$87,660 \$0 \$8445,092 \$87,660 \$0 \$210,612 \$77,940 \$438,840 \$655,644 \$0 \$935,646 \$1,784,952 \$393,636 \$0 \$0 \$0	\$44,445 \$144,672 \$111,273 \$20,481 \$0 \$211,836 \$52,653 \$19,485 \$109,710 \$163,911 \$0 \$228,930 \$446,238 \$98,409 \$0 \$0 \$0	\$44,445 \$144,672 \$111,273 \$21,147 \$0 \$211,836 \$52,653 \$19,485 \$109,710 \$163,911 \$0 \$235,572 \$446,238 \$98,409 \$0 \$0 \$0	\$44,445 \$144,672 \$111,273 \$23,016 \$0 \$211,836 \$52,653 \$19,485 \$109,710 \$163,911 \$0 \$235,572 \$446,238 \$98,409 \$0 \$0 \$0	\$44,44 \$144,67 \$111,27 \$23,01 \$ \$211,83 \$52,65 \$19,48 \$109,71 \$163,91 \$235,57 \$446,23 \$98,40
522417 522418 522419 522423 522426 522427 522430 522437 522442 522446 522447 522449 522452 522452 522453 5256161 529001 529002 529003	HAT ISLAND TEL CO PEND OREILLE TEL. HOOD CANAL TEL CO INLAND TEL CO -WA KALAMA TEL CO LEWIS RIVER TEL CO MCDANIEL TEL CO WASHINGTON (CONT.) MASHELL TELECOM INC PIONEER TEL CO ST JOHN TEL CO TENINO TELEPHONE CO TOLEDO TELEPHONE CO CONTEL NW DBA GTE-WA WESTERN WAHKIAKUM WHIDBEY TEL CO. YELM TELEPHONE CO U S WEST, INC WA MCDANIEL CELLULAR TEL MCDANIEL CELLULAR TEL YAKIMA MSA LTD	\$0 \$166,294 \$587,277 \$386,967 \$0 \$2,004 \$650,678 \$150,821 \$95,749 \$211,075 \$368,550 \$1,405,629 \$861,899 \$1,034,348 \$500,090 \$0 \$0 \$0	\$179,184 \$605,760 \$375,648 \$170,175 \$0 \$687,816 \$178,872 \$87,540 \$416,976 \$593,028 \$429,036 \$971,040 \$1,630,080 \$559,908 \$0 \$0 \$0	\$177,780 \$578,688 \$445,092 \$87,660 \$0 \$847,344 \$210,612 \$77,940 \$438,840 \$655,644 \$0 \$935,646 \$1,784,952 \$393,636 \$0 \$0 \$0	\$44,445 \$144,672 \$111,273 \$20,481 \$0 \$211,836 \$52,653 \$19,485 \$109,710 \$163,911 \$0 \$228,930 \$446,238 \$98,409 \$0 \$0 \$0	\$44,445 \$144,672 \$111,273 \$21,147 \$0 \$211,836 \$52,653 \$19,485 \$109,710 \$163,911 \$0 \$235,572 \$446,238 \$98,409 \$0 \$0 \$0	\$44,445 \$144,672 \$111,273 \$23,016 \$0 \$211,836 \$52,653 \$19,485 \$109,710 \$163,911 \$0 \$235,572 \$446,238 \$98,409 \$0 \$0 \$0	\$44,44 \$144,67 \$111,27 \$23,01 \$211,83 \$52,65 \$19,48 \$109,71 \$163,91 \$235,57 \$446,23 \$98,40

Table 3.12 High Cost Loop Payment Projections By Study Area

Study Area		1998	1999	2000	2000	2000	2000	2000
ID Code	Study Area Name	Total	Total	Total	1st Quarter	2nd Quarter	3rd Quarter	4th Quarter
200257	SPRUCE KNOB SENECA	\$2,511	\$7,236	\$10,152	\$2,538	\$2,538	\$2,538	\$2,53
200258	BRIDGES/WAR TELECOM	\$0	\$0	\$0	\$0	\$0	\$0	\$
200259	HARDY TELECOM	\$851,389	\$1,150,836	\$916,800	\$229,200	\$229,200	\$229,200	\$229,20
200267	ARMSTRONG TEL. CO.	\$260,572	\$310,968	\$364,764	\$91,191	\$91,191	\$91,191	\$91,19
200271	CITIZENS-MT. STATE	\$4,997,867	\$5,023,968	\$4,808,172	\$1,202,043	\$1,202,043	\$1,202,043	\$1,202,04
200277	WEST SIDE TEL-WV	\$9,654	\$30,084	\$36,180	\$9,045	\$9,045	\$9,045	\$9,04
204338	CUC DBA CITIZENS WVA	\$3,425,967	\$4,090,776	\$3,731,412	\$932,853	\$932,853	\$932,853	\$932,85
204339 205050	CUC DBA CITIZENS WVA	\$5,487,959	\$6,447,972	\$7,672,260	\$1,918,065	\$1,918,065	\$1,918,065	\$1,918,06
205050	C & P TEL CO OF WV	\$2,137,312	\$1,453,080	\$1,019,883	\$318,549	\$236,268	\$232,533	\$232,53
TOTAL	WISCONSIN	\$13,108,671	\$14,771,628	\$17,633,034	\$4,383,660	\$4,385,190	\$4,432,092	\$4,432,09
330841	CENTURYTEL-MW-WI	\$492,525	\$291,978	\$957,996	\$239,499	\$239,499	\$239,499	\$239,49
330842 330843	AMERY TELCOM, INC. AMHERST TEL CO	\$0 \$0	\$0 \$0	\$0 \$0	\$0 \$0	\$0 \$0	\$0 \$0	\$
330844	BADGER TELECOM, INC.	\$123,984	\$321,564	\$396,870	\$97,953	\$97,953	\$100,482	ە \$100,48
330846	BALDWIN TELECOM	\$0	\$0	\$0	\$0	\$0 \$0	\$0	\$100,40
330847	BELMONT TEL CO	\$3,246	\$11,160	\$13,236	\$3,309	\$3,309	\$3,309	\$3,30
330848	BERGEN TEL CO	\$40,659	\$29,124	\$29,604	\$7,401	\$7,401	\$7,401	\$7,40
330849	BLACK EARTH TEL CO	\$0	\$0	\$0	\$0	\$0	\$0	\$
330850	BLOOMER TEL CO	\$0	\$0	\$0	\$0	\$0	\$0	\$
330851	BONDUEL TEL CO	\$0	\$0	\$0	\$0	\$0	\$0	\$
330855	BRUCE TEL CO, INC	\$82,333	\$63,840	\$62,040	\$10,221	\$10,221	\$20,799	\$20,79
330856 330857	BURLINGTON B&W CENTURYTEL-MW-WI	\$0 \$0	\$0 \$0	\$0 \$0	\$0 \$0	\$0 \$0	\$0 \$0	\$ \$
330857	CENTURYTEL-MW-WI CENTRAL STATE TEL CO	\$0 \$686,454	\$0 \$748,260	\$0 \$985,668	\$0 \$246,417	\$0 \$246,417	\$0 \$246,417	\$ \$246,41
330860	CHEQUAMEGON TEL COOP	\$599,375	\$837,576	\$883,068	\$220,767	\$220,767	\$220,767	\$240,41
330861	CHIBARDUN TEL COOP	\$16,974	\$51,768	\$64,500	\$16,125	\$16,125	\$16,125	\$16,12
330863	CITIZENS TEL COOP-WI	\$17,472	\$38,904	\$44,532	\$11,133	\$11,133	\$11,133	\$11,13
330865	CLEAR LAKE TEL CO-WI	\$0	\$0	\$0	\$0	\$0	\$0	\$
330866	COCHRANE COOP TEL CO	\$12,225	\$25,980	\$29,712	\$7,428	\$7,428	\$7,428	\$7,42
330868	COON VALLEY FARMERS	\$10,257	\$36,288	\$42,600	\$10,650	\$10,650	\$10,650	\$10,65
330870	CRANDON TEL CO	\$359,173	\$546,108	\$339,972	\$84,993	\$84,993	\$84,993	\$84,99
330872 330875	CUBA CITY EXCHANGE DICKEYVILLE TEL CORP	\$0 \$1.330	\$0 \$073	\$0 \$4.330	\$0 \$1,080	\$0 \$1,080	\$0 \$1,080	\$
330877	CENTURYTEL-FAIRWATER	\$1,230 \$83,347	\$972 \$34,608	\$4,320 \$21,600	\$1,080 \$2,565	\$1,080 \$4,095	\$1,080 \$7,470	\$1,08 \$7,47
330877	FARMERS INDEPENDENT	\$7,884	\$25,572	\$31,992	\$7,998	\$7,998	\$7,998	\$7,47 \$7,99
330880	FARMERS TEL CO - WI	\$0	\$0	\$0	\$0	\$0	\$0	\$
330881	MID-PLAINS TEL CO	\$0	\$0	\$0	\$0	\$0	\$0	\$
330884	CENTURYTEL-FORESTVIL	\$701,578	\$727,704	\$747,996	\$186,999	\$186,999	\$186,999	\$186,99
330886	GTE NORTH INC WI	\$415,608	\$0	\$0	\$0	\$0	\$0	\$
330889	HAGER TELECOM INC.	\$5,475	\$17,496	\$22,716	\$5,679	\$5,679	\$5,679	\$5,67
330891	HEADWATERS TEL CO	\$57,239	\$0	\$0	\$0	\$0	\$0	\$
330892 330895	HILLSBORO TEL CO CENTURYTEL-WISCONSIN	\$0 \$0	\$0 \$0	\$0 \$0	\$0 \$0	\$0 \$0	\$0 \$0	\$
330896	LAKEFIELD TEL CO	\$6,690	\$22,116	\$26,376	\$6,594	\$6,594	\$6,594	Ф \$6,59
330898	CENTURY-LARSEN-RDFLD	\$232,435	\$244,290	\$288,228	\$72,057	\$72,057	\$72,057	\$72,05
330899	LA VALLE TEL COOP	\$5,235	\$16,656	\$21,264	\$5,316	\$5,316	\$5,316	\$5,31
330900	LEMONWEIR VALLEY TEL	\$0	\$0	\$0	\$0	\$0	\$0	\$
330902	LUCK TEL CO	\$2,892	\$5,484	\$11,628	\$2,907	\$2,907	\$2,907	\$2,90
330905	MANAWA TEL CO	\$1,851	\$1,068	\$7,884	\$1,971	\$1,971	\$1,971	\$1,97
330908	MARQUETTE-ADAMS COOP	\$0	\$0	\$21,960	\$1,416	\$1,416	\$9,564	\$9,56
330909	MIDWAY TEL CO	\$0 \$0	\$96,315	\$152,244	\$38,061	\$38,061	\$38,061	\$38,06
	MILLTOWN MUTUAL TEL FRONTIER-MONDOVI	\$0 \$0	\$0 \$0	\$0 \$0	\$0 \$0	\$0 \$0	\$0 \$0	\$
330912	WISCONSIN (CONT.)	\$0	\$0	\$0	\$0	\$0	\$0	\$
330913	CENTURY-MONROE CNTY	\$174,678	\$160,308	\$343,776	\$85,944	\$85,944	\$85,944	\$85,94
330914	EASTCOAST TELECOM	\$3,468	\$100,308	\$14,904	\$3,726	\$3,726	\$3,726	\$3,72
	MOSINEE TEL CO	\$0	\$0	\$0	\$0	\$0	\$0	\$
	MOUNT HOREB TEL CO	\$549,420	\$707,964	\$735,228	\$183,807	\$183,807	\$183,807	\$183,80
330917	MT VERNON TEL CO	\$0	\$0	\$0	\$0	\$0	\$0	\$
330918	NELSON TEL COOP	\$10,428	\$31,656	\$40,656	\$10,164	\$10,164	\$10,164	\$10,16
	NIAGARA TEL CO	\$0	\$121,152	\$107,544	\$26,886	\$26,886	\$26,886	\$26,88
330922	CENTURYTEL-MW-WI/NW	\$0 \$7.530	\$0 \$20,604	\$0	\$0	\$0 \$0	\$0 \$0	\$
330924 330925	CENTURYTEL-MW-KENDAL BAYLAND TEL CO	\$7,520 \$0	\$20,601	\$0 \$0	\$0 \$0	\$0 \$0	\$0 \$0	\$ \$
330925	GRANTLAND TELECOM	\$0 \$16,734	\$0 \$59,244	\$0 \$69,048	\$0 \$17,262	\$0 \$17,262	\$0 \$17,262	\$ \$17,26
330930	CENTURYTEL-SO WI	\$210,682	\$82,452	\$78,684	\$24,978	\$24,978	\$14,364	\$17,20 \$14,36
330934	CENTURYTEL-MW-WI	\$0	\$02,432	\$0	\$0	\$24,978	\$14,304	\$14,30
330936	INDIANHEAD TEL CO	\$550,921	\$656,850	\$742,350	\$174,663	\$174,663	\$196,512	\$196,51
330937	PRICE COUNTY TEL CO	\$263,636	\$285,012	\$260,508	\$65,127	\$65,127	\$65,127	\$65,12
	NORTHEAST TEL CO	\$0	\$0	\$0	\$0	\$0	\$0	\$
330940	RHINELANDER TEL CO	\$0	\$0	\$0	\$0	\$0	\$0	\$
330941	RIB LAKE TEL CO	\$131,813	\$104,496	\$166,020	\$41,505	\$41,505	\$41,505	\$41,50
330942	RICHLAND-GRANT COOP	\$49,897	\$63,900	\$72,216	\$18,054	\$18,054	\$18,054	\$18,05
	RIVERSIDE TELECOM	\$0	\$0	\$0	\$0	\$0	\$0	\$
330944	FRONTIER-ST. CROIX	\$0 \$0	\$0 \$0	\$0 \$0	\$0 \$0	\$0 \$0	\$0 \$0	\$
330945 330946	SCANDINAVIA TEL CO SHARON TEL CO	\$0 \$14,343	\$0 \$25,908	\$0 \$29,580	\$0 \$7,395	\$0 \$7,395	\$0 \$7,395	\$ \$7,39
330946	SIREN TEL CO, INC	\$14,343	\$25,908 \$0	\$29,580 \$0	\$0	\$7,395 \$0	\$7,395 \$0	\$7,38 \$
	S LIT I LL SO, 1110	-						
330950	CENTURY TEL-NW WI	\$3,614,338	\$4,125,012	\$4,517,340	\$1,129,335	\$1,129,335	\$1,129,335	\$1,129,33

Table 3.12 High Cost Loop Payment Projections By Study Area

Study Area		1998	1999	2000	2000	2000	2000	2000
ID Code	Study Area Name	Total	Total	Total	1st Quarter	2nd Quarter	3rd Quarter	4th Quarter
								,,
330952	SE TEL OF WISCONSIN	\$57,220	\$32.664	\$35.076	\$8.769	\$8,769	\$8.769	\$8.769
330953	SPRING VALLEY TEL CO	\$2,355	\$83,088	\$114,954	\$23,220	\$23,220	\$34,257	\$34,257
330954	STOCKBRIDGE & SHERWD	\$7,572	\$19,416	\$353,016	\$88,254	\$88,254	\$88,254	\$88,254
330955	STATE LONG DISTANCE	\$0	\$0	\$0	\$0	\$0	\$0	\$0
330956	CENTURY-NORTHERN WI	\$3,360,218	\$3,629,880	\$4,283,760	\$1,070,940	\$1,070,940	\$1,070,940	\$1,070,940
330958	TENNEY TEL CO	\$29,766	\$28,830	\$32,760	\$8,190	\$8,190	\$8,190	\$8,190
330959	CENTURYTEL-MW-WI	\$0	\$0	\$0	\$0	\$0	\$0	\$0
330960	TRI-COUNTY TEL COOP	\$27,329	\$77,280	\$88,932	\$22,233	\$22,233	\$22,233	\$22,233
330962	UNION TEL CO	\$7,566	\$15,960	\$27,528	\$6,882	\$6,882	\$6,882	\$6,882
330963	UTELCO, INC	\$0	\$0	\$0	\$0	\$0	\$0	\$0
330964	FRONTIER-WISCONSIN	\$0	\$0	\$0	\$0	\$0	\$0	\$0
330966	VERNON TEL COOP	\$26,553	\$92,952	\$109,836	\$27,459	\$27,459	\$27,459	\$27,459
330967	FRONTIER OF VIROQUA	\$0	\$0	\$0	\$0	\$0	\$0	\$0
330968	WAUNAKEE TEL CO	\$0	\$0	\$0	\$0	\$0	\$0	\$0
330970	CENTURYTEL-MW-WI	\$2,277	\$0	\$9,264	\$2,316	\$2,316	\$2,316	\$2,316
330971	W. WISCONSIN TELCOM	\$19,341	\$62,592	\$75,012	\$18,753	\$18,753	\$18,753	\$18,753
330973	WITTENBERG TEL CO	\$4,455	\$89,580	\$117,036	\$29,259	\$29,259	\$29,259	\$29,259
330974	WOOD COUNTY TEL CO	\$0	\$0	\$0	\$0	\$0	\$0	\$0
335220	WISCONSIN BELL	\$0	\$0	\$0	\$0	\$0	\$0	\$0
339001	CTC TELECOM, INC.	\$0	\$0	\$0	\$0	\$0	\$0	\$0
TOTAL	WYOMING	\$12,501,742	\$16,166,460	\$16,673,574	\$4,427,328	\$4,132,206	\$4,057,020	\$4,057,020
511595	UTC OF THE WEST-WY	\$685,584	\$755,388	\$1,169,844	\$267,261	\$300,861	\$300,861	\$300,861
512251	RANGE TEL COOP - WY	\$3,440,428	\$4,724,676	\$4,496,364	\$1,124,091	\$1,124,091	\$1,124,091	\$1,124,091
512289	CHUGWATER TEL CO	\$40,042	\$38,268	\$45,924	\$11,481	\$11,481	\$11,481	\$11,481
512290	ALL WEST COMMWY	\$0	\$16,404	\$27,516	\$6,879	\$6,879	\$6,879	\$6,879
512291	DUBOIS TEL EXCHANGE	\$1,050,488	\$1,191,864	\$1,127,808	\$281,952	\$281,952	\$281,952	\$281,952
512295	SILVER STAR TEL-WY	\$678,514	\$799,644	\$703,488	\$175,872	\$175,872	\$175,872	\$175,872
512296	TRI COUNTY TEL ASSN	\$2,072,603	\$3,060,408	\$3,324,276	\$831,069	\$831,069	\$831,069	\$831,069
512297	UNION TELEPHONE CO	\$1,047,116	\$978,840	\$1,109,028	\$277,257	\$277,257	\$277,257	\$277,257
512299	CENTURYTEL OF WY.	\$245,191	\$196,956	\$363,096	\$89,112	\$89,112	\$92,436	\$92,436
515108	U S WEST, INC WY	\$3,241,777	\$4,404,012	\$4,306,230	\$1,362,354	\$1,033,632	\$955,122	\$955,122
TOTAL	INDUSTRY	\$831,030,165	\$864,208,086	\$893,543,226	\$219,910,785	\$222,305,649	\$225,663,396	\$225,663,396

The values in this table are based on embedded costs and do not take into account the new non-rural support mechanisms.

Table 3.13 Long Term Support Payment Projections by Study Area

Study Area		1998	1999	2000	2000	2000	2000	2000
ID Code	Study Area Name	Total	Total	Total	1st Quarter	2nd Quarter	3rd Quarter	4th Quarter
TOTAL	ALABAMA	\$6,812,558	\$7,260,720	\$7,334,976	\$1,833,744	\$1,833,744	\$1,833,744	\$1,833,744
250281	CONTEL AL DBA GTE AL	\$0	\$0	\$0	\$0	\$0	\$0	\$0
250282	BLOUNTSVILLE TEL CO	\$322,001	\$296,616	\$299,652	\$74,913	\$74,913	\$74,913	\$74,913
250283	BRINDLEE MOUNTAIN	\$292,207	\$278,436	\$281,280	\$70,320	\$70,320	\$70,320	\$70,320
250284	BUTLER TEL CO	\$540,159	\$586,560	\$592,560	\$148,140	\$148,140	\$148,140	\$148,140
250285	CASTLEBERRY TEL CO	\$32,825	\$32,220	\$32,544	\$8,136	\$8,136	\$8,136	\$8,136
250286	NATIONAL OF ALABAMA	\$68,035	\$65,028	\$65,688	\$16,422	\$16,422	\$16,422	\$16,422
250290	FARMERS TEL COOP -AL	\$448,151	\$566,688	\$572,484	\$143,121	\$143,121	\$143,121	\$143,121
250293	GTE SOUTH INC AL	\$0	\$0	\$0	\$0	\$0	\$0	\$0
250295	GRACEBA TOTAL COMM	\$121,302	\$108,576	\$109,692	\$27,423	\$27,423	\$27,423	\$27,423
250298	GULF TEL CO - AL	\$807,437	\$1,158,192	\$1,170,036	\$292,509	\$292,509	\$292,509	\$292,509
250299	HAYNEVILLE TEL CO	\$119,921	\$184,212	\$186,096	\$46,524	\$46,524	\$46,524	\$46,524
250300	HOPPER TEL. CO INC	\$361,667	\$375,708	\$379,548	\$94,887	\$94,887	\$94,887	\$94,887
250301	FRONTIER-LAMAR CNTY	\$48,217	\$47,064	\$47,544	\$11,886	\$11,886	\$11,886	\$11,886
250302	ALLTEL ALABAMA	\$963,583	\$832,692	\$841,212	\$210,303	\$210,303	\$210,303	\$210,303
250304	MILLRY TEL CO	\$429,185	\$446,784	\$451,356	\$112,839	\$112,839	\$112,839	\$112,839
250305	MON-CRE TEL COOP	\$251,993	\$230,508	\$232,860	\$58,215	\$58,215	\$58,215	\$58,215
250306	FRONTIER COMMAL	\$0	\$0	\$232,800	\$0	\$0,213	\$0	\$36, <u>2</u> 13
250307	MOUNDVILLE TEL CO	\$60,239	\$58,524	\$59,124	\$14,781	\$14,781	\$14,781	\$14,781
250308	NEW HOPE TEL COOP	\$161,591	\$152,592	\$154,152	\$38,538	\$38,538	\$38,538	\$38,538
250311	OAKMAN TEL CO (TDS)	\$102,564	\$99,672	\$100,692	\$25,173	\$25,173	\$25,173	\$25,173
250312	OTELCO TELEPHONE LLC	\$185,251	\$181,836	\$183,696	\$45,924	\$45,924	\$45,924	\$45,924
250314	PEOPLES TEL CO	\$852,805	\$952,620	\$962,364	\$240,591	\$240,591	\$240,591	\$240,591
250315	PINE BELT TEL CO	\$265,176	\$217,404	\$219,624	\$54,906	\$54,906	\$54,906	\$54,906
250316	RAGLAND TEL CO	\$153,367	\$171,480	\$173,232	\$43,308	\$43,308	\$43,308	\$43,308
250317	ROANOKE TEL CO	\$113,749	\$107,592	\$108,696	\$27,174	\$27,174	\$27,174	\$27,174
250318	FRONTIER COMM-SOUTH	\$0	\$0	\$0	\$0	\$0	\$0	\$0
250322	UNION SPRINGS TEL CO	\$111,132	\$109,716	\$110,844	\$27,711	\$27,711	\$27,711	\$27,711
255181	SO CENTRAL BELL-AL	\$0	\$0	\$0	\$0	\$0	\$0	\$0
200101	SO SEIVINAL BELL-AL	Ψ	ΨU	υψ	υψ	ΨU	Ψ	φU
TOTAL	ALASKA	\$16,287,535	\$16,782,816	\$16,954,464	\$4,238,616	\$4,238,616	\$4,238,616	\$4,238,616
	ALASKA COMM. SYS-ATU	\$10,267,333	\$10,762,616	\$10,934,404	\$4,236,616	\$4,238,616	\$4,238,616	\$4,238,616
613000								
613001	ARCTIC SLOPE TEL	\$277,951	\$273,252	\$276,048	\$69,012	\$69,012	\$69,012	\$69,012
613002	BETTLES TEL CO INC	\$14,303	\$31,536	\$31,860	\$7,965	\$7,965	\$7,965	\$7,965
613003	BRISTOL BAY TEL COOP	\$194,813	\$196,980	\$198,996	\$49,749	\$49,749	\$49,749	\$49,749
613004	BUSH-TELL INC.	\$268,422	\$269,088	\$271,836	\$67,959	\$67,959	\$67,959	\$67,959
613005	CIRCLE UTILITIES	\$6,889	\$6,708	\$6,780	\$1,695	\$1,695	\$1,695	\$1,695
613006	COPPER VALLEY TEL	\$1,119,996	\$1,079,172	\$1,090,212	\$272,553	\$272,553	\$272,553	\$272,553
613007	CORDOVA TEL COOP	\$124,169	\$124,464	\$125,736	\$31,434	\$31,434	\$31,434	\$31,434
613008	PTI COMMALASKA	\$1,061,897	\$927,924	\$937,416	\$234,354	\$234,354	\$234,354	\$234,354
613009	GTE ALASKA INC.	\$0	\$0	\$0	\$0	\$0	\$0	\$0
613010	GLACIER STATE TEL CO	\$3,732,222	\$3,794,952	\$3,833,760	\$958,440	\$958,440	\$958,440	\$958,440
613011	INTERIOR TEL CO INC	\$785,927	\$841,524	\$850,128	\$212,532	\$212,532	\$212,532	\$212,532
613012	JUNEAU & DOUGLAS TEL	\$0	\$0	\$0	\$0	\$0	\$0	\$0
613013	KETCHIKAN PUBLIC UT	\$240,161	\$165,132	\$166,824	\$41,706	\$41,706	\$41,706	\$41,706
613015	MATANUSKA TEL ASSOC	\$5,779,080	\$6,451,968	\$6,517,944	\$1,629,486	\$1,629,486	\$1,629,486	\$1,629,486
613016	MUKLUK TEL CO INC	\$298,788	\$256,548	\$259,176	\$64,794	\$64,794	\$64,794	\$64,794
613017	ALASKA TEL CO	\$165,515	\$170,160	\$171,900	\$42,975	\$42,975	\$42,975	\$42,975
613018	NUSHAGAK TEL COOP	\$188,797	\$190,332	\$192,276	\$48,069	\$48,069	\$48,069	\$48,069
613019	OTZ TEL COOPERATIVE	\$316,038	\$304,212	\$307,320	\$76,830	\$76,830	\$76,830	\$76,830
613020	SITKA TELEPHONE CO	\$619,915	\$603,792	\$609,972	\$152,493	\$152,493	\$152,493	\$152,493
613022	TEL UTIL OF ALASKA	\$0	\$0	\$0	\$0	\$0	\$0	\$0
613023	UNITED UTILITIES INC	\$905,382	\$917,640	\$927,024	\$231,756	\$231,756	\$231,756	\$231,756
613025	YUKON TEL CO INC	\$91,032	\$79,452	\$80,268	\$20,067	\$20,067	\$20,067	\$20,067
613026	NORTH COUNTRY TEL CO	\$13,241	\$13,728	\$13,872	\$3,468	\$3,468	\$3,468	\$3,468
613028	SUMMIT TEL & TEL -AK	\$82,998	\$84,252	\$85,116	\$21,279	\$21,279	\$21,279	\$21,279
0.3020		Ψ0 <u>2</u> ,000	ΨO-1,202	Ψου, 1 10	Ψ21,210	Ψ21,210	Ψ21,210	Ψ <u>-</u> 1, <u>-</u> 10
TOTAL	AMERICAN SAMOA	\$0	\$0	\$258,360	\$64,590	\$64,590	\$64,590	\$64,590
673900	AMERICAN SAMOA  AMERICAN SAMOA TELECOMM	\$0 \$0	\$0	\$258,360	\$64,590	\$64,590	\$64,590	\$64,590
013900	ANIENICAN SAMOA TELECOMM	φυ	φυ	ψ200,300	ψ04,590	ψ04,590	ψ <del>04</del> ,530	ψ0 <del>4</del> ,590
TOTAL	APIZONA	\$2,996,004	\$3,079,740	¢2 444 040	¢777.004	\$777,804	¢777 004	¢777 00.4
TOTAL	ARIZONA			\$3,111,216	\$777,804		\$777,804	\$777,804
452169	SAN CARLOS APACHE	\$74,047	\$236,280	\$238,692	\$59,673	\$59,673	\$59,673	\$59,673
452171	ARIZONA TELEPHONE CO	\$361,824	\$405,156	\$409,296	\$102,324	\$102,324	\$102,324	\$102,324
452172	CITIZENS UTILITIES	\$0	\$0	\$0	\$0	\$0	\$0	\$0
452173	TOHONO O'ODHAM UTIL.	\$288,714	\$272,736	\$275,520	\$68,880	\$68,880	\$68,880	\$68,880
452174	SOUTHWESTERN TEL CO	\$255,259	\$278,664	\$281,508	\$70,377	\$70,377	\$70,377	\$70,377
452175	CENTURYTEL SW-AZ	\$81,233	\$140,400	\$141,840	\$35,460	\$35,460	\$35,460	\$35,460
	VALLEY TEL COOP-AZ	\$837,833	\$632,400	\$638,868	\$159,717	\$159,717	\$159,717	\$159,717
452179	GILA RIVER TELECOM.	\$433,691	\$456,720	\$461,388	\$115,347	\$115,347	\$115,347	\$115,347
452191	ACCIPITER COMM.	\$74,730	\$116,460	\$117,648	\$29,412	\$29,412	\$29,412	\$29,412
452200	FORT MOJAVE TEL, INC	\$141,234	\$110,424	\$111,552	\$27,888	\$27,888	\$27,888	\$27,888
452226	MIDVALE-AZ	\$93,216	\$122,688	\$123,948	\$30,987	\$30,987	\$30,987	\$30,987
452220	ARIZONA (CONT.)	ψ33,∠10	ψ122,000	ψ123,540	ψ30,967	ψ30,967	ψ30,967	ψ30,967
450000	` '	<b>60</b>	60	60	e^.	¢o.	¢^	<b>*</b> 0
452302	CONTEL CALIF - AZ	\$0 \$254 222	\$0	\$0 \$310.056	\$0 \$77,730	\$0 \$77,730	\$0 \$77.730	\$0 \$77,730
453334	TABLE TOP TEL CO	\$354,223	\$307,812	\$310,956	\$77,739	\$77,739	\$77,739	\$77,739
454426	CITIZENS-ARIZONA	\$0	\$0	\$0	\$0	\$0	\$0	\$0
454449	NAVAJO COMMUN-AZ	\$0	\$0	\$0	\$0	\$0	\$0	\$0
455101	U S WEST, INC AZ	\$0	\$0	\$0	\$0	\$0	\$0	\$0
TOTAL	ARKANSAS	\$14,974,038	\$15,238,044	\$15,393,852	\$3,848,463	\$3,848,463	\$3,848,463	\$3,848,463
401691	ALLTEL ARKANSAS INC	\$5,913,642	\$5,145,180	\$5,197,788	\$1,299,447	\$1,299,447	\$1,299,447	\$1,299,447
				•	•			

Table 3.13 Long Term Support Payment Projections by Study Area

Study Area								
,		1998	1999	2000	2000	2000	2000	2000
ID Code	Study Area Name	Total	Total	Total	1st Quarter	2nd Quarter	3rd Quarter	4th Quarter
404600	ADVANCAC TEL CO	¢117.050	\$492.660	¢105 544	¢46.396	¢46.396	¢46.396	¢46.206
	ARKANSAS TEL CO CENTRAL ARKANSAS TEL	\$117,959 \$152,844	\$183,660 \$143,856	\$185,544 \$145,332	\$46,386 \$36,333	\$46,386 \$36,333	\$46,386 \$36,333	\$46,386 \$36,333
	CLEVELAND COUNTY TEL	\$185,964	\$285,708	\$288,624	\$72,156	\$72,156	\$72,156	\$72,156
	DECATUR TEL CO INC	\$42,012	\$78,744	\$79,548	\$19,887	\$19,887	\$19,887	\$19,887
	SOUTH ARKANSAS TEL	\$263,826	\$308,640	\$311,796	\$77,949	\$77,949	\$77,949	\$77,949
	LAVACA TEL CO-AR	\$51,900	\$50,208	\$50,724	\$12,681	\$12,681	\$12,681	\$12,681
	CENTURYTEL- ARKANSAS	\$2,295,769	\$2,425,620	\$2,450,424	\$612,606	\$612,606	\$612,606	\$612,606
	MADISON COUNTY TEL	\$146,706	\$243,420	\$245,904	\$61,476	\$61,476	\$61,476	\$61,476
	MAGAZINE TEL CO	\$35,899	\$34,860	\$35,220	\$8,805	\$8,805	\$8,805	\$8,805
	CENTURYTEL-MTN HOME	\$1,136,005	\$1,322,712	\$1,336,236	\$334,059	\$334,059	\$334,059	\$334,059
-	MOUNTAIN VIEW TEL CO	\$174,883	\$171,708	\$173,460	\$43,365	\$43,365	\$43,365	\$43,365
	NORTH ARKANSAS TEL	\$995,513	\$1,178,616	\$1,190,664	\$297,666	\$297,666	\$297,666	\$297,666
401718	PRAIRIE GROVE TEL CO	\$269,856	\$246,696	\$249,216	\$62,304	\$62,304	\$62,304	\$62,304
401720	CENTURYTEL-REDFIELD	\$120,973	\$95,436	\$96,408	\$24,102	\$24,102	\$24,102	\$24,102
	RICE BELT TEL CO	\$47,886	\$45,528	\$45,996	\$11,499	\$11,499	\$11,499	\$11,499
	E RITTER TEL CO	\$158,531	\$154,956	\$156,540	\$39,135	\$39,135	\$39,135	\$39,135
	SW ARKANSAS TEL COOP	\$605,995	\$661,908	\$668,676	\$167,169	\$167,169	\$167,169	\$167,169
	TRI-COUNTY TEL CO-AR	\$481,908	\$399,384	\$403,464	\$100,866	\$100,866	\$100,866	\$100,866
	CENTURYTEL-SOUTH AR	\$219,647	\$285,996	\$288,924	\$72,231	\$72,231	\$72,231	\$72,231
	WALNUT HILL TEL CO	\$898,752	\$934,344	\$943,896	\$235,974	\$235,974	\$235,974	\$235,974
	CONTEL AR DBA GTE AR	\$0 \$242.275	\$0	\$0	\$0 \$02.073	\$0 \$02.073	\$0 \$02.073	\$0
	YELCOT TEL CO INC	\$312,275	\$328,932	\$332,292	\$83,073	\$83,073	\$83,073 \$118,170	\$83,073 \$118,170
	YELL COUNTY TEL CO CONTEL KS DBA GTE AR	\$298,835	\$467,892	\$472,680	\$118,170	\$118,170	\$118,170	\$118,170 \$0
	GTE SOUTHWEST INC-AR	\$0 \$0	\$0 \$0	\$0 \$0	\$0 \$0	\$0 \$0	\$0 \$0	\$0 \$0
	SCOTT COUNTY TEL CO	\$46,459	\$44,040	\$44,496	\$0 \$11,124	\$0 \$11,124	\$0 \$11,124	ەر \$11,124
	SOUTHWESTERN BELL-AR	\$40,459 \$0	\$44,040 \$0	\$44,496 \$0	\$11,124	\$11,124	\$11,124	\$11,124
.50211			Ψ0	\$5	Ψ	Ψ	Ψ	ΨΟ
	CALIFORNIA	\$15,252,293	\$13,136,832	\$13,271,160	\$3,317,790	\$3,317,790	\$3,317,790	\$3,317,790
	CALAVERAS TEL CO	\$553,494	\$488,640	\$493,632	\$123,408	\$123,408	\$123,408	\$123,408
	CONTEL OF CALIFORNIA	\$0	\$0	\$0	\$0	\$0	\$0	\$0
	CITIZENS UTIL OF CA	\$0	\$0	\$0	\$0	\$0	\$0	\$0
	CAL-ORE TELEPHONE CO	\$369,737	\$304,140	\$307,248	\$76,812	\$76,812	\$76,812	\$76,812
	DUCOR TELEPHONE CO	\$226,775	\$272,880	\$275,676	\$68,919	\$68,919	\$68,919	\$68,919
	EVANS TEL CO.	\$717,931	\$638,184	\$644,712	\$161,178	\$161,178	\$161,178	\$161,178
	FORESTHILL TEL CO.	\$215,454	\$170,100	\$171,840	\$42,960	\$42,960	\$42,960	\$42,960
	GTC OF CALIFORNIA	\$0	\$0	\$0 \$5.40.700	\$0	\$0	\$0	\$0
	HAPPY VALLEY TEL CO HORNITOS TEL CO	\$458,009 \$135,738	\$544,164 \$125,220	\$549,732 \$126,504	\$137,433 \$31,626	\$137,433 \$31,626	\$137,433 \$31,626	\$137,433 \$31,626
	WINTERHAVEN TEL. CO.	\$231,013	\$202,764	\$204,840	\$51,020 \$51,210	\$51,020 \$51,210	\$51,020	\$51,020 \$51,210
	KERMAN TELEPHONE CO	\$307,115	\$202,764	\$245,868	\$61,467	\$61,467	\$61,467	\$61,467
	THE PONDEROSA TEL CO	\$1,788,419	\$1,599,480	\$1,615,836	\$403,959	\$403,959	\$403,959	\$403,959
	ROSEVILLE TEL CO	\$6,389,658	\$4,637,124	\$4,684,536	\$1,171,134	\$1,171,134	\$1,171,134	\$1,171,134
	SIERRA TELEPHONE CO	\$1,883,789	\$1,964,688	\$1,984,776	\$496,194	\$496,194	\$496,194	\$496,194
	THE SISKIYOU TEL CO	\$970,835	\$878,016	\$886,992	\$221,748	\$221,748	\$221,748	\$221,748
	THE VOLCANO TEL CO	\$954,445	\$1,003,428	\$1,013,688	\$253,422	\$253,422	\$253,422	\$253,422
542344	WEST COAST TEL OF CA	\$0	\$0	\$0	\$0	\$0	\$0	
542346	PINNACLES TEL CO	\$49,883	CO 4 COO	A			ΨΟ	\$0
543402	OUTUTENIO COL DAL OTATE		\$64,620	\$65,280	\$16,320	\$16,320	\$16,320	
	CITIZENS GOLDN STATE	\$0	\$64,620 \$0	\$65,280 \$0	\$16,320 \$0	\$16,320 \$0		\$16,320
544342	CITIZENS GOLDN STATE CITIZENS TUOLUMNE					. ,	\$16,320	\$16,320 \$0
		\$0	\$0	\$0	\$0	\$0	\$16,320 \$0	\$16,320 \$0 \$0
545170	CITIZENS TUOLUMNE PACIFIC BELL	\$0 \$0 \$0	\$0 \$0 \$0	\$0 \$0 \$0	\$0 \$0 \$0	\$0 \$0 \$0	\$16,320 \$0 \$0 \$0	\$16,320 \$0 \$0 \$0
545170 TOTAL	CITIZENS TUOLUMNE PACIFIC BELL COLORADO	\$0 \$0 \$0 \$12,480,408	\$0 \$0 \$0 \$11,987,184	\$0 \$0 \$0 \$12,112,248	\$0 \$0 \$0 \$0	\$0 \$0 \$0 \$0	\$16,320 \$0 \$0 \$0 \$0 \$0	\$16,320 \$0 \$0 \$0 \$0 \$3,028,062
545170 TOTAL 461835	CITIZENS TUOLUMNE PACIFIC BELL COLORADO SUNFLOWER TEL - CO	\$0 \$0 \$0 \$12,480,408 \$37,487	\$0 \$0 \$0 \$11,987,184 \$89,508	\$0 \$0 \$0 \$12,112,248 \$90,420	\$0 \$0 \$0 \$3,028,062 \$22,605	\$0 \$0 \$0 \$3,028,062 \$22,605	\$16,320 \$0 \$0 \$0 \$0 \$3,028,062 \$22,605	\$16,320 \$0 \$0 \$0 \$3,028,062 \$22,605
545170 TOTAL 461835 462178	CITIZENS TUOLUMNE PACIFIC BELL  COLORADO SUNFLOWER TEL - CO AGATE TEL CO	\$0 \$0 \$0 \$12,480,408 \$37,487 \$11,105	\$0 \$0 \$0 \$11,987,184 \$89,508 \$10,776	\$0 \$0 \$0 \$12,112,248 \$90,420 \$10,884	\$0 \$0 \$0 \$3,028,062 \$22,605 \$2,721	\$0 \$0 \$0 \$3,028,062 \$22,605 \$2,721	\$16,320 \$0 \$0 \$0 \$0 \$3,028,062 \$22,605 \$2,721	\$16,320 \$0 \$0 \$0 \$3,028,062 \$22,605 \$2,721
TOTAL 461835 462178 462181	CITIZENS TUOLUMNE PACIFIC BELL  COLORADO SUNFLOWER TEL - CO AGATE TEL CO BIJOU TEL COOP ASSOC	\$0 \$0 \$0 \$12,480,408 \$37,487 \$11,105 \$0	\$0 \$0 \$0 \$11,987,184 \$89,508 \$10,776 \$13,776	\$0 \$0 \$0 \$12,112,248 \$90,420 \$10,884 \$13,920	\$0 \$0 \$0 \$3,028,062 \$22,605 \$2,721 \$3,480	\$0 \$0 \$0 \$3,028,062 \$22,605 \$2,721 \$3,480	\$16,320 \$0 \$0 \$0 \$0 \$3,028,062 \$22,605 \$2,721 \$3,480	\$16,320 \$0 \$0 \$0 \$3,028,062 \$22,605 \$2,721 \$3,480
TOTAL 461835 462178 462181 462182	CITIZENS TUOLUMNE PACIFIC BELL  COLORADO SUNFLOWER TEL - CO AGATE TEL CO	\$0 \$0 \$0 \$12,480,408 \$37,487 \$11,105	\$0 \$0 \$0 \$11,987,184 \$89,508 \$10,776 \$13,776 \$131,868	\$0 \$0 \$0 \$12,112,248 \$90,420 \$10,884 \$13,920 \$133,212	\$0 \$0 \$0 \$3,028,062 \$22,605 \$2,721 \$3,480 \$33,303	\$0 \$0 \$0 \$3,028,062 \$22,605 \$2,721 \$3,480 \$33,303	\$16,320 \$0 \$0 \$0 \$3,028,062 \$22,605 \$2,721 \$3,480 \$33,303	\$16,320 \$0 \$0 \$0 \$3,028,062 \$22,605 \$2,721 \$3,480 \$33,303
TOTAL 461835 462178 462181 462182 462184	CITIZENS TUOLUMNE PACIFIC BELL  COLORADO SUNFLOWER TEL - CO AGATE TEL CO BIJOU TEL COOP ASSOC BLANCA TEL CO	\$0 \$0 \$0 \$12,480,408 \$37,487 \$11,105 \$0 \$126,036	\$0 \$0 \$0 \$11,987,184 \$89,508 \$10,776 \$13,776	\$0 \$0 \$0 \$12,112,248 \$90,420 \$10,884 \$13,920	\$0 \$0 \$0 \$3,028,062 \$22,605 \$2,721 \$3,480 \$33,303 \$158,106	\$0 \$0 \$0 \$3,028,062 \$22,605 \$2,721 \$3,480 \$33,303 \$158,106	\$16,320 \$0 \$0 \$0 \$3,028,062 \$22,605 \$2,721 \$3,480 \$33,303 \$158,106	\$16,320 \$0 \$0 \$3,028,062 \$22,605 \$2,721 \$3,480 \$33,303 \$158,106
TOTAL 461835 462178 462181 462182 462184 462185	CITIZENS TUOLUMNE PACIFIC BELL  COLORADO SUNFLOWER TEL - CO AGATE TEL CO BIJOU TEL COOP ASSOC BLANCA TEL CO DELTA COUNTY TEL CO	\$0 \$0 \$0 \$12,480,408 \$37,487 \$11,105 \$0 \$126,036 \$561,510	\$0 \$0 \$0 \$11,987,184 \$89,508 \$10,776 \$131,768 \$131,868 \$626,028	\$0 \$0 \$0 \$12,112,248 \$90,420 \$10,884 \$13,920 \$133,212 \$632,424	\$0 \$0 \$0 \$3,028,062 \$22,605 \$2,721 \$3,480 \$33,303	\$0 \$0 \$0 \$3,028,062 \$22,605 \$2,721 \$3,480 \$33,303	\$16,320 \$0 \$0 \$0 \$3,028,062 \$22,605 \$2,721 \$3,480 \$33,303	\$16,320 \$0 \$0 \$3,028,062 \$22,605 \$2,721 \$3,480 \$33,303 \$158,106 \$2,161,557
TOTAL 461835 462178 462181 462182 462184 462185 462186	CITIZENS TUOLUMNE PACIFIC BELL  COLORADO SUNFLOWER TEL - CO AGATE TEL CO BIJOU TEL COOP ASSOC BLANCA TEL CO DELTA COUNTY TEL CO CENTURYTEL OF EAGLE	\$0 \$0 \$12,480,408 \$37,487 \$11,105 \$126,036 \$561,510 \$9,446,292	\$0 \$0 \$0 \$11,987,184 \$89,508 \$10,776 \$131,766 \$131,868 \$626,028 \$8,558,712	\$0 \$0 \$0 \$12,112,248 \$90,420 \$10,884 \$13,920 \$133,212 \$632,424 \$8,646,228	\$0 \$0 \$0 \$3,028,062 \$22,605 \$2,721 \$3,480 \$33,303 \$158,106 \$2,161,557	\$0 \$0 \$0 \$3,028,062 \$22,605 \$2,721 \$3,480 \$33,303 \$158,106 \$2,161,557	\$16,320 \$0 \$0 \$0 \$3,028,062 \$22,605 \$2,721 \$3,480 \$33,303 \$158,106 \$2,161,557	\$16,320 \$0 \$0 \$3,028,062 \$22,605 \$2,721 \$3,480 \$33,303 \$158,106 \$2,161,557 \$36,690
TOTAL 461835 462178 462181 462182 462184 462185 462186 462187 462188	CITIZENS TUOLUMNE PACIFIC BELL  COLORADO SUNFLOWER TEL - CO AGATE TEL CO BIJOU TEL COOP ASSOC BLANCA TEL CO DELTA COUNTY TEL CO CENTURYTEL OF EAGLE EASTERN SLOPE RURAL	\$0 \$0 \$0 \$12,480,408 \$37,487 \$11,105 \$0 \$126,036 \$561,510 \$9,446,292 \$146,831 \$0 \$80,255	\$0 \$0 \$0 \$11,987,184 \$89,508 \$10,776 \$131,868 \$626,028 \$8,558,712 \$145,272	\$0 \$0 \$0 \$12,112,248 \$90,420 \$10,884 \$13,920 \$133,212 \$632,424 \$8,646,228 \$146,760	\$0 \$0 \$0 \$3,028,062 \$22,605 \$2,721 \$3,480 \$33,303 \$158,106 \$2,161,557 \$36,690 \$0 \$22,029	\$0 \$0 \$0 \$3,028,062 \$22,605 \$2,721 \$3,480 \$33,303 \$158,106 \$2,161,557 \$36,690 \$0 \$22,029	\$16,320 \$0 \$0 \$0 \$3,028,062 \$22,605 \$2,721 \$3,480 \$33,303 \$158,106 \$2,161,557 \$36,690 \$0 \$22,029	\$16,320 \$0 \$0 \$3,028,062 \$22,605 \$2,721 \$3,480 \$33,303 \$158,106 \$2,161,557 \$36,690 \$0 \$22,029
TOTAL 461835 462178 462181 462182 462184 462185 462186 462188 462190	CITIZENS TUOLUMNE PACIFIC BELL  COLORADO SUNFLOWER TEL - CO AGATE TEL CO BIJOU TEL COOP ASSOC BLANCA TEL CO DELTA COUNTY TEL CO CENTURYTEL OF EAGLE EASTERN SLOPE RURAL EL PASO COUNTY TEL FARMERS TEL CO - CO HAXTUN TEL CO	\$0 \$0 \$12,480,408 \$37,487 \$11,105 \$0 \$126,036 \$561,510 \$9,446,292 \$146,831 \$0	\$0 \$0 \$11,987,184 \$89,508 \$10,776 \$131,868 \$626,028 \$8,558,712 \$145,272 \$0	\$0 \$0 \$0 \$12,112,248 \$90,420 \$10,884 \$13,920 \$133,212 \$632,424 \$8,646,228 \$146,760 \$0	\$0 \$0 \$0 \$3,028,062 \$22,605 \$2,721 \$3,480 \$33,303 \$158,106 \$2,161,557 \$36,690 \$0	\$0 \$0 \$0 \$3,028,062 \$22,605 \$2,721 \$3,480 \$33,303 \$158,106 \$2,161,557 \$36,690 \$0	\$16,320 \$0 \$0 \$0 \$3,028,062 \$22,605 \$2,721 \$3,480 \$33,303 \$158,106 \$2,161,557 \$36,690 \$0	\$16,320 \$0 \$0 \$3,028,062 \$22,605 \$2,721 \$3,480 \$33,303 \$158,106 \$2,161,557 \$36,690 \$0 \$22,029 \$29,682
TOTAL 461835 462178 462181 462182 462184 462185 462186 462187 462188 462190	CITIZENS TUOLUMNE PACIFIC BELL  COLORADO SUNFLOWER TEL - CO AGATE TEL CO BIJOU TEL COOP ASSOC BLANCA TEL CO DELTA COUNTY TEL CO CENTURYTEL OF EAGLE EASTERN SLOPE RURAL EL PASO COUNTY TEL FARMERS TEL CO - CO HAXTUN TEL CO COLORADO (CONT.)	\$0 \$0 \$12,480,408 \$37,487 \$11,105 \$0 \$126,036 \$561,510 \$9,446,292 \$146,831 \$0 \$80,255 \$106,567	\$0 \$0 \$11,987,184 \$89,508 \$10,776 \$131,766 \$131,868 \$626,028 \$8,558,712 \$145,272 \$0 \$87,228 \$117,528	\$0 \$0 \$0 \$12,112,248 \$90,420 \$10,884 \$13,920 \$133,212 \$632,424 \$8,646,228 \$146,760 \$0 \$88,116 \$118,728	\$0 \$0 \$3,028,062 \$22,605 \$2,721 \$3,480 \$33,303 \$158,106 \$2,161,557 \$36,690 \$0 \$22,029 \$29,682	\$0 \$0 \$0 \$3,028,062 \$22,605 \$2,721 \$3,480 \$33,303 \$158,106 \$2,161,557 \$36,690 \$0 \$22,029 \$29,682	\$16,320 \$0 \$0 \$0 \$3,028,062 \$22,605 \$2,721 \$3,480 \$33,303 \$158,106 \$2,161,557 \$36,690 \$22,029 \$29,682	\$16,320 \$0 \$0 \$3,028,062 \$22,605 \$2,721 \$3,480 \$33,303 \$158,106 \$2,161,557 \$36,690 \$22,029 \$22,029
TOTAL 461835 462178 462181 462182 462184 462185 462186 462187 462188 462190	CITIZENS TUOLUMNE PACIFIC BELL  COLORADO SUNFLOWER TEL - CO AGATE TEL CO BIJOU TEL COOP ASSOC BLANCA TEL CO DELTA COUNTY TEL CO CENTURYTEL OF EAGLE EASTERN SLOPE RURAL EL PASO COUNTY TEL FARMERS TEL CO - CO HAXTUN TEL CO COLORADO (CONT.) BIG SANDY TELECOM	\$0 \$0 \$12,480,408 \$37,487 \$11,105 \$0 \$126,036 \$561,510 \$9,446,292 \$146,831 \$0 \$80,255 \$106,567	\$0 \$0 \$11,987,184 \$89,508 \$10,776 \$131,776 \$131,868 \$626,028 \$8,558,712 \$145,272 \$0 \$87,228 \$117,528	\$0 \$0 \$0 \$12,112,248 \$90,420 \$10,884 \$13,920 \$133,212 \$632,424 \$8,646,228 \$146,760 \$0 \$88,116 \$118,728	\$0 \$0 \$3,028,062 \$22,605 \$2,721 \$3,480 \$33,303 \$158,106 \$2,161,557 \$36,690 \$0 \$22,029 \$29,682 \$23,643	\$0 \$0 \$0 \$3,028,062 \$22,605 \$2,721 \$3,480 \$33,303 \$158,106 \$2,161,557 \$36,690 \$0 \$22,029 \$29,682	\$16,320 \$0 \$0 \$0 \$3,028,062 \$22,605 \$2,721 \$3,480 \$33,303 \$158,106 \$2,161,557 \$36,690 \$0 \$22,029 \$29,682	\$16,320 \$0 \$0 \$3,028,062 \$22,605 \$2,721 \$3,480 \$33,303 \$158,106 \$2,161,557 \$36,690 \$22,029 \$29,682
TOTAL 461835 462178 462181 462182 462184 462185 462186 462187 462188 462190	CITIZENS TUOLUMNE PACIFIC BELL  COLORADO SUNFLOWER TEL - CO AGATE TEL CO BIJOU TEL COOP ASSOC BLANCA TEL CO DELTA COUNTY TEL CO CENTURYTEL OF EAGLE EASTERN SLOPE RURAL EL PASO COUNTY TEL FARMERS TEL CO - CO HAXTUN TEL CO COLORADO (CONT.) BIG SANDY TELECOM NUCLA-NATURITA TEL	\$0 \$0 \$12,480,408 \$37,487 \$11,105 \$0 \$126,036 \$561,510 \$9,446,292 \$146,831 \$0 \$80,255 \$106,567	\$0 \$0 \$11,987,184 \$89,508 \$10,776 \$131,868 \$626,028 \$8,558,712 \$145,272 \$0 \$87,228 \$117,528	\$0 \$0 \$0 \$12,112,248 \$90,420 \$10,884 \$13,920 \$133,212 \$632,424 \$8,646,228 \$146,760 \$0 \$88,116 \$118,728	\$0 \$0 \$0 \$22,605 \$2,721 \$3,480 \$33,303 \$158,106 \$2,161,557 \$36,690 \$2,2029 \$29,682	\$0 \$0 \$0 \$3,028,062 \$22,605 \$2,721 \$3,480 \$33,303 \$158,106 \$2,161,557 \$36,690 \$0 \$22,029 \$29,682 \$23,643 \$32,913	\$16,320 \$0 \$0 \$0 \$3,028,062 \$22,605 \$2,721 \$3,480 \$33,303 \$158,106 \$2,161,557 \$36,690 \$0 \$22,029 \$29,682	\$16,320 \$0 \$0 \$3,028,062 \$22,605 \$2,721 \$3,480 \$33,303 \$158,106 \$2,161,557 \$36,690 \$22,029 \$29,682
TOTAL 461835 462178 462181 462182 462184 462185 462186 462187 462188 462190 462192 462193 462194	CITIZENS TUOLUMNE PACIFIC BELL  COLORADO SUNFLOWER TEL - CO AGATE TEL CO BIJOU TEL COOP ASSOC BLANCA TEL CO DELTA COUNTY TEL CO CENTURYTEL OF EAGLE EASTERN SLOPE RURAL EL PASO COUNTY TEL FARMERS TEL CO - CO HAXTUN TEL CO COLORADO (CONT.) BIG SANDY TELECOM NUCLA-NATURITA TEL NUNN TEL CO	\$0 \$0 \$12,480,408 \$37,487 \$11,105 \$0 \$126,036 \$561,510 \$9,446,292 \$146,831 \$0 \$80,255 \$106,567	\$0 \$0 \$111,987,184 \$89,508 \$10,776 \$131,766 \$131,868 \$626,028 \$8,558,712 \$145,272 \$0 \$87,228 \$117,528 \$93,612 \$130,320 \$60,744	\$0 \$0 \$12,112,248 \$90,420 \$10,884 \$13,920 \$133,212 \$632,424 \$8,646,228 \$146,760 \$0 \$88,116 \$118,728	\$0 \$0 \$3,028,062 \$22,605 \$2,721 \$3,480 \$33,303 \$158,106 \$2,161,557 \$36,690 \$0 \$22,029 \$29,682 \$23,643 \$32,913 \$15,342	\$0 \$0 \$3,028,062 \$22,605 \$2,721 \$3,480 \$33,303 \$158,106 \$2,161,557 \$36,690 \$0 \$22,029 \$29,682 \$23,643 \$32,913 \$15,342	\$16,320 \$0 \$0 \$0 \$3,028,062 \$22,605 \$2,721 \$3,480 \$33,303 \$158,106 \$2,161,557 \$36,690 \$0 \$22,029 \$29,682	\$16,320 \$0 \$0 \$3,028,062 \$22,605 \$2,721 \$3,480 \$33,303 \$158,106 \$2,161,557 \$36,690 \$22,029 \$29,682 \$32,643 \$32,913 \$15,342
TOTAL 461835 462178 462181 462182 462184 462185 462186 462187 462188 462190 462192 462193 462194 462195	CITIZENS TUOLUMNE PACIFIC BELL  COLORADO SUNFLOWER TEL - CO AGATE TEL CO BIJOU TEL COOP ASSOC BLANCA TEL CO DELTA COUNTY TEL CO CENTURYTEL OF EAGLE EASTERN SLOPE RURAL EL PASO COUNTY TEL FARMERS TEL CO - CO HAXTUN TEL CO COLORADO (CONT.) BIG SANDY TELECOM NUCLA-NATURITA TEL NUNN TEL CO SOUTH PARK TEL. CO.	\$0 \$0 \$12,480,408 \$37,487 \$11,105 \$0 \$126,036 \$561,510 \$9,446,292 \$146,831 \$0 \$80,255 \$106,567 \$62,820 \$102,966 \$53,207 \$3,186	\$0 \$0 \$11,987,184 \$89,508 \$10,776 \$131,868 \$626,028 \$8,558,712 \$145,272 \$0 \$87,228 \$117,528 \$93,612 \$130,320 \$60,744 \$0	\$0 \$0 \$12,112,248 \$90,420 \$10,884 \$13,920 \$133,212 \$632,424 \$8,646,228 \$146,760 \$0 \$88,116 \$118,728 \$94,572 \$131,652 \$61,368 \$2,484	\$0 \$0 \$3,028,062 \$22,605 \$2,721 \$3,480 \$33,303 \$158,106 \$2,161,557 \$36,690 \$0 \$22,029 \$29,682 \$23,643 \$32,913 \$15,342 \$621	\$0 \$0 \$3,028,062 \$22,605 \$2,721 \$3,480 \$33,303 \$158,106 \$2,161,557 \$36,690 \$0 \$22,029 \$29,682 \$23,643 \$32,913 \$15,342 \$621	\$16,320 \$0 \$0 \$0 \$3,028,062 \$22,605 \$2,721 \$3,480 \$33,303 \$158,106 \$2,161,557 \$36,690 \$0 \$22,029 \$29,682 \$23,643 \$32,913 \$15,342 \$621	\$16,320 \$0 \$0 \$3,028,062 \$22,605 \$2,721 \$3,480 \$33,303 \$158,106 \$2,161,557 \$36,690 \$22,029 \$29,682 \$23,643 \$32,913 \$15,342
TOTAL 461835 462178 462181 462182 462184 462185 462186 462187 462188 462190  462192 462193 462194 462195 462196	CITIZENS TUOLUMNE PACIFIC BELL  COLORADO  SUNFLOWER TEL - CO AGATE TEL CO BIJOU TEL COOP ASSOC BLANCA TEL CO DELTA COUNTY TEL CO CENTURYTEL OF EAGLE EASTERN SLOPE RURAL EL PASO COUNTY TEL FARMERS TEL CO - CO HAXTUN TEL CO COLORADO (CONT.) BIG SANDY TELECOM NUCLA-NATURITA TEL NUNN TEL CO SOUTH PARK TEL. CO. PEETZ COOP TEL CO	\$0 \$0 \$12,480,408 \$37,487 \$11,105 \$0 \$126,036 \$561,510 \$9,446,292 \$146,831 \$0 \$80,255 \$106,567 \$62,820 \$102,966 \$53,207 \$3,186 \$23,303	\$0 \$0 \$11,987,184 \$89,508 \$10,776 \$13,776 \$131,868 \$626,028 \$8,558,712 \$145,272 \$0 \$87,228 \$117,528 \$93,612 \$130,320 \$60,744 \$0 \$20,124	\$0 \$0 \$0 \$12,112,248 \$90,420 \$10,884 \$13,920 \$133,212 \$632,424 \$8,646,228 \$146,760 \$8,116 \$118,728 \$94,572 \$131,652 \$61,368 \$2,484 \$20,328	\$0 \$0 \$3,028,062 \$22,605 \$2,721 \$3,480 \$33,303 \$158,106 \$2,161,557 \$36,690 \$20,029 \$29,682 \$23,643 \$32,913 \$15,342 \$621 \$5,082	\$0 \$0 \$0 \$3,028,062 \$22,605 \$2,721 \$3,480 \$33,303 \$158,106 \$2,161,557 \$36,690 \$22,029 \$29,682 \$23,643 \$32,913 \$15,342 \$621 \$5,082	\$16,320 \$0 \$0 \$0 \$3,028,062 \$22,605 \$2,721 \$3,480 \$33,303 \$158,106 \$2,161,557 \$36,690 \$22,029 \$29,682 \$23,643 \$32,913 \$15,342 \$621 \$5,082	\$16,320 \$0 \$0 \$3,028,062 \$22,605 \$2,721 \$3,480 \$33,303 \$158,106 \$2,161,557 \$36,690 \$22,029 \$29,682 \$23,643 \$32,913 \$15,342 \$621 \$5,082
TOTAL 461835 462178 462181 462182 462184 462186 462187 462188 462190  462192 462193 462194 462195 462196 462197	CITIZENS TUOLUMNE PACIFIC BELL  COLORADO SUNFLOWER TEL - CO AGATE TEL CO BIJOU TEL COOP ASSOC BLANCA TEL CO DELTA COUNTY TEL CO CENTURYTEL OF EAGLE EASTERN SLOPE RURAL EL PASO COUNTY TEL FARMERS TEL CO - CO HAXTUN TEL CO COLORADO (CONT.) BIG SANDY TELECOM NUCLA-NATURITA TEL NUNN TEL CO SOUTH PARK TEL CO. PEETZ COOP TEL CO PHILLIPS COUNTY TEL	\$0 \$0 \$12,480,408 \$37,487 \$11,105 \$0 \$126,036 \$561,510 \$9,446,292 \$146,831 \$0 \$80,255 \$106,567 \$62,820 \$102,966 \$53,207 \$3,186 \$23,303 \$44,351	\$0 \$0 \$11,987,184 \$89,508 \$10,776 \$131,868 \$626,028 \$8,558,712 \$145,272 \$0 \$87,228 \$117,528 \$93,612 \$130,320 \$60,744 \$20 \$20,124 \$42,948	\$0 \$0 \$0 \$12,112,248 \$90,420 \$10,884 \$13,920 \$133,212 \$632,424 \$8,646,228 \$146,760 \$0 \$81,116,722 \$131,652 \$1,368 \$2,484 \$20,328 \$43,392	\$0 \$0 \$22,605 \$2,721 \$3,480 \$33,303 \$158,106 \$2,161,557 \$36,690 \$22,029 \$29,682 \$23,643 \$32,913 \$15,342 \$621 \$5,082 \$10,848	\$0 \$0 \$0 \$3,028,062 \$22,605 \$2,721 \$3,480 \$33,303 \$158,106 \$2,161,557 \$36,690 \$0 \$22,029 \$29,682 \$23,643 \$32,913 \$15,342 \$621 \$5,082 \$10,848	\$16,320 \$0 \$0 \$0 \$2,605 \$2,721 \$3,480 \$33,303 \$158,106 \$2,161,557 \$36,690 \$22,029 \$29,682 \$23,643 \$32,913 \$15,342 \$621 \$5,082 \$10,848	\$16,320 \$0 \$0 \$22,605 \$2,721 \$3,486 \$33,303 \$158,106 \$2,161,557 \$36,690 \$22,029 \$29,682 \$32,643 \$32,913 \$15,342 \$621 \$5,082 \$10,848
TOTAL 461835 462178 462181 462182 462184 462186 462187 462188 462190  462192 462193 462194 462195 462197 462198	CITIZENS TUOLUMNE PACIFIC BELL  COLORADO SUNFLOWER TEL - CO AGATE TEL CO BIJOU TEL COOP ASSOC BLANCA TEL CO DELTA COUNTY TEL CO CENTURYTEL OF EAGLE EASTERN SLOPE RURAL EL PASO COUNTY TEL FARMERS TEL CO - CO HAXTUN TEL CO COLORADO (CONT.) BIG SANDY TELECOM NUCLA-NATURITA TEL NUNN TEL CO SOUTH PARK TEL. CO. PEETZ COOP TEL CO PHILLIPS COUNTY TEL PINE DRIVE TEL CO	\$0 \$0 \$12,480,408 \$37,487 \$11,105 \$0 \$126,036 \$561,510 \$9,446,292 \$146,831 \$0 \$80,255 \$106,567 \$102,966 \$53,207 \$3,186 \$23,303 \$44,351 \$22,919	\$0 \$0 \$11,987,184 \$89,508 \$10,776 \$13,776 \$131,868 \$626,028 \$8,558,712 \$145,272 \$0 \$87,228 \$117,528 \$130,320 \$60,744 \$0 \$20,124 \$42,948 \$22,056	\$0 \$0 \$0 \$12,112,248 \$90,420 \$10,884 \$13,920 \$133,212 \$632,424 \$8,646,228 \$146,760 \$88,116 \$118,728 \$94,572 \$131,652 \$61,368 \$2,484 \$20,328 \$443,392 \$22,284	\$0 \$0 \$3,028,062 \$22,605 \$2,721 \$3,480 \$33,303 \$158,106 \$2,161,557 \$36,690 \$22,029 \$29,682 \$23,643 \$32,913 \$15,342 \$621 \$5,082 \$10,848 \$5,571	\$0 \$0 \$3,028,062 \$22,605 \$2,721 \$3,480 \$33,303 \$158,106 \$2,161,557 \$36,690 \$22,029 \$29,682 \$23,643 \$32,913 \$15,342 \$621 \$5,082 \$10,848 \$5,571	\$16,320 \$0 \$0 \$0 \$3,028,062 \$22,605 \$2,721 \$3,480 \$33,303 \$158,106 \$2,161,557 \$36,690 \$22,029 \$29,682 \$23,643 \$32,913 \$15,342 \$621 \$5,082 \$10,848 \$5,571	\$16,320 \$0 \$0 \$22,605 \$2,721 \$3,486 \$33,303 \$158,106 \$2,161,557 \$36,690 \$22,029 \$29,682 \$32,913 \$15,342 \$621 \$5,082 \$10,848 \$5,571
TOTAL 461835 462178 462181 462182 462184 462185 462186 462187 462188 462190 462192 462193 462194 462195 462197 462198 462199	CITIZENS TUOLUMNE PACIFIC BELL  COLORADO SUNFLOWER TEL - CO AGATE TEL CO BIJOU TEL COOP ASSOC BLANCA TEL CO DELTA COUNTY TEL CO CENTURYTEL OF EAGLE EASTERN SLOPE RURAL EL PASO COUNTY TEL FARMERS TEL CO - CO HAXTUN TEL CO COLORADO (CONT.) BIG SANDY TELECOM NUCLA-NATURITA TEL NUNN TEL CO SOUTH PARK TEL. CO. PEETZ COOP TEL CO PHILLIPS COUNTY TEL PINE DRIVE TEL CO PLAINS COOP TEL ASSN	\$0 \$0 \$0 \$12,480,408 \$37,487 \$11,105 \$0 \$126,036 \$561,510 \$9,446,292 \$146,831 \$0 \$80,255 \$106,567 \$62,820 \$102,966 \$53,207 \$3,186 \$23,303 \$44,351 \$22,919 \$174,469	\$0 \$0 \$11,987,184 \$89,508 \$10,776 \$131,868 \$626,028 \$8,558,712 \$145,272 \$0 \$87,228 \$117,528 \$93,612 \$130,320 \$60,744 \$0 \$20,124 \$42,948 \$22,056 \$272,028	\$0 \$0 \$0 \$12,112,248 \$90,420 \$10,884 \$13,920 \$133,212 \$632,424 \$8,646,228 \$146,760 \$0 \$88,116 \$118,728 \$94,572 \$131,652 \$61,368 \$2,484 \$20,328 \$43,392 \$22,284 \$274,812	\$0 \$0 \$3,028,062 \$22,605 \$2,721 \$3,480 \$33,303 \$158,106 \$2,161,557 \$36,690 \$0 \$22,029 \$29,682 \$23,643 \$32,913 \$15,342 \$621 \$5,082 \$10,848 \$5,571 \$68,703	\$0 \$0 \$0 \$22,605 \$2,721 \$3,480 \$33,303 \$158,106 \$2,161,557 \$36,690 \$0 \$22,029 \$29,682 \$23,643 \$32,913 \$15,342 \$621 \$5,082 \$10,848 \$5,571 \$68,703	\$16,320 \$0 \$0 \$0 \$22,605 \$2,721 \$3,480 \$33,303 \$158,106 \$2,161,557 \$36,690 \$22,029 \$29,682 \$23,643 \$32,913 \$15,342 \$621 \$5,082 \$10,848 \$5,571 \$68,703	\$16,320 \$0 \$0 \$22,605 \$2,721 \$3,480 \$33,303 \$158,106 \$2,161,557 \$36,690 \$22,029 \$29,682 \$23,643 \$32,913 \$15,342 \$621 \$5,082 \$10,848 \$5,571 \$68,703
TOTAL 461835 462178 462181 462182 462184 462185 462186 462187 462188 462190  462192 462193 462194 462195 462197 462198 462199 462199 462201	CITIZENS TUOLUMNE PACIFIC BELL  COLORADO SUNFLOWER TEL - CO AGATE TEL CO BIJOU TEL COOP ASSOC BLANCA TEL CO DELTA COUNTY TEL CO CENTURYTEL OF EAGLE EASTERN SLOPE RURAL EL PASO COUNTY TEL FARMERS TEL CO - CO HAXTUN TEL CO COLORADO (CONT.) BIG SANDY TELECOM NUCLA-NATURITA TEL NUNN TEL CO SOUTH PARK TEL. CO. PEETZ COOP TEL CO PHILLIPS COUNTY TEL PINE DRIVE TEL CO	\$0 \$0 \$12,480,408 \$37,487 \$11,105 \$0 \$126,036 \$561,510 \$9,446,292 \$146,831 \$0 \$80,255 \$106,567 \$102,966 \$53,207 \$3,186 \$23,303 \$44,351 \$22,919	\$0 \$0 \$11,987,184 \$89,508 \$10,776 \$13,776 \$131,868 \$626,028 \$8,558,712 \$145,272 \$0 \$87,228 \$117,528 \$130,320 \$60,744 \$0 \$20,124 \$42,948 \$22,056	\$0 \$0 \$0 \$12,112,248 \$90,420 \$10,884 \$13,920 \$133,212 \$632,424 \$8,646,228 \$146,760 \$0 \$88,116 \$118,728 \$94,572 \$131,652 \$61,368 \$2,484 \$20,328 \$43,392 \$22,284 \$274,812 \$9,696	\$0 \$0 \$3,028,062 \$22,605 \$2,721 \$3,480 \$33,303 \$158,106 \$2,161,557 \$36,690 \$0 \$22,029 \$29,682 \$23,643 \$32,913 \$15,342 \$621 \$5,082 \$10,848 \$5,571 \$68,703 \$2,424	\$0 \$0 \$3,028,062 \$22,605 \$2,721 \$3,480 \$33,303 \$158,106 \$2,161,557 \$36,690 \$22,029 \$29,682 \$23,643 \$32,913 \$15,342 \$621 \$5,082 \$10,848 \$5,571 \$68,703 \$2,424	\$16,320 \$0 \$0 \$0 \$3,028,062 \$22,605 \$2,721 \$3,480 \$33,303 \$158,106 \$2,161,557 \$36,690 \$22,029 \$29,682 \$23,643 \$32,913 \$15,342 \$621 \$5,082 \$10,848 \$5,571	\$16,320 \$0 \$3,028,062 \$22,606 \$2,721 \$3,480 \$33,303 \$158,106 \$2,161,557 \$36,690 \$2,025 \$29,682 \$29,682 \$15,344 \$5,571 \$68,703 \$68,703 \$2,424
TOTAL 461835 462178 462181 462182 462184 462185 462186 462187 462188 462190  462192 462193 462194 462195 462196 462197 462198 462199 462201 462201	CITIZENS TUOLUMNE PACIFIC BELL  COLORADO  SUNFLOWER TEL - CO AGATE TEL CO BIJOU TEL COOP ASSOC BLANCA TEL CO DELTA COUNTY TEL CO CENTURYTEL OF EAGLE EASTERN SLOPE RURAL EL PASO COUNTY TEL FARMERS TEL CO - CO HAXTUN TEL CO COLORADO (CONT.) BIG SANDY TELECOM NUCLA-NATURITA TEL NUNN TEL CO SOUTH PARK TEL. CO. PEETZ COOP TEL CO PHILLIPS COUNTY TEL PINE DRIVE TEL CO PLAINS COOP TEL ASSN RICO TEL CO	\$0 \$0 \$12,480,408 \$37,487 \$11,105 \$0 \$126,036 \$561,510 \$9,446,292 \$146,831 \$0 \$80,255 \$106,567 \$62,820 \$102,966 \$53,207 \$3,186 \$23,303 \$44,351 \$22,919 \$174,469 \$8,015	\$0 \$0 \$11,987,184 \$89,508 \$10,776 \$131,868 \$626,028 \$8,558,712 \$145,272 \$87,228 \$117,528 \$93,612 \$130,320 \$60,744 \$0 \$20,124 \$42,948 \$22,056 \$272,028 \$9,600	\$0 \$0 \$0 \$12,112,248 \$90,420 \$10,884 \$13,920 \$133,212 \$632,424 \$8,646,228 \$146,760 \$0 \$88,116 \$118,728 \$94,572 \$131,652 \$61,368 \$2,484 \$20,328 \$43,392 \$22,284 \$274,812	\$0 \$0 \$3,028,062 \$22,605 \$2,721 \$3,480 \$33,303 \$158,106 \$2,161,557 \$36,690 \$0 \$22,029 \$29,682 \$23,643 \$32,913 \$15,342 \$621 \$5,082 \$10,848 \$5,571 \$68,703	\$0 \$0 \$0 \$22,605 \$2,721 \$3,480 \$33,303 \$158,106 \$2,161,557 \$36,690 \$0 \$22,029 \$29,682 \$23,643 \$32,913 \$15,342 \$621 \$5,082 \$10,848 \$5,571 \$68,703	\$16,320 \$0 \$0 \$0 \$3,028,062 \$22,605 \$2,721 \$3,480 \$33,303 \$158,106 \$2,161,557 \$36,690 \$0 \$22,029 \$29,682 \$23,643 \$32,913 \$15,342 \$621 \$5,082 \$10,848 \$5,571 \$68,703 \$2,424	\$16,320 \$0 \$0 \$22,605 \$2,721 \$3,486 \$33,303 \$158,106 \$2,161,557 \$36,690 \$22,025 \$29,682 \$32,913 \$15,342 \$621 \$5,571 \$68,703 \$2,424
TOTAL 461835 462178 462181 462182 462184 462185 462186 462187 462188 462190 462192 462193 462194 462195 462196 462197 462198 462199 462201 462202 462203	CITIZENS TUOLUMNE PACIFIC BELL  COLORADO  SUNFLOWER TEL - CO AGATE TEL CO BIJOU TEL COOP ASSOC BLANCA TEL CO DELTA COUNTY TEL CO CENTURYTEL OF EAGLE EASTERN SLOPE RURAL EL PASO COUNTY TEL FARMERS TEL CO - CO HAXTUN TEL CO COLORADO (CONT.) BIG SANDY TELECOM NUCLA-NATURITA TEL NUNN TEL CO SOUTH PARK TEL. CO. PEETZ COOP TEL CO PHILLIPS COUNTY TEL PINE DRIVE TEL CO PLAINS COOP TEL ASSN RICO TEL CO ROGGEN TEL COOP CO	\$0 \$0 \$12,480,408 \$37,487 \$11,105 \$0 \$126,036 \$561,510 \$9,446,292 \$146,831 \$0 \$80,255 \$106,567 \$62,820 \$102,966 \$53,207 \$3,186 \$23,303 \$44,351 \$22,919 \$174,469 \$8,015	\$0 \$0 \$11,987,184 \$89,508 \$10,776 \$13,776 \$131,868 \$626,028 \$8,558,712 \$145,272 \$0 \$87,228 \$117,528 \$93,612 \$130,320 \$60,744 \$0 \$20,124 \$42,948 \$22,056 \$272,028 \$9,600 \$68,628	\$0 \$0 \$0 \$12,112,248 \$90,420 \$10,884 \$13,920 \$133,212 \$632,424 \$8,646,228 \$146,760 \$8,116 \$118,728 \$94,572 \$131,652 \$61,368 \$2,484 \$20,328 \$43,392 \$22,284 \$274,812 \$9,696 \$69,336	\$0 \$0 \$3,028,062 \$22,605 \$2,721 \$3,480 \$33,303 \$158,106 \$2,161,557 \$36,690 \$22,029 \$29,682 \$23,643 \$32,913 \$15,342 \$621 \$5,082 \$10,848 \$5,571 \$68,703 \$2,424 \$17,334	\$0 \$0 \$0 \$3,028,062 \$22,605 \$2,721 \$3,480 \$33,303 \$158,106 \$2,161,557 \$36,690 \$22,029 \$29,682 \$23,643 \$32,913 \$15,342 \$621 \$5,082 \$10,848 \$5,571 \$68,703 \$2,424 \$17,334	\$16,320 \$0 \$0 \$0 \$3,028,062 \$22,605 \$2,721 \$3,480 \$33,303 \$158,106 \$2,161,557 \$36,690 \$0 \$22,029 \$29,682 \$23,643 \$32,913 \$15,342 \$621 \$5,082 \$10,848 \$5,571 \$68,703 \$2,424 \$17,334	\$16,320 \$0 \$2,260 \$2,721 \$3,486 \$33,303 \$158,106 \$2,161,557 \$36,690 \$22,025 \$29,682 \$32,913 \$15,344 \$621 \$5,082 \$10,846 \$5,571 \$68,703 \$2,423 \$17,334 \$66,804
TOTAL 461835 462178 462181 462182 462184 462188 462189 462190  462192 462193 462194 462195 462199 462199 462199 462199 462199 462199 462203 462203 462204	CITIZENS TUOLUMNE PACIFIC BELL  COLORADO SUNFLOWER TEL - CO AGATE TEL CO BIJOU TEL COOP ASSOC BLANCA TEL CO DELTA COUNTY TEL CO CENTURYTEL OF EAGLE EASTERN SLOPE RURAL EL PASO COUNTY TEL FARMERS TEL CO - CO HAXTUN TEL CO COLORADO (CONT.) BIG SANDY TELECOM NUCLA-NATURITA TEL NUNN TEL CO SOUTH PARK TEL. CO. PEETZ COOP TEL CO PHILLIPS COUNTY TEL PINE DRIVE TEL CO PLAINS COOP TEL ASSN RICO TEL CO ROGGEN TEL COOP CO RYE TELEPHONE CO	\$0 \$0 \$12,480,408 \$37,487 \$11,105 \$0 \$126,036 \$561,510 \$9,446,292 \$146,831 \$0 \$80,255 \$106,567 \$62,820 \$102,966 \$53,207 \$3,186 \$23,303 \$44,351 \$22,919 \$174,469 \$8,015 \$74,981 \$219,619	\$0 \$0 \$11,987,184 \$89,508 \$10,776 \$13,1,868 \$626,028 \$8,558,712 \$145,272 \$0 \$87,228 \$117,528 \$93,612 \$130,320 \$60,744 \$0 \$22,056 \$272,028 \$9,600 \$68,628 \$264,516	\$0 \$0 \$0 \$12,112,248 \$90,420 \$110,884 \$13,920 \$133,212 \$632,424 \$8,646,228 \$146,760 \$88,116 \$118,728 \$94,572 \$131,652 \$61,368 \$2,484 \$20,328 \$43,392 \$22,284 \$274,812 \$9,696 \$69,336 \$267,216	\$0 \$0 \$3,028,062 \$22,605 \$2,721 \$3,480 \$33,303 \$158,106 \$2,161,557 \$36,690 \$22,029 \$29,682 \$23,643 \$32,913 \$15,342 \$621 \$5,082 \$10,848 \$5,571 \$68,703 \$2,424 \$17,334 \$66,804	\$0 \$0 \$3,028,062 \$22,605 \$2,721 \$3,480 \$33,303 \$158,106 \$2,161,557 \$36,690 \$22,029 \$29,682 \$23,643 \$32,913 \$15,342 \$621 \$5,082 \$10,848 \$5,571 \$68,703 \$2,424 \$17,334 \$66,804	\$16,320 \$0 \$0 \$0 \$2,605 \$2,721 \$3,480 \$33,303 \$158,106 \$2,161,557 \$36,690 \$0 \$22,029 \$29,682 \$23,643 \$32,913 \$15,342 \$61 \$5,082 \$10,848 \$5,571 \$68,703 \$2,424 \$17,334 \$66,804	\$16,320 \$0 \$0 \$22,605 \$2,721 \$3,486 \$33,303 \$158,106 \$2,161,557 \$36,690 \$22,029 \$29,682 \$23,643 \$32,913 \$15,342 \$621 \$5,082 \$10,846 \$5,571 \$68,703 \$2,424 \$17,334 \$66,804
TOTAL 461835 462178 462181 462182 462184 462185 462187 462188 462190  462192 462193 462194 462195 462199 462199 462199 462201 462202 462203 462204 462206	CITIZENS TUOLUMNE PACIFIC BELL  COLORADO  SUNFLOWER TEL - CO AGATE TEL CO BIJOU TEL COOP ASSOC BLANCA TEL CO DELTA COUNTY TEL CO CENTURYTEL OF EAGLE EASTERN SLOPE RURAL EL PASO COUNTY TEL FARMERS TEL CO - CO HAXTUN TEL CO COLORADO (CONT.) BIG SANDY TELECOM NUCLA-NATURITA TEL NUNN TEL CO SOUTH PARK TEL. CO. PEETZ COOP TEL CO PHILLIPS COUNTY TEL PINE DRIVE TEL CO PLAINS COOP TEL ASSN RICO TEL CO ROGGEN TEL COOP CO RYE TELEPHONE CO COLUMBINE ACQ CORP	\$0 \$0 \$12,480,408 \$37,487 \$11,105 \$0 \$126,036 \$561,510 \$9,446,292 \$146,831 \$0 \$80,255 \$106,567 \$62,820 \$102,966 \$53,207 \$3,186 \$23,303 \$44,351 \$22,919 \$174,469 \$8,015 \$74,981 \$219,619 \$175,632	\$0 \$0 \$111,987,184 \$89,508 \$10,776 \$131,868 \$626,028 \$8,558,712 \$145,272 \$0 \$87,228 \$117,528 \$130,320 \$60,744 \$0 \$20,124 \$42,948 \$22,056 \$272,028 \$9,600 \$68,628 \$264,516 \$152,028	\$0 \$0 \$12,112,248 \$90,420 \$10,884 \$13,920 \$133,212 \$632,424 \$8,646,228 \$146,760 \$0 \$88,116 \$118,728 \$94,572 \$131,652 \$61,368 \$2,484 \$20,328 \$43,392 \$27,284 \$274,812 \$9,696 \$69,336 \$267,216 \$153,588	\$0 \$0 \$3,028,062 \$22,605 \$2,721 \$3,480 \$33,303 \$158,106 \$2,161,557 \$36,690 \$22,029 \$29,682 \$23,643 \$32,913 \$15,342 \$621 \$5,082 \$10,848 \$5,571 \$68,703 \$2,424 \$17,334 \$66,804 \$38,397	\$0 \$0 \$3,028,062 \$22,605 \$2,721 \$3,480 \$33,303 \$158,106 \$2,161,557 \$36,690 \$0 \$22,029 \$29,682 \$23,643 \$32,913 \$15,342 \$621 \$5,082 \$10,848 \$5,571 \$68,703 \$2,424 \$17,334 \$66,804 \$38,397	\$16,320 \$0 \$0 \$0 \$22,605 \$2,721 \$3,480 \$33,303 \$158,106 \$2,161,557 \$36,690 \$22,029 \$29,682 \$23,643 \$32,913 \$15,342 \$621 \$5,082 \$10,848 \$5,571 \$68,703 \$2,424 \$17,334 \$66,804 \$38,397	\$16,320 \$0 \$0 \$22,605 \$2,721 \$3,480 \$33,303 \$158,106 \$2,161,557 \$36,690 \$22,025 \$29,682 \$15,342 \$621 \$5,082 \$10,848 \$5,571 \$68,703 \$2,424 \$17,334 \$66,804 \$38,397 \$2,166
TOTAL 461835 462178 462181 462182 462184 462186 462187 462188 462190  462192 462193 462194 462194 462194 462195 462196 462197 462198 462199 462201 462202 462203 462204 462206 462207 462208	CITIZENS TUOLUMNE PACIFIC BELL  COLORADO  SUNFLOWER TEL - CO AGATE TEL CO BIJOU TEL COOP ASSOC BLANCA TEL CO DELTA COUNTY TEL CO CENTURYTEL OF EAGLE EASTERN SLOPE RURAL EL PASO COUNTY TEL FARMERS TEL CO - CO HAXTUN TEL CO COLORADO (CONT.) BIG SANDY TELECOM NUCLA-NATURITA TEL NUNN TEL CO SOUTH PARK TEL. CO. PEETZ COOP TEL CO PHILLIPS COUNTY TEL PINE DRIVE TEL CO PLAINS COOP TEL ASSN RICO TEL CO ROGGEN TEL COOP CO RYE TELEPHONE CO COLUMBINE ACQ CORP STONEHAM COOP TEL CO STRASBURG TEL CO CENTURYTEL-COLORADO	\$0 \$0 \$12,480,408 \$37,487 \$11,105 \$0 \$126,036 \$561,510 \$9,446,292 \$146,831 \$0 \$80,255 \$106,567 \$62,820 \$102,966 \$53,207 \$3,186 \$23,303 \$44,351 \$22,919 \$174,469 \$8,015 \$74,981 \$219,619 \$175,632 \$8,795 \$109,421 \$767,965	\$0 \$0 \$11,987,184 \$89,508 \$10,776 \$131,868 \$626,028 \$8,558,712 \$145,272 \$0 \$87,228 \$117,528 \$93,612 \$130,320 \$60,744 \$0 \$22,056 \$272,028 \$9,600 \$68,628 \$264,516 \$152,028 \$8,580 \$171,984 \$818,772	\$0 \$0 \$0 \$12,112,248 \$90,420 \$11,884 \$13,920 \$133,212 \$632,424 \$8,646,228 \$146,760 \$88,116 \$118,728 \$94,572 \$131,652 \$61,368 \$2,484 \$20,328 \$43,392 \$22,284 \$274,812 \$9,696 \$69,336 \$267,216 \$153,588 \$8,664 \$173,748 \$827,148	\$0 \$0 \$3,028,062 \$22,605 \$2,721 \$3,480 \$33,303 \$158,106 \$2,161,557 \$36,690 \$22,029 \$29,682 \$23,643 \$32,913 \$15,342 \$621 \$5,082 \$10,848 \$5,571 \$68,703 \$2,424 \$17,334 \$66,804 \$38,397 \$2,166 \$43,437 \$206,787	\$0 \$0 \$3,028,062 \$22,605 \$2,721 \$3,480 \$33,303 \$158,106 \$2,161,557 \$36,690 \$22,029 \$29,682 \$23,643 \$32,913 \$15,342 \$621 \$5,082 \$10,848 \$5,571 \$68,703 \$2,424 \$17,334 \$66,804 \$38,397 \$2,166 \$43,437 \$206,787	\$16,320 \$0 \$0 \$0 \$2,605 \$2,721 \$3,480 \$33,303 \$158,106 \$2,161,557 \$36,690 \$22,029 \$29,682 \$23,643 \$32,913 \$15,342 \$621 \$5,082 \$10,848 \$5,571 \$68,703 \$2,424 \$17,334 \$66,804 \$38,397 \$2,166 \$43,437 \$206,787	\$16,320 \$0 \$0 \$22,605 \$2,721 \$3,486 \$33,303 \$158,106 \$2,161,557 \$36,690 \$22,025 \$29,682 \$32,913 \$15,342 \$62,102 \$5,577 \$68,703 \$2,424 \$17,334 \$66,804 \$38,397 \$2,166 \$43,437 \$206,787
TOTAL 461835 462178 462181 462182 462184 462188 462188 462190 462192 462193 462194 462199 462197 462198 462199 462201 462202 462203 462204 462208 462208 462208	CITIZENS TUOLUMNE PACIFIC BELL  COLORADO  SUNFLOWER TEL - CO AGATE TEL CO BIJOU TEL COOP ASSOC BLANCA TEL CO DELTA COUNTY TEL CO CENTURYTEL OF EAGLE EASTERN SLOPE RURAL EL PASO COUNTY TEL FARMERS TEL CO - CO HAXTUN TEL CO COLORADO (CONT.) BIG SANDY TELECOM NUCLA-NATURITA TEL NUNN TEL CO SOUTH PARK TEL. CO. PEETZ COOP TEL CO PHILLIPS COUNTY TEL PINE DRIVE TEL CO ROGGEN TEL COP COCOLOMBINE ACQ COPP STONEHAM COOP TEL CO STRASBURG TEL CO STRASBURG TEL CO	\$0 \$0 \$12,480,408 \$37,487 \$11,105 \$0 \$126,036 \$561,510 \$9,446,292 \$146,831 \$0 \$80,255 \$106,567 \$62,820 \$102,966 \$53,207 \$3,186 \$23,303 \$44,351 \$22,919 \$174,469 \$8,015 \$74,981 \$219,619 \$175,632 \$8,795 \$109,421	\$0 \$0 \$11,987,184 \$89,508 \$10,776 \$131,868 \$626,028 \$8,558,712 \$145,272 \$0 \$87,228 \$117,528 \$93,612 \$130,320 \$60,744 \$0 \$20,124 \$42,948 \$22,056 \$272,028 \$9,600 \$68,628 \$264,516 \$152,028 \$8,580 \$171,984 \$818,772 \$62,544	\$0 \$0 \$12,112,248 \$90,420 \$10,884 \$13,920 \$133,212 \$632,424 \$8,646,228 \$146,760 \$88,116 \$118,728 \$94,572 \$131,652 \$61,368 \$2,484 \$20,328 \$43,392 \$22,284 \$274,812 \$9,696 \$69,336 \$267,216 \$153,588 \$8,664 \$173,748	\$0 \$0 \$3,028,062 \$22,605 \$2,721 \$3,480 \$33,303 \$158,106 \$2,161,557 \$36,690 \$0 \$22,029 \$29,682 \$23,643 \$32,913 \$15,342 \$621 \$5,082 \$10,848 \$5,571 \$68,703 \$2,424 \$17,334 \$66,804 \$38,397 \$2,166 \$43,437	\$0 \$0 \$3,028,062 \$22,605 \$2,721 \$3,480 \$33,303 \$158,106 \$2,161,557 \$36,690 \$22,029 \$29,682 \$23,643 \$32,913 \$15,342 \$621 \$5,082 \$10,848 \$5,571 \$68,703 \$2,424 \$17,334 \$66,804 \$38,397 \$2,166 \$43,437	\$16,320 \$0 \$0 \$0 \$2,605 \$2,605 \$2,721 \$3,480 \$33,303 \$158,106 \$2,161,557 \$36,690 \$0 \$22,029 \$29,682 \$23,643 \$32,913 \$15,342 \$621 \$5,082 \$10,848 \$5,571 \$68,703 \$2,424 \$17,334 \$66,804 \$38,397 \$2,166 \$43,437	\$16,320 \$0 \$0 \$3,028,062 \$22,605 \$2,721 \$3,480 \$33,303 \$158,106 \$2,161,557 \$36,690 \$22,029 \$22,029

Table 3.13 Long Term Support Payment Projections by Study Area

Study Area		1998	1999	2000	2000	2000	2000	2000
ID Code	Study Area Name	Total	Total	Total	1st Quarter	2nd Quarter	3rd Quarter	4th Quarter
465102	U S WEST, INC CO	\$0	\$0	\$0	\$0	\$0	\$0	\$0
	,	·				•		
TOTAL	CONNECTICUT	\$173,885	\$161,316	\$162,960	\$40,740	\$40,740	\$40,740	\$40,740
132454 135200	THE WOODBURY TEL CO SOUTHERN NEW ENGLAND	\$173,885 \$0	\$161,316 \$0	\$162,960 \$0	\$40,740 \$0	\$40,740 \$0	\$40,740 \$0	\$40,740 \$0
133200	SOOTHERN NEW ENGLAND	ΦΟ	φυ	φυ	ΦΟ	φυ	φυ	ΦΟ
TOTAL	DELAWARE	\$0	\$0	\$0	\$0	\$0	\$0	\$0
565010	DIAMOND STATE TEL	\$0	\$0	\$0	\$0	\$0	\$0	\$0
TOTAL	DISTRICT OF COLUMNIA	<b>#</b> 0	<b>#</b> 0	<b>#</b> 0	<b>#</b> 0	<b>*</b>	<b>#</b> 0	<b>*</b> 0
TOTAL 575020	DISTRICT OF COLUMBIA C & P TEL CO OF WASH	\$0 \$0	\$0 \$0	\$0 \$0	\$0 \$0	\$0 \$0	\$0 \$0	\$0 \$0
0.0020	0 4. 122 00 0. 111.0.1	Ų.	ψo.	ψo.	Ψ.	<b>\$</b> 0	<b>Q</b> 0	<b>Q</b> 0
TOTAL	FLORIDA	\$6,216,006	\$5,267,508	\$5,321,388	\$1,330,347	\$1,330,347	\$1,330,347	\$1,330,347
210291 210318	GTC, INC. FRONTIER COMM-SOUTH	\$243,018	\$187,356	\$189,276	\$47,319	\$47,319	\$47,319	\$47,319
210318	GTE FLORIDA INC.	\$0 \$0	\$0 \$0	\$0 \$0	\$0 \$0	\$0 \$0	\$0 \$0	\$0 \$0
210329	GTC, INC.	\$315,401	\$324,936	\$328,260	\$82,065	\$82,065	\$82,065	\$82,065
210330	VISTA-UNITED TELCOM	\$484,931	\$255,828	\$258,444	\$64,611	\$64,611	\$64,611	\$64,611
210331	ITS TELECOMM. SYS.	\$357,528	\$385,824	\$389,772	\$97,443	\$97,443	\$97,443	\$97,443
210335 210336	NORTHEAST FLORIDA ALLTEL FLORIDA INC.	\$594,803 \$2,575,079	\$524,016 \$1,977,048	\$529,380 \$1,997,268	\$132,345 \$499,317	\$132,345 \$499,317	\$132,345 \$499,317	\$132,345 \$499,317
210338	QUINCY TEL CO-FL DIV	\$579.114	\$587.112	\$593.112	\$148,278	\$148,278	\$148,278	\$148,278
210339	GTC, INC.	\$1,066,134	\$1,025,388	\$1,035,876	\$258,969	\$258,969	\$258,969	\$258,969
210341	SPRINT-FLORIDA, INC.	\$0	\$0	\$0	\$0	\$0	\$0	\$0
215191	SOUTHERN BELL-FL	\$0	\$0	\$0	\$0	\$0	\$0	\$0
TOTAL	GEORGIA	\$17,469,442	\$17,682,108	\$17,862,864	\$4,465,716	\$4,465,716	\$4,465,716	\$4,465,716
220324	VALLEY TEL CO	\$121,343	\$118,956	\$120,168	\$30,042	\$30,042	\$30,042	\$30,042
220338	QUINCY TEL CO-GA DIV	\$44,610	\$51,888	\$52,416	\$13,104	\$13,104	\$13,104	\$13,104
220344	ALMA TEL CO	\$494,568	\$512,628	\$517,872	\$129,468	\$129,468	\$129,468	\$129,468
220346 220347	BLUE RIDGE TEL CO BRANTLEY TEL CO	\$252,505 \$443,663	\$249,936 \$512,544	\$252,492 \$517,788	\$63,123 \$129,447	\$63,123 \$129,447	\$63,123 \$129,447	\$63,123 \$129,447
220347	BULLOCH COUNTY RURAL	\$565,001	\$492,144	\$497,172	\$124,293	\$124,293	\$124,293	\$124,293
220351	CAMDEN TEL & TEL CO	\$266,069	\$0	\$0	\$0	\$0	\$0	\$0
220354	CHICKAMAUGA TEL CORP	\$66,396	\$93,132	\$94,080	\$23,520	\$23,520	\$23,520	\$23,520
220355 220356	CITIZENS TEL CO - GA COASTAL UTILITIES	\$500,119 \$979,145	\$563,712 \$856,920	\$569,472 \$865,680	\$142,368	\$142,368 \$216,420	\$142,368 \$216,420	\$142,368 \$216,420
220356	ALLTEL GEORGIA INC.	\$2,481,731	\$2,344,128	\$2,368,092	\$216,420 \$592,023	\$216,420 \$592,023	\$592,023	\$592,023
220358	DARIEN TEL CO	\$487,543	\$634,200	\$640,680	\$160,170	\$160,170	\$160,170	\$160,170
220360	ELLIJAY TEL CO	\$877,104	\$920,916	\$930,336	\$232,584	\$232,584	\$232,584	\$232,584
220362	FRONTIER-FAIRMOUNT	\$0	\$0	\$0	\$0	\$0	\$0	\$0
220364 220365	GEORGIA TEL CORP GLENWOOD TEL CO	\$155,201 \$28,367	\$161,112 \$27,372	\$162,756 \$27,648	\$40,689 \$6,912	\$40,689 \$6,912	\$40,689 \$6,912	\$40,689 \$6,912
220368	HART TEL CO	\$547,465	\$770,976	\$778,860	\$194,715	\$194,715	\$194,715	\$194,715
220369	COMSOUTH TELECOMM	\$242,592	\$373,188	\$377,004	\$94,251	\$94,251	\$94,251	\$94,251
220371	INTERSTATE TEL CO	\$0	\$0	\$0	\$0	\$0	\$0	\$0
220375 220376	NELSON-BALL GROUND PEMBROKE TEL CO	\$204,095 \$418,614	\$199,920 \$256,464	\$201,960 \$259,092	\$50,490 \$64,773	\$50,490 \$64,773	\$50,490 \$64,773	\$50,490 \$64,773
220370	PINELAND TEL COOP	\$621,119	\$589,404	\$595,428	\$148,857	\$148,857	\$148,857	\$148,857
220378	PLANTERS RURAL COOP	\$554,963	\$648,096	\$654,720	\$163,680	\$163,680	\$163,680	\$163,680
220379	PLANT TEL. CO.	\$881,118	\$1,024,896	\$1,035,372	\$258,843	\$258,843	\$258,843	\$258,843
220380	PROGRESSIVE RURAL	\$176,179	\$170,376	\$172,116	\$43,029	\$43,029	\$43,029	\$43,029
220381 220382	PUBLIC SERVICE TEL RINGGOLD TEL CO	\$1,381,524 \$232,897	\$1,420,152 \$223,908	\$1,434,672 \$226,200	\$358,668 \$56,550	\$358,668 \$56,550	\$358,668 \$56,550	\$358,668 \$56,550
220302	GEORGIA (CONT.)	Ψ232,037	Ψ223,300	Ψ220,200	ψ50,550	ψ50,550	ψ30,330	ψ30,330
220386	STANDARD TEL CO	\$3,329,832	\$3,383,904	\$3,418,500	\$854,625	\$854,625	\$854,625	\$854,625
220387	FRONTIER OF GEORGIA	\$292,253	\$287,856	\$290,796	\$72,699	\$72,699	\$72,699	\$72,699
220389 220392	TRENTON TEL CO WAVERLY HALL TEL CO	\$134,856 \$140,670	\$137,556 \$145,368	\$138,960 \$146,856	\$34,740 \$36,714	\$34,740 \$36,714	\$34,740 \$36,714	\$34,740 \$36,714
220392	WILKES TEL & ELC CO	\$408,954	\$376,560	\$380,412	\$36,714 \$95,103	\$36,714 \$95,103	\$95,103	\$95,103
220395	ACCUCOMM TELECOMM.	\$138,948	\$133,896	\$135,264	\$33,816	\$33,816	\$33,816	\$33,816
223036	GEORGIA ALLTEL TELCO	\$0	\$0	\$0	\$0	\$0	\$0	\$0
223037	ALLTEL GEORGIA COMM.	\$0 \$0	\$0 \$0	\$0 \$0	\$0 \$0	\$0 \$0	\$0 \$0	\$0 \$0
225192	SOUTHERN BELL-GA	\$0	\$0	\$0	\$0	\$0	\$0	\$0
TOTAL	GUAM	\$1,036,397	\$1,926,708	\$1,946,412	\$486,603	\$486,603	\$486,603	\$486,603
663800	GUAM TEL. AUTH.	\$1,036,397	\$1,926,708	\$1,946,412	\$486,603	\$486,603	\$486,603	\$486,603
TOT::	LIAMA II	2050 510	**	0150 500	<b>***</b>	400.075	400.075	A00 0==
TOTAL 623021	HAWAII SANDWICH ISLES COMM.	\$253,710 \$157,416	\$0 \$0	\$158,700 \$158,700	\$39,675 \$39,675	\$39,675 \$39,675	\$39,675 \$39,675	\$39,675 \$39,675
623100	GTE HAWAIIAN TEL. CO	\$96,295	\$0 \$0	\$158,700	\$39,675	\$39,675	\$39,675	\$39,673
			·					
TOTAL	IDAHO	\$2,651,783	\$3,424,068	\$3,459,084	\$864,771	\$864,771	\$864,771	\$864,771
472213 472215	ALBION TEL CO INC CAMBRIDGE TEL CO	\$408,869 \$192,793	\$428,508 \$240,420	\$432,888 \$242,880	\$108,222 \$60,720	\$108,222 \$60,720	\$108,222 \$60,720	\$108,222 \$60,720
472215	CUSTER TEL COOP	\$85,398	\$240,420 \$112,572	\$113,724	\$28,431	\$60,720 \$28,431	\$28,431	\$28,431
472220	FILER MUTUAL TEL -ID	\$7,794	\$0	\$0	\$0	\$0	\$0	\$0
472221	FARMERS MUTUAL TEL	\$60,761	\$58,392	\$58,992	\$14,748	\$14,748	\$14,748	\$14,748
472222	FREMONT TELCOM	\$437,869	\$483,876	\$488,820	\$122,205	\$122,205	\$122,205	\$122,205
472223 472225	CENTURY-GEM STATE-ID CENTURYTEL OF IDAHO	\$130,313 \$430,699	\$137,184 \$451,704	\$138,588 \$456,324	\$34,647 \$114,081	\$34,647 \$114,081	\$34,647 \$114,081	\$34,647 \$114,081
412223	DENTOKT TEL OF IDAHO	ψ+30,099	ψ+31,704	ψ+30,324	φ114,001	φι14,001	φι14,001	φι14,001

Table 3.13 Long Term Support Payment Projections by Study Area

Study Area		1998	1999	2000	2000	2000	2000	2000
ID Code	Study Area Name	Total	Total	Total	1st Quarter	2nd Quarter	3rd Quarter	4th Quarter
472226	MIDVALE TEL EXCH INC	\$172,481	\$232,320	\$234,696	\$58,674	\$58,674	\$58,674	\$58,674
472227	MUD LAKE TEL COOP	\$52,243	\$47,844	\$48,336	\$12,084	\$12,084	\$12,084	\$12,084
472230	POTLATCH TEL CO INC	\$84,343	\$102,972	\$104,028	\$26,007	\$26,007	\$26,007	\$26,007
472231	PROJECT MUTUAL TEL	\$193,237	\$219,552	\$221,796	\$55,449	\$55,449	\$55,449	\$55,449
472232	DIRECT COMM-ROCKLAND	\$163,271	\$202,260	\$204,324	\$51,081	\$51,081	\$51,081	\$51,081
472233	RURAL TEL CO - ID	\$108,835	\$114,324	\$115,488	\$28,872	\$28,872	\$28,872	\$28,872
472234	TROY TELEPHONE CO	\$39,871	\$45,840	\$46,308	\$11,577	\$11,577	\$11,577	\$11,577
472295	SILVER STAR TEL- ID	\$0	\$462,936	\$467,676	\$116,919	\$116,919	\$116,919	\$116,919
472416	GTE NORTHWEST INC-ID	\$0	\$0	\$0	\$0	\$0	\$0	\$0
472423	INLAND TEL-ID	\$83,005	\$83,364	\$84,216	\$21,054	\$21,054	\$21,054	\$21,054
474427	CITIZENS TELECOM-ID	\$0	\$0	\$0	\$0	\$0	\$0	\$0
475103	U S WEST, INC ID	\$0	\$0	\$0	\$0	\$0	\$0	\$0
475162	U S WEST, INC ID	\$0	\$0	\$0	\$0	\$0	\$0	\$0
TOTAL	ILLINOIS	\$5,260,687	\$6,149,376	\$6,212,292	\$1,553,073	\$1,553,073	\$1,553,073	\$1,553,073
340976	ADAMS TEL COOP	\$185,820	\$179,412	\$181,248	\$45,312	\$45,312	\$45,312	\$45,312
340978	ALHAMBRA-GRANTFORK	\$38,695	\$48,396	\$48,888	\$12,222	\$12,222	\$12,222	\$12,222
340983	CAMBRIDGE TEL CO -IL	\$54,169	\$51,924	\$52,452	\$13,113	\$13,113	\$13,113	\$13,113
340984	CASS COUNTY TEL CO	\$65,117	\$98,628	\$99,636	\$24,909	\$24,909	\$24,909	\$24,909
340990	CLARKSVILLE MUTUAL	\$14,286	\$13,740	\$13,884	\$3,471	\$3,471	\$3,471	\$3,471
340993	CROSSVILLE TEL CO	\$18,961	\$18,168	\$18,360	\$4,590	\$4,590	\$4,590	\$4,590
340998	FRONTIER-DEPUE	\$25,656	\$25,008	\$25,260	\$6,315			\$6,315
						\$6,315	\$6,315	
341003	EGYPTIAN COOP ASSN	\$144,042	\$241,872	\$244,344	\$61,086	\$61,086	\$61,086	\$61,086
341004	EL PASO TEL CO	\$42,432	\$47,304	\$47,784	\$11,946	\$11,946	\$11,946	\$11,946
341009	C-R TEL CO	\$117,601	\$203,112	\$205,188	\$51,297	\$51,297	\$51,297	\$51,297
341011	FRONTIER OF LAKESIDE	\$0	\$0	\$0	\$0	\$0	\$0	\$0
341012	FLAT ROCK TEL CO-OP	\$180	\$3,576	\$3,612	\$903	\$903	\$903	\$903
341015	GTE NORTH INC IL	\$0	\$0	\$0	\$0	\$0	\$0	\$0
341016	GENESEO TEL CO	\$147,318	\$142,872	\$144,336	\$36,084	\$36,084	\$36,084	\$36,084
341016	GLASFORD TEL CO	\$41,490	\$40,260	\$40,668	\$10,167	\$10,167	\$10,167	\$10,167
341020	GRAFTON TEL CO	\$62,197	\$62,748	\$63,396	\$15,849	\$15,849	\$15,849	\$15,849
341021	GRANDVIEW MUTUAL TEL	\$10,819	\$10,524	\$10,632	\$2,658	\$2,658	\$2,658	\$2,658
341023	GRIDLEY TEL CO	\$58,242	\$66,696	\$67,380	\$16,845	\$16,845	\$16,845	\$16,845
341024	HAMILTON COUNTY COOP	\$114,846	\$112,092	\$113,244	\$28,311	\$28,311	\$28,311	\$28,311
341025	SHAWNEE TELEPHONE CO	\$176,783	\$160,116	\$161,748	\$40,437	\$40,437	\$40,437	\$40,437
341026	HARRISONVILLE TEL CO	\$477,329	\$1,051,524	\$1,062,276	\$265,569	\$265,569	\$265,569	\$265,569
341029	HENRY COUNTY TEL CO	\$50,838	\$48,864	\$49,368	\$12,342	\$12,342	\$12,342	\$12,342
341032								
	HOME TEL CO-ST JACOB	\$216,443	\$216,684	\$218,904	\$54,726	\$54,726	\$54,726	\$54,726
341036	CONTEL IL DBA GTE IL	\$0	\$0	\$0	\$0	\$0	\$0	\$0
341037	IL CONSOLIDATED TEL	\$1,605,385	\$1,577,376	\$1,593,504	\$398,376	\$398,376	\$398,376	\$398,376
341038	FRONTIER OF ILLINOIS	\$0	\$0	\$0	\$0	\$0	\$0	\$0
341041	KINSMAN MUTUAL TEL	\$11,075	\$10,848	\$10,956	\$2,739	\$2,739	\$2,739	\$2,739
341043	LA HARPE TEL CO	\$159,167	\$140,256	\$141,696	\$35,424	\$35,424	\$35,424	\$35,424
341045	LEAF RIVER TEL CO	\$135,798	\$164,844	\$166,536	\$41,634	\$41,634	\$41,634	\$41,634
341046	LEONORE MUTUAL TEL	\$10,903	\$10,668	\$10,776	\$2,694	\$2,694	\$2,694	\$2,694
341040	ILLINOIS (CONT.)	φ10,903	\$10,000	\$10,770	Ψ2,094	Ψ2,094	Ψ2,094	Ψ2,034
341047	MCDONOUGH TEL COOP	¢404 00E	\$178,872	\$180,696	\$45.174	\$45,174	\$45,174	\$45,174
		\$184,235			+ -,		. ,	. ,
341048	MCNABB TEL CO	\$11,579	\$14,580	\$14,724	\$3,681	\$3,681	\$3,681	\$3,681
341049	MADISON TEL CO	\$199,902	\$337,608	\$341,064	\$85,266	\$85,266	\$85,266	\$85,266
341050	MARSEILLES TEL CO	\$64,470	\$61,764	\$62,400	\$15,600	\$15,600	\$15,600	\$15,600
341053	METAMORA TEL CO	\$84,389	\$81,576	\$82,416	\$20,604	\$20,604	\$20,604	\$20,604
341054	MID CENTURY TEL COOP	\$219,475	\$214,872	\$217,068	\$54,267	\$54,267	\$54,267	\$54,267
341055	FRONTIER-MIDLAND	\$0	\$0	\$0	\$0	\$0	\$0	\$0
341057	GALLATIN RIVER COMM.	\$0	\$0	\$0	\$0	\$0	\$0	\$0
341057	MONTROSE MUTUAL TEL	\$39,443	\$40,824	\$41,244	\$10,311	\$10,311	\$10,311	\$10,311
341060	MOULTRIE INDEPENDENT	\$132,427	\$121,116	\$122,352	\$30,588	\$30,588	\$30,588	\$30,588
341061	FRONTIER-MT. PULASKI	\$0	\$0	\$0	\$0	\$0	\$0	\$0
341062	NEW WINDSOR TEL CO	\$20,057	\$19,704	\$19,908	\$4,977	\$4,977	\$4,977	\$4,977
341065	ODIN TEL EXCH INC	\$166,704	\$150,288	\$151,824	\$37,956	\$37,956	\$37,956	\$37,956
341066	ONEIDA TEL EXCHANGE	\$11,807	\$0	\$0	\$0	\$0	\$0	\$0
341067	FRONTIER-ORION	\$0	\$0	\$0	\$0	\$0	\$0	\$0
341073	FRONTIER-PRAIRIE	\$0	\$0	\$0	\$0	\$0	\$0	\$0
341075	REYNOLDS TEL CO, INC	\$15,959	\$15,228	\$15,384	\$3,846	\$3,846	\$3,846	\$3,846
	·	\$15,959 \$0	\$15,226	\$15,364 \$0	\$3,646 \$0	\$3,646 \$0		\$3,046 \$0
341079	FRONTIER-SCHUYLER						\$0 \$4.740	
341086	TONICA TEL CO	\$19,133	\$18,780	\$18,972	\$4,743	\$4,743	\$4,743	\$4,743
341087	VIOLA HOME TEL CO	\$24,036	\$23,232	\$23,472	\$5,868	\$5,868	\$5,868	\$5,868
341088	WABASH TEL COOP, INC	\$25,585	\$75,408	\$76,176	\$19,044	\$19,044	\$19,044	\$19,044
341091	WOODHULL COMMUNITY	\$17,244	\$7,980	\$8,064	\$2,016	\$2,016	\$2,016	\$2,016
341092	STELLE TEL CO	\$9,043	\$8,796	\$8,892	\$2,223	\$2,223	\$2,223	\$2,223
341093	YATES CITY TEL CO	\$29,605	\$31,236	\$31,560	\$7,890	\$7,890	\$7,890	\$7,890
343035	GTE SOUTH-IL	\$0	\$0	\$0	\$0	\$0	\$0	\$0
345070	ILLINOIS BELL TEL CO	\$0 \$0	\$0 \$0	\$0 \$0	\$0 \$0	\$0 \$0	\$0 \$0	\$0
343070	LELIVOIO BELL TEL GO	φυ	φυ	φυ	φυ	φυ	φυ	φυ
TOTAL	INDIANA	\$5,051,789	\$5,082,132	\$5,134,140	\$1,283,535	\$1,283,535	\$1,283,535	\$1,283,535
320742	BLOOMINGDALE HOME	\$56,599	\$58,224	\$58,824	\$14,706	\$14,706	\$14,706	\$14,706
320744	CAMDEN TEL CO - IN	\$73,591	\$72,180	\$72,924	\$18,231	\$18,231	\$18,231	\$18,231
320747	CENTURYTEL-CENTR IN	\$282,361	\$282,276	\$285,168	\$71,292	\$71,292	\$71,292	\$71,292
320750	FRONTIER OF INDIANA	\$80,629	\$78,192	\$78,996	\$19,749	\$19,749	\$19,749	\$19,749
320751	CITIZENS TEL CORP	\$63,701	\$61,608	\$62,244	\$15,561	\$15,561	\$15,561	\$15,561
320753	CLAY CTY RURAL COOP	\$231,253	\$285,708	\$288,624	\$72,156	\$72,156	\$72,156	\$72,156
320756	CRAIGVILLE TEL CO	\$28,829	\$27,852	\$28,140	\$7,035	\$7,035	\$7,035	\$7,035
,	1	,	Ţ,OOL	Ţ <b>_</b> 0,0	ψ.,000	ψ.,000	ψ.,550	ψ.,550

Table 3.13 Long Term Support Payment Projections by Study Area

320771		1998	1999	2000	2000	2000	2000	2000
320759 [ 320771 (	Study Area Name	Total	Total	Total	1st Quarter	2nd Quarter	3rd Quarter	4th Quarter
320771								
320771	DAVIESS-MARTIN RURAL	\$227,227	\$241,956	\$244,428	\$61,107	\$61,107	\$61,107	\$61,107
	GEETINGSVILLE TEL CO	\$18,733	\$18,276	\$18,468	\$4,617	\$4,617	\$4,617	\$4,617
320772	GTE NORTH INC IN	\$0,733	\$10,270	\$10,400	\$4,017	\$0	\$4,017	\$0
I I								
	HANCOCK RURAL CORP	\$180,594	\$172,728	\$174,492	\$43,623	\$43,623	\$43,623	\$43,623
	COMM CORP OF INDIANA	\$699,259	\$696,216	\$703,332	\$175,833	\$175,833	\$175,833	\$175,833
	HOME CO OF PITTSBORO	\$54,601	\$53,580	\$54,132	\$13,533	\$13,533	\$13,533	\$13,533
	HOME TEL CO INC	\$78,011	\$76,752	\$77,532	\$19,383	\$19,383	\$19,383	\$19,383
	CONTEL-IN DBA GTE IN	\$0	\$0	\$0	\$0	\$0	\$0	\$0
320783 I	LIGONIER TEL CO	\$37,254	\$35,496	\$35,856	\$8,964	\$8,964	\$8,964	\$8,964
320788	MERCHANTS & FARMERS	\$33,901	\$23,724	\$23,964	\$5,991	\$5,991	\$5,991	\$5,991
320790	MONON TEL CO	\$54,203	\$52,860	\$53,400	\$13,350	\$13,350	\$13,350	\$13,350
320792	MULBERRY COOP TEL CO	\$82,513	\$82,344	\$83,184	\$20,796	\$20,796	\$20,796	\$20,796
320796	NEW LISBON TEL CO	\$20,033	\$19,464	\$19,668	\$4,917	\$4,917	\$4,917	\$4,917
	NEW PARIS TEL INC	\$83,215	\$114,060	\$115,224	\$28,806	\$28,806	\$28,806	\$28,806
I I	NORTHWESTERN INDIANA	\$410,129	\$438,312	\$442,800	\$110,700	\$110,700	\$110,700	\$110,700
I I	CENTURYTEL OF ODON	\$131,047	\$130,812	\$132,156	\$33,039	\$33,039	\$33,039	\$33,039
	PERRY-SPENCER RURAL	\$182,197	\$176,880	\$178,692	\$44,673	\$44,673	\$44,673	\$44,673
	COMM CORP OF S. IN	\$63,511	\$62,508	\$63,144	\$15,786	\$15,786	\$15,786	\$15,786
	PULASKI-WHITE RURAL	\$68,347	\$65,424	\$66,096	\$16,524	\$16,524	\$16,524	\$16,524
	ROCHESTER TEL CO	\$165,390	\$160,020	\$161,652	\$40,413	\$40,413	\$40,413	\$40,413
	S & W TEL CO	\$18,797	\$18,204	\$18,396	\$4,599	\$4,599	\$4,599	\$4,599
	SMITHVILLE TEL CO	\$897,246	\$864,828	\$873,672	\$218,418	\$218,418	\$218,418	\$218,418
	SE INDIANA RURAL	\$139,355	\$135,528	\$136,920	\$34,230	\$34,230	\$34,230	\$34,230
	SUNMAN TEL CO	\$112,884	\$110,316	\$111,444	\$27,861	\$27,861	\$27,861	\$27,861
	SWAYZEE TEL CO	\$34,141	\$33,144	\$33,480	\$8,370	\$8,370	\$8,370	\$8,370
320827	SWEETSER RURAL TEL	\$46,668	\$45,600	\$46,068	\$11,517	\$11,517	\$11,517	\$11,517
	FRONTIER-THORNTOWN	\$0	\$0	\$0	\$0	\$0	\$0	\$0
	TIPTON TEL CO	\$131,760	\$130,920	\$132,264	\$33,066	\$33,066	\$33,066	\$33,066
I I	TRI-COUNTY TEL CO	\$118,385	\$114,924	\$116,100	\$29,025	\$29,025	\$29,025	\$29,025
	UTC OF INDIANA	\$0	\$0	\$0	\$0	\$0	\$0	\$0
	WASHINGTON CTY RURAL	\$79,135	\$76,800	\$77,580	\$19,395	\$19,395	\$19,395	\$19,395
	WEST POINT TEL CO	\$20,910	\$21,180	\$21,396	\$5,349	\$5,349	\$5,349	\$5,349
	YEOMAN TEL CO, INC	\$45,384	\$43,236	\$43,680	\$10,920	\$10,920	\$10,920	\$10,920
I I	CONTEL SOUTH-GTE IN	\$0	\$0	\$0	\$0	\$0	\$0	\$0
325080 I	INDIANA BELL TEL CO	\$0	\$0	\$0	\$0	\$0	\$0	\$0
TOTAL	1014/4	07.444.000	07.404.44	<b>07.007.110</b>	<b>#4 000 000</b>	<b>#</b> 4 000 000	<b>#4 000 000</b>	<b>#4 000 000</b>
	IOWA	\$7,444,862	\$7,164,144	\$7,237,440	\$1,809,360	\$1,809,360	\$1,809,360	\$1,809,360
	AMANA COLONIES TEL	\$307,681	\$295,572	\$298,596	\$74,649	\$74,649	\$74,649	\$74,649
	ANDREW TEL CO INC	\$18,235	\$17,796	\$17,976	\$4,494	\$4,494	\$4,494	\$4,494
	ARCADIA TEL CO	\$17,352	\$16,872	\$17,040	\$4,260	\$4,260	\$4,260	\$4,260
	ATKINS TEL CO, INC	\$24,774	\$24,084	\$24,336	\$6,084	\$6,084	\$6,084	\$6,084
	AYRSHIRE FARMERS MUT	\$29,393	\$29,052	\$29,352	\$7,338	\$7,338	\$7,338	\$7,338
351106	ALPINE COMM.	\$222,732	\$196,428	\$198,432	\$49,608	\$49,608	\$49,608	\$49,608
	BALDWIN-NASHVILLE	\$18,467	\$17,988	\$18,168	\$4,542	\$4,542	\$4,542	\$4,542
351108 E	BARNES CITY COOP	\$15,073	\$14,712	\$14,868	\$3,717	\$3,717	\$3,717	\$3,717
351110 E	BERNARD TEL CO INC	\$27,661	\$43,236	\$43,680	\$10,920	\$10,920	\$10,920	\$10,920
	BREDA TEL COOP	\$18,937	\$32,148	\$32,472	\$8,118	\$8,118	\$8,118	\$8,118
	BROOKLYN MUTUAL TEL	\$48,083	\$44,832	\$45,288	\$11,322	\$11,322	\$11,322	\$11,322
I I	THE BURT TEL CO	\$17,741	\$17,172	\$17,352	\$4,338	\$4,338	\$4,338	\$4,338
	BUTLER-BREMER MUTUAL	\$110,567	\$108,636	\$109,752	\$27,438	\$27,438	\$27,438	\$27,438
	CASCADE TEL CO	\$58,511	\$56,784	\$57,360	\$14,340	\$14,340	\$14,340	\$14,340
	CASEY MUTUAL TEL CO CENTER JUNCTION TEL	\$16,488 \$14,327	\$16,008 \$14,004	\$16,176 \$14,148	\$4,044 \$3,537	\$4,044 \$3,537	\$4,044 \$3,537	\$4,044 \$3,537
			\$14,004	\$14,148	\$3,537	\$3,537	\$3,537	
	CENTRAL SCOTT TEL CO	\$107,429	\$102,888	\$103,944	\$25,986	\$25,986	\$25,986	\$25,986
	CENTURYTEL-CHESTER	\$19,243	\$18,828	\$19,020	\$4,755	\$4,755	\$4,755	\$4,755
I I	FRONTIER OF IOWA	\$0	\$0	\$0	\$0	\$0	\$0	\$0
	THE CITIZENS MUTUAL	\$103,674	\$100,992	\$102,024	\$25,506	\$25,506	\$25,506	\$25,506
351130	CLARENCE TEL CO	\$27,973	\$27,228	\$27,504	\$6,876	\$6,876	\$6,876	\$6,876
	CLEAR LAKE INDEPEND	\$182,213	\$177,084	\$178,896	\$44,724	\$44,724	\$44,724	\$44,724
351132	C-M-L TEL COOP ASSN					£44.000	\$14,862	\$14,862
351132 351133		\$59,861	\$58,848	\$59,448	\$14,862	\$14,862		
351132 ( 351133 ( 351134 (	COLO TEL CO	\$59,861 \$25,049	\$58,848 \$24,300	\$59,448 \$24,552	\$14,862 \$6,138	\$6,138	\$6,138	\$6,138
351132 ( 351133 ( 351134 (							\$6,138 \$6,348	\$6,138 \$6,348
351132 ( 351133 ( 351134 ( 351136 (	COLO TEL CO	\$25,049	\$24,300	\$24,552	\$6,138	\$6,138		
351132 ( 351133 ( 351134 ( 351136 ( 351137 (	COLO TEL CO COON CREEK TEL CO	\$25,049 \$25,871	\$24,300 \$25,140	\$24,552 \$25,392	\$6,138 \$6,348	\$6,138 \$6,348	\$6,348	\$6,348
351132 ( 351133 ( 351134 ( 351136 ( 351137 ( 351139 (	COLO TEL CO COON CREEK TEL CO COON VALLEY COOP TEL	\$25,049 \$25,871 \$36,251	\$24,300 \$25,140 \$35,352	\$24,552 \$25,392 \$35,712	\$6,138 \$6,348 \$8,928	\$6,138 \$6,348 \$8,928	\$6,348 \$8,928	\$6,348 \$8,928
351132 (351133 (351134 (351136 (351137 (351139 (351141 (351141 (351141 (351141 (351139 (351141 (351139 (351141 (351139 (351141 (351139 (351141 (351139 (351141 (351139 (351141 (351139 (351141 (351139 (351141 (351139 (351141 (351139 (351141 (351139 (351141 (351139 (351141 (351139 (351141 (351139) (351139 (351139 (351139 (351139 (351139 (351139 (351139 (35113	COLO TEL CO COON CREEK TEL CO COON VALLEY COOP TEL COOPERATIVE TEL CO	\$25,049 \$25,871 \$36,251 \$58,781	\$24,300 \$25,140 \$35,352 \$57,216	\$24,552 \$25,392 \$35,712 \$57,804	\$6,138 \$6,348 \$8,928 \$14,451	\$6,138 \$6,348 \$8,928 \$14,451	\$6,348 \$8,928 \$14,451	\$6,348 \$8,928 \$14,451
351132 (351133 (351134 (351137 (351137 (351139 (351141 (351146 (35146 (35146 (35146 (351146 (351146 (351146 (3	COLO TEL CO COON CREEK TEL CO COON VALLEY COOP TEL COOPERATIVE TEL CO CORN BELT TEL CO CUMBERLAND TEL CO	\$25,049 \$25,871 \$36,251 \$58,781 \$24,605 \$16,631	\$24,300 \$25,140 \$35,352 \$57,216 \$23,892 \$16,356	\$24,552 \$25,392 \$35,712 \$57,804 \$24,132 \$16,524	\$6,138 \$6,348 \$8,928 \$14,451 \$6,033 \$4,131	\$6,138 \$6,348 \$8,928 \$14,451 \$6,033 \$4,131	\$6,348 \$8,928 \$14,451 \$6,033 \$4,131	\$6,348 \$8,928 \$14,451 \$6,033 \$4,131
351132 (351133 (351134 (351137 (351139 (351141 (351147	COLO TEL CO COON CREEK TEL CO COON VALLEY COOP TEL COOPERATIVE TEL CO CORN BELT TEL CO CUMBERLAND TEL CO DANVILLE MUTUAL TEL	\$25,049 \$25,871 \$36,251 \$58,781 \$24,605 \$16,631 \$36,539	\$24,300 \$25,140 \$35,352 \$57,216 \$23,892 \$16,356 \$35,556	\$24,552 \$25,392 \$35,712 \$57,804 \$24,132 \$16,524 \$35,916	\$6,138 \$6,348 \$8,928 \$14,451 \$6,033 \$4,131 \$8,979	\$6,138 \$6,348 \$8,928 \$14,451 \$6,033 \$4,131 \$8,979	\$6,348 \$8,928 \$14,451 \$6,033 \$4,131 \$8,979	\$6,348 \$8,928 \$14,451 \$6,033 \$4,131 \$8,979
351132 (351134 (351136 (351137 (351139 (351141 (351146 (351147 (351149 (35114149 (35114149 (35	COLO TEL CO COON CREEK TEL CO COON VALLEY COOP TEL COOPERATIVE TEL CO CORN BELT TEL CO CUMBERLAND TEL CO DANVILLE MUTUAL TEL DEFIANCE TEL CO	\$25,049 \$25,871 \$36,251 \$58,781 \$24,605 \$16,631 \$36,539 \$15,774	\$24,300 \$25,140 \$35,352 \$57,216 \$23,892 \$16,356 \$35,556 \$15,420	\$24,552 \$25,392 \$35,712 \$57,804 \$24,132 \$16,524 \$35,916 \$15,576	\$6,138 \$6,348 \$8,928 \$14,451 \$6,033 \$4,131 \$8,979 \$3,894	\$6,138 \$6,348 \$8,928 \$14,451 \$6,033 \$4,131 \$8,979 \$3,894	\$6,348 \$8,928 \$14,451 \$6,033 \$4,131 \$8,979 \$3,894	\$6,348 \$8,928 \$14,451 \$6,033 \$4,131 \$8,979 \$3,894
351132 (351133 (351134 (351136 (351137 (351139 (351141 (351146 (351147 (351149 (351150 (351150 (351150 (351150 (351150 (351150 (351150 (351150 (351150 (351150 (351150 (351150 (351150 (351150 (351150 (3511350 (351150 (351150 (351150 (3511350 (351150 (3511350 (351150 (35113500 (3511350 (3511350 (3511350 (3511350 (3511350 (3511350 (35113	COLO TEL CO COON CREEK TEL CO COON VALLEY COOP TEL COOPERATIVE TEL CO CORN BELT TEL CO CUMBERLAND TEL CO DANVILLE MUTUAL TEL DEFIANCE TEL CO DIXON TEL CO	\$25,049 \$25,871 \$36,251 \$58,781 \$24,605 \$16,631 \$36,539 \$15,774 \$23,772	\$24,300 \$25,140 \$35,352 \$57,216 \$23,892 \$16,356 \$35,556 \$15,420 \$23,220	\$24,552 \$25,392 \$35,712 \$57,804 \$24,132 \$16,524 \$35,916 \$15,576 \$23,460	\$6,138 \$6,348 \$8,928 \$14,451 \$6,033 \$4,131 \$8,979 \$3,894 \$5,865	\$6,138 \$6,348 \$8,928 \$14,451 \$6,033 \$4,131 \$8,979 \$3,894 \$5,865	\$6,348 \$8,928 \$14,451 \$6,033 \$4,131 \$8,979 \$3,894 \$5,865	\$6,348 \$8,928 \$14,451 \$6,033 \$4,131 \$8,979 \$3,894 \$5,865
351132 (351133 (351134 (351136 (351137 (351139 (351141 (351147 (351147 (351149 (351150 (351152	COLO TEL CO COON CREEK TEL CO COON VALLEY COOP TEL COOPERATIVE TEL CO CORN BELT TEL CO CUMBERLAND TEL CO DANVILLE MUTUAL TEL DEFIANCE TEL CO DIXON TEL CO DUMONT TEL CO	\$25,049 \$25,871 \$36,251 \$58,781 \$24,605 \$16,631 \$36,539 \$15,774 \$23,772 \$21,252	\$24,300 \$25,140 \$35,352 \$57,216 \$23,892 \$16,356 \$35,556 \$15,420 \$23,220 \$22,176	\$24,552 \$25,392 \$35,712 \$57,804 \$24,132 \$16,524 \$35,916 \$15,576 \$23,460 \$22,404	\$6,138 \$6,348 \$8,928 \$14,451 \$6,033 \$4,131 \$8,979 \$3,894 \$5,865 \$5,601	\$6,138 \$6,348 \$8,928 \$14,451 \$6,033 \$4,131 \$8,979 \$3,894 \$5,865 \$5,601	\$6,348 \$8,928 \$14,451 \$6,033 \$4,131 \$8,979 \$3,894 \$5,865 \$5,601	\$6,348 \$8,928 \$14,451 \$6,033 \$4,131 \$8,979 \$3,894 \$5,865 \$5,601
351132 (351133 (351134 (351136 (351137 (351139 (351141 (351147 (351149 (351145 (351150 (351152 (351153	COLO TEL CO COON CREEK TEL CO COON VALLEY COOP TEL COOPERATIVE TEL CO CORN BELT TEL CO CUMBERLAND TEL CO DANVILLE MUTUAL TEL DEFIANCE TEL CO DIXON TEL CO DUMONT TEL CO DUNKERTON TEL COOP	\$25,049 \$25,871 \$36,251 \$58,781 \$24,605 \$16,631 \$36,539 \$15,774 \$23,772 \$21,252 \$25,824	\$24,300 \$25,140 \$35,352 \$57,216 \$23,892 \$16,356 \$35,556 \$15,420 \$23,220 \$22,176 \$24,732	\$24,552 \$25,392 \$35,712 \$57,804 \$24,132 \$16,524 \$35,916 \$15,576 \$23,460 \$22,404 \$24,984	\$6,138 \$6,348 \$8,928 \$14,451 \$6,033 \$4,131 \$8,979 \$3,894 \$5,865 \$5,601 \$6,246	\$6,138 \$6,348 \$8,928 \$14,451 \$6,033 \$4,131 \$8,979 \$3,894 \$5,865 \$5,601 \$6,246	\$6,348 \$8,928 \$14,451 \$6,033 \$4,131 \$8,979 \$3,894 \$5,865 \$5,601 \$6,246	\$6,348 \$8,928 \$14,451 \$6,033 \$4,131 \$8,979 \$3,894 \$5,865 \$5,601 \$6,246
351132 (351133 (351134 (351136 (351137 (351139 (351141 (351147 (351149 (351150 (351152 (351153 (351156	COLO TEL CO COON CREEK TEL CO COON VALLEY COOP TEL COOPERATIVE TEL CO CORN BELT TEL CO CUMBERLAND TEL CO DANVILLE MUTUAL TEL DEFIANCE TEL CO DIXON TEL CO DUMONT TEL CO DUNKERTON TEL COOP EAST BUCHANAN COOP	\$25,049 \$25,871 \$36,251 \$58,781 \$24,605 \$16,631 \$36,539 \$15,774 \$23,772 \$21,252 \$25,824 \$66,306	\$24,300 \$25,140 \$35,352 \$57,216 \$23,892 \$16,356 \$35,556 \$15,420 \$23,220 \$22,176 \$24,732 \$64,440	\$24,552 \$25,392 \$35,712 \$57,804 \$24,132 \$16,524 \$35,916 \$15,576 \$23,460 \$22,404 \$24,984 \$65,100	\$6,138 \$6,348 \$8,928 \$14,451 \$6,033 \$4,131 \$8,979 \$3,894 \$5,865 \$5,601 \$6,246 \$16,275	\$6,138 \$6,348 \$8,928 \$14,451 \$6,033 \$4,131 \$8,979 \$3,894 \$5,865 \$5,601 \$6,246 \$16,275	\$6,348 \$8,928 \$14,451 \$6,033 \$4,131 \$8,979 \$3,894 \$5,665 \$5,601 \$6,246 \$16,275	\$6,348 \$8,928 \$14,451 \$6,033 \$4,131 \$8,979 \$3,894 \$5,865 \$5,601 \$6,246 \$16,275
351132 (351133 (351134 (351137 (351139 (351147 (351147 (351150 (351152 (351153 (351156 (351157 (351156 (351157 (351156 (351157	COLO TEL CO COON CREEK TEL CO COON VALLEY COOP TEL COOPERATIVE TEL CO CORN BELT TEL CO CUMBERLAND TEL CO DANVILLE MUTUAL TEL DEFIANCE TEL CO DIXON TEL CO DUMONT TEL CO DUNKERTON TEL COOP EAST BUCHANAN COOP ELLSWORTH COOP ASSN	\$25,049 \$25,871 \$36,251 \$58,781 \$24,605 \$16,631 \$36,539 \$15,774 \$23,772 \$21,252 \$25,824 \$66,306 \$34,926	\$24,300 \$25,140 \$35,352 \$57,216 \$23,892 \$16,356 \$35,556 \$15,420 \$23,220 \$22,176 \$24,732 \$64,440 \$34,116	\$24,552 \$25,392 \$35,712 \$57,804 \$24,132 \$16,524 \$35,916 \$15,576 \$23,460 \$22,404 \$24,984 \$65,100 \$34,464	\$6,138 \$6,348 \$8,928 \$14,451 \$6,033 \$4,131 \$8,979 \$3,894 \$5,865 \$5,601 \$6,246 \$16,275 \$8,616	\$6,138 \$6,348 \$8,928 \$14,451 \$6,033 \$4,131 \$8,979 \$3,894 \$5,865 \$5,601 \$6,246 \$16,275 \$8,616	\$6,348 \$8,928 \$14,451 \$6,033 \$4,131 \$8,979 \$3,894 \$5,865 \$5,601 \$6,246 \$16,275 \$8,616	\$6,348 \$8,928 \$14,451 \$6,033 \$4,131 \$8,979 \$3,894 \$5,865 \$5,601 \$6,246 \$16,275 \$8,616
351132 (351133 (351134 (351136 (351137 (351139 (351147 (351149 (351150 (351156 (351157 (351157 (351158 (351157 (351158 (351157 (351158 (351157 (351158 (351157 (351158 (351157 (351158 (351157 (351158 (351157 (351158 (351157 (351158 (351157 (351158 (351157 (351158 (351157 (351158 (351158 (351158 (351158 (351157 (351158	COLO TEL CO COON CREEK TEL CO COON VALLEY COOP TEL COOPERATIVE TEL CO CORN BELT TEL CO CUMBERLAND TEL CO DANVILLE MUTUAL TEL DEFIANCE TEL CO DIXON TEL CO DUMONT TEL CO DUMONT TEL CO DUMKERTON TEL COOP EAST BUCHANAN COOP ELLSWORTH COOP ASSN MINBURN TEL CO	\$25,049 \$25,871 \$36,251 \$58,781 \$24,605 \$16,631 \$36,539 \$15,774 \$23,772 \$21,252 \$25,824 \$66,306 \$34,926	\$24,300 \$25,140 \$35,352 \$57,216 \$23,892 \$16,356 \$15,420 \$23,220 \$22,176 \$24,732 \$64,440 \$34,116	\$24,552 \$25,392 \$35,712 \$57,804 \$24,132 \$16,524 \$35,916 \$15,576 \$23,460 \$22,404 \$24,984 \$65,100 \$34,464 \$0	\$6,138 \$6,348 \$8,928 \$14,451 \$6,033 \$4,131 \$8,979 \$3,894 \$5,865 \$5,601 \$6,246 \$16,275 \$8,616	\$6,138 \$6,348 \$8,928 \$14,451 \$6,033 \$4,131 \$8,979 \$3,894 \$5,865 \$5,601 \$6,246 \$16,275 \$8,616 \$0	\$6,348 \$8,928 \$14,451 \$6,033 \$4,131 \$8,979 \$3,894 \$5,865 \$5,601 \$6,246 \$16,275 \$8,616	\$6,348 \$8,928 \$14,451 \$6,033 \$4,131 \$8,979 \$3,894 \$5,865 \$5,601 \$6,246 \$16,275 \$8,616
351132 (351133 (351134 (351136 (351137 (351147 (351147 (351147 (351147 (351152 (351157 (351156 (351157 (351158 (351158 (3511600 (351160 (351160 (351160 (351160 (351160 (351160 (351160 (35116	COLO TEL CO COON CREEK TEL CO COON CREEK TEL CO COON VALLEY COOP TEL COOPERATIVE TEL CO COMBERLAND TEL CO DANVILLE MUTUAL TEL DEFIANCE TEL CO DIXON TEL CO DUMONT TEL CO DUMKERTON TEL COOP EAST BUCHANAN COOP ELLSWORTH COOP ASSN MINBURN TEL CO FARMERS & BUSINESSME	\$25,049 \$25,871 \$36,251 \$58,781 \$24,605 \$16,631 \$36,539 \$15,774 \$23,772 \$21,252 \$25,824 \$66,306 \$34,926 \$0 \$42,631	\$24,300 \$25,140 \$35,352 \$57,216 \$23,892 \$16,356 \$35,556 \$15,420 \$23,220 \$22,176 \$24,732 \$64,440 \$34,116 \$0 \$41,736	\$24,552 \$25,392 \$35,712 \$57,804 \$24,132 \$16,524 \$35,916 \$15,576 \$23,460 \$22,404 \$24,984 \$65,100 \$34,464 \$0 \$42,168	\$6,138 \$6,348 \$8,928 \$14,451 \$6,033 \$4,131 \$8,979 \$3,894 \$5,865 \$5,601 \$6,246 \$16,275 \$8,616 \$0 \$10,542	\$6,138 \$6,348 \$8,928 \$14,451 \$6,033 \$4,131 \$8,979 \$3,894 \$5,865 \$5,601 \$6,246 \$16,275 \$8,616 \$0 \$10,542	\$6,348 \$8,928 \$14,451 \$6,033 \$4,131 \$8,979 \$3,884 \$5,865 \$5,601 \$6,246 \$16,275 \$8,616 \$0 \$10,542	\$6,348 \$8,928 \$14,451 \$6,033 \$4,131 \$8,979 \$3,894 \$5,865 \$5,601 \$6,246 \$16,275 \$8,616 \$0 \$10,542
351132 (351133 (351134 (351137 (351139 (351141 (351146 (351145 (351150 (351157 (351156 (351157 (351158 (351156 (351156 (351156 (351156 (351160 (351160 (351162 (351160 (351162 (351160 (351162 (351162 (351160 (351162	COLO TEL CO COON CREEK TEL CO COON VALLEY COOP TEL COOPERATIVE TEL CO CORN BELT TEL CO CUMBERLAND TEL CO DANVILLE MUTUAL TEL DEFIANCE TEL CO DIXON TEL CO DUMONT TEL CO DUMONT TEL CO DUNKERTON TEL COOP EAST BUCHANAN COOP ELLSWORTH COOP ASSN MINBURN TEL CO FARMERS & BUSINESSME FARMERS COOP TEL CO	\$25,049 \$25,871 \$36,251 \$58,781 \$24,605 \$16,631 \$36,539 \$15,774 \$23,772 \$21,252 \$25,824 \$66,306 \$34,926 \$0 \$42,631 \$53,221	\$24,300 \$25,140 \$35,352 \$57,216 \$23,892 \$16,356 \$35,556 \$15,420 \$23,220 \$22,176 \$24,732 \$64,440 \$34,116 \$0 \$41,736 \$51,756	\$24,552 \$25,392 \$35,712 \$57,804 \$24,132 \$16,524 \$35,916 \$15,576 \$23,460 \$22,404 \$24,984 \$65,100 \$34,464 \$0 \$42,168 \$52,284	\$6,138 \$6,348 \$8,928 \$14,451 \$6,033 \$4,131 \$8,979 \$3,894 \$5,865 \$5,601 \$6,246 \$16,275 \$8,616 \$0 \$10,542 \$13,071	\$6,138 \$6,348 \$8,928 \$14,451 \$6,033 \$4,131 \$8,979 \$3,894 \$5,865 \$5,601 \$6,246 \$16,275 \$8,616 \$0 \$10,542 \$13,071	\$6,348 \$8,928 \$14,451 \$6,033 \$4,131 \$8,979 \$3,894 \$5,865 \$5,601 \$6,246 \$16,275 \$8,616 \$0 \$10,542 \$13,071	\$6,348 \$8,928 \$14,451 \$6,033 \$4,131 \$8,979 \$3,894 \$5,865 \$5,601 \$6,246 \$16,275 \$8,616 \$10,542 \$13,071
351132 d 351133 d 351134 d 351137 d 351139 d 351141 d 351146 d 351150 d 351152 d 351152 d 351158 d 351158 d 351166 d 351160 d	COLO TEL CO COON CREEK TEL CO COON VALLEY COOP TEL COOPERATIVE TEL CO CORN BELT TEL CO CUMBERLAND TEL CO DANVILLE MUTUAL TEL DEFIANCE TEL CO DUXON TEL CO DUMONT TEL CO DUMONT TEL CO DUNKERTON TEL COOP EAST BUCHANAN COOP ELLSWORTH COOP ASSN MINBURN TEL CO FARMERS & BUSINESSME FARMERS COOP TEL CO FARMERS & MERCHANTS	\$25,049 \$25,871 \$36,251 \$58,781 \$24,605 \$16,631 \$36,539 \$15,774 \$23,772 \$21,252 \$25,824 \$66,306 \$34,926 \$0 \$42,631 \$53,221 \$27,000	\$24,300 \$25,140 \$35,352 \$57,216 \$23,892 \$16,356 \$35,556 \$15,420 \$23,220 \$22,176 \$24,732 \$64,440 \$34,116 \$51,756 \$51,756 \$26,232	\$24,552 \$25,392 \$35,712 \$57,804 \$24,132 \$16,524 \$35,916 \$15,576 \$23,460 \$22,404 \$24,984 \$65,100 \$34,464 \$0 \$42,168	\$6,138 \$6,348 \$8,928 \$14,451 \$6,033 \$4,131 \$8,979 \$3,894 \$5,865 \$5,661 \$6,246 \$16,275 \$8,616 \$10,542 \$13,071 \$6,624	\$6,138 \$6,348 \$8,928 \$14,451 \$6,033 \$4,131 \$8,979 \$3,894 \$5,865 \$5,661 \$6,246 \$16,275 \$8,616 \$10,542 \$13,071 \$6,624	\$6,348 \$8,928 \$14,451 \$6,033 \$4,131 \$8,979 \$3,894 \$5,865 \$5,601 \$6,246 \$16,275 \$8,616 \$0 \$10,542 \$13,071 \$6,624	\$6,348 \$8,928 \$14,451 \$6,033 \$4,131 \$8,979 \$3,894 \$5,865 \$5,601 \$6,246 \$16,275 \$8,616 \$0 \$10,542 \$13,071 \$6,624
351132 d 351133 d 351134 d 351137 d 351139 d 351141 d 351146 d 351150 d 351152 d 351152 d 351158 d 351158 d 351166 d 351160 d	COLO TEL CO COON CREEK TEL CO COON VALLEY COOP TEL COOPERATIVE TEL CO CORN BELT TEL CO CUMBERLAND TEL CO DANVILLE MUTUAL TEL DEFIANCE TEL CO DIXON TEL CO DUMONT TEL CO DUMONT TEL CO DUNKERTON TEL COOP EAST BUCHANAN COOP ELLSWORTH COOP ASSN MINBURN TEL CO FARMERS & BUSINESSME FARMERS COOP TEL CO	\$25,049 \$25,871 \$36,251 \$58,781 \$24,605 \$16,631 \$36,539 \$15,774 \$23,772 \$21,252 \$25,824 \$66,306 \$34,926 \$0 \$42,631 \$53,221	\$24,300 \$25,140 \$35,352 \$57,216 \$23,892 \$16,356 \$35,556 \$15,420 \$23,220 \$22,176 \$24,732 \$64,440 \$34,116 \$0 \$41,736 \$51,756	\$24,552 \$25,392 \$35,712 \$57,804 \$24,132 \$16,524 \$35,916 \$15,576 \$23,460 \$22,404 \$24,984 \$65,100 \$34,464 \$0 \$42,168 \$52,284	\$6,138 \$6,348 \$8,928 \$14,451 \$6,033 \$4,131 \$8,979 \$3,894 \$5,865 \$5,601 \$6,246 \$16,275 \$8,616 \$0 \$10,542 \$13,071	\$6,138 \$6,348 \$8,928 \$14,451 \$6,033 \$4,131 \$8,979 \$3,894 \$5,865 \$5,601 \$6,246 \$16,275 \$8,616 \$0 \$10,542 \$13,071	\$6,348 \$8,928 \$14,451 \$6,033 \$4,131 \$8,979 \$3,894 \$5,865 \$5,601 \$6,246 \$16,275 \$8,616 \$0 \$10,542 \$13,071	\$6,348 \$8,928 \$14,451 \$6,033 \$4,131 \$8,979 \$3,894 \$5,865 \$5,661 \$6,246 \$16,275 \$8,616 \$0 \$10,542 \$13,071
351132 d 351133 d 351134 d 351137 d 351139 d 351141 d 351146 d 351147 d 351150 d 351152 d 351153 d 351156 d 351156 d 351160 d 351162 d 351162 d 351162 d 351162 d 351162 d	COLO TEL CO COON CREEK TEL CO COON VALLEY COOP TEL COOPERATIVE TEL CO CORN BELT TEL CO CUMBERLAND TEL CO DANVILLE MUTUAL TEL DEFIANCE TEL CO DUXON TEL CO DUMONT TEL CO DUMONT TEL CO DUNKERTON TEL COOP EAST BUCHANAN COOP ELLSWORTH COOP ASSN MINBURN TEL CO FARMERS & BUSINESSME FARMERS COOP TEL CO FARMERS & MERCHANTS	\$25,049 \$25,871 \$36,251 \$58,781 \$24,605 \$16,631 \$36,539 \$15,774 \$23,772 \$21,252 \$25,824 \$66,306 \$34,926 \$0 \$42,631 \$53,221 \$27,000	\$24,300 \$25,140 \$35,352 \$57,216 \$23,892 \$16,356 \$35,556 \$15,420 \$23,220 \$22,176 \$24,732 \$64,440 \$34,116 \$51,756 \$51,756 \$26,232	\$24,552 \$25,392 \$35,712 \$57,804 \$24,132 \$16,524 \$35,916 \$15,576 \$23,460 \$22,404 \$24,984 \$65,100 \$34,464 \$65,100 \$34,464 \$52,284 \$52,284 \$26,496	\$6,138 \$6,348 \$8,928 \$14,451 \$6,033 \$4,131 \$8,979 \$3,894 \$5,865 \$5,661 \$6,246 \$16,275 \$8,616 \$10,542 \$13,071 \$6,624	\$6,138 \$6,348 \$8,928 \$14,451 \$6,033 \$4,131 \$8,979 \$3,894 \$5,865 \$5,661 \$6,246 \$16,275 \$8,616 \$10,542 \$13,071 \$6,624	\$6,348 \$8,928 \$14,451 \$6,033 \$4,131 \$8,979 \$3,894 \$5,865 \$5,601 \$6,246 \$16,275 \$8,616 \$0 \$10,542 \$13,071 \$6,624	\$6,348 \$8,928 \$14,451 \$6,033 \$4,131 \$8,979 \$3,894 \$5,865 \$5,601 \$6,246 \$16,275 \$8,616 \$0 \$10,542 \$13,071 \$6,624
351132 (351133 (351134 (351136 (351147 (351148 (351157 (351157 (351166 (351162 (351168	COLO TEL CO COON CREEK TEL CO COON CREEK TEL CO COON VALLEY COOP TEL COOPERATIVE TEL CO CORN BELT TEL CO CUMBERLAND TEL CO DANVILLE MUTUAL TEL DEFIANCE TEL CO DIXON TEL CO DUMONT TEL CO DUMONT TEL CO DUMKERTON TEL COOP EAST BUCHANAN COOP ELLSWORTH COOP ASSN MINBURN TEL CO FARMERS & BUSINESSME FARMERS COOP TEL CO FARMERS & MERCHANTS FARMERS MUTUAL COOP	\$25,049 \$25,871 \$36,251 \$58,781 \$24,605 \$16,631 \$36,539 \$15,774 \$23,772 \$21,252 \$25,824 \$66,306 \$34,926 \$0 \$42,631 \$53,221 \$27,000 \$68,610	\$24,300 \$25,140 \$35,352 \$57,216 \$23,892 \$16,356 \$15,420 \$23,220 \$22,176 \$24,732 \$64,440 \$34,116 \$0 \$41,736 \$51,756 \$26,232 \$65,976	\$24,552 \$25,392 \$35,712 \$57,804 \$24,132 \$16,524 \$35,916 \$15,576 \$23,460 \$22,404 \$24,984 \$65,100 \$34,464 \$0 \$42,168 \$52,284 \$52,284 \$66,648	\$6,138 \$6,348 \$8,928 \$14,451 \$6,033 \$4,131 \$8,979 \$3,894 \$5,865 \$5,601 \$6,246 \$16,275 \$8,616 \$0 \$10,542 \$13,071 \$6,624 \$16,662	\$6,138 \$6,348 \$8,928 \$14,451 \$6,033 \$4,131 \$8,979 \$3,894 \$5,865 \$5,601 \$6,246 \$16,275 \$8,616 \$0 \$10,542 \$13,071 \$6,624 \$16,662	\$6,348 \$8,928 \$14,451 \$6,033 \$4,131 \$8,979 \$3,894 \$5,865 \$5,601 \$6,246 \$16,275 \$8,616 \$0 \$10,542 \$13,071 \$6,624 \$16,662	\$6,348 \$8,928 \$14,451 \$6,033 \$4,131 \$8,979 \$3,894 \$5,865 \$5,601 \$6,246 \$16,275 \$8,616 \$0 \$10,542 \$13,071 \$6,624 \$16,662

Table 3.13 Long Term Support Payment Projections by Study Area

Study Area	0	1998	1999	2000	2000	2000	2000	2000
ID Code	Study Area Name	Total	Total	Total	1st Quarter	2nd Quarter	3rd Quarter	4th Quarter
351173	FARMERS MUTUAL COOP	\$84,367	\$81,888	\$82,728	\$20,682	\$20,682	\$20,682	\$20,682
351174	FARMERS MUTUAL TEL	\$45,677	\$44,208	\$44,664	\$11,166	\$11,166	\$11,166	\$11,166
	FARMERS TEL CO - BAT	\$19,063	\$18,600	\$18,792	\$4,698	\$4,698	\$4,698	\$4,698
	FARMERS TEL CO-ESSEX	\$25,536	\$24,936	\$25,188	\$6,297	\$6,297	\$6,297	\$6,297
351177 351179	FARMERS TEL CO -RICE FENTON CO-OP TEL CO	\$67,391 \$16,975	\$65,184 \$16,512	\$65,856 \$16,680	\$16,464 \$4,170	\$16,464 \$4,170	\$16,464 \$4,170	\$16,464 \$4,170
	GTE NORTH INC IA	\$0	\$0	\$0	\$0	\$0	\$0	\$0
	MID-IOWA TEL CO	\$48,528	\$47,256	\$47,736	\$11,934	\$11,934	\$11,934	\$11,934
	GOLDFIELD TEL CO	\$22,542	\$21,924	\$22,152	\$5,538	\$5,538	\$5,538	\$5,538
	RIVER VALLEY COOP	\$37,787	\$36,828	\$37,200	\$9,300	\$9,300	\$9,300	\$9,300
	GRAND MOUND COOP TEL GRISWOLD CO-OP TEL	\$22,057 \$79,878	\$21,216 \$77,580	\$21,432 \$78,372	\$5,358 \$19,593	\$5,358 \$19,593	\$5,358 \$19,593	\$5,358 \$19,593
	HAWKEYE TEL CO	\$21,396	\$20,808	\$21,024	\$5,256	\$5,256	\$5,256	\$5,256
	HOSPERS TEL EXCH INC	\$22,985	\$22,236	\$22,464	\$5,616	\$5,616	\$5,616	\$5,616
	HUBBARD COOP ASSN	\$29,387	\$28,488	\$28,776	\$7,194	\$7,194	\$7,194	\$7,194
	HUXLEY COOP TEL CO	\$57,120	\$55,128	\$55,692	\$13,923	\$13,923	\$13,923	\$13,923
351206 351207	IAMO TEL CO - IA CONTEL IA DBA GTE IA	\$29,484 \$0	\$28,788 \$0	\$29,088 \$0	\$7,272 \$0	\$7,272 \$0	\$7,272 \$0	\$7,272 \$0
	INTERSTATE 35 TEL CO	\$51,252	\$49,908	\$50,424	\$12,606	\$12,606	\$12,606	\$12,606
351212	JEFFERSON TEL CO -IA	\$90,522	\$90,156	\$91,080	\$22,770	\$22,770	\$22,770	\$22,770
351213	JORDAN SOLDIER VLY	\$0	\$0	\$0	\$0	\$0	\$0	\$0
	KALONA COOP TEL CO	\$54,043	\$52,596	\$53,136	\$13,284	\$13,284	\$13,284	\$13,284
351217 351220	KEYSTONE FRMS COOP  LA PORTE CITY TEL CO	\$51,979 \$72,606	\$50,484 \$70,704	\$51,000 \$71,424	\$12,750 \$17,856	\$12,750 \$17,856	\$12,750 \$17,856	\$12,750 \$17,856
351220 351222	LA MOTTE TEL CO	\$72,696 \$25,596	\$70,704 \$24,828	\$71,424 \$25,080	\$17,856 \$6,270	\$17,856 \$6,270	\$17,856 \$6,270	\$17,856 \$6,270
	LAUREL TEL CO, INC	\$17,539	\$17,376	\$17,556	\$4,389	\$4,389	\$4,389	\$4,389
351225	LEHIGH VALLEY COOP	\$78,661	\$76,632	\$77,412	\$19,353	\$19,353	\$19,353	\$19,353
	IOWA (CONT.)	<b>617.70</b> 0	<b>0.17.00</b>	<b>0.17.10</b> :	<b>4.0</b>	<b>*</b> 4.07.	A4071	A40=:
351228 351229	LONE ROCK CO-OP TEL LOST NATION-ELWOOD	\$17,736 \$0	\$17,304 \$0	\$17,484 \$0	\$4,371 \$0	\$4,371 \$0	\$4,371 \$0	\$4,371 \$0
351230	NORTHEAST IOWA TEL	\$64,818	\$62,748	\$63,396	\$15,849	\$15,849	\$15,849	\$15,849
351232	LYNNVILLE TEL. CO.	\$18,007	\$17,556	\$17,736	\$4,434	\$4,434	\$4,434	\$4,434
	MANILLA TEL CO	\$22,637	\$22,032	\$22,260	\$5,565	\$5,565	\$5,565	\$5,565
	MARNE & ELK HORN TEL	\$67,812	\$65,952	\$66,624	\$16,656	\$16,656	\$16,656	\$16,656
	MARTELLE COOP ASSN MASSENA TEL CO	\$17,334 \$34,428	\$16,944 \$33,648	\$17,112 \$33,996	\$4,278 \$8,499	\$4,278 \$8,499	\$4,278 \$8,499	\$4,278 \$8,499
351241	MECHANICSVILLE TEL	\$31,583	\$30,612	\$30,924	\$7,731	\$7,731	\$7,731	\$7,731
351242	MILES COOP TEL ASSN	\$26,419	\$25,692	\$25,956	\$6,489	\$6,489	\$6,489	\$6,489
	MILLER TEL CO - IA	\$11,209	\$10,956	\$11,064	\$2,766	\$2,766	\$2,766	\$2,766
	MINBURN TEL CO	\$16,908	\$16,320	\$16,488	\$4,122	\$4,122	\$4,122	\$4,122
	MINERVA VALLEY TEL MODERN COOP TEL CO	\$35,215 \$67,063	\$34,116 \$65,676	\$34,464 \$66,348	\$8,616 \$16,587	\$8,616 \$16,587	\$8,616 \$16,587	\$8,616 \$16,587
	MONTEZUMA MUTUAL TEL	\$79,115	\$76,968	\$77,760	\$10,387 \$19,440	\$19,440	\$19,440	\$19,440
	MUTUAL TEL CO	\$26,820	\$26,124	\$26,388	\$6,597	\$6,597	\$6,597	\$6,597
	MEDIAPOLIS TEL CO	\$69,972	\$68,016	\$68,712	\$17,178	\$17,178	\$17,178	\$17,178
	MUTUAL TEL CO	\$74,941	\$71,388	\$72,120	\$18,030	\$18,030	\$18,030	\$18,030
	NORTH ENGLISH COOP NORTHERN IOWA TEL CO	\$32,189 \$105,293	\$31,404 \$102,084	\$31,728 \$103,128	\$7,932 \$25,782	\$7,932 \$25,782	\$7,932 \$25,782	\$7,932 \$25,782
351260	NORTHWEST IOWA TEL	\$80,003	\$76,248	\$77,028	\$19,257	\$19,257	\$19,257	\$19,257
	NORTHWEST TEL COOP	\$67,195	\$65,628	\$66,300	\$16,575	\$16,575	\$16,575	\$16,575
	NORWAY RURAL TEL CO	\$23,988	\$23,328	\$23,568	\$5,892	\$5,892	\$5,892	\$5,892
	OGDEN TEL CO - IA	\$57,673	\$56,256	\$56,832	\$14,208	\$14,208	\$14,208	\$14,208
	OLIN TEL CO, INC ONSLOW COOP TEL ASSN	\$36,625 \$17,351	\$35,556 \$16,980	\$35,916 \$17,160	\$8,979 \$4,290	\$8,979 \$4,290	\$8,979 \$4,290	\$8,979 \$4,290
	ORAN MUTUAL TEL CO	\$17,513	\$10,960 \$17,112	\$17,160	\$4,290 \$4,323	\$4,290 \$4,323	\$4,290 \$4,323	\$4,290 \$4,323
	PALO COOP TEL ASSN	\$13,477	\$13,044	\$13,176	\$3,294	\$3,294	\$3,294	\$3,294
	PALMER MUTUAL TEL CO	\$17,413	\$17,016	\$17,196	\$4,299	\$4,299	\$4,299	\$4,299
	PANORA COOP TEL ASSN	\$34,386	\$35,556	\$35,916	\$8,979	\$8,979	\$8,979	\$8,979
	PEOPLES TEL CO - IA CENTURYTEL-POSTVILLE	\$30,270 \$35,801	\$29,352 \$34,464	\$29,652 \$34,812	\$7,413 \$8,703	\$7,413 \$8,703	\$7,413 \$8,703	\$7,413 \$8,703
	PRAIRIEBURG TEL CO	\$35,801 \$16,110	\$34,464 \$15,732	\$34,812 \$15,888	\$8,703 \$3,972	\$8,703 \$3,972	\$8,703 \$3,972	\$8,703 \$3,972
	PRESTON TEL CO	\$46,806	\$45,552	\$46,020	\$11,505	\$11,505	\$11,505	\$11,505
351277	RADCLIFFE TEL CO	\$20,574	\$20,004	\$20,208	\$5,052	\$5,052	\$5,052	\$5,052
	READLYN TEL CO	\$31,626	\$30,816	\$31,128	\$7,782	\$7,782	\$7,782	\$7,782
	RINGSTED TEL CO ROCKWELL COOP ASSN	\$16,416 \$70,759	\$15,912 \$68,880	\$16,080 \$69,588	\$4,020 \$17,397	\$4,020 \$17,397	\$4,020 \$17,397	\$4,020 \$17,397
	ROYAL TEL CO	\$70,759	\$68,880 \$0	\$69,588 \$0	\$17,397 \$0	\$17,397	\$17,397 \$0	\$17,397 \$0
	RUTHVEN TEL EXCHANGE	\$11,688	\$35,460	\$35,820	\$8,955	\$8,955	\$8,955	\$8,955
351285	SAC COUNTY MUTUAL	\$41,801	\$40,500	\$40,920	\$10,230	\$10,230	\$10,230	\$10,230
	SCHALLER TEL CO	\$43,248	\$41,448	\$41,868	\$10,467	\$10,467	\$10,467	\$10,467
	SEARSBORO TEL CO SHARON TEL CO	\$26,005 \$39,540	\$24,252 \$38,220	\$24,504 \$38,616	\$6,126 \$9,654	\$6,126 \$9,654	\$6,126 \$9,654	\$6,126 \$9,654
	SCRANTON TEL CO	\$39,540 \$20,484	\$38,220 \$19,884	\$38,616 \$20,088	\$9,654 \$5,022	\$9,654 \$5,022	\$9,654 \$5,022	\$9,654 \$5,022
	SHELL ROCK TEL CO	\$37,987	\$36,888	\$37,260	\$9,315	\$9,315	\$9,315	\$9,315
351297	HEART OF IOWA COOP	\$114,683	\$112,968	\$114,120	\$28,530	\$28,530	\$28,530	\$28,530
	SOUTH SLOPE COOP TEL	\$250,087	\$243,048	\$245,532	\$61,383	\$61,383	\$61,383	\$61,383
	SOUTHWEST TEL EXCH	\$45,726 \$44,935	\$44,640 \$43,788	\$45,096 \$44,232	\$11,274 \$11,058	\$11,274 \$11,058	\$11,274 \$11,058	\$11,274 \$11,058
351302	SPRINGVILLE COOP TEL COOP TEL EXCHANGE	\$44,935 \$34,597	\$43,788 \$33,720	\$44,232 \$34,068	\$11,058 \$8,517	\$11,058 \$8,517	\$11,058 \$8,517	\$11,058
351303				ΨΟ-1,000	ΨΟ,Ο 17	ΨΟ,Ο 17	ΨΟ,Ο 17	ΨΟ,Ο 17
	SWISHER TEL CO	\$27,955	\$27,396	\$27,672	\$6,918	\$6,918	\$6,918	\$6,918

Table 3.13 Long Term Support Payment Projections by Study Area

Study Area		1998	1999	2000	2000	2000	2000	2000
ID Code	Study Area Name	Total	Total	Total	1st Quarter	2nd Quarter	3rd Quarter	4th Quarter
351306	SULLY TEL ASSOC	\$40,614	\$39,396	\$39,804	\$9,951	\$9,951	\$9,951	\$9,951
351307	SUPERIOR TEL COOP	\$12,923	\$12,612	\$12,744	\$3,186	\$3,186	\$3,186	\$3,186
351308	TEMPLETON TEL CO	\$17,513	\$17,028	\$17,208	\$4,302	\$4,302	\$4,302	\$4,302
351309	TERRIL TEL CO	\$0	\$0	\$0	\$0	\$0	\$0	\$0
351310	TITONKA TEL CO	\$22,885	\$22,200	\$22,428	\$5,607	\$5,607	\$5,607	\$5,607
351316	UNITED FARMERS TEL	\$0	\$0	\$0	\$0	\$0	\$0	\$0
351319	VAN BUREN TEL CO	\$105,541	\$102,408	\$103,452	\$25,863	\$25,863	\$25,863	\$25,863
351320	VAN HORNE COOP TEL	\$0	\$0	\$0	\$0	\$0	\$0	\$0
351322	VENTURA TEL CO, INC	\$20,081	\$19,524	\$19,728	\$4,932	\$4,932	\$4,932	\$4,932
351324	VILLISCA FARMERS TEL	\$43,955	\$42,792		\$10,809	\$10,809	\$10,809	\$10,809
				\$43,236				
351326	WALNUT TEL CO, INC	\$25,121	\$24,204	\$24,456	\$6,114	\$6,114	\$6,114	\$6,114
351327	WEBB-DICKENS TEL	\$7,819	\$6,780	\$6,852	\$1,713	\$1,713	\$1,713	\$1,713
351328	WEBSTER-CALHOUN COOP	\$283,151	\$276,144	\$278,964	\$69,741	\$69,741	\$69,741	\$69,741
351329	WELLMAN COOP TEL	\$48,991	\$47,844	\$48,336	\$12,084	\$12,084	\$12,084	\$12,084
351331	WEST IOWA TEL CO	\$166,422	\$162,324	\$163,980	\$40,995	\$40,995	\$40,995	\$40,995
351332	WEST LIBERTY TEL CO	\$101,359	\$98,484	\$99,492	\$24,873	\$24,873	\$24,873	\$24,873
351334	WESTERN IOWA ASSN	\$130,920	\$127,032	\$128,328	\$32,082	\$32,082	\$32,082	\$32,082
351335	WESTSIDE INDEPENDENT	\$16,033	\$15,648	\$15,804	\$3,951	\$3,951	\$3,951	\$3,951
	IOWA (CONT.)	* -7	, ,,,	* - /	* - /	* - /	, , , , ,	* - 1
351336	WILTON TEL CO	\$50,345	\$48,564	\$49,056	\$12,264	\$12,264	\$12,264	\$12,264
351337	WINNEBAGO COOP ASSN	\$254,964	\$248,412	\$250,956	\$62,739	\$62,739	\$62,739	\$62,739
351337	WOOLSTOCK MUTUAL	\$16,825	\$16,488	\$16,656	\$4,164	\$4,164	\$4,164	\$4,164
351342	WYOMING MUTUAL TEL	\$31,255	\$30,444	\$30,756	\$4,164 \$7,689	\$7,689	\$4,164 \$7,689	\$7,689
351344	PRAIRIE TEL CO	\$36,504	\$37,200	\$37,584	\$9,396	\$9,396	\$9,396	\$9,396
351346	ACE TEL ASSN-IA	\$213,408	\$140,556	\$141,996	\$35,499	\$35,499	\$35,499	\$35,499
351405	HILLS TEL CO, INC-IA	\$86,419	\$83,604	\$84,456	\$21,114	\$21,114	\$21,114	\$21,114
351424	MABEL COOP TEL-IA	\$46,536	\$45,768	\$46,236	\$11,559	\$11,559	\$11,559	\$11,559
351790	CONTEL KS DBA GTE IA	\$0	\$0	\$0	\$0	\$0	\$0	\$0
351888	GRAND RIVER MUT-IA	\$139,537	\$92,748	\$93,696	\$23,424	\$23,424	\$23,424	\$23,424
355141	U S WEST, INC IA	\$0	\$0	\$0	\$0	\$0	\$0	\$0
TOTAL	KANSAS	\$9,228,572	\$11,335,920	\$11,451,864	\$2,862,966	\$2,862,966	\$2,862,966	\$2,862,966
411317	UNITED OF EASTERN KS	\$0	\$0	\$0	\$0	\$0	\$0	\$0
411746	BLUE VALLEY TEL CO	\$132,637	\$162,420	\$164,076	\$41,019	\$41,019	\$41,019	\$41,019
411756	COLUMBUS TELEPHONE	\$46,506	\$46,920	\$47,400	\$11,850	\$11,850	\$11,850	\$11,850
411758	COUNCIL GROVE TEL CO	\$53,671	\$51,300	\$51,828	\$12,957	\$12,957	\$12,957	\$12,957
411761	CUNNINGHAM TEL CO	\$121,877	\$223,884	\$226,176	\$56,544	\$56,544	\$56,544	\$56,544
411764	ELKHART TEL CO INC	\$77,545	\$71,556	\$72,288	\$18,072	\$18,072	\$18,072	\$18,072
411777	GOLDEN BELT TEL ASSN	\$240,546	\$253,860	\$256,452	\$64,113	\$64,113	\$64,113	\$64,113
411778	GORHAM TEL CO	\$27,473	\$26,844	\$27,120	\$6,780	\$6,780	\$6,780	\$6,780
411780	HAVILAND TEL CO	\$179,010	\$175,872	\$177,672	\$44,418	\$44,418	\$44,418	\$44,418
411781	H & B COMMUNICATIONS	\$146,783	\$165,000	\$166,692	\$41,673	\$41,673	\$41,673	\$41,673
411782	HOME TEL CO	\$183,006	\$236,652	\$239,076	\$59,769	\$59,769	\$59,769	\$59,769
411785	J. B. N. TEL CO INC	\$405,863	\$557,004	\$562,704	\$140,676	\$140,676	\$140,676	\$140,676
411788	KANOKLA TEL ASSN-KS	\$313,134	\$330,180	\$333,552	\$83,388	\$83,388	\$83,388	\$83,388
411791	LA HARPE TEL CO INC	\$17,808	\$17,340	\$17,520	\$4,380	\$4,380	\$4,380	\$4,380
411801	MADISON TEL CO INC	\$102,558	\$97,500	\$98,496	\$24,624	\$24,624	\$24,624	\$24,624
411807	MOKAN DIAL INC-KS	\$187,999	\$310,776	\$313,956	\$78,489	\$78,489	\$78,489	\$78,489
411808	MOUNDRIDGE TEL CO	\$191,771	\$229,332	\$231,672	\$57,918	\$57,918	\$57,918	\$57,918
411809	MUTUAL TEL CO	\$11,724	\$20,676	\$20,892	\$5,223	\$5,223	\$5,223	\$5,223
		. ,						
411814	PEOPLES MUTUAL TEL	\$147,426	\$186,708	\$188,616 \$1.536.144	\$47,154 \$384.036	\$47,154	\$47,154 \$384.036	\$47,154
	PIONEER TEL ASSN INC	\$978,828	\$1,520,592	. , ,	* ,	\$384,036	,	\$384,036
	CRAW-KAN TEL COOP	\$19,146	\$176,724	\$178,536	\$44,634	\$44,634	\$44,634	\$44,634
	RAINBOW TEL COOP	\$112,074	\$98,544	\$99,552	\$24,888	\$24,888	\$24,888	\$24,888
411826	RURAL TEL SERVICE CO	\$2,166,343	\$2,228,820	\$2,251,608	\$562,902	\$562,902	\$562,902	\$562,902
	S & T TEL COOP ASSN	\$672,763	\$612,096	\$618,360	\$154,590	\$154,590	\$154,590	\$154,590
411829	S & A TEL CO INC	\$164,784	\$251,124	\$253,692	\$63,423	\$63,423	\$63,423	\$63,423
411831	S. CENTRAL TEL - KS	\$429,546	\$459,084	\$463,776	\$115,944	\$115,944	\$115,944	\$115,944
411833	SOUTHERN KANSAS TEL	\$330,067	\$570,660	\$576,492	\$144,123	\$144,123	\$144,123	\$144,123
411835	SUNFLOWER TEL CO	\$314,275	\$709,560	\$716,820	\$179,205	\$179,205	\$179,205	\$179,205
411839	TRI-COUNTY TEL ASSN	\$207,709	\$203,040	\$205,116	\$51,279	\$51,279	\$51,279	\$51,279
411840	TWIN VALLEY TEL INC	\$91,565	\$134,340	\$135,720	\$33,930	\$33,930	\$33,930	\$33,930
411841	UNITED TEL ASSN	\$358,140	\$395,088	\$399,132	\$99,783	\$99,783	\$99,783	\$99,783
411842	UTC OF KANSAS	\$336,140	\$393,088	\$399,132	\$99,763	\$99,783	\$99,783	\$99,763
411845	WAMEGO TEL CO INC	\$130,543	\$126,732	\$128,028	\$32,007	\$32,007	\$32,007	\$32,007
411847	WHEAT STATE TEL, INC	\$222,061	\$206,160	\$208,272	\$52,068	\$52,068	\$52,068	\$52,068
411849	WILSON TEL CO INC	\$223,482	\$291,180	\$294,156	\$73,539	\$73,539	\$73,539	\$73,539
411852	ZENDA TEL COMPANY	\$31,835	\$27,384	\$27,660	\$6,915	\$6,915	\$6,915	\$6,915
411957	UTC-MO DBA UTC-SE KS	\$0	\$0	\$0	\$0	\$0	\$0	\$0
412030	TOTAH TELEPHONE CO	\$188,076	\$160,968	\$162,612	\$40,653	\$40,653	\$40,653	\$40,653
415214	SOUTHWESTERN BELL-KS	\$0	\$0	\$0	\$0	\$0	\$0	\$0
TOTAL	KENTUCKY	\$5,274,410	\$4,849,836	\$4,899,432	\$1,224,858	\$1,224,858	\$1,224,858	\$1,224,858
260396	BALLARD RURAL COOP	\$131,815	\$127,332	\$128,640	\$32,160	\$32,160	\$32,160	\$32,160
260398	BRANDENBURG TEL CO	\$495,617	\$477,276	\$482,160	\$120,540	\$120,540	\$120,540	\$120,540
260401	DUO COUNTY TEL COOP	\$354,258	\$346,488	\$350,028	\$87,507	\$87,507	\$87,507	\$87,507
260402	ALLTEL KENTUCKY	\$384,361	\$88,632	\$89,544	\$22,386	\$22,386	\$22,386	\$22,386
260402	FOOTHILLS RURAL COOP	\$451,067	\$406,668	\$410,832	\$102,708	\$102,708	\$102,708	\$102,708
260407	GTE SOUTH INC KY	\$0	\$400,008	\$0	\$102,708	\$102,708	\$102,708	\$102,708
260407	GEARHEART-COALFIELDS	\$167,466	\$161,868	\$163,524	\$40,881	\$40,881	\$40,881	\$40,881
	CONTEL KY DBA GTE KY	\$107,400	\$101,888	\$103,324		\$40,881	\$40,881	\$40,661
200710	ISSUITE IN DURIOUR NI	Ψυ	ΨΟ	ΨΟ	ΨΟ	ΨΟ	ΨΟ	∪پ

Table 3.13 Long Term Support Payment Projections by Study Area

Study Area		1998	1999	2000	2000	2000	2000	2000
ID Code	Study Area Name	Total	Total	Total	1st Quarter	2nd Quarter	3rd Quarter	4th Quarter
	•							
260411	LESLIE COUNTY TEL CO	\$756,575	\$786,840	\$794,880	\$198,720	\$198,720	\$198,720	\$198,720
	LEWISPORT TEL CO	\$22,387	\$22,464	\$22,692	\$5,673	\$5,673	\$5,673	\$5,673
	LOGAN TEL. COOP. INC	\$190,331	\$184,452	\$186,336	\$46,584	\$46,584	\$46,584	\$46,584
	MOUNTAIN RURAL COOP	\$423,059	\$412,212	\$416,424	\$104,106	\$104,106	\$104,106	\$104,106
	PEOPLES RURAL COOP	\$238,373	\$232,044	\$234,420	\$58,605	\$58,605	\$58,605	\$58,605
	SALEM TEL CO	\$58,433	\$57,072	\$57,660	\$14,415	\$14,415	\$14,415	\$14,415
	SOUTH CENTRAL RURAL	\$858,793	\$824,208	\$832,632	\$208,158	\$208,158	\$208,158	\$208,158
	THACKER/GRIGSBY TEL	\$223,866	\$216,372	\$218,580	\$54,645	\$54,645	\$54,645	\$54,645
	WEST KENTUCKY RURAL	\$518,009	\$505,908	\$511,080	\$127,770	\$127,770	\$127,770	\$127,770
	KENTUCKY (CONT.)		•	•	20	•	20	
	CINCINNATI BELL-KY	\$0	\$0	\$0	\$0	\$0	\$0	\$0
265182	SO CENTRAL BELL-KY	\$0	\$0	\$0	\$0	\$0	\$0	\$0
	LOUISIANA	\$17,112,419	\$16,559,940	\$16,729,284	\$4,182,321	\$4,182,321	\$4,182,321	\$4,182,321
	CENTURYTEL-CENTR LA	\$1,989,307	\$1,921,992	\$1,941,648	\$485,412	\$485,412	\$485,412	\$485,412
270424	CENTURYTEL-SE LA	\$1,126,339	\$989,280	\$999,396	\$249,849	\$249,849	\$249,849	\$249,849
270425	CAMERON TEL CO - LA	\$751,961	\$722,052	\$729,432	\$182,358	\$182,358	\$182,358	\$182,358
270426	CAMPTI-PLEASANT HILL	\$106,111	\$103,008	\$104,064	\$26,016	\$26,016	\$26,016	\$26,016
	CENTURYTEL-CHATHAM	\$421,296	\$386,688	\$390,648	\$97,662	\$97,662	\$97,662	\$97,662
	DELCAMBRE TEL CO	\$50,825	\$49,716	\$50,220	\$12,555	\$12,555	\$12,555	\$12,555
	EAST ASCENSION TEL	\$1,804,667	\$1,834,560	\$1,853,316	\$463,329	\$463,329	\$463,329	\$463,329
	ELIZABETH TEL CO	\$418,951	\$403,368	\$407.496	\$101,874	\$101,874	\$101.874	\$101,874
	CENTURYTEL-NW LA	\$1,152,599	\$1,165,836	\$1,177,752	\$294,438	\$294,438	\$294,438	\$294,438
	KAPLAN TEL CO	\$182,455	\$177,876	\$179,700	\$44,925	\$44,925	\$44,925	\$44,925
	LAFOURCHE TEL CO	\$1,326,425	\$1,372,848	\$1,386,888	\$346,722	\$346,722	\$346,722	\$346,722
	CENTURYTEL-EVANGELIN	\$4,124,671	\$3,926,748	\$3,966,900	\$991,725	\$991,725	\$991,725	\$991,725
	NORTHEAST LOUISIANA	\$232,795	\$228,324	\$230,664	\$57,666	\$57,666	\$57,666	\$57,666
	CENTURY NORTH LA	\$975,252	\$991,560	\$1,001,700	\$250,425	\$250,425	\$250,425	\$250,425
270438	RESERVE TEL CO	\$67,476	\$134,856	\$136,236	\$34,059	\$34,059	\$34,059	\$34,059
270439	CENTURYTEL-RINGGOLD	\$161,070	\$97,464	\$98,460	\$24,615	\$24,615	\$24,615	\$24,615
270440	CENTURYTEL - EAST LA	\$550,518	\$423,660	\$427,992	\$106,998	\$106,998	\$106,998	\$106,998
	STAR TEL CO	\$748,116	\$710,964	\$718,236	\$179,559	\$179,559	\$179,559	\$179,559
	CENTURYTEL-SW LA	\$921,582	\$919,140	\$928,536	\$232,134	\$232,134	\$232,134	\$232,134
	SO CENTRAL BELL-LA	\$0	\$0	\$0	\$0	\$0	\$0	\$0
270100	OO OENTIAL BEEE EX	ΨΟ	ΨΟ	ΨΟ	ΨΟ	ΨΟ	ΨΟ	ΨΟ
TOTAL	MAINE	\$5,566,003	\$5,947,728	\$6,008,532	\$1,502,133	\$1,502,133	\$1,502,133	\$1,502,133
	BRYANT POND TEL CO	\$194,328	\$191,232	\$193,188	\$48,297	\$48,297	\$48,297	\$48,297
				. ,				
	LINCOLNVILLE TEL CO	\$367,297	\$318,276	\$321,528	\$80,382	\$80,382	\$80,382	\$80,382
	CHINA TEL CORP	\$147,605	\$140,052	\$141,480	\$35,370	\$35,370	\$35,370	\$35,370
	COBBOSSEECONTEE TEL	\$32,117	\$31,344	\$31,668	\$7,917	\$7,917	\$7,917	\$7,917
	ISLAND TEL CO	\$86,850	\$68,388	\$69,084	\$17,271	\$17,271	\$17,271	\$17,271
	HAMPDEN TEL CO	\$67,115	\$62,040	\$62,676	\$15,669	\$15,669	\$15,669	\$15,669
100011	HARTLAND & ST ALBANS	\$215,137	\$218,544	\$220,776	\$55,194	\$55,194	\$55,194	\$55,194
100015	COMMUNITY SERVICE	\$378,378	\$365,760	\$369,504	\$92,376	\$92,376	\$92,376	\$92,376
100019	OXFORD COUNTY TEL	\$199,087	\$191,040	\$192,996	\$48,249	\$48,249	\$48,249	\$48,249
100020	PINE TREE TEL & TEL	\$178,914	\$173,424	\$175,200	\$43,800	\$43,800	\$43,800	\$43,800
100022	SACO RIVER TEL & TEL	\$232,261	\$226,800	\$229,116	\$57,279	\$57,279	\$57,279	\$57,279
100024	SOMERSET TEL CO	\$831,727	\$793,848	\$801,960	\$200,490	\$200,490	\$200,490	\$200,490
100025	STANDISH TEL CO	\$528,996	\$508,440	\$513,636	\$128,409	\$128,409	\$128,409	\$128,409
	UNION RIVER TEL CO	\$181,517	\$196,332	\$198,336	\$49,584	\$49.584	\$49,584	
II.	UNITY TEL CO., INC.	\$329,633	\$300,744					349 584
	WARREN TEL CO			\$303 816		,		\$49,584 \$75,954
			. ,	\$303,816 \$116,184	\$75,954	\$75,954	\$75,954	\$75,954
II.		\$116,971 \$133.854	\$115,008	\$116,184	\$75,954 \$29,046	\$75,954 \$29,046	\$75,954 \$29,046	\$75,954 \$29,046
	WEST PENOBSCOT TEL	\$133,854	\$115,008 \$124,416	\$116,184 \$125,688	\$75,954 \$29,046 \$31,422	\$75,954 \$29,046 \$31,422	\$75,954 \$29,046 \$31,422	\$75,954 \$29,046 \$31,422
	NORTHLAND TEL CO-ME	\$133,854 \$925,931	\$115,008 \$124,416 \$1,516,020	\$116,184 \$125,688 \$1,531,524	\$75,954 \$29,046 \$31,422 \$382,881	\$75,954 \$29,046 \$31,422 \$382,881	\$75,954 \$29,046 \$31,422 \$382,881	\$75,954 \$29,046 \$31,422 \$382,881
103315	NORTHLAND TEL CO-ME MID MAINE TELECOM	\$133,854 \$925,931 \$418,284	\$115,008 \$124,416 \$1,516,020 \$406,020	\$116,184 \$125,688 \$1,531,524 \$410,172	\$75,954 \$29,046 \$31,422 \$382,881 \$102,543	\$75,954 \$29,046 \$31,422 \$382,881 \$102,543	\$75,954 \$29,046 \$31,422 \$382,881 \$102,543	\$75,954 \$29,046 \$31,422 \$382,881 \$102,543
103315	NORTHLAND TEL CO-ME	\$133,854 \$925,931	\$115,008 \$124,416 \$1,516,020	\$116,184 \$125,688 \$1,531,524	\$75,954 \$29,046 \$31,422 \$382,881	\$75,954 \$29,046 \$31,422 \$382,881	\$75,954 \$29,046 \$31,422 \$382,881	\$75,954 \$29,046 \$31,422 \$382,881
103315 105111	NORTHLAND TEL CO-ME MID MAINE TELECOM NEW ENGLAND TEL-ME	\$133,854 \$925,931 \$418,284 \$0	\$115,008 \$124,416 \$1,516,020 \$406,020 \$0	\$116,184 \$125,688 \$1,531,524 \$410,172 \$0	\$75,954 \$29,046 \$31,422 \$382,881 \$102,543 \$0	\$75,954 \$29,046 \$31,422 \$382,881 \$102,543 \$0	\$75,954 \$29,046 \$31,422 \$382,881 \$102,543 \$0	\$75,954 \$29,046 \$31,422 \$382,881 \$102,543 \$0
103315 105111 TOTAL	NORTHLAND TEL CO-ME MID MAINE TELECOM NEW ENGLAND TEL-ME MARYLAND	\$133,854 \$925,931 \$418,284 \$0 \$93,174	\$115,008 \$124,416 \$1,516,020 \$406,020 \$0 \$90,408	\$116,184 \$125,688 \$1,531,524 \$410,172 \$0 \$91,332	\$75,954 \$29,046 \$31,422 \$382,881 \$102,543 \$0	\$75,954 \$29,046 \$31,422 \$382,881 \$102,543 \$0	\$75,954 \$29,046 \$31,422 \$382,881 \$102,543 \$0	\$75,954 \$29,046 \$31,422 \$382,881 \$102,543 \$0
103315 105111 TOTAL 180216	NORTHLAND TEL CO-ME MID MAINE TELECOM NEW ENGLAND TEL-ME MARYLAND ARMSTRONG TEL OF MD	\$133,854 \$925,931 \$418,284 \$0 \$93,174	\$115,008 \$124,416 \$1,516,020 \$406,020 \$0 \$90,408	\$116,184 \$125,688 \$1,531,524 \$410,172 \$0 \$91,332	\$75,954 \$29,046 \$31,422 \$382,881 \$102,543 \$0 \$22,833	\$75,954 \$29,046 \$31,422 \$382,881 \$102,543 \$0 \$22,833	\$75,954 \$29,046 \$31,422 \$382,881 \$102,543 \$0 \$22,833	\$75,954 \$29,046 \$31,422 \$382,881 \$102,543 \$0 \$22,833 \$22,833
103315 105111 TOTAL 180216	NORTHLAND TEL CO-ME MID MAINE TELECOM NEW ENGLAND TEL-ME MARYLAND	\$133,854 \$925,931 \$418,284 \$0 \$93,174	\$115,008 \$124,416 \$1,516,020 \$406,020 \$0 \$90,408	\$116,184 \$125,688 \$1,531,524 \$410,172 \$0 \$91,332	\$75,954 \$29,046 \$31,422 \$382,881 \$102,543 \$0	\$75,954 \$29,046 \$31,422 \$382,881 \$102,543 \$0	\$75,954 \$29,046 \$31,422 \$382,881 \$102,543 \$0	\$75,954 \$29,046 \$31,422 \$382,881 \$102,543 \$0
103315 105111 TOTAL 180216 185030	NORTHLAND TEL CO-ME MID MAINE TELECOM NEW ENGLAND TEL-ME MARYLAND ARMSTRONG TEL OF MD	\$133,854 \$925,931 \$418,284 \$0 \$93,174 \$93,174 \$0	\$115,008 \$124,416 \$1,516,020 \$406,020 \$0 \$90,408 \$90,408 \$0	\$116,184 \$125,688 \$1,531,524 \$410,172 \$0 \$91,332 \$91,332 \$0	\$75,954 \$29,046 \$31,422 \$382,881 \$102,543 \$0 \$22,833 \$22,833 \$0	\$75,954 \$29,046 \$31,422 \$382,881 \$102,543 \$0 \$22,833 \$22,833 \$0	\$75,954 \$29,046 \$31,422 \$382,881 \$102,543 \$0 \$22,833 \$22,833 \$0	\$75,954 \$29,046 \$31,422 \$382,881 \$102,543 \$0 \$22,833 \$22,833 \$0
103315 105111 TOTAL 180216 185030	NORTHLAND TEL CO-ME MID MAINE TELECOM NEW ENGLAND TEL-ME MARYLAND ARMSTRONG TEL OF MD	\$133,854 \$925,931 \$418,284 \$0 \$93,174	\$115,008 \$124,416 \$1,516,020 \$406,020 \$0 \$90,408	\$116,184 \$125,688 \$1,531,524 \$410,172 \$0 \$91,332	\$75,954 \$29,046 \$31,422 \$382,881 \$102,543 \$0 \$22,833	\$75,954 \$29,046 \$31,422 \$382,881 \$102,543 \$0 \$22,833	\$75,954 \$29,046 \$31,422 \$382,881 \$102,543 \$0 \$22,833	\$75,954 \$29,046 \$31,422 \$382,881 \$102,543 \$0 \$22,833 \$22,833
103315 105111 TOTAL 180216 185030	NORTHLAND TEL CO-ME MID MAINE TELECOM NEW ENGLAND TEL-ME  MARYLAND ARMSTRONG TEL OF MD C & P TEL CO OF MD	\$133,854 \$925,931 \$418,284 \$0 \$93,174 \$93,174 \$0	\$115,008 \$124,416 \$1,516,020 \$406,020 \$0 \$90,408 \$90,408 \$0	\$116,184 \$125,688 \$1,531,524 \$410,172 \$0 \$91,332 \$91,332 \$0	\$75,954 \$29,046 \$31,422 \$382,881 \$102,543 \$0 \$22,833 \$22,833 \$0	\$75,954 \$29,046 \$31,422 \$382,881 \$102,543 \$0 \$22,833 \$22,833 \$0	\$75,954 \$29,046 \$31,422 \$382,881 \$102,543 \$0 \$22,833 \$22,833 \$0	\$75,954 \$29,046 \$31,422 \$382,881 \$102,543 \$0 \$22,833 \$22,833 \$0
103315 105111 TOTAL 180216 185030 TOTAL 110036	NORTHLAND TEL CO-ME MID MAINE TELECOM NEW ENGLAND TEL-ME  MARYLAND ARMSTRONG TEL OF MD C & P TEL CO OF MD  MASSACHUSETTS	\$133,854 \$925,931 \$418,284 \$0 \$93,174 \$93,174 \$0 \$89,836 \$68,729	\$115,008 \$124,416 \$1,516,020 \$406,020 \$0 \$90,408 \$90,408 \$0 \$101,184 \$60,432	\$116,184 \$125,688 \$1,531,524 \$410,172 \$0 \$91,332 \$91,332 \$0 \$102,228 \$61,056	\$75,954 \$29,046 \$31,422 \$382,881 \$102,543 \$0 \$22,833 \$22,833 \$0 \$25,557 \$15,264	\$75,954 \$29,046 \$31,422 \$382,881 \$102,543 \$0 \$22,833 \$22,833 \$0 \$25,557 \$15,264	\$75,954 \$29,046 \$31,422 \$382,881 \$102,543 \$0 \$22,833 \$22,833 \$0 \$25,557 \$15,264	\$75,954 \$29,046 \$31,422 \$382,881 \$102,543 \$0 \$22,833 \$22,833 \$0 \$25,557 \$15,264
TOTAL 180216 185030 TOTAL 110036 110037	NORTHLAND TEL CO-ME MID MAINE TELECOM NEW ENGLAND TEL-ME  MARYLAND ARMSTRONG TEL OF MD C & P TEL CO OF MD  MASSACHUSETTS GRANBY TEL & TEL -MA RICHMOND TEL CO	\$133,854 \$925,931 \$418,284 \$0 \$93,174 \$93,174 \$0 \$89,836 \$68,729 \$21,107	\$115,008 \$124,416 \$1,516,020 \$406,020 \$0 \$90,408 \$90,408 \$0 \$101,184 \$60,432 \$40,752	\$116,184 \$125,688 \$1,531,524 \$410,172 \$0 \$91,332 \$91,332 \$91,332 \$0 \$102,228 \$61,056 \$41,172	\$75,954 \$29,046 \$31,422 \$382,881 \$102,543 \$0 \$22,833 \$22,833 \$0 \$25,557 \$15,264 \$10,293	\$75,954 \$29,046 \$31,422 \$382,881 \$102,543 \$0 \$22,833 \$22,833 \$0 \$25,557 \$15,264 \$10,293	\$75,954 \$29,046 \$31,422 \$382,881 \$102,543 \$0 \$22,833 \$22,833 \$0 \$25,557 \$15,264 \$10,293	\$75,954 \$29,046 \$31,422 \$382,881 \$102,543 \$0 \$22,833 \$22,833 \$0 \$25,557 \$15,264 \$10,293
TOTAL 180216 18030 10036 110036 110037	NORTHLAND TEL CO-ME MID MAINE TELECOM NEW ENGLAND TEL-ME  MARYLAND ARMSTRONG TEL OF MD C & P TEL CO OF MD  MASSACHUSETTS GRANBY TEL & TEL -MA	\$133,854 \$925,931 \$418,284 \$0 \$93,174 \$93,174 \$0 \$89,836 \$68,729	\$115,008 \$124,416 \$1,516,020 \$406,020 \$0 \$90,408 \$90,408 \$0 \$101,184 \$60,432	\$116,184 \$125,688 \$1,531,524 \$410,172 \$0 \$91,332 \$91,332 \$0 \$102,228 \$61,056	\$75,954 \$29,046 \$31,422 \$382,881 \$102,543 \$0 \$22,833 \$22,833 \$0 \$25,557 \$15,264	\$75,954 \$29,046 \$31,422 \$382,881 \$102,543 \$0 \$22,833 \$22,833 \$0 \$25,557 \$15,264	\$75,954 \$29,046 \$31,422 \$382,881 \$102,543 \$0 \$22,833 \$22,833 \$0 \$25,557 \$15,264	\$75,954 \$29,046 \$31,422 \$382,881 \$102,543 \$0 \$22,833 \$22,833 \$0 \$25,557 \$15,264
TOTAL 180216 .185030  TOTAL 110036 110037 115112	NORTHLAND TEL CO-ME MID MAINE TELECOM NEW ENGLAND TEL-ME  MARYLAND ARMSTRONG TEL OF MD C & P TEL CO OF MD  MASSACHUSETTS GRANBY TEL & TEL-MA RICHMOND TEL CO NEW ENGLAND TEL-MA	\$133,854 \$925,931 \$418,284 \$0 \$93,174 \$93,174 \$0 \$89,836 \$68,729 \$21,107 \$0	\$115,008 \$124,416 \$1,516,020 \$406,020 \$0 \$90,408 \$90,408 \$101,184 \$60,432 \$40,752 \$0	\$116,184 \$125,688 \$1,531,524 \$410,172 \$0 \$91,332 \$91,332 \$0 \$102,228 \$61,056 \$41,172 \$0	\$75,954 \$29,046 \$31,422 \$382,881 \$102,543 \$0 \$22,833 \$22,833 \$0 \$25,557 \$15,264 \$10,293 \$0	\$75,954 \$29,046 \$31,422 \$382,881 \$102,543 \$0 \$22,833 \$22,833 \$0 \$25,557 \$15,264 \$10,293 \$0	\$75,954 \$29,046 \$31,422 \$382,881 \$102,543 \$0 \$22,833 \$22,833 \$0 \$25,557 \$15,264 \$10,293 \$0	\$75,954 \$29,046 \$31,422 \$382,881 \$102,543 \$0 \$22,833 \$22,833 \$0 \$25,557 \$15,264 \$10,293 \$0
TOTAL 180216 185030 TOTAL 110036 110037 115112 TOTAL	NORTHLAND TEL CO-ME MID MAINE TELECOM NEW ENGLAND TEL-ME  MARYLAND ARMSTRONG TEL OF MD C & P TEL CO OF MD  MASSACHUSETTS GRANBY TEL & TEL -MA RICHMOND TEL CO NEW ENGLAND TEL-MA  MICHIGAN	\$133,854 \$925,931 \$418,284 \$0 \$93,174 \$93,174 \$0 \$89,836 \$68,729 \$21,107 \$0 \$8,628,866	\$115,008 \$124,416 \$1,516,020 \$406,020 \$0 \$90,408 \$90,408 \$0 \$101,184 \$60,432 \$40,752 \$0	\$116,184 \$125,688 \$1,531,524 \$410,172 \$0 \$91,332 \$91,332 \$0 \$102,228 \$61,056 \$41,172 \$0 \$9,821,136	\$75,954 \$29,046 \$31,422 \$382,881 \$102,543 \$0 \$22,833 \$22,833 \$0 \$25,557 \$15,264 \$10,293 \$0	\$75,954 \$29,046 \$31,422 \$382,881 \$102,543 \$0 \$22,833 \$0 \$22,833 \$0 \$25,557 \$15,264 \$10,293 \$0	\$75,954 \$29,046 \$31,422 \$382,881 \$102,543 \$0 \$22,833 \$22,833 \$0 \$25,557 \$15,264 \$10,293 \$0	\$75,954 \$29,046 \$31,422 \$382,881 \$102,543 \$0 \$22,833 \$22,833 \$0 \$25,557 \$15,264 \$10,293 \$0
103315 105111 TOTAL 180216 185030 TOTAL 110036 110037 115112 TOTAL 310669	NORTHLAND TEL CO-ME MID MAINE TELECOM NEW ENGLAND TEL-ME  MARYLAND ARMSTRONG TEL OF MD C & P TEL CO OF MD  MASSACHUSETTS GRANBY TEL & TEL -MA RICHMOND TEL CO NEW ENGLAND TEL-MA  MICHIGAN ALLENDALE TEL CO	\$133,854 \$925,931 \$418,284 \$0 \$93,174 \$93,174 \$0 \$89,836 \$68,729 \$21,107 \$0 \$8,628,866 \$134,473	\$115,008 \$124,416 \$1,516,020 \$406,020 \$0 \$90,408 \$90,408 \$0 \$101,184 \$60,432 \$40,752 \$0 \$9,721,740 \$127,512	\$116,184 \$125,688 \$1,531,524 \$410,172 \$0 \$91,332 \$91,332 \$0 \$102,228 \$61,056 \$41,172 \$0 \$9,821,136 \$128,820	\$75,954 \$29,046 \$31,422 \$382,881 \$102,543 \$0 \$22,833 \$22,833 \$0 \$25,557 \$15,264 \$10,293 \$0 \$2,455,284 \$32,205	\$75,954 \$29,046 \$31,422 \$382,881 \$102,543 \$0 \$22,833 \$22,833 \$0 \$25,557 \$15,264 \$10,293 \$0 \$2,455,284 \$32,205	\$75,954 \$29,046 \$31,422 \$382,881 \$102,543 \$0 \$22,833 \$22,833 \$0 \$25,557 \$15,264 \$10,293 \$0 \$2,455,284 \$32,205	\$75,954 \$29,046 \$31,422 \$382,881 \$102,543 \$0 \$22,833 \$22,833 \$0 \$25,557 \$15,264 \$10,293 \$0 \$2,455,284 \$32,205
103315 105111 TOTAL 180216 185030 TOTAL 110036 110037 115112 TOTAL 310669 310671	NORTHLAND TEL CO-ME MID MAINE TELECOM NEW ENGLAND TEL-ME  MARYLAND ARMSTRONG TEL OF MD C & P TEL CO OF MD  MASSACHUSETTS GRANBY TEL & TEL -MA RICHMOND TEL CO NEW ENGLAND TEL-MA  MICHIGAN ALLENDALE TEL CO CENTURY TEL. MIDWEST	\$133,854 \$925,931 \$418,284 \$0 \$93,174 \$93,174 \$93,174 \$0 \$89,836 \$68,729 \$21,107 \$0 \$8,628,866 \$134,473 \$1,489,026	\$115,008 \$124,416 \$1,516,020 \$406,020 \$0 \$90,408 \$90,408 \$0 \$101,184 \$60,432 \$40,752 \$0 \$9,721,740 \$127,512 \$1,733,592	\$116,184 \$125,688 \$1,531,524 \$410,172 \$0 \$91,332 \$91,332 \$0 \$102,228 \$61,056 \$41,172 \$0 \$9,821,136 \$128,820 \$1,751,316	\$75,954 \$29,046 \$31,422 \$382,881 \$102,543 \$0 \$22,833 \$22,833 \$0 \$25,557 \$15,264 \$10,293 \$0 \$2,455,284 \$32,205 \$437,829	\$75,954 \$29,046 \$31,422 \$382,881 \$102,543 \$0 \$22,833 \$22,833 \$22,833 \$10,293 \$10,293 \$0 \$2,455,284 \$32,205 \$437,829	\$75,954 \$29,046 \$31,422 \$382,881 \$102,543 \$0 \$22,833 \$22,833 \$0 \$25,557 \$15,264 \$10,293 \$0 \$2,455,284 \$32,205 \$437,829	\$75,954 \$29,046 \$31,422 \$382,881 \$102,543 \$0 \$22,833 \$22,833 \$10,293 \$15,264 \$10,293 \$0 \$2,455,284 \$32,205 \$437,829
103315 105111 TOTAL 180216 185030 TOTAL 110036 110037 115112 TOTAL 310669 310671 310672	NORTHLAND TEL CO-ME MID MAINE TELECOM NEW ENGLAND TEL-ME  MARYLAND ARMSTRONG TEL OF MD C & P TEL CO OF MD  MASSACHUSETTS GRANBY TEL & TEL -MA RICHMOND TEL CO NEW ENGLAND TEL-MA  MICHIGAN ALLENDALE TEL CO CENTURY TEL. MIDWEST COMM CORP OF MI	\$133,854 \$925,931 \$418,284 \$0 \$93,174 \$93,174 \$0 \$89,836 \$68,729 \$21,107 \$0 \$8,628,866 \$134,473 \$1,489,026 \$132,371	\$115,008 \$124,416 \$1,516,020 \$406,020 \$0 \$90,408 \$90,408 \$0 \$101,184 \$60,432 \$40,752 \$0 \$9,721,740 \$127,512 \$1,733,592 \$129,624	\$116,184 \$125,688 \$1,531,524 \$410,172 \$0 \$91,332 \$91,332 \$0 \$102,228 \$61,056 \$41,172 \$0 \$9,821,136 \$128,820 \$1,751,316 \$130,944	\$75,954 \$29,046 \$31,422 \$382,881 \$102,543 \$0 \$22,833 \$22,833 \$22,833 \$15,264 \$10,293 \$0 \$2,455,284 \$32,205 \$437,829 \$32,736	\$75,954 \$29,046 \$31,422 \$382,881 \$102,543 \$0 \$22,833 \$22,833 \$22,833 \$10,293 \$10,293 \$0 \$2,455,284 \$32,205 \$437,829 \$32,736	\$75,954 \$29,046 \$31,422 \$382,881 \$102,543 \$0 \$22,833 \$22,833 \$22,833 \$10,293 \$10,293 \$0 \$2,455,264 \$32,205 \$437,829 \$32,736	\$75,954 \$29,046 \$31,422 \$382,881 \$102,543 \$0 \$22,833 \$22,833 \$0 \$25,557 \$15,264 \$10,293 \$0 \$2,455,284 \$32,205 \$437,829 \$32,736
103315 105111 TOTAL 180216 185030 TOTAL 110036 110037 115112 TOTAL 310669 310671 310671 310672 310675	NORTHLAND TEL CO-ME MID MAINE TELECOM NEW ENGLAND TEL-ME  MARYLAND ARMSTRONG TEL OF MD C & P TEL CO OF MD  MASSACHUSETTS GRANBY TEL & TEL -MA RICHMOND TEL CO NEW ENGLAND TEL-MA  MICHIGAN ALLENDALE TEL CO CENTURY TEL. MIDWEST COMM CORP OF MI BARAGA TEL CO	\$133,854 \$925,931 \$418,284 \$0 \$93,174 \$93,174 \$93,177 \$0 \$89,836 \$68,729 \$21,107 \$0 \$8,628,866 \$134,473 \$1,489,026 \$132,371 \$159,727	\$115,008 \$124,416 \$1,516,020 \$406,020 \$0 \$90,408 \$90,408 \$0 \$101,184 \$60,432 \$40,752 \$0 \$9,721,740 \$127,512 \$1,733,592 \$129,624 \$154,464	\$116,184 \$125,688 \$1,531,524 \$410,172 \$0 \$91,332 \$91,332 \$0 \$102,228 \$61,056 \$41,172 \$0 \$9,821,136 \$128,820 \$1,751,316 \$130,944 \$156,048	\$75,954 \$29,046 \$31,422 \$382,881 \$102,543 \$0 \$22,833 \$22,833 \$0 \$25,557 \$15,264 \$10,293 \$0 \$2,455,284 \$32,205 \$437,829 \$32,736 \$39,012	\$75,954 \$29,046 \$31,422 \$382,881 \$102,543 \$0 \$22,833 \$22,833 \$22,833 \$0 \$25,557 \$15,264 \$10,293 \$0 \$2,455,284 \$32,205 \$437,829 \$32,736 \$39,012	\$75,954 \$29,046 \$31,422 \$382,881 \$102,543 \$0 \$22,833 \$22,833 \$0 \$25,557 \$15,264 \$10,293 \$0 \$2,455,284 \$32,205 \$437,829 \$32,736 \$39,012	\$75,954 \$29,046 \$31,422 \$382,881 \$102,543 \$0 \$22,833 \$22,833 \$22,833 \$25,557 \$15,264 \$10,293 \$0 \$2,455,284 \$32,205 \$437,829 \$32,736 \$39,012
TOTAL 180216 185030 TOTAL 110036 110037 115112 TOTAL 310669 310671 310672 310675 310676	NORTHLAND TEL CO-ME MID MAINE TELECOM NEW ENGLAND TEL-ME  MARYLAND ARMSTRONG TEL OF MD C & P TEL CO OF MD  MASSACHUSETTS GRANBY TEL & TEL -MA RICHMOND TEL CO NEW ENGLAND TEL-MA  MICHIGAN ALLENDALE TEL CO CENTURY TEL. MIDWEST COMM CORP OF MI BARAGA TEL CO BARRY COUNTY TEL CO	\$133,854 \$925,931 \$418,284 \$0 \$93,174 \$93,174 \$0 \$89,836 \$68,729 \$21,107 \$0 \$8,628,866 \$134,473 \$1,489,026 \$132,371 \$159,727 \$268,285	\$115,008 \$124,416 \$1,516,020 \$406,020 \$0 \$90,408 \$90,408 \$90,408 \$0 \$101,184 \$60,432 \$40,752 \$0 \$9,721,740 \$127,512 \$1,733,592 \$129,624 \$154,464 \$258,480	\$116,184 \$125,688 \$1,531,524 \$410,172 \$0 \$91,332 \$91,332 \$0 \$102,228 \$61,056 \$41,172 \$0 \$9,821,136 \$128,820 \$1,751,316 \$130,944 \$156,048 \$261,120	\$75,954 \$29,046 \$31,422 \$382,881 \$102,543 \$0 \$22,833 \$22,833 \$10,293 \$0 \$2,455,264 \$10,293 \$0 \$2,455,284 \$32,205 \$437,829 \$32,736 \$39,012 \$65,280	\$75,954 \$29,046 \$31,422 \$382,881 \$102,543 \$0 \$22,833 \$22,833 \$0 \$25,557 \$15,264 \$10,293 \$0 \$2,455,284 \$32,205 \$437,829 \$32,736 \$39,012 \$65,280	\$75,954 \$29,046 \$31,422 \$382,881 \$102,543 \$0 \$22,833 \$22,833 \$0 \$25,557 \$15,264 \$10,293 \$0 \$2,455,284 \$32,205 \$437,829 \$32,736 \$39,012 \$65,280	\$75,954 \$29,046 \$31,422 \$382,881 \$102,543 \$0 \$22,833 \$22,833 \$0 \$25,557 \$15,264 \$10,293 \$0 \$2,455,284 \$32,205 \$437,829 \$32,736 \$39,012 \$65,280
TOTAL 180216 185030 105111 10036 110037 115112 10672 310675 310676 310677	NORTHLAND TEL CO-ME MID MAINE TELECOM NEW ENGLAND TEL-ME  MARYLAND ARMSTRONG TEL OF MD C & P TEL CO OF MD  MASSACHUSETTS GRANBY TEL & TEL -MA RICHMOND TEL CO NEW ENGLAND TEL-MA  MICHIGAN ALLENDALE TEL CO CENTURY TEL. MIDWEST COMM CORP OF MI BARAGA TEL CO BARRY COUNTY TEL CO ISLAND TEL CO	\$133,854 \$925,931 \$418,284 \$0 \$93,174 \$93,174 \$93,174 \$0 \$89,836 \$68,729 \$21,107 \$0 \$8,628,866 \$134,473 \$1,489,026 \$132,371 \$159,727 \$268,285 \$155,495	\$115,008 \$124,416 \$1,516,020 \$406,020 \$0 \$90,408 \$90,408 \$90,408 \$0 \$101,184 \$60,432 \$40,752 \$0 \$9,721,740 \$127,512 \$1,733,592 \$129,624 \$154,464 \$258,480 \$150,936	\$116,184 \$125,688 \$1,531,524 \$410,172 \$0 \$91,332 \$91,332 \$0 \$102,228 \$61,056 \$41,172 \$0 \$9,821,136 \$128,820 \$1,751,316 \$130,944 \$156,048 \$261,120 \$152,484	\$75,954 \$29,046 \$31,422 \$382,881 \$102,543 \$0 \$22,833 \$22,833 \$0 \$25,557 \$15,264 \$10,293 \$0 \$2,455,284 \$32,205 \$437,829 \$32,736 \$39,012 \$65,280 \$38,121	\$75,954 \$29,046 \$31,422 \$382,881 \$102,543 \$0 \$22,833 \$22,833 \$0 \$25,557 \$15,264 \$10,293 \$0 \$2,455,284 \$32,205 \$437,829 \$32,736 \$39,012 \$65,280 \$38,121	\$75,954 \$29,046 \$31,422 \$382,881 \$102,543 \$0 \$22,833 \$22,833 \$0 \$25,557 \$15,264 \$10,293 \$0 \$2,455,284 \$32,205 \$437,829 \$32,736 \$39,012 \$65,280 \$38,121	\$75,954 \$29,046 \$31,422 \$382,881 \$102,543 \$0 \$22,833 \$22,833 \$0 \$25,557 \$15,264 \$10,293 \$0 \$2,455,284 \$32,205 \$437,829 \$32,736 \$39,012 \$65,280 \$38,121
103315 105111 TOTAL 180216 185030 TOTAL 110036 110037 115112 TOTAL 310669 310671 310672 310675 310676 310677 310678	NORTHLAND TEL CO-ME MID MAINE TELECOM NEW ENGLAND TEL-ME  MARYLAND ARMSTRONG TEL OF MD C & P TEL CO OF MD  MASSACHUSETTS GRANBY TEL & TEL -MA RICHMOND TEL CO NEW ENGLAND TEL-MA  MICHIGAN ALLENDALE TEL CO CENTURY TEL. MIDWEST COMM CORP OF MI BARAGA TEL CO BARRY COUNTY TEL CO ISLAND TEL CO BLANCHARD TEL ASSN	\$133,854 \$925,931 \$418,284 \$0 \$93,174 \$93,174 \$93,174 \$0 \$89,836 \$68,729 \$21,107 \$0 \$8,628,866 \$134,473 \$1,489,026 \$132,371 \$159,727 \$268,285 \$155,495 \$48,012	\$115,008 \$124,416 \$1,516,020 \$406,020 \$0 \$90,408 \$90,408 \$0 \$101,184 \$60,432 \$40,752 \$0 \$9,721,740 \$127,512 \$1,733,592 \$129,624 \$154,464 \$258,480 \$150,936 \$46,092	\$116,184 \$125,688 \$1,531,524 \$410,172 \$0 \$91,332 \$91,332 \$102,228 \$61,056 \$41,172 \$0 \$128,820 \$1,751,316 \$130,944 \$156,048 \$261,120 \$152,484 \$46,560	\$75,954 \$29,046 \$31,422 \$382,881 \$102,543 \$0 \$22,833 \$22,833 \$0 \$25,557 \$15,264 \$10,293 \$0 \$2,455,284 \$32,205 \$437,829 \$32,736 \$39,012 \$65,289 \$38,121 \$11,640	\$75,954 \$29,046 \$31,422 \$382,881 \$102,543 \$0 \$22,833 \$22,833 \$22,833 \$10,293 \$0 \$2,455,284 \$32,205 \$437,829 \$32,736 \$39,012 \$65,280 \$38,121 \$11,640	\$75,954 \$29,046 \$31,422 \$382,881 \$102,543 \$0 \$22,833 \$22,833 \$0 \$25,557 \$15,264 \$10,293 \$0 \$2,455,284 \$32,205 \$437,829 \$32,736 \$39,012 \$65,289 \$38,121 \$11,640	\$75,954 \$29,046 \$31,422 \$382,881 \$102,543 \$0 \$22,833 \$22,833 \$0 \$25,557 \$15,264 \$10,293 \$0 \$2,455,284 \$32,205 \$437,829 \$32,736 \$39,012 \$65,280 \$38,121 \$11,640
103315 105111 TOTAL 180216 185030 TOTAL 110036 110037 115112 TOTAL 310669 310671 310672 310675 310676 310677 310678	NORTHLAND TEL CO-ME MID MAINE TELECOM NEW ENGLAND TEL-ME  MARYLAND ARMSTRONG TEL OF MD C & P TEL CO OF MD  MASSACHUSETTS GRANBY TEL & TEL -MA RICHMOND TEL CO NEW ENGLAND TEL-MA  MICHIGAN ALLENDALE TEL CO CENTURY TEL. MIDWEST COMM CORP OF MI BARAGA TEL CO BARRY COUNTY TEL CO ISLAND TEL CO	\$133,854 \$925,931 \$418,284 \$0 \$93,174 \$93,174 \$93,174 \$0 \$89,836 \$68,729 \$21,107 \$0 \$8,628,866 \$134,473 \$1,489,026 \$132,371 \$159,727 \$268,285 \$155,495	\$115,008 \$124,416 \$1,516,020 \$406,020 \$0 \$90,408 \$90,408 \$90,408 \$0 \$101,184 \$60,432 \$40,752 \$0 \$9,721,740 \$127,512 \$1,733,592 \$129,624 \$154,464 \$258,480 \$150,936	\$116,184 \$125,688 \$1,531,524 \$410,172 \$0 \$91,332 \$91,332 \$0 \$102,228 \$61,056 \$41,172 \$0 \$9,821,136 \$128,820 \$1,751,316 \$130,944 \$156,048 \$261,120 \$152,484	\$75,954 \$29,046 \$31,422 \$382,881 \$102,543 \$0 \$22,833 \$22,833 \$0 \$25,557 \$15,264 \$10,293 \$0 \$2,455,284 \$32,205 \$437,829 \$32,736 \$39,012 \$65,280 \$38,121	\$75,954 \$29,046 \$31,422 \$382,881 \$102,543 \$0 \$22,833 \$22,833 \$0 \$25,557 \$15,264 \$10,293 \$0 \$2,455,284 \$32,205 \$437,829 \$32,736 \$39,012 \$65,280 \$38,121	\$75,954 \$29,046 \$31,422 \$382,881 \$102,543 \$0 \$22,833 \$22,833 \$0 \$25,557 \$15,264 \$10,293 \$0 \$2,455,284 \$32,205 \$437,829 \$32,736 \$39,012 \$65,280 \$38,121	\$75,954 \$29,046 \$31,422 \$382,881 \$102,543 \$0 \$22,833 \$22,833 \$0 \$25,557 \$15,264 \$10,293 \$0 \$2,455,284 \$32,205 \$437,829 \$32,736 \$39,012 \$65,280 \$38,121
TOTAL 180216 185030  TOTAL 110036 110037 115112  TOTAL 310669 310671 310672 310675 310676 310677 310678 310679	NORTHLAND TEL CO-ME MID MAINE TELECOM NEW ENGLAND TEL-ME  MARYLAND ARMSTRONG TEL OF MD C & P TEL CO OF MD  MASSACHUSETTS GRANBY TEL & TEL -MA RICHMOND TEL CO NEW ENGLAND TEL-MA  MICHIGAN ALLENDALE TEL CO CENTURY TEL. MIDWEST COMM CORP OF MI BARAGA TEL CO BARRY COUNTY TEL CO ISLAND TEL CO BLANCHARD TEL ASSN	\$133,854 \$925,931 \$418,284 \$0 \$93,174 \$93,174 \$93,174 \$0 \$89,836 \$68,729 \$21,107 \$0 \$8,628,866 \$134,473 \$1,489,026 \$132,371 \$159,727 \$268,285 \$155,495 \$48,012	\$115,008 \$124,416 \$1,516,020 \$406,020 \$0 \$90,408 \$90,408 \$0 \$101,184 \$60,432 \$40,752 \$0 \$9,721,740 \$127,512 \$1,733,592 \$129,624 \$154,464 \$258,480 \$150,936 \$46,092	\$116,184 \$125,688 \$1,531,524 \$410,172 \$0 \$91,332 \$91,332 \$102,228 \$61,056 \$41,172 \$0 \$128,820 \$1,751,316 \$130,944 \$156,048 \$261,120 \$152,484 \$46,560	\$75,954 \$29,046 \$31,422 \$382,881 \$102,543 \$0 \$22,833 \$22,833 \$0 \$25,557 \$15,264 \$10,293 \$0 \$2,455,284 \$32,205 \$437,829 \$32,736 \$39,012 \$65,289 \$38,121 \$11,640	\$75,954 \$29,046 \$31,422 \$382,881 \$102,543 \$0 \$22,833 \$22,833 \$22,833 \$10,293 \$0 \$2,455,284 \$32,205 \$437,829 \$32,736 \$39,012 \$65,280 \$38,121 \$11,640	\$75,954 \$29,046 \$31,422 \$382,881 \$102,543 \$0 \$22,833 \$22,833 \$0 \$25,557 \$15,264 \$10,293 \$0 \$2,455,284 \$32,205 \$437,829 \$32,736 \$39,012 \$65,289 \$38,121 \$11,640	\$75,954 \$29,046 \$31,422 \$382,881 \$102,543 \$0 \$22,833 \$22,833 \$0 \$25,557 \$15,264 \$10,293 \$0 \$2,455,284 \$32,205 \$437,829 \$32,736 \$39,012 \$65,280 \$38,121 \$11,640
TOTAL 180216 185030  TOTAL 110036 110037 115112  TOTAL 310669 310675 310676 310676 310677 310678 310678 310679 310680	NORTHLAND TEL CO-ME MID MAINE TELECOM NEW ENGLAND TEL-ME  MARYLAND ARMSTRONG TEL OF MD C & P TEL CO OF MD  MASSACHUSETTS GRANBY TEL & TEL -MA RICHMOND TEL CO NEW ENGLAND TEL-MA  MICHIGAN ALLENDALE TEL CO CENTURY TEL. MIDWEST COMM CORP OF MI BARAGA TEL CO BARRY COUNTY TEL CO ISLAND TEL CO BLANCHARD TEL ASSN BLOOMINGDALE TEL CO	\$133,854 \$925,931 \$418,284 \$0 \$93,174 \$93,174 \$0 \$89,836 \$68,729 \$21,107 \$0 \$8,628,866 \$134,473 \$1,489,026 \$132,371 \$159,727 \$268,285 \$155,495 \$48,012 \$231,504	\$115,008 \$124,416 \$1,516,020 \$406,020 \$0 \$90,408 \$90,408 \$101,184 \$60,432 \$40,752 \$0 \$9,721,740 \$127,512 \$1,733,592 \$129,624 \$154,464 \$258,480 \$150,936 \$46,092 \$252,360	\$116,184 \$125,688 \$1,531,524 \$410,172 \$0 \$91,332 \$0 \$102,228 \$61,056 \$41,172 \$0 \$128,820 \$1,751,316 \$128,820 \$1,751,316 \$130,944 \$156,048 \$261,120 \$152,484 \$46,560 \$254,940	\$75,954 \$29,046 \$31,422 \$382,881 \$102,543 \$0 \$22,833 \$22,833 \$22,833 \$15,257 \$15,264 \$10,293 \$0 \$2,455,284 \$32,205 \$437,829 \$32,736 \$39,012 \$65,280 \$38,121 \$11,640 \$63,735	\$75,954 \$29,046 \$31,422 \$382,881 \$102,543 \$0 \$22,833 \$22,833 \$22,833 \$115,264 \$10,293 \$0 \$2,455,284 \$32,205 \$437,829 \$32,736 \$39,012 \$65,280 \$38,121 \$11,640 \$63,735	\$75,954 \$29,046 \$31,422 \$382,881 \$102,543 \$0 \$22,833 \$22,833 \$0 \$25,557 \$15,264 \$10,293 \$0 \$2,455,284 \$32,205 \$437,829 \$32,736 \$39,012 \$65,280 \$38,121 \$11,640 \$63,735	\$75,954 \$29,046 \$31,422 \$382,881 \$102,543 \$0 \$22,833 \$22,833 \$0 \$25,557 \$15,264 \$10,293 \$0 \$2,455,284 \$32,205 \$437,829 \$32,736 \$39,012 \$65,280 \$38,121 \$11,640 \$63,735
TOTAL 180216 185030  TOTAL 110036 110037 115112  TOTAL 310669 310671 310672 310675 310676 310677 310678 310679 310680 310682	NORTHLAND TEL CO-ME MID MAINE TELECOM NEW ENGLAND TEL-ME  MARYLAND ARMSTRONG TEL OF MD C & P TEL CO OF MD  MASSACHUSETTS GRANBY TEL & TEL -MA RICHMOND TEL CO NEW ENGLAND TEL-MA  MICHIGAN ALLENDALE TEL CO CENTURY TEL. MIDWEST COMM CORP OF MI BARAGA TEL CO BARRY COUNTY TEL CO ISLAND TEL ASSN BLOOMINGDALE TEL CO CHIPPEWA COUNTY TEL FRONTIER-MICHIGAN	\$133,854 \$925,931 \$418,284 \$0 \$93,174 \$93,174 \$93,174 \$0 \$89,836 \$68,729 \$21,107 \$0 \$8,628,866 \$134,473 \$1,489,026 \$132,371 \$159,727 \$268,285 \$155,495 \$48,012 \$231,504 \$169,889 \$0	\$115,008 \$124,416 \$1,516,020 \$406,020 \$0 \$90,408 \$90,408 \$90,408 \$0 \$101,184 \$60,432 \$40,752 \$0 \$9,721,740 \$127,512 \$1,733,592 \$129,624 \$154,464 \$258,480 \$150,936 \$46,092 \$252,360 \$198,372 \$0	\$116,184 \$125,688 \$1,531,524 \$410,172 \$0 \$91,332 \$91,332 \$91,332 \$61,056 \$41,172 \$0 \$9,821,136 \$128,820 \$1,751,316 \$130,944 \$156,048 \$261,120 \$152,484 \$46,560 \$254,940 \$200,400 \$0	\$75,954 \$29,046 \$31,422 \$382,881 \$102,543 \$0 \$22,833 \$22,833 \$0 \$25,557 \$15,264 \$10,293 \$0 \$2,455,284 \$32,205 \$437,829 \$32,736 \$39,012 \$65,280 \$38,121 \$11,640 \$63,735 \$50,100 \$0	\$75,954 \$29,046 \$31,422 \$382,881 \$102,543 \$0 \$22,833 \$22,833 \$0 \$25,557 \$15,264 \$10,293 \$0 \$2,455,284 \$32,205 \$437,829 \$32,736 \$39,012 \$65,280 \$38,121 \$11,640 \$63,735 \$50,100 \$0	\$75,954 \$29,046 \$31,422 \$382,881 \$102,543 \$0 \$22,833 \$22,833 \$0 \$25,557 \$15,264 \$10,293 \$0 \$2,455,284 \$32,205 \$437,829 \$32,736 \$39,012 \$65,280 \$38,121 \$11,640 \$63,735 \$50,100 \$0	\$75,954 \$29,046 \$31,422 \$382,881 \$102,543 \$0 \$22,833 \$22,833 \$0 \$25,557 \$15,264 \$10,293 \$0 \$2,455,284 \$32,205 \$437,829 \$32,736 \$39,012 \$65,280 \$38,121 \$11,640 \$63,735 \$50,100 \$0
TOTAL 180216 185030 105111 10036 110037 115112 10669 310671 310672 310675 310678 310679 310680 310682 310683	NORTHLAND TEL CO-ME MID MAINE TELECOM NEW ENGLAND TEL-ME  MARYLAND ARMSTRONG TEL OF MD C & P TEL CO OF MD  MASSACHUSETTS GRANBY TEL & TEL -MA RICHMOND TEL CO NEW ENGLAND TEL-MA  MICHIGAN ALLENDALE TEL CO CENTURY TEL. MIDWEST COMM CORP OF MI BARAGA TEL CO BARRY COUNTY TEL CO ISLAND TEL ASSN BLOOMINGDALE TEL CO CHIPPEWA COUNTY TEL FRONTIER-MICHIGAN CARR TEL CO	\$133,854 \$925,931 \$418,284 \$0 \$93,174 \$93,174 \$93,174 \$93,174 \$93,174 \$0 \$88,836 \$68,729 \$21,107 \$0 \$8,628,866 \$134,473 \$1,489,026 \$132,371 \$159,727 \$268,285 \$155,495 \$48,012 \$231,504 \$169,889 \$0 \$67,603	\$115,008 \$124,416 \$1,516,020 \$406,020 \$0 \$90,408 \$90,408 \$0 \$101,184 \$60,432 \$40,752 \$0 \$127,512 \$1,733,592 \$129,624 \$154,464 \$258,480 \$150,936 \$46,092 \$252,360 \$198,372 \$0 \$82,548	\$116,184 \$125,688 \$1,531,524 \$410,172 \$0 \$91,332 \$91,332 \$0 \$102,228 \$61,056 \$41,172 \$0 \$128,820 \$1,751,316 \$130,944 \$156,048 \$261,120 \$152,484 \$46,560 \$254,940 \$200,400 \$0 \$83,388	\$75,954 \$29,046 \$31,422 \$382,881 \$102,543 \$0 \$22,833 \$22,833 \$0 \$25,557 \$15,264 \$10,293 \$0 \$2,455,284 \$32,205 \$437,829 \$32,736 \$39,012 \$65,280 \$38,121 \$11,640 \$63,735 \$50,100 \$0 \$20,847	\$75,954 \$29,046 \$31,422 \$382,881 \$102,543 \$0 \$22,833 \$22,833 \$22,833 \$0 \$25,557 \$15,264 \$10,293 \$0 \$32,205 \$437,829 \$32,205 \$437,829 \$32,736 \$39,012 \$65,280 \$38,121 \$11,640 \$63,735 \$50,100 \$0 \$20,847	\$75,954 \$29,046 \$31,422 \$382,881 \$102,543 \$0 \$22,833 \$22,833 \$0 \$25,557 \$15,264 \$10,293 \$0 \$2,455,284 \$32,205 \$437,829 \$32,736 \$39,012 \$65,280 \$38,121 \$11,640 \$63,735 \$50,100 \$0 \$20,847	\$75,954 \$29,046 \$31,422 \$382,881 \$102,543 \$0 \$22,833 \$22,833 \$0 \$25,557 \$15,264 \$10,293 \$0 \$2,455,284 \$32,205 \$437,829 \$32,736 \$39,012 \$65,280 \$38,121 \$11,640 \$63,735 \$50,100 \$0 \$20,847
TOTAL 180216 185030  TOTAL 110036 110037 115112  TOTAL 310669 310671 310672 310675 310676 310677 310678 310679 310680 310682 310683 310685	NORTHLAND TEL CO-ME MID MAINE TELECOM NEW ENGLAND TEL-ME  MARYLAND ARMSTRONG TEL OF MD C & P TEL CO OF MD  MASSACHUSETTS GRANBY TEL & TEL -MA RICHMOND TEL CO NEW ENGLAND TEL-MA  MICHIGAN ALLENDALE TEL CO CENTURY TEL. MIDWEST COMM CORP OF MI BARAGA TEL CO BARRY COUNTY TEL CO ISLAND TEL ASSN BLOOMINGDALE TEL CO CHIPPEWA COUNTY TEL FRONTIER-MICHIGAN	\$133,854 \$925,931 \$418,284 \$0 \$93,174 \$93,174 \$93,174 \$0 \$89,836 \$68,729 \$21,107 \$0 \$8,628,866 \$134,473 \$1,489,026 \$132,371 \$159,727 \$268,285 \$155,495 \$48,012 \$231,504 \$169,889 \$0	\$115,008 \$124,416 \$1,516,020 \$406,020 \$0 \$90,408 \$90,408 \$90,408 \$0 \$101,184 \$60,432 \$40,752 \$0 \$9,721,740 \$127,512 \$1,733,592 \$129,624 \$154,464 \$258,480 \$150,936 \$46,092 \$252,360 \$198,372 \$0	\$116,184 \$125,688 \$1,531,524 \$410,172 \$0 \$91,332 \$91,332 \$91,332 \$61,056 \$41,172 \$0 \$9,821,136 \$128,820 \$1,751,316 \$130,944 \$156,048 \$261,120 \$152,484 \$46,560 \$254,940 \$200,400 \$0	\$75,954 \$29,046 \$31,422 \$382,881 \$102,543 \$0 \$22,833 \$22,833 \$0 \$25,557 \$15,264 \$10,293 \$0 \$2,455,284 \$32,205 \$437,829 \$32,736 \$39,012 \$65,280 \$38,121 \$11,640 \$63,735 \$50,100 \$0	\$75,954 \$29,046 \$31,422 \$382,881 \$102,543 \$0 \$22,833 \$22,833 \$0 \$25,557 \$15,264 \$10,293 \$0 \$2,455,284 \$32,205 \$437,829 \$32,736 \$39,012 \$65,280 \$38,121 \$11,640 \$63,735 \$50,100 \$0	\$75,954 \$29,046 \$31,422 \$382,881 \$102,543 \$0 \$22,833 \$22,833 \$0 \$25,557 \$15,264 \$10,293 \$0 \$2,455,284 \$32,205 \$437,829 \$32,736 \$39,012 \$65,280 \$38,121 \$11,640 \$63,735 \$50,100 \$0	\$75,954 \$29,046 \$31,422 \$382,881 \$102,543 \$0 \$22,833 \$22,833 \$0 \$25,557 \$15,264 \$10,293 \$0 \$2,455,284 \$32,205 \$437,829 \$32,736 \$39,012 \$65,280 \$38,121 \$11,640 \$63,735 \$50,100 \$0

Table 3.13 Long Term Support Payment Projections by Study Area

MICHEAN LORINT		l l							
310902  DEEPFIFELD FARMERS	ID Code	Study Area Name	Total	Total	Total	1st Quarter	2nd Quarter	3rd Quarter	4th Quarter
310902  DEEPFIFELD FARMERS									
19682    PREMITE TELCO									1
SAMPLESS DBA.CHAPN								\$101,181	
310906   GTE NORTH INC. MI									
100702   PATRICY OF MICHIGNA   S.2,087.501   \$2,300.016   \$9,303.000   \$598.459   \$598.459   \$598.459   \$23,302   \$23,202	310694	FARMERS DBA CHAPIN	\$25,013	\$24,012	\$24,264	\$6,066	\$6,066	\$6,066	\$6,066
MAINTAIN	310695	GTE NORTH INC MI	\$0	\$0	\$0	\$0	\$0	\$0	\$0
100700    CRETIL OF MICHIGAN   \$197,503   \$190,804   \$307,904   \$51,906   \$51,906   \$51,906   \$51,906   \$50,008   \$30,008	310702	CENTURY OF MICHIGAN	\$2,087,561	\$2,330,016	\$2,353,836	\$588,459	\$588,459	\$588,459	\$588,459
1910766   CENTURY-MORTH MICH	310703	KALEVA TEL CO	\$94,495	\$94,344	\$95,304	\$23,826	\$23,826	\$23,826	\$23,826
1910706	310704	ACE TEL OF MICHIGAN	\$197,593	\$205,884	\$207,984	\$51,996	\$51,996	\$51,996	\$51,996
3107713   MIDWAYTEL CO	310705	CENTURY-NORTHN MICH.	\$107,627	\$105,672	\$106,752	\$26,688	\$26,688	\$26,688	\$26,688
3107713   MIDWAYTEL CO	310708	LENNON TEL CO	\$59,227	\$57,492	\$58,080	\$14,520	\$14,520	\$14,520	\$14,520
310771   310774   310770   310771   310770   3									
310717   ODDENTEL CO		HIAWATHA TEL CO							
301772   PINESULA TELLO					. ,				
310726   PENINSULA TEL CO - MI									
\$101721   PIGEON TEL CO									
310726   SAND CREEN TEL CO									
310726   SHIAWMASSEETEL CO	1								
3107722   UPPER PENNSULA TEL									
310779   WINDRONTEL									
310736   WALDRON TEL CO	1								
301773	1								
3107373   WINNTELCO									
310736   WOLVERINETEL CO									
1919/1919   1919									
315000   MICHIGAN BELLTEL CO   \$0   \$0   \$0   \$0   \$0   \$0   \$0   \$									
OTAL   MINNESOTA   S11,401,747   S12,029,652   S12,154,464   \$3,038,616   \$3,038,									
1881146   CONTELININ DBAGTEINN   S0   S0   S0   S0   S0   S0   S0	315090	MICHIGAN BELL TEL CO	\$0	\$0	\$0	\$0	\$0	\$0	\$0
1881146   CONTELININ DBAGTEINN   S0   S0   S0   S0   S0   S0   S0	TOTAL	I AND IN IF COTA	M44 401 77	£40,000,050	£40.454.40.1	<b>#0.000.01</b>	<b>#0.000.01</b>	#0.000.015	<b>#0.000.0</b> 13
Sal 186   GTE NORTH INIC IMN									
381337   WINNEBAGO COOP ASSN   \$59,141   \$57,884   \$58,482   \$14,613   \$14,613   \$14,613   \$14,613   \$314,613   \$31346   ACE PELA SSN-MN   \$128,723   \$83,010   \$23,490   \$23,									
\$23.490									
S81343   ALBANY MUTUAL ASSN   \$11,422   \$19,548   \$11,064   \$27,666   \$27,666   \$27,666   \$27,666   \$32,7666   \$32,7666   \$33,8348   WILDERNESS VALLEY   \$41   \$9   \$10,000   \$22,525   \$22,525   \$225,525   \$2									
S81736  WILDERNESS VALLEY									
B811363   CITY OF BARNESVILE   \$27.408   \$82.868   \$90,100   \$22.5.25   \$22									
S81935   CITY OF BARNESVILLE									
B81136   BENTON COOP TEL CO	361350		\$615,109	\$892,968	\$902,100		\$225,525	\$225,525	
B81387   BIACKDUCK TEL CO							\$6,906	\$6,906	
S81382   BILUE EARTH VALLEY	361356	BENTON COOP TEL CO	\$156,630	\$151,284	\$152,832	\$38,208	\$38,208	\$38,208	\$38,208
861962   RINDGEWATER TEL CO		BLACKDUCK TEL CO	\$60,588	\$57,324	\$57,912	\$14,478	\$14,478	\$14,478	\$14,478
361365   CALLAWAY TEL CO	361358	BLUE EARTH VALLEY	\$231,875	\$226,812	\$229,128	\$57,282	\$57,282	\$57,282	\$57,282
361367   FRONTIERMINNESOTA   50   50   50   50   50   50   50   5	361362	BRIDGEWATER TEL CO	\$198,744	\$167,772	\$169,488	\$42,372	\$42,372	\$42,372	\$42,372
361370   CLARA CITY TEL EXCH	361365	CALLAWAY TEL CO	\$13,327	\$12,996	\$13,128	\$3,282	\$3,282	\$3,282	\$3,282
361372   CLEMENTS TEL CO	361367	FRONTIER-MINNESOTA	\$0	\$0	\$0	\$0	\$0	\$0	\$0
361372   CLEMENTS TEL CO	361370	CLARA CITY TEL EXCH	\$71,743	\$119,712			\$30,234		\$30,234
381372   CONSOLIDATED TEL CO   \$325,165   \$328,380   \$332,340   \$83,085									
361374   ARROWHEAD COMM CORP   \$78,233   \$92,088   \$33,036   \$23,259   \$23,259   \$23,259   \$23,259   \$33,650   \$361375   MID-COMMUNICATIONS   \$305,825   \$296,916   \$299,952   \$74,988   \$74,988   \$74,988   \$74,988   \$74,988   \$314									
361375   MID-COMMUNICATIONS   \$305,825   \$296,916   \$299,952   \$74,988   \$74,988   \$74,988   \$4,248									
361380   DELAVAN TEL CO				. ,					
361381   DUNNELL TEL CO					. ,				
361383   EAGLE VALLEY TEL CO									
361384   EASTONTEL CO									
361385   EAST OTTER TAIL TEL   \$483,433   \$643,068   \$649,664   \$162,411   \$162,411   \$162,411   \$162,411   \$162,411   \$162,411   \$162,411   \$163,411   \$162,411   \$163,411									
361386   ECKLES TEL CO									
361387			,	* /			. ,		
Section   Sect					. ,				
361390   FEDERATED TEL COOP   \$118,457   \$115,476   \$116,652   \$29,163   \$29,163   \$29,163   \$361391   FELTON TEL CO. INC.   \$63,792   \$61,056   \$61,680   \$15,420   \$15,420   \$15,420   \$15,420   \$15,420   \$361395   GARDEN VALLEY TEL CO   \$551,766   \$561,072   \$566,808   \$141,702   \$161,701   \$161,701   \$161,701   \$161,701   \$161,701   \$161,701   \$161,701   \$161,701   \$161,701   \$161,701   \$161,701   \$161,701   \$1									
361391   FELTON TEL CO. INC.   \$63,792   \$61,056   \$61,680   \$15,420   \$15,420   \$15,420   \$315,420   \$361395   GARDEN VALLEY TEL CO   \$551,766   \$561,072   \$566,808   \$141,702   \$141,7									
361395         GARDEN VALLEY TEL CO         \$551,766         \$561,072         \$566,808         \$141,702         \$141,702         \$141,702         \$141,702         \$141,702         \$141,702         \$141,702         \$141,702         \$141,702         \$141,702         \$141,702         \$141,702         \$141,702         \$141,702         \$141,702         \$31,443         \$31,462         \$31,462									
361396         GARDONVILLE COOP TEL         \$127,939         \$124,500         \$125,772         \$31,443         \$31,460         \$348,345         \$34,50         \$34,50         \$34,50         \$34,50         \$34,60         \$34,60         \$34,60         \$34,60         \$34,60         \$34,60         \$34,60         \$34,60         \$34,60         \$34,60         \$34,60         \$34,60         \$34,60         \$34,60         \$34,60         \$34,60         \$3				. ,			. ,		
361399 GRANADA TEL CO \$17,969 \$13,656 \$13,800 \$3,450 \$3,450 \$3,450 \$3,450 \$3,450 \$361401 \$44LSTAD TEL CO \$114,234 \$110,964 \$112,104 \$28,026 \$28,026 \$28,026 \$28,026 \$28,026 \$361403 \$161403 \$161403 \$23,694 \$21,660 \$21,876 \$5,469 \$5,469 \$5,469 \$5,469 \$5,469 \$4,400									
361401									
361403   FEDERATED UTILITIES   \$23,694   \$21,660   \$21,876   \$5,469   \$5,469   \$5,469   \$61404   HARMONY TEL CO   \$29,987   \$29,244   \$29,544   \$7,386   \$7,386   \$7,386   \$7,386   \$7,386   \$361405   HILLS TEL CO, INC   \$39,335   \$38,328   \$38,724   \$9,681   \$9,6									
361404   HARMONY TEL CO   \$29,987   \$29,244   \$29,544   \$7,386   \$7,386   \$7,386   \$37,386   361405   HILLS TEL CO, INC   \$39,335   \$38,328   \$38,724   \$9,681   \$9,681   \$9,681   \$9,681   \$9,681   \$9,681   \$9,681   \$9,681   \$9,681   \$9,681   \$9,681   \$9,681   \$9,681   \$9,681   \$9,681   \$9,681   \$9,681   \$9,681   \$9,681   \$1,452   \$16,452   \$1									
361405									
361408         HOME TEL CO - MN         \$66,149         \$65,136         \$65,808         \$16,452         \$14,262         \$14,262         \$14,262         \$14,262         \$14,262         \$14,262         \$14,262         \$14,262         \$14,262         \$14,262									
361409   HUTCHINSON TEL CO									
361410 JOHNSON TEL CO \$357,659 \$329,664 \$333,036 \$83,259 \$83,259 \$83,259 \$83,259 \$83,259 \$31412 KASSON & MANTORVILLE \$122,454 \$118,632 \$119,844 \$29,961 \$29,96									
361412         KASSON & MANTORVILLE         \$122,454         \$118,632         \$119,844         \$29,961         \$29,961         \$29,961           361413         MID STATE DBA KMP         \$76,220         \$56,472         \$57,048         \$14,262         \$14,2									
361413 MID STATE DBA KMP \$76,220 \$56,472 \$57,048 \$14,262 \$14,262 \$14,262 \$14,262 \$31			,						
361414 LAKEDALE TEL CO \$325,842 \$415,500 \$419,748 \$104,937 \$104,937 \$104,937 \$104,937 \$361419 LISMORE COOP TEL CO \$13,542 \$13,212 \$13,344 \$3,336 \$3,361 \$3,3							. ,	. ,	
361419 LISMORE COOP TEL CO \$13,542 \$13,212 \$13,344 \$3,336 \$3,361				. ,					
361422         LONSDALE TEL CO         \$52,511         \$50,784         \$51,300         \$12,825         \$12,825         \$12,825         \$12,825           MINNESOTA (CONT.)         361423         LOWRY TEL CO         \$31,740         \$31,284         \$31,608         \$7,902									
MINNESOTA (CONT.)   361423   LOWRY TEL CO									
361423         LOWRY TEL CO         \$31,740         \$31,284         \$31,608         \$7,902         \$7,902         \$7,902           361424         MABEL COOP TEL - MN         \$27,077         \$26,712         \$26,988         \$6,747         \$6,747         \$6,747         \$6,747           361425         CHRISTENSEN-MADELIA         \$49,849         \$48,648         \$49,140         \$12,285	361422		\$52,511	\$50,784	\$51,300	\$12,825	\$12,825	\$12,825	\$12,825
361424         MABEL COOP TEL - MN         \$27,077         \$26,712         \$26,988         \$6,747         \$6,747         \$6,747           361425         CHRISTENSEN-MADELIA         \$49,849         \$48,648         \$49,140         \$12,285         \$12,285         \$12,285         \$12,285           361426         MANCHESTER-HARTLAND         \$30,720         \$29,892         \$30,204         \$7,551         \$7,551         \$7,551         \$7,551           361427         MANKATO CITIZENS TEL         \$574,386         \$544,380         \$549,948         \$137,487         \$137,487         \$137,487         \$137,487           361430         MELROSE TEL CO         \$367,021         \$349,788         \$353,364         \$88,341         \$88,341         \$88,341         \$88,341           361431         MIDWEST TEL CO         \$101,148         \$98,424         \$99,432         \$24,858         \$24,858         \$24,858         \$24,858									
361425         CHRISTENSEN-MADELIA         \$49,849         \$48,648         \$49,140         \$12,285									
361426         MANCHESTER-HARTLAND         \$30,720         \$29,892         \$30,204         \$7,551         \$7,551         \$7,551         \$7,551         \$137,487         <									. ,
361427       MANKATO CITIZENS TEL       \$574,386       \$544,380       \$549,948       \$137,487       \$137,487       \$137,487       \$137,487       \$137,487       \$137,487       \$349,788       \$353,364       \$88,341	361425	CHRISTENSEN-MADELIA	\$49,849				\$12,285	\$12,285	
361430         MELROSE TEL CO         \$367,021         \$349,788         \$353,364         \$88,341         \$88,341         \$88,341         \$88,341         \$88,341         \$88,341         \$88,341         \$24,858	361426	MANCHESTER-HARTLAND					\$7,551	\$7,551	
361431 MIDWEST TEL CO \$101,148 \$98,424 \$99,432 \$24,858 \$24,858 \$24,858 \$24,858	361427	MANKATO CITIZENS TEL	\$574,386	\$544,380	\$549,948	\$137,487	\$137,487	\$137,487	\$137,487
361431 MIDWEST TEL CO \$101,148 \$98,424 \$99,432 \$24,858 \$24,858 \$24,858 \$24,858	361430	MELROSE TEL CO	\$367,021	\$349,788	\$353,364	\$88,341	\$88,341	\$88,341	\$88,341
	361431	MIDWEST TEL CO	\$101,148	\$98,424	\$99,432	\$24,858	\$24,858	\$24,858	\$24,858
	361433	MID STATE TEL CO	\$303,186	\$364,488	\$368,220	\$92,055	\$92,055	\$92,055	\$92,055

Table 3.13 Long Term Support Payment Projections by Study Area

Study Area		1998	1999	2000	2000	2000	2000	2000
ID Code	Study Area Name	Total	Total	Total	1st Quarter	2nd Quarter	3rd Quarter	4th Quarter
361437	MINNESOTA LAKE TEL	¢22.452	\$22,020	\$22.240	¢5 560	¢5 560	¢5 560	¢E E62
	MINNESOTA LAKE TEL	\$22,452 \$52,014	\$22,020 \$50,880	\$22,248 \$51,396	\$5,562 \$12,849	\$5,562 \$12,849	\$5,562 \$12,849	\$5,562 \$12,849
	CANNON VLY TELECOM	\$42,791	\$43,944	\$44,388	\$11,097	\$11,097	\$11,097	\$11,097
361442	NEW ULM TELECOM, INC	\$67,812	\$68,964	\$69,672	\$17,418	\$17,418	\$17,418	\$17,418
361443	LORETEL SYSTEMS, INC	\$205,733	\$186,888	\$188,796	\$47,199	\$47,199	\$47,199	\$47,199
	CENTURYTEL-MINNESOTA	\$214,026	\$397,656	\$401,724	\$100,431	\$100,431	\$100,431	\$100,431
	OSAKIS TEL CO	\$66,625	\$65,688	\$66,360	\$16,590	\$16,590	\$16,590	\$16,590
	PARK REGION MUTUAL	\$99,270	\$96,768	\$97,752	\$24,438	\$24,438	\$24,438	\$24,438
361451	PAUL BUNYAN RURAL	\$790,735	\$659,004	\$665,748	\$166,437	\$166,437	\$166,437	\$166,437
361453	PEOPLES TEL CO - MN	\$64,231	\$250,392	\$252,948	\$63,237	\$63,237	\$63,237	\$63,237
	PINE ISLAND TEL CO	\$128,045	\$119,976	\$121,200	\$30,300	\$30,300	\$30,300	\$30,300
361456	UTC OF MINNESOTA	\$0	\$0	\$0	\$0	\$0	\$0	\$0
	REDWOOD COUNTY TEL	\$183,259	\$179,604	\$181,440	\$45,360	\$45,360	\$45,360	\$45,360
	ROTHSAY TEL CO, INC	\$18,372	\$17,208	\$17,388	\$4,347	\$4,347	\$4,347	\$4,347
	RUNESTONE TEL ASSN	\$164,683	\$160,176	\$161,820	\$40,455	\$40,455	\$40,455	\$40,455
	SACRED HEART TEL CO	\$21,049	\$19,992	\$20,196	\$5,049	\$5,049	\$5,049	\$5,049
	SCOTT RICE TEL CO	\$353,934	\$343,392	\$346,908	\$86,727	\$86,727	\$86,727	\$86,727
	SHERBURNE CTY RURAL	\$272,863	\$270,900	\$273,672	\$68,418	\$68,418	\$68,418	\$68,418
	SLEEPY EYE TEL CO	\$174,479	\$147,468	\$148,980	\$37,245	\$37,245	\$37,245	\$37,245
	SPRING GROVE COOP STARBUCK TEL CO	\$36,023 \$61,489	\$34,788 \$59,076	\$35,148 \$59,676	\$8,787 \$14,919	\$8,787 \$14,919	\$8,787 \$14,919	\$8,787 \$14,919
	TWIN VALLEY-ULEN TEL	\$333,677	\$417,852	\$422,124	\$105,531	\$105,531	\$105,531	\$105,531
361491	UPSALA COOP TEL ASSN	\$40,559	\$39,840	\$422,124 \$40,248	\$105,531	\$105,531	\$105,531	\$105,531
361494	VALLEY TEL CO - MN	\$40,559	\$39,640 \$0	\$40,248	\$10,082	\$10,082	\$10,082	\$10,062
	CROSSLAKE TEL CO	\$82,073	\$81,612	\$82,452	\$20,613	\$20,613	\$20,613	\$20,613
	NORTHERN TEL CO - MN	\$7,524	\$7,248	\$7,320	\$1,830	\$1,830	\$1,830	\$1,830
	WEST CENTRAL TEL	\$134,622	\$131,472	\$132,816	\$33,204	\$33,204	\$33,204	\$33,204
	WESTERN TEL CO	\$85,302	\$83,208	\$84,060	\$21,015	\$21,015	\$21,015	\$21,015
	WIKSTROM TEL CO, INC	\$310,517	\$303,576	\$306,684	\$76,671	\$76,671	\$76,671	\$76,671
	WINSTED TEL CO	\$44,958	\$44,244	\$44,700	\$11,175	\$11,175	\$11,175	\$11,175
361508	WINTHROP TEL CO	\$37,031	\$36,504	\$36,876	\$9,219	\$9,219	\$9,219	\$9,219
361510	WOODSTOCK TEL CO	\$84,085	\$81,948	\$82,788	\$20,697	\$20,697	\$20,697	\$20,697
	WOLVERTON TEL CO	\$13,440	\$13,152	\$13,284	\$3,321	\$3,321	\$3,321	\$3,321
	ZUMBROTA TEL CO	\$59,232	\$56,832	\$57,408	\$14,352	\$14,352	\$14,352	\$14,352
	INTERSTATE TELECOMM.	\$58,775	\$57,336	\$57,924	\$14,481	\$14,481	\$14,481	\$14,481
365142	U S WEST, INC MN	\$0	\$0	\$0	\$0	\$0	\$0	\$0
TOTAL	MISSISSIPPI	\$4,903,515	\$5,024,460	\$5,075,832	\$1,268,958	\$1,268,958	\$1,268,958	\$1,268,958
	BAY SPRINGS TEL CO	\$537,679	\$552,924	\$558,576	\$139,644	\$139,644	\$139,644	\$139,644
	BRUCE TEL CO - MS	\$83,094	\$94,764	\$95,736	\$23,934	\$23,934	\$23,934	\$23,934
	CALHOUN CITY TEL CO	\$133,403	\$129,612	\$130,932	\$32,733	\$32,733	\$32,733	\$32,733
	CALHOUN CITY TEL CO DECATUR TEL CO -MS	\$133,403 \$59,977	\$129,612 \$59,040	\$130,932 \$59,640	\$32,733 \$14,910	\$32,733 \$14,910	\$32,733 \$14,910	\$32,733 \$14,910
280451								
280451 280452	DECATUR TEL CO -MS	\$59,977	\$59,040	\$59,640	\$14,910	\$14,910	\$14,910	\$14,910
280451 280452 280453 280454	DECATUR TEL CO -MS DELTA TEL CO ALLTEL MISSISSIPPI FRANKLIN TEL CO - MS	\$59,977 \$412,739 \$560,413 \$572,538	\$59,040 \$429,288 \$408,288 \$579,036	\$59,640 \$433,680 \$412,464 \$584,952	\$14,910 \$108,420 \$103,116 \$146,238	\$14,910 \$108,420 \$103,116 \$146,238	\$14,910 \$108,420 \$103,116 \$146,238	\$14,910 \$108,420 \$103,116 \$146,238
280451 280452 280453 280454 280455	DECATUR TEL CO -MS DELTA TEL CO ALLTEL MISSISSIPPI FRANKLIN TEL CO - MS FULTON TEL CO	\$59,977 \$412,739 \$560,413 \$572,538 \$234,858	\$59,040 \$429,288 \$408,288 \$579,036 \$228,024	\$59,640 \$433,680 \$412,464 \$584,952 \$230,352	\$14,910 \$108,420 \$103,116 \$146,238 \$57,588	\$14,910 \$108,420 \$103,116 \$146,238 \$57,588	\$14,910 \$108,420 \$103,116 \$146,238 \$57,588	\$14,910 \$108,420 \$103,116 \$146,238 \$57,588
280451 280452 280453 280454 280455 280456	DECATUR TEL CO -MS DELTA TEL CO ALLTEL MISSISSIPPI FRANKLIN TEL CO - MS FULTON TEL CO GEORGETOWN TEL CO	\$59,977 \$412,739 \$560,413 \$572,538 \$234,858 \$130,405	\$59,040 \$429,288 \$408,288 \$579,036 \$228,024 \$189,636	\$59,640 \$433,680 \$412,464 \$584,952 \$230,352 \$191,580	\$14,910 \$108,420 \$103,116 \$146,238 \$57,588 \$47,895	\$14,910 \$108,420 \$103,116 \$146,238 \$57,588 \$47,895	\$14,910 \$108,420 \$103,116 \$146,238 \$57,588 \$47,895	\$14,910 \$108,420 \$103,116 \$146,238 \$57,588 \$47,895
280451 280452 280453 280454 280455 280456 280457	DECATUR TEL CO -MS DELTA TEL CO ALLTEL MISSISSIPPI FRANKLIN TEL CO - MS FULTON TEL CO GEORGETOWN TEL CO LAKESIDE TEL. CO.	\$59,977 \$412,739 \$560,413 \$572,538 \$234,858 \$130,405 \$58,195	\$59,040 \$429,288 \$408,288 \$579,036 \$228,024 \$189,636 \$64,128	\$59,640 \$433,680 \$412,464 \$584,952 \$230,352 \$191,580 \$64,788	\$14,910 \$108,420 \$103,116 \$146,238 \$57,588 \$47,895 \$16,197	\$14,910 \$108,420 \$103,116 \$146,238 \$57,588 \$47,895 \$16,197	\$14,910 \$108,420 \$103,116 \$146,238 \$57,588 \$47,895 \$16,197	\$14,910 \$108,420 \$103,116 \$146,238 \$57,588 \$47,895 \$16,197
280451 280452 280453 280454 280455 280456 280457 280458	DECATUR TEL CO -MS DELTA TEL CO ALLTEL MISSISSIPPI FRANKLIN TEL CO - MS FULTON TEL CO GEORGETOWN TEL CO LAKESIDE TEL. CO. CENTURYTEL - N. MISS	\$59,977 \$412,739 \$560,413 \$572,538 \$234,858 \$130,405 \$58,195 \$1,128,815	\$59,040 \$429,288 \$408,288 \$579,036 \$228,024 \$189,636 \$64,128 \$1,262,892	\$59,640 \$433,680 \$412,464 \$584,952 \$230,352 \$191,580 \$64,788 \$1,275,804	\$14,910 \$108,420 \$103,116 \$146,238 \$57,588 \$47,895 \$16,197 \$318,951	\$14,910 \$108,420 \$103,116 \$146,238 \$57,588 \$47,895 \$16,197 \$318,951	\$14,910 \$108,420 \$103,116 \$146,238 \$57,588 \$47,895 \$16,197 \$318,951	\$14,910 \$108,420 \$103,116 \$146,238 \$57,588 \$47,895 \$16,197 \$318,951
280451 280452 280453 280454 280455 280456 280457 280458 280460	DECATUR TEL CO -MS DELTA TEL CO ALLTEL MISSISSIPPI FRANKLIN TEL CO - MS FULTON TEL CO GEORGETOWN TEL CO LAKESIDE TEL. CO. CENTURYTEL - N. MISS FRONTIER-MISSISSIPPI	\$59,977 \$412,739 \$560,413 \$572,538 \$234,858 \$130,405 \$58,195 \$1,128,815 \$199,159	\$59,040 \$429,288 \$408,288 \$579,036 \$228,024 \$189,636 \$64,128 \$1,262,892 \$198,312	\$59,640 \$433,680 \$412,464 \$584,952 \$230,352 \$191,580 \$64,788 \$1,275,804 \$200,340	\$14,910 \$108,420 \$103,116 \$146,238 \$57,588 \$47,895 \$16,197 \$318,951 \$50,085	\$14,910 \$108,420 \$103,116 \$146,238 \$57,588 \$47,895 \$16,197 \$318,951 \$50,085	\$14,910 \$108,420 \$103,116 \$146,238 \$57,588 \$47,895 \$16,197 \$318,951 \$50,085	\$14,910 \$108,420 \$103,116 \$146,238 \$57,588 \$47,895 \$16,197 \$318,951 \$50,085
280451 280452 280453 280454 280455 280456 280457 280458 280460 280461	DECATUR TEL CO -MS DELTA TEL CO ALLTEL MISSISSIPPI FRANKLIN TEL CO - MS FULTON TEL CO GEORGETOWN TEL CO LAKESIDE TEL. CO. CENTURYTEL - N. MISS FRONTIER-MISSISSIPPI NOXAPATER TEL CO	\$59,977 \$412,739 \$560,413 \$572,538 \$234,858 \$130,405 \$58,195 \$1,128,815 \$199,159 \$203,533	\$59,040 \$429,288 \$408,288 \$579,036 \$228,024 \$189,636 \$64,128 \$1,262,892 \$198,312 \$161,292	\$59,640 \$433,680 \$412,464 \$584,952 \$230,352 \$191,580 \$64,788 \$1,275,804 \$200,340 \$162,936	\$14,910 \$108,420 \$103,116 \$146,238 \$57,588 \$47,895 \$16,197 \$318,951 \$50,085 \$40,734	\$14,910 \$108,420 \$103,116 \$146,238 \$57,588 \$47,895 \$16,197 \$318,951 \$50,085 \$40,734	\$14,910 \$108,420 \$103,116 \$146,238 \$57,588 \$47,895 \$16,197 \$318,951 \$50,085 \$40,734	\$14,910 \$108,420 \$103,116 \$146,238 \$57,588 \$47,895 \$16,197 \$318,951 \$50,085 \$40,734
280451 280452 280453 280454 280455 280456 280457 280458 280460 280461 280462	DECATUR TEL CO -MS DELTA TEL CO ALLTEL MISSISSIPPI FRANKLIN TEL CO - MS FULTON TEL CO GEORGETOWN TEL CO LAKESIDE TEL. CO. CENTURYTEL - N. MISS FRONTIER-MISSISSIPPI NOXAPATER TEL CO MOUND BAYOU TEL & CO	\$59,977 \$412,739 \$560,413 \$572,538 \$234,858 \$130,405 \$58,195 \$1,128,815 \$199,159 \$203,533 \$13,069	\$59,040 \$429,288 \$408,288 \$579,036 \$228,024 \$189,636 \$64,128 \$1,262,892 \$198,312 \$161,292 \$13,728	\$59,640 \$433,680 \$412,464 \$584,952 \$230,352 \$191,580 \$64,788 \$1,275,804 \$200,340 \$162,936 \$13,872	\$14,910 \$108,420 \$103,116 \$146,238 \$57,588 \$47,895 \$16,197 \$318,951 \$50,085 \$40,734 \$3,468	\$14,910 \$108,420 \$103,116 \$146,238 \$57,588 \$47,895 \$16,197 \$318,951 \$50,085 \$40,734 \$3,468	\$14,910 \$108,420 \$103,116 \$146,238 \$57,588 \$47,895 \$16,197 \$318,951 \$50,085 \$40,734 \$3,468	\$14,910 \$108,420 \$103,116 \$146,238 \$57,588 \$47,895 \$16,197 \$318,951 \$50,085 \$40,734 \$3,468
280451 280452 280453 280454 280455 280456 280457 280465 280460 280461 280462 280466	DECATUR TEL CO -MS DELTA TEL CO ALLTEL MISSISSIPPI FRANKLIN TEL CO - MS FULTON TEL CO GEORGETOWN TEL CO LAKESIDE TEL. CO. CENTURYTEL - N. MISS FRONTIER-MISSISSIPPI NOXAPATER TEL CO MOUND BAYOU TEL & CO SLEDGE TEL CO	\$59,977 \$412,739 \$560,413 \$572,538 \$234,858 \$130,405 \$58,195 \$1,128,815 \$199,159 \$203,533 \$13,069 \$100,098	\$59,040 \$429,288 \$408,288 \$579,036 \$228,024 \$189,636 \$64,128 \$1,262,892 \$198,312 \$161,292 \$13,728 \$104,952	\$59,640 \$433,680 \$412,464 \$584,952 \$230,352 \$191,580 \$64,788 \$1,275,804 \$200,340 \$162,936 \$13,872 \$106,020	\$14,910 \$108,420 \$103,116 \$146,238 \$57,588 \$47,895 \$16,197 \$318,951 \$50,085 \$40,734 \$3,468 \$26,505	\$14,910 \$108,420 \$103,116 \$146,238 \$57,588 \$47,895 \$16,197 \$318,951 \$50,085 \$40,734 \$3,468 \$26,505	\$14,910 \$108,420 \$103,116 \$146,238 \$57,588 \$47,895 \$16,197 \$318,951 \$50,085 \$40,734 \$3,468 \$26,505	\$14,910 \$108,420 \$103,116 \$146,238 \$57,588 \$47,895 \$16,197 \$318,951 \$50,085 \$40,734 \$3,468 \$26,505
280451 280452 280453 280454 280455 280456 280457 280468 280461 280462 280466 280467	DECATUR TEL CO -MS DELTA TEL CO ALLTEL MISSISSIPPI FRANKLIN TEL CO - MS FULTON TEL CO GEORGETOWN TEL CO LAKESIDE TEL. CO. CENTURYTEL - N. MISS FRONTIER-MISSISSIPPI NOXAPATER TEL CO MOUND BAYOU TEL & CO SLEDGE TEL CO SMITHVILLE TEL CO	\$59,977 \$412,739 \$560,413 \$572,538 \$234,858 \$130,405 \$58,195 \$1,128,815 \$199,159 \$203,533 \$13,069 \$100,098 \$35,856	\$59,040 \$429,288 \$408,288 \$579,036 \$228,024 \$189,636 \$64,128 \$1,262,892 \$198,312 \$161,292 \$13,728 \$104,952 \$34,716	\$59,640 \$433,680 \$412,464 \$584,952 \$230,352 \$191,580 \$64,788 \$1,275,804 \$200,340 \$162,936 \$13,872 \$106,020 \$35,076	\$14,910 \$108,420 \$103,116 \$146,238 \$57,588 \$47,895 \$16,197 \$318,951 \$50,085 \$40,734 \$3,468 \$26,505 \$8,769	\$14,910 \$108,420 \$103,116 \$146,238 \$57,588 \$47,895 \$16,197 \$318,951 \$50,085 \$40,734 \$3,468 \$26,505 \$8,769	\$14,910 \$108,420 \$103,116 \$146,238 \$57,588 \$47,895 \$16,197 \$318,951 \$50,085 \$40,734 \$3,468 \$26,505 \$8,769	\$14,910 \$108,420 \$103,116 \$146,238 \$57,588 \$47,895 \$16,197 \$318,951 \$50,085 \$40,734 \$3,468 \$26,505 \$8,769
280451 280452 280453 280454 280455 280456 280457 280458 280460 280461 280462 280466 280467 283301	DECATUR TEL CO -MS DELTA TEL CO ALLTEL MISSISSIPPI FRANKLIN TEL CO - MS FULTON TEL CO GEORGETOWN TEL CO LAKESIDE TEL. CO. CENTURYTEL - N. MISS FRONTIER-MISSISSIPPI NOXAPATER TEL CO MOUND BAYOU TEL & CO SLEDGE TEL CO SOUTHEAST MS TEL CO	\$59,977 \$412,739 \$560,413 \$572,538 \$234,858 \$130,405 \$58,195 \$1,128,815 \$199,159 \$203,533 \$13,069 \$100,098 \$35,856 \$407,544	\$59,040 \$429,288 \$408,288 \$579,036 \$228,024 \$189,636 \$64,128 \$1,262,892 \$198,312 \$161,292 \$13,728 \$104,952 \$34,716 \$482,448	\$59,640 \$433,680 \$412,464 \$584,952 \$230,352 \$191,580 \$64,788 \$1,275,804 \$200,340 \$162,936 \$13,872 \$106,020 \$35,076 \$487,380	\$14,910 \$108,420 \$103,116 \$146,238 \$57,588 \$47,895 \$16,197 \$318,957 \$50,085 \$40,734 \$3,468 \$26,505 \$8,769 \$121,845	\$14,910 \$108,420 \$103,116 \$146,238 \$57,588 \$47,895 \$16,197 \$318,951 \$50,085 \$40,734 \$3,468 \$26,505 \$8,769 \$121,845	\$14,910 \$108,420 \$103,116 \$146,238 \$57,588 \$47,895 \$16,197 \$318,957 \$50,085 \$40,734 \$3,468 \$26,505 \$8,769 \$121,845	\$14,910 \$108,420 \$103,116 \$146,238 \$57,588 \$47,895 \$16,197 \$318,951 \$50,085 \$40,734 \$3,468 \$26,505 \$8,769 \$121,845
280451 280452 280453 280454 280455 280456 280457 280458 280460 280461 280462 280466 280467 283301 285184	DECATUR TEL CO -MS DELTA TEL CO ALLTEL MISSISSIPPI FRANKLIN TEL CO - MS FULTON TEL CO GEORGETOWN TEL CO LAKESIDE TEL. CO. CENTURYTEL - N. MISS FRONTIER-MISSISSIPPI NOXAPATER TEL CO MOUND BAYOU TEL & CO SLEDGE TEL CO SMITHVILLE TEL CO	\$59,977 \$412,739 \$560,413 \$572,538 \$234,858 \$130,405 \$58,195 \$1,128,815 \$199,159 \$203,533 \$13,069 \$100,098 \$35,856	\$59,040 \$429,288 \$408,288 \$579,036 \$228,024 \$189,636 \$64,128 \$1,262,892 \$198,312 \$161,292 \$13,728 \$104,952 \$34,716	\$59,640 \$433,680 \$412,464 \$584,952 \$230,352 \$191,580 \$64,788 \$1,275,804 \$200,340 \$162,936 \$13,872 \$106,020 \$35,076	\$14,910 \$108,420 \$103,116 \$146,238 \$57,588 \$47,895 \$16,197 \$318,951 \$50,085 \$40,734 \$3,468 \$26,505 \$8,769	\$14,910 \$108,420 \$103,116 \$146,238 \$57,588 \$47,895 \$16,197 \$318,951 \$50,085 \$40,734 \$3,468 \$26,505 \$8,769	\$14,910 \$108,420 \$103,116 \$146,238 \$57,588 \$47,895 \$16,197 \$318,951 \$50,085 \$40,734 \$3,468 \$26,505 \$8,769	\$14,910 \$108,420 \$103,116 \$146,238 \$57,588 \$47,895 \$16,197 \$318,951 \$50,085 \$40,734 \$3,468 \$26,505 \$8,769
280451 280452 280453 280454 280455 280456 280457 280468 280461 280462 280466 280467 283301 285184 287449	DECATUR TEL CO -MS DELTA TEL CO ALLTEL MISSISSIPPI FRANKLIN TEL CO - MS FULTON TEL CO GEORGETOWN TEL CO LAKESIDE TEL. CO. CENTURYTEL - N. MISS FRONTIER-MISSISSIPPI NOXAPATER TEL CO MOUND BAYOU TEL & CO SLEDGE TEL CO SMITHVILLE TEL CO SO CENTRAL BELL-MS MYRTLE TEL CO	\$59,977 \$412,739 \$560,413 \$572,538 \$234,858 \$130,405 \$58,195 \$1,128,815 \$199,159 \$203,533 \$13,069 \$100,098 \$35,856 \$407,544 \$0 \$32,141	\$59,040 \$429,288 \$408,288 \$579,036 \$228,024 \$189,636 \$64,128 \$1,262,892 \$198,312 \$161,292 \$13,728 \$104,952 \$34,716 \$482,448 \$0 \$31,380	\$59,640 \$433,680 \$412,464 \$584,952 \$230,352 \$191,580 \$64,788 \$1,275,804 \$200,340 \$162,936 \$13,872 \$106,020 \$35,076 \$487,380 \$0 \$31,704	\$14,910 \$108,420 \$103,116 \$146,238 \$57,588 \$47,895 \$16,197 \$318,951 \$50,085 \$40,734 \$3,468 \$26,505 \$8,769 \$121,845 \$0 \$7,926	\$14,910 \$108,420 \$103,116 \$146,238 \$57,588 \$47,895 \$16,197 \$318,951 \$50,085 \$40,734 \$3,468 \$26,505 \$8,769 \$121,845 \$0	\$14,910 \$108,420 \$103,116 \$146,238 \$57,588 \$47,895 \$16,197 \$318,951 \$50,085 \$40,734 \$3,468 \$26,505 \$8,769 \$121,845 \$0 \$7,926	\$14,910 \$108,420 \$103,116 \$146,238 \$57,588 \$47,895 \$16,197 \$318,951 \$50,085 \$40,734 \$3,468 \$26,505 \$8,769 \$121,845 \$0 \$7,926
280451 280452 280454 280455 280456 280457 280458 280460 280461 280462 280466 280467 283301 285184 287449	DECATUR TEL CO -MS DELTA TEL CO ALLTEL MISSISSIPPI FRANKLIN TEL CO - MS FULTON TEL CO GEORGETOWN TEL CO LAKESIDE TEL. CO. CENTURYTEL - N. MISS FRONTIER-MISSISSIPPI NOXAPATER TEL CO MOUND BAYOU TEL & CO SLEDGE TEL CO SMITHVILLE TEL CO SOUTHEAST MS TEL CO SO CENTRAL BELL-MS MYRTLE TEL CO	\$59,977 \$412,739 \$560,413 \$572,538 \$234,858 \$130,405 \$58,195 \$1,128,815 \$199,159 \$203,533 \$13,069 \$100,098 \$35,856 \$407,544 \$0 \$32,141	\$59,040 \$429,288 \$408,288 \$579,036 \$228,024 \$189,636 \$64,128 \$1,262,892 \$198,312 \$161,292 \$13,728 \$104,952 \$34,716 \$482,448 \$0 \$31,380	\$59,640 \$433,680 \$412,464 \$584,952 \$230,352 \$191,580 \$64,788 \$1,275,804 \$200,340 \$162,936 \$13,872 \$106,020 \$35,076 \$487,380 \$31,704	\$14,910 \$108,420 \$103,116 \$146,238 \$57,588 \$47,895 \$16,197 \$318,951 \$50,085 \$40,734 \$3,468 \$26,505 \$8,769 \$121,845 \$0 \$7,926	\$14,910 \$108,420 \$103,116 \$146,238 \$57,588 \$47,895 \$16,197 \$318,951 \$50,085 \$40,734 \$3,468 \$26,505 \$8,769 \$121,845 \$0 \$7,926	\$14,910 \$108,420 \$103,116 \$146,238 \$57,588 \$47,895 \$16,197 \$318,951 \$50,085 \$40,734 \$3,468 \$26,505 \$8,769 \$121,845 \$0 \$7,926	\$14,910 \$108,420 \$103,116 \$146,238 \$57,588 \$47,895 \$16,197 \$318,951 \$50,085 \$40,734 \$3,468 \$26,505 \$8,769 \$121,845 \$0 \$7,926
280451 280452 280453 280454 280455 280456 280457 280458 280460 280461 280462 280466 280466 280467 283301 285184 287449	DECATUR TEL CO -MS DELTA TEL CO ALLTEL MISSISSIPPI FRANKLIN TEL CO - MS FULTON TEL CO GEORGETOWN TEL CO LAKESIDE TEL. CO. CENTURYTEL - N. MISS FRONTIER-MISSISSIPPI NOXAPATER TEL CO MOUND BAYOU TEL & CO SLEDGE TEL CO SMITHYILLE TEL CO SOUTHEAST MS TEL CO SO CENTRAL BELL-MS MYRTLE TEL CO MISSOURI BPS TEL CO	\$59,977 \$412,739 \$560,413 \$572,538 \$234,858 \$130,405 \$58,195 \$1,128,815 \$199,159 \$203,533 \$13,069 \$100,098 \$35,856 \$407,544 \$0 \$32,141	\$59,040 \$429,288 \$408,288 \$579,036 \$228,024 \$189,636 \$64,128 \$1,262,892 \$198,312 \$161,292 \$13,728 \$104,952 \$34,716 \$482,448 \$0 \$31,380	\$59,640 \$433,680 \$412,464 \$584,952 \$230,352 \$191,580 \$64,788 \$1,275,804 \$200,340 \$162,936 \$13,872 \$106,020 \$35,076 \$487,380 \$0 \$31,704	\$14,910 \$108,420 \$103,116 \$146,238 \$57,588 \$47,895 \$16,197 \$318,951 \$50,085 \$40,734 \$3,468 \$26,505 \$8,769 \$121,845 \$0 \$7,926	\$14,910 \$108,420 \$103,116 \$146,238 \$57,588 \$47,895 \$16,197 \$318,951 \$50,085 \$40,734 \$3,468 \$26,505 \$8,769 \$121,845 \$0 \$7,926	\$14,910 \$108,420 \$103,116 \$146,238 \$57,588 \$47,895 \$16,197 \$318,951 \$50,085 \$40,734 \$3,468 \$26,505 \$8,769 \$121,845 \$0 \$7,926	\$14,910 \$108,420 \$103,116 \$146,238 \$57,588 \$47,895 \$16,197 \$318,951 \$50,085 \$40,734 \$3,468 \$26,505 \$8,769 \$121,845 \$0 \$7,926
280451 280452 280453 280454 280455 280456 280457 280458 280461 280462 280466 280466 280466 280466 280464 280466 280464 280466 280464 280463 420472	DECATUR TEL CO -MS DELTA TEL CO ALLTEL MISSISSIPPI FRANKLIN TEL CO - MS FULTON TEL CO GEORGETOWN TEL CO LAKESIDE TEL. CO. CENTURYTEL - N. MISS FRONTIER-MISSISSIPPI NOXAPATER TEL CO MOUND BAYOU TEL & CO SLEDGE TEL CO SOUTHEAST MS TEL CO SO CENTRAL BELL-MS MYRTLE TEL CO MISSOURI BPS TEL CO CASS COUNTY TEL CO	\$59,977 \$412,739 \$560,413 \$552,538 \$234,858 \$130,405 \$58,195 \$1,128,815 \$199,159 \$203,533 \$13,069 \$100,098 \$35,856 \$407,544 \$0 \$32,141 \$10,545,430 \$71,076 \$458,394	\$59,040 \$429,288 \$408,288 \$579,036 \$228,024 \$189,636 \$64,128 \$1,262,892 \$198,312 \$161,292 \$13,728 \$104,952 \$34,716 \$482,448 \$0 \$31,380 \$10,608,516 \$80,388 \$302,016	\$59,640 \$433,680 \$412,464 \$584,952 \$230,352 \$191,580 \$64,788 \$1,275,804 \$200,340 \$162,936 \$13,872 \$106,020 \$35,076 \$487,380 \$0 \$31,704	\$14,910 \$108,420 \$103,116 \$146,238 \$57,588 \$47,895 \$16,197 \$318,951 \$50,085 \$40,734 \$3,468 \$26,505 \$8,769 \$121,845 \$0 \$7,926	\$14,910 \$108,420 \$103,116 \$146,238 \$57,588 \$47,895 \$16,197 \$318,951 \$50,085 \$40,734 \$3,468 \$26,505 \$8,769 \$121,845 \$0 \$7,926	\$14,910 \$108,420 \$103,116 \$146,238 \$57,588 \$47,895 \$16,197 \$318,951 \$50,085 \$40,734 \$3,468 \$26,505 \$8,769 \$121,845 \$0 \$7,926	\$14,910 \$108,420 \$103,116 \$146,238 \$57,588 \$47,895 \$16,197 \$318,951 \$50,085 \$40,734 \$3,468 \$26,505 \$8,769 \$121,845 \$0 \$7,926
280451 280452 280453 280454 280455 280456 280457 280460 280461 280462 280466 280467 283301 285184 287449 TOTAL 420463 420472 421186	DECATUR TEL CO -MS DELTA TEL CO ALLTEL MISSISSIPPI FRANKLIN TEL CO - MS FULTON TEL CO GEORGETOWN TEL CO LAKESIDE TEL. CO. CENTURYTEL - N. MISS FRONTIER-MISSISSIPPI NOXAPATER TEL CO MOUND BAYOU TEL & CO SLEDGE TEL CO SMITHVILLE TEL CO SOUTHEAST MS TEL CO SO CENTRAL BELL-MS MYRTLE TEL CO MISSOURI BPS TEL CO CASS COUNTY TEL CO GTE NORTH INC MO	\$59,977 \$412,739 \$560,413 \$572,538 \$234,858 \$130,405 \$58,195 \$1,128,815 \$199,159 \$203,533 \$13,069 \$100,098 \$35,856 \$407,544 \$0 \$32,141 \$10,545,430 \$71,076 \$458,394 \$0	\$59,040 \$429,288 \$408,288 \$579,036 \$228,024 \$189,636 \$64,128 \$1,262,892 \$198,312 \$161,292 \$13,728 \$104,952 \$34,716 \$482,448 \$0 \$31,380 \$10,608,516 \$80,388 \$302,016 \$0	\$59,640 \$433,680 \$412,464 \$584,952 \$230,352 \$191,580 \$64,788 \$1,275,804 \$200,340 \$162,936 \$13,872 \$106,020 \$35,076 \$487,380 \$0 \$31,704	\$14,910 \$108,420 \$103,116 \$146,238 \$57,588 \$47,895 \$16,197 \$318,951 \$50,085 \$40,734 \$3,468 \$26,505 \$8,769 \$121,845 \$0 \$7,926	\$14,910 \$108,420 \$103,116 \$146,238 \$57,588 \$47,895 \$16,197 \$318,951 \$50,085 \$40,734 \$3,468 \$26,505 \$8,769 \$121,845 \$0 \$7,926	\$14,910 \$108,420 \$103,116 \$146,238 \$57,588 \$47,895 \$16,197 \$318,951 \$50,085 \$40,734 \$3,468 \$26,505 \$8,769 \$121,845 \$0 \$7,926	\$14,910 \$108,420 \$103,116 \$146,238 \$57,588 \$47,895 \$16,197 \$318,951 \$50,085 \$40,734 \$3,468 \$26,505 \$8,769 \$121,845 \$0 \$7,926 \$2,665,050 \$20,304 \$76,275
280451 280452 280453 280454 280455 280456 280457 280468 280461 280462 280466 280467 283301 285184 287449 TOTAL 420463 420472 421186 421206	DECATUR TEL CO -MS DELTA TEL CO ALLTEL MISSISSIPPI FRANKLIN TEL CO - MS FULTON TEL CO GEORGETOWN TEL CO LAKESIDE TEL. CO. CENTURYTEL - N. MISS FRONTIER-MISSISSIPPI NOXAPATER TEL CO MOUND BAYOU TEL & CO SLEDGE TEL CO SMITHVILLE TEL CO SOUTHEAST MS TEL CO SO CENTRAL BELL-MS MYRTLE TEL CO MISSOURI BPS TEL CO CASS COUNTY TEL CO GTE NORTH INC MO IAMO TEL CO - MS	\$59,977 \$412,739 \$560,413 \$552,538 \$234,858 \$130,405 \$58,195 \$1,128,815 \$199,159 \$203,533 \$13,069 \$100,098 \$35,856 \$407,544 \$0 \$32,141 \$10,545,430 \$71,076 \$458,394	\$59,040 \$429,288 \$408,288 \$579,036 \$228,024 \$189,636 \$64,128 \$1,262,892 \$198,312 \$161,292 \$13,728 \$104,952 \$34,716 \$482,448 \$0 \$31,380 \$10,608,516 \$80,388 \$302,016	\$59,640 \$433,680 \$412,464 \$584,952 \$230,352 \$191,580 \$64,788 \$1,275,804 \$200,340 \$162,936 \$13,872 \$106,020 \$35,076 \$487,380 \$0 \$31,704	\$14,910 \$108,420 \$103,116 \$146,238 \$57,588 \$47,895 \$16,197 \$318,951 \$50,085 \$40,734 \$3,468 \$26,505 \$8,769 \$121,845 \$0 \$7,926	\$14,910 \$108,420 \$103,116 \$146,238 \$57,588 \$47,895 \$16,197 \$318,951 \$50,085 \$40,734 \$3,468 \$26,505 \$8,769 \$121,845 \$0 \$7,926	\$14,910 \$108,420 \$103,116 \$146,238 \$57,588 \$47,895 \$16,197 \$318,951 \$50,085 \$40,734 \$3,468 \$26,505 \$8,769 \$121,845 \$0 \$7,926	\$14,910 \$108,420 \$103,116 \$146,238 \$57,588 \$47,895 \$16,197 \$318,951 \$50,085 \$40,734 \$3,468 \$26,505 \$8,769 \$121,845 \$0 \$7,926
280451 280452 280453 280454 280455 280456 280457 280460 280461 280462 280466 280467 283301 285184 287449 TOTAL 420463 420472 421186 421206	DECATUR TEL CO -MS DELTA TEL CO ALLTEL MISSISSIPPI FRANKLIN TEL CO - MS FULTON TEL CO GEORGETOWN TEL CO LAKESIDE TEL. CO. CENTURYTEL - N. MISS FRONTIER-MISSISSIPPI NOXAPATER TEL CO MOUND BAYOU TEL & CO SLEDGE TEL CO SOUTHEAST MS TEL CO SO CENTRAL BELL-MS MYRTLE TEL CO MISSOURI BPS TEL CO CASS COUNTY TEL CO GTE NORTH INC MO IAMO TEL CO - MO MISSOURI (CONT.)	\$59,977 \$412,739 \$560,413 \$572,538 \$234,858 \$130,405 \$58,195 \$1,128,815 \$199,159 \$203,533 \$13,069 \$100,098 \$35,856 \$407,544 \$0 \$32,141 \$10,545,430 \$71,076 \$458,394 \$65,471	\$59,040 \$429,288 \$408,288 \$579,036 \$228,024 \$189,636 \$64,128 \$1,262,892 \$198,312 \$161,292 \$13,728 \$104,952 \$34,716 \$482,448 \$0 \$31,380 \$10,608,516 \$80,388 \$302,016 \$63,864	\$59,640 \$433,680 \$412,464 \$584,952 \$230,352 \$191,580 \$64,788 \$1,275,804 \$200,340 \$162,936 \$13,872 \$106,020 \$35,076 \$487,380 \$0 \$31,704 \$10,660,200 \$81,216 \$305,100 \$0 \$64,512	\$14,910 \$108,420 \$103,116 \$146,238 \$57,588 \$47,895 \$16,197 \$318,951 \$50,085 \$40,734 \$3,468 \$26,505 \$8,769 \$121,845 \$0 \$7,926 \$2,665,050 \$20,304 \$76,275 \$0 \$16,128	\$14,910 \$108,420 \$103,116 \$146,238 \$57,588 \$47,895 \$16,197 \$318,951 \$50,085 \$40,734 \$3,468 \$26,505 \$8,769 \$121,845 \$0 \$7,926 \$2,665,050 \$20,304 \$76,275 \$0 \$10,000	\$14,910 \$108,420 \$103,116 \$146,238 \$57,588 \$47,895 \$16,197 \$318,951 \$50,085 \$40,734 \$3,468 \$26,505 \$8,769 \$121,845 \$0 \$7,926 \$2,665,050 \$20,304 \$76,275 \$0 \$16,128	\$14,910 \$108,420 \$103,116 \$146,238 \$57,588 \$47,895 \$16,197 \$318,951 \$50,085 \$40,734 \$3,468 \$26,505 \$8,769 \$121,845 \$0 \$7,926 \$2,665,050 \$20,304 \$76,275 \$0 \$16,128
280451 280452 280453 280454 280455 280456 280457 280460 280461 280462 280466 280466 280467 283301 285184 287449 TOTAL 420463 420472 421186 421759	DECATUR TEL CO -MS DELTA TEL CO ALLTEL MISSISSIPPI FRANKLIN TEL CO - MS FULTON TEL CO GEORGETOWN TEL CO LAKESIDE TEL. CO. CENTURYTEL - N. MISS FRONTIER-MISSISSIPPI NOXAPATER TEL CO MOUND BAYOU TEL & CO SLEDGE TEL CO SOUTHEAST MS TEL CO SOUTHEAST MS TEL CO SO CENTRAL BELL-MS MYRTLE TEL CO MISSOURI BPS TEL CO CASS COUNTY TEL CO GTE NORTH INC MO IMSOURI (CONT.) CRAW-KAN TEL COOP-MO	\$59,977 \$412,739 \$560,413 \$572,538 \$234,858 \$130,405 \$58,195 \$1,128,815 \$199,159 \$203,533 \$13,069 \$100,098 \$35,856 \$407,544 \$0 \$32,141 \$10,545,430 \$71,076 \$458,394 \$0 \$65,471	\$59,040 \$429,288 \$408,288 \$579,036 \$228,024 \$189,636 \$64,128 \$1,262,892 \$198,312 \$161,292 \$13,728 \$104,952 \$34,716 \$482,448 \$0 \$31,380 \$10,608,516 \$80,388 \$302,016 \$0 \$63,864	\$59,640 \$433,680 \$412,464 \$584,952 \$230,352 \$191,580 \$64,788 \$1,275,804 \$200,340 \$162,936 \$13,872 \$106,020 \$35,076 \$487,380 \$31,704 \$10,660,200 \$81,216 \$305,100 \$64,512 \$78,480	\$14,910 \$108,420 \$103,116 \$146,238 \$57,588 \$47,895 \$16,197 \$318,951 \$50,085 \$40,734 \$3,468 \$26,505 \$8,769 \$121,845 \$0 \$7,926 \$2,665,050 \$20,304 \$76,275 \$0 \$16,128	\$14,910 \$108,420 \$103,116 \$146,238 \$57,588 \$47,895 \$16,197 \$318,951 \$50,085 \$40,734 \$3,468 \$26,505 \$8,769 \$121,845 \$0 \$7,926 \$2,665,050 \$20,304 \$76,275 \$0 \$11,182 \$19,620	\$14,910 \$108,420 \$103,116 \$146,238 \$57,588 \$47,895 \$16,197 \$318,951 \$50,085 \$40,734 \$3,468 \$26,505 \$8,769 \$121,845 \$0 \$7,926 \$2,665,050 \$20,304 \$76,275 \$0 \$16,128	\$14,910 \$108,420 \$103,116 \$146,238 \$57,588 \$47,895 \$16,197 \$318,951 \$50,085 \$40,734 \$3,468 \$26,505 \$8,769 \$121,845 \$0 \$7,926 \$2,665,050 \$20,304 \$76,275 \$0 \$16,128
280451 280452 280453 280454 280455 280456 280457 280461 280462 280466 280466 280466 280467 283301 285184 287449 TOTAL 420463 420472 421186 421206	DECATUR TEL CO -MS DELTA TEL CO ALLTEL MISSISSIPPI FRANKLIN TEL CO - MS FULTON TEL CO GEORGETOWN TEL CO LAKESIDE TEL. CO. CENTURYTEL - N. MISS FRONTIER-MISSISSIPPI NOXAPATER TEL CO MOUND BAYOU TEL & CO SLEDGE TEL CO SMITHVILLE TEL CO SOUTHEAST MS TEL CO SO CENTRAL BELL-MS MYRTLE TEL CO MISSOURI BPS TEL CO CASS COUNTY TEL CO GTE NORTH INC MO IAMO TEL CO - MO MISSOURI (CONT.) CRAW-KAN TEL COOP-MO KS ST DBA GTE E. MO	\$59,977 \$412,739 \$560,413 \$552,538 \$234,858 \$130,405 \$58,195 \$102,533 \$13,069 \$100,098 \$35,856 \$407,544 \$0 \$32,141 \$10,545,430 \$71,076 \$458,394 \$0 \$65,471	\$59,040 \$429,288 \$408,288 \$579,036 \$228,024 \$189,636 \$64,128 \$1,262,892 \$13,728 \$104,952 \$34,716 \$482,448 \$0 \$31,380 \$10,608,516 \$80,388 \$302,016 \$0 \$63,864	\$59,640 \$433,680 \$412,464 \$584,952 \$230,352 \$191,580 \$64,788 \$1,275,804 \$200,340 \$162,936 \$13,872 \$106,020 \$35,076 \$487,380 \$0 \$31,704 \$10,660,200 \$64,512 \$78,480 \$0	\$14,910 \$108,420 \$103,116 \$146,238 \$57,588 \$47,895 \$16,197 \$318,951 \$50,085 \$40,734 \$3,468 \$26,505 \$8,769 \$121,845 \$0 \$7,926 \$2,665,050 \$20,304 \$76,275 \$0 \$16,128	\$14,910 \$108,420 \$103,116 \$146,238 \$57,588 \$47,895 \$16,197 \$318,951 \$50,085 \$40,734 \$3,468 \$26,505 \$8,769 \$121,845 \$0 \$7,926 \$22,665,050 \$20,304 \$76,275 \$0 \$16,128	\$14,910 \$108,420 \$103,116 \$146,238 \$57,588 \$47,895 \$16,197 \$318,951 \$50,085 \$40,734 \$3,468 \$26,505 \$8,769 \$121,845 \$0 \$7,926 \$22,304 \$76,275 \$0 \$16,128	\$14,910 \$108,420 \$103,116 \$146,238 \$57,588 \$47,895 \$16,197 \$318,951 \$50,085 \$40,734 \$3,468 \$26,505 \$8,769 \$121,845 \$0 \$7,926 \$2,665,050 \$20,304 \$76,275 \$0 \$16,128
280451 280452 280453 280454 280456 280457 280458 280461 280461 280462 280466 280467 283301 285184 287449 TOTAL 420463 420472 421186 421206	DECATUR TEL CO -MS DELTA TEL CO ALLTEL MISSISSIPPI FRANKLIN TEL CO - MS FULTON TEL CO GEORGETOWN TEL CO LAKESIDE TEL. CO. CENTURYTEL - N. MISS FRONTIER-MISSISSIPPI NOXAPATER TEL CO MOUND BAYOU TEL & CO SLEDGE TEL CO SOUTHEAST MS TEL CO SOUTHEAST MS TEL CO SO CENTRAL BELL-MS MYRTLE TEL CO MISSOURI BPS TEL CO CASS COUNTY TEL CO GTE NORTH INC MO IMSOURI (CONT.) CRAW-KAN TEL COOP-MO	\$59,977 \$412,739 \$560,413 \$572,538 \$234,858 \$130,405 \$58,195 \$1,128,815 \$199,159 \$203,533 \$13,069 \$100,098 \$35,856 \$407,544 \$0 \$32,141 \$10,545,430 \$71,076 \$458,394 \$0 \$65,471	\$59,040 \$429,288 \$408,288 \$579,036 \$228,024 \$189,636 \$64,128 \$1,262,892 \$13,728 \$104,952 \$34,716 \$482,448 \$0 \$31,380 \$10,608,516 \$80,388 \$302,016 \$0 \$63,864	\$59,640 \$433,680 \$412,464 \$584,952 \$230,352 \$191,580 \$64,788 \$1,275,804 \$106,020 \$35,076 \$487,380 \$31,704 \$10,660,200 \$81,216 \$305,100 \$0 \$64,512	\$14,910 \$108,420 \$103,116 \$146,238 \$57,588 \$47,895 \$16,197 \$318,951 \$50,085 \$40,734 \$3,468 \$26,505 \$8,769 \$121,845 \$0 \$7,926 \$2,665,050 \$20,304 \$76,275 \$0 \$16,128	\$14,910 \$108,420 \$103,116 \$146,238 \$57,588 \$47,895 \$16,197 \$318,951 \$50,085 \$40,734 \$3,468 \$26,505 \$8,769 \$121,845 \$0 \$7,926 \$2,665,050 \$20,304 \$76,275 \$0 \$16,128	\$14,910 \$108,420 \$103,116 \$146,238 \$57,588 \$47,895 \$16,197 \$318,951 \$50,085 \$40,734 \$3,468 \$26,505 \$8,769 \$121,845 \$0 \$7,926 \$2,665,050 \$20,304 \$76,275 \$0 \$16,128	\$14,910 \$108,420 \$103,116 \$146,238 \$57,588 \$47,895 \$16,197 \$318,951 \$50,085 \$40,734 \$3,468 \$26,505 \$8,769 \$121,845 \$0 \$7,926 \$2,665,050 \$20,304 \$76,275 \$0 \$16,128
280451 280452 280454 280455 280456 280457 280458 280460 280461 280462 280466 280467 283301 285184 287449 TOTAL 420463 420472 421186 421206	DECATUR TEL CO -MS DELTA TEL CO ALLTEL MISSISSIPPI FRANKLIN TEL CO - MS FULTON TEL CO GEORGETOWN TEL CO LAKESIDE TEL. CO. CENTURYTEL - N. MISS FRONTIER-MISSISSIPPI NOXAPATER TEL CO MOUND BAYOU TEL & CO SLEDGE TEL CO SMITHVILLE TEL CO SOUTHEAST MS TEL CO SO CENTRAL BELL-MS MYRTLE TEL CO MISSOURI BPS TEL CO CASS COUNTY TEL CO GTE NORTH INC MO IAMO TEL CO - MO MISSOURI (CONT.) CRAW-KAN TEL COOP-MO KS ST DBA GTE E. MO MOKAN DIAL INC-MO	\$59,977 \$412,739 \$560,413 \$552,538 \$234,858 \$130,405 \$58,195 \$102,533 \$13,069 \$100,098 \$35,856 \$407,544 \$0 \$32,141 \$10,545,430 \$71,076 \$458,394 \$0 \$65,471	\$59,040 \$429,288 \$408,288 \$579,036 \$228,024 \$189,636 \$64,128 \$1,262,892 \$13,728 \$104,952 \$34,716 \$482,448 \$0 \$31,380 \$10,608,516 \$80,388 \$302,016 \$0 \$63,864	\$59,640 \$433,680 \$412,464 \$584,952 \$230,352 \$191,580 \$64,788 \$1,275,804 \$200,340 \$162,936 \$13,872 \$106,020 \$35,076 \$487,380 \$0 \$31,704 \$10,660,200 \$64,512 \$78,480 \$0	\$14,910 \$108,420 \$103,116 \$146,238 \$57,588 \$47,895 \$16,197 \$318,951 \$50,085 \$40,734 \$3,468 \$26,505 \$8,769 \$121,845 \$0 \$7,926 \$2,665,050 \$20,304 \$76,275 \$0 \$16,128	\$14,910 \$108,420 \$103,116 \$146,238 \$57,588 \$47,895 \$16,197 \$318,951 \$50,085 \$40,734 \$3,468 \$26,505 \$8,769 \$121,845 \$0 \$7,926 \$22,665,050 \$20,304 \$76,275 \$0 \$16,128	\$14,910 \$108,420 \$103,116 \$146,238 \$57,588 \$47,895 \$16,197 \$318,951 \$50,085 \$40,734 \$3,468 \$26,505 \$8,769 \$121,845 \$0 \$7,926 \$22,304 \$76,275 \$0 \$16,128	\$14,910 \$108,420 \$103,116 \$146,238 \$57,588 \$47,895 \$16,197 \$318,951 \$50,085 \$40,734 \$3,468 \$26,505 \$8,769 \$121,845 \$0 \$7,926 \$2,665,050 \$20,304 \$76,275 \$0 \$16,128
280451 280452 280453 280455 280456 280457 280458 280460 280461 280462 280466 280467 283301 285184 287449 TOTAL 420463 420472 421186 421206 421759 421789 421789 421807 421846 421860	DECATUR TEL CO -MS DELTA TEL CO ALLTEL MISSISSIPPI FRANKLIN TEL CO - MS FULTON TEL CO GEORGETOWN TEL CO LAKESIDE TEL. CO. CENTURYTEL - N. MISS FRONTIER-MISSISSIPPI NOXAPATER TEL CO MOUND BAYOU TEL & CO SLEDGE TEL CO. SOUTHEAST MS TEL CO SOUTHEAST MS TEL CO SO CENTRAL BELL-MS MYRTLE TEL CO MISSOURI BPS TEL CO CASS COUNTY TEL CO GTE NORTH INC MO IAMO TEL CO - MO MISSOURI (CONT.) CRAW-KAN TEL COOP-MO KS ST DBA GTE E. MO MOKAN DIAL INC-MO CONT MO DBA GTE MO	\$59,977 \$412,739 \$560,413 \$572,538 \$234,858 \$130,405 \$58,195 \$1,128,815 \$199,159 \$203,533 \$13,069 \$100,098 \$35,856 \$407,544 \$0 \$32,141  \$10,545,430 \$71,076 \$458,394 \$0 \$65,471  \$81,059 \$0 \$55,787	\$59,040 \$429,288 \$408,288 \$579,036 \$228,024 \$189,636 \$64,128 \$1,262,892 \$198,312 \$161,292 \$13,728 \$104,952 \$34,716 \$482,448 \$0 \$31,380 \$10,608,516 \$80,388 \$302,016 \$63,864	\$59,640 \$433,680 \$412,464 \$584,952 \$230,352 \$191,580 \$64,788 \$1,275,804 \$200,340 \$162,936 \$13,872 \$106,020 \$35,076 \$487,380 \$0 \$31,704  \$10,660,200 \$81,216 \$305,100 \$64,512  \$78,480 \$0 \$104,652 \$0	\$14,910 \$108,420 \$103,116 \$146,238 \$57,588 \$47,895 \$16,197 \$318,957 \$50,085 \$40,734 \$3,468 \$26,505 \$8,769 \$121,845 \$0 \$7,926 \$2,665,050 \$20,304 \$76,275 \$0 \$16,128	\$14,910 \$108,420 \$103,116 \$146,238 \$57,588 \$47,895 \$16,197 \$318,951 \$50,085 \$40,734 \$3,468 \$26,505 \$8,769 \$121,845 \$0 \$7,926 \$2,665,050 \$20,304 \$76,275 \$0 \$16,128	\$14,910 \$108,420 \$103,116 \$146,238 \$57,588 \$47,895 \$16,197 \$318,951 \$50,085 \$40,734 \$3,468 \$26,505 \$8,769 \$121,845 \$0 \$7,926 \$2,665,050 \$20,304 \$76,275 \$0 \$16,128	\$14,910 \$108,420 \$103,116 \$146,238 \$57,588 \$47,895 \$16,197 \$318,951 \$50,085 \$40,734 \$3,468 \$26,505 \$8,769 \$121,845 \$0 \$7,926 \$2,665,050 \$20,304 \$76,275 \$19,620 \$19,620 \$26,163 \$0
280451 280452 280453 280455 280456 280457 280456 280460 280461 280462 280466 280466 280467 283301 285184 287449 TOTAL 420463 420472 421186 421206 421759 421789 421807 421860 421860 421864	DECATUR TEL CO -MS DELTA TEL CO ALLTEL MISSISSIPPI FRANKLIN TEL CO - MS FULTON TEL CO GEORGETOWN TEL CO LAKESIDE TEL. CO. CENTURYTEL - N. MISS FRONTIER-MISSISSIPPI NOXAPATER TEL CO MOUND BAYOU TEL & CO SLEDGE TEL CO SOUTHEAST MS TEL CO SO CENTRAL BELL-MS MYRTLE TEL CO MISSOURI BPS TEL CO CASS COUNTY TEL CO GTE NORTH INC MO IAMO TEL CO - MO MISSOURI (CONT.) CRAW-KAN TEL COOP-MO KS ST DBA GTE E. MO MOKAN DIAL INC-MO CONT MO DBA GTE MO ALMA TEL CO	\$59,977 \$412,739 \$560,413 \$572,538 \$234,858 \$130,405 \$58,195 \$1,128,815 \$199,159 \$203,533 \$13,069 \$100,098 \$35,856 \$407,544 \$0 \$32,141 \$10,545,430 \$71,076 \$458,394 \$65,471 \$81,059 \$0 \$55,787 \$0 \$16,740	\$59,040 \$429,288 \$408,288 \$579,036 \$228,024 \$189,636 \$64,128 \$1,262,892 \$198,312 \$161,292 \$13,728 \$104,952 \$34,716 \$482,448 \$0 \$31,380 \$10,608,516 \$80,388 \$302,016 \$63,864 \$77,688 \$0 \$103,596 \$0 \$105,512	\$59,640 \$433,680 \$412,464 \$584,952 \$230,352 \$191,580 \$64,788 \$1,275,804 \$200,340 \$162,936 \$13,872 \$106,020 \$35,076 \$487,380 \$0 \$31,704 \$10,660,200 \$81,216 \$305,100 \$64,512 \$78,480 \$104,652 \$0 \$104,652 \$0 \$16,680	\$14,910 \$108,420 \$103,116 \$146,238 \$57,588 \$47,895 \$16,197 \$318,951 \$50,085 \$40,734 \$3,468 \$26,505 \$8,769 \$121,845 \$0 \$7,926 \$2,665,050 \$20,304 \$76,275 \$0 \$19,620 \$19,620 \$26,163 \$0 \$4,170	\$14,910 \$108,420 \$103,116 \$146,238 \$57,588 \$47,895 \$16,197 \$318,951 \$50,085 \$40,734 \$3,468 \$26,505 \$8,769 \$121,845 \$0 \$7,926 \$2,665,050 \$20,304 \$76,275 \$0 \$19,620 \$0 \$26,163 \$0 \$4,170	\$14,910 \$108,420 \$103,116 \$146,238 \$57,588 \$47,895 \$16,197 \$318,951 \$50,085 \$40,734 \$3,468 \$26,505 \$8,769 \$121,845 \$0 \$7,926 \$2,665,050 \$20,304 \$76,275 \$0 \$19,620 \$19,620 \$0 \$26,163 \$0 \$4,170	\$14,910 \$108,420 \$103,116 \$146,238 \$57,588 \$47,895 \$16,197 \$318,951 \$50,085 \$40,734 \$3,468 \$26,505 \$8,769 \$121,845 \$0 \$7,926 \$2,665,050 \$20,304 \$76,275 \$0 \$16,128
280451 280452 280453 280454 280455 280456 280457 280458 280461 280462 280466 280467 283301 285184 287449 TOTAL 420463 420472 421186 421206 421759 421789 421897 421846 421860 421864 421866	DECATUR TEL CO -MS DELTA TEL CO ALLTEL MISSISSIPPI FRANKLIN TEL CO - MS FULTON TEL CO GEORGETOWN TEL CO LAKESIDE TEL. CO. CENTURYTEL - N. MISS FRONTIER-MISSISSIPPI NOXAPATER TEL CO MOUND BAYOU TEL & CO SLEDGE TEL CO SOUTHEAST MS TEL CO SOUTHEAST MS TEL CO SO CENTRAL BELL-MS MYRTLE TEL CO MISSOURI BPS TEL CO CASS COUNTY TEL CO GTE NORTH INC MO IAMO TEL CO - MO MISSOURI (CONT.) CRAW-KAN TEL COOP-MO KS ST DBA GTE E. MO MOKAN DIAL INC-MO CONT MO DBA GTE MO ALMA TEL CO CHARITON VALLEY TEL	\$59,977 \$412,739 \$560,413 \$552,538 \$234,858 \$130,405 \$58,195 \$1,128,815 \$199,159 \$203,533 \$13,069 \$100,098 \$35,856 \$407,544 \$0 \$32,141 \$10,545,430 \$71,076 \$458,394 \$0 \$65,471 \$81,059 \$0 \$55,787 \$0 \$16,740 \$1,038,589	\$59,040 \$429,288 \$408,288 \$579,036 \$228,024 \$189,636 \$64,128 \$1,262,892 \$198,312 \$161,292 \$13,728 \$104,952 \$34,716 \$482,448 \$0 \$31,380 \$10,608,516 \$80,388 \$302,016 \$0 \$63,864 \$0 \$103,596 \$0 \$103,596 \$0 \$103,596 \$0 \$103,596 \$0 \$103,596 \$0 \$103,596 \$0 \$103,596 \$0 \$103,596 \$0 \$103,596 \$0 \$103,596 \$0 \$103,596 \$0 \$103,596	\$59,640 \$433,680 \$412,464 \$584,952 \$230,352 \$191,580 \$64,788 \$1,275,804 \$200,340 \$162,936 \$13,872 \$106,020 \$35,076 \$487,380 \$0 \$31,704 \$10,660,200 \$81,216 \$305,100 \$0 \$104,652 \$0 \$104,652 \$0 \$16,680 \$1,034,868	\$14,910 \$108,420 \$103,116 \$146,238 \$57,588 \$47,895 \$16,197 \$318,951 \$50,085 \$40,734 \$3,468 \$26,505 \$8,769 \$121,845 \$0 \$7,926 \$2,665,050 \$20,304 \$76,275 \$0 \$16,128 \$19,620 \$0 \$26,163 \$0 \$4,170 \$258,717	\$14,910 \$108,420 \$103,116 \$146,238 \$57,588 \$47,895 \$16,197 \$318,951 \$50,085 \$40,734 \$3,468 \$26,505 \$8,769 \$121,845 \$0 \$7,926 \$2,665,050 \$20,304 \$76,275 \$0 \$16,128 \$19,620 \$0 \$26,163 \$0 \$4,170 \$258,717	\$14,910 \$108,420 \$103,116 \$146,238 \$57,588 \$47,895 \$16,197 \$318,951 \$50,085 \$40,734 \$3,468 \$26,505 \$8,769 \$121,845 \$0 \$7,926 \$2,665,050 \$20,304 \$76,275 \$0 \$16,128 \$19,620 \$0 \$4,170 \$258,717	\$14,910 \$108,420 \$103,116 \$146,238 \$57,588 \$47,895 \$16,197 \$318,951 \$50,085 \$40,734 \$3,468 \$26,505 \$8,769 \$121,845 \$0 \$7,926 \$2,665,050 \$20,304 \$76,275 \$0 \$16,128 \$19,620 \$0 \$26,163 \$4,170 \$258,717
280451 280452 280453 280455 280456 280457 280458 280460 280461 280462 280466 280467 283301 285184 287449 TOTAL 420463 420472 421186 421206 421759 421789 421789 421860 421864 421866 421866	DECATUR TEL CO -MS DELTA TEL CO ALLTEL MISSISSIPPI FRANKLIN TEL CO - MS FULTON TEL CO GEORGETOWN TEL CO LAKESIDE TEL. CO. CENTURYTEL - N. MISS FRONTIER-MISSISSIPPI NOXAPATER TEL CO MOUND BAYOU TEL & CO SLEDGE TEL CO SMITHVILLE TEL CO SOUTHEAST MS TEL CO SO CENTRAL BELL-MS MYRTLE TEL CO MISSOURI BPS TEL CO CASS COUNTY TEL CO GTE NORTH INC MO IAMO TEL CO - MO MISSOURI (CONT.) CRAW-KAN TEL COOP-MO KS ST DBA GTE E. MO MOKAN DIAL INC-MO CONT MO DBA GTE MO ALMA TEL CO CHARITON VALLEY TEL CITIZENS TEL CO - MO	\$59,977 \$412,739 \$560,413 \$572,538 \$234,858 \$130,405 \$58,195 \$199,159 \$203,533 \$13,069 \$100,098 \$35,856 \$407,544 \$0 \$32,141 \$10,545,430 \$71,076 \$458,394 \$0 \$65,471 \$81,059 \$0 \$55,787 \$0 \$16,740 \$1,038,589 \$254,813	\$59,040 \$429,288 \$408,288 \$579,036 \$228,024 \$189,636 \$64,128 \$1,262,892 \$13,728 \$104,952 \$34,716 \$482,448 \$0 \$31,380 \$10,608,516 \$80,388 \$302,016 \$0 \$63,864 \$77,688 \$0 \$103,596 \$0 \$16,512 \$1,024,392 \$250,020	\$59,640 \$433,680 \$412,464 \$584,952 \$230,352 \$191,580 \$64,788 \$1,275,804 \$10,2936 \$13,872 \$106,020 \$35,076 \$487,380 \$0 \$31,704 \$10,660,200 \$81,216 \$305,100 \$0 \$64,512 \$78,480 \$0 \$104,652 \$0 \$104,652 \$0 \$1,034,868 \$252,576	\$14,910 \$108,420 \$103,116 \$146,238 \$57,588 \$47,895 \$16,197 \$318,951 \$50,085 \$40,734 \$3,468 \$26,505 \$8,769 \$121,845 \$0 \$7,926 \$22,665,050 \$20,304 \$76,275 \$0 \$16,128 \$19,620 \$0 \$26,163 \$0 \$4,170 \$258,717 \$63,144	\$14,910 \$108,420 \$103,116 \$146,238 \$57,588 \$47,895 \$16,197 \$318,951 \$50,085 \$40,734 \$3,468 \$26,505 \$7,926 \$121,845 \$0 \$7,926 \$22,665,050 \$20,304 \$76,275 \$0 \$16,128	\$14,910 \$108,420 \$103,116 \$146,238 \$57,588 \$47,895 \$16,197 \$318,951 \$50,085 \$40,734 \$3,468 \$26,505 \$7,926 \$121,845 \$0 \$7,926 \$20,304 \$76,275 \$0 \$16,128 \$19,620 \$0 \$26,163 \$0 \$4,170 \$258,717 \$63,144	\$14,910 \$108,420 \$103,116 \$146,238 \$57,588 \$47,895 \$16,197 \$318,951 \$50,085 \$40,734 \$3,468 \$26,505 \$8,769 \$121,845 \$0 \$7,926 \$2,665,050 \$20,304 \$76,275 \$0 \$16,128 \$19,620 \$0 \$26,163 \$4,170 \$258,717 \$63,144
280451 280452 280453 280455 280456 280457 280458 280460 280461 280462 280466 280466 280467 283301 285184 287449 TOTAL 420463 420472 421186 421206 421759 421789 421789 421807 421846 421860 421864 421865 421866 421874 421876	DECATUR TEL CO -MS DELTA TEL CO ALLTEL MISSISSIPPI FRANKLIN TEL CO - MS FULTON TEL CO GEORGETOWN TEL CO LAKESIDE TEL. CO. CENTURYTEL - N. MISS FRONTIER-MISSISSIPPI NOXAPATER TEL CO MOUND BAYOU TEL & CO SLEDGE TEL CO SMITHVILLE TEL CO SOUTHEAST MS TEL CO SO CENTRAL BELL-MS MYRTLE TEL CO MISSOURI BPS TEL CO CASS COUNTY TEL CO GTE NORTH INC MO IAMO TEL CO - MO MISSOURI (CONT.) CRAW-KAN TEL COOP-MO KS ST DBA GTE E. MO MOKAN DIAL INC-MO CONT MO DBA GTE MO ALMA TEL CO CHARITON VALLEY TEL CITIZENS TEL CO - MO OZARK TEL CO O	\$59,977 \$412,739 \$560,413 \$552,538 \$234,858 \$130,405 \$58,195 \$1,128,815 \$199,159 \$203,533 \$13,069 \$100,098 \$35,856 \$407,544 \$0 \$32,141 \$10,545,430 \$71,076 \$458,394 \$50 \$65,471 \$81,059 \$0 \$55,787 \$0 \$16,740 \$1,038,589 \$254,813 \$97,758 \$81,109 \$14,892	\$59,040 \$429,288 \$408,288 \$579,036 \$228,024 \$189,636 \$64,128 \$1,262,892 \$198,312 \$161,292 \$13,728 \$104,952 \$34,716 \$482,448 \$0 \$31,380 \$10,608,516 \$80,388 \$302,016 \$50 \$63,864 \$77,688 \$0 \$103,596 \$0 \$103,596 \$1	\$59,640 \$433,680 \$412,464 \$584,952 \$230,352 \$191,580 \$64,788 \$1,275,804 \$200,340 \$162,936 \$13,872 \$106,020 \$31,704 \$10,660,200 \$81,216 \$305,100 \$0 \$104,652 \$0 \$1,034,868 \$252,576 \$82,800 \$79,920 \$14,628	\$14,910 \$108,420 \$103,116 \$146,238 \$57,588 \$47,895 \$16,197 \$318,951 \$50,085 \$40,734 \$3,468 \$26,505 \$8,769 \$121,845 \$0 \$7,926 \$22,304 \$76,275 \$0 \$16,128 \$19,620 \$0 \$26,163 \$0 \$4,170 \$258,717 \$63,144 \$20,700 \$19,980 \$3,657	\$14,910 \$108,420 \$103,116 \$146,238 \$57,588 \$47,895 \$16,197 \$318,951 \$50,085 \$40,734 \$3,468 \$26,505 \$8,769 \$121,845 \$0 \$7,926 \$2,665,050 \$20,304 \$76,275 \$0 \$16,128 \$19,620 \$0 \$4,170 \$258,717 \$63,144 \$20,700	\$14,910 \$108,420 \$103,116 \$146,238 \$57,588 \$47,895 \$16,197 \$318,951 \$50,085 \$40,734 \$3,468 \$26,505 \$8,769 \$121,845 \$0 \$7,926 \$22,665,050 \$20,304 \$76,275 \$0 \$16,128 \$19,620 \$0 \$4,170 \$258,717 \$63,144 \$20,700 \$19,980 \$3,657	\$14,910 \$108,420 \$103,116 \$146,238 \$57,588 \$47,895 \$16,197 \$318,951 \$50,085 \$40,734 \$3,468 \$26,505 \$8,769 \$121,845 \$0 \$7,926 \$2,665,050 \$20,304 \$76,275 \$0 \$16,128 \$19,620 \$0 \$26,163 \$1,100 \$1
280451 280452 280453 280455 280456 280457 280456 280460 280461 280462 280466 280466 280467 283301 285184 287449 TOTAL 420463 420472 421186 421206 421759 421789 421807 421846 421864 421864 421865 421874 421876 421876 421876 421876	DECATUR TEL CO -MS DELTA TEL CO ALLTEL MISSISSIPPI FRANKLIN TEL CO - MS FULTON TEL CO GEORGETOWN TEL CO LAKESIDE TEL. CO. CENTURYTEL - N. MISS FRONTIER-MISSISSIPPI NOXAPATER TEL CO MOUND BAYOU TEL & CO SLEDGE TEL CO SOUTHEAST MS TEL CO SOUTHEAST MS TEL CO SO CENTRAL BELL-MS MYRTLE TEL CO MISSOURI BPS TEL CO CASS COUNTY TEL CO GTE NORTH INC MO IAMO TEL CO - MO MISSOURI (CONT.) CRAW-KAN TEL COOP-MO KS ST DBA GTE E. MO MOKAN DIAL INC-MO CONT MO DBA GTE MO ALMA TEL CO CHARITON VALLEY TEL CITIZENS TEL CO - MO OZARK TEL CO FARBER TEL CO FIDELITY TEL CO	\$59,977 \$412,739 \$560,413 \$552,538 \$234,858 \$130,405 \$58,195 \$1,128,815 \$199,159 \$203,533 \$13,069 \$100,098 \$35,856 \$407,544 \$0 \$32,141 \$10,545,430 \$71,076 \$458,394 \$0 \$65,471 \$81,059 \$0 \$16,740 \$1,038,589 \$254,813 \$97,758 \$81,109 \$14,892 \$667,709	\$59,040 \$429,288 \$408,288 \$579,036 \$228,024 \$189,636 \$64,128 \$1,262,892 \$198,312 \$161,292 \$13,728 \$104,952 \$34,716 \$482,448 \$0 \$31,380 \$10,608,516 \$80,388 \$302,016 \$0 \$63,864 \$77,688 \$0 \$103,596 \$0 \$103,596 \$0 \$103,596 \$0 \$103,596 \$0 \$103,596 \$0 \$103,596 \$0 \$14,484 \$1,024,392 \$1,024,39	\$59,640 \$433,680 \$412,464 \$584,952 \$230,352 \$191,580 \$64,788 \$1,275,804 \$200,340 \$162,936 \$13,872 \$106,020 \$35,076 \$487,380 \$0 \$31,704  \$10,660,200 \$81,216 \$305,100 \$0 \$64,512  \$78,480 \$0 \$104,652 \$0 \$104,652 \$78,480 \$1,034,868 \$252,576 \$82,800 \$79,920 \$14,628 \$719,556	\$14,910 \$108,420 \$103,116 \$146,238 \$57,588 \$47,895 \$16,197 \$318,951 \$50,085 \$40,734 \$3,468 \$26,505 \$8,769 \$121,845 \$0 \$7,926 \$2,665,050 \$20,304 \$76,275 \$0 \$16,128 \$19,620 \$0 \$26,163 \$0 \$4,170 \$258,717 \$63,144 \$20,700 \$19,980 \$3,657 \$179,889	\$14,910 \$108,420 \$103,116 \$146,238 \$57,588 \$47,895 \$16,197 \$318,951 \$50,085 \$40,734 \$3,468 \$26,505 \$8,769 \$121,845 \$0 \$7,926 \$2,665,050 \$20,304 \$76,275 \$0 \$16,128 \$19,620 \$0 \$4,170 \$258,717 \$63,144 \$20,700 \$19,980 \$3,667 \$179,889	\$14,910 \$108,420 \$103,116 \$146,238 \$57,588 \$47,895 \$16,197 \$318,951 \$50,085 \$40,734 \$3,468 \$26,505 \$8,769 \$121,845 \$0 \$7,926 \$2,665,050 \$20,304 \$76,275 \$0 \$16,128 \$19,620 \$0 \$26,163 \$0 \$4,170 \$258,717 \$63,144 \$20,700 \$19,980 \$3,657 \$179,889	\$14,910 \$108,420 \$103,116 \$146,238 \$57,588 \$47,895 \$16,197 \$318,951 \$50,085 \$40,734 \$3,468 \$26,505 \$8,769 \$121,845 \$0 \$7,926 \$22,665,050 \$20,304 \$76,275 \$0 \$16,128 \$19,620 \$0 \$26,163 \$1,170 \$258,717 \$63,144 \$20,700 \$19,980 \$3,657 \$179,889
280451 280452 280453 280454 280455 280456 280457 280458 280461 280462 280466 280467 283301 285184 287449 TOTAL 420463 420472 421186 421206 421759 421789 421897 421846 421860 421864 421865 421874 421876 421876 421876 421876 421876 421876 421876 421876 421876 421876 421876 421876 421876 421876 421876 421876 421876	DECATUR TEL CO -MS DELTA TEL CO ALLTEL MISSISSIPPI FRANKLIN TEL CO - MS FULTON TEL CO GEORGETOWN TEL CO LAKESIDE TEL. CO. CENTURYTEL - N. MISS FRONTIER-MISSISSIPPI NOXAPATER TEL CO MOUND BAYOU TEL & CO SLEDGE TEL CO SMITHVILLE TEL CO SOUTHEAST MS TEL CO SO CENTRAL BELL-MS MYRTLE TEL CO MISSOURI BPS TEL CO CASS COUNTY TEL CO GTE NORTH INC MO IAMO TEL CO - MO MISSOURI (CONT.) CRAW-KAN TEL COOP-MO KS ST DBA GTE E. MO MOKAN DIAL INC-MO CONT MO DBA GTE MO ALMA TEL CO CHARITON VALLEY TEL CITIZENS TEL CO - MO OZARK TEL CO FARBER TEL CO FOREIT TEL CO ALLTEL MISSOURI	\$59,977 \$412,739 \$560,413 \$572,538 \$234,858 \$130,405 \$58,195 \$1,128,815 \$199,159 \$203,533 \$13,069 \$100,098 \$35,856 \$407,544 \$0 \$32,141  \$10,545,430 \$71,076 \$458,394 \$0 \$65,471  \$81,059 \$0 \$55,787 \$0 \$16,740 \$1,038,589 \$254,813 \$97,758 \$81,109 \$14,892 \$667,709 \$3,397,992	\$59,040 \$429,288 \$408,288 \$579,036 \$228,024 \$189,636 \$64,128 \$1,262,892 \$198,312 \$161,292 \$13,728 \$104,952 \$34,716 \$482,448 \$0 \$31,380 \$10,608,516 \$80,388 \$302,016 \$63,864 \$77,688 \$0 \$103,596 \$0 \$16,512 \$1,024,392 \$250,020 \$81,960 \$79,116 \$14,484 \$768,492 \$2,972,496	\$59,640 \$433,680 \$412,464 \$584,952 \$230,352 \$191,580 \$64,788 \$1,275,804 \$162,936 \$13,872 \$106,020 \$35,076 \$487,380 \$31,704  \$10,660,200 \$811,216 \$305,100 \$64,512  \$78,480 \$0 \$104,652 \$0 \$16,680 \$1,034,868 \$252,576 \$82,800 \$79,920 \$14,628 \$719,556 \$3,002,892	\$14,910 \$108,420 \$103,116 \$146,238 \$57,588 \$47,895 \$16,197 \$318,951 \$50,085 \$40,734 \$3,468 \$26,505 \$8,769 \$121,845 \$0 \$7,926 \$22,665,050 \$20,304 \$76,275 \$0 \$16,128 \$19,620 \$0 \$26,163 \$0 \$4,170 \$258,717 \$63,144 \$20,700 \$19,980 \$3,657 \$179,889 \$750,723	\$14,910 \$108,420 \$103,116 \$146,238 \$57,588 \$47,895 \$16,197 \$318,951 \$50,085 \$40,734 \$3,468 \$26,505 \$8,769 \$121,845 \$0 \$7,926 \$22,665,050 \$20,304 \$76,275 \$0 \$16,128 \$19,620 \$0 \$24,170 \$258,717 \$63,144 \$20,700 \$19,980 \$3,657 \$179,889 \$750,723	\$14,910 \$108,420 \$103,116 \$146,238 \$57,588 \$47,895 \$16,197 \$318,951 \$50,085 \$40,734 \$3,468 \$26,505 \$8,769 \$121,845 \$0 \$7,926 \$22,665,050 \$20,304 \$76,275 \$0 \$16,128 \$19,620 \$0 \$24,170 \$258,717 \$63,144 \$20,700 \$19,980 \$3,657 \$179,889 \$750,723	\$14,910 \$108,420 \$103,116 \$146,238 \$57,588 \$47,895 \$16,197 \$318,951 \$50,085 \$40,734 \$3,468 \$26,505 \$8,769 \$121,845 \$0 \$7,926 \$22,304 \$76,275 \$0 \$16,128 \$19,620 \$4,170 \$258,717 \$63,144 \$20,700 \$19,980 \$3,657 \$179,889 \$750,723
280451 280452 280453 280455 280456 280456 280457 280460 280461 280462 280466 280467 283301 285184 287449 TOTAL 420463 420472 421186 421206 421759 421789 421807 421860 421864 421866 421874 421866 421874 421885 421886	DECATUR TEL CO -MS DELTA TEL CO ALLTEL MISSISSIPPI FRANKLIN TEL CO - MS FULTON TEL CO GEORGETOWN TEL CO LAKESIDE TEL. CO. CENTURYTEL - N. MISS FRONTIER-MISSISSIPPI NOXAPATER TEL CO MOUND BAYOU TEL & CO SLEDGE TEL CO. SOUTHEAST MS TEL CO SOUTHEAST MS TEL CO SOUTHEAST MS TEL CO SO CENTRAL BELL-MS MYRTLE TEL CO MISSOURI BPS TEL CO CASS COUNTY TEL CO GTE NORTH INC MO IAMO TEL CO - MO MISSOURI (CONT.) CRAW-KAN TEL COOP-MO KS ST DBA GTE E. MO MOKAN DIAL INC-MO CONT MO DBA GTE MO ALMA TEL CO CHARITON VALLEY TEL CITIZENS TEL CO FARBER TEL CO FARBER TEL CO FIDELITY TEL CO ALLTEL MISSOURI GOODMAN TEL CO ALLTEL MISSOURI GOODMAN TEL CO	\$59,977 \$412,739 \$560,413 \$572,538 \$234,858 \$130,405 \$58,195 \$1,128,815 \$199,159 \$203,533 \$13,069 \$100,098 \$35,856 \$407,544 \$0 \$32,141  \$10,545,430 \$71,076 \$458,394 \$0 \$65,471  \$81,059 \$0 \$55,787 \$0 \$16,740 \$1,038,589 \$254,813 \$97,758 \$81,109 \$14,892 \$667,709 \$3,397,992 \$58,871	\$59,040 \$429,288 \$408,288 \$579,036 \$228,024 \$189,636 \$64,128 \$1,262,892 \$198,312 \$161,292 \$13,728 \$104,952 \$34,716 \$482,448 \$0 \$31,380 \$10,608,516 \$80,388 \$302,016 \$63,864 \$77,688 \$0 \$103,596 \$0 \$16,512 \$1,024,392 \$250,020 \$81,960 \$79,116 \$14,484 \$768,492 \$2,972,496 \$33,012	\$59,640 \$433,680 \$412,464 \$584,952 \$230,352 \$191,580 \$64,788 \$1,275,804 \$200,340 \$162,936 \$13,872 \$106,020 \$35,076 \$487,380 \$0 \$31,704  \$10,660,200 \$81,216 \$305,100 \$64,512  \$78,480 \$0 \$16,680 \$1,034,868 \$252,576 \$82,800 \$79,920 \$14,628 \$719,556 \$30,002,892 \$33,348	\$14,910 \$108,420 \$103,116 \$146,238 \$57,588 \$47,895 \$16,197 \$318,951 \$50,085 \$40,734 \$3,468 \$26,505 \$8,769 \$121,845 \$0 \$7,926 \$2,665,050 \$20,304 \$76,275 \$0 \$16,128 \$19,620 \$2,665,050 \$1,128 \$19,620 \$1,170 \$1,170 \$2,170 \$1,170 \$	\$14,910 \$108,420 \$103,116 \$146,238 \$57,588 \$47,895 \$16,197 \$318,951 \$50,085 \$40,734 \$3,468 \$26,505 \$8,769 \$121,845 \$0 \$7,926 \$2,665,050 \$20,304 \$76,275 \$0 \$16,128 \$19,620 \$2,665,050 \$20,304 \$76,275 \$0 \$16,128	\$14,910 \$108,420 \$103,116 \$146,238 \$57,588 \$47,895 \$16,197 \$318,951 \$50,085 \$40,734 \$3,468 \$26,505 \$8,769 \$121,845 \$0 \$7,926 \$2,665,050 \$20,304 \$76,275 \$0 \$16,128 \$19,620 \$2,665,050 \$20,304 \$76,275 \$0 \$16,128 \$19,620 \$1,170 \$2,170 \$1,170 \$2,170 \$1	\$14,910 \$108,420 \$103,116 \$146,238 \$57,588 \$47,895 \$16,197 \$318,951 \$50,085 \$40,734 \$3,468 \$26,505 \$8,769 \$121,845 \$0 \$7,926 \$2,665,050 \$20,304 \$76,275 \$19,620 \$26,163 \$0 \$4,170 \$258,717 \$63,144 \$20,700 \$19,980 \$3,657 \$179,889 \$750,723 \$8,337
280451 280452 280453 280455 280456 280456 280457 280458 280460 280461 280462 280466 280466 280467 283301 285184 287449 TOTAL 420463 420472 421186 421206 421759 421789 421807 421860 421864 421865 421864 421865 421876 421886 421886 421886 421886 421886 421886 421886 421886 421886	DECATUR TEL CO -MS DELTA TEL CO ALLTEL MISSISSIPPI FRANKLIN TEL CO - MS FULTON TEL CO GEORGETOWN TEL CO LAKESIDE TEL. CO. CENTURYTEL - N. MISS FRONTIER-MISSISSIPPI NOXAPATER TEL CO MOUND BAYOU TEL & CO SLEDGE TEL CO SOUTHEAST MS TEL CO SOUTHEAST MS TEL CO SO CENTRAL BELL-MS MYRTLE TEL CO MISSOURI BPS TEL CO CASS COUNTY TEL CO GTE NORTH INC MO IAMO TEL CO - MO MISSOURI (CONT.) CRAW-KAN TEL COOP-MO KS ST DBA GTE E. MO MOKAN DIAL INC-MO CONT MO DBA GTE MO ALMA TEL CO CHARITON VALLEY TEL CITIZENS TEL CO - MO OZARK TEL CO FARBER TEL CO FARBER TEL CO GRANBY TEL CO	\$59,977 \$412,739 \$560,413 \$572,538 \$234,858 \$130,405 \$58,195 \$1,128,815 \$199,159 \$203,533 \$13,069 \$100,098 \$35,856 \$407,544 \$0 \$32,141  \$10,545,430 \$71,076 \$458,394 \$0 \$65,471  \$81,059 \$0 \$55,787 \$0 \$16,740 \$1,038,589 \$254,813 \$97,758 \$81,109 \$14,892 \$667,709 \$3,397,992 \$58,871 \$73,699	\$59,040 \$429,288 \$408,288 \$579,036 \$228,024 \$189,636 \$64,128 \$1,262,892 \$198,312 \$161,292 \$13,728 \$104,952 \$34,716 \$482,448 \$0 \$31,380 \$10,608,516 \$80,388 \$302,016 \$63,864 \$77,688 \$0 \$103,596	\$59,640 \$433,680 \$412,464 \$584,952 \$230,352 \$191,580 \$64,788 \$1,275,804 \$200,340 \$162,936 \$13,872 \$106,020 \$35,076 \$487,380 \$0 \$31,704  \$10,660,200 \$81,216 \$305,100 \$64,512  \$78,480 \$104,652 \$0 \$16,680 \$1,034,868 \$252,576 \$82,800 \$719,920 \$14,628 \$719,556 \$3,002,892 \$33,348 \$79,428	\$14,910 \$108,420 \$103,116 \$146,238 \$57,588 \$47,895 \$16,197 \$318,951 \$50,085 \$40,734 \$3,468 \$26,505 \$8,769 \$121,845 \$0 \$7,926 \$22,3034 \$76,275 \$0 \$19,620 \$19,620 \$4,170 \$258,717 \$63,144 \$20,700 \$19,980 \$3,657 \$179,889 \$750,723 \$8,337 \$19,857	\$14,910 \$108,420 \$103,116 \$146,238 \$57,588 \$47,895 \$16,197 \$318,951 \$50,085 \$40,734 \$3,468 \$26,505 \$8,769 \$121,845 \$0 \$7,926 \$22,665,050 \$20,304 \$76,275 \$0 \$19,620 \$1	\$14,910 \$108,420 \$103,116 \$146,238 \$57,588 \$47,895 \$16,197 \$318,951 \$50,085 \$40,734 \$3,468 \$26,505 \$8,769 \$121,845 \$0 \$7,926 \$22,665,050 \$20,304 \$76,275 \$0 \$19,620 \$1	\$14,910 \$108,420 \$103,116 \$146,238 \$57,588 \$47,895 \$16,197 \$318,951 \$50,085 \$40,734 \$3,468 \$26,505 \$8,769 \$121,845 \$0 \$7,926 \$22,665,050 \$20,304 \$76,275 \$0 \$16,128 \$19,620 \$0 \$26,163 \$0 \$4,170 \$258,717 \$63,144 \$20,700 \$19,980 \$3,657 \$179,889 \$750,723 \$8,337 \$19,857
280451 280452 280453 280454 280455 280456 280457 280458 280460 280461 280462 280466 280466 280467 283301 285184 287449 TOTAL 420463 420472 421186 421206 421759 421789 421789 421860 421864 421865 421865 421865 421874 421876 421876 421886 421887 421888	DECATUR TEL CO -MS DELTA TEL CO ALLTEL MISSISSIPPI FRANKLIN TEL CO - MS FULTON TEL CO GEORGETOWN TEL CO LAKESIDE TEL. CO. CENTURYTEL - N. MISS FRONTIER-MISSISSIPPI NOXAPATER TEL CO MOUND BAYOU TEL & CO SLEDGE TEL CO SOUTHEAST MS TEL CO SOUTHEAST MS TEL CO SO CENTRAL BELL-MS MYRTLE TEL CO MISSOURI BPS TEL CO CASS COUNTY TEL CO GTE NORTH INC MO MISSOURI (CONT.) CRAW-KAN TEL COOP-MO KS ST DBA GTE E. MO MOKAN DIAL INC-MO CONT MO DBA GTE MO ALMA TEL CO CHARITON VALLEY TEL CITIZENS TEL CO FARBER TEL CO FARBER TEL CO GRANBY TEL CO GRANBY TEL CO GRAND RIVER MUT-MO GRAND RIVER MUT-MO	\$59,977 \$412,739 \$560,413 \$5560,413 \$572,538 \$234,858 \$130,405 \$58,195 \$1,128,815 \$199,159 \$203,533 \$13,069 \$100,098 \$35,856 \$407,544 \$0 \$32,141  \$10,545,430 \$71,076 \$458,394 \$0 \$65,471 \$81,059 \$0 \$55,787 \$0 \$16,740 \$1,038,589 \$254,813 \$97,758 \$81,109 \$14,892 \$667,709 \$3,397,992 \$58,871 \$73,699 \$878,256	\$59,040 \$429,288 \$408,288 \$579,036 \$228,024 \$189,636 \$64,128 \$1,262,892 \$198,312 \$161,292 \$13,728 \$104,952 \$34,716 \$482,448 \$0 \$31,380 \$10,608,516 \$80,388 \$302,016 \$0 \$11,608,516 \$1,716,88 \$1,716,88 \$1,716,88 \$1,716,88 \$1,716,88 \$1,024,392 \$2,50,020 \$1,024,392 \$2,972,496 \$33,012 \$78,624 \$778,624 \$778,624	\$59,640 \$433,680 \$412,464 \$584,952 \$230,352 \$191,580 \$64,788 \$1,275,804 \$200,340 \$162,936 \$13,872 \$106,020 \$31,704  \$10,660,200 \$81,216 \$305,100 \$64,512 \$78,480 \$104,652 \$0 \$10,4652 \$0 \$10,4652 \$0 \$10,4652	\$14,910 \$108,420 \$103,116 \$146,238 \$57,588 \$47,895 \$16,197 \$318,951 \$50,085 \$40,734 \$3,468 \$26,505 \$8,769 \$121,845 \$0 \$7,926 \$22,304 \$76,275 \$0 \$16,128 \$19,620 \$26,163 \$0 \$4,170 \$258,717 \$63,144 \$20,700 \$19,980 \$19,980 \$19,980 \$179,889 \$750,723 \$8,337 \$19,857 \$182,661	\$14,910 \$108,420 \$103,116 \$146,238 \$57,588 \$47,895 \$16,197 \$318,951 \$50,085 \$40,734 \$3,468 \$26,505 \$8,769 \$121,845 \$0 \$7,926 \$22,665,050 \$20,304 \$76,275 \$0 \$16,128 \$19,620 \$26,163 \$0 \$4,170 \$258,717 \$63,144 \$20,700 \$19,980 \$19,980 \$19,980 \$19,980 \$19,980 \$19,980 \$19,980 \$19,980 \$19,980 \$19,980 \$19,980 \$19,980 \$19,980 \$19,980 \$19,980 \$19,980 \$10,980	\$14,910 \$108,420 \$103,116 \$146,238 \$57,588 \$47,895 \$16,197 \$318,951 \$50,085 \$40,734 \$3,468 \$26,505 \$8,769 \$121,845 \$0 \$7,926 \$22,304 \$76,275 \$0 \$16,128 \$19,620 \$26,163 \$0 \$4,170 \$258,717 \$63,144 \$20,700 \$19,980 \$19,980 \$19,980 \$179,889 \$750,723 \$8,337 \$19,857 \$182,661	\$14,910 \$108,420 \$103,116 \$146,238 \$57,588 \$47,895 \$16,197 \$318,951 \$50,085 \$40,734 \$3,468 \$26,505 \$8,769 \$121,845 \$0 \$7,926 \$22,304 \$76,275 \$0 \$16,128 \$19,620 \$4,170 \$258,717 \$63,144 \$20,700 \$19,980 \$3,657 \$179,889 \$750,723 \$8,337 \$19,857 \$182,661
280451 280452 280453 280454 280455 280456 280457 280461 280461 280462 280466 280466 280467 283301 285184 287449 TOTAL 420463 420472 421186 421206 421860 421864 421865 421864 421874 421876 421886 421886 421874 421886 421886 421886 421886 421886 421886 421886 421886 421874 421888 421888 421888 421888 421888 421888 421888 421888 421888 421888 421888 421888 421888 421888 421888 421888 421888 421888	DECATUR TEL CO -MS DELTA TEL CO ALLTEL MISSISSIPPI FRANKLIN TEL CO - MS FULTON TEL CO GEORGETOWN TEL CO LAKESIDE TEL. CO. CENTURYTEL - N. MISS FRONTIER-MISSISSIPPI NOXAPATER TEL CO MOUND BAYOU TEL & CO SLEDGE TEL CO SOUTHEAST MS TEL CO SOUTHEAST MS TEL CO SO CENTRAL BELL-MS MYRTLE TEL CO MISSOURI BPS TEL CO CASS COUNTY TEL CO GTE NORTH INC MO IAMO TEL CO - MO MISSOURI (CONT.) CRAW-KAN TEL COOP-MO KS ST DBA GTE E. MO MOKAN DIAL INC-MO CONT MO DBA GTE MO ALMA TEL CO CHARITON VALLEY TEL CITIZENS TEL CO - MO OZARK TEL CO FARBER TEL CO FARBER TEL CO GRANBY TEL CO	\$59,977 \$412,739 \$560,413 \$572,538 \$234,858 \$130,405 \$58,195 \$1,128,815 \$199,159 \$203,533 \$13,069 \$100,098 \$35,856 \$407,544 \$0 \$32,141  \$10,545,430 \$71,076 \$458,394 \$0 \$65,471  \$81,059 \$0 \$55,787 \$0 \$16,740 \$1,038,589 \$254,813 \$97,758 \$81,109 \$14,892 \$667,709 \$3,397,992 \$58,871 \$73,699	\$59,040 \$429,288 \$408,288 \$579,036 \$228,024 \$189,636 \$64,128 \$1,262,892 \$198,312 \$161,292 \$13,728 \$104,952 \$34,716 \$482,448 \$0 \$31,380 \$10,608,516 \$80,388 \$302,016 \$63,864 \$77,688 \$0 \$103,596	\$59,640 \$433,680 \$412,464 \$584,952 \$230,352 \$191,580 \$64,788 \$1,275,804 \$200,340 \$162,936 \$13,872 \$106,020 \$35,076 \$487,380 \$0 \$31,704  \$10,660,200 \$81,216 \$305,100 \$64,512  \$78,480 \$104,652 \$0 \$16,680 \$1,034,868 \$252,576 \$82,800 \$719,920 \$14,628 \$719,556 \$3,002,892 \$33,348 \$79,428	\$14,910 \$108,420 \$103,116 \$146,238 \$57,588 \$47,895 \$16,197 \$318,951 \$50,085 \$40,734 \$3,468 \$26,505 \$8,769 \$121,845 \$0 \$7,926 \$22,3034 \$76,275 \$0 \$19,620 \$19,620 \$4,170 \$258,717 \$63,144 \$20,700 \$19,980 \$3,657 \$179,889 \$750,723 \$8,337 \$19,857	\$14,910 \$108,420 \$103,116 \$146,238 \$57,588 \$47,895 \$16,197 \$318,951 \$50,085 \$40,734 \$3,468 \$26,505 \$8,769 \$121,845 \$0 \$7,926 \$22,665,050 \$20,304 \$76,275 \$0 \$19,620 \$1	\$14,910 \$108,420 \$103,116 \$146,238 \$57,588 \$47,895 \$16,197 \$318,951 \$50,085 \$40,734 \$3,468 \$26,505 \$8,769 \$121,845 \$0 \$7,926 \$22,665,050 \$20,304 \$76,275 \$0 \$19,620 \$1	\$14,910 \$108,420 \$103,116 \$146,238 \$57,588 \$47,895 \$16,197 \$318,951 \$50,085 \$40,734 \$3,468 \$26,505 \$7,926 \$2,665,050 \$20,304 \$76,275 \$0 \$16,128 \$19,620 \$0 \$26,163 \$0 \$4,170 \$258,717 \$63,144 \$20,700 \$19,980 \$3,657 \$179,889 \$750,723 \$8,337 \$19,857

Table 3.13 Long Term Support Payment Projections by Study Area

Study Area   1998   1999   2000   2	2000 3rd Quarter  \$15,402 \$94,506 \$69,042 \$15,012 \$132,189 \$176,757 \$7,734 \$0 \$3,756 \$19,692 \$31,218 \$94,104 \$10,428 \$25,128 \$8,964 \$22,832 \$7,320 \$18,234 \$12,829 \$43,746 \$0 \$0	2000 4th Quarter \$15,402 \$94,506 \$69,044 \$15,012 \$132,185 \$176,757 \$7,732 \$3,756 \$19,692 \$31,218 \$94,104 \$10,426 \$25,126 \$8,964 \$2,832 \$7,320 \$18,234 \$122,822 \$43,746
421900         KLM TEL CO         \$62,813         \$60,984         \$61,608         \$15,402         \$15,402           421901         KINGDOM TELEPHONE CO         \$408,965         \$374,196         \$378,024         \$94,506         \$94,506           421902         LE-RU TELEPHONE CO         \$255,834         \$273,372         \$276,168         \$69,042         \$69,042           421912         MCDONALD COUNTY TEL         \$58,957         \$59,436         \$60,048         \$15,012         \$15,012           421917         MARK TWAIIN RURAL TEL         \$592,343         \$523,404         \$528,756         \$132,189         \$132,189           421917         MID-MISSOURI TEL CO         \$208,649         \$699,876         \$707,028         \$176,757         \$176,757           421920         MILLER TEL CO - MO         \$32,107         \$30,624         \$30,936         \$7,734         \$7,734           421922         CONTEL MO DBA GTE MO         \$0         \$0         \$0         \$0         \$0           421927         NEW FLORENCE TEL CO         \$15,335         \$14,868         \$15,024         \$3,756         \$3,756           421928         NEW LONDON TEL CO         \$84,474         \$77,976         \$78,768         \$19,692           421928	\$15,402 \$94,506 \$69,042 \$15,012 \$132,189 \$176,757 \$7,734 \$0 \$3,756 \$19,692 \$31,218 \$94,104 \$10,428 \$25,128 \$8,964 \$2,832 \$7,320 \$18,234 \$122,829 \$43,746 \$0	\$15,402 \$94,506 \$69,042 \$15,012 \$132,189 \$176,757 \$7,734 \$3,756 \$19,692 \$31,216 \$94,104 \$10,404 \$10,404 \$10,404 \$10,404 \$11,40
421901	\$94,506 \$69,042 \$15,012 \$132,189 \$176,757 \$7,734 \$0 \$3,756 \$19,692 \$31,218 \$94,104 \$10,428 \$25,128 \$8,964 \$2,832 \$7,320 \$18,234 \$12,829 \$43,746 \$0	\$94,506 \$69,042 \$15,012 \$132,188 \$176,757 \$7,734 \$3,756 \$19,692 \$31,218 \$94,104 \$10,422 \$25,126 \$2,832 \$7,320 \$18,234 \$122,825 \$43,746
421901	\$94,506 \$69,042 \$15,012 \$132,189 \$176,757 \$7,734 \$0 \$3,756 \$19,692 \$31,218 \$94,104 \$10,428 \$25,128 \$8,964 \$2,832 \$7,320 \$18,234 \$12,829 \$43,746 \$0	\$94,506 \$69,042 \$15,012 \$132,188 \$176,757 \$7,734 \$3,756 \$19,692 \$31,218 \$94,104 \$10,422 \$25,126 \$2,832 \$7,320 \$18,234 \$122,825 \$43,746
421908         LE-RU TELEPHONE CO         \$255,834         \$273,372         \$276,168         \$69,042         \$69,042           421912         MCDONALD COUNTY TEL         \$58,957         \$59,436         \$60,048         \$15,012         \$15,012           421914         MARK TWAIN RURAL TEL         \$592,343         \$523,404         \$528,756         \$132,189           421917         MID-MISSOURI TEL CO         \$208,649         \$699,876         \$707,028         \$176,757         \$176,757           421920         MILLER TEL CO - MO         \$32,107         \$30,624         \$30,936         \$7,734         \$7,734           421922         CONTEL MO DBA GTE MO         \$0         \$0         \$0         \$0         \$0           421927         NEW FLORENCE TEL CO         \$15,335         \$14,868         \$15,024         \$3,756         \$3,756           421928         NEW LONDON TEL CO         \$84,474         \$77,976         \$78,768         \$19,692         \$19,692           421929         HOLWAY TEL CO         \$84,474         \$77,976         \$78,768         \$19,692         \$10,128           421931         NE MISSOURI RURAL         \$193,747         \$372,600         \$376,416         \$94,104         \$94,104           421932 <t< td=""><td>\$69,042 \$15,012 \$132,189 \$176,757 \$7,734 \$0 \$3,756 \$19,692 \$31,218 \$94,104 \$10,428 \$25,128 \$8,964 \$22,832 \$7,320 \$18,234 \$122,829 \$43,746 \$0</td><td>\$69,042 \$15,012 \$132,185 \$176,757 \$7,734 \$3,756 \$19,692 \$31,218 \$94,104 \$10,425 \$25,125 \$8,964 \$2,832 \$7,320 \$18,234 \$122,825</td></t<>	\$69,042 \$15,012 \$132,189 \$176,757 \$7,734 \$0 \$3,756 \$19,692 \$31,218 \$94,104 \$10,428 \$25,128 \$8,964 \$22,832 \$7,320 \$18,234 \$122,829 \$43,746 \$0	\$69,042 \$15,012 \$132,185 \$176,757 \$7,734 \$3,756 \$19,692 \$31,218 \$94,104 \$10,425 \$25,125 \$8,964 \$2,832 \$7,320 \$18,234 \$122,825
421912         MCDONALD COUNTY TEL         \$58,957         \$59,436         \$60,048         \$15,012         \$15,012           421914         MARK TWAIN RURAL TEL         \$592,343         \$523,404         \$528,756         \$132,189         \$132,189           421917         MID-MISSOURI TEL CO         \$208,649         \$699,876         \$707,028         \$176,757         \$176,757           421920         MILLER TEL CO - MO         \$32,107         \$30,624         \$30,936         \$7,734         \$7,734           421922         CONTEL MO DBA GTE MO         \$0         \$0         \$0         \$0         \$0           421927         NEW FLORENCE TEL CO         \$15,335         \$14,868         \$15,024         \$3,756         \$3,756           421928         NEW LONDON TEL CO         \$84,474         \$77,976         \$78,768         \$19,692         \$19,692           421929         HOLWAY TEL CO         \$79,945         \$123,612         \$124,872         \$31,218         \$31,218           421931         NE MISSOURI RURAL         \$193,747         \$372,600         \$376,416         \$94,104         \$94,104           421931         ORCHARD FARM TEL CO         \$127,057         \$99,492         \$41,712         \$10,428         \$10,428	\$15,012 \$132,189 \$176,757 \$7,734 \$0 \$3,756 \$19,692 \$31,218 \$94,104 \$10,428 \$25,128 \$8,964 \$2,832 \$7,320 \$18,234 \$122,829 \$43,746 \$0	\$15,012 \$132,185 \$176,757 \$7,734 \$3,756 \$19,692 \$31,216 \$94,104 \$10,426 \$25,126 \$8,964 \$2,832 \$7,322 \$18,234 \$122,825 \$43,746
421914         MARK TWAIN RURAL TEL         \$592,343         \$523,404         \$528,756         \$132,189         \$132,189           421917         MID-MISSOURI TEL CO         \$208,649         \$699,876         \$707,028         \$176,757         \$176,757           421920         MILLER TEL CO - MO         \$32,107         \$30,624         \$30,936         \$7,734         \$7,734           421922         CONTEL MO DBA GTE MO         \$0         \$0         \$0         \$0         \$0           421927         NEW FLORENCE TEL CO         \$15,335         \$14,868         \$15,024         \$3,756         \$3,756           421928         NEW LONDON TEL CO         \$84,474         \$77,976         \$78,768         \$19,692         \$19,692           421929         HOLWAY TEL CO         \$79,945         \$123,612         \$124,872         \$31,218         \$31,218           421931         NE MISSOURI RURAL         \$193,747         \$372,600         \$376,416         \$94,104         \$94,104           421931         ORCHARD FARM TEL CO         \$127,057         \$99,492         \$100,512         \$25,128         \$25,128           421931         OREGON FARMERS MUT         \$36,479         \$35,496         \$35,856         \$8,964         \$8,964           <	\$132,189 \$176,757 \$7,734 \$0 \$3,756 \$19,692 \$31,218 \$94,104 \$10,428 \$25,128 \$8,964 \$2,832 \$7,320 \$18,234 \$122,829 \$43,746 \$0	\$132,189 \$176,757 \$7,734 \$3,756 \$19,692 \$31,218 \$94,104 \$10,428 \$25,128 \$8,964 \$2,832 \$7,320 \$18,234 \$122,828 \$43,746
421917         MID-MISSOURI TEL CO         \$208,649         \$699,876         \$707,028         \$176,757         \$176,757           421920         MILLER TEL CO - MO         \$32,107         \$30,624         \$30,936         \$7,734         \$7,734           421922         CONTEL MO DBA GTE MO         \$0         \$0         \$0         \$0         \$0           421927         NEW FLORENCE TEL CO         \$15,335         \$14,868         \$15,024         \$3,756         \$3,756           421928         NEW LONDON TEL CO         \$84,474         \$77,976         \$78,768         \$19,692         \$19,692           421929         HOLWAY TEL CO         \$79,945         \$123,612         \$124,872         \$31,218         \$31,218           421931         NE MISSOURI RURAL         \$193,747         \$372,600         \$376,416         \$94,104         \$94,104           421932         LATHROP TEL COMPANY         \$42,673         \$41,292         \$41,712         \$10,428         \$10,428           421935         OREGON FARMERS MUT         \$36,479         \$35,496         \$35,856         \$8,964         \$8,964           421945         PEACE VALLEY TEL CO         \$27,479         \$28,980         \$29,280         \$7,320         \$7,320           421945<	\$176,757 \$7,734 \$0 \$3,756 \$19,692 \$31,218 \$94,104 \$10,428 \$25,128 \$8,964 \$2,832 \$7,320 \$18,234 \$122,829 \$43,746 \$0	\$176,757 \$7,734 \$0 \$3,756 \$19,692 \$31,218 \$94,104 \$10,428 \$25,128 \$25,128 \$2,5,128 \$1,320 \$1,320 \$1,22,828 \$43,746
421920         MILLER TEL CO - MO         \$32,107         \$30,624         \$30,936         \$7,734         \$7,734           421922         CONTEL MO DBA GTE MO         \$0         \$0         \$0         \$0         \$0           421927         NEW FLORENCE TEL CO         \$15,335         \$14,868         \$15,024         \$3,756         \$3,756           421928         NEW LONDON TEL CO         \$84,474         \$77,976         \$78,768         \$19,692         \$19,692           421929         HOLWAY TEL CO         \$79,945         \$123,612         \$124,872         \$31,218         \$31,218           421931         NE MISSOURI RURAL         \$193,747         \$372,600         \$376,416         \$94,104         \$94,104           421932         LATHROP TEL COMPANY         \$42,673         \$41,292         \$41,712         \$10,428         \$10,428           421934         ORCHARD FARM TEL CO         \$127,057         \$99,492         \$100,512         \$25,128         \$25,128           421936         OREGON FARMERS MUT         \$36,479         \$35,496         \$35,856         \$8,964         \$8,964           421942         ROCK PORT TEL CO         \$27,479         \$28,980         \$29,280         \$7,320         \$7,320           421945	\$7,734 \$0 \$3,756 \$19,692 \$31,218 \$94,104 \$10,428 \$25,128 \$8,964 \$2,832 \$7,320 \$18,234 \$122,829 \$43,746 \$0	\$7,734 \$3,756 \$19,692 \$31,218 \$94,104 \$10,428 \$25,128 \$8,964 \$2,832 \$7,320 \$18,234 \$122,828 \$43,746
421922         CONTEL MO DBA GTE MO         \$0         \$0         \$0         \$0           421927         NEW FLORENCE TEL CO         \$15,335         \$14,868         \$15,024         \$3,756         \$3,756           421928         NEW LONDON TEL CO         \$84,474         \$77,976         \$78,768         \$19,692         \$19,692           421929         HOLWAY TEL CO         \$84,474         \$77,976         \$78,768         \$19,692         \$19,692           421931         NE MISSOURI RURAL         \$193,747         \$372,600         \$376,416         \$94,104         \$94,104           421932         LATHROP TEL COMPANY         \$42,673         \$41,292         \$41,712         \$10,428         \$10,428           421934         ORCHARD FARM TEL CO         \$127,057         \$99,492         \$100,512         \$25,128         \$25,128           421936         OREGON FARMERS MUT         \$36,479         \$35,496         \$35,856         \$8,964         \$8,964           421936         PEACE VALLEY TEL CO         \$12,215         \$11,208         \$11,328         \$2,832         \$2,832           421942         ROCK PORT TEL CO         \$27,479         \$28,980         \$29,280         \$7,320         \$7,320           421945         SENECA TEL	\$0 \$3,756 \$19,692 \$31,218 \$94,104 \$10,428 \$25,128 \$8,964 \$2,832 \$7,320 \$18,234 \$122,829 \$43,746 \$0	\$3,756 \$19,692 \$31,218 \$94,104 \$10,426 \$25,128 \$8,964 \$2,832 \$7,320 \$18,234 \$122,828 \$43,746
421927         NEW FLORENCE TEL CO         \$15,335         \$14,868         \$15,024         \$3,756         \$3,756           421928         NEW LONDON TEL CO         \$84,474         \$77,976         \$78,768         \$19,692         \$19,692           421929         HOLWAY TEL CO         \$79,945         \$123,612         \$124,872         \$31,218         \$31,218           421931         NE MISSOURI RURAL         \$193,747         \$372,600         \$376,416         \$94,104         \$94,104           421932         LATHROP TEL COMPANY         \$42,673         \$41,292         \$41,712         \$10,428         \$10,428           421934         ORCHARD FARM TEL CO         \$127,057         \$99,492         \$100,512         \$25,128         \$25,128           421935         OREGON FARMERS MUT         \$36,479         \$35,496         \$35,856         \$8,964         \$8,964           421936         PEACE VALLEY TEL CO         \$12,215         \$11,208         \$11,328         \$2,832         \$2,832           421942         ROCK PORT TEL CO         \$27,479         \$28,980         \$7,200         \$7,320           421945         STELVILLE TEL EXCH         \$558,361         \$466,348         \$491,316         \$122,829         \$122,829           421945 <td>\$3,756 \$19,692 \$31,218 \$94,104 \$10,428 \$25,128 \$8,964 \$2,832 \$7,320 \$18,234 \$112,829 \$43,746 \$0</td> <td>\$3,756 \$19,692 \$31,216 \$94,104 \$10,426 \$25,126 \$8,964 \$2,832 \$7,320 \$18,234 \$122,826 \$43,746</td>	\$3,756 \$19,692 \$31,218 \$94,104 \$10,428 \$25,128 \$8,964 \$2,832 \$7,320 \$18,234 \$112,829 \$43,746 \$0	\$3,756 \$19,692 \$31,216 \$94,104 \$10,426 \$25,126 \$8,964 \$2,832 \$7,320 \$18,234 \$122,826 \$43,746
421928         NEW LONDON TEL CO         \$84,474         \$77,976         \$79,768         \$19,692         \$19,692           421929         HOLWAY TEL CO         \$79,945         \$123,612         \$124,872         \$31,218         \$31,218           421931         NE MISSOURI RURAL         \$193,747         \$372,600         \$376,416         \$94,104         \$94,104           421932         LATHROP TEL COMPANY         \$42,673         \$41,292         \$41,712         \$10,428         \$10,428           421934         ORCHARD FARM TEL CO         \$127,057         \$99,492         \$100,512         \$25,128         \$25,128           421935         OREGON FARMERS MUT         \$36,479         \$35,496         \$35,856         \$8,964         \$8,964           421936         PEACE VALLEY TEL CO         \$12,215         \$11,208         \$11,328         \$2,832         \$2,832           421942         ROCK PORT TEL CO         \$27,479         \$28,980         \$72,936         \$18,234         \$18,234           421945         SENECA TEL CO         \$77,430         \$72,192         \$72,936         \$18,234         \$18,234           421945         STEELVILLE TEL EXCH         \$558,361         \$446,348         \$491,316         \$122,829         \$122,829 <t< td=""><td>\$19,692 \$31,218 \$94,104 \$10,428 \$25,128 \$8,964 \$2,832 \$7,320 \$18,234 \$112,829 \$43,746 \$0</td><td>\$19,692 \$31,218 \$94,104 \$10,428 \$25,128 \$8,964 \$2,832 \$7,320 \$18,234 \$122,828 \$43,746</td></t<>	\$19,692 \$31,218 \$94,104 \$10,428 \$25,128 \$8,964 \$2,832 \$7,320 \$18,234 \$112,829 \$43,746 \$0	\$19,692 \$31,218 \$94,104 \$10,428 \$25,128 \$8,964 \$2,832 \$7,320 \$18,234 \$122,828 \$43,746
421929         HOLWAY TEL CO         \$79,945         \$123,612         \$124,872         \$31,218         \$31,218           421931         NE MISSOURI RURAL         \$193,747         \$372,600         \$376,416         \$94,104         \$94,104           421932         LATHROP TEL COMPANY         \$42,673         \$41,292         \$41,712         \$10,428         \$10,428           421934         ORCHARD FARM TEL CO         \$127,057         \$99,492         \$100,512         \$25,128         \$25,128           421935         OREGON FARMERS MUT         \$36,479         \$35,496         \$35,856         \$8,964         \$8,964           421936         PEACE VALLEY TEL CO         \$12,215         \$11,208         \$11,328         \$2,832         \$2,832           421942         ROCK PORT TEL CO         \$27,479         \$28,980         \$29,280         \$7,320         \$7,320           421945         SENECA TEL CO         \$77,430         \$72,192         \$72,936         \$18,234         \$18,234           421945         STECIVILLE TEL EXCH         \$558,361         \$486,348         \$491,316         \$122,829         \$122,829           421957         STOUTLAND TEL CO         \$168,731         \$173,208         \$174,984         \$43,746         \$43,746 <t< td=""><td>\$31,218 \$94,104 \$10,428 \$25,128 \$8,964 \$2,832 \$7,320 \$18,234 \$122,829 \$43,746 \$0</td><td>\$31,218 \$94,104 \$10,428 \$25,128 \$8,964 \$2,832 \$7,320 \$18,234 \$122,828 \$43,746</td></t<>	\$31,218 \$94,104 \$10,428 \$25,128 \$8,964 \$2,832 \$7,320 \$18,234 \$122,829 \$43,746 \$0	\$31,218 \$94,104 \$10,428 \$25,128 \$8,964 \$2,832 \$7,320 \$18,234 \$122,828 \$43,746
421931         NE MISSOURI RURAL         \$193,747         \$372,600         \$376,416         \$94,104         \$94,104           421932         LATHROP TEL COMPANY         \$42,673         \$41,292         \$41,712         \$10,428         \$10,428           421934         ORCHARD FARM TEL CO         \$127,057         \$99,492         \$100,512         \$25,128         \$25,128           421935         OREGON FARMERS MUT         \$36,479         \$35,496         \$35,856         \$8,964         \$8,964           421936         PEACE VALLEY TEL CO         \$12,215         \$11,208         \$11,328         \$2,832         \$2,832           421942         ROCK PORT TEL CO         \$27,479         \$28,980         \$29,280         \$7,320         \$7,320           421945         SENECA TEL CO         \$77,430         \$72,192         \$72,936         \$18,234         \$18,234           421949         STEELVILLE TEL EXCH         \$558,361         \$486,348         \$491,316         \$122,829         \$122,829           421957         UTC OF MISSOURI         \$0         \$0         \$0         \$0         \$0           425213         SOUTHWESTERN BELL-MO         \$0         \$0         \$0         \$0         \$0         \$0           TOTAL	\$94,104 \$10,428 \$25,128 \$8,964 \$2,832 \$7,320 \$18,234 \$122,829 \$43,746 \$0	\$94,104 \$10,428 \$25,128 \$8,964 \$2,832 \$7,320 \$18,234 \$122,829 \$43,746
421932         LATHROP TEL COMPANY         \$42,673         \$41,292         \$41,712         \$10,428         \$10,428           421934         ORCHARD FARM TEL CO         \$127,057         \$99,492         \$100,512         \$25,128         \$25,128           421935         OREGON FARMERS MUT         \$36,479         \$35,496         \$35,856         \$8,964         \$8,964           421936         PEACE VALLEY TEL CO         \$12,215         \$11,008         \$11,328         \$2,832         \$2,832           421942         ROCK PORT TEL CO         \$27,479         \$28,980         \$29,280         \$7,320         \$7,320           421945         SENECA TEL CO         \$77,430         \$72,192         \$72,936         \$18,234         \$18,234           421949         STEELVILLE TEL EXCH         \$558,361         \$486,348         \$491,316         \$122,829         \$122,829           421951         STOUTLAND TEL CO         \$168,731         \$173,208         \$174,984         \$43,746         \$43,746           421957         UTC OF MISSOURI         \$0         \$0         \$0         \$0         \$0           425213         SOUTHWESTERN BELL-MO         \$0         \$0         \$0         \$0         \$2,502,324         \$2,502,324 <td< td=""><td>\$10,428 \$25,128 \$8,964 \$2,832 \$7,320 \$18,234 \$122,829 \$43,746 \$0</td><td>\$10,428 \$25,128 \$8,964 \$2,832 \$7,320 \$18,234 \$122,829 \$43,746</td></td<>	\$10,428 \$25,128 \$8,964 \$2,832 \$7,320 \$18,234 \$122,829 \$43,746 \$0	\$10,428 \$25,128 \$8,964 \$2,832 \$7,320 \$18,234 \$122,829 \$43,746
421934         ORCHARD FARM TEL CO         \$127,057         \$99,492         \$100,512         \$25,128         \$25,128           421935         OREGON FARMERS MUT         \$36,479         \$35,496         \$35,856         \$8,964         \$8,964           421936         PEACE VALLEY TEL CO         \$12,215         \$11,208         \$11,328         \$2,832         \$2,832           421942         ROCK PORT TEL CO         \$27,479         \$28,980         \$29,280         \$7,320         \$7,320           421945         SENECA TEL CO         \$77,430         \$72,192         \$72,936         \$18,234         \$18,234           421949         STEELVILLE TEL EXCH         \$558,361         \$486,348         \$491,316         \$122,829         \$122,829           421951         STOUTLAND TEL CO         \$168,731         \$173,208         \$174,984         \$43,746         \$43,746           421957         UTC OF MISSOURI         \$0         \$0         \$0         \$0           425213         SOUTHWESTERN BELL-MO         \$0         \$0         \$0         \$0           TOTAL         MONTANA         \$9,989,579         \$9,907,968         \$10,009,296         \$2,502,324         \$2,502,324           482235         BLACKFOOT TEL COOP         \$837,103 <td>\$25,128 \$8,964 \$2,832 \$7,320 \$18,234 \$122,829 \$43,746 \$0</td> <td>\$25,128 \$8,964 \$2,832 \$7,320 \$18,234 \$122,828 \$43,746</td>	\$25,128 \$8,964 \$2,832 \$7,320 \$18,234 \$122,829 \$43,746 \$0	\$25,128 \$8,964 \$2,832 \$7,320 \$18,234 \$122,828 \$43,746
421935         OREGON FARMERS MUT         \$36,479         \$35,496         \$35,856         \$8,964         \$8,964           421936         PEACE VALLEY TEL CO         \$12,215         \$11,208         \$11,328         \$2,832         \$2,832           421942         ROCK PORT TEL CO         \$27,479         \$28,980         \$29,280         \$7,320         \$7,320           421945         SENECA TEL CO         \$77,430         \$72,192         \$72,936         \$18,234         \$18,234           421949         STEELVILLE TEL EXCH         \$558,361         \$486,348         \$491,316         \$122,829         \$122,829           421951         STOUTLAND TEL CO         \$168,731         \$173,208         \$174,984         \$43,746         \$43,746           421957         UTC OF MISSOURI         \$0         \$0         \$0         \$0         \$0           425213         SOUTHWESTERN BELL-MO         \$0         \$0         \$0         \$0         \$0           TOTAL         MONTANA         \$9,989,579         \$9,907,968         \$10,009,296         \$2,502,324         \$2,502,324           482235         BLACKFOOT TEL COOP         \$837,103         \$689,268         \$696,312         \$174,078         \$174,078	\$8,964 \$2,832 \$7,320 \$18,234 \$122,829 \$43,746 \$0	\$8,964 \$2,832 \$7,320 \$18,234 \$122,829 \$43,746
421936         PEACE VALLEY TEL CO         \$12,215         \$11,208         \$11,328         \$2,832         \$2,832           421942         ROCK PORT TEL CO         \$27,479         \$28,980         \$29,280         \$7,320         \$7,320           421945         SENECA TEL CO         \$77,430         \$72,192         \$72,936         \$18,234         \$18,234           421949         STEELVILLE TEL EXCH         \$558,361         \$486,348         \$491,316         \$122,829         \$122,829           421951         STOUTLAND TEL CO         \$168,731         \$173,208         \$174,984         \$43,746         \$43,746           421957         UTC OF MISSOURI         \$0         \$0         \$0         \$0         \$0           425213         SOUTHWESTERN BELL-MO         \$0         \$0         \$0         \$0         \$0           TOTAL         MONTANA         \$9,989,579         \$9,907,968         \$10,009,296         \$2,502,324         \$2,502,324           482235         BLACKFOOT TEL COOP         \$837,103         \$689,268         \$696,312         \$174,078         \$174,078	\$2,832 \$7,320 \$18,234 \$122,829 \$43,746 \$0	\$2,832 \$7,320 \$18,234 \$122,829 \$43,746
421942         ROCK PORT TEL CO         \$27,479         \$28,980         \$29,280         \$7,320         \$7,320           421945         SENECA TEL CO         \$77,430         \$72,192         \$72,936         \$18,234         \$18,234           421949         STEELVILLE TEL EXCH         \$558,361         \$486,348         \$491,316         \$122,829         \$122,829           421951         STOUTLAND TEL CO         \$168,731         \$173,208         \$174,984         \$43,746         \$43,746           421957         UTC OF MISSOURI         \$0         \$0         \$0         \$0         \$0           425213         SOUTHWESTERN BELL-MO         \$0         \$0         \$0         \$0         \$0           TOTAL         MONTANA         \$9,989,579         \$9,907,968         \$10,009,296         \$2,502,324         \$2,502,324           482235         BLACKFOOT TEL COOP         \$837,103         \$689,268         \$696,312         \$174,078         \$174,078	\$7,320 \$18,234 \$122,829 \$43,746 \$0	\$7,320 \$18,234 \$122,829 \$43,746
421945         SENECA TEL CO         \$77,430         \$72,192         \$72,936         \$18,234         \$18,234           421949         STEELVILLE TEL EXCH         \$558,361         \$486,348         \$491,316         \$122,829         \$122,829           421951         STOUTLAND TEL CO         \$168,731         \$173,208         \$174,984         \$43,746         \$43,746           421957         UTC OF MISSOURI         \$0         \$0         \$0         \$0         \$0           SOUTHWESTERN BELL-MO         \$0         \$0         \$0         \$0         \$0         \$0           TOTAL         MONTANA         \$9,989,579         \$9,907,968         \$10,009,296         \$2,502,324         \$2,502,324           482235         BLACKFOOT TEL COOP         \$837,103         \$689,268         \$696,312         \$174,078         \$174,078	\$18,234 \$122,829 \$43,746 \$0	\$18,23 <sup>2</sup> \$122,829 \$43,746
421949         STEELVILLE TEL EXCH         \$558,361         \$486,348         \$491,316         \$122,829         \$122,829           421951         STOUTLAND TEL CO         \$168,731         \$173,208         \$174,984         \$43,746         \$43,746           421957         UTC OF MISSOURI         \$0         \$0         \$0         \$0           425213         SOUTHWESTERN BELL-MO         \$0         \$0         \$0         \$0           TOTAL         MONTANA         \$9,989,579         \$9,907,968         \$10,009,296         \$2,502,324         \$2,502,324           482235         BLACKFOOT TEL COOP         \$837,103         \$689,268         \$696,312         \$174,078         \$174,078	\$122,829 \$43,746 \$0	\$122,829 \$43,746
421951         STOUTLAND TEL CO         \$168,731         \$173,208         \$174,984         \$43,746         \$43,746           421957         UTC OF MISSOURI         \$0         \$0         \$0         \$0         \$0           425213         SOUTHWESTERN BELL-MO         \$0         \$0         \$0         \$0         \$0           TOTAL         MONTANA         \$9,989,579         \$9,907,968         \$10,009,296         \$2,502,324         \$2,502,324           482235         BLACKFOOT TEL COOP         \$837,103         \$689,268         \$696,312         \$174,078         \$174,078	\$43,746 \$0	\$43,746
421957 425213         UTC OF MISSOURI SOUTHWESTERN BELL-MO         \$0 <t< td=""><td>\$0</td><td></td></t<>	\$0	
425213         SOUTHWESTERN BELL-MO         \$0         \$0         \$0         \$0         \$0           TOTAL         MONTANA         \$9,989,579         \$9,907,968         \$10,009,296         \$2,502,324         \$2,502,324           482235         BLACKFOOT TEL COOP         \$837,103         \$689,268         \$696,312         \$174,078         \$174,078		
TOTAL         MONTANA         \$9,989,579         \$9,907,968         \$10,009,296         \$2,502,324         \$2,502,324           482235         BLACKFOOT TEL COOP         \$837,103         \$689,268         \$696,312         \$174,078         \$174,078	* *	\$0
482235 BLACKFOOT TEL COOP \$837,103 \$689,268 \$696,312 \$174,078 \$174,078		•
	\$2,502,324	\$2,502,324
482241 HOT SPRINGS TELCO   \$66.040   \$03.400   \$02.400   \$60.400	\$174,078	\$174,078
	\$23,100	\$23,100
482242 INTERBEL TEL COOP \$649,877 \$601,476 \$607,632 \$151,908 \$151,908	\$151,908	\$151,908
482244 LINCOLN TEL CO INC \$9,547 \$21,288 \$21,504 \$5,376 \$5,376	\$5,376	\$5,376
482246 MID-RIVERS TEL COOP \$1,462,763 \$1,477,644 \$1,492,752 \$373,188 \$373,188	\$373,188	\$373,188
482247   NEMONT TEL COOP-MT   \$1,522,374   \$1,521,744   \$1,537,308   \$384,327   \$384,327	\$384,327	\$384,327
482248 NORTHERN TEL COOP \$209,280 \$215,748 \$217,956 \$54,489 \$54,489	\$54,489	\$54,489
482249   CENTURYTEL-MONTANA   \$261,942   \$342,024   \$345,516   \$86,379   \$86,379	\$86,379	\$86,379
482250   PROJECT TEL CO   \$533,124   \$503,004   \$508,152   \$127,038   \$127,038	\$127,038	\$127,038
482251 RANGE TEL COOP-MT \$560,099 \$521,004 \$526,332 \$131,583 \$131,583	\$131,583	\$131,583
482252 RONAN TEL CO \$78,115 \$75,996 \$76,776 \$19,194 \$19,194	\$19,194	\$19,194
482254   SOUTHERN MONTANA TEL \$173,879   \$163,668   \$165,348   \$41,337   \$41,337	\$41,337	\$41,337
482255   3-RIVERS TEL COOP   \$1,443,251   \$1,445,688   \$1,460,472   \$365,118   \$365,118	\$365,118	\$365,118
482257 TRIANGLE TEL COOP \$329,802 \$252,204 \$254,784 \$63,696 \$63,696	\$63,696	\$63,696
483308 CLARK FORK TELECOM \$997,050 \$1,125,984 \$1,137,492 \$284,373 \$284,373	\$284,373	\$284,373
483310   CENTRAL MONTANA   \$855,323   \$859,764   \$868,560   \$217,140   \$217,140	\$217,140	\$217,140
484322 CITIZENS-MONTANA \$0 \$0 \$0 \$0 \$0 \$0	\$0	\$0
485104 U S WEST, INC MT \$0 \$0 \$0 \$0 \$0 \$0	\$0	\$0
TOTAL NEBRASKA \$3,723,244 \$3,821,904 \$3,861,012 \$965,253 \$965,253	\$965,253	\$965,253
371186 GTE NORTH INC NE \$0,021,504 \$0,001,012 \$000,230	\$0	\$(
371516 ARAPAHOE TEL CO \$101,849 \$126,360 \$127,656 \$31,914 \$31,914	\$31,914	\$31,914
371517 ARLINGTON TEL CO \$104,237 \$77,148 \$77,940 \$19,485 \$19,485	\$19,485	\$19,485
371518 ELSIE COMM., INC. \$45,487 \$26,700 \$26,976 \$6,744 \$6,744	\$6,744	\$6,744
371524 BLAIR TEL CO \$42,061 \$84,564 \$85,428 \$21,357 \$21,357	\$21,357	\$21,357
371525 THREE RIVER TELCO \$84,295 \$83,808 \$84,660 \$21,165 \$21,165	\$21,165	\$21,165
371526 CAMBRIDGE TEL CO -NE \$152,551 \$154,632 \$156,216 \$39,054 \$39,054	\$39,054	\$39,054
371530 CONSOLIDATED TELCO \$75,282 \$72,192 \$72,936 \$18,234 \$18,234	\$18,234	\$18,234
371531 CLARKS TEL CO \$129,329 \$136,656 \$138,048 \$34,512 \$34,512	\$34,512	\$34,512
371532 CONSOLIDATED TEL CO \$214,897 \$208,044 \$210,168 \$52,542 \$52,542	\$52,542	\$52,542
NEBRASKA (CONT.)	+,0 .2	+32,042
371534 COZAD TEL CO \$5,671 \$0 \$0 \$0 \$0	\$0	\$0
371536 CURTIS TEL CO \$169,853 \$192,408 \$194,376 \$48,594 \$48,594	\$48,594	\$48,594
371537 DALTON TEL CO, INC \$79,602 \$73,056 \$73,800 \$18,450 \$18,450	\$18,450	\$18,450
371540 DILLER TEL CO \$38,741 \$38,184 \$38,580 \$9,645 \$9,645	\$9,645	\$9,645
371542 EASTERN NEBRASKA TEL \$161,567 \$178,824 \$180,648 \$45,162 \$45,162	\$45,162	\$45,162
371545 EUSTIS TEL EXCHANGE \$17,688 \$17,136 \$17,316 \$4,329 \$4,329	\$4,329	\$4,329
371553 GLENWOOD TEL MEMBER \$28,429 \$142,044 \$143,496 \$35,874 \$35,874	\$35,874	\$35,874
371555 HAMILTON TEL CO \$134,754 \$134,304 \$135,672 \$33,918 \$33,918	\$33,918	\$33,918
371556 HARTINGTON TEL CO \$0 \$0 \$0 \$0 \$0 \$0	\$0	\$0
371557 HARTMAN TEL EXCH INC \$57,654 \$52,200 \$52,740 \$13,185 \$13,185	\$13,185	\$13,185
371558   HEMINGFORD COOP TEL \$41,807   \$61,080   \$61,704   \$15,426   \$15,426	\$15,426	\$15,426
371559   HENDERSON CO-OP TEL \$28,903 \$28,020 \$28,308 \$7,077 \$7,077	\$7,077	\$7,077
371561   HERSHEY COOP TEL CO	\$5,991	\$5,991
371562 HOME TEL CO OF NE \$27,637 \$26,904 \$27,180 \$6,795 \$6,795	\$6,795	\$6,795
371563 HOOPER TEL CO \$47,603 \$46,932 \$47,412 \$11,853 \$11,853	\$11,853	\$11,853
371565 K & M TEL CO, INC \$33,564 \$32,628 \$32,964 \$8,241 \$8,241	\$8,241	\$8,241
371567 KEYSTONE-ARTHUR TEL \$73,157 \$78,300 \$79,104 \$19,776 \$19,776	\$19,776	\$19,776
371568 ALIANT COMM. CO. \$0 \$0 \$0 \$0 \$0	\$0	\$(
371574 NEBRASKA CENTRAL TEL \$414,997 \$373,776 \$377,604 \$94,401 \$94,401	\$94,401	\$94,40
371576 NORTHEAST NEBRASKA \$299,141 \$284,172 \$287,076 \$71,769 \$71,769	\$71,769	\$71,769
371577 GREAT PLAINS COMMUN \$0 \$0 \$0 \$0 \$0	\$0	\$(
371581 PIERCE TEL CO \$58,859 \$57,708 \$58,296 \$14,574 \$14,574	\$14,574	\$14,574
371582 PLAINVIEW TEL CO \$36,373 \$35,364 \$35,724 \$8,931 \$8,931	\$8,931	\$8,931
371586 ROCK COUNTY TEL CO \$133,303 \$125,172 \$126,456 \$31,614 \$31,614	\$31,614	\$31,614
371590 SODTOWN TEL CO \$10,405 \$10,152 \$10,260 \$2,565 \$2,565	\$2,565	\$2,565
371591 SE NEBRASKA TEL CO \$457,663 \$377,328 \$381,192 \$95,298 \$95,298	\$95,298	\$95,298

Table 3.13 Long Term Support Payment Projections by Study Area

Study Area		1998	1999	2000	2000	2000	2000	2000
ID Code	Study Area Name	Total	Total	Total	1st Quarter	2nd Quarter	3rd Quarter	4th Quarter
			***	•=• •••		A	A	
371592	STANTON TEL CO, INC	\$62,448	\$69,456	\$70,164	\$17,541	\$17,541	\$17,541	\$17,541
371595	UTC OF THE WEST-NE WAUNETA TEL CO	\$0	\$0	\$0 \$162,000	\$0 \$40.500	\$0 \$40.500	\$0 \$40,500	\$0 \$40,500
371597		\$180,222	\$160,356	\$162,000	\$40,500	\$40,500	\$40,500	\$40,500
372455	BENKELMAN TEL CO	\$148,482	\$232,572	\$234,948	\$58,737	\$58,737	\$58,737	\$58,737
375143	U S WEST, INC NE	\$0	\$0	\$0	\$0	\$0	\$0	\$0
TOTAL	NEVADA	\$1,029,177	\$907,116	\$916,380	\$229,095	\$229,095	\$229,095	\$229,095
552220	FILER MUTUAL TEL -NV	\$1,029,177	\$907,116	\$910,380	\$229,093	\$229,093	\$229,095	\$229,095
552223	CENTURY-GEM STATE-NV	\$17,177	\$9,804	\$9,900	\$2,475	\$2,475	\$2,475	\$2,475
552233	RURAL TEL CO - NV	\$114,787	\$133,560	\$134,928	\$33,732	\$33,732	\$33,732	\$33,732
552284	BEEHIVE TEL CO - NV	\$16,014	\$3,792	\$3,828	\$957	\$957	\$957	\$957
552302	CONTEL OF CALIF-NV	\$0	\$0	\$0	\$0	\$0	\$0	\$0
552348	CENTEL OF NV	\$0	\$0	\$0	\$0	\$0	\$0	\$0
552349	CHURCHILL COUNTY TEL	\$585,438	\$498,048	\$503,136	\$125,784	\$125,784	\$125,784	\$125,784
552351	LINCOLN CTY TEL SYS	\$88,519	\$49,692	\$50,196	\$12,549	\$12,549	\$12,549	\$12,549
552353	MOAPA VALLEY TEL CO.	\$0	\$0	\$0	\$0	\$0	\$0	\$0
552356	RIO VIRGIN TEL CO	\$0	\$0	\$0	\$0	\$0	\$0	\$0
553304	HUMBOLDT TEL CO	\$207,241	\$212,220	\$214,392	\$53,598	\$53,598	\$53,598	\$53,598
554431	CITIZENS-NV-NORTH	\$0	\$0	\$0	\$0	\$0	\$0	\$0
554432	CITIZENS-NV-SOUTH	\$0	\$0	\$0	\$0	\$0	\$0	\$0
555173	NEVADA BELL	\$0	\$0	\$0	\$0	\$0	\$0	\$0
TOTAL	NEW HAMPSHIRE	\$1,583,426	\$1,496,724	\$1,512,012	\$378,003	\$378,003	\$378,003	\$378,003
120038	BRETTON WOODS TEL CO	\$2,441	\$84	\$84	\$21	\$21	\$21	\$21
120039	GRANITE STATE TEL	\$487,657	\$593,160	\$599,220	\$149,805	\$149,805	\$149,805	\$149,805
120042	DIXVILLE TEL CO	\$9,269	\$8,484	\$8,568	\$2,142	\$2,142	\$2,142	\$2,142
120043	DUNBARTON TEL CO	\$25,212	\$24,216	\$24,468	\$6,117	\$6,117	\$6,117	\$6,117
120045	KEARSARGE TEL CO	\$278,297	\$255,936	\$258,552	\$64,638	\$64,638	\$64,638	\$64,638
120047 120049	MERRIMACK COUNTY TEL UNION TEL CO	\$429,126 \$85,559	\$333,648 \$36,816	\$337,056 \$37,188	\$84,264 \$9,297	\$84,264 \$9,297	\$84,264 \$9,297	\$84,264 \$9,297
120049	WILTON TEL CO - NH		·	\$37,166 \$0		. ,		
123321	MCTA, INC.	\$0 \$265,865	\$0 \$244,380	\$246,876	\$0 \$61,719	\$0 \$61,719	\$0 \$61,719	\$0 \$61,719
125321	NEW ENGLAND TEL-NH	\$205,865	\$244,380	\$240,876	\$01,719	\$01,719	\$01,719	\$01,719
123113	NEW ENGLAND TEL-NA	Φ0	ΦΟ	Φ0	ΦΟ	ΦΟ	ΦΟ	\$0
TOTAL	NEW JERSEY	\$0	\$0	\$0	\$0	\$0	\$0	\$0
160135	WARWICK VALLEY-NJ	\$0	\$0	\$0	\$0	\$0	\$0	\$0
160138	UNITED TEL - NJ, INC	\$0	\$0	\$0	\$0	\$0	\$0	\$0
165120	NEW JERSEY BELL	\$0	\$0	\$0	\$0	\$0	\$0	\$0
		* -	* -	• •	* -	* -	* -	•
TOTAL	NEW MEXICO	\$5,929,144	\$6,097,620	\$6,159,972	\$1,539,993	\$1,539,993	\$1,539,993	\$1,539,993
TOTAL 492066	NEW MEXICO DELL TEL CO-OP - NM	\$5,929,144 \$208,225	\$6,097,620 \$177,060	\$6,159,972 \$178,872	\$1,539,993 \$44,718	\$1,539,993 \$44,718	\$1,539,993 \$44,718	\$1,539,993 \$44,718
								\$44,718 \$0
492066 492080 492176	DELL TEL CO-OP - NM GTE SOUTHWEST INC-NM VALLEY TEL COOP - NM	\$208,225 \$0 \$268,842	\$177,060 \$0 \$193,212	\$178,872 \$0 \$195,192	\$44,718 \$0 \$48,798	\$44,718 \$0 \$48,798	\$44,718 \$0 \$48,798	\$44,718 \$0 \$48,798
492066 492080 492176 492177	DELL TEL CO-OP - NM GTE SOUTHWEST INC-NM VALLEY TEL COOP - NM CON. WEST DBA GTE NM	\$208,225 \$0 \$268,842 \$0	\$177,060 \$0 \$193,212 \$0	\$178,872 \$0 \$195,192 \$0	\$44,718 \$0 \$48,798 \$0	\$44,718 \$0 \$48,798 \$0	\$44,718 \$0 \$48,798 \$0	\$44,718 \$0 \$48,798 \$0
492066 492080 492176	DELL TEL CO-OP - NM GTE SOUTHWEST INC-NM VALLEY TEL COOP - NM CON. WEST DBA GTE NM BACA VALLEY TEL CO	\$208,225 \$0 \$268,842	\$177,060 \$0 \$193,212	\$178,872 \$0 \$195,192	\$44,718 \$0 \$48,798	\$44,718 \$0 \$48,798	\$44,718 \$0 \$48,798	\$44,718 \$0 \$48,798
492066 492080 492176 492177 492259	DELL TEL CO-OP - NM GTE SOUTHWEST INC-NM VALLEY TEL COOP - NM CON. WEST DBA GTE NM BACA VALLEY TEL CO NEW MEXICO (CONT.)	\$208,225 \$0 \$268,842 \$0 \$190,945	\$177,060 \$0 \$193,212 \$0 \$214,164	\$178,872 \$0 \$195,192 \$0 \$216,360	\$44,718 \$0 \$48,798 \$0 \$54,090	\$44,718 \$0 \$48,798 \$0 \$54,090	\$44,718 \$0 \$48,798 \$0 \$54,090	\$44,718 \$0 \$48,798 \$0 \$54,090
492066 492080 492176 492177 492259	DELL TEL CO-OP - NM GTE SOUTHWEST INC-NM VALLEY TEL COOP - NM CON. WEST DBA GTE NM BACA VALLEY TEL CO NEW MEXICO (CONT.) ENMR TEL COOP INC-NM	\$208,225 \$0 \$268,842 \$0 \$190,945 \$1,551,803	\$177,060 \$0 \$193,212 \$0 \$214,164 \$1,523,844	\$178,872 \$0 \$195,192 \$0 \$216,360 \$1,539,420	\$44,718 \$0 \$48,798 \$0 \$54,090	\$44,718 \$0 \$48,798 \$0 \$54,090	\$44,718 \$0 \$48,798 \$0 \$54,090	\$44,718 \$0 \$48,798 \$0 \$54,090
492066 492080 492176 492177 492259 492262 492263	DELL TEL CO-OP - NM GTE SOUTHWEST INC-NM VALLEY TEL COOP - NM CON. WEST DBA GTE NM BACA VALLEY TEL CO NEW MEXICO (CONT.) ENMR TEL COOP INC-NM LA JICARITA RURAL	\$208,225 \$0 \$268,842 \$0 \$190,945 \$1,551,803 \$217,217	\$177,060 \$0 \$193,212 \$0 \$214,164 \$1,523,844 \$214,116	\$178,872 \$0 \$195,192 \$0 \$216,360 \$1,539,420 \$216,300	\$44,718 \$0 \$48,798 \$0 \$54,090 \$384,855 \$54,075	\$44,718 \$0 \$48,798 \$0 \$54,090 \$384,855 \$54,075	\$44,718 \$0 \$48,798 \$0 \$54,090 \$384,855 \$54,075	\$44,718 \$0 \$48,798 \$0 \$54,090 \$384,855 \$54,075
492066 492080 492176 492177 492259 492262 492263 492264	DELL TEL CO-OP - NM GTE SOUTHWEST INC-NM VALLEY TEL COOP - NM CON. WEST DBA GTE NM BACA VALLEY TEL CO NEW MEXICO (CONT.) ENMR TEL COOP INC-NM LA JICARITA RURAL LEACO RURAL TEL COOP	\$208,225 \$0 \$268,842 \$0 \$190,945 \$1,551,803 \$217,217 \$323,933	\$177,060 \$0 \$193,212 \$0 \$214,164 \$1,523,844 \$214,116 \$424,476	\$178,872 \$0 \$195,192 \$0 \$216,360 \$1,539,420 \$216,300 \$428,820	\$44,718 \$0 \$48,798 \$0 \$54,090 \$384,855 \$54,075 \$107,205	\$44,718 \$0 \$48,798 \$0 \$54,090 \$384,855 \$54,075 \$107,205	\$44,718 \$0 \$48,798 \$0 \$54,090 \$384,855 \$54,075 \$107,205	\$44,718 \$0 \$48,798 \$0 \$54,090 \$384,855 \$54,075 \$107,205
492066 492080 492176 492177 492259 492262 492263 492264 492265	DELL TEL CO-OP - NM GTE SOUTHWEST INC-NM VALLEY TEL COOP - NM CON. WEST DBA GTE NM BACA VALLEY TEL CO NEW MEXICO (CONT.) ENMR TEL COOP INC-NM LA JICARITA RURAL LEACO RURAL TEL COOP TULAROSA BASIN TEL.	\$208,225 \$0 \$268,842 \$0 \$190,945 \$1,551,803 \$217,217 \$323,933 \$327,209	\$177,060 \$0 \$193,212 \$0 \$214,164 \$1,523,844 \$214,116 \$424,476 \$382,392	\$178,872 \$0 \$195,192 \$0 \$216,360 \$1,539,420 \$216,300 \$428,820 \$386,304	\$44,718 \$0 \$48,798 \$0 \$54,090 \$384,855 \$54,075 \$107,205 \$96,576	\$44,718 \$0 \$48,798 \$0 \$54,090 \$384,855 \$54,075 \$107,205 \$96,576	\$44,718 \$0 \$48,798 \$0 \$54,090 \$384,855 \$54,075 \$107,205 \$96,576	\$44,718 \$0 \$48,798 \$0 \$54,090 \$384,855 \$54,075 \$107,205 \$96,576
492066 492080 492176 492177 492259 492262 492263 492264 492265 492268	DELL TEL CO-OP - NM GTE SOUTHWEST INC-NM VALLEY TEL COOP - NM CON. WEST DBA GTE NM BACA VALLEY TEL CO NEW MEXICO (CONT.) ENMR TEL COOP INC-NM LA JICARITA RURAL LEACO RURAL TEL COOP TULAROSA BASIN TEL. WESTERN NEW MEXICO	\$208,225 \$0 \$268,842 \$0 \$190,945 \$1,551,803 \$217,217 \$323,933 \$327,209 \$1,221,168	\$177,060 \$0 \$193,212 \$0 \$214,164 \$1,523,844 \$214,116 \$424,476 \$382,392 \$1,369,596	\$178,872 \$0 \$195,192 \$0 \$216,360 \$1,539,420 \$216,300 \$428,820 \$386,304 \$1,383,600	\$44,718 \$0 \$48,798 \$0 \$54,090 \$384,855 \$54,075 \$107,205 \$96,576 \$345,900	\$44,718 \$0 \$48,798 \$0 \$54,090 \$384,855 \$54,075 \$107,205 \$96,576 \$345,900	\$44,718 \$0 \$48,798 \$0 \$54,090 \$384,855 \$54,075 \$107,205 \$96,576 \$345,900	\$44,718 \$0 \$48,798 \$0 \$54,090 \$384,855 \$54,075 \$107,205 \$96,576 \$345,900
492066 492080 492176 492177 492259 492262 492263 492264 492265 492268 492270	DELL TEL CO-OP - NM GTE SOUTHWEST INC-NM VALLEY TEL COOP - NM CON. WEST DBA GTE NM BACA VALLEY TEL CO NEW MEXICO (CONT.) ENMR TEL COOP INC-NM LA JICARITA RURAL LEACO RURAL TEL COOP TULAROSA BASIN TEL. WESTERN NEW MEXICO PENASCO VALLEY TEL	\$208,225 \$0 \$268,842 \$190,945 \$1,551,803 \$217,217 \$323,933 \$327,209 \$1,221,168 \$911,934	\$177,060 \$0 \$193,212 \$214,164 \$1,523,844 \$214,116 \$424,476 \$382,392 \$1,369,596 \$850,860	\$178,872 \$0 \$195,192 \$216,360 \$216,360 \$216,300 \$428,820 \$386,304 \$1,383,600 \$859,560	\$44,718 \$0 \$48,798 \$0 \$54,090 \$384,855 \$54,075 \$107,205 \$96,576 \$345,900 \$214,890	\$44,718 \$0 \$48,798 \$0 \$54,090 \$384,855 \$54,075 \$107,205 \$96,576 \$345,900 \$214,890	\$44,718 \$0 \$48,798 \$54,090 \$384,855 \$54,075 \$107,205 \$96,576 \$345,900 \$214,890	\$44,718 \$0 \$48,798 \$0 \$54,090 \$384,855 \$54,075 \$107,205 \$96,576 \$345,900 \$214,890
492066 492080 492176 492177 492259 492262 492263 492264 492265 492268 492270 492272	DELL TEL CO-OP - NM GTE SOUTHWEST INC-NM VALLEY TEL COOP - NM CON. WEST DBA GTE NM BACA VALLEY TEL CO NEW MEXICO (CONT.) ENMR TEL COOP INC-NM LA JICARITA RURAL LEACO RURAL TEL COOP TULAROSA BASIN TEL. WESTERN NEW MEXICO PENASCO VALLEY TEL ROOSEVELT CNTY RURAL	\$208,225 \$0 \$268,842 \$0 \$190,945 \$1,551,803 \$217,217 \$323,933 \$327,209 \$1,221,168 \$911,934 \$285,721	\$177,060 \$0 \$193,212 \$0 \$214,164 \$1,523,844 \$214,116 \$424,476 \$382,392 \$1,369,596 \$850,860 \$275,676	\$178,872 \$0 \$195,192 \$216,360 \$216,360 \$1,539,420 \$216,300 \$428,820 \$386,304 \$1,383,600 \$859,560 \$278,496	\$44,718 \$0 \$48,798 \$0 \$54,090 \$384,855 \$54,075 \$107,205 \$96,576 \$345,900 \$214,890 \$69,624	\$44,718 \$0 \$48,798 \$0 \$54,090 \$384,855 \$54,075 \$107,205 \$96,575 \$345,900 \$214,890 \$69,624	\$44,718 \$0 \$48,798 \$0 \$54,090 \$384,855 \$54,075 \$107,205 \$96,576 \$345,900 \$214,890 \$69,624	\$44,718 \$0 \$48,798 \$0 \$54,090 \$384,855 \$54,075 \$107,205 \$96,576 \$345,900 \$214,890 \$69,624
492066 492080 492176 492177 492259 492262 492263 492264 492265 492268 492270	DELL TEL CO-OP - NM GTE SOUTHWEST INC-NM VALLEY TEL COOP - NM CON. WEST DBA GTE NM BACA VALLEY TEL CO NEW MEXICO (CONT.) ENMR TEL COOP INC-NM LA JICARITA RURAL LEACO RURAL TEL COOP TULAROSA BASIN TEL. WESTERN NEW MEXICO PENASCO VALLEY TEL ROOSEVELT CNTY RURAL CENTURYTEL SW-NM	\$208,225 \$0 \$268,842 \$0 \$190,945 \$1,551,803 \$217,217 \$323,933 \$327,209 \$1,221,168 \$911,934 \$285,721 \$422,147	\$177,060 \$0 \$193,212 \$214,164 \$1,523,844 \$214,116 \$424,476 \$382,392 \$1,369,596 \$850,860	\$178,872 \$0 \$195,192 \$216,360 \$216,360 \$216,300 \$428,820 \$386,304 \$1,383,600 \$859,560	\$44,718 \$0 \$48,798 \$0 \$54,090 \$384,855 \$54,075 \$107,205 \$96,576 \$345,900 \$214,890	\$44,718 \$0 \$48,798 \$54,090 \$384,855 \$54,075 \$107,205 \$96,576 \$345,900 \$214,890 \$69,624 \$119,262	\$44,718 \$0 \$48,798 \$0 \$54,090 \$384,855 \$54,075 \$107,205 \$96,576 \$345,900 \$214,890 \$69,624 \$119,262	\$44,718 \$0 \$48,798 \$0 \$54,090 \$384,855 \$54,075 \$107,205 \$96,576 \$345,900 \$214,890
492066 492080 492176 492177 492259 492262 492263 492264 492265 492268 492270 492272	DELL TEL CO-OP - NM GTE SOUTHWEST INC-NM VALLEY TEL COOP - NM CON. WEST DBA GTE NM BACA VALLEY TEL CO NEW MEXICO (CONT.) ENMR TEL COOP INC-NM LA JICARITA RURAL LEACO RURAL TEL COOP TULAROSA BASIN TEL. WESTERN NEW MEXICO PENASCO VALLEY TEL ROOSEVELT CNTY RURAL	\$208,225 \$0 \$268,842 \$0 \$190,945 \$1,551,803 \$217,217 \$323,933 \$327,209 \$1,221,168 \$911,934 \$285,721	\$177,060 \$0 \$193,212 \$0 \$214,164 \$1,523,844 \$214,116 \$424,476 \$382,392 \$1,369,596 \$850,860 \$275,676 \$472,224	\$178,872 \$0 \$195,192 \$0 \$216,360 \$1,539,420 \$216,300 \$428,820 \$386,304 \$1,383,600 \$859,560 \$278,496 \$477,048	\$44,718 \$0 \$48,798 \$0 \$54,090 \$384,855 \$54,075 \$107,205 \$96,576 \$345,900 \$214,890 \$69,624 \$119,262	\$44,718 \$0 \$48,798 \$0 \$54,090 \$384,855 \$54,075 \$107,205 \$96,575 \$345,900 \$214,890 \$69,624	\$44,718 \$0 \$48,798 \$0 \$54,090 \$384,855 \$54,075 \$107,205 \$96,576 \$345,900 \$214,890 \$69,624	\$44,718 \$0 \$48,798 \$0 \$54,090 \$384,855 \$54,075 \$107,205 \$96,576 \$345,900 \$214,890 \$69,624 \$119,262
492066 492080 492176 492177 492259 492262 492263 492264 492265 492270 492272 492274 494449	DELL TEL CO-OP - NM GTE SOUTHWEST INC-NM VALLEY TEL COOP - NM CON. WEST DBA GTE NM BACA VALLEY TEL CO NEW MEXICO (CONT.) ENMR TEL COOP INC-NM LA JICARITA RURAL LEACO RURAL TEL COOP TULAROSA BASIN TEL. WESTERN NEW MEXICO PENASCO VALLEY TEL ROOSEVELT CNTY RURAL CENTURYTEL SW-NM NAVAJO COMMUN-NM	\$208,225 \$0 \$268,842 \$0 \$190,945 \$1,551,803 \$217,217 \$323,933 \$327,209 \$1,221,168 \$911,934 \$285,721 \$422,147 \$0	\$177,060 \$0 \$193,212 \$0 \$214,164 \$1,523,844 \$214,116 \$424,476 \$382,392 \$1,369,596 \$850,860 \$275,676 \$472,224	\$178,872 \$0 \$195,192 \$0 \$216,360 \$1,539,420 \$216,300 \$428,820 \$386,304 \$1,383,600 \$859,560 \$278,496 \$477,048	\$44,718 \$0 \$48,798 \$0 \$54,090 \$384,855 \$54,075 \$107,205 \$96,576 \$345,900 \$214,890 \$69,624 \$119,262 \$0	\$44,718 \$0 \$48,798 \$0 \$54,090 \$384,855 \$54,075 \$107,205 \$96,576 \$345,900 \$214,890 \$69,624 \$119,262 \$0	\$44,718 \$0 \$48,798 \$0 \$54,090 \$384,855 \$54,075 \$107,205 \$96,576 \$345,900 \$214,890 \$69,624 \$119,262 \$0	\$44,718 \$0 \$48,798 \$0 \$54,090 \$384,855 \$54,075 \$107,205 \$96,576 \$345,900 \$214,890 \$69,624 \$119,262 \$0
492066 492080 492176 492177 492259 492262 492263 492264 492265 492270 492272 492274 494449	DELL TEL CO-OP - NM GTE SOUTHWEST INC-NM VALLEY TEL COOP - NM CON. WEST DBA GTE NM BACA VALLEY TEL CO NEW MEXICO (CONT.) ENMR TEL COOP INC-NM LA JICARITA RURAL LEACO RURAL TEL COOP TULAROSA BASIN TEL. WESTERN NEW MEXICO PENASCO VALLEY TEL ROOSEVELT CNTY RURAL CENTURYTEL SW-NM NAVAJO COMMUN-NM	\$208,225 \$0 \$268,842 \$0 \$190,945 \$1,551,803 \$217,217 \$323,933 \$327,209 \$1,221,168 \$911,934 \$285,721 \$422,147 \$0	\$177,060 \$0 \$193,212 \$0 \$214,164 \$1,523,844 \$214,116 \$424,476 \$382,392 \$1,369,596 \$850,860 \$275,676 \$472,224	\$178,872 \$0 \$195,192 \$0 \$216,360 \$1,539,420 \$216,300 \$428,820 \$386,304 \$1,383,600 \$859,560 \$278,496 \$477,048	\$44,718 \$0 \$48,798 \$0 \$54,090 \$384,855 \$54,075 \$107,205 \$96,576 \$345,900 \$214,890 \$69,624 \$119,262 \$0	\$44,718 \$0 \$48,798 \$0 \$54,090 \$384,855 \$54,075 \$107,205 \$96,576 \$345,900 \$214,890 \$69,624 \$119,262 \$0	\$44,718 \$0 \$48,798 \$0 \$54,090 \$384,855 \$54,075 \$107,205 \$96,576 \$345,900 \$214,890 \$69,624 \$119,262 \$0	\$44,718 \$0 \$48,798 \$0 \$54,090 \$384,855 \$54,075 \$107,205 \$96,576 \$345,900 \$214,890 \$69,624 \$119,262 \$0 \$0
492066 492080 492176 492177 492259 492262 492263 492265 492268 492270 492272 492274 494449 495105	DELL TEL CO-OP - NM GTE SOUTHWEST INC-NM VALLEY TEL COOP - NM CON. WEST DBA GTE NM BACA VALLEY TEL CO NEW MEXICO (CONT.) ENMR TEL COOP INC-NM LA JICARITA RURAL LEACO RURAL TEL COOP TULAROSA BASIN TEL. WESTERN NEW MEXICO PENASCO VALLEY TEL ROOSEVELT CNTY RURAL CENTURYTEL SW-NM NAVAJO COMMUN-NM U S WEST, INC NM	\$208,225 \$0 \$268,842 \$190,945 \$1,551,803 \$217,217 \$323,933 \$327,209 \$1,221,168 \$911,934 \$285,721 \$422,147 \$0 \$0	\$177,060 \$0 \$193,212 \$214,164 \$1,523,844 \$214,116 \$424,476 \$382,392 \$1,369,596 \$850,860 \$275,676 \$472,224 \$0 \$0	\$178,872 \$0 \$195,192 \$2 \$216,360 \$1,539,420 \$216,300 \$428,820 \$386,304 \$1,383,600 \$859,560 \$278,496 \$477,048 \$0	\$44,718 \$0 \$48,798 \$0 \$54,090 \$384,855 \$54,075 \$107,205 \$96,576 \$345,900 \$214,890 \$69,624 \$119,262 \$0	\$44,718 \$0 \$48,798 \$0 \$54,090 \$384,855 \$54,075 \$107,205 \$96,576 \$345,900 \$214,890 \$69,624 \$119,262 \$0 \$0	\$44,718 \$0 \$48,798 \$0 \$54,090 \$384,855 \$54,072 \$107,205 \$96,576 \$345,900 \$214,890 \$69,624 \$119,262 \$0 \$0	\$44,718 \$0 \$48,798 \$0 \$54,090 \$384,855 \$54,070 \$107,205 \$96,576 \$345,900 \$214,890 \$69,624 \$119,262 \$0 \$0
492066 492080 492176 492177 492259 492262 492263 492264 492265 492268 492270 492272 4924449 495105	DELL TEL CO-OP - NM GTE SOUTHWEST INC-NM VALLEY TEL COOP - NM CON. WEST DBA GTE NM BACA VALLEY TEL CO NEW MEXICO (CONT.) ENMR TEL COOP INC-NM LA JICARITA RURAL LEACO RURAL TEL COOP TULAROSA BASIN TEL. WESTERN NEW MEXICO PENASCO VALLEY TEL ROOSEVELT CNTY RURAL CENTURYTEL SW-NM NAVAJO COMMUN-NM U S WEST, INC NM	\$208,225 \$0 \$268,842 \$0 \$190,945 \$1,551,803 \$217,217 \$323,933 \$327,209 \$1,221,168 \$911,934 \$285,721 \$422,147 \$0 \$0 \$7,008,888	\$177,060 \$0 \$193,212 \$0 \$214,164 \$1,523,844 \$214,116 \$424,476 \$382,392 \$1,369,596 \$850,860 \$275,676 \$472,224 \$0 \$0 \$0	\$178,872 \$0 \$195,192 \$0 \$216,360 \$1,539,420 \$216,300 \$428,820 \$386,304 \$1,383,600 \$859,560 \$278,496 \$477,048 \$0 \$0 \$0	\$44,718 \$0 \$48,798 \$0 \$54,090 \$384,855 \$54,075 \$107,205 \$96,576 \$345,900 \$214,890 \$69,624 \$119,262 \$0 \$0 \$0	\$44,718 \$0 \$48,798 \$0 \$54,090 \$384,855 \$54,075 \$107,205 \$96,576 \$345,900 \$214,890 \$69,624 \$119,262 \$0 \$0	\$44,718 \$0 \$48,798 \$0 \$54,090 \$384,855 \$54,075 \$107,205 \$96,576 \$345,900 \$214,890 \$69,624 \$119,262 \$0 \$0 \$0	\$44,718 \$0 \$48,798 \$0 \$54,090 \$384,855 \$54,075 \$107,205 \$96,576 \$345,900 \$214,890 \$69,624 \$119,262 \$0 \$0 \$1,701,579 \$40,407
492066 492080 492176 492177 492259 492262 492263 492264 492265 492270 492272 492274 494449 495105 TOTAL 150071 150072 150073	DELL TEL CO-OP - NM GTE SOUTHWEST INC-NM VALLEY TEL COOP - NM CON. WEST DBA GTE NM BACA VALLEY TEL CO NEW MEXICO (CONT.) ENMR TEL COOP INC-NM LA JICARITA RURAL LEACO RURAL TEL COOP TULAROSA BASIN TEL. WESTERN NEW MEXICO PENASCO VALLEY TEL ROOSEVELT CNTY RURAL CENTURYTEL SW-NM NAVAJO COMMUN-NM U S WEST, INC NM  NEW YORK ARMSTRONG TEL CO-NY FRONTIER-AUSABLE VAL BERKSHIRE TEL CORP	\$208,225 \$0 \$268,842 \$0 \$190,945 \$1,551,803 \$217,217 \$323,933 \$327,209 \$1,221,168 \$911,934 \$285,721 \$422,147 \$0 \$0 \$7,008,888 \$222,642 \$0 \$444,879	\$177,060 \$0 \$193,212 \$0 \$214,164 \$1,523,844 \$214,116 \$424,476 \$382,392 \$1,369,596 \$850,860 \$275,676 \$472,224 \$0 \$0 \$0 \$50,700	\$178,872 \$0 \$195,192 \$0 \$216,360 \$1,539,420 \$216,300 \$428,820 \$386,304 \$1,383,600 \$859,560 \$278,496 \$477,048 \$0 \$0 \$0 \$161,628 \$0 \$51,216	\$44,718 \$0 \$48,798 \$0 \$54,090 \$384,855 \$54,075 \$107,205 \$96,576 \$345,900 \$214,890 \$69,624 \$119,262 \$0 \$0 \$0 \$1,701,579 \$40,407 \$0 \$12,804	\$44,718 \$0 \$48,798 \$0 \$54,090 \$384,855 \$54,075 \$107,205 \$96,576 \$345,900 \$214,890 \$69,624 \$119,262 \$0 \$0 \$0 \$1,701,579 \$40,407 \$0 \$12,804	\$44,718 \$0 \$48,798 \$0 \$54,090 \$384,855 \$54,075 \$107,205 \$96,576 \$345,900 \$214,890 \$69,624 \$119,262 \$0 \$0 \$0 \$1,701,579 \$40,407 \$0 \$12,804	\$44,718 \$0 \$48,798 \$0 \$54,090 \$384,855 \$54,075 \$107,205 \$96,576 \$345,900 \$214,890 \$69,624 \$119,262 \$0 \$0 \$1,701,579 \$40,407 \$0 \$12,804
492066 492080 492176 492177 492259 492262 492263 492265 492268 492270 492272 492274 49449 495105 TOTAL 150071 150072 150073 150076	DELL TEL CO-OP - NM GTE SOUTHWEST INC-NM VALLEY TEL COOP - NM CON. WEST DBA GTE NM BACA VALLEY TEL CO NEW MEXICO (CONT.) ENMR TEL COOP INC-NM LA JICARITA RURAL LEACO RURAL TEL COOP TULAROSA BASIN TEL. WESTERN NEW MEXICO PENASCO VALLEY TEL ROOSEVELT CNTY RURAL CENTURYTEL SW-NM NAVAJO COMMUN-NM U S WEST, INC NM  NEW YORK ARMSTRONG TEL CO-NY FRONTIER-AUSABLE VAL BERKSHIRE TEL CORP CASSADAGA TEL CORP	\$208,225 \$0 \$268,842 \$0 \$190,945 \$1,551,803 \$217,217 \$323,933 \$327,209 \$1,221,168 \$911,934 \$285,721 \$422,147 \$0 \$0 \$7,008,888 \$222,642 \$0 \$44,879 \$40,153	\$177,060 \$0 \$193,212 \$0 \$214,164 \$1,523,844 \$214,116 \$424,476 \$382,392 \$1,369,596 \$850,860 \$275,676 \$472,224 \$0 \$0 \$0 \$6,737,412 \$159,996 \$50,700 \$39,948	\$178,872 \$0 \$195,192 \$0 \$216,360 \$1,539,420 \$216,300 \$428,820 \$386,304 \$1,383,600 \$859,560 \$278,496 \$477,048 \$0 \$0 \$161,628 \$55,1216 \$40,356	\$44,718 \$0 \$48,798 \$0 \$54,090 \$384,855 \$54,075 \$107,205 \$96,576 \$345,900 \$214,890 \$69,624 \$119,262 \$0 \$0 \$0 \$1,701,579 \$40,407 \$0 \$12,804 \$10,089	\$44,718 \$0 \$48,798 \$54,090 \$384,855 \$54,075 \$107,205 \$96,576 \$345,900 \$214,890 \$69,624 \$119,262 \$0 \$0 \$1,701,579 \$40,407 \$0 \$12,804 \$10,089	\$44,718 \$0 \$48,798 \$0 \$54,090 \$384,855 \$54,075 \$107,205 \$96,576 \$345,900 \$214,890 \$69,624 \$119,262 \$0 \$0 \$0 \$1,701,579 \$40,407 \$0 \$12,804 \$10,089	\$44,718 \$0 \$48,798 \$0 \$54,090 \$384,855 \$54,075 \$107,205 \$96,576 \$345,900 \$214,890 \$69,624 \$119,262 \$0 \$0 \$1,701,579 \$40,407 \$0 \$12,804 \$10,089
492066 492080 492176 492177 492259 492262 492263 492264 492265 492268 492270 492272 492274 494449 495105 TOTAL 150071 150073 150076 150077	DELL TEL CO-OP - NM GTE SOUTHWEST INC-NM VALLEY TEL COOP - NM CON. WEST DBA GTE NM BACA VALLEY TEL CO NEW MEXICO (CONT.) ENMR TEL COOP INC-NM LA JICARITA RURAL LEACO RURAL TEL COOP TULAROSA BASIN TEL. WESTERN NEW MEXICO PENASCO VALLEY TEL ROOSEVELT CNTY RURAL CENTURYTEL SW-NM NAVAJO COMMUN-NM U S WEST, INC NM  NEW YORK ARMSTRONG TEL CO-NY FRONTIER-AUSABLE VAL BERKSHIRE TEL CORP CASSADAGA TEL COP CHAMPLAIN TEL CO	\$208,225 \$0 \$268,842 \$0 \$190,945 \$1,551,803 \$217,217 \$323,933 \$327,209 \$1,221,168 \$911,934 \$285,721 \$422,147 \$0 \$0 \$7,008,888 \$222,642 \$0 \$44,879 \$40,153 \$234,461	\$177,060 \$0 \$193,212 \$0 \$214,164 \$1,523,844 \$214,116 \$424,476 \$382,392 \$1,369,596 \$850,860 \$275,676 \$472,224 \$0 \$0 \$0 \$50,700 \$39,948 \$215,628	\$178,872 \$0 \$195,192 \$0 \$216,360 \$1,539,420 \$216,300 \$428,820 \$386,304 \$1,383,600 \$278,496 \$477,048 \$0 \$0 \$6,806,316 \$161,628 \$0 \$51,216 \$40,356 \$217,836	\$44,718 \$0 \$48,798 \$0 \$54,090 \$384,855 \$54,075 \$107,205 \$96,576 \$345,900 \$214,890 \$69,624 \$119,262 \$0 \$0 \$1,701,579 \$40,407 \$12,804 \$110,089 \$54,459	\$44,718 \$0 \$48,798 \$0 \$54,090 \$384,855 \$54,075 \$107,205 \$96,576 \$345,900 \$214,890 \$69,624 \$119,262 \$0 \$0 \$1,701,579 \$40,407 \$12,804 \$110,089 \$54,459	\$44,718 \$0 \$48,798 \$0 \$54,090 \$384,855 \$54,075 \$107,205 \$96,576 \$345,900 \$214,890 \$69,624 \$119,262 \$0 \$0 \$0 \$1,701,579 \$40,407 \$0 \$12,804 \$110,089 \$54,459	\$44,718 \$0 \$48,798 \$0 \$54,090 \$384,855 \$54,075 \$107,205 \$96,576 \$345,900 \$214,890 \$69,624 \$119,262 \$0 \$0 \$1,701,579 \$40,407 \$0 \$12,804 \$110,089 \$54,459
492066 492080 492176 492177 492259 492262 492263 492264 492265 492268 492270 492272 492274 494449 495105 TOTAL 150071 150072 150073 150076 150077	DELL TEL CO-OP - NM GTE SOUTHWEST INC-NM VALLEY TEL COOP - NM CON. WEST DBA GTE NM BACA VALLEY TEL CO NEW MEXICO (CONT.) ENMR TEL COOP INC-NM LA JICARITA RURAL LEACO RURAL TEL COOP TULAROSA BASIN TEL. WESTERN NEW MEXICO PENASCO VALLEY TEL ROOSEVELT CNTY RURAL CENTURYTEL SW-NM NAVAJO COMMUN-NM U S WEST, INC NM  NEW YORK ARMSTRONG TEL CO-NY FRONTIER-AUSABLE VAL BERKSHIRE TEL CORP CASSADAGA TEL COP CHAMPLAIN TEL CO CHAUTAUQUA & ERIE	\$208,225 \$0 \$268,842 \$0 \$190,945 \$1,551,803 \$217,217 \$323,933 \$327,209 \$1,221,168 \$911,934 \$285,721 \$422,147 \$0 \$0 \$7,008,888 \$222,642 \$0 \$44,879 \$40,153 \$234,461 \$0	\$177,060 \$0 \$193,212 \$0 \$214,164 \$1,523,844 \$214,116 \$424,476 \$382,392 \$1,369,596 \$850,860 \$275,676 \$472,224 \$0 \$0 \$0 \$50,700 \$39,948 \$215,628 \$0	\$178,872 \$0 \$195,192 \$216,360 \$1,539,420 \$216,300 \$428,820 \$386,304 \$1,383,600 \$278,496 \$477,048 \$0 \$0 \$6,806,316 \$161,628 \$0 \$51,216 \$40,356 \$217,836	\$44,718 \$0 \$48,798 \$0 \$54,090 \$384,855 \$54,075 \$107,205 \$96,576 \$345,900 \$214,890 \$69,624 \$119,262 \$0 \$0 \$0 \$1,701,579 \$40,407 \$0 \$12,804 \$10,089 \$54,459 \$0	\$44,718 \$0 \$48,798 \$0 \$54,090 \$384,855 \$54,075 \$107,205 \$96,576 \$345,900 \$214,890 \$69,624 \$119,262 \$0 \$0 \$0 \$1,701,579 \$40,407 \$0 \$12,804 \$10,089 \$54,459 \$0	\$44,718 \$0 \$48,798 \$0 \$54,090 \$384,855 \$54,075 \$107,205 \$96,576 \$345,900 \$214,890 \$69,624 \$119,262 \$0 \$0 \$1,701,579 \$40,407 \$0 \$12,804 \$10,089 \$54,459 \$0	\$44,718 \$0 \$48,798 \$10,90 \$384,855 \$54,075 \$107,205 \$96,576 \$345,900 \$214,890 \$69,624 \$119,262 \$0 \$0 \$1,701,579 \$40,407 \$0 \$12,804 \$10,089 \$54,459 \$0
492066 492080 492176 492177 492259 492262 492263 492264 492265 492270 492272 492274 494449 495105 TOTAL 150071 150072 150073 150076 150077 150078	DELL TEL CO-OP - NM GTE SOUTHWEST INC-NM VALLEY TEL COOP - NM CON. WEST DBA GTE NM BACA VALLEY TEL CO NEW MEXICO (CONT.) ENMR TEL COOP INC-NM LA JICARITA RURAL LEACO RURAL TEL COOP TULAROSA BASIN TEL. WESTERN NEW MEXICO PENASCO VALLEY TEL ROOSEVELT CNTY RURAL CENTURYTEL SW-NM NAVAJO COMMUN-NM U S WEST, INC NM  NEW YORK ARMSTRONG TEL CO-NY FRONTIER-AUSABLE VAL BERKSHIRE TEL CORP CASSADAGA TEL CORP CHAMPLAIN TEL CO CHAUTAUQUA & ERIE CHAZY & WESTPORT	\$208,225 \$0 \$268,842 \$0 \$190,945 \$1,551,803 \$217,217 \$323,933 \$327,209 \$1,221,168 \$911,934 \$285,721 \$422,147 \$0 \$0 \$7,008,888 \$222,642 \$0 \$44,879 \$40,153 \$234,461 \$0 \$251,525	\$177,060 \$0 \$193,212 \$0 \$214,164 \$1,523,844 \$214,116 \$424,476 \$382,392 \$1,369,596 \$850,860 \$275,676 \$472,224 \$0 \$0 \$0 \$50,700 \$39,948 \$215,628 \$0 \$268,296	\$178,872 \$0 \$195,192 \$216,360 \$1,539,420 \$216,300 \$428,820 \$386,304 \$1,383,600 \$859,560 \$278,496 \$477,048 \$0 \$0 \$161,628 \$0 \$51,216 \$40,356 \$217,836 \$217,044	\$44,718 \$0 \$48,798 \$0 \$54,090 \$384,855 \$54,075 \$107,205 \$96,576 \$345,900 \$214,890 \$69,624 \$119,262 \$0 \$0 \$0 \$12,804 \$10,089 \$54,459 \$0 \$67,761	\$44,718 \$0 \$48,798 \$0 \$54,090 \$384,855 \$54,075 \$107,205 \$96,576 \$345,900 \$214,890 \$69,624 \$119,262 \$0 \$0 \$1,701,579 \$40,407 \$0 \$12,804 \$10,089 \$54,459 \$0 \$67,761	\$44,718 \$0 \$48,798 \$0 \$54,090 \$384,855 \$54,075 \$107,205 \$96,576 \$345,900 \$214,890 \$69,624 \$119,262 \$0 \$0 \$0 \$1,701,579 \$40,407 \$0 \$12,804 \$10,089 \$54,459 \$0 \$67,761	\$44,718 \$0 \$48,798 \$0 \$54,090 \$384,855 \$54,075 \$107,205 \$96,576 \$345,900 \$214,890 \$69,624 \$119,262 \$0 \$0 \$1,701,579 \$40,407 \$0 \$12,804 \$10,089 \$54,459 \$0 \$67,761
492066 492080 492176 492177 492259 492262 492263 492264 492265 492272 492272 492274 494449 495105 TOTAL 150071 150072 150073 150076 150079 150081	DELL TEL CO-OP - NM GTE SOUTHWEST INC-NM VALLEY TEL COOP - NM CON. WEST DBA GTE NM BACA VALLEY TEL CO NEW MEXICO (CONT.) ENMR TEL COOP INC-NM LA JICARITA RURAL LEACO RURAL TEL COOP TULAROSA BASIN TEL. WESTERN NEW MEXICO PENASCO VALLEY TEL ROOSEVELT CNTY RURAL CENTURYTEL SW-NM NAVAJO COMMUN-NM U S WEST, INC NM  NEW YORK ARMSTRONG TEL CO-NY FRONTIER-AUSABLE VAL BERKSHIRE TEL CORP CASSADAGA TEL CORP CHAMPLAIN TEL CO CHAUTAUQUA & ERIE CHAZY & WESTPORT CITIZENS HAMMOND NY	\$208,225 \$0 \$268,842 \$0 \$190,945 \$1,551,803 \$217,217 \$323,933 \$327,209 \$1,221,168 \$911,934 \$285,721 \$422,147 \$0 \$0 \$7,008,888 \$222,642 \$0 \$44,879 \$40,153 \$234,461 \$0 \$0 \$251,525 \$612,900	\$177,060 \$0 \$193,212 \$0 \$214,164 \$1,523,844 \$214,116 \$424,476 \$382,392 \$1,369,596 \$850,860 \$275,676 \$472,224 \$0 \$0 \$0 \$50,700 \$39,948 \$215,628 \$0 \$268,296 \$574,116	\$178,872 \$0 \$195,192 \$216,360 \$1,539,420 \$216,300 \$428,820 \$386,304 \$1,383,600 \$859,560 \$278,496 \$477,048 \$0 \$0 \$0 \$161,628 \$0 \$51,216 \$40,356 \$217,836 \$217,836 \$217,836 \$217,836	\$44,718 \$0 \$48,798 \$0 \$54,090 \$384,855 \$54,075 \$107,205 \$96,576 \$345,900 \$214,890 \$69,624 \$119,262 \$0 \$0 \$0 \$1,701,579 \$40,407 \$0 \$12,804 \$10,089 \$54,459 \$0 \$67,761 \$144,996	\$44,718 \$0 \$48,798 \$0 \$54,090 \$384,855 \$54,075 \$107,205 \$96,576 \$345,900 \$214,890 \$69,624 \$119,262 \$0 \$0 \$0 \$1,701,579 \$40,407 \$0 \$12,804 \$10,089 \$54,459 \$0 \$67,761 \$144,996	\$44,718 \$0 \$48,798 \$0 \$54,090 \$384,855 \$54,075 \$107,205 \$96,576 \$345,900 \$214,890 \$69,624 \$119,262 \$0 \$0 \$0 \$1,701,579 \$40,407 \$0 \$12,804 \$10,089 \$54,459 \$0 \$67,761 \$144,996	\$44,718 \$0 \$48,798 \$0 \$54,090 \$384,855 \$54,075 \$107,205 \$96,576 \$345,900 \$214,890 \$69,624 \$119,262 \$0 \$0 \$1,701,579 \$40,407 \$0 \$12,804 \$10,089 \$54,459 \$0 \$67,761 \$144,996
492066 492080 492176 492177 492259 492262 492263 492264 492265 492268 492270 492272 492274 494449 495105 TOTAL 150071 150072 150078 150078 150078 150081 150084	DELL TEL CO-OP - NM GTE SOUTHWEST INC-NM VALLEY TEL COOP - NM CON. WEST DBA GTE NM BACA VALLEY TEL CO NEW MEXICO (CONT.) ENMR TEL COOP INC-NM LA JICARITA RURAL LEACO RURAL TEL COOP TULAROSA BASIN TEL. WESTERN NEW MEXICO PENASCO VALLEY TEL ROOSEVELT CNTY RURAL CENTURYTEL SW-NM NAVAJO COMMUN-NM U S WEST, INC NM  NEW YORK ARMSTRONG TEL CO-NY FRONTIER-AUSABLE VAL BERKSHIRE TEL CORP CASSADAGA TEL CORP CHAMPLAIN TEL CO CHAUTAUQUA & ERIE CHAZY & WESTPORT CITIZENS HAMMOND NY TACONIC TEL CORP	\$208,225 \$0 \$268,842 \$0 \$190,945 \$1,551,803 \$217,217 \$323,933 \$327,209 \$1,221,168 \$911,934 \$285,721 \$422,147 \$0 \$0 \$7,008,888 \$222,642 \$0 \$44,879 \$40,153 \$234,461 \$234,461 \$251,525 \$612,900 \$76,685	\$177,060 \$0 \$193,212 \$0 \$214,164 \$1,523,844 \$214,116 \$424,476 \$382,392 \$1,369,596 \$850,860 \$275,676 \$472,224 \$0 \$0 \$0 \$50,700 \$39,948 \$215,628 \$0 \$268,296 \$574,116 \$215,088	\$178,872 \$0 \$195,192 \$0 \$216,360 \$1,539,420 \$216,300 \$428,820 \$386,304 \$1,383,600 \$859,560 \$278,496 \$477,048 \$0 \$0 \$161,628 \$0 \$51,216 \$40,356 \$217,836 \$217,836 \$217,836 \$271,044 \$579,984 \$217,284	\$44,718 \$0 \$48,798 \$0 \$54,090 \$384,855 \$54,075 \$107,205 \$96,576 \$345,900 \$214,890 \$69,624 \$119,262 \$0 \$0 \$1,701,579 \$40,407 \$0 \$12,804 \$110,089 \$54,459 \$67,761 \$144,996 \$54,321	\$44,718 \$0 \$48,798 \$0 \$54,090 \$384,855 \$54,075 \$107,205 \$96,576 \$345,900 \$214,890 \$69,624 \$119,262 \$0 \$0 \$1,701,579 \$40,407 \$12,804 \$110,089 \$54,459 \$67,761 \$144,996 \$54,321	\$44,718 \$0 \$48,798 \$0 \$54,090 \$384,855 \$54,075 \$107,205 \$96,576 \$345,900 \$214,890 \$69,624 \$119,262 \$0 \$0 \$1,701,579 \$40,407 \$12,804 \$110,089 \$54,459 \$67,761 \$144,996 \$54,321	\$44,718 \$0 \$48,798 \$0 \$54,090 \$384,855 \$54,075 \$107,205 \$96,576 \$345,900 \$214,890 \$69,624 \$119,262 \$0 \$0 \$1,701,579 \$40,407 \$0 \$12,804 \$10,089 \$54,459 \$67,761 \$144,996 \$54,321
492066 492080 492176 492177 492259 492262 492263 492264 492265 492270 492272 492274 494449 495105 TOTAL 150071 150073 150076 150077 150078 150079 150084 150084 150085	DELL TEL CO-OP - NM GTE SOUTHWEST INC-NM VALLEY TEL COOP - NM CON. WEST DBA GTE NM BACA VALLEY TEL CO NEW MEXICO (CONT.) ENMR TEL COOP INC-NM LA JICARITA RURAL LEACO RURAL TEL COOP TULAROSA BASIN TEL. WESTERN NEW MEXICO PENASCO VALLEY TEL ROOSEVELT CNTY RURAL CENTURYTEL SW-NM NAVAJO COMMUN-NM U S WEST, INC NM  NEW YORK ARMSTRONG TEL CO-NY FRONTIER-AUSABLE VAL BERKSHIRE TEL CORP CASSADAGA TEL COP CHAMPLAIN TEL CO CHAUTAUQUA & ERIE CHAZY & WESTPORT CITIZENS HAMMOND NY TACONIC TEL CORP CROWN POINT TEL CORP	\$208,225 \$0 \$268,842 \$0 \$190,945 \$1,551,803 \$217,217 \$323,933 \$327,209 \$1,221,168 \$911,934 \$285,721 \$422,147 \$0 \$0 \$7,008,888 \$222,642 \$44,879 \$40,153 \$234,461 \$0 \$251,525 \$612,900 \$76,685 \$302,077	\$177,060 \$0 \$193,212 \$0 \$214,164 \$1,523,844 \$214,116 \$424,476 \$382,392 \$1,369,596 \$850,860 \$275,676 \$472,224 \$0 \$0 \$0 \$50,700 \$39,948 \$215,628 \$0 \$268,296 \$574,116 \$215,088 \$246,696	\$178,872 \$0 \$195,192 \$0 \$216,360 \$1,539,420 \$216,300 \$428,820 \$386,304 \$1,383,600 \$278,496 \$477,048 \$0 \$0 \$161,628 \$0 \$51,216 \$40,356 \$217,836 \$217,044 \$217,048	\$44,718 \$0 \$48,798 \$0 \$54,090 \$384,855 \$54,075 \$107,205 \$96,576 \$345,900 \$214,890 \$69,624 \$119,262 \$0 \$0 \$1,701,579 \$40,407 \$0 \$12,804 \$10,089 \$54,459 \$0 \$67,761 \$144,996 \$54,321 \$62,304	\$44,718 \$0 \$48,798 \$0 \$54,090 \$384,855 \$54,075 \$107,205 \$96,576 \$345,900 \$214,890 \$69,624 \$119,262 \$0 \$0 \$1,701,579 \$40,407 \$12,804 \$10,089 \$54,459 \$0 \$67,761 \$144,996 \$54,321 \$62,304	\$44,718 \$0 \$48,798 \$0 \$54,090 \$384,855 \$54,075 \$107,205 \$96,576 \$345,900 \$214,890 \$69,624 \$119,262 \$0 \$0 \$11,701,579 \$40,407 \$0 \$12,804 \$110,089 \$54,459 \$0 \$67,761 \$144,996 \$54,321 \$62,304	\$44,718 \$0 \$48,798 \$0 \$54,090 \$384,855 \$54,075 \$107,205 \$96,576 \$345,900 \$214,890 \$69,624 \$119,262 \$0 \$0 \$1,701,579 \$40,407 \$0 \$12,804 \$10,089 \$54,459 \$0 \$67,761 \$144,990 \$67,761 \$144,902
492066 492080 492176 492177 492259 492262 492263 492264 492265 492270 492272 492274 494449 495105 TOTAL 150071 150072 150073 150076 150077 150078 150081 150084 150085 150088	DELL TEL CO-OP - NM GTE SOUTHWEST INC-NM VALLEY TEL COOP - NM CON. WEST DBA GTE NM BACA VALLEY TEL CO NEW MEXICO (CONT.) ENMR TEL COOP INC-NM LA JICARITA RURAL LEACO RURAL TEL COOP TULAROSA BASIN TEL. WESTERN NEW MEXICO PENASCO VALLEY TEL ROOSEVELT CNTY RURAL CENTURYTEL SW-NM NAVAJO COMMUN-NM U S WEST, INC NM  NEW YORK ARMSTRONG TEL CO-NY FRONTIER-AUSABLE VAL BERKSHIRE TEL CORP CASSADAGA TEL CORP CHAMPLAIN TEL CO CHAUTAUQUA & ERIE CHAZY & WESTPORT CITIZENS HAMMOND NY TACONIC TEL CORP CROWN POINT TEL CORP CROWN POINT TEL CORP DELHI TEL CO	\$208,225 \$0 \$268,842 \$0 \$190,945 \$1,551,803 \$217,217 \$323,933 \$327,209 \$1,221,168 \$911,934 \$285,721 \$422,147 \$0 \$0 \$7,008,888 \$222,642 \$0 \$44,879 \$40,153 \$234,461 \$0 \$251,525 \$612,900 \$76,685 \$302,077 \$124,327	\$177,060 \$0 \$193,212 \$0 \$214,164 \$1,523,844 \$214,116 \$424,476 \$382,392 \$1,369,596 \$850,860 \$275,676 \$472,224 \$0 \$0 \$0 \$50,700 \$39,948 \$215,628 \$0 \$268,296 \$574,116 \$215,088 \$246,696 \$118,272	\$178,872 \$0 \$195,192 \$216,360 \$1,539,420 \$216,300 \$428,820 \$386,304 \$1,383,600 \$859,560 \$278,496 \$477,048 \$0 \$0 \$161,628 \$0 \$51,216 \$40,356 \$217,836 \$217,836 \$217,044 \$579,984 \$217,284 \$249,216 \$119,484	\$44,718 \$0 \$48,798 \$0 \$54,090 \$384,855 \$54,075 \$107,205 \$96,576 \$345,900 \$214,890 \$69,624 \$119,262 \$0 \$0 \$0 \$117,701,579 \$40,407 \$0 \$12,804 \$10,089 \$54,459 \$0 \$67,761 \$144,996 \$54,321 \$62,304 \$29,871	\$44,718 \$0 \$48,798 \$0 \$54,090 \$384,855 \$54,075 \$107,205 \$96,576 \$345,900 \$214,890 \$69,624 \$119,262 \$0 \$0 \$0 \$117,701,579 \$40,407 \$0 \$12,804 \$10,089 \$54,459 \$0 \$67,761 \$144,996 \$54,321 \$62,304 \$29,871	\$44,718 \$0 \$48,798 \$0 \$54,090 \$384,855 \$54,075 \$107,205 \$96,576 \$345,900 \$214,890 \$69,624 \$119,262 \$0 \$0 \$1,701,579 \$40,407 \$0 \$12,804 \$10,089 \$54,459 \$0 \$67,761 \$144,996 \$54,321 \$62,304 \$29,871	\$44,718 \$0 \$48,798 \$384,855 \$54,075 \$107,205 \$96,576 \$345,900 \$214,890 \$69,624 \$119,262 \$0 \$0 \$12,804 \$10,262 \$1,701,579 \$40,407 \$0 \$12,804 \$10,808 \$54,459 \$0 \$67,761 \$144,996 \$54,321 \$62,304 \$29,871
492066 492080 492176 492177 492259 492262 492263 492264 492265 492270 492272 492274 494449 495105 TOTAL 150071 150072 150073 150076 150077 150078 150084 150084 150088 150088	DELL TEL CO-OP - NM GTE SOUTHWEST INC-NM VALLEY TEL COOP - NM CON. WEST DBA GTE NM BACA VALLEY TEL CO NEW MEXICO (CONT.) ENMR TEL COOP INC-NM LA JICARITA RURAL LEACO RURAL TEL COOP TULAROSA BASIN TEL. WESTERN NEW MEXICO PENASCO VALLEY TEL ROOSEVELT CNTY RURAL CENTURYTEL SW-NM NAVAJO COMMUN-NM U S WEST, INC NM  NEW YORK ARMSTRONG TEL CO-NY FRONTIER-AUSABLE VAL BERKSHIRE TEL CORP CASSADAGA TEL CORP CHAMPLAIN TEL CO CHAUTAUQUA & ERIE CHAZY & WESTPORT CITIZENS HAMMOND NY TACONIC TEL CORP CROWN POINT TEL CORP DELHI TEL CO DEPOSIT TEL CO	\$208,225 \$0 \$268,842 \$0 \$190,945 \$1,551,803 \$217,217 \$323,933 \$327,209 \$1,221,168 \$911,934 \$285,721 \$422,147 \$0 \$0 \$7,008,888 \$222,642 \$0 \$44,879 \$40,153 \$234,461 \$0 \$251,525 \$612,900 \$76,685 \$302,077 \$124,327 \$377,389	\$177,060 \$0 \$193,212 \$0 \$214,164 \$1,523,844 \$214,116 \$424,476 \$382,392 \$1,369,596 \$850,860 \$275,676 \$472,224 \$0 \$0 \$0 \$50,700 \$39,948 \$215,628 \$0 \$268,296 \$574,116 \$246,696 \$118,272 \$376,944	\$178,872 \$0 \$195,192 \$216,360 \$1,539,420 \$216,300 \$428,820 \$386,304 \$1,383,600 \$859,560 \$278,496 \$477,048 \$0 \$0 \$161,628 \$0 \$51,216 \$40,356 \$217,836 \$217,836 \$217,284 \$217,284 \$249,216 \$119,484 \$380,796	\$44,718 \$0 \$48,798 \$0 \$54,090 \$384,855 \$54,075 \$107,205 \$96,576 \$345,900 \$214,890 \$69,624 \$119,262 \$0 \$0 \$1,701,579 \$40,407 \$0 \$12,804 \$10,089 \$54,459 \$0 \$67,761 \$144,996 \$54,321 \$62,304 \$29,871 \$95,199	\$44,718 \$0 \$48,798 \$0 \$54,090 \$384,855 \$54,075 \$107,205 \$96,576 \$345,900 \$214,890 \$69,624 \$119,262 \$0 \$0 \$11,701,579 \$40,407 \$0 \$12,804 \$10,089 \$54,459 \$0 \$67,761 \$144,996 \$54,321 \$62,304 \$29,871 \$95,199	\$44,718 \$0 \$48,798 \$0 \$54,090 \$384,855 \$54,075 \$107,205 \$96,576 \$345,900 \$214,890 \$69,624 \$119,262 \$0 \$0 \$117,01,579 \$40,407 \$0 \$12,804 \$10,089 \$54,459 \$0 \$67,761 \$144,996 \$54,321 \$62,304 \$29,871 \$95,199	\$44,718 \$0 \$48,798 \$384,855 \$54,070 \$107,205 \$96,576 \$345,900 \$214,890 \$69,624 \$119,262 \$0 \$0 \$0 \$1,701,579 \$40,407 \$0 \$12,804 \$10,089 \$54,459 \$0 \$67,761 \$144,996 \$54,321 \$62,304 \$29,871 \$95,199
492066 492080 492176 492177 492259 492262 492263 492265 492265 492272 492272 492274 494449 495105 TOTAL 150071 150078 150078 150079 150081 150084 150089 150089	DELL TEL CO-OP - NM GTE SOUTHWEST INC-NM VALLEY TEL COOP - NM CON. WEST DBA GTE NM BACA VALLEY TEL CO NEW MEXICO (CONT.) ENMR TEL COOP INC-NM LA JICARITA RURAL LEACO RURAL TEL COOP TULAROSA BASIN TEL. WESTERN NEW MEXICO PENASCO VALLEY TEL ROOSEVELT CNTY RURAL CENTURYTEL SW-NM NAVAJO COMMUN-NM U S WEST, INC NM  NEW YORK ARMSTRONG TEL CO-NY FRONTIER-AUSABLE VAL BERKSHIRE TEL CORP CASSADAGA TEL CORP CHAMPLAIN TEL CO CHAUTAUQUU & ERIE CHAZY & WESTPORT CITIZENS HAMMOND NY TACONIC TEL CORP CROWN POINT TEL COP DELHI TEL CO DEPOSIT TEL CO DUNKIRK & FREDONIA	\$208,225 \$0 \$268,842 \$0 \$190,945 \$1,551,803 \$217,217 \$323,933 \$327,209 \$1,221,168 \$911,934 \$285,721 \$422,147 \$0 \$0 \$7,008,888 \$222,642 \$0 \$44,879 \$40,153 \$234,461 \$234,461 \$234,461 \$251,525 \$612,900 \$76,685 \$302,077 \$124,327 \$377,389 \$6,708	\$177,060 \$0 \$193,212 \$0 \$214,164 \$1,523,844 \$214,116 \$424,476 \$382,392 \$1,369,596 \$850,860 \$275,676 \$472,224 \$0 \$0 \$0 \$50,700 \$39,948 \$215,628 \$574,116 \$215,088 \$246,696 \$118,272 \$376,944 \$23,604	\$178,872 \$0 \$195,192 \$0 \$216,360 \$1,539,420 \$216,300 \$428,820 \$386,304 \$1,383,600 \$859,560 \$278,496 \$477,048 \$0 \$161,628 \$0 \$51,216 \$40,356 \$217,836 \$217,836 \$217,836 \$1,044 \$579,984 \$217,284 \$249,216 \$119,484 \$380,796 \$23,844	\$44,718 \$0 \$48,798 \$0 \$54,090 \$384,855 \$54,075 \$107,205 \$96,576 \$345,900 \$214,890 \$69,624 \$119,262 \$0 \$0 \$1,701,579 \$40,407 \$0 \$12,804 \$10,089 \$54,459 \$67,761 \$144,996 \$54,321 \$62,304 \$29,871 \$95,199 \$5,961	\$44,718 \$0 \$48,798 \$0 \$54,090 \$384,855 \$54,075 \$107,205 \$96,576 \$345,900 \$214,890 \$69,624 \$119,262 \$0 \$0 \$1,701,579 \$40,407 \$0 \$12,804 \$10,089 \$54,459 \$0 \$67,761 \$144,996 \$54,321 \$62,304 \$29,871 \$95,199 \$5,961	\$44,718 \$0 \$48,798 \$0 \$54,090 \$384,855 \$54,075 \$107,205 \$96,576 \$345,900 \$214,890 \$69,624 \$119,262 \$0 \$0 \$1,701,579 \$40,407 \$0 \$12,804 \$10,089 \$54,459 \$0 \$67,761 \$144,996 \$54,321 \$62,304 \$29,871 \$95,199 \$5,961	\$44,718 \$0 \$48,798 \$0 \$54,090 \$384,855 \$54,075 \$107,205 \$96,576 \$345,900 \$214,890 \$69,624 \$119,262 \$0 \$0 \$1,701,579 \$40,407 \$0 \$12,804 \$10,089 \$54,459 \$0 \$67,761 \$144,996 \$54,321 \$62,304 \$29,871 \$95,199 \$5,961
492066 492080 492176 492177 492259  492262 492263 492265 492265 492270 492272 492274 494449 495105  TOTAL 150071 150072 150078 150079 150081 150084 150084 150088 150089 150091	DELL TEL CO-OP - NM GTE SOUTHWEST INC-NM VALLEY TEL COOP - NM CON. WEST DBA GTE NM BACA VALLEY TEL CO NEW MEXICO (CONT.) ENMR TEL COOP INC-NM LA JICARITA RURAL LEACO RURAL TEL COOP TULAROSA BASIN TEL. WESTERN NEW MEXICO PENASCO VALLEY TEL ROOSEVELT CNTY RURAL CENTURYTEL SW-NM NAVAJO COMMUN-NM U S WEST, INC NM  NEW YORK ARMSTRONG TEL CO-NY FRONTIER-AUSABLE VAL BERKSHIRE TEL CORP CASSADAGA TEL CORP CHAMPLAIN TEL CO CHAUTAUQUA & ERIE CHAZY & WESTPORT CITIZENS HAMMOND NY TACONIC TEL CORP CROWN POINT TEL CORP CROWN POINT TEL COP DEPOSIT TEL CO DUNKIRK & FREDONIA EDWARDS TEL CO DUNKIRK & FREDONIA EDWARDS TEL CO	\$208,225 \$0 \$268,842 \$0 \$190,945 \$1,551,803 \$217,217 \$323,933 \$327,209 \$1,221,168 \$911,934 \$285,721 \$422,147 \$0 \$7,008,888 \$222,642 \$0 \$44,879 \$40,153 \$234,461 \$251,525 \$612,900 \$76,685 \$302,077 \$124,327 \$377,389 \$6,708 \$222,107	\$177,060 \$0 \$193,212 \$0 \$214,164 \$1,523,844 \$214,116 \$424,476 \$382,392 \$1,369,596 \$850,860 \$275,676 \$472,224 \$0 \$0 \$50,700 \$39,948 \$215,628 \$0 \$268,296 \$574,116 \$215,088 \$246,696 \$118,272 \$376,944 \$23,604 \$231,348	\$178,872 \$0 \$195,192 \$0 \$216,360 \$216,300 \$428,820 \$386,304 \$1,383,600 \$859,560 \$278,496 \$477,048 \$0 \$0 \$161,628 \$0 \$51,216 \$40,356 \$217,836 \$217,836 \$217,836 \$217,934 \$217,944 \$249,216 \$119,484 \$380,796 \$23,844 \$233,712	\$44,718 \$0 \$48,798 \$0 \$54,090 \$384,855 \$54,075 \$107,205 \$96,576 \$345,900 \$214,890 \$69,624 \$119,262 \$0 \$0 \$11,701,579 \$40,407 \$0 \$12,804 \$110,089 \$54,459 \$67,761 \$144,996 \$54,321 \$62,304 \$29,871 \$95,199 \$5,961 \$58,428	\$44,718 \$0 \$48,798 \$0 \$54,090 \$384,855 \$54,075 \$107,205 \$96,576 \$345,900 \$214,890 \$69,624 \$119,262 \$0 \$0 \$11,701,579 \$40,407 \$0 \$12,804 \$110,089 \$54,459 \$0 \$67,761 \$144,996 \$54,321 \$62,304 \$29,871 \$95,199 \$5,961 \$58,428	\$44,718 \$0 \$48,798 \$0 \$54,090 \$384,855 \$54,075 \$107,205 \$96,576 \$345,900 \$214,890 \$69,624 \$119,262 \$0 \$0 \$1,701,579 \$40,407 \$0 \$12,804 \$10,089 \$54,459 \$0 \$67,761 \$144,996 \$54,321 \$62,304 \$29,871 \$95,199 \$5,961 \$58,428	\$44,718 \$0 \$48,798 \$384,855 \$54,075 \$107,205 \$96,576 \$345,900 \$214,890 \$69,624 \$119,262 \$0 \$0 \$11,701,579 \$40,407 \$0 \$12,808 \$11,089 \$54,459 \$0 \$67,761 \$144,996 \$54,321 \$62,304 \$29,871 \$95,199 \$5,961 \$58,428
492066 492080 492176 492177 492259  492262 492263 492264 492265 492268 492270 492272 494449 495105  TOTAL 150071 150072 150073 150076 150077 150081 150084 150085 150088 150089 150091 150092 150093	DELL TEL CO-OP - NM GTE SOUTHWEST INC-NM VALLEY TEL COOP - NM CON. WEST DBA GTE NM BACA VALLEY TEL CO NEW MEXICO (CONT.) ENMR TEL COOP INC-NM LA JICARITA RURAL LEACO RURAL TEL COOP TULAROSA BASIN TEL. WESTERN NEW MEXICO PENASCO VALLEY TEL ROOSEVELT CNTY RURAL CENTURYTEL SW-NM NAVAJO COMMUN-NM U S WEST, INC NM  NEW YORK ARMSTRONG TEL CO-NY FRONTIER-AUSABLE VAL BERKSHIRE TEL CORP CASSADAGA TEL COP CHAMPLAIN TEL CO CHAUTAUQUA & ERIE CHAZY & WESTPORT CITIZENS HAMMOND NY TACONIC TEL CORP CROWN POINT TEL CORP DELHI TEL CO DUNKIRK & FREDONIA EDWARDS TEL CO EMPIRE TEL CORP	\$208,225 \$0 \$268,842 \$0 \$190,945 \$1,551,803 \$217,217 \$323,933 \$327,209 \$1,221,168 \$911,934 \$285,721 \$422,147 \$0 \$0 \$7,008,888 \$222,642 \$0 \$44,879 \$40,153 \$234,461 \$0 \$251,525 \$612,900 \$76,685 \$302,077 \$124,327 \$377,389 \$6,708 \$221,107 \$365,131	\$177,060 \$0 \$193,212 \$0 \$214,164 \$1,523,844 \$214,116 \$424,476 \$382,392 \$1,369,596 \$850,860 \$275,676 \$472,224 \$0 \$0 \$50,700 \$39,948 \$215,628 \$0 \$268,296 \$574,116 \$215,088 \$246,696 \$118,272 \$376,944 \$23,604 \$231,348 \$325,080	\$178,872 \$0 \$195,192 \$0 \$216,360 \$1,539,420 \$216,300 \$428,820 \$386,304 \$1,383,600 \$278,496 \$477,048 \$0 \$0 \$6,806,316 \$161,628 \$0 \$51,216 \$40,356 \$217,836 \$217,836 \$217,044 \$579,984 \$217,048 \$217,048 \$217,048	\$44,718 \$0 \$48,798 \$0 \$54,090 \$384,855 \$54,075 \$107,205 \$96,576 \$345,900 \$214,890 \$69,624 \$119,262 \$0 \$0 \$11,701,579 \$40,407 \$0 \$12,804 \$10,089 \$54,459 \$0 \$67,761 \$144,996 \$54,321 \$62,304 \$29,871 \$95,199 \$5,961 \$58,428 \$82,101	\$44,718 \$0 \$48,798 \$0 \$54,090 \$384,855 \$54,075 \$107,205 \$96,576 \$345,900 \$214,890 \$69,624 \$119,262 \$0 \$0 \$11,701,579 \$40,407 \$0 \$12,804 \$10,089 \$54,459 \$0 \$67,761 \$144,996 \$54,321 \$62,304 \$29,871 \$95,199 \$5,961 \$58,428 \$82,101	\$44,718 \$0 \$48,798 \$0 \$54,090 \$384,855 \$54,075 \$107,205 \$96,576 \$345,900 \$214,890 \$69,624 \$119,262 \$0 \$0 \$11,701,579 \$40,407 \$0 \$12,804 \$10,089 \$54,459 \$0 \$67,761 \$144,996 \$54,321 \$62,304 \$29,871 \$95,199 \$5,961 \$58,428 \$82,101	\$44,718 \$0 \$48,798 \$384,855 \$54,075 \$107,205 \$96,576 \$345,900 \$214,890 \$69,624 \$119,262 \$0 \$0 \$1,701,579 \$40,407 \$12,804 \$10,089 \$54,459 \$0 \$67,761 \$144,990 \$54,321 \$62,304 \$29,871 \$95,199 \$5,8428 \$82,101
492066 492080 492176 492177 492259 492262 492263 492264 492265 492268 492270 492272 492274 494449 495105 TOTAL 150071 150076 150077 150078 150081 150084 150088 150089 150091 150092 150093 150095	DELL TEL CO-OP - NM GTE SOUTHWEST INC-NM VALLEY TEL COOP - NM CON. WEST DBA GTE NM BACA VALLEY TEL CO NEW MEXICO (CONT.) ENMR TEL COOP INC-NM LA JICARITA RURAL LEACO RURAL TEL COOP TULAROSA BASIN TEL. WESTERN NEW MEXICO PENASCO VALLEY TEL ROOSEVELT CNTY RURAL CENTURYTEL SW-NM NAVAJO COMMUN-NM U S WEST, INC NM  NEW YORK ARMSTRONG TEL CO-NY FRONTIER-AUSABLE VAL BERKSHIRE TEL CORP CASSADAGA TEL COP CHAMPLAIN TEL CO CHAUTAUQUA & ERIE CHAZY & WESTPORT CITIZENS HAMMOND NY TACONIC TEL CORP CROWN POINT TEL CORP DELHI TEL CO DEPOSIT TEL CO EMPIRE TEL CORP FISHERS ISLAND TEL	\$208,225 \$0 \$268,842 \$0 \$190,945 \$1,551,803 \$217,217 \$323,933 \$327,209 \$1,221,168 \$911,934 \$285,721 \$422,147 \$0 \$0 \$7,008,888 \$222,642 \$0 \$44,879 \$40,153 \$234,461 \$0 \$251,525 \$612,900 \$76,685 \$302,077 \$124,327 \$377,389 \$6,708 \$222,107 \$365,131 \$20,795	\$177,060 \$0 \$193,212 \$0 \$214,164 \$1,523,844 \$214,116 \$424,476 \$382,392 \$1,369,596 \$850,860 \$275,676 \$472,224 \$0 \$0 \$0 \$50,700 \$39,948 \$215,628 \$0 \$268,296 \$574,116 \$215,088 \$246,696 \$118,272 \$376,944 \$23,604 \$231,348 \$325,080 \$13,068	\$178,872 \$0 \$195,192 \$216,360 \$1,539,420 \$216,300 \$428,820 \$386,304 \$1,383,600 \$859,560 \$277,498 \$477,048 \$0 \$51,216 \$40,356 \$217,836 \$217,836 \$217,836 \$217,836 \$217,984 \$217,284 \$217,284 \$217,284 \$217,284 \$217,284 \$217,284 \$217,284 \$217,284 \$217,284 \$217,284 \$217,284 \$217,284 \$217,284 \$217,284 \$217,284 \$217,284 \$219,216 \$119,484 \$233,712 \$328,404 \$13,200	\$44,718 \$0 \$48,798 \$0 \$54,090 \$384,855 \$54,075 \$107,205 \$96,576 \$345,900 \$214,890 \$69,624 \$119,262 \$0 \$0 \$112,804 \$10,089 \$54,459 \$0 \$67,761 \$144,996 \$54,321 \$62,304 \$29,871 \$95,199 \$5,961 \$58,428 \$82,101 \$3,300	\$44,718 \$0 \$48,798 \$0 \$54,090 \$384,855 \$54,075 \$107,205 \$96,576 \$345,900 \$214,890 \$69,624 \$119,262 \$0 \$0 \$1,701,579 \$40,407 \$0 \$12,804 \$10,089 \$54,459 \$0 \$67,761 \$144,996 \$54,321 \$62,304 \$29,871 \$95,199 \$5,961 \$58,428 \$82,101 \$33,300	\$44,718 \$0 \$44,798 \$0 \$54,090 \$384,855 \$54,075 \$107,205 \$96,576 \$345,900 \$214,890 \$69,624 \$119,262 \$0 \$0 \$119,262 \$0 \$1,701,579 \$40,407 \$0 \$12,804 \$10,089 \$54,459 \$0 \$67,761 \$144,996 \$54,321 \$62,304 \$29,871 \$95,199 \$5,961 \$58,428 \$82,101 \$33,300	\$44,718 \$0 \$48,798 \$0 \$54,090 \$384,855 \$54,075 \$107,205 \$96,576 \$345,900 \$214,890 \$69,624 \$119,262 \$0 \$0 \$11,701,579 \$40,407 \$0 \$12,804 \$10,089 \$54,459 \$0 \$67,761 \$144,996 \$54,321 \$62,304 \$54,321 \$62,304 \$59,871 \$95,199 \$5,961 \$58,428 \$82,101 \$3,300
492066 492080 492176 492177 492259  492262 492263 492264 492265 492268 492270 492272 492274 495105  TOTAL 150076 150077 150078 150078 150084 150084 150088 150089 150091 150093 150097	DELL TEL CO-OP - NM GTE SOUTHWEST INC-NM VALLEY TEL COOP - NM CON. WEST DBA GTE NM BACA VALLEY TEL CO NEW MEXICO (CONT.) ENMR TEL COOP INC-NM LA JICARITA RURAL LEACO RURAL TEL COOP TULAROSA BASIN TEL. WESTERN NEW MEXICO PENASCO VALLEY TEL ROOSEVELT CNTY RURAL CENTURYTEL SW-NM NAVAJO COMMUN-NM U S WEST, INC NM  NEW YORK ARMSTRONG TEL CO-NY FRONTIER-AUSABLE VAL BERKSHIRE TEL CORP CASSADAGA TEL CORP CHAMPLAIN TEL CO CHAUTAUQUA & ERIE CHAZY & WESTPORT CITIZENS HAMMOND NY TACONIC TEL CORP CROWN POINT TEL CORP DELHI TEL CO DEPOSIT TEL CO DUNKIRK & FREDONIA EDWARDS TEL CO EMPIRE TEL CORP FISHERS ISLAND TEL GERMANTOWN TEL CO	\$208,225 \$0 \$268,842 \$0 \$190,945 \$1,551,803 \$217,217 \$323,933 \$327,209 \$1,221,168 \$911,934 \$285,721 \$422,147 \$0 \$0 \$7,008,888 \$222,642 \$0 \$44,879 \$40,153 \$234,461 \$0 \$251,525 \$612,900 \$76,685 \$302,077 \$124,327 \$377,389 \$6,708 \$222,107 \$365,131 \$20,795 \$353,502	\$177,060 \$0 \$193,212 \$0 \$214,164 \$1,523,844 \$214,116 \$424,476 \$382,392 \$1,369,596 \$850,860 \$275,676 \$472,224 \$0 \$0 \$0 \$50,700 \$39,948 \$215,628 \$268,296 \$574,116 \$215,088 \$246,696 \$118,272 \$376,944 \$231,348 \$325,088 \$13,068 \$349,392	\$178,872 \$0 \$195,192 \$0 \$216,360 \$1,539,420 \$216,300 \$428,820 \$386,304 \$1,383,600 \$859,560 \$278,496 \$477,048 \$0 \$0 \$161,628 \$161,628 \$40,356 \$217,836 \$217,836 \$217,284 \$217,284 \$249,216 \$119,484 \$380,796 \$23,844 \$233,712 \$328,404 \$13,200 \$352,968	\$44,718 \$0 \$48,798 \$0 \$54,090 \$384,855 \$54,075 \$107,205 \$96,576 \$345,900 \$214,890 \$69,624 \$119,262 \$0 \$0 \$1,701,579 \$40,407 \$0 \$12,804 \$10,089 \$54,459 \$0 \$67,761 \$144,996 \$54,321 \$62,304 \$29,871 \$95,199 \$58,428 \$82,101 \$3,300 \$88,242	\$44,718 \$0 \$48,798 \$0 \$54,090 \$384,855 \$54,075 \$107,205 \$96,576 \$345,900 \$214,890 \$69,624 \$119,262 \$0 \$0 \$1,701,579 \$40,407 \$0 \$12,804 \$10,089 \$54,459 \$0 \$67,761 \$144,996 \$54,321 \$62,304 \$29,871 \$95,199 \$58,428 \$82,101 \$3,300 \$88,242	\$44,718 \$0 \$48,798 \$0 \$54,090 \$384,855 \$54,075 \$107,205 \$96,576 \$345,900 \$214,890 \$69,624 \$119,262 \$0 \$0 \$1,701,579 \$40,407 \$0 \$12,804 \$10,089 \$54,459 \$0 \$67,761 \$144,996 \$54,321 \$62,304 \$29,871 \$95,199 \$5,961 \$58,428 \$82,101 \$3,300 \$88,242	\$44,718 \$0 \$48,798 \$0 \$54,090 \$384,855 \$54,075 \$107,205 \$96,576 \$345,900 \$214,890 \$69,624 \$119,262 \$0 \$0 \$1,701,579 \$40,407 \$12,804 \$10,089 \$54,459 \$0 \$67,761 \$144,996 \$54,321 \$62,304 \$29,871 \$95,199 \$58,428 \$82,101 \$3,300 \$88,242
492066 492080 492176 492177 492259  492262 492263 492265 492265 492270 492272 492274 494449 495105  TOTAL 150071 150072 150073 150078 150079 150081 150084 150085 150088 150089 150091 150092 150093 150097 150099	DELL TEL CO-OP - NM GTE SOUTHWEST INC-NM VALLEY TEL COOP - NM CON. WEST DBA GTE NM BACA VALLEY TEL CO NEW MEXICO (CONT.) ENMR TEL COOP INC-NM LA JICARITA RURAL LEACO RURAL TEL COOP TULAROSA BASIN TEL. WESTERN NEW MEXICO PENASCO VALLEY TEL ROOSEVELT CNTY RURAL CENTURYTEL SW-NM NAVAJO COMMUN-NM U S WEST, INC NM  NEW YORK ARMSTRONG TEL CO-NY FRONTIER-AUSABLE VAL BERKSHIRE TEL CORP CASSADAGA TEL CORP CHAMPLAIN TEL CO CHAUTAUQUA & ERIE CHAZY & WESTPORT CITIZENS HAMMOND NY TACONIC TEL CORP CROWN POINT TEL CORP DELPOSIT TEL CO DUNKIRK & FREDONIA EDWARDS TEL CO EMPIRE TEL CORP FISHERS ISLAND TEL GERMANTOWN TEL CO HANCOCK TEL CO HANCOCK TEL CO HANCOCK TEL CO	\$208,225 \$0 \$268,842 \$0 \$190,945 \$1,551,803 \$217,217 \$323,933 \$327,209 \$1,221,168 \$911,934 \$285,721 \$422,147 \$0 \$0 \$7,008,888 \$222,642 \$0 \$44,879 \$40,153 \$234,461 \$234,461 \$251,525 \$612,900 \$76,685 \$302,077 \$124,327 \$377,389 \$6,708 \$222,107 \$365,131 \$20,795 \$353,502 \$136,163	\$177,060 \$0 \$193,212 \$0 \$214,164 \$1,523,844 \$214,116 \$424,476 \$382,392 \$1,369,596 \$850,860 \$275,676 \$472,224 \$0 \$0 \$0 \$50,700 \$39,948 \$215,628 \$0 \$268,296 \$574,116 \$215,088 \$246,696 \$118,272 \$376,944 \$231,348 \$325,080 \$13,068 \$349,392 \$130,812	\$178,872 \$0 \$195,192 \$0 \$216,360 \$216,300 \$428,820 \$386,304 \$1,383,600 \$859,560 \$278,496 \$477,048 \$0 \$0 \$161,628 \$0 \$51,216 \$40,356 \$217,836 \$217,836 \$217,836 \$217,284 \$217,284 \$249,216 \$119,484 \$380,796 \$23,844 \$233,712 \$328,404 \$13,200 \$352,968 \$132,156	\$44,718 \$0 \$48,798 \$0 \$54,090 \$384,855 \$54,075 \$107,205 \$96,576 \$345,900 \$214,890 \$69,624 \$119,262 \$0 \$0 \$1,701,579 \$40,407 \$0 \$12,804 \$110,089 \$54,459 \$67,761 \$144,996 \$54,321 \$62,304 \$29,871 \$95,199 \$5,961 \$58,428 \$82,101 \$33,000 \$88,242 \$33,039	\$44,718 \$0 \$48,798 \$0 \$54,090 \$384,855 \$54,075 \$107,205 \$96,576 \$345,900 \$214,890 \$69,624 \$119,262 \$0 \$0 \$1,701,579 \$40,407 \$0 \$12,804 \$110,089 \$54,459 \$67,761 \$144,996 \$54,321 \$62,304 \$29,871 \$95,199 \$5,961 \$58,428 \$82,101 \$33,000 \$88,242 \$33,039	\$44,718 \$0 \$48,798 \$0 \$54,090 \$384,855 \$54,075 \$107,205 \$96,576 \$345,900 \$214,890 \$69,624 \$119,262 \$0 \$0 \$1,701,579 \$40,407 \$0 \$12,804 \$110,089 \$54,459 \$67,761 \$144,996 \$54,321 \$62,304 \$29,871 \$95,199 \$5,961 \$58,428 \$82,101 \$3,300 \$88,242 \$33,039	\$44,718 \$0 \$48,798 \$0 \$54,090 \$384,855 \$54,075 \$107,205 \$96,576 \$345,900 \$214,890 \$69,624 \$119,262 \$0 \$0 \$1,701,579 \$40,407 \$0 \$12,804 \$110,089 \$54,459 \$67,761 \$144,996 \$54,321 \$62,304 \$29,871 \$95,199 \$5,961 \$58,428 \$82,101 \$3,300 \$88,242 \$33,039
492066 492080 492176 492177 492259  492262 492263 492264 492265 492268 492270 492272 492274 494449 495105  TOTAL 150071 150072 150073 150076 150077 150081 150084 150089 150091 150092 150093 150095 150097 150099 150100	DELL TEL CO-OP - NM GTE SOUTHWEST INC-NM VALLEY TEL COOP - NM CON. WEST DBA GTE NM BACA VALLEY TEL CO NEW MEXICO (CONT.) ENMR TEL COOP INC-NM LA JICARITA RURAL LEACO RURAL TEL COOP TULAROSA BASIN TEL. WESTERN NEW MEXICO PENASCO VALLEY TEL ROOSEVELT CNTY RURAL CENTURYTEL SW-NM NAVAJO COMMUN-NM U S WEST, INC NM  NEW YORK ARMSTRONG TEL CO-NY FRONTIER-AUSABLE VAL BERKSHIRE TEL CORP CASSADAGA TEL CORP CHAMPLAIN TEL CO CHAUTAUQUA & ERIE CHAZY & WESTPORT CITIZENS HAMMOND NY TACONIC TEL CORP CROWN POINT TEL CORP DELHI TEL CO DEPOSIT TEL CO DEPOSIT TEL CO EMPIRE TEL CORP FISHERS ISLAND TEL GERMANTOWN TEL CO HANCOCK TEL CO FRONTIER COMM OF NY	\$208,225 \$0 \$268,842 \$0 \$190,945 \$1,551,803 \$217,217 \$323,933 \$327,209 \$1,221,168 \$911,934 \$285,721 \$422,147 \$0 \$7,008,888 \$222,642 \$44,879 \$40,153 \$234,461 \$0 \$251,525 \$612,900 \$76,685 \$302,077 \$124,327 \$377,389 \$6,708 \$222,107 \$365,131 \$20,795 \$353,502 \$136,163 \$0	\$177,060 \$0 \$193,212 \$0 \$214,164 \$1,523,844 \$214,116 \$424,476 \$382,392 \$1,369,596 \$850,800 \$275,676 \$472,224 \$0 \$0 \$0 \$50,700 \$39,948 \$215,628 \$0 \$268,296 \$574,116 \$215,088 \$246,696 \$118,272 \$376,944 \$23,604 \$231,348 \$325,080 \$13,068 \$349,392 \$130,812 \$0	\$178,872 \$0 \$195,192 \$0 \$216,360 \$11,539,420 \$216,300 \$428,820 \$386,304 \$1,383,600 \$278,496 \$477,048 \$0 \$0 \$161,628 \$0 \$51,216 \$40,356 \$217,836 \$217,836 \$217,944 \$217,284 \$217,284 \$217,284 \$217,284 \$249,216 \$119,484 \$380,796 \$233,712 \$328,404 \$13,200 \$352,968 \$132,156 \$0	\$44,718 \$0 \$48,798 \$0 \$54,090 \$384,855 \$54,075 \$107,205 \$96,576 \$345,900 \$214,890 \$69,624 \$119,262 \$0 \$0 \$11,701,579 \$40,407 \$0 \$12,804 \$110,089 \$54,459 \$0 \$67,761 \$144,996 \$54,321 \$62,304 \$29,871 \$95,199 \$5,961 \$58,428 \$82,101 \$33,300 \$88,242 \$33,039 \$0	\$44,718 \$0 \$48,798 \$0 \$54,090 \$384,855 \$54,075 \$107,205 \$96,576 \$345,900 \$214,890 \$69,624 \$119,262 \$0 \$0 \$11,701,579 \$40,407 \$0 \$12,804 \$110,089 \$54,459 \$0 \$67,761 \$144,996 \$54,321 \$62,304 \$29,871 \$95,199 \$5,961 \$58,428 \$82,101 \$33,300 \$88,242 \$33,039 \$0	\$44,718 \$0 \$48,798 \$0 \$54,090 \$384,855 \$54,075 \$107,205 \$96,576 \$345,900 \$214,890 \$69,624 \$119,262 \$0 \$0 \$1,701,579 \$40,407 \$0 \$12,804 \$110,089 \$54,459 \$0 \$67,761 \$144,996 \$54,321 \$62,304 \$29,871 \$95,199 \$5,961 \$58,428 \$82,101 \$3,300 \$88,242 \$33,039 \$0	\$44,718 \$0 \$48,798 \$384,855 \$54,075 \$107,205 \$96,576 \$345,900 \$214,890 \$69,624 \$119,262 \$0 \$0 \$11,701,579 \$40,407 \$0 \$12,804 \$10,089 \$54,459 \$0 \$67,761 \$144,961 \$144
492066 492080 492176 492177 492259  492262 492263 492264 492265 492268 492270 492272 492274 494449 495105  TOTAL 150073 150076 150077 150081 150081 150084 150089 150091 150092 150093 150097 150099 150100 150104	DELL TEL CO-OP - NM GTE SOUTHWEST INC-NM VALLEY TEL COOP - NM CON. WEST DBA GTE NM BACA VALLEY TEL CO NEW MEXICO (CONT.) ENMR TEL COOP INC-NM LA JICARITA RURAL LEACO RURAL TEL COOP TULAROSA BASIN TEL. WESTERN NEW MEXICO PENASCO VALLEY TEL ROOSEVELT CNTY RURAL CENTURYTEL SW-NM NAVAJO COMMUN-NM U S WEST, INC NM  NEW YORK ARMSTRONG TEL CO-NY FRONTIER-AUSABLE VAL BERKSHIRE TEL CORP CASSADAGA TEL COP CHAMPLAIN TEL CO CHAUTAUQUA & ERIE CHAZY & WESTPORT CITIZENS HAMMOND NY TACONIC TEL CORP CROWN POINT TEL CORP DELHI TEL CO DUNKIRK & FREDONIA EDWARDS TEL CO EMPIRE TEL CORP ISHERS ISLAND TEL GERMANTOWN TEL CO HANCOCK TEL CO FRONTIER COMM OF NY MARGARETVILLE TEL CO FRONTIER COMM OF NY MARGARETVILLE TEL CO	\$208,225 \$0 \$268,842 \$0 \$190,945 \$1,551,803 \$217,217 \$323,933 \$327,209 \$1,221,168 \$911,934 \$285,721 \$422,147 \$0 \$0 \$7,008,888 \$222,642 \$0 \$44,879 \$40,153 \$234,461 \$0 \$251,525 \$612,900 \$76,685 \$302,077 \$124,327 \$377,389 \$6,708 \$222,107 \$365,131 \$20,795 \$353,502 \$136,163 \$0 \$213,463	\$177,060 \$0 \$193,212 \$0 \$214,164 \$1,523,844 \$214,116 \$424,476 \$382,392 \$1,369,596 \$850,860 \$275,676 \$472,224 \$0 \$0 \$50,700 \$39,948 \$215,628 \$0 \$268,296 \$574,116 \$215,088 \$246,696 \$118,272 \$376,944 \$23,604 \$231,348 \$325,080 \$130,68 \$349,392 \$130,812 \$0 \$0 \$171,672	\$178,872 \$0 \$195,192 \$216,360 \$1,539,420 \$216,300 \$428,820 \$386,304 \$1,383,600 \$278,496 \$477,048 \$0 \$0 \$51,216 \$40,356 \$217,836 \$217,836 \$217,836 \$217,284 \$217,284 \$249,216 \$119,484 \$380,796 \$23,844 \$233,712 \$328,404 \$13,200 \$352,968 \$132,156 \$0 \$173,424	\$44,718 \$0 \$48,798 \$0 \$54,090 \$384,855 \$54,075 \$107,205 \$96,576 \$345,900 \$214,890 \$69,624 \$119,262 \$0 \$0 \$1,701,579 \$40,407 \$0 \$12,804 \$10,089 \$54,459 \$0 \$67,761 \$144,996 \$54,321 \$62,304 \$29,871 \$95,199 \$5,961 \$58,428 \$82,101 \$3,300 \$88,242 \$33,039 \$0 \$43,356	\$44,718 \$0 \$48,798 \$0 \$54,090 \$384,855 \$54,075 \$107,205 \$96,576 \$345,900 \$214,890 \$69,624 \$119,262 \$0 \$0 \$1,701,579 \$40,407 \$0 \$12,804 \$10,089 \$54,459 \$0 \$67,761 \$144,996 \$54,321 \$62,304 \$29,871 \$95,199 \$5,961 \$58,428 \$82,101 \$3,300 \$88,242 \$33,039 \$0 \$43,356	\$44,718 \$0 \$48,798 \$0 \$54,090 \$384,855 \$54,075 \$107,205 \$96,576 \$345,900 \$214,890 \$69,624 \$119,262 \$0 \$0 \$1,701,579 \$40,407 \$0 \$12,804 \$10,089 \$54,459 \$0 \$67,761 \$144,996 \$54,321 \$62,304 \$29,871 \$95,199 \$5,961 \$58,428 \$82,101 \$3,300 \$88,242 \$33,039 \$0 \$43,356	\$44,718 \$0 \$48,798 \$384,855 \$54,075 \$107,205 \$96,576 \$345,900 \$214,890 \$69,624 \$119,262 \$0 \$0 \$11,701,579 \$40,407 \$0 \$12,804 \$10,089 \$54,459 \$0 \$67,761 \$144,996 \$54,321 \$62,304 \$29,871 \$95,199 \$5,841 \$82,101 \$33,300 \$88,242 \$33,039 \$0 \$43,356
492066 492080 492176 492177 492259  492262 492263 492264 492265 492272 492274 494449 495105  TOTAL 150071 150072 150073 150076 150077 150081 150084 150088 150089 150091 150092 150093 150097 150099 150100 150100 150100	DELL TEL CO-OP - NM GTE SOUTHWEST INC-NM VALLEY TEL COOP - NM CON. WEST DBA GTE NM BACA VALLEY TEL CO NEW MEXICO (CONT.) ENMR TEL COOP INC-NM LA JICARITA RURAL LEACO RURAL TEL COOP TULAROSA BASIN TEL. WESTERN NEW MEXICO PENASCO VALLEY TEL ROOSEVELT CNTY RURAL CENTURYTEL SW-NM NAVAJO COMMUN-NM U S WEST, INC NM  NEW YORK ARMSTRONG TEL CO-NY FRONTIER-AUSABLE VAL BERKSHIRE TEL CORP CASSADAGA TEL COP CHAUTAUQUA & ERIE CHAZY & WESTPORT CITIZENS HAMMOND NY TACONIC TEL CORP DELHI TEL CO DEPOSIT TEL CO DUNKIRK & FREDONIA EDWARDS TEL COP FISHERS ISLAND TEL GERMANTOWN TEL CO HANCOCK TEL CO PRONTIER TEL CO HANCOCK TEL CO HANCOCK TEL CO HANCOCK TEL CO HANCOCK TEL CO PRONTIER TEL CO MIDDLEBURGH TEL CO MIDDLEBURGH TEL CO	\$208,225 \$0 \$268,842 \$0 \$190,945 \$1,551,803 \$217,217 \$323,933 \$327,209 \$1,221,168 \$911,934 \$285,721 \$422,147 \$0 \$0 \$7,008,888 \$222,642 \$0 \$44,879 \$40,153 \$234,461 \$0 \$251,525 \$612,900 \$76,685 \$302,077 \$124,327 \$377,389 \$6,708 \$222,107 \$365,131 \$20,795 \$353,502 \$136,163 \$213,463 \$213,463 \$240,665	\$177,060 \$0 \$193,212 \$0 \$214,164 \$1,523,844 \$214,116 \$424,476 \$382,392 \$1,369,596 \$850,860 \$275,676 \$472,224 \$0 \$0 \$0 \$6,737,412 \$159,996 \$50,700 \$39,948 \$215,628 \$0 \$268,296 \$574,116 \$215,088 \$246,696 \$118,272 \$376,944 \$231,348 \$325,080 \$13,068 \$349,392 \$130,812 \$171,672 \$241,200	\$178,872 \$0 \$195,192 \$216,360 \$1,539,420 \$216,300 \$428,820 \$386,304 \$1,383,600 \$859,560 \$278,496 \$477,048 \$0 \$161,628 \$0 \$51,216 \$40,356 \$217,836 \$217,836 \$217,836 \$217,836 \$217,284 \$249,216 \$119,484 \$380,796 \$23,844 \$249,216 \$119,484 \$380,796 \$23,844 \$217,284 \$249,216 \$119,484 \$380,796 \$23,844 \$217,284 \$249,216 \$119,484 \$380,796 \$23,844 \$217,284 \$249,216 \$119,484 \$380,796 \$23,844 \$233,712 \$328,404 \$13,200 \$352,968 \$132,156 \$0 \$0 \$173,424 \$243,672	\$44,718 \$0 \$48,798 \$0 \$54,090 \$384,855 \$54,075 \$107,205 \$96,576 \$345,900 \$214,890 \$69,624 \$119,262 \$0 \$0 \$112,804 \$10,089 \$54,459 \$0 \$67,761 \$144,996 \$54,321 \$62,304 \$29,871 \$95,199 \$5,961 \$58,428 \$82,101 \$3,300 \$88,242 \$33,039 \$0 \$43,356 \$60,918	\$44,718 \$0 \$48,798 \$0 \$54,090 \$384,855 \$54,075 \$107,205 \$96,576 \$345,900 \$214,890 \$69,624 \$119,262 \$0 \$0 \$112,804 \$110,804 \$10,809 \$54,459 \$0 \$67,761 \$144,996 \$54,321 \$62,304 \$29,871 \$95,199 \$5,961 \$58,428 \$82,101 \$3,300 \$88,242 \$33,039 \$0 \$43,356 \$60,918	\$44,718 \$0 \$48,798 \$0 \$54,090 \$384,855 \$54,075 \$107,205 \$96,576 \$345,900 \$214,890 \$69,624 \$119,262 \$0 \$0 \$1,701,579 \$40,407 \$0 \$12,804 \$10,089 \$54,459 \$0 \$67,761 \$144,996 \$54,321 \$62,304 \$29,871 \$95,199 \$5,961 \$58,428 \$82,101 \$33,000 \$88,242 \$33,039 \$43,356 \$60,918	\$44,718 \$0 \$48,798 \$0 \$54,090 \$384,855 \$54,075 \$107,205 \$96,576 \$345,900 \$214,890 \$69,624 \$119,262 \$0 \$0 \$1,701,579 \$40,407 \$0 \$12,804 \$10,089 \$54,459 \$0 \$67,761 \$144,996 \$54,321 \$62,304 \$29,871 \$95,199 \$5,961 \$58,428 \$82,101 \$33,000 \$88,242 \$33,039 \$43,356 \$60,918
492066 492080 492176 492177 492259  492262 492263 492265 492265 492265 492272 492274 494449 495105  TOTAL 150071 150078 150078 150079 150081 150084 150085 150088 150089 150091 150092 150093 150095 150097 150099 150100 150104 150105	DELL TEL CO-OP - NM GTE SOUTHWEST INC-NM VALLEY TEL COOP - NM CON. WEST DBA GTE NM BACA VALLEY TEL CO NEW MEXICO (CONT.) ENMR TEL COOP INC-NM LA JICARITA RURAL LEACO RURAL TEL COOP TULAROSA BASIN TEL. WESTERN NEW MEXICO PENASCO VALLEY TEL ROOSEVELT CNTY RURAL CENTURYTEL SW-NM NAVAJO COMMUN-NM U S WEST, INC NM  NEW YORK ARMSTRONG TEL CO-NY FRONTIER-AUSABLE VAL BERKSHIRE TEL CORP CASSADAGA TEL COP CHAMPLAIN TEL CO CHAUTAUQUA & ERIE CHAZY & WESTPORT CITIZENS HAMMOND NY TACONIC TEL CORP CROWN POINT TEL CORP DELHI TEL CO DUNKIRK & FREDONIA EDWARDS TEL CO EMPIRE TEL CORP ISHERS ISLAND TEL GERMANTOWN TEL CO HANCOCK TEL CO FRONTIER COMM OF NY MARGARETVILLE TEL CO FRONTIER COMM OF NY MARGARETVILLE TEL CO	\$208,225 \$0 \$268,842 \$0 \$190,945 \$1,551,803 \$217,217 \$323,933 \$327,209 \$1,221,168 \$911,934 \$285,721 \$422,147 \$0 \$0 \$7,008,888 \$222,642 \$0 \$44,879 \$40,153 \$234,461 \$0 \$251,525 \$612,900 \$76,685 \$302,077 \$124,327 \$377,389 \$6,708 \$222,107 \$365,131 \$20,795 \$353,502 \$136,163 \$0 \$213,463	\$177,060 \$0 \$193,212 \$0 \$214,164 \$1,523,844 \$214,116 \$424,476 \$382,392 \$1,369,596 \$850,860 \$275,676 \$472,224 \$0 \$0 \$50,700 \$39,948 \$215,628 \$0 \$268,296 \$574,116 \$215,088 \$246,696 \$118,272 \$376,944 \$23,604 \$231,348 \$325,080 \$130,68 \$349,392 \$130,812 \$0 \$0 \$171,672	\$178,872 \$0 \$195,192 \$216,360 \$1,539,420 \$216,300 \$428,820 \$386,304 \$1,383,600 \$278,496 \$477,048 \$0 \$0 \$51,216 \$40,356 \$217,836 \$217,836 \$217,836 \$217,284 \$217,284 \$249,216 \$119,484 \$380,796 \$23,844 \$233,712 \$328,404 \$13,200 \$352,968 \$132,156 \$0 \$173,424	\$44,718 \$0 \$48,798 \$0 \$54,090 \$384,855 \$54,075 \$107,205 \$96,576 \$345,900 \$214,890 \$69,624 \$119,262 \$0 \$0 \$1,701,579 \$40,407 \$0 \$12,804 \$10,089 \$54,459 \$0 \$67,761 \$144,996 \$54,321 \$62,304 \$29,871 \$95,199 \$5,961 \$58,428 \$82,101 \$3,300 \$88,242 \$33,039 \$0 \$43,356	\$44,718 \$0 \$48,798 \$0 \$54,090 \$384,855 \$54,075 \$107,205 \$96,576 \$345,900 \$214,890 \$69,624 \$119,262 \$0 \$0 \$1,701,579 \$40,407 \$0 \$12,804 \$10,089 \$54,459 \$0 \$67,761 \$144,996 \$54,321 \$62,304 \$29,871 \$95,199 \$5,961 \$58,428 \$82,101 \$3,300 \$88,242 \$33,039 \$0 \$43,356	\$44,718 \$0 \$48,798 \$0 \$54,090 \$384,855 \$54,075 \$107,205 \$96,576 \$345,900 \$214,890 \$69,624 \$119,262 \$0 \$0 \$1,701,579 \$40,407 \$0 \$12,804 \$10,089 \$54,459 \$0 \$67,761 \$144,996 \$54,321 \$62,304 \$29,871 \$95,199 \$5,961 \$58,428 \$82,101 \$3,300 \$88,242 \$33,039 \$0 \$43,356	\$44,718 \$0 \$48,798 \$384,855 \$54,075 \$107,205 \$96,576 \$345,900 \$214,890 \$69,624 \$119,262 \$0 \$0 \$11,701,579 \$40,407 \$0 \$12,804 \$10,089 \$54,459 \$0 \$67,761 \$144,996 \$54,321 \$62,304 \$29,871 \$95,199 \$6,199 \$6,19

Table 3.13 Long Term Support Payment Projections by Study Area

Study Area	_	1998	1999	2000	2000	2000	2000	2000
ID Code	Study Area Name	Total	Total	Total	1st Quarter	2nd Quarter	3rd Quarter	4th Quarter
450400	NICHOLVILLE TEL CO	£404.707	£400,000	£444 400	£400 507	£400 507	¢400 507	£400 507
	NICHOLVILLE TEL CO	\$464,707	\$409,920	\$414,108	\$103,527	\$103,527	\$103,527	\$103,527
	ALLTEL NY-JAMESTOWN OGDEN TEL CO	\$0 \$0	\$0 \$0	\$0 \$0	\$0 \$0	\$0 \$0	\$0 \$0	\$0 \$0
	ONEIDA COUNTY RURAL						-	
	ONTARIO TEL CO	\$446,029 \$117,835	\$396,504 \$114,780	\$400,560 \$115,956	\$100,140 \$28,989	\$100,140 \$28,989	\$100,140 \$28,989	\$100,140 \$28,989
	ALLTEL NY-RED JACKET	\$117,635	\$114,780	\$115,950	\$20,969	\$20,969	\$28,989	\$20,969
	ORISKANY FALLS TEL	\$25,507	\$29,232	\$29,532	\$7,383	\$7,383	\$7,383	\$7,383
	PATTERSONVILLE TEL	\$33,685	\$33,156	\$33,492	\$8,373	\$8,373	\$8,373	\$8,373
	PORT BYRON TEL CO	\$396,925	\$400,800	\$404,904	\$101,226	\$101,226	\$101,226	\$6,373 \$101,226
	FRONTIER-ROCHESTER	\$390,925	\$400,800	\$404,904	\$101,226	\$101,220	\$101,228	\$101,220
	FRONTIER-ROCHESTER FRONTIER-SENECA GORH	\$0 \$0	\$0 \$0	\$0 \$0	\$0 \$0	\$0 \$0	\$0 \$0	\$0 \$0
	STATE TEL CO	\$246,239	\$240,204	\$242,664	\$60,666	\$60,666	\$60,666	\$60,666
	FRONTIER-SYLVAN LAKE	\$240,239	\$240,204	\$242,004	\$00,000	\$00,000	\$00,000	\$00,000
	TOWNSHIP TEL CO	\$170,814	\$185,796	\$187,692	\$46,923	\$46,923	\$46,923	\$46,923
	TRUMANSBURG HOME TEL	\$232,039	\$212,340	\$214,512	\$53,628	\$53,628	\$53,628	\$53,628
	VERNON TEL CO	\$57,468	\$61,200	\$61,824	\$15,456	\$15,456	\$15,456	\$15,456
	WARWICK VALLEY-NY		\$01,200	\$01,824	\$15,456	\$15,450	\$15,456	\$15,450
	CITIZENS TELECOM-NY	\$0 \$0	\$0 \$0					\$0 \$0
		\$0		\$0 \$0	\$0 \$0	\$0	\$0 \$0	
	CITIZENS-RED HOOK	\$0 \$0	\$0 \$0	\$0 \$0	\$0 \$0	\$0 \$0	\$0 \$0	\$0 \$0
	CITIZENS-WEST. CNTY	\$0 \$0	\$0 \$0					\$0 \$0
155130	NEW YORK TEL CO	\$0	\$0	\$0	\$0	\$0	\$0	\$0
TOTAL	NORTH CAROLINA	\$13,015,756	\$11,931,264	\$12,053,268	\$3,013,317	\$3,013,317	\$3,013,317	\$3,013,317
	ATLANTIC MEMBERSHIP	\$13,015,756	\$11,931,264	\$12,053,268	\$3,013,317	\$3,013,317	\$3,013,317	\$3,013,317
	BARNARDSVILLE TEL CO	\$188,904 \$124,507	\$138,348	\$139,764	\$34,941	\$34,941	\$34,941	\$34,941
	CAROLINA TEL & TEL	\$124,507	\$130,340 \$0	\$139,764	\$34,941 \$0	\$34,941 \$0	\$34,941 \$0	
	CENTEL OF NC	\$0 \$0	\$0 \$0	\$0 \$0	\$0 \$0	\$0 \$0	\$0 \$0	\$0 \$0
	CITIZENS TEL CO	\$1,009,015	\$0 \$1,173,036	\$0 \$1,185,036	\$296,259	\$296,259	\$0 \$296,259	\$296,259
	CONCORD TEL CO	\$1,009,015	\$1,173,036	\$1,165,036	\$310,656	\$310,656	\$296,259 \$310,656	\$296,259 \$310,656
	ALLTEL CAROLINA-NO	\$1,051,554	\$1,230,048 \$344,532	\$1,242,624	\$310,656	\$310,656	\$310,656	\$310,656 \$87,015
	ELLERBE TEL CO	\$63,115	\$56,184	\$56.760	\$14,190	\$14,190	\$14,190	\$14,190
	GTE SOUTH INC - NC	\$03,113	\$30,184	\$30,760	\$14,190	\$14,190	\$14,190	\$14,190
	LEXCOM TELEPHONE CO.		* -		\$475,917		\$475,917	\$475,917
	MEBTEL, INC.	\$1,639,879	\$1,884,396 \$178,524	\$1,903,668		\$475,917	\$475,917 \$45,087	\$475,917 \$45,087
		\$188,435	\$178,524	\$180,348	\$45,087	\$45,087		
	NORTH STATE TEL CO	\$2,318,701 \$20,286	\$2,389,956 \$20,076	\$2,414,388 \$20,280	\$603,597 \$5,070	\$603,597 \$5,070	\$603,597 \$5,070	\$603,597 \$5,070
	PINEVILLE TEL CO NORTH CAROLINA (CONT.)	\$20,200	\$20,076	\$20,200	\$5,070	\$5,070	\$5,070	\$5,070
	RANDOLPH TEL CO	\$113,718	\$110,604	\$111,732	\$27,933	\$27,933	\$27,933	\$27,933
	RANDOLPH MEMBERSHIP	\$361,715	\$355,932	\$359,568	\$89,892	\$89,892	\$89,892	\$89,892
	PIEDMONT MEMBERSHIP	\$104,191	\$101,784	\$102,828	\$25,707	\$25,707	\$25,707	\$25,707
	SALUDA MOUNTAIN TEL	\$155,611	\$153,816	\$155,388	\$38,847	\$38,847	\$38,847	\$38,847
	SERVICE TEL CO	\$24,852	\$23,832	\$24,072	\$6,018	\$6,018	\$6,018	\$6,018
	SKYLINE MEMBERSHIP	\$865,733	\$854,748	\$863,484	\$215,871	\$215,871	\$215,871	\$215,871
	STAR MEMBERSHIP CORP	\$724,981	\$704,088	\$711,288	\$177,822	\$177,822	\$177,822	\$177,822
	SURRY MEMBERSHIP	\$431,262	\$422,508	\$426,828	\$106,707	\$106,707	\$106,707	\$177,622
	TRI COUNTY TEL MEMBR	\$127,337	\$124,080	\$125,352	\$31,338	\$31,338	\$31,338	\$31,338
	CONTEL NC DBA GTE NC	\$127,337	\$124,080	\$125,552	\$0 \$0	\$0 \$0	\$31,338 \$0	\$31,330 \$0
	WILKES MEMBERSHIP	\$882,535	\$809,184	\$817,464	\$204,366	\$204,366	\$204,366	\$204,366
	YADKIN VALLEY TEL	\$876,919	\$855,588	\$864,336	\$204,300	\$216,084	\$216,084	\$204,300
	SOUTHERN BELL-NC	\$070,919	\$000,088	\$004,330 \$0	\$210,084	\$210,084	\$210,084	\$210,064
233193	SOUTHERN BELL-NO	Φ0	Φ0	ΦΟ	ΦΟ	Φ0	Φ0	Φ0
TOTAL	NORTH DAKOTA	\$5,440,606	\$5,921,508	\$5,982,072	\$1,495,518	\$1,495,518	\$1,495,518	\$1,495,518
	NORTH DAKOTA TEL CO	\$185,424	\$405,924	\$410,076	\$102,519	\$102,519	\$102,519	\$102,519
	WOLVERTON TEL CO	\$24,367	\$23,868	\$24,108	\$6,027	\$6,027	\$6,027	\$6,027
	ABSARAKA COOP TEL CO	\$7,007	\$6,804	\$6,876	\$1,719	\$1,719	\$1,719	\$1,719
	BEK COMM. COOP.	\$580,445	\$636,804	\$643,320	\$160,830	\$160,830	\$160,830	\$160,830
	CONSOLIDATED COOP	\$815,526	\$784,668	\$792,696	\$198,174	\$198,174	\$198,174	\$198,174
	DAKOTA CENTRAL COOP	\$356,719	\$434.856	\$439.308	\$199,174	\$109,827	\$109,827	\$190,174
	DICKEY RURAL COOP	\$417,936	\$406,884	\$411,048	\$109,827	\$109,827	\$103,827	\$109,027
	POLAR TELECOMM.	\$69,618	\$67,992	\$68,688	\$17,172	\$17,172	\$17,172	\$102,702
	GRIGGS COUNTY TEL CO	\$63,924	\$62,160	\$62,796	\$15,699	\$15,699	\$17,172 \$15,699	\$17,172
	INTER-COMMUNITY TEL	\$139,279	\$202,692	\$204,768	\$51,192	\$51,192	\$51,192	\$51,192
	MIDSTATE TEL CO	\$83,227	\$64,848	\$65,508	\$16,377	\$16,377	\$16,377	\$16,377
				\$31,356	\$7,839	\$7,839	\$7,839	\$7,839
	MOORE & LIBERTY TEI	\$32 101	\$31 044		Ψ,,000		ψ.,000	
00.020	MOORE & LIBERTY TEL NOONAN FARMERS TEL	\$32,101 \$13.753	\$31,044 \$12.828		\$3 240		\$3 240	\$3 240
381625	NOONAN FARMERS TEL	\$13,753	\$12,828	\$12,960	\$3,240 \$51.333	\$3,240	\$3,240 \$51.333	\$3,240 \$51.333
	NOONAN FARMERS TEL NORTHWEST COMM COOP	\$13,753 \$210,349	\$12,828 \$203,256	\$12,960 \$205,332	\$51,333	\$3,240 \$51,333	\$51,333	\$51,333
381630	NOONAN FARMERS TEL NORTHWEST COMM COOP POLAR COMM MUT AID	\$13,753 \$210,349 \$223,999	\$12,828 \$203,256 \$205,092	\$12,960 \$205,332 \$207,192	\$51,333 \$51,798	\$3,240 \$51,333 \$51,798	\$51,333 \$51,798	\$51,333 \$51,798
381630 381631	NOONAN FARMERS TEL NORTHWEST COMM COOP POLAR COMM MUT AID RED RIVER RURAL TEL	\$13,753 \$210,349 \$223,999 \$122,538	\$12,828 \$203,256 \$205,092 \$136,632	\$12,960 \$205,332 \$207,192 \$138,024	\$51,333 \$51,798 \$34,506	\$3,240 \$51,333 \$51,798 \$34,506	\$51,333 \$51,798 \$34,506	\$51,333 \$51,798 \$34,506
381630 381631 381632	NOONAN FARMERS TEL NORTHWEST COMM COOP POLAR COMM MUT AID RED RIVER RURAL TEL RESERVATION TEL COOP	\$13,753 \$210,349 \$223,999 \$122,538 \$297,762	\$12,828 \$203,256 \$205,092 \$136,632 \$334,980	\$12,960 \$205,332 \$207,192 \$138,024 \$338,400	\$51,333 \$51,798 \$34,506 \$84,600	\$3,240 \$51,333 \$51,798 \$34,506 \$84,600	\$51,333 \$51,798 \$34,506 \$84,600	\$51,333 \$51,798 \$34,506 \$84,600
381630 381631 381632 381636	NOONAN FARMERS TEL NORTHWEST COMM COOP POLAR COMM MUT AID RED RIVER RURAL TEL RESERVATION TEL COOP UNITED TEL MUTUAL	\$13,753 \$210,349 \$223,999 \$122,538 \$297,762 \$179,982	\$12,828 \$203,256 \$205,092 \$136,632 \$334,980 \$176,196	\$12,960 \$205,332 \$207,192 \$138,024 \$338,400 \$177,996	\$51,333 \$51,798 \$34,506 \$84,600 \$44,499	\$3,240 \$51,333 \$51,798 \$34,506 \$84,600 \$44,499	\$51,333 \$51,798 \$34,506 \$84,600 \$44,499	\$51,333 \$51,798 \$34,506 \$84,600 \$44,499
381630 381631 381632 381636 381637	NOONAN FARMERS TEL NORTHWEST COMM COOP POLAR COMM MUT AID RED RIVER RURAL TEL RESERVATION TEL COOP UNITED TEL MUTUAL W. RIVER TELECOM.	\$13,753 \$210,349 \$223,999 \$122,538 \$297,762 \$179,982 \$846,037	\$12,828 \$203,256 \$205,092 \$136,632 \$334,980 \$176,196 \$831,468	\$12,960 \$205,332 \$207,192 \$138,024 \$338,400 \$177,996 \$839,976	\$51,333 \$51,798 \$34,506 \$84,600 \$44,499 \$209,994	\$3,240 \$51,333 \$51,798 \$34,506 \$84,600 \$44,499 \$209,994	\$51,333 \$51,798 \$34,506 \$84,600 \$44,499 \$209,994	\$51,333 \$51,798 \$34,506 \$84,600 \$44,499 \$209,994
381630 381631 381632 381636 381637 381638	NOONAN FARMERS TEL NORTHWEST COMM COOP POLAR COMM MUT AID RED RIVER RURAL TEL RESERVATION TEL COOP UNITED TEL MUTUAL W. RIVER TELECOM. MIDSTATE COMM.	\$13,753 \$210,349 \$223,999 \$122,538 \$297,762 \$179,982 \$846,037 \$35,946	\$12,828 \$203,256 \$205,092 \$136,632 \$334,980 \$176,196 \$831,468 \$23,184	\$12,960 \$205,332 \$207,192 \$138,024 \$338,400 \$177,996 \$839,976 \$23,424	\$51,333 \$51,798 \$34,506 \$84,600 \$44,499 \$209,994 \$5,856	\$3,240 \$51,333 \$51,798 \$34,506 \$84,600 \$44,499 \$209,994 \$5,856	\$51,333 \$51,798 \$34,506 \$84,600 \$44,499 \$209,994 \$5,856	\$51,333 \$51,798 \$34,506 \$84,600 \$44,499 \$209,994 \$5,856
381630 381631 381632 381636 381637 381638 382247	NOONAN FARMERS TEL NORTHWEST COMM COOP POLAR COMM MUT AID RED RIVER RURAL TEL RESERVATION TEL COOP UNITED TEL MUTUAL W. RIVER TELECOM. MIDSTATE COMM. NEMONT TEL COOP - ND	\$13,753 \$210,349 \$223,999 \$122,538 \$297,762 \$179,982 \$846,037 \$35,946 \$26,999	\$12,828 \$203,256 \$205,092 \$136,632 \$334,980 \$176,196 \$831,468 \$23,184 \$26,256	\$12,960 \$205,332 \$207,192 \$138,024 \$338,400 \$177,996 \$839,976 \$23,424 \$26,520	\$51,333 \$51,798 \$34,506 \$84,600 \$44,499 \$209,994 \$5,856 \$6,630	\$3,240 \$51,333 \$51,798 \$34,506 \$84,600 \$44,499 \$209,994 \$5,856 \$6,630	\$51,333 \$51,798 \$34,506 \$84,600 \$44,499 \$209,994 \$5,856 \$6,630	\$51,333 \$51,798 \$34,506 \$84,600 \$44,499 \$209,994 \$5,856 \$6,630
381630 381631 381632 381636 381637 381638 382247 383303	NOONAN FARMERS TEL NORTHWEST COMM COOP POLAR COMM MUT AID RED RIVER RURAL TEL RESERVATION TEL COOP UNITED TEL MUTUAL W. RIVER TELECOM. MIDSTATE COMM. NEMONT TEL COOP - ND SRT COMMUNICATIONS	\$13,753 \$210,349 \$223,999 \$122,538 \$297,762 \$179,982 \$846,037 \$35,946 \$26,999 \$707,666	\$12,828 \$203,256 \$205,092 \$136,632 \$334,980 \$176,196 \$831,468 \$23,184 \$26,256 \$843,072	\$12,960 \$205,332 \$207,192 \$138,024 \$338,400 \$177,996 \$839,976 \$23,424 \$26,520 \$851,700	\$51,333 \$51,798 \$34,506 \$84,600 \$44,499 \$209,994 \$5,856 \$6,630 \$212,925	\$3,240 \$51,333 \$51,798 \$34,506 \$84,600 \$44,499 \$209,994 \$5,856 \$6,630 \$212,925	\$51,333 \$51,798 \$34,506 \$84,600 \$44,499 \$209,994 \$5,856 \$6,630 \$212,925	\$51,333 \$51,798 \$34,506 \$84,600 \$44,499 \$209,994 \$5,856 \$6,630 \$212,925
381630 381631 381632 381636 381637 381638 382247 383303	NOONAN FARMERS TEL NORTHWEST COMM COOP POLAR COMM MUT AID RED RIVER RURAL TEL RESERVATION TEL COOP UNITED TEL MUTUAL W. RIVER TELECOM. MIDSTATE COMM. NEMONT TEL COOP - ND	\$13,753 \$210,349 \$223,999 \$122,538 \$297,762 \$179,982 \$846,037 \$35,946 \$26,999	\$12,828 \$203,256 \$205,092 \$136,632 \$334,980 \$176,196 \$831,468 \$23,184 \$26,256	\$12,960 \$205,332 \$207,192 \$138,024 \$338,400 \$177,996 \$839,976 \$23,424 \$26,520	\$51,333 \$51,798 \$34,506 \$84,600 \$44,499 \$209,994 \$5,856 \$6,630	\$3,240 \$51,333 \$51,798 \$34,506 \$84,600 \$44,499 \$209,994 \$5,856 \$6,630	\$51,333 \$51,798 \$34,506 \$84,600 \$44,499 \$209,994 \$5,856 \$6,630	\$51,333 \$51,798 \$34,506 \$84,600 \$44,498 \$209,994 \$5,856 \$6,630 \$212,925
381630 381631 381632 381636 381637 381638 382247 383303 385144	NOONAN FARMERS TEL NORTHWEST COMM COOP POLAR COMM MUT AID RED RIVER RURAL TEL RESERVATION TEL COOP UNITED TEL MUTUAL W. RIVER TELECOM. MIDSTATE COMM. NEMONT TEL COOP - ND SRT COMMUNICATIONS U S WEST, INC ND	\$13,753 \$210,349 \$223,999 \$122,538 \$297,762 \$179,982 \$846,037 \$35,946 \$26,999 \$707,666 \$0	\$12,828 \$203,256 \$205,092 \$136,632 \$334,980 \$176,196 \$831,468 \$23,184 \$26,256 \$843,072 \$0	\$12,960 \$205,332 \$207,192 \$138,024 \$338,400 \$177,996 \$839,976 \$23,424 \$26,520 \$851,700 \$0	\$51,333 \$51,798 \$34,506 \$84,600 \$44,499 \$209,994 \$5,856 \$6,630 \$212,925 \$0	\$3,240 \$51,333 \$51,798 \$34,506 \$84,600 \$44,499 \$209,994 \$5,856 \$6,630 \$212,925 \$0	\$51,333 \$51,798 \$34,506 \$84,600 \$44,499 \$209,994 \$5,856 \$6,630 \$212,925 \$0	\$51,333 \$51,796 \$34,506 \$84,600 \$44,499 \$209,994 \$5,856 \$6,630 \$212,925
381630 381631 381632 381636 381637 381637 381638 382247 383303 385144	NOONAN FARMERS TEL NORTHWEST COMM COOP POLAR COMM MUT AID RED RIVER RURAL TEL RESERVATION TEL COOP UNITED TEL MUTUAL W. RIVER TELECOM. MIDSTATE COMM. NEMONT TEL COOP - ND SRT COMMUNICATIONS U S WEST, INC ND  NORTHERN MARIANA ISLANDS	\$13,753 \$210,349 \$223,999 \$122,538 \$297,762 \$179,982 \$846,037 \$35,946 \$26,999 \$707,666 \$0	\$12,828 \$203,256 \$205,092 \$136,632 \$334,980 \$176,196 \$831,468 \$23,184 \$26,256 \$843,072 \$0	\$12,960 \$205,332 \$207,192 \$138,024 \$338,400 \$177,996 \$839,976 \$23,424 \$26,520 \$851,700 \$0	\$51,333 \$51,798 \$34,506 \$84,600 \$44,499 \$209,994 \$5,856 \$6,630 \$212,925 \$0	\$3,240 \$51,333 \$51,798 \$34,506 \$84,600 \$44,499 \$209,994 \$5,856 \$6,630 \$212,925 \$0	\$51,333 \$51,798 \$34,506 \$84,600 \$44,499 \$209,994 \$5,856 \$6,630 \$212,925 \$0	\$51,333 \$51,798 \$34,506 \$84,600 \$44,499 \$209,994 \$5,856 \$6,636 \$212,925
381630 381631 381632 381636 381637 381637 381638 382247 383303 385144	NOONAN FARMERS TEL NORTHWEST COMM COOP POLAR COMM MUT AID RED RIVER RURAL TEL RESERVATION TEL COOP UNITED TEL MUTUAL W. RIVER TELECOM. MIDSTATE COMM. NEMONT TEL COOP - ND SRT COMMUNICATIONS U S WEST, INC ND	\$13,753 \$210,349 \$223,999 \$122,538 \$297,762 \$179,982 \$846,037 \$35,946 \$26,999 \$707,666 \$0	\$12,828 \$203,256 \$205,092 \$136,632 \$334,980 \$176,196 \$831,468 \$23,184 \$26,256 \$843,072 \$0	\$12,960 \$205,332 \$207,192 \$138,024 \$338,400 \$177,996 \$839,976 \$23,424 \$26,520 \$851,700 \$0	\$51,333 \$51,798 \$34,506 \$84,600 \$44,499 \$209,994 \$5,856 \$6,630 \$212,925 \$0	\$3,240 \$51,333 \$51,798 \$34,506 \$84,600 \$44,499 \$209,994 \$5,856 \$6,630 \$212,925 \$0	\$51,333 \$51,798 \$34,506 \$84,600 \$44,499 \$209,994 \$5,856 \$6,630 \$212,925 \$0	\$51,333 \$51,798 \$34,506 \$84,600 \$44,499 \$209,994 \$5,856 \$6,630 \$212,925 \$0
381630 381631 381632 381636 381637 381638 382247 383303 385144 TOTAL 653700	NOONAN FARMERS TEL NORTHWEST COMM COOP POLAR COMM MUT AID RED RIVER RURAL TEL RESERVATION TEL COOP UNITED TEL MUTUAL W. RIVER TELECOM. MIDSTATE COMM. NEMONT TEL COOP - ND SRT COMMUNICATIONS U S WEST, INC ND  NORTHERN MARIANA ISLANDS	\$13,753 \$210,349 \$223,999 \$122,538 \$297,762 \$179,982 \$846,037 \$35,946 \$26,999 \$707,666 \$0	\$12,828 \$203,256 \$205,092 \$136,632 \$334,980 \$176,196 \$831,468 \$23,184 \$26,256 \$843,072 \$0	\$12,960 \$205,332 \$207,192 \$138,024 \$338,400 \$177,996 \$839,976 \$23,424 \$26,520 \$851,700 \$0	\$51,333 \$51,798 \$34,506 \$84,600 \$44,499 \$209,994 \$5,856 \$6,630 \$212,925 \$0	\$3,240 \$51,333 \$51,798 \$34,506 \$84,600 \$44,499 \$209,994 \$5,856 \$6,630 \$212,925 \$0	\$51,333 \$51,798 \$34,506 \$84,600 \$44,499 \$209,994 \$5,856 \$6,630 \$212,925 \$0	\$51,333

Table 3.13 Long Term Support Payment Projections by Study Area

Study Area	0	1998	1999	2000	2000	2000	2000	2000
ID Code	Study Area Name	Total	Total	Total	1st Quarter	2nd Quarter	3rd Quarter	4th Quarter
300586	THE ARTHUR MUTUAL	\$39.847	\$38,628	\$39,024	\$9,756	\$9,756	\$9,756	\$9,756
300588	AYERSVILLE TEL CO	\$38,999	\$37,908	\$38,292	\$9,573	\$9,573	\$9,573	\$9,573
300589	BASCOM MUTUAL TEL CO	\$24,095	\$23,196	\$23,436	\$5,859	\$5,859	\$5,859	\$5,859
300590	BENTON RIDGE TEL CO	\$53,099	\$51,588	\$52,116	\$13,029	\$13,029	\$13,029	\$13,029
300591	BUCKLAND MUTUAL TEL	\$32,803	\$32,124	\$32,448	\$8,112	\$8,112	\$8,112	\$8,112
300594	THE CHAMPAIGN TEL CO	\$317,771	\$327,048	\$330,396	\$82,599	\$82,599	\$82,599	\$82,599
300597	THE CHILLICOTHE TEL	\$2,418,487	\$2,368,356	\$2,392,572	\$598,143	\$598,143	\$598,143	\$598,143
300598	MCCLURE TEL CO	\$55,505	\$41,436	\$41,856	\$10,464	\$10,464	\$10,464	\$10,464
300604	COLUMBUS GROVE TEL	\$60,053	\$58,320	\$58,920	\$14,730	\$14,730	\$14,730	\$14,730
300606 300607	CONNEAUT TEL CO CONTINENTAL OF OHIO	\$213,041	\$203,112 \$123,348	\$205,188	\$51,297 \$31,152	\$51,297	\$51,297	\$51,297 \$31,152
300607	DOYLESTOWN TEL CO	\$112,327 \$110,255	\$123,346 \$107,352	\$124,608 \$108,456	\$31,152 \$27,114	\$31,152 \$27,114	\$31,152 \$27,114	\$27,114
300612	FARMERS MUTUAL TEL	\$35,556	\$46,068	\$46,536	\$11,634	\$11,634	\$11,634	\$11,634
300612	LITTLE MIAMI COMM.	\$199,193	\$218,340	\$220,572	\$55,143	\$55,143	\$55,143	\$55,143
300614	FORT JENNINGS TEL CO	\$29,526	\$28,920	\$29,220	\$7,305	\$7,305	\$7,305	\$7,305
300615	GTE NORTH INC OH	\$0	\$0	\$0	\$0	\$0	\$0	\$0
300618	GERMANTOWN INDEPEND	\$122,749	\$119,424	\$120,648	\$30,162	\$30,162	\$30,162	\$30,162
300619	GLANDORF TEL CO	\$34,422	\$33,744	\$34,092	\$8,523	\$8,523	\$8,523	\$8,523
300625	KALIDA TEL CO	\$42,300	\$41,292	\$41,712	\$10,428	\$10,428	\$10,428	\$10,428
300630	CENTURYTEL OF OHIO	\$0	\$0	\$0	\$0	\$0	\$0	\$0
300633	MIDDLE POINT HOME	\$21,953	\$21,708	\$21,936	\$5,484	\$5,484	\$5,484	\$5,484
300634	MINFORD TEL CO	\$98,141	\$96,096	\$97,080	\$24,270	\$24,270	\$24,270	\$24,270
300639	THE NEW KNOXVILLE	\$24,727	\$24,024	\$24,276	\$6,069	\$6,069	\$6,069	\$6,069
300644 300645	THE NOVA TEL CO	\$139,691	\$149,676	\$151,212	\$37,803	\$37,803	\$37,803	\$37,803
300645	OAKWOOD TEL CO ORWELL TEL CO	\$40,308 \$209,803	\$39,516 \$203,148	\$39,924 \$205,224	\$9,981 \$51,306	\$9,981 \$51,306	\$9,981 \$51,306	\$9,981 \$51,306
300649	OTTOVILLE MUTUAL	\$209,803 \$48,175	\$203,148 \$47,448	\$205,224 \$47,928	\$51,306 \$11,982	\$51,306 \$11,982	\$51,306 \$11,982	\$51,306 \$11,982
000000	OHIO (CONT.)	Ψ10,170	Ψ11,110	Ψ-17,020	Ψ11,002	ψ11,00 <u>2</u>	Ψ11,002	Ψ11,002
300651	PATTERSONVILLE TEL	\$19,151	\$18,636	\$18,828	\$4,707	\$4,707	\$4,707	\$4,707
300654	RIDGEVILLE TEL CO	\$19,649	\$18,936	\$19,128	\$4,782	\$4,782	\$4,782	\$4,782
300656	SHERWOOD MUTUAL TEL	\$33,960	\$33,180	\$33,516	\$8,379	\$8,379	\$8,379	\$8,379
300658	SYCAMORE TEL CO	\$212,587	\$189,240	\$191,172	\$47,793	\$47,793	\$47,793	\$47,793
300659	TELEPHONE SERVICE	\$228,894	\$219,972	\$222,216	\$55,554	\$55,554	\$55,554	\$55,554
300661	UTC OF OHIO	\$0	\$0	\$0	\$0	\$0	\$0	\$0
300662	VANLUE TEL CO	\$24,540	\$23,904	\$24,144	\$6,036	\$6,036	\$6,036	\$6,036
300663	VAUGHNSVILLE TEL CO	\$17,250	\$16,668	\$16,836	\$4,209	\$4,209	\$4,209	\$4,209
300664	WABASH MUTUAL TEL CO	\$28,447	\$27,456	\$27,732	\$6,933	\$6,933	\$6,933	\$6,933
300665	ALLTEL OHIO INC.	\$54,186 \$0	\$103,236	\$104,292	\$26,073	\$26,073 \$0	\$26,073 \$0	\$26,073 \$0
300666	WESTERN RESERVE TEL		\$0 \$0	\$0 \$0	\$0 \$0			
300682	FRONTIER-OHIO	\$0	\$0	\$0	\$0	\$0	\$0	\$0
300682 305062	FRONTIER-OHIO CINCINNATI BELL-OH	\$0 \$0	\$0 \$0	\$0 \$0	\$0 \$0	\$0 \$0	\$0 \$0	\$0 \$0
300682 305062 305150 TOTAL	FRONTIER-OHIO CINCINNATI BELL-OH OHIO BELL TEL CO OKLAHOMA	\$0 \$0 \$0 \$0 \$15,826,197	\$0 \$0 \$0 \$0	\$0 \$0 \$0 \$0	\$0 \$0 \$0 \$0	\$0 \$0 \$0 \$0	\$0 \$0 \$0 \$4,103,076	\$0 \$0 \$0 \$0
300682 305062 305150 TOTAL 431704	FRONTIER-OHIO CINCINNATI BELL-OH OHIO BELL TEL CO  OKLAHOMA LAVACA TEL CO-OK	\$0 \$0 \$0 \$15,826,197 \$39,691	\$0 \$0 \$0 \$16,246,176 \$38,448	\$0 \$0 \$0 \$16,412,304 \$38,844	\$0 \$0 \$0 \$4,103,076 \$9,711	\$0 \$0 \$0 \$0 \$4,103,076 \$9,711	\$0 \$0 \$0 \$4,103,076 \$9,711	\$0 \$0 \$0 \$4,103,076 \$9,711
300682 305062 305150 TOTAL 431704 431788	FRONTIER-OHIO CINCINNATI BELL-OH OHIO BELL TEL CO  OKLAHOMA LAVACA TEL CO-OK KANOKLA TEL ASSN-OK	\$0 \$0 \$0 \$15,826,197 \$39,691 \$143,784	\$0 \$0 \$0 \$16,246,176 \$38,448 \$138,828	\$0 \$0 \$0 \$16,412,304 \$38,844 \$140,244	\$0 \$0 \$0 \$4,103,076 \$9,711 \$35,061	\$0 \$0 \$0 \$0 \$4,103,076 \$9,711 \$35,061	\$0 \$0 \$0 \$4,103,076 \$9,711 \$35,061	\$0 \$0 \$0 \$4,103,076 \$9,711 \$35,061
300682 305062 305150 TOTAL 431704 431788 431831	FRONTIER-OHIO CINCINNATI BELL-OH OHIO BELL TEL CO  OKLAHOMA LAVACA TEL CO-OK KANOKLA TEL ASSN-OK S. CENTRAL TEL - OK	\$0 \$0 \$0 \$15,826,197 \$39,691 \$143,784 \$117,996	\$0 \$0 \$0 \$16,246,176 \$38,448 \$138,828 \$128,352	\$0 \$0 \$0 \$16,412,304 \$38,844 \$140,244 \$129,660	\$0 \$0 \$0 \$4,103,076 \$9,711 \$35,061 \$32,415	\$0 \$0 \$0 \$4,103,076 \$9,711 \$35,061 \$32,415	\$0 \$0 \$0 \$4,103,076 \$9,711 \$35,061 \$32,415	\$0 \$0 \$0 \$4,103,076 \$9,711 \$35,061 \$32,415
300682 305062 305150 TOTAL 431704 431788 431831 431965	FRONTIER-OHIO CINCINNATI BELL-OH OHIO BELL TEL CO  OKLAHOMA LAVACA TEL CO-OK KANOKLA TEL ASSN-OK S. CENTRAL TEL - OK ALLTEL OKLAHOMA INC	\$0 \$0 \$0 \$15,826,197 \$39,691 \$143,784 \$117,996 \$1,660,115	\$0 \$0 \$0 \$16,246,176 \$38,448 \$138,828 \$128,352 \$1,852,788	\$0 \$0 \$0 \$16,412,304 \$38,844 \$140,244 \$129,660 \$1,871,736	\$0 \$0 \$0 \$4,103,076 \$9,711 \$35,061 \$32,415 \$467,934	\$0 \$0 \$0 \$4,103,076 \$9,711 \$35,061 \$32,415 \$467,934	\$0 \$0 \$0 \$4,103,076 \$9,711 \$35,061 \$32,415 \$467,934	\$0 \$0 \$0 \$4,103,076 \$9,711 \$35,061 \$32,415 \$467,934
300682 305062 305150 TOTAL 431704 431788 431831 431965 431966	FRONTIER-OHIO CINCINNATI BELL-OH OHIO BELL TEL CO  OKLAHOMA LAVACA TEL CO-OK KANOKLA TEL ASSN-OK S. CENTRAL TEL - OK ALLTEL OKLAHOMA INC ATLAS TEL CO	\$0 \$0 \$0 \$15,826,197 \$39,691 \$143,784 \$117,996 \$1,660,115 \$98,394	\$0 \$0 \$0 \$16,246,176 \$38,448 \$138,828 \$128,352 \$1,852,788 \$119,856	\$0 \$0 \$0 \$16,412,304 \$38,844 \$140,244 \$129,660 \$1,871,736 \$121,080	\$0 \$0 \$0 \$4,103,076 \$9,711 \$35,061 \$32,415 \$467,934 \$30,270	\$0 \$0 \$0 \$4,103,076 \$9,711 \$35,061 \$32,415 \$467,934 \$30,270	\$0 \$0 \$0 \$4,103,076 \$9,711 \$35,061 \$32,415 \$467,934 \$30,270	\$0 \$0 \$0 \$4,103,076 \$9,711 \$35,061 \$32,415 \$467,934 \$30,270
300682 305062 305150 TOTAL 431704 431788 431831 431965 431966 431968	FRONTIER-OHIO CINCINNATI BELL-OH OHIO BELL TEL CO  OKLAHOMA  LAVACA TEL CO-OK KANOKLA TEL ASSN-OK S. CENTRAL TEL - OK ALLTEL OKLAHOMA INC ATLAS TEL CO BEGGS TEL CO	\$0 \$0 \$0 \$15,826,197 \$39,691 \$143,784 \$117,996 \$1,660,115 \$98,394 \$51,749	\$0 \$0 \$0 \$16,246,176 \$38,448 \$138,828 \$128,352 \$1,852,788 \$119,856 \$47,136	\$0 \$0 \$0 \$16,412,304 \$38,844 \$140,244 \$129,660 \$1,871,736 \$121,080 \$47,616	\$0 \$0 \$0 \$4,103,076 \$9,711 \$35,061 \$32,415 \$467,934 \$30,270 \$11,904	\$0 \$0 \$0 \$4,103,076 \$9,711 \$35,061 \$32,415 \$467,934 \$30,270 \$11,904	\$0 \$0 \$0 \$4,103,076 \$9,711 \$35,061 \$32,415 \$467,934 \$30,270 \$11,904	\$0 \$0 \$0 \$4,103,076 \$9,711 \$35,061 \$32,415 \$467,934 \$30,270 \$11,904
300682 305062 305150 TOTAL 431704 431788 431831 431965 431966 431968 431969	FRONTIER-OHIO CINCINNATI BELL-OH OHIO BELL TEL CO  OKLAHOMA  LAVACA TEL CO-OK KANOKLA TEL ASSN-OK S. CENTRAL TEL - OK ALLTEL OKLAHOMA INC ATLAS TEL CO BEGGS TEL CO BIXBY TEL CO	\$0 \$0 \$15,826,197 \$39,691 \$143,784 \$117,996 \$1,660,115 \$98,394 \$51,749 \$336,761	\$0 \$0 \$16,246,176 \$38,448 \$138,828 \$128,352 \$1,852,788 \$119,856 \$47,136 \$555,768	\$0 \$0 \$16,412,304 \$38,844 \$140,244 \$129,660 \$1,871,736 \$121,080 \$47,616 \$561,456	\$0 \$0 \$0 \$4,103,076 \$9,711 \$35,061 \$32,415 \$467,934 \$30,270 \$11,904 \$140,364	\$0 \$0 \$0 \$4,103,076 \$9,711 \$35,061 \$32,415 \$467,934 \$30,270 \$11,904 \$140,364	\$0 \$0 \$0 \$1,103,076 \$9,711 \$35,061 \$32,415 \$467,934 \$30,270 \$11,904 \$140,364	\$0 \$0 \$0 \$4,103,076 \$9,711 \$35,061 \$32,415 \$467,934 \$30,270 \$11,904 \$140,364
300682 305062 305150 TOTAL 431704 431788 431831 431965 431966 431968 431969 431974	FRONTIER-OHIO CINCINNATI BELL-OH OHIO BELL TEL CO  OKLAHOMA  LAVACA TEL CO-OK KANOKLA TEL ASSN-OK S. CENTRAL TEL - OK ALLTEL OKLAHOMA INC ATLAS TEL CO BEGGS TEL CO BIJBY TEL CO CANADIAN VALLEY TEL	\$0 \$0 \$15,826,197 \$39,691 \$143,784 \$117,996 \$1,660,115 \$98,394 \$51,749 \$336,761 \$141,391	\$0 \$0 \$0 \$16,246,176 \$38,448 \$138,828 \$128,352 \$1,852,788 \$119,856 \$47,136 \$555,768 \$161,568	\$0 \$0 \$0 \$16,412,304 \$38,844 \$140,244 \$129,660 \$1,871,736 \$121,080 \$47,616 \$561,456 \$163,224	\$0 \$0 \$0 \$4,103,076 \$9,711 \$35,061 \$32,415 \$467,934 \$30,270 \$11,904 \$140,364 \$40,806	\$0 \$0 \$0 \$9,711 \$35,061 \$32,415 \$467,934 \$30,270 \$11,904 \$140,364 \$40,806	\$0 \$0 \$0 \$9,711 \$35,061 \$32,415 \$467,934 \$30,270 \$11,904 \$140,364 \$40,806	\$0 \$0 \$0 \$4,103,076 \$9,711 \$35,061 \$32,415 \$467,934 \$30,270 \$11,904 \$140,364 \$40,806
300682 305062 305150 TOTAL 431704 431788 431831 431965 431966 431968 431969 431974 431976	FRONTIER-OHIO CINCINNATI BELL-OH OHIO BELL TEL CO  OKLAHOMA  LAVACA TEL CO-OK KANOKLA TEL ASSN-OK S. CENTRAL TEL - OK ALLTEL OKLAHOMA INC ATLAS TEL CO BEGGS TEL CO BIXBY TEL CO CANADIAN VALLEY TEL CARNEGIE TEL CO INC	\$0 \$0 \$0 \$15,826,197 \$39,691 \$143,784 \$117,996 \$1,660,115 \$98,394 \$51,749 \$336,761 \$141,391 \$73,327	\$16,246,176 \$38,448 \$138,828 \$128,352 \$1,852,788 \$119,856 \$47,136 \$555,768 \$161,568 \$73,308	\$16,412,304 \$38,844 \$140,244 \$129,660 \$1,871,736 \$121,080 \$47,616 \$561,456 \$163,224 \$74,064	\$0 \$0 \$0 \$9,711 \$35,061 \$32,415 \$467,934 \$30,270 \$11,904 \$140,364 \$40,806 \$18,516	\$0 \$0 \$0 \$9,711 \$35,061 \$32,415 \$467,934 \$30,270 \$11,904 \$140,364 \$40,806 \$18,516	\$0 \$0 \$0 \$9,711 \$35,061 \$32,415 \$467,934 \$30,270 \$11,904 \$140,364 \$40,806 \$18,516	\$0 \$0 \$0 \$9,711 \$35,061 \$32,415 \$467,934 \$30,270 \$11,904 \$140,364 \$40,806 \$18,516
300682 305062 305150 TOTAL 431704 431788 431831 431965 431966 431968 431969 431974	FRONTIER-OHIO CINCINNATI BELL-OH OHIO BELL TEL CO  OKLAHOMA  LAVACA TEL CO-OK KANOKLA TEL ASSN-OK S. CENTRAL TEL - OK ALLTEL OKLAHOMA INC ATLAS TEL CO BEGGS TEL CO BIJBY TEL CO CANADIAN VALLEY TEL	\$0 \$0 \$15,826,197 \$39,691 \$143,784 \$117,996 \$1,660,115 \$98,394 \$51,749 \$336,761 \$141,391	\$0 \$0 \$0 \$16,246,176 \$38,448 \$138,828 \$128,352 \$1,852,788 \$119,856 \$47,136 \$555,768 \$161,568	\$0 \$0 \$0 \$16,412,304 \$38,844 \$140,244 \$129,660 \$1,871,736 \$121,080 \$47,616 \$561,456 \$163,224	\$0 \$0 \$0 \$4,103,076 \$9,711 \$35,061 \$32,415 \$467,934 \$30,270 \$11,904 \$140,364 \$40,806	\$0 \$0 \$0 \$9,711 \$35,061 \$32,415 \$467,934 \$30,270 \$11,904 \$140,364 \$40,806	\$0 \$0 \$0 \$9,711 \$35,061 \$32,415 \$467,934 \$30,270 \$11,904 \$140,364 \$40,806	\$0 \$0 \$0 \$4,103,076 \$9,711 \$35,061 \$32,415 \$467,934 \$30,270 \$11,904 \$140,364 \$40,806
300682 305062 305150 TOTAL 431704 431788 431831 431965 431966 431968 431969 431974 431976 431976	FRONTIER-OHIO CINCINNATI BELL-OH OHIO BELL TEL CO  OKLAHOMA  LAVACA TEL CO-OK KANOKLA TEL ASSN-OK S. CENTRAL TEL - OK ALLTEL OKLAHOMA INC ATLAS TEL CO BEGGS TEL CO BIMBY TEL CO CANADIAN VALLEY TEL CARNEGIE TEL CO INC CENTRAL OKLAHOMA TEL	\$0 \$0 \$15,826,197 \$39,691 \$143,784 \$117,996 \$1,660,115 \$98,394 \$51,749 \$336,761 \$141,391 \$73,327 \$295,441	\$16,246,176 \$38,448 \$138,828 \$128,352 \$1,852,788 \$119,856 \$47,136 \$555,768 \$161,568 \$73,308 \$240,036	\$16,412,304 \$38,844 \$140,244 \$129,660 \$1,871,736 \$121,080 \$47,616 \$561,456 \$163,224 \$74,064 \$242,496	\$0 \$0 \$0 \$4,103,076 \$9,711 \$35,061 \$32,415 \$467,934 \$30,270 \$11,904 \$140,364 \$40,806 \$18,516 \$60,624	\$0 \$0 \$0 \$9,711 \$35,061 \$32,415 \$467,934 \$30,270 \$11,904 \$140,364 \$40,806 \$18,516 \$60,624	\$0 \$0 \$0 \$9,711 \$35,061 \$32,415 \$467,934 \$30,270 \$11,904 \$140,364 \$40,806 \$18,516 \$60,624	\$0 \$0 \$0 \$9,711 \$35,061 \$32,415 \$467,934 \$30,270 \$11,904 \$140,364 \$40,806 \$18,516 \$60,624
300682 305062 305150 TOTAL 431704 431788 431831 431965 431966 431968 431974 431977 431977 431979 431980 431981	FRONTIER-OHIO CINCINNATI BELL-OH OHIO BELL TEL CO  OKLAHOMA  LAVACA TEL CO-OK KANOKLA TEL ASSN-OK S. CENTRAL TEL - OK ALLTEL OKLAHOMA INC ATLAS TEL CO BEGGS TEL CO BIXBY TEL CO CANADIAN VALLEY TEL CARNEGIE TEL CO INC CENTRAL OKLAHOMA TEL CHEROKEE TEL CO	\$0 \$0 \$0 \$15,826,197 \$39,691 \$143,784 \$117,996 \$1,660,115 \$98,394 \$51,749 \$336,761 \$141,391 \$73,327 \$295,441 \$5,664 \$725,887 \$285,919	\$0 \$0 \$16,246,176 \$38,448 \$138,828 \$128,352 \$1,852,788 \$119,856 \$47,136 \$555,768 \$161,568 \$73,308 \$240,036 \$39,912	\$16,412,304 \$38,844 \$140,244 \$129,660 \$1,871,736 \$121,080 \$47,616 \$561,456 \$163,224 \$74,064 \$242,496 \$40,320	\$0 \$0 \$9,711 \$35,061 \$32,415 \$467,934 \$30,270 \$11,904 \$140,364 \$40,806 \$18,516 \$60,624 \$10,080 \$192,468 \$77,703	\$0 \$0 \$0 \$9,711 \$35,061 \$32,415 \$467,934 \$30,270 \$11,904 \$140,364 \$40,806 \$18,516 \$60,624 \$10,080 \$192,468 \$77,703	\$0 \$0 \$0 \$9,711 \$35,061 \$32,415 \$467,934 \$30,270 \$11,904 \$140,364 \$40,806 \$18,516 \$60,624 \$10,080	\$0 \$0 \$0 \$9,711 \$35,061 \$32,415 \$467,934 \$30,270 \$11,904 \$140,364 \$40,806 \$18,516 \$60,624 \$10,080 \$192,468 \$77,703
300682 305062 305150 TOTAL 431704 431788 431831 431965 431966 431968 431979 431977 431977 431979 431980 431981 431981	FRONTIER-OHIO CINCINNATI BELL-OH OHIO BELL TEL CO  OKLAHOMA  LAVACA TEL CO-OK KANOKLA TEL ASSN-OK S. CENTRAL TEL - OK ALLTEL OKLAHOMA INC ATLAS TEL CO BEGGS TEL CO BIXBY TEL CO CANADIAN VALLEY TEL CARNEGIE TEL CO INC CENTRAL OKLAHOMA TEL CHEROKEE TEL CO CHICKASAW TEL CO CHOUTEAU TEL CO CIMARRON TEL CO	\$0 \$0 \$15,826,197 \$39,691 \$143,784 \$117,996 \$1,660,115 \$98,394 \$51,749 \$336,761 \$141,391 \$73,327 \$295,441 \$5,664 \$725,887 \$2285,919 \$266,743	\$16,246,176 \$38,448 \$138,828 \$128,352 \$1,852,788 \$119,856 \$47,136 \$555,768 \$161,568 \$73,308 \$240,036 \$39,912 \$762,084 \$307,668 \$260,112	\$16,412,304 \$38,844 \$140,244 \$129,660 \$1,871,736 \$121,080 \$47,616 \$561,456 \$163,224 \$74,064 \$242,496 \$40,320 \$769,872 \$310,812 \$262,776	\$0 \$0 \$1,103,076 \$9,711 \$35,061 \$32,415 \$467,934 \$30,270 \$11,904 \$140,364 \$40,806 \$18,516 \$60,624 \$10,080 \$192,468 \$77,703	\$0 \$0 \$0 \$9,711 \$35,061 \$32,415 \$467,934 \$30,270 \$11,904 \$140,364 \$40,806 \$18,516 \$60,624 \$10,080 \$192,468 \$77,703	\$0 \$0 \$0 \$1,103,076 \$9,711 \$35,061 \$32,415 \$467,934 \$30,270 \$11,904 \$140,364 \$40,806 \$18,516 \$60,624 \$10,080 \$192,468 \$77,703 \$65,694	\$0 \$0 \$0 \$9,711 \$35,061 \$32,415 \$467,934 \$30,270 \$11,904 \$140,364 \$40,806 \$18,516 \$60,624 \$10,080 \$192,468 \$77,703
300682 305062 305150 TOTAL 431704 431788 431831 431965 431966 431968 431974 431977 431977 431979 431980 431981 431981 431982 431984	FRONTIER-OHIO CINCINNATI BELL-OH OHIO BELL TEL CO  OKLAHOMA  LAVACA TEL CO-OK KANOKLA TEL ASSN-OK S. CENTRAL TEL - OK ALLTEL OKLAHOMA INC ATLAS TEL CO BEGGS TEL CO BIABY TEL CO CANADIAN VALLEY TEL CARNEGIE TEL CO INC CENTRAL OKLAHOMA TEL CHEROKEE TEL CO CHICKASAW TEL CO CHOUTEAU TEL CO CIMARRON TEL CO OKLAHOMA COMM SYSTEM	\$15,826,197 \$39,691 \$143,784 \$117,996 \$1,660,115 \$98,394 \$51,749 \$336,761 \$141,391 \$73,327 \$295,441 \$5,664 \$725,887 \$285,919 \$266,743 \$1,174,369	\$16,246,176 \$38,448 \$138,828 \$128,352 \$1,852,788 \$119,856 \$47,136 \$555,768 \$161,568 \$73,308 \$240,036 \$39,912 \$762,084 \$307,668 \$260,112 \$1,270,008	\$16,412,304 \$38,844 \$140,244 \$129,660 \$1,871,736 \$121,080 \$47,616 \$561,456 \$163,224 \$74,064 \$242,496 \$40,320 \$769,872 \$310,812 \$262,776 \$1,282,992	\$0 \$0 \$0 \$9,711 \$35,061 \$32,415 \$467,934 \$30,270 \$11,904 \$140,364 \$40,806 \$18,516 \$60,624 \$10,080 \$192,468 \$77,703 \$65,694 \$320,748	\$0 \$0 \$0 \$9,711 \$35,061 \$32,415 \$467,934 \$30,270 \$11,904 \$140,364 \$40,806 \$18,516 \$60,624 \$10,080 \$192,468 \$77,703 \$65,694 \$320,748	\$0 \$0 \$0 \$9,711 \$35,061 \$32,415 \$467,934 \$30,270 \$11,904 \$140,364 \$40,806 \$18,516 \$60,624 \$10,080 \$192,468 \$77,703 \$65,694 \$320,748	\$0 \$0 \$0 \$9,711 \$35,061 \$32,415 \$467,934 \$30,270 \$11,904 \$140,364 \$40,806 \$18,516 \$60,624 \$10,080 \$192,468 \$77,703 \$65,694 \$320,748
300682 305062 305150 TOTAL 431704 431788 431831 431965 431966 431968 431974 431976 431977 431979 431980 431981 431982 431984 431985	FRONTIER-OHIO CINCINNATI BELL-OH OHIO BELL TEL CO  OKLAHOMA  LAVACA TEL CO-OK KANOKLA TEL ASSN-OK S. CENTRAL TEL - OK ALLTEL OKLAHOMA INC ATLAS TEL CO BEGGS TEL CO BIXBY TEL CO CANADIAN VALLEY TEL CARNEGIE TEL CO INC CENTRAL OKLAHOMA TEL CHEROKEE TEL CO CHICKASAW TEL CO CHOUTEAU TEL CO CKIAHOMA COMM SYSTEM CROSS TEL CO	\$0 \$0 \$15,826,197 \$39,691 \$143,784 \$117,996 \$1,660,115 \$98,394 \$51,749 \$336,761 \$141,391 \$73,327 \$295,441 \$5,664 \$725,887 \$285,919 \$266,743 \$1,174,369 \$835,505	\$16,246,176 \$38,448 \$138,828 \$128,352 \$1,852,788 \$119,856 \$47,136 \$555,768 \$161,568 \$73,308 \$240,036 \$39,912 \$762,084 \$307,668 \$260,112 \$1,270,008 \$723,504	\$16,412,304 \$38,844 \$140,244 \$129,660 \$1,871,736 \$121,080 \$47,616 \$561,456 \$163,224 \$74,064 \$242,496 \$40,320 \$769,872 \$310,812 \$262,776 \$1,282,992 \$730,908	\$0 \$0 \$0 \$9,711 \$35,061 \$32,415 \$467,934 \$30,270 \$11,904 \$140,364 \$40,806 \$18,516 \$60,624 \$10,080 \$192,468 \$77,703 \$65,694 \$320,748 \$182,727	\$0 \$0 \$0 \$9,711 \$35,061 \$32,415 \$467,934 \$30,270 \$11,904 \$140,364 \$40,806 \$18,516 \$60,624 \$10,080 \$192,468 \$77,703 \$65,694 \$320,748 \$182,727	\$0 \$0 \$0 \$9,711 \$35,061 \$32,415 \$467,934 \$30,270 \$11,904 \$140,364 \$40,806 \$18,516 \$60,624 \$10,080 \$192,468 \$77,703 \$65,694 \$320,748 \$182,727	\$0 \$0 \$9,711 \$35,061 \$32,415 \$467,934 \$30,270 \$11,904 \$140,364 \$40,806 \$18,516 \$60,624 \$10,080 \$192,468 \$77,703 \$65,694 \$320,748 \$182,727
300682 305062 305150 TOTAL 431704 431788 431831 431965 431966 431974 431974 431976 431977 431979 431980 431981 431982 431984 431985 431988	FRONTIER-OHIO CINCINNATI BELL-OH OHIO BELL TEL CO  OKLAHOMA  LAVACA TEL CO-OK KANOKLA TEL ASSN-OK S. CENTRAL TEL - OK ALLTEL OKLAHOMA INC ATLAS TEL CO BEGGS TEL CO BIXBY TEL CO CANADIAN VALLEY TEL CARNEGIE TEL CO INC CENTRAL OKLAHOMA TEL CHEROKEE TEL CO CHICKASAW TEL CO CHOUTEAU TEL CO OKLAHOMA COMM SYSTEM CROSS TEL CO DOBSON TEL CO	\$0 \$0 \$15,826,197 \$39,691 \$143,784 \$117,996 \$1,660,115 \$98,394 \$51,749 \$336,761 \$141,391 \$73,327 \$295,441 \$5,664 \$725,887 \$285,919 \$266,743 \$1,174,369 \$835,505 \$779,465	\$16,246,176 \$38,448 \$138,828 \$128,352 \$1,852,788 \$119,856 \$47,136 \$555,768 \$161,568 \$73,308 \$240,036 \$39,912 \$762,084 \$307,668 \$260,112 \$1,270,008 \$723,504 \$835,092	\$16,412,304 \$38,844 \$140,244 \$129,660 \$1,871,736 \$121,080 \$47,616 \$561,456 \$163,224 \$74,064 \$242,496 \$40,320 \$769,872 \$310,812 \$262,776 \$1,282,992 \$730,908 \$843,636	\$0 \$0 \$9,711 \$35,061 \$32,415 \$467,934 \$30,270 \$11,904 \$140,364 \$40,806 \$18,516 \$60,624 \$10,080 \$192,468 \$77,703 \$65,694 \$320,748 \$182,727 \$210,909	\$0 \$0 \$0 \$9,711 \$35,061 \$32,415 \$467,934 \$30,270 \$11,904 \$140,364 \$40,806 \$18,516 \$60,624 \$10,080 \$192,468 \$77,703 \$65,694 \$320,748 \$182,727 \$210,909	\$0 \$0 \$0 \$9,711 \$35,061 \$32,415 \$467,934 \$30,270 \$11,904 \$140,364 \$40,806 \$18,516 \$60,624 \$10,080 \$192,468 \$77,703 \$65,694 \$320,748 \$182,727 \$210,909	\$0 \$0 \$9,711 \$35,061 \$32,415 \$467,934 \$30,270 \$11,904 \$140,364 \$40,806 \$18,516 \$60,624 \$10,080 \$17,703 \$65,694 \$320,748 \$182,727 \$210,909
300682 305062 305150 TOTAL 431704 431788 431831 431965 431966 431968 431974 431977 431977 431979 431981 431981 431982 431984 431988 431988 431994	FRONTIER-OHIO CINCINNATI BELL-OH OHIO BELL TEL CO  OKLAHOMA  LAVACA TEL CO-OK KANOKLA TEL ASSN-OK S. CENTRAL TEL - OK ALLTEL OKLAHOMA INC ATLAS TEL CO BEGGS TEL CO BEGGS TEL CO CANADIAN VALLEY TEL CARNEGIE TEL CO INC CENTRAL OKLAHOMA TEL CHEROKEE TEL CO CHICKASAW TEL CO CHOUTEAU TEL CO CIMARRON TEL CO OKLAHOMA COMM SYSTEM CROSS TEL CO DOBSON TEL CO GRAND TEL CO GRAND TEL CO	\$0 \$0 \$0 \$15,826,197 \$39,691 \$143,784 \$117,996 \$1,660,115 \$98,394 \$51,749 \$336,761 \$141,391 \$73,327 \$295,441 \$5,664 \$725,887 \$285,919 \$266,743 \$1,174,369 \$835,505 \$779,465 \$141,018	\$16,246,176 \$38,448 \$138,828 \$128,352 \$1,852,788 \$119,856 \$47,136 \$555,768 \$161,568 \$73,308 \$240,036 \$39,912 \$762,084 \$307,668 \$260,112 \$1,270,008 \$723,504 \$835,092 \$213,972	\$16,412,304 \$38,844 \$140,244 \$129,660 \$1,871,736 \$121,080 \$47,616 \$561,456 \$163,224 \$74,064 \$242,496 \$40,320 \$769,872 \$310,812 \$262,776 \$1,282,992 \$730,908 \$843,636 \$216,156	\$0 \$0 \$0 \$9,711 \$35,061 \$32,415 \$467,934 \$30,270 \$11,904 \$140,364 \$40,806 \$18,516 \$60,624 \$10,080 \$192,468 \$77,703 \$65,694 \$320,748 \$182,727 \$210,909 \$54,039	\$0 \$0 \$0 \$9,711 \$35,061 \$32,415 \$467,934 \$30,270 \$11,904 \$140,364 \$40,806 \$18,516 \$60,624 \$10,080 \$192,468 \$77,703 \$65,694 \$320,748 \$182,727 \$210,909 \$54,039	\$0 \$0 \$0 \$9,711 \$35,061 \$32,415 \$467,934 \$30,270 \$11,904 \$140,364 \$40,806 \$18,516 \$60,624 \$10,080 \$192,468 \$77,703 \$65,694 \$320,748 \$182,727 \$210,909 \$54,039	\$0 \$0 \$0 \$9,711 \$35,061 \$32,415 \$467,934 \$30,270 \$11,904 \$140,364 \$40,806 \$18,516 \$60,624 \$10,080 \$192,468 \$77,703 \$65,694 \$320,748 \$182,727 \$210,909 \$54,039
300682 305062 305150 TOTAL 431704 431788 431831 431965 431966 431976 431977 431977 431977 431980 431981 431982 431984 431985 431988 431994 431995	FRONTIER-OHIO CINCINNATI BELL-OH OHIO BELL TEL CO  OKLAHOMA  LAVACA TEL CO-OK KANOKLA TEL ASSN-OK S. CENTRAL TEL - OK ALLTEL OKLAHOMA INC ATLAS TEL CO BEGGS TEL CO BIXBY TEL CO CANADIAN VALLEY TEL CARNEGIE TEL CO INC CENTRAL OKLAHOMA TEL CHEROKEE TEL CO CHICKASAW TEL CO CHOUTEAU TEL CO CIMARRON TEL CO OKLAHOMA COMM SYSTEM CROSS TEL CO DOBSON TEL CO GRAND TEL CO GRAND TEL CO GRAND TEL CO GRAND TEL CO HINTON TEL CO	\$0 \$0 \$0 \$15,826,197 \$39,691 \$143,784 \$117,996 \$1,660,115 \$98,394 \$51,749 \$336,761 \$141,391 \$73,327 \$295,441 \$5,664 \$725,887 \$285,919 \$266,743 \$1,174,369 \$835,505 \$779,465 \$141,018 \$457,273	\$16,246,176 \$38,448 \$138,828 \$128,352 \$1,852,788 \$119,856 \$47,136 \$555,768 \$161,568 \$73,308 \$240,036 \$39,912 \$762,084 \$307,668 \$260,112 \$1,270,008 \$723,504 \$835,092 \$213,972 \$263,292	\$16,412,304 \$38,844 \$140,244 \$129,660 \$1,871,736 \$121,080 \$47,616 \$561,456 \$163,224 \$74,064 \$242,496 \$40,320 \$769,872 \$310,812 \$262,776 \$1,282,992 \$730,908 \$843,636 \$216,156 \$265,980	\$0 \$0 \$0 \$9,711 \$35,061 \$32,415 \$467,934 \$30,270 \$11,904 \$140,364 \$40,806 \$18,516 \$60,624 \$10,080 \$192,468 \$77,703 \$65,694 \$320,748 \$182,727 \$210,909 \$54,039 \$66,495	\$0 \$0 \$0 \$9,711 \$35,061 \$32,415 \$467,934 \$30,270 \$11,904 \$140,364 \$40,806 \$18,516 \$60,624 \$10,080 \$177,703 \$65,694 \$320,748 \$182,727 \$210,909 \$54,039 \$66,495	\$0 \$0 \$0 \$9,711 \$35,061 \$32,415 \$467,934 \$30,270 \$11,904 \$140,364 \$40,806 \$18,516 \$60,624 \$10,080 \$192,468 \$77,703 \$65,694 \$320,748 \$182,727 \$210,909 \$54,039 \$66,495	\$0 \$0 \$0 \$9,711 \$35,061 \$32,415 \$467,934 \$30,270 \$11,904 \$140,364 \$40,806 \$18,516 \$60,624 \$10,080 \$192,468 \$77,703 \$65,694 \$320,748 \$182,727 \$210,909 \$54,039 \$66,495
300682 305062 305150 TOTAL 431704 431788 431831 431965 431968 431974 431977 431977 431979 431980 431981 431982 431984 431985 431988 431988 431989 431994 431995 432006	FRONTIER-OHIO CINCINNATI BELL-OH OHIO BELL TEL CO  OKLAHOMA  LAVACA TEL CO-OK KANOKLA TEL ASSN-OK S. CENTRAL TEL - OK ALLTEL OKLAHOMA INC ATLAS TEL CO BEGGS TEL CO BIABY TEL CO CANADIAN VALLEY TEL CARNEGIE TEL CO INC CENTRAL OKLAHOMA TEL CHEROKEE TEL CO CHICKASAW TEL CO CHOUTEAU TEL CO CIMARRON TEL CO OKLAHOMA COMM SYSTEM CROSS TEL CO DOBSON TEL CO GRAND TEL CO GRAND TEL CO MCLOUD TEL CO MCLOUD TEL CO	\$0 \$0 \$0 \$15,826,197 \$39,691 \$143,784 \$117,996 \$1,660,115 \$98,394 \$51,749 \$336,761 \$141,391 \$73,327 \$295,441 \$5,664 \$725,887 \$285,919 \$266,743 \$1,174,369 \$835,505 \$779,465 \$141,018 \$457,273 \$611,034	\$16,246,176 \$38,448 \$138,828 \$128,352 \$1,852,788 \$119,856 \$47,136 \$555,768 \$161,568 \$773,308 \$240,036 \$39,912 \$762,084 \$307,686 \$260,112 \$1,270,008 \$723,504 \$835,092 \$213,972 \$263,292 \$5582,420	\$16,412,304 \$38,844 \$140,244 \$129,660 \$1,871,736 \$121,080 \$47,616 \$561,456 \$163,224 \$74,064 \$242,496 \$40,320 \$769,872 \$310,812 \$262,776 \$1,282,992 \$730,908 \$843,636 \$216,156 \$265,980 \$588,372	\$0 \$0 \$0 \$9,711 \$35,061 \$32,415 \$467,934 \$30,270 \$11,904 \$140,364 \$40,806 \$18,516 \$60,624 \$10,080 \$192,468 \$77,703 \$65,694 \$320,748 \$182,727 \$210,909 \$54,039 \$66,495 \$147,093	\$0 \$0 \$0 \$9,711 \$35,061 \$32,415 \$467,934 \$30,270 \$11,904 \$140,364 \$40,806 \$18,516 \$60,624 \$10,080 \$192,468 \$77,703 \$65,694 \$320,748 \$182,727 \$210,909 \$54,039 \$66,495 \$147,093	\$0 \$0 \$9,711 \$35,061 \$32,415 \$467,934 \$30,270 \$11,904 \$140,364 \$40,806 \$18,516 \$60,624 \$10,080 \$192,468 \$77,703 \$65,694 \$320,748 \$182,727 \$210,909 \$54,039 \$66,495 \$147,093	\$0 \$0 \$0 \$9,711 \$35,061 \$32,415 \$467,934 \$30,270 \$11,904 \$140,364 \$40,806 \$18,516 \$60,624 \$10,080 \$192,468 \$77,703 \$65,694 \$320,748 \$182,727 \$210,909 \$54,039 \$66,495 \$147,093
300682 305062 305150 TOTAL 431704 431788 431831 431965 431966 431968 431974 431977 431976 431977 431980 431981 431982 431984 431985 431988 431988 431994 431995 432006 432008	FRONTIER-OHIO CINCINNATI BELL-OH OHIO BELL TEL CO  OKLAHOMA  LAVACA TEL CO-OK KANOKLA TEL ASSN-OK S. CENTRAL TEL - OK ALLTEL OKLAHOMA INC ATLAS TEL CO BEGGS TEL CO BIXBY TEL CO CANADIAN VALLEY TEL CARNEGIE TEL CO INC CENTRAL OKLAHOMA TEL CHEROKEE TEL CO CHICKASAW TEL CO CHOUTEAU TEL CO CKIAHOMA COMM SYSTEM CROSS TEL CO DOBSON TEL CO GRAND TEL CO GRAND TEL CO MEDICINE PARK TEL CO MEDICINE PARK TEL CO	\$0 \$0 \$15,826,197 \$39,691 \$143,784 \$117,996 \$1,660,115 \$98,394 \$51,749 \$336,761 \$141,391 \$73,327 \$295,441 \$5,664 \$725,887 \$285,919 \$266,743 \$1,174,369 \$835,505 \$779,465 \$141,018 \$457,273 \$611,034 \$22,283	\$0 \$0 \$16,246,176 \$38,448 \$138,828 \$128,352 \$1,852,788 \$119,856 \$47,136 \$555,768 \$161,568 \$73,308 \$240,036 \$39,912 \$762,084 \$307,668 \$260,112 \$1,270,008 \$723,504 \$835,092 \$213,972 \$263,292 \$582,420 \$21,096	\$16,412,304 \$38,844 \$140,244 \$129,660 \$1,871,736 \$121,080 \$47,616 \$561,456 \$163,224 \$74,064 \$242,496 \$40,320 \$769,872 \$310,812 \$262,776 \$1,282,992 \$730,908 \$843,636 \$216,156 \$265,980 \$588,372 \$21,312	\$0 \$0 \$0 \$9,711 \$35,061 \$32,415 \$467,934 \$30,270 \$11,904 \$140,364 \$40,806 \$18,516 \$60,624 \$10,080 \$192,468 \$77,703 \$65,694 \$320,748 \$182,727 \$210,909 \$54,039 \$66,495 \$147,093 \$55,328	\$0 \$0 \$0 \$9,711 \$35,061 \$32,415 \$467,934 \$30,270 \$11,904 \$140,364 \$40,806 \$18,516 \$60,624 \$10,080 \$192,468 \$77,703 \$65,694 \$320,748 \$182,727 \$210,909 \$54,039 \$66,495 \$147,093 \$55,328	\$0 \$0 \$0 \$9,711 \$35,061 \$32,415 \$467,934 \$30,270 \$11,904 \$140,364 \$40,806 \$18,516 \$60,624 \$10,080 \$192,468 \$77,703 \$65,694 \$320,748 \$182,727 \$210,909 \$54,039 \$66,495 \$147,093 \$55,328	\$0 \$0 \$0 \$9,711 \$35,061 \$32,415 \$467,934 \$30,270 \$11,904 \$140,364 \$40,806 \$18,516 \$60,624 \$10,080 \$192,468 \$77,703 \$65,694 \$320,748 \$182,727 \$210,909 \$54,039 \$66,495 \$147,093 \$55,328
300682 305062 305150 TOTAL 431704 431788 431831 431965 431966 431968 431977 431977 431977 431979 431980 431981 431984 431984 431985 431988 431994 431995 432006 432008 432010	FRONTIER-OHIO CINCINNATI BELL-OH OHIO BELL TEL CO  OKLAHOMA  LAVACA TEL CO-OK KANOKLA TEL ASSN-OK S. CENTRAL TEL - OK ALLTEL OKLAHOMA INC ATLAS TEL CO BEGGS TEL CO BIXBY TEL CO CANADIAN VALLEY TEL CARNEGIE TEL CO INC CENTRAL OKLAHOMA TEL CHEROKEE TEL CO CHICKASAW TEL CO CHOUTEAU TEL CO CIMARRON TEL CO OKLAHOMA COMM SYSTEM CROSS TEL CO DOBSON TEL CO GRAND TEL CO MCLOUD TEL CO MCLOUD TEL CO MCLOUD TEL CO MEDICINE PARK TEL CO MEDICINE PARK TEL CO MID-AMERICA TEL INC	\$0 \$0 \$0 \$15,826,197 \$39,691 \$143,784 \$117,996 \$1,660,115 \$98,394 \$51,749 \$336,761 \$141,391 \$73,327 \$295,441 \$5,664 \$725,887 \$285,919 \$266,743 \$1,174,369 \$835,505 \$779,465 \$141,018 \$457,273 \$611,034 \$22,283 \$284,801	\$16,246,176 \$38,448 \$138,828 \$128,352 \$1,852,788 \$119,856 \$47,136 \$555,768 \$161,568 \$73,308 \$240,036 \$39,912 \$762,084 \$307,668 \$260,112 \$1,270,008 \$723,504 \$835,092 \$213,972 \$263,292 \$582,420 \$21,996 \$291,180	\$16,412,304 \$38,844 \$140,244 \$129,660 \$1,871,736 \$121,080 \$47,616 \$561,456 \$163,224 \$74,064 \$242,496 \$40,320 \$769,872 \$310,812 \$262,776 \$1,282,992 \$730,908 \$843,636 \$216,156 \$265,980 \$588,372 \$21,312 \$294,156	\$0 \$0 \$0 \$9,711 \$35,061 \$32,415 \$467,934 \$30,270 \$11,904 \$140,364 \$40,806 \$18,516 \$60,624 \$10,080 \$192,468 \$77,703 \$65,694 \$320,748 \$182,727 \$210,909 \$54,039 \$66,495 \$147,093 \$5,328 \$73,539	\$0 \$0 \$0 \$9,711 \$35,061 \$32,415 \$467,934 \$30,270 \$11,904 \$140,364 \$40,806 \$18,516 \$60,624 \$10,080 \$192,468 \$77,703 \$65,694 \$320,748 \$182,727 \$210,909 \$54,039 \$66,495 \$147,093 \$5,328 \$73,539	\$0 \$0 \$0 \$9,711 \$35,061 \$32,415 \$467,934 \$30,270 \$11,904 \$140,364 \$40,806 \$18,516 \$60,624 \$10,080 \$192,468 \$77,703 \$65,694 \$320,748 \$182,727 \$210,909 \$54,039 \$66,495 \$147,093 \$5,328 \$73,539	\$0 \$0 \$0 \$9,711 \$35,061 \$32,415 \$467,934 \$30,270 \$11,904 \$140,364 \$40,806 \$18,516 \$60,624 \$10,080 \$192,468 \$77,703 \$65,694 \$320,748 \$182,727 \$210,909 \$54,039 \$66,495 \$147,093 \$5,328 \$73,539
300682 305062 305150 TOTAL 431704 431788 431831 431965 431966 431968 431977 431977 431977 431979 431981 431982 431984 431985 431985 431988 431994 431995 432006 432008 432010 432011	FRONTIER-OHIO CINCINNATI BELL-OH OHIO BELL TEL CO  OKLAHOMA  LAVACA TEL CO-OK KANOKLA TEL ASSN-OK S. CENTRAL TEL - OK ALLTEL OKLAHOMA INC ATLAS TEL CO BEGGS TEL CO BIXBY TEL CO CANADIAN VALLEY TEL CARNEGIE TEL CO INC CENTRAL OKLAHOMA TEL CHEROKEE TEL CO CHICKASAW TEL CO CHICKASAW TEL CO CIMARRON TEL CO OKLAHOMA COMM SYSTEM CROSS TEL CO DOBSON TEL CO GRAND TEL CO MCLOUD TEL CO MCLOUD TEL CO MEDICINE PARK TEL CO MID-AMERICA TEL INC OKLAHOMA ALLTEL, INC	\$0 \$0 \$0 \$15,826,197 \$39,691 \$143,784 \$117,996 \$1,660,115 \$98,394 \$51,749 \$336,761 \$141,391 \$73,327 \$295,441 \$5,664 \$725,887 \$285,919 \$266,743 \$1,174,369 \$835,505 \$779,465 \$141,018 \$457,273 \$611,034 \$22,283 \$284,801 \$1,392,637	\$16,246,176 \$38,448 \$138,828 \$128,352 \$1,852,788 \$119,856 \$47,136 \$555,768 \$161,568 \$73,308 \$240,036 \$39,912 \$762,084 \$307,668 \$260,112 \$1,270,008 \$723,504 \$835,092 \$213,972 \$263,292 \$582,420 \$21,096 \$291,180 \$1,228,272	\$16,412,304 \$38,844 \$140,244 \$129,660 \$1,871,736 \$121,080 \$47,616 \$561,456 \$163,224 \$74,064 \$242,496 \$40,320 \$769,872 \$310,812 \$262,776 \$1,282,992 \$730,998 \$43,636 \$216,156 \$265,980 \$588,372 \$21,312 \$294,156 \$1,240,836	\$0 \$0 \$0 \$1,103,076 \$9,711 \$35,061 \$32,415 \$467,934 \$30,270 \$11,904 \$140,364 \$40,806 \$18,516 \$60,624 \$10,080 \$192,468 \$77,703 \$65,694 \$320,748 \$182,727 \$210,909 \$54,039 \$66,495 \$147,093 \$5,328 \$73,539 \$310,209	\$0 \$0 \$0 \$9,711 \$35,061 \$32,415 \$467,934 \$30,270 \$11,904 \$140,364 \$40,806 \$18,516 \$60,624 \$10,080 \$192,468 \$77,703 \$65,694 \$320,748 \$182,727 \$210,909 \$54,039 \$66,495 \$147,093 \$5,328 \$73,539 \$310,209	\$0 \$0 \$0 \$9,711 \$35,061 \$32,415 \$467,934 \$30,270 \$11,904 \$140,364 \$40,806 \$18,516 \$60,624 \$10,080 \$192,468 \$77,703 \$65,694 \$320,748 \$182,727 \$210,909 \$54,039 \$66,495 \$147,093 \$5,328 \$73,539 \$310,209	\$0 \$0 \$0 \$9,711 \$35,061 \$32,415 \$467,934 \$30,270 \$11,904 \$140,364 \$40,806 \$18,516 \$60,624 \$10,080 \$192,466 \$77,703 \$65,694 \$320,748 \$182,727 \$210,909 \$54,039 \$66,495 \$147,093 \$5,339 \$5,339 \$310,209
300682 305062 305150 TOTAL 431704 431788 431831 431965 431966 431974 431977 431977 431979 431980 431981 431982 431984 431985 431988 431994 431995 432006 432008 432010 432011 432011	FRONTIER-OHIO CINCINNATI BELL-OH OHIO BELL TEL CO  OKLAHOMA  LAVACA TEL CO-OK KANOKLA TEL ASSN-OK S. CENTRAL TEL - OK ALLTEL OKLAHOMA INC ATLAS TEL CO BEGGS TEL CO BIXBY TEL CO CANADIAN VALLEY TEL CARNEGIE TEL CO INC CENTRAL OKLAHOMA TEL CHEROKEE TEL CO CHICKASAW TEL CO CHOUTEAU TEL CO CIMARRON TEL CO OKLAHOMA COMM SYSTEM CROSS TEL CO DOBSON TEL CO GRAND TEL CO MEDICINE PARK TEL CO MEDICINE PARK TEL CO OKLAHOMA ALLTEL, INC OKLAHOMA ALLTEL, INC OKLAHOMA ALLTEL, INC	\$0 \$0 \$0 \$15,826,197 \$39,691 \$143,784 \$117,996 \$1,660,115 \$98,394 \$51,749 \$336,761 \$141,391 \$73,327 \$295,441 \$5,664 \$725,887 \$285,919 \$266,743 \$1,174,369 \$835,505 \$779,465 \$141,018 \$457,273 \$611,034 \$22,283 \$284,801	\$16,246,176 \$38,448 \$138,828 \$128,352 \$1,852,788 \$119,856 \$47,136 \$555,768 \$161,568 \$73,308 \$240,036 \$39,912 \$762,084 \$307,668 \$260,112 \$1,270,008 \$723,504 \$835,092 \$213,972 \$263,292 \$582,420 \$21,996 \$291,180	\$16,412,304 \$38,844 \$140,244 \$129,660 \$1,871,736 \$121,080 \$47,616 \$561,456 \$163,224 \$74,064 \$242,496 \$40,320 \$769,872 \$310,812 \$262,776 \$1,282,992 \$730,908 \$843,636 \$216,156 \$265,980 \$588,372 \$21,312 \$294,156	\$0 \$0 \$0 \$9,711 \$35,061 \$32,415 \$467,934 \$30,270 \$11,904 \$140,364 \$40,806 \$18,516 \$60,624 \$10,080 \$192,468 \$77,763 \$65,694 \$320,748 \$182,727 \$210,909 \$54,039 \$64,95 \$147,093 \$5,328 \$73,539 \$310,209 \$82,656	\$0 \$0 \$0 \$9,711 \$35,061 \$32,415 \$467,934 \$30,270 \$11,904 \$140,364 \$40,806 \$18,516 \$60,624 \$10,080 \$192,468 \$77,703 \$65,694 \$320,748 \$182,727 \$210,909 \$54,039 \$64,95 \$147,093 \$5,328 \$73,539 \$310,209 \$82,656	\$0 \$0 \$0 \$9,711 \$35,061 \$32,415 \$467,934 \$30,270 \$11,904 \$140,364 \$40,806 \$18,516 \$60,624 \$10,080 \$192,468 \$77,703 \$65,694 \$320,748 \$182,727 \$210,909 \$54,039 \$66,495 \$147,093 \$5,328 \$73,539	\$0 \$0 \$0 \$9,711 \$35,061 \$32,415 \$467,934 \$30,270 \$11,904 \$140,364 \$40,806 \$18,516 \$60,624 \$10,080 \$192,468 \$77,703 \$65,694 \$320,748 \$182,727 \$210,909 \$54,039 \$64,95 \$147,093 \$5,328 \$73,539 \$310,209 \$82,656
300682 305062 305150 TOTAL 431704 431788 431831 431965 431966 431968 431977 431977 431977 431979 431981 431982 431984 431985 431985 431988 431994 431995 432006 432008 432010 432011	FRONTIER-OHIO CINCINNATI BELL-OH OHIO BELL TEL CO  OKLAHOMA  LAVACA TEL CO-OK KANOKLA TEL ASSN-OK S. CENTRAL TEL - OK ALLTEL OKLAHOMA INC ATLAS TEL CO BEGGS TEL CO BIXBY TEL CO CANADIAN VALLEY TEL CARNEGIE TEL CO INC CENTRAL OKLAHOMA TEL CHEROKEE TEL CO CHICKASAW TEL CO CHICKASAW TEL CO CIMARRON TEL CO OKLAHOMA COMM SYSTEM CROSS TEL CO DOBSON TEL CO GRAND TEL CO MCLOUD TEL CO MCLOUD TEL CO MEDICINE PARK TEL CO MID-AMERICA TEL INC OKLAHOMA ALLTEL, INC	\$0 \$0 \$15,826,197 \$39,691 \$143,784 \$117,996 \$1,660,115 \$98,394 \$51,749 \$336,761 \$141,391 \$73,327 \$295,441 \$5,664 \$725,897 \$285,919 \$266,743 \$1,174,369 \$835,505 \$779,465 \$141,018 \$457,273 \$611,034 \$22,283 \$284,801 \$1,392,637 \$216,707	\$0 \$0 \$16,246,176 \$38,448 \$138,828 \$128,352 \$1,852,788 \$119,856 \$47,136 \$555,768 \$161,568 \$73,308 \$240,036 \$39,912 \$762,084 \$307,668 \$260,112 \$1,270,008 \$723,504 \$835,092 \$213,972 \$263,292 \$213,972 \$263,292 \$211,096 \$291,180 \$1,228,272 \$327,276	\$16,412,304 \$38,844 \$140,244 \$129,660 \$1,871,736 \$121,080 \$47,616 \$561,456 \$163,224 \$74,064 \$242,496 \$40,320 \$769,872 \$310,812 \$262,776 \$1,282,992 \$730,908 \$843,636 \$216,156 \$265,980 \$588,372 \$21,312 \$294,156 \$1,240,836 \$330,624	\$0 \$0 \$0 \$1,103,076 \$9,711 \$35,061 \$32,415 \$467,934 \$30,270 \$11,904 \$140,364 \$40,806 \$18,516 \$60,624 \$10,080 \$192,468 \$77,703 \$65,694 \$320,748 \$182,727 \$210,909 \$54,039 \$66,495 \$147,093 \$5,328 \$73,539 \$310,209	\$0 \$0 \$0 \$9,711 \$35,061 \$32,415 \$467,934 \$30,270 \$11,904 \$140,364 \$40,806 \$18,516 \$60,624 \$10,080 \$192,468 \$77,703 \$65,694 \$320,748 \$182,727 \$210,909 \$54,039 \$66,495 \$147,093 \$5,328 \$73,539 \$310,209	\$0 \$0 \$0 \$9,711 \$35,061 \$32,415 \$467,934 \$30,270 \$11,904 \$140,364 \$40,806 \$18,516 \$60,624 \$10,080 \$177,703 \$65,694 \$320,748 \$182,727 \$210,909 \$54,039 \$66,495 \$147,093 \$5,328 \$73,539 \$310,209 \$82,656	\$0 \$0 \$0 \$9,711 \$35,061 \$32,415 \$467,934 \$30,270 \$11,904 \$140,364 \$40,806 \$18,516 \$60,624 \$10,080 \$192,468 \$77,703 \$65,694 \$320,748 \$182,727 \$210,909 \$54,039 \$66,495 \$147,093 \$5,338 \$5,339 \$310,209
300682 305062 305150 TOTAL 431704 431788 431831 431965 431968 431974 431977 431979 431980 431981 431982 431984 431985 431988 431988 431988 431988 431988 431988 431988 431988 431988 431984 431985 431988 431984 431985 431984 431985 431984 431984 431985 431984 431984 431985 431984 431984 431984 431985 431984 431984 431985 432010 432011 432011 432011 432011	FRONTIER-OHIO CINCINNATI BELL-OH OHIO BELL TEL CO  OKLAHOMA  LAVACA TEL CO-OK KANOKLA TEL ASSN-OK S. CENTRAL TEL - OK ALLTEL OKLAHOMA INC ATLAS TEL CO BEGGS TEL CO BIABY TEL CO CANADIAN VALLEY TEL CARNEGIE TEL CO INC CENTRAL OKLAHOMA TEL CHEROKEE TEL CO CHIOKASAW TEL CO CHOUTEAU TEL CO CKLAHOMA COMM SYSTEM CROSS TEL CO DOBSON TEL CO OKLAHOMA COMM SYSTEM CROSS TEL CO DOBSON TEL CO MEDICINE PARK TEL CO MEDICINE PARK TEL CO OKLAHOMA ALLTEL, INC OKLAHOMA TEL & TEL OKLAHOMA TEL & TEL	\$0 \$0 \$15,826,197 \$39,691 \$143,784 \$117,996 \$1,660,115 \$98,394 \$51,749 \$336,761 \$141,391 \$73,327 \$295,441 \$5,664 \$725,887 \$285,919 \$266,743 \$1,174,369 \$835,505 \$779,465 \$141,018 \$457,273 \$611,034 \$22,283 \$284,801 \$1,392,637 \$216,707 \$262,170	\$0 \$0 \$16,246,176 \$38,448 \$138,828 \$128,352 \$1,852,788 \$119,856 \$47,136 \$555,768 \$161,568 \$73,308 \$240,036 \$39,912 \$762,084 \$307,668 \$260,112 \$1,270,008 \$723,504 \$835,092 \$213,972 \$263,292 \$582,420 \$21,180 \$1,228,272 \$327,276 \$250,404	\$16,412,304 \$38,844 \$140,244 \$129,660 \$1,871,736 \$121,080 \$47,616 \$561,456 \$163,224 \$74,064 \$242,496 \$40,320 \$769,872 \$310,812 \$262,776 \$1,282,992 \$730,908 \$843,636 \$216,156 \$265,980 \$588,372 \$21,312 \$294,156 \$1,240,836 \$330,624 \$252,960	\$0 \$0 \$9,711 \$35,061 \$32,415 \$467,934 \$30,270 \$11,904 \$140,364 \$40,806 \$18,516 \$60,624 \$10,080 \$192,468 \$77,703 \$65,694 \$320,748 \$182,727 \$210,909 \$54,039 \$64,95 \$147,093 \$53,28 \$73,539 \$310,209 \$82,656 \$63,240	\$0 \$0 \$0 \$9,711 \$35,061 \$32,415 \$467,934 \$30,270 \$11,904 \$140,364 \$40,806 \$18,516 \$60,624 \$10,080 \$192,468 \$77,703 \$65,694 \$320,748 \$182,727 \$210,909 \$54,039 \$64,495 \$147,093 \$53,28 \$73,539 \$310,209 \$82,656 \$63,240	\$0 \$0 \$9,711 \$35,061 \$32,415 \$467,934 \$30,270 \$11,904 \$140,364 \$40,806 \$18,516 \$60,624 \$10,080 \$192,468 \$77,703 \$65,694 \$320,748 \$182,727 \$210,909 \$54,039 \$64,495 \$147,093 \$53,28 \$73,539 \$310,209 \$82,656 \$63,240	\$0 \$0 \$0 \$9,711 \$35,061 \$32,415 \$467,934 \$30,270 \$11,904 \$140,364 \$40,806 \$18,516 \$60,624 \$10,080 \$192,468 \$77,703 \$65,694 \$320,748 \$182,727 \$210,909 \$54,039 \$54,039 \$54,039 \$53,28 \$73,539 \$73,539 \$73,539 \$73,539 \$73,539 \$73,539 \$73,539 \$73,539 \$73,539 \$73,539 \$73,539 \$73,539 \$73,539 \$73,539 \$73,539 \$73,539 \$73,539
300682 305062 305150 TOTAL 431704 431788 431831 431965 431966 431968 431977 431977 431977 431980 431981 431984 431984 431985 431988 431995 432006 432010 432011 432013 432014 432016	FRONTIER-OHIO CINCINNATI BELL-OH OHIO BELL TEL CO  OKLAHOMA  LAVACA TEL CO-OK KANOKLA TEL ASSN-OK S. CENTRAL TEL - OK ALLTEL OKLAHOMA INC ATLAS TEL CO BEGGS TEL CO BIXBY TEL CO CANADIAN VALLEY TEL CARNEGIE TEL CO INC CENTRAL OKLAHOMA TEL CHEROKEE TEL CO CHICKASAW TEL CO CHOUTEAU TEL CO CIMARRON TEL CO OKLAHOMA COMM SYSTEM CROSS TEL CO DOBSON TEL CO GRAND TEL CO MEDICINE PARK TEL CO MEDICINE PARK TEL CO MID-AMERICA TEL INC OKLAHOMA ALLTEL, INC OKLAHOMA TEL & TEL OKLAHOMA WESTERN TEL PANHANDLE TEL COOP	\$0 \$0 \$0 \$39,691 \$143,784 \$117,996 \$1,660,115 \$98,394 \$51,749 \$336,761 \$141,391 \$73,327 \$295,441 \$5,664 \$725,887 \$285,919 \$266,743 \$1,174,369 \$835,505 \$779,465 \$141,018 \$457,273 \$611,034 \$22,283 \$284,801 \$1,392,637 \$216,707 \$262,170 \$971,203	\$16,246,176 \$38,448 \$138,828 \$128,352 \$1,852,788 \$119,856 \$47,136 \$555,768 \$161,568 \$73,308 \$240,036 \$39,912 \$762,084 \$307,668 \$260,112 \$1,270,008 \$723,504 \$835,092 \$213,972 \$263,292 \$582,420 \$21,180 \$1,228,272 \$327,276 \$250,404 \$843,720	\$16,412,304 \$38,844 \$140,244 \$129,660 \$1,871,736 \$121,080 \$47,616 \$561,456 \$163,224 \$74,064 \$242,496 \$40,320 \$769,872 \$310,812 \$262,776 \$1,282,992 \$730,908 \$843,636 \$216,156 \$265,980 \$588,372 \$21,312 \$294,156 \$1,240,836 \$330,624 \$252,960 \$852,348	\$0 \$0 \$9,711 \$35,061 \$32,415 \$467,934 \$30,270 \$11,904 \$140,364 \$40,806 \$18,516 \$60,624 \$10,080 \$192,468 \$77,703 \$65,694 \$320,748 \$182,727 \$210,909 \$54,039 \$66,495 \$147,093 \$5,328 \$73,539 \$310,209 \$82,656 \$63,240 \$213,087	\$0, \$0, \$0, \$0, \$0, \$0, \$0, \$0, \$0, \$0,	\$0 \$0 \$0 \$9,711 \$35,061 \$32,415 \$467,934 \$30,270 \$11,904 \$140,364 \$40,806 \$18,516 \$60,624 \$10,080 \$192,468 \$77,703 \$65,694 \$320,748 \$182,727 \$210,909 \$54,039 \$66,495 \$147,093 \$5,328 \$73,539 \$310,209 \$82,656 \$63,240 \$213,087	\$0 \$0 \$0 \$9,711 \$35,061 \$32,415 \$467,934 \$30,270 \$11,904 \$140,364 \$40,806 \$18,516 \$60,624 \$10,080 \$192,468 \$77,703 \$65,694 \$320,748 \$182,727 \$210,909 \$54,039 \$66,495 \$147,093 \$5,328 \$73,539 \$82,656 \$63,240 \$213,087
300682 305062 305062 305150 TOTAL 431704 431788 431831 431965 431966 431976 431977 431979 431980 431981 431982 431984 431985 431988 431994 431995 432006 432010 432011 432013 432014 432016 432017 432017 432018 432020	FRONTIER-OHIO CINCINNATI BELL-OH OHIO BELL TEL CO  OKLAHOMA  LAVACA TEL CO-OK KANOKLA TEL ASSN-OK S. CENTRAL TEL - OK ALLTEL OKLAHOMA INC ATLAS TEL CO BEGGS TEL CO BIXBY TEL CO CANADIAN VALLEY TEL CARNEGIE TEL CO INC CENTRAL OKLAHOMA TEL CHEROKEE TEL CO CHICKASAW TEL CO CHOUTEAU TEL CO CIMARRON TEL CO OKLAHOMA COMM SYSTEM CROSS TEL CO DOBSON TEL CO GRAND TEL CO MCLOUD TEL CO MCLAHOMA ALLTEL, INC OKLAHOMA TEL & TEL OKLAHOMA WESTERN TEL PANHANDLE TEL COOP PINE TELEPHONE CO	\$0 \$0 \$0 \$39,691 \$143,784 \$117,996 \$1,660,115 \$98,394 \$51,749 \$336,761 \$141,391 \$73,327 \$295,441 \$5,664 \$725,887 \$285,919 \$266,743 \$1,174,369 \$335,505 \$779,465 \$141,018 \$457,273 \$611,034 \$22,283 \$284,801 \$1,392,637 \$216,707 \$262,170 \$971,203 \$253,825 \$3,118,463 \$262,211	\$16,246,176 \$38,448 \$138,828 \$128,352 \$1,852,788 \$119,856 \$47,136 \$555,768 \$161,568 \$73,308 \$240,036 \$39,912 \$762,084 \$307,668 \$260,112 \$1,270,008 \$723,504 \$835,092 \$213,972 \$263,292 \$582,420 \$21,096 \$291,180 \$1,228,272 \$327,276 \$250,404 \$843,720 \$343,128	\$16,412,304 \$38,844 \$140,244 \$129,660 \$1,871,736 \$121,080 \$47,616 \$561,456 \$163,224 \$74,064 \$242,496 \$40,320 \$769,872 \$310,812 \$262,776 \$1,282,992 \$730,908 \$843,636 \$216,156 \$265,980 \$588,372 \$21,312 \$294,156 \$1,240,836 \$330,624 \$252,960 \$852,348 \$346,632	\$0 \$0 \$9,711 \$35,061 \$32,415 \$467,934 \$30,270 \$11,904 \$140,364 \$40,806 \$18,516 \$60,624 \$10,080 \$192,468 \$77,703 \$65,694 \$320,748 \$182,727 \$210,909 \$54,039 \$54,039 \$64,95 \$147,093 \$5,328 \$73,539 \$310,209 \$82,656 \$63,240 \$213,087 \$86,658 \$784,845 \$76,908	\$0 \$0 \$0 \$9,711 \$35,061 \$32,415 \$467,934 \$30,270 \$11,904 \$140,364 \$40,806 \$18,516 \$60,624 \$10,080 \$192,468 \$77,703 \$65,694 \$320,748 \$182,727 \$210,909 \$54,039 \$66,495 \$147,039 \$5,328 \$73,539 \$310,209 \$82,656 \$63,240 \$213,087 \$86,658	\$0 \$0 \$0 \$9,711 \$35,061 \$32,415 \$467,934 \$30,270 \$11,904 \$140,364 \$40,806 \$18,516 \$60,624 \$10,080 \$192,468 \$77,703 \$65,694 \$320,748 \$182,727 \$210,909 \$54,039 \$66,495 \$147,033 \$5,328 \$73,539 \$310,209 \$82,656 \$63,240 \$213,087 \$86,658	\$0 \$0 \$0 \$9,711 \$35,061 \$32,415 \$467,934 \$30,270 \$11,904 \$140,364 \$40,806 \$18,516 \$60,624 \$10,080 \$192,468 \$77,703 \$65,694 \$320,748 \$182,727 \$210,909 \$54,039 \$64,95 \$147,093 \$5,328 \$73,539 \$147,093 \$5,328 \$73,539 \$310,209 \$82,656 \$63,240 \$213,087 \$86,658 \$784,845 \$76,908
300682 305062 305150 TOTAL 431704 431788 431831 431965 431966 431968 431977 431977 431977 431980 431981 431982 431984 431985 431988 431994 431995 432006 432010 432011 432011 432016 432017 432018 432020 432020	FRONTIER-OHIO CINCINNATI BELL-OH OHIO BELL TEL CO  OKLAHOMA  LAVACA TEL CO-OK KANOKLA TEL ASSN-OK S. CENTRAL TEL - OK ALLTEL OKLAHOMA INC ATLAS TEL CO BEGGS TEL CO BIXBY TEL CO CANADIAN VALLEY TEL CARNEGIE TEL CO INC CENTRAL OKLAHOMA TEL CHEROKEE TEL CO CHICKASAW TEL CO CHOUTEAU TEL CO CIMARRON TEL CO OKLAHOMA COMM SYSTEM CROSS TEL CO DOBSON TEL CO GRAND TEL CO MEDICINE PARK TEL CO MID-AMERICA TEL INC OKLAHOMA ALLTEL, INC OKLAHOMA ALLTEL, INC OKLAHOMA WESTERN TEL PANHANDLE TEL COOP PINE TELEPHONE CO PIONEER TEL COOP PINE TELEPHONE CO POTTAWATOMIE TEL CO SALINA-SPAVINAW TEL	\$0 \$0 \$0 \$39,691 \$143,784 \$117,996 \$1,660,115 \$98,394 \$51,749 \$336,761 \$141,391 \$73,327 \$295,441 \$5,664 \$725,887 \$285,919 \$266,743 \$1,174,369 \$835,505 \$779,465 \$141,018 \$457,273 \$611,034 \$22,283 \$284,801 \$1,392,637 \$216,707 \$262,170 \$971,203 \$253,825 \$3,118,463 \$262,211 \$237,966	\$16,246,176 \$38,448 \$138,828 \$128,352 \$1,852,788 \$119,856 \$47,136 \$555,768 \$161,568 \$773,308 \$240,036 \$39,912 \$762,084 \$307,668 \$260,112 \$1,270,008 \$723,504 \$835,092 \$213,972 \$263,292 \$213,972 \$263,292 \$582,420 \$21,180 \$1,228,272 \$327,276 \$250,404 \$843,720 \$343,128 \$3,107,604 \$304,512 \$311,856	\$16,412,304 \$38,844 \$140,244 \$129,660 \$1,871,736 \$121,080 \$47,616 \$561,456 \$163,224 \$74,064 \$242,496 \$40,320 \$769,872 \$310,812 \$262,776 \$1,282,992 \$730,908 \$843,636 \$216,156 \$265,980 \$588,372 \$21,312 \$294,156 \$1,240,836 \$330,624 \$252,960 \$852,348 \$346,632 \$331,39,380 \$337,632 \$315,048	\$0 \$0 \$9,711 \$35,061 \$32,415 \$467,934 \$30,270 \$11,904 \$140,364 \$40,806 \$18,516 \$60,624 \$10,080 \$192,468 \$77,703 \$65,694 \$320,748 \$182,727 \$210,909 \$54,039 \$66,495 \$147,093 \$66,495 \$147,093 \$66,594 \$73,539 \$310,209 \$82,656 \$63,240 \$213,087 \$86,658 \$784,845 \$784,845	\$0 \$0 \$0 \$9,711 \$35,061 \$32,415 \$467,934 \$30,270 \$11,904 \$140,364 \$40,806 \$18,516 \$60,624 \$10,080 \$192,468 \$77,703 \$65,694 \$320,748 \$182,727 \$210,909 \$54,039 \$64,95 \$147,093 \$54,039 \$64,95 \$147,093 \$53,28 \$73,539 \$310,209 \$84,656 \$63,240 \$213,087 \$86,658 \$784,845 \$76,908 \$78,762	\$0 \$0 \$0 \$9,711 \$35,061 \$32,415 \$467,934 \$30,270 \$11,904 \$140,364 \$40,806 \$18,516 \$60,624 \$10,080 \$192,468 \$77,703 \$65,694 \$320,748 \$182,727 \$210,909 \$54,039 \$66,495 \$147,093 \$66,495 \$147,093 \$63,280 \$73,539 \$310,209 \$82,656 \$63,240 \$213,087 \$86,658 \$784,845 \$784,845 \$76,908 \$78,762	\$0 \$0 \$0 \$9,711 \$35,061 \$32,415 \$467,934 \$30,270 \$11,904 \$140,364 \$40,806 \$18,516 \$60,624 \$10,080 \$192,468 \$77,703 \$65,694 \$320,748 \$182,727 \$210,909 \$54,039 \$66,495 \$147,093 \$5,328 \$73,539 \$310,209 \$82,656 \$63,240 \$213,087 \$86,658 \$784,845 \$76,908 \$78,762
300682 305062 305062 305150 TOTAL 431704 431788 431831 431965 431966 431968 431977 431977 431977 431980 431981 431984 431984 431984 431985 432006 432010 432011 432013 432016 432017 432018 432020 432022 432022	FRONTIER-OHIO CINCINNATI BELL-OH OHIO BELL TEL CO  OKLAHOMA  LAVACA TEL CO-OK KANOKLA TEL ASSN-OK S. CENTRAL TEL - OK ALLTEL OKLAHOMA INC ATLAS TEL CO BEGGS TEL CO BIXBY TEL CO CANADIAN VALLEY TEL CARNEGIE TEL CO INC CENTRAL OKLAHOMA TEL CHEROKEE TEL CO CHICKASAW TEL CO CHOUTEAU TEL CO CIMARRON TEL CO CKLAHOMA COMM SYSTEM CROSS TEL CO DOBSON TEL CO GRAND TEL CO MCLOUD TEL CO MCLOUD TEL CO MCLOUD TEL CO MCLOUD TEL CO MCLAHOMA ALLTEL, INC OKLAHOMA TEL & TEL COKLAHOMA WESTERN TEL PANHANDLE TEL COOP PINE TELEPHONE CO PIONEER TEL COOP PINE TELEPHONE CO SALINA-SPAVINAW TEL SHIDLER TEL CO SALINA-SPAVINAW TEL SHIDLER TEL CO	\$0 \$0 \$0 \$39,691 \$143,784 \$117,996 \$1,660,115 \$98,394 \$51,749 \$336,761 \$141,391 \$73,327 \$295,441 \$5,664 \$725,887 \$285,919 \$266,743 \$1,174,369 \$835,505 \$779,465 \$141,018 \$457,273 \$611,034 \$22,283 \$284,801 \$1,392,637 \$216,707 \$262,170 \$971,203 \$253,825 \$3,118,463 \$262,211 \$237,966 \$74,346	\$16,246,176 \$38,448 \$138,828 \$128,352 \$1,852,788 \$119,856 \$47,136 \$555,768 \$161,568 \$73,308 \$240,036 \$39,912 \$762,084 \$307,668 \$260,112 \$1,270,008 \$723,504 \$835,092 \$213,972 \$263,292 \$582,420 \$21,966 \$291,180 \$1,228,272 \$327,276 \$250,404 \$843,720 \$343,128 \$3,107,604 \$304,511 \$311,856 \$72,528	\$16,412,304 \$38,844 \$140,244 \$129,660 \$1,871,736 \$121,080 \$47,616 \$561,456 \$163,224 \$74,064 \$242,496 \$40,320 \$769,872 \$310,812 \$262,776 \$1,282,992 \$730,908 \$843,636 \$216,156 \$265,980 \$588,372 \$21,312 \$294,156 \$1,240,836 \$330,624 \$330,624 \$330,632 \$331,39,380 \$307,632 \$315,048 \$73,272	\$0 \$0 \$0 \$9,711 \$35,061 \$32,415 \$467,934 \$30,270 \$11,904 \$140,364 \$40,806 \$18,516 \$60,624 \$10,080 \$192,468 \$77,703 \$65,694 \$320,748 \$182,727 \$210,909 \$54,039 \$66,495 \$147,093 \$53,328 \$73,539 \$310,209 \$82,656 \$63,240 \$213,087 \$86,658 \$784,845 \$76,908 \$78,762 \$18,318	\$0, \$0 \$0, \$0 \$9,711 \$35,061 \$32,415 \$467,934 \$30,270 \$11,904 \$140,364 \$40,806 \$18,516 \$60,624 \$10,080 \$192,468 \$77,703 \$65,694 \$320,748 \$182,727 \$210,909 \$54,039 \$66,495 \$147,093 \$53,28 \$73,539 \$310,209 \$82,656 \$63,240 \$213,087 \$86,658 \$784,845 \$76,908 \$78,762 \$18,318	\$0 \$0 \$0 \$9,711 \$35,061 \$32,415 \$467,934 \$30,270 \$11,904 \$140,364 \$40,806 \$18,516 \$60,624 \$10,080 \$192,468 \$77,703 \$65,694 \$320,748 \$182,727 \$210,909 \$54,039 \$66,495 \$147,093 \$5,328 \$73,539 \$310,209 \$2,656 \$63,240 \$213,087 \$86,658 \$784,845 \$76,908 \$78,762 \$18,318	\$0 \$0 \$0 \$9,711 \$35,061 \$32,415 \$467,934 \$30,270 \$11,904 \$140,364 \$40,806 \$18,516 \$60,624 \$10,080 \$192,468 \$77,703 \$65,694 \$320,748 \$182,727 \$210,909 \$54,039 \$66,495 \$147,093 \$5,328 \$73,539 \$310,209 \$82,656 \$63,240 \$213,087 \$86,658 \$784,845 \$76,908 \$784,845 \$76,908 \$787,762 \$18,318
300682 305062 305062 305150 TOTAL 431704 431788 431831 431965 431966 431968 431977 431977 431977 431981 431982 431984 431985 431984 431985 431989 432006 432006 432010 432011 432011 432011 432016 432017 432018 432020 432022 432022 432023 432023	FRONTIER-OHIO CINCINNATI BELL-OH OHIO BELL TEL CO  OKLAHOMA  LAVACA TEL CO-OK KANOKLA TEL ASSN-OK S. CENTRAL TEL - OK ALLTEL OKLAHOMA INC ATLAS TEL CO BEGGS TEL CO BIXBY TEL CO CANADIAN VALLEY TEL CARNEGIE TEL CO INC CENTRAL OKLAHOMA TEL CHEROKEE TEL CO CHICKASAW TEL CO CHICKASAW TEL CO CHOUTEAU TEL CO CIMARRON TEL CO OKLAHOMA COMM SYSTEM CROSS TEL CO DOBSON TEL CO GRAND TEL CO MEDICINE PARK TEL CO MID-AMERICA TEL INC OKLAHOMA ALLTEL, INC OKLAHOMA WESTERN TEL PANHANDLE TEL COOP PINE TELEPHONE CO PIONEER TEL COOP SALINA-SPAVINAW TEL SHIDLER TEL CO SW OKLAHOMA TEL CO	\$15,826,197 \$39,691 \$143,784 \$117,996 \$1,660,115 \$98,394 \$51,749 \$336,761 \$141,391 \$73,327 \$295,441 \$5,664 \$725,887 \$285,919 \$266,743 \$1,174,369 \$835,505 \$779,465 \$141,018 \$457,273 \$611,034 \$22,283 \$284,801 \$1,392,637 \$216,707 \$262,170 \$971,203 \$253,825 \$3,118,463 \$262,211 \$237,966 \$74,346 \$25,735	\$16,246,176 \$38,448 \$138,828 \$128,352 \$1,852,788 \$119,856 \$47,136 \$555,768 \$161,568 \$73,308 \$240,036 \$39,912 \$762,084 \$307,668 \$260,112 \$1,270,008 \$723,504 \$835,092 \$213,972 \$263,292 \$582,420 \$21,096 \$291,180 \$1,228,272 \$327,276 \$250,404 \$434,720 \$311,856 \$72,528 \$26,796	\$16,412,304 \$38,844 \$140,244 \$129,660 \$1,871,736 \$121,080 \$47,616 \$561,456 \$163,224 \$74,064 \$242,496 \$40,320 \$769,872 \$310,812 \$262,776 \$1,282,992 \$730,998 \$843,636 \$216,156 \$265,980 \$588,372 \$21,312 \$294,156 \$1,240,836 \$330,624 \$252,960 \$852,348 \$346,632 \$3,139,380 \$307,632 \$3,139,380 \$307,632 \$315,048 \$73,272 \$27,072	\$0, \$0 \$0, \$0 \$0, \$0 \$9,711 \$35,061 \$32,415 \$467,934 \$30,270 \$11,904 \$140,364 \$40,806 \$18,516 \$60,624 \$10,080 \$192,468 \$77,703 \$65,694 \$320,748 \$182,727 \$210,909 \$54,039 \$66,495 \$147,093 \$5,328 \$73,539 \$310,209 \$82,656 \$63,240 \$213,087 \$86,658 \$78,762 \$13,087 \$86,658 \$78,762 \$18,318 \$6,768	\$0, \$0, \$0, \$0, \$0, \$0, \$0, \$0, \$0, \$0,	\$0, \$0 \$0, \$0 \$0, \$0 \$9,711 \$35,061 \$32,415 \$467,934 \$30,270 \$11,904 \$140,364 \$40,806 \$18,516 \$60,624 \$10,080 \$192,468 \$77,703 \$65,694 \$320,748 \$182,727 \$210,909 \$54,039 \$66,495 \$147,093 \$5,328 \$73,539 \$310,209 \$82,656 \$63,240 \$213,087 \$86,658 \$78,762 \$13,087 \$86,658 \$78,762 \$18,318 \$6,768	\$0 \$0 \$0 \$9,711 \$35,061 \$32,415 \$467,934 \$30,270 \$11,904 \$140,364 \$40,806 \$18,516 \$60,624 \$10,080 \$192,468 \$77,703 \$65,694 \$320,748 \$182,727 \$210,909 \$54,039 \$66,495 \$147,093 \$5,328 \$73,539 \$310,209 \$82,656 \$63,240 \$21,087 \$86,658 \$78,76,908 \$78,766 \$18,318 \$78,766 \$18,318 \$78,766 \$18,318 \$76,668
300682 305062 305062 305150 TOTAL 431704 431788 431831 431965 431966 431974 431977 431979 431980 431981 431982 431984 431985 431984 431985 431984 431994 431995 432006 432010 432011 432014 432016 432017 432018 432022 432022 432022 432023 432025 432025	FRONTIER-OHIO CINCINNATI BELL-OH OHIO BELL TEL CO  OKLAHOMA  LAVACA TEL CO-OK KANOKLA TEL ASSN-OK S. CENTRAL TEL - OK ALLTEL OKLAHOMA INC ATLAS TEL CO BEGGS TEL CO BIXBY TEL CO CANADIAN VALLEY TEL CARNEGIE TEL CO INC CENTRAL OKLAHOMA TEL CHEROKEE TEL CO CHICKASAW TEL CO CHICKASAW TEL CO CHICKASAW TEL CO COMLAHOMA COMM SYSTEM CROSS TEL CO DOBSON TEL CO MEDICINE PARK TEL CO MEDICINE PARK TEL CO MID-AMERICA TEL INC OKLAHOMA ALLTEL, INC OKLAHOMA ALLTEL, INC OKLAHOMA WESTERN TEL PANHANDLE TEL COOP PINE TELEPHONE CO PIONEER TEL COOP INC POTTAWATOMIE TEL CO SW OKLAHOMA TEL CO TERRAL TEL CO TERRAL TEL CO TERRAL TEL CO	\$0 \$0 \$0 \$15,826,197 \$39,691 \$143,784 \$117,996 \$1,660,115 \$98,394 \$51,749 \$336,761 \$141,391 \$73,327 \$295,441 \$5,664 \$725,887 \$285,919 \$266,743 \$1,174,369 \$835,505 \$779,465 \$141,018 \$457,273 \$611,034 \$22,283 \$284,801 \$1,392,637 \$216,707 \$262,170 \$971,203 \$253,825 \$3,118,463 \$262,211 \$237,966 \$74,346 \$24,346 \$25,735 \$37,013	\$16,246,176 \$38,448 \$138,828 \$128,352 \$1,852,788 \$119,856 \$47,136 \$555,768 \$161,568 \$73,308 \$240,036 \$39,912 \$762,084 \$307,668 \$260,112 \$1,270,008 \$723,504 \$835,092 \$213,972 \$263,292 \$213,972 \$263,292 \$213,972 \$263,292 \$213,972 \$263,292 \$327,276 \$250,404 \$843,720 \$311,856 \$72,528 \$3,107,604 \$304,512 \$311,856 \$72,528 \$26,796 \$34,092	\$16,412,304 \$38,844 \$140,244 \$129,660 \$1,871,736 \$121,080 \$47,616 \$561,456 \$163,224 \$74,064 \$242,496 \$40,320 \$769,872 \$310,812 \$262,776 \$1,282,992 \$730,908 \$843,636 \$216,156 \$265,980 \$588,372 \$21,312 \$294,156 \$1,240,836 \$330,624 \$252,960 \$852,348 \$346,632 \$3,139,380 \$307,632 \$315,048 \$73,272 \$27,072 \$34,440	\$0, \$0, \$0, \$0, \$0, \$0, \$0, \$0, \$0, \$0,	\$0, \$0, \$0, \$0, \$0, \$0, \$0, \$0, \$0, \$0,	\$0, \$0 \$0, \$0 \$1,103,076 \$9,711 \$35,061 \$32,415 \$467,934 \$30,270 \$11,904 \$140,364 \$40,806 \$18,516 \$60,624 \$10,080 \$192,468 \$77,703 \$65,694 \$320,748 \$182,727 \$210,909 \$54,039 \$66,495 \$147,093 \$5,328 \$73,539 \$310,209 \$82,656 \$63,240 \$213,087 \$86,658 \$784,845 \$76,908 \$78,762 \$18,318 \$76,698 \$78,762 \$18,318 \$76,688 \$78,762 \$18,318	\$0 \$0 \$0 \$9,711 \$35,061 \$32,415 \$467,934 \$30,270 \$11,904 \$140,364 \$40,806 \$18,516 \$60,624 \$10,080 \$192,468 \$77,703 \$65,694 \$320,748 \$182,727 \$210,909 \$54,039 \$66,495 \$147,093 \$5,328 \$73,539 \$147,093 \$5,328 \$73,539 \$81,209 \$82,656 \$63,240 \$13,087 \$86,658 \$78,762 \$18,318 \$76,908 \$78,762 \$18,318 \$6,768 \$8,610
300682 305062 305062 305150 TOTAL 431704 431788 431831 431965 431968 431976 431977 431979 431980 431981 431982 431984 431985 431988 431994 431995 432006 432010 432011 432013 432014 432016 432017 432017 432018 432020 432022 432022 432022 432029 432030	FRONTIER-OHIO CINCINNATI BELL-OH OHIO BELL TEL CO  OKLAHOMA  LAVACA TEL CO-OK KANOKLA TEL ASSN-OK S. CENTRAL TEL - OK ALLTEL OKLAHOMA INC ATLAS TEL CO BEGGS TEL CO BIMBY TEL CO CANADIAN VALLEY TEL CARNEGIE TEL CO INC CENTRAL OKLAHOMA TEL CHEROKEE TEL CO CHICKASAW TEL CO CHICKASAW TEL CO CHOUTEAU TEL CO CHOUTEAU TEL CO OKLAHOMA COMM SYSTEM CROSS TEL CO DOBSON TEL CO MEDICINE PARK TEL CO MEDICINE PARK TEL CO MID-AMERICA TEL INC OKLAHOMA ALLTEL, INC OKLAHOMA TEL & TEL OKLAHOMA TEL & TEL PANHANDLE TEL COOP PIONEER TEL COOP INC POTTAWATOMIE TEL CO SALINA-SPAVINAW TEL SHIDLER TEL CO TERRAL TEL CO TOTAH TELEPHONE CO	\$0 \$0 \$0 \$15,826,197 \$39,691 \$143,784 \$117,996 \$1,660,115 \$98,394 \$51,749 \$336,761 \$141,391 \$73,327 \$295,441 \$5,664 \$725,887 \$285,919 \$266,743 \$1,174,369 \$335,505 \$779,465 \$141,018 \$457,273 \$611,034 \$22,283 \$284,801 \$1,392,637 \$216,707 \$262,170 \$971,203 \$253,825 \$3,118,463 \$25,365 \$74,346 \$25,735 \$37,013 \$262,705	\$16,246,176 \$38,448 \$138,828 \$128,352 \$1,852,788 \$119,856 \$47,136 \$555,768 \$161,568 \$73,308 \$240,036 \$39,912 \$762,084 \$307,668 \$260,112 \$1,270,008 \$723,504 \$835,092 \$213,972 \$263,292 \$213,972 \$263,292 \$213,972 \$250,404 \$843,720 \$327,276 \$250,404 \$843,720 \$343,128 \$3,107,604 \$304,512 \$311,856 \$72,528 \$26,796 \$344,092 \$272,688	\$16,412,304 \$38,844 \$140,244 \$129,660 \$1,871,736 \$121,080 \$47,616 \$561,456 \$163,224 \$74,064 \$242,496 \$40,320 \$769,872 \$310,812 \$262,776 \$1,282,992 \$730,908 \$843,636 \$216,156 \$265,980 \$588,372 \$21,312 \$294,156 \$1,240,836 \$330,624 \$252,960 \$852,348 \$346,632 \$313,3380 \$307,632 \$315,048 \$73,272 \$27,072 \$34,440 \$275,472	\$0 \$0 \$0 \$9,711 \$35,061 \$32,415 \$467,934 \$30,270 \$11,904 \$140,366 \$18,516 \$60,624 \$10,080 \$192,468 \$77,703 \$65,694 \$320,748 \$182,727 \$210,999 \$54,039 \$64,95 \$147,093 \$5,328 \$73,539 \$310,209 \$82,656 \$63,240 \$213,087 \$86,658 \$78,789 \$18,518 \$78,789 \$10,999	\$0 \$0 \$0 \$9,711 \$35,061 \$32,415 \$467,934 \$30,270 \$11,904 \$140,364 \$10,080 \$18,516 \$60,624 \$10,080 \$192,468 \$77,703 \$65,694 \$320,748 \$182,727 \$210,909 \$54,039 \$64,95 \$147,093 \$5,328 \$73,539 \$310,209 \$82,656 \$63,240 \$213,087 \$86,658 \$78,484 \$78,782	\$0, \$0, \$0, \$0, \$0, \$0, \$0, \$0, \$0, \$0,	\$0 \$0 \$0 \$9,711 \$35,061 \$32,415 \$467,934 \$30,270 \$11,904 \$140,364 \$40,806 \$18,516 \$60,624 \$10,080 \$192,468 \$77,703 \$65,694 \$320,748 \$182,727 \$210,909 \$54,039 \$54,039 \$54,039 \$54,039 \$54,039 \$54,039 \$54,039 \$73,539 \$1147,093 \$5,328 \$73,539 \$310,209 \$82,656 \$63,240 \$213,087 \$86,658 \$784,845 \$76,908 \$78,762 \$18,318 \$6,769 \$18,318 \$6,769 \$18,318 \$6,669 \$88,610 \$68,868
300682 305062 305062 305150 TOTAL 431704 431788 431831 431965 431966 431968 431977 431977 431977 431980 431981 431984 431984 431984 431985 432006 432010 432011 432013 432014 432016 432017 432018 432017 432018 432022 432023 432020 432022 432023 432023 432030 432032	FRONTIER-OHIO CINCINNATI BELL-OH OHIO BELL TEL CO  OKLAHOMA  LAVACA TEL CO-OK KANOKLA TEL ASSN-OK S. CENTRAL TEL - OK ALLTEL OKLAHOMA INC ATLAS TEL CO BEGGS TEL CO BEGGS TEL CO CANADIAN VALLEY TEL CARNEGIE TEL CO INC CENTRAL OKLAHOMA TEL CHEROKEE TEL CO CHICKASAW TEL CO CHOUTEAU TEL CO CIMARRON TEL CO CKLAHOMA COMM SYSTEM CROSS TEL CO DOBSON TEL CO GRAND TEL CO MCLOUD TEL CO MCLOUD TEL CO MCLOUD TEL CO MCLOUD TEL CO MCLAHOMA ALLTEL, INC OKLAHOMA ALLTEL, INC OKLAHOMA WESTERN TEL PANHANDLE TEL COOP PINE TELEPHONE CO PIONEER TEL CO SALINA-SPAVINAW TEL SHIDLER TEL CO TERRAL TEL CO TOTAH TELEPHONE CO TOTAH TELEPHONE CO TOTAH TELEPHONE CO VALLIANT TEL CO VALIANT TEL CO V	\$0 \$0 \$0 \$15,826,197 \$39,691 \$143,784 \$117,996 \$1,660,115 \$98,394 \$51,749 \$336,761 \$141,391 \$73,327 \$295,441 \$5,664 \$725,887 \$285,919 \$266,743 \$1,174,369 \$835,505 \$779,465 \$141,018 \$457,273 \$611,034 \$22,283 \$284,801 \$1,392,637 \$216,707 \$262,170 \$971,203 \$253,825 \$3,118,463 \$262,711 \$237,966 \$74,346 \$25,735 \$37,013 \$262,705 \$45,037	\$16,246,176 \$38,448 \$138,828 \$128,352 \$1,852,788 \$119,856 \$47,136 \$555,768 \$161,568 \$73,308 \$240,036 \$39,912 \$762,084 \$307,668 \$260,112 \$1,270,008 \$723,504 \$835,092 \$213,972 \$263,292 \$582,420 \$211,800 \$1,228,272 \$250,404 \$843,720 \$343,128 \$3,107,604 \$304,512 \$311,856 \$72,528 \$26,796 \$34,092 \$272,688 \$63,672	\$16,412,304 \$38,844 \$140,244 \$129,660 \$1,871,736 \$121,080 \$47,616 \$561,456 \$163,224 \$74,064 \$242,496 \$40,320 \$769,872 \$310,812 \$262,776 \$1,282,992 \$730,908 \$843,636 \$216,156 \$265,980 \$588,372 \$21,312 \$294,156 \$1,240,836 \$330,624 \$252,960 \$852,348 \$346,632 \$3,139,380 \$307,632 \$315,048 \$73,272 \$27,072 \$27,072 \$34,440 \$275,472 \$64,320	\$0 \$0 \$0 \$9,711 \$35,061 \$32,415 \$467,934 \$30,270 \$11,904 \$140,364 \$40,806 \$18,516 \$60,624 \$10,080 \$192,468 \$77,703 \$65,694 \$320,748 \$182,727 \$210,909 \$54,039 \$66,495 \$147,093 \$5,328 \$73,539 \$310,209 \$26,656 \$63,240 \$213,087 \$86,658 \$784,845 \$76,908 \$78,762 \$18,318 \$6,768 \$8,610 \$68,868 \$8,610 \$68,868 \$16,080	\$0, \$0 \$0, \$0 \$9,711 \$35,061 \$32,415 \$467,934 \$30,270 \$11,904 \$140,364 \$40,806 \$18,516 \$60,624 \$10,080 \$192,468 \$77,703 \$65,694 \$320,748 \$182,727 \$210,909 \$54,039 \$66,495 \$147,093 \$5,328 \$73,539 \$310,209 \$26,656 \$63,240 \$213,087 \$86,658 \$784,845 \$76,908 \$78,762 \$18,318 \$6,768 \$8,610 \$66,868 \$8,610 \$66,868 \$8,610 \$66,868	\$0 \$0 \$0 \$9,711 \$35,061 \$32,415 \$467,934 \$30,270 \$11,904 \$140,364 \$40,806 \$18,516 \$60,624 \$10,080 \$192,468 \$77,703 \$65,694 \$320,748 \$182,727 \$210,909 \$54,039 \$66,495 \$147,093 \$5,328 \$73,539 \$310,209 \$2,666 \$63,240 \$213,087 \$86,658 \$784,845 \$76,908 \$78,762 \$18,318 \$6,768 \$8,610 \$66,868 \$8,610 \$66,868 \$8,610 \$66,868	\$0 \$0 \$0 \$9,711 \$35,061 \$32,415 \$467,934 \$30,270 \$11,904 \$140,364 \$40,806 \$18,516 \$60,624 \$10,080 \$192,468 \$77,703 \$65,694 \$320,748 \$182,727 \$210,909 \$54,039 \$66,495 \$147,093 \$5,328 \$73,539 \$310,209 \$25,328 \$73,539 \$310,209 \$26,656 \$63,240 \$213,087 \$86,658 \$784,845 \$76,908 \$78,762 \$18,318 \$6,768 \$8,6768 \$8,6768 \$8,6768 \$8,6768 \$8,6768 \$8,6768 \$8,6768 \$8,6768 \$8,6768 \$8,6768 \$8,6768 \$8,6768 \$8,6768 \$8,6768 \$8,6768 \$8,6768 \$8,6768 \$8,6768
300682 305062 305062 305150 TOTAL 431704 431788 431831 431965 431966 431968 431977 431977 431979 431981 431982 431984 431985 431984 431985 431984 431995 432006 432010 432011 432011 432013 432014 432016 432020 432022 432023 432023 432030 432030 432030 432030	FRONTIER-OHIO CINCINNATI BELL-OH OHIO BELL TEL CO  OKLAHOMA  LAVACA TEL CO-OK KANOKLA TEL ASSN-OK S. CENTRAL TEL - OK ALLTEL OKLAHOMA INC ATLAS TEL CO BEGGS TEL CO BIMBY TEL CO CANADIAN VALLEY TEL CARNEGIE TEL CO INC CENTRAL OKLAHOMA TEL CHEROKEE TEL CO CHICKASAW TEL CO CHICKASAW TEL CO CHOUTEAU TEL CO CHOUTEAU TEL CO OKLAHOMA COMM SYSTEM CROSS TEL CO DOBSON TEL CO MEDICINE PARK TEL CO MEDICINE PARK TEL CO MID-AMERICA TEL INC OKLAHOMA ALLTEL, INC OKLAHOMA TEL & TEL OKLAHOMA TEL & TEL PANHANDLE TEL COOP PIONEER TEL COOP INC POTTAWATOMIE TEL CO SALINA-SPAVINAW TEL SHIDLER TEL CO TERRAL TEL CO TOTAH TELEPHONE CO	\$0 \$0 \$0 \$15,826,197 \$39,691 \$143,784 \$117,996 \$1,660,115 \$98,394 \$51,749 \$336,761 \$141,391 \$73,327 \$295,441 \$5,664 \$725,887 \$285,919 \$266,743 \$1,174,369 \$335,505 \$779,465 \$141,018 \$457,273 \$611,034 \$22,283 \$284,801 \$1,392,637 \$216,707 \$262,170 \$971,203 \$253,825 \$3,118,463 \$25,365 \$74,346 \$25,735 \$37,013 \$262,705	\$16,246,176 \$38,448 \$138,828 \$128,352 \$1,852,788 \$119,856 \$47,136 \$555,768 \$161,568 \$73,308 \$240,036 \$39,912 \$762,084 \$307,668 \$260,112 \$1,270,008 \$723,504 \$835,092 \$213,972 \$263,292 \$213,972 \$263,292 \$213,972 \$250,404 \$843,720 \$327,276 \$250,404 \$843,720 \$343,128 \$3,107,604 \$304,512 \$311,856 \$72,528 \$26,796 \$344,092 \$272,688	\$16,412,304 \$38,844 \$140,244 \$129,660 \$1,871,736 \$121,080 \$47,616 \$561,456 \$163,224 \$74,064 \$242,496 \$40,320 \$769,872 \$310,812 \$262,776 \$1,282,992 \$730,908 \$843,636 \$216,156 \$265,980 \$588,372 \$21,312 \$294,156 \$1,240,836 \$330,624 \$252,960 \$852,348 \$346,632 \$313,3380 \$307,632 \$315,048 \$73,272 \$27,072 \$34,440 \$275,472	\$0 \$0 \$0 \$9,711 \$35,061 \$32,415 \$467,934 \$30,270 \$11,904 \$140,366 \$18,516 \$60,624 \$10,080 \$192,468 \$77,703 \$65,694 \$320,748 \$182,727 \$210,999 \$54,039 \$64,95 \$147,093 \$5,328 \$73,539 \$310,209 \$82,656 \$63,240 \$213,087 \$86,658 \$78,789 \$18,518 \$78,789 \$10,999	\$0 \$0 \$0 \$9,711 \$35,061 \$32,415 \$467,934 \$30,270 \$11,904 \$140,364 \$10,080 \$18,516 \$60,624 \$10,080 \$192,468 \$77,703 \$65,694 \$320,748 \$182,727 \$210,909 \$54,039 \$64,95 \$147,093 \$5,328 \$73,539 \$310,209 \$82,656 \$63,240 \$213,087 \$86,658 \$78,484 \$78,782	\$0, \$0, \$0, \$0, \$0, \$0, \$0, \$0, \$0, \$0,	\$0 \$0 \$0 \$9,711 \$35,061 \$32,415 \$467,934 \$30,270 \$11,904 \$140,364 \$40,806 \$18,516 \$60,624 \$10,080 \$192,468 \$77,703 \$65,694 \$320,748 \$182,727 \$210,909 \$54,039 \$64,95 \$147,093 \$5,328 \$73,539 \$73,539 \$310,209 \$82,656 \$63,240 \$213,087 \$86,658 \$784,845 \$76,908 \$78,762 \$18,318 \$67,690 \$78,762 \$18,318 \$67,690 \$78,762 \$18,318 \$67,690 \$78,762 \$18,318 \$67,688 \$86,610 \$66,686

Table 3.13 Long Term Support Payment Projections by Study Area

Study Area ID Code	Study Area Name	1998 Total	1999 Total	2000 Total	2000 1st Quarter	2000 2nd Quarter	2000 3rd Quarter	2000 4th Quarter
ID Code	Study Area Name	Total	Total	Total	13t Quarter	Zilu Quartei	Sid Quarter	4tii Quartei
	SANTA ROSA TEL COOP	\$38,496	\$37,728	\$38,112	\$9,528	\$9,528	\$9,528	\$9,528
435215	SOUTHWESTERN BELL-OK	\$0	\$0	\$0	\$0	\$0	\$0	\$0
TOTAL	OREGON	\$10,471,338	\$9,159,840	\$9,253,548	\$2,313,387	\$2,313,387	\$2,313,387	\$2,313,387
	MIDVALE TEL EXCH -OR	\$26,623	\$31,704	\$32,028	\$8.007	\$8,007	\$8,007	\$8,007
	BEAVER CREEK COOP	\$369,576	\$314,364	\$317,580	\$79,395	\$79,395	\$79,395	\$79,395
	CENTURYTEL-EA OREGON	\$5,702,939	\$4,919,328	\$4,969,632	\$1,242,408	\$1,242,408	\$1,242,408	\$1,242,408
	CANBY TEL ASSN	\$0 \$311,418	\$9,444	\$9,540	\$2,385	\$2,385	\$2,385	\$2,385
	CLEAR CREEK MUTUAL COLTON TEL CO	\$147,869	\$256,452 \$140,592	\$259,080 \$142,032	\$64,770 \$35,508	\$64,770 \$35,508	\$64,770 \$35,508	\$64,770 \$35,508
	EAGLE TEL SYSTEMS	\$77,401	\$79,704	\$80,520	\$20,130	\$20,130	\$20,130	\$20,130
	CASCADE UTIL INC	\$327,103	\$278,616	\$281,460	\$70,365	\$70,365	\$70,365	\$70,365
	GERVAIS TELEPHONE CO	\$26,735	\$26,004	\$26,268	\$6,567	\$6,567	\$6,567	\$6,567
	ROOME TELECOMM INC HELIX TEL CO.	\$180,803 \$89,395	\$199,716 \$94,884	\$201,756 \$95,856	\$50,439 \$23,964	\$50,439 \$23,964	\$50,439 \$23,964	\$50,439 \$23,964
	HOME TELEPHONE CO	\$41,497	\$42,072	\$42,504	\$10,626	\$10,626	\$10,626	\$10,626
532378	TRANS-CASCADES TEL	\$63,402	\$52,212	\$52,752	\$13,188	\$13,188	\$13,188	\$13,188
	MOLALLA TEL CO.	\$698,250	\$623,436	\$629,808	\$157,452	\$157,452	\$157,452	\$157,452
	OREGON (CONT.) MONITOR COOP TEL	\$86,677	\$84,180	\$85,044	\$21,261	\$21,261	\$21,261	\$21,261
	MONROE TELEPHONE CO.	\$77,688	\$81,612	\$82,452	\$20,613	\$20,613	\$20,613	\$20,613
	MT. ANGEL TEL CO.	\$43,985	\$42,132	\$42,564	\$10,641	\$10,641	\$10,641	\$10,641
	NEHALEM TEL & TEL	\$27,043	\$15,072	\$15,228	\$3,807	\$3,807	\$3,807	\$3,807
	NORTH STATE TEL CO.	\$12,721	\$6,948 \$70,603	\$7,020 \$71,412	\$1,755 \$17,952	\$1,755 \$17,952	\$1,755 \$17.952	\$1,755 \$17,953
	OREGON TEL CORP OREGON-IDAHO UTIL.	\$80,077 \$563,850	\$70,692 \$458,412	\$71,412 \$463,104	\$17,853 \$115,776	\$17,853 \$115,776	\$17,853 \$115,776	\$17,853 \$115,776
	PEOPLES TEL CO OR	\$46,763	\$44,124	\$44,580	\$11,145	\$11,145	\$11,145	\$11,145
532392	PINE TEL SYSTEM INC.	\$202,055	\$190,236	\$192,180	\$48,045	\$48,045	\$48,045	\$48,045
	PIONEER TEL COOP	\$866,537	\$722,424	\$729,816	\$182,454	\$182,454	\$182,454	\$182,454
	ST PAUL COOP ASSN SCIO MUTUAL TEL ASSN	\$19,921 \$193,470	\$19,440 \$181,584	\$19,644 \$183,444	\$4,911 \$45,861	\$4,911 \$45,861	\$4,911 \$45,861	\$4,911 \$45,861
	STAYTON COOP TEL CO	\$137,748	\$133,920	\$135,288	\$33,822	\$33,822	\$33,822	\$33,822
532400	UTC OF THE NW - OR	\$0	\$0	\$0	\$0	\$0	\$0	\$0
	ASOTIN TEL - OR	\$49,794	\$40,536	\$40,956	\$10,239	\$10,239	\$10,239	\$10,239
	GTE NORTHWEST INC-OR MALHEUR HOME TEL CO	\$0 \$0	\$0 \$0	\$0 \$0	\$0 \$0	\$0 \$0	\$0 \$0	\$0 \$0
	CITIZENS-OREGON	\$0	\$0 \$0	\$0 \$0	\$0 \$0	\$0	\$0	\$0
	U S WEST, INC OR	\$0	\$0	\$0	\$0	\$0	\$0	\$0
T0T11			<b>.</b>	<b>A</b>				
	PENNSYLVANIA	\$14,037,268	\$13,993,764	\$14,136,852	\$3,534,213	\$3,534,213	\$3,534,213	\$3,534,213
170145	THE BENTLEYVILLE TEL	\$86,682	\$84,588	\$85,452	\$21,363	\$21,363	\$21,363	
170149	THE BENTLEYVILLE TEL FRONTIER-BREEZEWOOD	\$86,682 \$0	\$84,588 \$0	\$85,452 \$0	\$21,363 \$0	\$21,363 \$0	\$0	\$21,363 \$0
170149 170151	FRONTIER-BREEZEWOOD BUFFALO VALLEY TEL	\$86,682 \$0 \$392,165	\$0 \$372,924	\$85,452 \$0 \$376,740	\$21,363 \$0 \$94,185	\$21,363 \$0 \$94,185	\$0 \$94,185	\$21,363 \$0 \$94,185
170149 170151 170152	FRONTIER-BREEZEWOOD BUFFALO VALLEY TEL FRONTIER-CANTON	\$86,682 \$0 \$392,165 \$0	\$0 \$372,924 \$0	\$85,452 \$0 \$376,740 \$0	\$21,363 \$0 \$94,185 \$0	\$21,363 \$0 \$94,185 \$0	\$0 \$94,185 \$0	\$21,363 \$0 \$94,185 \$0
170149 170151 170152 170156	FRONTIER-BREEZEWOOD BUFFALO VALLEY TEL	\$86,682 \$0 \$392,165	\$0 \$372,924	\$85,452 \$0 \$376,740	\$21,363 \$0 \$94,185	\$21,363 \$0 \$94,185	\$0 \$94,185	\$21,363 \$0 \$94,185
170149 170151 170152 170156 170161 170162	FRONTIER-BREEZEWOOD BUFFALO VALLEY TEL FRONTIER-CANTON CITIZENS - KECKSBURG COMMONWEALTH TEL ENT THE CONESTOGA TEL	\$86,682 \$0 \$392,165 \$0 \$166,056 \$6,818,491 \$1,299,924	\$0 \$372,924 \$0 \$161,988 \$6,652,200 \$1,259,088	\$85,452 \$0 \$376,740 \$0 \$163,644 \$6,720,216 \$1,271,964	\$21,363 \$0 \$94,185 \$0 \$40,911 \$1,680,054 \$317,991	\$21,363 \$0 \$94,185 \$0 \$40,911 \$1,680,054 \$317,991	\$0 \$94,185 \$0 \$40,911 \$1,680,054 \$317,991	\$21,363 \$0 \$94,185 \$0 \$40,911 \$1,680,054 \$317,991
170149 170151 170152 170156 170161 170162 170165	FRONTIER-BREEZEWOOD BUFFALO VALLEY TEL FRONTIER-CANTON CITIZENS - KECKSBURG COMMONWEALTH TEL ENT THE CONESTOGA TEL DENVER & EPHRATA	\$86,682 \$0 \$392,165 \$0 \$166,056 \$6,818,491 \$1,299,924 \$1,288,139	\$0 \$372,924 \$0 \$161,988 \$6,652,200 \$1,259,088 \$1,249,824	\$85,452 \$0 \$376,740 \$0 \$163,644 \$6,720,216 \$1,271,964 \$1,262,604	\$21,363 \$0 \$94,185 \$0 \$40,911 \$1,680,054 \$317,991 \$315,651	\$21,363 \$0 \$94,185 \$0 \$40,911 \$1,680,054 \$317,991 \$315,651	\$0 \$94,185 \$0 \$40,911 \$1,680,054 \$317,991 \$315,651	\$21,363 \$0 \$94,185 \$0 \$40,911 \$1,680,054 \$317,991 \$315,651
170149 170151 170152 170156 170161 170162 170165 170168	FRONTIER-BREEZEWOOD BUFFALO VALLEY TEL FRONTIER-CANTON CITIZENS - KECKSBURG COMMONWEALTH TEL ENT THE CONESTOGA TEL DENVER & EPHRATA FRONTIER-PA	\$86,682 \$0 \$392,165 \$166,056 \$6,818,491 \$1,299,924 \$1,288,139	\$0 \$372,924 \$0 \$161,988 \$6,652,200 \$1,259,088 \$1,249,824 \$0	\$85,452 \$0 \$376,740 \$364 \$6,720,216 \$1,271,964 \$1,262,604 \$0	\$21,363 \$0 \$94,185 \$0 \$40,911 \$1,680,054 \$317,991 \$315,651 \$0	\$21,363 \$0 \$94,185 \$0 \$40,911 \$1,680,054 \$317,991 \$315,651 \$0	\$0 \$94,185 \$0 \$40,911 \$1,680,054 \$317,991 \$315,651 \$0	\$21,363 \$0 \$94,185 \$0 \$40,911 \$1,680,054 \$317,991 \$315,651
170149 170151 170152 170156 170161 170162 170165 170168 170169	FRONTIER-BREEZEWOOD BUFFALO VALLEY TEL FRONTIER-CANTON CITIZENS - KECKSBURG COMMONWEALTH TEL ENT THE CONESTOGA TEL DENVER & EPHRATA FRONTIER-PA GTE NORTH INC PA	\$86,682 \$0 \$392,165 \$0 \$166,056 \$6,818,491 \$1,299,924 \$1,288,139	\$0 \$372,924 \$0 \$161,988 \$6,652,200 \$1,259,088 \$1,249,824	\$85,452 \$0 \$376,740 \$0 \$163,644 \$6,720,216 \$1,271,964 \$1,262,604	\$21,363 \$0 \$94,185 \$0 \$40,911 \$1,680,054 \$317,991 \$315,651	\$21,363 \$0 \$94,185 \$0 \$40,911 \$1,680,054 \$317,991 \$315,651	\$0 \$94,185 \$0 \$40,911 \$1,680,054 \$317,991 \$315,651	\$21,363 \$0 \$94,185 \$0 \$40,911 \$1,680,054 \$317,991 \$315,651
170149 170151 170152 170156 170161 170162 170165 170168 170169 170170 170171	FRONTIER-BREEZEWOOD BUFFALO VALLEY TEL FRONTIER-CANTON CITIZENS - KECKSBURG COMMONWEALTH TEL ENT THE CONESTOGA TEL DENVER & EPHRATA FRONTIER-PA GTE NORTH INC PA CONTEL PA DBA GTE PA HICKORY TEL CO	\$86,682 \$0 \$392,165 \$0 \$166,056 \$6,818,491 \$1,299,924 \$1,288,139 \$0 \$0 \$0 \$37,794	\$0 \$372,924 \$0 \$161,988 \$6,652,200 \$1,259,088 \$1,249,824 \$0 \$0 \$0	\$85,452 \$0 \$376,740 \$163,644 \$6,720,216 \$1,271,964 \$1,262,604 \$0 \$0 \$0 \$37,020	\$21,363 \$0 \$94,185 \$0 \$40,911 \$1,680,054 \$317,991 \$315,651 \$0 \$0 \$0	\$21,363 \$0 \$94,185 \$0 \$40,911 \$1,680,054 \$317,991 \$315,651 \$0 \$0 \$9	\$0 \$94,185 \$0 \$40,911 \$1,680,054 \$317,991 \$315,651 \$0 \$0 \$0	\$21,363 \$0 \$94,185 \$0 \$40,911 \$1,680,054 \$317,991 \$315,651 \$0 \$0 \$0
170149 170151 170152 170156 170161 170162 170168 170168 170169 170170 170171 170175	FRONTIER-BREEZEWOOD BUFFALO VALLEY TEL FRONTIER-CANTON CITIZENS - KECKSBURG COMMONWEALTH TEL ENT THE CONESTOGA TEL DENVER & EPHRATA FRONTIER-PA GTE NORTH INC PA CONTEL PA DBA GTE PA HICKORY TEL CO IRONTON TEL CO	\$86,682 \$0 \$392,165 \$0 \$166,056 \$6,818,491 \$1,299,924 \$1,288,139 \$0 \$0 \$37,794 \$109,213	\$0 \$372,924 \$0 \$161,988 \$6,652,200 \$1,259,088 \$1,249,824 \$0 \$0 \$0 \$36,648 \$105,372	\$85,452 \$0 \$376,740 \$163,644 \$6,720,216 \$1,271,964 \$1,262,604 \$0 \$0 \$0 \$37,020 \$106,452	\$21,363 \$0 \$94,185 \$40,911 \$1,680,054 \$317,991 \$315,651 \$0 \$0 \$0 \$9,255 \$26,613	\$21,363 \$0 \$94,185 \$40,911 \$1,680,054 \$317,991 \$315,651 \$0 \$0 \$9,255 \$26,613	\$0 \$94,185 \$0 \$40,911 \$1,680,054 \$317,991 \$315,651 \$0 \$0 \$0 \$9,255 \$26,613	\$21,363 \$0 \$94,185 \$40,911 \$1,680,054 \$317,991 \$315,651 \$0 \$0 \$0 \$9,255 \$26,613
170149 170151 170152 170156 170161 170162 170165 170168 170169 170170 170171 170175	FRONTIER-BREEZEWOOD BUFFALO VALLEY TEL FRONTIER-CANTON CITIZENS - KECKSBURG COMMONWEALTH TEL ENT THE CONESTOGA TEL DENVER & EPHRATA FRONTIER-PA GTE NORTH INC PA CONTEL PA DBA GTE PA HICKORY TEL CO IRONTON TEL CO ALLTEL PENNSYLVANIA	\$86,682 \$392,165 \$0 \$166,056 \$6,818,491 \$1,299,924 \$1,288,139 \$0 \$0 \$37,794 \$109,213 \$1,057,680	\$0 \$372,924 \$0 \$161,988 \$6,652,200 \$1,259,088 \$1,249,824 \$0 \$0 \$0	\$85,452 \$0 \$376,740 \$163,644 \$6,720,216 \$1,271,964 \$1,262,604 \$0 \$0 \$0 \$37,020	\$21,363 \$0 \$94,185 \$0 \$40,911 \$1,680,054 \$317,991 \$315,651 \$0 \$0 \$9 \$9,255 \$26,613 \$331,854	\$21,363 \$0 \$94,185 \$0 \$40,911 \$1,680,054 \$317,991 \$315,651 \$0 \$0 \$9,255 \$26,613 \$331,854	\$0 \$94,185 \$0 \$40,911 \$1,680,054 \$317,991 \$315,651 \$0 \$0 \$9,255 \$26,613 \$331,854	\$21,363 \$0 \$94,185 \$0 \$40,911 \$1,680,054 \$317,991 \$315,651 \$0 \$0 \$9,255 \$26,613 \$331,854
170149 170151 170152 170156 170161 170162 170165 170168 170169 170170 170171 170175 170176	FRONTIER-BREEZEWOOD BUFFALO VALLEY TEL FRONTIER-CANTON CITIZENS - KECKSBURG COMMONWEALTH TEL ENT THE CONESTOGA TEL DENVER & EPHRATA FRONTIER-PA GTE NORTH INC PA CONTEL PA DBA GTE PA HICKORY TEL CO IRONTON TEL CO	\$86,682 \$0 \$392,165 \$0 \$166,056 \$6,818,491 \$1,299,924 \$1,288,139 \$0 \$0 \$37,794 \$109,213 \$1,057,680 \$85,397	\$0 \$372,924 \$0 \$161,988 \$6,652,200 \$1,259,088 \$1,249,824 \$0 \$0 \$36,648 \$105,372 \$1,313,976	\$85,452 \$0 \$376,740 \$163,644 \$6,720,216 \$1,271,964 \$1,262,604 \$0 \$0 \$37,020 \$106,452 \$1,327,416	\$21,363 \$0 \$94,185 \$40,911 \$1,680,054 \$317,991 \$315,651 \$0 \$0 \$0 \$9,255 \$26,613	\$21,363 \$0 \$94,185 \$40,911 \$1,680,054 \$317,991 \$315,651 \$0 \$0 \$9,255 \$26,613	\$0 \$94,185 \$0 \$40,911 \$1,680,054 \$317,991 \$315,651 \$0 \$0 \$0 \$9,255 \$26,613	\$21,363 \$0 \$94,185 \$0 \$40,911 \$1,680,054 \$317,991 \$315,651 \$0 \$0 \$9,255 \$26,613 \$331,854 \$23,841
170149 170151 170152 170156 170161 170162 170168 170169 170170 170171 170175 170176 170177 170177	FRONTIER-BREEZEWOOD BUFFALO VALLEY TEL FRONTIER-CANTON CITIZENS - KECKSBURG COMMONWEALTH TEL ENT THE CONESTOGA TEL DENVER & EPHRATA FRONTIER-PA GTE NORTH INC PA CONTEL PA DBA GTE PA HICKORY TEL CO IRONTON TEL CO ALLTEL PENNSYLVANIA LACKAWAXEN TEL CO FRONTIER-LAKEWOOD LAUREL HIGHLAND TEL	\$86,682 \$0 \$392,165 \$0 \$166,056 \$6,818,491 \$1,299,924 \$1,288,139 \$0 \$0 \$37,794 \$109,213 \$1,057,680 \$85,397 \$0 \$188,298	\$0 \$372,924 \$0 \$161,988 \$6,652,200 \$1,259,088 \$1,249,824 \$0 \$0 \$0 \$36,648 \$105,372 \$1,313,976 \$94,404 \$0 \$183,288	\$85,452 \$0 \$376,740 \$0 \$163,644 \$6,720,216 \$1,271,964 \$1,262,604 \$0 \$0 \$0 \$37,020 \$106,452 \$1,327,416 \$95,364 \$0 \$185,160	\$21,363 \$0 \$94,185 \$0 \$40,911 \$1,680,054 \$317,991 \$315,651 \$0 \$0 \$9,255 \$26,613 \$331,854 \$23,841 \$0 \$46,290	\$21,363 \$0 \$94,185 \$0 \$40,911 \$1,680,054 \$317,991 \$315,651 \$0 \$0 \$9,255 \$26,613 \$331,854 \$23,841 \$0 \$46,290	\$0 \$94,185 \$0 \$40,911 \$1,680,054 \$317,991 \$315,651 \$0 \$0 \$9,255 \$26,613 \$331,854 \$23,841 \$0 \$46,290	\$21,363 \$0 \$94,185 \$0 \$40,911 \$1,680,054 \$317,991 \$315,651 \$0 \$0 \$9,255 \$26,613 \$331,854 \$23,841 \$0 \$46,290
170149 170151 170152 170156 170161 170162 170168 170168 170169 170170 170171 170175 170176 170177 170177 170178 170179 170183	FRONTIER-BREEZEWOOD BUFFALO VALLEY TEL FRONTIER-CANTON CITIZENS - KECKSBURG COMMONWEALTH TEL ENT THE CONESTOGA TEL DENVER & EPHRATA FRONTIER-PA GTE NORTH INC PA CONTEL PA DBA GTE PA HICKORY TEL CO IRONTON TEL CO ALLTEL PENNSYLVANIA LACKAWAXEN TEL CO FRONTIER-LAKEWOOD LAUREL HIGHLAND TEL MAHANOY & MAHANTONGO	\$86,682 \$392,165 \$0 \$166,056 \$6,818,491 \$1,299,924 \$1,288,139 \$0 \$37,794 \$109,213 \$1,057,680 \$85,397 \$0 \$188,298 \$216,961	\$0 \$372,924 \$0 \$161,988 \$6,652,200 \$1,259,088 \$1,249,824 \$0 \$0 \$36,648 \$105,372 \$1,313,976 \$94,404 \$0 \$183,288 \$256,560	\$85,452 \$0 \$376,740 \$163,644 \$6,720,216 \$1,271,964 \$1,262,604 \$0 \$0 \$37,020 \$106,452 \$1,327,416 \$95,364 \$0 \$185,160 \$259,188	\$21,363 \$0 \$94,185 \$0 \$40,911 \$1,680,054 \$317,991 \$315,651 \$0 \$0 \$9,255 \$26,613 \$331,854 \$23,841 \$0 \$0 \$46,290 \$64,797	\$21,363 \$0 \$94,185 \$0 \$40,911 \$1,680,054 \$317,991 \$315,651 \$0 \$0 \$9,255 \$26,613 \$331,854 \$23,841 \$0 \$46,290 \$64,797	\$0 \$94,185 \$0 \$40,911 \$1,680,054 \$317,991 \$315,651 \$0 \$0 \$9,255 \$26,613 \$331,854 \$23,841 \$0 \$0 \$46,290 \$64,797	\$21,363 \$0 \$94,185 \$0 \$40,911 \$1,680,054 \$317,991 \$315,651 \$0 \$0 \$9,255 \$26,613 \$331,854 \$23,841 \$0 \$46,290 \$64,797
170149 170151 170152 170156 170161 170162 170168 170168 170169 170170 170171 170175 170176 170177 170178 170178 170179 170183 170185	FRONTIER-BREEZEWOOD BUFFALO VALLEY TEL FRONTIER-CANTON CITIZENS - KECKSBURG COMMONWEALTH TEL ENT THE CONESTOGA TEL DENVER & EPHRATA FRONTIER-PA GTE NORTH INC PA CONTEL PA DBA GTE PA HICKORY TEL CO IRONTON TEL CO ALLTEL PENNSYLVANIA LACKAWAXEN TEL CO FRONTIER-LAKEWOOD LAUREL HIGHLAND TEL MAHANOY & MAHANTONGO MARIANNA - SCENERY	\$86,682 \$392,165 \$0 \$166,056 \$6,818,491 \$1,299,924 \$1,288,139 \$0 \$37,794 \$109,213 \$1,057,680 \$85,397 \$188,298 \$216,961 \$83,017	\$0 \$372,924 \$0 \$161,988 \$6,652,200 \$1,259,088 \$1,249,824 \$0 \$0 \$36,648 \$105,372 \$1,313,976 \$94,404 \$94,404 \$183,288 \$256,560 \$81,504	\$85,452 \$0 \$376,740 \$163,644 \$6,720,216 \$1,271,964 \$1,262,604 \$0 \$0 \$37,020 \$106,452 \$1,327,416 \$95,364 \$0 \$185,160 \$259,188 \$82,332	\$21,363 \$0 \$94,185 \$0 \$40,911 \$1,680,054 \$317,991 \$315,651 \$0 \$0 \$9,255 \$26,613 \$331,854 \$23,841 \$0 \$46,290 \$64,797 \$20,583	\$21,363 \$0 \$94,185 \$0 \$40,911 \$1,680,054 \$317,991 \$315,651 \$0 \$0 \$9,255 \$26,613 \$331,854 \$23,841 \$0 \$46,290 \$64,797 \$20,583	\$0 \$94,185 \$0 \$40,911 \$1,680,054 \$317,991 \$315,651 \$0 \$0 \$9,255 \$26,613 \$331,854 \$23,841 \$0 \$46,290 \$64,797 \$20,583	\$21,363 \$0 \$94,185 \$0 \$40,911 \$1,680,054 \$317,991 \$315,651 \$0 \$0 \$9,255 \$26,613 \$331,854 \$23,841 \$0 \$46,290 \$64,797 \$20,583
170149 170151 170152 170156 170161 170162 170165 170168 170169 170170 170171 170175 170177 170178 170179 170183 170189	FRONTIER-BREEZEWOOD BUFFALO VALLEY TEL FRONTIER-CANTON CITIZENS - KECKSBURG COMMONWEALTH TEL ENT THE CONESTOGA TEL DENVER & EPHRATA FRONTIER-PA GTE NORTH INC PA CONTEL PA DBA GTE PA HICKORY TEL CO IRONTON TEL CO ALLTEL PENNSYLVANIA LACKAWAXEN TEL CO FRONTIER-LAKEWOOD LAUREL HIGHLAND TEL MAHANOY & MAHANTONGO	\$86,682 \$392,165 \$0 \$166,056 \$6,818,491 \$1,299,924 \$1,288,139 \$0 \$37,794 \$109,213 \$1,057,680 \$85,397 \$0 \$188,298 \$216,961	\$0 \$372,924 \$0 \$161,988 \$6,652,200 \$1,259,088 \$1,249,824 \$0 \$0 \$36,648 \$105,372 \$1,313,976 \$94,404 \$0 \$183,288 \$256,560	\$85,452 \$0 \$376,740 \$163,644 \$6,720,216 \$1,271,964 \$1,262,604 \$0 \$0 \$37,020 \$106,452 \$1,327,416 \$95,364 \$0 \$185,160 \$259,188	\$21,363 \$0 \$94,185 \$0 \$40,911 \$1,680,054 \$317,991 \$315,651 \$0 \$0 \$9,255 \$26,613 \$331,854 \$23,841 \$0 \$0 \$46,290 \$64,797	\$21,363 \$0 \$94,185 \$0 \$40,911 \$1,680,054 \$317,991 \$315,651 \$0 \$0 \$9,255 \$26,613 \$331,854 \$23,841 \$0 \$46,290 \$64,797	\$0 \$94,185 \$0 \$40,911 \$1,680,054 \$317,991 \$315,651 \$0 \$0 \$9,255 \$26,613 \$331,854 \$23,841 \$0 \$0 \$46,290 \$64,797	\$21,363 \$0 \$94,185 \$0 \$40,911 \$1,680,054 \$317,991 \$315,651 \$0 \$0 \$9,255 \$26,613 \$331,854
170149 170151 170152 170156 170161 170162 170168 170169 170170 170171 170175 170176 170177 170177 170178 170183 170185 170189 170191 170192	FRONTIER-BREEZEWOOD BUFFALO VALLEY TEL FRONTIER-CANTON CITIZENS - KECKSBURG COMMONWEALTH TEL ENT THE CONESTOGA TEL DENVER & EPHRATA FRONTIER-PA GTE NORTH INC PA CONTEL PA DBA GTE PA HICKORY TEL CO IRONTON TEL CO ALLTEL PENNSYLVANIA LACKAWAXEN TEL CO FRONTIER-LAKEWOOD LAUREL HIGHLAND TEL MAHANOY & MAHANTONGO MARIANNA - SCENERY ARMSTRONG TEL CO-PA NORTH EASTERN PA TEL	\$86,682 \$0 \$392,165 \$0 \$166,056 \$6,818,491 \$1,299,924 \$1,288,139 \$0 \$0 \$37,794 \$109,213 \$1,057,680 \$85,397 \$0 \$188,298 \$216,961 \$83,017 \$113,616 \$305,047 \$205,687	\$0 \$372,924 \$0 \$161,988 \$6,652,200 \$1,259,088 \$1,249,824 \$0 \$0 \$36,648 \$105,372 \$1,313,976 \$94,404 \$0 \$183,288 \$256,560 \$81,504 \$109,740 \$299,772 \$223,872	\$85,452 \$0 \$376,740 \$0 \$163,644 \$6,720,216 \$1,271,964 \$1,262,604 \$0 \$0 \$0 \$37,020 \$106,452 \$1,327,416 \$95,364 \$0 \$185,160 \$259,188 \$82,332 \$110,868 \$302,832 \$226,164	\$21,363 \$0 \$94,185 \$0 \$40,911 \$1,680,054 \$317,991 \$315,651 \$0 \$0 \$9,255 \$26,613 \$331,854 \$23,841 \$0 \$46,290 \$64,797 \$20,583 \$27,717 \$75,708	\$21,363 \$0 \$94,185 \$0 \$40,911 \$1,680,054 \$317,991 \$315,651 \$0 \$9,255 \$26,613 \$331,854 \$23,841 \$0 \$46,290 \$64,797 \$20,583 \$27,717 \$75,708	\$0 \$94,185 \$0 \$40,911 \$1,680,054 \$317,991 \$315,651 \$0 \$0 \$9,255 \$26,613 \$331,854 \$23,841 \$0 \$46,290 \$64,797 \$20,583 \$27,717 \$75,708 \$56,541	\$21,363 \$0 \$94,185 \$0 \$40,911 \$1,680,054 \$317,991 \$315,651 \$0 \$9,255 \$26,613 \$331,854 \$23,841 \$0 \$46,290 \$64,797 \$20,583 \$27,717 \$75,708
170149 170151 170152 170156 170161 170162 170168 170168 170169 170170 170171 170175 170176 170177 170177 170178 170183 170189 170191 170191 170192	FRONTIER-BREEZEWOOD BUFFALO VALLEY TEL FRONTIER-CANTON CITIZENS - KECKSBURG COMMONWEALTH TEL ENT THE CONESTOGA TEL DENVER & EPHRATA FRONTIER-PA GTE NORTH INC PA CONTEL PA DBA GTE PA HICKORY TEL CO IRONTON TEL CO ALLTEL PENNSYLVANIA LACKAWAXEN TEL CO FRONTIER-LAKEWOOD LAUREL HIGHLAND TEL MAHANOY & MAHANTONGO MARIANNA - SCENERY ARMSTRONG TEL CO-PA NORTH EASTERN PA TEL NORTH PENN TEL CO	\$86,682 \$392,165 \$0 \$166,056 \$6,818,491 \$1,299,924 \$1,288,139 \$0 \$37,794 \$109,213 \$1,057,680 \$85,397 \$188,298 \$216,961 \$83,017 \$113,616 \$305,047 \$205,687 \$986,323	\$0 \$372,924 \$0 \$161,988 \$6,652,200 \$1,259,088 \$1,249,824 \$0 \$0 \$36,648 \$105,372 \$1,313,976 \$94,404 \$0 \$183,288 \$256,560 \$81,504 \$109,740 \$223,872 \$926,976	\$85,452 \$0 \$376,740 \$163,644 \$6,720,216 \$1,271,964 \$1,262,604 \$0 \$0 \$37,020 \$106,452 \$1,327,416 \$95,364 \$0 \$185,160 \$259,188 \$82,332 \$110,868 \$302,832 \$226,164 \$936,456	\$21,363 \$0 \$94,185 \$0 \$40,911 \$1,680,054 \$317,991 \$315,651 \$0 \$0 \$9,255 \$26,613 \$331,854 \$23,841 \$0 \$46,290 \$64,797 \$20,583 \$27,717 \$75,708 \$56,541 \$234,114	\$21,363 \$0 \$94,185 \$0 \$40,911 \$1,680,054 \$317,991 \$315,651 \$0 \$0 \$9,255 \$26,613 \$331,854 \$23,841 \$0 \$46,290 \$64,797 \$20,583 \$27,717 \$75,708 \$56,541 \$234,114	\$0 \$94,185 \$0 \$40,911 \$1,680,054 \$317,991 \$315,651 \$0 \$0 \$9,255 \$26,613 \$331,854 \$23,841 \$0 \$46,290 \$64,797 \$20,583 \$27,717 \$75,708 \$56,541 \$234,114	\$21,363 \$0 \$94,185 \$0 \$40,911 \$1,680,054 \$317,991 \$315,651 \$0 \$9,255 \$26,613 \$331,854 \$23,841 \$40 \$46,290 \$64,797 \$20,583 \$27,717 \$75,708 \$56,541 \$234,114
170149 170151 170152 170156 170161 170162 170165 170168 170169 170170 170171 170175 170176 170177 170178 170179 170183 170191 170191 170192 170193 170194	FRONTIER-BREEZEWOOD BUFFALO VALLEY TEL FRONTIER-CANTON CITIZENS - KECKSBURG COMMONWEALTH TEL ENT THE CONESTOGA TEL DENVER & EPHRATA FRONTIER-PA GTE NORTH INC PA CONTEL PA DBA GTE PA HICKORY TEL CO INTON TEL CO ALLTEL PENNSYLVANIA LACKAWAXEN TEL CO FRONTIER-LAKEWOOD LAUREL HIGHLAND TEL MAHANOY & MAHANTONGO MARIANNA - SCENERY ARMSTRONG TEL CO-PA NORTH PENN TEL CO NORTH PENN TEL CO NORTH PITTSBURGH TEL FRONTIER-OSWAYO RIVR	\$86,682 \$392,165 \$0 \$166,056 \$6,818,491 \$1,299,924 \$1,288,139 \$0 \$37,794 \$109,213 \$1,057,680 \$85,397 \$188,298 \$216,961 \$83,017 \$113,616 \$305,047 \$205,687 \$986,323 \$0	\$0 \$372,924 \$0 \$161,988 \$6,652,200 \$1,259,088 \$1,249,824 \$0 \$0 \$36,648 \$105,372 \$1,313,976 \$94,404 \$105,372 \$1,313,976 \$94,404 \$109,740 \$299,772 \$223,872 \$926,976 \$0	\$85,452 \$0 \$376,740 \$163,644 \$6,720,216 \$1,271,964 \$1,262,604 \$1,262,604 \$0 \$37,020 \$106,452 \$1,327,416 \$95,364 \$0 \$185,160 \$259,188 \$82,332 \$110,868 \$302,832 \$226,164 \$936,456 \$0	\$21,363 \$0 \$94,185 \$0 \$40,911 \$1,680,054 \$317,991 \$315,651 \$0 \$0 \$9,255 \$26,613 \$331,854 \$23,841 \$0 \$46,290 \$64,797 \$20,583 \$27,717 \$75,708 \$56,541 \$234,114	\$21,363 \$0 \$94,185 \$0 \$40,911 \$1,680,054 \$317,991 \$315,651 \$0 \$9,255 \$26,613 \$331,854 \$23,841 \$0 \$46,290 \$64,797 \$20,583 \$27,717 \$75,708 \$56,541 \$234,114	\$0 \$94,185 \$0 \$40,911 \$1,680,054 \$317,991 \$315,661 \$0 \$0 \$9,255 \$26,613 \$331,854 \$23,841 \$0 \$46,290 \$64,797 \$20,583 \$27,717 \$75,708 \$56,541 \$234,114 \$0	\$21,363 \$0 \$94,185 \$0 \$40,911 \$1,680,054 \$317,991 \$315,651 \$0 \$0 \$9,255 \$26,613 \$331,854 \$23,841 \$0 \$46,290 \$64,797 \$20,583 \$27,717 \$75,708 \$56,541 \$234,114
170149 170151 170152 170156 170161 170162 170165 170168 170169 170170 170171 170175 170176 170177 170178 170179 170183 170189 170191 170192 170193 170193 170194 170195	FRONTIER-BREEZEWOOD BUFFALO VALLEY TEL FRONTIER-CANTON CITIZENS - KECKSBURG COMMONWEALTH TEL ENT THE CONESTOGA TEL DENVER & EPHRATA FRONTIER-PA GTE NORTH INC PA CONTEL PA DBA GTE PA HICKORY TEL CO IRONTON TEL CO ALLTEL PENNSYLVANIA LACKAWAXEN TEL CO FRONTIER-LAKEWOOD LAUREL HIGHLAND TEL MAHANOY & MAHANTONGO MARIANNA - SCENERY ARMSTRONG TEL CO-PA NORTH EASTERN PA TEL NORTH PENN TEL CO	\$86,682 \$392,165 \$0 \$166,056 \$6,818,491 \$1,299,924 \$1,288,139 \$0 \$37,794 \$109,213 \$1,057,680 \$85,397 \$188,298 \$216,961 \$83,017 \$113,616 \$305,047 \$205,687 \$986,323	\$0 \$372,924 \$0 \$161,988 \$6,652,200 \$1,259,088 \$1,249,824 \$0 \$0 \$36,648 \$105,372 \$1,313,976 \$94,404 \$0 \$183,288 \$256,560 \$81,504 \$109,740 \$223,872 \$926,976	\$85,452 \$0 \$376,740 \$163,644 \$6,720,216 \$1,271,964 \$1,262,604 \$0 \$0 \$37,020 \$106,452 \$1,327,416 \$95,364 \$0 \$185,160 \$259,188 \$82,332 \$110,868 \$302,832 \$226,164 \$936,456	\$21,363 \$0 \$94,185 \$0 \$40,911 \$1,680,054 \$317,991 \$315,651 \$0 \$0 \$9,255 \$26,613 \$331,854 \$23,841 \$0 \$46,290 \$64,797 \$20,583 \$27,717 \$75,708 \$56,541 \$234,114	\$21,363 \$0 \$94,185 \$0 \$40,911 \$1,680,054 \$317,991 \$315,651 \$0 \$0 \$9,255 \$26,613 \$331,854 \$23,841 \$0 \$46,290 \$64,797 \$20,583 \$27,717 \$75,708 \$56,541 \$234,114	\$0 \$94,185 \$0 \$40,911 \$1,680,054 \$317,991 \$315,651 \$0 \$0 \$9,255 \$26,613 \$331,854 \$23,841 \$0 \$46,290 \$64,797 \$20,583 \$27,717 \$75,708 \$56,541 \$234,114	\$21,363 \$0 \$94,185 \$0 \$40,911 \$1,680,054 \$317,991 \$315,651 \$0 \$0 \$9,255 \$26,613 \$331,854 \$23,841 \$0 \$46,290 \$64,797 \$20,583 \$27,717 \$75,708 \$56,541 \$234,114 \$0 \$4,455
170149 170151 170152 170156 170161 170162 170168 170169 170170 170171 170175 170176 170177 170178 170183 170185 170189 170191 170192 170193 170194 170195 170196 170197	FRONTIER-BREEZEWOOD BUFFALO VALLEY TEL FRONTIER-CANTON CITIZENS - KECKSBURG COMMONWEALTH TEL ENT THE CONESTOGA TEL DENVER & EPHRATA FRONTIER-PA GTE NORTH INC PA CONTEL PA DBA GTE PA HICKORY TEL CO IRONTON TEL CO ALLTEL PENNSYLVANIA LACKAWAXEN TEL CO FRONTIER-LAKEWOOD LAUREL HIGHLAND TEL MAHANOY & MAHANTONGO MARIANNA - SCENERY ARMSTRONG TEL CO-PA NORTH EASTERN PA TEL NORTH PENN TEL CO NORTH PITTSBURGH TEL FRONTIER-OSWAYO RIVR ARMSTRONG TEL NORTH PALMERTON TEL CO PENNSYLVANIA TEL CO	\$86,682 \$392,165 \$0 \$166,056 \$6,818,491 \$1,299,924 \$1,288,139 \$0 \$37,794 \$109,213 \$1,057,680 \$85,397 \$0 \$188,298 \$216,961 \$83,017 \$113,616 \$305,047 \$205,687 \$986,323 \$18,301 \$271,284 \$48,889	\$0 \$372,924 \$0 \$161,988 \$6,652,200 \$1,259,088 \$1,249,824 \$0 \$0 \$36,648 \$105,372 \$1,313,976 \$94,404 \$0 \$183,288 \$256,560 \$81,504 \$109,740 \$229,772 \$223,872 \$926,976 \$0 \$17,640 \$262,704 \$47,064	\$85,452 \$0 \$376,740 \$163,644 \$6,720,216 \$1,271,964 \$1,262,604 \$0 \$0 \$37,020 \$106,452 \$1,327,416 \$95,364 \$0 \$185,160 \$259,188 \$82,332 \$110,868 \$302,832 \$226,164 \$936,456 \$0 \$17,820 \$265,392 \$47,544	\$21,363 \$0 \$94,185 \$0 \$40,911 \$1,680,054 \$317,991 \$315,651 \$0 \$0 \$9,255 \$26,613 \$331,854 \$23,841 \$0 \$44,290 \$64,797 \$20,583 \$27,717 \$75,708 \$56,541 \$234,114 \$0 \$44,455 \$66,348 \$11,886	\$21,363 \$0 \$94,185 \$0 \$40,911 \$1,680,054 \$317,991 \$315,651 \$0 \$9,255 \$26,613 \$331,854 \$23,841 \$0 \$46,290 \$64,797 \$20,583 \$27,717 \$75,708 \$56,541 \$234,114 \$4,455 \$66,348 \$11,886	\$0 \$94,185 \$0 \$40,911 \$1,680,054 \$317,991 \$315,651 \$0 \$0 \$9,255 \$26,613 \$331,854 \$23,841 \$0 \$46,290 \$64,797 \$20,533 \$27,717 \$75,708 \$56,541 \$234,114 \$0 \$4,455 \$66,348 \$11,886	\$21,363 \$0 \$94,185 \$0 \$40,911 \$1,680,054 \$317,991 \$315,651 \$0 \$9,255 \$26,613 \$331,854 \$23,841 \$0 \$46,290 \$64,797 \$20,583 \$27,717 \$75,708 \$56,541 \$234,114 \$1,455 \$66,348 \$11,886
170149 170151 170152 170156 170161 170162 170165 170168 170170 170171 170177 170177 170178 170178 170178 170183 170183 170189 170191 170192 170193 170194 170195 170196 170197 170196	FRONTIER-BREEZEWOOD BUFFALO VALLEY TEL FRONTIER-CANTON CITIZENS - KECKSBURG COMMONWEALTH TEL ENT THE CONESTOGA TEL DENVER & EPHRATA FRONTIER-PA GTE NORTH INC PA CONTEL PA DBA GTE PA HICKORY TEL CO IRONTON TEL CO ALLTEL PENNSYLVANIA LACKAWAXEN TEL CO FRONTIER-LAKEWOOD LAUREL HIGHLAND TEL MAHANOY & MAHANTONGO MARIANNA - SCENERY ARMSTRONG TEL CO-PA NORTH PENN TEL CO NORTH PENN TEL CO NORTH PITTSBURGH TEL FRONTIER-OSWAYO RIVR ARMSTRONG TEL NORTH PALMERTON TEL CO PENNSYLVANIA TEL CO	\$86,682 \$392,165 \$0 \$166,056 \$6,818,491 \$1,299,924 \$1,288,139 \$0 \$37,794 \$109,213 \$1,057,680 \$85,397 \$0 \$188,298 \$216,961 \$305,047 \$113,616 \$305,047 \$205,687 \$986,323 \$0 \$18,301 \$271,284 \$48,889 \$47,071	\$0 \$372,924 \$0 \$161,988 \$6,652,200 \$1,259,088 \$1,249,824 \$0 \$0 \$36,648 \$105,372 \$1,313,976 \$94,404 \$109,740 \$183,288 \$256,560 \$81,504 \$109,740 \$299,772 \$223,872 \$926,976 \$0 \$17,640 \$262,704 \$47,064 \$45,840	\$85,452 \$0 \$376,740 \$163,644 \$6,720,216 \$1,271,964 \$1,262,604 \$1,262,604 \$0 \$37,020 \$106,452 \$1,327,416 \$95,364 \$0 \$185,160 \$259,188 \$82,332 \$110,868 \$302,832 \$226,164 \$936,456 \$0 \$17,820 \$259,92 \$47,544 \$46,308	\$21,363 \$0 \$94,185 \$0 \$40,911 \$1,680,054 \$317,991 \$315,651 \$0 \$9,255 \$26,613 \$331,854 \$23,841 \$0 \$46,290 \$64,797 \$20,583 \$27,717 \$75,708 \$56,541 \$234,114 \$0 \$44,455 \$66,348 \$11,577	\$21,363 \$0 \$94,185 \$0 \$40,911 \$1,680,054 \$317,991 \$315,651 \$0 \$9,255 \$26,613 \$331,854 \$23,841 \$0 \$46,290 \$64,797 \$20,583 \$27,717 \$75,708 \$56,541 \$234,114 \$4,455 \$66,348 \$11,577	\$0 \$94,185 \$0 \$40,911 \$1,680,054 \$317,991 \$315,651 \$0 \$9,255 \$26,613 \$331,854 \$23,841 \$0 \$46,290 \$64,797 \$20,583 \$27,717 \$75,708 \$56,541 \$234,114 \$0 \$4,455 \$66,348 \$11,886 \$11,577	\$21,363 \$0 \$94,185 \$0 \$40,911 \$1,680,054 \$317,991 \$315,651 \$0 \$9,255 \$26,613 \$331,854 \$23,841 \$0 \$46,290 \$64,797 \$20,583 \$27,717 \$75,708 \$56,541 \$234,114 \$0 \$4,455 \$66,348 \$11,886 \$11,886
170149 170151 170152 170156 170161 170162 170165 170168 170169 170170 170171 170175 170177 170178 170179 170183 170189 170191 170192 170193 170194 170196 170197 170196 170197 170197 170197 170197 170197 170197	FRONTIER-BREEZEWOOD BUFFALO VALLEY TEL FRONTIER-CANTON CITIZENS - KECKSBURG COMMONWEALTH TEL ENT THE CONESTOGA TEL DENVER & EPHRATA FRONTIER-PA GTE NORTH INC PA CONTEL PA DBA GTE PA HICKORY TEL CO IRONTON TEL CO ALLTEL PENNSYLVANIA LACKAWAXEN TEL CO FRONTIER-LAKEWOOD LAUREL HIGHLAND TEL MAHANOY & MAHANTONGO MARIANNA - SCENERY ARMSTRONG TEL CO-PA NORTH PENN TEL CO NORTH PITTSBURGH TEL FRONTIER-OSWAYO RIVR ARMSTRONG TEL NORTH PALMERTON TEL CO PENNSYLVANIA TEL CO PYMATUNING IND TEL GTE NORTH, INC PA	\$86,682 \$00 \$392,165 \$0 \$166,056 \$6,818,491 \$1,299,924 \$1,288,139 \$0 \$37,794 \$109,213 \$1,057,680 \$85,397 \$0 \$188,298 \$216,961 \$83,017 \$113,616 \$305,047 \$986,323 \$0 \$18,301 \$271,284 \$48,889 \$47,071 \$0	\$0 \$372,924 \$0 \$161,988 \$6,652,200 \$1,259,088 \$1,249,824 \$0 \$0 \$36,648 \$105,372 \$1,313,976 \$94,404 \$9,404 \$109,740 \$256,560 \$81,504 \$109,740 \$299,772 \$223,872 \$926,976 \$0 \$17,640 \$262,704 \$47,064 \$45,840 \$0	\$85,452 \$0 \$376,740 \$163,644 \$6,720,216 \$1,271,964 \$1,262,604 \$1,262,604 \$0 \$0 \$37,020 \$106,452 \$1,327,416 \$95,364 \$0 \$185,160 \$259,188 \$82,332 \$110,868 \$302,832 \$226,164 \$936,456 \$0 \$17,820 \$265,392 \$47,544 \$46,308 \$0	\$21,363 \$0 \$94,185 \$0 \$40,911 \$1,680,054 \$317,991 \$315,651 \$0 \$0 \$9,255 \$26,613 \$331,854 \$23,841 \$23,841 \$20,583 \$27,717 \$75,708 \$56,541 \$234,114 \$0 \$44,455 \$66,348 \$11,886 \$11,886	\$21,363 \$0 \$94,185 \$0 \$40,911 \$1,680,054 \$317,991 \$315,651 \$0 \$9,255 \$26,613 \$331,854 \$23,841 \$0 \$46,290 \$64,797 \$20,583 \$27,717 \$75,708 \$56,541 \$234,114 \$0 \$4,455 \$66,348 \$11,886 \$11,577	\$0 \$94,185 \$0 \$40,911 \$1,680,054 \$317,991 \$315,651 \$0 \$0 \$9,255 \$26,613 \$331,854 \$23,841 \$0 \$46,290 \$64,797 \$20,583 \$27,717 \$75,708 \$56,541 \$234,114 \$0 \$4,455 \$66,348 \$11,886 \$11,577 \$0	\$21,363 \$0 \$94,185 \$0 \$40,911 \$1,680,054 \$317,991 \$315,651 \$0 \$0 \$9,255 \$26,613 \$331,854 \$23,841 \$0 \$46,290 \$64,797 \$20,583 \$27,717 \$75,708 \$56,541 \$234,114 \$0 \$4,455 \$66,348 \$11,886 \$11,577 \$0
170149 170151 170152 170156 170161 170162 170165 170168 170170 170171 170175 170176 170177 170178 170179 170183 170189 170191 170192 170193 170194 170195 170196 170197 170200 170201 170201	FRONTIER-BREEZEWOOD BUFFALO VALLEY TEL FRONTIER-CANTON CITIZENS - KECKSBURG COMMONWEALTH TEL ENT THE CONESTOGA TEL DENVER & EPHRATA FRONTIER-PA GTE NORTH INC PA CONTEL PA DBA GTE PA HICKORY TEL CO IRONTON TEL CO ALLTEL PENNSYLVANIA LACKAWAXEN TEL CO FRONTIER-LAKEWOOD LAUREL HIGHLAND TEL MAHANOY & MAHANTONGO MARIANNA - SCENERY ARMSTRONG TEL CO-PA NORTH PENN TEL CO NORTH PENN TEL CO NORTH PITTSBURGH TEL FRONTIER-OSWAYO RIVR ARMSTRONG TEL NORTH PALMERTON TEL CO PENNSYLVANIA TEL CO	\$86,682 \$392,165 \$0 \$166,056 \$6,818,491 \$1,299,924 \$1,288,139 \$0 \$37,794 \$109,213 \$1,057,680 \$85,397 \$0 \$188,298 \$216,961 \$305,047 \$113,616 \$305,047 \$205,687 \$986,323 \$0 \$18,301 \$271,284 \$48,889 \$47,071	\$0 \$372,924 \$0 \$161,988 \$6,652,200 \$1,259,088 \$1,249,824 \$0 \$0 \$36,648 \$105,372 \$1,313,976 \$94,404 \$109,740 \$183,288 \$256,560 \$81,504 \$109,740 \$299,772 \$223,872 \$926,976 \$0 \$17,640 \$262,704 \$47,064 \$45,840	\$85,452 \$0 \$376,740 \$163,644 \$6,720,216 \$1,271,964 \$1,262,604 \$1,262,604 \$0 \$37,020 \$106,452 \$1,327,416 \$95,364 \$0 \$185,160 \$259,188 \$82,332 \$110,868 \$302,832 \$226,164 \$936,456 \$0 \$17,820 \$259,92 \$47,544 \$46,308	\$21,363 \$0 \$94,185 \$0 \$40,911 \$1,680,054 \$317,991 \$315,651 \$0 \$9,255 \$26,613 \$331,854 \$23,841 \$0 \$46,290 \$64,797 \$20,583 \$27,717 \$75,708 \$56,541 \$234,114 \$0 \$44,455 \$66,348 \$11,577	\$21,363 \$0 \$94,185 \$0 \$40,911 \$1,680,054 \$317,991 \$315,651 \$0 \$9,255 \$26,613 \$331,854 \$23,841 \$0 \$46,290 \$64,797 \$20,583 \$27,717 \$75,708 \$56,541 \$234,114 \$4,455 \$66,348 \$11,577	\$0 \$94,185 \$0 \$40,911 \$1,680,054 \$317,991 \$315,651 \$0 \$9,255 \$26,613 \$331,854 \$23,841 \$0 \$46,290 \$64,797 \$20,583 \$27,717 \$75,708 \$56,541 \$234,114 \$0 \$4,455 \$66,348 \$11,886 \$11,577	\$21,363 \$0 \$94,185 \$0 \$40,911 \$1,680,054 \$317,991 \$315,651 \$0 \$0 \$9,255 \$26,613 \$331,854 \$23,841 \$0 \$46,290 \$64,797 \$20,583 \$27,717 \$75,708 \$56,541 \$234,114 \$0 \$4,455 \$66,348 \$11,886 \$11,577 \$0 \$0 \$15,702
170149 170151 170152 170156 170161 170162 170165 170168 170170 170171 170177 170177 170178 170177 170178 170179 170183 170189 170191 170192 170193 170194 170195 170196 170197 170200 170201 170204 170206 170206	FRONTIER-BREEZEWOOD BUFFALO VALLEY TEL FRONTIER-CANTON CITIZENS - KECKSBURG COMMONWEALTH TEL ENT THE CONESTOGA TEL DENVER & EPHRATA FRONTIER-PA GTE NORTH INC PA CONTEL PA DBA GTE PA HICKORY TEL CO IRONTON TEL CO ALLTEL PENNSYLVANIA LACKAWAXEN TEL CO FRONTIER-LAKEWOOD LAUREL HIGHLAND TEL MAHANOY & MAHANTONGO MARIANNA - SCENERY ARMSTRONG TEL CO-PA NORTH EASTERN PA TEL NORTH PENN TEL CO NORTH PENN TEL CO NORTH PITTSBURGH TEL FRONTIER-OSWAYO RIVR ARMSTRONG TEL NORTH PALMERTON TEL CO PENNSYLVANIA TEL CO PENNSYLVANIA TEL CO SUGAR VALLEY TEL CO UTC OF PENNSYLVANIA	\$86,682 \$392,165 \$0 \$166,056 \$6,818,491 \$1,299,924 \$1,288,139 \$0 \$37,794 \$109,213 \$1,057,680 \$85,397 \$188,298 \$216,961 \$830,017 \$113,616 \$305,047 \$205,687 \$986,323 \$18,301 \$271,284 \$44,889 \$47,071 \$70,483 \$66,559 \$0	\$0 \$372,924 \$0 \$161,988 \$6,652,200 \$1,259,088 \$1,249,824 \$0 \$0 \$36,648 \$105,372 \$1,313,976 \$94,404 \$109,740 \$183,288 \$256,560 \$81,504 \$109,740 \$299,772 \$223,872 \$926,976 \$0 \$17,640 \$45,840 \$62,704 \$45,840 \$62,172 \$73,320 \$0	\$85,452 \$0 \$376,740 \$163,644 \$6,720,216 \$1,271,964 \$1,262,604 \$1,327,416 \$95,364 \$0 \$185,160 \$259,188 \$82,332 \$110,868 \$302,832 \$226,164 \$936,456 \$0 \$17,820 \$265,392 \$47,544 \$46,308 \$74,076 \$0	\$21,363 \$0 \$94,185 \$0 \$40,911 \$1,680,054 \$317,991 \$315,651 \$0 \$0 \$9,255 \$26,613 \$331,854 \$23,841 \$0 \$44,290 \$64,797 \$20,583 \$27,717 \$75,708 \$56,541 \$234,114 \$0 \$4,455 \$66,348 \$11,577 \$15,702 \$18,519 \$0	\$21,363 \$0 \$94,185 \$0 \$40,911 \$1,680,054 \$317,991 \$315,651 \$0 \$0 \$9,255 \$26,613 \$331,854 \$23,841 \$0 \$46,290 \$64,797 \$20,583 \$27,717 \$75,708 \$56,541 \$234,114 \$1,50 \$4,455 \$66,348 \$11,577 \$0 \$15,702 \$18,519 \$0	\$0 \$94,185 \$0 \$40,911 \$1,680,054 \$317,991 \$315,651 \$0 \$9,255 \$26,613 \$331,854 \$23,841 \$0 \$46,290 \$64,797 \$20,583 \$27,717 \$75,708 \$56,541 \$234,114 \$0 \$4,455 \$66,348 \$11,886 \$11,577 \$5,702 \$15,702 \$15,702 \$18,519	\$21,363 \$94,185 \$0 \$40,911 \$1,680,054 \$317,991 \$315,651 \$0 \$9,255 \$26,613 \$331,854 \$23,841 \$0 \$46,290 \$64,797 \$20,583 \$27,717 \$75,708 \$56,541 \$234,114 \$0 \$4,455 \$66,348 \$11,886 \$11,577 \$0 \$15,702 \$18,519 \$0
170149 170151 170152 170156 170161 170162 170165 170168 170169 170170 170171 170175 170177 170178 170179 170183 170191 170192 170193 170194 170195 170196 170197 170200 170201 170204 170209 170209 170210	FRONTIER-BREEZEWOOD BUFFALO VALLEY TEL FRONTIER-CANTON CITIZENS - KECKSBURG COMMONWEALTH TEL ENT THE CONESTOGA TEL DENVER & EPHRATA FRONTIER-PA GTE NORTH INC PA CONTEL PA DBA GTE PA HICKORY TEL CO INTON TEL CO ALLTEL PENNSYLVANIA LACKAWAXEN TEL CO FRONTIER-LAKEWOOD LAUREL HIGHLAND TEL MAHANOY & MAHANTONGO MARIANNA - SCENERY ARMSTRONG TEL CO-PA NORTH EASTERN PA TEL NORTH PENN TEL CO NORTH PITTSBURGH TEL FRONTIER-OSWAYO RIVR ARMSTRONG TEL NORTH PALMERTON TEL CO PENNSYLVANIA TEL CO PENNSYLVANIA TEL CO POPMATUNING IND TEL GTE NORTH, INC PA SOUTH CANAAN TEL CO SUGAR VALLEY TEL CO UTC OF PENNSYLVANIA VENUS TEL CORP	\$86,682 \$392,165 \$0 \$166,056 \$6,818,491 \$1,299,924 \$1,288,139 \$0 \$37,794 \$109,213 \$1,057,680 \$85,397 \$188,298 \$216,961 \$83,017 \$113,616 \$305,047 \$986,323 \$0 \$18,301 \$271,284 \$48,889 \$44,071 \$70,483 \$66,559 \$0 \$36,527	\$0 \$372,924 \$0 \$161,988 \$6,652,200 \$1,259,088 \$1,249,824 \$0 \$0 \$36,648 \$105,372 \$1,313,976 \$94,404 \$256,560 \$81,504 \$109,740 \$299,772 \$223,872 \$926,976 \$0 \$17,640 \$262,704 \$47,064 \$45,840 \$0 \$62,172 \$73,320 \$0 \$35,568	\$85,452 \$0 \$376,740 \$163,644 \$6,720,216 \$1,271,964 \$1,262,604 \$1,262,604 \$0 \$37,020 \$106,452 \$1,327,416 \$95,364 \$95,364 \$259,188 \$82,332 \$110,868 \$302,832 \$226,164 \$936,456 \$0 \$17,820 \$265,392 \$47,544 \$46,308 \$0 \$62,808 \$74,076 \$0 \$35,928	\$21,363 \$0 \$94,185 \$0 \$40,911 \$1,680,054 \$317,991 \$315,651 \$0 \$0 \$9,255 \$26,613 \$331,854 \$23,841 \$0 \$46,290 \$64,797 \$20,583 \$27,717 \$75,708 \$56,541 \$234,114 \$0 \$4,455 \$66,348 \$11,886 \$11,886 \$11,577 \$0 \$15,702 \$18,519 \$0 \$8,982	\$21,363 \$0 \$94,185 \$0 \$40,911 \$1,680,054 \$317,991 \$315,651 \$0 \$0 \$9,255 \$26,613 \$331,854 \$23,841 \$0 \$46,290 \$64,797 \$20,583 \$27,717 \$75,708 \$56,541 \$234,114 \$0 \$4,455 \$66,348 \$11,577 \$0 \$15,702 \$18,519 \$0 \$8,982	\$0 \$94,185 \$0 \$40,911 \$1,680,054 \$317,991 \$315,651 \$0 \$0 \$9,255 \$26,613 \$331,854 \$23,841 \$0 \$46,290 \$64,797 \$20,583 \$27,717 \$75,708 \$56,541 \$234,114 \$0 \$4,455 \$66,348 \$11,886 \$11,877 \$0 \$15,702 \$18,519 \$0 \$8,982	\$21,363 \$0 \$94,185 \$0 \$40,911 \$1,680,054 \$317,991 \$315,651 \$0 \$0 \$9,255 \$26,613 \$331,854 \$23,841 \$0 \$46,290 \$64,797 \$20,583 \$27,717 \$75,708 \$56,541 \$234,114 \$0 \$4,455 \$66,348 \$11,577 \$0 \$15,702 \$18,519 \$0 \$8,982
170149 170151 170152 170156 170161 170162 170165 170168 170169 170170 170171 170175 170177 170178 170179 170183 170189 170191 170192 170193 170194 170195 170196 170197 170200 170201 170209 170209 170210 170201 170209 170210	FRONTIER-BREEZEWOOD BUFFALO VALLEY TEL FRONTIER-CANTON CITIZENS - KECKSBURG COMMONWEALTH TEL ENT THE CONESTOGA TEL DENVER & EPHRATA FRONTIER-PA GTE NORTH INC PA CONTEL PA DBA GTE PA HICKORY TEL CO IRONTON TEL CO ALLTEL PENNSYLVANIA LACKAWAXEN TEL CO FRONTIER-LAKEWOOD LAUREL HIGHLAND TEL MAHANOY & MAHANTONGO MARIANNA - SCENERY ARMSTRONG TEL CO-PA NORTH PENN TEL CO NORTH PITTSBURGH TEL FRONTIER-OSWAYO RIVR ARMSTRONG TEL NORTH PALMERTON TEL CO PENNSYLVANIA TEL CO PYMATUNING IND TEL GTE NORTH, INC PA SOUTH CANAAN TEL CO SUGAR VALLEY TEL CO UTC OF PENNSYLVANIA VENUS TEL CORP YUKON - WALTZ TEL CO	\$86,682 \$00 \$392,165 \$0 \$166,056 \$6,818,491 \$1,299,924 \$1,288,139 \$0 \$37,794 \$109,213 \$1,057,680 \$85,397 \$0 \$188,298 \$216,961 \$83,017 \$113,616 \$305,047 \$986,323 \$0 \$18,301 \$271,284 \$48,889 \$47,071 \$0 \$70,483 \$66,559 \$0 \$36,527 \$30,607	\$0 \$372,924 \$0 \$161,988 \$6,652,200 \$1,259,088 \$1,249,824 \$0 \$0 \$36,648 \$105,372 \$1,313,976 \$94,404 \$94,404 \$105,372 \$1,313,278 \$256,560 \$81,504 \$109,740 \$299,772 \$223,872 \$926,976 \$0 \$17,640 \$262,704 \$47,064 \$45,840 \$62,172 \$73,320 \$0 \$35,568 \$29,868	\$85,452 \$0 \$376,740 \$163,644 \$6,720,216 \$1,271,964 \$1,262,604 \$1,262,604 \$0 \$37,020 \$106,452 \$1,327,416 \$95,364 \$0 \$185,160 \$25,110,868 \$302,832 \$226,164 \$936,456 \$0 \$17,820 \$265,392 \$47,544 \$46,308 \$74,076 \$0 \$35,928 \$30,168	\$21,363 \$0 \$94,185 \$0 \$40,911 \$1,680,054 \$317,991 \$315,651 \$0 \$0 \$9,255 \$26,613 \$331,854 \$23,841 \$0 \$46,290 \$64,797 \$20,583 \$27,717 \$75,708 \$56,541 \$234,114 \$0 \$4,455 \$66,348 \$11,886 \$11,577 \$0 \$15,702 \$18,519 \$0 \$8,982 \$7,542	\$21,363 \$0 \$94,185 \$0 \$40,911 \$1,680,054 \$317,991 \$315,651 \$0 \$9,255 \$26,613 \$331,854 \$23,841 \$0 \$46,290 \$64,797 \$20,583 \$27,717 \$75,708 \$56,541 \$234,114 \$0 \$4,455 \$66,348 \$11,886 \$11,577 \$0 \$15,702 \$18,519 \$0 \$8,982 \$7,542	\$0 \$94,185 \$0 \$40,911 \$1,680,054 \$317,991 \$315,651 \$0 \$0 \$9,255 \$26,613 \$331,854 \$23,841 \$23,841 \$20,583 \$27,717 \$75,708 \$56,541 \$234,114 \$0 \$44,455 \$66,348 \$11,886 \$11,577 \$0 \$15,702 \$18,519 \$8,982 \$7,542	\$21,363 \$0 \$94,185 \$0 \$40,911 \$1,680,054 \$317,991 \$315,651 \$0 \$0 \$9,255 \$26,613 \$331,854 \$23,841 \$0 \$46,290 \$64,797 \$20,583 \$27,717 \$75,708 \$56,541 \$234,114 \$0 \$4,455 \$66,348 \$11,866 \$11,577 \$0 \$15,702 \$18,519 \$0 \$8,982 \$7,542
170149 170151 170152 170156 170161 170162 170165 170168 170169 170170 170171 170175 170176 170177 170178 170179 170183 170189 170191 170192 170193 170194 170196 170197 170200 170201 170204 170209 170210 170215 170215	FRONTIER-BREEZEWOOD BUFFALO VALLEY TEL FRONTIER-CANTON CITIZENS - KECKSBURG COMMONWEALTH TEL ENT THE CONESTOGA TEL DENVER & EPHRATA FRONTIER-PA GTE NORTH INC PA CONTEL PA DBA GTE PA HICKORY TEL CO INTON TEL CO ALLTEL PENNSYLVANIA LACKAWAXEN TEL CO FRONTIER-LAKEWOOD LAUREL HIGHLAND TEL MAHANOY & MAHANTONGO MARIANNA - SCENERY ARMSTRONG TEL CO-PA NORTH EASTERN PA TEL NORTH PENN TEL CO NORTH PITTSBURGH TEL FRONTIER-OSWAYO RIVR ARMSTRONG TEL NORTH PALMERTON TEL CO PENNSYLVANIA TEL CO PENNSYLVANIA TEL CO POPMATUNING IND TEL GTE NORTH, INC PA SOUTH CANAAN TEL CO SUGAR VALLEY TEL CO UTC OF PENNSYLVANIA VENUS TEL CORP	\$86,682 \$392,165 \$0 \$166,056 \$6,818,491 \$1,299,924 \$1,288,139 \$0 \$37,794 \$109,213 \$1,057,680 \$85,397 \$188,298 \$216,961 \$83,017 \$113,616 \$305,047 \$986,323 \$0 \$18,301 \$271,284 \$48,889 \$44,071 \$70,483 \$66,559 \$0 \$36,527	\$0 \$372,924 \$0 \$161,988 \$6,652,200 \$1,259,088 \$1,249,824 \$0 \$0 \$36,648 \$105,372 \$1,313,976 \$94,404 \$256,560 \$81,504 \$109,740 \$299,772 \$223,872 \$926,976 \$0 \$17,640 \$262,704 \$47,064 \$45,840 \$0 \$62,172 \$73,320 \$0 \$35,568	\$85,452 \$0 \$376,740 \$163,644 \$6,720,216 \$1,271,964 \$1,262,604 \$1,262,604 \$0 \$37,020 \$106,452 \$1,327,416 \$95,364 \$95,364 \$259,188 \$82,332 \$110,868 \$302,832 \$226,164 \$936,456 \$0 \$17,820 \$265,392 \$47,544 \$46,308 \$0 \$62,808 \$74,076 \$0 \$35,928	\$21,363 \$0 \$94,185 \$0 \$40,911 \$1,680,054 \$317,991 \$315,651 \$0 \$0 \$9,255 \$26,613 \$331,854 \$23,841 \$0 \$46,290 \$64,797 \$20,583 \$27,717 \$75,708 \$56,541 \$234,114 \$0 \$4,455 \$66,348 \$11,886 \$11,886 \$11,577 \$0 \$15,702 \$18,519 \$0 \$8,982	\$21,363 \$0 \$94,185 \$0 \$40,911 \$1,680,054 \$317,991 \$315,651 \$0 \$0 \$9,255 \$26,613 \$331,854 \$23,841 \$0 \$46,290 \$64,797 \$20,583 \$27,717 \$75,708 \$56,541 \$234,114 \$0 \$4,455 \$66,348 \$11,577 \$0 \$15,702 \$18,519 \$0 \$8,982	\$0 \$94,185 \$0 \$40,911 \$1,680,054 \$317,991 \$315,651 \$0 \$0 \$9,255 \$26,613 \$331,854 \$23,841 \$0 \$46,290 \$64,797 \$20,583 \$27,717 \$75,708 \$56,541 \$234,114 \$0 \$4,455 \$66,348 \$11,886 \$11,877 \$0 \$15,702 \$18,519 \$0 \$8,982	\$21,363 \$0 \$94,185 \$0 \$40,911 \$1,680,054 \$317,991 \$315,651 \$0 \$0 \$9,255 \$26,613 \$331,854 \$23,841 \$0 \$46,290 \$64,797 \$20,583 \$27,717 \$75,708 \$56,541 \$234,114 \$0 \$4,455 \$66,348 \$11,886 \$11,570 \$15,702 \$18,519 \$8,982 \$7,542 \$1,734
170149 170151 170152 170156 170161 170162 170165 170168 170170 170170 170171 170177 170178 170179 170183 170189 170191 170192 170193 170194 170195 170196 170197 170200 170201 170204 170209 170210 170215 170215 170215 170215 170215 170215	FRONTIER-BREEZEWOOD BUFFALO VALLEY TEL FRONTIER-CANTON CITIZENS - KECKSBURG COMMONWEALTH TEL ENT THE CONESTOGA TEL DENVER & EPHRATA FRONTIER-PA GTE NORTH INC PA CONTEL PA DBA GTE PA HICKORY TEL CO INTON TEL CO ALLTEL PENNSYLVANIA LACKAWAXEN TEL CO FRONTIER-LAKEWOOD LAUREL HIGHLAND TEL MAHANOY & MAHANTONGO MARIANNA - SCENERY ARMSTRONG TEL CO-PA NORTH PENN TEL CO NORTH PENN TEL CO NORTH PITTSBURGH TEL FRONTIER-OSWAYO RIVR ARMSTRONG TEL NORTH PALMERTON TEL CO PENNSYLVANIA TEL CO PYMATUNING IND TEL GTE NORTH, INC PA SOUTH CANAAN TEL CO SUGAR VALLEY TEL CO UTC OF PENNSYLVANIA VENUS TEL COPP GUEST SIDE TEL CO-PA BELL OF PENNSYLVANIA	\$86,682 \$0 \$392,165 \$0 \$166,056 \$6,818,491 \$1,299,924 \$1,288,139 \$0 \$37,794 \$109,213 \$1,057,680 \$85,397 \$109,213 \$1,057,680 \$85,397 \$113,616 \$85,307 \$113,616 \$305,047 \$205,687 \$986,323 \$0 \$18,301 \$271,284 \$48,889 \$47,071 \$70,483 \$66,559 \$0 \$36,527 \$30,607 \$7,056 \$0	\$0 \$372,924 \$0 \$161,988 \$6,652,200 \$1,259,088 \$1,249,824 \$0 \$0 \$36,648 \$105,372 \$1,313,976 \$94,404 \$256,560 \$81,504 \$109,740 \$299,772 \$223,872 \$926,976 \$0 \$17,640 \$262,704 \$47,064 \$47,064 \$47,064 \$45,840 \$0 \$35,568 \$29,868 \$6,864 \$0	\$85,452 \$0 \$376,740 \$0 \$163,644 \$6,720,216 \$1,271,964 \$1,262,604 \$1,064,52 \$1,327,416 \$95,364 \$95,364 \$936,456 \$0 \$17,820 \$265,392 \$47,544 \$46,308 \$74,076 \$0 \$35,928 \$30,168 \$62,808 \$74,076 \$0 \$35,928 \$30,168 \$6,936	\$21,363 \$0 \$94,185 \$0 \$40,911 \$1,680,054 \$317,991 \$315,651 \$0 \$0 \$9,255 \$26,613 \$331,854 \$23,841 \$0 \$46,290 \$64,797 \$20,583 \$27,717 \$75,708 \$56,541 \$234,114 \$0 \$4,455 \$66,348 \$11,577 \$0 \$15,702 \$18,519 \$0 \$8,982 \$7,542 \$1,734 \$0	\$21,363 \$0 \$94,185 \$0 \$40,911 \$1,680,054 \$317,991 \$315,651 \$0 \$9,255 \$26,613 \$331,854 \$23,841 \$0 \$46,290 \$64,797 \$20,583 \$27,717 \$75,708 \$56,541 \$234,114 \$0 \$4,455 \$66,348 \$11,577 \$0 \$15,702 \$18,519 \$0 \$8,982 \$7,542 \$1,734 \$0	\$0 \$94,185 \$0 \$40,911 \$1,680,054 \$317,991 \$315,651 \$0 \$0 \$9,255 \$26,613 \$331,854 \$23,841 \$0 \$46,290 \$64,797 \$75,708 \$56,541 \$234,114 \$0 \$4,455 \$66,348 \$11,886 \$11,577 \$0 \$15,702 \$18,519 \$0 \$8,982 \$7,542 \$1,734 \$0	\$21,363 \$0 \$94,185 \$0 \$40,911 \$1,680,054 \$317,991 \$315,651 \$0 \$0 \$9,255 \$26,613 \$331,854 \$23,841 \$0 \$46,290 \$64,797 \$20,583 \$27,717 \$75,708 \$56,541 \$234,114 \$0 \$4,455 \$66,348 \$11,577 \$0 \$15,702 \$18,519 \$0 \$8,982 \$7,542 \$1,734
170149 170151 170152 170156 170161 170162 170165 170168 170169 170170 170171 170175 170177 170178 170179 170183 170189 170191 170192 170193 170196 170197 170200 170201 170204 170206 170209 170201	FRONTIER-BREEZEWOOD BUFFALO VALLEY TEL FRONTIER-CANTON CITIZENS - KECKSBURG COMMONWEALTH TEL ENT THE CONESTOGA TEL DENVER & EPHRATA FRONTIER-PA GTE NORTH INC PA CONTEL PA DBA GTE PA HICKORY TEL CO IRONTON TEL CO ALLTEL PENNSYLVANIA LACKAWAXEN TEL CO FRONTIER-LAKEWOOD LAUREL HIGHLAND TEL MAHANOY & MAHANTONGO MARIANNA - SCENERY ARMSTRONG TEL CO-PA NORTH PENN TEL CO NORTH PENN TEL CO PONTH PENN TEL CO PONTH PENN TEL CO PONTH PENN TEL CO SOGTH PENN TEL CO PONTH PITTSBURGH TEL FRONTIER-OSWAYO RIVR ARMSTRONG TEL NORTH PALMERTON TEL CO PENNSYLVANIA TEL CO PYMATUNING IND TEL GTE NORTH, INC PA SOUTH CANAAN TEL CO SUGAR VALLEY TEL CO UTC OF PENNSYLVANIA VENUS TEL COPP HUKON - WALTZ TEL CO WEST SIDE TEL CO-PA BELL OF PENNSYLVANIA	\$86,682 \$00 \$392,165 \$0 \$166,056 \$6,818,491 \$1,299,924 \$1,288,139 \$0 \$37,794 \$109,213 \$1,057,680 \$85,397 \$1,057,680 \$85,397 \$13,017 \$113,616 \$305,047 \$205,687 \$986,323 \$0 \$18,301 \$271,284 \$48,889 \$47,071 \$0 \$70,483 \$66,559 \$0 \$36,527 \$30,607 \$7,056 \$0	\$0 \$372,924 \$0 \$161,988 \$6,652,200 \$1,259,088 \$1,249,824 \$0 \$0 \$36,648 \$105,372 \$1,313,976 \$94,404 \$94,404 \$109,740 \$256,560 \$81,504 \$109,740 \$299,772 \$223,872 \$926,976 \$0 \$17,640 \$262,704 \$47,064 \$45,840 \$0 \$62,172 \$73,320 \$0 \$35,568 \$29,868 \$6,864 \$0	\$85,452 \$0 \$376,740 \$163,644 \$6,720,216 \$1,271,964 \$1,262,604 \$1,262,604 \$1,327,416 \$95,364 \$95,364 \$936,456 \$259,188 \$82,332 \$110,868 \$302,832 \$226,164 \$936,456 \$0 \$17,820 \$265,392 \$47,544 \$46,308 \$74,076 \$0 \$35,928 \$30,168 \$6,936 \$0 \$35,928 \$30,168 \$6,936 \$0	\$21,363 \$0 \$94,185 \$0 \$40,911 \$1,680,054 \$317,991 \$315,651 \$0 \$0 \$9,255 \$26,613 \$331,854 \$23,841 \$0 \$46,290 \$64,797 \$20,583 \$27,717 \$75,708 \$56,541 \$234,114 \$0 \$4,455 \$66,348 \$11,866 \$11,877 \$0 \$15,702 \$18,519 \$0 \$8,982 \$7,542 \$1,734 \$0	\$21,363 \$0 \$94,185 \$0 \$40,911 \$1,680,054 \$317,991 \$315,651 \$0 \$9,255 \$26,613 \$331,854 \$23,841 \$0 \$46,290 \$64,797 \$20,583 \$27,717 \$75,708 \$56,541 \$234,114 \$0 \$4,455 \$66,348 \$11,866 \$11,877 \$0 \$15,702 \$18,519 \$0 \$8,982 \$7,542 \$1,734 \$0	\$0 \$94,185 \$0 \$40,911 \$1,680,054 \$317,991 \$315,651 \$0 \$0 \$9,255 \$26,613 \$331,854 \$23,841 \$0 \$46,290 \$64,797 \$20,583 \$27,717 \$75,708 \$56,541 \$234,114 \$0 \$4,455 \$66,348 \$11,886 \$11,577 \$0 \$15,702 \$18,519 \$0 \$8,982 \$7,542 \$1,734 \$0	\$21,363 \$0 \$94,185 \$0 \$40,911 \$1,680,054 \$317,991 \$315,651 \$0 \$0 \$9,255 \$26,613 \$331,854 \$23,841 \$0 \$46,290 \$64,797 \$20,583 \$27,717 \$75,708 \$56,541 \$234,114 \$0 \$4,455 \$66,348 \$11,866 \$11,577 \$0 \$15,702 \$18,519 \$0 \$8,982 \$7,542 \$1,734 \$0
170149 170151 170152 170156 170161 170162 170165 170168 170169 170170 170171 170175 170176 170177 170178 170179 170183 170189 170191 170192 170193 170194 170195 170196 170201 170201 170204 170206 170209 170210 170215 170277 175000  TOTAL 633200	FRONTIER-BREEZEWOOD BUFFALO VALLEY TEL FRONTIER-CANTON CITIZENS - KECKSBURG COMMONWEALTH TEL ENT THE CONESTOGA TEL DENVER & EPHRATA FRONTIER-PA GTE NORTH INC PA CONTEL PA DBA GTE PA HICKORY TEL CO INTON TEL CO ALLTEL PENNSYLVANIA LACKAWAXEN TEL CO FRONTIER-LAKEWOOD LAUREL HIGHLAND TEL MAHANOY & MAHANTONGO MARIANNA - SCENERY ARMSTRONG TEL CO-PA NORTH PENN TEL CO NORTH PENN TEL CO NORTH PITTSBURGH TEL FRONTIER-OSWAYO RIVR ARMSTRONG TEL NORTH PALMERTON TEL CO PENNSYLVANIA TEL CO PYMATUNING IND TEL GTE NORTH, INC PA SOUTH CANAAN TEL CO SUGAR VALLEY TEL CO UTC OF PENNSYLVANIA VENUS TEL COPP GUEST SIDE TEL CO-PA BELL OF PENNSYLVANIA	\$86,682 \$0 \$392,165 \$0 \$166,056 \$6,818,491 \$1,299,924 \$1,288,139 \$0 \$37,794 \$109,213 \$1,057,680 \$85,397 \$109,213 \$1,057,680 \$85,397 \$113,616 \$85,307 \$113,616 \$305,047 \$205,687 \$986,323 \$0 \$18,301 \$271,284 \$48,889 \$47,071 \$70,483 \$66,559 \$0 \$36,527 \$30,607 \$7,056 \$0	\$0 \$372,924 \$0 \$161,988 \$6,652,200 \$1,259,088 \$1,249,824 \$0 \$0 \$36,648 \$105,372 \$1,313,976 \$94,404 \$256,560 \$81,504 \$109,740 \$299,772 \$223,872 \$926,976 \$0 \$17,640 \$262,704 \$47,064 \$47,064 \$47,064 \$45,840 \$0 \$35,568 \$29,868 \$6,864 \$0	\$85,452 \$0 \$376,740 \$0 \$163,644 \$6,720,216 \$1,271,964 \$1,262,604 \$1,064,52 \$1,327,416 \$95,364 \$95,364 \$936,456 \$0 \$17,820 \$265,392 \$47,544 \$46,308 \$74,076 \$0 \$35,928 \$30,168 \$62,808 \$74,076 \$0 \$35,928 \$30,168 \$6,936	\$21,363 \$0 \$94,185 \$0 \$40,911 \$1,680,054 \$317,991 \$315,651 \$0 \$0 \$9,255 \$26,613 \$331,854 \$23,841 \$0 \$46,290 \$64,797 \$20,583 \$27,717 \$75,708 \$56,541 \$234,114 \$0 \$4,455 \$66,348 \$11,577 \$0 \$15,702 \$18,519 \$0 \$8,982 \$7,542 \$1,734 \$0	\$21,363 \$0 \$94,185 \$0 \$40,911 \$1,680,054 \$317,991 \$315,651 \$0 \$9,255 \$26,613 \$331,854 \$23,841 \$0 \$46,290 \$64,797 \$20,583 \$27,717 \$75,708 \$56,541 \$234,114 \$0 \$4,455 \$66,348 \$11,577 \$0 \$15,702 \$18,519 \$0 \$8,982 \$7,542 \$1,734 \$0	\$0 \$94,185 \$0 \$40,911 \$1,680,054 \$317,991 \$315,651 \$0 \$0 \$9,255 \$26,613 \$331,854 \$23,841 \$0 \$46,290 \$64,797 \$75,708 \$56,541 \$234,114 \$0 \$4,455 \$66,348 \$11,886 \$11,577 \$0 \$15,702 \$18,519 \$0 \$8,982 \$7,542 \$1,734 \$0	\$21,363 \$0 \$94,185 \$0 \$40,911 \$1,680,054 \$317,991 \$315,651 \$0 \$0 \$9,255 \$26,613 \$331,854 \$23,841 \$0 \$46,290 \$64,797 \$20,583 \$27,717 \$75,708 \$56,541 \$234,114 \$0 \$4,455 \$66,348 \$11,577 \$0 \$15,702 \$18,519 \$0 \$8,982 \$7,542 \$1,734 \$0

Table 3.13 Long Term Support Payment Projections by Study Area

Study Area		1998	1999	2000	2000	2000	2000	2000
ID Code	Study Area Name	Total	Total	Total	1st Quarter	2nd Quarter	3rd Quarter	4th Quarter
639002	LAMBDA OPERATIONS	\$0	\$77,148	\$576,045	\$91,260	\$142,959	\$170,913	\$170,913
TOTAL	DUODE IOLAND	<b>#</b> 0	<b>#</b> 0	<b>*</b>	¢ο	<b>#</b> 0	<b>C</b> O	<b></b>
TOTAL	RHODE ISLAND	\$0 \$0	\$0 \$0	\$0	\$0	\$0	\$0	\$0 \$0
585114	NEW ENGLAND TEL - RI	\$0	\$0	\$0	\$0	\$0	\$0	\$0
TOTAL	SOUTH CAROLINA	\$9,971,023	\$10,986,012	\$11,098,404	\$2,774,601	\$2,774,601	\$2,774,601	\$2,774,601
240479	GTE SOUTH INC SC	\$9,971,023	\$10,986,012	\$11,096,404	\$2,774,001	\$2,774,601	\$2,774,601	\$2,774,601
240506	UTC OF THE CAROLINAS	\$0 \$0	\$0 \$0	\$0	\$0	\$0 \$0	\$0	\$0
240512	BLUFFTON TEL. CO.	\$371,742	\$540,504	\$546,036	\$136,509	\$136,509	\$136,509	\$136,509
2.00.2	SOUTH CAROLINA (CONT.)	ψοι 1,1 12	φο το,σο τ	φο το,σσσ	ψ.ου,ουσ	ψ.ου,ουσ	ψ.00,000	ψ.ου,ουσ
240515	CHESNEE TEL CO	\$139,049	\$135,732	\$137,124	\$34,281	\$34,281	\$34,281	\$34,281
240516	CHESTER TEL CO - SC	\$335,826	\$333,864	\$337,284	\$84,321	\$84,321	\$84,321	\$84,321
240517	ALLTEL SO CAROLINA	\$739,459	\$832,620	\$841,140	\$210,285	\$210,285	\$210,285	\$210,285
240520	FARMERS TEL COOP	\$2,382,852	\$2,669,808	\$2,697,108	\$674,277	\$674,277	\$674,277	\$674,277
240521	FORT MILL TEL CO	\$504,012	\$446,952	\$451,524	\$112,881	\$112,881	\$112,881	\$112,881
240523	HARGRAY TEL CO	\$417,565	\$692,280	\$699,360	\$174,840	\$174,840	\$174,840	\$174,840
240524	HEATH SPRINGS TEL CO	\$35,279	\$31,800	\$32,124	\$8,031	\$8,031	\$8,031	\$8,031
240526	CONTEL-SC DBA GTE SC	\$0	\$0	\$0	\$0	\$0	\$0	\$0
240527	HOME TEL CO	\$658,602	\$751,284	\$758,964	\$189,741	\$189,741	\$189,741	\$189,741
240528 240531	HORRY TEL COOP LANCASTER TEL CO	\$17,172 \$843,901	\$0 \$780,144	\$0 \$788,124	\$0 \$197,031	\$0 \$197,031	\$0 \$197,031	\$0 \$197,031
240531	LOCKHART TEL CO INC	\$843,901 \$24,769	\$780,144	\$788,124 \$24,348	\$197,031	\$197,031	\$197,031	\$197,031
240532	MCCLELLANVILLE TEL	\$24,769 \$179,304	\$24,096 \$194,844	\$24,346 \$196,836	\$49,209	\$49,209	\$49,209	\$49,209
240535	NORWAY TEL CO	\$28,050	\$27,372	\$27,648	\$6,912	\$6,912	\$6,912	\$6,912
240536	PALMETTO RURAL COOP	\$282,899	\$291,300	\$294,276	\$73,569	\$73,569	\$73,569	\$73,569
240538	PIEDMONT RURAL COOP	\$378,923	\$363,192	\$366,912	\$91,728	\$91,728	\$91,728	\$91,728
240539	POND BRANCH TEL CO	\$737,166	\$828,120	\$836,592	\$209,148	\$209,148	\$209,148	\$209,148
240541	RIDGEWAY TEL CO	\$59,059	\$49,980	\$50,496	\$12,624	\$12,624	\$12,624	\$12,624
240542	ROCK HILL TEL CO	\$703,332	\$855,180	\$863,928	\$215,982	\$215,982	\$215,982	\$215,982
240544	ST STEPHEN TEL CO	\$126,893	\$123,900	\$125,172	\$31,293	\$31,293	\$31,293	\$31,293
240546	SANDHILL TEL COOP	\$323,965	\$312,108	\$315,300	\$78,825	\$78,825	\$78,825	\$78,825
240550	WEST CAROLINA RURAL	\$302,069	\$311,580	\$314,772	\$78,693	\$78,693	\$78,693	\$78,693
240551	WILLISTON TEL CO	\$379,135	\$389,352	\$393,336	\$98,334	\$98,334	\$98,334	\$98,334
245194	SOUTHERN BELL-SC	\$0	\$0	\$0	\$0	\$0	\$0	\$0
TOTAL	SOUTH DAKOTA	\$4,331,610	\$4,989,084	\$5,040,072	\$1,260,018	\$1,260,018	\$1,260,018	\$1,260,018
391640	ARMOUR INDEPENDENT	\$43,914	\$42,648	\$43,080	\$10,770	\$10,770	\$10,770	\$10,770
391642	BALTIC TELECOM COOP.	\$59,831	\$63,504	\$64,152	\$16,038	\$16,038	\$16,038	\$16,038
391647	CHEYENNE RIVER SIOUX	\$171,709	\$248,688	\$251,232	\$62,808	\$62,808	\$62,808	\$62,808
391649	BERESFORD MUNICIPAL	\$26,791	\$25,056	\$25,308	\$6,327	\$6,327	\$6,327	\$6,327
391650	CITY OF BROOKINGS	\$91,368	\$90,492	\$91,416	\$22,854	\$22,854	\$22,854	\$22,854
391652	DAKOTA TELECOMM GRP	\$335,023	\$762,996	\$770,796	\$192,699	\$192,699	\$192,699	\$192,699
391653	CITY OF FAITH MUNIC	\$13,499	\$12,864	\$12,996	\$3,249	\$3,249	\$3,249	\$3,249
391654	INTERSTATE TELECOMM.	\$463,441	\$453,432	\$458,064	\$114,516	\$114,516	\$114,516	\$114,516
391657	SPLITROCK TELECOM	\$111,157	\$106,896	\$107,988	\$26,997	\$26,997	\$26,997 \$184,728	\$26,997
391659 391660	GOLDEN WEST TELECOMM MT RUSHMORE TEL	\$641,383 \$136,841	\$731,436 \$123,900	\$738,912 \$125.172	\$184,728 \$31,293	\$184,728 \$31,293	\$104,720	\$184,728 \$31,293
391661	HANSON COUNTY TEL CO	\$37,889	\$36,624	\$36,996	\$9,249	\$9,249	\$9,249	\$9,249
391664	JAMES VALLEY COOP	\$187,877	\$197,232	\$199,248	\$49,812	\$49,812	\$49,812	\$49,812
391666	JEFFERSON TEL CO -SD	\$6,403	\$30,684	\$30,996	\$7,749	\$7,749	\$7,749	\$7,749
391667	KADOKA TELEPHONE CO	\$15,342	\$7,776	\$7,860	\$1,965	\$1,965	\$1,965	\$1,965
391668	KENNEBEC TEL CO	\$71,646	\$58,896	\$59,496	\$14,874	\$14,874	\$14,874	\$14,874
	MCCOOK COOP TEL CO	\$55,501	\$54,108	\$54,660	\$13,665	\$13,665	\$13,665	\$13,665
391670	MIDSTATE TEL COMPANY	\$140,526	\$136,164	\$137,556	\$34,389	\$34,389	\$34,389	\$34,389
391671	MOBRIDGE TELCOMM	\$35,303	\$33,264	\$33,600	\$8,400	\$8,400	\$8,400	\$8,400
391674	ROBERTS COUNTY COOP	\$89,717	\$101,568	\$102,612	\$25,653	\$25,653	\$25,653	\$25,653
391676	SANBORN TEL COOP	\$91,320	\$159,396 \$152,544	\$161,028	\$40,257	\$40,257	\$40,257	\$40,257
391677 391679	SIOUX VALLEY TEL. CO STOCKHOLM-STRANDBURG	\$157,350 \$177,390	\$152,544 \$34,716	\$154,104 \$35,076	\$38,526 \$8,769	\$38,526 \$8,769	\$38,526 \$8,769	\$38,526 \$8,769
391679	SULLY BUTTES TEL	\$177,390 \$476,731	\$34,716 \$511,776	\$35,076 \$517,008	\$8,769 \$129,252	\$8,769 \$129,252	\$8,769 \$129,252	\$8,769 \$129,252
391682	TRI-COUNTY TELCOM	\$23,885	\$23,724	\$23,964	\$5,991	\$5,991	\$5,991	\$5,991
391684	UNION TEL CO.	\$51,611	\$50,004	\$50,520	\$12,630	\$12,630	\$12,630	\$12,630
391685	VALLEY TELECOMM.	\$27,726	\$101,424	\$102,456	\$25,614	\$25,614	\$25,614	\$25,614
391686	VIVIAN TELEPHONE CO	\$433,771	\$434,544	\$438,984	\$109,746	\$109,746	\$109,746	\$109,746
391688	WESTERN TEL CO.	\$41,971	\$40,380	\$40,788	\$10,197	\$10,197	\$10,197	\$10,197
391689	WEST RIVER COOP	\$114,691	\$162,348	\$164,004	\$41,001	\$41,001	\$41,001	\$41,001
395145	U S WEST, INC SD	\$0	\$0	\$0	\$0	\$0	\$0	\$0
TOTAL	TENNIESSEE	¢0.450.075	¢10 007 004	\$10,393,116	\$2 E00 070	\$2 FOR 270	¢2 500 070	¢2 500 070
TOTAL 290280	TENNESSEE ARDMORE TEL CO	\$9,452,075 \$409,542	\$10,287,924 \$318,036	\$10,393,116 \$321,288	\$2,598,279 \$80,322	\$2,598,279 \$80,322	\$2,598,279 \$80,322	\$2,598,279 \$80,322
290552	CENTURYTEL-ADAMSVILL	\$585,323	\$708,756	\$716,004	\$179,001	\$179,001	\$179,001	\$179,001
290553	BEN LOMAND RURAL	\$944,867	\$921,744	\$931,164	\$232,791	\$232,791	\$232,791	\$232,791
290554	BLEDSOE TEL COOP	\$289,265	\$281,160	\$284,040	\$71,010	\$71,010	\$71,010	\$71,010
290557	CENTURY-CLAIBORNE	\$513,053	\$555,468	\$561,144	\$140,286	\$140,286	\$140,286	\$140,286
290559	CONCORD TEL EXCHANGE	\$126,925	\$92,052	\$92,988	\$23,247	\$23,247	\$23,247	\$23,247
290561	CROCKETT TEL CO	\$134,670	\$128,976	\$130,296	\$32,574	\$32,574	\$32,574	\$32,574
290562	DEKALB TEL COOP	\$783,173	\$1,022,352	\$1,032,804	\$258,201	\$258,201	\$258,201	\$258,201
290565	HIGHLAND TEL COOP-TN	\$683,934	\$669,948	\$676,800	\$169,200	\$169,200	\$169,200	\$169,200
290566	HUMPHREY'S COUNTY	\$34,229	\$33,672	\$34,020	\$8,505	\$8,505	\$8,505	\$8,505
290567	UNITED INTER-MT-TN	\$0 \$171 348	\$0 \$167.316	\$0 \$160.033	\$0 \$42.258	\$0 \$42.258	\$0 \$42.258	\$0 \$42.258
290570	LORETTO TEL CO	\$171,348	\$167,316	\$169,032	\$42,258	\$42,258	\$42,258	\$42,258

Table 3.13 Long Term Support Payment Projections by Study Area

Study Area		1998	1999	2000	2000	2000	2000	2000
ID Code	Study Area Name	Total	Total	Total	1st Quarter	2nd Quarter	3rd Quarter	4th Quarter
	TENNESSEE (CONT.)							
290571	MILLINGTON TEL CO	\$305,473	\$568,572	\$574,392	\$143,598	\$143,598	\$143,598	\$143,598
290573	NORTH CENTRAL COOP	\$854,712	\$883,320	\$892,356	\$223,089	\$223,089	\$223,089	\$223,089
290574	CENTURYTEL-OOLTEWAH	\$96,402	\$89,532	\$90,444	\$22,611	\$22,611	\$22,611	\$22,611
290575	TENNESSEE TEL CO	\$1,581,984	\$2,212,152	\$2,234,772	\$558,693	\$558,693	\$558,693	\$558,693
290576	PEOPLES TEL CO	\$125,274	\$120,048	\$121,272	\$30,318	\$30,318	\$30,318	\$30,318
290578	TELLICO TEL CO	\$244,284	\$238,920	\$241,368	\$60,342	\$60,342	\$60,342	\$60,342
290579	TWIN LAKES TEL COOP	\$1,006,951	\$715,032	\$722,340	\$180,585	\$180,585	\$180,585	\$180,585
290580	CITIZENS-VOLUNTEER	\$0	\$0	\$0	\$0	\$0	\$0	\$0
290581 290583	UTC OF TN WEST TENNESSEE TEL	\$332,743 \$150,365	\$340,488 \$144,876	\$343,968	\$85,992 \$36,588	\$85,992 \$36,588	\$85,992 \$36,588	\$85,992 \$36,588
290583	YORKVILLE TEL COOP	\$77,555	\$75,504	\$146,352 \$76,272	\$30,566 \$19,068	\$30,566 \$19,068	\$30,566 \$19,068	\$30,566 \$19,068
294336	CUC DBA CITIZENS-TN	\$0	\$73,304	\$10,212	\$19,008	\$19,000	\$19,008	\$19,000
295185	SO. CENTRAL BELL -TN	\$0	\$0	\$0	\$0	\$0	\$0	\$0
		**	* -	•	* -	• •	* -	
TOTAL	TEXAS	\$29,628,911	\$29,350,572	\$29,650,692	\$7,412,673	\$7,412,673	\$7,412,673	\$7,412,673
440425	CAMERON TEL CO TEXAS	\$66,102	\$95,220	\$96,192	\$24,048	\$24,048	\$24,048	\$24,048
442038	BLOSSOM TEL CO	\$50,719	\$49,368	\$49,872	\$12,468	\$12,468	\$12,468	\$12,468
	BIG BEND TEL CO INC	\$1,719,840	\$1,716,768	\$1,734,324	\$433,581	\$433,581	\$433,581	\$433,581
	BRAZORIA TEL CO	\$719,028	\$702,432	\$709,620	\$177,405	\$177,405	\$177,405	\$177,405
	BRAZOS TEL COOP INC	\$268,050	\$264,312	\$267,012	\$66,753	\$66,753	\$66,753	\$66,753
442043	NORTH TEXAS TEL. CO.	\$37,949	\$37,776	\$38,160	\$9,540	\$9,540	\$9,540	\$9,540
442046	CAP ROCK TEL COOP	\$251,244	\$188,280	\$190,200	\$47,550	\$47,550	\$47,550	\$47,550
442052	CENTRAL TEXAS CO-OP	\$917,196	\$1,029,288	\$1,039,812	\$259,953	\$259,953	\$259,953	\$259,953
442057	COLEMAN COUNTY CO-OP	\$268,219	\$222,864	\$225,144	\$56,286	\$56,286	\$56,286	\$56,286
442059	COLORADO VALLEY TEL	\$729,900	\$822,732	\$831,144	\$207,786	\$207,786	\$207,786	\$207,786
442060 442061	COMANCHE COUNTY TEL	\$139,303	\$191,532	\$193,488	\$48,372	\$48,372	\$48,372	\$48,372
442061	COMMUNITY TEL CO CUMBY TEL COOP INC	\$161,617 \$52,014	\$162,432 \$49,248	\$164,088 \$49,752	\$41,022 \$12,438	\$41,022 \$12,438	\$41,022 \$12,438	\$41,022 \$12,438
442066	DELL TEL. CO-OP - TX	\$569,563	\$513,672	\$518,928	\$12,436	\$12,436	\$12,436	\$129,732
442068	EASTEX TEL COOP INC	\$2,348,113	\$2,233,056	\$2,255,892	\$563,973	\$563,973	\$563,973	\$563,973
	ELECTRA TELEPHONE CO	\$379,729	\$365,736	\$369,480	\$92,370	\$92,370	\$92,370	\$92,370
442070	ETEX TEL COOP INC	\$1,272,361	\$1,162,488	\$1,174,380	\$293,595	\$293,595	\$293,595	\$293,595
442071	FIVE AREA TEL CO-OP	\$330,817	\$309,492	\$312,660	\$78,165	\$78,165	\$78,165	\$78,165
442072	FORT BEND TEL CO	\$635,299	\$723,876	\$731,280	\$182,820	\$182,820	\$182,820	\$182,820
442073	BORDER TO BORDER	\$142,057	\$151,164	\$152,712	\$38,178	\$38,178	\$38,178	\$38,178
442076	GANADO TELEPHONE CO	\$212,250	\$255,216	\$257,832	\$64,458	\$64,458	\$64,458	\$64,458
442080	GTE SOUTHWEST INC-TX	\$0	\$0	\$0	\$0	\$0	\$0	\$0
442083	GUADALUPE VALLEY TEL	\$1,718,117	\$1,535,460	\$1,551,156	\$387,789	\$387,789	\$387,789	\$387,789
442084	UTC OF TEXAS INC	\$0	\$0	\$0	\$0	\$0	\$0	\$0
442086	HILL COUNTRY CO-OP	\$903,707	\$806,220	\$814,464	\$203,616	\$203,616	\$203,616	\$203,616
442090	ALENCO COMMUNICATION	\$587,544	\$615,396	\$621,684	\$155,421	\$155,421	\$155,421	\$155,421
442091	ETS TEL. CO., INC.	\$268,301	\$234,348	\$236,748	\$59,187	\$59,187	\$59,187	\$59,187
442093	INDUSTRY TEL CO	\$329,581	\$380,904	\$384,804	\$96,201	\$96,201	\$96,201	\$96,201
442097	KERRVILLE TEL CO	\$518,473	\$327,168	\$330,516	\$82,629	\$82,629	\$82,629	\$82,629
442101	CENTURYTEL-LK DALLAS	\$535,483	\$556,416	\$562,104	\$140,526	\$140,526	\$140,526	\$140,526
442103	LA WARD TEL EXCHANGE	\$97,865	\$139,308	\$140,736	\$35,184	\$35,184	\$35,184	\$35,184
442104	LAKE LIVINGSTON TEL	\$194,335	\$243,924	\$246,420	\$61,605	\$61,605	\$61,605	\$61,605
442105	LIPAN TEL CO	\$236,267	\$265,692	\$268,404	\$67,101	\$67,101	\$67,101	\$67,101
442107	LIVINGSTON TEL CO	\$179,663	\$177,156	\$178,968	\$44,742	\$44,742	\$44,742	\$44,742
	LUFKIN-CONROE TEL EX	\$3,339,486	\$3,708,120	\$3,746,040	\$936,510	\$936,510	\$936,510	\$936,510
	MID-PLAINS RURAL TEL	\$317,953	\$268,728	\$271,476	\$67,869	\$67,869	\$67,869	\$67,869
	CENTEL OF TEXAS	\$0	\$0	\$0	\$0	\$0	\$0	\$(
	MUENSTER TEL CORP-TX	\$417,660	\$458,532	\$463,224	\$115,806	\$115,806	\$115,806	\$115,806
	CENTURYTEL-PORT ARAN	\$208,637	\$167,076 \$240,516	\$168,780	\$42,195	\$42,195	\$42,195	\$42,195
	PEOPLES TEL COOP -TX POKA-LAMBRO TEL COOP	\$702,863 \$505,836	\$840,516 \$465,306	\$849,108 \$470,160	\$212,277 \$117.540	\$212,277 \$117.540	\$212,277 \$117.540	\$212,277 \$117,540
	RIVIERA TEL CO INC	\$505,836 \$191,827	\$465,396 \$271,584	\$470,160 \$274,356	\$117,540 \$68,589	\$117,540 \$68,589	\$117,540 \$68,589	\$117,540 \$68,589
	SOUTHWEST TEXAS TEL	\$791,827	\$271,584 \$751,188	\$274,356 \$758,868	\$68,589 \$189,717	\$68,589 \$189,717	\$68,589 \$189,717	\$189,717
442140	CENTURYTEL-SAN MARCO	\$577,007	\$699,780	\$706,932	\$176,733	\$176,733	\$176,733	\$176,733
	SANTA ROSA TEL COOP	\$207,330	\$199,896	\$201,936	\$50,484	\$50,484	\$50,484	\$50,484
	SOUTH PLAINS TEL	\$160,830	\$195,516	\$197,520	\$49,380	\$49,380	\$49,380	\$49,380
	SUGAR LAND TEL CO	\$66,594	\$0	\$0	\$0	\$0 \$0	\$0 \$0	\$45,550 \$0
	TATUM TEL CO	\$158,633	\$153,984	\$155,556	\$38,889	\$38,889	\$38,889	\$38,889
442151	TAYLOR TEL CO-OP INC	\$398,220	\$328,884	\$332,244	\$83,061	\$83,061	\$83,061	\$83,061
442153	TEXAS-ALLTEL, INC.	\$1,750,499	\$1,624,752	\$1,641,360	\$410,340	\$410,340	\$410,340	\$410,340
	CONTEL TX DBA GTE TX	\$0	\$0	\$0	\$0	\$0	\$0	\$0
442159	VALLEY TEL CO-OP -TX	\$1,801,313	\$1,408,584	\$1,422,984	\$355,746	\$355,746	\$355,746	\$355,746
	WEST TEXAS RURAL TEL	\$591,239	\$528,612	\$534,012	\$133,503	\$133,503	\$133,503	\$133,503
	WES-TEX TEL CO-OP	\$148,951	\$158,268	\$159,888	\$39,972	\$39,972	\$39,972	\$39,972
442170	XIT RURAL TEL CO-OP	\$540,618	\$592,212	\$598,272	\$149,568	\$149,568	\$149,568	\$149,568
	ENMR TEL COOP-TX	\$889	\$0	\$0	\$0	\$0	\$0	\$0
	TEXAS (CONT.)							
445216	SOUTHWESTERN BELL-TX	\$0	\$0	\$0	\$0	\$0	\$0	\$(
	W. T. SERVICES, INC	\$0	\$0	\$0	\$0	\$0	\$0	\$0
449002	XIT TELECOM & TECH	\$0	\$0	\$0	\$0	\$0	\$0	\$0
TOTAL	UTAH	\$1,268,015	\$1,472,940	\$1,488,012	\$372,003	\$372,003	\$372,003	\$372,003
	CENTRAL UTAH TEL INC	\$98,472	\$120,792	\$122,028	\$30,507	\$30,507	\$30,507	\$30,507
F00070	EMERY TELEPHONE	\$31,890	\$87,552	\$88,452	\$22,113	\$22,113	\$22,113	\$22,113
	GUNNISON TEL CO	\$33,979	\$33,072	\$33,408	\$8,352	\$8,352		\$8,352

Table 3.13 Long Term Support Payment Projections by Study Area

Study Area		1998	1999	2000	2000	2000	2000	2000
ID Code	Study Area Name	Total	Total	Total	1st Quarter	2nd Quarter	3rd Quarter	4th Quarter
502282	MANTI TEL CO	\$35,964	\$35,052	\$35,412	\$8,853	\$8,853	\$8,853	\$8,853
502283	SKYLINE TELECOM	\$51,119	\$49,092	\$49,596	\$12,399	\$12,399	\$12,399	\$12,399
502284	BEEHIVE TEL CO - UT	\$61,823	\$0	\$0	\$0	\$0	\$0	\$0
502286	SOUTH CENTRAL UTAH	\$334,230	\$385,644	\$389,592	\$97,398	\$97,398	\$97,398	\$97,398
502287	UINTAH BASIN TEL	\$400,362	\$486,024	\$490,992	\$122,748	\$122,748	\$122,748	\$122,748
502288	ALL WEST COMM-UT	\$178,249	\$229,032	\$231,372	\$57,843	\$57,843	\$57,843	\$57,843
503032	BEAR LAKE COMM	\$41,927	\$46,680	\$47,160	\$11,790	\$11,790	\$11,790	\$11,790
504429	CITIZENS TELECOM-UT	\$0	\$0	\$0	\$0	\$0	\$0	\$0
504449	NAVAJO COMMUN-UT	\$0	\$0	\$0	\$0	\$0	\$0	\$0
505107	U S WEST, INC UT	\$0	\$0	\$0	\$0	\$0	\$0	\$0
				_				
TOTAL	VERMONT	\$3,291,398	\$2,364,576	\$2,388,756	\$597,189	\$597,189	\$597,189	\$597,189
140053	FRANKLIN TEL CO - VT	\$29,226	\$28,728	\$29,028	\$7,257	\$7,257	\$7,257	\$7,257
140058	LUDLOW TEL CO	\$132,324	\$106,896	\$107,988	\$26,997	\$26,997	\$26,997	\$26,997
140061	NORTHFIELD TEL CO	\$42,787	\$74,064	\$74,820	\$18,705	\$18,705	\$18,705	\$18,705
140062	PERKINSVILLE TEL CO	\$44,417	\$39,768	\$40,176	\$10,044	\$10,044	\$10,044	\$10,044
140064	SHOREHAM TEL CO INC.	\$109,471	\$107,436	\$108,540	\$27,135	\$27,135	\$27,135	\$27,135
140068	TOPSHAM TEL CO	\$36,924	\$34,164	\$34,512	\$8,628	\$8,628	\$8,628	\$8,628
140069	WAITSFIELD/FAYSTON	\$1,150,176	\$841,968	\$850,572	\$212,643	\$212,643	\$212,643	\$212,643
143331	NORTHLAND TEL. CO-VT	\$435,576	\$422,988	\$427,308	\$106,827	\$106,827	\$106,827	\$106,827
145115	NEW ENGLAND TEL-VT	\$0	\$0	\$0	\$0	\$0	\$0	\$0
147332	VERMONT TEL. CO-VT	\$1,310,497	\$708,564	\$715,812	\$178,953	\$178,953	\$178,953	\$178,953
14/332	VERNOUNT TEL. CO-VI	φ1,310,49/	\$10d,5b4	21'8,61 / ب	\$176,953	\$176,953	\$176,953	\$178,953
TOTAL	VIDCIN ICLANDS	£4.00F.535	P7 400 000	¢7 000 010	¢4 004 55 :	¢4 004 55 1	64 004 55 1	¢4 001 55 :
TOTAL	VIRGIN ISLANDS	\$4,935,577	\$7,133,280	\$7,206,216	\$1,801,554	\$1,801,554	\$1,801,554	\$1,801,554
643300	VIRGIN ISLANDS TEL	\$4,935,577	\$7,133,280	\$7,206,216	\$1,801,554	\$1,801,554	\$1,801,554	\$1,801,554
TOTAL	VIRGINIA	\$3,348,990	\$3,308,460	\$3,342,300	\$835,575	\$835,575	\$835,575	\$835,575
190217	AMELIA TEL CORP	\$296,550	\$295,704	\$298,728	\$74,682	\$74,682	\$74,682	\$74,682
190219	BUGGS ISLAND COOP	\$89,814	\$86,340	\$87,228	\$21,807	\$21,807	\$21,807	\$21,807
190220	BURKE'S GARDEN TEL	\$12,390	\$12,132	\$12,252	\$3,063	\$3,063	\$3,063	\$3,063
190225	CITIZENS TEL COOP	\$195,054	\$189,900	\$191,844	\$47,961	\$47,961	\$47,961	\$47,961
190226	CLIFTON FORGE WAYNES	\$748,321	\$709,272	\$716,520	\$179,130	\$179,130	\$179,130	\$179,130
190233	CONTEL VA DBA GTE VA	\$0	\$0	\$0	\$0	\$0	\$0	\$0
190236	NORTH RIVER TEL COOP	\$37,685	\$36,516	\$36,888	\$9,222	\$9,222	\$9,222	\$9,222
190237	HIGHLAND TEL COOP	\$54,727	\$52,572	\$53,112	\$13,278	\$13,278	\$13,278	\$13,278
190238	MT GROVE-WILLIAMSVIL	\$86,478	\$83,196	\$84,048	\$21,012	\$21,012	\$21,012	\$21,012
190239	NEW HOPE TEL CO - VA	\$33,731	\$32,232	\$32,568	\$8,142	\$8,142	\$8,142	\$8,142
190239								
	PEMBROKE TEL COOP	\$84,271	\$81,768	\$82,608	\$20,652	\$20,652	\$20,652	\$20,652
190244	PEOPLES MUTUAL TEL	\$248,885	\$241,668	\$244,140	\$61,035	\$61,035	\$61,035	\$61,035
190248	SCOTT COUNTY COOP	\$188,717	\$185,040	\$186,936	\$46,734	\$46,734	\$46,734	\$46,734
190249	ROANOKE & BOTETOURT	\$553,698	\$631,224	\$637,680	\$159,420	\$159,420	\$159,420	\$159,420
190250	SHENANDOAH TEL CO	\$490,849	\$473,208	\$478,044	\$119,511	\$119,511	\$119,511	\$119,511
190253	VIRGINIA TEL CO	\$19,811	\$16,956	\$17,124	\$4,281	\$4,281	\$4,281	\$4,281
190254	CENTEL OF VIRGINIA	\$0	\$0	\$0	\$0	\$0	\$0	\$0
190479	GTE SOUTH INC VA	\$0	\$0	\$0	\$0	\$0	\$0	\$0
190567	UNITED INTER-MT-VA	\$0	\$0	\$0	\$0	\$0	\$0	\$0
193029	NEW CASTLE TEL. CO.	\$208.009	\$180,732	\$182,580	\$45,645	\$45,645	\$45,645	\$45,645
195040	C & P TEL CO OF VA	\$0	\$0	\$0	\$0	\$0	\$0	\$0
100040	0 41 122 00 01 171	ΨΟ	ΨΟ	ΨΟ	ΨΟ	ΨΟ	ΨΟ	Ψο
TOTAL	WASHINGTON	\$12,470,927	\$13,133,580	\$13.267.908	\$3,316,977	\$3,316,977	\$3,316,977	\$3,316,977
	UTC OF THE NW-WA			+ -, - ,				
522400 522404	ASOTIN TEL - WA	\$0 \$136,357	\$0 \$144,144	\$0 \$145,620	\$0 \$36,405	\$0 \$36,405	\$0 \$36,405	\$0 \$36.405
	= =			\$145,620 \$8,693,400			. ,	,
	CENTURYTEL-WASHINGTO	\$8,045,375	\$8,605,404	. , ,	\$2,173,350	\$2,173,350	\$2,173,350	\$2,173,350
522410	CENTURYTEL-COWICHE	\$86,328	\$74,580	\$75,348	\$18,837	\$18,837	\$18,837	\$18,837
522412	ELLENSBURG TEL CO	\$188,767	\$101,676	\$102,720	\$25,680	\$25,680	\$25,680	\$25,680
522416	GTE NORTHWEST INC-WA	\$0	\$0	\$0	\$0	\$0	\$0	\$0
522417	HAT ISLAND TEL CO	\$11,285	\$9,072	\$9,168	\$2,292	\$2,292	\$2,292	\$2,292
522418	PEND OREILLE TEL.	\$165,852	\$262,044	\$264,720	\$66,180	\$66,180	\$66,180	\$66,180
522419	HOOD CANAL TEL CO	\$129,841	\$121,692	\$122,940	\$30,735	\$30,735	\$30,735	\$30,735
522423	INLAND TEL CO -WA	\$263,707	\$265,896	\$268,620	\$67,155	\$67,155	\$67,155	\$67,155
522426	KALAMA TEL CO	\$219,521	\$216,780	\$219,000	\$54,750	\$54,750	\$54,750	\$54,750
522427	LEWIS RIVER TEL CO	\$137,305	\$186,744	\$188,652	\$47,163	\$47,163	\$47,163	\$47,163
522430	MCDANIEL TEL CO	\$112,355	\$109,092	\$110,208	\$27,552	\$27,552	\$27,552	\$27,552
	WASHINGTON (CONT.)	,	*	, -		*	,	,
522431	MASHELL TELECOM INC	\$321,330	\$354,600	\$358,224	\$89,556	\$89,556	\$89,556	\$89,556
522437	PIONEER TEL CO	\$60,390	\$58,512	\$59,112	\$14,778	\$14,778	\$14,778	\$14,778
522442	ST JOHN TEL CO	44724.11391	44268	\$44,724	\$11,181	\$11,181	\$11,181	\$11,181
522446	TENINO TELEPHONE CO	267534.1569	268176	\$270,924	\$67,731	\$67,731	\$67,731	\$67,731
522440	TOLEDO TELEPHONE CO	275686.8322	375384	\$379,224	\$94,806	\$94,806	\$94,806	\$94,806
522447	CONTEL NW DBA GTE-WA	0	3/5384 0	\$379,224	\$94,806 \$0		\$94,806 \$0	
		-	-			\$0 \$06.967		\$0 \$06.967
522451	WESTERN WAHKIAKUM	\$420,607	\$383,544	\$387,468	\$96,867	\$96,867	\$96,867	\$96,867
522452	WHIDBEY TEL CO.	\$1,029,893	\$993,228	\$1,003,380	\$250,845	\$250,845	\$250,845	\$250,845
522453	YELM TELEPHONE CO	\$554,071	\$558,744	\$564,456	\$141,114	\$141,114	\$141,114	\$141,114
525161	U S WEST, INC WA	\$0	\$0	\$0	\$0	\$0	\$0	\$0
529001	MCDANIEL CELLULAR TEL	\$0	\$0	\$0	\$0	\$0	\$0	\$0
529002	MCDANIEL CELLULAR TEL	\$0	\$0	\$0	\$0	\$0	\$0	\$0
529003	YAKIMA MSA LTD	\$0	\$0	\$0	\$0	\$0	\$0	\$0
529004	WESTERN SUB-RSA LTD	\$0	\$0	\$0	\$0	\$0	\$0	\$0
TOTAL	WEST VIRGINIA	\$1,069,241	\$1,050,600	\$1,061,352	\$265,338	\$265,338	\$265,338	\$265,338
	ARMSTRONG OF WV	\$87,647		\$86,232		\$21,558	\$21,558	\$21,558
	•	, , , <del> ,</del> , ,	, ,	,	,	,	,5	,

Table 3.13 Long Term Support Payment Projections by Study Area

Study Area		1998	1999	2000	2000	2000	2000	2000
ID Code	Study Area Name	Total	Total	Total	1st Quarter	2nd Quarter	3rd Quarter	4th Quarter
200257	SPRUCE KNOB SENECA	\$29,790	\$28,944	\$29,244	\$7,311	\$7,311	\$7,311	\$7,311
200258	BRIDGES/WAR TELECOM	\$43,025	\$41,448	\$41,868	\$10,467	\$10,467	\$10,467	\$10,467
200259	HARDY TELECOM	\$581,119	\$562,320	\$568,068	\$142,017	\$142,017	\$142,017	\$142,017
200267	ARMSTRONG TEL. CO.	\$255,367	\$255,264	\$257,880	\$64,470	\$64,470	\$64,470	\$64,470
200271	CITIZENS-MT. STATE	\$0	\$0	\$0	\$0	\$0	\$0	\$0
200277	WEST SIDE TEL-WV	\$72,295	\$77,268	\$78,060	\$19,515	\$19,515	\$19,515	\$19,515
204338	CUC DBA CITIZENS WVA	\$0	\$0	\$0	\$0	\$0	\$0	\$0
204339	CUC DBA CITIZENS WVA	\$0	\$0	\$0	\$0	\$0	\$0	\$0
205050	C & P TEL CO OF WV	\$0	\$0	\$0	\$0	\$0	\$0	\$0
TOTAL	WISCONSIN	\$13,716,424	\$13,294,332	\$12,832,080	\$3,208,020	\$3,208,020	\$3,208,020	\$3,208,020
330841	CENTURYTEL-MW-WI	\$998,021	\$710,976	\$718,248	\$179,562	\$179,562	\$179,562	\$179,562
330842	AMERY TELCOM, INC.	\$135,005	\$133,212	\$134,580	\$33,645	\$33,645	\$33,645	\$33,645
330843	AMHERST TEL CO	\$157,639	\$152,820	\$154,380	\$38,595	\$38,595	\$38,595	\$38,595
330844	BADGER TELECOM, INC.	\$223,147	\$218,028	\$220,260	\$55,065	\$55,065	\$55,065	\$55,065
330846	BALDWIN TELECOM	\$61,087	\$58,212	\$58,812	\$14,703	\$14,703	\$14,703	\$14,703
330847	BELMONT TEL CO	\$25,847	\$25,128	\$25,380	\$6,345	\$6,345	\$6,345	\$6,345
330848	BERGEN TEL CO	\$19,399	\$19,032	\$19,224	\$4,806	\$4,806	\$4,806	\$4,806
330849	BLACK EARTH TEL CO	\$50,119	\$48,960	\$49,464	\$12,366	\$12,366	\$12,366	\$12,366
330850	BLOOMER TEL CO	\$86,041	\$84,732	\$85,596	\$21,399	\$21,399	\$21,399	\$21,399
330851	BONDUEL TEL CO	\$61,584	\$59,868	\$60,480	\$15,120		\$15,120	\$15,120
						\$15,120		
330855	BRUCE TEL CO, INC	\$117,893	\$92,232	\$93,180	\$23,295	\$23,295	\$23,295	\$23,295
330856	BURLINGTON B&W	\$68,064	\$65,268	\$65,940	\$16,485	\$16,485	\$16,485	\$16,485
330857	CENTURYTEL-MW-WI	\$25,769	\$27,624	\$27,912	\$6,978	\$6,978	\$6,978	\$6,978
330859	CENTRAL STATE TEL CO	\$579,499	\$624,396	\$630,780	\$157,695	\$157,695	\$157,695	\$157,695
330860	CHEQUAMEGON TEL COOP	\$463,423	\$487,152	\$492,132	\$123,033	\$123,033	\$123,033	\$123,033
330861	CHIBARDUN TEL COOP	\$169,002	\$165,960	\$167,652	\$41,913	\$41,913	\$41,913	\$41,913
330863	CITIZENS TEL COOP-WI	\$72,553	\$70,728	\$71,448	\$17,862	\$17,862	\$17,862	\$17,862
330865	CLEAR LAKE TEL CO-WI	\$35,593	\$34,188	\$34,536	\$8,634	\$8,634	\$8,634	\$8,634
330866	COCHRANE COOP TEL CO	\$38,154	\$37,116	\$37,500	\$9,375	\$9,375	\$9,375	\$9,375
330868	COON VALLEY FARMERS	\$81,683	\$80,172	\$80,988	\$20,247	\$20,247	\$20,247	\$20,247
330870	CRANDON TEL CO	\$304,381	\$295,572	\$0	\$0	\$0	\$0	\$0
330870	CUBA CITY EXCHANGE	\$43,103	\$40,908					\$10,332
				\$41,328	\$10,332	\$10,332	\$10,332	
330875	DICKEYVILLE TEL CORP	\$34,505	\$33,792	\$34,140	\$8,535	\$8,535	\$8,535	\$8,535
330877	CENTURYTEL-FAIRWATER	\$76,079	\$56,232	\$56,808	\$14,202	\$14,202	\$14,202	\$14,202
330879	FARMERS INDEPENDENT	\$66,157	\$64,416	\$65,076	\$16,269	\$16,269	\$16,269	\$16,269
330880	FARMERS TEL CO - WI	\$162,522	\$158,904	\$160,524	\$40,131	\$40,131	\$40,131	\$40,131
330881	MID-PLAINS TEL CO	\$291,906	\$278,724	\$281,580	\$70,395	\$70,395	\$70,395	\$70,395
330884	CENTURYTEL-FORESTVIL	\$372,373	\$320,448	\$323,724	\$80,931	\$80,931	\$80,931	\$80,931
330886	GTE NORTH INC WI	\$0	\$0	\$0	\$0	\$0	\$0	\$0
330889	HAGER TELECOM INC.	\$44,375	\$44,472	\$44,928	\$11,232	\$11,232	\$11,232	\$11,232
330891	HEADWATERS TEL CO	\$156,407	\$126,408	\$0	\$0	\$0	\$0	\$0
330892	HILLSBORO TEL CO	\$50,165	\$48,012	\$48,504	\$12,126	\$12,126	\$12,126	\$12,126
330895	CENTURYTEL-WISCONSIN	\$0	\$0	\$0	\$0	\$0	\$0	\$0
330896								
	LAKEFIELD TEL CO	\$60,539	\$59,712	\$60,324	\$15,081	\$15,081	\$15,081	\$15,081
330898	CENTURY-LARSEN-RDFLD	\$116,676	\$139,116	\$140,544	\$35,136	\$35,136	\$35,136	\$35,136
330899	LA VALLE TEL COOP	\$73,337	\$71,184	\$71,916	\$17,979	\$17,979	\$17,979	\$17,979
330900	LEMONWEIR VALLEY TEL	\$95,982	\$93,648	\$94,608	\$23,652	\$23,652	\$23,652	\$23,652
330902	LUCK TEL CO	\$67,033	\$64,512	\$65,172	\$16,293	\$16,293	\$16,293	\$16,293
330905	MANAWA TEL CO	\$82,427	\$80,508	\$81,336	\$20,334	\$20,334	\$20,334	\$20,334
330908	MARQUETTE-ADAMS COOP	\$31,609	\$57,960	\$58,548	\$14,637	\$14,637	\$14,637	\$14,637
330909	MIDWAY TEL CO	\$217,477	\$244,560	\$247,056	\$61,764	\$61,764	\$61,764	\$61,764
	MILLTOWN MUTUAL TEL	\$41,069	\$16,608	\$16,776	\$4,194	\$4,194	\$4,194	\$4,194
330912	FRONTIER-MONDOVI	\$0	\$0	\$0	\$0	\$0	\$0	\$0
	WISCONSIN (CONT.)	<b>40</b>	Ψ0	<del>-</del>	<b>\$</b> 0	<b>\$</b> 0	<b>\$</b> 0	Ψ0
330913	CENTURY-MONROE CNTY	\$194,676	\$250,212	\$252,768	\$63.192	\$63,192	\$63,192	\$63,192
330914	EASTCOAST TELECOM	\$202,284	\$196,500	\$198,504	\$49,626	\$49,626	\$49,626	\$49,626
330914	MOSINEE TEL CO	\$130,717	\$196,300	\$128,016	\$32,004	\$32,004	\$32,004	\$32,004
	MOUNT HOREB TEL CO			\$337,872				
330916		\$238,381	\$334,452	. ,	\$84,468	\$84,468	\$84,468	\$84,468
330917	MT VERNON TEL CO	\$74,599	\$139,392	\$140,820	\$35,205	\$35,205	\$35,205	\$35,205
330918	NELSON TEL COOP	\$116,124	\$113,784	\$114,948	\$28,737	\$28,737	\$28,737	\$28,737
330920	NIAGARA TEL CO	\$20,723	\$110,424	\$111,552	\$27,888	\$27,888	\$27,888	\$27,888
330922	CENTURYTEL-MW-WI/NW	\$757,903	\$162,708	\$164,376	\$41,094	\$41,094	\$41,094	\$41,094
330924	CENTURYTEL-MW-KENDAL	\$23,963	\$23,640	\$23,880	\$5,970	\$5,970	\$5,970	\$5,970
330925	BAYLAND TEL CO	\$61,747	\$60,756	\$61,380	\$15,345	\$15,345	\$15,345	\$15,345
330930	GRANTLAND TELECOM	\$126,149	\$120,612	\$121,848	\$30,462	\$30,462	\$30,462	\$30,462
330931	CENTURYTEL-SO WI	\$201,715	\$217,548	\$219,768	\$54,942	\$54,942	\$54,942	\$54,942
330934	CENTURYTEL-MW-WI	\$0	\$0	\$0	\$0	\$0	\$0	\$0
330936	INDIANHEAD TEL CO	\$224,442	\$278,916	\$281,772	\$70,443	\$70,443	\$70,443	\$70,443
330937	PRICE COUNTY TEL CO	\$229,607	\$190,224	\$192,168	\$48,042	\$48,042	\$48,042	\$48,042
330938	NORTHEAST TEL CO	\$224,286	\$219,804	\$222,048	\$55,512	\$55,512	\$55,512	\$55,512
330936	RHINELANDER TEL CO	\$52,637	\$219,804 \$95,484					
		. ,		\$0 \$0	\$0 \$0	\$0 \$0	\$0 \$0	\$0
330941	RIB LAKE TEL CO	\$87,233	\$74,736	\$0	\$0	\$0	\$0	\$0
330942	RICHLAND-GRANT COOP	\$98,640	\$96,540	\$97,524	\$24,381	\$24,381	\$24,381	\$24,381
330943	RIVERSIDE TELECOM	\$85,331	\$82,872	\$83,724	\$20,931	\$20,931	\$20,931	\$20,931
330944	FRONTIER-ST. CROIX	\$131,843	\$115,380	\$116,556	\$29,139	\$29,139	\$29,139	\$29,139
330945	SCANDINAVIA TEL CO	\$86,021	\$84,396	\$85,260	\$21,315	\$21,315	\$21,315	\$21,315
330946	SHARON TEL CO	\$29,688	\$28,932	\$29,232	\$7,308	\$7,308	\$7,308	\$7,308
330949	SIREN TEL CO, INC	\$64,056	\$60,912	\$61,536	\$15,384	\$15,384	\$15,384	\$15,384
330950	CENTURY TEL-NW WI	\$1,513,027	\$1,567,500	\$1,583,532	\$395,883	\$395,883	\$395,883	\$395,883
330951	SOMERSET TEL CO	\$22,440	\$21,756	\$21,984		\$5,496	\$5,496	\$5,496
	1	Ţ <b></b> , 0	Ţ <b>_</b> .,. 50	,00-	ψο, .σο	ψο, .σο	Ψ0,.00	ψο, του

Table 3.13 Long Term Support Payment Projections by Study Area

Study Area		1998	1999	2000	2000	2000	2000	2000
ID Code	Study Area Name	Total	Total	Total	1st Quarter	2nd Quarter	3rd Quarter	4th Quarter
	·							
330952	SE TEL OF WISCONSIN	\$58,644	\$165,612	\$167,304	\$41,826	\$41,826	\$41,826	\$41,826
330953	SPRING VALLEY TEL CO	\$27,439	\$26,604	\$26,880	\$6,720	\$6,720	\$6,720	\$6,720
330954	STOCKBRIDGE & SHERWD	\$109,759	\$105,672	\$106,752	\$26,688	\$26,688	\$26,688	\$26,688
330955	STATE LONG DISTANCE	\$162,023	\$158,112	\$159,732	\$39,933	\$39,933	\$39,933	\$39,933
330956	CENTURY-NORTHERN WI	\$1,408,597	\$1,355,220	\$1,369,080	\$342,270	\$342,270	\$342,270	\$342,270
330958	TENNEY TEL CO	\$57,942	\$54,996	\$55,560	\$13,890	\$13,890	\$13,890	\$13,890
330959	CENTURYTEL-MW-WI	\$0	\$0	\$0	\$0	\$0	\$0	\$0
330960	TRI-COUNTY TEL COOP	\$140,778	\$131,124	\$132,468	\$33,117	\$33,117	\$33,117	\$33,117
330962	UNION TEL CO	\$138,503	\$136,944	\$138,348	\$34,587	\$34,587	\$34,587	\$34,587
330963	UTELCO, INC	\$0	\$83,028	\$83,880	\$20,970	\$20,970	\$20,970	\$20,970
330964	FRONTIER-WISCONSIN	\$0	\$0	\$0	\$0	\$0	\$0	\$0
330966	VERNON TEL COOP	\$222,864	\$217,968	\$220,200	\$55,050	\$55,050	\$55,050	\$55,050
330967	FRONTIER OF VIROQUA	\$100,440	\$96,348	\$97,332	\$24,333	\$24,333	\$24,333	\$24,333
330968	WAUNAKEE TEL CO	\$107,813	\$105,084	\$106,164	\$26,541	\$26,541	\$26,541	\$26,541
330970	CENTURYTEL-MW-WI	\$187,679	\$182,928	\$184,800	\$46,200	\$46,200	\$46,200	\$46,200
330971	W. WISCONSIN TELCOM	\$95,196	\$92,808	\$93,756	\$23,439	\$23,439	\$23,439	\$23,439
330973	WITTENBERG TEL CO	\$42,871	\$116,184	\$117,372	\$29,343	\$29,343	\$29,343	\$29,343
330974	WOOD COUNTY TEL CO	\$0	\$0	\$0	\$0	\$0	\$0	\$0
335220	WISCONSIN BELL	\$0	\$0	\$0	\$0	\$0	\$0	\$0
339001	CTC TELECOM, INC.	\$0	\$0	\$0	\$0	\$0	\$0	\$0
TOTAL	WYOMING	\$4,082,462	\$4,455,408	\$4,500,960	\$1,125,240	\$1,125,240	\$1,125,240	\$1,125,240
511595	UTC OF THE WEST-WY	\$0	\$0	\$0	\$0	\$0	\$0	\$0
512251	RANGE TEL COOP - WY	\$1,758,738	\$1,744,836	\$1,762,680	\$440,670	\$440,670	\$440,670	\$440,670
512289	CHUGWATER TEL CO	\$25,531	\$23,268	\$23,508	\$5,877	\$5,877	\$5,877	\$5,877
512290	ALL WEST COMMWY	\$1,943	\$8,688	\$8,772	\$2,193	\$2,193	\$2,193	\$2,193
512291	DUBOIS TEL EXCHANGE	\$508,279	\$458,748	\$463,440	\$115,860	\$115,860	\$115,860	\$115,860
512295	SILVER STAR TEL-WY	\$305,496	\$385,416	\$389,352	\$97,338	\$97,338	\$97,338	\$97,338
512296	TRI COUNTY TEL ASSN	\$964,837	\$1,258,188	\$1,271,052	\$317,763	\$317,763	\$317,763	\$317,763
512297	UNION TELEPHONE CO	\$391,194	\$489,552	\$494,556	\$123,639	\$123,639	\$123,639	\$123,639
512299	CENTURYTEL OF WY.	\$126,444	\$86,712	\$87,600	\$21,900	\$21,900	\$21,900	\$21,900
515108	U S WEST, INC WY	\$0	\$0	\$0	\$0	\$0	\$0	\$0
TOTAL	INDUSTRY	\$471,906,235	\$473,074,476	\$479,133,615	\$119,671,383	\$119,724,534	\$119,868,849	\$119,868,849

Table 3.14
Local Switching Support Payment Projections by Study Area

Study Area		1998	1998	1998	1999	2000	2000	2000
ID Code	Study Area Name	Projection	Actual	Difference	Total	Total	Quarterly	Monthly
TOTAL	ALABAMA	\$9,262,224	\$9,863,336	\$601,112	\$8,463,948	\$6,553,500	\$1,638,375	\$546,125
250281	CONTEL AL DBA GTE AL	\$9,262,224	\$9,003,330	\$001,112	\$6,463,946	\$0,553,500	\$1,030,375	\$546,125
250281	BLOUNTSVILLE TEL CO	\$66,828	\$61,610	(\$5,218)	\$75,348	\$92,892	\$23,223	\$7,741
250283	BRINDLEE MOUNTAIN	\$408,912	\$402,232	(\$6,680)	\$400,056	\$423,024	\$105,756	\$35,252
250284	BUTLER TEL CO	\$222,948	\$262,097	\$39,149	\$293,736	\$287,076	\$71,769	\$23,923
250285	CASTLEBERRY TEL CO	\$73,860	\$85,078	\$11,218	\$77,196	\$90,636	\$22,659	\$7,553
250286	NATIONAL OF ALABAMA	\$201,444	\$177,105	(\$24,339)	\$168,948	\$165,264	\$41,316	\$13,772
250290	FARMERS TEL COOP -AL	\$1,121,928	\$1,211,052	\$89,124	\$456,036	\$599,712	\$149,928	\$49,976
250293	GTE SOUTH INC AL	\$0	\$0	\$0	\$0	\$0	\$0	\$0
250295	GRACEBA TOTAL COMM	\$273,864	\$313,009	\$39,145	\$220,392	\$268,824	\$67,206	\$22,402
250298	GULF TEL CO - AL	\$2,686,416	\$3,023,776	\$337,360	\$2,478,060	\$0	\$0	\$0
250299	HAYNEVILLE TEL CO	\$104,736	\$127,912	\$23,176	\$106,380	\$135,204	\$33,801	\$11,267
250300	HOPPER TEL. CO INC	\$145,752	\$143,358	(\$2,394)	\$156,864	\$259,404	\$64,851	\$21,617
250301	FRONTIER-LAMAR CNTY	\$245,808	\$206,473	(\$39,335)	\$209,892	\$206,616	\$51,654	\$17,218
250302	ALLTEL ALABAMA	\$387,564	\$377,602	(\$9,962)	\$387,156	\$511,044	\$127,761	\$42,587
250304	MILLRY TEL CO	\$411,288	\$346,927	(\$64,361)	\$387,312	\$348,888	\$87,222	\$29,074
250305	MON-CRE TEL COOP	\$139,932	\$204,959	\$65,027	\$180,468	\$284,532	\$71,133	\$23,711
250306	FRONTIER COMMAL	\$294,108	\$330,915	\$36,807	\$304,524	\$315,492	\$78,873	\$26,291
250307	MOUNDVILLE TEL CO	\$99,420	\$96,852	(\$2,568)	\$93,708	\$97,452	\$24,363	\$8,121
250308	NEW HOPE TEL COOP	\$341,484	\$315,619	(\$25,865)	\$314,688	\$288,132	\$72,033	\$24,011
250311	OAKMAN TEL CO (TDS)	\$137,556	\$147,327	\$9,771	\$131,160	\$139,656	\$34,914	\$11,638
250312	OTELCO TELEPHONE LLC	\$272,700	\$273,886	\$1,186	\$252,264	\$270,852	\$67,713	\$22,571
250314	PEOPLES TEL CO	\$270,612	\$223,317	(\$47,295)	\$294,900	\$246,204	\$61,551	\$20,517
250315	PINE BELT TEL CO	\$117,240	\$120,897	\$3,657	\$150,720	\$150,432	\$37,608	\$12,536
250316	RAGLAND TEL CO	\$31,716	\$30,406	(\$1,310)	\$29,100	\$57,420	\$14,355	\$4,785
250317	ROANOKE TEL CO	\$384,768	\$393,764	\$8,996	\$387,672	\$364,176	\$91,044	\$30,348
250318	FRONTIER COMM-SOUTH	\$490,236	\$661,118	\$170,882	\$595,224	\$641,424	\$160,356	\$53,452
250322	UNION SPRINGS TEL CO	\$331,104	\$326,045	(\$5,059)	\$312,144	\$309,144	\$77,286	\$25,762
255181	SO CENTRAL BELL-AL	\$0	\$0	\$0	\$0	\$0	\$0	\$0
TOTAL	ALASKA	\$14,426,880	\$12,153,666	(\$2,273,214)	\$14,703,024	\$15,444,060	\$3,861,015	\$1,287,005
613000	ALASKA COMM. SYS-ATU	\$0	\$0	\$0	\$0	\$0	\$0	\$0
613001	ARCTIC SLOPE TEL	\$1,001,940	\$940,562	(\$61,378)	\$836,568	\$1,023,984	\$255,996	\$85,332
613002	BETTLES TEL CO INC	\$6,216	\$51,100	\$44,884	\$58,332	\$43,464	\$10,866	\$3,622
613003	BRISTOL BAY TEL COOP	\$409,044	\$446,549	\$37,505	\$440,628	\$538,536	\$134,634	\$44,878
613004	BUSH-TELL INC.	\$298,716	\$344,133	\$45,417	\$309,816	\$318,672	\$79,668	\$26,556
613005	CIRCLE UTILITIES	\$11,268	\$11,306	\$38	\$8,724	\$8,676	\$2,169	\$723
613006	COPPER VALLEY TEL	\$971,844	\$864,759	(\$107,085)	\$867,348	\$941,172	\$235,293	\$78,431
613007	CORDOVA TEL COOP	\$314,712	\$331,192	\$16,480	\$278,760	\$338,976	\$84,744	\$28,248
613008	PTI COMMALASKA	\$607,464	\$359,841	(\$247,623)	\$1,358,904	\$1,692,144	\$423,036	\$141,012
613009	GTE ALASKA INC.	\$1,049,088	\$677,100	(\$371,988)	\$738,276	\$734,484	\$183,621	\$61,207
613010 613011	GLACIER STATE TEL CO INTERIOR TEL CO INC	\$1,087,128 \$916,956	\$400,705 \$964,319	(\$686,423) \$47,363	\$987,912 \$1,545,576	\$1,032,108 \$1,156,236	\$258,027 \$289,059	\$86,009 \$96,353
613011	JUNEAU & DOUGLAS TEL	\$986,352	\$452,413	(\$533,939)	\$1,545,576	\$1,114,320	\$269,059 \$278,580	\$90,353 \$92,860
613012	KETCHIKAN PUBLIC UT	\$964,872	\$960,577	(\$4,295)	\$763,188	\$713,340	\$178,335	\$59,445
613015	MATANUSKA TEL ASSOC	\$1,412,736	\$1,108,318	(\$304,418)	\$03,188	\$7 13,340	\$0	\$09,443 \$0
613016	MUKLUK TEL CO INC	\$303,096	\$338,292	\$35,196	\$350,976	\$390,456	\$97.614	\$32,538
613017	ALASKA TEL CO	\$382,668	\$356,037	(\$26,631)	\$843,624	\$1,168,992	\$292,248	\$97,416
613018	NUSHAGAK TEL COOP	\$232,236	\$266,411	\$34,175	\$233,148	\$309,120	\$77,280	\$25,760
613019	OTZ TEL COOPERATIVE	\$581,400	\$926,633	\$345,233	\$831,180	\$787,224	\$196,806	\$65,602
613020	SITKA TELEPHONE CO	\$1,513,752	\$1,068,922	(\$444,830)	\$1,655,928	\$1,734,540	\$433,635	\$144,545
613022	TEL UTIL OF ALASKA	\$452,256	\$335.231	(\$117,025)	\$427,296	\$354,120	\$88,530	\$29,510
613023	UNITED UTILITIES INC	\$611,172	\$624,685	\$13,513	\$664,524	\$701,076	\$175,269	\$58,423
613025	YUKON TEL CO INC	\$253,968	\$256,450	\$2,482	\$292,332	\$276,612	\$69,153	\$23,051
613026	NORTH COUNTRY TEL CO	\$21,132	\$18,804	(\$2,328)	\$17,748	\$17,208	\$4,302	\$1,434
613028	SUMMIT TEL & TEL -AK	\$36,864	\$49,327	\$12,463	\$46,032	\$48,600	\$12,150	\$4,050
		<b>4-3,00</b> T	Ţ.3,0 <u>—</u> 1	ţ. <u>_</u> ,	÷ . 5,002	÷ .5,000	Ţ. <u>_</u> ,	÷ .,000
TOTAL	AMERICAN SAMOA	\$0	\$0	\$0	\$0	\$332,736	\$83,184	\$27,728
673900	AMERICAN SAMOA TELECOMM	\$0	\$0	\$0	\$0	\$332,736	\$83,184	\$27,728
•			•			,	,	,
TOTAL	ARIZONA	\$9,093,312	\$9,271,191	\$177,879	\$9,825,564	\$10,326,636	\$2,581,659	\$860,553
452169	SAN CARLOS APACHE	\$63,696	\$0	(\$63,696)	\$234,480	\$123,276	\$30,819	\$10,273
452171	ARIZONA TELEPHONE CO	\$1,218,912	\$409,327	(\$809,585)	\$465,408	\$451,272	\$112,818	\$37,606
452172	CITIZENS UTILITIES	\$0	\$0	\$0	\$0	\$0	\$0	\$0
452173	TOHONO O'ODHAM UTIL.	\$134,088	\$298,402	\$164,314	\$149,760	\$361,944	\$90,486	\$30,162
452174	SOUTHWESTERN TEL CO	\$935,448	\$251,532	(\$683,916)	\$367,464	\$294,060	\$73,515	\$24,505
452175	CENTURYTEL SW-AZ	\$191,244	\$227,686	\$36,442	\$251,568	\$245,352	\$61,338	\$20,446
452176	VALLEY TEL COOP-AZ	\$957,456	\$801,938	(\$155,518)	\$1,039,044	\$909,048	\$227,262	\$75,754
452179	GILA RIVER TELECOM.	\$342,804	\$337,973	(\$4,831)	\$299,472	\$357,504	\$89,376	\$29,792
452191	ACCIPITER COMM.	\$3,624	\$0	(\$3,624)	\$3,624	\$47,328	\$11,832	\$3,944
452200	FORT MOJAVE TEL, INC	\$150,696	\$166,783	\$16,087	\$221,532	\$175,356	\$43,839	\$14,613
452226	MIDVALE-AZ	\$95,700	\$106,786	\$11,086	\$107,472	\$151,644	\$37,911	\$12,637
	ARIZONA (CONT.)					-		
452302	CONTEL CALIF - AZ	\$737,004	\$843,685	\$106,681	\$768,516	\$928,824	\$232,206	\$77,402
453334	TABLE TOP TEL CO	\$475,716	\$576,497	\$100,781	\$600,696	\$746,580	\$186,645	\$62,215
454426	CITIZENS-ARIZONA	\$1,601,244	\$2,257,491	\$656,247	\$2,474,436	\$2,386,884	\$596,721	\$198,907
454449	NAVAJO COMMUN-AZ	\$2,185,680	\$2,993,091	\$807,411	\$2,842,092	\$3,147,564	\$786,891	\$262,297
455101	U S WEST, INC AZ	\$0	\$0	\$0	\$0	\$0	\$0	\$0
TOTAL	ADKANGAG	<b>\$0.607.450</b>	¢7 457 700	(f) 400 070\	£0.400.000	¢7 707 00 1	¢4 044 004	<b>#</b> C 47 077
TOTAL 401601	ARKANSAS	\$9,627,456	\$7,457,783	(\$2,169,673)	\$8,190,828	\$7,767,324	\$1,941,831	\$647,277
401691	ALLTEL ARKANSAS INC	\$0	\$0	\$0	\$0	\$0	\$0	\$0

Table 3.14
Local Switching Support Payment Projections by Study Area

Study Area		1998	1998	1998	1999	2000	2000	2000
ID Code	Study Area Name	Projection	Actual	Difference	Total	Total	Quarterly	Monthly
		_			_		_	
401692	ARKANSAS TEL CO	\$319,428	\$393,530	\$74,102	\$375,456	\$364,860	\$91,215	\$30,405
401697	CENTRAL ARKANSAS TEL	\$157,320	\$190,532	\$33,212	\$180,660	\$211,932	\$52,983	\$17,661
401698	CLEVELAND COUNTY TEL	\$84,108	\$95,250	\$11,142	\$70,704	\$98,556	\$24,639	\$8,213
401699	DECATUR TEL CO INC	\$164,016	\$111,754	(\$52,262)	\$123,876	\$121,272	\$30,318	\$10,106
401702	SOUTH ARKANSAS TEL	\$164,640	\$172,524	\$7,884	\$128,748	\$189,528	\$47,382	\$15,794
401704	LAVACA TEL CO-AR	\$101,028	\$113,689	\$12,661	\$106,716	\$116,424	\$29,106	\$9,702
401705	CENTURYTEL- ARKANSAS	\$2,084,064	\$709,094	(\$1,374,970)	\$1,119,048	\$727,824	\$181,956	\$60,652
401709	MADISON COUNTY TEL	\$221,664	\$255,541	\$33,877	\$277,464	\$218,604	\$54,651	\$18,217
401710	MAGAZINE TEL CO	\$74,616	\$74,946	\$330	\$73,800	\$69,804	\$17,451	\$5,817
401711	CENTURYTEL-MTN HOME	\$1,249,824	\$688,280	(\$561,544)	\$794,124	\$740,052	\$185,013	\$61,671
401712	MOUNTAIN VIEW TEL CO NORTH ARKANSAS TEL	\$429,612	\$417,825	(\$11,787)	\$424,908	\$366,192	\$91,548	\$30,516
401713	PRAIRIE GROVE TEL CO	\$710,292	\$631,120	(\$79,172)	\$807,876	\$722,952	\$180,738	\$60,246
401718 401720	CENTURYTEL-REDFIELD	\$452,424 \$154,932	\$362,800	(\$89,624) \$57,403	\$418,380 \$268,332	\$319,416	\$79,854 \$39,357	\$26,618 \$13,119
401720	RICE BELT TEL CO	. ,	\$212,335 \$82,368	(\$5,616)	\$266,332 \$78,528	\$157,428 \$73,164	\$18,291	\$6,097
401721	E RITTER TEL CO	\$87,984 \$308,580	\$280,930	(\$27,650)	\$261,996	\$252,948	\$63,237	\$21,079
401724	SW ARKANSAS TEL COOP	\$353,784	\$347,648	, , ,	\$347,364	\$361,536	\$90,384	\$30,128
401724	TRI-COUNTY TEL CO-AR	\$432,000	\$347,646 \$369,741	(\$6,136) (\$62,259)	\$425,352	\$301,530 \$414,132	\$103,533	\$34,511
401726	CENTURYTEL-SOUTH AR	\$432,000 \$119,400	\$106,465	(\$12,935)	\$111,672	\$113,196	\$28,299	\$9,433
401727	WALNUT HILL TEL CO	\$685,236	\$651,550	(\$33,686)	\$612,072	\$798,744	\$199,686	\$66,562
401729	CONTEL AR DBA GTE AR	\$0	\$0	(\$33,080) \$0	\$012,072	\$1 90,744	\$0	\$00,302
401733	YELCOT TEL CO INC	\$398,088	\$335,528	(\$62,560)	\$334,920	\$387,912	\$96,978	\$32,326
401733	YELL COUNTY TEL CO	\$455,628	\$388,010	(\$67,618)	\$406,776	\$429,756	\$107,439	\$35,813
401734	CONTEL KS DBA GTE AR	\$336,312	\$385,370	\$49,058	\$355,764	\$429,750 \$421,524	\$107,439	\$35,127
402080	GTE SOUTHWEST INC-AR	\$330,312	\$365,370	\$49,038 \$0	\$355,764	\$421,324	\$105,361	\$35,127
403031	SCOTT COUNTY TEL CO	\$82.476	\$80,953	(\$1,523)	\$86,292	\$89,568	\$22,392	\$7,464
405031	SOUTHWESTERN BELL-AR	\$02,476	\$00,933	(\$1,523) \$0	\$00,292	\$09,506	\$22,392 \$0	\$7,404
100211	SOOTHWESTERN BEEL ARC	Ψ	ΨΟ	ΨΟ	ΨΟ	ΨΟ	ΨΟ	ΨΟ
TOTAL	CALIFORNIA	\$7,315,668	\$6,954,385	(\$361,283)	\$7,369,860	\$7,454,040	\$1,863,510	\$621,170
542301	CALAVERAS TEL CO	\$93,996	\$144,742	\$50,746	\$160,320	\$137,040	\$34,260	\$11,420
542302	CONTEL OF CALIFORNIA	\$0	\$0	\$0	\$0	\$0	\$0	\$0
542308	CITIZENS UTIL OF CA	\$0	\$0	\$0	\$0	\$0	\$0	\$0
542311	CAL-ORE TELEPHONE CO	\$483,384	\$263,386	(\$219,998)	\$527,280	\$282,432	\$70,608	\$23,536
542313	DUCOR TELEPHONE CO	\$258,972	\$139,138	(\$119,834)	\$206,556	\$223,824	\$55,956	\$18,652
542315	EVANS TEL CO.	\$355,116	\$349,200	(\$5,916)	\$368,520	\$370,644	\$92,661	\$30,887
542318	FORESTHILL TEL CO.	\$252,624	\$401,651	\$149,027	\$332,520	\$425,928	\$106,482	\$35,494
542319	GTC OF CALIFORNIA	\$0	\$0	\$0	\$0	\$0	\$0	\$0
542321	HAPPY VALLEY TEL CO	\$176,184	\$126,582	(\$49,602)	\$134,112	\$142,164	\$35,541	\$11,847
542322	HORNITOS TEL CO	\$55,440	\$88,760	\$33,320	\$113,388	\$94,740	\$23,685	\$7,895
542323	WINTERHAVEN TEL. CO.	\$56,784	\$56,531	(\$253)	\$65,148	\$63,096	\$15,774	\$5,258
542324	KERMAN TELEPHONE CO	\$162,840	\$176,812	\$13,972	\$164,760	\$237,132	\$59,283	\$19,761
542332	THE PONDEROSA TEL CO	\$908,736	\$941,525	\$32,789	\$812,292	\$943,620	\$235,905	\$78,635
542334	ROSEVILLE TEL CO	\$0	\$0	\$0	\$0	\$0	\$0	\$0
542338	SIERRA TELEPHONE CO	\$1,246,296	\$974,819	(\$271,477)	\$912,900	\$986,004	\$246,501	\$82,167
542339	THE SISKIYOU TEL CO	\$455,496	\$439,101	(\$16,395)	\$464,076	\$452,268	\$113,067	\$37,689
542343	THE VOLCANO TEL CO	\$1,178,424	\$1,238,698	\$60,274	\$1,291,536	\$1,386,336	\$346,584	\$115,528
542344	WEST COAST TEL OF CA	\$838,308	\$642,568	(\$195,740)	\$744,468	\$686,352	\$171,588	\$57,196
542346	PINNACLES TEL CO	\$82,380	\$87,874	\$5,494	\$88,308	\$91,548	\$22,887	\$7,629
543402	CITIZENS GOLDN STATE	\$532,236	\$673,862	\$141,626	\$714,120	\$710,604	\$177,651	\$59,217
544342	CITIZENS TUOLUMNE	\$178,452	\$209,136	\$30,684	\$269,556	\$220,308	\$55,077	\$18,359
545170	PACIFIC BELL	\$0	\$0	\$0	\$0	\$0	\$0	\$0
			÷-					
TOTAL	COLORADO	\$4,407,924	\$3,818,128	(\$589,796)	\$3,823,776	\$4,030,632	\$1,007,658	\$335,886
461835	SUNFLOWER TEL - CO	\$50,904	\$79,642	\$28,738	\$74,532	\$86,136	\$21,534	\$7,178
462178	AGATE TEL CO	\$21,972	\$19,326	(\$2,646)	\$15,756	\$17,232	\$4,308	\$1,436
462181	BIJOU TEL COOP ASSOC	\$122,316	\$164,841	\$42,525	\$145,896	\$189,216	\$47,304	\$15,768
462182	BLANCA TEL CO	\$306,660	\$265,258	(\$41,402)	\$278,928	\$285,084	\$71,271	\$23,757
462184	DELTA COUNTY TEL CO	\$405,816	\$373,469	(\$32,347)	\$393,348	\$307,428	\$76,857	\$25,619
462185	CENTURYTEL OF EAGLE	\$0	\$0	\$0	\$0	\$0	\$0	\$0
462186	EASTERN SLOPE RURAL	\$437,220	\$567,447	\$130,227	\$564,972 \$103,500	\$634,848 \$112.052	\$158,712	\$52,904 \$0,434
462187	EL PASO COUNTY TEL	\$99,972	\$103,071	\$3,099	\$103,500 \$101,734	\$113,052	\$28,263	\$9,421 \$7,200
462188	FARMERS TEL CO - CO	\$78,408 \$342,660	\$83,107 \$208,526	\$4,699 (\$134,134)	\$101,724 \$235,524	\$86,400 \$242,064	\$21,600 \$60,516	\$7,200 \$20,172
462190	HAXTUN TEL CO COLORADO (CONT.)	<b></b>	\$208,526	(\$134,134)	\$235,524	\$Z4Z,U64	\$60,516	\$20,172
462192	BIG SANDY TELECOM	\$62,220	\$58,167	(\$4,053)	\$63,720	\$60,984	\$15,246	\$5,082
462192	NUCLA-NATURITA TEL	\$189,132	\$189,298	(\$4,053) \$166	\$187,068	\$207,408	\$15,246 \$51,852	\$17,284
462193	NUNN TEL CO	\$85,668	\$169,296	\$10,747	\$110,136	\$98,208	\$24,552	\$17,204 \$8,184
462195	SOUTH PARK TEL. CO.	\$8,112	\$15,722	\$10,747 \$7,610	\$8,112	\$26,736	\$24,552 \$6,684	\$2,228
462196	PEETZ COOP TEL CO	\$67,740	\$59,436	(\$8,304)	\$67,164	\$58,080	\$14,520	\$4,840
462197	PHILLIPS COUNTY TEL	\$180,828	\$171,585	(\$9,243)	\$168,000	\$165,768	\$41,442	\$13,814
462198	PINE DRIVE TEL CO	\$63,588	\$64,050	\$462	\$64,116	\$62,172	\$15,543	\$5,181
462199	PLAINS COOP TEL ASSN	\$105,648	\$90,729	(\$14,919)	\$95,520	\$88,740	\$22,185	\$7,395
462201	RICO TEL CO	\$23,124	\$49,675	\$26,551	\$26,568	\$28,728	\$7,182	\$2,394
462202	ROGGEN TEL COOP CO	\$58,212	\$64,321	\$6,109	\$73,524	\$66,900	\$16,725	\$5,575
462203	RYE TELEPHONE CO	\$278,736	\$226,178	(\$52,558)	\$227,340	\$345,576	\$86,394	\$28,798
462204	COLUMBINE ACQ CORP	\$73,620	\$83,808	\$10,188	\$101,028	\$94,848	\$23,712	\$7,904
462206	STONEHAM COOP TEL CO	\$21,312	\$19,742	(\$1,570)	\$14,460	\$13,476	\$3,369	\$1,123
462207	STRASBURG TEL CO	\$370,056	\$88,343	(\$281,713)	\$83,760	\$92,508	\$23,127	\$7,709
462208	CENTURYTEL-COLORADO	\$749,244	\$432,512	(\$316,732)	\$393,996	\$406,872	\$101,718	\$33,906
462209	WIGGINS TEL ASSOC	\$186,768	\$221,830	\$35,062	\$210,240	\$238,848	\$59,712	\$19,904
	WILLARD TEL CO	\$17,988	\$21,630	\$3,642	\$14,844	\$13,320	\$3,330	\$1,110
•	•		. ,	1				. , -

Table 3.14
Local Switching Support Payment Projections by Study Area

Study Area ID Code	Study Area Name	1998 Projection	1998 Actual	1998 Difference	1999 Total	2000 Total	2000 Quarterly	2000 Monthly
ID Code	Study Area Name	Projection	Actual	Dilleterice	Total	Total	Quarterly	Williamy
465102	U S WEST, INC CO	\$0	\$0	\$0	\$0	\$0	\$0	\$0
TOTAL	CONNECTICUT	\$1,229,388	\$1,035,238	(\$194,150)	\$763,140	\$722,796	\$180,699	\$60,233
132454	THE WOODBURY TEL CO	\$1,229,388	\$1,035,238	(\$194,150)	\$763,140	\$722,796	\$180,699	\$60,233
135200	SOUTHERN NEW ENGLAND	\$0	\$0	\$0	\$0	\$0	\$0	\$0
TOTAL	DELAWARE	\$0	\$0	\$0	\$0	\$0	\$0	\$0
565010	DIAMOND STATE TEL	\$0	\$0	\$0	\$0	\$0	\$0	\$0
TOTAL	DISTRICT OF COLUMBIA	\$0	\$0	\$0	\$0	\$0	\$0	\$0
575020	C & P TEL CO OF WASH	\$0	\$0	\$0	\$0	\$0	\$0	\$0
TOTAL	FLORIDA	\$4,223,736	\$4,220,463	(\$3,273)	\$3,634,716	\$3,755,964	\$938,991	\$312,997
210291	GTC, INC.	\$248,052	\$246,127	(\$1,925)	\$118,932	\$205,932	\$51,483	\$17,161
210318 210328	FRONTIER COMM-SOUTH GTE FLORIDA INC.	\$166,812 \$0	\$170,419 \$0	\$3,607 \$0	\$211,068 \$0	\$170,424 \$0	\$42,606 \$0	\$14,202 \$0
210329	GTC, INC.	\$89,940	\$153,928	\$63,988	\$158,952	\$106,032	\$26,508	\$8,836
210330 210331	VISTA-UNITED TELCOM ITS TELECOMM. SYS.	\$2,164,428 \$288,468	\$2,154,047 \$265,047	(\$10,381) (\$23,421)	\$2,036,820 \$284,316	\$2,212,704 \$269,592	\$553,176 \$67,398	\$184,392 \$22,466
210331	NORTHEAST FLORIDA	\$333,000	\$274,046	(\$58,954)	\$344,916	\$239,148	\$59,787	\$19,929
210336	ALLTEL FLORIDA INC.	\$0	\$0	\$0	\$0	\$0	\$0	\$0
210338 210339	QUINCY TEL CO-FL DIV GTC, INC.	\$167,196 \$765.840	\$189,590 \$767,259	\$22,394 \$1,419	\$200,388 \$279,324	\$210,216 \$341,916	\$52,554 \$85,479	\$17,518 \$28,493
210341	SPRINT-FLORIDA, INC.	\$0	\$0	\$0	\$0	\$0	\$0	\$0
215191	SOUTHERN BELL-FL	\$0	\$0	\$0	\$0	\$0	\$0	\$0
TOTAL	GEORGIA	\$12,452,976	\$13,521,941	\$1,068,965	\$12,319,464	\$12,907,368	\$3,226,842	\$1,075,614
220324	VALLEY TEL CO	\$374,412	\$302,617	(\$71,795)	\$297,828	\$285,504	\$71,376	\$23,792
220338 220344	QUINCY TEL CO-GA DIV ALMA TEL CO	\$44,388 \$204,600	\$55,660 \$157,598	\$11,272 (\$47,002)	\$45,624 \$166,236	\$63,684 \$235,476	\$15,921 \$58,869	\$5,307 \$19,623
220346	BLUE RIDGE TEL CO	\$385,896	\$285,183	(\$100,713)	\$282,228	\$320,808	\$80,202	\$26,734
220347 220348	BRANTLEY TEL CO BULLOCH COUNTY RURAL	\$98,640 \$258,744	\$212,164 \$355,755	\$113,524 \$97,011	\$217,992 \$266,892	\$219,924 \$382,476	\$54,981 \$95,619	\$18,327 \$31,873
220346	CAMDEN TEL & TEL CO	\$1,134,504	\$1,715,485	\$580,981	\$1,227,636	\$1,241,568	\$310,392	\$103,464
220354	CHICKAMAUGA TEL CORP	\$241,752	\$327,979	\$86,227	\$175,092	\$182,784	\$45,696	\$15,232
220355 220356	CITIZENS TEL CO - GA COASTAL UTILITIES	\$200,244 \$1,679,100	\$235,070 \$1,808,028	\$34,826 \$128,928	\$240,624 \$1,714,788	\$249,552 \$1,633,200	\$62,388 \$408,300	\$20,796 \$136,100
220357	ALLTEL GEORGIA INC.	\$0	\$0	\$0	\$0	\$0	\$0	\$0
220358	DARIEN TEL CO	\$378,384	\$454,060	\$75,676	\$469,464	\$494,424	\$123,606	\$41,202
220360 220362	ELLIJAY TEL CO FRONTIER-FAIRMOUNT	\$217,848 \$38,592	\$224,062 \$59,927	\$6,214 \$21,335	\$260,952 \$70,848	\$230,844 \$56,976	\$57,711 \$14,244	\$19,237 \$4,748
220364	GEORGIA TEL CORP	\$392,796	\$437,949	\$45,153	\$360,792	\$427,320	\$106,830	\$35,610
220365 220368	GLENWOOD TEL CO HART TEL CO	\$57,684 \$845,268	\$69,196 \$812,616	\$11,512 (\$32,652)	\$62,412 \$773,808	\$71,772 \$804,120	\$17,943 \$201,030	\$5,981 \$67,010
220369	COMSOUTH TELECOMM	\$598,344	\$633,206	\$34,862	\$679,056	\$696,456	\$174,114	\$58,038
220371	INTERSTATE TEL CO	\$876,576	\$1,075,568	\$198,992	\$1,076,640	\$1,104,048	\$276,012	\$92,004
220375 220376	NELSON-BALL GROUND PEMBROKE TEL CO	\$267,468 \$328,152	\$279,453 \$119,334	\$11,985 (\$208,818)	\$248,100 \$126,660	\$274,812 \$148,656	\$68,703 \$37,164	\$22,901 \$12,388
220377	PINELAND TEL COOP	\$252,984	\$307,553	\$54,569	\$263,880	\$279,624	\$69,906	\$23,302
220378 220379	PLANTERS RURAL COOP PLANT TEL. CO.	\$160,560 \$406,860	\$192,039	\$31,479	\$170,976	\$200,052 \$609,564	\$50,013	\$16,671
220379	PROGRESSIVE RURAL	\$231,060	\$593,209 \$220,499	\$186,349 (\$10,561)	\$500,424 \$202,416	\$189,444	\$152,391 \$47,361	\$50,797 \$15,787
220381	PUBLIC SERVICE TEL	\$324,552	\$300,484	(\$24,068)	\$295,260	\$318,192	\$79,548	\$26,516
220382	RINGGOLD TEL CO GEORGIA (CONT.)	\$482,520	\$478,620	(\$3,900)	\$456,084	\$527,592	\$131,898	\$43,966
220386	STANDARD TEL CO	\$0	\$0	\$0	\$0	\$0	\$0	\$0
220387 220389	FRONTIER OF GEORGIA TRENTON TEL CO	\$864,204 \$407,484	\$692,794 \$361,413	(\$171,410) (\$46,071)	\$546,804 \$362,592	\$539,796 \$348,924	\$134,949 \$87,231	\$44,983 \$29,077
220399	WAVERLY HALL TEL CO	\$141,768	\$81,713	(\$60,055)	\$89,712	\$119,376	\$29,844	\$9,948
220394	WILKES TEL & ELC CO	\$348,096	\$400,212	\$52,116	\$427,932	\$398,424	\$99,606	\$33,202
220395 223036	ACCUCOMM TELECOMM. GEORGIA ALLTEL TELCO	\$209,496 \$0	\$272,495 \$0	\$62,999 \$0	\$239,712 \$0	\$251,976 \$0	\$62,994 \$0	\$20,998 \$0
223037	ALLTEL GEORGIA COMM.	\$0	\$0	\$0	\$0	\$0	\$0	\$0
225192	SOUTHERN BELL-GA	\$0	\$0	\$0	\$0	\$0	\$0	\$0
TOTAL	GUAM	\$0	\$0	\$0	\$0	\$0	\$0	\$0
663800	GUAM TEL. AUTH.	\$0	\$0	\$0	\$0	\$0	\$0	\$0
TOTAL	HAWAII	\$524,728	\$1,093,850	\$569,122	\$515,076	\$785,712	\$196,428	\$65,476
623021 623100	SANDWICH ISLES COMM. GTE HAWAIIAN TEL. CO	\$300,240 \$224,488	\$475,779 \$618,071	\$175,539 \$393,583	\$215,664 \$200,412	\$785,712 \$0	\$196,428 \$0	\$65,476 \$0
023100	OTE HAWAIIAIN TEL. CO	φ <b>∠∠4,40</b> 0	φυ10,0/1	\$393,583	\$299,412	Φυ	Φυ	
TOTAL	IDAHO	\$5,909,232	\$6,202,340	\$293,108	\$6,306,780	\$6,609,252	\$1,652,313	\$550,771
472213 472215	ALBION TEL CO INC CAMBRIDGE TEL CO	\$751,896 \$194,388	\$598,903 \$208,042	(\$152,993) \$13,654	\$520,380 \$185,628	\$625,212 \$213,636	\$156,303 \$53,409	\$52,101 \$17,803
472218	CUSTER TEL COOP	\$231,684	\$236,690	\$5,006	\$224,676	\$231,600	\$57,900	\$19,300
472220 472221	FILER MUTUAL TEL -ID FARMERS MUTUAL TEL	\$265,176 \$258,216	\$228,854 \$237,483	(\$36,322) (\$20,733)	\$221,136 \$237,516	\$269,016 \$229,380	\$67,254 \$57,345	\$22,418 \$19,115
472221	FREMONT TELCOM	\$549,432	\$446,176	(\$20,733)	\$461,208	\$508,980	\$127,245	\$42,415
472223	CENTURY-GEM STATE-ID	\$319,320	\$228,601	(\$90,719)	\$176,820	\$197,844	\$49,461	\$16,487
472225	CENTURYTEL OF IDAHO	\$402,420	\$254,514	(\$147,906)	\$383,856	\$421,572	\$105,393	\$35,131

Table 3.14
Local Switching Support Payment Projections by Study Area

272233   RURAL TELOC - ID									
## APPLICATION   SECTION				1998					
172222   POLICY THE CO PM   \$19,225   \$119,724   \$17,720   \$17,40   \$17,40   \$10,804	ID Code	Study Area Name	Projection	Actual	Difference	Total	Total	Quarterly	Monthly
172222   POLICY THE CO PM   \$19,225   \$119,724   \$17,720   \$17,40   \$17,40   \$10,804									
1972231   PROLECT MUTUAL TIEL   5411,472   3479,575   3570,664   5380,711   513,272   172221   PROLECT COMM-ROCALAND   2326,815   382,816   382,816   339,816   330,									
#72223   PROCE TMUTUAL TEL   #72722   PROCE TMUTUAL TEL   #72722   PROCE TOM/HADCALD   #72723   PROCE TOM/HADCALD   #72724   PROCE									
172232   RICENT COMM-ROCILAND   \$305.191   \$302.205   \$385.206   \$399.616   \$299.616   \$225.006   \$71.209   \$15.314   \$15.41									
272233   RURAL TELOC - ID		PROJECT MUTUAL TEL	\$413,472				\$521,964	\$130,491	
##   ##   ##   ##   ##   ##   ##   #	472232	DIRECT COMM-ROCKLAND	\$295,812	\$382,808	\$86,996	\$299,616	\$285,036	\$71,259	\$23,753
272706   SILVER STAR TEL.   D	472233	RURAL TEL CO - ID	\$104,100	\$150,443	\$46,343	\$159,852	\$183,768	\$45,942	\$15,314
1724122   INLAND TEL-DOWN DEL-DOWN DE	472234	TROY TELEPHONE CO	\$25,788	\$28,445	\$2,657	\$43,476	\$29,448	\$7,362	\$2,454
172416   Ten NorTh-Mest   No.	472295	SILVER STAR TEL- ID	\$410,544	\$353,993	(\$56,551)	\$245,472	\$359,784	\$89,946	\$29,982
172422   172428   17268   17			. ,						
1747-1751   1747									
1476162   U. SWEST, INC ID									
AFFIRED   US WEST, INC ID   \$500,472   \$502,347   \$502,775   \$597,778   \$544,999   \$11,630,972   \$2,270,999   \$590,233							. , ,		
TOTAL   BLINOIS		*							
340976   ADAMS TEL COOP	4/5102	0 3 WE31, INC ID	\$330,472	φ023,24 <i>1</i>	\$92,775	φυθ1,100	\$040,992	\$101,740	φυσ,910
340976   ADAMS TEL COOP	TOTAL	II LINOIS	¢40.700.040	£44.000.070	(\$70.4.000)	£11 0E0 0C1	£44.002.072	¢2.070.002	¢000 224
340982   ALHAMBRA-GRANTFORK   \$114.408   \$133.466   \$19.076   \$10.009   \$511.708   \$29.277   \$9.759   \$300980   \$24.0717   \$12.009   \$12.576   \$12.5916									
340989  CAMBRIDGE TEL CO									
340990   CARSYOLLE PILLY TEL CO   \$245,664   \$312,477   \$56,681   \$32,969   \$245,692   \$51,398   \$50,468   \$34090   \$20,000   \$21,672   \$32,694   \$347,40   \$12,565   \$32,904   \$32,1672   \$31,4712   \$340,000   \$32,000   \$76,742   \$37,393   \$57,642   \$37,393   \$55,656   \$33,344   \$41,472   \$340,000   \$340,0					. ,				
340993   CARRSVILLE MITUAL   \$23,484   \$24,740   \$1,266   \$239,94   \$21,672   \$5,416   \$1,006   \$40993   \$60,500   \$60,730									
340998   GROSSVILLE TEL CO									
340906   FRONTIER-DEPUE   \$87,390   \$57,642   \$41,555   \$17,272   \$472,086   \$588,848   \$14,712   \$4,304   \$41,005   \$14,005   \$242,344   \$41,555   \$172,273   \$472,086   \$548,525   \$561,325   \$373,341   \$41,005   \$14,005   \$		CLARKSVILLE MUTUAL		\$24,740	\$1,256		\$21,672		
341004   ELPASO TEL CO	340993	CROSSVILLE TEL CO	\$65,040	\$67,134	\$2,094		\$64,560	\$16,140	\$5,380
341009   C.P. TEL CO		FRONTIER-DEPUE	\$67,380	\$57,642	(\$9,738)	\$55,956	\$58,848	\$14,712	\$4,904
341009   C.F. TEL CO	341003	EGYPTIAN COOP ASSN	\$462,324	\$641,555	\$179,231	\$472,080	\$645,528	\$161,382	\$53,794
341011   FRONTERO FLAKESIDE   \$80,316   \$81,949   \$81,837   \$32,044   \$81,944   \$15,446   \$51,246   \$15,466   \$51,02   \$141,000   \$121,392   \$83,505   \$83,695   \$89,096   \$89,766   \$52,2692   \$7,566   \$141,000   \$141,0	341004	EL PASO TEL CO							\$22,269
341011   FROMTIER OF LAKESIDE   \$80,316   \$81,949   \$81,846   \$15,466   \$57,564   \$141015   \$171,776   \$121,392   \$83,505   \$0   \$0   \$0   \$0   \$0   \$0   \$0		C-R TEL CO							\$14,814
341015   FLAT ROCK TELL CO-OP   \$121,392   \$83,505   \$57,887   \$90,980   \$90,768   \$22,692   \$7,596   \$341016   GENESEO TEL CO   \$417,480   \$414,446   \$63,034   \$388,764   \$390,076   \$96,244   \$313,440   \$41017   GLASFORD TELL CO   \$130,620   \$133,865   \$32,45   \$122,156   \$138,084   \$334,521   \$11,500   \$34102   GRAFTON TEL CO   \$234,220   \$298,856   \$13,386   \$31,394   \$15,060   \$3,765   \$12,555   \$341023   GRAFTON TEL CO   \$228,220   \$298,856   \$14,838   \$315,048   \$336,324   \$91,591   \$30,527   \$341023   GRIDLEY TEL CO   \$236,220   \$298,856   \$14,638   \$315,048   \$366,324   \$91,591   \$30,527   \$341023   \$341024   HAMILTON COUNTY COOP   \$326,820   \$356,808   \$380,533   \$323,746   \$380,948   \$399,762   \$332,565   \$344024   HAMILTON COUNTY COOP   \$356,808   \$380,533   \$323,746   \$380,948   \$399,762   \$332,546   \$341026   HARRISONNULLE TEL CO   \$117,766   \$109,910   \$341026   HARRISONNULLE TEL CO   \$117,766   \$109,910   \$32,926   \$323,745   \$391,912   \$323,745   \$341032   HORR TEL CO \$140,766   \$347,747   \$340,92   \$340,924   \$									\$5,162
341016   GTENRETHINC IL   S0   \$0   \$0   \$0   \$0   \$3   \$31748					, , ,				
341016   GENESED TEL CO									\$0
341017   GLASFORD TEL CO									
34102  GRAFTON TEL CO									
341023   GRANDVIEW MUTUAL TEL   \$15,840   \$17,178   \$1,338   \$14,364   \$315,066   \$36,624   \$91,565   \$30,007   \$312,984   \$208,571   \$12,187   \$179,472   \$18,880   \$46,470   \$15,490   \$41025   \$141,000   \$102,984   \$208,171   \$12,187   \$179,472   \$18,880   \$46,470   \$15,490   \$41025   \$141,000   \$102,984   \$208,171   \$12,187   \$179,472   \$186,880   \$46,470   \$15,490   \$41025   \$141,000   \$102,984   \$208,171   \$12,187   \$179,472   \$186,880   \$46,470   \$15,490   \$41025   \$141,000   \$102,984   \$30,9073   \$72,873   \$1,006,666   \$349,0248   \$237,312   \$79,104   \$341029   \$14049   \$100,512   \$25,878   \$8,862   \$341029   \$14049   \$100,512   \$25,878   \$8,862   \$341029   \$100,000   \$102,984   \$100,900   \$102,984   \$100,900   \$102,984   \$100,900   \$100,512   \$256,878   \$8,862   \$341032   \$1000,000   \$100,000									
341023   GRIDLEY TEL CO									
341024   HAMILTON COUNTY COOP									
341025   SHAWNEE TELEPHONE CO									
341028   HARRISONVILLE TEL CO									
341029   HENRY COUNTY TELCO									
341032   HOME TEL CO-ST JACOB   \$24,148   \$27,417   \$29,269   \$23,3172   \$29,1912   \$72,976   \$23,326   \$341037   IL CONSOLIDATED TEL   \$0   \$0   \$0   \$0   \$0   \$0   \$0   \$									
341038   CONTEL IL DBA GTE IL   \$0   \$0   \$0   \$0   \$0   \$0   \$0   \$									
341037   ILCONSOLIDATED TEL   \$0   \$0   \$0   \$0   \$0   \$0   \$41038   FRONTIER OF ILLINOIS   \$412.560   \$361.849   \$50.711   \$465.132   \$361.848   \$50.462   \$30.154   \$410.441			\$248,148	\$277,417		\$233,172	\$291,912	\$72,978	
341048   RRONTIER OF ILLINOIS   \$412,560   \$361,849   \$(\$50,711)   \$445,5132   \$361,848   \$90,462   \$30,154   \$41041   \$11,8340   \$28,835   \$3444   \$41,840   \$41,840   \$28,245   \$440   \$41,841   \$41,340   \$28,835   \$3444   \$41,840   \$41,340   \$28,835   \$3444   \$41,840   \$41,340   \$28,835   \$3444   \$41,340   \$42,840   \$42,3			\$0	\$0	\$0	\$0	\$0	\$0	\$0
341041   KINSMAN MUTUAL TEL	341037	IL CONSOLIDATED TEL	\$0		\$0	\$0	\$0	\$0	\$0
341043   LA HARPE TEL CO	341038	FRONTIER OF ILLINOIS	\$412,560	\$361,849	(\$50,711)	\$465,132	\$361,848	\$90,462	\$30,154
341043   LA HARPE TEL CO	341041	KINSMAN MUTUAL TEL	\$14,256	\$14,212	(\$44)	\$11,784	\$11,340	\$2,835	\$945
341046   LEAP RIVER TEL CO   \$354.792   \$257.389   \$97.403   \$276.276   \$249.240   \$62.310   \$20.770     341041   LEONORE MUTUAL TEL   \$32.088   \$28.727   \$(\$3.361)   \$22.956   \$22.800   \$5.700   \$1.900     341048   LEONORE MUTUAL TEL   \$33.9120   \$298.261   \$(\$40.859)   \$284.868   \$265.536   \$66.384   \$22.128     341049   MCDONOUGH TEL CO   \$117.684   \$127.669   \$9.985   \$106.276   \$110.292   \$27.573     341049   MCDONOUGH TEL CO   \$272.256   \$459.222   \$186.966   \$453.732   \$506.316   \$126.579   \$42.193     341050   MARSEILLES TEL CO   \$272.256   \$459.222   \$186.966   \$453.732   \$506.316   \$126.579   \$42.193     341053   METAMORA TEL CO   \$228.2828   \$314.106   \$31.278   \$294.336   \$327.132   \$81.783   \$27.261     341054   MDI CENTURY TEL COOP   \$299.376   \$311.228   \$314.106   \$31.278   \$294.336   \$327.132   \$81.783   \$22.868     341055   FRONTIER-MIDLAND   \$1,122.912   \$415.628   \$(\$707.284)   \$698.748   \$415.632   \$103.908   \$34.638     341056   MONTROSE MUTUAL TEL   \$106.384   \$119.792   \$11,408   \$105.276   \$110.316   \$27.579   \$9.193     341061   MOULTRIE INDEPENDENT   \$369.108   \$316.434   \$(\$52.674)   \$262.512   \$316.440   \$79.110   \$263.704     341062   NEW WINDSOR TEL CO   \$446.780   \$324.047   \$77.267   \$324.048   \$341.027   \$341.028   \$41.777   \$7.059     341066   ONDIT TEL EXCHANGE   \$116.672   \$149.299   \$2.467   \$133.680   \$182.676   \$45.689   \$31.238   \$34.077   \$341075   FRONTIER-R-PIANE   \$39.3792   \$39.596   \$63.172   \$30.564   \$7.641   \$32.547   \$341075   FRONTIER-R-PIANE   \$39.3792   \$39.596   \$63.372   \$39.193   \$3	341043	LA HARPE TEL CO							
341044   LEONORE MUTUAL TEL   \$32,088   \$28,727   \$(\$3,361)   \$22,956   \$22,800   \$5,700   \$1,900									
ILLINOIS (CONT)					, , ,				
341047   McDonOugh TEL COOP   \$339,120   \$298,281   \$40,899   \$294,868   \$265,536   \$66,384   \$22,128   341048   McNabb Tel CO   \$17,684   \$127,669   \$9,985   \$108,276   \$110,292   \$27,573   \$9,191   341050   Madison Tel CO   \$272,256   \$459,222   \$186,966   \$453,732   \$506,316   \$126,579   \$42,193   341050   Marsellles Tel CO   \$327,636   \$361,534   \$33,898   \$345,012   \$363,648   \$90,912   \$303,040   341053   Meramora Tel CO   \$22,828   \$314,106   \$31,278   \$294,336   \$327,132   \$81,783   \$27,261   341054   Mid Centrury Tel Coop   \$299,376   \$311,228   \$11,852   \$271,248   \$274,632   \$68,658   \$22,868   341057   FRONTIER-MIDLAND   \$1,122,912   \$415,628   \$11,852   \$271,248   \$274,632   \$68,658   \$22,868   341057   GALLATIN RIVER COMM.   \$0   \$0   \$0   \$0   \$0   \$0   \$0   \$			<b>40</b> =,000	<del>+,</del>	(40,001)	<del>+</del> ,	<b>4</b> ==,000	40,100	<b>V</b> 1,000
341048   MCNABB TEL CO	341047		\$339 120	\$298 261	(\$40.859)	\$284 868	\$265 536	\$66 384	\$22 128
341049   MADISON TEL CO									
341050   MARSEILLES TEL CO									
341053   METAMORA TEL CO   \$289,376   \$311,4106   \$31,278   \$294,336   \$327,132   \$81,783   \$27,261   341054   MID CENTURY TEL COOP   \$299,376   \$311,228   \$11,852   \$11,852   \$271,248   \$274,632   \$86,868   \$22,868   341055   FRONTIER-MIDLAND   \$1,122,912   \$415,628   \$(5707,284)   \$599,748   \$415,632   \$103,908   \$34,636   341056   MONTROSE MUTUAL TEL   \$108,384   \$119,792   \$11,408   \$105,276   \$110,316   \$27,579   \$9,193   341068   MOULTRIE INDEPENDENT   \$369,108   \$316,434   \$(52,674)   \$322,512   \$316,440   \$79,110   \$26,370   341061   FRONTIER-MT. PULASKI   \$246,780   \$324,047   \$77,267   \$364,284   \$324,048   \$81,012   \$27,004   341062   NEW WINDSOR TEL CO   \$51,900   \$51,212   \$(5888)   \$48,936   \$49,524   \$12,381   \$4,127   341065   ODIN TEL EXCH INC   \$146,772   \$149,239   \$2,467   \$133,680   \$182,676   \$45,669   \$15,223   341066   ONEIDA TEL EXCHANDE   \$115,992   \$97,936   \$(71,156)   \$104,148   \$84,708   \$21,177   \$7,059   341073   FRONTIER-PRAIRIE   \$93,732   \$30,560   \$(63,172)   \$108,372   \$30,564   \$7,641   \$2,547   341073   FRONTIER-PRAIRIE   \$93,732   \$30,560   \$(63,172)   \$30,407   \$7,607   \$30,564   \$7,641   \$2,547   341075   REYNOLDS TEL CO, INC   \$55,476   \$54,789   \$(687)   \$33,408   \$160,996   \$40,224   \$13,408   341086   TONICA TEL CO   \$42,876   \$41,737   \$(1,139)   \$37,392   \$39,192   \$9,798   \$3,268   341087   FRONTIER-SCHUVLER   \$410,244   \$153,825   \$(256,419)   \$231,168   \$160,996   \$40,224   \$13,408   341088   WABASH TEL COO, INC   \$342,804   \$333,764   \$(9,040)   \$307,176   \$329,820   \$82,455   \$27,485   341091   WOODHULL COMMUNITY   \$166,572   \$15,480   \$16,648   \$11,68   \$14,112   \$13,392   \$3,348   \$1,116   341093   YATES CITY TEL CO   \$10,863   \$94,705   \$13,931   \$112,272   \$100,776   \$25,194   \$3,393   349035   GTE SOUTH-IL   \$1,685,700   \$1,471,833   \$(213,867)   \$1,472,833   \$11,472   \$10,000   \$73,308   \$13,275   \$13,379   320742   BLOOMINGDALE HOME   \$111,864   \$82,422   \$(59,442)   \$70,800   \$73,308   \$13,275   \$13,570   320750   CITIZENS TEL COPP   \$180,060   \$184									
341054									
341055   FRONTIER-MIDLAND   \$1,122,912   \$415,628   \$(\$707,284)   \$698,748   \$415,632   \$103,908   \$34,636   \$341058   \$0   \$0   \$0   \$0   \$0   \$0   \$0   \$									
341057   GALLATIN RIVER COMM.   \$0   \$0   \$0   \$0   \$0   \$0   \$0   \$									
341058   MONTROSE MUTUAL TEL   \$108,384   \$119,792   \$11,408   \$105,276   \$110,316   \$27,579   \$9,193   341060   MOULTRIE INDEPENDENT   \$369,108   \$316,434   \$52,674   \$262,512   \$316,440   \$79,110   \$26,370   \$341061   FRONTIER-MT. PULASKI   \$246,780   \$324,047   \$77,267   \$364,284   \$324,048   \$81,012   \$27,004   \$341062   NEW WINDSOR TEL CO   \$51,900   \$51,212   \$(568)   \$48,936   \$49,524   \$12,381   \$4,127   \$341065   ODIN TEL EXCH INC   \$146,772   \$149,239   \$2,467   \$133,680   \$182,676   \$45,669   \$15,233   \$4,107   \$70,059   \$341065   ODIN TEL EXCHANGE   \$115,092   \$97,936   \$(517,156)   \$104,148   \$84,708   \$21,177   \$7,059   \$341067   FRONTIER-ORION   \$146,868   \$172,971   \$26,103   \$186,756   \$146,844   \$36,711   \$12,237   \$341073   FRONTIER-PRAIRIE   \$93,732   \$30,560   \$(53,172)   \$108,372   \$30,564   \$7,641   \$2,547   \$341075   FRONTIER-SCHUYLER   \$410,244   \$153,825   \$(\$256,419)   \$231,168   \$160,896   \$40,224   \$13,408   \$341086   TONICA TEL CO   \$42,876   \$44,737   \$(\$1,139)   \$37,392   \$39,192   \$9,798   \$3,266   \$341087   VIOLA HOME TEL CO   \$61,788   \$62,361   \$573   \$62,616   \$59,028   \$14,757   \$4,919   \$341085   WABASH TEL COOP, INC   \$342,804   \$333,764   \$(\$9,040)   \$307,176   \$329,820   \$82,455   \$37,485   \$341091   WOODHULL COMMUNITY   \$166,572   \$159,999   \$(\$6,573)   \$136,224   \$150,324   \$37,581   \$12,527   \$341093   YATES CITY TEL CO   \$108,636   \$94,705   \$13,931   \$112,272   \$100,776   \$25,9939   \$753,313   \$320747   \$100,0000000000000000000000000000000000					, , ,				
341060   MOULTRIE INDEPENDENT   \$369,108   \$316,434   \$\$26,741   \$262,512   \$316,440   \$79,110   \$26,370   \$341061   FRONTIER-MT. PULASKI   \$246,780   \$324,047   \$77,267   \$364,284   \$324,048   \$81,012   \$27,004   \$341062   ODIN TEL EXCH INC   \$146,772   \$149,239   \$2,467   \$133,680   \$182,676   \$45,669   \$15,223   \$341065   ODIN TEL EXCH INC   \$146,772   \$149,239   \$2,467   \$133,680   \$182,676   \$45,669   \$15,223   \$341066   ONEIDA TEL EXCHANGE   \$115,092   \$97,936   \$(517,156)   \$104,148   \$84,708   \$21,177   \$7,059   \$341067   FRONTIER-ORION   \$146,868   \$172,971   \$26,103   \$186,756   \$146,844   \$36,711   \$12,237   \$41075   FRONTIER-PRAIRIE   \$93,732   \$30,560   \$63,172   \$108,372   \$30,564   \$7,641   \$2,547   \$341075   FRONTIER-SCHUYLER   \$410,244   \$153,825   \$(\$256,419)   \$231,168   \$160,896   \$40,224   \$13,408   \$341087   VIOLA HOME TEL CO   \$42,876   \$41,737   \$(\$1,139)   \$37,392   \$39,192   \$9,798   \$3,266   \$341087   VIOLA HOME TEL CO   \$61,788   \$62,361   \$573   \$62,616   \$59,028   \$14,757   \$4,919   \$341088   WABASH TEL COOP, INC   \$342,804   \$333,764   \$(\$9,040)   \$307,76   \$329,820   \$82,455   \$27,485   \$341091   WOODHULL COMMUNITY   \$166,572   \$15,699   \$(\$6,573)   \$136,224   \$150,324   \$37,581   \$12,527   \$341093   YATES CITY TEL CO   \$10,8636   \$94,705   \$(\$13,931)   \$112,272   \$100,776   \$25,194   \$8,398   \$32074   \$100,000   \$0 \$0 \$0 \$0 \$0 \$0 \$0 \$0 \$0 \$0 \$0 \$0 \$0					•				
341061   FRONTIER-MT. PULASKI   \$246,780   \$324,047   \$77,267   \$364,284   \$324,048   \$81,012   \$27,004   \$341065   ODIN TEL EXCH INC   \$146,772   \$149,239   \$2,467   \$133,680   \$182,676   \$45,689   \$15,223   \$41066   ONEIDA TEL EXCHANGE   \$115,092   \$97,936   \$17,156   \$104,148   \$84,708   \$21,177   \$7,059   \$341067   FRONTIER-ORION   \$146,868   \$172,971   \$26,103   \$186,766   \$146,844   \$36,711   \$12,237   \$341073   FRONTIER-PRAIRIE   \$93,732   \$30,560   \$687,291   \$26,103   \$186,765   \$146,844   \$36,711   \$12,237   \$341075   FRONTIER-PRAIRIE   \$93,732   \$30,560   \$687,291   \$26,103   \$186,765   \$146,844   \$36,711   \$12,237   \$341075   FRONTIER-PRAIRIE   \$93,732   \$30,560   \$687,291   \$34075   FRONTIER-PRAIRIE   \$93,732   \$30,560   \$687,291   \$340,272   \$30,564   \$7,641   \$22,547   \$341079   FRONTIER-SCHUYLER   \$410,244   \$153,825   \$(\$256,419)   \$231,168   \$160,896   \$40,224   \$13,408   \$341087   VIOLA HOME TEL CO   \$42,876   \$41,737   \$(\$1,139)   \$37,392   \$39,192   \$9,798   \$3,266   \$34087   VIOLA HOME TEL CO   \$61,788   \$62,361   \$573   \$62,616   \$59,028   \$14,757   \$4,919   \$341082   WABASH TEL COOP, INC   \$342,804   \$333,764   \$(\$9,040)   \$307,176   \$329,820   \$82,455   \$27,485   \$341091   WOODHULL COMMUNITY   \$166,572   \$159,999   \$65,573   \$136,224   \$13,392   \$33,348   \$1,168   \$341093   YATES CITY TEL CO   \$15,480   \$16,648   \$1,168   \$14,112   \$13,392   \$3,348   \$1,168   \$34035   GTE SOUTH-IL   \$1,685,700   \$1,471,833   \$(\$213,867)   \$1,462,668   \$1,569,456   \$392,364   \$130,788   \$320742   BDOMINGDALE HOME   \$111,864   \$82,422   \$29,442   \$70,800   \$73,308   \$18,327   \$6,109   \$320747   CENTURYTEL-CENTR IN   \$217,320   \$140,487   \$(\$76,833)   \$167,916   \$162,948   \$40,737   \$13,579   \$320750   FRONTIER-CENTR IN   \$217,320   \$140,487   \$(\$76,833)   \$167,916   \$162,948   \$40,737   \$13,579   \$320750   FRONTIER COP   \$180,000   \$140,487   \$333,873   \$80,457   \$353,448   \$434,424   \$108,606   \$34,207   \$320751   CITZENS TEL COP   \$313,4166   \$393,873   \$80,457   \$353,448   \$434,424   \$108,606   \$36,2			. ,						
341062   NEW WINDSOR TEL CO			. ,						
341065 ODIN TEL EXCH INC \$146,772 \$149,239 \$2,467 \$133,680 \$182,676 \$45,669 \$15,223 \$41066 ONEIDA TEL EXCHANGE \$115,092 \$97,936 (\$17,156) \$104,148 \$84,708 \$21,177 \$7,059 \$341067 FRONTIER-ORION \$146,868 \$172,971 \$26,103 \$186,756 \$146,844 \$36,711 \$12,237 \$41073 FRONTIER-PRAIRIE \$93,732 \$30,560 (\$63,172) \$108,372 \$30,564 \$7,641 \$2,547 \$41073 FRONTIER-PRAIRIE \$93,732 \$30,560 (\$63,172) \$108,372 \$30,564 \$7,641 \$2,547 \$41079 FRONTIER-SCHUYLER \$410,244 \$153,825 (\$256,419) \$231,168 \$160,896 \$40,224 \$13,408 \$41008 TONICA TEL CO \$42,876 \$41,737 (\$1,139) \$37,392 \$39,192 \$9,798 \$3,266 \$410,844 \$153,825 (\$256,419) \$341080 VIOLA HOME TEL CO \$41,788 \$62,361 \$573 \$62,616 \$59,028 \$14,757 \$4,919 \$341082 WABASH TEL COOP, INC \$342,804 \$333,764 (\$9,040) \$307,176 \$329,820 \$82,455 \$27,485 \$341091 WOODHULL COMMUNITY \$166,572 \$159,999 (\$6,573) \$136,224 \$150,324 \$37,581 \$12,527 \$341092 \$TELLE TEL CO \$154,840 \$16,648 \$1,168 \$14,112 \$13,392 \$3,348 \$1,116 \$14,093 YATES CITY TEL CO \$108,636 \$94,705 (\$13,931) \$112,272 \$100,776 \$25,194 \$8,398 \$340303 GTE SOUTH-IL \$1,685,700 \$1,471,833 (\$213,867) \$1,462,668 \$1,569,456 \$392,364 \$130,788 \$320742 BLOOMINGDALE HOME \$111,864 \$82,422 (\$29,442) \$70,800 \$73,308 \$18,327 \$6,109 \$320747 CENTURYTEL-CENTR IN \$217,320 \$140,487 (\$76,633) \$167,916 \$162,948 \$40,737 \$13,579 \$320750 CANDER OF INDIANA \$140,784 \$133,852 (\$6,932) \$126,168 \$137,520 \$343,424 \$150,606 \$36,202									
341066   ONEIDA TEL EXCHANGE   \$115,092   \$97,936   \$104,148   \$84,708   \$21,177   \$7,059   \$341067   FRONTIER-ORION   \$146,868   \$172,971   \$26,103   \$186,756   \$146,844   \$36,711   \$12,237   \$30,564   \$7,641   \$25,475   \$30,561   \$7,641   \$25,475   \$341075   \$7,059   \$30,560   \$63,172   \$108,372   \$30,564   \$7,641   \$25,477   \$41075   \$7,059   \$6877   \$53,472   \$51,720   \$12,930   \$4,310   \$341079   FRONTIER-SCHUYLER   \$410,244   \$153,825   \$86870   \$53,472   \$51,720   \$12,930   \$4,310   \$341086   \$100,896   \$40,224   \$13,408   \$341086   \$100,100   \$100,000   \$42,876   \$41,737   \$1,139   \$37,392   \$39,192   \$9,798   \$3,266   \$341087   \$100,100   \$100,000   \$61,788   \$62,361   \$573   \$62,616   \$59,028   \$14,757   \$4,919   \$341088   \$40,000   \$307,176   \$329,820   \$82,455   \$27,485   \$341091   \$4000   \$40,000   \$342,804   \$333,764   \$9,040   \$307,176   \$329,820   \$82,455   \$27,485   \$341092   \$150,324   \$37,581   \$12,527   \$341092   \$150,324   \$37,581   \$12,527   \$341092   \$150,324   \$37,581   \$12,527   \$341093   \$341093   \$341091   \$341093   \$341091   \$341093   \$341091   \$341091   \$341093   \$341091   \$341093   \$341091   \$341093   \$341091   \$341093   \$341091   \$341091   \$341091   \$341091   \$341093   \$341091   \$3410									
341067   FRONTIER-ORION   \$146,868   \$172,971   \$26,103   \$186,756   \$146,844   \$36,711   \$12,237   \$341073   FRONTIER-PRAIRIE   \$93,732   \$30,560   \$(\$63,172)   \$108,372   \$30,564   \$7,641   \$2,547   \$341075   REYNOLDS TEL CO, INC   \$55,476   \$54,789   \$(\$687)   \$53,472   \$51,720   \$12,930   \$4,310   \$341086   TONICA TEL CO   \$42,876   \$41,737   \$(\$1,139)   \$37,392   \$39,192   \$9,798   \$3,266   \$341087   VIOLA HOME TEL CO   \$61,788   \$62,361   \$573   \$62,616   \$59,028   \$14,757   \$4,919   \$341088   WABASH TEL COOP, INC   \$342,804   \$333,764   \$(\$9,040)   \$307,176   \$329,820   \$82,455   \$27,485   \$341091   VOODHULL COMMUNITY   \$166,572   \$15,480   \$16,688   \$14,112   \$13,392   \$33,348   \$11,68   \$341093   YATES CITY TEL CO   \$108,636   \$94,705   \$(\$13,931)   \$112,272   \$100,776   \$25,194   \$8,398   \$345070   ILLINOIS BELL TEL CO   \$0 \$0 \$0 \$0 \$0 \$0 \$0 \$0 \$0 \$0 \$0 \$0 \$0									\$15,223
341073   FRONTIER-PRAIRIE   \$93,732   \$30,560   \$(\$63,172)   \$108,372   \$30,564   \$7,641   \$2,547   \$341075   REYNOLDS TEL CO, INC   \$55,476   \$54,789   \$(\$687)   \$53,472   \$51,720   \$12,930   \$4,310   \$341079   FRONTIER-SCHUYLER   \$410,244   \$153,825   \$(\$256,419)   \$231,168   \$160,896   \$40,224   \$13,408   \$341086   TONICA TEL CO   \$42,876   \$41,737   \$(\$1,139)   \$37,392   \$39,192   \$9,798   \$3,266   \$341087   VIOLA HOME TEL CO   \$61,788   \$62,361   \$573   \$62,616   \$59,028   \$14,757   \$4,919   \$341088   WABASH TEL COOP, INC   \$342,804   \$333,764   \$(\$9,040)   \$307,176   \$329,820   \$82,455   \$27,485   \$341091   WOODHULL COMMUNITY   \$166,572   \$159,999   \$(\$6,573)   \$136,224   \$150,324   \$37,581   \$12,527   \$341092   \$TELE TEL CO   \$15,480   \$16,648   \$11,68   \$14,112   \$13,392   \$3,348   \$11,116   \$343035   GTE SOUTH-IL   \$1,685,700   \$1,471,833   \$(\$213,867)   \$1,462,668   \$1,569,456   \$392,364   \$130,788   \$320742   BLOOMINGDALE HOME   \$111,864   \$82,422   \$(\$29,442)   \$70,800   \$73,308   \$18,327   \$6,109   \$320747   CENTURYTEL CENTR IN   \$217,320   \$140,487   \$(\$76,833)   \$167,916   \$162,948   \$40,737   \$13,579   \$320750   CRUTYURAL COOP   \$313,416   \$339,873   \$80,457   \$353,448   \$434,424   \$108,606   \$36,202   \$36,20			. ,						\$7,059
341075   REYNOLDS TEL CO, INC   \$55,476   \$54,789   (\$687)   \$53,472   \$51,720   \$12,930   \$4,310   \$41079   FRONTIER-SCHUYLER   \$410,244   \$153,825   (\$256,419)   \$231,168   \$160,896   \$40,224   \$13,408   \$341086   TONICA TEL CO   \$42,876   \$41,737   (\$1,139)   \$37,392   \$39,192   \$9,798   \$3,266   \$41,737   \$41,739   \$41,737   \$41,739   \$41,737   \$41,739   \$41,737   \$41,739   \$41			\$146,868	\$172,971	\$26,103	\$186,756		\$36,711	\$12,237
341075   REYNOLDS TEL CO, INC   \$55,476   \$54,789   (\$687)   \$53,472   \$51,720   \$12,930   \$4,310   \$41079   FRONTIER-SCHUYLER   \$410,244   \$153,825   (\$256,419)   \$231,168   \$160,896   \$40,224   \$13,408   \$341086   TONICA TEL CO   \$42,876   \$41,737   (\$1,139)   \$37,392   \$39,192   \$9,798   \$3,266   \$41,737   \$41,739   \$41,737   \$41,739   \$41,737   \$41,739   \$41,737   \$41,739   \$41	341073	FRONTIER-PRAIRIE	\$93,732	\$30,560	(\$63,172)	\$108,372	\$30,564	\$7,641	\$2,547
341079	341075	REYNOLDS TEL CO, INC	\$55,476	\$54,789	(\$687)	\$53,472	\$51,720	\$12,930	\$4,310
341086   TONICA TEL CO									\$13,408
341087         VIOLA HOME TEL CO         \$61,788         \$62,361         \$573         \$62,616         \$59,028         \$14,757         \$4,919           341088         WABASH TEL COOP, INC         \$342,804         \$333,764         (\$9,040)         \$307,176         \$329,820         \$82,455         \$27,485           341091         WOODHULL COMMUNITY         \$166,572         \$159,999         (\$6,573)         \$136,224         \$150,324         \$37,581         \$12,527           341092         \$TELLE TEL CO         \$15,480         \$16,648         \$1,168         \$14,112         \$13,392         \$3,348         \$1,116           341093         YATES CITY TEL CO         \$108,636         \$94,705         (\$13,931)         \$112,272         \$100,776         \$25,194         \$8,398           343035         GTE SOUTH-IL         \$1,685,700         \$1,471,833         (\$213,867)         \$1,462,668         \$1,569,456         \$392,364         \$130,788           345070         ILLINOIS BELL TEL CO         \$0 </td <td></td> <td></td> <td></td> <td></td> <td>( , , ,</td> <td></td> <td></td> <td></td> <td>\$3,266</td>					( , , ,				\$3,266
341088         WABASH TEL COOP, INC         \$342,804         \$333,764         (\$9,040)         \$307,176         \$329,820         \$82,455         \$27,485           341091         WOODHULL COMMUNITY         \$166,572         \$159,999         (\$6,573)         \$136,224         \$150,324         \$37,581         \$12,527           341092         STELLE TEL CO         \$15,480         \$16,648         \$1,168         \$14,112         \$13,392         \$3,348         \$1,16           341093         YATES CITY TEL CO         \$108,636         \$94,705         (\$13,931)         \$112,272         \$100,776         \$25,194         \$8,398           343035         GTE SOUTH-IL         \$1,685,700         \$1,471,833         (\$213,867)         \$1,462,668         \$1,569,456         \$392,364         \$130,788           345070         ILLINOIS BELL TEL CO         \$0									
341091         WOODHULL COMMUNITY         \$166,572         \$159,999         (\$6,573)         \$136,224         \$150,324         \$37,581         \$12,527           341092         STELLE TEL CO         \$15,480         \$16,648         \$1,168         \$14,112         \$13,392         \$3,348         \$1,116           341093         YATES CITY TEL CO         \$108,636         \$94,705         (\$13,931)         \$112,272         \$100,776         \$25,194         \$8,398           343035         GTE SOUTH-IL         \$1,685,700         \$1,471,833         (\$213,867)         \$1,462,668         \$1,569,456         \$392,364         \$130,788           345070         ILLINOIS BELL TEL CO         \$0						. ,			
341092         STELLE TEL CO         \$15,480         \$16,648         \$1,168         \$14,112         \$13,392         \$3,348         \$1,168           341093         YATES CITY TEL CO         \$108,636         \$94,705         (\$13,931)         \$112,272         \$100,776         \$25,194         \$8,398           343035         GTE SOUTH-IL         \$1,685,700         \$1,471,833         (\$213,867)         \$1,462,668         \$1,569,456         \$392,364         \$130,788           345070         ILLINOIS BELL TEL CO         \$0									
341093         YATES CITY TEL CO         \$108,636         \$94,705         (\$13,931)         \$112,272         \$100,776         \$25,194         \$8,398           343035         GTE SOUTH-IL         \$1,685,700         \$1,471,833         (\$213,867)         \$1,462,668         \$1,569,456         \$392,364         \$130,788           345070         ILLINOIS BELL TEL CO         \$0         \$0         \$0         \$0         \$0         \$0         \$0         \$0           TOTAL INDIANA         \$7,575,048         \$8,341,721         \$766,673         \$7,672,452         \$9,039,756         \$2,259,939         \$753,313           320742         BLOOMINGDALE HOME         \$111,864         \$82,422         \$29,442         \$70,800         \$73,308         \$18,327         \$6,109           320744         CAMDEN TEL CO - IN         \$109,560         \$99,424         (\$10,136)         \$88,044         \$92,484         \$23,121         \$7,707           320747         CENTURYTEL-CENTR IN         \$217,320         \$140,487         (\$76,833)         \$167,916         \$162,948         \$40,737         \$13,579           320750         FRONTIER OF INDIANA         \$140,784         \$133,852         (\$6,932)         \$126,168         \$137,520         \$34,380         \$11,460 <td></td> <td></td> <td></td> <td></td> <td></td> <td></td> <td></td> <td></td> <td></td>									
343035         GTE SOUTH-IL         \$1,685,700         \$1,471,833         (\$213,867)         \$1,462,668         \$1,569,456         \$392,364         \$130,788           345070         ILLINOIS BELL TEL CO         \$0									
345070   ILLINOIS BELL TEL CO									
TOTAL INDIANA \$7,575,048 \$8,341,721 \$766,673 \$7,672,452 \$9,039,756 \$2,259,939 \$753,313 320742 BLOOMINGDALE HOME \$111,864 \$82,422 (\$29,442) \$70,800 \$73,308 \$18,327 \$6,109 320744 CAMDEN TEL CO - IN \$109,560 \$99,424 (\$10,136) \$88,044 \$92,484 \$23,121 \$7,707 320747 CENTURYTEL-CENTR IN \$217,320 \$140,487 (\$76,833) \$167,916 \$162,948 \$40,737 \$13,579 \$320750 FRONTIER OF INDIANA \$140,784 \$133,852 (\$6,932) \$126,168 \$137,520 \$34,380 \$11,460 320751 CITIZENS TEL CORP \$180,060 \$184,341 \$4,281 \$176,952 \$183,312 \$45,828 \$15,276 320753 CLAY CTY RURAL COOP \$313,416 \$393,873 \$80,457 \$353,448 \$434,424 \$108,606 \$36,202									
320742   BLOOMINGDALE HOME   \$111,864   \$82,422   (\$29,442)   \$70,800   \$73,308   \$18,327   \$6,109   \$320744   CAMDEN TEL CO - IN   \$109,560   \$99,424   (\$10,136)   \$88,044   \$92,484   \$23,121   \$7,707   \$320747   CENTURYTEL-CENTR IN   \$217,320   \$140,487   \$(\$76,833)   \$167,916   \$162,948   \$40,737   \$13,579   \$320750   FRONTIER OF INDIANA   \$140,784   \$133,852   (\$6,932)   \$126,168   \$137,520   \$34,380   \$11,460   \$320751   CITIZENS TEL CORP   \$180,060   \$184,341   \$4,281   \$176,952   \$183,312   \$45,828   \$15,276   \$320753   CLAY CTY RURAL COOP   \$313,416   \$393,873   \$80,457   \$353,448   \$434,424   \$108,606   \$36,202	343070	ILLINOIS BELL TEL CO	\$0	\$0	\$0	\$0	20	\$0	\$0
320742   BLOOMINGDALE HOME   \$111,864   \$82,422   (\$29,442)   \$70,800   \$73,308   \$18,327   \$6,109   \$320744   CAMDEN TEL CO - IN   \$109,560   \$99,424   (\$10,136)   \$88,044   \$92,484   \$23,121   \$7,707   \$320747   CENTURYTEL-CENTR IN   \$217,320   \$140,487   \$(\$76,833)   \$167,916   \$162,948   \$40,737   \$13,579   \$320750   FRONTIER OF INDIANA   \$140,784   \$133,852   (\$6,932)   \$126,168   \$137,520   \$34,380   \$11,460   \$320751   CITIZENS TEL CORP   \$180,060   \$184,341   \$4,281   \$176,952   \$183,312   \$45,828   \$15,276   \$320753   CLAY CTY RURAL COOP   \$313,416   \$393,873   \$80,457   \$353,448   \$434,424   \$108,606   \$36,202	TOTAL	INDIANA	¢7.575.040	ec 044 701	#700 070	₱ <b>7</b> 0 <b>7</b> 0 450	\$0,000 <b>7</b> 50	<b>#0.050.000</b>	<b>#750.07</b>
320744   CAMDEN TEL CO - IN   \$109,560   \$99,424   (\$10,136)   \$88,044   \$92,484   \$23,121   \$7,707   \$20747   CENTURYTEL-CENTR IN   \$217,320   \$140,487   (\$76,833)   \$167,916   \$162,948   \$40,737   \$13,579   \$320750   FRONTIER OF INDIANA   \$140,784   \$133,852   (\$6,932)   \$126,168   \$137,520   \$34,380   \$11,460   \$320751   CITIZENS TEL CORP   \$180,060   \$184,341   \$4,281   \$176,952   \$183,312   \$45,828   \$15,276   \$320753   CLAY CTY RURAL COOP   \$313,416   \$393,873   \$80,457   \$353,448   \$434,424   \$108,606   \$36,202									
320747         CENTURYTEL-CENTR IN         \$217,320         \$140,487         (\$76,833)         \$167,916         \$162,948         \$40,737         \$13,579           320750         FRONTIER OF INDIANA         \$140,784         \$133,852         (\$6,932)         \$126,168         \$137,520         \$34,380         \$11,460           320751         CITIZENS TEL CORP         \$180,060         \$184,341         \$4,281         \$176,952         \$183,312         \$45,828         \$15,276           320753         CLAY CTY RURAL COOP         \$313,416         \$393,873         \$80,457         \$353,448         \$434,424         \$108,606         \$36,202					, , ,				
320750         FRONTIER OF INDIANA         \$140,784         \$133,852         (\$6,932)         \$126,168         \$137,520         \$34,380         \$11,460           320751         CITIZENS TEL CORP         \$180,060         \$184,341         \$4,281         \$176,952         \$183,312         \$45,828         \$15,276           320753         CLAY CTY RURAL COOP         \$313,416         \$393,873         \$80,457         \$353,448         \$434,424         \$108,606         \$36,202									
320751 CITIZENS TEL CORP   \$180,060   \$184,341   \$4,281   \$176,952   \$183,312   \$45,828   \$15,276   \$320753   CLAY CTY RURAL COOP   \$313,416   \$393,873   \$80,457   \$353,448   \$434,424   \$108,606   \$36,202									
320753 CLAY CTY RURAL COOP \$313,416 \$393,873 \$80,457 \$353,448 \$434,424 \$108,606 \$36,202					, , ,				
									\$15,276
320756   CRAIGVILLE TEL CO   \$65,808   \$71,194   \$5,386   \$63,972   \$72,852   \$18,213   \$6,071									\$36,202
	320756	CRAIGVILLE TEL CO	\$65,808	\$71,194	\$5,386	\$63,972	\$72,852	\$18,213	\$6,071

Table 3.14 Local Switching Support Payment Projections by Study Area

Study Area ID Code		1998	1998	1998	1999	2000	2000	2000
	Study Area Name	Projection	Actual	Difference	Total	Total	Quarterly	Monthly
320759	DAVIESS-MARTIN RURAL	\$74,964	\$72,779	(\$2,185)	\$64,788	\$71,472	\$17,868	\$5,956
	GEETINGSVILLE TEL CO	\$38,388	\$40,376	\$1,988	\$36,012	\$40,104	\$10,026	\$3,342
	GTE NORTH INC IN	\$0	\$40,370	\$0	\$0,012	\$40,104	\$10,020	\$0
	HANCOCK RURAL CORP	\$334,644	\$303,648	(\$30,996)	\$287,652	\$625,728	\$156,432	\$52,144
	COMM CORP OF INDIANA	\$331,632	\$371,786	\$40,154	\$287,052	\$284,640	\$71,160	\$23,720
	HOME CO OF PITTSBORO	\$149,520	\$171,072	\$21,552	\$157,944	\$172,440	\$43,110	\$14,370
	HOME TEL CO INC	\$96,696	\$93,058	(\$3,638)	\$90,444	\$89,136	\$22,284	\$7,428
	CONTEL-IN DBA GTE IN	\$0	\$0	\$0	\$0	\$0	\$0	\$0
	LIGONIER TEL CO	\$234,204	\$264,584	\$30,380	\$247,572	\$263,520	\$65,880	\$21,960
	MERCHANTS & FARMERS	\$65,688	\$64,542	(\$1,146)	\$59,292	\$65,400	\$16,350	\$5,450
320790	MONON TEL CO	\$124,140	\$136,211	\$12,071	\$123,360	\$139,404	\$34,851	\$11,617
320792	MULBERRY COOP TEL CO	\$130,248	\$126,225	(\$4,023)	\$117,732	\$125,964	\$31,491	\$10,497
320796	NEW LISBON TEL CO	\$89,076	\$80,988	(\$8,088)	\$78,996	\$75,444	\$18,861	\$6,287
	NEW PARIS TEL INC	\$203,868	\$238,516	\$34,648	\$247,080	\$318,600	\$79,650	\$26,550
	NORTHWESTERN INDIANA	\$893,400	\$1,496,738	\$603,338	\$1,412,628	\$1,903,644	\$475,911	\$158,637
	CENTURYTEL OF ODON	\$111,948	\$72,658	(\$39,290)	\$78,420	\$77,028	\$19,257	\$6,419
	PERRY-SPENCER RURAL	\$277,764	\$269,569	(\$8,195)	\$234,876	\$248,172	\$62,043	\$20,681
	COMM CORP OF S. IN	\$142,992	\$128,989	(\$14,003)	\$121,104	\$125,556	\$31,389	\$10,463
	PULASKI-WHITE RURAL	\$142,992	\$140,054	\$13,874	\$124,356	\$125,536 \$135,708	\$33,927	\$11,309
	ROCHESTER TEL CO	\$302,496	\$320,563	\$18,067	\$337,920	\$315,900	\$78,975	\$26,325
	S & W TEL CO	\$37,428	\$38,068	\$640	\$34,572	\$34,860	\$8,715	\$2,905
	SMITHVILLE TEL CO	\$714,828	\$761,160	\$46,332	\$526,848	\$579,936	\$144,984	\$48,328
	SE INDIANA RURAL	\$222,564	\$277,167	\$54,603	\$281,544	\$344,052	\$86,013	\$28,671
	SUNMAN TEL CO	\$324,852	\$318,305	(\$6,547)	\$293,532	\$315,900	\$78,975	\$26,325
	SWAYZEE TEL CO	\$78,372	\$72,452	(\$5,920)	\$69,000	\$72,624	\$18,156	\$6,052
320827	SWEETSER RURAL TEL	\$133,044	\$125,437	(\$7,607)	\$119,112	\$123,456	\$30,864	\$10,288
	FRONTIER-THORNTOWN	\$117,048	\$107,201	(\$9,847)	\$165,324	\$107,196	\$26,799	\$8,933
	TIPTON TEL CO	\$210,888	\$287,090	\$76,202	\$202,884	\$334,968	\$83,742	\$27,914
	TRI-COUNTY TEL CO	\$190,980	\$194,503	\$3,523	\$173,244	\$195,996	\$48,999	\$16,333
	UTC OF INDIANA	\$0	\$0	\$0	\$0	\$0	\$0	\$0
	WASHINGTON CTY RURAL	\$217,932	\$215,505	(\$2,427)	\$200,304	\$217,068	\$54,267	\$18,089
	WEST POINT TEL CO	\$70,296	\$45,020	(\$25,276)	\$44,640	\$45,480	\$11,370	\$3,790
	YEOMAN TEL CO. INC	\$76,188	\$84,102	\$7,914	\$78,360	\$85,284	\$21,321	\$7,107
	CONTEL SOUTH-GTE IN	\$313,968			\$328,560	\$348,228	\$87,057	\$29,019
			\$317,762	\$3,794				
325080	INDIANA BELL TEL CO	\$0	\$0	\$0	\$0	\$0	\$0	\$0
TOTAL	IOWA	\$46.040.006 l	¢4E 07E 0EE	(\$4.407.444)	£42.020.064	\$15,022,572	¢0.755.640	£4 0E4 004
		\$16,213,296	\$15,075,855	(\$1,137,441)	\$13,838,064		\$3,755,643	\$1,251,881
	AMANA COLONIES TEL	\$627,252	\$594,431	(\$32,821)	\$526,848	\$1,231,608	\$307,902	\$102,634
	ANDREW TEL CO INC	\$24,804	\$23,783	(\$1,021)	\$21,636	\$21,756	\$5,439	\$1,813
	ARCADIA TEL CO	\$25,044	\$23,314	(\$1,730)	\$20,844	\$21,972	\$5,493	\$1,831
	ATKINS TEL CO, INC	\$45,012	\$45,004	(\$8)	\$42,144	\$49,344	\$12,336	\$4,112
251105	AYRSHIRE FARMERS MUT				PO2 460	\$82,800	¢20 700	
		\$82,644	\$70,284	(\$12,360)	\$83,160		\$20,700	\$6,900
	ALPINE COMM.	\$682,344	\$364,819	(\$12,360) (\$317,525)	\$273,648	\$331,464	\$82,866	\$27,622
351106								
351106 351107	ALPINE COMM.	\$682,344	\$364,819	(\$317,525)	\$273,648	\$331,464	\$82,866	\$27,622
351106 351107 351108	ALPINE COMM. BALDWIN-NASHVILLE	\$682,344 \$23,508	\$364,819 \$21,773	(\$317,525) (\$1,735)	\$273,648 \$19,572	\$331,464 \$20,676	\$82,866 \$5,169	\$27,622 \$1,723
351106 351107 351108 351110	ALPINE COMM. BALDWIN-NASHVILLE BARNES CITY COOP	\$682,344 \$23,508 \$16,884	\$364,819 \$21,773 \$15,953	(\$317,525) (\$1,735) (\$931)	\$273,648 \$19,572 \$14,088	\$331,464 \$20,676 \$13,440	\$82,866 \$5,169 \$3,360	\$27,622 \$1,723 \$1,120
351106 351107 351108 351110 351112	ALPINE COMM. BALDWIN-NASHVILLE BARNES CITY COOP BERNARD TEL CO INC	\$682,344 \$23,508 \$16,884 \$29,844	\$364,819 \$21,773 \$15,953 \$35,398	(\$317,525) (\$1,735) (\$931) \$5,554	\$273,648 \$19,572 \$14,088 \$36,204	\$331,464 \$20,676 \$13,440 \$33,084	\$82,866 \$5,169 \$3,360 \$8,271	\$27,622 \$1,723 \$1,120 \$2,757 \$10,783
351106 351107 351108 351110 351112 351113	ALPINE COMM. BALDWIN-NASHVILLE BARNES CITY COOP BERNARD TEL CO INC BREDA TEL COOP	\$682,344 \$23,508 \$16,884 \$29,844 \$200,580 \$106,440	\$364,819 \$21,773 \$15,953 \$35,398 \$141,874 \$147,918	(\$317,525) (\$1,735) (\$931) \$5,554 (\$58,706) \$41,478	\$273,648 \$19,572 \$14,088 \$36,204 \$121,944 \$124,452	\$331,464 \$20,676 \$13,440 \$33,084 \$129,396 \$156,900	\$82,866 \$5,169 \$3,360 \$8,271 \$32,349 \$39,225	\$27,622 \$1,723 \$1,120 \$2,757 \$10,783 \$13,075
351106 351107 351108 351110 351112 351113 351114	ALPINE COMM. BALDWIN-NASHVILLE BARNES CITY COOP BERNARD TEL CO INC BREDA TEL COOP BROOKLYN MUTUAL TEL THE BURT TEL CO	\$682,344 \$23,508 \$16,884 \$29,844 \$200,580 \$106,440 \$34,008	\$364,819 \$21,773 \$15,953 \$35,398 \$141,874 \$147,918 \$31,555	(\$317,525) (\$1,735) (\$931) \$5,554 (\$58,706) \$41,478 (\$2,453)	\$273,648 \$19,572 \$14,088 \$36,204 \$121,944 \$124,452 \$29,520	\$331,464 \$20,676 \$13,440 \$33,084 \$129,396 \$156,900 \$29,808	\$82,866 \$5,169 \$3,360 \$8,271 \$32,349 \$39,225 \$7,452	\$27,622 \$1,723 \$1,120 \$2,757 \$10,783 \$13,075 \$2,484
351106 351107 351108 351110 351112 351113 351114 351115	ALPINE COMM. BALDWIN-NASHVILLE BARNES CITY COOP BERNARD TEL CO INC BREDA TEL COOP BROOKLYN MUTUAL TEL THE BURT TEL CO BUTLER-BREMER MUTUAL	\$682,344 \$23,508 \$16,884 \$29,844 \$200,580 \$106,440 \$34,008 \$147,096	\$364,819 \$21,773 \$15,953 \$35,398 \$141,874 \$147,918 \$31,555 \$125,699	(\$317,525) (\$1,735) (\$931) \$5,554 (\$58,706) \$41,478 (\$2,453) (\$21,397)	\$273,648 \$19,572 \$14,088 \$36,204 \$121,944 \$124,452 \$29,520 \$119,160	\$331,464 \$20,676 \$13,440 \$33,084 \$129,396 \$156,900 \$29,808 \$118,464	\$82,866 \$5,169 \$3,360 \$8,271 \$32,349 \$39,225 \$7,452 \$29,616	\$27,622 \$1,723 \$1,120 \$2,757 \$10,783 \$13,075 \$2,484 \$9,872
351106 351107 351108 351110 351112 351113 351114 351115 351118	ALPINE COMM. BALDWIN-NASHVILLE BARNES CITY COOP BERNARD TEL CO INC BREDA TEL COOP BROOKLYN MUTUAL TEL THE BURT TEL CO BUTLER-BREMER MUTUAL CASCADE TEL CO	\$682,344 \$23,508 \$16,884 \$29,844 \$200,580 \$106,440 \$34,008 \$147,096 \$103,116	\$364,819 \$21,773 \$15,953 \$35,938 \$141,874 \$147,918 \$31,555 \$125,699 \$91,897	(\$317,525) (\$1,735) (\$931) \$5,554 (\$58,706) \$41,478 (\$2,453) (\$21,397) (\$11,219)	\$273,648 \$19,572 \$14,088 \$36,204 \$121,944 \$124,452 \$29,520 \$119,160 \$89,088	\$331,464 \$20,676 \$13,440 \$33,084 \$129,396 \$156,900 \$29,808 \$118,464 \$92,064	\$82,866 \$5,169 \$3,360 \$8,271 \$32,349 \$39,225 \$7,452 \$29,616 \$23,016	\$27,622 \$1,723 \$1,120 \$2,757 \$10,783 \$13,075 \$2,484 \$9,872 \$7,672
351106 351107 351108 351110 351112 351113 351114 351115 351118 351119	ALPINE COMM. BALDWIN-NASHVILLE BARNES CITY COOP BERNARD TEL CO INC BREDA TEL COOP BROOKLYN MUTUAL TEL THE BURT TEL CO BUTLER-BREMER MUTUAL CASCADE TEL CO CASEY MUTUAL TEL CO	\$682,344 \$23,508 \$16,884 \$29,844 \$200,580 \$106,440 \$34,008 \$147,096 \$103,116 \$42,516	\$364,819 \$21,773 \$15,953 \$35,398 \$141,874 \$147,918 \$31,555 \$125,699 \$91,897 \$36,009	(\$317,525) (\$1,735) (\$931) \$5,554 (\$58,706) \$41,478 (\$2,453) (\$21,397) (\$11,219) (\$6,507)	\$273,648 \$19,572 \$14,088 \$36,204 \$121,944 \$124,452 \$29,520 \$119,160 \$89,088 \$34,740	\$331,464 \$20,676 \$13,440 \$33,084 \$129,396 \$156,900 \$29,808 \$118,464 \$92,064 \$36,048	\$82,866 \$5,169 \$3,360 \$8,271 \$32,349 \$39,225 \$7,452 \$29,616 \$23,016 \$9,012	\$27,622 \$1,723 \$1,120 \$2,757 \$10,783 \$13,075 \$2,484 \$9,872 \$7,672 \$3,004
351106 351107 351108 351110 351112 351113 351114 351115 351118 351119 351121	ALPINE COMM. BALDWIN-NASHVILLE BARNES CITY COOP BERNARD TEL CO INC BREDA TEL COOP BROOKLYN MUTUAL TEL THE BURT TEL CO BUTLER-BREMER MUTUAL CASCADE TEL CO CASEY MUTUAL TEL CO CENTER JUNCTION TEL	\$682,344 \$23,508 \$16,884 \$29,844 \$200,580 \$106,440 \$34,008 \$147,096 \$103,116 \$42,516 \$15,528	\$364,819 \$21,773 \$15,953 \$35,398 \$141,874 \$147,918 \$31,555 \$125,699 \$91,897 \$36,009 \$14,477	(\$317,525) (\$1,735) (\$931) \$5,554 (\$58,706) \$41,478 (\$2,453) (\$21,397) (\$11,219) (\$6,507) (\$1,051)	\$273,648 \$19,572 \$14,088 \$36,204 \$121,944 \$124,452 \$29,520 \$119,160 \$89,088 \$34,740 \$12,276	\$331,464 \$20,676 \$13,440 \$33,084 \$129,396 \$156,900 \$29,808 \$118,464 \$92,064 \$36,048 \$11,784	\$82,866 \$5,169 \$3,360 \$8,271 \$32,349 \$39,225 \$7,452 \$29,616 \$23,016 \$9,012 \$2,946	\$27,622 \$1,723 \$1,120 \$2,757 \$10,783 \$13,075 \$2,484 \$9,872 \$7,672 \$3,004 \$982
351106 351107 351108 351110 351112 351113 351114 351115 351118 351119 351121 351121	ALPINE COMM. BALDWIN-NASHVILLE BARNES CITY COOP BERNARD TEL CO INC BREDA TEL COOP BROOKLYN MUTUAL TEL THE BURT TEL CO BUTLER-BREMER MUTUAL CASCADE TEL CO CASEY MUTUAL TEL CO CENTER JUNCTION TEL CENTRAL SCOTT TEL CO	\$682,344 \$23,508 \$16,884 \$29,844 \$200,580 \$106,440 \$34,008 \$147,096 \$103,116 \$42,516 \$15,528 \$378,348	\$364,819 \$21,773 \$15,953 \$35,398 \$141,874 \$147,918 \$31,555 \$125,699 \$91,897 \$36,009 \$14,477 \$346,290	(\$317,525) (\$1,735) (\$931) \$5,554 (\$58,706) \$41,478 (\$2,453) (\$21,397) (\$11,219) (\$6,507) (\$1,051) (\$32,058)	\$273,648 \$19,572 \$14,088 \$36,204 \$121,944 \$124,452 \$29,520 \$119,160 \$89,088 \$34,740 \$12,276 \$335,952	\$331,464 \$20,676 \$13,440 \$33,084 \$129,396 \$156,900 \$29,808 \$118,464 \$92,064 \$36,048 \$11,784 \$332,340	\$82,866 \$5,169 \$3,360 \$8,271 \$32,349 \$39,225 \$7,452 \$29,616 \$23,016 \$9,012 \$2,946 \$83,085	\$27,622 \$1,723 \$1,120 \$2,757 \$10,783 \$13,075 \$2,484 \$9,872 \$7,672 \$3,004 \$982 \$27,695
351106 351107 351108 351110 351112 351113 351114 351115 351118 351119 351121 351125 351126	ALPINE COMM. BALDWIN-NASHVILLE BARNES CITY COOP BERNARD TEL CO INC BREDA TEL COOP BROOKLYN MUTUAL TEL THE BURT TEL CO BUTLER-BREMER MUTUAL CASCADE TEL CO CASEY MUTUAL TEL CO CENTER JUNCTION TEL CENTRAL SCOTT TEL CO CENTURYTEL-CHESTER	\$682,344 \$23,508 \$16,884 \$29,844 \$200,580 \$106,440 \$34,008 \$147,096 \$103,116 \$42,516 \$15,528 \$378,348 \$46,476	\$364,819 \$21,773 \$15,953 \$35,398 \$141,874 \$147,918 \$31,555 \$125,699 \$91,897 \$36,009 \$14,477 \$346,290 \$50,732	(\$317,525) (\$1,735) (\$931) \$5,554 (\$58,706) \$41,478 (\$2,453) (\$21,397) (\$11,219) (\$6,507) (\$1,051) (\$32,058) \$4,256	\$273,648 \$19,572 \$14,088 \$36,204 \$121,944 \$124,452 \$29,520 \$119,160 \$89,088 \$34,740 \$12,276 \$335,952 \$24,636	\$331,464 \$20,676 \$13,440 \$33,084 \$129,396 \$156,900 \$29,808 \$118,464 \$92,064 \$36,048 \$11,784 \$332,340 \$33,264	\$82,866 \$5,169 \$3,360 \$8,271 \$32,349 \$39,225 \$7,452 \$29,616 \$23,016 \$9,012 \$2,946 \$83,085 \$8,316	\$27,622 \$1,723 \$1,120 \$2,757 \$10,783 \$13,075 \$2,484 \$9,872 \$7,672 \$3,004 \$982 \$27,695 \$2,772
351106 351107 351108 351110 351112 351113 351114 351115 351118 351119 351121 351125 351126 351127	ALPINE COMM. BALDWIN-NASHVILLE BARNES CITY COOP BERNARD TEL CO INC BREDA TEL COOP BROOKLYN MUTUAL TEL THE BURT TEL CO BUTLER-BREMER MUTUAL CASCADE TEL CO CASEY MUTUAL TEL CO CENTER JUNCTION TEL CENTRAL SCOTT TEL CO CENTURYTEL-CHESTER FRONTIER OF IOWA	\$682,344 \$23,508 \$16,884 \$29,844 \$200,580 \$106,440 \$34,008 \$147,096 \$103,116 \$42,516 \$15,528 \$378,348 \$46,476	\$364,819 \$21,773 \$15,953 \$35,398 \$141,874 \$147,918 \$31,555 \$125,699 \$91,897 \$36,009 \$14,477 \$346,290 \$50,732 \$0	(\$317,525) (\$1,735) (\$931) \$5,554 (\$58,706) \$41,478 (\$2,453) (\$21,397) (\$11,219) (\$6,507) (\$1,051) (\$32,058) \$4,256	\$273,648 \$19,572 \$14,088 \$36,204 \$121,944 \$124,452 \$29,520 \$119,160 \$89,088 \$34,740 \$12,276 \$335,952 \$24,636 \$0	\$331,464 \$20,676 \$13,440 \$33,084 \$129,396 \$156,900 \$29,808 \$118,464 \$92,064 \$36,048 \$11,784 \$332,340 \$33,264	\$82,866 \$5,169 \$3,360 \$8,271 \$32,349 \$39,225 \$7,452 \$29,616 \$23,016 \$9,012 \$2,946 \$83,085 \$8,316 \$0	\$27,622 \$1,723 \$1,120 \$2,757 \$10,783 \$13,075 \$2,484 \$9,872 \$7,672 \$3,004 \$982 \$27,695 \$2,772
351106 351107 351108 351110 351112 351113 351114 351115 351118 351119 351121 351125 351126 351126 351127 351129	ALPINE COMM. BALDWIN-NASHVILLE BARNES CITY COOP BERNARD TEL CO INC BREDA TEL COOP BROOKLYN MUTUAL TEL THE BURT TEL CO BUTLER-BREMER MUTUAL CASCADE TEL CO CASEY MUTUAL TEL CO CENTER JUNCTION TEL CENTRAL SCOTT TEL CO CENTURYTEL-CHESTER FRONTIER OF IOWA THE CITIZENS MUTUAL	\$682,344 \$23,508 \$16,884 \$29,844 \$200,580 \$106,440 \$34,008 \$147,096 \$103,116 \$42,516 \$15,528 \$378,348 \$46,476 \$0 \$286,164	\$364,819 \$21,773 \$15,953 \$35,398 \$141,874 \$147,918 \$31,555 \$125,699 \$91,897 \$36,009 \$14,477 \$346,209 \$50,732 \$0 \$281,678	(\$317,525) (\$1,735) (\$931) \$5,554 (\$58,706) \$41,478 (\$2,453) (\$21,397) (\$11,219) (\$6,507) (\$1,051) (\$32,058) \$4,256 \$0 (\$4,486)	\$273,648 \$19,572 \$14,088 \$36,204 \$121,944 \$124,452 \$29,520 \$119,160 \$89,088 \$34,740 \$12,276 \$335,952 \$24,636 \$0 \$274,200	\$331,464 \$20,676 \$13,440 \$33,084 \$129,396 \$156,900 \$29,808 \$118,464 \$92,064 \$36,048 \$11,784 \$332,340 \$33,264 \$0 \$212,844	\$82,866 \$5,169 \$3,360 \$8,271 \$32,349 \$39,225 \$7,452 \$29,616 \$23,016 \$9,012 \$2,946 \$83,085 \$8,316 \$0 \$53,211	\$27,622 \$1,723 \$1,120 \$2,757 \$10,783 \$13,075 \$2,484 \$9,872 \$7,672 \$3,004 \$982 \$27,695 \$2,772 \$0 \$17,737
351106 351107 351108 351110 351112 351113 351114 351115 351118 351119 351121 351126 351126 351127 351127 351129 351130	ALPINE COMM. BALDWIN-NASHVILLE BARNES CITY COOP BERNARD TEL CO INC BREDA TEL COOP BROOKLYN MUTUAL TEL THE BURT TEL CO BUTLER-BREMER MUTUAL CASCADE TEL CO CENTER JUNCTION TEL CENTRAL SCOTT TEL CO CENTURYTEL-CHESTER FRONTIER OF IOWA THE CITIZENS MUTUAL CLARENCE TEL CO	\$682,344 \$23,508 \$16,884 \$29,844 \$200,580 \$106,440 \$34,008 \$147,096 \$103,116 \$42,516 \$15,528 \$378,348 \$46,476 \$0 \$286,164 \$55,944	\$364,819 \$21,773 \$15,953 \$35,398 \$141,874 \$147,918 \$31,555 \$125,699 \$91,897 \$36,009 \$14,477 \$346,290 \$50,732 \$0 \$281,678 \$51,885	(\$317,525) (\$1,735) (\$931) \$5,554 (\$58,706) \$41,478 (\$2,453) (\$21,937) (\$11,219) (\$6,507) (\$1,051) (\$32,058) \$4,256 \$0 (\$4,486) (\$4,059)	\$273,648 \$19,572 \$14,088 \$36,204 \$121,944 \$124,452 \$29,520 \$119,160 \$89,088 \$34,740 \$12,276 \$335,952 \$24,636 \$0 \$274,200 \$49,032	\$331,464 \$20,676 \$13,440 \$33,084 \$129,396 \$156,900 \$29,808 \$118,464 \$92,064 \$36,048 \$11,784 \$332,340 \$33,264 \$30,048 \$11,784 \$32,240 \$31,264 \$31,264	\$82,866 \$5,169 \$3,360 \$8,271 \$32,349 \$39,225 \$7,452 \$29,616 \$23,016 \$9,012 \$2,946 \$83,085 \$8,316 \$0 \$53,211 \$13,278	\$27,622 \$1,723 \$1,120 \$2,757 \$10,783 \$13,075 \$2,484 \$9,872 \$7,672 \$3,004 \$982 \$27,695 \$2,772 \$3,072 \$17,737
351106 351107 351108 351110 351112 351113 351114 351115 351118 351119 351121 351125 351126 351127 351129 351130 351132	ALPINE COMM. BALDWIN-NASHVILLE BARNES CITY COOP BERNARD TEL CO INC BREDA TEL COOP BROOKLYN MUTUAL TEL THE BURT TEL CO BUTLER-BREMER MUTUAL CASCADE TEL CO CASEY MUTUAL TEL CO CENTER JUNCTION TEL CENTRAL SCOTT TEL CO CENTURYTEL-CHESTER FRONTIER OF IOWA THE CITIZENS MUTUAL CLARENCE TEL CO CLEAR LAKE INDEPEND	\$682,344 \$23,508 \$16,884 \$29,844 \$200,580 \$106,440 \$34,008 \$147,096 \$103,116 \$42,516 \$15,528 \$378,348 \$46,476 \$0 \$286,164 \$55,944 \$269,868	\$364,819 \$21,773 \$15,953 \$35,398 \$141,874 \$147,918 \$31,555 \$125,699 \$91,897 \$36,009 \$14,477 \$346,290 \$50,732 \$50 \$281,678 \$51,885 \$274,383	(\$317,525) (\$1,735) (\$931) \$5,554 (\$58,706) \$41,478 (\$2,453) (\$21,397) (\$11,219) (\$6,507) (\$1,051) (\$32,058) \$4,256 \$0 (\$4,486) (\$4,059) \$4,515	\$273,648 \$19,572 \$14,088 \$36,204 \$121,944 \$124,452 \$29,520 \$119,160 \$89,088 \$34,740 \$12,276 \$335,952 \$24,636 \$0 \$274,200 \$49,032 \$270,468	\$331,464 \$20,676 \$13,440 \$33,084 \$129,396 \$156,900 \$29,808 \$118,464 \$92,064 \$36,048 \$11,784 \$332,340 \$33,264 \$53,112 \$268,524	\$82,866 \$5,169 \$3,360 \$8,271 \$32,349 \$39,225 \$7,452 \$29,616 \$23,016 \$9,012 \$2,946 \$83,085 \$8,316 \$53,211 \$13,278 \$67,131	\$27,622 \$1,723 \$1,120 \$2,757 \$10,783 \$13,075 \$2,484 \$9,872 \$7,672 \$3,004 \$982 \$27,695 \$2,772 \$3,004 \$17,737 \$4,426 \$22,377
351106 351107 351108 351110 351112 351113 351114 351118 351119 351121 351125 351126 351127 351129 351129 351130 351130	ALPINE COMM. BALDWIN-NASHVILLE BARNES CITY COOP BERNARD TEL CO INC BREDA TEL COOP BROOKLYN MUTUAL TEL THE BURT TEL CO BUTLER-BREMER MUTUAL CASCADE TEL CO CASEY MUTUAL TEL CO CENTER JUNCTION TEL CENTRAL SCOTT TEL CO CENTURYTEL-CHESTER FRONTIER OF IOWA THE CITIZENS MUTUAL CLARENCE TEL CO CLEAR LAKE INDEPEND C-M-L TEL COOP ASSN	\$682,344 \$23,508 \$16,884 \$29,844 \$200,580 \$106,440 \$34,008 \$147,096 \$103,116 \$42,516 \$15,528 \$378,348 \$46,476 \$0 \$286,164 \$55,944 \$269,868 \$85,332	\$364,819 \$21,773 \$15,953 \$35,398 \$141,874 \$147,918 \$31,555 \$125,699 \$91,897 \$36,009 \$14,477 \$346,290 \$50,732 \$0 \$281,678 \$51,885 \$274,383 \$79,641	(\$317,525) (\$1,735) (\$931) \$5,554 (\$58,706) \$41,478 (\$2,453) (\$21,397) (\$11,219) (\$6,507) (\$1,051) (\$32,058) \$4,256 \$0 (\$4,486) (\$4,059) \$4,515 (\$5,691)	\$273,648 \$19,572 \$14,088 \$36,204 \$121,944 \$124,452 \$29,520 \$119,160 \$89,088 \$34,740 \$12,276 \$335,952 \$24,636 \$0 \$274,200 \$49,032 \$270,468 \$70,128	\$331,464 \$20,676 \$13,440 \$33,084 \$129,396 \$156,900 \$29,808 \$118,464 \$36,048 \$11,784 \$332,340 \$33,264 \$53,112 \$268,524 \$69,936	\$82,866 \$5,169 \$3,360 \$8,271 \$32,349 \$39,225 \$7,452 \$29,616 \$23,016 \$9,012 \$2,946 \$83,085 \$8,316 \$0 \$53,211 \$13,278 \$67,131	\$27,622 \$1,723 \$1,120 \$2,757 \$10,783 \$13,075 \$2,484 \$9,872 \$7,672 \$3,004 \$982 \$27,695 \$2,772 \$0 \$17,737 \$4,426 \$22,377 \$5,828
351106 351107 351108 351110 351112 351113 351114 351115 351119 351121 351125 351126 351127 351129 351130 351132 351132	ALPINE COMM. BALDWIN-NASHVILLE BARNES CITY COOP BERNARD TEL CO INC BREDA TEL COOP BROOKLYN MUTUAL TEL THE BURT TEL CO BUTLER-BREMER MUTUAL CASCADE TEL CO CASEY MUTUAL TEL CO CENTER JUNCTION TEL CENTRAL SCOTT TEL CO CENTURYTEL-CHESTER FRONTIER OF IOWA THE CITIZENS MUTUAL CLARENCE TEL CO CLEAR LAKE INDEPEND C-M-L TEL COOP ASSN COLO TEL CO	\$682,344 \$23,508 \$16,884 \$29,844 \$200,580 \$106,440 \$34,008 \$147,096 \$103,116 \$42,516 \$15,528 \$378,348 \$46,476 \$0 \$286,164 \$55,944 \$269,868 \$85,332 \$46,560	\$364,819 \$21,773 \$15,953 \$35,398 \$141,874 \$147,918 \$31,555 \$125,699 \$91,897 \$36,009 \$14,477 \$346,299 \$50,732 \$0 \$281,678 \$51,885 \$274,383 \$79,641 \$44,629	(\$317,525) (\$1,735) (\$931) \$5,554 (\$58,706) \$41,478 (\$2,453) (\$21,397) (\$11,219) (\$6,507) (\$1,051) (\$32,058) \$4,256 \$0 (\$4,486) (\$4,059) \$4,515 (\$5,691) (\$1,931)	\$273,648 \$19,572 \$14,088 \$36,204 \$121,944 \$124,452 \$29,520 \$119,160 \$89,088 \$34,740 \$12,276 \$335,952 \$24,636 \$0 \$274,200 \$49,032 \$270,468 \$70,128 \$41,376	\$331,464 \$20,676 \$13,440 \$33,084 \$129,396 \$156,900 \$29,808 \$118,464 \$92,064 \$36,048 \$11,784 \$332,340 \$33,264 \$53,112 \$268,524 \$69,936 \$45,312	\$82,866 \$5,169 \$3,360 \$8,271 \$32,349 \$39,225 \$7,452 \$29,616 \$23,016 \$9,012 \$2,946 \$83,085 \$8,316 \$0 \$53,211 \$13,278 \$67,131 \$17,484 \$11,328	\$27,622 \$1,723 \$1,120 \$2,757 \$10,783 \$13,075 \$2,484 \$9,872 \$7,672 \$3,004 \$982 \$27,695 \$2,772 \$0 \$17,737 \$4,426 \$22,377 \$5,828 \$3,776
351106 351107 351108 351110 351112 351113 351114 351115 351119 351121 351125 351126 351127 351129 351130 351132 351133 351133	ALPINE COMM. BALDWIN-NASHVILLE BARNES CITY COOP BERNARD TEL CO INC BREDA TEL COOP BROOKLYN MUTUAL TEL THE BURT TEL CO BUTLER-BREMER MUTUAL CASCADE TEL CO CASEY MUTUAL TEL CO CENTER JUNCTION TEL CENTRAL SCOTT TEL CO CENTURYTEL-CHESTER FRONTIER OF IOWA THE CITIZENS MUTUAL CLARENCE TEL CO CLEAR LAKE INDEPEND C-M-L TEL COOP ASSN COLO TEL CO COON CREEK TEL CO	\$682,344 \$23,508 \$16,884 \$29,844 \$200,580 \$106,440 \$34,008 \$147,096 \$103,116 \$42,516 \$15,528 \$378,348 \$46,476 \$0 \$286,164 \$55,944 \$269,868 \$85,332 \$46,560 \$38,604	\$364,819 \$21,773 \$15,953 \$35,398 \$141,874 \$147,918 \$31,555 \$125,699 \$91,897 \$36,009 \$14,477 \$346,290 \$50,732 \$0 \$281,678 \$51,885 \$274,383 \$79,641 \$44,629 \$37,304	(\$317,525) (\$1,735) (\$931) \$5,554 (\$58,706) \$41,478 (\$2,453) (\$21,397) (\$11,219) (\$6,507) (\$1,051) (\$32,058) \$4,256 \$0 (\$4,486) (\$4,059) \$4,515 (\$5,691) (\$1,931) (\$1,300)	\$273,648 \$19,572 \$14,088 \$36,204 \$121,944 \$124,452 \$29,520 \$119,160 \$89,088 \$34,740 \$12,276 \$335,952 \$24,636 \$0 \$274,200 \$49,032 \$270,468 \$70,128 \$41,376 \$32,976	\$331,464 \$20,676 \$13,440 \$33,084 \$129,396 \$156,900 \$29,808 \$118,464 \$92,064 \$332,340 \$332,340 \$33,264 \$53,112 \$268,524 \$69,936 \$45,312 \$38,772	\$82,866 \$5,169 \$3,360 \$8,271 \$32,349 \$39,225 \$7,452 \$29,616 \$23,016 \$9,012 \$2,946 \$83,085 \$8,316 \$0 \$53,211 \$13,278 \$67,131 \$17,484 \$11,328 \$9,693	\$27,622 \$1,723 \$1,120 \$2,757 \$10,783 \$13,075 \$2,484 \$9,872 \$7,672 \$3,004 \$982 \$27,695 \$2,772 \$0 \$17,737 \$4,426 \$22,377 \$5,828 \$3,776 \$3,231
351106 351107 351108 351110 351112 351113 351114 351115 351118 351119 351121 351125 351126 351127 351129 351130 351132 351133 351134 351134	ALPINE COMM. BALDWIN-NASHVILLE BARNES CITY COOP BERNARD TEL CO INC BREDA TEL COOP BROOKLYN MUTUAL TEL THE BURT TEL CO BUTLER-BREMER MUTUAL CASCADE TEL CO CASEY MUTUAL TEL CO CENTER JUNCTION TEL CENTRAL SCOTT TEL CO CENTURYTEL-CHESTER FRONTIER OF IOWA THE CITIZENS MUTUAL CLARENCE TEL CO CLEAR LAKE INDEPEND C-M-L TEL COOP ASSN COLO TEL CO COON CREEK TEL CO COON CREEK TEL CO	\$682,344 \$23,508 \$16,884 \$29,844 \$200,580 \$106,440 \$34,008 \$147,096 \$103,116 \$42,516 \$15,528 \$378,348 \$46,476 \$0 \$286,164 \$55,944 \$269,868 \$85,332 \$46,560 \$38,604 \$47,052	\$364,819 \$21,773 \$15,953 \$35,398 \$141,874 \$147,918 \$31,555 \$125,699 \$91,897 \$36,009 \$14,477 \$346,290 \$50,732 \$0 \$281,678 \$51,885 \$274,383 \$79,641 \$44,629 \$37,304 \$46,389	(\$317,525) (\$1,735) (\$931) \$5,554 (\$58,706) \$41,478 (\$2,453) (\$21,397) (\$11,219) (\$6,507) (\$1,051) (\$32,058) \$4,256 \$0 (\$4,466) (\$4,059) \$4,515 (\$5,691) (\$1,300) (\$6,501) (\$1,300) (\$6,501)	\$273,648 \$19,572 \$14,088 \$36,204 \$121,944 \$124,452 \$29,520 \$119,160 \$89,088 \$34,740 \$12,276 \$335,952 \$24,636 \$0 \$274,200 \$49,032 \$270,468 \$70,128 \$41,376 \$32,976 \$41,196	\$331,464 \$20,676 \$13,440 \$33,084 \$129,396 \$156,900 \$29,808 \$118,464 \$92,064 \$36,048 \$11,784 \$332,340 \$33,264 \$53,112 \$268,524 \$69,936 \$45,312 \$38,772 \$42,456	\$82,866 \$5,169 \$3,360 \$8,271 \$32,349 \$39,225 \$7,452 \$29,616 \$23,016 \$9,012 \$2,946 \$83,085 \$8,316 \$0 \$53,211 \$13,278 \$67,131 \$17,484 \$11,328 \$9,693 \$10,614	\$27,622 \$1,723 \$1,120 \$2,757 \$10,783 \$13,075 \$2,484 \$9,872 \$7,672 \$3,004 \$982 \$27,695 \$2,772 \$17,737 \$4,426 \$22,377 \$5,828 \$3,776 \$3,231
351106 351107 351108 351110 351112 351113 351114 351115 351118 351119 351121 351126 351127 351129 351130 351132 351133 351134 351137 351137	ALPINE COMM. BALDWIN-NASHVILLE BARNES CITY COOP BERNARD TEL CO INC BREDA TEL COOP BROOKLYN MUTUAL TEL THE BURT TEL CO BUTLER-BREMER MUTUAL CASCADE TEL CO CASEY MUTUAL TEL CO CENTER JUNCTION TEL CENTRAL SCOTT TEL CO CENTURYTEL-CHESTER FRONTIER OF IOWA THE CITIZENS MUTUAL CLARENCE TEL CO CLEAR LAKE INDEPEND C-M-L TEL COOP ASSN COLO TEL CO COON CREEK TEL CO COON VALLEY COOP TEL COOPERATIVE TEL CO	\$682,344 \$23,508 \$16,884 \$29,844 \$200,580 \$106,440 \$34,008 \$147,096 \$103,116 \$42,516 \$15,528 \$378,348 \$46,476 \$0 \$286,164 \$55,944 \$269,868 \$85,332 \$46,560 \$38,604 \$47,052 \$135,240	\$364,819 \$21,773 \$15,953 \$35,398 \$141,874 \$147,918 \$31,555 \$125,699 \$91,897 \$36,009 \$14,477 \$346,290 \$50,732 \$50 \$281,678 \$51,885 \$274,383 \$79,641 \$44,629 \$37,304 \$46,389 \$119,897	(\$317,525) (\$1,735) (\$931) \$5,554 (\$58,706) \$41,478 (\$2,453) (\$21,397) (\$1,219) (\$6,507) (\$1,051) (\$32,058) \$4,256 \$0 (\$4,486) (\$4,059) \$4,515 (\$5,691) (\$1,931) (\$1,931) (\$1,300) (\$663) (\$15,343)	\$273,648 \$19,572 \$14,088 \$36,204 \$121,944 \$124,452 \$29,520 \$119,160 \$89,088 \$34,740 \$12,276 \$335,952 \$24,636 \$0 \$274,200 \$49,032 \$270,468 \$70,128 \$41,376 \$32,976 \$41,196 \$113,700	\$331,464 \$20,676 \$13,440 \$33,084 \$129,396 \$156,900 \$29,808 \$118,464 \$92,064 \$36,048 \$11,784 \$332,340 \$33,264 \$53,112 \$268,524 \$69,936 \$45,312 \$38,772 \$42,456 \$112,800	\$82,866 \$5,169 \$3,360 \$8,271 \$32,349 \$39,225 \$7,452 \$29,616 \$23,016 \$9,012 \$2,946 \$83,085 \$8,316 \$60 \$53,211 \$13,278 \$67,131 \$17,484 \$11,328 \$9,693 \$10,614 \$28,200	\$27,622 \$1,723 \$1,120 \$2,757 \$10,783 \$13,075 \$2,484 \$9,872 \$7,672 \$3,004 \$982 \$27,695 \$2,772 \$0 \$17,737 \$4,426 \$22,377 \$5,828 \$3,776 \$3,231 \$3,538
351106 351107 351108 351110 351112 351113 351114 351115 351118 351119 351121 351126 351127 351129 351130 351132 351133 351134 351137 351137	ALPINE COMM. BALDWIN-NASHVILLE BARNES CITY COOP BERNARD TEL CO INC BREDA TEL COOP BROOKLYN MUTUAL TEL THE BURT TEL CO BUTLER-BREMER MUTUAL CASCADE TEL CO CASEY MUTUAL TEL CO CENTER JUNCTION TEL CENTRAL SCOTT TEL CO CENTURYTEL-CHESTER FRONTIER OF IOWA THE CITIZENS MUTUAL CLARENCE TEL CO CLEAR LAKE INDEPEND C-M-L TEL COOP ASSN COLO TEL CO COON CREEK TEL CO COON CREEK TEL CO	\$682,344 \$23,508 \$16,884 \$29,844 \$200,580 \$106,440 \$34,008 \$147,096 \$103,116 \$42,516 \$15,528 \$378,348 \$46,476 \$0 \$286,164 \$55,944 \$269,868 \$85,332 \$46,560 \$38,604 \$47,052	\$364,819 \$21,773 \$15,953 \$35,398 \$141,874 \$147,918 \$31,555 \$125,699 \$91,897 \$36,009 \$14,477 \$346,290 \$50,732 \$0 \$281,678 \$51,885 \$274,383 \$79,641 \$44,629 \$37,304 \$46,389	(\$317,525) (\$1,735) (\$931) \$5,554 (\$58,706) \$41,478 (\$2,453) (\$21,397) (\$11,219) (\$6,507) (\$1,051) (\$32,058) \$4,256 \$0 (\$4,466) (\$4,059) \$4,515 (\$5,691) (\$1,300) (\$6,501) (\$1,300) (\$6,501)	\$273,648 \$19,572 \$14,088 \$36,204 \$121,944 \$124,452 \$29,520 \$119,160 \$89,088 \$34,740 \$12,276 \$335,952 \$24,636 \$0 \$274,200 \$49,032 \$270,468 \$70,128 \$41,376 \$32,976 \$41,196	\$331,464 \$20,676 \$13,440 \$33,084 \$129,396 \$156,900 \$29,808 \$118,464 \$92,064 \$36,048 \$11,784 \$332,340 \$33,264 \$53,112 \$268,524 \$69,936 \$45,312 \$38,772 \$42,456	\$82,866 \$5,169 \$3,360 \$8,271 \$32,349 \$39,225 \$7,452 \$29,616 \$23,016 \$9,012 \$2,946 \$83,085 \$8,316 \$0 \$53,211 \$13,278 \$67,131 \$17,484 \$11,328 \$9,693 \$10,614	\$27,622 \$1,723 \$1,120 \$2,757 \$10,783 \$13,075 \$2,484 \$9,872 \$7,672 \$3,004 \$982 \$27,695 \$2,772 \$17,737 \$4,426 \$22,377 \$5,828 \$3,776 \$3,231
351106 351107 351108 351110 351112 351113 351114 351115 351119 351121 351125 351126 351127 351129 351130 351132 351133 351134 351136 351137 351137 351137	ALPINE COMM. BALDWIN-NASHVILLE BARNES CITY COOP BERNARD TEL CO INC BREDA TEL COOP BROOKLYN MUTUAL TEL THE BURT TEL CO BUTLER-BREMER MUTUAL CASCADE TEL CO CASEY MUTUAL TEL CO CENTER JUNCTION TEL CENTRAL SCOTT TEL CO CENTURYTEL-CHESTER FRONTIER OF IOWA THE CITIZENS MUTUAL CLARENCE TEL CO CLEAR LAKE INDEPEND C-M-L TEL COOP ASSN COLO TEL CO COON CREEK TEL CO COON VALLEY COOP TEL COOPERATIVE TEL CO	\$682,344 \$23,508 \$16,884 \$29,844 \$200,580 \$106,440 \$34,008 \$147,096 \$103,116 \$42,516 \$15,528 \$378,348 \$46,476 \$0 \$286,164 \$55,944 \$269,868 \$85,332 \$46,560 \$38,604 \$47,052 \$135,240	\$364,819 \$21,773 \$15,953 \$35,398 \$141,874 \$147,918 \$31,555 \$125,699 \$91,897 \$36,009 \$14,477 \$346,290 \$50,732 \$50 \$281,678 \$51,885 \$274,383 \$79,641 \$44,629 \$37,304 \$46,389 \$119,897	(\$317,525) (\$1,735) (\$931) \$5,554 (\$58,706) \$41,478 (\$2,453) (\$21,397) (\$1,219) (\$6,507) (\$1,051) (\$32,058) \$4,256 \$0 (\$4,486) (\$4,059) \$4,515 (\$5,691) (\$1,931) (\$1,931) (\$1,300) (\$663) (\$15,343)	\$273,648 \$19,572 \$14,088 \$36,204 \$121,944 \$124,452 \$29,520 \$119,160 \$89,088 \$34,740 \$12,276 \$335,952 \$24,636 \$0 \$274,200 \$49,032 \$270,468 \$70,128 \$41,376 \$32,976 \$41,196 \$113,700	\$331,464 \$20,676 \$13,440 \$33,084 \$129,396 \$156,900 \$29,808 \$118,464 \$92,064 \$36,048 \$11,784 \$332,340 \$33,264 \$53,112 \$268,524 \$69,936 \$45,312 \$38,772 \$42,456 \$112,800	\$82,866 \$5,169 \$3,360 \$8,271 \$32,349 \$39,225 \$7,452 \$29,616 \$23,016 \$9,012 \$2,946 \$83,085 \$8,316 \$60 \$53,211 \$13,278 \$67,131 \$17,484 \$11,328 \$9,693 \$10,614 \$28,200	\$27,622 \$1,723 \$1,120 \$2,757 \$10,783 \$13,075 \$2,484 \$9,872 \$7,672 \$3,004 \$982 \$27,695 \$2,772 \$0 \$17,737 \$4,426 \$22,377 \$5,828 \$3,776 \$3,231 \$3,538
351106 351107 351108 351110 351112 351113 351114 351115 351119 351121 351125 351126 351127 351129 351130 351132 351133 351134 351136 351137 351139 351139 351139 351141 351146	ALPINE COMM. BALDWIN-NASHVILLE BARNES CITY COOP BERNARD TEL CO INC BREDA TEL COOP BROOKLYN MUTUAL TEL THE BURT TEL CO BUTLER-BREMER MUTUAL CASCADE TEL CO CASEY MUTUAL TEL CO CENTER JUNCTION TEL CENTRAL SCOTT TEL CO CENTURYTEL-CHESTER FRONTIER OF IOWA THE CITIZENS MUTUAL CLARENCE TEL CO CLEAR LAKE INDEPEND C-M-L TEL COOP ASSN COLO TEL CO COON VALLEY COOP TEL COOPERATIVE TEL CO COON BELT TEL CO CORN BELT TEL CO	\$682,344 \$23,508 \$16,884 \$29,844 \$200,580 \$106,440 \$34,008 \$147,096 \$103,116 \$42,516 \$15,528 \$378,348 \$46,476 \$0 \$286,164 \$55,944 \$269,868 \$85,332 \$46,560 \$38,604 \$47,052 \$135,240 \$54,420	\$364,819 \$21,773 \$15,953 \$35,398 \$141,874 \$147,918 \$31,555 \$125,699 \$91,897 \$36,009 \$14,477 \$346,290 \$50,732 \$0 \$281,678 \$51,885 \$274,383 \$77,641 \$44,629 \$37,304 \$46,389 \$119,897 \$47,718	(\$317,525) (\$1,735) (\$931) \$5,554 (\$58,706) \$41,478 (\$2,453) (\$21,397) (\$11,051) (\$32,058) \$4,256 \$0 (\$4,486) (\$4,059) \$4,515 (\$5,691) (\$1,300) (\$683) (\$1,300) (\$683) (\$1,300) (\$6702)	\$273,648 \$19,572 \$14,088 \$36,204 \$121,944 \$124,452 \$29,520 \$119,160 \$89,088 \$34,740 \$12,276 \$335,952 \$24,636 \$0 \$274,200 \$49,032 \$270,468 \$70,128 \$41,376 \$32,976 \$41,196 \$113,700 \$47,496	\$331,464 \$20,676 \$13,440 \$33,084 \$129,396 \$156,900 \$29,808 \$118,464 \$92,064 \$36,048 \$11,784 \$332,340 \$33,264 \$53,112 \$268,524 \$69,936 \$45,312 \$38,772 \$42,456 \$112,800 \$49,152	\$82,866 \$5,169 \$3,360 \$8,271 \$32,349 \$39,225 \$7,452 \$29,616 \$23,016 \$9,012 \$2,946 \$83,085 \$8,316 \$0 \$53,211 \$13,278 \$67,131 \$17,484 \$11,328 \$9,693 \$10,614 \$28,200 \$12,288	\$27,622 \$1,723 \$1,120 \$2,757 \$10,783 \$13,075 \$2,484 \$9,872 \$7,672 \$3,004 \$982 \$27,695 \$2,772 \$0 \$17,737 \$4,426 \$22,377 \$5,828 \$3,776 \$3,231 \$3,538 \$9,400 \$4,096
351106 351107 351108 351110 351112 351113 351114 351115 351119 351121 351125 351126 351127 351129 351130 351132 351133 351134 351136 351137 351139 351134 351141	ALPINE COMM. BALDWIN-NASHVILLE BARNES CITY COOP BERNARD TEL CO INC BREDA TEL COOP BROOKLYN MUTUAL TEL THE BURT TEL CO BUTLER-BREMER MUTUAL CASCADE TEL CO CASEY MUTUAL TEL CO CENTER JUNCTION TEL CENTRAL SCOTT TEL CO CENTURYTEL-CHESTER FRONTIER OF IOWA THE CITIZENS MUTUAL CLARENCE TEL CO CLEAR LAKE INDEPEND C-M-L TEL COOP ASSN COLO TEL CO COON VALLEY COOP TEL COOPERATIVE TEL CO CORN BELT TEL CO CUMBERLAND TEL CO	\$682,344 \$23,508 \$16,884 \$29,844 \$200,580 \$106,440 \$34,008 \$103,116 \$42,516 \$15,528 \$378,348 \$46,476 \$0 \$286,164 \$55,944 \$269,868 \$85,332 \$46,560 \$38,604 \$47,052 \$135,240 \$54,420 \$35,352	\$364,819 \$21,773 \$15,953 \$35,398 \$141,874 \$147,918 \$31,555 \$125,699 \$91,897 \$36,009 \$14,477 \$346,290 \$50,732 \$0 \$281,678 \$51,885 \$274,383 \$79,641 \$44,629 \$37,304 \$46,389 \$119,897 \$47,718 \$31,939	(\$317,525) (\$1,735) (\$931) \$5,554 (\$58,706) \$41,478 (\$2,453) (\$21,397) (\$11,219) (\$6,507) (\$1,051) (\$32,058) \$4,256 \$0 (\$4,486) (\$4,059) \$4,515 (\$5,691) (\$1,300) (\$663) (\$15,343) (\$67,702) (\$3,413)	\$273,648 \$19,572 \$14,088 \$36,204 \$121,944 \$124,452 \$29,520 \$119,160 \$89,088 \$34,740 \$12,276 \$335,952 \$24,636 \$0 \$274,200 \$49,032 \$270,468 \$70,128 \$41,376 \$32,976 \$41,196 \$113,700 \$47,496 \$31,056	\$331,464 \$20,676 \$13,440 \$33,084 \$129,396 \$156,900 \$29,808 \$118,464 \$92,064 \$36,048 \$11,784 \$332,340 \$33,264 \$53,112 \$268,524 \$69,936 \$45,312 \$38,772 \$42,456 \$112,800 \$49,152 \$31,068	\$82,866 \$5,169 \$3,360 \$8,271 \$32,349 \$39,225 \$7,452 \$29,616 \$23,016 \$9,012 \$2,946 \$83,085 \$8,316 \$0 \$53,211 \$13,278 \$67,131 \$17,484 \$11,328 \$9,693 \$10,614 \$28,200 \$12,288 \$7,767	\$27,622 \$1,723 \$1,120 \$2,757 \$10,783 \$13,075 \$2,484 \$9,872 \$7,672 \$3,004 \$982 \$27,7695 \$2,772 \$0 \$17,737 \$4,426 \$22,377 \$5,828 \$3,776 \$3,231 \$3,538 \$9,400 \$4,096 \$2,589
351106 351107 351108 351110 351112 351113 351114 351115 351119 351121 351125 351126 351127 351129 351130 351132 351133 351134 351137 351139 3511314 351146 351147 351149	ALPINE COMM. BALDWIN-NASHVILLE BARNES CITY COOP BERNARD TEL CO INC BREDA TEL COOP BROOKLYN MUTUAL TEL THE BURT TEL CO BUTLER-BREMER MUTUAL CASCADE TEL CO CASEY MUTUAL TEL CO CENTER JUNCTION TEL CENTRAL SCOTT TEL CO CENTURYTEL-CHESTER FRONTIER OF IOWA THE CITIZENS MUTUAL CLARENCE TEL CO CLEAR LAKE INDEPEND C-M-L TEL COOP ASSN COLO TEL CO COON CREEK TEL CO COON VALLEY COOP TEL COOPERATIVE TEL CO CUMBERLAND TEL CO CUMBERLAND TEL CO CUMBERLAND TEL CO DANVILLE MUTUAL TEL	\$682,344 \$23,508 \$16,884 \$29,844 \$200,580 \$106,440 \$34,008 \$147,096 \$103,116 \$42,516 \$15,528 \$378,348 \$46,476 \$0 \$286,164 \$55,944 \$269,868 \$85,332 \$46,560 \$38,604 \$47,052 \$135,240 \$54,420 \$35,352 \$66,468 \$27,960	\$364,819 \$21,773 \$15,953 \$35,398 \$141,874 \$147,918 \$31,555 \$125,699 \$91,897 \$36,009 \$14,477 \$346,290 \$50,732 \$0 \$281,678 \$51,885 \$274,383 \$79,641 \$44,629 \$37,304 \$46,389 \$119,897 \$47,718 \$31,939 \$65,996 \$24,872	(\$317,525) (\$1,735) (\$931) \$5,554 (\$58,706) \$41,478 (\$2,453) (\$21,397) (\$11,219) (\$6,507) (\$1,051) (\$32,058) \$4,256 \$0 (\$4,486) (\$4,059) \$4,515 (\$5,691) (\$1,300) (\$663) (\$15,343) (\$6702) (\$3,413) (\$472) (\$3,088)	\$273,648 \$19,572 \$14,088 \$36,204 \$121,944 \$124,452 \$29,520 \$119,160 \$89,088 \$34,740 \$12,276 \$335,952 \$24,636 \$0 \$274,200 \$49,032 \$270,468 \$70,128 \$41,376 \$31,076 \$31,370 \$47,496 \$31,056 \$62,184 \$23,256	\$331,464 \$20,676 \$13,440 \$33,084 \$129,396 \$156,900 \$29,808 \$118,464 \$92,064 \$36,048 \$11,784 \$332,340 \$33,264 \$53,112 \$268,524 \$53,112 \$268,524 \$69,936 \$45,312 \$38,772 \$42,456 \$112,800 \$49,152 \$31,068 \$67,656 \$22,572	\$82,866 \$5,169 \$3,360 \$8,271 \$32,349 \$39,225 \$7,452 \$29,616 \$23,016 \$9,012 \$2,946 \$83,085 \$8,316 \$0 \$53,211 \$13,278 \$67,131 \$17,484 \$11,328 \$9,693 \$10,614 \$28,200 \$12,288 \$7,767 \$16,914 \$5,643	\$27,622 \$1,723 \$1,120 \$2,757 \$10,783 \$13,075 \$2,484 \$9,872 \$7,672 \$3,004 \$982 \$27,695 \$2,772 \$3,044,26 \$22,377 \$5,828 \$3,776 \$3,231 \$3,538 \$9,400 \$4,096 \$2,589 \$5,638 \$1,881
351106 351107 351108 351110 351112 351113 351114 351118 351119 351121 351126 351127 351129 351129 351130 351130 351134 351136 351137 351139 351141 351146 351147 351149 351149	ALPINE COMM. BALDWIN-NASHVILLE BARNES CITY COOP BERNARD TEL CO INC BREDA TEL COOP BROOKLYN MUTUAL TEL THE BURT TEL CO BUTLER-BREMER MUTUAL CASCADE TEL CO CASEY MUTUAL TEL CO CENTER JUNCTION TEL CENTRAL SCOTT TEL CO CENTURYTEL-CHESTER FRONTIER OF IOWA THE CITIZENS MUTUAL CLARENCE TEL CO CLEAR LAKE INDEPEND C-M-L TEL COOP ASSN COLO TEL CO COON CREEK TEL CO COON CREEK TEL CO COON BELT TEL CO COMBERLAND TEL CO DANVILLE MUTUAL TEL DEFIANCE TEL CO DIXON TEL CO DIXON TEL CO DIXON TEL CO DIXON TEL CO	\$682,344 \$23,508 \$16,884 \$29,844 \$200,580 \$106,440 \$34,008 \$147,096 \$103,116 \$42,516 \$15,528 \$378,348 \$46,476 \$0 \$286,164 \$55,944 \$269,868 \$85,332 \$46,560 \$38,604 \$47,052 \$135,240 \$54,420 \$35,352 \$66,468 \$27,960 \$52,812	\$364,819 \$21,773 \$15,953 \$35,398 \$141,874 \$147,918 \$31,555 \$125,699 \$91,897 \$36,009 \$14,477 \$346,290 \$50,732 \$0 \$281,678 \$51,885 \$274,383 \$79,641 \$44,629 \$37,304 \$46,389 \$119,897 \$47,718 \$31,939 \$65,996 \$24,872 \$41,452	(\$317,525) (\$1,735) (\$931) \$5,554 (\$58,706) \$41,478 (\$2,453) (\$21,397) (\$11,219) (\$6,507) (\$1,051) (\$32,058) \$4,256 \$0 (\$4,486) (\$4,059) \$4,515 (\$5,691) (\$1,300) (\$663) (\$15,343) (\$6,702) (\$3,413) (\$4,72) (\$3,088) (\$11,360)	\$273,648 \$19,572 \$14,088 \$36,204 \$121,944 \$124,452 \$29,520 \$119,160 \$89,088 \$34,740 \$12,276 \$335,952 \$24,636 \$0 \$274,200 \$49,032 \$270,468 \$70,128 \$41,376 \$32,976 \$41,196 \$113,700 \$47,496 \$31,056 \$62,184 \$23,256 \$39,552	\$331,464 \$20,676 \$13,440 \$33,084 \$129,396 \$156,900 \$29,808 \$118,464 \$36,048 \$11,784 \$332,340 \$33,264 \$53,112 \$268,524 \$69,936 \$45,312 \$38,772 \$42,456 \$112,800 \$49,152 \$31,068 \$67,656 \$22,572 \$41,184	\$82,866 \$5,169 \$3,360 \$8,271 \$32,349 \$39,225 \$7,452 \$29,616 \$23,016 \$9,012 \$2,946 \$83,085 \$8,316 \$0 \$53,211 \$17,484 \$11,328 \$9,693 \$10,614 \$28,200 \$12,288 \$7,767 \$16,914 \$5,643 \$10,296	\$27,622 \$1,723 \$1,120 \$2,757 \$10,783 \$13,075 \$2,484 \$9,872 \$7,672 \$3,004 \$982 \$27,695 \$2,772 \$0 \$17,737 \$4,426 \$22,377 \$5,828 \$3,776 \$3,231 \$3,538 \$9,400 \$4,096 \$2,589 \$5,638 \$1,881 \$3,432
351106 351107 351108 351110 351112 351113 351114 351115 351119 351121 351125 351126 351127 351129 351130 351132 351134 351136 351137 351134 351136 351137 351139 351141 351146 351147 351149 351150 351150	ALPINE COMM. BALDWIN-NASHVILLE BARNES CITY COOP BERNARD TEL CO INC BREDA TEL COOP BROOKLYN MUTUAL TEL THE BURT TEL CO BUTLER-BREMER MUTUAL CASCADE TEL CO CASEY MUTUAL TEL CO CENTER JUNCTION TEL CENTRAL SCOTT TEL CO CENTURYTEL-CHESTER FRONTIER OF IOWA THE CITIZENS MUTUAL CLARENCE TEL CO CLEAR LAKE INDEPEND C-M-L TEL COOP ASSN COLO TEL CO COON VALLEY COOP TEL COOPERATIVE TEL CO COMBELT TEL CO COMBERLAND TEL CO DANVILLE MUTUAL TEL DEFIANCE TEL CO DUMONT TEL CO DUMONT TEL CO DUMONT TEL CO	\$682,344 \$23,508 \$16,884 \$29,844 \$200,580 \$106,440 \$34,008 \$147,096 \$103,116 \$42,516 \$15,528 \$378,348 \$46,476 \$0 \$286,164 \$55,944 \$269,868 \$85,332 \$46,560 \$38,604 \$47,052 \$135,240 \$35,352 \$66,468 \$27,960 \$52,812 \$173,184	\$364,819 \$21,773 \$15,953 \$35,398 \$141,874 \$147,918 \$31,555 \$125,699 \$91,897 \$36,009 \$14,477 \$346,290 \$50,732 \$0 \$281,678 \$51,885 \$274,383 \$79,641 \$44,629 \$37,304 \$46,899 \$119,897 \$47,718 \$31,939 \$65,996 \$24,872 \$41,452 \$135,264	(\$317,525) (\$1,735) (\$931) \$5,554 (\$58,706) \$41,478 (\$2,453) (\$21,397) (\$11,219) (\$6,507) (\$1,051) (\$32,058) \$4,256 \$0 (\$4,486) (\$4,059) \$4,515 (\$5,691) (\$1,300) (\$663) (\$1,300) (\$6702) (\$3,413) (\$472) (\$3,088) (\$11,360) (\$37,920)	\$273,648 \$19,572 \$14,088 \$36,204 \$121,944 \$124,452 \$29,520 \$119,160 \$89,088 \$34,740 \$12,276 \$335,952 \$24,636 \$0 \$274,200 \$49,032 \$270,468 \$70,128 \$41,376 \$31,976 \$41,196 \$113,700 \$47,496 \$31,056 \$62,184 \$23,256 \$39,552 \$135,024	\$331,464 \$20,676 \$13,440 \$33,084 \$129,396 \$156,900 \$29,808 \$118,464 \$92,064 \$36,048 \$11,784 \$332,340 \$33,264 \$53,112 \$268,524 \$69,936 \$45,312 \$38,772 \$42,456 \$112,800 \$49,152 \$31,068 \$67,656 \$22,572 \$41,184 \$150,072	\$82,866 \$5,169 \$3,360 \$8,271 \$32,349 \$39,225 \$7,452 \$29,616 \$23,016 \$9,012 \$2,946 \$83,085 \$8,316 \$0 \$53,211 \$13,278 \$67,131 \$17,484 \$11,328 \$9,693 \$10,614 \$28,200 \$12,288 \$7,767 \$16,914 \$5,643 \$10,296 \$37,518	\$27,622 \$1,723 \$1,120 \$2,757 \$10,783 \$13,075 \$2,484 \$9,872 \$7,672 \$3,004 \$982 \$27,695 \$27,772 \$0 \$17,737 \$4,426 \$22,377 \$5,828 \$3,776 \$3,231 \$3,538 \$9,400 \$4,096 \$2,589 \$5,638 \$1,881 \$3,432 \$12,506
351106 351107 351108 351110 351112 351113 351114 351115 351119 351121 351125 351126 351127 351129 351130 351132 351133 351134 351136 351137 351139 351134 351136 351137 351141 351146 351147 351149 351149 351150 351150	ALPINE COMM. BALDWIN-NASHVILLE BARNES CITY COOP BERNARD TEL CO INC BREDA TEL COOP BROOKLYN MUTUAL TEL THE BURT TEL CO BUTLER-BREMER MUTUAL CASCADE TEL CO CASEY MUTUAL TEL TO CENTER JUNCTION TEL CENTRAL SCOTT TEL CO CENTURYTEL-CHESTER FRONTIER OF IOWA THE CITIZENS MUTUAL CLARENCE TEL CO CLEAR LAKE INDEPEND C-M-L TEL COOP ASSN COLO TEL CO COON VALLEY COOP TEL COOPERATIVE TEL CO CUMBERLAND TEL CO DANVILLE MUTUAL TEL DEFIANCE TEL CO DIXON TEL CO DIXON TEL CO DUNKERTON TEL CO	\$682,344 \$23,508 \$16,884 \$29,844 \$200,580 \$106,440 \$34,008 \$147,096 \$103,116 \$42,516 \$15,528 \$378,348 \$46,476 \$0 \$286,164 \$55,944 \$269,868 \$85,332 \$46,560 \$38,604 \$47,052 \$135,240 \$54,420 \$55,442 \$55,944 \$135,240 \$57,120	\$364,819 \$21,773 \$15,953 \$35,398 \$141,874 \$147,918 \$31,555 \$125,699 \$91,897 \$36,009 \$14,477 \$346,290 \$50,732 \$0 \$281,678 \$51,885 \$274,883 \$79,641 \$44,629 \$37,304 \$46,389 \$119,897 \$47,718 \$31,939 \$65,996 \$24,872 \$41,452 \$135,264 \$58,626	(\$317,525) (\$1,735) (\$931) \$5,554 (\$58,706) \$41,478 (\$2,453) (\$21,397) (\$11,219) (\$6,507) (\$1,051) (\$32,058) \$4,256 \$0 (\$4,486) (\$4,059) \$4,515 (\$5,691) (\$1,300) (\$663) (\$15,343) (\$67,702) (\$3,088) (\$11,360) (\$37,920) \$1,506	\$273,648 \$19,572 \$14,088 \$36,204 \$121,944 \$124,452 \$29,520 \$119,160 \$89,088 \$34,740 \$12,276 \$335,952 \$24,636 \$0 \$274,200 \$49,032 \$270,468 \$70,128 \$41,376 \$32,976 \$41,196 \$113,700 \$47,496 \$31,056 \$62,184 \$23,256 \$39,552 \$135,024 \$55,764	\$331,464 \$20,676 \$13,440 \$33,084 \$129,396 \$156,900 \$29,808 \$118,464 \$92,064 \$36,048 \$11,784 \$332,340 \$31,264 \$53,112 \$268,524 \$69,936 \$445,312 \$38,772 \$42,456 \$112,800 \$49,152 \$31,068 \$67,656 \$22,572 \$41,184 \$150,072 \$54,180	\$82,866 \$5,169 \$3,360 \$8,271 \$32,349 \$39,225 \$7,452 \$29,616 \$23,016 \$9,012 \$2,946 \$83,085 \$8,316 \$11,3278 \$67,131 \$17,484 \$11,328 \$9,693 \$10,614 \$28,200 \$12,288 \$7,767 \$16,914 \$5,643 \$10,296 \$37,518 \$13,545	\$27,622 \$1,723 \$1,120 \$2,757 \$10,783 \$13,075 \$2,484 \$9,872 \$7,672 \$3,004 \$982 \$27,695 \$2,772 \$0 \$17,737 \$4,426 \$22,377 \$5,828 \$3,776 \$3,231 \$3,538 \$9,400 \$4,096 \$2,589 \$5,638 \$1,881 \$3,432 \$12,506 \$4,515
351106 351107 351108 351110 351112 351113 351114 351115 351119 351121 351125 351126 351127 351129 351130 351132 351133 351134 351136 351137 351139 351141 351146 351147 351149 351150 351152 351152	ALPINE COMM. BALDWIN-NASHVILLE BARNES CITY COOP BERNARD TEL CO INC BREDA TEL COOP BROOKLYN MUTUAL TEL THE BURT TEL CO BUTLER-BREMER MUTUAL CASCADE TEL CO CASEY MUTUAL TEL TO CENTER JUNCTION TEL CENTRAL SCOTT TEL CO CENTURYTEL-CHESTER FRONTIER OF IOWA THE CITIZENS MUTUAL CLARENCE TEL CO CLEAR LAKE INDEPEND C-M-L TEL COOP ASSN COLO TEL CO COON CREEK TEL CO COON VALLEY COOP TEL COOPERATIVE TEL CO CUMBERLAND TEL CO CUMBERLAND TEL CO DIXON TEL CO DIXON TEL CO DIXON TEL CO DUNCERTON TEL CO DUNCERTON TEL CO DUNNERTON TEL CO DUNKERTON TEL CO DUNKERTON TEL COOP EAST BUCHANAN COOP	\$682,344 \$23,508 \$16,884 \$29,844 \$200,580 \$106,440 \$34,008 \$147,096 \$103,116 \$42,516 \$15,528 \$378,348 \$46,476 \$0 \$286,164 \$55,944 \$269,868 \$85,332 \$46,560 \$38,604 \$47,052 \$135,240 \$54,420 \$54,420 \$54,420 \$54,420 \$54,420 \$55,812 \$173,184 \$57,120 \$77,472	\$364,819 \$21,773 \$15,953 \$35,398 \$141,874 \$147,918 \$31,555 \$125,699 \$91,897 \$36,009 \$14,477 \$346,290 \$50,732 \$0 \$281,678 \$51,885 \$274,383 \$79,641 \$44,629 \$37,304 \$46,389 \$119,897 \$47,718 \$31,939 \$65,996 \$24,872 \$41,452 \$135,264 \$58,626 \$80,715	(\$317,525) (\$1,735) (\$931) \$5,554 (\$58,706) \$41,478 (\$2,453) (\$21,397) (\$11,219) (\$6,507) (\$1,051) (\$32,058) \$4,256 \$0 (\$4,486) (\$4,059) \$4,515 (\$5,691) (\$1,300) (\$663) (\$15,343) (\$6,702) (\$3,413) (\$472) (\$3,088) (\$11,360) (\$37,920) \$1,506 \$3,243	\$273,648 \$19,572 \$14,088 \$36,204 \$121,944 \$124,452 \$29,520 \$119,160 \$89,088 \$34,740 \$12,276 \$335,952 \$24,636 \$0 \$274,200 \$49,032 \$270,468 \$70,128 \$41,376 \$31,976 \$41,196 \$113,700 \$47,496 \$31,056 \$62,184 \$23,256 \$39,552 \$135,024 \$55,764 \$70,500	\$331,464 \$20,676 \$13,440 \$33,084 \$129,396 \$156,900 \$29,808 \$118,464 \$92,064 \$332,340 \$33,264 \$53,112 \$268,524 \$69,936 \$49,152 \$38,772 \$42,456 \$112,800 \$49,152 \$31,068 \$67,656 \$22,572 \$41,184 \$150,072 \$54,180 \$72,768	\$82,866 \$5,169 \$3,360 \$8,271 \$32,349 \$39,225 \$7,452 \$29,616 \$23,016 \$23,016 \$83,085 \$8,316 \$67,131 \$13,278 \$67,131 \$17,484 \$11,328 \$9,693 \$10,614 \$28,200 \$12,288 \$7,767 \$16,914 \$5,643 \$10,296 \$37,518 \$13,545 \$18,192	\$27,622 \$1,723 \$1,120 \$2,757 \$10,783 \$13,075 \$2,484 \$9,872 \$7,672 \$3,004 \$982 \$27,695 \$2,772 \$0 \$17,737 \$4,426 \$22,377 \$5,828 \$3,776 \$3,231 \$3,538 \$9,400 \$4,096 \$2,589 \$2,589 \$1,881 \$3,432 \$12,506 \$4,515 \$6,064
351106 351107 351108 351110 351112 351113 351114 351119 351121 351126 351127 351129 351129 351129 351130 351132 351133 351134 351136 351137 351139 351141 351146 351147 351149 351150 351152 351153 351153	ALPINE COMM. BALDWIN-NASHVILLE BARNES CITY COOP BERNARD TEL CO INC BREDA TEL COOP BROOKLYN MUTUAL TEL THE BURT TEL CO BUTLER-BREMER MUTUAL CASCADE TEL CO CASEY MUTUAL TEL CO CENTER JUNCTION TEL CENTRAL SCOTT TEL CO CENTURYTEL-CHESTER FRONTIER OF IOWA THE CITIZENS MUTUAL CLARENCE TEL CO CLEAR LAKE INDEPEND C-M-L TEL COOP ASSN COLO TEL CO COON CREEK TEL CO COON CREEK TEL CO COON BELT TEL CO COMBELT TEL CO DIMBERLAND TEL CO DIXON TEL CO DUNCHER TEL CO DUTCH TEL CO DUNCHER TEL CO DUTCH TEL CO	\$682,344 \$23,508 \$16,884 \$29,844 \$200,580 \$106,440 \$34,008 \$147,096 \$103,116 \$42,516 \$15,528 \$378,348 \$46,476 \$0 \$286,164 \$55,944 \$269,868 \$85,332 \$46,560 \$38,604 \$47,052 \$135,240 \$54,420 \$54,420 \$55,442 \$135,240 \$54,420 \$55,352 \$66,468 \$27,960 \$52,812 \$173,184 \$57,120 \$77,472 \$57,228	\$364,819 \$21,773 \$15,953 \$35,398 \$141,874 \$147,918 \$31,555 \$125,699 \$91,897 \$36,009 \$14,477 \$346,290 \$50,732 \$0 \$281,678 \$51,885 \$274,383 \$79,641 \$44,629 \$37,040 \$46,389 \$119,897 \$47,718 \$31,939 \$65,996 \$24,872 \$41,452 \$135,264 \$58,626 \$5	(\$317,525) (\$1,735) (\$931) \$5,554 (\$58,706) \$41,478 (\$2,453) (\$21,397) (\$11,219) (\$6,507) (\$1,051) (\$32,058) \$4,256 \$0 (\$4,486) (\$4,459) \$4,515 (\$5,691) (\$1,931) (\$1,300) (\$663) (\$15,343) (\$6,702) (\$3,413) (\$472) (\$3,088) (\$11,360) (\$37,920) \$1,506 \$3,243 (\$5,401)	\$273,648 \$19,572 \$14,088 \$36,204 \$121,944 \$124,452 \$29,520 \$119,160 \$89,088 \$34,740 \$12,276 \$335,952 \$24,636 \$0 \$274,200 \$49,032 \$270,468 \$70,128 \$41,376 \$32,976 \$41,370 \$47,496 \$113,700 \$47,496 \$310,566 \$62,184 \$23,256 \$39,552 \$135,024 \$55,764 \$70,500 \$48,048	\$331,464 \$20,676 \$13,440 \$33,084 \$129,396 \$156,900 \$29,808 \$118,464 \$36,048 \$11,784 \$332,340 \$33,264 \$53,112 \$268,524 \$69,936 \$45,312 \$38,772 \$42,456 \$112,800 \$49,152 \$31,068 \$67,656 \$22,572 \$41,184 \$150,072 \$54,180	\$82,866 \$5,169 \$3,360 \$8,271 \$32,349 \$39,225 \$7,452 \$29,616 \$23,016 \$9,012 \$2,946 \$83,085 \$8,316 \$67,131 \$17,484 \$11,328 \$9,693 \$10,614 \$28,200 \$12,288 \$7,767 \$16,914 \$5,643 \$10,296 \$37,518 \$13,545 \$18,192 \$11,793	\$27,622 \$1,723 \$1,120 \$2,757 \$10,783 \$13,075 \$2,484 \$9,872 \$7,672 \$3,004 \$982 \$27,695 \$2,772 \$0 \$17,737 \$4,426 \$22,377 \$5,828 \$3,776 \$3,231 \$3,538 \$5,638 \$5,638 \$1,881 \$3,432 \$12,506 \$4,515 \$6,064 \$3,931
351106 351107 351108 351110 351112 351113 351114 351115 351119 351121 351125 351126 351127 351129 351129 351130 351132 351133 351134 351136 351137 351139 351131 351141 351146 351147 351149 351150 351152 351153 351155 351156 351157 351158	ALPINE COMM. BALDWIN-NASHVILLE BARNES CITY COOP BERNARD TEL CO INC BREDA TEL COOP BROOKLYN MUTUAL TEL THE BURT TEL CO BUTLER-BREMER MUTUAL CASCADE TEL CO CASEY MUTUAL TEL CO CENTER JUNCTION TEL CENTRAL SCOTT TEL CO CENTURYTEL-CHESTER FRONTIER OF IOWA THE CITIZENS MUTUAL CLARENCE TEL CO CLEAR LAKE INDEPEND C-M-L TEL COOP ASSN COLO TEL CO COON CREEK TEL CO COON CREEK TEL CO COON BELT TEL CO COMBELT TEL CO DANVILLE MUTUAL TEL DEFIANCE TEL CO DIXON TEL CO DUMONT TEL CO DUMONT TEL CO DUMONT TEL CO PEAST BUCHANAN COOP ELLSWORTH COOP ASSN MINBURN TEL CO	\$682,344 \$23,508 \$16,884 \$29,844 \$200,580 \$106,440 \$34,008 \$147,096 \$103,116 \$42,516 \$15,528 \$378,348 \$46,476 \$0 \$286,164 \$55,944 \$269,868 \$85,332 \$46,560 \$38,604 \$47,052 \$135,240 \$54,420 \$35,352 \$66,468 \$27,960 \$57,212 \$173,184 \$57,120 \$77,472 \$57,228 \$79,536	\$364,819 \$21,773 \$15,953 \$35,398 \$141,874 \$147,918 \$31,555 \$125,699 \$91,897 \$36,009 \$14,477 \$346,290 \$50,732 \$0 \$281,678 \$51,885 \$274,383 \$79,641 \$44,629 \$37,304 \$46,389 \$119,897 \$47,718 \$31,939 \$65,996 \$24,872 \$41,452 \$135,264 \$58,626 \$80,715 \$51,827 \$63,987	(\$317,525) (\$1,735) (\$931) \$5,554 (\$58,706) \$41,478 (\$2,453) (\$21,397) (\$11,051) (\$32,058) \$4,256 \$0 (\$4,486) (\$4,059) \$4,515 (\$5,691) (\$1,300) (\$6630) (\$1,300) (\$6630) (\$1,300) (\$66702) (\$3,413) (\$472) (\$3,088) (\$11,360) (\$37,920) \$1,506 \$3,243 (\$5,401) (\$15,549)	\$273,648 \$19,572 \$14,088 \$36,204 \$121,944 \$124,452 \$29,520 \$119,160 \$89,088 \$34,740 \$12,276 \$335,952 \$24,636 \$0 \$274,200 \$49,032 \$270,468 \$70,128 \$41,376 \$31,056 \$41,196 \$113,700 \$47,496 \$31,056 \$62,184 \$23,256 \$39,552 \$135,024 \$55,764 \$70,500 \$48,048 \$71,004	\$331,464 \$20,676 \$13,440 \$33,084 \$129,396 \$156,900 \$29,808 \$118,464 \$92,064 \$36,048 \$11,784 \$332,340 \$33,264 \$53,112 \$268,524 \$69,936 \$45,312 \$38,772 \$42,456 \$112,800 \$49,152 \$31,068 \$67,656 \$22,572 \$41,184 \$150,072 \$54,186 \$72,768 \$72,768 \$72,768	\$82,866 \$5,169 \$3,360 \$8,271 \$32,349 \$39,225 \$7,452 \$29,616 \$23,016 \$9,012 \$2,946 \$83,085 \$8,316 \$0 \$53,211 \$13,278 \$67,131 \$17,484 \$11,328 \$9,693 \$10,614 \$28,200 \$12,288 \$7,767 \$16,914 \$5,643 \$10,296 \$37,518 \$13,545 \$18,192 \$11,793 \$18,564	\$27,622 \$1,723 \$1,120 \$2,757 \$10,783 \$13,075 \$2,484 \$9,872 \$7,672 \$3,004 \$982 \$27,695 \$2,772 \$0 \$17,737 \$4,426 \$22,377 \$5,828 \$3,776 \$3,231 \$3,538 \$9,400 \$4,096 \$2,589 \$5,638 \$1,881 \$3,432 \$12,506 \$4,515 \$6,064 \$3,931 \$6,188
351106 351107 351108 351110 351112 351113 351114 351115 351119 351121 351125 351126 351127 351129 351130 351132 351132 351134 351136 351137 351139 351134 351141 351146 351147 351149 351150 351152 351153 351156 351157 351158 351157	ALPINE COMM. BALDWIN-NASHVILLE BARNES CITY COOP BERNARD TEL CO INC BREDA TEL COOP BROOKLYN MUTUAL TEL THE BURT TEL CO BUTLER-BREMER MUTUAL CASCADE TEL CO CASEY MUTUAL TEL TO CENTER JUNCTION TEL CENTRAL SCOTT TEL CO CENTURYTEL-CHESTER FRONTIER OF IOWA THE CITIZENS MUTUAL CLARENCE TEL CO CLEAR LAKE INDEPEND C-M-L TEL COOP ASSN COLO TEL CO COON VALLEY COOP TEL COOPERATIVE TEL CO CUMBERLAND TEL CO DUMONT TEL CO PEAST BUCHANAN COOP ELLSWORTH COOP ASSN MINBURN TEL CO FARMERS & BUSINESSME	\$682,344 \$23,508 \$16,884 \$29,844 \$200,580 \$106,440 \$34,008 \$147,096 \$103,116 \$42,516 \$15,528 \$378,348 \$46,476 \$0 \$286,164 \$55,944 \$269,868 \$85,332 \$46,560 \$38,604 \$47,052 \$135,240 \$54,420 \$35,352 \$66,468 \$27,960 \$52,812 \$173,184 \$57,120 \$77,472 \$77,472 \$77,472 \$77,228 \$79,536 \$66,540	\$364,819 \$21,773 \$15,953 \$35,398 \$141,874 \$147,918 \$31,555 \$125,699 \$91,897 \$36,009 \$14,477 \$346,290 \$50,732 \$0 \$281,678 \$51,885 \$274,383 \$79,641 \$44,629 \$37,304 \$46,389 \$119,897 \$47,718 \$31,939 \$65,996 \$24,872 \$41,452 \$135,264 \$58,626 \$80,715 \$51,827 \$63,987 \$63,987 \$63,987 \$63,987 \$63,987 \$63,987 \$63,987 \$63,987 \$63,987 \$63,987 \$63,987 \$63,987 \$63,987 \$63,987 \$63,987	(\$317,525) (\$1,735) (\$931) \$5,554 (\$58,706) \$41,478 (\$2,453) (\$21,397) (\$11,219) (\$6,507) (\$1,051) (\$32,058) \$4,256 \$0 (\$4,486) (\$4,059) \$4,515 (\$5,691) (\$1,300) (\$663) (\$15,343) (\$15,343) (\$6,702) (\$3,413) (\$472) (\$3,088) (\$11,360) (\$37,920) \$1,506 \$3,243 (\$5,401) (\$15,549) \$1,723	\$273,648 \$19,572 \$14,088 \$36,204 \$121,944 \$124,452 \$29,520 \$119,160 \$89,088 \$34,740 \$12,276 \$335,952 \$24,636 \$0 \$274,200 \$49,032 \$270,468 \$70,128 \$41,376 \$32,976 \$41,196 \$113,700 \$47,496 \$31,056 \$62,184 \$23,256 \$39,552 \$135,024 \$55,764 \$70,500 \$48,048 \$71,004 \$61,992	\$331,464 \$20,676 \$13,440 \$33,084 \$129,396 \$156,900 \$29,808 \$118,464 \$92,064 \$36,048 \$11,784 \$332,340 \$31,264 \$53,112 \$268,524 \$69,936 \$45,312 \$38,772 \$42,456 \$112,800 \$49,152 \$31,068 \$67,656 \$22,572 \$41,184 \$150,072 \$54,180 \$72,768 \$47,172 \$54,180 \$74,172 \$74,256 \$67,152	\$82,866 \$5,169 \$3,360 \$8,271 \$32,349 \$39,225 \$7,452 \$29,616 \$23,016 \$9,012 \$2,946 \$83,085 \$8,316 \$0 \$53,211 \$13,278 \$67,131 \$17,484 \$11,328 \$9,693 \$10,614 \$28,200 \$12,288 \$7,767 \$16,914 \$5,643 \$10,296 \$37,518 \$13,545 \$18,192 \$11,793 \$18,564 \$16,788	\$27,622 \$1,723 \$1,120 \$2,757 \$10,783 \$13,075 \$2,484 \$9,872 \$7,672 \$3,004 \$982 \$27,695 \$2,772 \$0 \$17,737 \$4,426 \$22,377 \$5,828 \$3,776 \$3,231 \$3,538 \$9,400 \$4,096 \$2,589 \$5,638 \$1,881 \$3,432 \$1,506 \$4,515 \$6,064 \$3,931 \$6,188 \$5,596
351106 351107 351108 351110 351112 351113 351114 351115 351119 351121 351125 351126 351127 351129 351130 351132 351133 351134 351136 351137 351139 351141 351146 351147 351149 351150 351152 351153 351150 351152 351153 351156 351157 351158 351156 351157 351158	ALPINE COMM. BALDWIN-NASHVILLE BARNES CITY COOP BERNARD TEL CO INC BREDA TEL COOP BROOKLYN MUTUAL TEL THE BURT TEL CO BUTLER-BREMER MUTUAL CASCADE TEL CO CASEY MUTUAL TEL TO CENTER JUNCTION TEL CENTRAL SCOTT TEL CO CENTER JUNCTION TEL CENTRAL SCOTT TEL CO CENTURYTEL-CHESTER FRONTIER OF IOWA THE CITIZENS MUTUAL CLARENCE TEL CO CLEAR LAKE INDEPEND C-M-L TEL COOP ASSN COLO TEL CO COON CREEK TEL CO COON VALLEY COOP TEL COOPERATIVE TEL CO CUMBERLAND TEL CO DIXON TEL CO DIXON TEL CO DUMONT TEL CO DUMONT TEL CO DUMONT TEL CO DUNKERTON TEL COP EAST BUCHANAN COOP ELLSWORTH COOP ASSN MINBURN TEL CO FARMERS & BUSINESSME FARMERS COOP TEL CO	\$682,344 \$23,508 \$16,884 \$29,844 \$200,580 \$106,440 \$34,008 \$147,096 \$103,116 \$42,516 \$15,528 \$378,348 \$46,476 \$269,868 \$85,332 \$46,560 \$38,604 \$47,052 \$135,240 \$54,420 \$54,420 \$54,420 \$57,120 \$77,472 \$57,228 \$79,536 \$66,540 \$79,284	\$364,819 \$21,773 \$15,953 \$35,398 \$141,874 \$147,918 \$31,555 \$125,699 \$91,897 \$36,009 \$14,477 \$346,290 \$50,732 \$0 \$281,678 \$51,885 \$274,383 \$79,641 \$44,629 \$37,304 \$46,389 \$119,897 \$47,718 \$31,939 \$65,996 \$24,872 \$41,452 \$135,264 \$58,626 \$80,715 \$51,827 \$63,987 \$68,263 \$75,533	(\$317,525) (\$1,735) (\$931) \$5,554 (\$58,706) \$41,478 (\$2,453) (\$21,397) (\$11,219) (\$6,507) (\$1,051) (\$32,058) \$4,256 (\$4,486) (\$4,059) \$4,515 (\$5,691) (\$1,300) (\$663) (\$15,343) (\$6,702) (\$3,413) (\$472) (\$3,088) (\$11,600) (\$37,920) \$1,506 \$3,243 (\$5,401) (\$15,549) \$1,723 (\$3,751)	\$273,648 \$19,572 \$14,088 \$36,204 \$121,944 \$124,452 \$29,520 \$119,160 \$89,088 \$34,740 \$12,276 \$335,952 \$24,636 \$0 \$274,200 \$49,032 \$270,468 \$70,128 \$41,376 \$32,976 \$41,196 \$113,700 \$47,496 \$31,056 \$62,184 \$23,256 \$39,552 \$135,024 \$55,764 \$70,500 \$48,048 \$71,004 \$61,992 \$69,288	\$331,464 \$20,676 \$13,440 \$33,084 \$129,396 \$156,900 \$29,808 \$118,464 \$92,064 \$36,048 \$11,784 \$332,340 \$212,844 \$53,112 \$268,524 \$69,936 \$45,312 \$38,772 \$42,456 \$112,800 \$49,152 \$31,068 \$67,656 \$22,572 \$41,184 \$150,072 \$54,180 \$72,768 \$47,172 \$74,256 \$67,152 \$74,628	\$82,866 \$5,169 \$3,360 \$8,271 \$32,349 \$39,225 \$7,452 \$29,616 \$23,016 \$9,012 \$2,946 \$83,085 \$8,316 \$13,278 \$67,131 \$17,484 \$11,328 \$9,693 \$10,614 \$28,200 \$12,288 \$7,767 \$16,914 \$5,643 \$10,296 \$37,518 \$13,545 \$18,192 \$11,793 \$18,564 \$11,793 \$18,564	\$27,622 \$1,723 \$1,120 \$2,757 \$10,783 \$13,075 \$2,484 \$9,872 \$7,672 \$3,004 \$982 \$27,695 \$2,772 \$0 \$17,737 \$4,426 \$22,377 \$5,828 \$3,776 \$3,231 \$3,538 \$9,400 \$4,096 \$2,589 \$5,638 \$1,881 \$3,432 \$12,506 \$4,515 \$6,064 \$3,3931 \$6,188 \$5,596 \$6,219
351106 351107 351108 351110 351112 351113 351114 351119 351119 351126 351127 351129 351129 351129 351130 351132 351133 351134 351136 351137 351139 351141 351146 351150 351152 351153 351156 351157 351158 351156 351157 351158	ALPINE COMM. BALDWIN-NASHVILLE BARNES CITY COOP BERNARD TEL CO INC BREDA TEL COOP BROOKLYN MUTUAL TEL THE BURT TEL CO BUTLER-BREMER MUTUAL CASCADE TEL CO CASEY MUTUAL TEL CO CENTER JUNCTION TEL CENTRAL SCOTT TEL CO CENTURYTEL-CHESTER FRONTIER OF IOWA THE CITIZENS MUTUAL CLARENCE TEL CO COON CREEK TEL CO COON CREEK TEL CO COON CREEK TEL CO COON CREEK TEL CO COON BELT TEL CO COMBELT TEL CO DUMBERLAND TEL CO DIXON TEL CO DUNKERTON TEL CO DUNKERTON TEL CO DUNKERTON TEL CO DUNKERTON TEL CO EAST BUCHANAN COOP ELLSWORTH COOP ASSN MINBURN TEL CO FARMERS & BUSINESSME FARMERS COOP TEL CO FARMERS & MERCHANTS	\$682,344 \$23,508 \$16,884 \$29,844 \$200,580 \$106,440 \$34,008 \$147,096 \$103,116 \$42,516 \$15,528 \$378,348 \$46,476 \$0 \$286,164 \$55,944 \$269,868 \$85,332 \$46,560 \$38,604 \$47,052 \$135,240 \$54,420 \$54,420 \$55,412 \$66,488 \$27,960 \$52,812 \$173,184 \$57,120 \$77,472 \$77,472 \$77,228 \$79,536 \$66,540 \$79,284 \$60,624	\$364,819 \$21,773 \$15,953 \$35,398 \$141,874 \$147,918 \$31,555 \$125,699 \$91,897 \$36,009 \$14,477 \$346,290 \$50,732 \$0 \$281,678 \$51,885 \$274,383 \$79,641 \$44,629 \$37,304 \$46,389 \$119,897 \$47,718 \$31,939 \$65,996 \$24,872 \$41,452 \$135,264 \$58,626 \$80,715 \$51,827 \$63,987 \$63,987 \$63,987 \$68,263 \$75,533 \$62,178	(\$317,525) (\$1,735) (\$931) \$5,554 (\$58,706) \$41,478 (\$2,453) (\$21,397) (\$11,219) (\$6,507) (\$1,051) (\$32,058) \$4,256 \$0 (\$4,486) (\$4,059) \$4,515 (\$5,691) (\$1,931) (\$1,300) (\$663) (\$15,343) (\$6,702) (\$3,413) (\$472) (\$3,088) (\$11,360) (\$37,920) \$1,506 \$3,243 (\$5,401) (\$15,549) \$1,723 (\$3,751) \$1,554	\$273,648 \$19,572 \$14,088 \$36,204 \$121,944 \$124,452 \$29,520 \$119,160 \$89,088 \$34,740 \$12,276 \$335,952 \$24,636 \$0 \$274,200 \$49,032 \$270,468 \$70,128 \$41,376 \$32,976 \$41,376 \$32,976 \$41,376 \$32,976 \$41,376 \$32,976 \$41,370 \$47,496 \$113,700 \$47,496 \$113,700 \$47,496 \$15,504 \$55,764 \$70,500 \$48,048 \$71,004 \$61,992 \$69,288 \$57,288	\$331,464 \$20,676 \$13,440 \$33,084 \$129,396 \$156,900 \$29,808 \$118,464 \$36,048 \$11,784 \$332,340 \$33,264 \$53,112 \$268,524 \$69,936 \$45,312 \$38,772 \$42,456 \$112,800 \$49,152 \$31,088 \$67,656 \$22,572 \$41,184 \$150,072 \$54,180 \$72,768 \$47,172 \$74,256 \$67,152 \$74,628 \$57,152 \$74,628	\$82,866 \$5,169 \$3,360 \$8,271 \$32,349 \$39,225 \$7,452 \$29,616 \$23,016 \$9,012 \$2,946 \$83,085 \$8,316 \$67,131 \$17,484 \$11,328 \$9,693 \$10,614 \$28,200 \$12,288 \$7,767 \$16,914 \$28,200 \$12,288 \$7,767 \$16,914 \$1,938 \$13,545 \$13,545 \$18,192 \$11,793 \$18,564 \$16,788 \$18,657 \$14,682	\$27,622 \$1,723 \$1,120 \$2,757 \$10,783 \$13,075 \$2,484 \$9,872 \$7,672 \$3,004 \$982 \$27,695 \$2,772 \$0 \$17,737 \$4,426 \$22,377 \$5,828 \$3,776 \$3,231 \$3,538 \$5,638 \$1,881 \$3,432 \$12,506 \$4,515 \$6,064 \$3,931 \$6,188 \$5,599 \$6,219 \$4,894
351106 351107 351108 351110 351112 351113 351114 351115 351119 351121 351126 351127 351129 351129 351129 351130 351134 351136 351137 351139 351131 351140 351147 351149 351150 351152 351153 351155 351156 351157 351158 351166 351162 351166 351166	ALPINE COMM. BALDWIN-NASHVILLE BARNES CITY COOP BERNARD TEL CO INC BREDA TEL COOP BROOKLYN MUTUAL TEL THE BURT TEL CO BUTLER-BREMER MUTUAL CASCADE TEL CO CASEY MUTUAL TEL CO CENTER JUNCTION TEL CENTRAL SCOTT TEL CO CENTURYTEL-CHESTER FRONTIER OF IOWA THE CITIZENS MUTUAL CLARENCE TEL CO CLEAR LAKE INDEPEND C-M-L TEL COOP ASSN COLO TEL CO COON CREEK TEL CO COON CREEK TEL CO COON BELT TEL CO COMBERLAND TEL CO DIMBERLAND TEL CO DIMONT TEL CO DUNKERTON TEL CO DUNKERTON TEL CO DUNKERTON TEL COP EAST BUCHANAN COOP ELLSWORTH COOP ASSN MINBURN TEL CO FARMERS & BUSINESSME FARMERS MERCHANTS FARMERS MUTUAL COOP	\$682,344 \$23,508 \$16,884 \$29,844 \$200,580 \$106,440 \$34,008 \$147,096 \$103,116 \$42,516 \$15,528 \$378,348 \$46,476 \$0 \$286,164 \$55,944 \$269,868 \$85,332 \$46,560 \$38,604 \$47,052 \$135,240 \$54,420 \$35,352 \$66,468 \$27,960 \$52,812 \$173,184 \$57,120 \$77,472 \$57,228 \$79,536 \$66,540 \$79,284 \$66,540 \$79,284 \$66,624 \$270,372	\$364,819 \$21,773 \$15,953 \$35,398 \$141,874 \$147,918 \$31,555 \$125,699 \$91,897 \$36,009 \$14,477 \$346,290 \$50,732 \$0 \$281,678 \$51,885 \$274,383 \$79,641 \$44,629 \$37,304 \$46,389 \$119,897 \$47,718 \$31,939 \$65,996 \$24,872 \$41,452 \$135,264 \$58,626 \$80,715 \$51,827 \$63,987 \$68,263 \$75,533 \$75,533 \$62,178 \$259,951	(\$317,525) (\$1,735) (\$931) \$5,554 (\$58,706) \$41,478 (\$2,453) (\$21,397) (\$11,219) (\$6,507) (\$1,051) (\$32,058) \$4,256 \$0 (\$4,486) (\$4,059) \$4,515 (\$5,691) (\$1,300) (\$663) (\$15,343) (\$6,702) (\$3,413) (\$472) (\$3,088) (\$11,360) (\$37,920) \$1,506 \$3,243 (\$5,401) (\$15,549) \$1,723 (\$3,751) \$1,554 (\$10,421)	\$273,648 \$19,572 \$14,088 \$36,204 \$121,944 \$124,452 \$29,520 \$119,160 \$89,088 \$34,740 \$12,276 \$335,952 \$24,636 \$0 \$274,200 \$49,032 \$270,468 \$70,128 \$41,376 \$31,056 \$62,184 \$23,256 \$39,552 \$135,024 \$55,764 \$70,500 \$44,048 \$71,004 \$61,992 \$69,288 \$57,288 \$139,272	\$331,464 \$20,676 \$13,440 \$33,084 \$129,396 \$156,900 \$29,808 \$118,464 \$92,064 \$36,048 \$11,784 \$332,340 \$33,264 \$53,112 \$68,524 \$69,936 \$45,312 \$38,772 \$42,456 \$112,800 \$49,152 \$31,068 \$67,656 \$22,572 \$41,184 \$150,072 \$54,180 \$72,768 \$47,172 \$74,256 \$67,152 \$74,628 \$74,628 \$72,828 \$58,728 \$239,964	\$82,866 \$5,169 \$3,360 \$8,271 \$32,349 \$39,225 \$7,452 \$29,616 \$23,016 \$9,012 \$2,946 \$83,085 \$8,316 \$0 \$53,211 \$13,278 \$67,131 \$17,484 \$11,328 \$9,693 \$10,614 \$28,200 \$12,288 \$7,767 \$16,914 \$5,643 \$10,296 \$37,518 \$13,545 \$18,192 \$11,793 \$18,564 \$16,788 \$18,657 \$14,682 \$59,991	\$27,622 \$1,723 \$1,120 \$2,757 \$10,783 \$13,075 \$2,484 \$9,872 \$7,672 \$3,004 \$982 \$27,695 \$2,772 \$0 \$17,737 \$4,426 \$22,377 \$5,828 \$3,776 \$3,231 \$3,538 \$9,400 \$4,096 \$2,589 \$5,688 \$1,681 \$3,432 \$12,506 \$4,515 \$6,064 \$3,931 \$6,188 \$5,596 \$6,219 \$4,894 \$19,997
351106 351107 351108 351110 351112 351113 351114 351115 351119 351121 351125 351126 351127 351129 351130 351132 351134 351136 351137 351134 351136 351137 351139 351141 351146 351147 351150 351152 351153 351156 351152 351153 351156 351157 351158 351160 351162 351166 351168	ALPINE COMM. BALDWIN-NASHVILLE BARNES CITY COOP BERNARD TEL CO INC BREDA TEL COOP BROOKLYN MUTUAL TEL THE BURT TEL CO BUTLER-BREMER MUTUAL CASCADE TEL CO CASEY MUTUAL TEL TO CENTURYTEL-CHESTER FRONTIER OF IOWA THE CITIZENS MUTUAL CLARENCE TEL CO CENTER JUNCTION TEL CENTRAL SCOTT TEL CO CENTURYTEL-CHESTER FRONTIER OF IOWA THE CITIZENS MUTUAL CLARENCE TEL CO COON CREEK TEL CO COON CREEK TEL CO COON VALLEY COOP TEL COOPERATIVE TEL CO CON BELT TEL CO COMBERLAND TEL CO DUNON TEL CO DUMONT TEL CO FAST BUCHANAN COOP ELLSWORTH COOP ASSN MINBURN TEL CO FARMERS & BUSINESSME FARMERS COOP TEL CO FARMERS & MERCHANTS FARMERS MUTUAL COOP FARMERS MUTUAL COOP	\$682,344 \$23,508 \$16,884 \$29,844 \$200,580 \$106,440 \$34,008 \$147,096 \$103,116 \$42,516 \$15,528 \$378,348 \$46,476 \$0 \$286,164 \$55,944 \$269,868 \$85,332 \$46,560 \$38,604 \$47,052 \$135,240 \$35,352 \$135,240 \$55,4420 \$35,352 \$135,240 \$57,120 \$77,472 \$57,120 \$77,472 \$57,228 \$79,536 \$66,540 \$79,284 \$60,624 \$270,372 \$40,704	\$364,819 \$21,773 \$15,953 \$35,398 \$141,874 \$147,918 \$31,555 \$125,699 \$91,897 \$36,009 \$14,477 \$346,290 \$50,732 \$0 \$281,678 \$51,885 \$274,383 \$79,641 \$44,629 \$37,304 \$46,899 \$119,897 \$47,718 \$31,939 \$65,996 \$24,872 \$41,452 \$135,264 \$58,626 \$80,715 \$51,827 \$63,987 \$65,996 \$24,872 \$41,452 \$135,264 \$58,626 \$80,715 \$51,827 \$63,987 \$63,997 \$	(\$317,525) (\$1,735) (\$931) \$5,554 (\$58,706) \$41,478 (\$2,453) (\$21,397) (\$11,219) (\$6,507) (\$1,051) (\$32,058) \$4,256 \$0 (\$4,486) (\$4,059) \$4,515 (\$5,691) (\$1,300) (\$663) (\$15,343) (\$6,702) (\$3,413) (\$472) (\$3,088) (\$11,360) (\$37,920) \$1,506 \$3,243 (\$5,401) (\$15,549) \$1,723 (\$3,751) \$1,554 (\$10,421) (\$2,295)	\$273,648 \$19,572 \$14,088 \$36,204 \$121,944 \$124,452 \$29,520 \$119,160 \$89,088 \$34,740 \$12,276 \$335,952 \$24,636 \$0 \$274,200 \$49,032 \$270,468 \$70,128 \$41,376 \$31,056 \$41,196 \$113,700 \$47,496 \$31,056 \$62,184 \$23,256 \$39,552 \$135,024 \$55,764 \$70,500 \$48,048 \$71,004 \$61,992 \$69,288 \$71,004 \$61,992 \$69,288 \$139,272 \$35,652	\$331,464 \$20,676 \$13,440 \$33,084 \$129,396 \$156,900 \$29,808 \$118,464 \$92,064 \$36,048 \$11,784 \$332,340 \$33,264 \$53,112 \$268,524 \$69,936 \$45,312 \$38,772 \$42,456 \$112,800 \$49,152 \$31,068 \$67,656 \$22,572 \$41,184 \$150,072 \$54,180 \$72,768 \$47,172 \$74,628 \$57,162 \$74,628 \$58,728 \$58,728 \$58,728 \$539,964 \$37,164	\$82,866 \$5,169 \$3,360 \$8,271 \$32,349 \$39,225 \$7,452 \$29,616 \$23,016 \$9,012 \$2,946 \$83,085 \$8,316 \$0 \$53,211 \$13,278 \$67,131 \$17,484 \$11,328 \$9,693 \$10,614 \$28,200 \$12,288 \$7,767 \$16,914 \$5,643 \$10,296 \$37,518 \$13,545 \$11,793 \$18,564 \$18,657 \$14,682 \$59,991 \$9,291	\$27,622 \$1,723 \$1,120 \$2,757 \$10,783 \$13,075 \$2,484 \$9,872 \$7,672 \$3,004 \$982 \$27,695 \$2,772 \$0 \$17,737 \$4,426 \$22,377 \$3,231 \$3,538 \$9,400 \$4,096 \$2,589 \$5,638 \$1,881 \$3,432 \$12,506 \$4,515 \$6,084 \$3,931 \$6,188 \$5,596 \$6,219 \$4,899 \$1,997 \$3,097
351106 351107 351108 351110 351112 351113 351114 351115 351119 351121 351125 351126 351127 351129 351130 351132 351134 351136 351137 351134 351136 351137 351139 351141 351146 351147 351150 351152 351153 351156 351152 351153 351156 351157 351158 351160 351162 351166 351168	ALPINE COMM. BALDWIN-NASHVILLE BARNES CITY COOP BERNARD TEL CO INC BREDA TEL COOP BROOKLYN MUTUAL TEL THE BURT TEL CO BUTLER-BREMER MUTUAL CASCADE TEL CO CASEY MUTUAL TEL CO CENTER JUNCTION TEL CENTRAL SCOTT TEL CO CENTURYTEL-CHESTER FRONTIER OF IOWA THE CITIZENS MUTUAL CLARENCE TEL CO CLEAR LAKE INDEPEND C-M-L TEL COOP ASSN COLO TEL CO COON CREEK TEL CO COON CREEK TEL CO COON BELT TEL CO COMBERLAND TEL CO DIMBERLAND TEL CO DIMONT TEL CO DUNKERTON TEL CO DUNKERTON TEL CO DUNKERTON TEL COP EAST BUCHANAN COOP ELLSWORTH COOP ASSN MINBURN TEL CO FARMERS & BUSINESSME FARMERS MERCHANTS FARMERS MUTUAL COOP	\$682,344 \$23,508 \$16,884 \$29,844 \$200,580 \$106,440 \$34,008 \$147,096 \$103,116 \$42,516 \$15,528 \$378,348 \$46,476 \$0 \$286,164 \$55,944 \$269,868 \$85,332 \$46,560 \$38,604 \$47,052 \$135,240 \$54,420 \$35,352 \$66,468 \$27,960 \$52,812 \$173,184 \$57,120 \$77,472 \$57,228 \$79,536 \$66,540 \$79,284 \$66,540 \$79,284 \$66,624 \$270,372	\$364,819 \$21,773 \$15,953 \$35,398 \$141,874 \$147,918 \$31,555 \$125,699 \$91,897 \$36,009 \$14,477 \$346,290 \$50,732 \$0 \$281,678 \$51,885 \$274,383 \$79,641 \$44,629 \$37,304 \$46,389 \$119,897 \$47,718 \$31,939 \$65,996 \$24,872 \$41,452 \$135,264 \$58,626 \$80,715 \$51,827 \$63,987 \$68,263 \$75,533 \$75,533 \$62,178 \$259,951	(\$317,525) (\$1,735) (\$931) \$5,554 (\$58,706) \$41,478 (\$2,453) (\$21,397) (\$11,219) (\$6,507) (\$1,051) (\$32,058) \$4,256 \$0 (\$4,486) (\$4,059) \$4,515 (\$5,691) (\$1,300) (\$663) (\$15,343) (\$6,702) (\$3,413) (\$472) (\$3,088) (\$11,360) (\$37,920) \$1,506 \$3,243 (\$5,401) (\$15,549) \$1,723 (\$3,751) \$1,554 (\$10,421)	\$273,648 \$19,572 \$14,088 \$36,204 \$121,944 \$124,452 \$29,520 \$119,160 \$89,088 \$34,740 \$12,276 \$335,952 \$24,636 \$0 \$274,200 \$49,032 \$270,468 \$70,128 \$41,376 \$31,056 \$62,184 \$23,256 \$39,552 \$135,024 \$55,764 \$70,500 \$44,048 \$71,004 \$61,992 \$69,288 \$57,288 \$139,272	\$331,464 \$20,676 \$13,440 \$33,084 \$129,396 \$156,900 \$29,808 \$118,464 \$92,064 \$36,048 \$11,784 \$332,340 \$33,264 \$53,112 \$68,524 \$69,936 \$45,312 \$38,772 \$42,456 \$112,800 \$49,152 \$31,068 \$67,656 \$22,572 \$41,184 \$150,072 \$54,180 \$72,768 \$47,172 \$74,256 \$67,152 \$74,628 \$74,628 \$72,828 \$58,728 \$239,964	\$82,866 \$5,169 \$3,360 \$8,271 \$32,349 \$39,225 \$7,452 \$29,616 \$23,016 \$9,012 \$2,946 \$83,085 \$8,316 \$0 \$53,211 \$13,278 \$67,131 \$17,484 \$11,328 \$9,693 \$10,614 \$28,200 \$12,288 \$7,767 \$16,914 \$5,643 \$10,296 \$37,518 \$13,545 \$18,192 \$11,793 \$18,564 \$16,788 \$18,657 \$14,682 \$59,991	\$27,622 \$1,723 \$1,120 \$2,757 \$10,783 \$13,075 \$2,484 \$9,872 \$7,672 \$3,004 \$982 \$27,695 \$2,772 \$0 \$17,737 \$4,426 \$22,377 \$5,828 \$3,776 \$3,231 \$3,538 \$9,400 \$4,096 \$2,589 \$5,638 \$1,881 \$3,432 \$12,506 \$4,515 \$6,064 \$3,931 \$6,188 \$5,596 \$6,219 \$4,894 \$19,997

Table 3.14
Local Switching Support Payment Projections by Study Area

Study Area	Chudy Aran Norma	1998 Projection	1998 Actual	1998	1999 Total	2000 Total	2000 Quarterly	2000 Monthly
ID Code	Study Area Name	Projection	Actual	Difference	Total	Total	Quarterly	Monthly
	FARMERS MUTUAL COOP	\$127,788	\$129,167	\$1,379	\$122,052	\$122,328	\$30,582	\$10,194
	FARMERS MUTUAL TEL	\$117,084	\$97,300	(\$19,784)	\$90,204	\$90,072	\$22,518	\$7,506
	FARMERS TEL CO - BAT FARMERS TEL CO-ESSEX	\$28,260	\$25,989	(\$2,271) \$17,339	\$23,244 \$45,756	\$24,804	\$6,201 \$31,561	\$2,067 \$7,187
	FARMERS TEL CO-ESSEX	\$63,300 \$135,504	\$80,639 \$133,228	(\$2,276)	\$45,756 \$124,380	\$86,244 \$131,208	\$21,561 \$32,802	\$10,934
351179	FENTON CO-OP TEL CO	\$28,968	\$27,217	(\$1,751)	\$25,668	\$24,600	\$6,150	\$2,050
351186	GTE NORTH INC IA	\$0	\$0	\$0	\$0	\$0	\$0	\$0
	MID-IOWA TEL CO	\$69,156	\$59,703	(\$9,453)	\$60,564	\$56,700	\$14,175	\$4,725
	GOLDFIELD TEL CO	\$46,368	\$41,220	(\$5,148)	\$40,848	\$40,956	\$10,239	\$3,413
	RIVER VALLEY COOP GRAND MOUND COOP TEL	\$76,944 \$45,828	\$72,368 \$42,148	(\$4,576) (\$3,680)	\$67,476 \$41,904	\$70,740 \$39,360	\$17,685 \$9,840	\$5,895 \$3,280
	GRISWOLD CO-OP TEL	\$146,340	\$138,740	(\$3,660)	\$132,804	\$127,272	\$31,818	\$10,606
	HAWKEYE TEL CO	\$32,052	\$29,796	(\$2,256)	\$27,528	\$28,044	\$7,011	\$2,337
351202	HOSPERS TEL EXCH INC	\$55,008	\$49,459	(\$5,549)	\$49,956	\$46,968	\$11,742	\$3,914
	HUBBARD COOP ASSN	\$48,408	\$43,479	(\$4,929)	\$41,760	\$43,680	\$10,920	\$3,640
	HUXLEY COOP TEL CO	\$140,772	\$105,131	(\$35,641)	\$99,816	\$108,960	\$27,240	\$9,080
351206 351207	IAMO TEL CO - IA CONTEL IA DBA GTE IA	\$49,836 \$0	\$47,450 \$0	(\$2,386) \$0	\$42,384 \$0	\$45,012 \$0	\$11,253 \$0	\$3,751 \$0
	INTERSTATE 35 TEL CO	\$82,332	\$83,549	\$1,217	\$74,724	\$78,696	\$19,674	\$6,558
351212	JEFFERSON TEL CO -IA	\$188,820	\$86,398	(\$102,422)	\$171,720	\$258,012	\$64,503	\$21,501
351213	JORDAN SOLDIER VLY	\$103,008	\$156,084	\$53,076	\$89,508	\$65,592	\$16,398	\$5,466
	KALONA COOP TEL CO	\$124,488	\$118,477	(\$6,011)	\$114,072	\$116,724	\$29,181	\$9,727
351217 351220	KEYSTONE FRMS COOP  LA PORTE CITY TEL CO	\$74,724 \$103,740	\$71,464 \$95,326	(\$3,260) (\$8,414)	\$65,436 \$89,976	\$66,588 \$95,772	\$16,647 \$23,943	\$5,549 \$7,981
351220	LA MOTTE TEL CO	\$54,564	\$49,584	(\$4,980)	\$48,300	\$40,392	\$23,943 \$10,098	\$3,366
351223	LAUREL TEL CO, INC	\$28,404	\$21,104	(\$7,300)	\$19,476	\$18,264	\$4,566	\$1,522
351225	LEHIGH VALLEY COOP	\$113,148	\$104,204	(\$8,944)	\$96,948	\$98,160	\$24,540	\$8,180
	IOWA (CONT.)	***		(00.40)	212.222	****	0	
351228 351229	LONE ROCK CO-OP TEL LOST NATION-ELWOOD	\$22,872 \$36,864	\$22,526 \$44,213	(\$346) \$7,349	\$19,668 \$44,580	\$20,256 \$50,004	\$5,064 \$12,501	\$1,688 \$4,167
351229	NORTHEAST IOWA TEL	\$134,112	\$140,991	\$6,879	\$125,364	\$140,136	\$35,034	\$11,678
351232	LYNNVILLE TEL. CO.	\$23,004	\$22,897	(\$107)	\$20,172	\$45,960	\$11,490	\$3,830
	MANILLA TEL CO	\$41,484	\$38,354	(\$3,130)	\$36,096	\$36,588	\$9,147	\$3,049
	MARNE & ELK HORN TEL	\$106,512	\$102,953	(\$3,559)	\$90,816	\$97,128	\$24,282	\$8,094
	MARTELLE COOP ASSN	\$24,876	\$23,736	(\$1,140)	\$22,128	\$20,400	\$5,100	\$1,700
	MASSENA TEL CO MECHANICSVILLE TEL	\$52,668 \$49,980	\$49,552 \$45,920	(\$3,116) (\$4,060)	\$44,016 \$43,692	\$47,088 \$46,176	\$11,772 \$11,544	\$3,924 \$3,848
	MILES COOP TEL ASSN	\$46,452	\$44,481	(\$1,971)	\$42,024	\$45,228	\$11,307	\$3,769
	MILLER TEL CO - IA	\$19,068	\$14,872	(\$4,196)	\$13,440	\$11,940	\$2,985	\$995
	MINBURN TEL CO	\$37,596	\$36,906	(\$690)	\$34,548	\$36,432	\$9,108	\$3,036
	MINERVA VALLEY TEL	\$56,544	\$53,650	(\$2,894)	\$49,104	\$50,376	\$12,594	\$4,198
	MODERN COOP TEL CO MONTEZUMA MUTUAL TEL	\$76,620 \$134,976	\$71,929 \$122,573	(\$4,691) (\$12,403)	\$62,664 \$114,192	\$61,704 \$113,352	\$15,426 \$28,338	\$5,142 \$9,446
	MUTUAL TEL CO	\$42,192	\$39,649	(\$2,543)	\$35,628	\$40,404	\$10,101	\$3,367
	MEDIAPOLIS TEL CO	\$141,420	\$140,260	(\$1,160)	\$128,604	\$142,764	\$35,691	\$11,897
	MUTUAL TEL CO	\$303,300	\$298,090	(\$5,210)	\$291,228	\$295,980	\$73,995	\$24,665
	NORTH ENGLISH COOP	\$44,484	\$38,943	(\$5,541)	\$35,772	\$37,908	\$9,477	\$3,159
351259 351260	NORTHERN IOWA TEL CO NORTHWEST IOWA TEL	\$208,512 \$417,924	\$208,008 \$587,801	(\$504) \$169,877	\$193,056 \$715,428	\$190,356 \$682,956	\$47,589 \$170,739	\$15,863 \$56,913
	NORTHWEST TEL COOP	\$101,244	\$90,016	(\$11,228)	\$81,504	\$80,040	\$20,010	\$6,670
	NORWAY RURAL TEL CO	\$48,084	\$42,523	(\$5,561)	\$40,644	\$41,712	\$10,428	\$3,476
	OGDEN TEL CO - IA	\$98,868	\$85,966	(\$12,902)	\$85,872	\$92,664	\$23,166	\$7,722
	OLIN TEL CO, INC	\$55,512	\$54,487	(\$1,025)	\$48,180	\$55,104	\$13,776	\$4,592
	ONSLOW COOP TEL ASSN	\$21,984	\$19,626 \$10,064	(\$2,358)	\$17,388 \$16,100	\$16,824 \$17,412	\$4,206 \$4,252	\$1,402 \$1,451
	ORAN MUTUAL TEL CO PALO COOP TEL ASSN	\$19,800 \$53,424	\$19,064 \$49,866	(\$736) (\$3,558)	\$16,188 \$46,008	\$17,412 \$43,236	\$4,353 \$10,809	\$1,451 \$3,603
	PALMER MUTUAL TEL CO	\$25,956	\$23,237	(\$2,719)	\$21,552	\$21,492	\$5,373	\$1,791
351271	PANORA COOP TEL ASSN	\$199,248	\$126,435	(\$72,813)	\$127,776	\$102,396	\$25,599	\$8,533
	PEOPLES TEL CO - IA	\$56,484	\$51,493	(\$4,991)	\$51,612	\$52,284	\$13,071	\$4,357
	CENTURYTEL-POSTVILLE	\$134,352 \$10,333	\$144,392 \$19,654	\$10,040 (\$678)	\$135,384	\$157,308 \$16,716	\$39,327	\$13,109
	PRAIRIEBURG TEL CO PRESTON TEL CO	\$19,332 \$61,944	\$18,654 \$60,616	(\$678) (\$1,328)	\$16,440 \$55,992	\$16,716 \$56,496	\$4,179 \$14,124	\$1,393 \$4,708
	RADCLIFFE TEL CO	\$34,560	\$31,641	(\$2,919)	\$33,992	\$28,224	\$7,056	\$2,352
	READLYN TEL CO	\$41,604	\$39,113	(\$2,491)	\$36,180	\$38,280	\$9,570	\$3,190
	RINGSTED TEL CO	\$38,532	\$35,961	(\$2,571)	\$34,080	\$35,628	\$8,907	\$2,969
	ROCKWELL COOP ASSN	\$98,652	\$90,928	(\$7,724)	\$80,844	\$83,964	\$20,991	\$6,997
	ROYAL TEL CO RUTHVEN TEL EXCHANGE	\$139,356 \$50,772	\$188,873 \$51,696	\$49,517 \$924	\$119,400 \$50,292	\$128,676 \$50,112	\$32,169 \$12,528	\$10,723 \$4,176
	SAC COUNTY MUTUAL	\$73,932	\$68,051	(\$5,881)	\$62,412	\$65,844	\$12,526 \$16,461	\$4,176 \$5,487
	SCHALLER TEL CO	\$180,852	\$218,013	\$37,161	\$146,568	\$191,700	\$47,925	\$15,975
351292	SEARSBORO TEL CO	\$179,892	\$219,356	\$39,464	\$106,092	\$49,956	\$12,489	\$4,163
	SHARON TEL CO	\$86,220	\$84,320	(\$1,900)	\$78,624	\$82,632	\$20,658	\$6,886
	SCRANTON TEL CO	\$42,084	\$41,354	(\$730)	\$37,104	\$40,044	\$10,011	\$3,337
	SHELL ROCK TEL CO HEART OF IOWA COOP	\$56,976 \$179,592	\$60,081 \$144,403	\$3,105 (\$35,189)	\$56,784 \$141,468	\$84,312 \$121,896	\$21,078 \$30,474	\$7,026 \$10,158
	SOUTH SLOPE COOP TEL	\$303,036	\$302,889	(\$33,169)	\$284,808	\$292,296	\$73,074	\$24,358
	SOUTHWEST TEL EXCH	\$78,744	\$72,878	(\$5,866)	\$66,528	\$66,072	\$16,518	\$5,506
00.00.	1		\$58,809	(\$5,823)	\$59,052	\$58,812	\$14,703	\$4,901
351302	SPRINGVILLE COOP TEL	\$64,632						
351302 351303	SPRINGVILLE COOP TEL COOP TEL EXCHANGE SWISHER TEL CO	\$51,540 \$54,204	\$49,159 \$52,742	(\$2,381) (\$1,462)	\$44,556 \$50,496	\$45,360 \$56,424	\$11,340 \$14,106	\$3,780 \$4,702

Table 3.14
Local Switching Support Payment Projections by Study Area

Study Area		1998	1998	1998	1999	2000	2000	2000
ID Code	Study Area Name	Projection	Actual	Difference	Total	Total	Quarterly	Monthly
351306	SULLY TEL ASSOC	\$64,212	\$62,982	(\$1,230)	\$56,172	\$62,616	\$15,654	\$5,218
351307	SUPERIOR TEL COOP	\$28,764	\$27,801	(\$963)	\$25,260	\$24,996	\$6,249	\$2,083
351308	TEMPLETON TEL CO	\$27,552	\$23,858	(\$3,694)	\$22,488	\$21,924	\$5,481	\$1,827
351309	TERRIL TEL CO	\$135,192	\$152,417	\$17,225	\$97,692	\$102,636	\$25,659	\$8,553
351310	TITONKA TEL CO	\$40,140	\$35,354	(\$4,786)	\$33,468	\$34,344	\$8,586	\$2,862
351316	UNITED FARMERS TEL	\$82,212	\$95,910	\$13,698	\$81,600	\$98,064	\$24,516	\$8,172
351319	VAN BUREN TEL CO	\$165,372	\$160,996	(\$4,376)	\$149,232	\$141,840	\$35,460	\$11,820
351320	VAN HORNE COOP TEL	\$143,616	\$148,593	\$4,977	\$97,860	\$97,344	\$24,336	\$8,112
351322	VENTURA TEL CO, INC	\$39,120	\$38,621	(\$499)	\$36,168	\$41,064	\$10,266	\$3,422
351324	VILLISCA FARMERS TEL	\$93,528	\$87,876	(\$5,652)	\$81,612	\$82,368	\$20,592	\$6,864
351326	WALNUT TEL CO, INC	\$64,128	\$56,402	(\$7,726)	\$57,216	\$55,176	\$13,794	\$4,598
351327	WEBB-DICKENS TEL	\$67,404	\$71,141	\$3,737	\$65,724	\$78,312	\$19,578	\$6,526
351328	WEBSTER-CALHOUN COOP	\$318,684	\$296,695	(\$21,989)	\$245,460	\$243,576	\$60,894	\$20,298
351329	WELLMAN COOP TEL	\$72,192	\$68,770	(\$3,422)	\$63,828	\$70,848	\$17,712	\$5,904
351331	WEST IOWA TEL CO	\$267,144	\$232,966	(\$34,178)	\$216,540	\$218,556	\$54,639	\$18,213
351332	WEST LIBERTY TEL CO	\$225,648	\$222,154	(\$3,494)	\$212,568	\$221,244	\$55,311	\$18,437
351334	WESTERN IOWA ASSN	\$236,472	\$231,028	(\$5,444)	\$215,544	\$208,728	\$52,182	\$17,394
351335	WESTSIDE INDEPENDENT	\$30,288	\$25,583	(\$4,705)	\$24,120	\$24,096	\$6,024	\$2,008
	IOWA (CONT.)							
351336	WILTON TEL CO	\$111,696	\$110,016	(\$1,680)	\$107,976	\$108,624	\$27,156	\$9,052
351337	WINNEBAGO COOP ASSN	\$381,300	\$382,109	\$809	\$340,200	\$340,500	\$85,125	\$28,375
351342	WOOLSTOCK MUTUAL	\$24,624	\$22,498	(\$2,126)	\$19,692	\$20,640	\$5,160	\$1,720
351343	WYOMING MUTUAL TEL	\$42,036	\$37,085	(\$4,951)	\$35,988	\$37,380	\$9,345	\$3,115
351344	PRAIRIE TEL CO	\$138,492	\$92,923	(\$45,569)	\$93,396	\$85,704	\$21,426	\$7,142
351346	ACE TEL ASSN-IA	\$494,904	\$440,378	(\$54,526)	\$466,680	\$470,784	\$117,696	\$39,232
351405	HILLS TEL CO, INC-IA	\$249,708	\$245,069	(\$4,639)	\$226,512	\$252,084	\$63,021	\$21,007
351424	MABEL COOP TEL-IA	\$93,444	\$89,108	(\$4,336)	\$82,248	\$81,732	\$20,433	\$6,811
351790	CONTEL KS DBA GTE IA	\$0	\$0	\$0	\$0	\$0	\$0	\$0
351888	GRAND RIVER MUT-IA	\$680,580	\$416,304	(\$264,276)	\$402,840	\$370,908	\$92,727	\$30,909
355141	U S WEST, INC IA	\$0	\$0	\$0	\$0	\$0	\$0	\$0
TOTAL	IVANIOA O	040 400 000	<b>** ** ** ** ** ** ** **</b>	0011 011	<b>\$10.500.100</b>	010 500 001	<b>#</b> 0.000.000	<b>#</b> 4 400 000
TOTAL	KANSAS	\$13,189,620	\$14,131,234	\$941,614	\$13,502,196	\$13,598,664	\$3,399,666	\$1,133,222
411317	UNITED OF EASTERN KS	\$0	\$0	\$0	\$0	\$0	\$0	\$0
411746	BLUE VALLEY TEL CO	\$600,492	\$661,990	\$61,498	\$581,724	\$829,008	\$207,252	\$69,084
411756	COLUMBUS TELEPHONE	\$187,872	\$168,893	(\$18,979)	\$172,728	\$173,208	\$43,302	\$14,434
411758 411761	COUNCIL GROVE TEL CO	\$127,944	\$128,327	\$383	\$116,868	\$133,020	\$33,255	\$11,085
	CUNNINGHAM TEL CO	\$195,840	\$75,822	(\$120,018)	\$98,904	\$81,168	\$20,292	\$6,764
411764	ELKHART TEL CO INC	\$490,248	\$597,922	\$107,674	\$487,848	\$599,952	\$149,988	\$49,996
411777	GOLDEN BELT TEL ASSN	\$537,228	\$520,528	(\$16,700)	\$596,664	\$536,088	\$134,022	\$44,674
411778	GORHAM TEL CO	\$40,296	\$41,778	\$1,482	\$33,600	\$38,532	\$9,633	\$3,211
411780	HAVILAND TEL CO	\$364,092	\$333,559	(\$30,533)	\$312,984	\$294,324	\$73,581	\$24,527
411781 411782	H & B COMMUNICATIONS HOME TEL CO	\$136,764 \$373,920	\$164,556 \$341,060	\$27,792 (\$32,860)	\$143,232 \$363,720	\$195,588 \$450,048	\$48,897 \$112,512	\$16,299 \$37,504
	J. B. N. TEL CO INC							\$37,504 \$15,186
411785 411788	KANOKLA TEL ASSN-KS	\$196,668 \$416,100	\$154,126 \$409,573	(\$42,542) (\$6,527)	\$131,124 \$457,896	\$182,232 \$207,156	\$45,558 \$51,789	\$15,100
411700	LA HARPE TEL CO INC	\$29,940	\$45,988	\$16,048	\$24,660	\$52,272	\$13,068	\$4,356
411791	MADISON TEL CO INC							\$13,096
411807	MOKAN DIAL INC-KS	\$95,496 \$514,284	\$101,259	\$5,763 \$70,860	\$153,876 \$407,640	\$157,152	\$39,288	\$5,616
411807			\$585,144		\$497,640 \$429,588	\$67,392	\$16,848	\$29,646
411809	MOUNDRIDGE TEL CO MUTUAL TEL CO	\$314,232 \$64,500	\$308,826 \$89,769	(\$5,406) \$25,269	\$429,566 \$79,932	\$355,752 \$92,340	\$88,938 \$23,085	\$29,646 \$7,695
	PEOPLES MUTUAL TEL							\$14,420
411814 411817	PIONEER TEL ASSN INC	\$112,656 \$1.058.748	\$150,395 \$1.414.288	\$37,739 \$355,540	\$142,224 \$1.361.076	\$173,040 \$1.591.632	\$43,260 \$397,908	\$132,636
	CRAW-KAN TEL COOP	\$982,776	\$794,254	(\$188,522)	\$871,092	\$790,440	\$397,908 \$197,610	\$65,870
411820	RAINBOW TEL COOP	\$180,900	\$178,914	(\$1,986)	\$157,452	\$164,100	\$41,025	\$13,675
411826	RURAL TEL SERVICE CO	\$1,061,796	\$1,351,468	(\$1,966) \$289,672	\$980,352	\$1,047,960	\$41,025 \$261,990	\$13,675
411827	S & T TEL COOP ASSN	\$526,884	\$703.062	\$176,178	\$661,092	\$752,592	\$188,148	\$62,716
411829	S & A TEL COOP ASSIN	\$120,132	\$121,051	\$176,176	\$143,088	\$168,384	\$42,096	\$14,032
411831	S. CENTRAL TEL - KS	\$120,132	\$103,488	\$919	\$143,088	\$106,332	\$26,583	\$8,861
411833	SOUTHERN KANSAS TEL	\$829,404	\$841,859	\$12,455	\$797,580	\$785,676	\$26,563 \$196,419	\$65,473
411835	SUNFLOWER TEL CO	\$595,740	\$663,125	\$12,455 \$67,385	\$618,228	\$663,924	\$196,419 \$165,981	\$55,327
411839	TRI-COUNTY TEL ASSN	\$279,408	\$274,243	(\$5,165)	\$229,092	\$252,612	\$63,153	\$21,051
411840	TWIN VALLEY TEL INC	\$279,406 \$346,548	\$321,849	(\$24,699)	\$229,092 \$359,448	\$332,964	\$83,241	\$27,747
411841	UNITED TEL ASSN	\$511,332	\$362,000	(\$149,332)	\$389,556	\$312,372	\$78,093	\$26,031
411842	UTC OF KANSAS	\$0	\$302,000	(\$149,332) \$0	\$369,556 \$0	\$312,372	\$76,093	\$20,031
411845	WAMEGO TEL CO INC	\$292,488	\$264,114	(\$28,374)	\$258,912	\$276,180	\$69,045	\$23,015
411847	WHEAT STATE TEL, INC	\$352,284	\$326,850	(\$25,434)	\$346,308	\$355,308	\$88,827	\$29,609
411849	WILSON TEL CO INC	\$280,032	\$269,888	(\$10,144)	\$313,608	\$317,832	\$79,458	\$26,486
411852	ZENDA TEL COMPANY	\$79,752	\$97,071	\$17,319	\$92,340	\$115,464	\$28,866	\$9,622
411957	UTC-MO DBA UTC-SE KS	\$477,744	\$730,097	\$252,353	\$516,276	\$566,040	\$141,510	\$47,170
412030	TOTAH TELEPHONE CO	\$311,592	\$434,098	\$122,506	\$467,196	\$380,580	\$95,145	\$31,715
415214	SOUTHWESTERN BELL-KS	\$0	\$0	\$0	\$0	\$0	\$0	\$0
		Ψ	ΨΟ	Ψ0	Ψ	ψ3	ψ3	ΨΟ
TOTAL	KENTUCKY	\$5,458,200	\$5,490,674	\$32,474	\$4,943,640	\$4,965,276	\$1,241,319	\$413,773
260396	BALLARD RURAL COOP	\$429,264	\$423,573	(\$5,691)	\$397,524	\$381,684	\$95,421	\$31,807
260398	BRANDENBURG TEL CO	\$930,156	\$914,308	(\$15,848)	\$677,712	\$682,488	\$170,622	\$56,874
	DUO COUNTY TEL COOP	\$307,824	\$282,010	(\$25,814)	\$264,060	\$306,156	\$76,539	\$25,513
260401	ALLTEL KENTUCKY	\$240,660	\$282,203	\$41,543	\$302,436	\$242,964	\$60,741	\$20,247
260406	FOOTHILLS RURAL COOP	\$346,452	\$421,224	\$74,772	\$353,532	\$437,172	\$109,293	\$36,431
260407	GTE SOUTH INC KY	\$0	\$0	\$0	\$0	\$0	\$0	\$0
260408	GEARHEART-COALFIELDS	\$292,704	\$284,168	(\$8,536)	\$300,792	\$243,384	\$60,846	\$20,282
	CONTEL KY DBA GTE KY	\$0	\$0		\$0	\$0	\$0	\$0
		, ,,,,,,,,,,,,,,,,,,,,,,,,,,,,,,,,,,,,,	70	, ,,,,,,,,,,,,,,,,,,,,,,,,,,,,,,,,,,,,,	, , ,	, ,,,,,,,,,,,,,,,,,,,,,,,,,,,,,,,,,,,,,	, ,,,,,,,,,,,,,,,,,,,,,,,,,,,,,,,,,,,,,	Ψ

Table 3.14 Local Switching Support Payment Projections by Study Area

Study Area		1998	1998	1998	1999	2000	2000	2000
ID Code	Study Area Name	Projection	Actual	Difference	Total	Total	Quarterly	Monthly
		.,					,	
260411	LESLIE COUNTY TEL CO	\$161,028	\$174,960	\$13,932	\$196,776	\$186,480	\$46,620	\$15,540
260411	LEWISPORT TEL CO	\$133,512	\$128,934	(\$4,578)	\$124,812	\$118,296	\$29,574	\$9,858
	LOGAN TEL. COOP. INC							
260413		\$367,824	\$369,100	\$1,276	\$345,984	\$337,020	\$84,255	\$28,085
260414	MOUNTAIN RURAL COOP	\$346,344	\$335,587	(\$10,757)		\$338,208	\$84,552	\$28,184
260415	PEOPLES RURAL COOP	\$260,244	\$242,623	(\$17,621)	\$238,476	\$203,472	\$50,868	\$16,956
260417	SALEM TEL CO	\$132,588	\$125,658	(\$6,930)	\$122,976	\$121,152	\$30,288	\$10,096
260418	SOUTH CENTRAL RURAL	\$576,636	\$575,729	(\$907)	\$410,052	\$430,236	\$107,559	\$35,853
260419	THACKER/GRIGSBY TEL	\$322,152	\$334,081	\$11,929	\$316,704	\$306,348	\$76,587	\$25,529
260421	WEST KENTUCKY RURAL	\$610,812	\$596,516	(\$14,296)	\$563,700	\$630,216	\$157,554	\$52,518
200421		\$010,012	ψ550,510	(\$14,230)	ψ505,700	ψ030,210	\$137,334	Ψ32,310
	KENTUCKY (CONT.)	•	•			•	•	
265061	CINCINNATI BELL-KY	\$0	\$0	\$0	\$0	\$0	\$0	\$0
265182	SO CENTRAL BELL-KY	\$0	\$0	\$0	\$0	\$0	\$0	\$0
TOTAL	LOUISIANA	\$7,821,996	\$6,574,765	(\$1,247,231)	\$7,374,156	\$6,710,328	\$1,677,582	\$559,194
270423	CENTURYTEL-CENTR LA	\$620,556	\$427,498	(\$193,058)	\$596,784	\$521,976	\$130,494	\$43,498
270424	CENTURYTEL-SE LA	\$442,968	\$253,424	(\$189,544)		\$292,164	\$73,041	\$24,347
270425	CAMERON TEL CO - LA	\$1,040,400	\$1,143,551	\$103,151	\$1,246,332	\$1,097,160	\$274,290	\$91,430
270426	CAMPTI-PLEASANT HILL	\$174,300	\$139,553	(\$34,747)		\$118,704	\$29,676	\$9,892
270427	CENTURYTEL-CHATHAM	\$172,620	\$98,499	(\$74,121)		\$120,852	\$30,213	\$10,071
270428	DELCAMBRE TEL CO	\$77,196	\$76,046	(\$1,150)	\$71,532	\$75,912	\$18,978	\$6,326
270429	EAST ASCENSION TEL	\$589,320	\$471,277	(\$118,043)	\$472,032	\$448,668	\$112,167	\$37,389
270430	ELIZABETH TEL CO	\$256,152	\$176,406	(\$79,746)	\$189,516	\$184,668	\$46,167	\$15,389
270431	CENTURYTEL-NW LA	\$629,256	\$521,035	(\$108,221)	\$451,128	\$595,992	\$148,998	\$49,666
270432	KAPLAN TEL CO	\$209,172	\$212,391	\$3,219	\$195,240	\$201,216	\$50,304	\$16,768
270433	LAFOURCHE TEL CO	\$1,049,256	\$1,073,980	\$24,724	\$1,033,812	\$973,476	\$243,369	\$81,123
270433	CENTURYTEL-EVANGELIN		. , ,		\$496,824		\$104,304	\$34,768
		\$537,072	\$345,186	(\$191,886)		\$417,216		
270435	NORTHEAST LOUISIANA	\$54,720	\$72,456	\$17,736	\$74,964	\$87,300	\$21,825	\$7,275
270436	CENTURY NORTH LA	\$775,392	\$450,192	(\$325,200)	\$644,016	\$539,748	\$134,937	\$44,979
270438	RESERVE TEL CO	\$372,636	\$629,132	\$256,496	\$721,788	\$504,972	\$126,243	\$42,081
270439	CENTURYTEL-RINGGOLD	\$178,560	\$60,730	(\$117,830)	\$71,220	\$77,400	\$19,350	\$6,450
270440	CENTURYTEL - EAST LA	\$167,964	\$108,112	(\$59,852)	\$114,840	\$106,140	\$26,535	\$8,845
270441	STAR TEL CO	\$201,048	\$107,764	(\$93,284)	\$104,220	\$111,576	\$27,894	\$9,298
270442	CENTURYTEL-SW LA	\$273,408	\$207,533	(\$65,875)	\$267,672	\$235,188	\$58,797	\$19,599
275183	SO CENTRAL BELL-LA	\$0	\$0	(\$05,675) \$0			\$0	\$0
2/5163	SO CENTRAL BELL-LA	\$0	Φ0	\$0	\$0	\$0	Φ0	Φ0
TOTAL	MAINE	\$6,035,880	\$7,714,481	\$1,678,601	\$6,612,156	\$7,473,528	\$1,868,382	\$622,794
100002	BRYANT POND TEL CO	\$336,456	\$509,435	\$172,979	\$336,456	\$466,692	\$116,673	\$38,891
100003	LINCOLNVILLE TEL CO	\$405,060	\$663,887	\$258,827	\$638,940	\$695,808	\$173,952	\$57,984
100004	CHINA TEL CORP	\$278,460	\$274,245	(\$4,215)	\$301,452	\$291,324	\$72,831	\$24,277
100005	COBBOSSEECONTEE TEL	\$51,696	\$40,458	(\$11,238)	\$37,440	\$38,004	\$9,501	\$3,167
	ISLAND TEL CO	\$158,880	\$323,483	\$164,603	\$164,784	\$357,792	\$89,448	\$29,816
100010	HAMPDEN TEL CO	\$99,384	\$112,530	\$13,146	\$145,392	\$133,284	\$33,321	\$11,107
100011	HARTLAND & ST ALBANS	\$122,196	\$205,243	\$83,047	\$217,188	\$219,132	\$54,783	\$18,261
100015	COMMUNITY SERVICE	\$312,504	\$385,469	\$72,965	\$349,500	\$384,168	\$96,042	\$32,014
100019	OXFORD COUNTY TEL	\$317,004	\$345,800	\$28,796	\$311,556	\$329,736	\$82,434	\$27,478
100020	PINE TREE TEL & TEL	\$349,752	\$371,784	\$22,032	\$336,840	\$347,352	\$86,838	\$28,946
100022	SACO RIVER TEL & TEL	\$409,500	\$429,451	\$19,951	\$393,744	\$373,596	\$93,399	\$31,133
100024	SOMERSET TEL CO	\$596,580	\$735,078	\$138,498	\$730,308	\$806,784	\$201,696	\$67,232
100025	STANDISH TEL CO	\$1,008,552	\$1,191,323	\$182,771	\$845,844	\$937,416	\$234,354	\$78,118
100027	UNION RIVER TEL CO	\$130,020	\$148,076	\$18,056	\$155,988	\$152,916	\$38,229	\$12,743
	UNITY TEL CO., INC.	\$367,128	\$377,328	\$10,200	\$394,740	\$395,844	\$98,961	\$32,987
	*							\$14.394
	WARREN TEL CO	\$141,456	\$157,565	\$16,109	\$155,796	\$172,728	\$43,182	. ,
	WEST PENOBSCOT TEL	\$171,888	\$214,878	\$42,990	\$236,712	\$234,900	\$58,725	\$19,575
	NORTHLAND TEL CO-ME	\$529,296	\$911,903	\$382,607	\$533,604	\$804,528	\$201,132	\$67,044
103315	MID MAINE TELECOM	\$250,068	\$316,545	\$66,477	\$325,872	\$331,524	\$82,881	\$27,627
105111	NEW ENGLAND TEL-ME	\$0	\$0	\$0	\$0	\$0	\$0	\$0
1								
TOTAL	MARYLAND	\$497,916	\$473,396	(\$24,520)	\$444,768	\$460,944	\$115,236	\$38,412
180216	ARMSTRONG TEL OF MD	\$497,916	\$473,396	(\$24,520)	\$444,768	\$460,944	\$115,236	\$38,412
	C & P TEL CO OF MD	\$0	\$0	\$0	\$0	\$0	\$0	\$0
		ΨΟ	ΨΟ	ΨΟ	ΨΟ	ΨΟ	ΨΟ	ΨΟ
TOTAL	MASSACHUSETTS	¢200.000	¢202 E70	¢474 E00	\$27E 064	\$470,220	\$147 FEF	¢20.405
	MASSACHUSETTS	\$208,980	\$383,572	\$174,592	\$375,864		\$117,555	\$39,185
110036	GRANBY TEL & TEL -MA	\$97,512	\$209,069	\$111,557	\$210,492	\$285,228	\$71,307	\$23,769
110037	RICHMOND TEL CO	\$111,468	\$174,503	\$63,035	\$165,372	\$184,992	\$46,248	\$15,416
115112	NEW ENGLAND TEL-MA	\$0	\$0	\$0	\$0	\$0	\$0	\$0
1					]			
TOTAL	MICHIGAN	\$9,211,488	\$8,270,244	(\$941,244)	\$7,909,368	\$7,869,024	\$1,967,256	\$655,752
310669	ALLENDALE TEL CO	\$241,428	\$265,139	\$23,711	\$243,132	\$296,112	\$74,028	\$24,676
310671	CENTURY TEL. MIDWEST	\$821,748	\$582,947	(\$238,801)		\$610,152	\$152,538	\$50,846
	COMM CORP OF MI	\$242,616	\$176,344	(\$66,272)		\$175,332	\$43,833	\$14,611
310675	BARAGA TEL CO	\$235,044	\$232,477	(\$2,567)		\$219,948	\$54,987	\$18,329
	BARRY COUNTY TEL CO	\$252,192	\$260,494	\$8,302	\$238,476	\$234,444	\$58,611	\$19,537
310677	ISLAND TEL CO	\$117,456	\$147,665	\$30,209	\$143,844	\$168,192	\$42,048	\$14,016
310678	BLANCHARD TEL ASSN	\$76,356	\$99,684	\$23,328	\$84,084	\$97,968	\$24,492	\$8,164
310679	BLOOMINGDALE TEL CO	\$83,772	\$91,022	\$7,250	\$95,160	\$94,368	\$23,592	\$7,864
310680	CHIPPEWA COUNTY TEL	\$459,084	\$148,060	(\$311,024)		\$189,996	\$47,499	\$15,833
310682	FRONTIER-MICHIGAN	\$1,072,452	\$169,742	(\$902,710)		\$169,740	\$42,435	\$14,145
310683	CARR TEL CO	\$1,072,452	\$119,004	\$33,696	\$271,066 \$126,936	\$169,740 \$124,284	\$42,435 \$31,071	\$14,145 \$10,357
310685	CHATHAM TEL CO - MI	\$134,628	\$170,506	\$35,878	\$182,580	\$197,820	\$49,455	\$16,485
310688	CLIMAX TEL CO	\$435,588	\$355,990	(\$79,598)		\$262,128	\$65,532	\$21,844
310689	CENTURYTEL-UPPER MI	\$770,112	\$314,366	(\$455,746)	\$299,172	\$308,076	\$77,019	\$25,673

Table 3.14
Local Switching Support Payment Projections by Study Area

Sudy Area									
MICHIGAN   CONT		ı		1998					2000
	ID Code	Study Area Name	Projection	Actual	Difference	Total	Total	Quarterly	Monthly
									<b> </b>
196802   DRENTHE TELCO			2100.010	*****	201011	2100 500	<b>^</b> 1.00.001	<b>.</b>	212.22
100666   THE NOTHIN NO.									
310902  CENTURY PARCHIGAD   50   50   50   50   50   50   50   5	1								
107070   CAPTURY OF MUDICINGNA   50   50   50   50   50   50   50   5									
MAINTON   ACEPTIC   MICHIGAN   \$309,244   \$15,560   \$151,141   \$100,404   \$150,604   \$151,606   \$									
360706    STATES	1								
190706   ENTURY-NORTH MICH   \$121,044   \$112,680   \$116,890   \$116,890   \$116,890   \$116,890   \$116,890   \$116,990   \$1									
Section   Sect									
MIDWAY TEL CO	1								
101713   101714   00170   10									
101717   ODDENTELOO   \$22,160   \$100,261   \$40,481   \$71,282   \$113,304   \$28,262   \$39,472   \$310720   PRINSULATEL O-MI   \$134,676   \$124,488   \$8,883   \$277,473   \$35,279   \$33,577   \$35,279   \$33,577   \$310720   PRINSULATEL O-MI   \$134,676   \$124,488   \$8,883   \$277,473   \$22,4017   \$25,200   \$33,272   \$31,050   \$31,072   PRINSULATEL O-MI   \$134,676   \$124,488   \$8,881,197   \$101,729   \$224,017   \$25,200   \$33,272   \$31,050   \$31,072   \$101,729   \$32,000   \$31,072									
1017172   ONTOMICON COUNTYTEL   \$307.060   \$344.533   \$327.773   \$500.244   \$430.548   \$107.627   \$350.767   \$310.721   \$10.721   \$300.720   \$10.721   \$320.721   \$300.721   \$									
3107272   PIENDONTELCO   \$124,858   \$14,876   \$394,972   \$394,071   \$301,072   \$394,071   \$301,072   \$394,071   \$301,072   \$394,071   \$301,072   \$394,071   \$301,072   \$394,071   \$301,072   \$394,071   \$301,072   \$394,071   \$301,072   \$394,071   \$301,072   \$394,071   \$301,072   \$394,071   \$301,072   \$394,071   \$301,072   \$394,071   \$301,072   \$394,071   \$301,072   \$394,071   \$301,072   \$301,07							. ,		
SIGNOTE   PIGEON TEL CO									
SAND CREEK TEL CO	1								
\$191726   \$1918000   \$19180000   \$19180000   \$19180000   \$19180000   \$19180000   \$19180000   \$19180000   \$19180000   \$19180000   \$19180000   \$19180000   \$19180000   \$19180000   \$19180000   \$19180000   \$19180000   \$19180000   \$19180000   \$191800000   \$191800000   \$191800000   \$191800000   \$191800000   \$191800000   \$1918000000   \$191800000000000000000000000000000000000	1								
\$107222   DPRED PRINISULA TEL   \$98,672   \$1.08.052   \$73.04.076   \$1.02.2160   \$	1								
3107734   MURCHITCH   \$886,472   \$1,056,521   \$73,049   \$1,022,160   \$1,046,668   \$22,947   \$7.894,310735   \$10734   \$10737   \$									
310773   WALDRON TEL CO									
3107373   WINT FILC OC   \$48,972   \$82,117   \$13,146   \$59,186   \$60,720   \$315,180   \$5,070   \$310737   WINT FILC OC   \$228,728   \$228,132   \$55,644   \$228,780   \$254,052   \$36,313   \$21,171   \$310333   \$310737   WINT FILC OC   \$12,000   \$17,515,801   \$65,837,200   \$37,500   \$0   \$0   \$0   \$0   \$0   \$0   \$0									
3107373   WINNTELOO									
310736   WOLVERINETEL CO   \$226,728   \$282,132   \$55,494   \$228,780   \$224,052   \$53,513   \$221,177   \$313033   \$CONTEL-SOUTH DBA GTE   \$0   \$0   \$0   \$0   \$0   \$0   \$0   \$									
319093   CONTREL-SOUTH DBA GTE   S0   S0   S0   S0   S0   S0   S0   S					, ,				
151590   MICHIGAN BELLTEL CO   \$0   \$0   \$0   \$0   \$0   \$0   \$0   \$									
TOTAL   MINNESOTA   \$18,109,539   \$17,015,801   \$593,729   \$17,304,876   \$4,326,219   \$1,442,073   \$136,1100   \$0.000	1								
1861140   CONTEL MN DBA GTE MN   \$34,652   \$434,062   \$87,505   \$50	313090	IWIGHIGAN BELL TEL CO	φυ	φυ	ΦΟ	φυ	φυ	ΦΟ	φ0 
1861140   CONTEL MN DBA GTE MN   \$34,652   \$434,062   \$87,505   \$50	TOTAL	MINNESOTA	\$18 109 530	\$17 515 801	(\$593 729)	\$17 085 120	\$17 304 876	\$4 326 219	\$1 442 073
S61166   GTE NORTH INC IMN							* , ,		
Self373   WINNERAGO COOP ASSN   \$90,200   \$73,399   \$(1.921)   \$59,828   \$588,004   \$17,001   \$5,667   \$361346   ACE CEL ASSN-MM   \$922,212   \$43,908   \$13,807   \$136,152   \$150,000   \$37,500   \$37,500   \$31,500   \$31,540   \$13,847   \$14,841									
September   Sept	1								
Safi343   MILDERNESS VALLEY   \$7,650   \$10,966   \$3,316   \$7,716   \$7,902   \$19,000   \$37,500   \$12,500   \$361348   MILDERNESS VALLEY   \$7,650   \$30,966   \$3,316   \$7,716   \$7,902   \$19,803   \$361353   \$1707 FG BARNESVILLE   \$109,152   \$96,905   \$12,2471   \$700,556   \$52,6008   \$131,502   \$43,834   \$361353   \$1707 FG BARNESVILLE   \$109,152   \$96,905   \$12,2471   \$700,556   \$52,6008   \$131,502   \$43,834   \$361356   \$160,000   \$162,868   \$169,292   \$16,424   \$142,044   \$135,888   \$33,372   \$11,324   \$361357   \$14,000   \$260,000   \$20	1								
361363 ARVING TEL CO   \$808,200 S09,979 (\$12,247)   \$80,006 S3,316 S7,716 S7,932 S1,983 S861 S61360 ARVING TEL CO   \$808,200 S09,979 (\$12,247)   \$80,006 S4,728 S23,682 S7,894 S61368 BRITON COOP TEL CO   \$152,888 S169,292 S16,424 S14,006 S4,728 S23,682 S7,894 S61368 BRITON COOP TEL CO   \$213,756 S290,447 S76,691 S228,696 S276,252 S69,063 S23,201 S61368 BLUE EARTH YALLEY S311,108 S6,984 S273,612 S63,054,72 S76,388 S25,631 S61368 BLUE EARTH YALLEY S311,108 S6,984 S273,612 S73,612 S63,054,72 S76,388 S25,631 S61368 BLUE EARTH YALLEY S311,108 S6,984 S273,612 S73,612 S79,893 S2,613 S61365 CALLAWAY TEL CO   \$30,02.22 S401,375 S99,143 S284,940 S454,056 S113,514 S37,838 S61365 CALLAWAY TEL CO   \$34,02.27 S61,000,000 S79,000						. ,			
Self-360									
361363   GITY OF BARNESYILLE   \$109.152   \$96.905   \$94.728   \$23,682   \$7.894   \$361366   BARTON COOP TEL CO   \$152,868   \$169.292   \$16,424   \$142,044   \$142,044   \$136,888   \$33,972   \$25,666   \$322,666   \$222,666   \$326,666	1								
36136  BENTON COOP TEL CO									
361375   BLACKDUCK TEL CO   \$213,756   \$290,447   \$76,691   \$222,696   \$276,525   \$69,063   \$230,572   \$313,584   \$311,184   \$318,108   \$6,998   \$273,615   \$205,674   \$305,472   \$324,546   \$327,815   \$273,615   \$328,494   \$345,056   \$113,514   \$378,388   \$31382   \$21,40MAY TEL CO   \$30,024   \$33,754   \$22,270   \$29,928   \$33,932   \$79,933   \$2,691   \$33,932   \$2,691   \$33,932   \$2,691   \$33,932   \$2,691   \$33,932   \$33,932   \$2,691   \$33,932   \$33,932   \$34,940   \$34,640   \$34,642   \$33,754   \$32,75									
S81382   BILLE EARTH VALLEY									
S811936   SALLAWAY TEL CO									
\$861365   CALLAWAY TEL CO									
361377   CALAR CITY TEL EXCH   \$233,184   \$133,370   \$(100,814)   \$513,816   \$125,76   \$23,294   \$10,798   \$361377   \$(10,ARA CITY TEL EXCH   \$233,184   \$13,370   \$(100,814)   \$513,816   \$125,76   \$23,294   \$10,798   \$361377   \$(10,ARA CITY TEL EXCH   \$231,814   \$13,370   \$(100,814)   \$138,816   \$125,76   \$32,294   \$10,798   \$361377   \$(10,ARA CITY TEL EXCH   \$327,600   \$327,600   \$267,762   \$(583,298)   \$227,540   \$228,744   \$57,186   \$19,062   \$361374   \$ARROWHEAD COMM CORP   \$61,116   \$53,248   \$(57,686)   \$77,244   \$116,444   \$29,112   \$9,704   \$361375   \$MID-COMMUNICATIONS   \$349,880   \$376,375   \$26,695   \$336,696   \$320,676   \$80,169   \$262,733   \$361380   \$DLAVAN TEL CO   \$30,576   \$320,166   \$1440   \$22,7084   \$30,036   \$7,509   \$2,503   \$361381   \$DLAVAN TEL CO   \$42,984   \$41,723   \$12,611   \$39,960   \$66,912   \$16,728   \$5,576   \$361381   \$46,647   \$174,696   \$32,370   \$21,684   \$26,112   \$6,528   \$21,176   \$361381   \$46,647   \$174,696   \$35,520   \$16,696   \$200,788   \$32,197   \$17,399   \$361387   \$EMRINES MUTUAL TEL   \$126,300   \$117,253   \$14,976   \$127,008   \$173,796   \$343,449   \$1									
361370   CLARA CITY TEL EXCH   \$233,184   \$123,370   \$(\$108,814)   \$138,816   \$129,576   \$32,294   \$10,788   \$361372   CLEMENTS TEL CO   \$342,766   \$267,762   \$(\$53,289)   \$237,540   \$228,744   \$57,186   \$19,062   \$361374   ARROWHEAD COMM CORP   \$61,116   \$53,248   \$(\$7,866)   \$77,244   \$116,448   \$29,112   \$9,704   \$116,748   \$29,112   \$9,704   \$10,000   \$10,00	1				, , ,				
361372   CLEMENTS TEL CO	1								
S81373   CONSOLIDATED TEL CO	1								
S61374   ARROWHEAD COMM CORP   S61,116   \$53,248   \$(\$7,869)   \$77,244   \$116,448   \$29,112   \$9,704   \$361375   MID-COMMUNICATIONS   \$349,680   \$336,375   \$26,695   \$336,696   \$320,676   \$80,169   \$22,503   \$361381   DUNNELL TEL CO   \$330,576   \$32,016   \$1,440   \$32,772   \$31,524   \$7,881   \$2,6273   \$361381   DUNNELL TEL CO   \$42,984   \$41,723   \$12,261   \$39,006   \$69,912   \$16,728   \$5,576   \$361384   EASTON TEL CO   \$42,984   \$41,723   \$12,261   \$36,228   \$21,776   \$361385   EAST OTTER TAIL TEL   \$753,072   \$647,014   \$8,520   \$870,132   \$636,972   \$15,243   \$53,081   \$361385   EAST OTTER TAIL TEL   \$753,072   \$647,014   \$8,520   \$870,132   \$636,972   \$159,243   \$53,081   \$361385   EAST OTTER TAIL TEL   \$753,072   \$647,014   \$8,520   \$164,976   \$142,728   \$35,686   \$11,894   \$361385   FARMERS MUTUAL TEL   \$126,300   \$113,333   \$136,976   \$142,728   \$35,682   \$11,894   \$361395   FEDRATED TEL COOP   \$214,020   \$171,253   \$42,676   \$127,008   \$173,796   \$43,449   \$14,483   \$16395   GARDONVILLE COOP TEL   \$162,600   \$194,000   \$171,253   \$42,676   \$127,008   \$173,796   \$43,449   \$14,483   \$16395   GARDONVILLE COOP TEL   \$140,616   \$161,447   \$20,831   \$146,608   \$147,000   \$367,500   \$12,600   \$136,000   \$142,000   \$173,796   \$43,449   \$14,483   \$16395   GARDONVILLE COOP TEL   \$140,616   \$161,447   \$20,831   \$146,608   \$147,000   \$367,500   \$12,250   \$12,250   \$10,000   \$170,000   \$367,500   \$12,250   \$10,000   \$170,000   \$367,500   \$12,250   \$12,000   \$170,000   \$367,500   \$12,250   \$10,000   \$170,000   \$367,500   \$12,250   \$10,000   \$	1								
361375   MID-COMMUNICATIONS   \$349,680   \$376,375   \$26,685   \$336,696   \$320,676   \$80,169   \$26,723   361381   DUNNELL TEL CO	361374	ARROWHEAD COMM CORP							
361380   DELAYAN TEL CO	1							\$80,169	
381381   DUNNELL TEL CO	361380	DELAVAN TEL CO		\$32,016	\$1,440				
Sacistic	361381	DUNNELL TEL CO	\$38,064		(\$3,474)				
361385	361383	EAGLE VALLEY TEL CO							
361385	361384				, , ,				
361387   EMILY COOP TEL CO		EAST OTTER TAIL TEL							
361387   EMILY COOP TEL CO					. , ,		. ,		,
361389	1								
Section   Sect							. ,		
FELTON TEL CO. INC.   \$62,040   \$89,509   \$27,469   \$82,188   \$75,216   \$18,804   \$6,268   \$361395   \$GARDEN VALLEY TEL CO   \$693,780   \$596,734   \$97,046   \$592,464   \$738,396   \$184,599   \$61,533   \$61399   \$GARDONVILLE COOP TEL   \$140,616   \$161,447   \$20,831   \$148,608   \$147,000   \$36,750   \$12,250   \$361399   \$GRANADA TEL CO   \$29,256   \$34,013   \$4,757   \$38,340   \$50,736   \$12,684   \$4,228   \$361401   \$HALSTAD TEL CO   \$223,500   \$200,022   \$(\$23,478)   \$182,952   \$170,256   \$42,564   \$14,188   \$361403   \$HARMONY TEL CO   \$89,208   \$92,761   \$3,553   \$83,568   \$85,464   \$21,366   \$7,122   \$361405   \$HALSTEL CO, INC   \$83,640   \$75,414   \$8,2266   \$71,256   \$68,004   \$17,001   \$5,667   \$361409   \$HULS TEL CO, INC   \$83,640   \$75,414   \$8,2266   \$71,256   \$68,004   \$17,001   \$5,667   \$361409   \$HUTCHINSON TEL CO   \$300,816   \$248,692   \$21,77,76   \$1315,516   \$78,879   \$26,293   \$361410   \$JOHNSON TEL CO   \$177,576   \$181,425   \$3,849   \$188,676   \$196,308   \$49,077   \$16,359   \$361412   \$KASSON & MANTORVILLE   \$205,200   \$202,998   \$(\$2,202)   \$201,384   \$188,616   \$47,154   \$15,718   \$361412   \$MID STATE DBA KMP   \$120,276   \$135,717   \$15,441   \$114,180   \$125,412   \$31,353   \$10,451   \$361419   \$MID STATE DBA KMP   \$120,276   \$30,783   \$(\$11,709)   \$35,940   \$22,452   \$5,613   \$1,871   \$361422   \$00,000   \$1,000   \$36,600   \$361424   \$361424   \$00,000   \$361424   \$361424   \$361424   \$361424   \$361424   \$361424   \$361424   \$361424   \$361424   \$361424   \$361424   \$361424   \$361424   \$361425   \$361,363   \$361,363   \$361,363   \$361,363   \$361439   \$361					(\$42,767)				
361395         GARDEN VALLEY TEL CO         \$693,780         \$596,734         (\$97,046)         \$592,464         \$738,396         \$184,599         \$61,533           361396         GARDONVILLE COOP TEL         \$140,616         \$161,447         \$20,831         \$148,608         \$147,000         \$36,750         \$12,250           361401         HALSTAD TEL CO         \$29,256         \$34,013         \$4,757         \$38,340         \$50,736         \$12,684         \$4,228           361403         HALSTAD TEL CO         \$223,500         \$200,022         \$(\$23,478)         \$182,952         \$170,256         \$42,564         \$14,188           361404         HARMONY TEL CO         \$89,208         \$92,761         \$3,553         \$83,568         \$85,464         \$21,366         \$7,122           361405         HILLS TEL CO, INC         \$83,640         \$75,414         \$(\$8,226)         \$71,256         \$86,004         \$17,001         \$5,667           361409         HOME TEL CO - MN         \$122,316         \$148,228         \$25,912         \$117,276         \$143,088         \$35,772         \$11,924           361410         JOHNSON TEL CO         \$300,816         \$284,692         \$(51,124)         \$271,776         \$315,516         \$78,879         \$26,293	361391	FELTON TEL CO. INC.							
361399         GRANADA TEL CO         \$29,256         \$34,013         \$4,757         \$38,340         \$50,736         \$12,684         \$4,228           361401         HALSTAD TEL CO         \$223,500         \$200,022         (\$2,3478)         \$182,952         \$170,256         \$42,564         \$14,188           361403         FEDERATED UTILITIES         \$54,156         \$48,670         \$48,670         \$50,652         \$39,852         \$9,963         \$3,321           361404         HARMONY TEL CO         \$89,208         \$92,761         \$3,553         \$83,568         \$85,464         \$21,366         \$7,122           361405         HILLS TEL CO, INC         \$83,640         \$75,414         (\$8,226)         \$71,256         \$68,004         \$17,001         \$5,667           361409         HOME TEL CO - MN         \$122,316         \$148,228         \$25,912         \$117,276         \$143,088         \$35,772         \$11,924           361410         JOHNSON TEL CO         \$300,816         \$284,692         (\$16,124)         \$271,776         \$315,516         \$78,879         \$26,293           361412         KASSON & MANTORVILLE         \$205,200         \$202,998         (\$2,202)         \$201,384         \$188,616         \$47,154         \$15,718	361395	GARDEN VALLEY TEL CO	\$693,780	\$596,734	(\$97,046)			\$184,599	
361399         GRANADA TEL CO         \$29,256         \$34,013         \$4,757         \$38,340         \$50,736         \$12,684         \$4,228           361401         HALSTAD TEL CO         \$223,500         \$200,022         (\$23,478)         \$182,952         \$170,256         \$42,564         \$14,188           361403         FEDERATED UTILITIES         \$54,156         \$48,670         \$45,564         \$50,652         \$39,852         \$9,963         \$3,321           361404         HARMONY TEL CO         \$89,208         \$92,761         \$3,553         \$83,568         \$85,464         \$21,366         \$7,122           361405         HILLS TEL CO, INC         \$83,640         \$75,414         (\$8,226)         \$71,256         \$68,004         \$17,001         \$5,667           361409         HOME TEL CO - MN         \$122,316         \$148,228         \$25,912         \$117,276         \$143,088         \$35,772         \$11,924           361409         HOTCHINSON TEL CO         \$300,816         \$284,692         (\$16,124)         \$271,776         \$315,516         \$78,879         \$26,293           361412         KASSON & MANTORVILLE         \$205,200         \$202,998         (\$2,202)         \$201,384         \$188,616         \$47,154         \$15,718	361396	GARDONVILLE COOP TEL	\$140,616	\$161,447	\$20,831	\$148,608	\$147,000	\$36,750	\$12,250
361403         FEDERATED UTILITIES         \$54,156         \$48,670         (\$5,486)         \$50,652         \$39,852         \$9,963         \$3,321           361404         HARMONY TEL CO         \$89,208         \$92,761         \$3,553         \$83,568         \$85,464         \$21,366         \$7,122           361405         HILLS TEL CO, INC         \$83,640         \$75,414         (\$8,226)         \$71,256         \$68,004         \$17,001         \$5,667           361409         HOME TEL CO - MN         \$122,316         \$148,228         \$25,912         \$117,276         \$143,088         \$35,772         \$11,924           361409         HUTCHINSON TEL CO         \$300,816         \$284,692         (\$16,124)         \$271,776         \$315,516         \$78,879         \$26,293           361410         JOHNSON TEL CO         \$177,576         \$181,425         \$3,849         \$188,676         \$196,308         \$49,077         \$16,359           361412         KASSON & MANTORVILLE         \$205,200         \$202,998         (\$2,202)         \$201,384         \$188,616         \$47,154         \$15,718           361413         MID STATE DBA KMP         \$120,276         \$135,717         \$15,411         \$114,180         \$125,412         \$31,353         \$10,451	361399		\$29,256	\$34,013	\$4,757		\$50,736		
361404 HARMONY TEL CO \$89,208 \$92,761 \$3,553 \$83,568 \$85,464 \$21,366 \$7,122 \$361405 HILLS TEL CO, INC \$83,640 \$75,414 \$82,260 \$71,256 \$68,004 \$17,001 \$5,667 \$361408 HOME TEL CO - MN \$122,316 \$148,228 \$25,912 \$117,276 \$143,088 \$35,772 \$11,924 \$361409 HUTCHINSON TEL CO \$300,816 \$284,692 \$(\$16,124) \$271,776 \$315,516 \$78,879 \$26,293 \$361410 JOHNSON TEL CO \$177,576 \$181,425 \$3,849 \$188,676 \$196,308 \$49,077 \$16,359 \$361412 KASSON & MANTORVILLE \$205,200 \$202,998 \$(\$2,202) \$201,384 \$188,616 \$47,154 \$15,718 \$361413 MID STATE DBA KMP \$120,276 \$135,717 \$15,441 \$114,180 \$125,412 \$31,353 \$10,451 \$361413 LAKEDALE TEL CO \$586,464 \$622,454 \$36,990 \$609,168 \$628,068 \$157,017 \$52,339 \$361419 LISMORE COOP TEL CO \$42,492 \$30,783 \$(\$11,709) \$35,940 \$22,452 \$5,613 \$1,871 \$361422 LONSDALE TEL CO \$61,548 \$63,055 \$1,507 \$61,284 \$57,468 \$14,367 \$4,789 \$16,342 \$4,944 \$361424 MABEL COOP TEL - MN \$84,036 \$80,862 \$31,741 \$74,124 \$76,992 \$19,248 \$64,416 \$361424 MABEL COOP TEL - MN \$84,036 \$80,862 \$31,741 \$74,124 \$76,992 \$19,248 \$6,416 \$361426 MANCHESTER-HARTLAND \$60,312 \$51,900 \$81,220,674 \$13,962 \$229,674 \$13,962 \$230,676 \$183,372 \$45,843 \$15,281 \$361431 MIDWEST TEL CO \$234,636 \$220,674 \$13,962 \$230,676 \$183,372 \$45,843 \$15,549	361401		\$223,500	\$200,022	(\$23,478)	\$182,952	\$170,256	\$42,564	
361405		a.	\$54,156	\$48,670	(\$5,486)	\$50,652	\$39,852	\$9,963	
361408         HOME TEL CO - MN         \$122,316         \$148,228         \$25,912         \$117,276         \$143,088         \$35,772         \$11,924           361409         HUTCHINSON TEL CO         \$300,816         \$284,692         (\$16,124)         \$271,776         \$315,516         \$78,879         \$26,293           361410         JOHNSON TEL CO         \$177,576         \$181,425         \$3,849         \$188,676         \$196,308         \$49,077         \$16,359           361412         KASSON & MANTORVILLE         \$205,200         \$202,998         (\$2,202)         \$201,384         \$188,616         \$47,154         \$15,718           361412         MID STATE DBA KMP         \$120,276         \$135,717         \$15,441         \$114,180         \$125,412         \$31,353         \$10,451           361414         LAKEDALE TEL CO         \$586,464         \$622,454         \$35,990         \$609,168         \$628,068         \$157,017         \$52,339           361422         LONSDALE TEL CO         \$42,492         \$30,783         (\$11,709)         \$35,940         \$22,452         \$5,613         \$1,871           361423         LOWRY TEL CO         \$48,204         \$53,142         \$4,938         \$45,036         \$52,968         \$13,242         \$4,414      <	1				\$3,553				
361409         HUTCHINSON TEL CO         \$300,816         \$284,692         (\$16,124)         \$271,776         \$315,516         \$78,879         \$26,293           361410         JOHNSON TEL CO         \$177,576         \$181,425         \$3,849         \$188,676         \$196,308         \$49,077         \$16,359           361412         KASSON & MANTORVILLE         \$205,200         \$202,998         (\$2,202)         \$201,384         \$188,616         \$47,154         \$15,718           361413         MID STATE DBA KMP         \$120,276         \$135,717         \$15,441         \$114,180         \$125,412         \$31,353         \$10,451           361414         LAKEDALE TEL CO         \$586,464         \$622,454         \$35,990         \$609,168         \$628,068         \$157,017         \$52,339           361421         LISMORE COOP TEL CO         \$42,492         \$30,783         (\$11,709)         \$35,940         \$22,452         \$5,613         \$1,871           361422         LONSDALE TEL CO         \$61,548         \$63,055         \$1,507         \$61,284         \$57,468         \$14,367         \$4,789           361423         LOWRY TEL CO         \$48,204         \$53,142         \$4,938         \$45,036         \$52,968         \$13,242         \$4,414									
361410 JOHNSON TEL CO \$177,576 \$181,425 \$3,849 \$188,676 \$196,308 \$49,077 \$16,359 \$41412 KASSON & MANTORVILLE \$205,200 \$202,998 (\$2,202) \$201,384 \$188,616 \$47,154 \$15,718 \$361413 MID STATE DBA KMP \$120,276 \$135,717 \$15,441 \$114,180 \$125,412 \$31,353 \$10,451 \$361414 LAKEDALE TEL CO \$586,464 \$622,454 \$35,990 \$609,168 \$628,068 \$157,017 \$52,339 \$361419 LONSDALE TEL CO \$42,492 \$30,783 (\$11,709) \$35,940 \$22,452 \$5,613 \$1,871 \$361422 LONSDALE TEL CO \$61,548 \$63,055 \$1,507 \$61,284 \$57,468 \$14,367 \$4,789 \$4,789 \$4,918 \$4,938 \$45,036 \$52,968 \$13,242 \$4,414 \$361424 MABEL COOP TEL - MN \$84,036 \$80,862 (\$3,174) \$74,124 \$76,992 \$19,248 \$6,416 \$361425 CHRISTENSEN-MADELIA \$114,120 \$110,467 (\$3,653) \$108,084 \$103,452 \$25,863 \$8,621 \$361426 MANCHESTER-HARTLAND \$60,312 \$51,900 (\$8,412) \$50,736 \$45,720 \$11,430 \$3,810 \$361427 MANKATO CITIZENS TEL \$1,096,968 \$1,232,773 \$135,805 \$899,376 \$917,772 \$229,443 \$76,481 \$15,281 \$361431 MIDWEST TEL CO \$234,636 \$220,674 (\$13,962) \$230,676 \$183,372 \$45,843 \$15,281 \$15,549									
361412 KASSON & MANTORVILLE \$205,200 \$202,998 (\$2,202) \$201,384 \$188,616 \$47,154 \$15,718 361413 MID STATE DBA KMP \$120,276 \$135,717 \$15,441 \$114,180 \$125,412 \$31,353 \$10,451 361414 LAKEDALE TEL CO \$586,464 \$622,454 \$35,990 \$609,168 \$628,068 \$157,017 \$52,339 \$11,419 LISMORE COOP TEL CO \$42,492 \$30,783 (\$11,709) \$35,940 \$22,452 \$5,613 \$1,871 \$1,871 \$1,500 \$1,	1			. ,	, , ,				
361413 MID STATE DBA KMP \$120,276 \$135,717 \$15,441 \$114,180 \$125,412 \$31,353 \$10,451 \$361414 LAKEDALE TEL CO \$586,464 \$622,454 \$36,990 \$609,168 \$628,068 \$157,017 \$52,339 \$13419 LISMORE COOP TEL CO \$42,492 \$30,783 (\$11,709) \$35,940 \$22,452 \$5,613 \$1,871 \$361422 LONSDALE TEL CO \$61,548 \$63,055 \$1,507 \$61,284 \$57,468 \$14,367 \$4,789 \$10,NNESOTA (CONT.)  361423 LOWRY TEL CO \$48,204 \$53,142 \$4,938 \$45,036 \$52,968 \$13,242 \$4,414 \$361424 \$10,000 \$10,000 \$110,467 \$361425 \$10,000 \$10,000 \$110,467 \$361425 \$10,000 \$10,000 \$110,467 \$10,000 \$									
361414 LAKEDALE TEL CO \$586,464 \$622,454 \$35,990 \$609,168 \$620,068 \$157,017 \$52,339 361419 LISMORE COOP TEL CO \$42,492 \$30,783 (\$11,709) \$35,940 \$22,452 \$5,613 \$1,871 \$10,000 \$1,500 \$1,507 \$61,284 \$57,468 \$14,367 \$4,789 \$1,4367 \$1	1			. ,					
361419 LISMORE COOP TEL CO \$42,492 \$30,783 (\$11,709) \$35,940 \$22,452 \$5,613 \$1,871 361422 LONSDALE TEL CO \$61,548 \$63,055 \$1,507 \$61,284 \$57,468 \$14,367 \$4,789 \$				. ,					
361422         LONSDALE TEL CO         \$61,548         \$63,055         \$1,507         \$61,284         \$57,468         \$14,367         \$4,789           MINNESOTA (CONT.)         361423         LOWRY TEL CO         \$48,204         \$53,142         \$4,938         \$45,036         \$52,968         \$13,242         \$4,414           361424         MABEL COOP TEL - MN         \$84,036         \$80,862         (\$3,174)         \$74,124         \$76,992         \$19,248         \$6,416           361425         CHRISTENSEN-MADELIA         \$114,120         \$110,467         (\$3,653)         \$108,084         \$103,452         \$25,863         \$8,621           361426         MANCHESTER-HARTLAND         \$60,312         \$51,900         (\$8,412)         \$50,736         \$45,720         \$11,430         \$3,810           361427         MANKATO CITIZENS TEL         \$1,096,968         \$1,232,773         \$135,805         \$899,376         \$917,772         \$229,443         \$76,481           361430         MELROSE TEL CO         \$234,636         \$220,674         (\$13,962)         \$230,676         \$183,372         \$45,843         \$15,281           361431         MIDWEST TEL CO         \$176,460         \$188,035         \$11,575         \$159,624         \$186,588         \$46,647									
MINNESOTA (CONT.)	1				, , ,				
361423         LOWRY TEL CO         \$48,204         \$53,142         \$4,938         \$45,036         \$52,968         \$13,242         \$4,414           361424         MABEL COOP TEL - MN         \$84,036         \$80,862         (\$3,174)         \$74,124         \$76,992         \$19,248         \$6,416           361425         CHRISTENSEN-MADELIA         \$114,120         \$110,467         (\$3,653)         \$108,084         \$103,452         \$25,863         \$8,621           361426         MANKATO CITIZENS TEL         \$60,312         \$51,900         (\$8,412)         \$50,736         \$45,720         \$11,430         \$3,810           361427         MANKATO CITIZENS TEL         \$1,096,968         \$1,232,773         \$135,805         \$899,376         \$917,772         \$229,443         \$76,481           361430         MELROSE TEL CO         \$234,636         \$220,674         (\$13,962)         \$230,676         \$183,372         \$45,843         \$15,281           361431         MIDWEST TEL CO         \$176,460         \$188,035         \$11,575         \$159,624         \$186,588         \$46,647         \$15,549	361422		\$61,548	\$63,055	\$1,507	\$61,284	\$57,468	\$14,367	\$4,789
361424         MABEL COOP TEL - MN         \$84,036         \$80,862         (\$3,174)         \$74,124         \$76,992         \$19,248         \$6,416           361425         CHRISTENSEN-MADELIA         \$114,120         \$110,467         (\$3,653)         \$108,084         \$103,452         \$25,863         \$8,621           361426         MANCHESTER-HARTLAND         \$60,312         \$51,900         (\$8,412)         \$50,736         \$45,720         \$11,430         \$3,810           361427         MANKATO CITIZENS TEL         \$1,096,968         \$1,232,773         \$135,805         \$899,376         \$917,772         \$229,443         \$76,481           361430         MELROSE TEL CO         \$234,636         \$220,674         (\$13,962)         \$230,676         \$183,372         \$45,843         \$15,281           361431         MIDWEST TEL CO         \$176,460         \$188,035         \$11,575         \$159,624         \$186,588         \$46,647         \$15,549									
361425         CHRISTENSEN-MADELIA         \$114,120         \$110,467         (\$3,653)         \$108,084         \$103,452         \$25,863         \$8,621           361426         MANCHESTER-HARTLAND         \$60,312         \$51,900         (\$8,412)         \$50,736         \$45,720         \$11,430         \$3,810           361427         MANKATO CITIZENS TEL         \$1,096,968         \$1,232,773         \$135,805         \$899,376         \$917,772         \$229,443         \$76,481           361431         MELROSE TEL CO         \$234,636         \$220,674         (\$13,962)         \$230,676         \$183,372         \$45,843         \$15,281           361431         MIDWEST TEL CO         \$176,460         \$188,035         \$11,575         \$159,624         \$186,588         \$46,647         \$15,549									
361426         MANCHESTER-HARTLAND         \$60,312         \$51,900         (\$8,412)         \$50,736         \$45,720         \$11,430         \$3,810           361427         MANKATO CITIZENS TEL         \$1,096,968         \$1,232,773         \$135,805         \$899,376         \$917,772         \$229,443         \$76,481           361430         MELROSE TEL CO         \$234,636         \$220,674         (\$13,962)         \$230,676         \$183,372         \$45,843         \$15,281           361431         MIDWEST TEL CO         \$176,460         \$188,035         \$11,575         \$159,624         \$186,588         \$46,647         \$15,549	1				, , ,				
361427         MANKATO CITIZENS TEL         \$1,096,968         \$1,232,773         \$135,805         \$899,376         \$917,772         \$229,443         \$76,481           361430         MELROSE TEL CO         \$234,636         \$220,674         (\$13,962)         \$230,676         \$183,372         \$45,843         \$15,281           361431         MIDWEST TEL CO         \$176,460         \$188,035         \$11,575         \$159,624         \$186,588         \$46,647         \$15,549									
361430 MELROSE TEL CO \$234,636 \$220,674 (\$13,962) \$230,676 \$183,372 \$45,843 \$15,281 \$361431 MIDWEST TEL CO \$176,460 \$188,035 \$11,575 \$159,624 \$186,588 \$46,647 \$15,549									
361431 MIDWEST TEL CO \$176,460 \$188,035 \$11,575 \$159,624 \$186,588 \$46,647 \$15,549	1								
361433  MID STATE TEL CO   \$298,812   \$370,388   \$71,576   \$344,568   \$376,896   \$94,224   \$31,408	1								
	361433	MID STATE TEL CO	\$298,812	\$370,388	\$71,576	\$344,568	\$376,896	\$94,224	\$31,408

Table 3.14
Local Switching Support Payment Projections by Study Area

		·							
Section	Study Area	Charles Arras Names	1998	1998	1998	1999	2000	2000	2000
Section   Sect	ID Code	Study Area Name	Projection	Actual	Difference	lotai	I otal	Quarterly	Monthly
Section   Sect	361437	MINNESOTA LAKE TEL	\$37.704	\$43.283	\$5.579	\$34.140	\$46.824	\$11.706	\$3.902
SEMINAND									
SIGNATED   STEPHEN   STEPHEN   SA16,252   SA16,269   SA27,367   SA10,269   SA27,362   SA10,649   SA27,362   SA10,649   SA27,362   SA10,649   SA27,362   SA10,649   SA27,362   SA10,649	361440	CANNON VLY TELECOM							
Section   Sect	361442	NEW ULM TELECOM, INC	\$407,388	\$283,438	(\$123,950)	\$359,448	\$331,536	\$82,884	\$27,628
SEASTED   SAMP   SEASTED   SEATTED   SEASTED   SEASTED   SEASTED   SEASTED   SEASTED   SEASTED				\$425,859	\$9,327				
901450   PARK REGION MUTUAL   \$444.824   \$450,813   \$50,989   \$368,244   \$384.049   \$360,012   \$350,012   \$350,001   \$350									
901451 PAUL BUNYAH RURAL 957-808 9869-309 \$44.15 \$694.980 \$616,704 \$154,776 \$51.320 \$145.381 \$191.229 \$25.245.12 \$177.381 \$43.477 \$51.320 \$145.381 \$191.229 \$25.245.12 \$177.381 \$41.247 \$10.24									
961645 PINES TELCO - NN									
9.01466   UTC O'MINNESOTA   \$3.00   \$3.104.703   \$315.603   \$3.205.20   \$3.50.00   \$3.									
194147  REDVOCO COUNTY TEL   333,08   31,05   50   50   50   50   50   50   50									
SEMPRODO COUNTY TEL   \$333,288   \$315,892   \$317,406   \$221,072   \$288,528   \$71,467   \$33,341   \$33,347   \$33,347   \$31,475   \$33,447   \$32,475   \$33,475				,					
961476 ROTHSAY TELCO, INC 9640679 \$36,540 9640779 \$30,640 9640779 \$30,640 964079 \$32,640 964079									
\$17.719									
301479 SOCTRE DIEART FELCO \$450.00 3444.202 (34.08) \$32.944 \$28.082 \$71.58 \$2.306 31493 \$301479 SOCTRE COT FULCIAL \$151.100 \$301.077 \$1.0000 \$1.0000 \$1.0000 \$1.0000 \$1.0000 \$1.0000 \$1.0000 \$1.0000 \$1.0000 \$1.0000 \$1.000		,							
SHERBURNE CTY RUPAL  S251,160  S20,007  S21,308  S304,077  S21,246  S21,368  S21,368  S21,369  S220,668  S27,777  S21,239  S31,485  S230,668  S27,777  S31,239  S31,485  S230,668  S27,777  S31,239  S31,485  S230,668  S230,677  S31,431  S31,310  S320,577  S31,433  S31,431  S31,310  S320,577  S31,433  S31,431  S31,310  S320,577  S31,433  S31,431  S31,310  S320,577  S31,433									
Section   Sect	361479	SCOTT RICE TEL CO	\$453,060	\$448,252	(\$4,808)	\$421,944	\$489,456	\$122,364	\$40,788
961486 SPRING GROVE COOP \$123,408 \$117,824 (\$5,584) \$113,112 \$113,100 \$22,275 \$94,255 \$94,264 \$143,943 \$47,911 \$144,941 \$144,045	361482	SHERBURNE CTY RURAL	\$351,180	\$304,077	(\$47,103)	\$312,612	\$292,752	\$73,188	\$24,396
961497 TWINVALLEY-ULEN TEL. 9234.648 S161.045 (73.036) \$159.049 \$153.180 \$38.295 \$17.037 \$31.495 \$30.1949 \$19.104. NALLEY-ULEN TEL. \$23.4668 S161.045 (73.036) \$150.058 \$153.058 \$30.295 \$11.068 \$30.295 \$17.038 \$30.295 \$17.0	361483	SLEEPY EYE TEL CO	\$248,256	\$223,525	(\$24,731)	\$241,284	\$230,868	\$57,717	
1961491   TWIN VALLEY-ULEN TELL   \$223-648   \$161,045   \$173,0503   \$182,084   \$153,180   \$38,025   \$12,764   \$161,045   \$162,040   \$10.317   \$23,634   \$161,045   \$162,040   \$247,025   \$241,026   \$247,025   \$241,026   \$247,025   \$241,026   \$247,025   \$241,026   \$247,025   \$241,026   \$247,025   \$241,026   \$247,025   \$241,026   \$247,025   \$241,026   \$247,025   \$241,026   \$247,025   \$241,026   \$247,025   \$241,025									
961495   VALEYTEL CO- NN									
Section   Sect					( ' ' '		,		
961690   CROSSLAKETEL CO   \$11,008   \$99,673   \$19,045   \$88,080   \$99,172   \$24,773   \$82,015   \$86,000   \$10,000									
361501 MORTHERN TEL CO - MN									
361502 WESTERNTELCO 313.5912 S12.4,005 (31.090) 361503 WISTROMTELCO, S13.5912 S12.4,005 (31.090) 361503 WISTROMTELCO, S13.5912 S12.4,005 (31.090) 361507 WISTROMTELCO, S16.746 S341.766 (31.040) 361507 WISTROMTELCO, S16.746 S341.766 (31.040) 361509 WINTHROPTELCO S11.6,746 S341.766 (31.040) 361509 WINTHROPTELCO S11.6,746 S341.769 (32.090) 361510 WOODSTOCKTELCO S11.6,746 S34.6,49 (32.090) 361510 WOODSTOCKTELCO S11.6,746 S34.6,49 (32.090) 361510 WINTHROPTELCO S13.3,496 S22.348 (31.140) S19.4,76 S19.6,86 S4.9,197 S1.6,39 S15.5,30 S15.									
361605 WRSTROM TEL CO, INC 3139,769 S30,189 \$10,080 S36,565 WRSTROM TEL CO, INC 3116,748 S84,649 (\$32,099) \$86,184 \$82,704 \$20,076 \$8,802 \$25,772 \$8,800 \$86,000 \$86,780 \$86,000 \$86,0									
9.61506   WINSTROMTEL CO, NC   \$384,766   \$374,116   \$(310,640)   \$324,684   \$309,264   \$77,316   \$25,772   \$305000   \$361507   WINTED TEL CO   \$116,746   \$364,649   \$65,2090   \$86,000   \$63,760   \$15,946   \$5,315   \$361510   WINTEROPTEL CO   \$123,496   \$22,348   \$312,089   \$397,440   \$397,62   \$24,406   \$81,136   \$361512   WIOLVERTOM TEL CO   \$23,496   \$22,348   \$(51,148)   \$194,776   \$19,668   \$39,273   \$361516   \$200,0000   \$119,690   \$119,690   \$310,000   \$110,600   \$110,800   \$3110,800									
9.61509 WINTHEO PEL CO									
361510 WOODSTOCK TEL CO \$111.696 \$12.088 \$362 \$97.40 \$97.502 \$24.406 \$81.386 \$361510 WOODSTOCK TEL CO \$23.496 \$12.088 \$362 \$97.40 \$97.40 \$97.40 \$81.639 \$361516 ZWOLVERTON TEL CO \$23.496 \$22.348 \$11.493 \$19.476 \$19.688 \$2.9417 \$1.639 \$361516 ZWORMSTOTA TEL CO \$139.688 \$119.690 \$20.200 \$110.694 \$119.200 \$2.83.496 \$2.23.48 \$1.639 \$119.690 \$2.000 \$110.694 \$119.200 \$2.83.200 \$9.440 \$361516 ZWORMSTOTA TEL CO \$139.688 \$119.690 \$0.50 \$0									
361510         WOODSTOCK TEL CO         \$111,696         \$112,098         \$3622         \$97,440         \$97,632         \$24,406         \$8,136           361512         WUMBROTA TEL CO         \$139,686         \$119,704         \$(20,094)         \$118,812         \$116,880         \$29,220         \$9,740           361645         INTERSTATE TELECOMM.         \$126,480         \$119,690         \$6,709         \$110,064         \$113,280         \$28,230         \$9,440           361512         WUNEST, INC MN         \$26,061         \$8,067,18         \$66,106         \$3,381,264         \$3,802,020         \$98,309         \$30           361624         US WEST, INC MN         \$160,028         \$241,522         \$57,514         \$232,020         \$22,227         \$33,193         \$117,721         \$30,316,835         \$316,									
361515 ZUMBROTA TELCO									
Section   Sect	361512	WOLVERTON TEL CO		\$22,348	(\$1,148)	\$19,476	\$19,668	\$4,917	\$1,639
Septiment   Sept	361515	ZUMBROTA TEL CO	\$139,668	\$118,704	(\$20,964)	\$118,812	\$116,880	\$29,220	\$9,740
DITAL   MISSISSIPPI	361654		\$126,480	\$119,690	(\$6,790)	\$110,664	\$113,280	\$28,320	\$9,440
280446   BAY SPRINGS TEL CO	365142	U S WEST, INC MN	\$0	\$0	\$0	\$0	\$0	\$0	\$0
280446   BAY SPRINGS TEL CO	TOTAL	MISSISSIPPI	£2 540 642	¢2 506 740	PEC 100	P2 204 264	¢2 002 020	\$050 505	¢246.025
280445   RUCC TEL CO - MS									
2804488         CALHOUN CITY TEL CO         \$199,740         \$195,422         \$(\$4,318)         \$162,684         \$12,792         \$40,688         \$13,568           280451         DECATUR TEL CO         \$201,564         \$245,462         \$43,898         \$235,980         \$299,872         \$72,468         \$24,156           280453         ALLTEL MISSISSIPPI         \$190,644         \$192,118         \$14,747         \$198,864         \$223,308         \$55,827         \$72,468         \$24,156           280453         ALLTEL MISSISSIPPI         \$190,644         \$192,118         \$14,747         \$198,864         \$223,308         \$55,827         \$18,609           280455         FULTON TEL CO         \$343,896         \$317,555         \$82,636         \$15,668         \$202,572         \$50,643         \$114,881         \$38,277,439           280456         GEORGETOWN TEL CO         \$126,264         \$152,152         \$25,866         \$170,662         \$202,572         \$50,643         \$16,831           280466         FRONTIER-MISSISSIPPI         \$283,368         \$233,900         \$510,606         \$501,072         \$79,332         \$176,831         \$66,172           280467         FRONTIER-MISSISSIPPI         \$298,368         \$239,902         \$44,466         \$176,616         \$1									
280452         DELTA TEL CO         \$201,684         \$245,462         \$43,898         \$225,980         \$289,872         \$72,468         \$24,156           280453         ALLTEL MISSISSIPPI         \$190,644         \$192,118         \$1,474         \$198,864         \$223,309         \$55,827         \$18,609           280455         FULTON TEL CO         \$343,996         \$317,555         \$(526,341)         \$316,164         \$329,268         \$82,317         \$27,439           280456         GEORGETOWN TEL CO         \$126,264         \$152,129         \$25,866         \$170,652         \$202,572         \$50,643         \$16,881           280457         LAKESIDE TEL CO.         \$86,172         \$82,356         \$(\$3,816)         \$91,620         \$79,332         \$19,833         \$6,611           280461         LAKESIDE TEL CO.         \$86,172         \$82,356         \$(\$3,816)         \$91,620         \$79,332         \$19,833         \$6,611           280461         FONTIER-MISSISSIPPI         \$298,388         \$293,902         \$(\$4,466)         \$279,552         \$66,394         \$14,616         \$19,762         \$116,881         \$10,701         \$86,204         \$27,955         \$66,834         \$12,788         \$10,684         \$14,616         \$10,844         \$14,912         \$13									
280453         ALLTEL MISSISSIPPI         \$190,644         \$192,118         \$14,74         \$198,864         \$223,308         \$55,827         \$18,609           280455         FANKLIN TEL CO         \$343,896         \$317,555         \$26,341         \$316,164         \$329,268         \$82,317         \$27,439           280455         FULTON TEL CO         \$126,264         \$152,129         \$25,865         \$170,652         \$202,572         \$50,643         \$16,881           280456         GEORGETOWN TEL CO         \$86,172         \$82,366         \$8,816         \$391,620         \$79,332         \$19,833         \$66,611           280458         CENTURYTEL - N. MISS         \$777,216         \$606,930         \$(\$170,286)         \$501,072         \$705,324         \$176,331         \$58,777           280461         NOXAPATER TEL CO         \$140,640         \$142,616         \$1,976         \$515,116         \$127,848         \$31,962         \$10,684           280462         ROMIND BAYOU TEL & CO         \$142,566         \$16,855         \$(\$77,01)         \$68,539         \$22,385         \$8,756,22         \$36,795         \$86,792         \$26,885         \$81,166         \$19,766         \$15,847         \$31,111         \$10,111         \$10,22,24         \$10,22,24         \$10,22,24	280451	DECATUR TEL CO -MS	\$114,540	\$117,423	\$2,883	\$108,648	\$118,932	\$29,733	\$9,911
280454 FRANKLIN TEL CO - MS         \$312,488         \$336,455         \$83,987         \$375,276         \$449,564         \$114,891         \$32,223           280455 GEORGETOWN TEL CO         \$128,264         \$152,129         \$25,865         \$170,662         \$202,572         \$50,643         \$16,881           280456 GEORGETOWN TEL CO         \$126,264         \$152,129         \$25,865         \$170,662         \$202,572         \$50,643         \$16,881           280458 CENTURYTEL - M. MISS         \$77,216         \$606,930         \$170,286         \$279,552         \$273,576         \$68,394         \$22,278           280460 FRONTIER-MISSISSIPPI         \$298,368         \$293,902         \$44,660         \$279,552         \$273,576         \$68,394         \$22,278           280461 NOXAPATER TEL CO         \$142,596         \$116,895         \$(7701)         \$85,836         \$105,540         \$26,385         \$38,793           280466 SLEDGE TEL CO         \$46,728         \$73,300         \$26,602         \$68,712         \$87,304         \$316,602         \$88,712         \$87,304         \$31,962         \$10,654         \$31,962         \$31,362         \$31,362         \$31,362         \$31,362         \$31,362         \$31,362         \$31,662         \$32,333         \$36,602         \$86,722         \$86,722 <td>280452</td> <td></td> <td>\$201,564</td> <td>\$245,462</td> <td>\$43,898</td> <td>\$235,980</td> <td></td> <td>\$72,468</td> <td>\$24,156</td>	280452		\$201,564	\$245,462	\$43,898	\$235,980		\$72,468	\$24,156
280455         FULTON TEL CO         \$343,896         \$317,555         (\$26,341)         \$316,164         \$329,268         \$82,217         \$27,439           280456         GEORGETOWN TEL CO         \$128,626         \$152,129         \$25,865         \$170,662         \$202,572         \$50,643         \$16,881           280457         LAKESIDE TEL CO.         \$86,172         \$82,356         (\$3,816)         \$91,620         \$79,332         \$19,833         \$6,611           280468         CENTURYTEL - N. MISS         \$777,216         \$606,930         (\$170,286)         \$501,072         \$705,324         \$176,331         \$58,777           280461         NOXAPATER TEL CO         \$140,640         \$142,616         \$1,976         \$151,116         \$127,848         \$31,962         \$10,684           280462         MOUND BAYOU TEL & CO         \$124,596         \$116,895         (\$7,701)         \$85,863         \$105,540         \$26,385         \$8,793           280467         SMITHVILLE TEL CO         \$46,728         \$73,30         \$26,602         \$86,712         \$87,648         \$21,912         \$7,304           283301         SOUTHEAST MS TEL CO         \$108,822         \$147,558         \$37,734         \$136,088         \$196,844         \$16,41         \$5,492									
280456   GEORGETOWN TEL CO									
280457         LAKESIDE TEL. CO.         \$86,172         \$82,356         (\$3,816)         \$91,620         \$73,332         \$19,833         \$6,611           280450         CENTURYTEL - N. MISS         \$777,216         \$606,930         (\$170,286)         \$501,072         \$705,324         \$176,331         \$58,777           280461         NOXAPATER TEL CO         \$140,640         \$142,616         \$1,976         \$151,116         \$127,848         \$31,962         \$10,654           280462         MOND BAYOU TEL & CO         \$124,596         \$116,895         \$(7,701)         \$16,116         \$176,448         \$21,912         \$7,304           280467         SMITHVILLE TEL CO         \$46,728         \$73,330         \$26,602         \$68,121         \$87,648         \$21,912         \$7,304           287449         SMITHVILLE TEL CO         \$68,520         \$66,245         \$32,725         \$61,664         \$66,844         \$16,461         \$5,487           287449         MYRTLE TEL CO         \$56,296         \$61,625         \$3,323         \$66,024         \$56,196         \$9,329         \$63,324         \$14,049         \$4,883           287449         MYRTLE TEL CO         \$322,440         \$61,625         \$9,329         \$63,324         \$229,944         \$55,996									
280468   CENTURYTEL - N. MISS   \$777.216   \$606,930   \$(\$170,286)   \$501,072   \$705,324   \$176,331   \$58,777   280460   FRONTIER-MISSISSIPPI   \$298,368   \$293,902   \$(\$4,466)   \$5279,552   \$273,576   \$68,394   \$22,798   \$280461   NOXAPATER TEL CO   \$140,640   \$142,616   \$1,976   \$151,116   \$127,848   \$31,962   \$10,654   \$280462   MOUND BAYOU TEL & CO   \$124,596   \$116,895   \$77,701   \$85,836   \$105,540   \$26,395   \$8,795   \$280466   SLEDGE TEL CO   \$46,728   \$73,330   \$26,602   \$86,712   \$87,648   \$21,912   \$7,304   \$28301   \$50UTH-EAST MS TEL CO   \$109,824   \$147,558   \$37,734   \$136,068   \$159,684   \$39,921   \$13,307   \$287449   MYRTLE TEL CO   \$52,296   \$61,625   \$93,229   \$63,324   \$56,196   \$14,049   \$4,683   \$107,404									
280460   RRONTIER-MISSISSIPP    \$298,368   \$293,902   (\$4,466)   \$279,552   \$273,576   \$68,394   \$22,798   \$280461   NOXAPATER TEL CO									
BOMABATER TEL CO					( ' '				
280462         MOUND BAYOU TEL & CO         \$124,596         \$116,895         \$(57,701)         \$85,836         \$105,540         \$26,385         \$8,795           280466         SLEDGE TEL CO         \$46,728         \$73,304         \$26,602         \$68,712         \$87,648         \$21,912         \$7,304           283301         SMITHVILLE TEL CO         \$68,252         \$66,245         \$32,275         \$61,164         \$65,844         \$16,461         \$5,487           283301         SOUTHEAST MS TEL CO         \$109,824         \$147,558         \$37,734         \$136,068         \$159,684         \$39,921         \$13,307           287449         MYRTLE TEL CO         \$52,296         \$61,625         \$9,329         \$63,324         \$56,196         \$14,049         \$4,683           TOTAL         MISSOURI         \$8,960,952         \$7,656,167         (\$1,304,785)         \$7,513,380         \$8,184,984         \$2,046,246         \$682,082           420463         BPS TEL CO         \$322,440         \$240,190         (\$82,250)         \$240,312         \$223,944         \$55,986         \$18,662           421166         GTE NORTH INC MO         \$0         \$0         \$0         \$0         \$0         \$0         \$0         \$0         \$0				. ,					
280466   SLEDGE TEL CO									
280467   SMITHVILLE TEL CO   \$68,520   \$66,245   \$(\$2,275)   \$61,164   \$65,844   \$16,461   \$5,487   \$28301   \$OUTHEAST MS TEL CO   \$109,824   \$147,558   \$37,734   \$136,068   \$159,684   \$39,921   \$13,307   \$287449   \$VTRILE TEL CO   \$52,296   \$61,625   \$9,329   \$63,324   \$56,196   \$14,049   \$4,683   \$39,841   \$4,049   \$4,683   \$4,049   \$4,049   \$4,683   \$4,049   \$4,683   \$4,049   \$4,683   \$4,049   \$4,049   \$4,049   \$4,683   \$4,049	280466	SLEDGE TEL CO	\$46,728		\$26,602	\$68,712			
285184   SO CENTRAL BELL-MS   \$0   \$0   \$0   \$0   \$0   \$0   \$0   \$	280467				(\$2,275)		\$65,844		
TOTAL   MISSOURI   \$8,960,952   \$7,656,167   \$1,304,785   \$7,513,380   \$8,184,984   \$2,046,246   \$682,082   \$420,463   \$PS TEL CO	283301	SOUTHEAST MS TEL CO	\$109,824	\$147,558	\$37,734	\$136,068	\$159,684	\$39,921	\$13,307
TOTAL MISSOURI \$8,960,952 \$7,656,167 (\$1,304,785) \$7,513,380 \$8,184,984 \$2,046,246 \$682,082 420463 BPS TEL CO \$322,440 \$240,190 (\$82,250) \$240,312 \$223,944 \$55,986 \$18,662 420472 CASS COUNTY TEL CO \$1,132,692 \$1,166,207 \$33,515 \$1,135,116 \$1,312,140 \$328,035 \$109,345 421186 GTE NORTH INC MO \$0 \$0 \$0 \$0 \$0 \$0 \$0 \$0 \$0 \$0 \$0 \$0 \$0									
420463   BPS TEL CO	287449	MYRTLE TEL CO	\$52,296	\$61,625	\$9,329	\$63,324	\$56,196	\$14,049	\$4,683
420463   BPS TEL CO	TOTAL	MISSOLIBI	\$2.0E0.0E0	\$7 CEC 467	(¢1 204 70E)	\$7 E42 200	\$9.404.004	\$2.04£.24£	¢600,000
420472         CASS COUNTY TEL CO         \$1,132,692         \$1,166,207         \$33,515         \$1,312,140         \$328,035         \$109,345           421186         GTE NORTH INC MO         \$0									
421186 GTE NORTH INC MO						. ,			
421206   IAMO TEL CO - MO									
MISSOURI (CONT.)									
421789         KS ST DBA GTE E. MO         \$465,600         \$216,385         (\$249,215)         \$159,420         \$237,180         \$59,295         \$19,765           421807         MCKAN DIAL INC-MO         \$36,240         \$39,687         \$3,447         \$39,552         \$42,132         \$10,533         \$3,511           421846         CONT MO DBA GTE MO         \$0							-		
421807         MOKAN DIAL INC-MO         \$36,240         \$39,687         \$3,447         \$39,552         \$42,132         \$11,533         \$3,511           421846         CONT MO DBA GTE MO         \$0									
421846         CONT MO DBA GTE MO         \$0         \$12,840         \$26,940         \$6,735         \$2,245         \$2,245         \$2,445         \$24,845         \$26,940         \$6,735         \$2,245         \$2,245         \$2,445         \$24,845         \$20         \$15,304         \$19,008         \$47,520         \$15,840         \$215,812         \$26,940         \$47,520         \$15,840         \$215,812         \$26,940         \$47,520         \$15,840         \$215,812         \$215,812         \$26,940         \$47,520         \$15,840         \$215,812         \$215,812         \$215,812         \$215,812         \$215,812         \$215,812         \$215,812         \$215,812         \$215,812         \$215,812         \$215,812         \$215,812         \$215,812         \$215,812         \$215,814         \$215,812         \$215,812         \$215,812         \$215,812         \$2									
421860         ALMA TEL CO         \$31,728         \$29,030         (\$2,698)         \$25,812         \$26,940         \$6,735         \$2,245           421864         CHARITON VALLEY TEL         \$17,304         \$17,304         \$0         \$17,304         \$190,080         \$47,520         \$15,840           421865         CITIZENS TEL CO - MO         \$361,956         \$430,384         \$68,428         \$345,876         \$434,580         \$108,645         \$362,215           421866         OZARK TEL CO         \$182,928         \$128,800         (\$54,128)         \$129,372         \$114,444         \$28,611         \$9,537           421874         ELLINGTON TEL CO         \$131,688         \$131,112         (\$576)         \$112,092         \$119,700         \$29,925         \$9,975           421876         FARBER TEL CO         \$22,308         \$27,225         \$4,917         \$22,872         \$26,940         \$6,735         \$2,245           421882         FIDELITY TEL CO         \$836,772         \$731,450         (\$105,322)         \$430,260         \$503,664         \$125,916         \$41,972           421885         ALLTEL MISSOURI         \$0         \$0         \$0         \$0         \$0         \$0         \$0         \$0         \$0         \$0									
421864         CHARITON VALLEY TEL         \$17,304         \$17,304         \$0         \$17,304         \$190,080         \$47,520         \$15,840           421865         CITIZENS TEL CO - MO         \$361,956         \$430,384         \$68,428         \$345,876         \$434,580         \$108,645         \$36,215           421866         OZARK TEL CO         \$182,928         \$128,800         (\$54,128)         \$129,372         \$114,444         \$28,611         \$9,537           421874         ELLINGTON TEL CO         \$131,688         \$131,112         (\$576)         \$112,092         \$119,700         \$29,925         \$9,975           421876         FARBER TEL CO         \$22,308         \$27,225         \$4,917         \$22,872         \$26,940         \$6,735         \$2,245           421882         FIDELITY TEL CO         \$836,772         \$731,450         (\$105,322)         \$430,260         \$503,664         \$125,916         \$41,972           421885         ALLTEL MISSOURI         \$0									
421865         CITIZENS TEL CO - MO         \$361,956         \$430,384         \$68,428         \$345,876         \$434,580         \$108,645         \$36,215           421866         OZARK TEL CO         \$182,928         \$128,800         (\$54,128)         \$129,372         \$114,444         \$28,611         \$9,537           421874         ELLINGTON TEL CO         \$131,688         \$131,112         (\$576)         \$112,092         \$119,700         \$29,925         \$9,975           421876         FARBER TEL CO         \$22,308         \$27,225         \$4,917         \$22,872         \$26,940         \$6,735         \$2,245           421882         FIDELITY TEL CO         \$836,772         \$731,450         (\$105,322)         \$430,260         \$503,664         \$125,916         \$41,972           421885         ALLTEL MISSOURI         \$0         \$0         \$0         \$0         \$0         \$0         \$0           421886         GOODMAN TEL CO         \$163,236         \$169,705         \$6,469         \$149,136         \$169,032         \$42,258         \$14,086           421887         GRANBY TEL CO - MO         \$244,460         \$159,863         \$88,597)         \$188,340         \$162,924         \$40,731         \$13,577           421889 <t< td=""><td></td><td></td><td></td><td></td><td></td><td></td><td></td><td></td><td></td></t<>									
421866         OZARK TEL CO         \$182,928         \$128,800         (\$54,128)         \$129,372         \$114,444         \$28,611         \$9,537           421874         ELLINGTON TEL CO         \$131,688         \$131,112         (\$576)         \$112,092         \$119,700         \$29,925         \$9,975           421876         FARBER TEL CO         \$22,308         \$27,225         \$4,917         \$22,872         \$26,940         \$6,735         \$2,245           421882         FIDELITY TEL CO         \$836,772         \$731,450         (\$105,322)         \$430,260         \$503,664         \$125,916         \$41,972           421885         GODMAN TEL CO         \$163,236         \$169,005         \$6,469         \$149,136         \$169,032         \$42,258         \$14,086           421886         GODMAN TEL CO - MO         \$248,460         \$159,863         (\$88,597)         \$188,340         \$162,924         \$40,731         \$13,577           421888         GRAND RIVER MUT-MO         \$618,444         \$591,007         (\$27,437)         \$568,044         \$611,004         \$152,751         \$50,917           421890         GREEN HILLS TEL CORP         \$327,696         \$126,344         (\$201,352)         \$131,892         \$143,760         \$35,940         \$11,980 </td <td></td> <td></td> <td></td> <td></td> <td>·</td> <td></td> <td></td> <td></td> <td></td>					·				
421874         ELLINGTON TEL CO         \$131,688         \$131,112         (\$576)         \$112,092         \$119,700         \$29,925         \$9,975           421876         FARBER TEL CO         \$22,308         \$27,225         \$4,917         \$22,872         \$26,940         \$6,735         \$2,245           421882         FIDELITY TEL CO         \$836,772         \$731,450         (\$105,322)         \$430,260         \$503,664         \$125,916         \$41,972           421885         ALLTEL MISSOURI         \$0									
421876         FARBER TEL CO         \$22,308         \$27,225         \$4,917         \$22,872         \$26,940         \$6,735         \$2,245           421882         FIDELITY TEL CO         \$836,772         \$731,450         (\$105,322)         \$430,260         \$503,664         \$125,916         \$41,972           421885         ALLTEL MISSOURI         \$0         \$0         \$0         \$0         \$0         \$0         \$0           421886         GOODMAN TEL CO         \$163,236         \$169,705         \$6,469         \$149,136         \$169,032         \$42,258         \$14,086           421887         GRANBY TEL CO - MO         \$248,460         \$159,863         (\$88,597)         \$188,340         \$162,924         \$40,731         \$13,577           421888         GRAND RIVER MUT-MO         \$618,444         \$591,007         (\$27,437)         \$568,044         \$611,004         \$152,751         \$50,917           421890         GREEN HILLS TEL CORP         \$327,696         \$126,344         (\$201,352)         \$131,892         \$143,760         \$35,940         \$11,980									
421882         FIDELITY TEL CO         \$836,772         \$731,450         (\$105,322)         \$430,260         \$503,664         \$125,916         \$41,972           421885         ALLTEL MISSOURI         \$0         \$0         \$0         \$0         \$0         \$0         \$0           421886         GOODMAN TEL CO         \$163,236         \$169,705         \$6,469         \$149,136         \$169,032         \$42,258         \$14,086           421887         GRANBY TEL CO - MO         \$248,460         \$159,863         (\$88,597)         \$188,340         \$162,924         \$40,731         \$13,577           421888         GRAND RIVER MUT-MO         \$618,444         \$591,007         (\$27,437)         \$568,044         \$611,004         \$152,751         \$50,917           421890         GREEN HILLS TEL CORP         \$327,696         \$126,344         (\$201,352)         \$131,892         \$143,760         \$35,940         \$11,980									
421885         ALLTEL MISSOURI         \$0 <td></td> <td></td> <td></td> <td></td> <td></td> <td></td> <td></td> <td></td> <td></td>									
421886         GOODMAN TEL CO         \$163,236         \$169,705         \$6,469         \$149,136         \$169,032         \$42,258         \$14,086           421887         GRANBY TEL CO - MO         \$248,460         \$159,863         (\$88,597)         \$188,340         \$162,924         \$40,731         \$13,577           421888         GRAND RIVER MUT-MO         \$618,444         \$591,007         (\$27,437)         \$568,044         \$611,004         \$152,751         \$50,917           421890         GREEN HILLS TEL CORP         \$327,696         \$126,344         (\$201,352)         \$131,892         \$143,760         \$35,940         \$11,980					, , ,				
421887     GRANBY TEL CO - MO     \$248,460     \$159,863     (\$88,597)     \$188,340     \$162,924     \$40,731     \$13,577       421888     GRAND RIVER MUT-MO     \$618,444     \$591,007     (\$27,437)     \$568,044     \$611,004     \$152,751     \$50,917       421890     GREEN HILLS TEL CORP     \$327,696     \$126,344     (\$201,352)     \$131,892     \$143,760     \$35,940     \$11,980					·				
421890 GREEN HILLS TEL CORP \$327,696 \$126,344 (\$201,352) \$131,892 \$143,760 \$35,940 \$11,980									
421893   CHOCTAW TELEPHONE CO   \$36,708   \$51,610   \$14,902   \$47,136   \$52,248   \$13,062   \$4,354									
	421893	CHOCTAW TELEPHONE CO	\$36,708	\$51,610	\$14,902	\$47,136	\$52,248	\$13,062	\$4,354

Table 3.14
Local Switching Support Payment Projections by Study Area

TOTAL   MONTANA				0 11 ,	nent Projections b	•			
APPLIED   STATE   CO	Study Area		1998	1998	1998	1999	2000	2000	2000
MORDOW TELEPHONE CO	ID Code	Study Area Name	Projection	Actual	Difference	Total	Total	Quarterly	Monthly
MORDOW TELEPHONE CO									
22-906   23-90   23-									
## ADDITION									
### APAPT TWAN PURPLAT, TELL ### S772,000 \$302,000 \$303,0									
MICHAESOURITELO   S333-940   322,789   (\$130,742)   S256-009   \$204,300   \$86,075   \$202,000   \$41,000					. , ,				
MILLER TEL CO					, , ,				
421922   ONTEL MO DBA OTE MO									
MEMPLICRENCE TEL CO									
421929   NEW LONDON TEL CO									
4-1962   HOLWAYTEL CO									
2-1931   MEMISSOURI RURAL   \$896,00   \$896,00   \$960,049   \$950,049   \$950,049   \$950,040   \$315,022   \$303,000   \$77,040   \$77,140   \$87,000   \$77,040									
2-1932   ATHROP TEL COMPANY   \$91,038   \$90,068   \$32,077   \$5,641   \$30,048   \$51,050   \$50,048   \$51,070   \$50,048   \$51,020   \$50,048   \$51,020   \$51,040   \$50,048   \$51,020   \$51,040   \$50,048   \$51,020   \$51,040   \$50,048   \$51,020   \$51,040   \$50,048   \$51,020   \$51,040   \$50,048   \$51,020   \$51,040   \$50,048   \$51,040   \$51,040   \$50,044   \$51,040   \$50,044   \$50,040   \$51,040   \$50,044   \$50,040   \$51,040   \$50,040   \$51,040   \$50,040   \$51,040   \$50,040   \$51,040   \$50,040   \$51,040   \$50,0									
APPEN									
A									
##   ##   ##   ##   ##   ##   ##   #									
421946   SPECATEL CO									
421945   SENECA TEL CO   \$223,892   \$223,286   \$2.276   \$22.01-04   \$220,1476   \$550,055   \$18,344   \$21,4476   \$412461   \$124161   \$1									
\$27.00   \$									
429519   TOUTLANDTELO   \$63,360   \$67,790   \$7,560   \$19,314   \$63,484   \$62,415   \$10,000   \$7,560   \$19,314   \$63,484   \$62,415   \$10,000   \$1									
A									
ASSETTION   SOLUTION									
TOTAL   MONTANA   S8,100,488   \$8,932,723   \$167,765   \$8,864,292   \$9,331,704   \$2,332,926   \$777,644   \$42224   M2224   MERPINGS TEL CO   \$60,040   \$49,076   \$24,076   \$24,076   \$24,076   \$24,076   \$22,046   \$24,076   \$22,046   \$24,076   \$22,046   \$24,076   \$22,046   \$24,076   \$22,046   \$24,076   \$22,046   \$24,076   \$22,046   \$24,076   \$22,046   \$24,076   \$22,046   \$24,076   \$24,									\$0
482291   ABCAPENDAT TEL COOP   \$615,684   \$730,133   \$114,449   \$588,288   \$599,136   \$149,784   \$49,976   \$42244   LINCOLON TEL COOP   \$135,744   \$143,966   \$81,125   \$220,512   \$322,6452   \$566,613   \$181,971   \$42244   LINCOLON TEL COOP   \$751,884   \$599,885   \$240,001   \$11,240,16   \$7,034,196   \$37,973   \$12,624   \$42244   MID-RIVERS TEL COOP   \$751,884   \$991,885   \$240,001   \$11,240,16   \$1,094,196   \$37,973,99   \$11,252   \$48,224   \$42244   MID-RIVERS TEL COOP   \$751,884   \$991,885   \$240,001   \$1,124,016   \$1,094,196   \$37,539   \$91,185   \$42,224   \$48,224				70	, ,	+5	-	30	40
482241   HOT SPRINGS TELCOO									\$777,642
482244   INTERRELTEL COOP									\$49,928
## ## ## ## ## ## ## ## ## ## ## ## ##									\$11,719
482246   MID-RIVERS TEL COOP									\$18,871
482241 NEMONT TEL COOP-MT									\$12,624
82248   NORTHERN TEL COOP							. , ,		
482259   CENTURYTEL-MONTANA   \$0   \$0   \$0   \$0   \$77,000   \$78,000   \$78,					, , ,				
## 182251 RANGE TEL COOP-MT									
##   ##   ##   ##   ##   ##   ##   #									
##   ##   ##   ##   ##   ##   ##   #									
482254   SOUTHERN MONTANA TEL   \$24,2904   \$22,0588   \$12,306   \$261,708   \$301,008   \$75,252   \$25,094   \$48255   \$74,192   \$10,94.08   \$10,94.08   \$10,94.08   \$14,012   \$10,94.08   \$14,012   \$10,94.08   \$14,012   \$10,94.08   \$14,012   \$10,94.08   \$14,012   \$10,94.08   \$14,012   \$10,94.08   \$14,012   \$10,94.08   \$14,012   \$10,94.08   \$14,012   \$10,94.08   \$14,012   \$10,94.08   \$14,012   \$10,94.08   \$14,012   \$10,94.08   \$14,012   \$10,94.08   \$14,012   \$10,94.08   \$14,012   \$10,94.08   \$10,94.08   \$14,012   \$10,94.08   \$10,94.									
##   ##   ##   ##   ##   ##   ##   #									
##   ##   ##   ##   ##   ##   ##   #									
AB3300   CLARK FORK TELECOM									
## ## ## ## ## ## ## ## ## ## ## ## ##									
ABB3122   CITIZENS-MONTANA   \$671,220   \$541,143   \$(\$130,077)   \$436,308   \$576,060   \$144,015   \$48,005   \$0   \$0   \$0   \$0   \$0   \$0   \$0									
ABS104   U.S. WEST, INC MT									
TOTAL NEBRASKA \$10,913,820 \$10,129,680 (\$784,130) \$10,225,176 \$11,089,044 \$2,772,261 \$924,067 \$371186 GTE NORTH INC NE \$0 \$0 \$0 \$0 \$0 \$0 \$0 \$0 \$0 \$0 \$0 \$0 \$0					, , ,				
371168   GTE NORTH INC NE	403104	0 3 WE31, INC WI	ΨΟ	ΨΟ	ΨΟ	ΨΟ	ΨΟ	ΨΟ	Ψ0
371516   ARAPAHOE TEL CO   \$398,172   \$468,065   \$69,893   \$482,304   \$482,016   \$120,504   \$40,186   \$71517   ARLINGTON TEL CO   \$116,988   \$95,020   \$21,968)   \$94,932   \$96,816   \$24,204   \$8,066   \$71518   ELSIE COMM, INC.   \$40,896   \$63,461   \$22,565   \$40,896   \$149,998   \$37,497   \$12,495   \$71524   BLAIR TEL CO   \$694,632   \$781,392   \$86,760   \$1,244,148   \$1,254,468   \$313,617   \$104,533   \$71525   THREE RIVER TELCO   \$153,516   \$229,087   \$75,571   \$183,040   \$210,888   \$52,722   \$17,577   \$71526   CAMBRIDGE TEL CO - NE   \$151,908   \$170,948   \$19,040   \$175,776   \$176,124   \$44,031   \$14,677   \$71530   CONSOLIDATED TELCO   \$172,448   \$172,465   \$(\$383)   \$124,128   \$152,424   \$38,106   \$12,070   \$71531   CLARKS TEL CO   \$180,540   \$175,413   \$(\$51,277)   \$153,128   \$155,444   \$38,871   \$22,937   \$18532   CONSOLIDATED TEL CO   \$327,228   \$326,144   \$(\$1,084)   \$257,832   \$268,764   \$57,191   \$22,937   \$1531   CURTIS TEL CO   \$102,576   \$102,023   \$365,600   \$340,893   \$114,756   \$29,439   \$8,813   \$71537   DALTON TEL CO, INC   \$380,844   \$342,079   \$334,005   \$336,060   \$84,015   \$28,005   \$71540   DILLER TEL CO   \$155,244   \$188,642   \$333,981   \$196,446   \$222,088   \$55,767   \$15,832   \$71535   CENWOOD TEL MEMBER   \$161,232   \$179,320   \$11,9915   \$395,400   \$461,508   \$115,377   \$38,455   \$10,134   \$3,371555   HAMILTON TEL CO   \$498,804   \$445,679   \$83,125   \$415,740   \$409,944   \$102,486   \$341,629   \$71555   HAMILTON TEL CO   \$108,276   \$88,999   \$179,370   \$38,412   \$40,536   \$11,176   \$29,319   \$371556   HAMILTON TEL CO   \$108,276   \$88,999   \$191,987   \$391,752   \$78,996   \$19,749   \$6,585   \$71555   HAMILTON TEL CO   \$108,276   \$88,999   \$191,987   \$391,752   \$78,996   \$19,749   \$6,585   \$71555   HAMILTON TEL CO   \$108,276   \$88,999   \$191,987   \$391,752   \$78,996   \$19,749   \$6,585   \$71555   HAMILTON TEL CO   \$108,276   \$88,999   \$19,891   \$142,998   \$142,149   \$142,948   \$142,949   \$142,949   \$142,949   \$142,949   \$142,949   \$142,949   \$142,949   \$142,949   \$142,949   \$142,949   \$142,	TOTAL	NEBRASKA	\$10,913,820	\$10,129,690	(\$784,130)	\$10,225,176	\$11,089,044	\$2,772,261	\$924,087
371517   ARLINGTON TEL CO	371186	GTE NORTH INC NE	\$0	\$0	\$0	\$0	\$0	\$0	\$0
371518   ELSIE COMM., INC.   \$40,896   \$63,461   \$22,565   \$40,896   \$149,988   \$37,497   \$12,495   \$371524   \$125,468   \$313,617   \$104,536   \$371525   \$148,672   \$176,124   \$44,031   \$312,617   \$146,576   \$371526   \$229,087   \$75,571   \$183,204   \$210,888   \$52,722   \$17,577   \$371530   \$176,124   \$44,031   \$14,677   \$371530   \$176,124   \$44,031   \$172,486   \$172,496   \$19,040   \$175,776   \$176,124   \$44,031   \$14,677   \$371531   \$12,672,848   \$172,496   \$172,495   \$172,495   \$152,4128   \$152,424   \$38,106   \$12,707   \$371531   \$12,678,125   \$183,204   \$312,897   \$313,128   \$155,484   \$38,871   \$12,957   \$371531   \$12,678,125   \$160,540   \$175,413   \$5,127   \$133,128   \$155,484   \$38,871   \$12,957   \$371532   \$20,000   \$100,000   \$327,228   \$326,144   \$30,040   \$257,832   \$268,764   \$67,191   \$22,397   \$371536   \$20,000   \$327,232   \$227,299   \$30,533   \$235,044   \$329,112   \$82,278   \$371536   \$271,000   \$327,832   \$227,299   \$30,533   \$335,044   \$329,112   \$82,278   \$371537   \$34,000   \$327,000   \$327,228   \$327,299   \$33,339   \$394,049   \$329,112   \$82,278   \$371537   \$34,000   \$327,000   \$327,228   \$347,000   \$337,000   \$337,000   \$347,000				\$468,065				\$120,504	\$40,168
371524   BLAIR TEL CO									\$8,068
371525 THREE RIVER TELCO \$153,516 \$229,087 \$75,571 \$183,204 \$210,888 \$52,722 \$17,574 \$17,574 \$175,776 \$176,124 \$44,031 \$14,675 \$371530 \$170,048 \$172,488 \$172,485 \$132,422 \$33,106 \$12,702 \$371531 \$124,128 \$152,424 \$33,106 \$12,702 \$371531 \$124,128 \$152,424 \$33,106 \$12,702 \$371531 \$124,128 \$152,424 \$33,106 \$12,702 \$371531 \$124,128 \$152,424 \$33,106 \$12,702 \$371531 \$133,128 \$155,484 \$33,871 \$12,957 \$371532 \$100,000 \$10		,							
371526   CAMBRIDGE TEL CO - NE   \$151,908   \$170,948   \$19,040   \$175,776   \$176,124   \$44,031   \$14,073   \$371530   CONSOLIDATED TELCO   \$180,540   \$172,465   \$(\$38.3)   \$124,128   \$152,424   \$38,106   \$12,702   \$371531   CLARKS TEL CO   \$180,540   \$175,413   \$(\$5,127)   \$133,128   \$155,484   \$38,871   \$12,957   \$371532   CONSOLIDATED TEL CO   \$327,228   \$326,144   \$(\$1,084)   \$257,832   \$268,764   \$67,191   \$22,397   \$371534   COZAD TEL CO   \$102,576   \$102,023   \$(\$55.3)   \$104,988   \$117,756   \$29,439   \$9,813   \$371537   DAITON TEL CO   \$102,576   \$102,023   \$(\$55.3)   \$104,988   \$117,756   \$29,439   \$9,813   \$371537   DAITON TEL CO, INC   \$380,844   \$342,079   \$38,665   \$336,356   \$336,060   \$44,015   \$26,003   \$371540   DAITON TEL CO   \$155,244   \$188,642   \$33,398   \$196,464   \$223,068   \$55,767   \$18,586   \$371542   EUSTIS TEL EXCHANGE   \$40,032   \$41,829   \$1,797   \$38,412   \$40,536   \$101,134   \$3,378   \$371555   HAMILTON TEL CO   \$498,804   \$445,679   \$531,259   \$415,740   \$409,944   \$46,966   \$15,663   \$371555   HARTINGTON TEL CO   \$325,488   \$233,540   \$91,949   \$145,908   \$190,020   \$47,505   \$18,083   \$371557   HARTINGTON TEL CO   \$325,488   \$233,540   \$91,949   \$145,908   \$190,020   \$47,505   \$15,838   \$371557   HARTINAN TEL EXCH INC   \$206,040   \$208,265   \$2,225   \$207,648   \$222,252   \$55,563   \$18,521   \$371556   HARTINGTON TEL CO   \$108,276   \$89,738   \$89,949   \$10,995   \$84,444   \$21,111   \$7,037   \$371556   HARTINAN TEL EXCH INC   \$36,660   \$80,377   \$66,443   \$80,724   \$76,884   \$19,221   \$6,407   \$371561   HERSHEY COOP TEL   \$16,676   \$89,738   \$60,908   \$19,277   \$73,938   \$79,799   \$73,938   \$79,799   \$73,938   \$79,799   \$73,938   \$79,799   \$73,938   \$79,799   \$73,938   \$79,799   \$73,938   \$79,799   \$73,938   \$79,799   \$73,938   \$79,799   \$73,938   \$79,799   \$73,938   \$79,799   \$73,938   \$79,990   \$73,509   \$73,939   \$73,509   \$73,939   \$73,509   \$73,939   \$73,509   \$73,939   \$73,509   \$73,509   \$73,939   \$73,509   \$73,939   \$73,509   \$73,939   \$73,509   \$73,939   \$73,939   \$73,93									
371530   CONSOLIDATED TELCO									
371531   CLARKS TEL CO   \$180,540   \$175,413   (\$5,127)   \$133,128   \$155,484   \$38,871   \$12,957     371532   CONSOLIDATED TEL CO   \$327,228   \$326,144   (\$1,084)   \$257,832   \$268,764   \$67,191   \$22,397     NEBRASKA (CONT.)			A	<b>.</b>		2	2		\$14,677
371532   CONSOLIDATED TEL CO					, ,				\$12,702
NEBRASKA (CONT.)									
371534   COZAD TEL CO	3/1532		\$327,228	\$326,144	(\$1,084)	\$257,832	\$268,764	\$67,191	\$22,397
371536   CURTIS TEL CO	274504		<b>#0</b> E7 000	<b>₽</b> 007 000	(#30 530)	₽00E 044	£200.440	<b>#00.070</b>	<b>607 400</b>
371537   DALTON TEL CO, INC   \$380,844   \$342,079   \$38,765   \$358,356   \$336,060   \$84,015   \$28,005   \$31540   DILLER TEL CO   \$155,244   \$188,642   \$33,398   \$196,464   \$223,068   \$55,767   \$18,586   \$371542   EASTERN NEBRASKA TEL   \$387,432   \$407,347   \$19,915   \$395,400   \$461,508   \$115,377   \$38,455   \$31535   EUSTIS TEL EXCHANGE   \$40,032   \$41,829   \$1,797   \$38,412   \$40,536   \$10,134   \$33,376   \$371553   GLENWOOD TEL MEMBER   \$161,232   \$179,320   \$18,088   \$157,836   \$187,944   \$46,986   \$15,662   \$371555   HAMILTON TEL CO   \$498,804   \$445,679   \$533,540   \$415,740   \$409,944   \$102,486   \$34,162   \$371556   HARTINGTON TEL CO   \$325,488   \$233,540   \$91,948   \$145,908   \$190,020   \$47,505   \$15,836   \$371557   HARTMAN TEL EXCH INC   \$206,040   \$208,265   \$2,225   \$207,648   \$222,252   \$55,563   \$18,521   \$371559   HEMINGFORD COOP TEL   \$110,556   \$89,738   \$80,724   \$76,884   \$117,276   \$29,319   \$9,773   \$371559   HEMERSON CO-OP TEL   \$86,760   \$80,317   \$66,443   \$80,724   \$76,884   \$19,221   \$64,075   \$371562   HOME TEL CO   \$108,276   \$88,899   \$19,287   \$91,752   \$78,996   \$19,749   \$6,583   \$371563   HOOPER TEL CO   \$100,944   \$89,949   \$10,995   \$84,444   \$84,444   \$21,111   \$7,037   \$371568   HOOPER TEL CO   \$100,944   \$89,949   \$10,995   \$84,444   \$84,444   \$21,111   \$7,037   \$371568   ALIANT COMM. CO.   \$0 \$0 \$0 \$0 \$0 \$0 \$0 \$0 \$0 \$0 \$0 \$0 \$0									
371540   DILLER TEL CO					, ,				
371542   EASTERN NEBRASKA TEL   \$387,432   \$407,347   \$19,915   \$395,400   \$461,508   \$115,377   \$38,455   \$371545   EUSTIS TEL EXCHANGE   \$40,032   \$41,829   \$1,797   \$38,412   \$40,536   \$10,134   \$3,378   \$371555   \$180WOOD TEL MEMBER   \$161,232   \$179,320   \$18,088   \$157,836   \$187,944   \$46,986   \$15,662   \$371555   \$14MILTON TEL CO   \$498,804   \$445,679   \$53,125   \$415,740   \$409,944   \$102,486   \$34,165   \$371555   \$14RTMAN TEL EXCH INC   \$206,040   \$208,265   \$2,225   \$207,648   \$222,252   \$55,563   \$18,521   \$371558   \$18MINGFORD COOP TEL   \$110,556   \$89,738   \$(\$20,818)   \$59,268   \$117,276   \$29,319   \$9,773   \$371561   \$1884   \$18									,
371545   EUSTIS TEL EXCHANGE   \$40,032   \$41,829   \$1,797   \$38,412   \$40,536   \$10,134   \$3,375   \$371553   \$41,000   TEL MEMBER   \$161,232   \$179,320   \$18,088   \$157,836   \$187,944   \$46,986   \$15,662   \$371555   \$415,740   \$409,944   \$102,486   \$34,162   \$371555   \$415,740   \$409,944   \$102,486   \$34,162   \$371557   \$41,000   \$206,040   \$208,265   \$2,225   \$207,648   \$222,252   \$55,563   \$18,521   \$371558   \$415,098   \$190,020   \$47,505   \$15,835   \$31557   \$41,000									
371553   GLENWOOD TEL MEMBER   \$161,232   \$179,320   \$18,088   \$157,836   \$187,944   \$46,986   \$15,662   \$15555   \$145,740   \$449,944   \$102,486   \$34,162   \$371556   \$145,740   \$449,944   \$102,486   \$34,162   \$371556   \$145,098   \$145,908   \$190,020   \$47,505   \$15,835   \$157,836   \$190,020   \$47,505   \$15,835   \$15,835   \$1558   \$145,908   \$190,020   \$47,505   \$15,835			* , -		. ,				
371555									
371556					. ,				
371557									
371558   HEMINGFORD COOP TEL   \$110,556   \$89,738   (\$20,818)   \$59,268   \$117,276   \$29,319   \$9,773   \$371559   HENDERSON CO-OP TEL   \$86,760   \$80,317   (\$6,443)   \$80,724   \$76,884   \$19,221   \$6,407   \$371561   HERSHEY COOP TEL CO   \$108,276   \$88,989   (\$19,287)   \$91,752   \$78,996   \$19,749   \$6,583   \$371563   HOOPER TEL CO   \$100,944   \$88,949   (\$10,095)   \$84,444   \$84,444   \$21,111   \$7,037   \$371565   K & M TEL CO, INC   \$59,868   \$55,788   (\$4,080)   \$51,696   \$48,372   \$12,093   \$4,031   \$371567   KEYSTONE-ARTHUR TEL   \$118,404   \$164,636   \$46,232   \$142,164   \$140,988   \$35,247   \$11,746   \$371568   ALIANT COMM. CO.   \$0   \$0   \$0   \$0   \$0   \$0   \$0   \$					, , ,				\$18,521
371559									\$9,773
371561         HERSHEY COOP TEL CO         \$108,276         \$88,989         (\$19,287)         \$91,752         \$78,996         \$19,749         \$6,583           371562         HOME TEL CO OF NE         \$88,392         \$87,384         (\$1,008)         \$82,296         \$82,752         \$20,688         \$6,896           371563         HOOPER TEL CO         \$100,944         \$89,949         (\$10,995)         \$84,444         \$84,444         \$21,111         \$7,037           371565         K & M TEL CO, INC         \$59,868         \$55,788         (\$4,080)         \$51,696         \$48,372         \$12,093         \$4,031           371567         KEYSTONE-ARTHUR TEL         \$118,404         \$164,636         \$46,232         \$142,164         \$140,988         \$35,247         \$11,745           371567         NEBRASKA CENTRAL TEL         \$1,625,076         \$823,347         (\$801,729)         \$739,380         \$794,904         \$198,726         \$66,242           371576         NORTHEAST NEBRASKA         \$466,428         \$481,463         \$15,035         \$433,728         \$872,676         \$218,169         \$72,723           371581         PIERCE TEL CO         \$129,648         \$11,3394         \$(16,254)         \$107,832         \$108,924         \$27,311         \$9,077					, , ,				\$6,407
371562         HOME TEL CO OF NE         \$88,392         \$87,384         (\$1,009)         \$82,296         \$82,752         \$20,688         \$6,896           371563         HOOPER TEL CO         \$100,944         \$89,949         (\$10,995)         \$84,444         \$84,444         \$21,111         \$7,037           371565         K & M TEL CO, INC         \$59,868         \$55,788         (\$4,080)         \$51,696         \$48,372         \$12,093         \$4,031           371567         K EYSTONE-ARTHUR TEL         \$118,404         \$164,636         \$46,232         \$142,164         \$140,988         \$35,247         \$11,749           371567         NEBRASKA CENTRAL TEL         \$1,625,076         \$823,347         (\$801,729)         \$739,380         \$794,904         \$198,726         \$66,242           371576         NORTHEAST NEBRASKA         \$466,428         \$481,463         \$15,035         \$433,728         \$872,676         \$218,169         \$72,723           371581         GREAT PLAINS COMMUN         \$1,478,304         \$1,435,009         (\$43,295)         \$1,541,820         \$1,469,376         \$367,344         \$122,448           371582         PLAINVIEW TEL CO         \$84,696         \$72,129         (\$12,567)         \$71,748         \$70,656         \$17,664									\$6,583
371563 HOOPER TEL CO \$100,944 \$89,949 (\$10,995) \$84,444 \$84,444 \$21,111 \$7,037 371565 K & M TEL CO, INC \$59,868 \$55,788 (\$4,080) \$51,696 \$48,372 \$12,093 \$4,031 371567 KEYSTONE-ARTHUR TEL \$118,404 \$164,636 \$46,232 \$142,164 \$140,988 \$35,247 \$111,745 371568 ALIANT COMM. CO. \$0 \$0 \$0 \$0 \$0 \$0 \$0 \$0 \$0 \$0 \$0 \$0 \$0					, , ,				\$6,896
371565         K & M TEL CO, INC         \$59,868         \$55,788         (\$4,080)         \$51,696         \$48,372         \$12,093         \$4,031           371567         KEYSTONE-ARTHUR TEL         \$118,404         \$164,636         \$46,232         \$142,164         \$140,988         \$35,247         \$11,745           371568         ALIANT COMM. CO.         \$0							. ,		\$7,037
371567         KEYSTONE-ARTHUR TEL         \$118,404         \$164,636         \$46,232         \$142,164         \$140,988         \$35,247         \$11,749           371568         ALIANT COMM. CO.         \$0 <td></td> <td></td> <td></td> <td></td> <td></td> <td></td> <td></td> <td></td> <td>\$4,031</td>									\$4,031
371568         ALIANT COMM. CO.         \$0         \$10					, , ,				\$11,749
371576         NORTHEAST NEBRASKA         \$466,428         \$481,463         \$15,035         \$433,728         \$872,676         \$218,169         \$72,723           371577         GREAT PLAINS COMMUN         \$1,478,304         \$1,435,009         (\$43,295)         \$1,541,820         \$1,469,376         \$367,344         \$122,448           371581         PIERCE TEL CO         \$129,648         \$113,394         (\$16,254)         \$107,832         \$108,924         \$27,231         \$9,077           371582         PLAINVIEW TEL CO         \$84,696         \$72,129         (\$12,567)         \$71,748         \$70,656         \$17,664         \$5,886           371586         ROCK COUNTY TEL CO         \$134,016         \$133,921         (\$95)         \$19,076         \$131,436         \$32,859         \$10,963           371590         SODTOWN TEL CO         \$16,416         \$16,359         (\$57)         \$13,692         \$12,756         \$3,189         \$1,063	371568		\$0						
371577         GREAT PLAINS COMMUN         \$1,478,304         \$1,435,009         (\$43,295)         \$1,541,820         \$1,469,376         \$367,344         \$122,448           371581         PIERCE TEL CO         \$129,648         \$113,394         (\$16,254)         \$107,832         \$108,924         \$27,231         \$9,077           371582         PLAINVIEW TEL CO         \$84,696         \$72,129         (\$12,567)         \$71,748         \$70,656         \$17,664         \$5,888           371586         ROCK COUNTY TEL CO         \$134,016         \$133,921         (\$95)         \$119,076         \$131,436         \$32,859         \$10,953           371590         SODTOWN TEL CO         \$16,416         \$16,359         (\$57)         \$13,692         \$12,756         \$3,189         \$1,063	371574	NEBRASKA CENTRAL TEL	\$1,625,076	\$823,347	(\$801,729)	\$739,380	\$794,904	\$198,726	\$66,242
371581         PIERCE TEL CO         \$129,648         \$113,394         (\$16,254)         \$107,832         \$108,924         \$27,231         \$9,077           371582         PLAINVIEW TEL CO         \$84,696         \$72,129         (\$12,567)         \$71,748         \$70,656         \$17,664         \$5,886           371586         ROCK COUNTY TEL CO         \$134,016         \$133,921         (\$95)         \$119,076         \$131,436         \$32,859         \$10,953           371590         SODTOWN TEL CO         \$16,416         \$16,359         (\$57)         \$13,692         \$12,756         \$3,189         \$1,063	371576	NORTHEAST NEBRASKA		\$481,463		\$433,728			\$72,723
371582         PLAINVIEW TEL CO         \$84,696         \$72,129         (\$12,567)         \$71,748         \$70,656         \$17,664         \$5,886           371586         ROCK COUNTY TEL CO         \$134,016         \$133,921         (\$95)         \$119,076         \$131,436         \$32,859         \$10,953           371590         SODTOWN TEL CO         \$16,416         \$16,359         (\$57)         \$13,692         \$12,756         \$3,189         \$1,063	371577		\$1,478,304	\$1,435,009	(\$43,295)		\$1,469,376	\$367,344	
371586         ROCK COUNTY TEL CO         \$134,016         \$133,921         (\$95)         \$119,076         \$131,436         \$32,859         \$10,953           371590         SODTOWN TEL CO         \$16,416         \$16,359         (\$57)         \$13,692         \$12,756         \$3,189         \$1,063									\$9,077
371590 SODTOWN TEL CO \$16,416 \$16,359 (\$57) \$13,692 \$12,756 \$3,189 \$1,063		PLAINVIEW TEL CO	\$84,696	\$72,129	(\$12,567)		\$70,656	\$17,664	\$5,888
									\$10,953
371591  SE NEBRASKA TEL CO   \$317,112   \$205,514   (\$111,598)   \$240,312   \$214,368   \$53,592   \$17,864			\$16,416	\$16,359	(\$57)		\$12,756	\$3,189	\$1,063
	371591	SE NEBRASKA TEL CO	\$317,112	\$205,514	(\$111,598)	\$240,312	\$214,368	\$53,592	\$17,864

Table 3.14
Local Switching Support Payment Projections by Study Area

Subsylven									
STAPLICE									
971595   CTO OF THE WEST-NE   \$882,860   \$88,607   \$12,237   \$881,726   \$782,550   \$80,400   \$10,000   \$10	ID Code	Study Area Name	Projection	Actual	Difference	l otal	I otal	Quarterly	Monthly
971595   CTO OF THE WEST-NE   \$882,860   \$88,607   \$12,237   \$881,726   \$782,550   \$80,400   \$10,000   \$10	371592	STANTON TEL CO INC	\$141 384	\$182 627	\$41 243	\$168 144	\$202 896	\$50 724	\$16,908
971957 MAJNETA TELCO		1		. ,	. ,				
39   18   18   18   18   18   18   18   1									
NEVADA   NEVADA   NEVADA   S.   S.   S.   S.   S.   S.   S.   S	372455	BENKELMAN TEL CO	\$150,780	\$199,234	\$48,454	\$225,168	\$201,972	\$50,493	\$16,831
	375143	U S WEST, INC NE	\$0	\$0	\$0	\$0	\$0	\$0	\$0
592223 GNTURY-GEM STATE-NV		I .							
				. ,	. ,			. ,	
SEEHING TELL CO - NV   S.25.176   S.15.898   S.11.789   S.31.716   S.45.812   S.10.650   S.15.898   S.10.690   S.10.400					, , ,				
5922020   CONTEL OF CALIFIAN   \$1,820,364   \$1,913,804   \$93,440   \$1,912,746   \$2,198,822   \$35,4706   \$172,269   \$50,250   \$0   \$0   \$0   \$0   \$0   \$0   \$0									
592240   CHITCH OF NY   50   50   50   50   50   50   50   5								. ,	
592345   SHAPPONITY TEL   STIGHT   ST									
Separate   MoAPA VALLEY TEL CO.   \$324,772   \$327,949   \$361,77   \$362,704   \$362,848   \$368,869   \$361,875   \$362,560   \$360,000					·				
582256   BIO VIRGIN TEL CO	552351	LINCOLN CTY TEL SYS	\$154,956	\$184,399	\$29,443	\$171,636	\$213,204	\$53,301	\$17,767
553309   MJMBOLDT TEL CO			\$365,784	\$333,462	(\$32,322)	\$362,664	\$358,656		
Seption   Sept									
S9449.56   S940.66   S966.324   S91.561   S30.527   S91.70   S90.50   S90									
September   Sept					. ,				
TOTAL   NEW HAMPSHIRE									
1200036   SRETTON WOODS TEL CO	555173	NEVADA BELL	20	20	20	Φ0	20	20	\$0
120036   SRETTON WOODS TEL CO	TOTAL	NEW HAMPSHIRE	\$4.907.496	\$4.699.169	(\$208.327)	\$5.044 056	\$4.892.580	\$1.223 145	\$407 715
120042   DIVILLE TEL CO		I .							
120043   DINVILLE TEL CO				. ,	. ,		* /		
120045   EARSARGE TEL CO	120042								
120049   MERRIMACK COUNTY TEL									
120050   UNION TEL CO   S608,624   S618,101   S8.477   S66,5616   S646,200   S71,615   S53,850   123321   MOTA, INC.   S954,360   S883,632   (\$70,728)   S954,360   S900,096   \$225,024   S75,008   S71,615   S23,817   S23,817   S75,008   S900,096   S225,024   S900,096   S225,024   S900,096   S900,096   S225,024   S900,096   S9									,
120050   WILTON TEL CO - NH   \$324 A77   \$297 A86   \$27,186   \$318,840   \$225,804   \$71,451   \$22,817   \$12321   MCN, INC.   \$994,380   \$900.96   \$22,502   \$75,080   \$25,001   \$25,113   NEW ENGLAND TEL-NH   \$95,4360   \$883,632   \$900.96   \$22,502   \$75,080   \$90					( ' ' '				
123231   MCTA, INC.   S964,360   S883,632   (\$70,728)   S964,360   S90,006   S225,024   \$75,008   S75,008   S90   S0   S0   S0   S0   S0   S75,008   S90,006   S225,024   S75,008   S90,006   S90,									
TOTIAL   NEW JERSEY   \$1.256,212   \$1.232,425   \$(325,787)   \$1.364,556   \$970,056   \$242,514   \$80,838   \$160136   WARWICK VALLEYNJ   \$1.256,212   \$1.232,425   \$(325,787)   \$1.364,556   \$970,056   \$242,514   \$80,838   \$160138   UNITED TEL - NJ, INC   \$0   \$0   \$0   \$0   \$0   \$0   \$0   \$									
TOTAL   NEW JERSEY   \$1,258,212   \$1,232,425   \$(\$25,787)   \$1,364,556   \$970,056   \$242,514   \$80,838   \$160138   WITTED TEL - NJ, INC   \$0   \$0   \$0   \$0   \$0   \$0   \$0   \$		7		. ,	, , ,				
160138   WIRWICK VALLEY-NJ   \$1,258,212   \$1,232,425   \$25,787   \$1,364,556   \$970,066   \$242,514   \$80,838   \$160138   WIRTDETE - NJ. INC	120110	THEW ENGERGE TEETHI	ΨΟ	ΨΟ	ΨΟ	ΨΟ	ΨΟ	ΨΟ	ΨΟ
160138	TOTAL	NEW JERSEY	\$1,258,212	\$1,232,425	(\$25,787)	\$1,364,556	\$970,056	\$242,514	\$80,838
TOTAL   NEW MEXICO   S8.439.072   S8.00.965   S8.50.075   S9.12.2412   S2.280.603   S760.201	160135	WARWICK VALLEY-NJ	\$1,258,212	\$1,232,425	(\$25,787)	\$1,364,556	\$970,056	\$242,514	\$80,838
TOTAL NEW MEXICO						·			
492068   DELL TEL CO-OP - NM   \$108,852   \$183,951   \$75,099   \$164,344   \$175,740   \$43,935   \$14,645   492080   GTE SOUTHWEST INC-NM   \$293,820   \$1,337,89   \$401,889   \$51,387,909   \$1,433,136   \$358,284   \$119,728   492177   CON. WEST DBA GTE NM   \$1,665,588   \$1,07,594   \$1,024,176   \$1,00,540   \$300,135   \$100,045   492283   BACA VALLEY TEL CO   \$177,161   \$147,167   \$31,005,40   \$300,135   \$100,045   492284   LARON TEL COOP INC-NM   \$2,125,416   \$1,516,845   \$608,571   \$1,633,944   \$1,585,092   \$396,273   \$132,091   492282   LA JICARITA RURAL   \$165,504   \$207,179   \$41,675   \$164,508   \$164,508   \$164,508   \$40,229   \$13,433   \$40,229   \$13,433   \$40,229   \$13,433   \$40,229   \$13,433   \$40,229   \$13,433   \$40,229   \$13,433   \$40,229   \$13,433   \$40,229   \$13,433   \$40,229   \$13,433   \$40,229   \$13,433   \$40,229   \$13,433   \$40,229   \$13,433   \$40,229   \$13,433   \$40,229   \$13,433   \$40,229   \$13,433   \$40,229   \$14,645   \$14,645   \$1,645   \$14,645   \$1,445   \$1,445   \$	165120	NEW JERSEY BELL	\$0	\$0	\$0	\$0	\$0	\$0	\$0
492068   DELL TEL CO-OP - NM   \$108,852   \$183,951   \$75,099   \$164,344   \$175,740   \$43,935   \$14,645   492080   GTE SOUTHWEST INC-NM   \$293,820   \$1,337,89   \$401,889   \$51,387,909   \$1,433,136   \$358,284   \$119,728   492177   CON. WEST DBA GTE NM   \$1,665,588   \$1,07,594   \$1,024,176   \$1,00,540   \$300,135   \$100,045   492283   BACA VALLEY TEL CO   \$177,161   \$147,167   \$31,005,40   \$300,135   \$100,045   492284   LARON TEL COOP INC-NM   \$2,125,416   \$1,516,845   \$608,571   \$1,633,944   \$1,585,092   \$396,273   \$132,091   492282   LA JICARITA RURAL   \$165,504   \$207,179   \$41,675   \$164,508   \$164,508   \$164,508   \$40,229   \$13,433   \$40,229   \$13,433   \$40,229   \$13,433   \$40,229   \$13,433   \$40,229   \$13,433   \$40,229   \$13,433   \$40,229   \$13,433   \$40,229   \$13,433   \$40,229   \$13,433   \$40,229   \$13,433   \$40,229   \$13,433   \$40,229   \$13,433   \$40,229   \$13,433   \$40,229   \$13,433   \$40,229   \$13,433   \$40,229   \$14,645   \$14,645   \$1,645   \$14,645   \$1,445   \$1,445   \$	TOTAL	NEWNEWOO	<b>#0.400.070</b>	00 400 005	(000 407)	00 500 000	00.100.110	40.000.000	<b>\$700.004</b>
492090   GTE SOUTHWEST INC-NM   \$393,820   \$1,337,889   \$401,869   \$1,337,092   \$31,433,136   \$358,284   \$119,428   \$42177   CON. WEST DBA GTE NM   \$1,665,588   \$1,087,594   \$57,595   \$1,024,176   \$1,200,540   \$300,135   \$100,045									
492176   VALLEY TEL COOP - NM									
492177   CON. WEST DBA GTE NM   \$1,865,588   \$1,087,594   \$30,659   \$133,632   \$160,116   \$40,029   \$133,632   \$160,116   \$40,029   \$133,632   \$160,116   \$40,029   \$133,633   \$160,045   \$100,045					. ,				
APEZEP   BACA VALLEY TEL CO									
492262   EMMR TEL COOP INC-NM   \$2,125,416   \$1,516,845   \$(\$608,671)   \$1,633,944   \$1,856,992   \$396,273   \$132,091     492263   LA JICARITA RURAL   \$165,504   \$207,179   \$41,675   \$164,508   \$161,064   \$40,266   \$13,422     492264   LEACO RURAL TEL COOP   \$515,292   \$669,826   \$154,534   \$549,372   \$759,876   \$199,969   \$33,323     492265   TULAROSA BASIN TEL.   \$371,520   \$452,694   \$81,174   \$456,232   \$527,004   \$131,751   \$43,917     492268   WESTERN NEW MEXICO   \$767,112   \$827,936   \$80,824   \$871,872   \$217,986   \$72,656     492270   PENASCO VALLEY TEL   \$341,700   \$769,090   \$427,390   \$707,028   \$856,264   \$214,566   \$71,522     492274   CENTURYTEL SW-NM   \$414,708   \$321,328   \$63,368   \$363,468   \$363,468   \$363,468   \$363,468   \$363,468   \$379,940   \$466,192   \$117,048   \$39,016     492274   CENTURYTEL SW-NM   \$414,708   \$333,528   \$328,128   \$328,128   \$92,002   \$27,344     495105   US WEST, INCNM   \$338,484   \$313,528   \$(\$24,956)   \$353,028   \$328,128   \$90,981   \$30,327     494449   NAVAJO COMMUN-NM   \$338,484   \$313,528   \$(\$24,956)   \$353,028   \$328,128   \$90,981   \$30,327     49449   NAVAJO COMMUN-NM   \$338,484   \$313,528   \$(\$24,956)   \$353,028   \$328,128   \$90,981   \$30,327     515071   ARMSTRONG TEL CO-NY   \$305,984   \$276,011   \$29,993   \$272,604   \$294,240   \$73,560   \$245,20     515072   FRONTIER-AUSABLE VAL   \$417,180   \$380,929   \$36,251   \$424,488   \$374,328   \$93,562   \$31,194     515073   ERRSHIRE TEL CORP   \$392,628   \$524,741   \$321,13   \$490,320   \$602,994   \$150,741   \$50,247     5150076   CASSADAGA TEL CORP   \$106,572   \$91,793   \$14,799   \$89,748   \$67,180   \$21,795   \$7,265     5150077   CHAMPLAIN TEL CO   \$877,344   \$1,076,899   \$1,493   \$122,161   \$106,737   \$1,496,27				. , ,				. ,	
492263   LA JICARITA RURAL   \$165,504   \$207,179   \$41,675   \$164,508   \$161,064   \$40,266   \$13,422   \$492264   LEACO RURAL TEL COOP   \$515,292   \$669,826   \$154,534   \$549,372   \$759,876   \$189,969   \$63,323   \$492265   \$10LAROSA BASIN TEL.   \$371,520   \$452,694   \$81,174   \$458,232   \$527,004   \$131,751   \$43,917   \$492268   WESTERN NEW MEXICO   \$767,112   \$827,936   \$60,824   \$885,444   \$871,872   \$217,968   \$72,656   \$71,522   \$492272   \$600SEVELT CNTY RURAL   \$282,990   \$346,368   \$63,844   \$377,940   \$468,192   \$117,048   \$39,016   \$492274   \$CENTURYTEL SWIM   \$414,708   \$321,328   \$893,800   \$430,488   \$363,924   \$90,981   \$30,327   \$49449   \$NAVAJO COMMUNINM   \$338,484   \$313,528   \$624,956   \$353,028   \$328,128   \$82,032   \$27,344   \$495105   U S WEST, INC NM   \$0   \$0   \$0   \$0   \$0   \$0   \$0   \$		NEW MEXICO (CONT.)			,				•
492264   LEACO RURAL TEL COOP   \$515,292   \$669,826   \$154,534   \$549,372   \$759,876   \$189,969   \$63,323   \$492265   TULAROSA BASIN TEL   \$371,520   \$452,694   \$81,174   \$458,232   \$527,004   \$131,751   \$432,175   \$442,175   \$442,175   \$442,175   \$443,175   \$443,175   \$443,175   \$443,175   \$443,175   \$444,175   \$444,175   \$445,175   \$44					(\$608,571)				,
492265   TULAROSA BASIN TEL   \$371,520   \$452,694   \$811,174   \$458,232   \$527,004   \$131,751   \$43,917   \$42268   WESTERN NEW MEXICO   \$767,112   \$327,936   \$60,824   \$885,444   \$871,872   \$217,968   \$72,656   \$42270   \$60,824   \$885,444   \$871,872   \$217,968   \$72,656   \$42270   \$60,824   \$885,444   \$871,872   \$217,968   \$72,656   \$422727   \$60,824   \$60,824   \$885,444   \$871,872   \$217,968   \$72,656   \$71,522   \$492272   \$60,824   \$60,824   \$885,444   \$877,940   \$8468,192   \$117,048   \$39,016   \$492274   \$60,000   \$147,708   \$321,328   \$93,380   \$430,488   \$363,924   \$90,981   \$30,327   \$49449   \$60,000   \$60   \$80						. ,			
492288         WESTERN NEW MEXICO         \$767,112         \$827,936         \$60,824         \$885,444         \$871,872         \$217,968         \$72,656           492272         PENASCO VALLEY TEL         \$341,700         \$769,090         \$427,390         \$707,028         \$858,264         \$214,566         \$71,526           492274         ROOSEVELT CNTY RURAL         \$282,900         \$346,368         \$534,688         \$377,940         \$468,192         \$117,048         \$39,016           492274         CENTURYTEL SW-NM         \$414,708         \$321,328         (\$93,380)         \$430,488         \$363,924         \$90,981         \$30,327           495105         U S WEST, INC NM         \$338,484         \$313,528         (\$24,956)         \$353,028         \$328,128         \$82,032         \$27,344           495105         U S WEST, INC NM         \$305,964         \$276,011         (\$29,953)         \$272,604         \$294,240         \$73,560         \$24,520           150071         ARMSTRONG TEL CO-NY         \$305,964         \$276,011         (\$29,953)         \$272,604         \$294,240         \$73,560         \$24,520           150072         FRONTIER-AUSABLE VAL         \$417,180         \$380,929         (\$36,251)         \$44,488         \$374,328         \$93,582 </td <td></td> <td></td> <td></td> <td></td> <td></td> <td></td> <td></td> <td></td> <td></td>									
### 492270 PENASCO VALLEY TEL									
492272         ROOSEVELT CNTY RURAL         \$282,900         \$346,368         \$63,468         \$377,940         \$468,192         \$117,048         \$39,016           492274         CENTURYTEL SW-NM         \$414,708         \$321,328         (\$93,380)         \$430,488         \$363,924         \$90,981         \$30,327           494449         MAVAJO COMMUN-NM         \$338,484         \$313,528         \$24,966)         \$353,028         \$328,128         \$82,032         \$27,344           495105         U S WEST, INC NM         \$0         \$0         \$0         \$0         \$0         \$0         \$0         \$0           TOTAL         NEW YORK         \$15,781,740         \$17,322,341         \$1,540,601         \$18,307,884         \$18,517,740         \$4,629,435         \$1,543,145           150071         ARMSTRONG TEL CO-NY         \$305,964         \$276,011         \$29,953)         \$272,604         \$294,240         \$73,560         \$24,520           150072         FRONTIER-AUSABLE VAL         \$417,180         \$380,929         \$36,271         \$344,488         \$374,328         \$93,582         \$31,194           \$150075         FRONTIER-AUSABLE VAL         \$417,180         \$380,229         \$32,741         \$32,113         \$490,202         \$602,94				. ,					
492274         CENTURYTEL SW-NM         \$414,708         \$321,328         (\$93,380)         \$430,488         \$363,924         \$90,981         \$30,327           494449         NAVAJO COMMUN-NM         \$338,484         \$313,528         (\$24,956)         \$353,028         \$328,128         \$82,032         \$27,344           495105         U S WEST, INC NM         \$0 <td></td> <td></td> <td>* - ,</td> <td></td> <td></td> <td></td> <td></td> <td></td> <td></td>			* - ,						
494449	-			. ,					
TOTAL NEW YORK \$15,781,740 \$17,322,341 \$1,540,601 \$18,307,884 \$18,517,740 \$4,629,435 \$1,543,145 \$15,0071 ARMSTRONG TEL CO-NY \$305,964 \$276,011 (\$29,953) \$272,604 \$294,240 \$73,560 \$24,520 \$150072 FRONTIER-AUSABLE VAL \$417,180 \$380,929 (\$36,251) \$424,488 \$374,328 \$93,582 \$31,194 \$150073 BERKSHIRE TEL CORP \$392,628 \$524,741 \$132,113 \$490,320 \$602,964 \$150,741 \$50,247 \$150076 CASSADAGA TEL CORP \$106,572 \$91,793 (\$14,779) \$89,748 \$87,180 \$21,795 \$7,265 \$150077 CHAMPLAIN TEL CO \$877,344 \$1,076,899 \$199,555 \$1,228,596 \$1,280,844 \$320,211 \$106,737 \$150078 CHAUTAUQUA & ERIE \$768,636 \$774,082 \$5,446 \$922,824 \$1,077,084 \$269,271 \$89,757 \$150079 CHAZY & WESTPORT \$276,588 \$265,505 (\$11,083) \$293,172 \$287,688 \$71,922 \$23,974 \$150084 TACONIC TEL CORP \$1,351,200 \$1,409,827 \$58,627 \$1,355,772 \$1,360,344 \$340,086 \$113,362 \$150,085 CROWN POINT TEL COR \$288,816 \$279,510 \$474,842 \$166,20 \$278,016 \$271,836 \$67,959 \$22,653 \$150,089 DEPOSIT TEL CO \$288,632 \$474,842 \$146,210 \$468,036 \$498,528 \$124,632 \$41,544 \$150091 DUNKIRK & FREDONIA \$405,744 \$765,672 \$359,928 \$576,972 \$673,260 \$168,315 \$56,105 \$150092 EDWARDS TEL CO \$258,468 \$269,663 \$447,842 \$146,210 \$468,036 \$498,528 \$124,632 \$41,544 \$150091 DUNKIRK & FREDONIA \$405,744 \$765,672 \$359,928 \$576,972 \$99,252 \$24,813 \$82,71 \$150093 EMPIRE TEL CORP \$650,052 \$696,663 \$46,611 \$686,796 \$755,748 \$189,937 \$150095 FISHERS ISLAND TEL \$94,164 \$103,469 \$9.305 \$117,780 \$110,460 \$27,615 \$92,05 \$150,095 FISHERS ISLAND TEL \$94,164 \$103,469 \$9.305 \$117,780 \$110,460 \$27,615 \$92,05 \$150,005 FISHERS ISLAND TEL \$94,164 \$103,469 \$9.305 \$17,780 \$110,460 \$27,615 \$92,05 \$10009 FRONTIER COMM OF NY \$0 \$0 \$0 \$0 \$0 \$0 \$0 \$0 \$0 \$0 \$0 \$0 \$0									
150071	495105				, , ,		\$0		
150071				*		*	*		<u>.</u> .
150072   FRONTIER-AUSABLE VAL   \$417,180   \$380,929   \$36,251   \$424,488   \$374,328   \$93,582   \$31,194   \$150073   BERKSHIRE TEL CORP   \$392,628   \$524,741   \$132,113   \$490,320   \$602,964   \$150,741   \$50,247   \$150076   CASSADAGA TEL CORP   \$106,572   \$91,793   \$19,795   \$14,779   \$89,748   \$87,180   \$21,795   \$7,265   \$150077   CHAMPLAIN TEL CO   \$877,344   \$1,076,899   \$199,555   \$1,228,596   \$1,280,844   \$320,211   \$106,737   \$150078   CHAUTAUQUA & ERIE   \$768,636   \$774,082   \$5,446   \$922,824   \$1,077,084   \$269,271   \$89,757   \$150079   CHAZY & WESTPORT   \$276,588   \$265,505   \$(511,083)   \$293,172   \$287,688   \$71,922   \$23,974   \$150081   CITIZENS HAMMOND NY   \$131,364   \$122,161   \$(99,203)   \$132,876   \$149,484   \$37,371   \$12,457   \$150085   CROWN POINT TEL CORP   \$1,351,200   \$1,409,827   \$58,627   \$1,355,772   \$1,360,344   \$340,086   \$113,362   \$150085   DEPOSIT TEL CO   \$288,816   \$279,510   \$(93,06)   \$278,016   \$271,836   \$67,959   \$22,653   \$150092   DUNKIRK & FREDONIA   \$405,744   \$765,672   \$359,928   \$576,972   \$673,260   \$168,315   \$56,105   \$150093   DEPOSIT TEL CO   \$650,052   \$696,663   \$446,611   \$686,796   \$755,748   \$188,937   \$62,979   \$150093   GERMANTOWN TEL COR   \$224,488   \$227,488   \$310,508   \$310,508   \$35,720   \$332,460   \$330,312   \$82,578   \$27,526   \$150100   FRONTIER COMM OP NY   \$0  \$0  \$0  \$0  \$0  \$0  \$0  \$0  \$0  \$		_							
150073   BERKSHIRE TEL CORP   \$392,628   \$524,741   \$132,113   \$490,320   \$602,964   \$150,741   \$50,247   \$150076   CASSADAGA TEL CORP   \$106,572   \$91,793   \$1,4779   \$89,748   \$87,180   \$21,795   \$7,265   \$150077   CHAMPLAIN TEL CO   \$877,344   \$1,076,899   \$199,555   \$1,228,596   \$1,280,844   \$320,211   \$106,737   \$150079   CHAUTAUQUA & ERIE   \$768,636   \$774,082   \$55,446   \$922,824   \$1,077,084   \$269,271   \$89,757   \$150079   CHAZY & WESTPORT   \$276,588   \$265,505   \$(\$11,083)   \$293,172   \$287,688   \$71,922   \$23,974   \$150081   CITIZENS HAMMOND NY   \$131,364   \$122,161   \$(\$9,203)   \$132,876   \$149,484   \$37,371   \$12,457   \$150084   TACONIC TEL CORP   \$1,351,200   \$1,409,827   \$58,627   \$1,355,772   \$1,360,344   \$340,086   \$113,362   \$150085   CROWN POINT TEL CORP   \$16,944   \$157,822   \$20,878   \$178,680   \$154,992   \$38,748   \$12,916   \$150085   DEPOSIT TEL CO   \$288,816   \$279,510   \$(\$9,306)   \$278,016   \$271,836   \$67,959   \$22,653   \$150092   EDWARDS TEL CO   \$332,632   \$474,842   \$146,210   \$468,036   \$498,528   \$124,632   \$41,544   \$150091   DUNKIRK & FREDONIA   \$405,744   \$765,672   \$359,928   \$576,972   \$673,260   \$168,315   \$56,105   \$150092   EDWARDS TEL CO   \$73,812   \$88,026   \$14,214   \$96,720   \$99,252   \$24,813   \$8,271   \$150097   GERMANTOWN TEL CO   \$254,868   \$267,695   \$12,827   \$302,880   \$305,868   \$76,467   \$254,889   \$150095   FISHERS ISLAND TEL   \$94,164   \$103,469   \$9,305   \$117,780   \$110,460   \$27,615   \$9,205   \$150097   GERMANTOWN TEL CO   \$254,868   \$267,695   \$12,827   \$302,880   \$305,868   \$76,467   \$254,899   \$22,653   \$26,500   \$106,000   \$106									
150076         CASSADAGA TEL CORP         \$106,572         \$91,793         (\$14,779)         \$89,748         \$87,180         \$21,795         \$7,265           150077         CHAMPLAIN TEL CO         \$877,344         \$1,076,899         \$199,555         \$1,228,596         \$1,280,844         \$320,211         \$106,737           150078         CHAUTAUQUA & ERIE         \$766,636         \$774,082         \$5,446         \$922,824         \$1,077,084         \$269,271         \$89,757           150079         CHAZY & WESTPORT         \$276,588         \$265,505         (\$11,083)         \$293,172         \$287,688         \$71,922         \$23,974           150081         CITIZENS HAMMOND NY         \$131,364         \$122,161         (\$9,203)         \$132,876         \$149,484         \$37,371         \$12,457           150084         TACONIC TEL CORP         \$1,351,200         \$1,409,827         \$58,627         \$1,355,772         \$1,360,344         \$340,086         \$113,362           150085         CROWN POINT TEL CORP         \$136,944         \$157,822         \$20,878         \$178,680         \$154,992         \$38,748         \$12,916           150085         DEPOSIT TEL CO         \$238,832         \$474,842         \$146,210         \$468,036         \$498,528         \$12,632									
150077   CHAMPLAIN TEL CO									
The first color									
150079   CHAZY & WESTPORT   \$276,588   \$265,505   (\$11,083)   \$293,172   \$287,688   \$71,922   \$23,974   \$150081   CITIZENS HAMMOND NY   \$131,364   \$122,161   (\$9,203)   \$132,876   \$149,484   \$37,371   \$12,457   \$150084   TACONIC TEL CORP   \$1,351,200   \$1,409,827   \$58,627   \$1,355,772   \$1,360,344   \$340,086   \$113,362   \$150085   CROWN POINT TEL CORP   \$136,944   \$157,822   \$20,878   \$178,680   \$154,992   \$38,748   \$12,916   \$150088   DELHITEL CO   \$288,816   \$279,510   (\$9,306)   \$278,016   \$271,836   \$67,959   \$22,653   \$150089   DEPOSIT TEL CO   \$328,632   \$474,842   \$146,210   \$468,036   \$498,528   \$124,632   \$41,544   \$150091   DUNKIRK & FREDONIA   \$405,744   \$765,672   \$339,928   \$576,972   \$673,260   \$168,315   \$56,105   \$150092   EDWARDS TEL CO   \$73,812   \$88,026   \$14,214   \$96,720   \$99,252   \$24,813   \$82,271   \$150095   FISHERS ISLAND TEL   \$94,164   \$103,469   \$9,305   \$117,780   \$110,460   \$27,615   \$9,205   \$150097   GERMANTOWN TEL CO   \$254,868   \$267,695   \$12,827   \$302,880   \$305,868   \$76,467   \$25,489   \$150095   HANCOCK TEL CO   \$274,788   \$310,508   \$35,720   \$332,460   \$330,312   \$82,578   \$27,526   \$150100   MARGARETVILLE TEL CO   \$245,448   \$277,747   \$32,299   \$313,728   \$298,788   \$74,697   \$24,899   \$150105   MIDDLEBURGH TEL CO   \$348,048   \$376,990   \$28,942   \$429,240   \$432,216   \$108,054   \$36,018   \$150106   ALLTEL NY-FULTON   \$599,568   \$589,924   \$89,942   \$429,240   \$432,216   \$108,054   \$36,018   \$150106   ALLTEL NY-FULTON   \$599,568   \$589,924   \$89,942   \$429,240   \$432,216   \$108,054   \$36,018   \$52,210   \$150,00									
150081   CITIZENS HAMMOND NY   \$131,364   \$122,161   (\$9,203)   \$132,876   \$149,484   \$37,371   \$12,457   \$150084   TACONIC TEL CORP   \$136,944   \$157,822   \$20,878   \$178,680   \$154,992   \$38,748   \$12,916   \$150085   DELHI TEL CORP   \$136,944   \$157,822   \$20,878   \$178,680   \$154,992   \$38,748   \$12,916   \$150089   DELHI TEL CO   \$228,632   \$474,842   \$146,210   \$468,036   \$498,528   \$124,632   \$41,544   \$150091   DUNKIRK & FREDONIA   \$405,744   \$765,672   \$359,928   \$576,972   \$673,260   \$168,315   \$56,105   \$150092   EDWARDS TEL CO   \$73,812   \$88,026   \$14,214   \$96,720   \$99,252   \$24,813   \$82,271   \$150093   EMPIRE TEL CORP   \$650,052   \$696,663   \$46,611   \$686,796   \$755,748   \$188,937   \$62,979   \$150095   FISHERS ISLAND TEL   \$94,164   \$103,469   \$9,305   \$117,780   \$110,460   \$27,615   \$9,205   \$150097   GERMANTOWN TEL CO   \$254,868   \$267,695   \$12,827   \$302,880   \$305,868   \$76,467   \$25,489   \$150095   HANCOCK TEL CO   \$274,788   \$310,508   \$35,720   \$332,460   \$330,312   \$82,578   \$27,526   \$150100   HANCOCK TEL CO   \$245,448   \$277,747   \$32,299   \$313,728   \$298,788   \$74,697   \$24,899   \$150106   ALLTEL NY-FULTON   \$599,568   \$589,924   \$89,904   \$627,732   \$626,520   \$156,630   \$52,210   \$150,007									
150085         CROWN POINT TEL CORP         \$136,944         \$157,822         \$20,878         \$178,680         \$154,992         \$38,748         \$12,916           150088         DELHI TEL CO         \$288,816         \$279,510         (\$9,306)         \$278,016         \$271,836         \$67,959         \$22,653           150089         DEPOSIT TEL CO         \$328,632         \$474,842         \$146,210         \$468,036         \$498,528         \$124,632         \$41,544           150091         DUNKIRK & FREDONIA         \$405,744         \$765,672         \$359,928         \$576,972         \$673,260         \$168,315         \$56,105           150092         EDWARDS TEL CO         \$73,812         \$88,026         \$14,214         \$96,720         \$99,252         \$24,813         \$8,271           150093         EMPIRE TEL CORP         \$650,052         \$696,663         \$46,611         \$686,796         \$755,748         \$188,937         \$62,979           150095         FISHERS ISLAND TEL         \$94,164         \$103,469         \$9,305         \$117,780         \$110,460         \$27,615         \$9,205           150097         GERMANTOWN TEL CO         \$254,868         \$267,695         \$12,827         \$302,880         \$305,868         \$76,467         \$25,489 <td></td> <td></td> <td></td> <td>. ,</td> <td></td> <td></td> <td></td> <td></td> <td></td>				. ,					
150088         DELHI TEL CO         \$288,816         \$279,510         (\$9,306)         \$278,016         \$271,836         \$67,959         \$22,653           150089         DEPOSIT TEL CO         \$328,632         \$474,842         \$146,210         \$468,036         \$498,528         \$124,632         \$41,544           150091         DUNKIRK & FREDONIA         \$405,744         \$765,672         \$359,928         \$576,972         \$673,260         \$168,315         \$56,105           150092         EDWARDS TEL CO         \$73,812         \$88,026         \$14,214         \$96,720         \$99,252         \$24,813         \$8,271           150092         EMPIRE TEL CORP         \$650,052         \$696,663         \$46,611         \$686,796         \$755,748         \$188,937         \$62,979           150095         FISHERS ISLAND TEL         \$94,164         \$103,469         \$9,305         \$117,780         \$110,460         \$27,615         \$9,205           150097         GERMANTOWN TEL CO         \$254,868         \$267,695         \$12,827         \$302,880         \$305,868         \$76,467         \$25,489           150109         HANCOCK TEL CO         \$274,788         \$310,508         \$35,720         \$332,460         \$330,312         \$82,578         \$27,526				. , ,		. , ,			
150089         DEPOSIT TEL CO         \$328,632         \$474,842         \$146,210         \$468,036         \$498,528         \$124,632         \$41,544           150091         DUNKIRK & FREDONIA         \$405,744         \$765,672         \$359,928         \$576,972         \$673,260         \$168,315         \$56,105           150092         EDWARDS TEL CO         \$73,812         \$88,026         \$14,214         \$96,720         \$99,252         \$24,813         \$8,271           150093         EMPIRE TEL CORP         \$650,052         \$696,663         \$46,611         \$686,796         \$755,748         \$188,937         \$62,979           150095         FISHERS ISLAND TEL         \$94,164         \$103,469         \$9,305         \$117,780         \$110,460         \$27,615         \$9,205           150097         GERMANTOWN TEL CO         \$254,868         \$267,695         \$12,827         \$302,880         \$305,868         \$76,467         \$25,489           150109         HANCOCK TEL CO         \$274,788         \$310,508         \$35,720         \$332,460         \$330,312         \$82,578         \$27,526           150104         MARGARETVILLE TEL CO         \$245,448         \$277,747         \$32,299         \$313,728         \$298,788         \$74,697         \$24,899 <td></td> <td></td> <td></td> <td></td> <td>. ,</td> <td></td> <td></td> <td></td> <td></td>					. ,				
DUNKIRK & FREDONIA   \$405,744   \$765,672   \$359,928   \$576,972   \$673,260   \$168,315   \$56,105				. ,					
150092         EDWARDS TEL CO         \$73,812         \$88,026         \$14,214         \$96,720         \$99,252         \$24,813         \$8,271           150093         EMPIRE TEL CORP         \$650,052         \$696,663         \$46,611         \$686,796         \$755,748         \$188,937         \$62,979           150095         FISHERS ISLAND TEL         \$94,164         \$103,469         \$9,305         \$117,780         \$110,460         \$27,615         \$9,205           150097         GERMANTOWN TEL CO         \$254,868         \$267,695         \$12,827         \$302,880         \$305,868         \$76,467         \$25,489           150109         HANCOCK TEL CO         \$274,788         \$310,508         \$332,460         \$330,312         \$82,578         \$27,526           150100         FRONTIER COMM OF NY         \$0         \$0         \$0         \$0         \$0         \$0           150105         MARGARETVILLE TEL CO         \$245,448         \$277,747         \$32,299         \$313,728         \$298,788         \$74,697         \$24,899           150106         ALLTEL NY-FULTON         \$599,568         \$589,924         (\$9,644)         \$627,732         \$626,520         \$156,630         \$52,210									
150093         EMPIRE TEL CORP         \$650,052         \$696,663         \$46,611         \$686,796         \$755,748         \$188,937         \$62,979           150095         FISHERS ISLAND TEL         \$94,164         \$103,469         \$9,305         \$117,780         \$110,460         \$27,615         \$9,205           150097         GERMANTOWN TEL CO         \$254,868         \$267,695         \$12,827         \$302,880         \$305,868         \$76,467         \$25,489           150109         HANCOCK TEL CO         \$274,788         \$310,508         \$35,720         \$332,460         \$330,312         \$82,578         \$27,525           150100         FRONTIER COMM OF NY         \$0         \$0         \$0         \$0         \$0         \$0         \$0           150104         MARGARETVILLE TEL CO         \$245,448         \$277,747         \$32,299         \$313,728         \$298,788         \$74,697         \$24,899           150105         MIDDLEBURGH TEL CO         \$348,048         \$376,990         \$28,942         \$429,240         \$432,216         \$108,054         \$36,018           150106         ALLTEL NY-FULTON         \$599,568         \$589,924         (\$9,644)         \$627,732         \$626,520         \$156,630         \$52,210									
150095         FISHERS ISLAND TEL         \$94,164         \$103,469         \$9,305         \$117,780         \$110,460         \$27,615         \$9,205           150097         GERMANTOWN TEL CO         \$254,868         \$267,695         \$12,827         \$302,880         \$305,868         \$76,467         \$25,489           150099         HANCOCK TEL CO         \$274,788         \$310,508         \$35,720         \$332,460         \$330,312         \$82,578         \$27,526           150104         FRONTIER COMM OF NY         \$0									
150097         GERMANTOWN TEL CO         \$254,868         \$267,695         \$12,827         \$302,880         \$305,868         \$76,467         \$25,489           150099         HANCOCK TEL CO         \$274,788         \$310,508         \$35,720         \$332,460         \$330,312         \$82,578         \$27,526           150104         MROTHER COMM OF NY         \$0									
150099         HANCOCK TEL CO         \$274,788         \$310,508         \$35,720         \$332,460         \$330,312         \$82,578         \$27,526           150100         FRONTIER COMM OF NY         \$0									
150100         FRONTIER COMM OF NY         \$0									
150104     MARGARETVILLE TEL CO     \$245,448     \$277,747     \$32,299     \$313,728     \$298,788     \$74,697     \$24,899       150105     MIDDLEBURGH TEL CO     \$348,048     \$376,990     \$28,942     \$429,240     \$432,216     \$108,054     \$36,018       150106     ALLTEL NY-FULTON     \$599,568     \$589,924     (\$9,644)     \$627,732     \$626,520     \$156,630     \$52,210									
150106 ALLTEL NY-FULTON \$599,568 \$589,924 (\$9,644) \$627,732 \$626,520 \$156,630 \$52,210									
	150105								\$36,018
150107   NEWPORT TEL CO   \$79,296   \$110,458   \$31,162   \$102,156   \$118,152   \$29,538   \$9,846									
	150107	NEWPORT TEL CO	\$79,296	\$110,458	\$31,162	\$102,156	\$118,152	\$29,538	\$9,846

Table 3.14
Local Switching Support Payment Projections by Study Area

Study Area	Study Area Name	1998	1998	1998	1999	2000	2000	2000
ID Code	Study Area Name	Projection	Actual	Difference	Total	Total	Quarterly	Monthly
150108	NICHOLVILLE TEL CO	\$124,728	\$133,735	\$9.007	\$125,796	\$150,144	\$37,536	\$12,512
150109	ALLTEL NY-JAMESTOWN	\$1,126,308	\$1,088,390	(\$37,918)	\$1,171,932	\$1,164,540	\$291,135	\$97,045
150110	OGDEN TEL CO	\$525,588	\$666,053	\$140,465	\$654,072	\$635,340	\$158,835	\$52,945
150111	ONEIDA COUNTY RURAL	\$105,792	\$125,530	\$19,738	\$158,904	\$145,584	\$36,396	\$12,132
150112	ONTARIO TEL CO	\$254,016	\$264,622	\$10,606	\$255,108	\$251,208	\$62,802	\$20,934
150113	ALLTEL NY-RED JACKET	\$135,684	\$158,779	\$23,095	\$150,624	\$170,352	\$42,588	\$14,196
150114	ORISKANY FALLS TEL	\$26,172	\$24,071	(\$2,101)	\$33,000	\$24,924	\$6,231	\$2,077
150116	PATTERSONVILLE TEL	\$165,312	\$179,985	\$14,673	\$190,140	\$213,144	\$53,286	\$17,762
150118	PORT BYRON TEL CO	\$54,468	\$70,480	\$16,012	\$69,960	\$75,120	\$18,780	\$6,260
150121 150122	FRONTIER-ROCHESTER	\$0 \$599,772	\$0	\$0	\$0	\$0	\$0	\$0
150122	FRONTIER-SENECA GORH STATE TEL CO	\$320,772	\$712,590 \$296,484	\$112,818 (\$24,288)	\$586,944 \$282,600	\$590,928 \$271,572	\$147,732 \$67,893	\$49,244 \$22,631
150125	FRONTIER-SYLVAN LAKE	\$320,772 \$411,996	\$387,443	(\$24,266)	\$475,284	\$387,780	\$96,945	\$32,315
150128	TOWNSHIP TEL CO	\$328,020	\$310,612	(\$17,408)	\$445,008	\$406,068	\$101,517	\$33,839
150131	TRUMANSBURG HOME TEL	\$409,608	\$398,541	(\$11,067)	\$440,352	\$428,196	\$107,049	\$35,683
150133	VERNON TEL CO	\$149,832	\$184,827	\$34,995	\$218,280	\$224,520	\$56,130	\$18,710
150135	WARWICK VALLEY-NY	\$1,303,764	\$1,244,130	(\$59,634)	\$1,381,692	\$1,434,984	\$358,746	\$119,582
154532	CITIZENS TELECOM-NY	\$0	\$0	\$0	\$0	\$0	\$0	\$0
154533	CITIZENS-RED HOOK	\$530,640	\$824,487	\$293,847	\$946,068	\$873,972	\$218,493	\$72,831
154534	CITIZENS-WEST. CNTY	\$801,612	\$830,308	\$28,696	\$1,000,524	\$879,276	\$219,819	\$73,273
155130	NEW YORK TEL CO	\$0	\$0	\$0	\$0	\$0	\$0	\$0
		<b>A</b> 5		<u></u>		<b>A.</b>		
TOTAL	NORTH CAROLINA	\$5,534,124 \$50,224	\$6,082,662	\$548,538	\$5,617,536 \$569,704	\$5,934,828	\$1,483,707	\$494,569
230468 230469	ATLANTIC MEMBERSHIP BARNARDSVILLE TEL CO	\$580,224 \$34,008	\$589,115 \$41,991	\$8,891 \$7,983	\$568,704 \$49,152	\$698,580 \$45,984	\$174,645 \$11.496	\$58,215 \$3,832
230469	CAROLINA TEL & TEL	\$34,006 \$0	\$41,991 \$0	\$7,983	\$49,152 \$0	\$45,964 \$0	\$11,496 \$0	\$3,032 \$0
230470	CENTEL OF NC	\$0 \$0	\$0 \$0	\$0 \$0	\$0 \$0	\$0 \$0	\$0 \$0	\$0 \$0
230473	CITIZENS TEL CO	\$448,872	\$699,163	\$250,291	\$729,156	\$478,860	\$119,715	\$39,905
230474	CONCORD TEL CO	\$0	\$0	\$0	\$0	\$0	\$0	\$0
230476	ALLTEL CAROLINA-NO	\$0	\$0	\$0	\$0	\$0	\$0	\$0
230478	ELLERBE TEL CO	\$117,012	\$151,786	\$34,774	\$134,472	\$143,136	\$35,784	\$11,928
230479	GTE SOUTH INC - NC	\$0	\$0	\$0	\$0	\$0	\$0	\$0
230483	LEXCOM TELEPHONE CO.	\$359,844	\$404,858	\$45,014	\$422,628	\$449,604	\$112,401	\$37,467
230485	MEBTEL, INC.	\$391,320	\$426,311	\$34,991	\$394,956	\$464,940	\$116,235	\$38,745
230491	NORTH STATE TEL CO	\$0	\$0	\$0	\$0	\$0	\$0	\$0
230494	PINEVILLE TEL CO	\$178,644	\$176,177	(\$2,467)	\$166,176	\$171,024	\$42,756	\$14,252
230495	NORTH CAROLINA (CONT.) RANDOLPH TEL CO	\$209,496	\$218,193	\$8,697	\$220,608	\$214,284	\$53,571	\$17,857
230495	RANDOLPH MEMBERSHIP	\$252,432	\$267,028	\$14,596	\$240,744	\$230,076	\$57,519	\$17,037
230497	PIEDMONT MEMBERSHIP	\$156,624	\$176,626	\$20,002	\$164,076	\$153,600	\$38,400	\$12,800
230498	SALUDA MOUNTAIN TEL	\$77,484	\$117,988	\$40,504	\$111,036	\$141,840	\$35,460	\$11,820
230500	SERVICE TEL CO	\$91,884	\$195,823	\$103,939	\$112,836	\$174,000	\$43,500	\$14,500
230501	SKYLINE MEMBERSHIP	\$892,044	\$877,490	(\$14,554)	\$630,180	\$649,704	\$162,426	\$54,142
230502	STAR MEMBERSHIP CORP	\$494,472	\$479,660	(\$14,812)	\$614,748	\$750,852	\$187,713	\$62,571
230503	SURRY MEMBERSHIP	\$327,624	\$338,727	\$11,103	\$308,220	\$374,184	\$93,546	\$31,182
230505	TRI COUNTY TEL MEMBR	\$153,024	\$158,263	\$5,239	\$135,828	\$149,508	\$37,377	\$12,459
230509	CONTEL NC DBA GTE NC	\$0	\$0	\$0	\$0	\$0	\$0	\$0
230510	WILKES MEMBERSHIP	\$182,496	\$150,764	(\$31,732)	\$186,228	\$189,036	\$47,259	\$15,753
230511 235193	YADKIN VALLEY TEL SOUTHERN BELL-NC	\$586,620 \$0	\$612,699 \$0	\$26,079 \$0	\$427,788 \$0	\$455,616 \$0	\$113,904 \$0	\$37,968 \$0
233193	SOOTHERN BELL-NO	ΨΟ	ΨΟ	Ψ0	ΨΟ	ΨΟ	ΨΟ	ΨΟ
TOTAL	NORTH DAKOTA	\$10,729,056	\$10,830,498	\$101,442	\$10,495,152	\$10,478,196	\$2,619,549	\$873,183
381447	NORTH DAKOTA TEL CO	\$1,052,808	\$1,210,390	\$157,582	\$1,223,628	\$1,186,368	\$296,592	\$98,864
381509	WOLVERTON TEL CO	\$45,168	\$42,424	(\$2,744)	\$39,288	\$36,780	\$9,195	\$3,065
381601	ABSARAKA COOP TEL CO	\$12,840	\$12,970	\$130	\$10,272	\$9,636	\$2,409	\$803
	BEK COMM. COOP.	\$559,716	\$473,015	(\$86,701)	\$466,152	\$494,604	\$123,651	\$41,217
381607	CONSOLIDATED COOP	\$738,792	\$914,344	\$175,552	\$1,212,432	\$884,772	\$221,193	\$73,731
381610	DAKOTA CENTRAL COOP	\$378,672	\$562,029 \$477,550	\$183,357	\$528,720 \$420,540	\$585,504	\$146,376	\$48,792
381611	DICKEY RURAL COOP	\$515,760 \$172,076	\$477,550	(\$38,210)	\$420,540 \$142,333	\$399,036	\$99,759	\$33,253
381614 381615	POLAR TELECOMM. GRIGGS COUNTY TEL CO	\$173,976 \$206,904	\$150,002 \$172,127	(\$23,974) (\$34,777)	\$142,332 \$162,264	\$136,008 \$173,472	\$34,002 \$43,368	\$11,334 \$14,456
381616	INTER-COMMUNITY TEL	\$391,188	\$172,127 \$462,218	\$71,030	\$436,524	\$173,472 \$410,580	\$102,645	\$34,215
381617	I EIN OOMMONTH I TEE	ψυυ1,100	ψ <del>τ</del> υΔ,Δ 10				\$97,863	\$34,213
	MIDSTATE TEL CO	\$401 316	\$370 712	(\$30 604)1	\$362 220 1	\$391 452		
381622	MIDSTATE TEL CO MOORE & LIBERTY TEL	\$401,316 \$115,728	\$370,712 \$94,445	(\$30,604) (\$21,283)	\$362,220 \$92,172	\$391,452 \$90,276		
381622 381623	MIDSTATE TEL CO MOORE & LIBERTY TEL NOONAN FARMERS TEL	\$401,316 \$115,728 \$25,428	\$370,712 \$94,445 \$36,373	(\$30,604) (\$21,283) \$10,945	\$362,220 \$92,172 \$24,576	\$391,452 \$90,276 \$31,032	\$22,569 \$7,758	\$7,523 \$2,586
	MOORE & LIBERTY TEL	\$115,728	\$94,445	(\$21,283)	\$92,172	\$90,276	\$22,569	\$7,523
381623	MOORE & LIBERTY TEL NOONAN FARMERS TEL	\$115,728 \$25,428	\$94,445 \$36,373	(\$21,283) \$10,945	\$92,172 \$24,576	\$90,276 \$31,032	\$22,569 \$7,758	\$7,523 \$2,586
381623 381625 381630 381631	MOORE & LIBERTY TEL NOONAN FARMERS TEL NORTHWEST COMM COOP	\$115,728 \$25,428 \$441,756 \$944,292 \$330,960	\$94,445 \$36,373 \$434,642	(\$21,283) \$10,945 (\$7,114) (\$850) (\$14,408)	\$92,172 \$24,576 \$406,476 \$989,052 \$285,072	\$90,276 \$31,032 \$391,176 \$1,254,432 \$286,548	\$22,569 \$7,758 \$97,794 \$313,608 \$71,637	\$7,523 \$2,586 \$32,598 \$104,536 \$23,879
381623 381625 381630 381631 381632	MOORE & LIBERTY TEL NOONAN FARMERS TEL NORTHWEST COMM COOP POLAR COMM MUT AID RED RIVER RURAL TEL RESERVATION TEL COOP	\$115,728 \$25,428 \$441,756 \$944,292 \$330,960 \$431,964	\$94,445 \$36,373 \$434,642 \$943,442 \$316,552 \$545,752	(\$21,283) \$10,945 (\$7,114) (\$850) (\$14,408) \$113,788	\$92,172 \$24,576 \$406,476 \$989,052 \$285,072 \$472,872	\$90,276 \$31,032 \$391,176 \$1,254,432 \$286,548 \$397,380	\$22,569 \$7,758 \$97,794 \$313,608 \$71,637 \$99,345	\$7,523 \$2,586 \$32,598 \$104,536 \$23,879 \$33,115
381623 381625 381630 381631 381632 381636	MOORE & LIBERTY TEL NOONAN FARMERS TEL NORTHWEST COMM COOP POLAR COMM MUT AID RED RIVER RURAL TEL RESERVATION TEL COOP UNITED TEL MUTUAL	\$115,728 \$25,428 \$441,756 \$944,292 \$330,960 \$431,964 \$523,272	\$94,445 \$36,373 \$434,642 \$943,442 \$316,552 \$545,752 \$490,770	(\$21,283) \$10,945 (\$7,114) (\$850) (\$14,408) \$113,788 (\$32,502)	\$92,172 \$24,576 \$406,476 \$989,052 \$285,072 \$472,872 \$463,236	\$90,276 \$31,032 \$391,176 \$1,254,432 \$286,548 \$397,380 \$502,716	\$22,569 \$7,758 \$97,794 \$313,608 \$71,637 \$99,345 \$125,679	\$7,523 \$2,586 \$32,598 \$104,536 \$23,879 \$33,115 \$41,893
381623 381625 381630 381631 381632 381636 381637	MOORE & LIBERTY TEL NOONAN FARMERS TEL NORTHWEST COMM COOP POLAR COMM MUT AID RED RIVER RURAL TEL RESERVATION TEL COOP UNITED TEL MUTUAL W. RIVER TELECOM.	\$115,728 \$25,428 \$441,756 \$944,292 \$330,960 \$431,964 \$523,272 \$909,708	\$94,445 \$36,373 \$434,642 \$943,442 \$316,552 \$545,752 \$490,770 \$869,356	(\$21,283) \$10,945 (\$7,114) (\$850) (\$14,408) \$113,788 (\$32,502) (\$40,352)	\$92,172 \$24,576 \$406,476 \$989,052 \$285,072 \$472,872 \$463,236 \$676,176	\$90,276 \$31,032 \$391,176 \$1,254,432 \$286,548 \$397,380 \$502,716 \$797,148	\$22,569 \$7,758 \$97,794 \$313,608 \$71,637 \$99,345 \$125,679 \$199,287	\$7,523 \$2,586 \$32,598 \$104,536 \$23,879 \$33,115 \$41,893 \$66,429
381623 381625 381630 381631 381632 381636 381637 381638	MOORE & LIBERTY TEL NOONAN FARMERS TEL NORTHWEST COMM COOP POLAR COMM MUT AID RED RIVER RURAL TEL RESERVATION TEL COOP UNITED TEL MUTUAL W. RIVER TELECOM. MIDSTATE COMM.	\$115,728 \$25,428 \$441,756 \$944,292 \$330,960 \$431,964 \$523,272 \$909,708 \$119,136	\$94,445 \$36,373 \$434,642 \$943,442 \$316,552 \$545,752 \$490,770 \$869,356 \$137,540	(\$21,283) \$10,945 (\$7,114) (\$850) (\$14,408) \$113,788 (\$32,502) (\$40,352) \$18,404	\$92,172 \$24,576 \$406,476 \$989,052 \$285,072 \$472,872 \$463,236 \$676,176 \$127,428	\$90,276 \$31,032 \$391,176 \$1,254,432 \$286,548 \$397,380 \$502,716 \$797,148 \$131,460	\$22,569 \$7,758 \$97,794 \$313,608 \$71,637 \$99,345 \$125,679 \$199,287 \$32,865	\$7,523 \$2,586 \$32,598 \$104,536 \$23,879 \$33,115 \$41,893 \$66,429 \$10,955
381623 381625 381630 381631 381632 381636 381637 381638 382247	MOORE & LIBERTY TEL NOONAN FARMERS TEL NORTHWEST COMM COOP POLAR COMM MUT AID RED RIVER RURAL TEL RESERVATION TEL COOP UNITED TEL MUTUAL W. RIVER TELECOM. MIDSTATE COMM. NEMONT TEL COOP - ND	\$115,728 \$25,428 \$441,756 \$944,292 \$330,960 \$431,964 \$523,272 \$909,708 \$119,136 \$57,816	\$94,445 \$36,373 \$434,642 \$943,442 \$316,552 \$545,752 \$490,770 \$869,356 \$137,540 \$52,174	(\$21,283) \$10,945 (\$7,114) (\$850) (\$14,408) \$113,788 (\$32,502) (\$40,352) \$18,404 (\$5,642)	\$92,172 \$24,576 \$406,476 \$989,052 \$285,072 \$472,872 \$463,236 \$676,176 \$127,428 \$45,252	\$90,276 \$31,032 \$391,176 \$1,254,432 \$286,548 \$397,380 \$502,716 \$797,148 \$131,460 \$45,072	\$22,569 \$7,758 \$97,794 \$313,608 \$71,637 \$99,345 \$125,679 \$199,287 \$32,865 \$11,268	\$7,523 \$2,586 \$32,598 \$104,536 \$23,879 \$33,115 \$41,893 \$66,429 \$10,955 \$3,756
381623 381625 381630 381631 381632 381636 381637 381638 382247 383303	MOORE & LIBERTY TEL NOONAN FARMERS TEL NORTHWEST COMM COOP POLAR COMM MUT AID RED RIVER RURAL TEL RESERVATION TEL COOP UNITED TEL MUTUAL W. RIVER TELECOM. MIDSTATE COMM. NEMONT TEL COOP - ND SRT COMMUNICATIONS	\$115,728 \$25,428 \$441,756 \$944,292 \$330,960 \$431,964 \$523,272 \$909,708 \$119,136 \$57,816 \$2,351,856	\$94,445 \$36,373 \$434,642 \$943,442 \$316,552 \$545,752 \$490,770 \$869,356 \$137,540 \$52,174 \$2,061,671	(\$21,283) \$10,945 (\$7,114) (\$850) (\$14,408) \$113,788 (\$32,502) (\$40,52) \$18,404 (\$5,642) (\$290,185)	\$92,172 \$24,576 \$406,476 \$989,052 \$285,072 \$472,872 \$463,236 \$676,176 \$127,428 \$45,252 \$1,908,468	\$90,276 \$31,032 \$391,176 \$1,254,432 \$286,548 \$397,380 \$502,716 \$797,148 \$131,460 \$45,072 \$1,842,744	\$22,569 \$7,758 \$97,794 \$313,608 \$71,637 \$99,345 \$125,679 \$199,287 \$32,865 \$11,268 \$460,686	\$7,523 \$2,586 \$32,598 \$104,536 \$23,879 \$33,115 \$41,893 \$66,429 \$10,955 \$3,756
381623 381625 381630 381631 381632 381636 381637 381638 382247	MOORE & LIBERTY TEL NOONAN FARMERS TEL NORTHWEST COMM COOP POLAR COMM MUT AID RED RIVER RURAL TEL RESERVATION TEL COOP UNITED TEL MUTUAL W. RIVER TELECOM. MIDSTATE COMM. NEMONT TEL COOP - ND	\$115,728 \$25,428 \$441,756 \$944,292 \$330,960 \$431,964 \$523,272 \$909,708 \$119,136 \$57,816	\$94,445 \$36,373 \$434,642 \$943,442 \$316,552 \$545,752 \$490,770 \$869,356 \$137,540 \$52,174	(\$21,283) \$10,945 (\$7,114) (\$850) (\$14,408) \$113,788 (\$32,502) (\$40,352) \$18,404 (\$5,642)	\$92,172 \$24,576 \$406,476 \$989,052 \$285,072 \$472,872 \$463,236 \$676,176 \$127,428 \$45,252	\$90,276 \$31,032 \$391,176 \$1,254,432 \$286,548 \$397,380 \$502,716 \$797,148 \$131,460 \$45,072	\$22,569 \$7,758 \$97,794 \$313,608 \$71,637 \$99,345 \$125,679 \$199,287 \$32,865 \$11,268	\$7,523 \$2,586 \$32,598 \$104,536 \$23,879 \$33,115 \$41,893 \$66,429 \$10,955 \$3,756
381623 381625 381630 381631 381632 381636 381637 381638 382247 383303 385144	MOORE & LIBERTY TEL NOONAN FARMERS TEL NORTHWEST COMM COOP POLAR COMM MUT AID RED RIVER RURAL TEL RESERVATION TEL COOP UNITED TEL MUTUAL W. RIVER TELECOM. MIDSTATE COMM. NEMONT TEL COOP - ND SRT COMMUNICATIONS U S WEST, INC ND	\$115,728 \$25,428 \$441,756 \$944,292 \$330,960 \$431,964 \$523,272 \$909,708 \$119,136 \$57,816 \$2,351,856 \$0	\$94,445 \$36,373 \$434,642 \$943,442 \$316,552 \$545,752 \$490,770 \$869,356 \$137,540 \$52,174 \$2,061,671 \$0	(\$21,283) \$10,945 (\$7,114) (\$850) (\$14,408) \$113,788 (\$32,502) (\$40,352) \$18,404 (\$5,642) (\$290,185) \$0	\$92,172 \$24,576 \$406,476 \$989,052 \$285,072 \$472,872 \$463,236 \$676,176 \$127,428 \$45,252 \$1,908,468 \$0	\$90,276 \$31,032 \$391,176 \$1,254,432 \$286,548 \$397,380 \$502,716 \$797,148 \$131,460 \$45,072 \$1,842,744	\$22,569 \$7,758 \$97,794 \$313,608 \$71,637 \$99,345 \$125,679 \$199,287 \$32,865 \$11,268 \$460,686 \$0	\$7,523 \$2,586 \$32,598 \$104,536 \$23,879 \$33,115 \$41,893 \$66,429 \$10,955 \$3,756 \$153,562
381623 381625 381630 381631 381632 381636 381637 381638 382247 383303	MOORE & LIBERTY TEL NOONAN FARMERS TEL NORTHWEST COMM COOP POLAR COMM MUT AID RED RIVER RURAL TEL RESERVATION TEL COOP UNITED TEL MUTUAL W. RIVER TELECOM. MIDSTATE COMM. NEMONT TEL COOP - ND SRT COMMUNICATIONS	\$115,728 \$25,428 \$441,756 \$944,292 \$330,960 \$431,964 \$523,272 \$909,708 \$119,136 \$57,816 \$2,351,856	\$94,445 \$36,373 \$434,642 \$943,442 \$316,552 \$545,752 \$490,770 \$869,356 \$137,540 \$52,174 \$2,061,671	(\$21,283) \$10,945 (\$7,114) (\$850) (\$14,408) \$113,788 (\$32,502) (\$40,52) \$18,404 (\$5,642) (\$290,185)	\$92,172 \$24,576 \$406,476 \$989,052 \$285,072 \$472,872 \$463,236 \$676,176 \$127,428 \$45,252 \$1,908,468	\$90,276 \$31,032 \$391,176 \$1,254,432 \$286,548 \$397,380 \$502,716 \$797,148 \$131,460 \$45,072 \$1,842,744	\$22,569 \$7,758 \$97,794 \$313,608 \$71,637 \$99,345 \$125,679 \$199,287 \$32,865 \$11,268 \$460,686	\$7,523 \$2,586 \$32,598 \$104,536 \$23,879 \$33,115 \$41,893 \$66,429 \$10,955 \$3,756 \$153,562 \$0
381623 381625 381630 381631 381632 381636 381637 381638 382247 383303 385144 TOTAL 653700	MOORE & LIBERTY TEL NOONAN FARMERS TEL NORTHWEST COMM COOP POLAR COMM MUT AID RED RIVER RURAL TEL RESERVATION TEL COOP UNITED TEL MUTUAL W. RIVER TELECOM. MIDSTATE COMM. NEMONT TEL COOP - ND SRT COMMUNICATIONS U S WEST, INC ND  NORTHERN MARIANA ISLANDS	\$115,728 \$25,428 \$441,756 \$944,292 \$330,960 \$431,964 \$523,272 \$909,708 \$119,136 \$57,816 \$2,351,856 \$0 \$1,369,596	\$94,445 \$36,373 \$434,642 \$943,442 \$316,552 \$545,752 \$490,770 \$869,356 \$137,540 \$52,174 \$2,061,671 \$0 \$667,800	(\$21,283) \$10,945 (\$7,114) (\$850) (\$14,408) \$113,788 (\$32,502) (\$40,352) (\$40,352) \$18,404 (\$5,642) (\$290,185) \$0	\$92,172 \$24,576 \$406,476 \$989,052 \$285,072 \$472,872 \$463,236 \$676,176 \$127,428 \$45,252 \$1,908,468 \$0 \$2,085,096	\$90,276 \$31,032 \$391,176 \$1,254,432 \$286,548 \$397,380 \$502,716 \$797,148 \$131,460 \$45,072 \$1,842,744 \$0	\$22,569 \$7,758 \$97,794 \$313,608 \$71,637 \$99,345 \$125,679 \$199,287 \$32,865 \$11,268 \$460,686 \$0	\$7,523 \$2,586 \$32,598 \$104,536 \$23,879 \$33,115 \$41,893 \$66,429 \$10,955 \$3,756 \$153,562 \$0
381623 381625 381630 381631 381632 381636 381637 381638 382247 383303 385144 TOTAL 653700	MOORE & LIBERTY TEL NOONAN FARMERS TEL NORTHWEST COMM COOP POLAR COMM MUT AID RED RIVER RURAL TEL RESERVATION TEL COOP UNITED TEL MUTUAL W. RIVER TELECOM. MIDSTATE COMM. NEMONT TEL COOP - ND SRT COMMUNICATIONS U S WEST, INC ND  NORTHERN MARIANA ISLANDS	\$115,728 \$25,428 \$441,756 \$944,292 \$330,960 \$431,964 \$523,272 \$909,708 \$119,136 \$57,816 \$2,351,856 \$0	\$94,445 \$36,373 \$434,642 \$943,442 \$316,552 \$545,752 \$490,770 \$869,356 \$137,540 \$52,174 \$2,061,671 \$0	(\$21,283) \$10,945 (\$7,114) (\$850) (\$14,408) \$113,788 (\$32,502) (\$40,352) (\$40,352) \$18,404 (\$5,642) (\$290,185) \$0 (\$701,796) (\$701,796)	\$92,172 \$24,576 \$406,476 \$989,052 \$285,072 \$472,872 \$463,236 \$676,176 \$127,428 \$45,252 \$1,908,468 \$0	\$90,276 \$31,032 \$391,176 \$1,254,432 \$286,548 \$397,380 \$502,716 \$797,148 \$131,460 \$45,072 \$1,842,744 \$0 \$727,284 \$4,654,416	\$22,569 \$7,758 \$97,778 \$313,608 \$71,637 \$99,345 \$125,679 \$199,287 \$32,865 \$11,268 \$460,686 \$0 \$181,821 \$1,163,604	\$7,523 \$2,586 \$32,598 \$104,536 \$23,879 \$33,115 \$41,893 \$66,429 \$10,955 \$3,756 \$153,562 \$0

Table 3.14
Local Switching Support Payment Projections by Study Area

Study Area		1998	1998	1998	1999	2000	2000	2000
ID Code	Study Area Name	Projection	Actual	Difference	Total	Total	Quarterly	Monthly
300586	THE ARTHUR MUTUAL	\$90,888	\$89,189	(\$1,699)	¢07 626	¢96 760	¢21 600	¢7 220
300588	AYERSVILLE TEL CO	\$74,220	\$79,030	(\$1,699) \$4,810	\$87,636 \$71,844	\$86,760 \$82,908	\$21,690 \$20,727	\$7,230 \$6,909
300589	BASCOM MUTUAL TEL CO	\$38,844	\$35,151	(\$3,693)	\$32,700	\$32,844	\$8,211	\$2,737
300590	BENTON RIDGE TEL CO	\$91,032	\$92,514	\$1,482	\$83,988	\$87,912	\$21,978	\$7,326
300591	BUCKLAND MUTUAL TEL	\$51,372	\$53,000	\$1,628	\$48,288	\$52,284	\$13,071	\$4,357
300594	THE CHAMPAIGN TEL CO	\$315,024	\$222,708	(\$92,316)	\$213,408	\$233,436	\$58,359	\$19,453
300597	THE CHILLICOTHE TEL	\$1,026,408	\$648,319	(\$378,089)	\$862,908	\$813,300	\$203,325	\$67,775
300598	MCCLURE TEL CO	\$176,796	\$203,850	\$27,054	\$154,632	\$228,696	\$57,174	\$19,058
300604	COLUMBUS GROVE TEL	\$91,044	\$99,203	\$8,159	\$91,032	\$99,600	\$24,900	\$8,300
300606	CONNEAUT TEL CO	\$287,400	\$292,097	\$4,697	\$262,968	\$296,076	\$74,019	\$24,673
300607	CONTINENTAL OF OHIO	\$80,436	\$88,539	\$8,103	\$107,904	\$99,888	\$24,972	\$8,324
300609	DOYLESTOWN TEL CO	\$197,208	\$228,909	\$31,701	\$241,020	\$236,148	\$59,037	\$19,679
300612	FARMERS MUTUAL TEL	\$52,548	\$55,255	\$2,707	\$57,360	\$49,128	\$12,282	\$4,094
300613	LITTLE MIAMI COMM.	\$150,024	\$147,739	(\$2,285)	\$186,576	\$159,192	\$39,798	\$13,266
300614	FORT JENNINGS TEL CO	\$46,572	\$52,302	\$5,730	\$44,760	\$51,996	\$12,999	\$4,333
300615	GTE NORTH INC OH	\$0	\$0	\$0	\$0	\$0	\$0	\$0
300618	GERMANTOWN INDEPEND	\$182,352	\$194,925	\$12,573	\$183,144	\$192,852	\$48,213	\$16,071
300619	GLANDORF TEL CO	\$41,532	\$51,002	\$9,470	\$41,472	\$51,036	\$12,759	\$4,253
300625	KALIDA TEL CO	\$74,364	\$69,919	(\$4,445)	\$71,136	\$72,660	\$18,165	\$6,055
300630 300633	CENTURYTEL OF OHIO MIDDLE POINT HOME	\$0 \$54.480	\$0 \$58,726	\$0 \$4.546	\$0 \$54,696	\$0 \$57.304	\$0 \$14.304	\$0 \$4.767
300634	MINFORD TEL CO	\$54,180 \$145,206	. ,	\$4,546	\$54,696 \$139.560	\$57,204 \$151,390	\$14,301 \$27,945	\$4,767 \$12,615
300634	THE NEW KNOXVILLE	\$145,296 \$107,724	\$151,695 \$104,922	\$6,399 (\$2,802)	\$139,560 \$102,000	\$151,380 \$102,360	\$37,845 \$25,590	\$12,615 \$8,530
300639	THE NOVA TEL CO	\$107,724 \$146,004	\$104,922 \$117,437	(\$2,602) (\$28,567)	\$102,000 \$139,296	\$102,360 \$128,472	\$25,590	\$10,706
300645	OAKWOOD TEL CO	\$67,164	\$65,576	(\$26,567)	\$61,836	\$66,060	\$16,515	\$5,505
300649	ORWELL TEL CO	\$329,904	\$337,369	\$7,465	\$303,876	\$301,788	\$75,447	\$25,149
300650	OTTOVILLE MUTUAL	\$82,836	\$74,566	(\$8,270)	\$68,844	\$75,576	\$18,894	\$6,298
	OHIO (CONT.)	+ - /	, , , , , , , , , , , ,	(+-, -,	¥ / -	, ,,,	, ,,,,,,,,,,,,,,,,,,,,,,,,,,,,,,,,,,,,,	* - 7
300651	PATTERSONVILLE TEL	\$27,132	\$27,890	\$758	\$26,796	\$25,668	\$6,417	\$2,139
300654	RIDGEVILLE TEL CO	\$59,724	\$59,336	(\$388)	\$57,732	\$55,128	\$13,782	\$4,594
300656	SHERWOOD MUTUAL TEL	\$81,684	\$86,498	\$4,814	\$78,564	\$87,132	\$21,783	\$7,261
300658	SYCAMORE TEL CO	\$153,768	\$129,147	(\$24,621)	\$182,556	\$137,544	\$34,386	\$11,462
300659	TELEPHONE SERVICE	\$365,340	\$356,953	(\$8,387)	\$355,680	\$349,020	\$87,255	\$29,085
300661	UTC OF OHIO	\$0	\$0	\$0	\$0	\$0	\$0	\$0
300662	VANLUE TEL CO	\$58,800	\$55,196	(\$3,604)	\$51,120	\$52,164	\$13,041	\$4,347
300663	VAUGHNSVILLE TEL CO	\$27,384	\$29,577	\$2,193	\$27,396	\$27,600	\$6,900	\$2,300
300664 300665	WABASH MUTUAL TEL CO ALLTEL OHIO INC.	\$49,116	\$53,360	\$4,244	\$47,388	\$52,188	\$13,047	\$4,349
300666	WESTERN RESERVE TEL	\$0 \$0	\$0 \$0	\$0 \$0	\$0 \$0	\$0 \$0	\$0 \$0	\$0 \$0
300682	FRONTIER-OHIO	\$35,748	\$8,311	(\$27,437)	\$12,204	\$8,316	\$2,079	\$693
305062	CINCINNATI BELL-OH	\$0	\$0	\$0	\$0	\$0	\$0	\$0
305150	OHIO BELL TEL CO	\$0	\$0	\$0	\$0	\$0	\$0	\$0
TOTAL	OKLAHOMA	\$14,485,308	\$15,840,705	\$1,355,397	\$13,225,536	\$13,178,088	\$3,294,522	\$1,098,174
431704	LAVACA TEL CO-OK	\$99,744	\$116,332	\$16,588	\$108,636	\$109,872	\$27,468	\$9,156
431788	KANOKLA TEL ASSN-OK	\$165,612	\$190,435	\$24,823	\$197,448	\$72,480	\$18,120	\$6,040
431831	S. CENTRAL TEL - OK	\$10,092	\$10,092	\$0	\$42,192	\$25,572	\$6,393	\$2,131
431965 431966	ALLTEL OKLAHOMA INC	\$668,628	\$681,232	\$12,604	\$719,988	\$742,632	\$185,658	\$61,886
431966	ATLAS TEL CO BEGGS TEL CO	\$317,892	\$380,751	\$62,859	\$391,428	\$401,676	\$100,419	\$33,473
431969	BIXBY TEL CO	\$100,392 \$100,224	\$90,691 \$153,238	(\$9,701) \$53,014	\$89,784 \$199,752	\$97,788 \$190,464	\$24,447 \$47,616	\$8,149 \$15,872
431909	CANADIAN VALLEY TEL	\$137,616	\$147,343	\$9,727	\$149,244	\$265,128	\$66,282	\$22,094
431976	CARNEGIE TEL CO INC	\$100,944	\$137,108	\$36,164	\$129,036	\$149,904	\$37,476	\$12,492
431977	CENTRAL OKLAHOMA TEL	\$222,048	\$219,852	(\$2,196)	\$266,820	\$95,280	\$23,820	\$7,940
431979	CHEROKEE TEL CO	\$550,416	\$580,146	\$29,730	\$560,316	\$590,112	\$147,528	\$49,176
431980	CHICKASAW TEL CO	\$1,103,028	\$1,684,048	\$581,020	\$1,171,272	\$1,334,472	\$333,618	\$111,206
431981	CHOUTEAU TEL CO	\$417,612	\$343,152	(\$74,460)	\$289,032	\$293,628	\$73,407	\$24,469
431982	CIMARRON TEL CO	\$326,328	\$333,150	\$6,822	\$349,164	\$328,536	\$82,134	\$27,378
431984	OKLAHOMA COMM SYSTEM	\$337,764	\$391,133	\$53,369	\$324,156	\$293,316	\$73,329	\$24,443
431985	CROSS TEL CO	\$306,600	\$453,021	\$146,421	\$430,920	\$583,404	\$145,851	\$48,617
431988	DOBSON TEL CO	\$624,600	\$459,611	(\$164,989)	\$700,680	\$488,112	\$122,028	\$40,676
431994	GRAND TEL CO INC	\$214,320	\$281,436	\$67,116	\$201,756	\$283,164	\$70,791	\$23,597
431995	HINTON TEL CO	\$167,112	\$151,251 \$202,577	(\$15,861)	\$149,592 \$434,500	\$129,180	\$32,295	\$10,765 \$20,404
432006 432008	MCLOUD TEL CO MEDICINE PARK TEL CO	\$364,500 \$59,604	\$303,577 \$74,048	(\$60,923) \$14,444	\$424,500 \$71,160	\$365,928 \$68,868	\$91,482 \$17,217	\$30,494 \$5,739
432008	MID-AMERICA TEL INC	\$59,604 \$87,600	\$74,048 \$92,308	\$14,444 \$4,708	\$71,160 \$89,508	\$68,868 \$93,636	\$17,217 \$23,409	\$5,739 \$7,803
432010	OKLAHOMA ALLTEL, INC	\$514,560	\$578,388	\$63,828	\$582,024	\$616,308	\$154,077	\$51,359
432011	OKLAHOMA TEL & TEL	\$290,616	\$337,864	\$47,248	\$331,452	\$402,108	\$100,527	\$33,509
432014	OKLAHOMA WESTERN TEL	\$445,896	\$198,038	(\$247,858)	\$649,044	\$202,980	\$50,745	\$16,915
432016	PANHANDLE TEL COOP	\$2,702,352	\$2,944,140	\$241,788	\$1,716,048	\$2,212,488	\$553,122	\$184,374
432017	PINE TELEPHONE CO	\$584,520	\$681,425	\$96,905	\$766,572	\$649,716	\$162,429	\$54,143
432018	PIONEER TEL COOP INC	\$1,636,404	\$1,846,712	\$210,308	\$0	\$0	\$0	\$0
432020	POTTAWATOMIE TEL CO	\$231,120	\$233,496	\$2,376	\$253,932	\$266,124	\$66,531	\$22,177
432022	SALINA-SPAVINAW TEL	\$374,028	\$506,776	\$132,748	\$548,916	\$536,304	\$134,076	\$44,692
432023	SHIDLER TEL CO	\$94,044	\$91,081	(\$2,963)	\$76,932	\$72,660	\$18,165	\$6,055
432025	SW OKLAHOMA TEL CO	\$95,664	\$101,858	\$6,194	\$142,908	\$100,752	\$25,188	\$8,396
432029	TERRAL TEL CO	\$134,136	\$138,584	\$4,448	\$149,316	\$132,636	\$33,159	\$11,053
432030	TOTAH TELEPHONE CO	\$431,424	\$510,740	\$79,316	\$531,732	\$540,432	\$135,108	\$45,036
432032	VALLIANT TEL CO WYANDOTTE TEL CO	\$299,988 \$68,772	\$215,854 \$91,584	(\$84,134) \$22,812	\$249,000 \$83,820	\$250,512 \$109,044	\$62,628 \$27,261	\$20,876 \$9,087
V33U34					აია.ი∠∪	± 0.05.044	DZ / .ZD	.aa.uo/
432034 432080	GTE SOUTHWEST INC-OK	\$0	\$0	\$0		\$0	\$0	\$0

Table 3.14
Local Switching Support Payment Projections by Study Area

Study Area		1998	1998	1998	1999	2000	2000	2000
ID Code	Study Area Name	Projection	Actual	Difference	Total	Total	Quarterly	Monthly
432141	SANTA ROSA TEL COOP	\$99,108	\$90,210	(\$8,898)	\$87,456	\$82,872	\$20,718	\$6,906
435215	SOUTHWESTERN BELL-OK	\$0	\$0	\$0	\$0	\$0	\$0	\$0
TOTAL	OREGON	\$7,016,268	\$7,255,242	\$238,974	\$7,238,016	\$7,365,696	\$1,841,424	\$613,808
532226	MIDVALE TEL EXCH -OR	\$45,468	\$37,781	(\$7,687)	\$28,284	\$42,360	\$10,590	\$3,530
532359	BEAVER CREEK COOP	\$161,712	\$167,280	\$5,568	\$166,344	\$133,764	\$33,441	\$11,147
532361	CENTURYTEL-EA OREGON	\$0	\$0	\$0	\$0	\$0	\$0	\$0
532362	CANBY TEL ASSN	\$771,084	\$920,516	\$149,432	\$728,040	\$685,548	\$171,387	\$57,129
532363	CLEAR CREEK MUTUAL	\$104,040	\$125,686	\$21,646	\$148,320	\$172,704	\$43,176	\$14,392
532364	COLTON TEL CO	\$91,920	\$87,795	(\$4,125)	\$87,420	\$121,176	\$30,294	\$10,098
532369	EAGLE TEL SYSTEMS	\$135,972	\$118,133	(\$17,839)	\$119,100	\$152,004	\$38,001	\$12,667
532371	CASCADE UTIL INC	\$433,800	\$491,842	\$58,042	\$490,368	\$361,236	\$90,309	\$30,103
532373	GERVAIS TELEPHONE CO	\$87,240	\$88,353	\$1,113	\$84,708	\$110,280	\$27,570	\$9,190
532375	ROOME TELECOMM INC	\$246,924	\$359,264	\$112,340	\$322,956	\$429,360	\$107,340	\$35,780
532376	HELIX TEL CO.	\$74,400	\$87,085	\$12,685	\$100,392	\$111,804	\$27,951	\$9,317
532377	HOME TELEPHONE CO	\$74,400 \$71,748	\$78,096	\$6,348	\$82,956	\$90,540	\$22,635	\$7,545
532378	TRANS-CASCADES TEL	\$19,452	\$20,015	\$563	\$17,304	\$17,976	\$4,494	\$1,498
532383	MOLALLA TEL CO.	\$261,936	\$297,744	\$35,808	\$336,480	\$465,996	\$116,499	\$38,833
	OREGON (CONT.)							
532384	MONITOR COOP TEL	\$122,028	\$122,263	\$235	\$145,632	\$138,876	\$34,719	\$11,573
532385	MONROE TELEPHONE CO.	\$253,380	\$221,956	(\$31,424)	\$229,608	\$248,664	\$62,166	\$20,722
532386	MT. ANGEL TEL CO.	\$125,568	\$129,952	\$4,384	\$123,444	\$118,080	\$29,520	\$9,840
532387	NEHALEM TEL & TEL	\$257,400	\$338,761	\$81,361	\$322,644	\$338,760	\$84,690	\$28,230
532388	NORTH STATE TEL CO.	\$88,716	\$111,083	\$22,367	\$109,872	\$114,636	\$28,659	\$9,553
532389	OREGON TEL CORP	\$273,972	\$295,592	\$21,620	\$326,148	\$289,740	\$72,435	\$24,145
532390	OREGON-IDAHO UTIL.	\$117,912	\$88,723	(\$29,189)	\$101,304	\$146,520	\$36,630	\$12,210
532391	PEOPLES TEL CO OR	\$119,148	\$97,569	(\$21,579)	\$103,104	\$102,468	\$25,617	\$8,539
532392	PINE TEL SYSTEM INC.	\$282,192	\$228,242	(\$53,950)	\$241,968	\$270,408	\$67,602	\$22,534
532393	PIONEER TEL COOP	\$679,068	\$670,257	(\$8,811)	\$616,212	\$565,848	\$141,462	\$47,154
532396	ST PAUL COOP ASSN	\$51,504	\$47,822	(\$3,682)	\$46,728	\$47,952	\$11,988	\$3,996
532397	SCIO MUTUAL TEL ASSN	\$173,148	\$185,866	\$12,718	\$195,276	\$214,536	\$53,634	\$17,878
532399	STAYTON COOP TEL CO	\$337,296	\$329,765	(\$7,531)	\$321,216	\$311,772	\$77,943	\$25,981
532400	UTC OF THE NW - OR	\$0	\$0	\$0	\$0	\$0	\$0	\$0
532404	ASOTIN TEL - OR	\$20,220	\$5,617	(\$14,603)	\$3,132	\$6,828	\$1,707	\$569
532416	GTE NORTHWEST INC-OR	\$0	\$0	\$0	\$0	\$0	\$0	\$0
532456	MALHEUR HOME TEL CO	\$547,572	\$596,617	\$49,045	\$601,668	\$598,788	\$149,697	\$49,899
533401	CITIZENS-OREGON	\$1,061,448	\$905,567	(\$155,881)	\$1,037,388	\$957,072	\$239,268	\$79,756
535163	U S WEST, INC OR	\$0	\$0	\$0	\$0	\$0	\$0	\$0
000100	o o weer, mo. or	ΨΟ	Ψο	ΨΟ	ΨΟ	Ψο	ΨΟ	ΨΟ
TOTAL	PENNSYI VANIA	\$7 530 804	\$6 905 817	(\$624 987)	\$6.861.108	\$7 010 208	\$1 752 552	\$584 184
TOTAL 170145	PENNSYLVANIA THE BENTI EYVILLE TEL	\$7,530,804 \$205,092	\$6,905,817 \$207,434	(\$624,987) \$2,342	\$6,861,108 \$200,064	\$7,010,208 \$200,652	\$1,752,552 \$50,163	\$584,184 \$16,721
170145	THE BENTLEYVILLE TEL	\$205,092	\$207,434	\$2,342	\$200,064	\$200,652	\$50,163	\$16,721
170145 170149	THE BENTLEYVILLE TEL FRONTIER-BREEZEWOOD	\$205,092 \$210,240	\$207,434 \$184,819	\$2,342 (\$25,421)	\$200,064 \$210,624	\$200,652 \$184,824	\$50,163 \$46,206	\$16,721 \$15,402
170145 170149 170151	THE BENTLEYVILLE TEL FRONTIER-BREEZEWOOD BUFFALO VALLEY TEL	\$205,092 \$210,240 \$675,228	\$207,434 \$184,819 \$591,894	\$2,342 (\$25,421) (\$83,334)	\$200,064 \$210,624 \$473,496	\$200,652 \$184,824 \$511,560	\$50,163 \$46,206 \$127,890	\$16,721 \$15,402 \$42,630
170145 170149 170151 170152	THE BENTLEYVILLE TEL FRONTIER-BREEZEWOOD BUFFALO VALLEY TEL FRONTIER-CANTON	\$205,092 \$210,240 \$675,228 \$95,412	\$207,434 \$184,819 \$591,894 \$107,719	\$2,342 (\$25,421) (\$83,334) \$12,307	\$200,064 \$210,624 \$473,496 \$113,904	\$200,652 \$184,824 \$511,560 \$107,724	\$50,163 \$46,206 \$127,890 \$26,931	\$16,721 \$15,402 \$42,630 \$8,977
170145 170149 170151 170152 170156	THE BENTLEYVILLE TEL FRONTIER-BREEZEWOOD BUFFALO VALLEY TEL FRONTIER-CANTON CITIZENS - KECKSBURG	\$205,092 \$210,240 \$675,228 \$95,412 \$209,016	\$207,434 \$184,819 \$591,894 \$107,719 \$217,167	\$2,342 (\$25,421) (\$83,334) \$12,307 \$8,151	\$200,064 \$210,624 \$473,496 \$113,904 \$234,156	\$200,652 \$184,824 \$511,560 \$107,724 \$229,164	\$50,163 \$46,206 \$127,890 \$26,931 \$57,291	\$16,721 \$15,402 \$42,630 \$8,977 \$19,097
170145 170149 170151 170152 170156 170161	THE BENTLEYVILLE TEL FRONTIER-BREEZEWOOD BUFFALO VALLEY TEL FRONTIER-CANTON CITIZENS - KECKSBURG COMMONWEALTH TEL ENT	\$205,092 \$210,240 \$675,228 \$95,412 \$209,016 \$0	\$207,434 \$184,819 \$591,894 \$107,719 \$217,167	\$2,342 (\$25,421) (\$83,334) \$12,307 \$8,151 \$0	\$200,064 \$210,624 \$473,496 \$113,904 \$234,156 \$0	\$200,652 \$184,824 \$511,560 \$107,724 \$229,164 \$0	\$50,163 \$46,206 \$127,890 \$26,931 \$57,291	\$16,721 \$15,402 \$42,630 \$8,977 \$19,097
170145 170149 170151 170152 170156 170161 170162	THE BENTLEYVILLE TEL FRONTIER-BREEZEWOOD BUFFALO VALLEY TEL FRONTIER-CANTON CITIZENS - KECKSBURG COMMONWEALTH TEL ENT THE CONESTOGA TEL	\$205,092 \$210,240 \$675,228 \$95,412 \$209,016 \$0 \$0	\$207,434 \$184,819 \$591,894 \$107,719 \$217,167 \$0 \$0	\$2,342 (\$25,421) (\$83,334) \$12,307 \$8,151 \$0 \$0	\$200,064 \$210,624 \$473,496 \$113,904 \$234,156 \$0 \$0	\$200,652 \$184,824 \$511,560 \$107,724 \$229,164 \$0 \$0	\$50,163 \$46,206 \$127,890 \$26,931 \$57,291 \$0 \$0	\$16,721 \$15,402 \$42,630 \$8,977 \$19,097 \$0 \$0
170145 170149 170151 170152 170156 170161 170162 170165	THE BENTLEYVILLE TEL FRONTIER-BREEZEWOOD BUFFALO VALLEY TEL FRONTIER-CANTON CITIZENS - KECKSBURG COMMONWEALTH TEL ENT THE CONESTOGA TEL DENVER & EPHRATA	\$205,092 \$210,240 \$675,228 \$95,412 \$209,016 \$0 \$0	\$207,434 \$184,819 \$591,894 \$107,719 \$217,167 \$0 \$0	\$2,342 (\$25,421) (\$83,334) \$12,307 \$8,151 \$0 \$0	\$200,064 \$210,624 \$473,496 \$113,904 \$234,156 \$0 \$0	\$200,652 \$184,824 \$511,560 \$107,724 \$229,164 \$0 \$0	\$50,163 \$46,206 \$127,890 \$26,931 \$57,291 \$0 \$0	\$16,721 \$15,402 \$42,630 \$8,977 \$19,097 \$0 \$0
170145 170149 170151 170152 170156 170161 170162 170165 170168	THE BENTLEYVILLE TEL FRONTIER-BREEZEWOOD BUFFALO VALLEY TEL FRONTIER-CANTON CITIZENS - KECKSBURG COMMONWEALTH TEL ENT THE CONESTOGA TEL DENVER & EPHRATA FRONTIER-PA	\$205,092 \$210,240 \$675,228 \$95,412 \$209,016 \$0 \$0 \$0	\$207,434 \$184,819 \$591,894 \$107,719 \$217,167 \$0 \$0 \$0 \$863,982	\$2,342 (\$25,421) (\$83,334) \$12,307 \$8,151 \$0 \$0 \$0 \$162,138	\$200,064 \$210,624 \$473,496 \$113,904 \$234,156 \$0 \$0 \$0 \$792,972	\$200,652 \$184,824 \$511,560 \$107,724 \$229,164 \$0 \$0 \$0 \$821,820	\$50,163 \$46,206 \$127,890 \$26,931 \$57,291 \$0 \$0 \$0 \$205,455	\$16,721 \$15,402 \$42,630 \$8,977 \$19,097 \$0 \$0 \$0
170145 170149 170151 170152 170156 170161 170162 170165 170168 170169	THE BENTLEYVILLE TEL FRONTIER-BREEZEWOOD BUFFALO VALLEY TEL FRONTIER-CANTON CITIZENS - KECKSBURG COMMONWEALTH TEL ENT THE CONESTOGA TEL DENVER & EPHRATA FRONTIER-PA GTE NORTH INC PA	\$205,092 \$210,240 \$675,228 \$95,412 \$209,016 \$0 \$0 \$0 \$701,844	\$207,434 \$184,819 \$591,894 \$107,719 \$217,167 \$0 \$0 \$0 \$863,982 \$0	\$2,342 (\$25,421) (\$83,334) \$12,307 \$8,151 \$0 \$0 \$0 \$162,138	\$200,064 \$210,624 \$473,496 \$113,904 \$234,156 \$0 \$0 \$0 \$792,972	\$200,652 \$184,824 \$511,560 \$107,724 \$229,164 \$0 \$0 \$0 \$821,820 \$0	\$50,163 \$46,206 \$127,890 \$26,931 \$57,291 \$0 \$0 \$0 \$205,455	\$16,721 \$15,402 \$42,630 \$8,977 \$19,097 \$0 \$0 \$0 \$68,485
170145 170149 170151 170152 170156 170161 170162 170165 170168 170169 170170	THE BENTLEYVILLE TEL FRONTIER-BREEZEWOOD BUFFALO VALLEY TEL FRONTIER-CANTON CITIZENS - KECKSBURG COMMONWEALTH TEL ENT THE CONESTOGA TEL DENVER & EPHRATA FRONTIER-PA GTE NORTH INC PA CONTEL PA DBA GTE PA	\$205,092 \$210,240 \$675,228 \$95,412 \$209,016 \$0 \$0 \$0 \$701,844 \$0 \$0	\$207,434 \$184,819 \$591,889 \$107,719 \$217,167 \$0 \$0 \$0 \$863,982 \$0 \$0	\$2,342 (\$25,421) (\$83,334) \$12,307 \$8,151 \$0 \$0 \$162,138 \$0 \$0	\$200,064 \$210,624 \$473,496 \$113,904 \$234,156 \$0 \$0 \$792,972 \$0 \$0	\$200,652 \$184,824 \$511,560 \$107,724 \$229,164 \$0 \$0 \$0 \$821,820 \$0	\$50,163 \$46,206 \$127,890 \$26,931 \$57,291 \$0 \$0 \$205,455 \$0	\$16,721 \$15,402 \$42,630 \$8,977 \$19,097 \$0 \$0 \$0 \$68,485 \$0 \$0
170145 170149 170151 170152 170156 170161 170162 170165 170168 170169 170170 170171	THE BENTLEYVILLE TEL FRONTIER-BREEZEWOOD BUFFALO VALLEY TEL FRONTIER-CANTON CITIZENS - KECKSBURG COMMONWEALTH TEL ENT THE CONESTOGA TEL DENVER & EPHRATA FRONTIER-PA GTE NORTH INC PA CONTEL PA DBA GTE PA HICKORY TEL CO	\$205,092 \$210,240 \$675,228 \$95,412 \$209,016 \$0 \$0 \$701,844 \$0 \$0 \$154,104	\$207,434 \$184,819 \$591,894 \$107,719 \$217,167 \$0 \$0 \$0 \$863,982 \$0 \$6	\$2,342 (\$25,421) (\$83,334) \$12,307 \$8,151 \$0 \$0 \$0 \$162,138 \$0 \$0 (\$67,224)	\$200,064 \$210,624 \$473,496 \$113,904 \$234,156 \$0 \$0 \$0 \$792,972 \$0 \$0 \$88,824	\$200,652 \$184,824 \$511,560 \$107,724 \$229,164 \$0 \$0 \$0 \$821,820 \$0 \$0 \$83,124	\$50,163 \$46,206 \$127,890 \$26,931 \$57,291 \$0 \$0 \$0 \$205,455 \$0 \$0 \$205,455	\$16,721 \$15,402 \$42,630 \$8,977 \$19,097 \$0 \$0 \$0 \$68,485 \$0 \$6,927
170145 170149 170151 170152 170156 170161 170165 170168 170169 170170 170171 170175	THE BENTLEYVILLE TEL FRONTIER-BREEZEWOOD BUFFALO VALLEY TEL FRONTIER-CANTON CITIZENS - KECKSBURG COMMONWEALTH TEL ENT THE CONESTOGA TEL DENVER & EPHRATA FRONTIER-PA GTE NORTH INC PA CONTEL PA DBA GTE PA HICKORY TEL CO IRONTON TEL CO	\$205,092 \$210,240 \$675,228 \$95,412 \$209,016 \$0 \$0 \$0 \$701,844 \$0 \$0 \$154,104 \$238,920	\$207,434 \$184,819 \$591,894 \$107,719 \$217,167 \$0 \$0 \$0 \$863,982 \$0 \$86,880 \$279,015	\$2,342 (\$25,421) (\$83,334) \$12,307 \$8,151 \$0 \$0 \$162,138 \$0 \$6 (\$67,224) \$40,095	\$200,064 \$210,624 \$473,496 \$113,904 \$234,156 \$0 \$0 \$0 \$792,972 \$0 \$0 \$88,824 \$233,592	\$200,652 \$184,824 \$511,560 \$107,724 \$229,164 \$0 \$0 \$0 \$821,820 \$0 \$0 \$83,124 \$266,604	\$50,163 \$46,206 \$127,890 \$26,931 \$57,291 \$0 \$0 \$0 \$205,455 \$0 \$20,781 \$66,651	\$16,721 \$15,402 \$42,630 \$8,977 \$19,097 \$0 \$0 \$68,485 \$0 \$6,927 \$22,217
170145 170149 170151 170152 170156 170161 170162 170165 170168 170170 170171 170175	THE BENTLEYVILLE TEL FRONTIER-BREEZEWOOD BUFFALO VALLEY TEL FRONTIER-CANTON CITIZENS - KECKSBURG COMMONWEALTH TEL ENT THE CONESTOGA TEL DENVER & EPHRATA FRONTIER-PA GTE NORTH INC PA CONTEL PA DBA GTE PA HICKORY TEL CO IRONTON TEL CO ALLTEL PENNSYLVANIA	\$205,092 \$210,240 \$675,228 \$95,412 \$209,016 \$0 \$0 \$0 \$701,844 \$0 \$0 \$154,104 \$238,920	\$207,434 \$184,819 \$591,894 \$107,719 \$217,167 \$0 \$0 \$0 \$863,982 \$0 \$868,80 \$279,015	\$2,342 (\$25,421) (\$83,334) \$12,307 \$8,151 \$0 \$0 \$0 \$162,138 \$0 \$0 (\$67,224) \$40,095	\$200,064 \$210,624 \$473,496 \$113,904 \$234,156 \$0 \$0 \$0 \$792,972 \$0 \$88,824 \$233,592	\$200,652 \$184,824 \$511,560 \$107,724 \$229,164 \$0 \$0 \$0 \$821,820 \$0 \$83,124 \$266,604	\$50,163 \$46,206 \$127,890 \$26,931 \$57,291 \$0 \$0 \$0 \$205,455 \$0 \$205,455 \$0 \$20,781 \$66,651	\$16,721 \$15,402 \$42,630 \$8,977 \$19,097 \$0 \$0 \$0 \$68,485 \$0 \$0 \$69,27 \$22,217
170145 170149 170151 170152 170156 170161 170162 170165 170168 170170 170171 170171 170175 170176	THE BENTLEYVILLE TEL FRONTIER-BREEZEWOOD BUFFALO VALLEY TEL FRONTIER-CANTON CITIZENS - KECKSBURG COMMONWEALTH TEL ENT THE CONESTOGA TEL DENVER & EPHRATA FRONTIER-PA GTE NORTH INC PA CONTEL PA DBA GTE PA HICKORY TEL CO IRONTON TEL CO ALLTEL PENNSYLVANIA LACKAWAXEN TEL CO	\$205,092 \$210,240 \$675,228 \$95,412 \$209,016 \$0 \$0 \$0 \$701,844 \$0 \$0 \$0 \$154,104 \$238,920 \$727,476	\$207,434 \$184,819 \$591,894 \$107,719 \$217,167 \$0 \$0 \$0 \$0 \$863,982 \$0 \$0 \$86,880 \$279,015 \$0	\$2,342 (\$25,421) (\$83,334) \$12,307 \$8,151 \$0 \$0 \$0 \$162,138 \$0 \$0 (\$67,224) \$40,095 \$0 (\$466,357)	\$200,064 \$210,624 \$473,496 \$113,904 \$234,156 \$0 \$0 \$0 \$792,972 \$0 \$0 \$88,824 \$233,592 \$0 \$224,460	\$200,652 \$184,824 \$511,560 \$107,724 \$229,164 \$0 \$0 \$0 \$821,820 \$0 \$83,124 \$266,604 \$0 \$203,304	\$50,163 \$46,206 \$127,890 \$26,931 \$57,291 \$0 \$0 \$0 \$205,455 \$0 \$0 \$20,781 \$66,651 \$0 \$50,826	\$16,721 \$15,402 \$42,630 \$8,977 \$19,097 \$0 \$0 \$68,485 \$0 \$6,927 \$22,217 \$0 \$16,942
170145 170149 170151 170152 170156 170161 170162 170165 170168 170169 170170 170171 170175 170176	THE BENTLEYVILLE TEL FRONTIER-BREEZEWOOD BUFFALO VALLEY TEL FRONTIER-CANTON CITIZENS - KECKSBURG COMMONWEALTH TEL ENT THE CONESTOGA TEL DENVER & EPHRATA FRONTIER-PA GTE NORTH INC PA CONTEL PA DBA GTE PA HICKORY TEL CO IRONTON TEL CO ALLTEL PENNSYLVANIA LACKAWAXEN TEL CO FRONTIER-LAKEWOOD	\$205,092 \$210,240 \$675,228 \$95,412 \$209,016 \$0 \$0 \$701,844 \$0 \$0 \$154,104 \$238,920 \$0 \$727,476 \$48,432	\$207,434 \$184,819 \$591,889 \$107,719 \$217,167 \$0 \$0 \$863,982 \$0 \$0 \$863,880 \$279,015 \$0 \$0 \$261,119	\$2,342 (\$25,421) (\$83,334) \$12,307 \$8,151 \$0 \$0 \$162,138 \$0 \$0 (\$67,224) \$40,095 \$0 (\$466,357) \$13,019	\$200,064 \$210,624 \$473,496 \$113,496 \$1234,156 \$0 \$0 \$792,972 \$0 \$0 \$88,824 \$233,592 \$0 \$224,460 \$55,584	\$200,652 \$184,824 \$511,560 \$107,724 \$229,164 \$0 \$0 \$80 \$821,820 \$0 \$83,124 \$266,604 \$0 \$203,304 \$61,452	\$50,163 \$46,206 \$127,890 \$26,931 \$57,291 \$0 \$0 \$205,455 \$0 \$0 \$20,781 \$66,651 \$0 \$50,826 \$15,363	\$16,721 \$15,402 \$42,630 \$8,977 \$19,097 \$0 \$0 \$68,485 \$0 \$6,927 \$22,217 \$16,942 \$5,121
170145 170149 170151 170152 170156 170161 170162 170165 170168 170169 170170 170171 170175 170177 170177	THE BENTLEYVILLE TEL FRONTIER-BREEZEWOOD BUFFALO VALLEY TEL FRONTIER-CANTON CITIZENS - KECKSBURG COMMONWEALTH TEL ENT THE CONESTOGA TEL DENVER & EPHRATA FRONTIER-PA GTE NORTH INC PA CONTEL PA DBA GTE PA HICKORY TEL CO IRONTON TEL CO ALLTEL PENNSYLVANIA LACKAWAXEN TEL CO FRONTIER-LAKEWOOD LAUREL HIGHLAND TEL	\$205,092 \$210,240 \$675,228 \$95,412 \$209,016 \$0 \$0 \$701,844 \$0 \$0 \$154,104 \$238,920 \$727,476 \$48,432 \$189,816	\$207,434 \$184,819 \$591,884 \$107,719 \$217,167 \$0 \$0 \$0 \$863,982 \$0 \$86,880 \$279,015 \$261,119 \$61,451 \$180,226	\$2,342 (\$25,421) (\$83,334) \$12,307 \$8,151 \$0 \$0 \$0 \$162,138 \$0 \$0 (\$67,224) \$40,095 \$0 (\$466,357) \$13,019 (\$9,590)	\$200,064 \$210,624 \$473,496 \$113,904 \$234,156 \$0 \$0 \$792,972 \$0 \$0 \$88,824 \$233,592 \$0 \$224,460 \$55,584 \$178,236	\$200,652 \$184,824 \$511,560 \$107,724 \$229,164 \$0 \$0 \$0 \$821,820 \$0 \$83,124 \$266,604 \$203,304 \$61,452 \$168,300	\$50,163 \$46,206 \$127,890 \$26,931 \$57,291 \$0 \$0 \$205,455 \$0 \$207,81 \$66,651 \$50,826 \$15,363 \$42,075	\$16,721 \$15,402 \$42,630 \$8,977 \$19,097 \$0 \$0 \$6,927 \$22,217 \$0 \$16,942 \$5,121 \$14,025
170145 170149 170159 170156 170161 170162 170165 170168 170169 170170 170177 170177 170177 170178	THE BENTLEYVILLE TEL FRONTIER-BREEZEWOOD BUFFALO VALLEY TEL FRONTIER-CANTON CITIZENS - KECKSBURG COMMONWEALTH TEL ENT THE CONESTOGA TEL DENVER & EPHRATA FRONTIER-PA GTE NORTH INC PA CONTEL PA DBA GTE PA HICKORY TEL CO IRONTON TEL CO ALLTEL PENNSYLVANIA LACKAWAXEN TEL CO FRONTIER-LAKEWOOD LAUREL HIGHLAND TEL MAHANOY & MAHANTONGO	\$205,092 \$210,240 \$675,228 \$95,412 \$209,016 \$0 \$0 \$0 \$701,844 \$0 \$0 \$154,104 \$238,920 \$727,476 \$48,432 \$189,816 \$73,020	\$207,434 \$184,819 \$591,894 \$107,719 \$217,167 \$0 \$0 \$60 \$863,982 \$0 \$86,880 \$279,015 \$0 \$261,119 \$61,451 \$180,226 \$97,990	\$2,342 (\$25,421) (\$83,334) \$12,307 \$8,151 \$0 \$0 \$0 \$162,138 \$0 \$0 (\$67,224) \$40,095 \$0 (\$466,357) \$13,019 (\$9,590) \$24,970	\$200,064 \$210,624 \$473,496 \$113,904 \$234,156 \$0 \$0 \$792,972 \$0 \$88,824 \$233,592 \$0 \$224,460 \$55,584 \$178,236 \$80,472	\$200,652 \$184,824 \$511,560 \$107,724 \$229,164 \$0 \$0 \$0 \$821,820 \$0 \$83,124 \$266,604 \$0 \$203,304 \$61,452 \$168,300 \$119,484	\$50,163 \$46,206 \$127,890 \$26,931 \$57,291 \$0 \$0 \$0 \$205,455 \$0 \$207,781 \$66,651 \$0 \$50,826 \$15,363 \$42,075 \$29,871	\$16,721 \$15,402 \$42,630 \$8,977 \$19,097 \$0 \$0 \$68,485 \$0 \$6,927 \$22,217 \$0 \$16,942 \$5,121 \$14,025 \$9,957
170145 170149 170151 170152 170156 170161 170162 170165 170168 170170 170171 170175 170177 170177 170178 170179 170183 170185	THE BENTLEYVILLE TEL FRONTIER-BREEZEWOOD BUFFALO VALLEY TEL FRONTIER-CANTON CITIZENS - KECKSBURG COMMONWEALTH TEL ENT THE CONESTOGA TEL DENVER & EPHRATA FRONTIER-PA GTE NORTH INC PA CONTEL PA DBA GTE PA HICKORY TEL CO IRONTON TEL CO ALLTEL PENNSYLVANIA LACKAWAXEN TEL CO FRONTIER-LAKEWOOD LAUREL HIGHLAND TEL MAHANOY & MAHANTONGO MARIANNA - SCENERY	\$205,092 \$210,240 \$675,228 \$95,412 \$209,016 \$0 \$0 \$0 \$701,844 \$0 \$154,104 \$238,920 \$727,476 \$48,432 \$189,816 \$73,020 \$177,408	\$207,434 \$184,819 \$591,894 \$107,719 \$217,167 \$0 \$0 \$0 \$863,982 \$0 \$868,80 \$279,015 \$0 \$261,119 \$61,451 \$180,226 \$97,990 \$196,017	\$2,342 (\$25,421) (\$83,334) \$12,307 \$8,151 \$0 \$0 \$0 \$162,138 \$0 \$0 (\$67,224) \$40,095 \$0 (\$466,357) \$13,019 (\$9,590) \$24,970 \$18,609	\$200,064 \$210,624 \$473,496 \$113,904 \$234,156 \$0 \$0 \$0 \$792,972 \$0 \$88,824 \$233,592 \$0 \$224,460 \$55,584 \$178,236 \$80,472 \$181,644	\$200,652 \$184,824 \$511,560 \$107,724 \$229,164 \$0 \$0 \$0 \$821,820 \$0 \$83,124 \$266,604 \$0 \$203,304 \$61,452 \$168,300 \$119,484 \$200,628	\$50,163 \$46,206 \$127,890 \$26,931 \$57,291 \$0 \$0 \$0 \$205,455 \$0 \$20,781 \$66,651 \$0 \$50,826 \$15,363 \$42,075 \$29,871 \$50,157	\$16,721 \$15,402 \$42,630 \$8,977 \$19,097 \$0 \$0 \$0 \$68,485 \$0 \$6,927 \$22,217 \$0 \$16,942 \$5,121 \$14,025 \$9,957 \$16,719
170145 170149 170151 170152 170156 170161 170162 170165 170169 170170 170171 170175 170176 170177 170178 170178 170178 170183 170185	THE BENTLEYVILLE TEL FRONTIER-BREEZEWOOD BUFFALO VALLEY TEL FRONTIER-CANTON CITIZENS - KECKSBURG COMMONWEALTH TEL ENT THE CONESTOGA TEL DENVER & EPHRATA FRONTIER-PA GTE NORTH INC PA CONTEL PA DBA GTE PA HICKORY TEL CO IRONTON TEL CO ALLTEL PENNSYLVANIA LACKAWAXEN TEL CO FRONTIER-LAKEWOOD LAUREL HIGHLAND TEL MAHANOY & MAHANTONGO MARIANNA - SCENERY ARMSTRONG TEL CO-PA	\$205,092 \$210,240 \$675,228 \$95,412 \$209,016 \$0 \$0 \$0 \$701,844 \$0 \$0 \$154,104 \$238,920 \$727,476 \$48,432 \$189,816 \$73,020 \$177,408 \$235,668	\$207,434 \$184,819 \$591,894 \$107,719 \$217,167 \$0 \$0 \$0 \$863,982 \$0 \$0 \$86,880 \$279,015 \$0 \$261,119 \$61,451 \$180,226 \$97,990 \$196,017 \$244,418	\$2,342 (\$25,421) (\$83,334) \$12,307 \$8,151 \$0 \$0 \$0 \$162,138 \$0 \$0 (\$67,224) \$40,095 \$0 (\$466,357) \$13,019 (\$9,590) \$24,970 \$18,609 \$8,750	\$200,064 \$210,624 \$473,496 \$113,904 \$234,156 \$0 \$0 \$0 \$792,972 \$0 \$88,824 \$233,592 \$0 \$224,460 \$55,584 \$178,236 \$80,472 \$181,644	\$200,652 \$184,824 \$511,560 \$107,724 \$229,164 \$0 \$0 \$0 \$821,820 \$0 \$83,124 \$266,604 \$0 \$203,304 \$61,452 \$168,300 \$119,484 \$200,628 \$275,904	\$50,163 \$46,206 \$127,890 \$26,931 \$57,291 \$0 \$0 \$0 \$205,455 \$0 \$0 \$20,781 \$66,651 \$0 \$50,826 \$15,363 \$42,075 \$29,871 \$50,157	\$16,721 \$15,402 \$42,630 \$8,977 \$19,097 \$0 \$0 \$68,485 \$0 \$6,927 \$22,217 \$0 \$16,942 \$5,121 \$14,025 \$9,957 \$16,719
170145 170149 170151 170152 170156 170161 170162 170165 170168 170169 170170 170171 170175 170176 170177 170178 170179 170183 170185 170189	THE BENTLEYVILLE TEL FRONTIER-BREEZEWOOD BUFFALO VALLEY TEL FRONTIER-CANTON CITIZENS - KECKSBURG COMMONWEALTH TEL ENT THE CONESTOGA TEL DENVER & EPHRATA FRONTIER-PA GTE NORTH INC PA CONTEL PA DBA GTE PA HICKORY TEL CO IRONTON TEL CO ALLTEL PENNSYLVANIA LACKAWAXEN TEL CO FRONTIER-LAKEWOOD LAUREL HIGHLAND TEL MAHANOV & MAHANTONGO MARIANNA - SCENERY ARMSTRONG TEL CO-PA NORTH EASTERN PA TEL	\$205,092 \$210,240 \$675,228 \$95,412 \$209,016 \$0 \$0 \$0 \$701,844 \$0 \$0 \$154,104 \$238,920 \$0 \$727,476 \$48,432 \$189,816 \$73,020 \$177,408 \$235,668 \$450,360	\$207,434 \$184,819 \$591,889 \$107,719 \$217,167 \$0 \$0 \$863,982 \$0 \$863,982 \$0 \$279,015 \$0 \$261,119 \$61,451 \$180,226 \$97,990 \$196,017 \$244,418 \$435,743	\$2,342 (\$25,421) (\$83,334) \$12,307 \$8,151 \$0 \$0 \$162,138 \$0 \$0 (\$67,224) \$40,095 \$0 (\$466,357) \$13,019 (\$9,590) \$24,970 \$18,609 \$8,750 (\$14,617)	\$200,064 \$210,624 \$473,496 \$113,994 \$234,156 \$0 \$0 \$792,972 \$0 \$0 \$88,824 \$233,592 \$0 \$224,460 \$55,584 \$178,236 \$80,472 \$181,644 \$278,292 \$400,056	\$200,652 \$184,824 \$511,560 \$107,724 \$229,164 \$0 \$0 \$80 \$821,820 \$0 \$83,124 \$266,604 \$0 \$203,304 \$61,452 \$168,300 \$119,484 \$220,628 \$275,904 \$458,820	\$50,163 \$46,206 \$127,890 \$26,931 \$57,291 \$0 \$0 \$205,455 \$0 \$0 \$20,781 \$66,651 \$0 \$50,826 \$15,363 \$42,075 \$29,871 \$50,157 \$68,976 \$114,705	\$16,721 \$15,402 \$42,630 \$8,977 \$19,097 \$0 \$6,927 \$22,217 \$14,025 \$9,957 \$16,719 \$22,992 \$38,235
170145 170149 170151 170152 170156 170161 170162 170165 170168 170170 170171 170175 170176 170177 170178 170178 170183 170189 170191 170191	THE BENTLEYVILLE TEL FRONTIER-BREEZEWOOD BUFFALO VALLEY TEL FRONTIER-CANTON CITIZENS - KECKSBURG COMMONWEALTH TEL ENT THE CONESTOGA TEL DENVER & EPHRATA FRONTIER-PA GTE NORTH INC PA CONTEL PA DBA GTE PA HICKORY TEL CO IRONTON TEL CO ALLTEL PENNSYLVANIA LACKAWAXEN TEL CO FRONTIER-LAKEWOOD LAUREL HIGHLAND TEL MAHANOY & MAHANTONGO MARIANNA - SCENERY ARMSTRONG TEL CO-PA NORTH EASTERN PA TEL NORTH PENN TEL CO	\$205,092 \$210,240 \$675,228 \$95,412 \$209,016 \$0 \$0 \$701,844 \$0 \$0 \$154,104 \$238,920 \$727,476 \$48,432 \$189,816 \$73,020 \$177,408 \$235,668 \$450,360 \$471,792	\$207,434 \$184,819 \$591,884 \$107,719 \$217,167 \$0 \$0 \$863,982 \$0 \$86,880 \$279,015 \$261,119 \$61,451 \$180,226 \$97,990 \$196,017 \$244,418 \$435,743 \$501,417	\$2,342 (\$25,421) (\$83,334) \$12,307 \$8,151 \$0 \$0 \$162,138 \$0 (\$67,224) \$40,095 \$0 (\$466,357) \$13,019 (\$9,590) \$24,970 \$18,609 \$8,750 (\$14,617) \$29,625	\$200,064 \$210,624 \$473,496 \$113,904 \$234,156 \$0 \$0 \$792,972 \$0 \$88,824 \$233,592 \$0 \$224,460 \$55,584 \$178,236 \$80,472 \$181,644 \$278,292 \$400,056 \$562,752	\$200,652 \$184,824 \$511,560 \$107,724 \$229,164 \$0 \$0 \$821,820 \$0 \$83,124 \$266,604 \$203,304 \$61,452 \$168,300 \$119,484 \$200,628 \$2275,904 \$458,820 \$581,532	\$50,163 \$46,206 \$127,890 \$26,931 \$57,291 \$0 \$0 \$205,455 \$0 \$20,781 \$66,651 \$50,826 \$15,363 \$42,075 \$29,871 \$50,157 \$68,976 \$114,705 \$145,383	\$16,721 \$15,402 \$42,630 \$8,977 \$19,097 \$0 \$0 \$68,485 \$0 \$6,927 \$22,217 \$14,025 \$9,957 \$16,719 \$22,992 \$38,235 \$48,461
170145 170149 170151 170152 170156 170161 170162 170165 170168 170170 170171 170175 170176 170177 170178 170178 170183 170189 170191 170192 170193	THE BENTLEYVILLE TEL FRONTIER-BREEZEWOOD BUFFALO VALLEY TEL FRONTIER-CANTON CITIZENS - KECKSBURG COMMONWEALTH TEL ENT THE CONESTOGA TEL DENVER & EPHRATA FRONTIER-PA GTE NORTH INC PA CONTEL PA DBA GTE PA HICKORY TEL CO IRONTON TEL CO ALLTEL PENNSYLVANIA LACKAWAXEN TEL CO FRONTIER-LAKEWOOD LAUREL HIGHLAND TEL MAHANOY & MAHANTONGO MARIANNA - SCENERY ARMSTRONG TEL CO-PA NORTH PENN TEL CO NORTH PITTSBURGH TEL	\$205,092 \$210,240 \$675,228 \$95,412 \$209,016 \$0 \$0 \$0 \$701,844 \$238,920 \$154,104 \$238,920 \$727,476 \$48,432 \$189,816 \$73,020 \$177,408 \$235,668 \$450,360 \$471,792 \$0	\$207,434 \$184,819 \$591,894 \$107,719 \$217,167 \$0 \$0 \$863,982 \$0 \$868,80 \$279,015 \$0 \$261,119 \$61,451 \$180,226 \$97,990 \$196,017 \$244,418 \$435,743 \$0	\$2,342 (\$25,421) (\$83,334) \$12,307 \$8,151 \$0 \$0 \$0 \$162,138 \$0 \$0 (\$67,224) \$40,095 \$0 (\$466,357) \$13,019 (\$9,590) \$24,970 \$18,609 \$8,750 (\$14,617) \$29,625 \$0	\$200,064 \$210,624 \$473,496 \$113,904 \$234,156 \$0 \$0 \$0 \$792,972 \$0 \$88,824 \$233,592 \$0 \$224,460 \$55,584 \$178,236 \$80,472 \$181,644 \$278,292 \$400,056 \$562,752 \$0	\$200,652 \$184,824 \$511,560 \$107,724 \$229,164 \$0 \$0 \$821,820 \$0 \$83,124 \$266,604 \$0 \$203,304 \$61,452 \$168,300 \$119,484 \$200,628 \$275,904 \$458,820 \$581,532	\$50,163 \$46,206 \$127,890 \$26,931 \$57,291 \$0 \$0 \$205,455 \$0 \$205,455 \$0 \$20,781 \$66,651 \$15,363 \$42,075 \$29,871 \$50,157 \$68,976 \$114,705 \$145,383	\$16,721 \$15,402 \$42,630 \$8,977 \$19,097 \$0 \$0 \$68,485 \$0 \$68,485 \$1,21 \$14,025 \$9,957 \$16,719 \$22,992 \$38,235 \$48,461 \$0
170145 170149 170151 170156 170161 170162 170165 170165 170169 170170 170171 170175 170176 170177 170178 170178 170183 170185 170191 170191 170192 170193	THE BENTLEYVILLE TEL FRONTIER-BREEZEWOOD BUFFALO VALLEY TEL FRONTIER-CANTON CITIZENS - KECKSBURG COMMONWEALTH TEL ENT THE CONESTOGA TEL DENVER & EPHRATA FRONTIER-PA GTE NORTH INC PA CONTEL PA DBA GTE PA HICKORY TEL CO IRONTON TEL CO ALLTEL PENNSYLVANIA LACKAWAXEN TEL CO FRONTIER-LAKEWOOD LAUREL HIGHLAND TEL MAHANOY & MAHANTONGO MARIANNA - SCENERY ARMSTRONG TEL CO-PA NORTH PENN TEL CO NORTH PENN TEL CO NORTH PITTSBURGH TEL FRONTIER-OSWAYO RIVR	\$205,092 \$210,240 \$675,228 \$95,412 \$209,016 \$0 \$0 \$0 \$701,844 \$0 \$0 \$154,104 \$238,920 \$727,476 \$48,432 \$189,816 \$73,020 \$177,408 \$235,668 \$450,360 \$471,792 \$0 \$136,692	\$207,434 \$184,819 \$591,894 \$107,719 \$217,167 \$0 \$0 \$0 \$863,982 \$0 \$86,880 \$279,015 \$0 \$261,119 \$61,451 \$180,226 \$97,990 \$196,017 \$244,418 \$435,743 \$501,417 \$0 \$168,293	\$2,342 (\$25,421) (\$83,334) \$12,307 \$8,151 \$0 \$0 \$0 \$162,138 \$0 \$0 (\$67,224) \$40,095 \$0 (\$466,357) \$13,019 (\$9,590) \$24,970 \$18,609 \$8,750 (\$14,617) \$29,625 \$0 \$0 \$31,601	\$200,064 \$210,624 \$473,496 \$113,904 \$234,156 \$0 \$0 \$0 \$792,972 \$0 \$88,824 \$233,592 \$0 \$224,460 \$55,584 \$178,236 \$80,472 \$181,644 \$278,292 \$400,056 \$562,752 \$0 \$163,272	\$200,652 \$184,824 \$511,560 \$107,724 \$229,164 \$0 \$0 \$0 \$821,820 \$0 \$83,124 \$266,604 \$61,452 \$168,300 \$119,484 \$200,628 \$275,904 \$458,820 \$61,632 \$0	\$50,163 \$46,206 \$127,890 \$26,931 \$57,291 \$0 \$0 \$0 \$205,455 \$0 \$0 \$20,781 \$66,651 \$0 \$50,826 \$15,363 \$42,075 \$29,871 \$68,976 \$114,705 \$145,383 \$0 \$0 \$0 \$0 \$0 \$0 \$0 \$0 \$0 \$0 \$0 \$0 \$0	\$16,721 \$15,402 \$42,630 \$8,977 \$19,097 \$0 \$0 \$68,485 \$0 \$6,927 \$22,217 \$0 \$16,942 \$5,121 \$14,025 \$9,957 \$16,719 \$22,992 \$38,235 \$48,461 \$0 \$0 \$14,024
170145 170149 170151 170152 170156 170161 170162 170165 170168 170169 170170 170171 170175 170176 170177 170178 170179 170183 170185 170191 170192 170193 170194 170195	THE BENTLEYVILLE TEL FRONTIER-BREEZEWOOD BUFFALO VALLEY TEL FRONTIER-CANTON CITIZENS - KECKSBURG COMMONWEALTH TEL ENT THE CONESTOGA TEL DENVER & EPHRATA FRONTIER-PA GTE NORTH INC PA CONTEL PA DBA GTE PA HICKORY TEL CO IRONTON TEL CO ALLTEL PENNSYLVANIA LACKAWAXEN TEL CO FRONTIER-LAKEWOOD LAUREL HIGHLAND TEL MAHANOY & MAHANTONGO MARIANNA - SCENERY ARMSTRONG TEL CO-PA NORTH PENN TEL CO NORTH PITTSBURGH TEL FRONTIER-OSWAYO RIVR ARMSTRONG TEL NORTH	\$205,092 \$210,240 \$675,228 \$95,412 \$209,016 \$0 \$0 \$0 \$701,844 \$0 \$0 \$154,104 \$238,920 \$727,476 \$48,432 \$189,816 \$73,020 \$177,408 \$235,668 \$450,360 \$471,792 \$0 \$136,692 \$47,232	\$207,434 \$184,819 \$591,894 \$107,719 \$217,167 \$0 \$0 \$0 \$863,982 \$0 \$0 \$868,880 \$279,015 \$0 \$261,119 \$61,451 \$180,226 \$97,990 \$196,017 \$244,418 \$435,743 \$501,417 \$0 \$168,293 \$47,805	\$2,342 (\$25,421) (\$83,334) \$12,307 \$8,151 \$0 \$0 \$0 \$162,138 \$0 \$0 (\$67,224) \$40,095 \$0 (\$466,357) \$13,019 (\$9,590) \$24,970 \$18,609 \$2,590 (\$14,617) \$29,625 \$0 \$31,601 \$573	\$200,064 \$210,624 \$473,496 \$113,904 \$234,156 \$0 \$0 \$0 \$792,972 \$0 \$88,824 \$233,592 \$0 \$224,460 \$55,584 \$178,236 \$80,472 \$181,644 \$278,292 \$400,056 \$562,752 \$0 \$163,272 \$44,640	\$200,652 \$184,824 \$511,560 \$107,724 \$229,164 \$0 \$0 \$0 \$821,820 \$0 \$83,124 \$266,604 \$61,452 \$168,300 \$119,484 \$200,628 \$275,904 \$458,820 \$581,532 \$0 \$168,288 \$45,552	\$50,163 \$46,206 \$127,890 \$26,931 \$57,291 \$0 \$0 \$0 \$205,455 \$0 \$0 \$20,781 \$66,651 \$66,651 \$60,826 \$15,363 \$42,075 \$29,871 \$50,157 \$68,976 \$114,705 \$145,383 \$42,072 \$11,388	\$16,721 \$15,402 \$42,630 \$8,977 \$19,097 \$0 \$0 \$68,485 \$0 \$6,927 \$22,217 \$2,217 \$14,025 \$9,957 \$16,719 \$22,992 \$38,235 \$48,461 \$0 \$14,024 \$3,796
170145 170149 170151 170152 170156 170161 170162 170165 170168 170169 170170 170171 170175 170176 170177 170178 170179 170183 170189 170191 170192 170193 170194 170195 170196	THE BENTLEYVILLE TEL FRONTIER-BREEZEWOOD BUFFALO VALLEY TEL FRONTIER-CANTON CITIZENS - KECKSBURG COMMONWEALTH TEL ENT THE CONESTOGA TEL DENVER & EPHRATA FRONTIER-PA GTE NORTH INC PA CONTEL PA DBA GTE PA HICKORY TEL CO IRONTON TEL CO ALLTEL PENNSYLVANIA LACKAWAXEN TEL CO FRONTIER-LAKEWOOD LAUREL HIGHLAND TEL MAHANOY & MAHANTONGO MARIANNA - SCENERY ARMSTRONG TEL CO-PA NORTH PATSTEN PA TEL NORTH PENN TEL CO NORTH PITTSBURGH TEL FRONTIER-OSWAYO RIVR ARMSTRONG TEL LONGTH PALMERTON TEL CO	\$205,092 \$210,240 \$675,228 \$95,412 \$209,016 \$0 \$0 \$0 \$701,844 \$0 \$0 \$154,104 \$238,920 \$0 \$727,476 \$48,432 \$189,816 \$73,020 \$177,408 \$235,668 \$450,360 \$471,792 \$0 \$136,692 \$47,232 \$398,460	\$207,434 \$184,819 \$591,894 \$107,719 \$217,167 \$0 \$0 \$863,982 \$0 \$86,880 \$279,015 \$0 \$261,119 \$61,451 \$180,226 \$97,990 \$196,017 \$244,418 \$435,743 \$501,417 \$0 \$168,293 \$47,805 \$425,709	\$2,342 (\$25,421) (\$83,334) \$12,307 \$8,151 \$0 \$0 \$162,138 \$0 \$0 (\$67,224) \$40,095 \$0 (\$466,357) \$13,019 (\$9,590) \$24,970 \$18,609 \$8,750 (\$14,617) \$29,625 \$31,601 \$573 \$27,249	\$200,064 \$210,624 \$473,496 \$113,904 \$234,156 \$0 \$0 \$792,972 \$0 \$0 \$88,824 \$233,592 \$0 \$224,460 \$55,584 \$178,236 \$80,472 \$181,644 \$278,292 \$400,056 \$562,752 \$0 \$163,272 \$44,640 \$484,572	\$200,652 \$184,824 \$511,560 \$107,724 \$229,164 \$0 \$0 \$80 \$80 \$83,124 \$266,604 \$0 \$203,304 \$61,452 \$168,300 \$119,484 \$220,628 \$275,904 \$458,820 \$581,532 \$0 \$168,288 \$45,552 \$529,128	\$50,163 \$46,206 \$127,890 \$26,931 \$57,291 \$0 \$0 \$205,455 \$0 \$0 \$20,781 \$66,651 \$0 \$50,826 \$15,363 \$42,075 \$29,871 \$50,157 \$68,976 \$114,705 \$145,383 \$0 \$42,072 \$111,388 \$32,282	\$16,721 \$15,402 \$42,630 \$8,977 \$19,097 \$0 \$6,927 \$22,217 \$14,025 \$9,957 \$16,719 \$22,992 \$38,235 \$48,461 \$3,796 \$44,094
170145 170149 170151 170152 170156 170161 170162 170165 170168 170169 170170 170171 170175 170176 170177 170178 170179 170183 170185 170191 170192 170193 170194 170195	THE BENTLEYVILLE TEL FRONTIER-BREEZEWOOD BUFFALO VALLEY TEL FRONTIER-CANTON CITIZENS - KECKSBURG COMMONWEALTH TEL ENT THE CONESTOGA TEL DENVER & EPHRATA FRONTIER-PA GTE NORTH INC PA CONTEL PA DBA GTE PA HICKORY TEL CO IRONTON TEL CO ALLTEL PENNSYLVANIA LACKAWAXEN TEL CO FRONTIER-LAKEWOOD LAUREL HIGHLAND TEL MAHANOY & MAHANTONGO MARIANNA - SCENERY ARMSTRONG TEL CO-PA NORTH PENN TEL CO NORTH PITTSBURGH TEL FRONTIER-OSWAYO RIVR ARMSTRONG TEL NORTH	\$205,092 \$210,240 \$675,228 \$95,412 \$209,016 \$0 \$0 \$0 \$701,844 \$238,920 \$727,476 \$48,432 \$189,816 \$73,020 \$177,408 \$235,668 \$450,360 \$447,792 \$0 \$136,692 \$471,792 \$0 \$136,692	\$207,434 \$184,819 \$591,894 \$107,719 \$217,167 \$0 \$0 \$0 \$863,982 \$0 \$0 \$868,880 \$279,015 \$0 \$261,119 \$61,451 \$180,226 \$97,990 \$196,017 \$244,418 \$435,743 \$501,417 \$0 \$168,293 \$47,805	\$2,342 (\$25,421) (\$83,334) \$12,307 \$8,151 \$0 \$0 \$0 \$162,138 \$0 \$0 (\$67,224) \$40,095 \$0 (\$466,357) \$13,019 (\$9,590) \$24,970 \$18,609 \$2,590 (\$14,617) \$29,625 \$0 \$31,601 \$573	\$200,064 \$210,624 \$473,496 \$113,904 \$234,156 \$0 \$0 \$0 \$792,972 \$0 \$88,824 \$233,592 \$0 \$224,460 \$55,584 \$178,236 \$80,472 \$181,644 \$278,292 \$400,056 \$562,752 \$0 \$163,272 \$44,640 \$484,572 \$60,756	\$200,652 \$184,824 \$511,560 \$107,724 \$229,164 \$0 \$0 \$0 \$821,820 \$0 \$83,124 \$266,604 \$61,452 \$168,300 \$119,484 \$200,628 \$275,904 \$458,820 \$581,532 \$0 \$168,288 \$45,552	\$50,163 \$46,206 \$127,890 \$26,931 \$57,291 \$0 \$0 \$0 \$205,455 \$0 \$0 \$20,781 \$66,651 \$66,651 \$60,826 \$15,363 \$42,075 \$29,871 \$50,157 \$68,976 \$114,705 \$145,383 \$42,072 \$11,388	\$16,721 \$15,402 \$42,630 \$8,977 \$19,097 \$0 \$0 \$68,485 \$0 \$6,927 \$22,217 \$2,217 \$14,025 \$9,957 \$16,719 \$22,992 \$38,235 \$48,461 \$0 \$14,024 \$3,796
170145 170149 170151 170152 170156 170161 170162 170165 170168 170169 170170 170171 170175 170176 170177 170178 170179 170183 170189 170191 170192 170193 170194 170195 170196	THE BENTLEYVILLE TEL FRONTIER-BREEZEWOOD BUFFALO VALLEY TEL FRONTIER-CANTON CITIZENS - KECKSBURG COMMONWEALTH TEL ENT THE CONESTOGA TEL DENVER & EPHRATA FRONTIER-PA GTE NORTH INC PA CONTEL PA DBA GTE PA HICKORY TEL CO IRONTON TEL CO ALLTEL PENNSYLVANIA LACKAWAXEN TEL CO FRONTIER-LAKEWOOD LAUREL HIGHLAND TEL MAHANOY & MAHANTONGO MARIANNA - SCENERY ARMSTRONG TEL CO-PA NORTH PATSTEN PA TEL NORTH PENN TEL CO NORTH PITTSBURGH TEL FRONTIER-OSWAYO RIVR ARMSTRONG TEL LONGTH PALMERTON TEL CO	\$205,092 \$210,240 \$675,228 \$95,412 \$209,016 \$0 \$0 \$0 \$701,844 \$0 \$0 \$154,104 \$238,920 \$0 \$727,476 \$48,432 \$189,816 \$73,020 \$177,408 \$235,668 \$450,360 \$471,792 \$0 \$136,692 \$47,232 \$398,460	\$207,434 \$184,819 \$591,894 \$107,719 \$217,167 \$0 \$0 \$863,982 \$0 \$86,880 \$279,015 \$0 \$261,119 \$61,451 \$180,226 \$97,990 \$196,017 \$244,418 \$435,743 \$501,417 \$0 \$168,293 \$47,805 \$425,709	\$2,342 (\$25,421) (\$83,334) \$12,307 \$8,151 \$0 \$0 \$162,138 \$0 \$0 (\$67,224) \$40,095 \$0 (\$466,357) \$13,019 (\$9,590) \$24,970 \$18,609 \$8,750 (\$14,617) \$29,625 \$31,601 \$573 \$27,249	\$200,064 \$210,624 \$473,496 \$113,904 \$234,156 \$0 \$0 \$792,972 \$0 \$0 \$88,824 \$233,592 \$0 \$224,460 \$55,584 \$178,236 \$80,472 \$181,644 \$278,292 \$400,056 \$562,752 \$0 \$163,272 \$44,640 \$484,572	\$200,652 \$184,824 \$511,560 \$107,724 \$229,164 \$0 \$0 \$80 \$80 \$83,124 \$266,604 \$0 \$203,304 \$61,452 \$168,300 \$119,484 \$220,628 \$275,904 \$458,820 \$581,532 \$0 \$168,288 \$45,552 \$529,128	\$50,163 \$46,206 \$127,890 \$26,931 \$57,291 \$0 \$0 \$205,455 \$0 \$0 \$20,781 \$66,651 \$0 \$50,826 \$15,363 \$42,075 \$29,871 \$50,157 \$68,976 \$114,705 \$145,383 \$0 \$42,072 \$111,388 \$32,282	\$16,721 \$15,402 \$42,630 \$8,977 \$19,097 \$0 \$6,927 \$22,217 \$14,025 \$9,957 \$16,719 \$22,992 \$38,235 \$48,461 \$3,796 \$44,094
170145 170149 170159 170156 170161 170162 170165 170168 170170 170177 170177 170177 170178 170179 170183 170189 170191 170192 170193 170194 170195 170196 170197	THE BENTLEYVILLE TEL FRONTIER-BREEZEWOOD BUFFALO VALLEY TEL FRONTIER-CANTON CITIZENS - KECKSBURG COMMONWEALTH TEL ENT THE CONESTOGA TEL DENVER & EPHRATA FRONTIER-PA GTE NORTH INC PA CONTEL PA DBA GTE PA HICKORY TEL CO IRONTON TEL CO ALLTEL PENNSYLVANIA LACKAWAXEN TEL CO FRONTIER-LAKEWOOD LAUREL HIGHLAND TEL MAHANOY & MAHANTONGO MARIANNA - SCENERY ARMSTRONG TEL CO-PA NORTH EASTERN PA TEL NORTH PENN TEL CO NORTH PITTSBURGH TEL FRONTIER-OSWAYO RIVR ARMSTRONG TEL NORTH PALMERTON TEL CO PENNSYLVANIA TEL CO	\$205,092 \$210,240 \$675,228 \$95,412 \$209,016 \$0 \$0 \$0 \$701,844 \$238,920 \$727,476 \$48,432 \$189,816 \$73,020 \$177,408 \$235,668 \$450,360 \$447,792 \$0 \$136,692 \$471,792 \$0 \$136,692	\$207,434 \$184,819 \$591,894 \$107,719 \$217,167 \$0 \$0 \$863,982 \$0 \$868,880 \$279,015 \$0 \$261,119 \$61,451 \$180,226 \$97,990 \$196,017 \$244,418 \$435,743 \$501,417 \$0 \$168,293 \$47,805 \$425,709 \$65,239	\$2,342 (\$25,421) (\$83,334) \$12,307 \$8,151 \$0 \$0 \$0 \$162,138 \$0 \$0 (\$67,224) \$40,095 \$0 (\$466,357) \$13,019 (\$9,590) \$24,970 \$18,609 \$8,750 (\$14,617) \$29,625 \$0 \$31,601 \$7573 \$27,249 \$4,147	\$200,064 \$210,624 \$473,496 \$113,904 \$234,156 \$0 \$0 \$0 \$792,972 \$0 \$88,824 \$233,592 \$0 \$224,460 \$55,584 \$178,236 \$80,472 \$181,644 \$278,292 \$400,056 \$562,752 \$0 \$163,272 \$44,640 \$484,572 \$60,756	\$200,652 \$184,824 \$511,560 \$107,724 \$229,164 \$0 \$0 \$0 \$821,820 \$0 \$83,124 \$266,604 \$1266,604 \$145,452 \$168,300 \$119,484 \$200,628 \$275,904 \$458,820 \$581,532 \$168,288 \$45,552 \$168,288 \$45,552 \$168,288	\$50,163 \$46,206 \$127,890 \$26,931 \$57,291 \$0 \$0 \$0 \$205,455 \$0 \$207,781 \$66,651 \$0 \$50,826 \$15,363 \$42,075 \$29,871 \$50,157 \$68,976 \$114,705 \$145,383 \$0 \$42,072 \$11,388 \$132,282 \$16,074	\$16,721 \$15,402 \$42,630 \$8,977 \$19,097 \$0 \$0 \$68,485 \$0 \$6,927 \$22,217 \$0 \$16,942 \$5,121 \$14,025 \$9,957 \$16,719 \$22,992 \$38,235 \$48,461 \$0 \$14,024 \$3,796 \$44,094 \$5,358
170145 170149 170151 170152 170156 170161 170162 170165 170168 170170 170171 170175 170176 170177 170178 170178 170183 170189 170191 170192 170193 170194 170195 170196 170197 170196	THE BENTLEYVILLE TEL FRONTIER-BREEZEWOOD BUFFALO VALLEY TEL FRONTIER-CANTON CITIZENS - KECKSBURG COMMONWEALTH TEL ENT THE CONESTOGA TEL DENVER & EPHRATA FRONTIER-PA GTE NORTH INC PA CONTEL PA DBA GTE PA HICKORY TEL CO IRONTON TEL CO ALLTEL PENNSYLVANIA LACKAWAXEN TEL CO FRONTIER-LAKEWOOD LAUREL HIGHLAND TEL MAHANOY & MAHANTONGO MARIANNA - SCENERY ARMSTRONG TEL CO-PA NORTH PENN TEL CO NORTH PENN TEL CO NORTH PITTSBURGH TEL FRONTIER-OSWAYO RIVR ARMSTRONG TEL NORTH PALMERTON TEL CO PENNSYLVANIA TEL CO PENNSYLVANIA TEL CO PENNSYLVANIA TEL CO PENNSYLVANIA TEL CO	\$205,092 \$210,240 \$675,228 \$95,412 \$209,016 \$0 \$0 \$0 \$701,844 \$238,920 \$154,104 \$238,920 \$727,476 \$48,432 \$189,816 \$73,020 \$177,408 \$235,668 \$450,360 \$471,792 \$0 \$136,692 \$477,232 \$398,460 \$61,092 \$183,648	\$207,434 \$184,819 \$591,894 \$107,719 \$217,167 \$0 \$0 \$0 \$863,982 \$0 \$868,80 \$279,015 \$0 \$261,119 \$61,451 \$180,226 \$97,990 \$196,017 \$244,418 \$435,743 \$501,417 \$0 \$168,293 \$47,805 \$425,709 \$65,239 \$171,556	\$2,342 (\$25,421) (\$83,334) \$12,307 \$8,151 \$0 \$0 \$0 \$162,138 \$0 \$0 (\$67,224) \$40,095 \$0 (\$466,357) \$13,019 (\$9,590) \$24,970 \$18,609 \$8,750 (\$14,617) \$29,625 \$0 \$31,601 \$573 \$27,249 \$4,147 (\$12,092)	\$200,064 \$210,624 \$473,496 \$113,904 \$234,156 \$0 \$0 \$0 \$792,972 \$0 \$88,824 \$233,592 \$0 \$224,460 \$55,584 \$178,236 \$80,472 \$181,644 \$278,292 \$400,056 \$562,752 \$0 \$163,272 \$44,640 \$484,572 \$60,756 \$171,552	\$200,652 \$184,824 \$511,560 \$107,724 \$229,164 \$0 \$0 \$0 \$821,820 \$0 \$83,124 \$266,604 \$10 \$203,304 \$61,452 \$168,300 \$119,484 \$200,628 \$275,904 \$458,820 \$581,532 \$0 \$168,288 \$45,552 \$529,128 \$64,296 \$167,520	\$50,163 \$46,206 \$127,890 \$26,931 \$57,291 \$0 \$0 \$0 \$205,455 \$0 \$207,81 \$66,651 \$0 \$50,826 \$15,363 \$42,075 \$29,871 \$50,157 \$68,976 \$114,705 \$145,383 \$0 \$42,072 \$11,388 \$132,282 \$16,074 \$41,880	\$16,721 \$15,402 \$42,630 \$8,977 \$19,097 \$0 \$0 \$68,485 \$0 \$16,942 \$5,121 \$14,025 \$9,957 \$16,719 \$22,992 \$38,235 \$48,461 \$0 \$14,024 \$3,796 \$44,094 \$5,358 \$13,960
170145 170149 170151 170152 170156 170161 170162 170165 170169 170170 170171 170175 170176 170177 170178 170178 170183 170185 170191 170191 170192 170193 170194 170195 170197 170196	THE BENTLEYVILLE TEL FRONTIER-BREEZEWOOD BUFFALO VALLEY TEL FRONTIER-CANTON CITIZENS - KECKSBURG COMMONWEALTH TEL ENT THE CONESTOGA TEL DENVER & EPHRATA FRONTIER-PA GTE NORTH INC PA CONTEL PA DBA GTE PA HICKORY TEL CO IRONTON TEL CO ALLTEL PENNSYLVANIA LACKAWAXEN TEL CO FRONTIER-LAKEWOOD LAUREL HIGHLAND TEL MAHANOY & MAHANTONGO MARIANNA - SCENERY ARMSTRONG TEL CO-PA NORTH PENN TEL CO NORTH PITTSBURGH TEL FRONTIER-OSWAYO RIVR ARMSTRONG TEL NORTH PALMERTON TEL CO PENNSYLVANIA TEL CO PENNSYLVANIA TEL CO PENNSYLVANIA TEL CO PYMATUNING IND TEL GTE NORTH, INC PA	\$205,092 \$210,240 \$675,228 \$95,412 \$209,016 \$0 \$0 \$0 \$0 \$701,844 \$238,920 \$727,476 \$48,432 \$189,816 \$73,020 \$177,408 \$235,668 \$450,360 \$471,792 \$0 \$136,692 \$47,232 \$398,460 \$61,092 \$136,648 \$1,313,532	\$207,434 \$184,819 \$591,894 \$107,719 \$217,167 \$0 \$0 \$0 \$863,982 \$0 \$864,880 \$279,015 \$0 \$261,119 \$61,451 \$180,226 \$97,990 \$196,017 \$244,418 \$435,743 \$501,417 \$0 \$168,293 \$47,805 \$425,709 \$65,239 \$171,556 \$991,339	\$2,342 (\$25,421) (\$83,334) \$12,307 \$8,151 \$0 \$0 \$0 \$162,138 \$0 \$0 (\$67,224) \$40,095 \$13,019 (\$9,590) \$24,970 \$18,609 \$24,970 \$14,617) \$29,625 \$0 (\$14,617) \$29,625 \$0 \$31,601 \$573 \$27,249 \$4,147 (\$12,092) (\$322,193)	\$200,064 \$210,624 \$473,496 \$113,904 \$234,156 \$0 \$0 \$0 \$792,972 \$0 \$88,824 \$233,592 \$0 \$224,460 \$55,584 \$178,236 \$80,472 \$181,644 \$278,292 \$400,056 \$562,752 \$0 \$163,272 \$44,640 \$484,572 \$60,756 \$1771,552 \$1,080,048	\$200,652 \$184,824 \$511,560 \$107,724 \$229,164 \$0 \$0 \$0 \$0 \$821,820 \$0 \$3,124 \$266,604 \$203,304 \$61,452 \$168,300 \$119,484 \$200,628 \$275,904 \$458,820 \$581,532 \$581,532 \$581,532 \$168,288 \$45,552 \$529,128 \$64,296 \$167,520 \$1,060,860	\$50,163 \$46,206 \$127,890 \$26,931 \$57,291 \$0 \$0 \$0 \$205,455 \$0 \$0 \$20,781 \$66,651 \$15,363 \$42,075 \$29,871 \$50,157 \$68,976 \$114,705 \$145,383 \$42,072 \$11,388 \$132,282 \$16,074 \$41,880 \$265,215	\$16,721 \$15,402 \$42,630 \$8,977 \$19,097 \$0 \$0 \$68,485 \$0 \$68,485 \$1,21 \$14,025 \$9,957 \$16,719 \$22,992 \$38,235 \$48,461 \$5,121 \$14,024 \$5,121 \$14,025 \$9,957 \$16,719 \$22,992 \$38,235 \$44,401 \$5,358 \$13,960 \$88,405
170145 170149 170151 170152 170156 170161 170162 170165 170168 170169 170170 170171 170175 170178 170179 170183 170192 170193 170194 170195 170197 170200 170200 170201 170204	THE BENTLEYVILLE TEL FRONTIER-BREEZEWOOD BUFFALO VALLEY TEL FRONTIER-CANTON CITIZENS - KECKSBURG COMMONWEALTH TEL ENT THE CONESTOGA TEL DENVER & EPHRATA FRONTIER-PA GTE NORTH INC PA CONTEL PA DBA GTE PA HICKORY TEL CO IRONTON TEL CO ALLTEL PENNSYLVANIA LACKAWAXEN TEL CO FRONTIER-LAKEWOOD LAUREL HIGHLAND TEL MAHANOY & MAHANTONGO MARIANNA - SCENERY ARMSTRONG TEL CO-PA NORTH PENN TEL CO NORTH PITTSBURGH TEL FRONTIER-OSWAYO RIVR ARMSTRONG TEL NORTH PALMERTON TEL CO PENNSYLVANIA TEL CO PENNSYLVANIA TEL CO PYMATUNING IND TEL GTE NORTH, INC PA SOUTH CANAAN TEL CO	\$205,092 \$210,240 \$675,228 \$95,412 \$209,016 \$0 \$0 \$0 \$0 \$701,844 \$238,920 \$0 \$727,476 \$48,432 \$189,816 \$73,020 \$177,408 \$235,668 \$450,360 \$471,792 \$0 \$136,692 \$47,232 \$398,460 \$61,092 \$183,648 \$1,313,532 \$264,756	\$207,434 \$184,819 \$591,894 \$107,719 \$217,167 \$0 \$0 \$0 \$863,982 \$0 \$0 \$86,880 \$279,015 \$180,226 \$97,909 \$196,017 \$244,418 \$435,743 \$501,417 \$0 \$168,293 \$47,805 \$425,709 \$65,239 \$171,556 \$991,339 \$239,939	\$2,342 (\$25,421) (\$83,334) \$12,307 \$8,151 \$0 \$0 \$0 \$162,138 \$0 \$0 (\$67,224) \$40,095 \$0 (\$466,357) \$13,019 (\$9,590) \$24,970 \$18,609 \$24,970 \$18,609 \$37,50 (\$14,617) \$29,625 \$0 \$31,601 \$573 \$27,249 \$4,147 (\$12,092) (\$322,193) (\$24,817)	\$200,064 \$210,624 \$473,496 \$113,904 \$234,156 \$0 \$0 \$0 \$792,972 \$0 \$88,824 \$233,592 \$0 \$224,460 \$55,584 \$178,236 \$80,472 \$181,644 \$278,292 \$400,056 \$562,752 \$0 \$163,272 \$44,640 \$484,572 \$60,756 \$171,552 \$1,080,048 \$266,640	\$200,652 \$184,824 \$511,560 \$107,724 \$229,164 \$0 \$0 \$0 \$821,820 \$0 \$83,124 \$266,604 \$61,452 \$168,300 \$119,484 \$200,628 \$275,904 \$458,820 \$581,532 \$0 \$168,288 \$45,552 \$529,128 \$64,296 \$167,520 \$1,060,860 \$226,848	\$50,163 \$46,206 \$127,890 \$26,931 \$57,291 \$0 \$0 \$0 \$205,455 \$0 \$0 \$20,781 \$66,651 \$66,651 \$15,363 \$42,075 \$29,871 \$50,157 \$68,976 \$114,705 \$145,383 \$42,072 \$11,388 \$132,282 \$16,074 \$41,880 \$265,215 \$56,712	\$16,721 \$15,402 \$42,630 \$8,977 \$19,097 \$0 \$0 \$68,485 \$0 \$6,927 \$22,217 \$14,025 \$9,957 \$16,719 \$22,992 \$38,235 \$48,461 \$0 \$14,024 \$5,121 \$14,025 \$9,957 \$16,719 \$22,992 \$38,235 \$48,461 \$13,796 \$44,094 \$5,358 \$13,960 \$88,405 \$18,904
170145 170149 170152 170156 170161 170162 170165 170168 170169 170170 170177 170176 170177 170178 170178 170183 170189 170191 170192 170193 170194 170195 170196 170197 170200 170204 170204	THE BENTLEYVILLE TEL FRONTIER-BREEZEWOOD BUFFALO VALLEY TEL FRONTIER-CANTON CITIZENS - KECKSBURG COMMONWEALTH TEL ENT THE CONESTOGA TEL DENVER & EPHRATA FRONTIER-PA GTE NORTH INC PA CONTEL PA DBA GTE PA HICKORY TEL CO IRONTON TEL CO ALLTEL PENNSYLVANIA LACKAWAXEN TEL CO FRONTIER-LAKEWOOD LAUREL HIGHLAND TEL MAHANOY & MAHANTONGO MARIANNA - SCENERY ARMSTRONG TEL CO-PA NORTH PENN TEL CO NORTH PITTSBURGH TEL FRONTIER-OSWAYO RIVR ARMSTRONG TEL NORTH PALMERTON TEL CO PENNSYLVANIA TEL CO PYMATUNING IND TEL GTE NORTH, INC PA SOUTH CANAAN TEL CO SUGAR VALLEY TEL CO	\$205,092 \$210,240 \$675,228 \$95,412 \$209,016 \$0 \$0 \$0 \$701,844 \$238,920 \$727,476 \$48,432 \$189,816 \$73,020 \$177,408 \$235,668 \$450,360 \$471,792 \$47,232 \$398,460 \$61,092 \$183,648 \$1,313,532 \$264,756 \$63,684	\$207,434 \$184,819 \$591,894 \$107,719 \$217,167 \$0 \$0 \$0 \$863,982 \$0 \$868,880 \$279,015 \$0 \$261,119 \$61,451 \$180,226 \$97,990 \$196,017 \$244,418 \$435,743 \$501,417 \$0 \$168,293 \$47,805 \$425,709 \$65,239 \$171,556 \$991,339 \$239,939 \$87,411	\$2,342 (\$25,421) (\$83,334) \$12,307 \$8,151 \$0 \$0 \$0 \$162,138 \$0 \$0 (\$67,224) \$40,095 \$0 (\$466,357) \$13,019 (\$9,590) \$24,970 \$18,609 \$8,750 (\$14,617) \$29,625 \$0 \$31,601 \$573 \$27,249 \$4,147 (\$12,092) (\$322,193) (\$24,817) \$23,727	\$200,064 \$210,624 \$473,496 \$113,904 \$234,156 \$0 \$0 \$0 \$792,972 \$0 \$88,824 \$233,592 \$0 \$224,460 \$55,584 \$178,236 \$80,472 \$181,644 \$278,292 \$400,056 \$562,752 \$0 \$163,272 \$44,640 \$484,572 \$60,756 \$171,552 \$1,080,048 \$266,640 \$91,176	\$200,652 \$184,824 \$511,560 \$107,724 \$229,164 \$0 \$0 \$0 \$821,820 \$0 \$83,124 \$266,604 \$120,304 \$119,484 \$200,628 \$275,904 \$458,820 \$581,532 \$168,380 \$118,288 \$45,552 \$529,128 \$64,296 \$167,520 \$167,520 \$168,686 \$26,848 \$86,796	\$50,163 \$46,206 \$127,890 \$26,931 \$57,291 \$0 \$0 \$0 \$205,455 \$0 \$207,781 \$66,651 \$0 \$50,826 \$15,363 \$42,075 \$29,871 \$50,157 \$68,976 \$114,705 \$145,383 \$0 \$42,072 \$11,388 \$132,282 \$16,074 \$41,880 \$265,215 \$56,712 \$21,699	\$16,721 \$15,402 \$42,630 \$8,977 \$19,097 \$0 \$0 \$0 \$68,485 \$0 \$16,942 \$5,121 \$14,025 \$9,957 \$16,719 \$22,992 \$38,235 \$48,461 \$0 \$14,024 \$3,796 \$44,094 \$5,358 \$13,960 \$88,405 \$18,904 \$7,233 \$0
170145 170149 170151 170152 170156 170161 170162 170165 170168 170170 170177 170177 170178 170177 170178 170183 170189 170191 170192 170193 170194 170195 170196 170197 170196 170197 170200 170201 170206 170206	THE BENTLEYVILLE TEL FRONTIER-BREEZEWOOD BUFFALO VALLEY TEL FRONTIER-CANTON CITIZENS - KECKSBURG COMMONWEALTH TEL ENT THE CONESTOGA TEL DENVER & EPHRATA FRONTIER-PA GTE NORTH INC PA CONTEL PA DBA GTE PA HICKORY TEL CO IRONTON TEL CO ALLTEL PENNSYLVANIA LACKAWAXEN TEL CO FRONTIER-LAKEWOOD LAUREL HIGHLAND TEL MAHANOY & MAHANTONGO MARIANNA - SCENERY ARMSTRONG TEL CO-PA NORTH EASTERN PA TEL NORTH PENN TEL CO NORTH PITTSBURGH TEL FRONTIER-OSWAYO RIVR ARMSTRONG TEL NORTH PALMERTON TEL CO PENNSYLVANIA TEL CO PENNSYLVANIA TEL CO PENNSYLVANIA TEL CO SUGAR VALLEY TEL CO UTC OF PENNSYLVANIA	\$205,092 \$210,240 \$675,228 \$95,412 \$209,016 \$0 \$0 \$0 \$0 \$154,104 \$238,920 \$727,476 \$48,432 \$189,816 \$73,020 \$177,408 \$235,668 \$450,360 \$471,792 \$0 \$136,692 \$47,232 \$398,460 \$61,092 \$183,648 \$1,313,532 \$264,756 \$63,684	\$207,434 \$184,819 \$591,894 \$107,719 \$217,167 \$0 \$0 \$863,982 \$0 \$863,982 \$0 \$864,880 \$279,015 \$1,451 \$180,226 \$97,990 \$196,017 \$244,418 \$435,743 \$501,417 \$0 \$168,293 \$47,805 \$425,709 \$165,299 \$171,556 \$991,339 \$239,939 \$87,411 \$0	\$2,342 (\$25,421) (\$83,334) \$12,307 \$8,151 \$0 \$0 \$0 \$162,138 \$0 \$0 (\$67,224) \$40,095 \$0 (\$466,357) \$13,019 (\$9,590) \$24,970 \$18,609 \$8,750 (\$14,617) \$29,625 \$0 \$31,601 \$573 \$27,249 \$4,147 (\$12,092) (\$322,193) (\$24,817) \$23,727	\$200,064 \$210,624 \$473,496 \$113,904 \$234,156 \$0 \$0 \$0 \$792,972 \$0 \$88,824 \$233,592 \$0 \$224,460 \$55,584 \$178,236 \$80,472 \$181,644 \$278,292 \$400,056 \$562,752 \$0 \$163,272 \$44,640 \$44,572 \$44,640 \$44,572 \$44,640 \$46,5756 \$171,552 \$1,080,048 \$266,640 \$91,176	\$200,652 \$184,824 \$511,560 \$107,724 \$229,164 \$0 \$0 \$0 \$821,820 \$0 \$83,124 \$266,604 \$0 \$203,304 \$61,452 \$168,300 \$119,484 \$200,628 \$275,904 \$458,820 \$581,532 \$0 \$168,288 \$45,552 \$529,128 \$45,532 \$168,288 \$45,552 \$1,060,860 \$226,848 \$86,796 \$0	\$50,163 \$46,206 \$127,890 \$26,931 \$57,291 \$0 \$0 \$0 \$205,455 \$0 \$207,81 \$66,651 \$15,363 \$42,075 \$29,871 \$50,157 \$68,976 \$114,705 \$145,383 \$0 \$42,072 \$11,388 \$132,282 \$11,388 \$132,282 \$16,074 \$41,880 \$265,215 \$56,712 \$56,712 \$56,969 \$0	\$16,721 \$15,402 \$42,630 \$8,977 \$19,097 \$0 \$0 \$68,485 \$0 \$6,927 \$22,217 \$0 \$16,942 \$5,121 \$14,025 \$9,957 \$16,719 \$22,992 \$38,235 \$48,461 \$0 \$14,024 \$3,796 \$44,094 \$5,358 \$13,960 \$88,405 \$18,904 \$7,233
170145 170149 170151 170152 170156 170161 170162 170165 170169 170170 170171 170175 170176 170177 170178 170178 170193 170191 170193 170194 170195 170196 170197 170196 170197 170197 170198	THE BENTLEYVILLE TEL FRONTIER-BREEZEWOOD BUFFALO VALLEY TEL FRONTIER-CANTON CITIZENS - KECKSBURG COMMONWEALTH TEL ENT THE CONESTOGA TEL DENVER & EPHRATA FRONTIER-PA GTE NORTH INC PA CONTEL PA DBA GTE PA HICKORY TEL CO IRONTON TEL CO ALLTEL PENNSYLVANIA LACKAWAXEN TEL CO FRONTIER-LAKEWOOD LAUREL HIGHLAND TEL MAHANOY & MAHANTONGO MARIANNA - SCENERY ARMSTRONG TEL CO-PA NORTH PENN TEL CO NORTH PENN TEL CO NORTH PENN TEL CO PONTHE ASTEN PA TEL FRONTIER-OSWAYO RIVR ARMSTRONG TEL NORTH PALMERTON TEL CO PENNSYLVANIA TEL CO PYMATUNING IND TEL GTE NORTH, INC PA SOUTH CANAAN TEL CO SUGAR VALLEY TEL CO UTC OF PENNSYLVANIA VENUS TEL COPP	\$205,092 \$210,240 \$675,228 \$95,412 \$209,016 \$0 \$0 \$0 \$701,844 \$238,920 \$727,476 \$48,432 \$189,816 \$73,020 \$177,408 \$235,668 \$450,360 \$471,792 \$0 \$136,692 \$471,792 \$138,484 \$235,668 \$450,360 \$471,792 \$0 \$136,692 \$471,232 \$139,460 \$61,092 \$133,648 \$1,313,532 \$264,756 \$63,684 \$0 \$101,580	\$207,434 \$184,819 \$591,894 \$107,719 \$217,167 \$0 \$0 \$0 \$863,982 \$0 \$868,880 \$279,015 \$0 \$261,119 \$61,451 \$180,226 \$97,990 \$196,017 \$244,418 \$435,743 \$501,417 \$0 \$168,293 \$47,805 \$425,709 \$65,239 \$171,556 \$991,339 \$239,939 \$7,411 \$0 \$98,850	\$2,342 (\$25,421) (\$83,334) \$12,307 \$8,151 \$0 \$0 \$0 \$162,138 \$0 \$0 (\$67,224) \$40,095 \$0 (\$466,357) \$13,019 (\$9,590) \$24,970 \$18,609 \$8,750 (\$14,617) \$29,625 \$0 \$31,601 \$573 \$27,249 \$4,147 (\$12,092) (\$322,193) (\$24,817) \$23,727 \$0 (\$27,30)	\$200,064 \$210,624 \$473,496 \$113,904 \$234,156 \$0 \$0 \$0 \$792,972 \$0 \$88,824 \$233,592 \$0 \$224,460 \$55,584 \$178,236 \$80,472 \$181,644 \$278,292 \$400,056 \$562,752 \$0 \$163,272 \$44,640 \$484,572 \$60,756 \$171,552 \$1,080,048 \$266,640 \$91,176 \$0 \$99,984	\$200,652 \$184,824 \$511,560 \$107,724 \$229,164 \$0 \$0 \$0 \$821,820 \$0 \$83,124 \$266,604 \$10,452 \$168,300 \$119,484 \$200,628 \$275,904 \$458,820 \$581,532 \$168,288 \$45,552 \$529,128 \$64,296 \$167,520 \$1,060,860 \$226,848 \$86,796 \$0 \$99,672	\$50,163 \$46,206 \$127,890 \$26,931 \$57,291 \$0 \$0 \$0 \$205,455 \$0 \$20,781 \$66,651 \$0 \$50,826 \$15,363 \$42,075 \$29,871 \$50,157 \$68,976 \$114,705 \$145,383 \$0 \$42,072 \$11,388 \$132,282 \$16,074 \$41,880 \$265,215 \$56,712 \$21,699 \$0 \$0 \$24,918	\$16,721 \$15,402 \$42,630 \$8,977 \$19,097 \$0 \$0 \$68,485 \$0 \$6,927 \$22,217 \$2,217 \$14,025 \$9,957 \$16,719 \$22,992 \$38,235 \$48,461 \$0 \$14,024 \$5,121 \$14,025 \$9,957 \$16,719 \$22,992 \$38,235 \$48,461 \$13,796 \$44,094 \$5,358 \$13,960 \$13,960 \$13,960 \$13,960 \$13,960 \$13,960 \$13,960 \$14,024 \$5,358 \$13,960 \$13,960 \$13,960 \$13,960 \$13,960 \$14,024 \$5,358 \$13,960 \$13,960 \$13,960 \$14,024 \$5,358 \$13,960 \$13,960 \$14,024 \$13,358 \$13,960 \$13,960 \$13,960 \$14,024 \$13,360 \$13,960 \$13,960 \$13,960 \$13,960 \$13,960 \$13,960 \$13,960 \$13,960 \$14,024 \$13,960 \$13,960 \$14,024 \$13,960 \$13,960 \$13,960 \$13,960 \$13,960 \$13,960 \$13,960 \$13,960 \$13,960 \$14,024 \$13,960 \$14,024 \$13,960 \$14,024 \$13,960 \$14,024 \$13,960 \$14,024 \$13,960 \$14,024 \$13,960 \$14,024 \$13,960 \$14,024 \$13,960 \$14,024 \$13,960 \$14,024 \$13,960 \$14,024 \$13,960 \$14,024 \$13,960 \$14,024 \$13,960 \$14,024 \$13,960 \$14,024 \$13,960 \$14,024 \$13,960 \$14,024 \$13,960 \$14,024 \$13,960 \$14,024 \$14,
170145 170149 170151 170152 170156 170161 170162 170165 170168 170169 170170 170171 170175 170178 170179 170183 170192 170193 170194 170195 170196 170197 170200 170201 170204 170209 170210 170215 170215	THE BENTLEYVILLE TEL FRONTIER-BREEZEWOOD BUFFALO VALLEY TEL FRONTIER-CANTON CITIZENS - KECKSBURG COMMONWEALTH TEL ENT THE CONESTOGA TEL DENVER & EPHRATA FRONTIER-PA GTE NORTH INC PA CONTEL PA DBA GTE PA HICKORY TEL CO IRONTON TEL CO ALLTEL PENNSYLVANIA LACKAWAXEN TEL CO FRONTIER-LAKEWOOD LAUREL HIGHLAND TEL MAHANOY & MAHANTONGO MARIANNA - SCENERY ARMSTRONG TEL CO-PA NORTH EASTERN PA TEL NORTH PENN TEL CO PONTIER-OSWAYO RIVE FRONTIER-OSWAYO RIVE ARMSTRONG TEL CO-PA NORTH EASTERN PA TEL ORTH PENN TEL CO PENNSYLVANIA TEL CO PYMATUNING IND TEL GTE NORTH, INC PA SOUTH CANAAN TEL CO SUGAR VALLEY TEL CO UTC OF PENNSYLVANIA VENUS TEL COPP YUKON - WALTZ TEL CO WEST SIDE TEL CO-PA	\$205,092 \$210,240 \$675,228 \$95,412 \$209,016 \$0 \$0 \$0 \$701,844 \$238,920 \$154,104 \$238,920 \$727,476 \$48,432 \$189,816 \$73,020 \$177,408 \$235,668 \$450,360 \$471,792 \$47,232 \$398,460 \$61,092 \$136,692 \$47,232 \$398,460 \$61,092 \$133,648 \$1,313,532 \$264,756 \$63,684 \$101,580 \$83,412 \$12,888	\$207,434 \$184,819 \$591,894 \$107,719 \$217,167 \$0 \$0 \$0 \$863,982 \$0 \$86,880 \$279,015 \$0 \$261,119 \$61,451 \$180,226 \$97,990 \$196,017 \$244,418 \$435,743 \$501,417 \$0 \$168,293 \$47,805 \$425,709 \$65,239 \$171,556 \$991,339 \$239,939 \$87,411 \$98,850 \$98,850 \$78,699 \$13,686	\$2,342 (\$25,421) (\$83,334) \$12,307 \$8,151 \$0 \$0 \$0 \$162,138 \$0 \$0 (\$67,224) \$40,095 \$0 (\$466,357) \$13,019 (\$9,590) \$24,970 \$18,609 \$8,750 (\$14,617) \$29,625 \$0 \$31,601 \$573 \$27,249 \$4,147 (\$12,092) (\$322,193) (\$24,817) \$23,727 \$0 (\$2,730) (\$4,713) \$798	\$200,064 \$210,624 \$473,496 \$113,904 \$234,156 \$0 \$0 \$0 \$792,972 \$0 \$0 \$88,824 \$233,592 \$0 \$224,460 \$55,584 \$178,236 \$80,472 \$181,644 \$278,292 \$400,056 \$562,752 \$0 \$163,272 \$44,640 \$484,572 \$60,756 \$171,552 \$171,	\$200,652 \$184,824 \$511,560 \$107,724 \$229,164 \$0 \$0 \$0 \$821,820 \$0 \$83,124 \$266,604 \$0 \$203,304 \$61,452 \$168,300 \$119,484 \$200,628 \$275,904 \$458,820 \$581,532 \$168,288 \$45,552 \$529,128 \$64,296 \$167,520 \$1,060,860 \$226,848 \$86,796 \$99,672 \$75,828 \$10,524	\$50,163 \$46,206 \$127,890 \$26,931 \$57,291 \$0 \$0 \$0 \$205,455 \$0 \$20,781 \$66,651 \$6,6651 \$15,363 \$42,075 \$29,871 \$50,157 \$68,976 \$114,705 \$145,383 \$42,072 \$114,705 \$145,383 \$132,282 \$16,074 \$41,880 \$265,215 \$56,712 \$21,699 \$0 \$24,918 \$18,957 \$2,631	\$16,721 \$15,402 \$42,630 \$8,977 \$19,097 \$0 \$0 \$68,485 \$0 \$6,927 \$22,217 \$0 \$16,942 \$5,121 \$14,025 \$9,957 \$16,719 \$22,992 \$38,235 \$48,461 \$3,796 \$44,094 \$5,358 \$13,960 \$88,405 \$18,904 \$7,233 \$8,306 \$6,319 \$877
170145 170149 170151 170152 170156 170161 170162 170165 170169 170170 170171 170175 170176 170177 170178 170179 170183 170191 170192 170193 170194 170195 170196 170197 170200 170201 170204 170209 170210 170210	THE BENTLEYVILLE TEL FRONTIER-BREEZEWOOD BUFFALO VALLEY TEL FRONTIER-CANTON CITIZENS - KECKSBURG COMMONWEALTH TEL ENT THE CONESTOGA TEL DENVER & EPHRATA FRONTIER-PA GTE NORTH INC PA CONTEL PA DBA GTE PA HICKORY TEL CO IRONTON TEL CO ALLTEL PENNSYLVANIA LACKAWAXEN TEL CO FRONTIER-LAKEWOOD LAUREL HIGHLAND TEL MAHANOY & MAHANTONGO MARIANNA - SCENERY ARMSTRONG TEL CO-PA NORTH PENN TEL CO NORTH PITTSBURGH TEL FRONTIER-OSWAYO RIVR ARMSTRONG TEL NORTH PALMERTON TEL CO PENNSYLVANIA TEL CO PENNSYLVANIA TEL CO PYMATUNING IND TEL GTE NORTH, INC PA SOUTH CANAAN TEL CO SUGAR VALLEY TEL CO UTC OF PENNSYLVANIA VENUS TEL COPP YUKON - WALTZ TEL CO	\$205,092 \$210,240 \$675,228 \$95,412 \$209,016 \$0 \$0 \$0 \$0 \$701,844 \$238,920 \$727,476 \$48,432 \$189,816 \$73,020 \$177,408 \$235,668 \$450,360 \$471,792 \$0 \$136,692 \$47,232 \$398,460 \$61,092 \$133,648 \$1,313,532 \$264,756 \$63,684 \$1,313,532 \$264,756 \$63,688 \$450,980 \$101,580 \$101,580 \$83,412	\$207,434 \$184,819 \$591,894 \$107,719 \$217,167 \$0 \$0 \$0 \$863,982 \$0 \$66,880 \$279,015 \$180,226 \$97,905 \$196,017 \$244,418 \$435,743 \$501,417 \$0 \$168,293 \$47,805 \$425,709 \$65,239 \$171,556 \$991,339 \$239,939 \$87,411 \$0 \$98,850 \$78,699	\$2,342 (\$25,421) (\$83,334) \$12,307 \$8,151 \$0 \$0 \$0 \$162,138 \$0 \$0 (\$67,224) \$40,095 \$13,019 (\$9,590) \$24,970 \$18,609 \$8,750 (\$14,617) \$29,625 \$0 \$31,601 \$573 \$27,249 \$4,147 (\$12,092) (\$322,193) (\$24,817) \$23,727 \$0 \$24,817) \$23,727 \$0 \$27,300 \$24,730) \$24,730 \$27,730 \$2	\$200,064 \$210,624 \$473,496 \$113,904 \$234,156 \$0 \$0 \$0 \$792,972 \$0 \$88,824 \$233,592 \$0 \$224,460 \$55,584 \$178,236 \$80,472 \$181,644 \$278,292 \$400,056 \$562,752 \$44,640 \$484,572 \$60,756 \$171,552 \$1,080,048 \$266,640 \$91,176 \$0 \$99,984 \$79,020	\$200,652 \$184,824 \$511,560 \$107,724 \$229,164 \$0 \$0 \$0 \$0 \$821,820 \$0 \$3,124 \$266,604 \$61,452 \$168,300 \$119,484 \$200,628 \$275,904 \$458,820 \$581,532 \$0 \$168,288 \$45,552 \$529,128 \$64,296 \$167,520 \$1,060,860 \$226,848 \$86,796 \$0 \$99,672 \$75,828	\$50,163 \$46,206 \$127,890 \$26,931 \$57,291 \$0 \$0 \$0 \$205,455 \$0 \$0 \$20,781 \$66,651 \$15,363 \$42,075 \$29,871 \$50,157 \$68,976 \$114,705 \$145,383 \$142,072 \$11,388 \$132,282 \$16,074 \$41,880 \$265,215 \$56,712 \$21,699 \$0 \$24,918 \$18,957	\$16,721 \$15,402 \$42,630 \$8,977 \$19,097 \$0 \$0 \$68,485 \$0 \$68,485 \$16,942 \$5,121 \$14,025 \$9,957 \$16,719 \$22,992 \$38,235 \$48,461 \$0 \$14,024 \$5,328 \$48,405 \$14,094 \$5,358 \$13,960 \$13,960 \$13,960 \$14,904 \$7,233 \$8,306 \$6,319
170145 170149 170149 170151 170156 170161 170162 170165 170168 170170 170171 170175 170177 170178 170178 170183 170189 170191 170192 170193 170194 170195 170196 170197 170196 170197 170197 170198	THE BENTLEYVILLE TEL FRONTIER-BREEZEWOOD BUFFALO VALLEY TEL FRONTIER-CANTON CITIZENS - KECKSBURG COMMONWEALTH TEL ENT THE CONESTOGA TEL DENVER & EPHRATA FRONTIER-PA GTE NORTH INC PA CONTEL PA DBA GTE PA HICKORY TEL CO IRONTON TEL CO ALLTEL PENNSYLVANIA LACKAWAXEN TEL CO FRONTIER-LAKEWOOD LAUREL HIGHLAND TEL MAHANOY & MAHANTONGO MARIANNA - SCENERY ARMSTRONG TEL CO-PA NORTH EASTERN PA TEL NORTH PENN TEL CO NORTH PITTSBURGH TEL FRONTIER-OSWAYO RIVR ARMSTRONG TEL NORTH PALMERTON TEL CO PENNSYLVANIA TEL CO PENNSYLVANIA TEL CO SUGAR VALLEY TEL CO UTC OF PENNSYLVANIA VENUS TEL CORP YUKON - WALTZ TEL CO WEST SIDE TEL CO-PA BELL OF PENNSYLVANIA	\$205,092 \$210,240 \$675,228 \$95,412 \$209,016 \$0 \$0 \$0 \$701,844 \$238,920 \$154,104 \$238,920 \$727,476 \$48,432 \$189,816 \$73,020 \$177,408 \$235,668 \$450,360 \$471,792 \$0 \$136,692 \$47,232 \$398,460 \$61,092 \$133,648 \$1,313,532 \$264,756 \$63,684 \$0 \$101,580 \$83,412 \$12,888 \$0	\$207,434 \$184,819 \$591,894 \$107,719 \$217,167 \$0 \$0 \$0 \$863,982 \$0 \$868,800 \$279,015 \$0 \$261,119 \$61,451 \$180,226 \$97,990 \$196,017 \$244,418 \$435,743 \$501,417 \$0 \$168,293 \$47,805 \$425,709 \$65,239 \$171,556 \$991,339 \$239,939 \$171,556 \$991,339 \$239,939 \$7,411 \$0 \$98,850 \$78,699 \$13,686 \$0	\$2,342 (\$25,421) (\$83,334) \$12,307 \$8,151 \$0 \$0 \$0 \$162,138 \$0 \$0 (\$67,224) \$40,095 \$0 (\$466,357) \$13,019 (\$9,590) \$24,970 \$18,609 \$8,750 (\$14,617) \$29,625 \$0 \$31,601 \$573 \$27,249 \$4,147 (\$12,092) (\$322,193) (\$24,817) \$23,727 \$0 (\$2,730) (\$4,713) \$798 \$0	\$200,064 \$210,624 \$473,496 \$113,904 \$234,156 \$0 \$0 \$0 \$792,972 \$0 \$88,824 \$233,592 \$0 \$224,460 \$55,584 \$178,236 \$80,472 \$181,644 \$278,292 \$400,056 \$562,752 \$0 \$163,272 \$44,640 \$484,572 \$44,640 \$484,572 \$44,640 \$484,572 \$47,020 \$10,756 \$171,552 \$1,080,048 \$266,640 \$91,176 \$0 \$99,984 \$79,020 \$10,320 \$0	\$200,652 \$184,824 \$511,560 \$107,724 \$229,164 \$0 \$0 \$0 \$821,820 \$0 \$83,124 \$266,604 \$10 \$203,304 \$61,452 \$168,300 \$119,484 \$200,628 \$275,904 \$458,820 \$581,532 \$581,532 \$168,288 \$45,552 \$529,128 \$64,296 \$167,520 \$1,060,860 \$226,848 \$86,796 \$99,672 \$75,828 \$10,524 \$0	\$50,163 \$46,206 \$127,890 \$26,931 \$57,291 \$0 \$0 \$0 \$205,455 \$0 \$20,781 \$66,651 \$0 \$50,826 \$15,363 \$42,075 \$145,363 \$42,075 \$145,383 \$0 \$42,072 \$11,388 \$132,282 \$16,074 \$41,880 \$265,215 \$56,712 \$21,699 \$0 \$24,918 \$18,957 \$2,631 \$0	\$16,721 \$15,402 \$42,630 \$8,977 \$19,097 \$0 \$0 \$68,485 \$0 \$68,485 \$7 \$22,217 \$22,217 \$14,025 \$9,957 \$16,719 \$22,992 \$38,235 \$48,461 \$0 \$14,024 \$3,796 \$44,024 \$3,796 \$44,024 \$3,796 \$44,024 \$3,796 \$44,024 \$3,796 \$44,024 \$5,358 \$13,960 \$88,405 \$18,904 \$7,233 \$8,306 \$6,319 \$877 \$0
170145 170149 170151 170152 170156 170161 170162 170168 170169 170170 170171 170175 170176 170177 170178 170179 170183 170185 170191 170192 170193 170194 170195 170196 170197 170200 170201 170206 170209 170210 170277 175000	THE BENTLEYVILLE TEL FRONTIER-BREEZEWOOD BUFFALO VALLEY TEL FRONTIER-CANTON CITIZENS - KECKSBURG COMMONWEALTH TEL ENT THE CONESTOGA TEL DENVER & EPHRATA FRONTIER-PA GTE NORTH INC PA CONTEL PA DBA GTE PA HICKORY TEL CO IRONTON TEL CO ALLTEL PENNSYLVANIA LACKAWAXEN TEL CO FRONTIER-LAKEWOOD LAUREL HIGHLAND TEL MAHANOY & MAHANTONGO MARIANNA - SCENERY ARMSTRONG TEL CO-PA NORTH PENN TEL CO NORTH PITTSBURGH TEL FRONTIER-OSWAYO RIVR ARMSTRONG TEL NORTH PALMERTON TEL CO PENNSYLVANIA TEL CO PYMATUNING IND TEL GTE NORTH, INC PA SOUTH CANAAN TEL CO SUGAR VALLEY TEL CO UTC OF PENNSYLVANIA VENUS TEL CO-PA BELL OF PENNSYLVANIA	\$205,092 \$210,240 \$675,228 \$95,412 \$209,016 \$0 \$0 \$0 \$0 \$701,844 \$238,920 \$727,476 \$48,432 \$189,816 \$73,020 \$177,408 \$235,668 \$450,360 \$471,792 \$0 \$136,692 \$47,232 \$398,460 \$61,092 \$133,648 \$1,313,532 \$264,756 \$63,684 \$50,900 \$101,580 \$83,412 \$12,888 \$0	\$207,434 \$184,819 \$591,894 \$107,719 \$217,167 \$0 \$0 \$0 \$863,982 \$0 \$864,880 \$279,015 \$0 \$261,119 \$61,451 \$180,226 \$97,990 \$196,017 \$244,418 \$435,743 \$501,417 \$244,418 \$435,743 \$501,417 \$0 \$168,293 \$47,805 \$425,709 \$65,239 \$171,556 \$991,339 \$239,939 \$239,939 \$7,411 \$0 \$98,850 \$78,699 \$13,686 \$0	\$2,342 (\$25,421) (\$83,334) \$12,307 \$8,151 \$0 \$0 \$0 \$162,138 \$0 \$0 (\$67,224) \$40,095 \$144,095 \$13,019 (\$9,590) \$24,970 \$14,617) \$29,625 \$0 (\$14,617) \$29,625 \$0 \$31,601 \$573 \$27,249 \$4,147 (\$12,092) (\$322,193) (\$24,817) \$23,727 \$0 \$24,970 \$14,617 \$27,249 \$4,147 (\$12,092) (\$322,193) (\$24,817) \$23,727 \$0 \$0 \$24,970 \$14,147 \$23,727 \$0 \$0 \$24,970 \$14,147 \$23,727 \$0 \$27,720 \$0 \$27,720 \$14,147 \$23,727 \$0 \$27,720 \$1,720	\$200,064 \$210,624 \$473,496 \$113,904 \$234,156 \$0 \$0 \$0 \$792,972 \$0 \$88,824 \$233,592 \$0 \$224,460 \$55,584 \$178,236 \$80,472 \$181,644 \$278,292 \$400,056 \$562,752 \$0 \$163,272 \$44,640 \$484,572 \$1,080,048 \$266,640 \$91,176 \$0 \$99,984 \$79,020 \$10,320	\$200,652 \$184,824 \$511,560 \$107,724 \$229,164 \$0 \$0 \$0 \$0 \$821,820 \$0 \$3,124 \$266,604 \$168,300 \$119,484 \$200,628 \$275,904 \$458,820 \$581,532 \$0 \$168,288 \$45,552 \$529,128 \$64,296 \$167,520 \$1,060,860 \$226,848 \$86,796 \$0 \$99,672 \$75,828 \$10,524	\$50,163 \$46,206 \$127,890 \$26,931 \$57,291 \$0 \$0 \$0 \$205,455 \$0 \$20,781 \$66,651 \$15,363 \$42,075 \$145,363 \$42,075 \$114,705 \$145,383 \$132,282 \$16,074 \$13,282 \$16,074 \$13,282 \$16,074 \$13,282 \$16,074 \$14,880 \$265,215 \$56,712 \$21,699 \$0 \$24,918 \$18,957 \$2,631 \$0	\$16,721 \$15,402 \$42,630 \$8,977 \$19,097 \$0 \$0 \$0 \$68,485 \$0 \$16,942 \$5,121 \$14,025 \$9,957 \$16,719 \$22,992 \$38,235 \$48,461 \$5,321 \$14,024 \$5,321 \$14,024 \$5,321 \$14,024 \$5,321 \$14,024 \$1,
170145 170149 170151 170152 170156 170161 170162 170165 170168 170169 170170 170171 170175 170178 170179 170183 170191 170192 170193 170194 170195 170196 170197 170200 170201 170209 170210 170215 170277 175000	THE BENTLEYVILLE TEL FRONTIER-BREEZEWOOD BUFFALO VALLEY TEL FRONTIER-CANTON CITIZENS - KECKSBURG COMMONWEALTH TEL ENT THE CONESTOGA TEL DENVER & EPHRATA FRONTIER-PA GTE NORTH INC PA CONTEL PA DBA GTE PA HICKORY TEL CO IRONTON TEL CO ALLTEL PENNSYLVANIA LACKAWAXEN TEL CO FRONTIER-LAKEWOOD LAUREL HIGHLAND TEL MAHANOY & MAHANTONGO MARIANNA - SCENERY ARMSTRONG TEL CO-PA NORTH EASTERN PA TEL NORTH PENN TEL CO NORTH PITTSBURGH TEL FRONTIER-OSWAYO RIVR ARMSTRONG TEL NORTH PALMERTON TEL CO PYMATUNING IND TEL GTE NORTH, INC PA SOUTH CANAAN TEL CO SUGAR VALLEY TEL CO UTC OF PENNSYLVANIA VENUS TEL COPP BELL OF PENNSYLVANIA PUERTO RICO PRINSYLVANIA PUERTO RICO PRINSYLVANIA PUERTO RICO PRINSYLVANIA	\$205,092 \$210,240 \$675,228 \$95,412 \$209,016 \$0 \$0 \$0 \$701,844 \$238,920 \$727,476 \$48,432 \$189,816 \$73,020 \$177,408 \$235,668 \$450,360 \$471,792 \$47,232 \$398,460 \$61,092 \$136,692 \$47,232 \$398,460 \$61,092 \$133,648 \$1,313,532 \$264,756 \$63,684 \$1,313,532 \$264,756 \$63,684 \$1,313,532 \$264,756 \$63,684 \$50 \$101,580 \$83,412 \$12,888 \$0 \$0 \$0 \$0 \$0 \$0 \$0 \$0 \$0 \$0 \$0 \$0 \$0	\$207,434 \$184,819 \$591,894 \$107,719 \$217,167 \$0 \$0 \$0 \$863,982 \$0 \$61,91 \$61,451 \$180,226 \$97,990 \$196,017 \$244,418 \$435,743 \$501,417 \$501,417 \$168,293 \$47,805 \$425,709 \$65,239 \$171,556 \$991,339 \$171,556 \$991,339 \$47,805 \$425,709 \$65,239 \$171,556 \$991,339 \$171,556 \$991,339 \$171,556 \$991,339 \$171,556 \$991,339 \$171,556 \$991,339 \$171,556	\$2,342 (\$25,421) (\$83,334) \$12,307 \$8,151 \$0 \$0 \$0 \$162,138 \$0 \$0 (\$67,224) \$40,095 \$0 (\$466,357) \$13,019 (\$9,590) \$24,970 \$18,609 \$8,750 (\$14,617) \$29,625 \$0 \$31,601 \$573 \$27,249 \$4,147 (\$12,092) (\$322,193) (\$24,817) \$23,727 \$0 (\$2,730) (\$4,713) \$798 \$0	\$200,064 \$210,624 \$473,496 \$113,904 \$234,156 \$0 \$0 \$0 \$792,972 \$0 \$0 \$88,824 \$233,592 \$0 \$224,460 \$55,584 \$178,236 \$80,472 \$181,644 \$278,292 \$400,056 \$562,752 \$163,272 \$44,640 \$444,572 \$60,756 \$171,552 \$1,080,048 \$266,640 \$91,176 \$99,984 \$79,020 \$10,320 \$0 \$0	\$200,652 \$184,824 \$511,560 \$107,724 \$229,164 \$0 \$0 \$0 \$821,820 \$0 \$83,124 \$266,604 \$0 \$203,304 \$61,452 \$168,300 \$119,484 \$200,628 \$275,904 \$458,820 \$581,532 \$168,288 \$45,552 \$529,128 \$64,296 \$167,520 \$1,060,860 \$226,848 \$86,796 \$99,672 \$75,828 \$10,524 \$0	\$50,163 \$46,206 \$127,890 \$26,931 \$57,291 \$0 \$0 \$0 \$205,455 \$0 \$20,781 \$66,651 \$6,6651 \$15,363 \$42,075 \$29,871 \$50,157 \$68,976 \$114,705 \$145,383 \$42,075 \$145,383 \$132,282 \$16,074 \$41,880 \$265,215 \$56,712 \$21,699 \$0 \$24,918 \$18,957 \$2,631 \$0	\$16,721 \$15,402 \$42,630 \$8,977 \$19,097 \$0 \$0 \$68,485 \$0 \$68,485 \$5,121 \$14,025 \$5,121 \$14,025 \$9,957 \$16,719 \$22,992 \$38,235 \$48,461 \$3,796 \$44,094 \$5,358 \$13,960 \$88,405 \$18,904 \$7,233 \$8,306 \$6,319 \$877 \$0 \$0 \$0 \$0
170145 170149 170151 170152 170156 170161 170162 170168 170169 170170 170171 170175 170176 170177 170178 170179 170183 170185 170191 170192 170193 170194 170195 170196 170197 170200 170201 170206 170209 170210 170277 175000	THE BENTLEYVILLE TEL FRONTIER-BREEZEWOOD BUFFALO VALLEY TEL FRONTIER-CANTON CITIZENS - KECKSBURG COMMONWEALTH TEL ENT THE CONESTOGA TEL DENVER & EPHRATA FRONTIER-PA GTE NORTH INC PA CONTEL PA DBA GTE PA HICKORY TEL CO IRONTON TEL CO ALLTEL PENNSYLVANIA LACKAWAXEN TEL CO FRONTIER-LAKEWOOD LAUREL HIGHLAND TEL MAHANOY & MAHANTONGO MARIANNA - SCENERY ARMSTRONG TEL CO-PA NORTH PENN TEL CO NORTH PITTSBURGH TEL FRONTIER-OSWAYO RIVR ARMSTRONG TEL NORTH PALMERTON TEL CO PENNSYLVANIA TEL CO PYMATUNING IND TEL GTE NORTH, INC PA SOUTH CANAAN TEL CO SUGAR VALLEY TEL CO UTC OF PENNSYLVANIA VENUS TEL CO-PA BELL OF PENNSYLVANIA	\$205,092 \$210,240 \$675,228 \$95,412 \$209,016 \$0 \$0 \$0 \$0 \$701,844 \$238,920 \$727,476 \$48,432 \$189,816 \$73,020 \$177,408 \$235,668 \$450,360 \$471,792 \$0 \$136,692 \$47,232 \$398,460 \$61,092 \$133,648 \$1,313,532 \$264,756 \$63,684 \$50,900 \$101,580 \$83,412 \$12,888 \$0	\$207,434 \$184,819 \$591,894 \$107,719 \$217,167 \$0 \$0 \$0 \$863,982 \$0 \$864,880 \$279,015 \$0 \$261,119 \$61,451 \$180,226 \$97,990 \$196,017 \$244,418 \$435,743 \$501,417 \$244,418 \$435,743 \$501,417 \$0 \$168,293 \$47,805 \$425,709 \$65,239 \$171,556 \$991,339 \$239,939 \$239,939 \$7,411 \$0 \$98,850 \$78,699 \$13,686 \$0	\$2,342 (\$25,421) (\$83,334) \$12,307 \$8,151 \$0 \$0 \$0 \$162,138 \$0 \$0 (\$67,224) \$40,095 \$144,095 \$13,019 (\$9,590) \$24,970 \$14,617) \$29,625 \$0 (\$14,617) \$29,625 \$0 \$31,601 \$573 \$27,249 \$4,147 (\$12,092) (\$322,193) (\$24,817) \$23,727 \$0 \$24,970 \$14,617 \$27,249 \$4,147 (\$12,092) (\$322,193) (\$24,817) \$23,727 \$0 \$0 \$24,970 \$14,147 \$23,727 \$0 \$0 \$24,970 \$14,147 \$23,727 \$0 \$27,720 \$0 \$27,720 \$14,147 \$23,727 \$0 \$27,720 \$1,720	\$200,064 \$210,624 \$473,496 \$113,904 \$234,156 \$0 \$0 \$0 \$792,972 \$0 \$88,824 \$233,592 \$0 \$224,460 \$55,584 \$178,236 \$80,472 \$181,644 \$278,292 \$400,056 \$562,752 \$0 \$163,272 \$44,640 \$484,572 \$1,080,048 \$266,640 \$91,176 \$0 \$99,984 \$79,020 \$10,320	\$200,652 \$184,824 \$511,560 \$107,724 \$229,164 \$0 \$0 \$0 \$0 \$821,820 \$0 \$3,124 \$266,604 \$168,300 \$119,484 \$200,628 \$275,904 \$458,820 \$581,532 \$0 \$168,288 \$45,552 \$529,128 \$64,296 \$167,520 \$1,060,860 \$226,848 \$86,796 \$0 \$99,672 \$75,828 \$10,524	\$50,163 \$46,206 \$127,890 \$26,931 \$57,291 \$0 \$0 \$0 \$205,455 \$0 \$20,781 \$66,651 \$15,363 \$42,075 \$145,363 \$42,075 \$114,705 \$145,383 \$132,282 \$16,074 \$13,282 \$16,074 \$13,282 \$16,074 \$13,282 \$16,074 \$14,880 \$265,215 \$56,712 \$21,699 \$0 \$24,918 \$18,957 \$2,631 \$0	\$16,721 \$15,402 \$42,630 \$8,977 \$19,097 \$0 \$0 \$68,485 \$0 \$6,927 \$22,217 \$0 \$16,942 \$5,121 \$14,025 \$9,957 \$16,719 \$22,992 \$38,235 \$48,461 \$0 \$14,024 \$3,796 \$44,024 \$3,796 \$44,024 \$3,796 \$44,024 \$3,796 \$44,024 \$3,796 \$44,024 \$3,796 \$44,024 \$3,796 \$44,024 \$3,796 \$44,024 \$3,796 \$44,024 \$3,796 \$44,024 \$3,796 \$44,024 \$3,796 \$44,034 \$5,348 \$6,319 \$7,233 \$8,306 \$6,319 \$877 \$0

Table 3.14 Local Switching Support Payment Projections by Study Area

Ctudy Area		4000	1000	4000	4000	2000	2000	2000
Study Area ID Code	Study Area Name	1998 Projection	1998 Actual	1998 Difference	1999 Total	2000 Total	2000 Quarterly	2000 Monthly
639002	LAMBDA OPERATIONS	\$0	\$0	\$0	\$0	\$0	\$0	\$0
TOTAL	RHODE ISLAND	\$0	\$0	\$0	\$0	\$0	\$0	\$0
585114	NEW ENGLAND TEL - RI	\$0	\$0	\$0	\$0	\$0	\$0	\$0
TOTAL	SOUTH CAROLINA	\$11,686,860	\$11,067,574	(\$619,286)	\$10,598,415	\$10,728,084	\$2,682,021	\$894,007
240479	GTE SOUTH INC SC	\$0	\$0	\$0	\$0	\$0	\$0	\$0
240506 240512	UTC OF THE CAROLINAS BLUFFTON TEL. CO.	\$0 \$446,652	\$0 \$689,548	\$0 \$242,896	\$0 \$866,724	\$0 \$897,612	\$0 \$224,403	\$0 \$74,801
240012	SOUTH CAROLINA (CONT.)	ψ110,00 <u>2</u>	ψοσο,ο-ιο	ΨΣ-12,000	φοσο,12-1	ψοστ,στ2	ΨΣΣ-1,-100	Ψ7-1,001
240515	CHESNEE TEL CO	\$259,236	\$249,943	(\$9,293)	\$248,352	\$234,828	\$58,707	\$19,569
240516 240517	CHESTER TEL CO - SC ALLTEL SO CAROLINA	\$612,156 \$758,364	\$595,588 \$0	(\$16,568) (\$758,364)	\$552,648 \$0	\$600,180 \$0	\$150,045 \$0	\$50,015 \$0
240520	FARMERS TEL COOP	\$0	\$0	\$0	\$0	\$0	\$0	\$0
240521	FORT MILL TEL CO	\$175,200	\$142,391	(\$32,809)	\$166,212	\$183,828	\$45,957	\$15,319
240523 240524	HARGRAY TEL CO HEATH SPRINGS TEL CO	\$3,771,144 \$89,148	\$4,148,466 \$96,653	\$377,322 \$7,505	\$4,043,952 \$87,972	\$4,093,788 \$94,560	\$1,023,447 \$23,640	\$341,149 \$7,880
240526	CONTEL-SC DBA GTE SC	\$878,436	\$658,316	(\$220,120)	\$873,744	\$757,260	\$189,315	\$63,105
240527	HOME TEL CO	\$732,432	\$460,705	(\$271,727)	\$513,468	\$531,084	\$132,771	\$44,257
240528 240531	HORRY TEL COOP LANCASTER TEL CO	\$0 \$292,680	\$0 \$282,280	\$0 (\$10,400)	\$0 \$327,780	\$0 \$315,756	\$0 \$78,939	\$0 \$26,313
240532	LOCKHART TEL CO INC	\$48,060	\$37,774	(\$10,286)	\$40,860	\$33,432	\$8,358	\$2,786
240533	MCCLELLANVILLE TEL	\$93,048	\$98,348	\$5,300	\$103,056	\$115,248	\$28,812	\$9,604
240535 240536	NORWAY TEL CO PALMETTO RURAL COOP	\$55,236 \$464,496	\$56,230 \$480,560	\$994 \$16,064	\$52,344 \$399,528	\$53,688 \$524,940	\$13,422 \$131,235	\$4,474 \$43,745
240538	PIEDMONT RURAL COOP	\$331,644	\$381,740	\$50,096	\$353,784	\$399,300	\$99,825	\$33,275
240539	POND BRANCH TEL CO	\$366,672	\$350,067	(\$16,605)	\$294,948	\$338,868	\$84,717	\$28,239
240541 240542	RIDGEWAY TEL CO ROCK HILL TEL CO	\$147,132 \$876,552	\$142,497 \$835,711	(\$4,635) (\$40,841)	\$130,740 \$255,339	\$135,600 \$0	\$33,900 \$0	\$11,300 \$0
240544	ST STEPHEN TEL CO	\$317,592	\$361,880	\$44,288	\$294,960	\$373,368	\$93,342	\$31,114
240546	SANDHILL TEL COOP	\$487,440	\$481,402	(\$6,038)	\$457,248	\$527,184	\$131,796	\$43,932
240550 240551	WEST CAROLINA RURAL WILLISTON TEL CO	\$379,032 \$104,508	\$352,915 \$164,560	(\$26,117) \$60,052	\$343,716 \$191,040	\$343,716 \$173,844	\$85,929 \$43,461	\$28,643 \$14,487
245194	SOUTHERN BELL-SC	\$0	\$0	\$0	\$0	\$0	\$0	\$0
391640	SOUTH DAKOTA ARMOUR INDEPENDENT	\$10,818,852 \$171,852	\$9,652,394 \$143,386	(\$1,166,458) (\$28,466)	\$9,095,544 \$152,868	\$9,934,260 \$138,456	\$2,483,565 \$34,614	\$827,855 \$11,538
391642	BALTIC TELECOM COOP.	\$213,120	\$230,155	\$17,035	\$239,352	\$228,960	\$57,240	\$19,080
391647	CHEYENNE RIVER SIOUX	\$136,836	\$148,087	\$11,251	\$143,124	\$164,700	\$41,175	\$13,725
391649 391650	BERESFORD MUNICIPAL CITY OF BROOKINGS	\$119,064 \$603,684	\$104,750 \$557,786	(\$14,314) (\$45,898)	\$98,292 \$542,112	\$108,492 \$670,848	\$27,123 \$167,712	\$9,041 \$55,904
391652	DAKOTA TELECOMM GRP	\$1,107,636	\$905,714	(\$201,922)	\$919,656	\$988,584	\$247,146	\$82,382
391653	CITY OF FAITH MUNIC	\$53,280	\$47,277	(\$6,003)	\$41,736	\$42,852	\$10,713	\$3,571
391654 391657	INTERSTATE TELECOMM. SPLITROCK TELECOM	\$562,824 \$444,912	\$528,157 \$420,412	(\$34,667) (\$24,500)	\$473,688 \$414,468	\$554,640 \$395,412	\$138,660 \$98,853	\$46,220 \$32,951
391659	GOLDEN WEST TELECOMM	\$745,488	\$743,860	(\$1,628)	\$771,060	\$894,564	\$223,641	\$74,547
391660	MT RUSHMORE TEL	\$489,336	\$497,948	\$8,612	\$457,920	\$433,308	\$108,327	\$36,109
391661 391664	HANSON COUNTY TEL CO JAMES VALLEY COOP	\$145,488 \$371,664	\$129,642 \$355,134	(\$15,846) (\$16,530)	\$126,792 \$321,828	\$126,012 \$315,216	\$31,503 \$78,804	\$10,501 \$26,268
391666	JEFFERSON TEL CO -SD	\$112,704	\$98,091	(\$14,613)	\$101,148	\$76,248	\$19,062	\$6,354
391667	KADOKA TELEPHONE CO	\$176,664	\$177,594	\$930	\$186,120	\$197,328	\$49,332	\$16,444
391668 391669	KENNEBEC TEL CO MCCOOK COOP TEL CO	\$425,748 \$91,992	\$190,603 \$83,094	(\$235,145) (\$8,898)	\$198,408 \$72,348	\$235,728 \$71,664	\$58,932 \$17,916	\$19,644 \$5,972
391670	MIDSTATE TEL COMPANY	\$368,352	\$350,377	(\$17,975)	\$323,460	\$310,008	\$77,502	\$25,834
391671	MOBRIDGE TELCOMM	\$245,772	\$249,644	\$3,872	\$249,324	\$255,912	\$63,978	\$21,326
391674 391676	ROBERTS COUNTY COOP SANBORN TEL COOP	\$223,500 \$444,012	\$206,049 \$456,540	(\$17,451) \$12,528	\$194,172 \$407,520	\$193,488 \$438,780	\$48,372 \$109,695	\$16,124 \$36,565
391677	SIOUX VALLEY TEL. CO	\$372,144	\$378,029	\$5,885	\$344,244	\$362,232	\$90,558	\$30,186
391679	STOCKHOLM-STRANDBURG	\$201,180	\$136,953 \$730,354	(\$64,227)	\$145,620 \$647,500	\$167,604	\$41,901	\$13,967 \$55,470
391680 391682	SULLY BUTTES TEL TRI-COUNTY TELCOM	\$593,460 \$69,444	\$729,351 \$61,051	\$135,891 (\$8,393)	\$647,508 \$58,188	\$665,640 \$54,624	\$166,410 \$13,656	\$55,470 \$4,552
391684	UNION TEL CO.	\$139,032	\$130,347	(\$8,685)	\$127,152	\$124,620	\$31,155	\$10,385
391685	VALLEY TELECOMM.	\$293,388	\$297,748	\$4,360	\$260,592	\$297,912	\$74,478	\$24,826
391686 391688	VIVIAN TELEPHONE CO WESTERN TEL CO.	\$1,245,096 \$120,804	\$684,702 \$96,193	(\$560,394) (\$24,611)	\$623,028 \$89,508	\$903,780 \$95,592	\$225,945 \$23,898	\$75,315 \$7,966
391689	WEST RIVER COOP	\$530,376	\$513,720	(\$16,656)	\$364,308	\$421,056	\$105,264	\$35,088
395145	U S WEST, INC SD	\$0	\$0	\$0	\$0	\$0	\$0	\$0
TOTAL 290280	TENNESSEE ARDMORE TEL CO	\$9,511,500 \$812,964	\$8,401,479 \$271,975	(\$1,110,021) (\$540,989)	\$8,048,940 \$263,472	\$7,549,956 \$239,220	\$1,887,489 \$59,805	\$629,163 \$19,935
290552	CENTURYTEL-ADAMSVILL	\$372,444	\$306,112	(\$66,332)	\$360,120	\$442,344	\$110,586	\$36,862
290553	BEN LOMAND RURAL	\$764,580	\$779,460	\$14,880	\$563,472	\$573,840	\$143,460	\$47,820
290554 290557	BLEDSOE TEL COOP CENTURY-CLAIBORNE	\$372,888 \$315,108	\$266,069 \$191,483	(\$106,819) (\$123,625)	\$281,448 \$217,536	\$279,000 \$230,664	\$69,750 \$57,666	\$23,250 \$19,222
290559	CONCORD TEL EXCHANGE	\$1,163,220	\$1,237,087	\$73,867	\$765,744	\$888,180	\$222,045	\$74,015
290561	CROCKETT TEL CO	\$253,776	\$242,857	(\$10,919)	\$236,016	\$214,704	\$53,676	\$17,892
290562 290565	DEKALB TEL COOP HIGHLAND TEL COOP-TN	\$147,444 \$543,780	\$178,805 \$482,101	\$31,361 (\$61,679)	\$261,660 \$391,044	\$221,184 \$352,368	\$55,296 \$88,092	\$18,432 \$29,364
290566	HUMPHREY'S COUNTY	\$137,688	\$124,749	(\$12,939)	\$62,556	\$93,336	\$23,334	\$7,778
290567	UNITED INTER-MT-TN	\$0	\$0	\$0	\$0	\$0	\$0	\$0
290570	LORETTO TEL CO	\$350,280	\$304,202	(\$46,078)	\$285,324	\$284,004	\$71,001	\$23,667

Table 3.14
Local Switching Support Payment Projections by Study Area

Study Area		1998	1998	1998	1999	2000	2000	2000
ID Code	Study Area Name	Projection	Actual	Difference	Total	Total	Quarterly	Monthly
	TENNESSEE (CONT.)							
290571	MILLINGTON TEL CO	\$524,340	\$599,227	\$74,887	\$709,872	\$598,536	\$149,634	\$49,878
290573	NORTH CENTRAL COOP	\$313,896	\$398,328	\$84,432	\$444,300	\$246,888	\$61,722	\$20,574
290574	CENTURYTEL-OOLTEWAH	\$585,852	\$579,735	(\$6,117)	\$455,784	\$518,712	\$129,678	\$43,226
290575	TENNESSEE TEL CO	\$0	\$0	\$0	\$0	\$0	\$0	\$0
290576	PEOPLES TEL CO	\$271,140	\$283,086	\$11,946	\$282,168	\$249,852	\$62,463	\$20,821
290578	TELLICO TEL CO	\$361,572	\$302,474	(\$59,098)	\$301,368	\$352,080	\$88,020	\$29,340
290579	TWIN LAKES TEL COOP	\$711,432	\$667,654	(\$43,778)	\$702,972	\$565,500	\$141,375	\$47,125
290580	CITIZENS-VOLUNTEER	\$650,268	\$410,255	(\$240,013)	\$748,788	\$438,084	\$109,521	\$36,507
290581	UTC OF TN	\$351,048	\$371,978	\$20,930	\$322,200	\$394,788	\$98,697	\$32,899
290583	WEST TENNESSEE TEL	\$356,076	\$226,977	(\$129,099)	\$225,828	\$212,664	\$53,166	\$17,722
290584	YORKVILLE TEL COOP	\$151,704	\$176,865	\$25,161	\$167,268	\$154,008	\$38,502	\$12,834
294336	CUC DBA CITIZENS-TN	\$0	\$0	\$0	\$0	\$0	\$0	\$0
295185	SO. CENTRAL BELL -TN	\$0	\$0	\$0	\$0	\$0	\$0	\$0
TOTAL	TEXAS	\$19,292,868	\$16,636,659	(\$2,656,209)	\$16,481,568	\$18,153,096	\$4,538,274	\$1,512,758
440425	CAMERON TEL CO TEXAS	\$185,520	\$162,250	(\$23,270)	\$188,304	\$180,540	\$45,135	\$15,045
442038	BLOSSOM TEL CO	\$61,836	\$64,314	\$2,478	\$61,584	\$61,044	\$15,261	\$5,087
442039	BIG BEND TEL CO INC	\$897,528	\$812,035	(\$85,493)	\$870,600	\$788,808	\$197,202	\$65,734
442040	BRAZORIA TEL CO	\$313,128	\$123,070	(\$190,058)	\$226,452	\$208,932	\$52,233	\$17,411
442041	BRAZOS TEL COOP INC	\$537,060	\$430,043	(\$107,017)	\$460,056	\$403,692	\$100,923	\$33,641
442043	NORTH TEXAS TEL. CO.	\$62,520	\$55,916	(\$6,604)	\$45,144	\$55,080	\$13,770	\$4,590
442046	CAP ROCK TEL COOP	\$464,628	\$317,941	(\$146,687)	\$435,624	\$368,400	\$92,100	\$30,700
442052	CENTRAL TEXAS CO-OP	\$530,448	\$588,732	\$58,284	\$540,732	\$574,848	\$143,712	\$47,904
442052	COLEMAN COUNTY CO-OP	\$89,928	\$158,544	\$68,616	\$109,056	\$138,804	\$34,701	\$47,904 \$11,567
442057	COLORADO VALLEY TEL	\$416,220	\$465,478	\$49,258	\$459,600	\$461,736	\$115,434	\$38,478
442059	COMANCHE COUNTY TEL	\$480,204	\$450,901	(\$29,303)	\$459,600 \$478,452	\$545,484	\$115,434 \$136,371	\$30,476 \$45,457
442060	COMMUNITY TEL CO	\$169,704	\$130,296	(\$39,408)	\$170,028	\$142,716	\$35,679	\$11,893
442065	CUMBY TEL COOP INC	\$81,600	\$177,439	\$95,839	\$170,028 \$156,528	\$285,684	\$71,421	\$23,807
442066	DELL TEL. CO-OP - TX	\$165,960	\$284,456	\$118,496	\$269,844	\$283,680	\$70,920	\$23,640
442068	EASTEX TEL COOP INC	\$626,160	\$752,240	\$126,080	\$585,300	\$785,808	\$196,452	\$65.484
442069	ELECTRA TELEPHONE CO	\$121,380	\$241,529	\$120,149	\$183,948	\$254,136	\$63,534	\$21,178
442070	ETEX TEL COOP INC	\$154,008	\$154,008	\$0	\$138,744	\$217,044	\$54,261	\$18,087
442070	FIVE AREA TEL CO-OP	\$529,308	\$374,922	(\$154,386)	\$509,496	\$491,952	\$122,988	\$40,996
442071	FORT BEND TEL CO	\$713,388	\$887,033	\$173,645	\$804,744	\$979,320	\$244,830	\$81,610
442072	BORDER TO BORDER	\$50,268	\$57,195	\$6,927	\$52,620	\$72,720	\$18,180	\$6,060
442073	GANADO TELEPHONE CO	\$96,012	\$116,757	\$20,745	\$103,488	\$113,244	\$28,311	\$9,437
442076	GTE SOUTHWEST INC-TX	\$90,012	\$110,757	\$20,745	\$103,488 \$0	\$113,244	\$20,311	\$9,437
442080	GUADALUPE VALLEY TEL	\$626,232	\$578,009	(\$48,223)	\$567,816	\$598,572	\$149,643	\$49,881
442083	UTC OF TEXAS INC	\$020,232		\$0	\$507,610	\$098,372	\$149,643	\$49,881
442084	HILL COUNTRY CO-OP	\$573,696	\$0 \$664,777	\$91,081	\$694,008	\$711,984	\$177,996	\$59,332
442080	ALENCO COMMUNICATION	\$536,292	\$607,133	\$70,841	\$37,800	\$565,788	\$177,996 \$141,447	\$47,149
442090	ETS TEL. CO., INC.	\$9,012	\$32,771	\$23,759	\$346,452	\$87,264	\$21,816	\$7,272
442091	INDUSTRY TEL CO	\$221,280	\$309,383	\$88,103	\$622,620	\$362,916	\$90,729	\$30,243
442093	KERRVILLE TEL CO	\$727,152	\$452,934	(\$274,218)	\$521,652	\$463,296	\$115,824	\$38,608
442101	CENTURYTEL-LK DALLAS	\$1,776,948	\$561,318	(\$1,215,630)	\$182,700	\$723,492	\$180,873	\$60,291
442103	LA WARD TEL EXCHANGE	\$192,888	\$168,517	(\$24,371)	\$134,052	\$175,044	\$43,761	\$14,587
442103	LAKE LIVINGSTON TEL	\$142,860	\$134,125	(\$8,735)	\$140,808	\$173,544	\$33,396	\$11,132
442104	LIPAN TEL CO	\$134,808	\$154,125 \$151,546	\$16,738	\$140,000	\$148,152	\$37,038	\$12,346
442103	LIVINGSTON TEL CO	\$277,848	\$338,391	\$60,543	\$315,000	\$308,100	\$77,025 \$77,025	\$25,675
442109	LUFKIN-CONROE TEL EX	\$0	\$0	\$0	\$0	\$0	\$0	\$0
442112	MID-PLAINS RURAL TEL	\$384.156	\$430.147	\$45.991	\$424,212	\$460.500	\$115,125	\$38,375
442112	CENTEL OF TEXAS	\$384,130	\$430,147	\$45,991	\$424,212	\$460,500	\$115,125	\$30,375 \$0
442114	MUENSTER TEL CORP-TX	\$329,832	\$319,154	(\$10,678)	\$393,792	\$576,900	\$144,225	\$48,075
442110	CENTURYTEL-PORT ARAN	\$535,152	\$338,340	(\$196,812)	\$323,220	\$376,900	\$97,431	\$32,477
442117	PEOPLES TEL COOP -TX	\$408,000	\$415,861	\$7,861	\$705,780	\$718,704	\$179,676	\$59,892
442131	POKA-LAMBRO TEL COOP	\$410,940	\$523,731	\$112,791	\$495,240	\$483,156	\$179,076	\$40,263
442134	RIVIERA TEL CO INC	\$429,456	\$402,855	(\$26,601)	\$365,328	\$419,172	\$120,789	\$34,931
442135	SOUTHWEST TEXAS TEL	\$146,832	\$150,956	\$4,124	\$161,052	\$159,216	\$39,804	\$13,268
442140	CENTURYTEL-SAN MARCO	\$1,966,884	\$610,115	(\$1,356,769)	\$695,028	\$670,200	\$167,550	\$55,850
442141	SANTA ROSA TEL COOP	\$190,356	\$167,982	(\$22,374)	\$220,776	\$250,044	\$62,511	\$20,837
442143	SOUTH PLAINS TEL	\$271,584	\$269,239	(\$2,345)	\$261,180	\$283,980	\$70,995	\$23,665
442147	SUGAR LAND TEL CO	\$0	\$0	(ψ2,543) \$0	\$0	\$0	\$0	\$0
442150	TATUM TEL CO	\$110,988	\$97,868	(\$13,120)	\$104,148	\$120,252	\$30,063	\$10,021
442151	TAYLOR TEL CO-OP INC	\$385,848	\$320,735	(\$65,113)	\$327,000	\$310,968	\$77,742	\$25,914
442153	TEXAS-ALLTEL, INC.	\$454,932	\$456,475	\$1,543	\$450,072	\$490,188	\$122,547	\$40,849
442154	CONTEL TX DBA GTE TX	\$0	\$0	\$0	\$0	\$0	\$0	\$0
442159	VALLEY TEL CO-OP -TX	\$396,540	\$284,696	(\$111,844)	\$225,024	\$266,712	\$66,678	\$22,226
442166	WEST TEXAS RURAL TEL	\$288,588	\$520,896	\$232,308	\$223,812	\$384,324	\$96,081	\$32,027
442168	WES-TEX TEL CO-OP	\$233,652	\$227,504	(\$6,148)	\$206,244	\$256,788	\$64,197	\$21,399
442170	XIT RURAL TEL CO-OP	\$351,948	\$279,868	(\$72,080)	\$323,448	\$203,880	\$50,970	\$16,990
442262	ENMR TEL COOP-TX	\$31,356	\$16,234	(\$15,122)	\$21,240	\$16,524	\$4,131	\$1,377
	TEXAS (CONT.)	\$5.,550	\$.0, <b>2</b> 04	(+.0,.22)	<del></del>	Ţ.0,0 <u>2</u> ¬	ψ.,.σ1	ψ.,σ,,
445216	SOUTHWESTERN BELL-TX	\$0	\$0	\$0	\$0	\$0	\$0	\$0
449001	W. T. SERVICES, INC	\$0	\$0	\$0	\$0	\$0	\$0	\$0
449002	XIT TELECOM & TECH	\$0	\$0	\$0	\$0	\$0	\$0	\$0
	1		<b>\$</b> 3	<b>4</b> 5	<b>43</b>	<b>43</b>	<b>\$</b> 3	Į.
TOTAL	UTAH	\$4,975,908	\$4,860,155	(\$115,753)	\$5,996,136	\$5,367,252	\$1,341,813	\$447,271
502277	CENTRAL UTAH TEL INC	\$129,276	\$144,759	\$15,483	\$161,268	\$147,828	\$36,957	\$12,319
502278	EMERY TELEPHONE	\$482,484	\$417,116	(\$65,368)	\$618,696	\$510,876	\$127,719	\$42,573
502279	GUNNISON TEL CO	\$127,836	\$111,131	(\$16,705)		\$101,844	\$25,461	\$8,487
	•	. ,	,	(,)	. ,	,	,	,

Table 3.14
Local Switching Support Payment Projections by Study Area

502283 SK 502284 BEI								
502282 MA 502283 SK 502284 BEI	0	1998	1998	1998	1999	2000	2000	2000
502283 SK 502284 BEI	Study Area Name	Projection	Actual	Difference	Total	Total	Quarterly	Monthly
502283 SK 502284 BEI	ANTI TEL CO	¢422.026	¢422.254	(\$E0E)	¢424.020	\$404 GOO	¢04.455	¢40.205
502284 BEI	KYLINE TELECOM	\$133,836 \$103,476	\$133,251	(\$585)	\$131,028	\$124,620	\$31,155 \$26,409	\$10,385
	EEHIVE TELECOM  EEHIVE TEL CO - UT	\$103,176 \$142,008	\$124,211	\$21,035 (\$60,177)	\$122,808 \$188,040	\$105,636	\$26,409 \$14,460	\$8,803 \$4,820
		\$1,372,488	\$81,831 \$1,614,001	, , ,		\$57,840 \$1,666,908		\$138,909
	OUTH CENTRAL UTAH INTAH BASIN TEL	\$382,284		\$241,513 \$203,925	\$1,503,720 \$580,152	. , ,	\$416,727 \$201,342	\$67,114
	LL WEST COMM-UT	\$240,120	\$586,209 \$271,377	\$31,257	\$277,704	\$805,368 \$270,672	\$67,668	\$22,556
	EAR LAKE COMM	\$240,120 \$62,052	\$80,888	\$11,257 \$18,836	\$277,704 \$84,456	\$87,432	\$21,858	\$22,556 \$7,286
	ITIZENS TELECOM-UT	\$1,751,724	\$1,254,000		\$2,159,808		\$332,901	\$110,967
	AVAJO COMMUN-UT	\$48,624	\$1,254,000	(\$497,724)	\$2,159,606	\$1,331,604 \$156,624	\$39,156	\$110,967
	S WEST, INC UT	\$40,024	\$41,381	(\$7,243) \$0	\$51,024	\$150,024	\$39,130	\$13,032
505107 0 8	5 WEST, INC UT	Φ0	ΦU	Φ0	\$0	Φ0	Φ0	\$0
TOTAL VEI	ERMONT	\$4,654,272	\$4,716,883	\$62,611	\$5,208,372	\$4,835,772	\$1,208,943	\$402,981
	RANKLIN TEL CO - VT	\$47,652	\$48,217	\$565	\$45,756	\$46,380	\$11,595	\$3,865
	UDLOW TEL CO	\$242,736	\$277,122	\$34.386	\$309,180	\$298,320	\$74,580	\$24,860
	ORTHFIELD TEL CO	\$284,412	\$351,311	\$66,899	\$381,384	\$402,432	\$100,608	\$33,536
	ERKINSVILLE TEL CO	\$45,180	\$54,499	\$9,319	\$61,800	\$57,888	\$14,472	\$4,824
	HOREHAM TEL CO INC.	\$338,148	\$307,671	(\$30,477)	\$311,304	\$288,984	\$72,246	\$24,082
	OPSHAM TEL CO INC.	\$113,496	\$114,671	\$1,175	\$150,168	\$139,608	\$34,902	\$11,634
	/AITSFIELD/FAYSTON	\$1,919,280	\$1,656,451	(\$262,829)	\$1,349,496	\$1,309,464	\$327,366	\$109,122
	ORTHLAND TEL. CO-VT	\$694,200			\$795,216	. , ,	\$327,366 \$229,857	\$76,619
	EW ENGLAND TEL-VT	\$694,200	\$871,895 \$0	\$177,695 \$0	\$795,216	\$919,428 \$0	\$229,657	\$10,019
	ERMONT TEL. CO-VT			\$65,878	·			
14/332  VEI	LINWONT TEL. CO-VI	\$969,168	\$1,035,046	φ00,678	\$1,804,068	\$1,373,268	\$343,317	\$114,439
TOTAL VIR	IRGIN ISLANDS	\$0	\$0	\$0	\$0	\$0	\$0	\$0
	IRGIN ISLANDS TEL	\$0	\$0	\$0	\$0	\$0	\$0	\$0
	IRGINIA	\$5,032,080	\$4,681,597	(\$350,483)	\$4,366,728	\$4,096,092	\$1,024,023	\$341,341
	MELIA TEL CORP	\$118,848	\$106,831	(\$12,017)	\$125,172	\$120,144	\$30,036	\$10,012
	UGGS ISLAND COOP	\$288,312	\$270,222	(\$18,090)	\$262,944	\$244,368	\$61,092	\$20,364
	URKE'S GARDEN TEL	\$14,520	\$14,032	(\$488)	\$11,712	\$10,968	\$2,742	\$914
	ITIZENS TEL COOP	\$325,500	\$301,237	(\$24,263)	\$281,496	\$301,452	\$75,363	\$25,121
	LIFTON FORGE WAYNES	\$1,030,896	\$1,023,102	(\$7,794)	\$837,000	\$788,508	\$197,127	\$65,709
	ONTEL VA DBA GTE VA	\$0	\$0	\$0	\$0	\$0	\$0	\$0
	ORTH RIVER TEL COOP	\$53,508	\$65,228	\$11,720	\$55,884	\$63,720	\$15,930	\$5,310
	IGHLAND TEL COOP	\$86,268	\$86,201	(\$67)	\$70,836	\$83,400	\$20,850	\$6,950
	T GROVE-WILLIAMSVIL	\$124,356	\$115,005	(\$9,351)	\$82,980	\$101,388	\$25,347	\$8,449
	EW HOPE TEL CO - VA	\$55,392	\$54,293	(\$1,099)	\$41,328	\$53,232	\$13,308	\$4,436
	EMBROKE TEL COOP	\$145,008	\$167,712	\$22,704	\$133,776	\$147,828	\$36,957	\$12,319
I I	EOPLES MUTUAL TEL	\$268,656	\$281,709	\$13,053	\$241,332	\$253,524	\$63,381	\$21,127
	COTT COUNTY COOP	\$353,232	\$349,670	(\$3,562)	\$308,760	\$341,004	\$85,251	\$28,417
	OANOKE & BOTETOURT	\$189,420	\$341,389	\$151,969	\$242,484	\$271,860	\$67,965	\$22,655
	HENANDOAH TEL CO	\$725,244	\$753,152	\$27,908	\$541,980	\$548,916	\$137,229	\$45,743
	IRGINIA TEL CO	\$194,832	\$239,066	\$44,234	\$167,436	\$209,004	\$52,251	\$17,417
	ENTEL OF VIRGINIA	\$0	\$0	\$0	\$0	\$0	\$0	\$0
	TE SOUTH INC VA	\$1,011,900	\$458,250	(\$553,650)	\$908,148	\$494,052	\$123,513	\$41,171
	NITED INTER-MT-VA	\$0	\$0	\$0	\$0	\$0	\$0	\$0
	EW CASTLE TEL. CO.	\$46,188	\$54,498	\$8,310	\$53,460	\$62,724	\$15,681	\$5,227
195040 C 8	& P TEL CO OF VA	\$0	\$0	\$0	\$0	\$0	\$0	\$0
TOTAL WA	/ASHINGTON	\$6,342,084	\$5,850,540	(\$491,544)	\$5,897,460	\$5,845,440	\$1,461,360	\$487,120
	TC OF THE NW-WA	\$0,342,084	\$0,000,040	\$0	\$0	\$0,043,440	\$1,401,300	\$0
	SOTIN TEL - WA	\$91.392	\$101.419	\$10,027	\$111,972	\$113,340	\$28,335	\$9,445
	ENTURYTEL-WASHINGTO	\$0	\$0	\$0	\$0	\$0	\$0	\$0
522408 ICF	ENTURYTEL-COWICHE	\$143,988	\$142,116	(\$1,872)	\$136,524	\$131,904	\$32,976	\$10,992
	LLENSBURG TEL CO	\$1,355,148	\$797,618	(\$557,530)		\$685,620	\$171,405	
522410 CE	TE NORTHWEST INC-WA				\$1.049.544	JU001.020		\$57.135
522410 CE 522412 ELL		\$0			\$1,049,544 \$0			\$57,135 \$0
522410 CE 522412 ELL 522416 GT		\$0 \$10,308	\$0	\$0	\$0	\$0	\$0	\$0
522410 CEI 522412 ELL 522416 GTI 522417 HA	AT ISLAND TEL CO END OREILLE TEL.	\$10,308	\$0 \$0	\$0 (\$10,308)	\$0 \$0	\$0 \$0	\$0 \$0	\$0 \$0
522410 CEI 522412 ELL 522416 GTI 522417 HA 522418 PEI	AT ISLAND TEL CO END OREILLE TEL.	\$10,308 \$204,288	\$0 \$0 \$295,343	\$0 (\$10,308) \$91,055	\$0 \$0 \$238,296	\$0 \$0 \$196,728	\$0 \$0 \$49,182	\$0 \$0 \$16,394
522410 CEI 522412 ELL 522416 GTI 522417 HA 522418 PEI 522419 HO	AT ISLAND TEL CO END OREILLE TEL. OOD CANAL TEL CO	\$10,308 \$204,288 \$225,792	\$0 \$0 \$295,343 \$279,137	\$0 (\$10,308) \$91,055 \$53,345	\$0 \$0 \$238,296 \$260,076	\$0 \$0 \$196,728 \$335,376	\$0 \$0 \$49,182 \$83,844	\$0 \$0 \$16,394 \$27,948
522410 CEI 522412 ELL 522416 GTI 522417 HA 522418 PEI 522419 HO 522423 INL	AT ISLAND TEL CO END OREILLE TEL. OOD CANAL TEL CO ILAND TEL CO -WA	\$10,308 \$204,288 \$225,792 \$401,184	\$0 \$0 \$295,343 \$279,137 \$426,678	\$0 (\$10,308) \$91,055 \$53,345 \$25,494	\$0 \$0 \$238,296 \$260,076 \$401,064	\$0 \$0 \$196,728 \$335,376 \$416,496	\$0 \$0 \$49,182 \$83,844 \$104,124	\$0 \$0 \$16,394 \$27,948 \$34,708
522410 CE 522412 ELL 522416 GT 522417 HA' 522418 PEI 522419 HO 522423 INL 522426 KAI	AT ISLAND TEL CO END OREILLE TEL. OOD CANAL TEL CO ILAND TEL CO -WA ALAMA TEL CO	\$10,308 \$204,288 \$225,792 \$401,184 \$306,252	\$0 \$0 \$295,343 \$279,137 \$426,678 \$315,246	\$0 (\$10,308) \$91,055 \$53,345	\$0 \$0 \$238,296 \$260,076 \$401,064 \$332,664	\$0 \$0 \$196,728 \$335,376	\$0 \$0 \$49,182 \$83,844 \$104,124 \$87,270	\$0 \$0 \$16,394 \$27,948 \$34,708 \$29,090
522410 CEI 522412 ELL 522416 GTI 522417 HA 522418 PEI 522419 HO 522423 INL 522426 KAI 522427 LEV	AT ISLAND TEL CO END OREILLE TEL. OOD CANAL TEL CO ILAND TEL CO -WA	\$10,308 \$204,288 \$225,792 \$401,184	\$0 \$0 \$295,343 \$279,137 \$426,678	\$0 (\$10,308) \$91,055 \$53,345 \$25,494 \$8,994	\$0 \$0 \$238,296 \$260,076 \$401,064	\$0 \$0 \$196,728 \$335,376 \$416,496 \$349,080	\$0 \$0 \$49,182 \$83,844 \$104,124	\$0 \$0 \$16,394 \$27,948 \$34,708
522410 CEI 522412 ELL 522416 GTI 522417 HA' 522418 PEI 522421 INL 522423 INL 522426 KAI 522427 LEV 522430 MC	AT ISLAND TEL CO END OREILLE TEL. OOD CANAL TEL CO JILAND TEL CO -WA ALAMA TEL CO EWIS RIVER TEL CO	\$10,308 \$204,288 \$225,792 \$401,184 \$306,252 \$472,212 \$228,060	\$0 \$0 \$295,343 \$279,137 \$426,678 \$315,246 \$478,204	\$0 (\$10,308) \$91,055 \$53,345 \$25,494 \$8,994 \$5,992 (\$8,703)	\$0 \$0 \$238,296 \$260,076 \$401,064 \$332,664 \$539,544	\$0 \$0 \$196,728 \$335,376 \$416,496 \$349,080 \$549,468	\$0 \$0 \$49,182 \$83,844 \$104,124 \$87,270 \$137,367	\$0 \$0 \$16,394 \$27,948 \$34,708 \$29,090 \$45,789 \$18,116
522410 CEI 522412 ELI 522416 HA 522417 HA 522418 PEI 522419 HO 522423 INL 522426 KAI 522427 LEV 522430 MC	AT ISLAND TEL CO END OREILLE TEL. OOD CANAL TEL CO ILAND TEL CO -WA ALAMA TEL CO EWIS RIVER TEL CO CDANIEL TEL CO	\$10,308 \$204,288 \$225,792 \$401,184 \$306,252 \$472,212	\$0 \$0 \$295,343 \$279,137 \$426,678 \$315,246 \$478,204	\$0 (\$10,308) \$91,055 \$53,345 \$25,494 \$8,994 \$5,992 (\$8,703)	\$0 \$0 \$238,296 \$260,076 \$401,064 \$332,664 \$539,544	\$0 \$0 \$196,728 \$335,376 \$416,496 \$349,080 \$549,468	\$0 \$0 \$49,182 \$83,844 \$104,124 \$87,270 \$137,367	\$0 \$0 \$16,394 \$27,948 \$34,708 \$29,090 \$45,789
522410 CEI 522412 ELL 522416 GTI 522417 HA 522418 PEI 522419 HO 522423 INL 522426 KAI 522427 LEC 522430 MC	AT ISLAND TEL CO END OREILLE TEL. OOD CANAL TEL CO ILAND TEL CO -WA ALAMA TEL CO EWIS RIVER TEL CO CDANIEL TEL CO (ASHINGTON (CONT.)	\$10,308 \$204,288 \$225,792 \$401,184 \$306,252 \$472,212 \$228,060	\$0 \$0 \$295,343 \$279,137 \$426,678 \$315,246 \$478,204 \$219,357	\$0 (\$10,308) \$91,055 \$53,345 \$25,494 \$8,994 \$5,992 (\$8,703) \$47,394 \$14,967	\$0 \$0 \$238,296 \$260,076 \$401,064 \$332,664 \$539,544 \$212,160	\$0 \$0 \$196,728 \$335,376 \$416,496 \$349,080 \$549,468 \$217,392	\$0 \$49,182 \$83,844 \$104,124 \$87,270 \$137,367 \$54,348 \$2,214 \$26,346	\$0 \$16,394 \$27,948 \$34,708 \$29,090 \$45,789 \$18,116
522410 CEI 522412 ELI 522416 HA' 522417 HA' 522418 PEI 522423 INLI 522423 INLI 522426 LEV 522420 MC WA 522431 MA 522431 PIC 522431 PIC 5224431 ST	AT ISLAND TEL CO END OREILLE TEL. OOD CANAL TEL CO JILAND TEL CO -WA ALAMA TEL CO EWIS RIVER TEL CO CDANIEL TEL CO JASHINGTON (CONT.) ASHELL TELECOM INC IONEER TEL CO T JOHN TEL CO	\$10,308 \$204,288 \$225,792 \$401,184 \$306,252 \$472,212 \$228,060 \$117,864 \$88,224 \$100,548	\$0 \$0 \$295,343 \$279,137 \$426,678 \$315,246 \$478,204 \$219,357 \$165,258 \$103,191 \$124,757	\$0 (\$10,308) \$91,055 \$53,345 \$25,494 \$8,994 \$5,992 (\$8,703) \$47,394 \$14,967 \$24,209	\$0 \$238,296 \$260,076 \$401,064 \$332,664 \$539,544 \$212,160 \$85,296 \$91,392 \$127,704	\$0 \$196,728 \$335,376 \$416,496 \$349,080 \$549,468 \$217,392 \$8,856 \$105,384 \$135,228	\$0 \$0 \$49,182 \$83,844 \$104,124 \$87,270 \$137,367 \$54,348 \$2,214 \$26,346 \$33,807	\$0 \$16,394 \$27,948 \$34,708 \$29,090 \$45,789 \$18,116 \$738 \$8,782 \$11,269
522410 CEI 522412 ELI 522416 HA' 522418 PEI 522419 HO 522423 INL 522426 LEI 522427 LEI 522431 MA 522431 MA 522431 PIC 522431 ST 522442 ST 522446 TEI	AT ISLAND TEL CO END OREILLE TEL. OOD CANAL TEL CO JUAND TEL CO -WA ALAMA TEL CO EWIS RIVER TEL CO CDANIEL TEL CO JASHINGTON (CONT.) ASHELL TELECOM INC IONEER TEL CO T JOHN TEL CO ENINO TELEPHONE CO	\$10,308 \$204,288 \$225,792 \$401,184 \$3306,252 \$472,212 \$228,060 \$1117,864 \$88,224 \$100,548 \$339,180	\$0 \$0 \$295,343 \$279,137 \$426,678 \$315,246 \$478,204 \$219,357 \$165,258 \$103,191 \$124,757 \$319,024	\$0 (\$10,308) \$91,055 \$53,345 \$25,494 \$8,994 \$5,992 (\$8,703) \$47,394 \$14,967 \$24,209 (\$20,156)	\$0 \$0 \$238,296 \$260,076 \$401,064 \$332,664 \$539,544 \$212,160 \$85,296 \$91,392 \$127,704 \$311,796	\$0 \$196,728 \$335,376 \$416,496 \$349,080 \$549,468 \$217,392 \$8,856 \$105,384 \$135,228 \$380,784	\$0 \$0 \$49,182 \$83,844 \$104,124 \$87,270 \$137,367 \$54,348 \$26,346 \$33,807 \$95,196	\$0 \$16,394 \$27,948 \$34,708 \$29,090 \$45,789 \$18,116 \$738 \$8,782 \$11,269 \$31,732
522410 CEI 522412 ELI 522416 HA 522417 HA 522418 PEI 522419 HO 522423 INL 522426 KAI 522427 MC 522431 MA 522431 MA 522437 PI 522442 ST 522444 TEI 522447 TOI	AT ISLAND TEL CO END OREILLE TEL. OOD CANAL TEL CO ILAND TEL CO -WA ALAMA TEL CO EWIS RIVER TEL CO CDANIEL TEL CO (ASHINGTON (CONT.) ASHELL TELECOM INC IONEER TEL CO T JOHN TEL CO ENINO TELEPHONE CO DLEDO TELEPHONE CO	\$10,308 \$204,288 \$225,792 \$401,184 \$306,252 \$472,212 \$228,060 \$117,864 \$88,224 \$100,548 \$339,180 \$345,156	\$0 \$295,343 \$279,137 \$426,678 \$315,246 \$478,204 \$219,357 \$165,258 \$103,191 \$124,757 \$319,024 \$367,460	\$0 (\$10,308) \$91,055 \$53,345 \$25,494 \$8,994 \$5,992 (\$8,703) \$47,394 \$14,967 \$24,209 (\$20,156) \$22,304	\$0 \$238,296 \$260,076 \$401,064 \$332,664 \$539,544 \$212,160 \$85,296 \$91,392 \$127,704	\$0 \$196,728 \$335,376 \$416,496 \$349,080 \$549,468 \$217,392 \$8,856 \$105,384 \$135,228 \$380,784 \$453,996	\$0 \$49,182 \$83,844 \$104,124 \$87,270 \$137,367 \$54,348 \$26,346 \$33,807 \$95,196 \$113,499	\$0 \$16,394 \$27,948 \$34,708 \$29,090 \$45,789 \$18,116 \$738 \$8,782 \$11,269 \$31,732 \$37,833
522410 CEI 522412 ELL 522416 GTI 522417 HA 522418 PEI 522419 HO 522423 INL 522426 KAI 522427 MC 522430 MC 522431 MA 522437 PIC 522442 TEI 522446 TEI 522446 TEI 522447 TOI 522449 CO	AT ISLAND TEL CO END OREILLE TEL. OOD CANAL TEL CO ILAND TEL CO	\$10,308 \$204,288 \$225,792 \$401,184 \$306,252 \$472,212 \$228,060 \$117,864 \$88,224 \$100,548 \$339,180 \$345,156	\$0 \$295,343 \$279,137 \$426,678 \$315,246 \$478,204 \$219,357 \$165,258 \$103,191 \$124,757 \$319,024 \$367,460 \$0	\$0 (\$10,308) \$91,055 \$53,345 \$25,494 \$8,994 \$5,992 (\$8,703) \$47,394 \$14,967 \$24,209 (\$20,156) \$22,304 \$0	\$0 \$238,296 \$260,076 \$401,064 \$332,664 \$539,544 \$212,160 \$85,296 \$91,392 \$127,704 \$311,796 \$459,972 \$0	\$0 \$196,728 \$335,376 \$416,496 \$349,080 \$549,468 \$217,392 \$8,856 \$105,384 \$135,228 \$380,784 \$453,996 \$0	\$0 \$49,182 \$83,844 \$104,124 \$87,270 \$137,367 \$54,348 \$2,214 \$26,346 \$33,807 \$95,196 \$113,499 \$0	\$0 \$16,394 \$27,948 \$34,708 \$29,090 \$45,789 \$18,116 \$738 \$8,782 \$11,269 \$31,732 \$37,833 \$0
522410 CEI 522412 ELL 522416 HA 522417 HA 522418 PEI 522423 IKAI 522426 KAI 522427 LEV 522430 MC WA 522431 PIC 522431 PIC 522442 ST 522446 TEI 522447 CO 522451 WE	AT ISLAND TEL CO END OREILLE TEL. OOD CANAL TEL CO JUAND TEL CO	\$10,308 \$204,288 \$225,792 \$401,184 \$306,252 \$472,212 \$228,060 \$117,864 \$88,224 \$100,548 \$339,180 \$345,156 \$0 \$138,156	\$0 \$295,343 \$279,137 \$426,678 \$315,246 \$478,204 \$219,357 \$165,258 \$103,191 \$124,757 \$319,024 \$367,460 \$0 \$228,083	\$0 (\$10,308) \$91,055 \$53,345 \$25,494 \$8,994 \$5,992 (\$8,703) \$47,394 \$14,967 \$24,209 (\$20,156) \$22,304 \$0 \$89,927	\$0 \$238,296 \$260,076 \$401,064 \$332,664 \$539,544 \$212,160 \$85,296 \$91,392 \$127,704 \$311,796 \$459,972 \$0 \$160,812	\$0 \$196,728 \$335,376 \$416,496 \$349,080 \$549,468 \$217,392 \$8,856 \$105,384 \$135,228 \$380,784 \$453,996 \$0 \$264,504	\$0 \$49,182 \$83,844 \$104,124 \$87,270 \$137,367 \$54,348 \$2,214 \$26,346 \$33,807 \$95,196 \$113,499 \$0 \$66,126	\$0 \$16,394 \$27,948 \$34,708 \$29,090 \$45,789 \$18,116 \$738 \$8,782 \$11,269 \$31,732 \$37,833 \$0 \$22,042
522410 CEI 522412 ELI 522416 FI 522417 HA 522418 PEI 522423 INL 522426 LEV 522427 LEV 522430 MC WA 522431 PIC 522441 TOI 522442 ST 522447 TOI 522449 CO 522449 CO 5224451 WE 522452 WH	AT ISLAND TEL CO END OREILLE TEL. OOD CANAL TEL CO JIAND TEL CO -WA ALAMA TEL CO EWIS RIVER TEL CO CDANIEL TEL CO JASHINGTON (CONT.) ASHELL TELECOM INC IONEER TEL CO ENINO TELEPHONE CO OLEDO TELEPHONE CO ONTEL NW DBA GTE-WA JESTERN WAHKIAKUM JHIDBEY TEL CO	\$10,308 \$204,288 \$225,792 \$401,184 \$306,252 \$472,212 \$228,060 \$117,864 \$88,224 \$100,548 \$339,180 \$345,156 \$0 \$138,156 \$1,360,932	\$0 \$0 \$295,343 \$279,137 \$426,678 \$315,246 \$478,204 \$219,357 \$165,258 \$103,191 \$124,757 \$319,024 \$367,460 \$0 \$228,083 \$1,091,286	\$0 (\$10,308) \$91,055 \$53,345 \$25,494 \$8,994 \$5,992 (\$8,703) \$47,394 \$14,967 \$24,209 (\$20,156) \$22,304 \$0 \$89,927 (\$269,646)	\$0 \$238,296 \$260,076 \$401,064 \$332,664 \$539,544 \$212,160 \$85,296 \$91,392 \$127,704 \$311,796 \$459,972 \$0 \$160,812 \$948,516	\$0 \$196,728 \$335,376 \$416,496 \$349,080 \$549,468 \$217,392 \$8,856 \$105,384 \$135,228 \$380,784 \$453,996 \$0 \$264,504 \$1,041,900	\$0 \$49,182 \$83,844 \$104,124 \$87,270 \$137,367 \$54,348 \$2,214 \$26,346 \$33,807 \$95,196 \$113,499 \$0 \$66,126 \$260,475	\$0 \$0 \$16,394 \$27,948 \$34,708 \$29,090 \$45,789 \$18,116 \$738 \$8,782 \$11,269 \$31,732 \$37,833 \$0 \$22,042 \$86,825
522410 CEI 522412 ELI 522416 HA 522418 PEI 522419 HO 522423 INL 522427 LEV 522430 MC 522431 MA 522431 ST 522440 ST 522446 TEI 522447 TOI 522449 CO 5224451 WE 522452 WH 522453 YEI	AT ISLAND TEL CO END OREILLE TEL. OOD CANAL TEL CO JUAND TEL CO	\$10,308 \$204,288 \$225,792 \$401,184 \$306,252 \$472,212 \$228,060 \$117,864 \$88,224 \$100,548 \$339,180 \$345,156 \$0 \$138,156	\$0 \$295,343 \$279,137 \$426,678 \$315,246 \$478,204 \$219,357 \$165,258 \$103,191 \$124,757 \$319,024 \$367,460 \$0 \$228,083	\$0 (\$10,308) \$91,055 \$53,345 \$25,494 \$8,994 \$5,992 (\$8,703) \$47,394 \$14,967 \$24,209 (\$20,156) \$22,304 \$0 \$89,927	\$0 \$238,296 \$260,076 \$401,064 \$332,664 \$539,544 \$212,160 \$85,296 \$91,392 \$127,704 \$311,796 \$459,972 \$0 \$160,812	\$0 \$196,728 \$335,376 \$416,496 \$349,080 \$549,468 \$217,392 \$8,856 \$105,384 \$135,228 \$380,784 \$453,996 \$0 \$264,504	\$0 \$49,182 \$83,844 \$104,124 \$87,270 \$137,367 \$54,348 \$2,214 \$26,346 \$33,807 \$95,196 \$113,499 \$0 \$66,126	\$0 \$16,394 \$27,948 \$34,708 \$29,090 \$45,789 \$18,116 \$738 \$8,782 \$11,269 \$31,732 \$37,833 \$0 \$22,042 \$86,825
522410 CEI 522412 ELI 522416 GTI 522417 HA 522418 PEI 522419 HO 522423 INL 522426 KAI 522427 EX 522430 MC 522431 MA 522437 PIC 522442 TEI 522444 TEI 522447 TOI 522449 CO 522451 WE 522452 WH 522452 YEI 522451 U S	AT ISLAND TEL CO END OREILLE TEL. OOD CANAL TEL CO JIAND TEL CO -WA ALAMA TEL CO EWIS RIVER TEL CO CDANIEL TEL CO JASHINGTON (CONT.) ASHELL TELECOM INC IONEER TEL CO ENINO TELEPHONE CO OLEDO TELEPHONE CO ONTEL NW DBA GTE-WA JESTERN WAHKIAKUM JHIDBEY TEL CO	\$10,308 \$204,288 \$225,792 \$401,184 \$306,252 \$472,212 \$228,060 \$117,864 \$88,224 \$100,548 \$339,180 \$345,156 \$0 \$138,156 \$1,360,932	\$0 \$0 \$295,343 \$279,137 \$426,678 \$315,246 \$478,204 \$219,357 \$165,258 \$103,191 \$124,757 \$319,024 \$367,460 \$0 \$228,083 \$1,091,286	\$0 (\$10,308) \$91,055 \$53,345 \$25,494 \$8,994 \$5,992 (\$8,703) \$47,394 \$14,967 \$24,209 (\$20,156) \$22,304 \$0 \$89,927 (\$269,646)	\$0 \$238,296 \$260,076 \$401,064 \$332,664 \$539,544 \$212,160 \$85,296 \$91,392 \$127,704 \$311,796 \$459,972 \$0 \$160,812 \$948,516	\$0 \$196,728 \$335,376 \$416,496 \$349,080 \$549,468 \$217,392 \$8,856 \$105,384 \$135,228 \$380,784 \$453,996 \$0 \$264,504 \$1,041,900	\$0 \$49,182 \$83,844 \$104,124 \$87,270 \$137,367 \$54,348 \$2,214 \$26,346 \$33,807 \$95,196 \$113,499 \$0 \$66,126 \$260,475	\$0 \$16,394 \$27,948 \$34,708 \$29,090 \$45,789 \$18,116 \$738 \$8,782 \$11,269 \$31,732 \$37,833 \$0 \$22,042 \$86,825 \$38,282
522410 CEI 522412 ELI 522416 GTI 522417 HA 522418 PEI 522419 HO 522423 INL 522426 KAI 522427 LEV 522430 MC 522431 MA 522437 PIC 522444 TEI 522447 TOI 522449 CO 522451 WE 522451 WE 522451 VE 522453 YEI 525161 U S	AT ISLAND TEL CO END OREILLE TEL. OOD CANAL TEL CO JUAND TEL CO - WA ALAMA TEL CO EWIS RIVER TEL CO COANIEL TEL CO (ASHINGTON (CONT.) ASHELL TELECOM INC IONEER TEL CO T JOHN TEL CO ENINO TELEPHONE CO ONTEL NW DBA GTE-WA VESTERN WAHKIAKUM VIHIDBEY TEL CO. ELM TELEPHONE CO ELM TELEPHONE CO ELM TELEPHONE CO	\$10,308 \$204,288 \$225,792 \$401,184 \$306,252 \$472,212 \$228,060 \$117,864 \$88,224 \$100,548 \$339,180 \$345,156 \$0 \$138,156 \$1,360,932 \$413,400 \$0 \$0	\$0 \$0 \$295,343 \$279,137 \$426,678 \$315,246 \$478,204 \$219,357 \$165,258 \$103,191 \$124,757 \$319,024 \$367,460 \$0 \$228,083 \$1,091,286 \$396,363	\$0 (\$10,308) \$91,055 \$53,345 \$25,494 \$8,994 \$5,992 (\$8,703) \$47,394 \$14,967 \$24,209 (\$20,156) \$22,304 \$0 \$89,927 (\$269,646) (\$17,037) \$0 \$0	\$0 \$238,296 \$260,076 \$401,064 \$332,664 \$539,544 \$212,160 \$85,296 \$91,392 \$127,704 \$311,796 \$459,972 \$0 \$160,812 \$948,516 \$430,128	\$0 \$196,728 \$335,376 \$416,496 \$349,080 \$549,486 \$105,384 \$135,228 \$380,784 \$453,996 \$264,504 \$1,041,900 \$459,384	\$0 \$49,182 \$83,844 \$104,124 \$87,270 \$137,367 \$54,348 \$2,214 \$26,346 \$33,807 \$95,196 \$113,499 \$0 \$66,126 \$260,475 \$114,846 \$0 \$0 \$0	\$0 \$16,394 \$27,948 \$34,708 \$29,090 \$45,789 \$18,116 \$738 \$8,782 \$11,269 \$31,732 \$37,833 \$0 \$22,042 \$86,825 \$38,282 \$0
522410 CEI 522412 ELL 522416 GTI 522417 HA 522418 PEI 522419 HO 522423 INL 522426 KAI 522427 EM 522430 MC 522431 MA 522431 MA 522431 FI 522442 TEI 522442 TOI 522449 CO 522451 WE 522452 WH 522453 YEI 522453 YEI 529001 MC	AT ISLAND TEL CO END OREILLE TEL. OOD CANAL TEL CO ILAND TEL CO - WA ALAMA TEL CO EWIS RIVER TEL CO COANIEL TEL CO (COANIEL CO (COANIE	\$10,308 \$204,288 \$225,792 \$401,184 \$306,252 \$472,212 \$228,060 \$117,864 \$88,224 \$100,548 \$339,180 \$345,156 \$0 \$138,156 \$1,360,932 \$413,400 \$0	\$0 \$295,343 \$279,137 \$426,678 \$315,246 \$478,204 \$219,357 \$165,258 \$103,191 \$124,757 \$319,024 \$367,460 \$0 \$228,083 \$1,091,286 \$396,363 \$0	\$0 (\$10,308) \$91,055 \$53,345 \$25,494 \$8,994 \$5,992 (\$8,703) \$47,394 \$14,967 \$24,209 (\$20,156) \$22,304 \$0 \$89,927 (\$269,646) (\$17,037) \$0	\$0 \$238,296 \$260,076 \$401,064 \$332,664 \$539,544 \$212,160 \$85,296 \$91,392 \$127,704 \$311,796 \$459,972 \$0 \$160,812 \$948,516 \$430,128	\$0 \$196,728 \$335,376 \$416,496 \$349,080 \$549,468 \$217,392 \$8,856 \$105,384 \$135,228 \$380,784 \$453,996 \$0 \$264,504 \$1,041,900 \$459,384 \$0	\$0 \$49,182 \$83,844 \$104,124 \$87,270 \$137,367 \$54,348 \$26,346 \$33,807 \$95,196 \$113,499 \$0 \$66,126 \$260,475 \$114,846 \$0	\$0 \$16,394 \$27,948 \$34,708 \$29,090 \$45,789 \$18,116 \$738 \$8,782 \$11,269 \$31,732 \$37,833 \$0 \$22,042 \$86,825 \$38,282 \$0 \$0 \$0
522410 CEI 522412 ELL 522416 FI 522417 HA' 522418 PEI 522419 HO 522423 INL 522426 LEV 522427 LEV 522430 MC WA 522431 PIC 522442 ST 522442 ST 522446 TEI 522447 CO 522449 CO 522451 WE 522452 WH 522453 YEI 522453 YEI 522453 YEI 522453 YEI 5229001 MC	AT ISLAND TEL CO END OREILLE TEL. OOD CANAL TEL CO JILAND TEL CO	\$10,308 \$204,288 \$225,792 \$401,184 \$306,252 \$472,212 \$228,060 \$117,864 \$88,224 \$100,548 \$339,180 \$345,156 \$0 \$138,156 \$1,360,932 \$413,400 \$0 \$0 \$0	\$0 \$295,343 \$279,137 \$426,678 \$315,246 \$478,204 \$219,357 \$165,258 \$103,191 \$124,757 \$319,024 \$367,460 \$0 \$228,083 \$1,091,286 \$396,363 \$0 \$0	\$0 (\$10,308) \$91,055 \$53,345 \$25,494 \$8,994 \$5,992 (\$8,703) \$47,394 \$14,967 \$24,209 (\$20,156) \$22,304 \$0 \$89,927 (\$269,646) (\$17,037) \$0 \$0 \$0	\$0 \$238,296 \$260,076 \$401,064 \$332,664 \$539,544 \$212,160 \$85,296 \$91,392 \$127,704 \$311,796 \$459,972 \$0 \$160,812 \$948,516 \$430,128 \$0 \$0	\$0 \$196,728 \$335,376 \$416,496 \$349,080 \$549,468 \$217,392 \$8,856 \$105,384 \$135,228 \$380,784 \$453,996 \$0 \$264,504 \$1,041,900 \$459,384 \$0 \$0	\$0 \$49,182 \$83,844 \$104,124 \$87,270 \$137,367 \$54,348 \$2,214 \$26,346 \$33,807 \$95,196 \$113,499 \$0 \$66,126 \$260,475 \$114,846 \$0 \$0 \$0	\$0 \$16,394 \$27,948 \$34,708 \$29,090 \$45,789 \$18,116 \$738 \$8,782 \$11,269 \$31,732 \$37,833 \$0 \$22,042 \$86,825 \$38,282
522410 CEI 522412 ELI 522416 FI 522417 HA 522418 PEI 522419 HO 522423 INL 522426 LEI 522430 MC WA 522437 PIC 522442 ST 522446 TEI 522447 TOI 522449 WE 522449 WE 522451 WE 522451 WE 522451 U S 525161 U S 529001 MC 529002 MC 529003 YAI	AT ISLAND TEL CO END OREILLE TEL. OOD CANAL TEL CO JUAND TEL CO	\$10,308 \$204,288 \$225,792 \$401,184 \$306,252 \$472,212 \$228,060 \$117,864 \$88,224 \$100,548 \$339,180 \$345,156 \$1,360,932 \$413,400 \$0 \$0 \$0	\$0 \$295,343 \$279,137 \$426,678 \$315,246 \$478,204 \$219,357 \$165,258 \$103,191 \$124,757 \$319,024 \$367,460 \$0 \$228,083 \$1,091,286 \$396,363 \$0 \$0 \$0	\$0 (\$10,308) \$91,055 \$53,345 \$25,494 \$8,994 \$5,992 (\$8,703) \$47,394 \$14,967 \$24,209 (\$20,156) \$22,304 \$0 \$89,927 (\$26,646) (\$17,037) \$0 \$0 \$0 \$0	\$0 \$238,296 \$260,076 \$401,064 \$332,664 \$539,544 \$212,160 \$85,296 \$91,392 \$127,704 \$311,796 \$459,972 \$0 \$160,812 \$948,516 \$430,128 \$0 \$0 \$0	\$0 \$196,728 \$335,376 \$416,496 \$349,080 \$549,468 \$217,392 \$8,856 \$105,384 \$135,228 \$380,784 \$453,996 \$0 \$264,504 \$1,041,900 \$459,384 \$0 \$0 \$0 \$0	\$0 \$49,182 \$83,844 \$104,124 \$87,270 \$137,367 \$54,348 \$26,346 \$33,807 \$95,196 \$113,499 \$0 \$66,126 \$260,475 \$114,846 \$0 \$0 \$0 \$0 \$0 \$0 \$0 \$0 \$0 \$0 \$0 \$0 \$0	\$0 \$0 \$16,394 \$27,948 \$34,708 \$29,090 \$45,789 \$18,116 \$738 \$8,782 \$11,269 \$31,732 \$37,833 \$0 \$22,042 \$86,825 \$38,282 \$0 \$0 \$0 \$0 \$0 \$0 \$0 \$0 \$0 \$0 \$0 \$0 \$0
522410 CEI 522412 ELI 522416 GTI 522417 HA 522418 PEI 522419 HO 522423 INL 522426 LEI 522427 PIC 522430 MC 522431 MA 522437 PIC 522444 TEI 522447 TOI 522449 CO 522451 WH 522451 WH 522451 VIII 5229001 MC 529002 MC 529003 VIII 529004 WE	AT ISLAND TEL CO END OREILLE TEL. OOD CANAL TEL CO JUAND TEL CO	\$10,308 \$204,288 \$225,792 \$401,184 \$306,252 \$472,212 \$228,060 \$117,864 \$88,224 \$100,548 \$339,180 \$345,156 \$0 \$138,156 \$1,360,932 \$413,400 \$0 \$0 \$0 \$0 \$0 \$0 \$0 \$0 \$0 \$0 \$0 \$0 \$	\$0 \$295,343 \$279,137 \$426,678 \$315,246 \$478,204 \$219,357 \$165,258 \$103,191 \$124,757 \$319,024 \$367,460 \$0 \$228,083 \$1,091,286 \$396,363 \$0 \$0 \$0 \$0 \$0 \$0 \$0 \$0 \$0 \$0 \$0 \$0 \$0	\$0 (\$10,308) \$91,055 \$53,345 \$25,494 \$8,994 \$5,992 (\$8,703) \$47,394 \$14,967 \$24,209 (\$20,156) \$22,304 \$0 \$89,927 (\$269,646) (\$17,037) \$0 \$0 \$0 \$0 \$0 \$0 \$0 \$0 \$0 \$0 \$0 \$0 \$0	\$0 \$238,296 \$260,076 \$401,064 \$332,664 \$539,544 \$212,160 \$85,296 \$91,392 \$127,704 \$311,796 \$459,972 \$0 \$160,812 \$948,516 \$430,128 \$0 \$0 \$0 \$0 \$0	\$0 \$196,728 \$335,376 \$416,496 \$349,080 \$549,468 \$217,392 \$8,856 \$105,384 \$135,228 \$380,784 \$453,996 \$0 \$264,504 \$1,041,900 \$459,384 \$0 \$0 \$0 \$0 \$0 \$0 \$0 \$0 \$0 \$0 \$0 \$0 \$0	\$0 \$49,182 \$83,844 \$104,124 \$87,270 \$137,367 \$54,348 \$2,214 \$26,346 \$33,807 \$95,196 \$113,499 \$0 \$66,126 \$260,475 \$114,846 \$0 \$0 \$0 \$0 \$0 \$0 \$0 \$0 \$0 \$0 \$0 \$0 \$0	\$0 \$16,394 \$27,948 \$34,708 \$29,090 \$45,789 \$18,116 \$738 \$8,782 \$11,269 \$31,732 \$37,833 \$0 \$22,042 \$86,825 \$38,282 \$0 \$0 \$0 \$0 \$0
522410 CEI 522412 ELI 522416 FI 522417 HA' 522418 PEI 522419 HO 522423 INLI 522426 LEV 522427 LEV 522430 MC WA 522437 PIC 522442 ST 522446 TEI 522447 CO 522449 CO 522451 WE 522452 WH 522452 WH 522453 YEI 522453 YEI 522453 YEI 522450 MC	AT ISLAND TEL CO END OREILLE TEL. OOD CANAL TEL CO JUAND TEL CO - WA ALAMA TEL CO EWIS RIVER TEL CO COANIEL TEL CO JUANDINIO (CONT.) ASHELL TELECOM INC IONEER TEL CO T JOHN TEL CO ENINO TELEPHONE CO OLEDO TELEPHONE CO ONTEL NW DBA GTE-WA JUENTE CO ELM TELEPHONE CO SWEST, INC WA COANIEL CELLULAR TEL AKIMA MSA LTD	\$10,308 \$204,288 \$225,792 \$401,184 \$306,252 \$472,212 \$228,060 \$117,864 \$88,224 \$100,548 \$339,180 \$345,156 \$0 \$138,156 \$1,360,932 \$413,400 \$0 \$0 \$0	\$0 \$0 \$295,343 \$279,137 \$426,678 \$315,246 \$478,204 \$219,357 \$165,258 \$103,191 \$124,757 \$319,024 \$367,460 \$0 \$228,083 \$1,091,286 \$396,363 \$0 \$0 \$0 \$0	\$0 (\$10,308) \$91,055 \$53,345 \$25,494 \$8,994 \$5,992 (\$8,703) \$47,394 \$14,967 \$24,209 (\$20,156) \$22,304 \$0 \$89,927 (\$269,646) (\$17,037) \$0 \$0 \$0	\$0 \$0 \$238,296 \$260,076 \$401,064 \$332,664 \$539,544 \$212,160 \$85,296 \$91,392 \$127,704 \$311,796 \$459,972 \$0 \$160,812 \$948,516 \$430,128 \$0 \$0 \$0 \$0	\$0 \$196,728 \$335,376 \$416,496 \$349,080 \$549,468 \$217,392 \$8,856 \$105,384 \$135,228 \$380,784 \$453,996 \$0 \$264,504 \$1,041,900 \$459,384 \$0 \$0 \$0 \$0 \$0	\$0 \$49,182 \$83,844 \$104,124 \$87,270 \$137,367 \$54,348 \$2,214 \$26,346 \$33,807 \$95,196 \$113,499 \$0 \$66,126 \$260,475 \$114,846 \$0 \$0 \$0 \$0 \$0 \$0	\$0 \$0 \$16,394 \$27,948 \$34,708 \$29,090 \$45,789 \$18,116 \$738 \$8,782 \$11,269 \$31,732 \$37,833 \$0 \$22,042 \$86,825 \$38,282 \$0 \$0 \$0 \$0 \$0 \$0

Table 3.14
Local Switching Support Payment Projections by Study Area

Study Area	Charles Arras Nama	1998	1998	1998	1999	2000	2000	2000
ID Code	Study Area Name	Projection	Actual	Difference	Total	Total	Quarterly	Monthly
200257	SPRUCE KNOB SENECA	\$79,212	\$73,445	(\$5,767)	\$71,916	\$73,248	\$18,312	\$6,104
200258	BRIDGES/WAR TELECOM	\$145,668	\$149,182	\$3,514	\$132,144	\$135,840	\$33,960	\$11,320
200259	HARDY TELECOM	\$106,188	\$209,361	\$103,173	\$286,524	\$387,636	\$96,909	\$32,303
200267	ARMSTRONG TEL. CO.	\$231,792	\$273,142	\$41,350	\$274,452	\$289,140	\$72,285	\$24,095
200271	CITIZENS-MT. STATE	\$968,820	\$1,048,173	\$79,353	\$1,255,896	\$1,110,096	\$277,524	\$92,508
200277	WEST SIDE TEL-WV	\$245,772	\$198,884	(\$46,888)	\$172,992	\$183,924	\$45,981	\$15,327
204338 204339	CUC DBA CITIZENS WVA CUC DBA CITIZENS WVA	\$961,140	\$1,140,151	\$179,011	\$1,246,620	\$1,206,096	\$301,524 \$0	\$100,508
204339	C & P TEL CO OF WV	\$0 \$0	\$0 \$0	\$0 \$0	\$0 \$0	\$0 \$0	\$0 \$0	\$0 \$0
203030	OUT TEE OO OF WV	ΨΟ	ΨΟ	ΨΟ	ΨΟ	ΨΟ	ΨΟ	ΨΟ
TOTAL	WISCONSIN	\$23,763,792	\$22,644,525	(\$1,119,267)	\$22,547,160	\$22,103,028	\$5,525,757	\$1,841,919
330841	CENTURYTEL-MW-WI	\$619,044	\$540,070	(\$78,974)	\$592,896	\$601,284	\$150,321	\$50,107
330842	AMERY TELCOM, INC.	\$386,436	\$362,163	(\$24,273)	\$342,720	\$341,988	\$85,497	\$28,499
330843	AMHERST TEL CO BADGER TELECOM, INC.	\$190,968	\$208,604	\$17,636	\$177,384	\$204,972	\$51,243	\$17,081
330844 330846	BALDWIN TELECOM	\$222,576 \$326,628	\$136,396 \$326,262	(\$86,180) (\$366)	\$149,292 \$311,712	\$160,224 \$320,220	\$40,056 \$80,055	\$13,352 \$26,685
330847	BELMONT TEL CO	\$65,316	\$60,924	(\$4,392)	\$58,788	\$57,864	\$14,466	\$4,822
330848	BERGEN TEL CO	\$38,196	\$36,741	(\$1,455)	\$32,712	\$31,368	\$7,842	\$2,614
330849	BLACK EARTH TEL CO	\$68,304	\$72,090	\$3,786	\$67,080	\$69,780	\$17,445	\$5,815
330850	BLOOMER TEL CO	\$164,328	\$170,918	\$6,590	\$163,656	\$165,312	\$41,328	\$13,776
330851	BONDUEL TEL CO	\$77,772	\$70,508	(\$7,264)	\$70,896	\$68,040	\$17,010	\$5,670
330855	BRUCE TEL CO, INC	\$45,840	\$29,426	(\$16,414)	\$41,640	\$26,760	\$6,690	\$2,230
330856	BURLINGTON B&W	\$316,344	\$361,030	\$44,686	\$287,340	\$342,384	\$85,596	\$28,532
330857 330859	CENTURYTEL-MW-WI CENTRAL STATE TEL CO	\$60,336 \$176,460	\$36,864 \$380,133	(\$23,472) \$103,672	\$42,528 \$196,068	\$31,416 \$330,016	\$7,854 \$50,070	\$2,618 \$19,993
330859	CHEQUAMEGON TEL COOP	\$176,460 \$610,356	\$280,132 \$609,906	\$103,672 (\$450)	\$196,068 \$541,800	\$239,916 \$679,056	\$59,979 \$169,764	\$19,993 \$56,588
330861	CHIBARDUN TEL COOP	\$318,624	\$331,409	\$12,785	\$301,500	\$310,932	\$77,733	\$25,911
330863	CITIZENS TEL COOP-WI	\$135,132	\$143,149	\$8,017	\$133,548	\$135,672	\$33,918	\$11,306
330865	CLEAR LAKE TEL CO-WI	\$110,364	\$118,542	\$8,178	\$112,920	\$117,924	\$29,481	\$9,827
330866	COCHRANE COOP TEL CO	\$111,000	\$107,866	(\$3,134)	\$103,176	\$105,036	\$26,259	\$8,753
330868	COON VALLEY FARMERS	\$126,240	\$128,366	\$2,126	\$114,960	\$124,068	\$31,017	\$10,339
330870	CRANDON TEL CO	\$177,456	\$63,694	(\$113,762)	\$210,972	\$225,252	\$56,313	\$18,771
330872	CUBA CITY EXCHANGE	\$140,736	\$134,486	(\$6,250)	\$135,504	\$130,860	\$32,715	\$10,905
330875 330877	DICKEYVILLE TEL CORP CENTURYTEL-FAIRWATER	\$84,828 \$119,664	\$81,124 \$69,653	(\$3,704) (\$50,011)	\$78,636 \$72,780	\$80,220 \$95,280	\$20,055 \$23,820	\$6,685 \$7,940
330877	FARMERS INDEPENDENT	\$253,968	\$238,955	(\$15,013)	\$232,584	\$231,240	\$57,810	\$19,270
330880	FARMERS TEL CO - WI	\$325,512	\$322,791	(\$2,721)	\$299,160	\$300,456	\$75,114	\$25,038
330881	MID-PLAINS TEL CO	\$1,243,536	\$1,270,015	\$26,479	\$950,076	\$918,216	\$229,554	\$76,518
330884	CENTURYTEL-FORESTVIL	\$106,632	\$93,391	(\$13,241)	\$94,944	\$106,116	\$26,529	\$8,843
330886	GTE NORTH INC WI	\$0	\$0	\$0	\$0	\$0	\$0	\$0
330889	HAGER TELECOM INC.	\$189,084	\$171,836	(\$17,248)	\$164,172	\$167,568	\$41,892	\$13,964
330891	HEADWATERS TEL CO	\$207,900	\$213,555	\$5,655	\$222,312	\$231,996	\$57,999	\$19,333
330892 330895	HILLSBORO TEL CO CENTURYTEL-WISCONSIN	\$88,896 \$0	\$93,108 \$0	\$4,212 \$0	\$85,776 \$0	\$88,284 \$0	\$22,071 \$0	\$7,357 \$0
330896	LAKEFIELD TEL CO	\$86,856	\$91,666	\$4,810	\$84,336	\$88,224	\$22,056	\$7,352
330898	CENTURY-LARSEN-RDFLD	\$162,204	\$152,220	(\$9,984)	\$164,628	\$165,444	\$41,361	\$13,787
330899	LA VALLE TEL COOP	\$105,024	\$102,257	(\$2,767)	\$94,188	\$97,296	\$24,324	\$8,108
330900	LEMONWEIR VALLEY TEL	\$192,396	\$184,721	(\$7,675)	\$181,980	\$173,892	\$43,473	\$14,491
330902	LUCK TEL CO	\$184,560	\$173,698	(\$10,862)	\$166,200	\$167,160	\$41,790	\$13,930
330905	MANAWA TEL CO	\$109,008	\$119,459	\$10,451	\$107,016	\$115,776	\$28,944	\$9,648
330908 330909	MARQUETTE-ADAMS COOP MIDWAY TEL CO	\$255,408 \$197,652	\$294,901 \$223,154	\$39,493 \$25,502	\$291,264 \$254,952	\$328,188 \$279,588	\$82,047 \$69,897	\$27,349 \$23,299
330909	MILLTOWN MUTUAL TEL	\$197,032 \$136,152	\$121,235	(\$14,917)	\$119,748	\$279,566 \$119,088	\$29,772	\$9,924
330912	FRONTIER-MONDOVI	\$92,196	\$100,331	\$8,135	\$106,356	\$100,332	\$25,083	\$8,361
	WISCONSIN (CONT.)	, , , , , ,	*,	+ - ,	*,		, .,	,
330913	CENTURY-MONROE CNTY	\$690,084	\$468,703	(\$221,381)	\$499,236	\$479,376	\$119,844	\$39,948
330914	EASTCOAST TELECOM	\$235,968	\$228,360	(\$7,608)	\$216,264	\$207,060	\$51,765	\$17,255
330915	MOSINEE TEL CO	\$228,816	\$229,265	\$449	\$222,300	\$226,860	\$56,715	\$18,905
330916 330917	MOUNT HOREB TEL CO	\$196,740	\$205,567	\$8,827	\$216,192	\$183,624	\$45,906	\$15,302
330917 330918	MT VERNON TEL CO NELSON TEL COOP	\$340,308 \$233,844	\$422,680 \$237,967	\$82,372 \$4,123	\$315,480 \$220,512	\$239,028 \$227,580	\$59,757 \$56,895	\$19,919 \$18,965
330910	NIAGARA TEL CO	\$366,264	\$329,704	(\$36,560)	\$330,156	\$327,420	\$81,855	\$16,965 \$27,285
330922	CENTURYTEL-MW-WI/NW	\$0	\$0	\$0	\$0	\$0	\$0	\$0
330924	CENTURYTEL-MW-KENDAL	\$34,164	\$0	(\$34,164)	\$357,540	\$0	\$0	\$0
330925	BAYLAND TEL CO	\$91,236	\$100,214	\$8,978	\$94,392	\$97,956	\$24,489	\$8,163
330930	GRANTLAND TELECOM	\$207,948	\$280,182	\$72,234	\$251,244	\$259,836	\$64,959	\$21,653
330931	CENTURYTEL-SO WI	\$282,252	\$379,832	\$97,580	\$101,700	\$403,812	\$100,953	\$33,651
330934	CENTURYTEL-MW-WI	\$500,964 \$116,064	\$405,899	(\$95,065)	\$479,220	\$442,068	\$110,517 \$26,415	\$36,839
330936 330937	INDIANHEAD TEL CO PRICE COUNTY TEL CO	\$116,064 \$221,124	\$82,876 \$195,524	(\$33,188) (\$25,600)	\$209,400 \$193,896	\$105,660 \$232,800	\$26,415 \$58,200	\$8,805 \$19,400
330937	NORTHEAST TEL CO	\$253,368	\$253,972	(\$25,600) \$604	\$235,008	\$232,800	\$58,200 \$58,497	\$19,400 \$19,499
330940	RHINELANDER TEL CO	\$712,980	\$926,516	\$213,536	\$809,376	\$840,936	\$210,234	\$70,078
330941	RIB LAKE TEL CO	\$59,232	\$124,992	\$65,760	\$127,056	\$132,360	\$33,090	\$11,030
330942	RICHLAND-GRANT COOP	\$179,820	\$188,203	\$8,383	\$168,540	\$185,028	\$46,257	\$15,419
330943	RIVERSIDE TELECOM	\$165,684	\$267,400	\$101,716	\$217,248	\$296,304	\$74,076	\$24,692
330944	FRONTIER-ST. CROIX	\$472,740	\$533,104	\$60,364	\$501,492	\$475,476	\$118,869	\$39,623
330945	SCANDINAVIA TEL CO	\$142,548 \$133,734	\$133,208	(\$9,340)	\$129,444 \$115,384	\$127,764	\$31,941	\$10,647 \$10,577
330946 330949	SHARON TEL CO SIREN TEL CO, INC	\$122,724 \$157,536	\$127,099 \$150,301	\$4,375 (\$7,235)	\$115,284 \$155,640	\$126,924 \$146,700	\$31,731 \$36,675	\$10,577 \$12,225
330949	CENTURY TEL-NW WI	\$1,384,680	\$1,222,813	(\$161,867)	\$1,475,712	\$1,341,684	\$335,421	\$111,807
330951	SOMERSET TEL CO	\$220,692	\$227,224	\$6,532	\$186,228	\$232,236	\$58,059	\$19,353
			-					

Table 3.14 Local Switching Support Payment Projections by Study Area

Study Area		1998	1998	1998	1999	2000	2000	2000
ID Code	Study Area Name	Projection	Actual	Difference	Total	Total	Quarterly	Monthly
	·							•
330952	SE TEL OF WISCONSIN	\$314,376	\$632,643	\$318,267	\$527,004	\$415,548	\$103,887	\$34,629
330953	SPRING VALLEY TEL CO	\$76,080	\$83,540	\$7,460	\$76,428	\$89,760	\$22,440	\$7,480
330954	STOCKBRIDGE & SHERWD	\$121,788	\$179,932	\$58,144	\$176,436	\$127,272	\$31,818	\$10,606
330955	STATE LONG DISTANCE	\$425,784	\$414,195	(\$11,589)	\$392,892	\$364,788	\$91,197	\$30,399
330956	CENTURY-NORTHERN WI	\$1,792,896	\$826,421	(\$966,475)	\$991,236	\$944,100	\$236,025	\$78,675
330958	TENNEY TEL CO	\$64,752	\$87,095	\$22,343	\$86,724	\$100,320	\$25,080	\$8,360
330959	CENTURYTEL-MW-WI	\$110,184	\$95,233	(\$14,951)	\$98,532	\$91,332	\$22,833	\$7,611
330960	TRI-COUNTY TEL COOP	\$225,888	\$218,336	(\$7,552)	\$161,088	\$206,136	\$51,534	\$17,178
330962	UNION TEL CO	\$232,524	\$235,679	\$3,155	\$218,016	\$229,596	\$57,399	\$19,133
330963	UTELCO, INC	\$832,812	\$788,361	(\$44,451)	\$910,656	\$868,428	\$217,107	\$72,369
330964	FRONTIER-WISCONSIN	\$853,128	\$508,661	(\$344,467)	\$614,916	\$508,656	\$127,164	\$42,388
330966	VERNON TEL COOP	\$318,528	\$321,797	\$3,269	\$287,916	\$302,112	\$75,528	\$25,176
330967	FRONTIER OF VIROQUA	\$179,616	\$192,248	\$12,632	\$180,816	\$192,204	\$48,051	\$16,017
330968	WAUNAKEE TEL CO	\$339,336	\$366,863	\$27,527	\$434,448	\$276,528	\$69,132	\$23,044
330970	CENTURYTEL-MW-WI	\$307,980	\$322,838	\$14,858	\$299,160	\$299,856	\$74,964	\$24,988
330971	W. WISCONSIN TELCOM	\$418,128	\$395,515	(\$22,613)	\$369,924	\$372,708	\$93,177	\$31,059
330973	WITTENBERG TEL CO	\$124,452	\$102,205	(\$22,247)	\$103,788	\$91,044	\$22,761	\$7,587
330974	WOOD COUNTY TEL CO	\$777,828	\$703,742	(\$74,086)	\$828,420	\$705,468	\$176,367	\$58,789
335220	WISCONSIN BELL	\$0	\$0	\$0	\$0	\$0	\$0	\$0
339001	CTC TELECOM, INC.	\$0	\$0	\$0	\$0	\$0	\$0	\$0
TOTAL	WYOMING	\$4,923,144	\$5,172,113	\$248,969	\$4,745,868	\$5,583,684	\$1,395,921	\$465,307
511595	UTC OF THE WEST-WY	\$773,772	\$792,220	\$18,448	\$800,820	\$774,384	\$193,596	\$64,532
512251	RANGE TEL COOP - WY	\$1,222,452	\$980,426	(\$242,026)	\$1,360,740	\$1,548,564	\$387,141	\$129,047
512289	CHUGWATER TEL CO	\$81,456	\$83,399	\$1,943	\$79,392	\$87,468	\$21,867	\$7,289
512290	ALL WEST COMMWY	\$41,400	\$53,666	\$12,266	\$56,988	\$50,904	\$12,726	\$4,242
512291	DUBOIS TEL EXCHANGE	\$291,684	\$309,699	\$18,015	\$294,984	\$317,220	\$79,305	\$26,435
512295	SILVER STAR TEL-WY	\$114,312	\$156,724	\$42,412	\$138,780	\$157,548	\$39,387	\$13,129
512296	TRI COUNTY TEL ASSN	\$137,808	\$154,556	\$16,748	\$137,808	\$10,452	\$2,613	\$871
512297	UNION TELEPHONE CO	\$1,624,584	\$2,268,954	\$644,370	\$1,502,832	\$2,239,836	\$559,959	\$186,653
512299	CENTURYTEL OF WY.	\$635,676	\$372,469	(\$263,207)	\$373,524	\$397,308	\$99,327	\$33,109
515108	U S WEST, INC WY	\$0	\$0	\$0	\$0	\$0	\$0	\$0
TOTAL	INDUSTRY	\$398,844,274	\$388,324,213	(\$10,520,061)	\$383,125,407	\$390,832,680	\$97,708,170	\$32,569,390

Table 3.15
Total High Cost Support Payment Projections by Study Area

Study Area		1998	1999	2000	2000	2000	2000	2000
ID Code	Study Area Name	Total	Total	Total	1st Quarter	2nd Quarter	3rd Quarter	4th Quarter
		****	***	*** ***	***********	******	******	
TOTAL	ALABAMA	\$38,623,510	\$37,487,364	\$36,338,565	\$8,621,781	\$8,968,926	\$9,373,929	\$9,373,929
250281	CONTEL AL DBA GTE AL	\$3,176,162	\$4,156,152	\$3,132,975	\$440,136	\$793,095	\$949,872	\$949,872
250282	BLOUNTSVILLE TEL CO	\$960,202	\$879,804	\$980,592	\$245,148	\$245,148	\$245,148	\$245,148
250283	BRINDLEE MOUNTAIN	\$694,439	\$678,492	\$704,304	\$176,076	\$176,076	\$176,076	\$176,076
250284	BUTLER TEL CO	\$2,015,256	\$2,147,370	\$1,473,120	\$368,280	\$368,280	\$368,280	\$368,280
250285	CASTLEBERRY TEL CO	\$120,729	\$118,296	\$134,136	\$33,534	\$33,534	\$33,534	\$33,534
250286	NATIONAL OF ALABAMA	\$255,280	\$270,216	\$273,948	\$68,487	\$68,487	\$68,487	\$68,487
250290	FARMERS TEL COOP -AL	\$1,924,508	\$1,620,564	\$2,153,976	\$538,494	\$538,494	\$538,494	\$538,494
250293	GTE SOUTH INC AL	\$8,918,950	\$6,818,904	\$6,128,646	\$1,667,844	\$1,662,030	\$1,399,386	\$1,399,386
250295	GRACEBA TOTAL COMM	\$434,311	\$328,968	\$378,516	\$94,629	\$94,629	\$94,629	\$94,629
250298	GULF TEL CO - AL	\$3,831,213	\$3,636,252	\$2,931,804	\$477,516	\$477,516	\$988,386	\$988,386
250299	HAYNEVILLE TEL CO	\$425,528	\$607,764	\$638,736	\$159,684	\$159,684	\$159,684	\$159,684
250300	HOPPER TEL. CO INC	\$1,356,956	\$1,439,520	\$1,550,724	\$387,681	\$387,681	\$387,681	\$387,681
250301	FRONTIER-LAMAR CNTY	\$257,408	\$263,232	\$266,472	\$66,618	\$66,618	\$66,618	\$66,618
250302	ALLTEL ALABAMA	\$3,745,876	\$3,722,814	\$3,901,836	\$975,459	\$975,459	\$975,459	\$975,459
250304	MILLRY TEL CO	\$1,812,341	\$1,943,424	\$1,924,740	\$481,185	\$481,185	\$481,185	\$481,185
250305	MON-CRE TEL COOP	\$754,513	\$742,920	\$816,408	\$204,102	\$204,102	\$204,102	\$204,102
250306	FRONTIER COMMAL	\$459,083	\$398,592	\$542,196	\$135,549	\$135,549	\$135,549	\$135,549
250307	MOUNDVILLE TEL CO	\$157,091	\$152,232	\$156,576	\$39,144	\$39,144	\$39,144	\$39,144
250308	NEW HOPE TEL COOP	\$477,210	\$467,280	\$442,284	\$110,571	\$110,571	\$110,571	\$110,571
250311	OAKMAN TEL CO (TDS)	\$269,913	\$282,432	\$299,760	\$74,940	\$74,940	\$74,940	\$74,940
250312	OTELCO TELEPHONE LLC	\$459,137	\$434,100	\$454,548	\$113,637	\$113,637	\$113,637	\$113,637
250314	PEOPLES TEL CO	\$2,534,727	\$3,215,664	\$3,253,140	\$813,285	\$813,285	\$813,285	\$813,285
250315	PINE BELT TEL CO	\$921,168	\$810,372	\$797,388	\$199,347	\$199,347	\$199,347	\$199,347
250316	RAGLAND TEL CO	\$514,343	\$495,420	\$627,744	\$156,936	\$156,936	\$156,936	\$156,936
250317	ROANOKE TEL CO	\$507,513	\$495,264	\$472,872	\$118,218	\$118,218	\$118,218	\$118,218
250318	FRONTIER COMM-SOUTH	\$1,196,623	\$931,152	\$1,456,836	\$364,209	\$364,209	\$364,209	\$364,209
250322	UNION SPRINGS TEL CO	\$443,033	\$430,164	\$444,288	\$111,072	\$111,072	\$111,072	\$111,072
255181	SO CENTRAL BELL-AL	\$0	\$0	\$0	\$0	\$0	\$0	\$0
						*		
TOTAL	ALASKA	\$60,404,979	\$68,432,631	\$71,239,776	\$17,809,944	\$17,809,944	\$17,809,944	\$17,809,944
613000	ALASKA COMM. SYS-ATU	\$0	\$0	\$0	\$0	\$0	\$0	\$0
613001	ARCTIC SLOPE TEL	\$1,745,389	\$1,607,184	\$1,909,164	\$477,291	\$477,291	\$477,291	\$477,291
613002	BETTLES TEL CO INC	\$98,824	\$150,276	\$128,604	\$32,151	\$32,151	\$32,151	\$32,151
613003	BRISTOL BAY TEL COOP	\$923,275	\$993,192	\$1,077,936	\$269,484	\$269,484	\$269,484	\$269,484
613004	BUSH-TELL INC.	\$823,013	\$805,128	\$793,188	\$198,297	\$198,297	\$198,297	\$198,297
613005	CIRCLE UTILITIES	\$30,046	\$24,444	\$24,468	\$6,117	\$6,117	\$6,117	\$6,117
613006	COPPER VALLEY TEL	\$3,665,287	\$4,355,904	\$4,811,808	\$1,202,952	\$1,202,952	\$1,202,952	\$1,202,952
613007	CORDOVA TEL COOP	\$605,624	\$638,712	\$722,568	\$180,642	\$180,642	\$180,642	\$180,642
613008	PTI COMMALASKA	\$2,750,589	\$3,788,910	\$4,590,468	\$1,147,617	\$1,147,617	\$1,147,617	\$1,147,617
613009	GTE ALASKA INC.	\$677,100	\$738,276	\$734,484	\$183,621	\$183,621	\$183,621	\$183,621
613010	GLACIER STATE TEL CO	\$14,995,440	\$16,208,352	\$15,811,476	\$3,952,869	\$3,952,869	\$3,952,869	\$3,952,869
613011	INTERIOR TEL CO INC	\$2,941,773	\$4,239,279	\$4,126,224	\$1,031,556	\$1,031,556	\$1,031,556	\$1,031,556
613012	JUNEAU & DOUGLAS TEL	\$489,109	\$1,146,204	\$1,114,320	\$278,580	\$278,580	\$278,580	\$278,580
613013	KETCHIKAN PUBLIC UT	\$1,463,224	\$1,260,456	\$1,817,292	\$454,323	\$454,323	\$454,323	\$454,323
613015	MATANUSKA TEL ASSOC	\$17,627,539	\$18,817,224	\$19,691,976	\$4,922,994	\$4,922,994	\$4,922,994	\$4,922,994
613016	MUKLUK TEL CO INC	\$1,035,247	\$1,194,069	\$1,326,024	\$331,506	\$331,506	\$331,506	\$331,506
613017	ALASKA TEL CO	\$800,447	\$1,151,556	\$1,497,912	\$374,478	\$374,478	\$374,478	\$374,478
613018	NUSHAGAK TEL COOP	\$814,553	\$789,984	\$868,500	\$217,125	\$217,125	\$217,125	\$217,125
613019	OTZ TEL COOPERATIVE	\$1,632,603	\$1,747,572	\$1,822,320	\$455,580	\$455,580	\$455,580	\$455,580
613020	SITKA TELEPHONE CO	\$2,982,802	\$4,276,245	\$4,016,208	\$1,004,052	\$1,004,052	\$1,004,052	\$1,004,052
613022	TEL UTIL OF ALASKA	\$335,231	\$427,296	\$354,120	\$88,530	\$88,530	\$88,530	\$88,530
613023	UNITED UTILITIES INC	\$3,125,275	\$3,224,916	\$3,118,176	\$779,544	\$779,544	\$779,544	\$779,544
613025	YUKON TEL CO INC	\$459,749	\$501,060	\$461,256	\$115,314	\$115,314	\$115,314	\$115,314
613026	NORTH COUNTRY TEL CO	\$56,068	\$46,200	\$46,092	\$11,523	\$11,523	\$11,523	\$11,523
613028	SUMMIT TEL & TEL -AK	\$326,772	\$300,192	\$375,192	\$93,798	\$93,798	\$93,798	\$93,798
TOTAL	AMEDICAN CAMCA	60	00	ØE04.000	¢4.47.77.4	¢4 47 77 4	¢4 47 77 4	¢4.47.77.4
TOTAL 673000	AMERICAN SAMOA TELECOMM	\$0 \$0	\$0 \$0	\$591,096 \$591,096	\$147,774 \$147,774	\$147,774 \$147,774	\$147,774 \$147,774	\$147,774 \$147,774
673900	AMERICAN SAMOA TELECOMM	\$0	\$0	\$591,096	\$147,774	\$147,774	\$147,774	\$147,774
TOTAL	ARIZONA	\$31,759,359	\$31,538,571	\$33,339,498	\$8,194,623	\$8,272,257	\$8,436,309	\$8,436,309
452169	SAN CARLOS APACHE	\$80,656	\$31,538,571	\$1,110,762	\$8,194,623	\$8,272,257	\$357,246	\$357,246
452169	ARIZONA TELEPHONE CO	\$80,656	\$1,600,152	\$1,110,762	\$382,587	\$220,983	\$357,246 \$382,587	\$357,246 \$382,587
452171	CITIZENS UTILITIES	\$1,320,264 \$5,793,221	\$1,600,152 \$5,164,248	\$4,640,964	\$382,587 \$1,160,241	\$382,587 \$1,160,241	\$382,587 \$1,160,241	\$382,587 \$1,160,241
452172	TOHONO O'ODHAM UTIL.	\$5,793,221 \$861,269	\$660,072	\$1,239,132	\$309,783	\$309,783	\$309,783	\$309,783
452173	SOUTHWESTERN TEL CO	\$861,269 \$712,780	\$964,212	\$1,239,132	\$309,783 \$205,386	\$309,783 \$234,969	\$309,783 \$252,495	\$309,783 \$252,495
452174	CENTURYTEL SW-AZ	\$491,176	\$573,144	\$605,724		\$234,969 \$151,431	\$252,495 \$151,431	
452175	VALLEY TEL COOP-AZ	\$491,176 \$2,792,839	\$573,144 \$2,679,408	\$3,265,980	\$151,431 \$816,495	\$151,431	\$151,431 \$816,495	\$151,431 \$816,495
452176	GILA RIVER TELECOM.	\$1,737,145	\$2,090,931	\$2,073,960	\$518,490	\$518,490	\$518,490	\$518,490
452179	ACCIPITER COMM.	\$1,737,145	\$2,090,931	\$2,073,960 \$601,695	\$143,526	\$518,490 \$145,881	\$518,490 \$156,144	\$518,490 \$156,144
452191	FORT MOJAVE TEL, INC	\$597,959	\$637,530	\$555,360	\$143,526 \$138,840	\$138,840	\$138,840	\$138,840
452226	MIDVALE-AZ	\$365,278	\$352,860	\$603,732	\$150,933	\$150,933	\$150,933	\$150,933
402220	ARIZONA (CONT.)	ψ303,276	ψυυΖ,000	φυυσ,1 32	ψ100,833	ψ100,833	ψ100,833	ψ100,933
452302	CONTEL CALIF - AZ	\$1,406,512	\$850,176	\$1,335,852	\$333,963	\$333,963	\$333,963	\$333,963
452302	TABLE TOP TEL CO	\$1,232,910	\$1,127,796	\$1,686,564	\$421,641	\$421,641	\$421,641	\$421,641
453334	CITIZENS-ARIZONA	\$5,638,400	\$6,978,540	\$7,238,808	\$1,809,702	\$1,809,702	\$1,809,702	\$1,809,702
454449	NAVAJO COMMUN-AZ	\$5,438,541	\$5,054,268	\$5,905,272	\$1,476,318	\$1,476,318	\$1,476,318	\$1,476,318
455101	U S WEST, INC AZ	\$3,087,043	\$1,667,100	\$5,905,272	\$1,470,318	\$1,470,318	\$1,470,318	\$1,470,318
.55.01		\$5,007,0 <del>1</del> 3	ψ.,οοι,100	ΨΟ	Ψ	ΨΟ	ΨΟ	ΨΟ
TOTAL	ARKANSAS	\$68,521,453	\$74,456,433	\$69,469,818	\$17,153,676	\$17,220,516	\$17,547,813	\$17,547,813
	ALLTEL ARKANSAS INC	\$14,496,273	\$15,054,996	\$14,678,904	\$3,669,726	\$3,669,726	\$3,669,726	\$3,669,726
		, , ,	,,	. ,,	,	,	, ,	, , , , , , , , , , , , ,

Table 3.15
Total High Cost Support Payment Projections by Study Area

Study Area		1998	1999	2000	2000	2000	2000	2000
ID Code	Study Area Name	Total	Total	Total	1st Quarter	2nd Quarter	3rd Quarter	4th Quarter
							4	
401692	ARKANSAS TEL CO	\$626,210	\$843,924	\$950,724	\$234,264	\$234,264	\$241,098	\$241,098
401697	CENTRAL ARKANSAS TEL	\$585,543	\$560,652	\$639,024	\$159,756	\$159,756	\$159,756	\$159,756
401698	CLEVELAND COUNTY TEL	\$647,651	\$834,909	\$819,324	\$204,831	\$204,831	\$204,831	\$204,831
401699 401702	DECATUR TEL CO INC	\$175,500	\$224,187	\$212,922	\$52,935	\$52,935	\$53,526	\$53,526
-	SOUTH ARKANSAS TEL	\$640,230	\$851,271	\$916,488	\$229,122	\$229,122	\$229,122	\$229,122
401704 401705	LAVACA TEL CO-AR	\$165,589	\$156,924	\$167,148	\$41,787 \$2,530,854	\$41,787	\$41,787	\$41,787 \$2,564,160
401703	CENTURYTEL- ARKANSAS MADISON COUNTY TEL	\$8,852,955 \$657,815	\$10,012,392 \$855,996	\$10,192,857 \$752,148	\$188,037	\$2,533,683 \$188,037	\$2,564,160 \$188,037	\$188,037
401709	MAGAZINE TEL CO	\$138,161	\$133,320	\$132,660	\$33,165	\$33,165	\$33,165	\$33,165
401710	CENTURYTEL-MTN HOME	\$4,088,461	\$4,736,232	\$5,411,055	\$1,299,687	\$1,332,252	\$1,389,558	\$1,389,558
401711	MOUNTAIN VIEW TEL CO	\$619,807	\$692,028	\$650.484	\$1,299,067	\$162,621	\$1,369,536 \$162.621	\$1,369,536
401713	NORTH ARKANSAS TEL	\$4,198,069	\$4,612,560	\$4,581,900	\$1,145,475	\$1,145,475	\$1,145,475	\$1,145,475
401718	PRAIRIE GROVE TEL CO	\$632,656	\$665,076	\$568,632	\$142,158	\$142,158	\$142,158	\$142,158
401720	CENTURYTEL-REDFIELD	\$558,760	\$658,170	\$588,054	\$137,196	\$137,196	\$156,831	\$156,831
401721	RICE BELT TEL CO	\$186,841	\$157,020	\$155,160	\$38,790	\$38,790	\$38,790	\$38,790
401722	E RITTER TEL CO	\$497,062	\$520,620	\$527,724	\$131,931	\$131,931	\$131,931	\$131,931
401724	SW ARKANSAS TEL COOP	\$2,485,546	\$2,458,044	\$2,362,956	\$590,739	\$590,739	\$590,739	\$590,739
401726	TRI-COUNTY TEL CO-AR	\$1,686,399	\$1,771,428	\$1,986,864	\$496,716	\$496,716	\$496,716	\$496,716
401727	CENTURYTEL-SOUTH AR	\$961,034	\$1,194,240	\$1,038,057	\$257,310	\$258,363	\$261,192	\$261,192
401729	WALNUT HILL TEL CO	\$3,894,428	\$3,793,032	\$4,232,820	\$1,058,205	\$1,058,205	\$1,058,205	\$1,058,205
401730	CONTEL AR DBA GTE AR	\$5,773,748	\$7,702,236	\$3,197,976	\$799,494	\$799,494	\$799,494	\$799,494
401733	YELCOT TEL CO INC	\$1,068,315	\$1,051,668	\$1,159,212	\$289,803	\$289,803	\$289,803	\$289,803
401734	YELL COUNTY TEL CO	\$1,056,663	\$1,384,656	\$1,544,028	\$386,007	\$386,007	\$386,007	\$386,007
401790	CONTEL KS DBA GTE AR	\$385,370	\$355,764	\$635,340	\$158,835	\$158,835	\$158,835	\$158,835
402080	GTE SOUTHWEST INC-AR	\$8,076,149	\$9,194,220	\$8,025,294	\$1,908,501	\$1,908,501	\$2,104,146	\$2,104,146
403031	SCOTT COUNTY TEL CO	\$246,169	\$254,808	\$241,740	\$60,435	\$60,435	\$60,435	\$60,435
405211	SOUTHWESTERN BELL-AR	\$5,120,049	\$3,726,060	\$3,100,323	\$745,296	\$775,689	\$789,669	\$789,669
TOTAL	CALIFORNIA	\$51,093,426	\$50,642,805	\$49,278,426	\$12,317,403	\$12,197,733	\$12,381,645	\$12,381,645
542301	CALAVERAS TEL CO	\$1,366,644	\$1,224,060	\$1,391,568	\$347,892	\$347,892	\$347,892	\$347,892
542302	CONTEL OF CALIFORNIA	\$2,555,488	\$55,140	\$0	\$0	\$0	\$0	\$0
542308	CITIZENS UTIL OF CA	\$6,169,673	\$9,117,492	\$9,062,268	\$2,265,567	\$2,265,567	\$2,265,567	\$2,265,567
542311	CAL-ORE TELEPHONE CO	\$1,294,848	\$1,360,152	\$1,025,784	\$256,446	\$256,446	\$256,446	\$256,446
542313	DUCOR TELEPHONE CO	\$659,265	\$894,252	\$1,027,140	\$256,785	\$256,785	\$256,785	\$256,785
542315	EVANS TEL CO.	\$1,946,087	\$1,803,504	\$1,554,756	\$388,689	\$388,689	\$388,689	\$388,689
542318	FORESTHILL TEL CO.	\$1,117,806	\$939,144	\$1,095,372	\$273,843	\$273,843	\$273,843	\$273,843
542319	GTC OF CALIFORNIA	\$0	\$0	\$0	\$0	\$0	\$0	\$0
542321	HAPPY VALLEY TEL CO	\$1,674,063	\$1,811,604	\$1,850,595	\$455,874	\$464,907	\$464,907	\$464,907
542322	HORNITOS TEL CO	\$545,855	\$619,044	\$564,480	\$141,120	\$141,120	\$141,120	\$141,120
542323 542324	WINTERHAVEN TEL. CO. KERMAN TELEPHONE CO	\$728,537 \$744,253	\$706,905 \$810,108	\$719,745 \$867,360	\$177,432 \$216,840	\$180,771 \$216,840	\$180,771 \$216,840	\$180,771 \$216,840
542324	THE PONDEROSA TEL CO	\$5,892,753	\$5,513,436	\$6,070,320	\$1,517,580	\$1,517,580	\$1,517,580	\$1,517,580
542334	ROSEVILLE TEL CO	\$7,754,665	\$5,716,560	\$6,070,320	\$1,551,039	\$1,418,997	\$1,602,909	\$1,602,909
542338	SIERRA TELEPHONE CO	\$5,799,297	\$5,838,336	\$5,531,340	\$1,382,835	\$1,382,835	\$1,382,835	\$1,382,835
542339	THE SISKIYOU TEL CO	\$3,217,110	\$2,909,112	\$3,005,412	\$751,353	\$751,353	\$751,353	\$751,353
542343	THE VOLCANO TEL CO	\$3,416,188	\$3,895,464	\$3,723,456	\$930,864	\$930,864	\$930,864	\$930,864
542344	WEST COAST TEL OF CA	\$1,854,524	\$2,067,540	\$960.216	\$240,054	\$240.054	\$240,054	\$240,054
542346	PINNACLES TEL CO	\$293,615	\$320,640	\$344,964	\$86,241	\$86,241	\$86,241	\$86,241
543402	CITIZENS GOLDN STATE	\$2,065,528	\$2,627,916	\$2,418,468	\$604,617	\$604,617	\$604,617	\$604,617
544342	CITIZENS TUOLUMNE	\$1,997,228	\$2,412,396	\$1,889,328	\$472,332	\$472,332	\$472,332	\$472,332
545170	PACIFIC BELL	\$0	\$0	\$0	\$0	\$0	\$0	\$0
			·			·	·	
TOTAL	COLORADO	\$45,382,625	\$44,084,331	\$44,238,894	\$11,170,056	\$10,899,360	\$11,084,739	\$11,084,739
461835	SUNFLOWER TEL - CO	\$207,810	\$340,260	\$303,546	\$73,818	\$73,818	\$77,955	\$77,955
462178	AGATE TEL CO	\$52,547	\$41,592	\$43,668	\$10,917	\$10,917	\$10,917	\$10,917
462181	BIJOU TEL COOP ASSOC	\$164,841	\$159,672	\$283,674	\$69,681	\$71,331	\$71,331	\$71,331
462182	BLANCA TEL CO	\$663,252	\$681,372	\$729,576	\$182,394	\$182,394	\$182,394	\$182,394
462184	DELTA COUNTY TEL CO	\$1,561,713	\$2,115,954	\$2,027,616	\$506,904	\$506,904	\$506,904	\$506,904
462185	CENTURYTEL OF EAGLE	\$27,838,265	\$27,065,736	\$27,153,252	\$6,788,313	\$6,788,313	\$6,788,313	\$6,788,313
462186	EASTERN SLOPE RURAL	\$951,338	\$932,010	\$1,022,244	\$255,561	\$255,561	\$255,561	\$255,561
462187	EL PASO COUNTY TEL	\$228,519	\$267,804	\$297,060	\$74,265	\$74,265	\$74,265	\$74,265
462188	FARMERS TEL CO - CO	\$319,251	\$335,820	\$361,188	\$90,297	\$90,297	\$90,297	\$90,297
462190	HAXTUN TEL CO	\$486,859	\$554,988	\$742,092	\$185,523	\$185,523	\$185,523	\$185,523
460400	COLORADO (CONT.)	¢400.004	¢206.000	¢44.4.60.4	\$103,656	\$400 CEC	¢100.050	\$400 CEC
462192 462193	BIG SANDY TELECOM NUCLA-NATURITA TEL	\$422,884 \$478,802	\$386,028 \$525,648	\$414,624 \$521,808	\$103,656 \$130,452	\$103,656 \$130,452	\$103,656 \$130,452	\$103,656 \$130,452
462193	NUNN TEL CO	\$478,802 \$277,621	\$525,648 \$318,507	\$521,808 \$349,140	\$130,452 \$87,285	\$130,452	\$130,452 \$87,285	\$130,452 \$87,285
462194	SOUTH PARK TEL. CO.	\$277,621	\$287,316	\$349,140 \$331,779	\$75,507	\$85,290	\$85,491	\$85,491
462196	PEETZ COOP TEL CO	\$279,557 \$156,555	\$149,676	\$143,580	\$35,895	\$35,895	\$35,895	\$35,895
462197	PHILLIPS COUNTY TEL	\$215,936	\$210,948	\$209,160	\$52,290	\$52,290	\$52,290	\$52,290
462198	PINE DRIVE TEL CO	\$90,443	\$98,460	\$98,724	\$24,681	\$24,681	\$24,681	\$24,681
462199	PLAINS COOP TEL ASSN	\$914,783	\$1,103,664	\$1,149,336	\$287,334	\$287,334	\$287,334	\$287,334
462201	RICO TEL CO	\$76,122	\$63,000	\$57,900	\$14,475	\$14,475	\$14,475	\$14,475
462202	ROGGEN TEL COOP CO	\$301,412	\$289,776	\$286,560	\$71,640	\$71,640	\$71,640	\$71,640
462203	RYE TELEPHONE CO	\$898,698	\$1,024,416	\$1,320,522	\$328,584	\$328,584	\$331,677	\$331,677
462204	COLUMBINE ACQ CORP	\$607,386	\$908,931	\$833,961	\$200,010	\$211,317	\$211,317	\$211,317
462206	STONEHAM COOP TEL CO	\$47,387	\$36,516	\$35,796	\$8,949	\$8,949	\$8,949	\$8,949
462207	STRASBURG TEL CO	\$447,746	\$532,641	\$539,136	\$134,784	\$134,784	\$134,784	\$134,784
462208	CENTURYTEL-COLORADO	\$3,003,270	\$3,286,728	\$3,278,388	\$813,525	\$813,525	\$825,669	\$825,669
462209	WIGGINS TEL ASSOC	\$487,790	\$358,068	\$405,708	\$101,427	\$101,427	\$101,427	\$101,427
462210	WILLARD TEL CO	\$46,373	\$35,172	\$34,104	\$8,526	\$8,526	\$8,526	\$8,526

Table 3.15
Total High Cost Support Payment Projections by Study Area

Study Area		1998	1999	2000	2000	2000	2000	2000
ID Code	Study Area Name	Total	Total	Total	1st Quarter	2nd Quarter	3rd Quarter	4th Quarter
465102	U S WEST, INC CO	\$4,155,464	\$1,973,628	\$1,264,752	\$453,363	\$159,927	\$325,731	\$325,731
TOTAL	CONNECTICUT	\$1,209,123	\$924,456	\$885,756	\$221,439	\$221,439	\$221,439	\$221,439
132454	THE WOODBURY TEL CO	\$1,209,123	\$924,456	\$885,756	\$221,439	\$221,439	\$221,439	\$221,439
135200	SOUTHERN NEW ENGLAND	\$0	\$0	\$0	\$0	\$0	\$0	\$0
TOTAL	DEL AMADE	<b>.</b>	<b>#</b> 0	r.o.	<b>*</b> 0	<b>#</b> 0	<b>#</b> 0	<b>#</b> 0
TOTAL	DELAWARE	\$0 \$0	\$0	\$0	\$0 \$0	\$0 \$0	\$0 \$0	\$0 \$0
565010	DIAMOND STATE TEL	\$0	\$0	\$0	\$0	\$0	\$0	\$0
TOTAL	DISTRICT OF COLUMBIA	\$0	\$0	\$0	\$0	\$0	\$0	\$0
575020	C & P TEL CO OF WASH	\$0	\$0 \$0	\$0	\$0	\$0	\$0 \$0	\$0
373020	CAF ILL COOL WASH	ΨΟ	ΨΟ	ΨΟ	ΨΟ	ΨΟ	ΨΟ	ψ0
TOTAL	FLORIDA	\$21,737,296	\$18,702,492	\$19,659,420	\$4,914,855	\$4,914,855	\$4,914,855	\$4,914,855
210291	GTC, INC.	\$854,880	\$638,436	\$692,400	\$173,100	\$173,100	\$173.100	\$173,100
210318	FRONTIER COMM-SOUTH	\$330,866	\$361,284	\$612,420	\$153,105	\$153,105	\$153,105	\$153,105
210328	GTE FLORIDA INC.	\$440,114	\$0	\$0	\$0	\$0	\$0	\$0
210329	GTC, INC.	\$1,091,553	\$1,067,760	\$596,244	\$149,061	\$149,061	\$149,061	\$149,061
210330	VISTA-UNITED TELCOM	\$4,422,310	\$4,378,116	\$6,168,192	\$1,542,048	\$1,542,048	\$1,542,048	\$1,542,048
210331	ITS TELECOMM. SYS.	\$1,408,578	\$1,478,628	\$1,498,368	\$374,592	\$374,592	\$374,592	\$374,592
210335	NORTHEAST FLORIDA	\$1,823,159	\$1,795,344	\$1,803,252	\$450,813	\$450,813	\$450,813	\$450,813
210336	ALLTEL FLORIDA INC.	\$4,903,261	\$4,639,368	\$4,471,692	\$1,117,923	\$1,117,923	\$1,117,923	\$1,117,923
210338	QUINCY TEL CO-FL DIV	\$1,171,945	\$1,346,652	\$1,537,152	\$384,288	\$384,288	\$384,288	\$384,288
210339	GTC, INC.	\$4,252,032	\$2,996,904	\$2,279,700	\$569,925	\$569,925	\$569,925	\$569,925
210341	SPRINT-FLORIDA, INC.	\$0	\$0	\$0	\$0	\$0	\$0	\$0
215191	SOUTHERN BELL-FL	\$1,038,600	\$0	\$0	\$0	\$0	\$0	\$0
TOTAL	GEORGIA	\$72,651,716	\$67,701,897	\$73,461,015	\$18,124,077	\$18,348,132	\$18,494,403	\$18,494,403
220324	VALLEY TEL CO	\$423,960	\$416,784	\$405,672	\$101,418	\$101,418	\$101,418	\$101,418
220338	QUINCY TEL CO-GA DIV	\$205,048	\$207,810	\$222,852	\$55,713	\$55,713	\$55,713	\$55,713
220344	ALMA TEL CO	\$1,369,393	\$1,591,956	\$1,564,008	\$391,002	\$391,002	\$391,002	\$391,002
220346	BLUE RIDGE TEL CO	\$537,688	\$532,164	\$573,300	\$143,325	\$143,325	\$143,325	\$143,325
220347	BRANTLEY TEL CO	\$1,386,054	\$1,488,960	\$1,472,436	\$368,109	\$368,109	\$368,109	\$368,109
220348	BULLOCH COUNTY RURAL	\$1,659,348	\$1,423,560	\$1,550,820	\$387,705	\$387,705	\$387,705	\$387,705
220351	CAMDEN TEL & TEL CO	\$1,996,796	\$1,402,140	\$1,241,568	\$310,392	\$310,392	\$310,392	\$310,392
220354	CHICKAMAUGA TEL CORP	\$394,375	\$268,224	\$276,864	\$69,216	\$69,216	\$69,216	\$69,216
220355	CITIZENS TEL CO - GA	\$1,454,225	\$1,515,732	\$1,637,688	\$409,422	\$409,422	\$409,422	\$409,422
220356	COASTAL UTILITIES	\$4,641,809	\$3,844,464	\$3,920,208	\$980,052	\$980,052	\$980,052	\$980,052
220357	ALLTEL GEORGIA INC.	\$7,529,667	\$8,226,405	\$8,589,090	\$2,115,444	\$2,157,882	\$2,157,882	\$2,157,882
220358	DARIEN TEL CO	\$1,941,535	\$1,795,980	\$1,900,656	\$475,164	\$475,164	\$475,164	\$475,164
220360 220362	ELLIJAY TEL CO	\$2,958,629	\$3,036,576	\$3,438,420	\$859,605	\$859,605	\$859,605	\$859,605
220362	FRONTIER-FAIRMOUNT GEORGIA TEL CORP	\$434,354 \$593,150	\$481,536 \$521,904	\$435,696 \$590,076	\$108,924	\$108,924	\$108,924	\$108,924 \$147,519
220365	GLENWOOD TEL CO	\$100,701	\$100,128	\$111,984	\$147,519 \$27,996	\$147,519 \$27,996	\$147,519 \$27,996	\$27,996
220368	HART TEL CO	\$2,079,774	\$1,843,392	\$2,327,124	\$581,781	\$581,781	\$581,781	\$581,781
220369	COMSOUTH TELECOMM	\$1,387,281	\$1,689,552	\$1,613,808	\$403,452	\$403,452	\$403,452	\$403,452
220303	INTERSTATE TEL CO	\$1,075,568	\$1,076,640	\$1,104,048	\$276,012	\$276,012	\$276,012	\$276,012
220375	NELSON-BALL GROUND	\$483,548	\$448,020	\$476.772	\$119,193	\$119,193	\$119,193	\$119,193
220376	PEMBROKE TEL CO	\$1,136,694	\$975,996	\$1,105,032	\$276,258	\$276,258	\$276,258	\$276,258
220377	PINELAND TEL COOP	\$1,592,401	\$1,780,512	\$1,858,452	\$464,613	\$464,613	\$464,613	\$464,613
220378	PLANTERS RURAL COOP	\$1,495,180	\$1,776,480	\$1,801,464	\$450,366	\$450,366	\$450,366	\$450,366
220379	PLANT TEL. CO.	\$2,628,488	\$2,517,216	\$2,957,988	\$739,497	\$739,497	\$739,497	\$739,497
220380	PROGRESSIVE RURAL	\$416.577	\$441.936	\$442,476	\$110.619	\$110,619	\$110.619	\$110,619
220381	PUBLIC SERVICE TEL	\$4,340,071	\$4,546,440	\$5,041,005	\$1,157,958	\$1,196,835	\$1,343,106	\$1,343,106
220382	RINGGOLD TEL CO	\$711,517	\$679,992	\$1,182,012	\$188,448	\$331,188	\$331,188	\$331,188
	GEORGIA (CONT.)							
220386	STANDARD TEL CO	\$9,137,406	\$9,922,536	\$13,913,544	\$3,478,386	\$3,478,386	\$3,478,386	\$3,478,386
220387	FRONTIER OF GEORGIA	\$985,047	\$834,660	\$830,592	\$207,648	\$207,648	\$207,648	\$207,648
220389	TRENTON TEL CO	\$496,269	\$500,148	\$487,884	\$121,971	\$121,971	\$121,971	\$121,971
220392	WAVERLY HALL TEL CO	\$487,171	\$532,572	\$594,420	\$148,605	\$148,605	\$148,605	\$148,605
220394	WILKES TEL & ELC CO	\$1,195,844	\$1,265,412	\$1,334,724	\$333,681	\$333,681	\$333,681	\$333,681
220395	ACCUCOMM TELECOMM.	\$411,443	\$373,608	\$387,240	\$96,810	\$96,810	\$96,810	\$96,810
223036	GEORGIA ALLTEL TELCO	\$4,006,824	\$4,789,458	\$5,375,880	\$1,343,970	\$1,343,970	\$1,343,970	\$1,343,970
223037	ALLTEL GEORGIA COMM.	\$2,874,713	\$2,970,396	\$2,695,212	\$673,803	\$673,803	\$673,803	\$673,803
225192	SOUTHERN BELL-GA	\$8,083,170	\$1,882,608	\$0	\$0	\$0	\$0	\$0
TOTAL	CHAM	¢4 000 00=	<b>#0.050.00</b>	\$0.00F.00C	P040 450	<b>#040 450</b>	<b>#040 450</b>	0040 450
TOTAL	GUAM	\$1,036,397	\$2,352,984	\$3,265,800	\$816,450	\$816,450	\$816,450	\$816,450
663800	GUAM TEL. AUTH.	\$1,036,397	\$2,352,984	\$3,265,800	\$816,450	\$816,450	\$816,450	\$816,450
TOTAL	HAWAII	\$1,347,560	\$875,568	\$1,323,060	\$330,765	\$330,765	\$330,765	\$330,765
623021	SANDWICH ISLES COMM.	\$1,347,560	\$576,156	\$1,323,060	\$330,765	\$330,765	\$330,765	\$330,765
623100	GTE HAWAIIAN TEL. CO	\$714,366	\$299,412	\$1,323,000	\$330,763	\$330,763	\$330,763	\$330,763 \$0
320.00		ψ114,500	Ψ200, τι2	ΨΟ	Ψ	ΨΟ	ΨΟ	φυ
TOTAL	IDAHO	\$28,359,910	\$29,436,642	\$28,934,832	\$7,233,708	\$7,233,708	\$7,233,708	\$7,233,708
472213	ALBION TEL CO INC	\$1,345,882	\$1,662,840	\$2,089,272	\$522,318	\$522,318	\$522,318	\$522,318
472215	CAMBRIDGE TEL CO	\$639,425	\$736,800	\$766,608	\$191,652	\$191,652	\$191,652	\$191,652
472218	CUSTER TEL COOP	\$526,543	\$569,904	\$761,868	\$190,467	\$190,467	\$190,467	\$190,467
472220	FILER MUTUAL TEL -ID	\$236,648	\$221,136	\$269,016	\$67,254	\$67,254	\$67,254	\$67,254
472221	FARMERS MUTUAL TEL	\$298,244	\$295,908	\$288,372	\$72,093	\$72,093	\$72,093	\$72,093
472222	FREMONT TELCOM	\$1,336,310	\$1,873,554	\$2,062,056	\$515,514	\$515,514	\$515,514	\$515,514
472223	CENTURY-GEM STATE-ID	\$716,580	\$744,906	\$847,140	\$211,785	\$211,785	\$211,785	\$211,785
	CENTURYTEL OF IDAHO	\$2,265,645	\$2,411,892	\$2,376,756	\$594,189	\$594,189	\$594,189	\$594,189
	• • • • • • • • • • • • • • • • • • • •	. ,,	. , .,	. ,	,		,	,, . 50

Table 3.15
Total High Cost Support Payment Projections by Study Area

Study Area		1998	1999	2000	2000	2000	2000	2000
ID Code	Study Area Name	Total	Total	Total	1st Quarter	2nd Quarter	3rd Quarter	4th Quarter
472226	MIDVALE TEL EXCH INC	\$901,895	\$968,280	\$1,144,428	\$286,107	\$286,107	\$286,107	\$286,107
472227	MUD LAKE TEL COOP	\$345,614	\$222,048	\$260,268	\$65,067	\$65,067	\$65,067	\$65,067
472230	POTLATCH TEL CO INC	\$398,701	\$446,712	\$433,080	\$108,270	\$108,270	\$108,270	\$108,270
472231	PROJECT MUTUAL TEL	\$672,594	\$670,908	\$743,760	\$185,940	\$185,940	\$185,940	\$185,940
472232	DIRECT COMM-ROCKLAND	\$720,216	\$916,548	\$853,044	\$213,261	\$213,261	\$213,261	\$213,261
472233	RURAL TEL CO - ID	\$470,212	\$484,416	\$544,344	\$136,086	\$136,086	\$136,086	\$136,086
472234	TROY TELEPHONE CO	\$87,621	\$183,054	\$139,032	\$34,758	\$34,758	\$34,758	\$34,758
472295	SILVER STAR TEL- ID	\$606,384	\$1,582,284	\$2,115,696	\$528,924	\$528,924	\$528,924	\$528,924
472416	GTE NORTHWEST INC-ID	\$9,705,187	\$8,145,912	\$6,554,700	\$1,638,675	\$1,638,675	\$1,638,675	\$1,638,675
472423	INLAND TEL-ID	\$399,486	\$364,104	\$341,616	\$85,404	\$85,404	\$85,404	\$85,404
474427	CITIZENS TELECOM-ID	\$4,561,762	\$6,022,536	\$5,250,180	\$1,312,545	\$1,312,545	\$1,312,545	\$1,312,545
475103	U S WEST, INC ID	\$630,069	\$0	\$0	\$0	\$0	\$0	\$0
475162	U S WEST, INC ID	\$1,494,895	\$912,900	\$1,093,596	\$273,399	\$273,399	\$273,399	\$273,399
		41,101,000	**:=,***	<b>\$</b> 1,000,000	<b>V</b> =1.0,000	4,	4=10,000	<b>4</b> •,•••
TOTAL	ILLINOIS	\$22,976,092	\$38,589,372	\$24,799,956	\$6,199,989	\$6,199,989	\$6,199,989	\$6,199,989
340976	ADAMS TEL COOP	\$840,846	\$668,688	\$691,740	\$172,935	\$172,935	\$172,935	\$172,935
340978	ALHAMBRA-GRANTFORK	\$233,369	\$212,424	\$217,092	\$54,273	\$54,273	\$54,273	\$54,273
340983	CAMBRIDGE TEL CO -IL	\$192,484	\$198,204	\$201,768	\$50,442	\$50,442	\$50,442	\$50,442
340984	CASS COUNTY TEL CO	\$453,689	\$516,168	\$470,616	\$117,654	\$117,654	\$117,654	\$117,654
340990	CLARKSVILLE MUTUAL	\$63,178	\$52,164	\$50,196	\$12,549	\$12,549	\$12,549	\$12,549
340993	CROSSVILLE TEL CO	\$89,656	\$94,692	\$97,704	\$24,426	\$24,426	\$24,426	\$24,426
340998	FRONTIER-DEPUE							
340998	EGYPTIAN COOP ASSN	\$86,523 \$1,227,138	\$92,472 \$1,225,236	\$98,304 \$1,421,964	\$24,576 \$355,401	\$24,576 \$355,401	\$24,576 \$355,401	\$24,576 \$355,491
	EL PASO TEL CO	. , ,	\$1,225,236	\$1,421,964	\$355,491 \$103,110	\$355,491 \$103,110	\$355,491 \$103,110	
341004		\$327,051	\$398,016	\$412,440	\$103,110	\$103,110	\$103,110	\$103,110
341009	C-R TEL CO	\$516,338	\$633,384	\$779,688	\$194,922	\$194,922	\$194,922	\$194,922
341011	FRONTIER OF LAKESIDE	\$64,021	\$82,044	\$61,944	\$15,486	\$15,486	\$15,486	\$15,486
341012	FLAT ROCK TEL CO-OP	\$83,685	\$94,536	\$94,380	\$23,595	\$23,595	\$23,595	\$23,595
341015	GTE NORTH INC IL	\$0	\$0	\$0	\$0	\$0	\$0	\$0
341016	GENESEO TEL CO	\$561,764	\$531,636	\$525,312	\$131,328	\$131,328	\$131,328	\$131,328
341017	GLASFORD TEL CO	\$120,242	\$114,840	\$119,952	\$29,988	\$29,988	\$29,988	\$29,988
341020	GRAFTON TEL CO	\$318,747	\$352,272	\$363,240	\$90,810	\$90,810	\$90,810	\$90,810
341021	GRANDVIEW MUTUAL TEL	\$48,723	\$39,312	\$40,440	\$10,110	\$10,110	\$10,110	\$10,110
341023	GRIDLEY TEL CO	\$426,604	\$438,900	\$463,968	\$115,992	\$115,992	\$115,992	\$115,992
341024	HAMILTON COUNTY COOP	\$461,907	\$365,208	\$380,304	\$95,076	\$95,076	\$95,076	\$95,076
341025	SHAWNEE TELEPHONE CO	\$557,336	\$593,076	\$734,796	\$183,699	\$183,699	\$183,699	\$183,699
341026	HARRISONVILLE TEL CO	\$2,538,005	\$3,269,556	\$3,425,076	\$856,269	\$856,269	\$856,269	\$856,269
341029	HENRY COUNTY TEL CO	\$166,450	\$182,952	\$181,212	\$45,303	\$45,303	\$45,303	\$45,303
341032	HOME TEL CO-ST JACOB	\$875,865	\$953,172	\$1,044,720	\$261,180	\$261,180	\$261,180	\$261,180
341036	CONTEL IL DBA GTE IL	\$0	\$0	\$0	\$0	\$0	\$0	\$0
341037	IL CONSOLIDATED TEL	\$2,447,010	\$1,577,376	\$1,593,504	\$398,376	\$398,376	\$398,376	\$398,376
341038	FRONTIER OF ILLINOIS	\$577,080	\$541,656	\$392,988	\$98,247	\$98,247	\$98,247	\$98,247
341041	KINSMAN MUTUAL TEL	\$45,477	\$37,176	\$37,260	\$9,315	\$9,315	\$9,315	\$9,315
341043	LA HARPE TEL CO	\$346,040	\$599,616	\$589,716	\$147,429	\$147,429	\$147,429	\$147,429
341045	LEAF RIVER TEL CO	\$455,120	\$565,116	\$556,728	\$139,182	\$139,182	\$139,182	\$139,182
341046	LEONORE MUTUAL TEL	\$63,208	\$48,804	\$49,104	\$12,276	\$12,276	\$12,276	\$12,276
	ILLINOIS (CONT.)	****	, -,	, , ,	, ,	, ,	, ,	* * * * * * * * * * * * * * * * * * * *
341047	MCDONOUGH TEL COOP	\$703,107	\$597,828	\$594,348	\$148,587	\$148,587	\$148,587	\$148,587
341048	MCNABB TEL CO	\$157,365	\$160,716	\$173,112	\$43,278	\$43,278	\$43,278	\$43,278
341049	MADISON TEL CO	\$1,069,359	\$1,326,108	\$1,545,396	\$386,349	\$386,349	\$386,349	\$386,349
341050	MARSEILLES TEL CO	\$426,004	\$406,776	\$426,048	\$106,512	\$106,512	\$106,512	\$106,512
341053	METAMORA TEL CO	\$398,495	\$375,912	\$409,548	\$102,387	\$102,387	\$102,387	\$102,387
	MID CENTURY TEL COOP	\$785,312	\$626,880	\$647,616	\$161,904	\$161,904	\$161,904	\$161.904
	FRONTIER-MIDLAND	\$740.398	\$1,012,032	\$679,824	\$161,904 \$169,956	\$161,904 \$169,956	\$161,904 \$169,956	\$169,956
341055	GALLATIN RIVER COMM.	\$740,398	\$14,458,296	\$079,824	\$109,930	\$109,930	\$109,930	\$109,930
341057	MONTROSE MUTUAL TEL	\$163,845	\$14,456,296 \$162,552	\$163,572	\$40,893	\$40,893	\$40,893	\$40,893
	MOULTRIE INDEPENDENT	\$462,344	\$762,552 \$763,428	\$868,500	\$40,693 \$217,125	\$217,125	\$40,693 \$217,125	\$40,693 \$217,125
341060	FRONTIER-MT. PULASKI	\$324,047	\$364,284	\$324,048	\$217,125 \$81,012	\$217,125 \$81,012	\$217,125 \$81,012	\$81,012
341061	NEW WINDSOR TEL CO			\$324,046 \$84,276	\$21,069		\$21,069	\$21,069
		\$76,499 \$523,184	\$81,612 \$572,928			\$21,069 \$170,268		
341065	ODIN TEL EXCHANGE	\$523,184	. ,	\$717,072	\$179,268	\$179,268	\$179,268	\$179,268
341066	ONEIDA TEL EXCHANGE	\$109,743	\$104,148	\$84,708	\$21,177	\$21,177	\$21,177	\$21,177
341067	FRONTIER-ORION	\$172,971	\$186,756	\$146,844	\$36,711	\$36,711	\$36,711	\$36,711
341073	FRONTIER-PRAIRIE	\$30,560	\$108,372	\$30,564	\$7,641	\$7,641	\$7,641	\$7,641
341075	REYNOLDS TEL CO, INC	\$78,517	\$81,660	\$81,720	\$20,430	\$20,430	\$20,430	\$20,430
341079	FRONTIER-SCHUYLER	\$153,825	\$282,384	\$160,896	\$40,224	\$40,224	\$40,224	\$40,224
341086	TONICA TEL CO	\$70,645	\$68,976	\$72,684	\$18,171	\$18,171	\$18,171	\$18,171
341087	VIOLA HOME TEL CO	\$89,733	\$97,524	\$96,444	\$24,111	\$24,111	\$24,111	\$24,111
341088	WABASH TEL COOP, INC	\$359,349	\$382,584	\$405,996	\$101,499	\$101,499	\$101,499	\$101,499
341091	WOODHULL COMMUNITY	\$177,243	\$144,204	\$158,388	\$39,597	\$39,597	\$39,597	\$39,597
341092	STELLE TEL CO	\$43,958	\$36,912	\$36,360	\$9,090	\$9,090	\$9,090	\$9,090
341093	YATES CITY TEL CO	\$200,197	\$245,136	\$226,380	\$56,595	\$56,595	\$56,595	\$56,595
343035	GTE SOUTH-IL	\$1,471,833	\$1,462,668	\$1,569,456	\$392,364	\$392,364	\$392,364	\$392,364
345070	ILLINOIS BELL TEL CO	\$0	\$0	\$0	\$0	\$0	\$0	\$0
TOTAL	INDIANA	\$16,316,272	\$15,946,008	\$19,094,580	\$4,723,689	\$4,730,187	\$4,820,352	\$4,820,352
320742	BLOOMINGDALE HOME	\$214,725	\$273,732	\$327,264	\$81,816	\$81,816	\$81,816	\$81,816
320744	CAMDEN TEL CO - IN	\$193,583	\$199,188	\$209,808	\$52,452	\$52,452	\$52,452	\$52,452
320747	CENTURYTEL-CENTR IN	\$1,289,141	\$1,248,420	\$1,250,118	\$311,241	\$311,241	\$313,818	\$313,818
320750	FRONTIER OF INDIANA	\$214,481	\$204,360	\$216,516	\$54,129	\$54,129	\$54,129	\$54,129
320751	CITIZENS TEL CORP	\$249,767	\$238,560	\$252,324	\$63,081	\$63,081	\$63,081	\$63,081
320753	CLAY CTY RURAL COOP	\$757,914	\$815,628	\$981,984	\$245,496	\$245,496	\$245,496	\$245,496
	CRAIGVILLE TEL CO	\$102,975	\$101,688	\$112,728	\$28,182	\$28,182	\$28,182	\$28,182
	•		,	,. = 3	,=	,	,	,

Table 3.15
Total High Cost Support Payment Projections by Study Area

Study Area		1998	1999	2000	2000	2000	2000	2000
ID Code	Study Area Name	Total	Total	Total	1st Quarter	2nd Quarter	3rd Quarter	4th Quarter
320759	DAVIESS-MARTIN RURAL	\$625,696	\$477,108	\$616,668	\$154,167	\$154,167	\$154,167	\$154,167
320771	GEETINGSVILLE TEL CO	\$71,192	\$66,888	\$73,248	\$18,312	\$18,312	\$18,312	\$18,312
320772 320775	GTE NORTH INC IN	\$0 \$484.242	\$0	\$121,674	\$0 \$297,090	\$0 \$297,090	\$60,837 \$297,090	\$60,837 \$297,090
320775	HANCOCK RURAL CORP COMM CORP OF INDIANA	\$484,242 \$1,980,228	\$460,380 \$1,993,566	\$1,188,360 \$2,223,696	\$544,632	\$297,090 \$546,966	\$297,090 \$566,049	\$566,049
320777	HOME CO OF PITTSBORO	\$225,673	\$211.524	\$226,572	\$56,643	\$56,643	\$56,643	\$56,643
320778	HOME TEL CO INC	\$171,069	\$167,196	\$166,668	\$41,667	\$41,667	\$41,667	\$41,667
320779	CONTEL-IN DBA GTE IN	\$0	\$0	\$0	\$0	\$0	\$0	\$0
320783	LIGONIER TEL CO	\$301,838	\$283,068	\$299,376	\$74,844	\$74,844	\$74,844	\$74,844
320788	MERCHANTS & FARMERS	\$200,198	\$179,748	\$180,744	\$45,186	\$45,186	\$45,186	\$45,186
320790	MONON TEL CO	\$190,414	\$176,220	\$192,804	\$48,201	\$48,201	\$48,201	\$48,201
320792	MULBERRY COOP TEL CO	\$208,738	\$200,076	\$209,148	\$52,287	\$52,287	\$52,287	\$52,287
320796	NEW LISBON TEL CO	\$104,249	\$109,404	\$108,036	\$27,009	\$27,009	\$27,009	\$27,009
320797	NEW PARIS TEL INC	\$466,082	\$537,372	\$548,016	\$137,004	\$137,004	\$137,004	\$137,004
320800 320801	NORTHWESTERN INDIANA CENTURYTEL OF ODON	\$1,906,867 \$389,979	\$1,894,896 \$463,434	\$2,707,224 \$558,192	\$676,806 \$132,591	\$676,806 \$136,755	\$676,806 \$144,423	\$676,806 \$144,423
320807	PERRY-SPENCER RURAL	\$469,844	\$465,434 \$466,128	\$494,016	\$123,504	\$123,504	\$123,504	\$123,504
320807	COMM CORP OF S. IN	\$203,550	\$222,048	\$232,848	\$58,212	\$58,212	\$58,212	\$58,212
320813	PULASKI-WHITE RURAL	\$213,204	\$202,392	\$219,480	\$54,870	\$54,870	\$54,870	\$54,870
320815	ROCHESTER TEL CO	\$485,953	\$497,940	\$477,552	\$119,388	\$119,388	\$119,388	\$119,388
320816	S & W TEL CO	\$68,947	\$65,112	\$67,332	\$16,833	\$16,833	\$16,833	\$16,833
320818	SMITHVILLE TEL CO	\$1,658,406	\$1,391,676	\$1,453,608	\$363,402	\$363,402	\$363,402	\$363,402
320819	SE INDIANA RURAL	\$491,963	\$486,180	\$558,120	\$139,530	\$139,530	\$139,530	\$139,530
320825	SUNMAN TEL CO	\$431,189	\$403,848	\$742,836	\$185,709	\$185,709	\$185,709	\$185,709
320826	SWAYZEE TEL CO	\$108,534	\$107,256	\$113,940	\$28,485	\$28,485	\$28,485	\$28,485
320827	SWEETSER RURAL TEL	\$172,105	\$164,712	\$169,524	\$42,381	\$42,381	\$42,381	\$42,381
320828	FRONTIER-THORNTOWN	\$107,201	\$165,324	\$107,196	\$26,799	\$26,799	\$26,799	\$26,799
320829	TIPTON TEL CO	\$418,850	\$333,804	\$467,232	\$116,808	\$116,808	\$116,808	\$116,808
320830 320832	TRI-COUNTY TEL CO UTC OF INDIANA	\$325,803 \$0	\$331,488 \$0	\$363,732 \$0	\$90,933 \$0	\$90,933 \$0	\$90,933 \$0	\$90,933 \$0
320834	WASHINGTON CTY RURAL	\$294,640	\$277,104	\$294,648	\$73,662	\$73,662	\$73,662	\$73,662
320837	WEST POINT TEL CO	\$69,416	\$78,384	\$81,516	\$20,379	\$20,379	\$20,379	\$20,379
320839	YEOMAN TEL CO, INC	\$129,858	\$121,596	\$131,604	\$32,901	\$32,901	\$32,901	\$32,901
323034	CONTEL SOUTH-GTE IN	\$317,762	\$328,560	\$348,228	\$87,057	\$87,057	\$87,057	\$87,057
325080	INDIANA BELL TEL CO	\$0	\$0	\$0	\$0	\$0	\$0	\$0
T074	liouri		**************************************	****		*****		
TOTAL 351096	IOWA AMANA COLONIES TEL	\$28,202,998 \$902,112	\$24,716,988 \$822,420	\$26,640,936 \$1,569,204	\$6,645,948 \$392,301	\$6,645,948 \$392,301	\$6,674,520 \$392,301	\$6,674,520 \$392,301
351090	ANDREW TEL CO INC	\$61,357	\$50,244	\$51,816	\$12,954	\$12,954	\$12,954	\$12,954
351098	ARCADIA TEL CO	\$60,790	\$48,120	\$50,388	\$12,597	\$12,597	\$12,597	\$12,597
351101	ATKINS TEL CO, INC	\$74,213	\$79,020	\$88,440	\$22,110	\$22,110	\$22,110	\$22,110
					\$22,110 \$35,145		\$22,110 \$35,145	
351101 351105 351106	ATKINS TEL CO, INC AYRSHIRE FARMERS MUT ALPINE COMM.	\$74,213	\$79,020	\$88,440 \$140,580 \$754,284	\$35,145 \$188,571	\$22,110 \$35,145 \$188,571	\$35,145 \$188,571	\$22,110 \$35,145 \$188,571
351101 351105 351106 351107	ATKINS TEL CO, INC AYRSHIRE FARMERS MUT ALPINE COMM. BALDWIN-NASHVILLE	\$74,213 \$117,541 \$587,551 \$61,025	\$79,020 \$132,072 \$680,940 \$47,664	\$88,440 \$140,580 \$754,284 \$50,112	\$35,145 \$188,571 \$12,528	\$22,110 \$35,145 \$188,571 \$12,528	\$35,145 \$188,571 \$12,528	\$22,110 \$35,145 \$188,571 \$12,528
351101 351105 351106 351107 351108	ATKINS TEL CO, INC AYRSHIRE FARMERS MUT ALPINE COMM. BALDWIN-NASHVILLE BARNES CITY COOP	\$74,213 \$117,541 \$587,551 \$61,025 \$55,048	\$79,020 \$132,072 \$680,940 \$47,664 \$43,668	\$88,440 \$140,580 \$754,284 \$50,112 \$43,428	\$35,145 \$188,571 \$12,528 \$10,857	\$22,110 \$35,145 \$188,571 \$12,528 \$10,857	\$35,145 \$188,571 \$12,528 \$10,857	\$22,110 \$35,145 \$188,571 \$12,528 \$10,857
351101 351105 351106 351107 351108 351110	ATKINS TEL CO, INC AYRSHIRE FARMERS MUT ALPINE COMM. BALDWIN-NASHVILLE BARNES CITY COOP BERNARD TEL CO INC	\$74,213 \$117,541 \$587,551 \$61,025 \$55,048 \$109,564	\$79,020 \$132,072 \$680,940 \$47,664 \$43,668 \$180,516	\$88,440 \$140,580 \$754,284 \$50,112 \$43,428 \$190,668	\$35,145 \$188,571 \$12,528 \$10,857 \$47,667	\$22,110 \$35,145 \$188,571 \$12,528 \$10,857 \$47,667	\$35,145 \$188,571 \$12,528 \$10,857 \$47,667	\$22,110 \$35,145 \$188,571 \$12,528 \$10,857 \$47,667
351101 351105 351106 351107 351108 351110 351112	ATKINS TEL CO, INC AYRSHIRE FARMERS MUT ALPINE COMM. BALDWIN-NASHVILLE BARNES CITY COOP BERNARD TEL CO INC BREDA TEL COOP	\$74,213 \$117,541 \$587,551 \$61,025 \$55,048 \$109,564 \$216,614	\$79,020 \$132,072 \$680,940 \$47,664 \$43,668 \$180,516 \$187,536	\$88,440 \$140,580 \$754,284 \$50,112 \$43,428 \$190,668 \$199,068	\$35,145 \$188,571 \$12,528 \$10,857 \$47,667 \$49,767	\$22,110 \$35,145 \$188,571 \$12,528 \$10,857 \$47,667 \$49,767	\$35,145 \$188,571 \$12,528 \$10,857 \$47,667 \$49,767	\$22,110 \$35,145 \$188,571 \$12,528 \$10,857 \$47,667 \$49,767
351101 351105 351106 351107 351108 351110 351112 351113	ATKINS TEL CO, INC AYRSHIRE FARMERS MUT ALPINE COMM. BALDWIN-NASHVILLE BARNES CITY COOP BERNARD TEL CO INC BREDA TEL COOP BROOKLYN MUTUAL TEL	\$74,213 \$117,541 \$587,551 \$61,025 \$55,048 \$109,564 \$216,614 \$196,001	\$79,020 \$132,072 \$680,940 \$47,664 \$43,668 \$180,516 \$187,536 \$169,284	\$88,440 \$140,580 \$754,284 \$50,112 \$43,428 \$190,668 \$199,068 \$202,188	\$35,145 \$188,571 \$12,528 \$10,857 \$47,667 \$49,767 \$50,547	\$22,110 \$35,145 \$188,571 \$12,528 \$10,857 \$47,667 \$49,767 \$50,547	\$35,145 \$188,571 \$12,528 \$10,857 \$47,667 \$49,767 \$50,547	\$22,110 \$35,145 \$188,571 \$12,528 \$10,857 \$47,667 \$49,767 \$50,547
351101 351105 351106 351107 351108 351110 351112 351113 351114	ATKINS TEL CO, INC AYRSHIRE FARMERS MUT ALPINE COMM. BALDWIN-NASHVILLE BARNES CITY COOP BERNARD TEL CO INC BREDA TEL COOP BROOKLYN MUTUAL TEL THE BURT TEL CO	\$74,213 \$117,541 \$587,551 \$61,025 \$55,048 \$109,564 \$216,614 \$196,001 \$64,045	\$79,020 \$132,072 \$680,940 \$47,664 \$43,668 \$180,516 \$187,536 \$169,284 \$58,908	\$88,440 \$140,580 \$754,284 \$50,112 \$43,428 \$190,668 \$199,068 \$202,188 \$60,912	\$35,145 \$188,571 \$12,528 \$10,857 \$47,667 \$49,767 \$50,547 \$15,228	\$22,110 \$35,145 \$188,571 \$12,528 \$10,857 \$47,667 \$49,767 \$50,547 \$15,228	\$35,145 \$188,571 \$12,528 \$10,857 \$47,667 \$49,767 \$50,547 \$15,228	\$22,110 \$35,145 \$188,571 \$12,528 \$10,857 \$47,667 \$49,767 \$50,547 \$15,228
351101 351105 351106 351107 351108 351110 351112 351113 351114 351115	ATKINS TEL CO, INC AYRSHIRE FARMERS MUT ALPINE COMM. BALDWIN-NASHVILLE BARNES CITY COOP BERNARD TEL CO INC BREDA TEL COOP BROOKLYN MUTUAL TEL THE BURT TEL CO BUTLER-BREMER MUTUAL	\$74,213 \$117,541 \$587,551 \$61,025 \$55,048 \$109,564 \$216,614 \$196,001 \$64,045 \$246,990	\$79,020 \$132,072 \$680,940 \$47,664 \$43,668 \$180,516 \$187,536 \$169,284 \$58,908 \$276,804	\$88,440 \$140,580 \$754,284 \$50,112 \$43,428 \$190,668 \$199,068 \$202,188 \$60,912 \$285,624	\$35,145 \$188,571 \$12,528 \$10,857 \$47,667 \$49,767 \$50,547 \$15,228 \$71,406	\$22,110 \$35,145 \$188,571 \$12,528 \$10,857 \$47,667 \$49,767 \$50,547 \$15,228 \$71,406	\$35,145 \$188,571 \$12,528 \$10,857 \$47,667 \$49,767 \$50,547 \$15,228 \$71,406	\$22,110 \$35,145 \$188,571 \$12,528 \$10,857 \$47,667 \$49,767 \$50,547 \$15,228 \$71,406
351101 351105 351106 351107 351108 351110 351112 351113 351114	ATKINS TEL CO, INC AYRSHIRE FARMERS MUT ALPINE COMM. BALDWIN-NASHVILLE BARNES CITY COOP BERNARD TEL CO INC BREDA TEL COOP BROOKLYN MUTUAL TEL THE BURT TEL CO	\$74,213 \$117,541 \$587,551 \$61,025 \$55,048 \$109,564 \$216,614 \$196,001 \$64,045	\$79,020 \$132,072 \$680,940 \$47,664 \$43,668 \$180,516 \$187,536 \$169,284 \$58,908	\$88,440 \$140,580 \$754,284 \$50,112 \$43,428 \$190,668 \$199,068 \$202,188 \$60,912	\$35,145 \$188,571 \$12,528 \$10,857 \$47,667 \$49,767 \$50,547 \$15,228	\$22,110 \$35,145 \$188,571 \$12,528 \$10,857 \$47,667 \$49,767 \$50,547 \$15,228	\$35,145 \$188,571 \$12,528 \$10,857 \$47,667 \$49,767 \$50,547 \$15,228	\$22,110 \$35,145 \$188,571 \$12,528 \$10,857 \$47,667 \$49,767 \$50,547 \$15,228
351101 351105 351106 351107 351108 351110 351112 351112 351113 351114 351115 351118	ATKINS TEL CO, INC AYRSHIRE FARMERS MUT ALPINE COMM. BALDWIN-NASHVILLE BARNES CITY COOP BERNARD TEL CO INC BREDA TEL COOP BROOKLYN MUTUAL TEL THE BURT TEL CO BUTLER-BREMER MUTUAL CASCADE TEL CO	\$74,213 \$117,541 \$587,551 \$61,025 \$55,048 \$109,564 \$216,614 \$196,001 \$64,045 \$246,990 \$156,792	\$79,020 \$132,072 \$680,940 \$47,664 \$43,668 \$180,516 \$187,536 \$169,284 \$58,908 \$276,804 \$167,352	\$88,440 \$140,580 \$754,284 \$50,112 \$43,428 \$190,668 \$199,068 \$202,188 \$60,912 \$285,624 \$174,732	\$35,145 \$188,571 \$12,528 \$10,857 \$47,667 \$49,767 \$50,547 \$15,228 \$71,406 \$43,683	\$22,110 \$35,145 \$188,571 \$12,528 \$10,857 \$47,667 \$49,767 \$50,547 \$15,228 \$71,406 \$43,683	\$35,145 \$188,571 \$12,528 \$10,857 \$47,667 \$49,767 \$50,547 \$15,228 \$71,406 \$43,683	\$22,110 \$35,145 \$188,571 \$12,528 \$10,857 \$47,667 \$49,767 \$50,547 \$15,228 \$71,406 \$43,683
351101 351105 351106 351107 351108 351110 351112 351113 351114 351115 351118 351119 351121 351121	ATKINS TEL CO, INC AYRSHIRE FARMERS MUT ALPINE COMM. BALDWIN-NASHVILLE BARNES CITY COOP BERNARD TEL CO INC BREDA TEL COOP BROOKLYN MUTUAL TEL THE BURT TEL CO BUTLER-BREMER MUTUAL CASCADE TEL CO CASEY MUTUAL TEL CO CENTER JUNCTION TEL CENTRAL SCOTT TEL CO	\$74,213 \$117,541 \$587,551 \$61,025 \$55,048 \$109,564 \$216,614 \$196,001 \$64,045 \$246,940 \$156,792 \$66,456	\$79,020 \$132,072 \$680,940 \$47,664 \$43,668 \$180,516 \$187,536 \$169,284 \$58,908 \$276,804 \$167,352 \$62,988	\$88,440 \$140,580 \$754,284 \$50,112 \$43,428 \$190,668 \$199,068 \$202,188 \$60,912 \$285,624 \$174,732 \$65,940 \$41,484 \$436,284	\$35,145 \$188,571 \$12,528 \$10,857 \$47,667 \$49,767 \$50,547 \$15,228 \$71,406 \$43,683 \$16,485	\$22,110 \$35,145 \$188,571 \$12,528 \$10,857 \$47,667 \$49,767 \$50,547 \$15,228 \$71,406 \$43,683 \$16,485	\$35,145 \$188,571 \$12,528 \$10,857 \$47,667 \$49,767 \$50,547 \$15,228 \$71,406 \$43,683 \$16,485	\$22,110 \$35,145 \$188,571 \$12,528 \$10,857 \$47,667 \$49,767 \$50,547 \$15,228 \$71,406 \$43,683 \$16,485
351101 351105 351106 351107 351108 351110 351112 351113 351114 351115 351118 351119 3511125 351125	ATKINS TEL CO, INC AYRSHIRE FARMERS MUT ALPINE COMM. BALDWIN-NASHVILLE BARNES CITY COOP BERNARD TEL COOP BROOKLYN MUTUAL TEL THE BURT TEL CO BUTLER-BREMER MUTUAL CASCADE TEL CO CASEY MUTUAL TEL CO CENTER JUNCTION TEL CETTRAL SCOTT TEL CO CENTURYTEL-CHESTER	\$74,213 \$117,541 \$587,551 \$61,025 \$55,048 \$109,564 \$216,614 \$196,001 \$64,045 \$246,990 \$156,792 \$66,456 \$52,497 \$453,719 \$112,164	\$79,020 \$132,072 \$680,940 \$47,664 \$43,668 \$180,516 \$169,284 \$58,908 \$276,804 \$167,352 \$62,988 \$41,496 \$438,840 \$72,936	\$88,440 \$140,580 \$754,284 \$50,112 \$43,428 \$190,668 \$199,068 \$202,188 \$60,912 \$285,624 \$174,732 \$65,940 \$41,484 \$436,284 \$82,452	\$35,145 \$188,571 \$12,528 \$10,857 \$47,667 \$49,767 \$50,547 \$15,228 \$71,406 \$43,683 \$16,485 \$10,371 \$109,071 \$20,613	\$22,110 \$35,145 \$188,571 \$12,528 \$10,857 \$47,667 \$49,767 \$50,547 \$15,228 \$71,406 \$43,683 \$16,485 \$10,371 \$109,071 \$20,613	\$35,145 \$188,571 \$12,528 \$10,857 \$47,667 \$49,767 \$50,547 \$15,228 \$71,406 \$43,683 \$16,485 \$10,371 \$109,071 \$20,613	\$22,110 \$35,145 \$188,571 \$12,528 \$10,857 \$47,667 \$49,767 \$50,547 \$15,228 \$71,406 \$43,683 \$16,485 \$10,371 \$109,071 \$20,613
351101 351105 351106 351107 351108 351110 351112 351113 351114 351115 351118 351119 351121 351126 351126	ATKINS TEL CO, INC AYRSHIRE FARMERS MUT ALPINE COMM. BALDWIN-NASHVILLE BARNES CITY COOP BERNARD TEL CO INC BREDA TEL COOP BROOKLYN MUTUAL TEL THE BURT TEL CO BUTLER-BREMER MUTUAL CASCADE TEL CO CASEY MUTUAL TEL CO CENTER JUNCTION TEL CENTRAL SCOTT TEL CO CENTURYTEL-CHESTER FRONTIER OF IOWA	\$74,213 \$117,541 \$587,551 \$61,025 \$55,048 \$109,564 \$216,614 \$196,001 \$64,045 \$246,990 \$156,792 \$66,456 \$52,497 \$453,719 \$112,164	\$79,020 \$132,072 \$680,940 \$47,664 \$43,668 \$180,516 \$187,536 \$169,284 \$58,908 \$276,804 \$167,352 \$62,988 \$41,496 \$438,840 \$72,936	\$88,440 \$140,580 \$754,284 \$50,112 \$43,428 \$190,668 \$199,068 \$202,188 \$60,912 \$285,624 \$174,732 \$65,940 \$41,484 \$436,284 \$82,452 \$0	\$35,145 \$188,571 \$12,528 \$10,857 \$47,667 \$49,767 \$50,547 \$15,228 \$71,406 \$43,683 \$16,485 \$10,371 \$109,071 \$20,613	\$22,110 \$35,145 \$188,571 \$12,528 \$10,857 \$47,667 \$49,767 \$50,547 \$15,228 \$71,406 \$43,683 \$16,485 \$10,371 \$109,071 \$20,613	\$35,145 \$188,571 \$12,528 \$10,857 \$47,667 \$49,767 \$50,547 \$15,228 \$71,406 \$43,683 \$16,485 \$10,371 \$109,071 \$20,613	\$22,110 \$35,145 \$188,571 \$12,528 \$10,857 \$47,667 \$49,767 \$50,547 \$15,228 \$71,406 \$43,683 \$16,485 \$10,371 \$109,071 \$20,613
351101 351105 351106 351107 351108 351110 351112 351113 351114 351115 351118 351119 351121 351122 351126 351127 351129	ATKINS TEL CO, INC AYRSHIRE FARMERS MUT ALPINE COMM. BALDWIN-NASHVILLE BARNES CITY COOP BERNARD TEL CO INC BREDA TEL COOP BROOKLYN MUTUAL TEL THE BURT TEL CO BUTLER-BREMER MUTUAL CASCADE TEL CO CASEY MUTUAL TEL CO CENTER JUNCTION TEL CENTRAL SCOTT TEL CO CENTURYTEL-CHESTER FRONTIER OF IOWA THE CITIZENS MUTUAL	\$74,213 \$117,541 \$587,551 \$61,025 \$55,048 \$109,564 \$216,614 \$196,001 \$64,045 \$246,990 \$156,792 \$66,456 \$52,497 \$453,719 \$112,164 \$0 \$402,191	\$79,020 \$132,072 \$680,940 \$47,664 \$43,668 \$180,516 \$187,536 \$169,284 \$58,908 \$276,804 \$167,352 \$62,988 \$41,496 \$438,840 \$72,936 \$0 \$434,592	\$88,440 \$140,580 \$754,284 \$50,112 \$43,428 \$190,668 \$199,068 \$202,188 \$60,912 \$285,624 \$174,732 \$65,940 \$41,484 \$436,284 \$82,452 \$0 \$386,100	\$35,145 \$188,571 \$12,528 \$10,857 \$47,667 \$49,767 \$50,547 \$15,228 \$71,406 \$43,683 \$16,485 \$10,371 \$109,071 \$20,613 \$0 \$96,525	\$22,110 \$35,145 \$188,571 \$12,528 \$10,857 \$47,667 \$49,767 \$50,547 \$15,228 \$71,406 \$43,683 \$16,485 \$10,371 \$20,613 \$0 \$96,525	\$35,145 \$188,571 \$12,528 \$10,857 \$47,667 \$49,767 \$50,547 \$15,228 \$71,406 \$43,683 \$16,485 \$10,371 \$109,071 \$20,613 \$0 \$96,525	\$22,110 \$35,145 \$188,571 \$12,528 \$10,857 \$47,667 \$49,767 \$50,547 \$15,228 \$71,406 \$43,683 \$16,485 \$10,371 \$109,071 \$20,613 \$0 \$96,525
351101 351105 351106 351107 351108 351110 351112 351114 351115 351118 351119 351121 351125 351126 351127 351129 351129	ATKINS TEL CO, INC AYRSHIRE FARMERS MUT ALPINE COMM. BALDWIN-NASHVILLE BARNES CITY COOP BERNARD TEL CO INC BREDA TEL COOP BROOKLYN MUTUAL TEL THE BURT TEL CO BUTLER-BREMER MUTUAL CASCADE TEL CO CASEY MUTUAL TEL CO CENTER JUNCTION TEL CENTRAL SCOTT TEL CO CENTURYTEL-CHESTER FRONTIER OF IOWA THE CITIZENS MUTUAL CLARENCE TEL CO	\$74,213 \$117,541 \$587,551 \$61,025 \$55,048 \$109,564 \$216,614 \$196,001 \$64,045 \$246,990 \$156,792 \$66,456 \$52,497 \$453,719 \$112,164 \$0 \$402,191 \$83,062	\$79,020 \$132,072 \$680,940 \$47,664 \$43,668 \$180,516 \$169,284 \$58,908 \$276,804 \$167,325 \$62,988 \$41,496 \$438,840 \$72,936 \$0 \$434,592 \$86,964	\$88,440 \$140,580 \$754,284 \$50,112 \$43,428 \$190,668 \$199,068 \$202,188 \$60,912 \$285,624 \$174,732 \$65,940 \$41,484 \$436,284 \$82,452 \$0 \$386,100 \$93,576	\$35,145 \$188,571 \$12,528 \$10,857 \$47,667 \$49,767 \$50,547 \$15,228 \$71,406 \$43,683 \$16,485 \$10,371 \$109,071 \$20,613 \$0 \$96,525 \$23,394	\$22,110 \$35,145 \$188,571 \$12,528 \$10,857 \$47,667 \$50,547 \$50,547 \$15,228 \$71,406 \$43,683 \$16,485 \$10,371 \$109,071 \$20,613 \$96,525 \$23,394	\$35,145 \$188,571 \$12,528 \$10,857 \$47,667 \$49,767 \$50,547 \$15,228 \$71,406 \$43,683 \$16,485 \$10,371 \$109,071 \$20,613 \$0 \$96,525 \$23,394	\$22,110 \$35,145 \$188,571 \$12,528 \$10,857 \$47,667 \$50,547 \$15,228 \$71,406 \$43,683 \$16,485 \$10,371 \$109,071 \$20,613 \$96,525 \$23,394
351101 351105 351106 351108 351110 351112 351113 351114 351115 351118 351119 351121 351125 351126 351127 351129 351130 351130	ATKINS TEL CO, INC AYRSHIRE FARMERS MUT ALPINE COMM. BALDWIN-NASHVILLE BARNES CITY COOP BERNARD TEL COOP BEROAKLYN MUTUAL TEL THE BURT TEL CO BUTLER-BREMER MUTUAL CASCADE TEL CO CASEY MUTUAL TEL CO CENTER JUNCTION TEL CENTRAL SCOTT TEL CO CENTURYTEL-CHESTER FRONTIER OF IOWA THE CITIZENS MUTUAL CLARENCE TEL CO CLEAR LAKE INDEPEND	\$74,213 \$117,541 \$587,551 \$61,025 \$55,048 \$109,564 \$216,614 \$196,001 \$64,045 \$246,990 \$156,792 \$66,456 \$52,497 \$453,719 \$112,164 \$0 \$402,191 \$83,062 \$456,596	\$79,020 \$132,072 \$680,940 \$47,664 \$43,668 \$180,516 \$169,284 \$58,908 \$276,804 \$167,352 \$62,988 \$41,496 \$438,840 \$72,936 \$0 \$434,592 \$86,964 \$434,592	\$88,440 \$140,580 \$754,284 \$50,112 \$43,428 \$190,668 \$199,068 \$202,188 \$60,912 \$285,624 \$174,732 \$65,940 \$41,484 \$436,284 \$82,452 \$0 \$386,100 \$93,576 \$447,420	\$35,145 \$188,571 \$12,528 \$10,857 \$47,667 \$49,767 \$50,547 \$15,228 \$71,406 \$43,683 \$16,485 \$10,371 \$109,071 \$20,613 \$96,525 \$23,394 \$111,855	\$22,110 \$35,145 \$188,571 \$12,528 \$10,857 \$47,667 \$49,767 \$50,547 \$15,228 \$71,406 \$43,683 \$16,485 \$10,371 \$109,071 \$20,613 \$96,525 \$23,394 \$111,855	\$35,145 \$188,571 \$12,528 \$10,857 \$47,667 \$49,767 \$50,547 \$15,228 \$71,406 \$43,683 \$16,485 \$10,371 \$109,071 \$20,613 \$96,525 \$23,394 \$111,855	\$22,110 \$35,145 \$188,571 \$12,528 \$10,857 \$47,667 \$49,767 \$50,547 \$15,228 \$71,406 \$43,683 \$16,485 \$10,371 \$109,071 \$20,613 \$96,525 \$23,394 \$111,855
351101 351105 351106 351107 351108 351110 351112 351113 351115 351118 351119 351121 351126 351127 351129 351123 351130 351132	ATKINS TEL CO, INC AYRSHIRE FARMERS MUT ALPINE COMM. BALDWIN-NASHVILLE BARNES CITY COOP BERNARD TEL CO INC BREDA TEL COOP BROOKLYN MUTUAL TEL THE BURT TEL CO BUTLER-BREMER MUTUAL CASCADE TEL CO CASEY MUTUAL TEL CO CENTER JUNCTION TEL CENTRAL SCOTT TEL CO CENTURYTEL-CHESTER FRONTIER OF IOWA THE CITIZENS MUTUAL CLARENCE TEL CO CLEAR LAKE INDEPEND C-M-L TEL COOP ASSN	\$74,213 \$117,541 \$587,551 \$61,025 \$55,048 \$109,564 \$216,614 \$196,001 \$64,045 \$246,990 \$156,792 \$66,456 \$52,497 \$453,719 \$112,164 \$0 \$402,191 \$83,062 \$456,596 \$235,968	\$79,020 \$132,072 \$680,940 \$47,664 \$43,668 \$180,516 \$187,536 \$169,284 \$58,908 \$276,804 \$167,352 \$62,988 \$41,496 \$438,840 \$72,936 \$0 \$434,592 \$86,964 \$447,552 \$183,156	\$88,440 \$140,580 \$754,284 \$50,112 \$43,428 \$190,668 \$199,068 \$202,188 \$60,912 \$285,624 \$174,732 \$65,940 \$41,484 \$436,284 \$82,452 \$0 \$386,100 \$93,576 \$447,420 \$185,484	\$35,145 \$188,571 \$12,528 \$10,857 \$47,667 \$49,767 \$50,547 \$15,228 \$71,406 \$43,683 \$16,485 \$10,371 \$109,071 \$20,613 \$0 \$96,525 \$23,394 \$111,855 \$46,371	\$22,110 \$35,145 \$188,571 \$12,528 \$10,857 \$47,667 \$49,767 \$50,547 \$15,228 \$71,406 \$43,683 \$16,485 \$10,371 \$109,071 \$20,613 \$0 \$96,525 \$23,394 \$111,855 \$46,371	\$35,145 \$188,571 \$12,528 \$10,857 \$47,667 \$49,767 \$50,547 \$15,228 \$71,406 \$43,683 \$16,485 \$10,371 \$109,071 \$20,613 \$0 \$96,525 \$23,394 \$111,855 \$46,371	\$22,110 \$35,145 \$188,571 \$12,528 \$10,857 \$47,667 \$49,767 \$50,547 \$15,228 \$71,406 \$43,683 \$16,485 \$10,371 \$109,071 \$20,613 \$96,525 \$23,394 \$111,855 \$46,371
351101 351105 351106 351107 351108 351110 351112 351113 351114 351115 351118 351119 351121 351126 351127 351129 351129 351130 351132	ATKINS TEL CO, INC AYRSHIRE FARMERS MUT ALPINE COMM. BALDWIN-NASHVILLE BARNES CITY COOP BERNARD TEL CO INC BREDA TEL COOP BROOKLYN MUTUAL TEL THE BURT TEL CO BUTLER-BREMER MUTUAL CASCADE TEL CO CASEY MUTUAL TEL CO CENTER JUNCTION TEL CENTRAL SCOTT TEL CO CENTURYTEL-CHESTER FRONTIER OF IOWA THE CITIZENS MUTUAL CLARENCE TEL CO CLEAR LAKE INDEPEND C-M-L TEL COOP ASSN COLO TEL CO	\$74,213 \$117,541 \$587,551 \$61,025 \$55,048 \$109,564 \$216,614 \$196,001 \$64,045 \$246,990 \$156,792 \$66,456 \$52,497 \$453,719 \$112,164 \$0 \$402,191 \$83,062 \$456,596 \$235,968 \$73,167	\$79,020 \$132,072 \$680,940 \$47,664 \$43,668 \$180,516 \$187,536 \$169,284 \$58,908 \$276,804 \$167,352 \$62,988 \$41,496 \$438,840 \$72,936 \$0 \$434,592 \$86,964 \$447,552 \$183,156 \$78,300	\$88,440 \$140,580 \$754,284 \$50,112 \$43,428 \$190,668 \$199,068 \$202,188 \$60,912 \$285,624 \$174,732 \$65,940 \$41,484 \$436,284 \$82,452 \$0 \$386,100 \$93,576 \$447,420 \$185,484 \$84,504	\$35,145 \$188,571 \$12,528 \$10,857 \$47,667 \$49,767 \$50,547 \$15,228 \$71,406 \$43,683 \$16,485 \$10,371 \$20,613 \$0 \$96,525 \$23,394 \$111,855 \$46,371 \$21,126	\$22,110 \$35,145 \$188,571 \$12,528 \$10,857 \$47,667 \$49,767 \$50,547 \$15,228 \$71,406 \$43,683 \$16,485 \$10,371 \$109,071 \$20,613 \$0 \$96,525 \$23,394 \$111,855 \$46,371 \$21,126	\$35,145 \$188,571 \$12,528 \$10,857 \$47,667 \$49,767 \$50,547 \$15,228 \$71,406 \$43,683 \$16,485 \$10,371 \$20,613 \$0 \$96,525 \$23,394 \$111,855 \$46,371 \$21,126	\$22,110 \$35,145 \$188,571 \$12,528 \$10,857 \$47,667 \$49,767 \$50,547 \$15,228 \$71,406 \$43,683 \$16,485 \$10,371 \$109,071 \$20,613 \$0 \$96,525 \$23,394 \$111,855 \$46,371 \$21,126
351101 351105 351106 351107 351108 351110 351112 351113 351114 351115 351118 351119 351121 351125 351126 351127 351129 351130 351132 351133 351134 351134	ATKINS TEL CO, INC AYRSHIRE FARMERS MUT ALPINE COMM. BALDWIN-NASHVILLE BARNES CITY COOP BERNARD TEL CO INC BREDA TEL COOP BROOKLYN MUTUAL TEL THE BURT TEL CO BUTLER-BREMER MUTUAL CASCADE TEL CO CASEY MUTUAL TEL CO CENTER JUNCTION TEL CENTRAL SCOTT TEL CO CENTURYTEL-CHESTER FRONTIER OF IOWA THE CITIZENS MUTUAL CLARENCE TEL CO CLEAR LAKE INDEPEND C-M-L TEL COOP ASSN COLO TEL CO COON CREEK TEL CO	\$74,213 \$117,541 \$587,551 \$61,025 \$55,048 \$109,564 \$216,614 \$196,001 \$64,045 \$246,990 \$156,792 \$66,456 \$52,497 \$453,719 \$112,164 \$0 \$402,191 \$83,062 \$456,596 \$235,968 \$73,167 \$67,413	\$79,020 \$132,072 \$680,940 \$47,664 \$43,668 \$180,516 \$187,536 \$169,284 \$58,908 \$276,804 \$167,352 \$62,988 \$41,496 \$438,840 \$72,936 \$0 \$434,592 \$86,964 \$447,552 \$183,156 \$78,300 \$71,064	\$88,440 \$140,580 \$754,284 \$50,112 \$43,428 \$190,668 \$199,068 \$202,188 \$60,912 \$285,624 \$174,732 \$65,940 \$41,484 \$436,284 \$82,452 \$0 \$386,100 \$93,576 \$447,420 \$185,484 \$84,504 \$79,020	\$35,145 \$188,571 \$12,528 \$10,857 \$47,667 \$49,767 \$50,547 \$15,228 \$71,406 \$43,683 \$16,485 \$10,371 \$109,071 \$20,613 \$0 \$96,525 \$23,394 \$111,855 \$46,371 \$21,126 \$19,755	\$22,110 \$35,145 \$188,571 \$12,528 \$10,857 \$47,667 \$49,767 \$50,547 \$15,228 \$71,406 \$43,683 \$16,485 \$10,371 \$109,071 \$20,613 \$0 \$96,525 \$23,394 \$111,855 \$46,371 \$21,126 \$19,755	\$35,145 \$188,571 \$12,528 \$10,857 \$47,667 \$49,767 \$50,547 \$15,228 \$71,406 \$43,683 \$16,485 \$10,371 \$109,071 \$20,613 \$0 \$96,525 \$23,394 \$111,855 \$46,371 \$21,126 \$19,755	\$22,110 \$35,145 \$188,571 \$12,528 \$10,857 \$47,667 \$50,547 \$15,228 \$71,406 \$43,683 \$16,485 \$10,371 \$109,071 \$20,613 \$0 \$96,525 \$23,394 \$111,855 \$46,371 \$21,126 \$19,755
351101 351105 351106 351107 351108 351110 351112 351113 351114 351115 351118 351119 351121 351126 351127 351129 351129 351130 351132	ATKINS TEL CO, INC AYRSHIRE FARMERS MUT ALPINE COMM. BALDWIN-NASHVILLE BARNES CITY COOP BERNARD TEL CO INC BREDA TEL COOP BROOKLYN MUTUAL TEL THE BURT TEL CO BUTLER-BREMER MUTUAL CASCADE TEL CO CASEY MUTUAL TEL CO CENTER JUNCTION TEL CENTRAL SCOTT TEL CO CENTURYTEL-CHESTER FRONTIER OF IOWA THE CITIZENS MUTUAL CLARENCE TEL CO CLEAR LAKE INDEPEND C-M-L TEL COOP ASSN COLO TEL CO	\$74,213 \$117,541 \$587,551 \$61,025 \$55,048 \$109,564 \$216,614 \$196,001 \$64,045 \$246,990 \$156,792 \$66,456 \$52,497 \$453,719 \$112,164 \$00 \$402,191 \$83,062 \$456,596 \$235,968 \$73,167 \$67,413 \$124,152	\$79,020 \$132,072 \$680,940 \$47,664 \$43,668 \$180,516 \$169,284 \$58,908 \$276,804 \$167,352 \$62,988 \$41,496 \$438,840 \$72,936 \$0 \$447,552 \$183,156 \$78,300 \$71,064 \$96,864	\$88,440 \$140,580 \$754,284 \$50,112 \$43,428 \$190,668 \$199,068 \$202,188 \$60,912 \$285,624 \$174,732 \$65,940 \$41,484 \$436,284 \$82,452 \$0 \$386,100 \$93,576 \$447,420 \$185,484 \$84,504 \$79,020 \$100,260	\$35,145 \$188,571 \$12,528 \$10,857 \$47,667 \$49,767 \$50,547 \$15,228 \$71,406 \$43,683 \$16,485 \$10,371 \$109,071 \$20,613 \$0 \$96,525 \$23,394 \$111,855 \$46,371 \$21,126 \$19,755 \$25,065	\$22,110 \$35,145 \$188,571 \$12,528 \$10,857 \$47,667 \$49,767 \$50,547 \$15,228 \$71,406 \$43,683 \$16,485 \$10,371 \$109,071 \$20,613 \$00 \$96,525 \$23,394 \$111,855 \$46,371 \$21,126 \$19,755 \$25,065	\$35,145 \$188,571 \$12,528 \$10,857 \$47,667 \$49,767 \$50,547 \$15,228 \$71,406 \$43,683 \$16,485 \$10,371 \$109,071 \$20,613 \$0 \$96,525 \$23,394 \$111,855 \$46,371 \$21,126 \$19,755 \$25,065	\$22,110 \$35,145 \$188,571 \$12,528 \$10,857 \$47,667 \$50,547 \$15,228 \$71,406 \$43,683 \$16,485 \$10,371 \$109,071 \$20,613 \$0 \$96,525 \$23,394 \$111,855 \$46,371 \$21,126 \$19,755 \$25,065
351101 351105 351106 351108 351110 351112 351113 351114 351115 351118 3511121 351125 351126 351127 351129 351130 351132 351133 351134 351136	ATKINS TEL CO, INC AYRSHIRE FARMERS MUT ALPINE COMM. BALDWIN-NASHVILLE BARNES CITY COOP BERNARD TEL CO INC BREDA TEL COOP BROOKLYN MUTUAL TEL THE BURT TEL CO BUTLER-BREMER MUTUAL CASCADE TEL CO CASEY MUTUAL TEL CO CENTER JUNCTION TEL CENTRAL SCOTT TEL CO CENTURYTEL-CHESTER FRONTIER OF IOWA THE CITIZENS MUTUAL CLARENCE TEL CO CLEAR LAKE INDEPEND C-M-L TEL COOP ASSN COLO TEL CO COON CREEK TEL CO COON CREEK TEL CO	\$74,213 \$117,541 \$587,551 \$61,025 \$55,048 \$109,564 \$216,614 \$196,001 \$64,045 \$246,990 \$156,792 \$66,456 \$52,497 \$453,719 \$112,164 \$0 \$402,191 \$83,062 \$456,596 \$235,968 \$73,167 \$67,413	\$79,020 \$132,072 \$680,940 \$47,664 \$43,668 \$180,516 \$187,536 \$169,284 \$58,908 \$276,804 \$167,352 \$62,988 \$41,496 \$438,840 \$72,936 \$0 \$434,592 \$86,964 \$447,552 \$183,156 \$78,300 \$71,064	\$88,440 \$140,580 \$754,284 \$50,112 \$43,428 \$190,668 \$199,068 \$202,188 \$60,912 \$285,624 \$174,732 \$65,940 \$41,484 \$436,284 \$82,452 \$0 \$386,100 \$93,576 \$447,420 \$185,484 \$84,504 \$79,020	\$35,145 \$188,571 \$12,528 \$10,857 \$47,667 \$49,767 \$50,547 \$15,228 \$71,406 \$43,683 \$16,485 \$10,371 \$109,071 \$20,613 \$0 \$96,525 \$23,394 \$111,855 \$46,371 \$21,126 \$19,755	\$22,110 \$35,145 \$188,571 \$12,528 \$10,857 \$47,667 \$49,767 \$50,547 \$15,228 \$71,406 \$43,683 \$16,485 \$10,371 \$109,071 \$20,613 \$0 \$96,525 \$23,394 \$111,855 \$46,371 \$21,126 \$19,755	\$35,145 \$188,571 \$12,528 \$10,857 \$47,667 \$49,767 \$50,547 \$15,228 \$71,406 \$43,683 \$16,485 \$10,371 \$109,071 \$20,613 \$0 \$96,525 \$23,394 \$111,855 \$46,371 \$21,126 \$19,755	\$22,110 \$35,145 \$188,571 \$12,528 \$10,857 \$47,667 \$50,547 \$15,228 \$71,406 \$43,683 \$16,485 \$10,371 \$109,071 \$20,613 \$0 \$96,525 \$23,394 \$111,855 \$46,371 \$21,126 \$19,755
351101 351105 351106 351108 351110 351112 351113 351114 351115 351118 351119 351125 351126 351127 351129 351130 351132 351133 351134 351134	ATKINS TEL CO, INC AYRSHIRE FARMERS MUT ALPINE COMM. BALDWIN-NASHVILLE BARNES CITY COOP BERNARD TEL COOP BERNARD TEL COOP BROOKLYN MUTUAL TEL THE BURT TEL CO BUTLER-BREMER MUTUAL CASCADE TEL CO CASEY MUTUAL TEL CO CENTER JUNCTION TEL CENTRAL SCOTT TEL CO CENTURYTEL-CHESTER FRONTIER OF IOWA THE CITIZENS MUTUAL CLARENCE TEL CO CLEAR LAKE INDEPEND C-M-L TEL COOP ASSN COLO TEL CO COON CREEK TEL CO COON VALLEY COOP TEL COOPERATIVE TEL CO	\$74,213 \$117,541 \$587,551 \$61,025 \$55,048 \$109,564 \$216,614 \$196,001 \$64,045 \$246,990 \$156,792 \$66,456 \$52,497 \$453,719 \$112,164 \$0 \$402,191 \$83,062 \$456,596 \$235,968 \$73,167 \$67,413 \$124,152 \$255,870	\$79,020 \$132,072 \$680,940 \$47,664 \$43,668 \$180,516 \$169,284 \$58,908 \$276,804 \$167,352 \$62,988 \$41,496 \$438,840 \$72,936 \$0 \$0 \$434,592 \$86,964 \$447,552 \$183,156 \$78,300 \$71,064 \$96,864 \$214,896	\$88,440 \$140,580 \$754,284 \$50,112 \$43,428 \$190,668 \$199,068 \$202,188 \$60,912 \$285,624 \$174,732 \$65,940 \$41,484 \$436,284 \$82,452 \$0 \$386,100 \$93,576 \$447,420 \$185,484 \$84,504 \$79,020 \$100,260 \$219,972	\$35,145 \$188,571 \$12,528 \$10,857 \$47,667 \$49,767 \$50,547 \$15,228 \$71,406 \$43,683 \$16,485 \$10,371 \$109,071 \$20,613 \$96,525 \$23,394 \$111,855 \$46,371 \$21,126 \$19,755 \$25,065 \$54,993	\$22,110 \$35,145 \$188,571 \$12,528 \$10,857 \$47,667 \$49,767 \$50,547 \$15,228 \$71,406 \$43,683 \$16,485 \$10,371 \$109,071 \$20,613 \$0 \$96,525 \$23,394 \$111,855 \$46,371 \$21,126 \$19,755 \$25,065 \$54,993	\$35,145 \$188,571 \$12,528 \$10,857 \$47,667 \$49,767 \$50,547 \$15,228 \$71,406 \$43,683 \$16,485 \$10,371 \$109,071 \$20,613 \$96,525 \$23,394 \$111,855 \$46,371 \$21,126 \$19,755 \$25,065 \$54,993	\$22,110 \$35,145 \$188,571 \$12,528 \$10,857 \$47,667 \$49,767 \$50,547 \$15,228 \$71,406 \$43,683 \$16,485 \$10,371 \$109,071 \$20,613 \$0 \$96,525 \$23,394 \$111,855 \$46,371 \$21,126 \$19,755 \$25,065 \$54,993
351101 351105 351106 351107 351108 351110 351112 351113 351114 351115 351118 3511121 351125 351126 351127 351129 351130 351132 351133 351134 351137 351139	ATKINS TEL CO, INC AYRSHIRE FARMERS MUT ALPINE COMM. BALDWIN-NASHVILLE BARNES CITY COOP BERNARD TEL CO INC BREDA TEL COOP BROOKLYN MUTUAL TEL THE BURT TEL CO BUTLER-BREMER MUTUAL CASCADE TEL CO CASEY MUTUAL TEL CO CENTER JUNCTION TEL CENTRAL SCOTT TEL CO CENTURYTEL-CHESTER FRONTIER OF IOWA THE CITIZENS MUTUAL CLARENCE TEL CO CEARL LAKE INDEPEND C-M-L TEL COOP ASSN COLO TEL CO COON CREEK TEL CO COON VALLEY COOP TEL COOPERATIVE TEL CO CORN BELT TEL CO CORN BELT TEL CO	\$74,213 \$117,541 \$587,551 \$61,025 \$55,048 \$109,564 \$216,614 \$196,001 \$64,045 \$246,990 \$156,792 \$66,456 \$52,497 \$453,719 \$112,164 \$0 \$402,191 \$83,062 \$456,596 \$235,968 \$73,167 \$67,413 \$124,152 \$255,870 \$75,671	\$79,020 \$132,072 \$680,940 \$47,664 \$43,668 \$180,516 \$187,536 \$169,284 \$58,908 \$276,804 \$167,352 \$62,988 \$41,496 \$438,840 \$72,936 \$0 \$434,592 \$86,964 \$447,552 \$183,156 \$78,300 \$71,064 \$96,864 \$214,896 \$83,520	\$88,440 \$140,580 \$754,284 \$50,112 \$43,428 \$190,668 \$199,068 \$202,188 \$60,912 \$285,624 \$174,732 \$65,940 \$41,484 \$436,284 \$82,452 \$0 \$386,100 \$93,576 \$447,420 \$185,484 \$84,504 \$79,020 \$100,260 \$219,972 \$86,988 \$60,828 \$111,804	\$35,145 \$188,571 \$12,528 \$10,857 \$47,667 \$49,767 \$50,547 \$15,228 \$71,406 \$43,683 \$16,485 \$10,371 \$109,071 \$20,613 \$0 \$96,525 \$23,394 \$111,855 \$46,371 \$21,126 \$19,755 \$25,065 \$25,065 \$25,065 \$25,065 \$25,065 \$25,065 \$25,065	\$22,110 \$35,145 \$188,571 \$12,528 \$10,857 \$47,667 \$49,767 \$50,547 \$15,228 \$71,406 \$43,683 \$16,485 \$10,371 \$109,071 \$20,613 \$0 \$96,525 \$23,394 \$111,855 \$46,371 \$21,126 \$19,755 \$25,065 \$54,993 \$21,747	\$35,145 \$188,571 \$12,528 \$10,857 \$47,667 \$49,767 \$50,547 \$15,228 \$71,406 \$43,683 \$16,485 \$10,371 \$109,071 \$20,613 \$0 \$96,525 \$23,394 \$111,855 \$46,371 \$21,126 \$19,755 \$25,065 \$54,993 \$21,747	\$22,110 \$35,145 \$188,571 \$12,528 \$10,857 \$47,667 \$49,767 \$50,547 \$15,228 \$71,406 \$43,683 \$16,485 \$10,371 \$109,071 \$20,613 \$0 \$96,525 \$23,394 \$111,855 \$46,371 \$21,126 \$19,755 \$25,065 \$54,993 \$21,747
351101 351105 351106 351107 351108 351110 351112 351113 351114 351115 351114 351125 351126 351127 351129 351130 351132 351133 351134 351136 351137 351139 351131	ATKINS TEL CO, INC AYRSHIRE FARMERS MUT ALPINE COMM. BALDWIN-NASHVILLE BARNES CITY COOP BERNARD TEL COOP BERNARD TEL COOP BEROKLYN MUTUAL TEL THE BURT TEL CO BUTLER-BREMER MUTUAL CASCADE TEL CO CASEY MUTUAL TEL CO CENTER JUNCTION TEL CENTRAL SCOTT TEL CO CENTURYTEL-CHESTER FRONTIER OF IOWA THE CITIZENS MUTUAL CLARENCE TEL CO CLEAR LAKE INDEPEND C-M-L TEL COOP ASSN COLO TEL CO COON CREEK TEL CO COON VALLEY COOP TEL COOPERATIVE TEL CO COMN BELT TEL CO CUMBERLAND TEL CO DANVILLE MUTUAL TEL DEFIANCE TEL CO	\$74,213 \$117,541 \$587,551 \$61,025 \$55,048 \$109,564 \$216,614 \$196,001 \$64,045 \$246,990 \$156,792 \$66,456 \$52,497 \$453,719 \$112,164 \$0 \$402,191 \$83,062 \$456,596 \$235,968 \$73,167 \$67,413 \$124,152 \$255,870 \$75,671 \$65,245 \$104,701 \$62,649	\$79,020 \$132,072 \$680,940 \$47,664 \$43,668 \$180,516 \$169,284 \$58,908 \$276,804 \$167,352 \$62,988 \$41,496 \$438,840 \$72,936 \$0 \$434,592 \$86,964 \$447,552 \$183,156 \$78,300 \$71,064 \$96,864 \$214,896 \$83,520 \$59,268 \$103,320 \$48,888	\$88,440 \$140,580 \$754,284 \$50,112 \$43,428 \$190,668 \$199,068 \$202,188 \$60,912 \$285,624 \$174,732 \$65,940 \$41,484 \$436,284 \$82,452 \$0 \$386,100 \$93,576 \$447,420 \$185,484 \$84,504 \$79,020 \$100,260 \$219,972 \$86,988 \$60,828 \$111,804 \$48,408	\$35,145 \$188,571 \$12,528 \$10,857 \$47,667 \$49,767 \$50,547 \$15,228 \$71,406 \$43,683 \$16,485 \$10,371 \$109,071 \$20,613 \$0 \$96,525 \$23,394 \$111,855 \$46,371 \$21,126 \$19,755 \$25,065 \$54,993 \$21,747 \$15,207 \$27,951 \$12,102	\$22,110 \$35,145 \$188,571 \$12,528 \$10,857 \$47,667 \$49,767 \$50,547 \$15,228 \$71,406 \$43,683 \$16,485 \$10,371 \$20,613 \$0 \$96,525 \$23,394 \$111,855 \$46,371 \$21,126 \$19,755 \$25,065 \$54,993 \$21,747 \$15,207 \$27,951 \$12,102	\$35,145 \$188,571 \$12,528 \$10,857 \$47,667 \$49,767 \$15,228 \$71,406 \$43,683 \$16,485 \$10,371 \$109,071 \$20,613 \$0 \$96,525 \$23,394 \$111,855 \$46,371 \$21,126 \$19,755 \$25,065 \$54,993 \$21,747 \$15,207 \$27,951 \$12,102	\$22,110 \$35,145 \$188,571 \$12,528 \$10,857 \$47,667 \$49,767 \$50,547 \$15,228 \$71,406 \$43,683 \$16,485 \$10,371 \$20,613 \$0 \$96,525 \$23,394 \$111,855 \$46,371 \$21,126 \$19,755 \$25,065 \$54,993 \$21,747 \$15,207 \$27,951 \$12,102
351101 351105 351106 351108 351110 351112 351113 351114 351115 351118 351119 351125 351126 351127 351129 351130 351132 351134 351134 351134 351134 351137 351139 351141 351146 351147	ATKINS TEL CO, INC AYRSHIRE FARMERS MUT ALPINE COMM. BALDWIN-NASHVILLE BARNES CITY COOP BERNARD TEL COOP BERNARD TEL COOP BROOKLYN MUTUAL TEL THE BURT TEL CO BUTLER-BREMER MUTUAL CASCADE TEL CO CASEY MUTUAL TEL CO CENTER JUNCTION TEL CENTRAL SCOTT TEL CO CENTURYTEL-CHESTER FRONTIER OF IOWA THE CITIZENS MUTUAL CLARENCE TEL CO CLEAR LAKE INDEPEND C-M-L TEL COOP ASSN COLO TEL CO COON CREEK TEL CO COON CREEK TEL CO COON BELT TEL CO COMBELT TEL CO CUMBERLAND TEL CO DANVILLE MUTUAL TEL DEFIANCE TEL CO DIXON TEL CO DIXON TEL CO DIXON TEL CO	\$74,213 \$117,541 \$587,551 \$61,025 \$55,048 \$109,564 \$216,614 \$196,001 \$64,045 \$246,990 \$156,792 \$66,456 \$52,497 \$453,719 \$112,164 \$0 \$402,191 \$83,062 \$456,596 \$235,968 \$73,167 \$67,413 \$124,152 \$255,870 \$75,671 \$65,245 \$104,701 \$62,649 \$70,079	\$79,020 \$132,072 \$680,940 \$47,664 \$43,668 \$180,516 \$187,536 \$169,284 \$58,908 \$276,804 \$167,352 \$62,988 \$41,496 \$438,840 \$72,936 \$0 \$434,592 \$86,964 \$447,552 \$183,156 \$78,300 \$71,064 \$96,864 \$214,896 \$83,520 \$59,268 \$103,320 \$48,888 \$75,708	\$88,440 \$140,580 \$754,284 \$50,112 \$43,428 \$190,668 \$199,068 \$202,188 \$60,912 \$285,624 \$174,732 \$65,940 \$41,484 \$436,284 \$82,452 \$0 \$386,100 \$93,576 \$447,420 \$185,484 \$84,504 \$79,020 \$100,260 \$219,972 \$86,988 \$60,828 \$111,804 \$48,408 \$79,500	\$35,145 \$188,571 \$12,528 \$10,857 \$47,667 \$49,767 \$50,547 \$15,228 \$71,406 \$43,683 \$16,485 \$10,371 \$109,071 \$20,613 \$0 \$96,525 \$23,394 \$111,855 \$46,371 \$21,126 \$19,755 \$25,065	\$22,110 \$35,145 \$188,571 \$12,528 \$10,857 \$47,667 \$49,767 \$50,547 \$15,228 \$71,406 \$43,683 \$16,485 \$109,071 \$20,613 \$0 \$96,525 \$23,394 \$111,855 \$46,371 \$21,126 \$19,755 \$25,065 \$54,993 \$21,747 \$15,207 \$27,951 \$12,102 \$19,875	\$35,145 \$188,571 \$12,528 \$10,857 \$47,667 \$49,767 \$50,547 \$15,228 \$71,406 \$43,683 \$16,485 \$10,371 \$109,071 \$20,613 \$0 \$96,525 \$23,394 \$111,855 \$46,371 \$21,126 \$19,755 \$25,065	\$22,110 \$35,145 \$188,571 \$12,528 \$10,857 \$47,667 \$49,767 \$50,547 \$15,228 \$71,406 \$43,683 \$16,485 \$10,371 \$109,071 \$20,613 \$96,525 \$23,394 \$111,855 \$46,371 \$21,126 \$19,755 \$25,065 \$54,993 \$21,747 \$15,207 \$27,951 \$12,102 \$19,875
351101 351105 351106 351107 351108 351110 351112 351113 351114 351115 351119 351121 351126 351127 351129 351129 351130 351132 351133 351134 351136 351137 351139 351131 351141 351147 351149 351149 351150 351150	ATKINS TEL CO, INC AYRSHIRE FARMERS MUT ALPINE COMM. BALDWIN-NASHVILLE BARNES CITY COOP BERNARD TEL CO INC BREDA TEL COOP BROOKLYN MUTUAL TEL THE BURT TEL CO BUTLER-BREMER MUTUAL CASCADE TEL CO CASEY MUTUAL TEL CO CENTER JUNCTION TEL CENTRAL SCOTT TEL CO CENTURYTEL-CHESTER FRONTIER OF IOWA THE CITIZENS MUTUAL CLARENCE TEL CO CEAR LAKE INDEPEND C-M-L TEL COOP ASSN COLO TEL CO COON CREEK TEL CO COON VALLEY COOP TEL COOPERATIVE TEL CO COMBELL TEL CO COMBELT TEL CO DANVILLE MUTUAL TEL DEFIANCE TEL CO DUMONT TEL CO	\$74,213 \$117,541 \$587,551 \$61,025 \$55,048 \$109,564 \$216,614 \$196,001 \$64,045 \$246,990 \$156,792 \$66,456 \$52,497 \$453,719 \$112,164 \$0 \$402,191 \$83,062 \$456,596 \$235,968 \$73,167 \$67,413 \$124,152 \$255,870 \$75,671 \$65,245 \$104,701 \$62,649 \$70,079 \$159,996	\$79,020 \$132,072 \$680,940 \$47,664 \$43,668 \$180,516 \$187,536 \$169,284 \$58,908 \$276,804 \$167,352 \$62,988 \$41,496 \$438,840 \$72,936 \$0 \$434,592 \$86,964 \$447,552 \$183,156 \$78,300 \$71,064 \$96,864 \$214,896 \$83,520 \$59,268 \$103,320 \$48,888 \$75,708 \$180,456	\$88,440 \$140,580 \$754,284 \$50,112 \$43,428 \$190,668 \$199,068 \$202,188 \$60,912 \$285,624 \$174,732 \$65,940 \$41,484 \$436,284 \$82,452 \$0 \$386,100 \$93,576 \$447,420 \$185,484 \$84,504 \$79,020 \$100,260 \$219,972 \$86,988 \$60,828 \$111,800 \$79,500 \$201,096	\$35,145 \$188,571 \$12,528 \$10,857 \$47,667 \$49,767 \$50,547 \$15,228 \$71,406 \$43,683 \$16,485 \$10,371 \$109,071 \$20,613 \$0 \$96,525 \$23,394 \$111,855 \$46,371 \$21,126 \$19,755 \$25,065 \$25,4993 \$21,747 \$15,207 \$27,951 \$12,102 \$19,875 \$50,274	\$22,110 \$35,145 \$188,571 \$12,528 \$10,857 \$47,667 \$49,767 \$50,547 \$15,228 \$71,406 \$43,683 \$16,485 \$10,371 \$109,071 \$20,613 \$0 \$96,525 \$23,394 \$111,855 \$46,371 \$21,126 \$19,755 \$25,065 \$54,993 \$21,747 \$15,207 \$27,951 \$12,102 \$19,875 \$50,274	\$35,145 \$188,571 \$12,528 \$10,857 \$47,667 \$49,767 \$50,547 \$15,228 \$71,406 \$43,683 \$16,485 \$10,371 \$109,071 \$20,613 \$0 \$96,525 \$23,394 \$111,855 \$46,371 \$21,126 \$19,755 \$25,065 \$54,993 \$21,747 \$15,207 \$27,951 \$12,102 \$19,875 \$50,274	\$22,110 \$35,145 \$188,571 \$12,528 \$10,857 \$47,667 \$49,767 \$50,547 \$15,228 \$71,406 \$43,683 \$16,485 \$10,371 \$109,071 \$20,613 \$0 \$96,525 \$23,394 \$111,855 \$46,371 \$21,126 \$19,755 \$25,065 \$54,993 \$21,747 \$15,207 \$27,951 \$12,102 \$19,875 \$50,274
351101 351105 351106 351107 351108 351110 351112 351114 351115 351118 351112 351121 351125 351126 351127 351129 351130 351132 351133 351134 351136 351137 351139 351134 351136 351137 351149 351149 351149 351149 351152	ATKINS TEL CO, INC AYRSHIRE FARMERS MUT ALPINE COMM. BALDWIN-NASHVILLE BARNES CITY COOP BERNARD TEL CO INC BREDA TEL COOP BROOKLYN MUTUAL TEL THE BURT TEL CO BUTLER-BREMER MUTUAL CASCADE TEL CO CASEY MUTUAL TEL CO CENTER JUNCTION TEL CENTRAL SCOTT TEL CO CENTER JUNCTION TEL CENTRAL SCOTT TEL CO CENTER TEL CO CENTER SWUTUAL CLARENCE TEL CO CLEAR LAKE INDEPEND C-M-L TEL COOP ASSN COLO TEL CO COON CREEK TEL CO COON VALLEY COOP TEL COOPERATIVE TEL CO CUMBERLAND TEL CO DANVILLE MUTUAL TEL DEFIANCE TEL CO DIXON TEL CO DUMONT TEL CO DUNNKERTON TEL COOP	\$74,213 \$117,541 \$587,551 \$61,025 \$55,048 \$109,564 \$216,614 \$196,001 \$64,045 \$246,990 \$156,792 \$66,456 \$52,497 \$453,719 \$112,164 \$0 \$402,191 \$83,062 \$456,596 \$235,968 \$73,167 \$67,413 \$124,152 \$255,870 \$75,671 \$65,245 \$104,701 \$62,649 \$70,079 \$159,996 \$87,933	\$79,020 \$132,072 \$680,940 \$47,664 \$43,668 \$180,516 \$169,284 \$58,908 \$276,804 \$167,325 \$62,988 \$41,496 \$438,840 \$72,936 \$0 \$434,592 \$86,964 \$447,552 \$183,156 \$78,300 \$71,064 \$96,864 \$214,896 \$33,520 \$43,520 \$43,520 \$43,520 \$44,552 \$13,156 \$75,708 \$10,320 \$48,888 \$75,708 \$180,456 \$93,084	\$88,440 \$140,580 \$754,284 \$50,112 \$43,428 \$190,668 \$199,068 \$202,188 \$60,912 \$285,624 \$174,732 \$65,940 \$41,484 \$436,284 \$82,452 \$0 \$386,100 \$93,576 \$447,420 \$185,484 \$84,504 \$79,020 \$100,260 \$219,972 \$86,988 \$60,828 \$111,804 \$48,408 \$79,500 \$201,096 \$93,660	\$35,145 \$188,571 \$12,528 \$10,857 \$47,667 \$49,767 \$50,547 \$15,228 \$71,406 \$43,683 \$16,485 \$10,371 \$20,613 \$0 \$96,525 \$23,394 \$111,855 \$46,371 \$21,126 \$19,755 \$25,065 \$54,993 \$21,747 \$15,207 \$27,951 \$12,102 \$19,875 \$50,274 \$23,415	\$22,110 \$35,145 \$188,571 \$12,528 \$10,857 \$47,667 \$50,547 \$15,228 \$71,406 \$43,683 \$16,485 \$10,371 \$109,071 \$20,613 \$0 \$96,525 \$23,394 \$111,855 \$446,371 \$21,126 \$19,755 \$25,065 \$54,993 \$21,747 \$15,207 \$27,951 \$12,102 \$19,875 \$50,274 \$23,415	\$35,145 \$188,571 \$12,528 \$10,857 \$47,667 \$49,767 \$50,547 \$15,228 \$71,406 \$43,683 \$16,485 \$10,371 \$20,613 \$0 \$96,525 \$23,394 \$111,855 \$46,371 \$21,126 \$19,755 \$25,065 \$54,993 \$21,747 \$15,207 \$27,951 \$12,102 \$19,875 \$50,274 \$23,415	\$22,110 \$35,145 \$188,571 \$12,528 \$10,857 \$47,667 \$50,547 \$50,547 \$15,228 \$71,406 \$43,683 \$16,485 \$10,371 \$109,071 \$20,613 \$0 \$96,525 \$23,394 \$111,855 \$46,371 \$21,126 \$19,755 \$25,065 \$54,993 \$21,747 \$15,207 \$27,951 \$12,102 \$19,875 \$50,274 \$23,415
351101 351105 351106 351107 351108 351110 351112 351113 351114 351115 351118 351125 351126 351127 351129 351130 351132 351133 351134 351136 351137 351139 351141 351140 351141 351149 351147 351149 351150 351152	ATKINS TEL CO, INC AYRSHIRE FARMERS MUT ALPINE COMM. BALDWIN-NASHVILLE BARNES CITY COOP BERNARD TEL CO INC BREDA TEL COOP BERNARD TEL CO OP BERNARD TEL COOP BERNARD TEL COOP BERNARD TEL COOP BERNARD TEL COOP BOOKLYN MUTUAL TEL THE BURT TEL CO CASEY MUTUAL TEL CO CASEY MUTUAL TEL CO CENTER JUNCTION TEL CENTRAL SCOTT TEL CO CENTURYTEL-CHESTER FRONTIER OF IOWA THE CITIZENS MUTUAL CLARENCE TEL CO CLEAR LAKE INDEPEND C-M-L TEL COOP ASSN COLO TEL CO COON CREEK TEL CO COON VALLEY COOP TEL COOPERATIVE TEL CO CORN BELT TEL CO CUMBERLAND TEL CO DANVILLE MUTUAL TEL DEFIANCE TEL CO DUNKERTON TEL CO DUMONT TEL CO DUMONT TEL CO DUNKERTON TEL COOP EAST BUCHANAN COOP	\$74,213 \$117,541 \$587,551 \$61,025 \$55,048 \$109,564 \$216,614 \$196,001 \$64,045 \$246,990 \$156,792 \$66,456 \$52,497 \$453,719 \$112,164 \$00 \$402,191 \$83,062 \$456,596 \$235,968 \$73,167 \$67,413 \$124,152 \$255,870 \$75,671 \$65,245 \$104,701 \$62,649 \$70,079 \$159,996 \$87,933 \$177,798	\$79,020 \$132,072 \$680,940 \$47,664 \$43,668 \$180,516 \$169,284 \$58,908 \$276,804 \$167,352 \$62,988 \$41,496 \$438,840 \$72,936 \$0 \$434,592 \$86,964 \$447,552 \$183,156 \$78,300 \$71,064 \$96,864 \$214,896 \$83,520 \$59,268 \$103,320 \$48,888 \$75,708 \$103,320 \$48,888 \$75,708 \$103,320	\$88,440 \$140,580 \$754,284 \$50,112 \$43,428 \$190,668 \$199,068 \$202,188 \$60,912 \$285,624 \$174,732 \$65,940 \$41,484 \$436,284 \$82,452 \$0 \$386,100 \$93,576 \$447,420 \$185,484 \$84,504 \$79,020 \$100,260 \$219,972 \$86,988 \$60,828 \$111,804 \$48,408 \$79,500 \$201,096 \$93,660 \$181,092	\$35,145 \$188,571 \$12,528 \$10,857 \$47,667 \$49,767 \$50,547 \$15,228 \$71,406 \$43,683 \$16,485 \$10,371 \$109,071 \$20,613 \$0 \$96,525 \$23,394 \$111,855 \$46,371 \$21,126 \$19,755 \$25,065 \$54,993 \$21,747 \$15,207 \$27,951 \$12,102 \$19,875 \$50,274 \$23,415 \$45,273	\$22,110 \$35,145 \$188,571 \$12,528 \$10,857 \$47,667 \$49,767 \$50,547 \$115,228 \$71,406 \$43,683 \$16,485 \$10,371 \$109,071 \$20,613 \$00 \$96,525 \$23,394 \$111,855 \$46,371 \$21,126 \$19,755 \$25,065 \$54,993 \$21,747 \$15,207 \$27,951 \$12,102 \$19,875 \$50,274 \$23,415 \$45,273	\$35,145 \$188,571 \$12,528 \$10,857 \$47,667 \$49,767 \$50,547 \$15,228 \$71,406 \$43,683 \$16,485 \$109,071 \$20,613 \$0 \$96,525 \$23,394 \$111,855 \$46,371 \$21,126 \$19,755 \$25,065 \$54,993 \$21,747 \$15,207 \$27,951 \$12,102 \$19,875 \$50,274 \$23,415 \$45,273	\$22,110 \$35,145 \$188,571 \$12,528 \$10,857 \$47,667 \$49,767 \$50,547 \$15,228 \$71,406 \$43,683 \$16,485 \$10,371 \$109,071 \$20,613 \$0 \$96,525 \$23,394 \$111,855 \$46,371 \$21,126 \$19,755 \$25,065 \$54,993 \$21,747 \$15,207 \$27,951 \$12,102 \$19,875 \$50,274 \$23,415 \$45,273
351101 351105 351106 351108 351110 351112 351113 351114 351115 351119 351125 351126 351127 351129 351130 351132 351134 351134 351134 351134 351134 351135 351136 351137 351149 351149 351150 351150 351150 351156 351157	ATKINS TEL CO, INC AYRSHIRE FARMERS MUT ALPINE COMM. BALDWIN-NASHVILLE BARNES CITY COOP BERNARD TEL CO INC BREDA TEL COOP BEROKLYN MUTUAL TEL THE BURT TEL CO BUTLER-BREMER MUTUAL CASCADE TEL CO CASEY MUTUAL TEL CO CENTER JUNCTION TEL CENTRAL SCOTT TEL CO CENTER JUNCTION TEL CENTRAL SCOTT TEL CO CENTURYTEL-CHESTER FRONTIER OF IOWA THE CITIZENS MUTUAL CLARENCE TEL CO CLEAR LAKE INDEPEND C-M-L TEL COOP ASSN COLO TEL CO COON CREEK TEL CO COON VALLEY COOP TEL COOPERATIVE TEL CO CUMBERLAND TEL CO DANVILLE MUTUAL TEL DEFIANCE TEL CO DUNON TEL CO DUNKERTON TEL COOP EAST BUCHANAN COOP ELLSWORTH COOP ASSN	\$74,213 \$117,541 \$587,551 \$61,025 \$55,048 \$109,564 \$216,614 \$196,001 \$64,045 \$246,990 \$156,792 \$66,456 \$52,497 \$453,719 \$112,164 \$0 \$402,191 \$83,062 \$456,596 \$235,968 \$73,167 \$67,413 \$124,152 \$255,870 \$75,671 \$65,245 \$104,701 \$62,649 \$70,079 \$159,996 \$87,933 \$177,798 \$126,633	\$79,020 \$132,072 \$680,940 \$47,664 \$43,668 \$180,516 \$169,284 \$58,908 \$276,804 \$167,352 \$62,988 \$41,496 \$438,840 \$72,936 \$0 \$434,592 \$86,964 \$447,552 \$183,156 \$78,300 \$71,064 \$96,864 \$214,896 \$83,520 \$59,268 \$103,320 \$48,888 \$75,708 \$180,456 \$93,084 \$173,160 \$103,488	\$88,440 \$140,580 \$754,284 \$50,112 \$43,428 \$190,668 \$199,068 \$202,188 \$60,912 \$285,624 \$174,732 \$65,940 \$41,484 \$436,284 \$82,452 \$0 \$386,100 \$93,576 \$447,420 \$185,484 \$84,504 \$79,020 \$100,260 \$219,972 \$86,988 \$60,828 \$111,804 \$48,408 \$79,500 \$201,096 \$93,660 \$181,092 \$105,624	\$35,145 \$188,571 \$12,528 \$10,857 \$47,667 \$49,767 \$50,547 \$15,228 \$71,406 \$43,683 \$16,485 \$10,371 \$109,071 \$20,613 \$0 \$96,525 \$23,394 \$111,855 \$46,371 \$21,126 \$19,755 \$25,065 \$54,993 \$21,747 \$15,207 \$27,951 \$12,102 \$19,875 \$50,274 \$23,415 \$46,371 \$21,202 \$19,875 \$50,274 \$23,415 \$46,273 \$26,406	\$22,110 \$35,145 \$188,571 \$12,528 \$10,857 \$47,667 \$49,767 \$50,547 \$15,228 \$71,406 \$43,683 \$16,485 \$10,371 \$109,071 \$20,613 \$0 \$96,525 \$23,394 \$111,855 \$46,371 \$21,126 \$19,755 \$25,065 \$54,993 \$21,747 \$15,207 \$27,951 \$12,102 \$19,875 \$50,274 \$23,415 \$46,273 \$26,406	\$35,145 \$188,571 \$12,528 \$10,857 \$47,667 \$49,767 \$50,547 \$15,228 \$71,406 \$43,683 \$16,485 \$10,371 \$109,071 \$20,613 \$0 \$96,525 \$23,394 \$111,855 \$46,371 \$21,126 \$19,755 \$25,065 \$54,993 \$21,747 \$15,207 \$27,951 \$12,102 \$19,875 \$50,274 \$23,415 \$46,273 \$26,406	\$22,110 \$35,145 \$188,571 \$12,528 \$10,857 \$47,667 \$49,767 \$50,547 \$15,228 \$71,406 \$43,683 \$16,485 \$10,371 \$109,071 \$20,613 \$0 \$96,525 \$23,394 \$111,855 \$46,371 \$21,126 \$19,755 \$25,065 \$54,993 \$21,747 \$15,207 \$27,951 \$12,102 \$19,875 \$50,274 \$23,415 \$46,273 \$26,406
351101 351105 351106 351108 351110 351112 351113 351114 351115 351118 351119 351129 351129 351129 351129 351132 351132 351132 351133 351134 351136 351137 351139 351140 351147 351149 351150 351152 351153	ATKINS TEL CO, INC AYRSHIRE FARMERS MUT ALPINE COMM. BALDWIN-NASHVILLE BARNES CITY COOP BERNARD TEL CO INC BREDA TEL COOP BROOKLYN MUTUAL TEL THE BURT TEL CO BUTLER-BREMER MUTUAL CASCADE TEL CO CASEY MUTUAL TEL CO CENTER JUNCTION TEL COTTON TEL CO CENTURYTEL-CHESTER FRONTIER OF IOWA THE CITIZENS MUTUAL CLARENCE TEL CO CLEAR LAKE INDEPEND C-M-L TEL COOP ASSN COLO TEL CO COON CREEK TEL CO COON CREEK TEL CO COMBELT TEL CO DANVILLEY COOP TEL COOPERATIVE TEL CO DIXON TEL CO DUMONT TEL CO PEAST BUCHANAN COOP ELLSWORTH COOP ASSN MINBURN TEL CO	\$74,213 \$117,541 \$587,551 \$61,025 \$55,048 \$109,564 \$216,614 \$196,001 \$64,045 \$246,990 \$156,792 \$66,456 \$52,497 \$453,719 \$112,164 \$0 \$402,191 \$83,062 \$456,596 \$235,968 \$73,167 \$67,413 \$124,152 \$255,870 \$75,671 \$65,245 \$104,701 \$62,649 \$70,079 \$159,996 \$87,933 \$177,798 \$126,633 \$63,987	\$79,020 \$132,072 \$680,940 \$47,664 \$43,668 \$180,516 \$187,536 \$169,284 \$58,908 \$276,804 \$167,352 \$62,988 \$41,496 \$438,840 \$72,936 \$0 \$434,592 \$86,964 \$447,552 \$183,156 \$78,300 \$71,064 \$96,864 \$214,896 \$83,520 \$59,268 \$103,320 \$48,888 \$75,708 \$180,456 \$93,084 \$173,160 \$103,488 \$71,004	\$88,440 \$140,580 \$754,284 \$50,112 \$43,428 \$190,668 \$199,068 \$202,188 \$60,912 \$285,624 \$174,732 \$65,940 \$41,484 \$436,284 \$82,452 \$0 \$386,100 \$93,576 \$447,420 \$185,484 \$84,504 \$79,020 \$100,260 \$219,972 \$86,988 \$60,828 \$111,804 \$48,408 \$79,500 \$201,096 \$93,660 \$181,092 \$105,624 \$111,768	\$35,145 \$188,571 \$12,528 \$10,857 \$47,667 \$49,767 \$50,547 \$15,228 \$71,406 \$43,683 \$16,485 \$10,371 \$109,071 \$20,613 \$0 \$96,525 \$23,394 \$111,855 \$46,371 \$21,126 \$19,755 \$25,065 \$25,065 \$25,065 \$21,747 \$15,207 \$21,747 \$15,207 \$21,795 \$21,795 \$21,795 \$21,795 \$21,795 \$21,795 \$21,795 \$21,795 \$22,795 \$22,795 \$23,415 \$45,273 \$26,406 \$18,564	\$22,110 \$35,145 \$188,571 \$12,528 \$10,857 \$47,667 \$49,767 \$50,547 \$15,228 \$71,406 \$43,683 \$16,485 \$109,071 \$20,613 \$0 \$96,525 \$23,394 \$111,855 \$46,371 \$21,126 \$19,755 \$25,065 \$24,993 \$21,747 \$15,207 \$27,951 \$12,102 \$19,875 \$50,274 \$23,415 \$45,273 \$26,406 \$18,564	\$35,145 \$188,571 \$12,528 \$10,857 \$47,667 \$49,767 \$50,547 \$15,228 \$71,406 \$43,683 \$16,485 \$10,371 \$109,071 \$20,613 \$0 \$96,525 \$23,394 \$111,855 \$46,371 \$21,126 \$19,755 \$25,065 \$54,993 \$21,747 \$15,207 \$27,951 \$12,102 \$19,875 \$50,274 \$23,415 \$45,273 \$26,406 \$37,320	\$22,110 \$35,145 \$188,571 \$12,528 \$10,857 \$47,667 \$49,767 \$50,547 \$15,228 \$71,406 \$43,683 \$16,485 \$10,371 \$109,071 \$20,613 \$0 \$96,525 \$23,394 \$111,855 \$46,371 \$21,126 \$19,755 \$25,065 \$54,993 \$21,747 \$15,207 \$27,951 \$12,102 \$19,875 \$50,274 \$23,415 \$45,273 \$26,406 \$37,320
351101 351105 351106 351107 351108 351110 351112 351113 351114 351115 351121 351126 351127 351129 351129 351129 351130 351132 351132 351134 351136 351137 351139 351131 351141 351146 351147 351149 351150 351153 351153 351153 351153	ATKINS TEL CO, INC AYRSHIRE FARMERS MUT ALPINE COMM. BALDWIN-NASHVILLE BARNES CITY COOP BERNARD TEL CO INC BREDA TEL COOP BROOKLYN MUTUAL TEL THE BURT TEL CO BUTLER-BREMER MUTUAL CASCADE TEL CO CASEY MUTUAL TEL CO CENTER JUNCTION TEL CENTRAL SCOTT TEL CO CENTER JUNCTION TEL CENTRAL SCOTT TEL CO CENTURYTEL-CHESTER FRONTIER OF IOWA THE CITIZENS MUTUAL CLARENCE TEL CO CLEAR LAKE INDEPEND C-M-L TEL COOP ASSN COLO TEL CO COON CREEK TEL CO COON VALLEY COOP TEL COOPERATIVE TEL CO DANVILLE MUTUAL TEL DEFIANCE TEL CO DIXON TEL CO DUMONT TEL CO DUMONT TEL CO DUMONT TEL CO DUNKERTON TEL COOP EAST BUCHANAN COOP ELLSWORTH COOP FARMERS & BUSINESSME	\$74,213 \$117,541 \$587,551 \$61,025 \$55,048 \$109,564 \$216,614 \$196,001 \$64,045 \$246,990 \$156,792 \$66,456 \$52,497 \$453,719 \$112,164 \$0 \$402,191 \$83,062 \$456,596 \$235,968 \$73,167 \$67,413 \$124,152 \$255,870 \$75,671 \$65,245 \$104,701 \$62,649 \$70,079 \$159,996 \$87,933 \$177,798 \$126,633 \$63,987 \$126,029	\$79,020 \$132,072 \$680,940 \$47,664 \$43,668 \$180,516 \$169,284 \$58,908 \$276,804 \$167,352 \$62,988 \$41,496 \$438,840 \$72,936 \$0 \$434,592 \$86,964 \$447,552 \$183,156 \$78,300 \$71,064 \$96,864 \$214,896 \$214,896 \$214,896 \$33,520 \$59,268 \$103,320 \$48,888 \$75,708 \$180,456 \$93,084 \$173,160 \$103,488 \$71,004 \$129,588	\$88,440 \$140,580 \$754,284 \$50,112 \$43,428 \$190,668 \$199,068 \$202,188 \$60,912 \$285,624 \$174,732 \$65,940 \$41,484 \$436,284 \$82,452 \$0 \$386,100 \$93,576 \$447,420 \$185,484 \$84,504 \$79,020 \$100,260 \$219,972 \$86,988 \$60,828 \$111,804 \$48,408 \$79,500 \$201,096 \$93,660 \$181,092 \$105,624 \$111,768 \$138,720	\$35,145 \$188,571 \$12,528 \$10,857 \$47,667 \$49,767 \$50,547 \$15,228 \$71,406 \$43,683 \$16,485 \$10,371 \$20,613 \$0 \$96,525 \$23,394 \$111,855 \$46,371 \$21,126 \$19,755 \$25,065 \$54,993 \$21,747 \$15,207 \$27,951 \$12,102 \$19,875 \$45,273 \$25,064 \$45,273 \$26,406 \$18,564 \$34,680	\$22,110 \$35,145 \$188,571 \$12,528 \$10,857 \$47,667 \$49,767 \$50,547 \$15,228 \$71,406 \$43,683 \$16,485 \$10,371 \$109,071 \$20,613 \$0 \$96,525 \$23,394 \$111,855 \$46,371 \$21,126 \$19,755 \$25,065 \$54,933 \$21,126 \$19,755 \$25,065 \$54,933 \$21,126 \$19,755 \$25,065 \$54,933 \$21,126 \$19,755 \$25,065 \$54,933 \$21,126 \$19,755 \$25,065 \$54,933 \$21,126 \$19,755 \$22,065 \$54,933 \$21,126 \$19,755 \$22,065 \$54,933 \$21,126 \$19,755 \$22,065 \$54,933 \$21,126 \$19,875 \$550,274 \$23,415 \$45,273 \$26,406 \$18,564 \$34,680	\$35,145 \$188,571 \$12,528 \$10,857 \$47,667 \$49,767 \$50,547 \$15,228 \$71,406 \$43,683 \$16,485 \$10,371 \$109,071 \$20,613 \$0 \$96,525 \$23,394 \$111,855 \$46,371 \$21,126 \$19,755 \$25,065 \$54,993 \$21,747 \$15,207 \$27,951 \$12,102 \$19,875 \$50,274 \$23,415 \$45,273 \$26,406 \$37,320 \$34,680	\$22,110 \$35,145 \$188,571 \$12,528 \$10,857 \$47,667 \$49,767 \$50,547 \$15,228 \$71,406 \$43,683 \$16,485 \$10,371 \$109,071 \$20,613 \$0 \$96,525 \$23,394 \$111,855 \$46,371 \$21,126 \$19,755 \$25,065 \$54,933 \$21,747 \$15,207 \$27,951 \$12,102 \$19,875 \$50,274 \$23,415 \$45,273 \$26,406 \$37,320 \$34,680
351101 351105 351106 351107 351108 351110 3511112 351113 351114 351115 351112 351125 351126 351127 351129 351130 351132 351133 351134 351136 351137 351139 351141 351149 351147 351149 351150 351152 351153 351156 351157 351158	ATKINS TEL CO, INC AYRSHIRE FARMERS MUT ALPINE COMM. BALDWIN-NASHVILLE BARNES CITY COOP BERNARD TEL CO INC BREDA TEL COOP BERNARD TEL CO INC BREDA TEL COOP BEROKLYN MUTUAL TEL THE BURT TEL CO BUTLER-BREMER MUTUAL CASCADE TEL CO CASEY MUTUAL TEL CO CENTER JUNCTION TEL CENTRAL SCOTT TEL CO CENTER JUNCTION TEL CENTRAL SCOTT TEL CO CENTURYTEL-CHESTER FRONTIER OF IOWA THE CITIZENS MUTUAL CLARENCE TEL CO CLEAR LAKE INDEPEND C-M-L TEL COOP ASSN COON CREEK TEL CO COON CREEK TEL CO COON VALLEY COOP TEL COOPERATIVE TEL CO COMN BELT TEL CO CUMBERLAND TEL CO DIXON TEL CO DUMONT TEL CO DUMONT TEL CO DUNKERTON TEL COOP EAST BUCHANAN COOP ELLSWORTH COOP ASSN MINBURN TEL CO FARMERS & BUSINESSME FARMERS COOP TEL CO	\$74,213 \$117,541 \$587,551 \$61,025 \$55,048 \$109,564 \$216,614 \$196,001 \$64,045 \$246,990 \$156,792 \$66,456 \$52,497 \$453,719 \$112,164 \$402,191 \$83,062 \$456,596 \$235,968 \$73,167 \$67,413 \$124,152 \$255,870 \$75,671 \$65,245 \$104,701 \$62,649 \$70,079 \$159,996 \$87,933 \$177,798 \$126,629 \$126,029 \$135,744	\$79,020 \$132,072 \$680,940 \$47,664 \$43,668 \$180,516 \$169,284 \$58,908 \$276,804 \$167,352 \$62,988 \$41,496 \$438,840 \$72,936 \$0 \$434,592 \$86,964 \$447,552 \$183,156 \$78,300 \$71,064 \$96,864 \$214,896 \$33,520 \$59,268 \$103,320 \$48,888 \$75,708 \$103,488 \$75,708 \$103,488 \$71,004 \$103,488 \$71,004 \$103,488 \$71,004 \$103,488 \$71,004	\$88,440 \$140,580 \$754,284 \$50,112 \$43,428 \$190,668 \$199,068 \$202,188 \$60,912 \$285,624 \$174,732 \$65,940 \$41,484 \$436,284 \$82,452 \$0 \$386,100 \$93,576 \$447,420 \$185,484 \$84,504 \$79,500 \$219,972 \$86,988 \$60,828 \$111,804 \$48,408 \$79,500 \$201,096 \$219,972 \$105,624 \$111,764 \$111,764 \$111,764 \$111,764 \$111,764 \$111,764 \$111,764 \$111,764 \$111,764	\$35,145 \$188,571 \$12,528 \$10,857 \$47,667 \$49,767 \$50,547 \$15,228 \$71,406 \$43,683 \$16,485 \$10,371 \$109,071 \$20,613 \$0 \$96,525 \$23,394 \$111,855 \$46,371 \$21,126 \$19,755 \$25,065 \$54,993 \$21,747 \$15,207 \$27,951 \$12,102 \$19,875 \$50,274 \$23,415 \$45,273 \$26,406 \$18,564 \$34,680 \$39,078	\$22,110 \$35,145 \$188,571 \$12,528 \$10,857 \$47,667 \$49,767 \$50,547 \$15,228 \$71,406 \$43,683 \$16,485 \$10,371 \$109,071 \$20,613 \$96,525 \$23,394 \$111,855 \$46,371 \$21,126 \$19,755 \$25,065 \$54,993 \$21,747 \$15,207 \$27,951 \$12,102 \$19,875 \$50,274 \$23,415 \$45,273 \$26,406 \$18,564 \$34,680 \$39,078	\$35,145 \$188,571 \$12,528 \$10,857 \$47,667 \$49,767 \$15,228 \$71,406 \$43,683 \$16,485 \$10,371 \$109,071 \$20,613 \$0 \$96,525 \$23,394 \$111,855 \$46,371 \$21,126 \$19,755 \$25,065 \$54,993 \$21,747 \$15,207 \$27,951 \$12,102 \$19,875 \$50,274 \$23,415 \$45,273 \$26,406 \$37,320 \$34,680 \$39,078	\$22,110 \$35,145 \$188,571 \$12,528 \$10,857 \$47,667 \$50,547 \$15,228 \$71,406 \$43,683 \$16,485 \$10,371 \$20,613 \$0 \$96,525 \$23,394 \$111,855 \$46,371 \$21,126 \$19,755 \$25,065 \$54,993 \$21,747 \$15,207 \$27,951 \$12,102 \$19,875 \$50,274 \$23,415 \$45,273 \$26,406 \$37,320 \$34,680 \$39,078
351101 351105 351106 351107 351108 351110 351112 351113 351114 351115 3511125 351126 351127 351129 351130 351132 351134 351136 351137 351134 351136 351137 351141 351147 351149 351150 351152 351153 351152 351153	ATKINS TEL CO, INC AYRSHIRE FARMERS MUT ALPINE COMM. BALDWIN-NASHVILLE BARNES CITY COOP BERNARD TEL COOP BERNARD TEL COOP BERNARD TEL COOP BEROKLYN MUTUAL TEL THE BURT TEL CO BUTLER-BREMER MUTUAL CASCADE TEL CO CASEY MUTUAL TEL CO CENTER JUNCTION TEL CENTRAL SCOTT TEL CO CENTER JUNCTION TEL CENTRAL SCOTT TEL CO CENTURYTEL-CHESTER FRONTIER OF IOWA THE CITIZENS MUTUAL CLARENCE TEL CO CLEAR LAKE INDEPEND C-M-L TEL COOP ASSN COLO TEL CO COON CREEK TEL CO COON VALLEY COOP TEL COOPERATIVE TEL CO CUMBERLAND TEL CO DANVILLE MUTUAL TEL DEFIANCE TEL CO DUMONT TEL CO DUMONT TEL CO DUNKERTON TEL COOP EAST BUCHANAN COOP ELLSWORTH COOP ASSN MINBURN TEL CO FARMERS & BUSINESSME FARMERS COOP TEL CO FARMERS & MERCHANTS	\$74,213 \$117,541 \$587,551 \$61,025 \$55,048 \$109,564 \$216,614 \$196,001 \$64,045 \$246,990 \$156,792 \$66,456 \$52,497 \$453,719 \$112,164 \$0 \$402,191 \$83,062 \$456,596 \$235,968 \$73,167 \$67,413 \$124,152 \$255,870 \$75,671 \$65,245 \$104,701 \$62,649 \$70,079 \$159,996 \$87,933 \$177,798 \$126,633 \$63,987 \$126,029 \$135,744 \$92,421	\$79,020 \$132,072 \$680,940 \$47,664 \$43,668 \$180,516 \$169,284 \$58,908 \$276,804 \$167,352 \$62,988 \$41,496 \$438,840 \$72,936 \$0 \$434,592 \$86,964 \$447,552 \$183,156 \$78,300 \$71,064 \$214,896 \$83,520 \$96,864 \$214,896 \$83,520 \$59,268 \$103,320 \$48,888 \$75,708 \$180,456 \$93,084 \$71,004 \$103,488 \$71,004 \$129,588 \$1103,488 \$71,004 \$129,588 \$146,400 \$94,896	\$88,440 \$140,580 \$754,284 \$50,112 \$43,428 \$190,668 \$199,068 \$202,188 \$60,912 \$285,624 \$174,732 \$65,940 \$41,484 \$436,284 \$82,452 \$0 \$386,100 \$93,576 \$447,420 \$185,484 \$84,504 \$79,020 \$110,260 \$219,972 \$86,988 \$60,828 \$111,804 \$48,408 \$79,500 \$201,096 \$93,660 \$181,092 \$105,624 \$111,768 \$138,720 \$156,312 \$98,820	\$35,145 \$188,571 \$12,528 \$10,857 \$47,667 \$49,767 \$50,547 \$15,228 \$71,406 \$43,683 \$16,485 \$10,371 \$109,071 \$20,613 \$0 \$96,525 \$23,394 \$111,855 \$46,371 \$21,126 \$19,755 \$25,065 \$54,993 \$21,747 \$15,207 \$27,951 \$12,102 \$19,875 \$50,274 \$23,415 \$46,371 \$21,102 \$19,875 \$21,747 \$15,207 \$27,951 \$12,102 \$19,875 \$346,371 \$21,102 \$19,875 \$21,410	\$22,110 \$35,145 \$188,571 \$12,528 \$10,857 \$47,667 \$49,767 \$50,547 \$15,228 \$71,406 \$43,683 \$16,485 \$10,371 \$109,071 \$20,613 \$0 \$96,525 \$23,394 \$111,855 \$46,371 \$21,126 \$19,755 \$25,065 \$54,993 \$21,747 \$15,207 \$27,951 \$12,102 \$19,875 \$50,274 \$23,415 \$46,374 \$34,680 \$34,680 \$39,078 \$24,705	\$35,145 \$188,571 \$12,528 \$10,857 \$47,667 \$49,767 \$15,228 \$71,406 \$43,683 \$16,485 \$10,371 \$109,071 \$20,613 \$6,525 \$23,394 \$111,855 \$46,371 \$21,126 \$19,755 \$25,065 \$54,993 \$21,747 \$15,207 \$27,951 \$12,102 \$19,875 \$50,274 \$23,415 \$45,273 \$26,406 \$37,320 \$34,680 \$39,078 \$24,705	\$22,110 \$35,145 \$188,571 \$12,528 \$10,857 \$47,667 \$49,767 \$50,547 \$15,228 \$71,406 \$43,683 \$16,485 \$10,371 \$20,613 \$00 \$96,525 \$23,394 \$111,855 \$46,371 \$21,126 \$19,755 \$25,065 \$54,993 \$21,747 \$15,207 \$27,951 \$12,102 \$19,875 \$50,274 \$23,415 \$45,273 \$26,406 \$37,320 \$34,680 \$39,078 \$24,705
351101 351105 351106 351107 351108 351110 3511112 351113 351114 351115 351112 351125 351126 351127 351129 351130 351132 351133 351134 351136 351137 351139 351141 351149 351147 351149 351150 351152 351153 351156 351157 351158	ATKINS TEL CO, INC AYRSHIRE FARMERS MUT ALPINE COMM. BALDWIN-NASHVILLE BARNES CITY COOP BERNARD TEL CO INC BREDA TEL COOP BERNARD TEL CO INC BREDA TEL COOP BEROKLYN MUTUAL TEL THE BURT TEL CO BUTLER-BREMER MUTUAL CASCADE TEL CO CASEY MUTUAL TEL CO CENTER JUNCTION TEL CENTRAL SCOTT TEL CO CENTER JUNCTION TEL CENTRAL SCOTT TEL CO CENTURYTEL-CHESTER FRONTIER OF IOWA THE CITIZENS MUTUAL CLARENCE TEL CO CLEAR LAKE INDEPEND C-M-L TEL COOP ASSN COON CREEK TEL CO COON CREEK TEL CO COON VALLEY COOP TEL COOPERATIVE TEL CO COMN BELT TEL CO CUMBERLAND TEL CO DIXON TEL CO DUMONT TEL CO DUMONT TEL CO DUNKERTON TEL COOP EAST BUCHANAN COOP ELLSWORTH COOP ASSN MINBURN TEL CO FARMERS & BUSINESSME FARMERS COOP TEL CO	\$74,213 \$117,541 \$587,551 \$61,025 \$55,048 \$109,564 \$216,614 \$196,001 \$64,045 \$246,990 \$156,792 \$66,456 \$52,497 \$453,719 \$112,164 \$0 \$402,191 \$83,062 \$456,596 \$235,968 \$73,167 \$67,413 \$124,152 \$255,870 \$75,671 \$65,245 \$104,701 \$65,245 \$104,701 \$65,264 \$70,079 \$159,996 \$77,079 \$75,074	\$79,020 \$132,072 \$680,940 \$47,664 \$43,668 \$180,516 \$169,284 \$58,908 \$276,804 \$167,352 \$62,988 \$41,496 \$438,840 \$72,936 \$0 \$434,592 \$86,964 \$447,552 \$183,156 \$78,300 \$71,064 \$96,864 \$214,896 \$83,520 \$59,268 \$103,320 \$103,320 \$103,488 \$75,708 \$180,456 \$93,084 \$173,160 \$103,488 \$71,004 \$129,588 \$146,400 \$94,896 \$274,368	\$88,440 \$140,580 \$754,284 \$50,112 \$43,428 \$190,668 \$199,068 \$199,068 \$202,188 \$60,912 \$285,624 \$174,732 \$65,940 \$41,484 \$436,284 \$82,452 \$0 \$386,100 \$93,576 \$447,420 \$185,484 \$84,504 \$79,020 \$100,260 \$219,972 \$86,988 \$60,828 \$111,804 \$48,408 \$79,500 \$201,096 \$93,660 \$181,092 \$105,624 \$111,768 \$138,720 \$156,312 \$98,820 \$378,576	\$35,145 \$188,571 \$12,528 \$10,857 \$47,667 \$49,767 \$50,547 \$15,228 \$71,406 \$43,683 \$16,485 \$10,371 \$109,071 \$20,613 \$0 \$96,525 \$23,394 \$111,855 \$46,371 \$21,126 \$19,755 \$25,065 \$25,075	\$22,110 \$35,145 \$188,571 \$12,528 \$10,857 \$47,667 \$49,767 \$50,547 \$15,228 \$71,406 \$43,683 \$16,485 \$109,071 \$20,613 \$0 \$96,525 \$23,394 \$111,855 \$46,371 \$21,126 \$19,755 \$25,065 \$54,993 \$21,747 \$15,207 \$27,951 \$12,102 \$19,875 \$50,274 \$23,415 \$45,273 \$26,406 \$18,564 \$34,680 \$39,078 \$24,705 \$94,644	\$35,145 \$188,571 \$12,528 \$10,857 \$47,667 \$49,767 \$50,547 \$15,228 \$71,406 \$43,683 \$16,485 \$10,371 \$109,071 \$20,613 \$0 \$96,525 \$23,394 \$111,855 \$46,371 \$21,126 \$19,755 \$25,065	\$22,110 \$35,145 \$188,571 \$12,528 \$10,857 \$47,667 \$49,767 \$50,547 \$15,228 \$71,406 \$43,683 \$16,485 \$10,371 \$20,613 \$0 \$96,525 \$23,394 \$111,855 \$46,371 \$21,126 \$19,755 \$25,065 \$54,993 \$21,747 \$15,207 \$27,951 \$12,102 \$19,875 \$50,274 \$23,415 \$45,273 \$26,406 \$37,320 \$34,680 \$39,078 \$24,705 \$94,644
351101 351105 351106 351108 351110 351112 351113 351114 351115 351118 351112 351125 351126 351127 351129 351130 351132 351134 351134 351136 351137 351139 351134 351140 351147 351149 351150 351152 351153 351156 351157 351158 351156 351156 351166 351166	ATKINS TEL CO, INC AYRSHIRE FARMERS MUT ALPINE COMM. BALDWIN-NASHVILLE BARNES CITY COOP BERNARD TEL COOP BERNARD TEL COOP BERNARD TEL COOP BROOKLYN MUTUAL TEL THE BURT TEL CO BUTLER-BREMER MUTUAL CASCADE TEL CO CASEY MUTUAL TEL CO CENTER JUNCTION TEL CENTRAL SCOTT TEL CO CENTURYTEL-CHESTER FRONTIER OF IOWA THE CITIZENS MUTUAL CLARENCE TEL CO CLEAR LAKE INDEPEND C-M-L TEL COOP ASSN COLO TEL CO COON CREEK TEL CO COON VALLEY COOP TEL COOPERATIVE TEL CO CUMBERLAND TEL CO DANVILLE MUTUAL TEL DEFIANCE TEL CO DUNONT TEL CO DUMONT TEL CO DUMONT TEL CO DUMONT TEL CO FARMERS & BUSINESSME FARMERS COOP TEL CO FARMERS & MERCHANTS FARMERS MUTUAL COOP	\$74,213 \$117,541 \$587,551 \$61,025 \$55,048 \$109,564 \$216,614 \$196,001 \$64,045 \$246,990 \$156,792 \$66,456 \$52,497 \$453,719 \$112,164 \$0 \$402,191 \$83,062 \$456,596 \$235,968 \$73,167 \$67,413 \$124,152 \$255,870 \$75,671 \$65,245 \$104,701 \$62,649 \$70,079 \$159,996 \$87,933 \$177,798 \$126,633 \$63,987 \$126,029 \$135,744 \$92,421	\$79,020 \$132,072 \$680,940 \$47,664 \$43,668 \$180,516 \$169,284 \$58,908 \$276,804 \$167,352 \$62,988 \$41,496 \$438,840 \$72,936 \$0 \$434,592 \$86,964 \$447,552 \$183,156 \$78,300 \$71,064 \$214,896 \$83,520 \$96,864 \$214,896 \$83,520 \$59,268 \$103,320 \$48,888 \$75,708 \$180,456 \$93,084 \$71,004 \$103,488 \$71,004 \$129,588 \$1103,488 \$71,004 \$129,588 \$146,400 \$94,896	\$88,440 \$140,580 \$754,284 \$50,112 \$43,428 \$190,668 \$199,068 \$202,188 \$60,912 \$285,624 \$174,732 \$65,940 \$41,484 \$436,284 \$82,452 \$0 \$386,100 \$93,576 \$447,420 \$185,484 \$84,504 \$79,020 \$110,260 \$219,972 \$86,988 \$60,828 \$111,804 \$48,408 \$79,500 \$201,096 \$93,660 \$181,092 \$105,624 \$111,768 \$138,720 \$156,312 \$98,820	\$35,145 \$188,571 \$12,528 \$10,857 \$47,667 \$49,767 \$50,547 \$15,228 \$71,406 \$43,683 \$16,485 \$10,371 \$109,071 \$20,613 \$0 \$96,525 \$23,394 \$111,855 \$46,371 \$21,126 \$19,755 \$25,065 \$54,993 \$21,747 \$15,207 \$27,951 \$12,102 \$19,875 \$50,274 \$23,415 \$46,371 \$21,102 \$19,875 \$21,747 \$15,207 \$27,951 \$12,102 \$19,875 \$346,371 \$21,102 \$19,875 \$21,410	\$22,110 \$35,145 \$188,571 \$12,528 \$10,857 \$47,667 \$49,767 \$50,547 \$15,228 \$71,406 \$43,683 \$16,485 \$10,371 \$109,071 \$20,613 \$0 \$96,525 \$23,394 \$111,855 \$46,371 \$21,126 \$19,755 \$25,065 \$54,993 \$21,747 \$15,207 \$27,951 \$12,102 \$19,875 \$50,274 \$23,415 \$46,374 \$34,680 \$34,680 \$39,078 \$24,705	\$35,145 \$188,571 \$12,528 \$10,857 \$47,667 \$49,767 \$15,228 \$71,406 \$43,683 \$16,485 \$10,371 \$109,071 \$20,613 \$6,525 \$23,394 \$111,855 \$46,371 \$21,126 \$19,755 \$25,065 \$54,993 \$21,747 \$15,207 \$27,951 \$12,102 \$19,875 \$50,274 \$23,415 \$45,273 \$26,406 \$37,320 \$34,680 \$39,078 \$24,705	\$22,110 \$35,145 \$188,571 \$12,528 \$10,857 \$47,667 \$49,767 \$50,547 \$15,228 \$71,406 \$43,683 \$16,485 \$10,371 \$20,613 \$00 \$96,525 \$23,394 \$111,855 \$46,371 \$21,126 \$19,755 \$25,065 \$54,993 \$21,747 \$15,207 \$27,951 \$12,102 \$19,875 \$50,274 \$23,415 \$45,273 \$26,406 \$37,320 \$34,680 \$39,078 \$24,705
351101 351105 351106 351107 351108 351110 3511112 351113 351114 351115 3511121 351125 351126 351127 351129 351130 351132 351133 351134 351134 351134 351135 351136 351137 351146 351147 351149 351150 351152 351153 351153 351156 351152 351153 351156 351156 351158 351166 351169 351168 351169 351169 351169 351169 351169 351169	ATKINS TEL CO, INC AYRSHIRE FARMERS MUT ALPINE COMM. BALDWIN-NASHVILLE BARNES CITY COOP BERNARD TEL CO INC BREDA TEL COOP BROOKLYN MUTUAL TEL THE BURT TEL CO BUTLER-BREMER MUTUAL CASCADE TEL CO CASEY MUTUAL TEL CO CENTER JUNCTION TEL COENTER JUNCTION TEL COTTON TEL CO CENTURYTEL-CHESTER FRONTIER OF IOWA THE CITIZENS MUTUAL CLARENCE TEL CO COON CREEK TEL CO COON CREEK TEL CO COON CREEK TEL CO COON VALLEY COOP TEL COOPERATIVE TEL CO COMBELL TEL CO DIXON TEL CO DIXON TEL CO DIXON TEL CO DUMONT TEL CO DUMONT TEL CO FARMERS & BUSINESSME FARMERS COOP TEL CO FARMERS & METUAL COOP FARMERS MUTUAL COOP FARMERS MUTUAL COOP FARMERS MUTUAL COOP	\$74,213 \$117,541 \$587,551 \$61,025 \$55,048 \$109,564 \$216,614 \$196,001 \$64,045 \$246,990 \$156,792 \$66,456 \$52,497 \$453,719 \$112,164 \$0 \$402,191 \$83,062 \$456,596 \$235,968 \$73,167 \$67,413 \$124,152 \$255,870 \$75,671 \$65,245 \$104,701 \$62,649 \$70,079 \$159,996 \$87,933 \$177,798 \$126,633 \$63,987 \$126,029 \$135,744 \$92,421 \$484,256 \$67,212	\$79,020 \$132,072 \$680,940 \$47,664 \$43,668 \$180,516 \$187,536 \$169,284 \$558,908 \$276,804 \$167,352 \$62,988 \$41,496 \$438,840 \$72,936 \$0 \$4434,552 \$86,964 \$444,7552 \$183,156 \$78,300 \$71,064 \$96,864 \$214,896 \$83,520 \$59,268 \$103,320 \$48,888 \$75,708 \$180,456 \$93,084 \$173,160 \$103,488 \$71,004 \$129,588 \$146,400 \$94,896 \$274,368 \$68,400	\$88,440 \$140,580 \$754,284 \$50,112 \$43,428 \$190,668 \$199,068 \$202,188 \$60,912 \$285,624 \$174,732 \$65,940 \$41,484 \$436,284 \$82,452 \$0 \$386,100 \$93,576 \$447,420 \$185,484 \$84,504 \$79,020 \$100,260 \$219,972 \$86,988 \$60,828 \$111,804 \$48,408 \$79,500 \$201,096 \$93,660 \$111,768 \$138,720 \$156,312 \$98,820 \$378,576 \$71,700	\$35,145 \$188,571 \$12,528 \$10,857 \$47,667 \$49,767 \$50,547 \$15,228 \$71,406 \$43,683 \$16,485 \$10,371 \$109,071 \$20,613 \$0 \$96,525 \$23,394 \$111,855 \$46,371 \$21,126 \$19,755 \$25,065 \$54,993 \$21,747 \$15,207 \$27,951 \$12,102 \$19,875 \$50,274 \$23,415 \$45,273 \$26,406 \$18,564 \$34,680 \$39,078 \$24,705 \$94,644 \$17,925	\$22,110 \$35,145 \$188,571 \$12,528 \$10,857 \$47,667 \$49,767 \$50,547 \$15,228 \$71,406 \$43,683 \$16,485 \$10,371 \$109,071 \$20,613 \$0 \$96,525 \$23,394 \$111,855 \$46,371 \$21,126 \$19,755 \$25,065 \$54,993 \$21,747 \$15,207 \$27,951 \$12,102 \$19,875 \$50,274 \$23,415 \$45,273 \$26,406 \$18,564 \$34,680 \$39,078 \$24,705 \$94,644 \$17,925	\$35,145 \$188,571 \$12,528 \$10,857 \$47,667 \$49,767 \$50,547 \$15,228 \$71,406 \$43,683 \$16,485 \$10,371 \$20,613 \$0 \$96,525 \$23,394 \$111,855 \$46,371 \$21,126 \$19,755 \$25,065 \$54,993 \$21,747 \$15,207 \$27,951 \$12,102 \$19,875 \$54,983 \$21,747 \$15,207 \$27,951 \$12,102 \$19,875 \$45,273 \$26,406 \$37,320 \$34,680 \$39,078 \$24,705 \$94,644 \$17,925 \$44,883	\$22,110 \$35,145 \$188,571 \$12,528 \$10,857 \$47,667 \$50,547 \$15,228 \$71,406 \$43,683 \$16,485 \$10,371 \$109,071 \$20,613 \$96,525 \$23,394 \$111,855 \$46,371 \$21,126 \$19,755 \$25,065 \$54,939 \$21,747 \$15,207 \$27,951 \$12,102 \$19,875 \$54,937 \$21,126 \$39,755 \$25,065 \$54,939 \$21,747 \$21,126 \$39,755 \$25,065 \$54,930 \$21,747 \$23,415 \$45,273 \$26,406 \$37,320 \$34,680 \$39,078 \$24,705 \$94,644 \$17,925

Table 3.15
Total High Cost Support Payment Projections by Study Area

	1		105-					
Study Area ID Code	Study Area Name	1998 Total	1999 Total	2000 Total	2000 1st Quarter	2000 2nd Quarter	2000 3rd Quarter	2000 4th Quarter
רו Code	Study Area Name	Total	Total	ı Ulai	ı ət Qualtel	Ziiu Quditei	Jiu Quallel	Hui Quallei
351173	FARMERS MUTUAL COOP	\$223,968	\$255,468	\$263,976	\$65,994	\$65,994	\$65,994	\$65,994
351174	FARMERS MUTUAL TEL	\$197,341	\$167,952	\$171,444	\$42,861	\$42,861	\$42,861	\$42,861
351175	FARMERS TEL CO - BAT	\$60,973	\$53,784	\$56,868	\$14,217	\$14,217	\$14,217	\$14,217
351176	FARMERS TEL CO-ESSEX	\$109,538	\$83,268	\$125,580	\$31,395	\$31,395	\$31,395	\$31,395
351177 351179	FARMERS TEL CO -RICE FENTON CO-OP TEL CO	\$260,870 \$63,860	\$237,576 \$53,076	\$250,080 \$53,484	\$62,520 \$13,371	\$62,520 \$13,371	\$62,520 \$13,371	\$62,520 \$13,371
351179	GTE NORTH INC IA	\$1,556,978	\$0	\$0	\$13,371	\$13,371	\$13,371	\$13,371
351187	MID-IOWA TEL CO	\$121,588	\$133,788	\$134,076	\$33,519	\$33,519	\$33,519	\$33,519
351188	GOLDFIELD TEL CO	\$68,843	\$75,756	\$77,928	\$19,482	\$19,482	\$19,482	\$19,482
351189	RIVER VALLEY COOP	\$131,922	\$129,720	\$136,512	\$34,128	\$34,128	\$34,128	\$34,128
351191 351195	GRAND MOUND COOP TEL GRISWOLD CO-OP TEL	\$70,783	\$76,104 \$261,492	\$75,540 \$263,208	\$18,885 \$65,802	\$18,885	\$18,885	\$18,885 \$65,802
351195	HAWKEYE TEL CO	\$259,606 \$62,530	\$60,888	\$63,132	\$15,783	\$65,802 \$15,783	\$65,802 \$15,783	\$15,783
351202	HOSPERS TEL EXCH INC	\$75,885	\$84,624	\$84,036	\$21,009	\$21,009	\$21,009	\$21,009
351203	HUBBARD COOP ASSN	\$76,040	\$81,540	\$85,620	\$21,405	\$21,405	\$21,405	\$21,405
351205	HUXLEY COOP TEL CO	\$168,335	\$175,764	\$189,000	\$47,250	\$47,250	\$47,250	\$47,250
351206	IAMO TEL CO - IA	\$124,986	\$98,124	\$101,436	\$25,359	\$25,359	\$25,359	\$25,359
351207 351209	CONTEL IA DBA GTE IA	\$0 \$104.305	\$0	\$0	\$0 \$44.730	\$0 \$44.730	\$0 \$44.730	\$0 \$44.730
351209	INTERSTATE 35 TEL CO JEFFERSON TEL CO -IA	\$191,295 \$176,920	\$158,304 \$261,876	\$166,956 \$349,092	\$41,739 \$87,273	\$41,739 \$87,273	\$41,739 \$87,273	\$41,739 \$87,273
351213	JORDAN SOLDIER VLY	\$176,208	\$100,044	\$77,100	\$19,275	\$19,275	\$19,275	\$19,275
351214	KALONA COOP TEL CO	\$172,520	\$166,668	\$169,860	\$42,465	\$42,465	\$42,465	\$42,465
351217	KEYSTONE FRMS COOP	\$183,446	\$147,588	\$152,832	\$38,208	\$38,208	\$38,208	\$38,208
351220	LA PORTE CITY TEL CO	\$172,690	\$174,828	\$187,344	\$46,836	\$46,836	\$46,836	\$46,836
351222	LA MOTTE TEL CO	\$78,741 \$50,742	\$85,932	\$80,292	\$20,073	\$20,073	\$20,073	\$20,073
351223 351225	LAUREL TEL CO, INC LEHIGH VALLEY COOP	\$59,742 \$232,000	\$46,848 \$223,512	\$47,172 \$231,960	\$11,793 \$57,990	\$11,793 \$57,990	\$11,793 \$57,990	\$11,793 \$57,990
331223	IOWA (CONT.)	Ψ232,000	ΨΖΖΟ,Ο1Ζ	Ψ231,300	ψ51,550	ψ51,330	ψ51,330	ψ31,330
351228	LONE ROCK CO-OP TEL	\$61,783	\$46,452	\$48,444	\$12,111	\$12,111	\$12,111	\$12,111
351229	LOST NATION-ELWOOD	\$51,872	\$72,612	\$156,432	\$34,200	\$34,200	\$44,016	\$44,016
351230	NORTHEAST IOWA TEL	\$219,880	\$226,956	\$248,100	\$62,025	\$62,025	\$62,025	\$62,025
351232 351235	LYNNVILLE TEL. CO. MANILLA TEL CO	\$61,976 \$66,874	\$47,712 \$71,112	\$74,964 \$73,632	\$18,741	\$18,741	\$18,741 \$18,408	\$18,741 \$18,409
351235	MARNE & ELK HORN TEL	\$247,054	\$71,112 \$200,556	\$73,632 \$212,292	\$18,408 \$53,073	\$18,408 \$53,073	\$10,406 \$53,073	\$18,408 \$53,073
351238	MARTELLE COOP ASSN	\$62,295	\$48,756	\$48,360	\$12,090	\$12,090	\$12,090	\$12,090
351239	MASSENA TEL CO	\$124,335	\$98,664	\$104,220	\$26,055	\$26,055	\$26,055	\$26,055
351241	MECHANICSVILLE TEL	\$80,605	\$85,032	\$90,216	\$22,554	\$22,554	\$22,554	\$22,554
	MILES COOP TEL ASSN	\$74,353	\$80,160	\$85,692	\$21,423	\$21,423	\$21,423	\$21,423
351243	MILLER TEL CO - IA	\$47,592	\$39,144	\$37,896	\$9,474	\$9,474	\$9,474	\$9,474
351245 351246	MINBURN TEL CO MINERVA VALLEY TEL	\$67,972 \$124,927	\$63,096 \$106,008	\$66,612 \$110,604	\$16,653 \$27,651	\$16,653 \$27,651	\$16,653 \$27,651	\$16,653 \$27,651
351247	MODERN COOP TEL CO	\$233,739	\$178,944	\$179,556	\$44,889	\$44,889	\$44,889	\$44,889
351248	MONTEZUMA MUTUAL TEL	\$223,236	\$200,820	\$191,112	\$47,778	\$47,778	\$47,778	\$47,778
351250	MUTUAL TEL CO	\$70,231	\$74,544	\$81,612	\$20,403	\$20,403	\$20,403	\$20,403
351251	MEDIAPOLIS TEL CO	\$220,693	\$234,336	\$255,360	\$63,840	\$63,840	\$63,840	\$63,840
351252 351257	MUTUAL TEL CO NORTH ENGLISH COOP	\$373,031 \$74,255	\$362,616 \$78,216	\$368,100 \$83,028	\$92,025 \$20.757	\$92,025 \$20,757	\$92,025 \$20,757	\$92,025 \$20,757
351257	NORTH ENGLISH COOP NORTHERN IOWA TEL CO	\$440,671	\$374,304	\$381,096	\$20,737 \$95,274	\$95,274	\$20,737 \$95,274	\$20,737 \$95,274
351260	NORTHWEST IOWA TEL	\$667,804	\$791,676	\$759,984	\$189,996	\$189,996	\$189,996	\$189,996
351261	NORTHWEST TEL COOP	\$242,549	\$187,896	\$190,092	\$47,523	\$47,523	\$47,523	\$47,523
351262	NORWAY RURAL TEL CO	\$70,434	\$76,836	\$80,088	\$20,022	\$20,022	\$20,022	\$20,022
	OGDEN TEL CO INC	\$143,639	\$142,128	\$149,496	\$37,374	\$37,374	\$37,374	\$37,374
351264 351265	OLIN TEL CO, INC ONSLOW COOP TEL ASSN	\$124,681 \$60,139	\$107,004 \$45,672	\$117,072 \$46,848	\$29,268 \$11,712	\$29,268 \$11,712	\$29,268 \$11,712	\$29,268 \$11,712
351265	ORAN MUTUAL TEL CO	\$59,332	\$45,672 \$44,004	\$45,848 \$45,816	\$11,712 \$11,454	\$11,712 \$11,454	\$11,712 \$11,454	\$11,712 \$11,454
351269	PALO COOP TEL ASSN	\$77,569	\$71,424	\$70,128	\$17,532	\$17,532	\$17,532	\$17,532
351270	PALMER MUTUAL TEL CO	\$61,466	\$48,468	\$49,560	\$12,390	\$12,390	\$12,390	\$12,390
351271	PANORA COOP TEL ASSN	\$160,821	\$163,332	\$138,312	\$34,578	\$34,578	\$34,578	\$34,578
351273	PEOPLES TEL CO - IA	\$84,820	\$91,164	\$94,548	\$23,637	\$23,637	\$23,637	\$23,637
351274	CENTURYTEL-POSTVILLE	\$180,193 \$58,804	\$169,848 \$45,432	\$192,120 \$46,452	\$48,030 \$11,613	\$48,030 \$11,613	\$48,030 \$11,613	\$48,030 \$11,613
351275 351276	PRAIRIEBURG TEL CO PRESTON TEL CO	\$58,804 \$119,959	\$45,432 \$127,524	\$46,452 \$132,120	\$11,613 \$33,030	\$11,613 \$33,030	\$11,613 \$33,030	\$11,613 \$33,030
351276	RADCLIFFE TEL CO	\$60,645	\$63,972	\$62,844	\$15,711	\$15,711	\$15,711	\$35,030 \$15,711
351278	READLYN TEL CO	\$74,075	\$78,876	\$83,364	\$20,841	\$20,841	\$20,841	\$20,841
351280	RINGSTED TEL CO	\$68,358	\$62,028	\$65,208	\$16,302	\$16,302	\$16,302	\$16,302
351282	ROCKWELL COOP ASSN	\$243,430	\$190,644	\$198,792	\$49,698	\$49,698	\$49,698	\$49,698
351283	ROYAL TEL CO RUTHVEN TEL EXCHANGE	\$201,741 \$66,594	\$131,856	\$142,596 \$98,424	\$35,649 \$34,606	\$35,649	\$35,649	\$35,649
351284 351285	SAC COUNTY MUTUAL	\$66,594 \$125,327	\$96,228 \$128,676	\$98,424 \$136,068	\$24,606 \$34,017	\$24,606 \$34,017	\$24,606 \$34,017	\$24,606 \$34,017
351203	SCHALLER TEL CO	\$323,250	\$236,268	\$287,700	\$34,017 \$71,925	\$71,925	\$71,925	\$71,925
351292	SEARSBORO TEL CO	\$293,019	\$160,248	\$104,796	\$26,199	\$26,199	\$26,199	\$26,199
351293	SHARON TEL CO	\$137,813	\$142,812	\$150,744	\$37,686	\$37,686	\$37,686	\$37,686
351294	SCRANTON TEL CO	\$71,096	\$69,840	\$74,616	\$18,654	\$18,654	\$18,654	\$18,654
351295	SHELL ROCK TEL CO	\$100,003	\$99,024	\$129,600 \$315,553	\$32,400	\$32,400	\$32,400	\$32,400
351297 351298	HEART OF IOWA COOP SOUTH SLOPE COOP TEL	\$407,643 \$552,976	\$324,408 \$527,856	\$315,552 \$537,828	\$78,888 \$134,457	\$78,888 \$134,457	\$78,888 \$134,457	\$78,888 \$134,457
351296	SOUTH SLOPE COOP TEL	\$552,976 \$188,582	\$147,648	\$148,596	\$134,457 \$37,149	\$37,149	\$134,457 \$37,149	\$134,457 \$37,149
351301	SPRINGVILLE COOP TEL	\$104,170	\$102,840	\$105,456	\$26,364	\$26,364	\$26,364	\$26,364
351303	COOP TEL EXCHANGE	\$123,823	\$99,492	\$102,540	\$25,635	\$25,635	\$25,635	\$25,635
351304	SWISHER TEL CO	\$84,036	\$89,328	\$97,044	\$24,261	\$24,261	\$24,261	\$24,261
351305	STRATFORD MUTUAL TEL	\$75,284	\$88,008	\$98,568	\$24,642	\$24,642	\$24,642	\$24,642

Table 3.15
Total High Cost Support Payment Projections by Study Area

Study Area		1998	1999	2000	2000	2000	2000	2000
ID Code	Study Area Name	Total	Total	Total	1st Quarter	2nd Quarter	3rd Quarter	4th Quarter
054000	011117751 40000	¢400.005	£404.050	£404.000	<b>#00.047</b>	<b>#00.047</b>	<b>#00.047</b>	<b>600.047</b>
351306 351307	SULLY TEL ASSOC SUPERIOR TEL COOP	\$123,295	\$121,056	\$131,268 \$52,524	\$32,817	\$32,817	\$32,817	\$32,817 \$13,131
351307	TEMPLETON TEL CO	\$64,859 \$60,001	\$52,224 \$50,520	\$52,524 \$51,312	\$13,131 \$12,828	\$13,131 \$12,828	\$13,131 \$12,828	\$13,131 \$12,828
351300	TERRIL TEL CO	\$164,030	\$110,280	\$116,664	\$29,166	\$29,166	\$29,166	\$29,166
351309	TITONKA TEL CO	\$64,883	\$68,664	\$71,580	\$17,895	\$17,895	\$17,895	\$17,895
351316	UNITED FARMERS TEL	\$113,881	\$82,032	\$98,064	\$24,516	\$24,516	\$24,516	\$24,516
351319	VAN BUREN TEL CO	\$354,949	\$324,996	\$327,732	\$81,933	\$81,933	\$81,933	\$81,933
351320	VAN HORNE COOP TEL	\$152,831	\$110,820	\$111,984	\$27,996	\$27,996	\$27,996	\$27,996
351322	VENTURA TEL CO, INC	\$66,912	\$68,556	\$75,528	\$18,882	\$18,882	\$18,882	\$18,882
351324	VILLISCA FARMERS TEL	\$143,060	\$150,384	\$155,292	\$38,823	\$38,823	\$38,823	\$38,823
351326	WALNUT TEL CO, INC	\$84,820	\$92,820	\$93,192	\$23,298	\$23,298	\$23,298	\$23,298
351327	WEBB-DICKENS TEL	\$83,231	\$72,504	\$85,164	\$21,291	\$21,291	\$21,291	\$21,291
351328	WEBSTER-CALHOUN COOP	\$914,809	\$682,512	\$699,216	\$174,804	\$174,804	\$174,804	\$174,804
351329	WELLMAN COOP TEL	\$117,761	\$111,672	\$119,184	\$29,796	\$29,796	\$29,796	\$29,796
351331	WEST IOWA TEL CO	\$418,429	\$444,648	\$460,680	\$115,170	\$115,170	\$115,170	\$115,170
351332	WEST LIBERTY TEL CO	\$323,513	\$311,052	\$320,736	\$80,184	\$80,184	\$80,184	\$80,184
351334	WESTERN IOWA ASSN	\$489,500	\$438,564	\$445,056	\$111,264	\$111,264	\$111,264	\$111,264
351335	WESTSIDE INDEPENDENT	\$61,081	\$50,364	\$51,408	\$12,852	\$12,852	\$12,852	\$12,852
	IOWA (CONT.)							
351336	WILTON TEL CO	\$160,361	\$156,540	\$157,680	\$39,420	\$39,420	\$39,420	\$39,420
351337	WINNEBAGO COOP ASSN	\$887,166	\$779,136	\$806,916	\$201,729	\$201,729	\$201,729	\$201,729
351342	WOOLSTOCK MUTUAL	\$61,874	\$47,016	\$48,420	\$12,105	\$12,105	\$12,105	\$12,105
351343	WYOMING MUTUAL TEL	\$71,781	\$78,924	\$82,944	\$20,736	\$20,736	\$20,736	\$20,736
351344	PRAIRIE TEL CO	\$185,229 \$737,143	\$164,076	\$158,484 \$946 539	\$39,621	\$39,621	\$39,621	\$39,621
351346	ACE TEL ASSN-IA	\$737,143	\$748,332 \$375,444	\$846,528 \$413,149	\$211,632	\$211,632	\$211,632	\$211,632
351405 351424	HILLS TEL CO, INC-IA MABEL COOP TEL-IA	\$485,688 \$199,089	\$375,444 \$157,620	\$413,148 \$160,716	\$103,287 \$40,179	\$103,287 \$40,179	\$103,287 \$40,179	\$103,287 \$40,179
351424	CONTEL KS DBA GTE IA	\$199,089	\$157,620	\$160,716	\$40,179 \$0	\$40,179 \$0	\$40,179 \$0	\$40,179 \$0
351790	GRAND RIVER MUT-IA	\$555,841	\$495,588	\$464,604	\$116,151	\$116,151	\$116,151	\$116,151
355141	U S WEST, INC IA	\$055,641	\$495,566 \$0	\$404,004	\$110,131	\$110,131	\$110,131	\$110,131
000141	1 - 1.20.,	ΨO.	ΨO	<b>\$</b> 0	<b>\$</b> 0	<b>\$</b> 0	ΨO.	ΨΟ
TOTAL	KANSAS	\$59,622,933	\$64,200,651	\$63,906,924	\$15,681,963	\$15,982,707	\$16,121,127	\$16,121,127
411317	UNITED OF EASTERN KS	\$10,759,195	\$10,452,132	\$8,960,751	\$2,214,351	\$2,358,516	\$2,193,942	\$2,193,942
411746	BLUE VALLEY TEL CO	\$1,260,171	\$1,539,486	\$2,451,426	\$605,940	\$607,062	\$619,212	\$619,212
411756	COLUMBUS TELEPHONE	\$215,399	\$219,648	\$220,608	\$55,152	\$55,152	\$55,152	\$55,152
411758	COUNCIL GROVE TEL CO	\$181,998	\$168,168	\$184,848	\$46,212	\$46,212	\$46,212	\$46,212
411761	CUNNINGHAM TEL CO	\$481,458	\$882,840	\$1,000,344	\$250,086	\$250,086	\$250,086	\$250,086
411764	ELKHART TEL CO INC	\$749,204	\$626,568	\$726,972	\$181,743	\$181,743	\$181,743	\$181,743
411777	GOLDEN BELT TEL ASSN	\$995,966	\$1,070,220	\$947,082	\$230,559	\$231,555	\$242,484	\$242,484
411778	GORHAM TEL CO	\$117,363	\$90,048	\$95,928	\$23,982	\$23,982	\$23,982	\$23,982
411780	HAVILAND TEL CO	\$754,767	\$615,660	\$612,444	\$153,111	\$153,111	\$153,111	\$153,111
411781	H & B COMMUNICATIONS	\$474,464	\$479,076	\$489,048	\$122,262	\$122,262	\$122,262	\$122,262
411782	HOME TEL CO	\$801,455	\$1,003,500	\$1,017,036	\$254,259	\$254,259	\$254,259	\$254,259
411785	J. B. N. TEL CO INC KANOKLA TEL ASSN-KS	\$1,775,158	\$1,872,312	\$1,929,120	\$482,280	\$482,280	\$482,280	\$482,280
411788 411791	LA HARPE TEL CO INC	\$1,033,564 \$80,693	\$1,550,202 \$53,520	\$1,943,523 \$82,440	\$458,862 \$20,610	\$478,395 \$20,610	\$503,133 \$20,610	\$503,133 \$20,610
	MADISON TEL CO INC	\$411,212	\$461,268	\$456.972	\$114,243	\$114,243	\$114,243	\$114,243
411807	MOKAN DIAL INC-KS	\$1,393,122	\$1,664,952	\$1,343,820	\$335,955	\$335,955	\$335,955	\$335,955
411808	MOUNDRIDGE TEL CO	\$969,801	\$1,260,540	\$1,148,676	\$287,169	\$287,169	\$287,169	\$287,169
411809	MUTUAL TEL CO	\$136,589	\$120,180	\$148,728	\$34,986	\$35,502	\$39,120	\$39,120
411814	PEOPLES MUTUAL TEL	\$747,397	\$841,554	\$967,071	\$227,496	\$246,525	\$246,525	\$246,525
	PIONEER TEL ASSN INC	\$4.545.218	\$5,332,092	\$5,281,668	\$1,320,417	\$1,320,417	\$1,320,417	\$1,320,417
	CRAW-KAN TEL COOP	\$813,400	\$1,256,424	\$1,433,901	\$343,542	\$363,453	\$363,453	\$363,453
411820	RAINBOW TEL COOP	\$478,264	\$350,664	\$361,908	\$90,477	\$90,477	\$90,477	\$90,477
411826	RURAL TEL SERVICE CO	\$6,516,519	\$6,244,404	\$7,283,940	\$1,803,531	\$1,803,531	\$1,838,439	\$1,838,439
	S & T TEL COOP ASSN	\$2,958,470	\$2,903,421	\$3,412,800	\$843,897	\$841,923	\$863,490	\$863,490
411829	S & A TEL CO INC	\$864,184	\$992,400	\$1,022,400	\$255,600	\$255,600	\$255,600	\$255,600
411831	S. CENTRAL TEL - KS	\$1,652,158	\$1,911,264	\$1,607,784	\$401,946	\$401,946	\$401,946	\$401,946
411833	SOUTHERN KANSAS TEL	\$2,173,182	\$2,775,027	\$2,929,587	\$708,540	\$740,349	\$740,349	\$740,349
411835	SUNFLOWER TEL CO	\$2,196,465	\$2,614,176	\$2,667,132	\$666,783	\$666,783	\$666,783	\$666,783
411839	TRI-COUNTY TEL ASSN	\$775,969	\$570,288	\$599,244	\$149,811	\$149,811	\$149,811	\$149,811
411840	TWIN VALLEY TEL INC	\$646,995	\$665,520	\$642,420	\$160,605	\$160,605	\$160,605	\$160,605 \$530,334
411841 411842	UNITED TEL ASSN UTC OF KANSAS	\$1,582,107 \$6,000,763	\$1,787,508 \$7,867,404	\$2,105,355 \$5,850,114	\$520,383 \$1,324,365	\$528,324 \$1,382,061	\$528,324 \$1,576,344	\$528,324 \$1,576,344
411842	WAMEGO TEL CO INC	\$6,990,763 \$394,657	\$7,867,404 \$385,644	\$5,859,114 \$404,208	\$1,324,365 \$101,052	\$1,382,061 \$101,052	\$1,576,344 \$101,052	\$1,576,344
411845	WHEAT STATE TEL, INC	\$394,657 \$848,656	\$385,644 \$965,769	\$404,208 \$898,914	\$101,052 \$224,328	\$101,052 \$224,328	\$101,052 \$225,129	\$101,052
411849	WILSON TEL CO INC	\$892,719	\$905,769	\$1,013,100	\$253,275	\$253,275	\$253,275	\$253,275
411852	ZENDA TEL COMPANY	\$177,937	\$158,184	\$188,964	\$47,241	\$47,241	\$47,241	\$47,241
411957	UTC-MO DBA UTC-SE KS	\$730,097	\$516,276	\$566,040	\$141,510	\$141,510	\$141,510	\$141,510
412030	TOTAH TELEPHONE CO	\$1,046,198	\$1,010,904	\$901,608	\$225,402	\$225,402	\$225,402	\$225,402
415214	SOUTHWESTERN BELL-KS	\$0	\$0	\$0	\$0	\$0	\$0	\$0
			* -					
TOTAL	KENTUCKY	\$24,911,532	\$19,277,904	\$19,589,856	\$4,652,973	\$5,039,895	\$4,948,494	\$4,948,494
260396	BALLARD RURAL COOP	\$575,668	\$593,868	\$592,524	\$148,131	\$148,131	\$148,131	\$148,131
	BRANDENBURG TEL CO	\$1,409,925	\$1,154,988	\$1,164,648	\$291,162	\$291,162	\$291,162	\$291,162
	DUO COUNTY TEL COOP	\$636,268	\$610,548	\$1,866,477	\$164,046	\$567,477	\$567,477	\$567,477
260402	ALLTEL KENTUCKY	\$722,313	\$391,068	\$332,508	\$83,127	\$83,127	\$83,127	\$83,127
260406	FOOTHILLS RURAL COOP	\$872,291	\$760,200	\$848,004	\$212,001	\$212,001	\$212,001	\$212,001
260407	GTE SOUTH INC KY	\$1,077,250	\$545,748	\$769,140	\$226,704	\$241,992	\$150,222	\$150,222
260408	GEARHEART-COALFIELDS	\$451,634	\$462,660	\$406,908	\$101,727	\$101,727	\$101,727	\$101,727
260410	CONTEL KY DBA GTE KY	\$9,414,429	\$6,807,864	\$5,735,916	\$1,433,979	\$1,433,979	\$1,433,979	\$1,433,979

Table 3.15
Total High Cost Support Payment Projections by Study Area

Study Area ID Code		1998 Total	1999 Total	2000 Total	2000 1st Quarter	2000 2nd Quarter	2000 3rd Quarter	2000 4th Quarter
יום Code	Study Area Name	าบเส	าบเส	rotal	151 Quarter	ZIIU QUAREF	3rd Quarter	4III QUAREI
260411	LESLIE COUNTY TEL CO	\$2,120,085	\$2,282,280	\$2,383,044	\$595,761	\$595,761	\$595,761	\$595,761
260412	LEWISPORT TEL CO	\$151,321	\$147,276	\$140,988	\$35,247	\$35,247	\$35,247	\$35,247
260413	LOGAN TEL. COOP. INC	\$571,041	\$558,744	\$568,368	\$142,092	\$142,092	\$142,092	\$142,092
260414	MOUNTAIN RURAL COOP	\$758,646	\$740,316	\$754,632	\$188,658	\$188,658	\$188,658	\$188,658
260415	PEOPLES RURAL COOP	\$480,996	\$470,520	\$437,892	\$109,473	\$109,473	\$109,473	\$109,473
260417 260418	SALEM TEL CO	\$184,091 \$1,434,533	\$180,048	\$178,812	\$44,703 \$215,717	\$44,703 \$215,717	\$44,703 \$215,717	\$44,703 \$215,717
260418	SOUTH CENTRAL RURAL THACKER/GRIGSBY TEL	\$1,434,522 \$562,543	\$1,234,260 \$533,076	\$1,262,868 \$543,660	\$315,717 \$135,915	\$315,717 \$135,915	\$315,717 \$135,915	\$315,717 \$135,915
260419	WEST KENTUCKY RURAL	\$562,543 \$1,170,220	\$1,259,760	\$1,374,504	\$343,626	\$343,626	\$343,626	\$343,626
200121	KENTUCKY (CONT.)	ψ1,170,220	ψ1,200,700	ψ1,014,004	ψ0-10,020	ψο-10,020	ψ0-10,020	ψο-10,020
265061	CINCINNATI BELL-KY	\$0	\$0	\$2,139	\$2,139	\$0	\$0	\$0
265182	SO CENTRAL BELL-KY	\$2,318,288	\$544,680	\$226,824	\$78,765	\$49,107	\$49,476	\$49,476
TOTAL	LOUISIANA	\$65,313,667	\$64,881,654	\$67,406,772	\$16,764,984	\$16,847,808	\$16,896,990	\$16,896,990
270423 270424	CENTURYTEL-CENTR LA CENTURYTEL-SE LA	\$7,363,506 \$3,971,475	\$7,618,008 \$3,656,010	\$7,740,804 \$3,818,676	\$1,921,863 \$954,669	\$1,927,899 \$954,669	\$1,945,521 \$954,669	\$1,945,521 \$954,669
270424	CAMERON TEL CO - LA	\$3,614,662	\$3,678,312	\$3,365,304	\$841,326	\$841,326	\$841,326	\$841,326
270426	CAMPTI-PLEASANT HILL	\$262,972	\$297,468	\$282,120	\$70,530	\$70,530	\$70,530	\$70,530
270427	CENTURYTEL-CHATHAM	\$1,964,204	\$2,343,300	\$2,628,588	\$649,317	\$659,757	\$659,757	\$659,757
270428	DELCAMBRE TEL CO	\$126,871	\$121,248	\$126,132	\$31,533	\$31,533	\$31,533	\$31,533
270429	EAST ASCENSION TEL	\$4,619,223	\$4,976,748	\$5,524,908	\$1,381,227	\$1,381,227	\$1,381,227	\$1,381,227
270430	ELIZABETH TEL CO	\$1,729,236	\$1,718,604	\$1,964,244	\$491,061	\$491,061	\$491,061	\$491,061
270431 270432	CENTURYTEL-NW LA	\$4,099,267	\$4,242,756	\$4,901,028 \$380.916	\$1,225,257	\$1,225,257	\$1,225,257 \$95,229	\$1,225,257
270432 270433	KAPLAN TEL CO LAFOURCHE TEL CO	\$394,846 \$4,133,022	\$373,116 \$4,246,236	\$380,916 \$4,024,548	\$95,229 \$1,006,137	\$95,229 \$1,006,137	\$95,229 \$1,006,137	\$95,229 \$1,006,137
270433	CENTURYTEL-EVANGELIN	\$4,133,022 \$15,722,978	\$16,565,538	\$17,875,533	\$4,437,390	\$4,479,381	\$4,479,381	\$4,479,381
270435	NORTHEAST LOUISIANA	\$712,905	\$767,376	\$964,380	\$241,095	\$241,095	\$241,095	\$241,095
270436	CENTURY NORTH LA	\$4,146,026	\$4,597,650	\$4,614,546	\$1,147,953	\$1,155,531	\$1,155,531	\$1,155,531
270438	RESERVE TEL CO	\$697,136	\$887,088	\$664,140	\$166,035	\$166,035	\$166,035	\$166,035
270439	CENTURYTEL-RINGGOLD	\$609,353	\$581,148	\$618,336	\$154,584	\$154,584	\$154,584	\$154,584
270440	CENTURYTEL - EAST LA	\$1,913,227	\$1,866,264	\$1,805,574	\$446,208	\$448,182	\$455,592	\$455,592
270441	STAR TEL CO	\$2,863,493	\$2,249,088	\$2,236,638	\$549,261	\$549,261 \$060,114	\$569,058	\$569,058
270442 275183	CENTURYTEL-SW LA SO CENTRAL BELL-LA	\$4,002,584 \$2,366,681	\$4,095,696 \$0	\$3,870,357 \$0	\$954,309 \$0	\$969,114 \$0	\$973,467 \$0	\$973,467 \$0
213103	OC OCIVITAL BELL-LA	ΨΖ,300,001	φυ	φυ	φυ	φυ	φυ	Φυ
TOTAL	MAINE	\$18,422,875	\$17,814,594	\$19,520,148	\$4,877,373	\$4,879,125	\$4,881,825	\$4,881,825
100002	BRYANT POND TEL CO	\$708,694	\$613,824	\$912,492	\$228,123	\$228,123	\$228,123	\$228,123
100003	LINCOLNVILLE TEL CO	\$1,031,184	\$957,216	\$1,017,336	\$254,334	\$254,334	\$254,334	\$254,334
100004	CHINA TEL CORP	\$521,576	\$544,032	\$659,364	\$164,841	\$164,841	\$164,841	\$164,841
100005	COBBOSSEECONTEE TEL	\$76,022	\$81,168	\$84,204	\$21,051	\$21,051	\$21,051	\$21,051
100007	ISLAND TEL CO	\$585,934 \$170,645	\$416,058 \$207,432	\$637,956 \$105,060	\$156,825 \$48,000	\$158,577 \$48,990	\$161,277 \$48,000	\$161,277
100010 100011	HAMPDEN TEL CO HARTLAND & ST ALBANS	\$179,645 \$681,012	\$207,432 \$623,748	\$195,960 \$571,392	\$48,990 \$142,848	\$48,990 \$142,848	\$48,990 \$142,848	\$48,990 \$142,848
100011	COMMUNITY SERVICE	\$763,847	\$715,260	\$753,672	\$188,418	\$188,418	\$188,418	\$188,418
100013	OXFORD COUNTY TEL	\$562,521	\$558,612	\$590,676	\$147,669	\$147,669	\$147,669	\$147,669
100020	PINE TREE TEL & TEL	\$550,698	\$510,264	\$522,552	\$130,638	\$130,638	\$130,638	\$130,638
100022	SACO RIVER TEL & TEL	\$661,712	\$620,544	\$602,712	\$150,678	\$150,678	\$150,678	\$150,678
100024	SOMERSET TEL CO	\$2,607,739	\$2,590,281	\$2,736,684	\$684,171	\$684,171	\$684,171	\$684,171
100025	STANDISH TEL CO	\$2,073,490	\$1,736,748	\$2,092,692	\$523,173	\$523,173	\$523,173	\$523,173
100027	UNION RIVER TEL CO	\$633,841	\$794,016 \$1,005,316	\$811,872	\$202,968	\$202,968	\$202,968	\$202,968
100029 100031	UNITY TEL CO., INC. WARREN TEL CO	\$908,258 \$416,084	\$1,005,216 \$377,979	\$1,187,472 \$374,640	\$296,868 \$93,660	\$296,868 \$93,660	\$296,868 \$93,660	\$296,868 \$93,660
	WEST PENOBSCOT TEL	\$436,360	\$444,996	\$455,040	\$113,760	\$113,760	\$113,760	\$113,760
	NORTHLAND TEL CO-ME	\$4,009,635	\$3,741,672	\$4,028,100	\$1,007,025	\$1,007,025	\$1,007,025	\$1,007,025
	MID MAINE TELECOM	\$860,706	\$1,275,528	\$1,285,332	\$321,333	\$321,333	\$321,333	\$321,333
105111	NEW ENGLAND TEL-ME	\$153,916	\$0	\$0	\$0	\$0	\$0	\$0
TAT::	MADY AND	<b>A-</b> 25	A=4F :-	A=== -=:	A.a.	A.A.	0.00	A.o
TOTAL	MARYLAND	\$566,570	\$535,176 \$535,176	\$552,276 \$552,276	\$138,069	\$138,069 \$138,060	\$138,069	\$138,069
180216 185030	ARMSTRONG TEL OF MD C & P TEL CO OF MD	\$566,570 \$0	\$535,176 \$0	\$552,276 \$0	\$138,069 \$0	\$138,069 \$0	\$138,069 \$0	\$138,069 \$0
100000	G G F TEL CO OF WID	ΦU	ΦU	ΦU	Φυ	ΦU	ΦΟ	Φ0
TOTAL	MASSACHUSETTS	\$480,094	\$525,108	\$593,892	\$148,473	\$148,473	\$148,473	\$148,473
110036	GRANBY TEL & TEL -MA	\$277,798	\$270,924	\$346,284	\$86,571	\$86,571	\$86,571	\$86,571
110037	RICHMOND TEL CO	\$202,296	\$254,184	\$247,608	\$61,902	\$61,902	\$61,902	\$61,902
115112	NEW ENGLAND TEL-MA	\$0	\$0	\$0	\$0	\$0	\$0	\$0
	I MOLITO AN	000.001.101	004417077	000 400 70-	040040====	<b>***</b>	<b>00 700 00</b>	00 700 05-
	MICHIGAN	\$30,881,161	\$34,417,059	\$39,480,735	\$10,046,733	\$9,907,428	\$9,763,287	\$9,763,287
310669 310671	ALLENDALE TEL CO CENTURY TEL. MIDWEST	\$399,612 \$4,831,520	\$370,644 \$6,197,304	\$424,932 \$7,614,036	\$106,233 \$1,889,355	\$106,233 \$1,889,355	\$106,233 \$1,917,663	\$106,233 \$1,917,663
310671	COMM CORP OF MI	\$4,831,520 \$422,892	\$609,012	\$654,576	\$1,009,355	\$1,669,355 \$163,644	\$163,644	\$163,644
	BARAGA TEL CO	\$392,204	\$383,184	\$375,996	\$93,999	\$93,999	\$93,999	\$93,999
	BARRY COUNTY TEL CO	\$528,779	\$496,956	\$495,564	\$123,891	\$123,891	\$123,891	\$123,891
310677	ISLAND TEL CO	\$669,278	\$593,904	\$621,276	\$155,319	\$155,319	\$155,319	\$155,319
	BLANCHARD TEL ASSN	\$147,696	\$130,176	\$144,528	\$36,132	\$36,132	\$36,132	\$36,132
	BLOOMINGDALE TEL CO	\$867,445	\$912,408	\$777,996	\$194,499	\$194,499	\$194,499	\$194,499
310680	CHIPPEWA COUNTY TEL	\$537,427	\$605,964	\$648,660	\$162,165	\$162,165	\$162,165	\$162,165
310682 310683	FRONTIER-MICHIGAN	\$169,742 \$213,253	\$271,068 \$221,502	\$169,740 \$277,128	\$42,435 \$60,282	\$42,435 \$60,282	\$42,435 \$60,282	\$42,435 \$69,282
310683	CARR TEL CO CHATHAM TEL CO - MI	\$213,253 \$759,452	\$221,592 \$811,596	\$277,128 \$876,156	\$69,282 \$219,039	\$69,282 \$219,039	\$69,282 \$219,039	\$219,039
	CLIMAX TEL CO	\$376,264	\$285,012	\$282,924	\$70,731	\$219,039 \$70,731	\$70,731	\$70,731
	CENTURYTEL-UPPER MI	\$494,558	\$1,371,732	\$2,702,220	\$675,555	\$675,555	\$675,555	\$675,555
		Ţ . Ţ . Ţ,000	, ,. 02	, -,=,==5	+ - : 5,000	+ - : 5,000	+ - : 3,000	+1.5,000

Table 3.15
Total High Cost Support Payment Projections by Study Area

Study Area		1998	1999	2000	2000	2000	2000	2000
ID Code	Study Area Name	Total	Total	Total	1st Quarter	2nd Quarter	3rd Quarter	4th Quarter
	MICHIGAN (CONT.)	A	24	******	A	<b>A</b>	A	<b>*</b> * * * * * * * * * * * * * * * * * *
310691	DEERFIELD FARMERS	\$1,435,576	\$1,550,544	\$1,651,068	\$412,767	\$412,767	\$412,767	\$412,767
310692	DRENTHE TEL CO	\$72,311	\$77,544	\$79,560	\$19,890	\$19,890	\$19,890	\$19,890
310694	FARMERS DBA CHAPIN	\$77,359	\$80,688	\$87,324	\$21,831	\$21,831	\$21,831	\$21,831
310695	GTE NORTH INC MI	\$2,038,987	\$586,272	\$495,153	\$317,229	\$177,924	\$0	\$0
310702	CENTURY OF MICHIGAN	\$5,079,461	\$6,166,584	\$8,084,496	\$2,021,124	\$2,021,124	\$2,021,124	\$2,021,124
310703	KALEVA TEL CO	\$265,584	\$276,672	\$293,172	\$73,293	\$73,293	\$73,293	\$73,293
310704	ACE TEL OF MICHIGAN	\$875,698	\$1,002,492	\$1,039,980	\$259,878	\$259,878	\$260,112	\$260,112
310705	CENTURY-NORTHN MICH. LENNON TEL CO	\$233,490	\$222,660	\$231,336	\$57,834	\$57,834	\$57,834	\$57,834
310708	MIDWAY TEL CO	\$188,476	\$174,504	\$188,976	\$47,244	\$47,244	\$47,244	\$47,244
310711 310713	HIAWATHA TEL CO	\$367,995 \$1,701,291	\$463,440 \$1,763,676	\$471,948 \$1,559,076	\$117,987 \$389,769	\$117,987	\$117,987	\$117,987 \$389,769
	OGDEN TEL CO		\$1,763,676			\$389,769	\$389,769	
310714	ONTONAGON COUNTY TEL	\$161,379 \$529,052	\$113,220	\$154,068	\$38,517	\$38,517	\$38,517	\$38,517 \$237,171
310717 310720	PENINSULA TEL CO -MI		\$871,620	\$948,684	\$237,171 \$97,836	\$237,171	\$237,171	\$237,171
310720	PIGEON TEL CO	\$153,721 \$876,324	\$197,400 \$809,748	\$391,344 \$863,844	\$215,961	\$97,836 \$215,961	\$97,836 \$215,961	\$215,961
310721	SAND CREEK TEL CO	\$121,058	\$115,932	\$122,892	\$30,723	\$30,723	\$30,723	\$30,723
310725	SHIAWASSEE TEL CO	\$566,079	\$893,694	\$928,830	\$229,587	\$229,587	\$234,828	\$234,828
310728	SPRINGPORT TEL CO	\$351,396	\$315,972	\$348,228	\$87,057	\$87,057	\$87,057	\$87,057
310728	UPPER PENINSULA TEL	\$3,913,740	\$4,123,848	\$4,046,628	\$1,011,657	\$1,011,657	\$1,011,657	\$1,011,657
310732	WALDRON TEL CO	\$111,133	\$251,664	\$269,040	\$67,260	\$67,260	\$67,260	\$67,260
310735	WESTPHALIA TEL CO	\$98,879	\$98,700	\$103,464	\$25,866	\$25,866	\$25,866	\$25,866
310733	WINN TEL CO	\$286,738	\$315,504	\$306,036	\$76,509	\$76,509	\$76,509	\$76,509
310737	WOLVERINE TEL CO	\$565,314	\$684,129	\$749,856	\$187,464	\$187,464	\$187,464	\$187,464
313033	CONTEL-SOUTH DBA GTE	\$303,314	\$004,129	\$749,656	\$107,404	\$107,404	\$167,404	\$107,404
315090	MICHIGAN BELL TEL CO	\$0 \$0	\$0 \$0	\$0 \$0	\$0 \$0	\$0 \$0	\$0 \$0	\$0 \$0
0.0000		<b>3</b> 0	ΨΟ	ΨU	ΨΟ	ΨU	ΨU	ΨΟ
TOTAL	MINNESOTA	\$37,842,002	\$40,874,781	\$46,057,128	\$11,305,932	\$11,532,864	\$11,609,166	\$11,609,166
361140	CONTEL MN DBA GTE MN	\$0	\$0	\$0	\$0	\$0	\$0	\$0
361186	GTE NORTH INC MN	\$443,108	\$227,700	\$654,372	\$163,593	\$163,593	\$163,593	\$163,593
361337	WINNEBAGO COOP ASSN	\$234,016	\$183,912	\$183,252	\$45,813	\$45,813	\$45,813	\$45,813
361346	ACE TEL ASSN-MN	\$971,821	\$1,013,328	\$982,596	\$245,649	\$245,649	\$245,649	\$245,649
361347	ALBANY MUTUAL ASSN	\$278,818	\$264,840	\$287,340	\$71,835	\$71,835	\$71,835	\$71,835
361348	WILDERNESS VALLEY	\$11,407	\$7,716	\$21,768	\$5,442	\$5,442	\$5,442	\$5,442
361350	ARVIG TEL CO	\$1,342,966	\$2,528,388	\$2,596,932	\$649,233	\$649,233	\$649,233	\$649,233
361353	CITY OF BARNESVILLE	\$125,825	\$126,516	\$128,460	\$32,115	\$32,115	\$32,115	\$32,115
361356	BENTON COOP TEL CO	\$342,917	\$353,556	\$359,124	\$89,781	\$89,781	\$89,781	\$89,781
361357	BLACKDUCK TEL CO	\$412,686	\$389,316	\$423,780	\$105,945	\$105,945	\$105,945	\$105,945
361358	BLUE EARTH VALLEY	\$565,058	\$540,852	\$593,280	\$148,320	\$148,320	\$148,320	\$148,320
361362	BRIDGEWATER TEL CO	\$600,119	\$452,712	\$623,544	\$155,886	\$155,886	\$155,886	\$155,886
361365	CALLAWAY TEL CO	\$69,084	\$53,136	\$55,572	\$13,893	\$13,893	\$13,893	\$13,893
361367	FRONTIER-MINNESOTA	\$0	\$0	\$0	\$0	\$0	\$0	\$0
361370	CLARA CITY TEL EXCH	\$265,048	\$349,104	\$330,396	\$82,599	\$82,599	\$82,599	\$82,599
361372	CLEMENTS TEL CO	\$58,554	\$45,312	\$46,440	\$11,610	\$11,610	\$11,610	\$11,610
361373	CONSOLIDATED TEL CO	\$635,306	\$674,952	\$687,216	\$171,804	\$171,804	\$171,804	\$171,804
361374	ARROWHEAD COMM CORP	\$316,632	\$361,260	\$432,744	\$104,631	\$104,631	\$111,741	\$111,741
361375	MID-COMMUNICATIONS	\$718,293	\$758,628	\$770,076	\$192,519	\$192,519	\$192,519	\$192,519
361380	DELAVAN TEL CO	\$69,278	\$54,504	\$58,380	\$14,595	\$14,595	\$14,595	\$14,595
361381	DUNNELL TEL CO	\$70,085	\$55,152	\$55,044	\$13,761	\$13,761	\$13,761	\$13,761
361383	EAGLE VALLEY TEL CO	\$72,575	\$79,248	\$182,760	\$45,051	\$45,051	\$46,329	\$46,329
361384	EASTON TEL CO	\$64,912	\$47,448	\$53,412	\$13,353	\$13,353	\$13,353	\$13,353
361385	EAST OTTER TAIL TEL	\$1,130,447	\$1,646,400	\$2,658,528	\$664,632	\$664,632	\$664,632	\$664,632
361386	ECKLES TEL CO	\$290,269	\$270,072	\$323,328	\$80,832	\$80,832	\$80,832	\$80,832
361387	EMILY COOP TEL CO	\$273,031	\$354,024	\$329,220	\$82,305	\$82,305	\$82,305	\$82,305
361389	FARMERS MUTUAL TEL	\$260,934	\$203,808	\$200,520	\$50,130	\$50,130	\$50,130	\$50,130
361390	FEDERATED TEL COOP	\$437,223	\$309,756	\$365,520	\$91,380	\$91,380	\$91,380	\$91,380
361391	FELTON TEL CO. INC.	\$239,484	\$239,748	\$215,844	\$53,049	\$53,049	\$54,873	\$54,873
361395	GARDEN VALLEY TEL CO	\$1,148,500	\$1,328,796	\$1,427,268	\$356,817	\$356,817	\$356,817	\$356,817
361396	GARDONVILLE COOP TEL	\$302,871	\$321,372	\$328,536	\$82,134	\$82,134	\$82,134	\$82,134
361399	GRANADA TEL CO	\$91,076	\$89,592	\$95,154	\$23,412	\$23,412	\$24,165	\$24,165
361401	HALSTAD TEL CO	\$548,067	\$446,640	\$437,604	\$109,401	\$109,401	\$109,401	\$109,401
361403	FEDERATED UTILITIES	\$75,814	\$84,744	\$76,236	\$19,059	\$19,059	\$19,059	\$19,059
361404	HARMONY TEL CO	\$148,035	\$137,652	\$143,088	\$35,772	\$35,772	\$35,772	\$35,772
361405	HILLS TEL CO, INC	\$187,209	\$151,308	\$149,580	\$37,395	\$37,395	\$37,395	\$37,395
361408	HOME TEL CO - MN	\$231,489	\$221,364	\$253,440	\$63,360	\$63,360	\$63,360	\$63,360
361409	HUTCHINSON TEL CO	\$532,966	\$512,592	\$558,792	\$139,698	\$139,698	\$139,698	\$139,698
361410	JOHNSON TEL CO	\$1,047,817	\$1,121,808	\$1,159,128	\$289,782	\$289,782	\$289,782	\$289,782
	KASSON & MANTORVILLE	\$325,452	\$320,016	\$308,460	\$77,115	\$77,115	\$77,115	\$77,115
361413	MID STATE DBA KMP	\$252,410	\$221,520	\$239,940	\$59,985	\$59,985	\$59,985	\$59,985
361414	LAKEDALE TEL CO	\$948,296	\$1,024,668	\$1,047,816	\$261,954	\$261,954	\$261,954	\$261,954
361419	LISMORE COOP TEL CO	\$64,372	\$59,724	\$47,532	\$11,883	\$11,883	\$11,883	\$11,883
361422	LONSDALE TEL CO	\$115,566	\$112,068	\$108,768	\$27,192	\$27,192	\$27,192	\$27,192
<u> </u>	MINNESOTA (CONT.)							
361423	LOWRY TEL CO	\$88,137	\$87,648	\$98,040	\$24,510	\$24,510	\$24,510	\$24,510
361424	MABEL COOP TEL - MN	\$144,587	\$123,480	\$129,312	\$32,328	\$32,328	\$32,328	\$32,328
361425	CHRISTENSEN-MADELIA	\$160,316	\$156,732	\$152,592	\$38,148	\$38,148	\$38,148	\$38,148
361426	MANCHESTER-HARTLAND	\$124,702	\$100,980	\$98,628	\$24,657	\$24,657	\$24,657	\$24,657
361427	MANKATO CITIZENS TEL	\$1,807,159	\$1,443,756	\$1,467,720	\$366,930	\$366,930	\$366,930	\$366,930
361430	MELROSE TEL CO	\$593,257	\$580,464	\$559,836	\$139,959	\$139,959	\$139,959	\$139,959
361431	MIDWEST TEL CO	\$305,507	\$309,504	\$345,204	\$86,301	\$86,301	\$86,301	\$86,301
361433	MID STATE TEL CO	\$770,243	\$898,224	\$944,124	\$236,031	\$236,031	\$236,031	\$236,031

Table 3.15
Total High Cost Support Payment Projections by Study Area

Surby Arms									
MINNESOTA LIKET   15   174   16   16   10   10   10   10   10   10									
BARTISTOTA VALLEY TEL.   \$197.311   \$150.000   \$150.001   \$38,754   \$38,75	ID Code	Study Area Name	Total	Total	Total	1st Quarter	2nd Quarter	3rd Quarter	4th Quarter
BARTISTOTA VALLEY TEL.   \$197.311   \$150.000   \$150.001   \$38,754   \$38,75		L				4	4	4	
Self-HQ   CANNON N.Y.TELECOM   S276-462   3277-690   5274-644   586.661   586.661   586.661   580.661					. ,	,		,	
Self-40    Self-100   Self-200									
381445    ORETEEL SYSTEMS, NO.   3814,007   3814,007   3154,047									
389-140   SARCÉTE DE DE DE SER 100									
19-1449    SAMSTELCO		· ·							
394450   PARK REGION MUTUAL   \$2,055,073   \$1,060,076   \$1,000,076   \$1,000,076   \$1,000,076   \$20,0515   \$2									. , ,
361451   PAUL BUNYAN KUPAL   \$5.005.163   \$1.860.266   \$1.00.246   \$451.104   \$451.104   \$451.104   \$3451.104									
961645 PINE ISLAND TEL CO					. ,				
361456   UTCO MINNESDTA   \$15,000   \$46,000									
361472   REDVOCO COUNTY TEL   \$378,075   \$3.000,046   \$17,728,024   \$433,206   \$433,20									
Self-174  REDWOOD COUNTY TEL   SS78,079   S96,165   S72,420   S13,819   S15,819   S1			* ,	. ,	. ,				
361476   NORTHEN TELCO   NO.   \$65.796   \$66.156   \$749.86.80   \$498.176   \$151.006   \$18.106									
Selfy    SUMPSTONE TEL ASN   S140,043   \$140,044   \$124,044   \$1									
361479   SOCT PICE TELCO									
364147   SCOTT RICE FILE CO									
361493   SHERBURNE CITY RUPAL									
Self-Bay									
\$81486  \$PRING GROVE COOP									
381491 TVINVALLEY-LLENTEL				. ,	. ,				
361494   IVNIN VALLEY LIENTEL   \$1,078,999   \$1,421,268   \$1,729,992   \$432,498   \$322,498   \$432,498   \$432,498   \$323,908   \$361494   IVRIN VALLEY LIEL CO - MN   \$270,173   \$172,000   \$188,386   \$47,097									
381496   URSALA COOP TELASSN   \$89,084   \$98,084   \$91,048   \$92,082   \$22,082   \$22,082   \$22,082   \$32,082   \$32,082   \$32,082   \$32,082   \$31,083   \$34,095   \$34,097   \$37,09   \$32,098   \$32,099   \$32,098   \$32,099   \$32,				. ,					
Self-196   VALLEY TELC O- NN									
381499   CROSSLAKETELCO   \$119,1746   \$169,692   \$191,594   \$345,396   \$45,396   \$45,396   \$6,390   \$6,890									
381500   NORTHERN TEL CO - NN									
381501   WESTERN TELC O									
381502   WISSTERN TELCO   \$211,558   \$201,648   \$210,792   \$52,268   \$82,268   \$52,268   \$33,355   \$30,313   \$203,313   \$208,313   \$306,313									
\$81650   WINSTEOT EL CO, INC									
881507   WINSTED TEL CO									
381510 WOODSTOCK TEL CO									
361515   WOLVERTON TEL CO	361508	WINTHROP TEL CO	\$104,152	\$103,932	\$105,360	\$26,340	\$26,340	\$26,340	\$26,340
361512   ZUMBROTA TEL CO	361510	WOODSTOCK TEL CO	\$310,914	\$233,040	\$237,660	\$59,415	\$59,415	\$59,415	\$59,415
361642   USWEST, INC MIN   \$20, 201   \$206, 604   \$214, 812   \$53,703	361512	WOLVERTON TEL CO	\$59,911	\$47,232	\$47,772	\$11,943	\$11,943	\$11,943	\$11,943
365142   U S WEST, INC MN	361515	ZUMBROTA TEL CO	\$177,936	\$175,644	\$174,288	\$43,572	\$43,572	\$43,572	\$43,572
TOTAL         MISSISSIPPI         \$26,838,809         \$26,739,762         \$30,126,432         \$7,524,269         \$7,522,131         \$7,625,016         \$7,625,016           280446         BAY SPRINGS TEL CO         \$2,917,451         \$2,377,732         \$2,300,101         \$801,503         \$601,503         <	361654	INTERSTATE TELECOMM.	\$203,291	\$206,604	\$214,812	\$53,703	\$53,703	\$53,703	\$53,703
220446   BAY SPRINGS TEL CO	365142	U S WEST, INC MN	\$0	\$0	\$0	\$0	\$0	\$0	\$0
220446   BAY SPRINGS TEL CO									
280447   BRUCE TEL CO - MS									
280448   CALHOUN CITY TEL CO									
280451   DECATUR TEL CO									
280452   DELTA TEL CO									
280453									
280454   FRANKLIN TEL CO - MS   \$2,108,594   \$2,283,888   \$3,536,100   \$884,025   \$884									
280455   GULTON TEL CO					. , ,				
280456   GEORGETOWN TEL CO									
280467   LAKESIDE TEL. CO.   \$250.609   \$287.592   \$299.532   \$74.883   \$74.883   \$74.883   \$74.883   \$24.883   \$24.883   \$24.883   \$26.883   \$26.883   \$26.883   \$26.883   \$3.108.148   \$6.102.903   \$1.437.576   \$3118.479   \$118.479   \$118.479   \$118.479   \$118.479   \$20.461					. ,				
280468   CENTURYTEL - N. MISS   \$4,528,883   \$5,108,148   \$6,102,903   \$1,437,673   \$1,507,668   \$1,578,831   \$1,578,831   \$1,578,831   \$20461   NOXAPATER TEL CO   \$629,691   \$558,768   \$426,108   \$106,527					. ,				
280460         PRONTIER-MISSISSIPPI         \$493.061         \$477.864         \$473.916         \$118.479         \$119.372         \$109.248         \$246.010         \$106.527         \$111.229         \$11.228         \$11.628         \$21.128         \$20.549         \$24.82         \$27.483         \$27.483         \$27.483         \$27.483									
280461         NOXAPATER TEL CO         \$26,961         \$558,768         \$426,108         \$106,527         \$106,527         \$106,527         \$106,527         \$106,527         \$106,527         \$106,527         \$106,527         \$106,527         \$106,527         \$20462         MOWOND BAYOU TEL & CO         \$132,490         \$108,024         \$130,020         \$32,505         \$32,602         \$32,400         \$32,400					. , ,				
280462         MOUND BAYOU TEL & CO         \$132,490         \$108,024         \$130,020         \$32,505<									
280466   SLEDGE TEL CO									
280467   SMITHVILLE TEL CO						* - ,	,	,	
283301   SOUTHEAST MS TEL CO   \$1,563,221   \$1,972,836   \$2,192,805   \$532,974   \$547,551   \$556,140   \$556,140   285184   SO CENTRAL BELL-MS   \$8,917,541   \$7,000,044   \$6,741,129   \$1,650,258   \$1,687,689   \$1,701,591   \$1,701,591   \$1,701,591   \$24,912   \$24,91							. ,		
285184   SO CENTRAL BELL-MS   \$8,917,541   \$7,000,044   \$6,741,129   \$1,650,258   \$1,687,689   \$1,701,591   \$24,912   \$24,914   \$24,91									
287449   MYRTLE TEL CO				. , ,					
TOTAL MISSOURI \$47,779,614 \$51,288,729 \$58,664,598 \$14,346,966 \$15,057,324 \$14,630,154 \$14,630,154 \$42043 BPS TEL CO \$421,648 \$427,632 \$854,097 \$186,522 \$213,291 \$227,142 \$227,142 \$420472 CASS COUNTY TEL CO \$1,777,397 \$2,364,717 \$3,243,516 \$810,879 \$810,879 \$810,879 \$810,879 \$421186 GTE NORTH INC MO \$1,354,799 \$4,040,088 \$6,758,685 \$1,413,006 \$1,848,303 \$1,748,688 \$1,748,688 \$421206 IAMO TEL CO - MO \$263,370 \$196,716 \$214,068 \$53,517 \$53,5									
420463 BPS TEL CO	201743		ψ50,710	ψ104,304	ψυσ,υ <del>4</del> 0	Ψ <b>∠+</b> ,31 <b>∠</b>	Ψ <b>∠+</b> ,31 <b>∠</b>	Ψ <b>∠+</b> ,31 <b>∠</b>	Ψ <b>∠+</b> , <del>2</del> 12
420463 BPS TEL CO	TOTAL	MISSOURI	\$47.779 614	\$51.288.729	\$58.664.598	\$14,346,966	\$15.057.324	\$14.630 154	\$14.630 154
420472         CASS COUNTY TEL CO         \$1,777,397         \$2,364,717         \$3,243,516         \$810,879         \$810,879         \$810,879           421186         GTE NORTH INC MO         \$1,354,799         \$4,040,088         \$6,758,685         \$1,413,006         \$1,848,303         \$1,748,688         \$1,748,688           421206         IAMO TEL CO - MO         \$263,370         \$196,716         \$214,068         \$53,517								. , , ,	
421186         GTE NORTH INC MO         \$1,354,799         \$4,040,088         \$6,758,685         \$1,413,006         \$1,848,303         \$1,748,688         \$1,748,688           421206         IAMO TEL CO - MO         \$263,370         \$196,716         \$214,068         \$53,517         \$53,417 <td></td> <td></td> <td></td> <td></td> <td></td> <td></td> <td></td> <td></td> <td></td>									
421206   IAMO TEL CO - MO									
MISSOURI (CONT.)   421759   CRAW-KAN TEL COOP-MO   \$425,705   \$369,852   \$373,500   \$93,375   \$93,375   \$93,375   \$93,375   \$421789   KS ST DBA GTE E. MO   \$841,165   \$764,148   \$738,780   \$184,695   \$184,69									
421759         CRAW-KAN TEL COOP-MO         \$425,705         \$369,852         \$373,500         \$93,375         \$93,375         \$93,375           421789         KS ST DBA GTE E. MO         \$841,165         \$764,148         \$738,780         \$184,695 <td></td> <td></td> <td>,,</td> <td>,</td> <td>,230</td> <td>,</td> <td>,,</td> <td>,,</td> <td>,,- <i>1</i>,</td>			,,	,	,230	,	,,	,,	,,- <i>1</i> ,
421789         KS ST DBA GTE E. MO         \$841,165         \$764,148         \$738,780         \$184,695         \$24,2866         \$24,474,68         \$24,474,76	421759	,	\$425,705	\$369,852	\$373,500	\$93,375	\$93,375	\$93,375	\$93,375
421807         MOKAN DIAL INC-MO         \$167,410         \$378,204         \$361,332         \$90,333         \$90,363         \$619,662         \$10,647,622         \$10,647,622         \$13,656         \$13,656         \$13,656         \$13,656         \$13,656         \$13,656         \$13,676         \$21,647,622 <t< td=""><td></td><td></td><td></td><td>. ,</td><td></td><td></td><td></td><td></td><td></td></t<>				. ,					
421846         CONT MO DBA GTE MO         \$3,622,268         \$1,974,768         \$2,478,732         \$619,683         \$13,965         \$11,64,762         \$1,164,762<									
421860         ALMA TEL CO         \$65,109         \$53,220         \$55,860         \$13,965         \$113,965         \$13,965         \$13,965         \$11,64,762         \$1,164,762									
421864         CHARITON VALLEY TEL         \$3,728,184         \$4,253,400         \$4,659,048         \$1,164,762         \$1									
421865         CITIZENS TEL CO - MO         \$1,084,898         \$1,180,788         \$1,290,912         \$322,728         \$322,728         \$322,728           421866         OZARK TEL CO         \$385,363         \$357,684         \$626,970         \$131,553         \$131,553         \$181,932         \$181,932           421874         ELLINGTON TEL CO         \$315,567         \$241,380         \$260,424         \$65,106         \$65,106         \$65,106           421876         FARBER TEL CO         \$66,099         \$49,764         \$55,092         \$13,773         \$13,773         \$13,773         \$13,773         \$13,773         \$13,773         \$421882         FIDELITY TEL CO         \$2,157,994         \$1,737,888         \$1,507,764         \$376,941					. ,	. ,			
421874         ELLINGTON TEL CO         \$315,567         \$241,380         \$260,424         \$65,106         \$65,106         \$65,106           421876         FARBER TEL CO         \$66,099         \$49,764         \$55,092         \$13,773         \$13,773         \$13,773         \$13,773           421882         FIDELITY TEL CO         \$2,157,994         \$1,737,888         \$1,507,764         \$376,941         \$376,941         \$376,941         \$376,941         \$276,941 <td< td=""><td>421865</td><td>CITIZENS TEL CO - MO</td><td></td><td></td><td>\$1,290,912</td><td></td><td></td><td></td><td></td></td<>	421865	CITIZENS TEL CO - MO			\$1,290,912				
421874         ELLINGTON TEL CO         \$315,567         \$241,380         \$260,424         \$65,106         \$65,106         \$65,106           421876         FARBER TEL CO         \$66,099         \$49,764         \$55,092         \$13,773         \$13,773         \$13,773         \$13,773           421882         FIDELITY TEL CO         \$2,157,994         \$1,737,888         \$1,507,764         \$376,941         \$376,941         \$376,941         \$376,941         \$276,941 <td< td=""><td></td><td></td><td></td><td></td><td></td><td></td><td></td><td></td><td></td></td<>									
421876         FARBER TEL CO         \$66,099         \$49,764         \$55,092         \$13,773         \$13,773         \$13,773         \$13,773         \$13,773         \$13,773         \$376,941         \$		ELLINGTON TEL CO		\$241,380	\$260,424				\$65,106
421882         FIDELITY TEL CO         \$2,157,994         \$1,737,888         \$1,507,764         \$376,941         \$391,446         \$376,941         \$376,941 </td <td>421876</td> <td>FARBER TEL CO</td> <td></td> <td>\$49,764</td> <td>\$55,092</td> <td>\$13,773</td> <td>\$13,773</td> <td>\$13,773</td> <td>\$13,773</td>	421876	FARBER TEL CO		\$49,764	\$55,092	\$13,773	\$13,773	\$13,773	\$13,773
421886         GOODMAN TEL CO         \$423,866         \$328,344         \$380,736         \$95,184         \$95,184         \$95,184           421887         GRANBY TEL CO - MO         \$233,562         \$266,964         \$242,352         \$60,588         \$60,588         \$60,588           421888         GRAND RIVER MUT-MO         \$2,474,480         \$2,457,828         \$2,563,368         \$640,842         \$640,842         \$640,842           421890         GREEN HILLS TEL CORP         \$582,697         \$1,597,020         \$1,624,788         \$406,197         \$406,197         \$406,197	421882	FIDELITY TEL CO	\$2,157,994	\$1,737,888	\$1,507,764	\$376,941	\$376,941	\$376,941	\$376,941
421887     GRANBY TEL CO - MO     \$233,562     \$266,964     \$242,352     \$60,588     \$60,588     \$60,588       421888     GRAND RIVER MUT-MO     \$2,474,480     \$2,457,828     \$2,563,368     \$640,842     \$640,842     \$640,842     \$640,842       421890     GREEN HILLS TEL CORP     \$582,697     \$1,597,020     \$1,624,788     \$406,197     \$406,197     \$406,197     \$406,197	421885	ALLTEL MISSOURI	\$8,246,546	\$9,316,800	\$9,695,838		\$2,431,131	\$2,431,131	
421888         GRAND RIVER MUT-MO         \$2,474,480         \$2,457,828         \$2,563,368         \$640,842         \$640,842         \$640,842         \$640,842         \$406,197         \$406,19									
421890 GREEN HILLS TEL CORP \$582,697 \$1,597,020 \$1,624,788 \$406,197 \$406,197 \$406,197 \$406,197									
421893   CHOCTAW TELEPHONE CO   \$80,505   \$79,224   \$86,316   \$21,579   \$21,579   \$21,579   \$21,579									
	421893	CHOCTAW TELEPHONE CO	\$80,505	\$79,224	\$86,316	\$21,579	\$21,579	\$21,579	\$21,579

Table 3.15
Total High Cost Support Payment Projections by Study Area

Study Area		1998	1999	2000	2000	2000	2000	2000
ID Code	Study Area Name	Total	Total	Total	1st Quarter	2nd Quarter	3rd Quarter	4th Quarter
421900	KLM TEL CO	\$261,987	\$213,912	\$227,448	\$56,862	\$56,862	\$56.862	\$56,862
421900	KINGDOM TELEPHONE CO	\$1,515,508	\$1,348,968	\$1,328,484	\$332,121	\$332,121	\$332,121	\$332,121
421901	LE-RU TELEPHONE CO	\$955,462	\$1,019,700	\$1,195,368	\$298,842	\$298,842	\$298,842	\$298,842
421912	MCDONALD COUNTY TEL	\$89,794	\$982,248	\$860,700	\$215,175	\$215,175	\$215,175	\$215,175
421914	MARK TWAIN RURAL TEL	\$2,056,203	\$2,042,748	\$1,959,552	\$489,888	\$489,888	\$489,888	\$489,888
421917	MID-MISSOURI TEL CO	\$1,021,968	\$2,448,648	\$3,013,128	\$753,282	\$753,282	\$753,282	\$753,282
421920	MILLER TEL CO - MO	\$126,906	\$127,956	\$126,516	\$31,629	\$31,629	\$31,629	\$31,629
421922	CONTEL MO DBA GTE MO	\$5,962,455	\$2,612,100	\$3,688,254	\$979,488	\$1,196,814	\$755,976	\$755,976
421927	NEW FLORENCE TEL CO	\$64,502	\$58,320	\$61,308	\$15,327	\$15,327	\$15,327	\$15,327
421928	NEW LONDON TEL CO	\$273,344	\$316,362	\$315,534	\$78,438	\$79,032	\$79,032	\$79,032
421929 421931	HOLWAY TEL CO	\$385,532	\$533,808	\$526,620	\$131,655	\$131,655	\$131,655	\$131,655
421931	NE MISSOURI RURAL LATHROP TEL COMPANY	\$1,230,537 \$133,241	\$1,734,732 \$124,488	\$1,559,412 \$136,404	\$389,853 \$34,101	\$389,853 \$34,101	\$389,853 \$34,101	\$389,853 \$34,101
421932	ORCHARD FARM TEL CO	\$366,194	\$282,936	\$293,892	\$73,473	\$73,473	\$73,473	\$73,473
421935	OREGON FARMERS MUT	\$104,378	\$99,288	\$110,940	\$27,735	\$27,735	\$27,735	\$27,735
421936	PEACE VALLEY TEL CO	\$81,136	\$65,544	\$74,484	\$18,621	\$18,621	\$18,621	\$18,621
421942	ROCK PORT TEL CO	\$212,098	\$218,100	\$256,452	\$64,113	\$64,113	\$64,113	\$64,113
421945	SENECA TEL CO	\$313,698	\$292,296	\$293,076	\$73,269	\$73,269	\$73,269	\$73,269
421949	STEELVILLE TEL EXCH	\$1,548,482	\$1,718,304	\$2,012,208	\$503,052	\$503,052	\$503,052	\$503,052
421951	STOUTLAND TEL CO	\$561,578	\$811,386	\$984,846	\$244,947	\$246,633	\$246,633	\$246,633
421957	UTC OF MISSOURI	\$1,795,980	\$1,800,456	\$1,567,794	\$367,422	\$367,422	\$416,475	\$416,475
425213	SOUTHWESTERN BELL-MO	\$0	\$0	\$0	\$0	\$0	\$0	\$0
TOTAL	MONTANA	\$42.200.000	¢/3 040 537	¢45 117 224	\$11,400,099	¢11 200 605	\$11,258,265	¢11 250 265
482235	BLACKFOOT TEL COOP	\$42,389,980 \$2,836,304	\$43,918,527 \$2,691,384	\$45,117,324 \$3,312,408	\$11,400,099 \$828,102	\$11,200,695 \$828,102	\$11,258,265 \$828,102	\$11,258,265 \$828,102
482241	HOT SPRINGS TEL CO	\$2,830,304	\$391,680	\$425,904	\$106,476	\$106,476	\$106,476	\$106,476
482242	INTERBEL TEL COOP	\$2,284,333	\$2,287,296	\$2,319,840	\$579,960	\$579,960	\$579,960	\$579,960
482244	LINCOLN TEL CO INC	\$153,126	\$191,712	\$236,004	\$59,001	\$59,001	\$59,001	\$59,001
482246	MID-RIVERS TEL COOP	\$5,820,967	\$6,061,335	\$6,115,416	\$1,528,854	\$1,528,854	\$1,528,854	\$1,528,854
482247	NEMONT TEL COOP-MT	\$5,175,225	\$4,788,216	\$5,402,196	\$1,350,549	\$1,350,549	\$1,350,549	\$1,350,549
482248	NORTHERN TEL COOP	\$877,248	\$1,057,224	\$999,696	\$249,924	\$249,924	\$249,924	\$249,924
482249	CENTURYTEL-MONTANA	\$1,007,483	\$1,024,260	\$1,213,788	\$302,757	\$302,757	\$304,137	\$304,137
482250	PROJECT TEL CO	\$2,295,451	\$2,513,604	\$2,426,352	\$606,588	\$606,588	\$606,588	\$606,588
482251	RANGE TEL COOP-MT	\$2,400,415	\$2,175,876	\$2,244,060	\$561,015	\$561,015	\$561,015	\$561,015
482252 482254	RONAN TEL CO SOUTHERN MONTANA TEL	\$320,735 \$686,529	\$291,276	\$373,356	\$93,339 \$187,095	\$93,339	\$93,339	\$93,339 \$187,095
482255	3-RIVERS TEL COOP	\$6,083,683	\$759,240 \$6,121,524	\$748,380 \$6,427,272	\$1,587,516	\$187,095 \$1,587,516	\$187,095 \$1,626,120	\$1,626,120
482257	TRIANGLE TEL COOP	\$1,451,576	\$1,371,984	\$1,342,236	\$335,559	\$335,559	\$335,559	\$335,559
483308	CLARK FORK TELECOM	\$4,258,116	\$4,829,340	\$5,358,636	\$1,339,659	\$1,339,659	\$1,339,659	\$1,339,659
483310	CENTRAL MONTANA	\$3,468,490	\$3,623,040	\$3,697,080	\$924,270	\$924,270	\$924,270	\$924,270
484322	CITIZENS-MONTANA	\$1,711,209	\$2,051,844	\$1,939,440	\$484,860	\$484,860	\$484,860	\$484,860
485104	U S WEST, INC MT	\$1,313,197	\$1,687,692	\$535,260	\$274,575	\$75,171	\$92,757	\$92,757
TOTAL	NEBRASKA	\$20,134,251	\$20,692,578	\$23,021,304	\$5,628,960	\$5,747,682	\$5,822,331	\$5,822,331
371186 371516	GTE NORTH INC NE ARAPAHOE TEL CO	\$0 \$634.834	\$0	\$0 \$765_100	\$0 \$104.300	\$0	\$0 \$191,298	\$0 \$101.208
371516	ARLINGTON TEL CO	\$621,834 \$353,718	\$764,184 \$283.284	\$765,192 \$331.128	\$191,298 \$82,782	\$191,298 \$82,782	\$191,298 \$82,782	\$191,298 \$82,782
371518	ELSIE COMM., INC.	\$144,715	\$128,076	\$426,312	\$106,578	\$106,578	\$106,578	\$106,578
371524	BLAIR TEL CO	\$823,453	\$1,328,712	\$1,339,896	\$334,974	\$334,974	\$334,974	\$334,974
371525	THREE RIVER TELCO	\$458,276	\$386,988	\$481,872	\$120,468	\$120,468	\$120,468	\$120,468
371526	CAMBRIDGE TEL CO -NE	\$583,994	\$568,032	\$583,704	\$145,926	\$145,926	\$145,926	\$145,926
371530	CONSOLIDATED TELCO	\$351,524	\$246,900	\$281,532	\$70,383	\$70,383	\$70,383	\$70,383
371531	CLARKS TEL CO	\$456,229	\$414,540	\$470,172	\$117,543	\$117,543	\$117,543	\$117,543
371532	CONSOLIDATED TEL CO	\$902,803	\$674,148	\$692,004	\$173,001	\$173,001	\$173,001	\$173,001
074501	NEBRASKA (CONT.)	#000 0T6	#00F 213	0000 115	400.000	<b>***</b>	<b>***</b>	400.00
371534	COZAD TEL CO	\$232,970 \$583,720	\$235,044 \$651,828	\$329,112 \$665,304	\$82,278 \$166.336	\$82,278 \$166,326	\$82,278 \$166,336	\$82,278 \$166.336
371536 371537	CURTIS TEL CO DALTON TEL CO, INC	\$583,720 \$674,475	\$651,828 \$769,212	\$665,304 \$742,500	\$166,326 \$185,625	\$166,326 \$185,625	\$166,326 \$185,625	\$166,326 \$185,625
371537	DILLER TEL CO	\$269,360	\$263,940	\$298,200	\$74,550	\$74,550	\$74,550	\$74,550
371542	EASTERN NEBRASKA TEL	\$825,365	\$831,552	\$1,083,096	\$270,774	\$270,774	\$270,774	\$270,774
371545	EUSTIS TEL EXCHANGE	\$72,065	\$68,088	\$71,988	\$17,997	\$17,997	\$17,997	\$17,997
371553	GLENWOOD TEL MEMBER	\$362,393	\$509,256	\$478,812	\$119,703	\$119,703	\$119,703	\$119,703
371555	HAMILTON TEL CO	\$611,915	\$663,792	\$677,016	\$169,254	\$169,254	\$169,254	\$169,254
371556	HARTINGTON TEL CO	\$233,540	\$145,908	\$190,020	\$47,505	\$47,505	\$47,505	\$47,505
371557	HARTMAN TEL EXCH INC	\$390,933	\$387,312	\$380,508	\$95,127	\$95,127	\$95,127	\$95,127
371558	HEMINGFORD COOP TEL	\$207,138	\$230,652	\$684,816	\$72,816	\$166,572	\$222,714	\$222,714
371559	HENDERSON CO-OP TEL	\$111,476	\$115,140	\$114,108	\$28,527	\$28,527	\$28,527	\$28,527
371561	HERSHEY COOP TEL CO	\$116,862 \$150,533	\$126,360	\$116,244	\$29,061	\$29,061	\$29,061	\$29,061
371562 371563	HOME TEL CO OF NE HOOPER TEL CO	\$150,523 \$147,527	\$132,876 \$157,236	\$136,680 \$161,568	\$34,170 \$40,392	\$34,170 \$40,392	\$34,170 \$40,392	\$34,170 \$40,392
371565	K & M TEL CO, INC	\$147,527 \$130,646	\$105,048	\$101,566	\$40,392 \$25,989	\$40,392 \$25,989	\$40,392 \$25,989	\$25,989
371567	KEYSTONE-ARTHUR TEL	\$355,995	\$339,480	\$382,428	\$95,607	\$95,607	\$95,607	\$25,969
371568	ALIANT COMM. CO.	\$0	\$0 \$0	\$0	\$95,007 \$0	\$95,007	\$95,007 \$0	\$95,007
371574	NEBRASKA CENTRAL TEL	\$1,549,903	\$1,319,220	\$1,378,572	\$344,643	\$344,643	\$344,643	\$344,643
371576	NORTHEAST NEBRASKA	\$1,019,262	\$929,232	\$1,394,832	\$348,708	\$348,708	\$348,708	\$348,708
371577	GREAT PLAINS COMMUN	\$2,483,327	\$2,707,824	\$2,700,228	\$675,057	\$675,057	\$675,057	\$675,057
371581	PIERCE TEL CO	\$177,791	\$183,420	\$190,164	\$47,541	\$47,541	\$47,541	\$47,541
371582	PLAINVIEW TEL CO	\$109,225	\$108,300	\$110,880	\$27,720	\$27,720	\$27,720	\$27,720
371586	ROCK COUNTY TEL CO	\$598,957	\$463,716	\$564,360	\$141,090	\$141,090	\$141,090	\$141,090
371590	SODTOWN TEL CO	\$46,672	\$37,788	\$37,308	\$9,327	\$9,327	\$9,327	\$9,327
371591	SE NEBRASKA TEL CO	\$1,370,393	\$1,496,652	\$1,195,872	\$298,968	\$298,968	\$298,968	\$298,968

Table 3.15
Total High Cost Support Payment Projections by Study Area

Study Area		1998	1999	2000	2000	2000	2000	2000
ID Code	Study Area Name	Total	Total	Total	1st Quarter	2nd Quarter	3rd Quarter	4th Quarter
l			J. 7	7				<u> </u>
371592	STANTON TEL CO, INC	\$487,212	\$463,248	\$502,428	\$125,607	\$125,607	\$125,607	\$125,607
371595	UTC OF THE WEST-NE	\$845,097	\$881,466	\$1,403,808	\$322,974	\$347,940	\$366,447	\$366,447
371597	WAUNETA TEL CO	\$629,431	\$678,768	\$662,472	\$165,618	\$165,618	\$165,618	\$165,618
372455	BENKELMAN TEL CO	\$643,530	\$895,356	\$892,212	\$223,053	\$223,053	\$223,053	\$223,053
375143	U S WEST, INC NE	\$0	\$0	\$0	\$0	\$0	\$0	\$0
	115.42	A 1 2 2 2 2 2 2 2 1	A		******			
TOTAL	NEVADA	\$10,097,024	\$10,851,000	\$11,690,370	\$2,921,007	\$2,921,007	\$2,924,178	\$2,924,178
552220	FILER MUTUAL TEL -NV	\$94,017	\$62,916	\$107,952	\$26,988	\$26,988	\$26,988	\$26,988
552223	CENTURY-GEM STATE-NV	\$107,453	\$62,952	\$106,518	\$25,044	\$25,044	\$28,215	\$28,215
552233	RURAL TEL CO - NV	\$561,732	\$589,572	\$624,912	\$156,228	\$156,228	\$156,228	\$156,228
552284	BEEHIVE TEL CO - NV	\$90,549	\$39,696	\$91,812	\$22,953	\$22,953	\$22,953	\$22,953
552302	CONTEL OF CALIF-NV CENTEL OF NV	\$1,913,804	\$1,872,468	\$2,138,832	\$534,708	\$534,708	\$534,708	\$534,708
552348 552349	CHURCHILL COUNTY TEL	\$0 \$2,878,955	\$0 \$2,610,648	\$0 \$3,330,564	\$0 \$832,641	\$0 \$832,641	\$0 \$832,641	\$0 \$832,641
552349	LINCOLN CTY TEL SYS	\$350,496	\$246,852	\$282,360	\$70,590	\$70,590	\$70,590	\$70,590
552353	MOAPA VALLEY TEL CO.	\$333,462	\$362,664	\$358,656	\$89,664	\$89,664	\$89,664	\$89,664
552356	RIO VIRGIN TEL CO	\$326,643	\$352,704	\$382,476	\$95,619	\$95,619	\$95,619	\$95,619
553304	HUMBOLDT TEL CO	\$716,186	\$751,680	\$755,028	\$188,757	\$188,757	\$188,757	\$188,757
554431	CITIZENS-NV-NORTH	\$2,376,129	\$3,598,848	\$3,016,884	\$754,221	\$754,221	\$754,221	\$754,221
554432	CITIZENS-NV-SOUTH	\$347,598	\$300,000	\$494,376	\$123,594	\$123,594	\$123,594	\$123,594
555173	NEVADA BELL	\$0	\$0	\$0	\$0	\$0	\$0	\$0
555175		Ψ	ΨΟ	ΨΟ	Ψ	Ψ	Ψ	Ψ
TOTAL	NEW HAMPSHIRE	\$8,756,214	\$8,188,824	\$7,551,360	\$1,887,840	\$1,887,840	\$1,887,840	\$1,887,840
120038	BRETTON WOODS TEL CO	\$149,281	\$134,592	\$141,636	\$35,409	\$35,409	\$35,409	\$35,409
120038	GRANITE STATE TEL	\$1,964,598	\$2,308,608	\$2,219,052	\$554,763	\$554,763	\$55,409 \$554,763	\$554,763
120039	DIXVILLE TEL CO	\$51,857	\$39,480	\$41,436	\$10,359	\$10,359	\$10,359	\$10,359
120042	DUNBARTON TEL CO	\$191,363	\$178,296	\$187,800	\$46,950	\$46,950	\$46,950	\$46,950
120045	KEARSARGE TEL CO	\$1,497,977	\$1,577,784	\$1,412,532	\$353,133	\$353,133	\$353,133	\$353,133
120043	MERRIMACK COUNTY TEL	\$1,314,352	\$1,160,424	\$1,226,364	\$306,591	\$306,591	\$306,591	\$306,591
120047	UNION TEL CO	\$703,660	\$702,432	\$683,388	\$170,847	\$170,847	\$170,847	\$170,847
120043	WILTON TEL CO - NH	\$297,486	\$318,840	\$285,804	\$71,451	\$71,451	\$71,451	\$71,451
123321	MCTA, INC.	\$1,786,272	\$1,768,368	\$1,353,348	\$338,337	\$338,337	\$338,337	\$338,337
125113	NEW ENGLAND TEL-NH	\$799,369	\$0	\$0	\$0	\$0	\$0	\$0
120110	THEW ENGERAND TEETHIT	ψι σσ,σσσ	ΨΟ	ΨΟ	ΨΟ	ΨΟ	ΨΟ	ΨΟ
TOTAL	NEW JERSEY	\$3,244,810	\$1,364,556	\$970,056	\$242,514	\$242,514	\$242,514	\$242,514
160135	WARWICK VALLEY-NJ	\$1,232,425	\$1,364,556	\$970,056	\$242,514	\$242,514	\$242,514	\$242,514
160138	UNITED TEL - NJ, INC	\$2,012,385	\$0	\$0	\$0	\$0	\$0	\$0
165120	NEW JERSEY BELL	\$0	\$0	\$0	\$0	\$0	\$0	\$0
	02.102.1 0222	ΨŬ			ΨΟ	ΨΟ	ΨΟ	ΨΟ
TOTAL	NEW MEXICO	\$33,590,721	\$35,490,600	\$33,858,333	\$8,782,692	\$8,432,889	\$8,321,376	\$8,321,376
TOTAL 492066	NEW MEXICO DELL TEL CO-OP - NM	\$33,590,721 \$861,621	\$35,490,600 \$791,208	\$33,858,333 \$846,624	\$8,782,692 \$211,656	\$8,432,889 \$211,656	\$8,321,376 \$211,656	\$8,321,376 \$211,656
492066	DELL TEL CO-OP - NM	\$861,621	\$791,208	\$846,624	\$211,656	\$211,656	\$211,656	\$211,656
492066 492080	DELL TEL CO-OP - NM GTE SOUTHWEST INC-NM	\$861,621 \$1,337,689	\$791,208 \$1,387,092	\$846,624 \$1,433,136	\$211,656 \$358,284	\$211,656 \$358,284	\$211,656 \$358,284	\$211,656 \$358,284
492066 492080 492176	DELL TEL CO-OP - NM GTE SOUTHWEST INC-NM VALLEY TEL COOP - NM	\$861,621 \$1,337,689 \$1,026,062	\$791,208 \$1,387,092 \$850,920	\$846,624 \$1,433,136 \$927,432	\$211,656 \$358,284 \$231,858	\$211,656 \$358,284 \$231,858	\$211,656 \$358,284 \$231,858	\$211,656 \$358,284 \$231,858
492066 492080 492176 492177	DELL TEL CO-OP - NM GTE SOUTHWEST INC-NM VALLEY TEL COOP - NM CON. WEST DBA GTE NM	\$861,621 \$1,337,689 \$1,026,062 \$3,783,259	\$791,208 \$1,387,092 \$850,920 \$3,464,544	\$846,624 \$1,433,136 \$927,432 \$2,515,128	\$211,656 \$358,284 \$231,858 \$628,782	\$211,656 \$358,284 \$231,858 \$628,782	\$211,656 \$358,284 \$231,858 \$628,782	\$211,656 \$358,284 \$231,858 \$628,782
492066 492080 492176 492177	DELL TEL CO-OP - NM GTE SOUTHWEST INC-NM VALLEY TEL COOP - NM CON. WEST DBA GTE NM BACA VALLEY TEL CO	\$861,621 \$1,337,689 \$1,026,062 \$3,783,259	\$791,208 \$1,387,092 \$850,920 \$3,464,544	\$846,624 \$1,433,136 \$927,432 \$2,515,128	\$211,656 \$358,284 \$231,858 \$628,782	\$211,656 \$358,284 \$231,858 \$628,782	\$211,656 \$358,284 \$231,858 \$628,782	\$211,656 \$358,284 \$231,858 \$628,782
492066 492080 492176 492177 492259	DELL TEL CO-OP - NM GTE SOUTHWEST INC-NM VALLEY TEL COOP - NM CON. WEST DBA GTE NM BACA VALLEY TEL CO NEW MEXICO (CONT.)	\$861,621 \$1,337,689 \$1,026,062 \$3,783,259 \$692,692	\$791,208 \$1,387,092 \$850,920 \$3,464,544 \$735,912	\$846,624 \$1,433,136 \$927,432 \$2,515,128 \$777,288	\$211,656 \$358,284 \$231,858 \$628,782 \$194,322	\$211,656 \$358,284 \$231,858 \$628,782 \$194,322	\$211,656 \$358,284 \$231,858 \$628,782 \$194,322	\$211,656 \$358,284 \$231,858 \$628,782 \$194,322
492066 492080 492176 492177 492259	DELL TEL CO-OP - NM GTE SOUTHWEST INC-NM VALLEY TEL COOP - NM CON. WEST DBA GTE NM BACA VALLEY TEL CO NEW MEXICO (CONT.) ENMR TEL COOP INC-NM	\$861,621 \$1,337,689 \$1,026,062 \$3,783,259 \$692,692 \$5,940,115	\$791,208 \$1,387,092 \$850,920 \$3,464,544 \$735,912 \$6,405,156	\$846,624 \$1,433,136 \$927,432 \$2,515,128 \$777,288 \$6,013,008	\$211,656 \$358,284 \$231,858 \$628,782 \$194,322 \$1,503,252	\$211,656 \$358,284 \$231,858 \$628,782 \$194,322 \$1,503,252	\$211,656 \$358,284 \$231,858 \$628,782 \$194,322 \$1,503,252	\$211,656 \$358,284 \$231,858 \$628,782 \$194,322 \$1,503,252
492066 492080 492176 492177 492259 492262 492263	DELL TEL CO-OP - NM GTE SOUTHWEST INC-NM VALLEY TEL COOP - NM CON. WEST DBA GTE NM BACA VALLEY TEL CO NEW MEXICO (CONT.) ENMR TEL COOP INC-NM LA JICARITA RURAL	\$861,621 \$1,337,689 \$1,026,062 \$3,783,259 \$692,692 \$5,940,115 \$832,078	\$791,208 \$1,387,092 \$850,920 \$3,464,544 \$735,912 \$6,405,156 \$796,296	\$846,624 \$1,433,136 \$927,432 \$2,515,128 \$777,288 \$6,013,008 \$867,912	\$211,656 \$358,284 \$231,858 \$628,782 \$194,322 \$1,503,252 \$216,978	\$211,656 \$358,284 \$231,858 \$628,782 \$194,322 \$1,503,252 \$216,978	\$211,656 \$358,284 \$231,858 \$628,782 \$194,322 \$1,503,252 \$216,978	\$211,656 \$358,284 \$231,858 \$628,782 \$194,322 \$1,503,252 \$216,978
492066 492080 492176 492177 492259 492262 492263 492264	DELL TEL CO-OP - NM GTE SOUTHWEST INC-NM VALLEY TEL COOP - NM CON. WEST DBA GTE NM BACA VALLEY TEL CO NEW MEXICO (CONT.) ENMR TEL COOP INC-NM LA JICARITA RURAL LEACO RURAL TEL COOP	\$861,621 \$1,337,689 \$1,026,062 \$3,783,259 \$692,692 \$5,940,115 \$832,078 \$1,617,161	\$791,208 \$1,387,092 \$850,920 \$3,464,544 \$735,912 \$6,405,156 \$796,296 \$1,589,904	\$846,624 \$1,433,136 \$927,432 \$2,515,128 \$777,288 \$6,013,008 \$867,912 \$1,984,668	\$211,656 \$358,284 \$231,858 \$628,782 \$194,322 \$1,503,252 \$216,978 \$496,167	\$211,656 \$358,284 \$231,858 \$628,782 \$194,322 \$1,503,252 \$216,978 \$496,167	\$211,656 \$358,284 \$231,858 \$628,782 \$194,322 \$1,503,252 \$216,978 \$496,167	\$211,656 \$358,284 \$231,858 \$628,782 \$194,322 \$1,503,252 \$216,978 \$496,167
492066 492080 492176 492177 492259 492262 492263 492264 492265 492268 492270	DELL TEL CO-OP - NM GTE SOUTHWEST INC-NM VALLEY TEL COOP - NM CON. WEST DBA GTE NM BACA VALLEY TEL CO NEW MEXICO (CONT.) ENMR TEL COOP INC-NM LA JICARITA RURAL LEACO RURAL TEL COOP TULAROSA BASIN TEL. WESTERN NEW MEXICO PENASCO VALLEY TEL	\$861,621 \$1,337,689 \$1,026,062 \$3,783,259 \$692,692 \$5,940,115 \$832,078 \$1,617,161 \$920,207 \$5,257,101 \$3,363,344	\$791,208 \$1,387,092 \$850,920 \$3,464,544 \$735,912 \$6,405,156 \$796,296 \$1,588,904 \$989,328 \$5,445,528 \$3,470,748	\$846,624 \$1,433,136 \$927,432 \$2,515,122 \$777,288 \$6,013,008 \$867,912 \$1,984,668 \$1,548,048 \$5,293,368 \$3,875,508	\$211,656 \$358,284 \$231,858 \$628,782 \$194,322 \$1,503,252 \$216,978 \$496,167 \$387,012 \$1,323,342 \$965,367	\$211,656 \$358,284 \$231,858 \$628,782 \$194,322 \$1,503,252 \$216,978 \$496,167 \$387,012 \$1,323,342 \$970,047	\$211,656 \$358,284 \$231,858 \$628,782 \$194,322 \$1,503,252 \$216,978 \$496,167 \$387,012 \$1,323,342 \$970,047	\$211,656 \$358,284 \$231,858 \$628,782 \$194,322 \$1,503,252 \$216,978 \$496,107 \$387,012 \$1,323,342 \$970,047
492066 492080 492176 492177 492259 492262 492263 492264 492265 492268 492270 492272	DELL TEL CO-OP - NM GTE SOUTHWEST INC-NM VALLEY TEL COOP - NM CON. WEST DBA GTE NM BACA VALLEY TEL CO NEW MEXICO (CONT.) ENMR TEL COOP INC-NM LA JICARITA RURAL LEACO RURAL TEL COOP TULAROSA BASIN TEL. WESTERN NEW MEXICO PENASCO VALLEY TEL ROOSEVELT CNTY RURAL	\$861,621 \$1,337,689 \$1,026,062 \$3,783,259 \$692,692 \$5,940,115 \$832,078 \$1,617,161 \$920,207 \$5,257,101 \$3,363,344 \$1,155,679	\$791,208 \$1,387,092 \$850,920 \$3,464,544 \$735,912 \$6,405,156 \$796,296 \$1,589,904 \$989,328 \$5,445,528 \$3,470,748 \$1,151,520	\$846,624 \$1,433,136 \$927,432 \$2,515,128 \$777,288 \$6,013,008 \$867,912 \$1,984,668 \$1,548,048 \$5,293,368 \$3,875,508 \$1,398,816	\$211,656 \$358,284 \$231,858 \$628,782 \$194,322 \$1,503,252 \$216,978 \$496,167 \$387,012 \$1,323,342 \$965,367 \$349,704	\$211,656 \$358,284 \$231,858 \$628,782 \$194,322 \$1,503,252 \$216,978 \$496,167 \$387,012 \$1,323,342 \$970,047 \$349,704	\$211,656 \$358,284 \$231,858 \$628,782 \$194,322 \$1,503,252 \$216,978 \$496,167 \$387,012 \$1,323,342 \$970,047 \$349,704	\$211,656 \$358,284 \$231,858 \$628,782 \$194,322 \$1,503,252 \$216,978 \$496,167 \$387,012 \$1,323,342 \$970,047 \$349,704
492066 492080 492176 492177 492259 492262 492263 492264 492265 492268 492272 492272	DELL TEL CO-OP - NM GTE SOUTHWEST INC-NM VALLEY TEL COOP - NM CON. WEST DBA GTE NM BACA VALLEY TEL CO NEW MEXICO (CONT.) ENMR TEL COOP INC-NM LA JICARITA RURAL LEACO RURAL TEL COOP TULAROSA BASIN TEL. WESTERN NEW MEXICO PENASCO VALLEY TEL ROOSEVELT CNTY RURAL CENTURYTEL SW-NM	\$861,621 \$1,337,689 \$1,026,062 \$3,783,259 \$692,692 \$5,940,115 \$832,078 \$1,617,161 \$920,207 \$5,257,101 \$3,363,344 \$1,155,679 \$1,690,839	\$791,208 \$1,387,092 \$850,920 \$3,464,544 \$735,912 \$6,405,156 \$796,296 \$1,589,904 \$989,328 \$5,445,528 \$3,470,748 \$1,151,520 \$2,028,408	\$846,624 \$1,433,136 \$927,432 \$2,515,128 \$777,288 \$6,013,008 \$867,912 \$1,984,668 \$1,548,048 \$5,293,368 \$3,875,508 \$1,398,816 \$2,180,784	\$211,656 \$358,284 \$231,858 \$628,782 \$194,322 \$1,503,252 \$216,978 \$496,167 \$387,012 \$1,323,342 \$965,367 \$349,704 \$545,196	\$211,656 \$358,284 \$231,858 \$628,782 \$194,322 \$1,503,252 \$216,978 \$496,167 \$387,012 \$1,323,342 \$970,047 \$349,704 \$545,196	\$211,656 \$358,284 \$231,858 \$628,782 \$194,322 \$1,503,252 \$216,978 \$496,167 \$387,012 \$1,323,342 \$970,047 \$349,704 \$545,196	\$211,656 \$358,284 \$231,858 \$628,782 \$194,322 \$1,503,252 \$216,978 \$496,167 \$387,012 \$1,323,342 \$970,047 \$349,704 \$545,196
492066 492080 492176 492177 492259 492262 492263 492264 492265 492270 492272 492274 494449	DELL TEL CO-OP - NM GTE SOUTHWEST INC-NM VALLEY TEL COOP - NM CON. WEST DBA GTE NM BACA VALLEY TEL CO NEW MEXICO (CONT.) ENMR TEL COOP INC-NM LA JICARITA RURAL LEACO RURAL TEL COOP TULAROSA BASIN TEL. WESTERN NEW MEXICO PENASCO VALLEY TEL ROOSEVELT CNTY RURAL CENTURYTEL SW-NM NAVAJO COMMUN-NM	\$861,621 \$1,337,689 \$1,026,062 \$3,783,259 \$692,692 \$5,940,115 \$832,078 \$1,617,161 \$920,207 \$5,257,101 \$3,363,344 \$1,155,679 \$1,690,839 \$1,922,968	\$791,208 \$1,387,092 \$850,920 \$3,464,544 \$735,912 \$6,405,156 \$796,296 \$1,589,904 \$989,328 \$5,445,528 \$3,470,748 \$1,151,520 \$2,028,408 \$1,960,020	\$846,624 \$1,433,136 \$927,432 \$2,515,128 \$777,288 \$6,013,008 \$867,912 \$1,984,668 \$1,548,048 \$5,293,368 \$3,875,508 \$1,398,816 \$2,180,784 \$1,855,728	\$211,656 \$358,284 \$231,858 \$628,782 \$1194,322 \$1,503,252 \$216,978 \$496,167 \$387,012 \$1,323,342 \$965,367 \$349,704 \$545,196 \$463,932	\$211,656 \$358,284 \$231,858 \$628,782 \$1194,322 \$1,503,252 \$216,978 \$496,167 \$387,012 \$1,323,342 \$970,047 \$349,704 \$545,196 \$463,932	\$211,656 \$358,284 \$231,858 \$628,782 \$194,322 \$1,503,252 \$216,978 \$496,167 \$387,012 \$1,323,342 \$970,047 \$349,704 \$545,196 \$463,932	\$211,656 \$358,284 \$231,858 \$628,782 \$1194,322 \$1,503,252 \$216,978 \$496,167 \$387,012 \$1,323,342 \$970,047 \$349,704 \$545,196 \$463,932
492066 492080 492176 492177 492259 492262 492263 492264 492265 492268 492272 492272	DELL TEL CO-OP - NM GTE SOUTHWEST INC-NM VALLEY TEL COOP - NM CON. WEST DBA GTE NM BACA VALLEY TEL CO NEW MEXICO (CONT.) ENMR TEL COOP INC-NM LA JICARITA RURAL LEACO RURAL TEL COOP TULAROSA BASIN TEL. WESTERN NEW MEXICO PENASCO VALLEY TEL ROOSEVELT CNTY RURAL CENTURYTEL SW-NM	\$861,621 \$1,337,689 \$1,026,062 \$3,783,259 \$692,692 \$5,940,115 \$832,078 \$1,617,161 \$920,207 \$5,257,101 \$3,363,344 \$1,155,679 \$1,690,839	\$791,208 \$1,387,092 \$850,920 \$3,464,544 \$735,912 \$6,405,156 \$796,296 \$1,589,904 \$989,328 \$5,445,528 \$3,470,748 \$1,151,520 \$2,028,408	\$846,624 \$1,433,136 \$927,432 \$2,515,128 \$777,288 \$6,013,008 \$867,912 \$1,984,668 \$1,548,048 \$5,293,368 \$3,875,508 \$1,398,816 \$2,180,784	\$211,656 \$358,284 \$231,858 \$628,782 \$194,322 \$1,503,252 \$216,978 \$496,167 \$387,012 \$1,323,342 \$965,367 \$349,704 \$545,196	\$211,656 \$358,284 \$231,858 \$628,782 \$194,322 \$1,503,252 \$216,978 \$496,167 \$387,012 \$1,323,342 \$970,047 \$349,704 \$545,196	\$211,656 \$358,284 \$231,858 \$628,782 \$194,322 \$1,503,252 \$216,978 \$496,167 \$387,012 \$1,323,342 \$970,047 \$349,704 \$545,196	\$211,656 \$358,284 \$231,858 \$628,782 \$194,322 \$1,503,252 \$216,978 \$496,167 \$387,012 \$1,323,342 \$970,047 \$349,704 \$545,196
492066 492080 492176 492177 492259 492262 492263 492265 492268 492270 492272 492274 494449 495105	DELL TEL CO-OP - NM GTE SOUTHWEST INC-NM VALLEY TEL COOP - NM CON. WEST DBA GTE NM BACA VALLEY TEL CO NEW MEXICO (CONT.) ENMR TEL COOP INC-NM LA JICARITA RURAL LEACO RURAL TEL COOP TULAROSA BASIN TEL. WESTERN NEW MEXICO PENASCO VALLEY TEL ROOSEVELT CNTY RURAL CENTURYTEL SW-NM NAVAJO COMMUN-NM U S WEST, INC NM	\$861,621 \$1,337,689 \$1,026,062 \$3,783,259 \$692,692 \$5,940,115 \$832,078 \$1,617,161 \$920,207 \$5,257,101 \$3,363,344 \$1,155,679 \$1,690,839 \$1,922,968 \$3,189,906	\$791,208 \$1,387,092 \$850,920 \$3,464,544 \$735,912 \$6,405,156 \$796,296 \$1,589,904 \$989,328 \$5,445,528 \$3,470,748 \$1,151,520 \$2,028,408 \$1,960,020 \$4,424,016	\$846,624 \$1,433,136 \$927,432 \$2,515,128 \$777,288 \$6,013,008 \$867,912 \$1,984,668 \$1,548,048 \$5,293,368 \$3,875,508 \$1,398,816 \$2,180,784 \$1,855,728 \$2,340,885	\$211,656 \$358,284 \$231,858 \$628,782 \$194,322 \$1,503,252 \$216,978 \$496,167 \$387,012 \$1,323,342 \$965,367 \$349,704 \$545,196 \$463,932 \$906,840	\$211,656 \$358,284 \$231,858 \$628,782 \$194,322 \$1,503,252 \$216,978 \$496,167 \$387,012 \$1,323,342 \$970,047 \$349,704 \$545,196 \$463,932 \$552,357	\$211,656 \$358,284 \$231,858 \$628,782 \$194,322 \$1,503,252 \$216,978 \$496,167 \$387,012 \$1,323,342 \$970,047 \$349,704 \$545,196 \$463,932 \$440,844	\$211,656 \$358,284 \$231,858 \$628,782 \$194,322 \$1,503,252 \$216,978 \$496,167 \$387,012 \$1,323,342 \$970,047 \$349,704 \$545,196 \$463,932 \$440,844
492066 492080 492176 492177 492259 492263 492264 492265 492268 492270 492272 492274 494449 495105	DELL TEL CO-OP - NM GTE SOUTHWEST INC-NM VALLEY TEL COOP - NM CON. WEST DBA GTE NM BACA VALLEY TEL CO NEW MEXICO (CONT.) ENMR TEL COOP INC-NM LA JICARITA RURAL LEACO RURAL TEL COOP TULAROSA BASIN TEL. WESTERN NEW MEXICO PENASCO VALLEY TEL ROOSEVELT CNTY RURAL CENTURYTEL SW-NM NAVAJO COMMUN-NM U S WEST, INC NM	\$861,621 \$1,337,689 \$1,026,062 \$3,783,259 \$692,692 \$5,940,115 \$832,078 \$1,617,161 \$920,207 \$5,257,101 \$3,363,344 \$1,155,679 \$1,690,839 \$1,922,968 \$3,189,906	\$791,208 \$1,387,092 \$850,920 \$3,464,544 \$735,912 \$6,405,156 \$796,296 \$1,589,904 \$989,328 \$5,445,528 \$3,470,748 \$1,151,520 \$2,028,408 \$1,960,020 \$4,424,016	\$846,624 \$1,433,136 \$927,432 \$2,515,128 \$777,288 \$6,013,008 \$867,912 \$1,984,668 \$1,548,048 \$5,293,368 \$3,875,508 \$1,398,816 \$2,180,784 \$1,855,728 \$2,340,885	\$211,656 \$358,284 \$231,858 \$628,782 \$194,322 \$1,503,252 \$216,978 \$496,167 \$387,012 \$1,323,342 \$965,367 \$349,704 \$545,196 \$463,932 \$906,840 \$10,076,706	\$211,656 \$358,284 \$231,858 \$628,782 \$194,322 \$1,503,252 \$216,978 \$496,167 \$387,012 \$1,323,342 \$970,047 \$349,704 \$545,196 \$463,932 \$552,357	\$211,656 \$358,284 \$231,858 \$628,782 \$194,322 \$1,503,252 \$216,978 \$496,167 \$387,012 \$1,323,342 \$970,047 \$349,704 \$545,196 \$463,932 \$440,844	\$211,656 \$358,284 \$231,858 \$628,782 \$194,322 \$1,503,252 \$216,978 \$496,167 \$387,012 \$1,323,342 \$970,047 \$349,704 \$545,196 \$463,932 \$440,844
492066 492080 492176 492177 492259 492262 492263 492264 492265 492268 492272 492272 492274 494449 495105	DELL TEL CO-OP - NM GTE SOUTHWEST INC-NM VALLEY TEL COOP - NM CON. WEST DBA GTE NM BACA VALLEY TEL CO NEW MEXICO (CONT.) ENMR TEL COOP INC-NM LA JICARITA RURAL LEACO RURAL TEL COOP TULAROSA BASIN TEL. WESTERN NEW MEXICO PENASCO VALLEY TEL ROOSEVELT CNTY RURAL CENTURYTEL SW-NM NAVAJO COMMUN-NM U S WEST, INC NM  NEW YORK ARMSTRONG TEL CO-NY	\$861,621 \$1,337,689 \$1,026,062 \$3,783,259 \$692,692 \$5,940,115 \$832,078 \$1,617,161 \$920,207 \$5,257,101 \$3,363,344 \$1,155,679 \$1,690,839 \$1,922,968 \$3,189,906	\$791,208 \$1,387,092 \$850,920 \$3,464,544 \$735,912 \$6,405,156 \$796,296 \$1,589,904 \$989,328 \$5,445,528 \$3,470,748 \$1,151,520 \$2,028,408 \$1,960,020 \$4,424,016 \$38,273,673 \$722,520	\$846,624 \$1,433,136 \$927,432 \$2,515,128 \$7777,288 \$6,013,008 \$867,912 \$1,984,668 \$1,548,048 \$5,293,368 \$3,875,568 \$1,398,816 \$2,180,784 \$1,855,728 \$2,340,885 \$40,315,626 \$821,436	\$211,656 \$358,284 \$231,858 \$628,782 \$194,322 \$1,503,252 \$216,978 \$496,167 \$387,012 \$1,323,342 \$965,367 \$349,704 \$545,196 \$463,932 \$906,840 \$10,076,706 \$205,359	\$211,656 \$358,284 \$231,858 \$628,782 \$194,322 \$1,503,252 \$216,978 \$496,167 \$387,012 \$1,323,342 \$970,047 \$349,704 \$545,196 \$463,932 \$552,357 \$10,079,640 \$205,359	\$211,656 \$358,284 \$231,858 \$628,782 \$194,322 \$1,503,252 \$216,978 \$496,167 \$387,012 \$1,323,342 \$970,047 \$349,704 \$545,196 \$463,932 \$440,844 \$10,079,640 \$205,359	\$211,656 \$358,284 \$231,858 \$628,782 \$194,322 \$1,503,252 \$216,978 \$496,167 \$387,012 \$1,323,342 \$970,047 \$349,704 \$545,196 \$463,932 \$440,844 \$10,079,640 \$205,359
492066 492080 492176 492177 492259 492262 492263 492264 492270 492272 492274 494449 495105 TOTAL 150071 150072	DELL TEL CO-OP - NM GTE SOUTHWEST INC-NM VALLEY TEL COOP - NM CON. WEST DBA GTE NM BACA VALLEY TEL CO NEW MEXICO (CONT.) ENMR TEL COOP INC-NM LA JICARITA RURAL LEACO RURAL TEL COOP TULAROSA BASIN TEL. WESTERN NEW MEXICO PENASCO VALLEY TEL ROOSEVELT CNTY RURAL CENTURYTEL SW-NM NAVAJO COMMUN-NM U S WEST, INC NM  NEW YORK ARMSTRONG TEL CO-NY FRONTIER-AUSABLE VAL	\$861,621 \$1,337,689 \$1,026,062 \$3,783,259 \$692,692 \$5,940,115 \$832,078 \$1,617,161 \$920,207 \$5,257,101 \$3,363,344 \$1,155,679 \$1,690,839 \$1,922,968 \$3,189,906 \$34,996,093 \$700,556 \$520,519	\$791,208 \$1,387,092 \$850,920 \$3,464,544 \$735,912 \$6,405,156 \$796,296 \$1,589,904 \$989,328 \$5,445,528 \$3,470,748 \$1,151,520 \$2,028,408 \$1,960,020 \$4,424,016 \$38,273,673 \$722,520 \$557,712	\$846,624 \$1,433,136 \$927,432 \$2,515,128 \$777,288 \$6,013,008 \$867,912 \$1,984,668 \$1,548,048 \$5,293,368 \$3,875,508 \$1,398,816 \$2,180,784 \$1,855,728 \$2,340,885 \$40,315,626 \$821,436 \$788,952	\$211,656 \$358,284 \$231,858 \$628,782 \$1194,322 \$1,503,252 \$216,978 \$496,167 \$387,012 \$1,323,342 \$965,367 \$349,704 \$545,196 \$463,932 \$906,840 \$10,076,706 \$205,359 \$197,238	\$211,656 \$358,284 \$231,858 \$628,782 \$1194,322 \$1,503,252 \$216,978 \$496,167 \$387,012 \$1,323,342 \$970,047 \$349,704 \$545,196 \$463,932 \$552,357 \$10,079,640 \$205,359 \$197,238	\$211,656 \$358,284 \$231,858 \$628,782 \$194,322 \$1,503,252 \$216,978 \$496,167 \$387,012 \$1,323,342 \$970,047 \$349,704 \$545,196 \$463,932 \$440,844 \$10,079,640 \$205,359 \$197,238	\$211,656 \$358,284 \$231,858 \$628,782 \$1194,322 \$1,503,252 \$216,978 \$496,167 \$387,012 \$1,323,342 \$970,047 \$349,704 \$545,196 \$463,932 \$440,844 \$10,079,640 \$205,359 \$197,238
492066 492080 492176 492177 492259 492262 492263 492264 492270 492272 492274 492449 495105 TOTAL 150071 150072 150073	DELL TEL CO-OP - NM GTE SOUTHWEST INC-NM VALLEY TEL COOP - NM CON. WEST DBA GTE NM BACA VALLEY TEL CO NEW MEXICO (CONT.) ENMR TEL COOP INC-NM LA JICARITA RURAL LEACO RURAL TEL COOP TULAROSA BASIN TEL. WESTERN NEW MEXICO PENASCO VALLEY TEL ROOSEVELT CNTY RURAL CENTURYTEL SW-NM NAVAJO COMMUN-NM U S WEST, INC NM  NEW YORK ARMSTRONG TEL CO-NY FRONTIER-AUSABLE VAL BERKSHIRE TEL CORP	\$861,621 \$1,337,689 \$1,026,062 \$3,783,259 \$692,692 \$5,940,115 \$832,078 \$1,617,161 \$920,207 \$5,257,101 \$3,363,344 \$1,155,679 \$1,690,839 \$1,922,968 \$3,189,906 \$34,996,093 \$700,556 \$520,519 \$569,620	\$791,208 \$1,387,092 \$850,920 \$3,464,544 \$735,912 \$6,405,156 \$796,296 \$1,589,904 \$989,328 \$5,445,528 \$3,470,748 \$1,151,520 \$2,028,408 \$1,960,020 \$4,424,016 \$38,273,673 \$722,520 \$557,712 \$541,020	\$846,624 \$1,433,136 \$927,432 \$2,515,128 \$777,288 \$6,013,008 \$867,912 \$1,984,668 \$1,548,048 \$5,293,368 \$3,875,508 \$1,398,816 \$2,180,784 \$1,855,728 \$2,340,885 \$40,315,626 \$821,436 \$788,952 \$654,180	\$211,656 \$358,284 \$231,858 \$628,782 \$194,322 \$1,503,252 \$216,978 \$496,167 \$387,012 \$1,323,342 \$965,367 \$349,704 \$545,196 \$463,932 \$906,840 \$10,076,706 \$205,359 \$197,238 \$163,545	\$211,656 \$358,284 \$231,858 \$628,782 \$1194,322 \$1,503,252 \$216,978 \$496,167 \$387,012 \$1,323,342 \$970,047 \$349,704 \$545,196 \$463,932 \$552,357 \$10,079,640 \$205,359 \$197,238 \$163,545	\$211,656 \$358,284 \$231,858 \$628,782 \$194,322 \$1,503,252 \$216,978 \$496,167 \$387,012 \$1,323,342 \$970,047 \$349,704 \$545,196 \$463,932 \$440,844 \$10,079,640 \$205,359 \$197,238 \$163,545	\$211,656 \$358,284 \$231,858 \$628,782 \$194,322 \$1,503,252 \$216,798 \$496,167 \$387,012 \$1,323,342 \$970,047 \$349,704 \$545,196 \$463,932 \$440,844 \$10,079,640 \$205,359 \$197,238 \$163,545
492066 492080 492176 492177 492259 492262 492263 492265 492265 492270 492272 492274 494449 495105 TOTAL 150071 150072 150073 150076	DELL TEL CO-OP - NM GTE SOUTHWEST INC-NM VALLEY TEL COOP - NM CON. WEST DBA GTE NM BACA VALLEY TEL CO NEW MEXICO (CONT.) ENMR TEL COOP INC-NM LA JICARITA RURAL LEACO RURAL TEL COOP TULAROSA BASIN TEL. WESTERN NEW MEXICO PENASCO VALLEY TEL ROOSEVELT CNTY RURAL CENTURYTEL SW-NM NAVAJO COMMUN-NM U S WEST, INC NM  NEW YORK ARMSTRONG TEL CO-NY FRONTIER-AUSABLE VAL BERKSHIRE TEL CORP CASSADAGA TEL CORP	\$861,621 \$1,337,689 \$1,026,062 \$3,783,259 \$692,692 \$5,940,115 \$832,078 \$1,617,161 \$920,207 \$5,257,101 \$3,363,344 \$1,155,679 \$1,992,968 \$3,189,906 \$34,996,093 \$700,556 \$520,519 \$569,620 \$131,946	\$791,208 \$1,387,092 \$850,920 \$3,464,544 \$735,912 \$6,405,156 \$796,296 \$1,589,904 \$989,328 \$5,445,528 \$3,470,748 \$1,151,520 \$2,028,408 \$1,960,020 \$4,424,016 \$38,273,673 \$722,520 \$557,712 \$541,020 \$129,696	\$846,624 \$1,433,136 \$927,432 \$2,515,128 \$777,288 \$6,013,008 \$867,912 \$1,984,668 \$1,548,048 \$5,293,368 \$3,875,508 \$1,398,816 \$2,180,784 \$1,855,728 \$2,340,885 \$40,315,626 \$821,436 \$788,952 \$654,180 \$127,536	\$211,656 \$358,284 \$231,858 \$628,782 \$194,322 \$1,503,252 \$216,978 \$496,167 \$387,012 \$1,323,342 \$965,367 \$349,704 \$545,196 \$463,932 \$906,840 \$10,076,706 \$205,359 \$197,238 \$163,545 \$31,884	\$211,656 \$358,284 \$231,858 \$628,782 \$194,322 \$1,503,252 \$216,978 \$496,167 \$387,012 \$1,323,342 \$970,047 \$349,704 \$545,196 \$463,932 \$552,357 \$10,079,640 \$205,359 \$197,238 \$163,545 \$31,884	\$211,656 \$358,284 \$231,858 \$628,782 \$194,322 \$1,503,252 \$216,978 \$496,167 \$387,012 \$1,323,342 \$970,047 \$349,704 \$545,196 \$463,932 \$440,844 \$10,079,640 \$205,359 \$197,238 \$163,545 \$31,884	\$211,656 \$358,284 \$231,858 \$628,782 \$194,322 \$1,503,252 \$216,978 \$496,167 \$387,012 \$1,323,342 \$970,047 \$349,704 \$545,196 \$463,932 \$440,844 \$10,079,640 \$205,359 \$197,238 \$163,545 \$31,884
492066 492080 492176 492177 492259 492263 492264 492265 492268 492272 492272 492272 494449 495105 TOTAL 150071 150073 150076 150077	DELL TEL CO-OP - NM GTE SOUTHWEST INC-NM VALLEY TEL COOP - NM CON. WEST DBA GTE NM BACA VALLEY TEL CO NEW MEXICO (CONT.) ENMR TEL COOP INC-NM LA JICARITA RURAL LEACO RURAL TEL COOP TULAROSA BASIN TEL. WESTERN NEW MEXICO PENASCO VALLEY TEL ROOSEVELT CNTY RURAL CENTURYTEL SW-NM NAVAJO COMMUN-NM U S WEST, INC NM  NEW YORK ARMSTRONG TEL CO-NY FRONTIER-AUSABLE VAL BERKSHIRE TEL CORP CASSADAGA TEL CORP CHAMPLAIN TEL CO	\$861,621 \$1,337,689 \$1,026,062 \$3,783,259 \$692,692 \$5,940,115 \$832,078 \$1,617,161 \$920,207 \$5,257,101 \$3,363,344 \$1,155,679 \$1,690,839 \$1,922,968 \$3,189,906 \$34,996,093 \$700,556 \$520,519 \$569,620 \$131,946 \$1,648,076	\$791,208 \$1,387,092 \$850,920 \$3,464,544 \$735,912 \$6,405,156 \$796,296 \$1,589,904 \$989,328 \$5,445,528 \$3,470,748 \$1,151,520 \$2,028,408 \$1,960,020 \$4,424,016 \$38,273,673 \$722,520 \$557,712 \$541,020 \$129,696 \$3,725,349	\$846,624 \$1,433,136 \$927,432 \$2,515,128 \$777,288 \$6,013,008 \$867,912 \$1,984,668 \$1,548,048 \$5,293,368 \$3,875,508 \$1,398,816 \$2,180,784 \$1,855,728 \$2,340,885 \$40,315,626 \$821,436 \$788,952 \$654,180 \$127,536 \$3,679,524	\$211,656 \$358,284 \$231,858 \$628,782 \$194,322 \$1,503,252 \$216,978 \$496,167 \$387,012 \$1,323,342 \$965,367 \$349,704 \$545,196 \$463,932 \$906,840 \$10,076,706 \$205,359 \$197,238 \$163,545 \$31,884 \$919,881	\$211,656 \$358,284 \$231,858 \$628,782 \$194,322 \$1,503,252 \$216,978 \$496,167 \$387,012 \$1,323,342 \$970,047 \$349,704 \$545,196 \$463,932 \$552,357 \$10,079,640 \$205,359 \$197,238 \$163,545 \$31,884 \$919,881	\$211,656 \$358,284 \$231,858 \$628,782 \$194,322 \$1,503,252 \$216,978 \$496,167 \$387,012 \$1,323,342 \$970,047 \$349,704 \$545,196 \$463,932 \$440,844 \$10,079,640 \$205,359 \$197,238 \$163,545 \$31,884 \$919,881	\$211,656 \$358,284 \$231,858 \$628,782 \$194,322 \$1,503,252 \$216,978 \$496,167 \$387,012 \$1,323,342 \$970,047 \$349,704 \$545,196 \$463,932 \$440,844 \$10,079,640 \$205,359 \$197,238 \$163,545 \$31,884 \$919,881
492066 492080 492176 492177 492259 492262 492263 492264 492265 492270 492272 492274 494449 495105 TOTAL 150071 150072 150073 150076	DELL TEL CO-OP - NM GTE SOUTHWEST INC-NM VALLEY TEL COOP - NM CON. WEST DBA GTE NM BACA VALLEY TEL CO NEW MEXICO (CONT.) ENMR TEL COOP INC-NM LA JICARITA RURAL LEACO RURAL TEL COOP TULAROSA BASIN TEL. WESTERN NEW MEXICO PENASCO VALLEY TEL ROOSEVELT CNTY RURAL CENTURYTEL SW-NM NAVAJO COMMUN-NM U S WEST, INC NM  NEW YORK ARMSTRONG TEL CO-NY FRONTIER-AUSABLE VAL BERKSHIRE TEL CORP CASSADAGA TEL COCP CHAMPLAIN TEL CO CHAUTAUQUA & ERIE	\$861,621 \$1,337,689 \$1,026,062 \$3,783,259 \$692,692 \$5,940,115 \$832,078 \$1,617,161 \$920,207 \$5,257,101 \$3,363,344 \$1,155,679 \$1,690,839 \$1,922,968 \$3,189,906 \$34,996,093 \$700,556 \$520,519 \$569,620 \$131,946 \$1,648,076 \$774,082	\$791,208 \$1,387,092 \$850,920 \$3,464,544 \$735,912 \$6,405,156 \$796,296 \$1,589,904 \$989,328 \$5,445,528 \$3,470,748 \$1,151,520 \$2,028,408 \$1,960,020 \$4,424,016 \$38,273,673 \$722,520 \$557,712 \$541,020 \$1,29,696 \$3,725,349 \$922,824	\$846,624 \$1,433,136 \$927,432 \$2,515,128 \$7777,288 \$66,013,008 \$867,912 \$1,984,668 \$1,548,048 \$5,293,368 \$1,398,816 \$2,180,784 \$1,855,728 \$2,340,885 \$40,315,626 \$821,436 \$788,952 \$654,180 \$127,536 \$3,679,524 \$1,077,084	\$211,656 \$358,284 \$231,858 \$628,782 \$194,322 \$1,503,252 \$216,978 \$496,167 \$387,012 \$1,323,342 \$965,367 \$349,704 \$545,196 \$463,932 \$906,840 \$10,076,706 \$205,359 \$197,238 \$163,545 \$31,884 \$919,881 \$269,271	\$211,656 \$358,284 \$231,858 \$628,782 \$1194,322 \$1,503,252 \$216,978 \$496,167 \$387,012 \$1,323,342 \$970,047 \$349,704 \$545,196 \$463,932 \$552,357 \$10,079,640 \$205,359 \$197,238 \$163,545 \$31,884 \$919,881 \$269,271	\$211,656 \$358,284 \$231,858 \$628,782 \$194,322 \$1,503,252 \$216,978 \$496,167 \$387,012 \$1,323,342 \$970,047 \$349,704 \$545,196 \$463,932 \$440,844 \$10,079,640 \$205,359 \$197,238 \$163,545 \$31,884 \$919,881 \$269,271	\$211,656 \$358,284 \$231,858 \$628,782 \$1194,322 \$1,503,252 \$216,978 \$496,167 \$387,012 \$1,323,342 \$970,047 \$349,704 \$545,196 \$463,932 \$440,844 \$10,079,640 \$205,359 \$197,238 \$163,545 \$31,884 \$919,881 \$269,271
492066 492080 492176 492177 492259 492262 492263 492264 492270 492272 492274 494449 495105 TOTAL 150071 150072 150073 150078 150079	DELL TEL CO-OP - NM GTE SOUTHWEST INC-NM VALLEY TEL COOP - NM CON. WEST DBA GTE NM BACA VALLEY TEL CO NEW MEXICO (CONT.) ENMR TEL COOP INC-NM LA JICARITA RURAL LEACO RURAL TEL COOP TULAROSA BASIN TEL. WESTERN NEW MEXICO PENASCO VALLEY TEL ROOSEVELT CNTY RURAL CENTURYTEL SW-NM NAVAJO COMMUN-NM U S WEST, INC NM  NEW YORK ARMSTRONG TEL CO-NY FRONTIER-AUSABLE VAL BERKSHIRE TEL CORP CASSADAGA TEL CORP CHAMPLAIN TEL CO CHAUTAUQUA & ERIE CHAZY & WESTPORT	\$861,621 \$1,337,689 \$1,026,062 \$3,783,259 \$692,692 \$5,940,115 \$832,070 \$1,617,161 \$920,207 \$5,257,101 \$3,363,344 \$1,155,679 \$1,690,839 \$1,922,968 \$3,189,906 \$34,996,093 \$700,556 \$520,519 \$569,620 \$131,946 \$1,648,076 \$774,082 \$805,028	\$791,208 \$1,387,092 \$850,920 \$3,464,544 \$735,912 \$6,405,156 \$796,296 \$1,589,904 \$989,328 \$5,445,528 \$3,470,748 \$1,151,520 \$2,028,408 \$1,960,020 \$4,424,016 \$38,273,673 \$722,520 \$557,712 \$541,020 \$129,696 \$3,725,349 \$922,824 \$1,004,532	\$846,624 \$1,433,136 \$927,432 \$2,515,128 \$777,288 \$6,013,008 \$867,912 \$1,984,668 \$1,548,048 \$5,293,368 \$3,875,508 \$1,398,816 \$2,180,784 \$1,855,728 \$2,340,885 \$40,315,626 \$821,436 \$788,952 \$654,180 \$127,536 \$3,679,524 \$1,077,084 \$1,016,196	\$211,656 \$358,284 \$231,858 \$628,782 \$1194,322 \$1,503,252 \$216,978 \$496,167 \$387,012 \$1,323,342 \$965,367 \$349,704 \$545,196 \$463,932 \$906,840 \$10,076,706 \$205,359 \$197,238 \$163,545 \$31,884 \$919,881 \$269,271 \$254,049	\$211,656 \$358,284 \$231,858 \$628,782 \$1194,322 \$1,503,252 \$216,978 \$496,167 \$387,012 \$1,323,342 \$970,047 \$349,704 \$545,196 \$463,932 \$552,357 \$10,079,640 \$205,359 \$197,238 \$163,545 \$31,884 \$919,881 \$269,271 \$254,049	\$211,656 \$358,284 \$231,858 \$628,782 \$1194,322 \$1,503,252 \$216,978 \$496,167 \$387,012 \$1,323,342 \$970,047 \$349,704 \$545,196 \$463,932 \$440,844 \$10,079,640 \$205,359 \$197,238 \$163,545 \$31,884 \$919,881 \$269,271 \$254,049	\$211,656 \$358,284 \$231,858 \$628,782 \$1194,322 \$1,503,252 \$216,978 \$496,167 \$387,012 \$1,323,342 \$970,047 \$349,704 \$545,196 \$463,932 \$440,844 \$10,079,640 \$205,359 \$197,238 \$163,545 \$31,884 \$919,881 \$269,271 \$254,049
492066 492080 492176 492177 492259 492262 492263 492264 492270 492272 492274 492274 49449 495105 TOTAL 150071 150072 150073 150076 150079 150081	DELL TEL CO-OP - NM GTE SOUTHWEST INC-NM VALLEY TEL COOP - NM CON. WEST DBA GTE NM BACA VALLEY TEL CO NEW MEXICO (CONT.) ENMR TEL COOP INC-NM LA JICARITA RURAL LEACO RURAL TEL COOP TULAROSA BASIN TEL. WESTERN NEW MEXICO PENASCO VALLEY TEL ROOSEVELT CNTY RURAL CENTURYTEL SW-NM NAVAJO COMMUN-NM U S WEST, INC NM  NEW YORK ARMSTRONG TEL CO-NY FRONTIER-AUSABLE VAL BERKSHIRE TEL CORP CASSADAGA TEL CORP CHAMPLAIN TEL CO CHAUTAUQUA & ERIE CHAZY & WESTPORT CITIZENS HAMMOND NY	\$861,621 \$1,337,689 \$1,026,062 \$3,783,259 \$692,692 \$5,940,115 \$832,078 \$1,617,161 \$920,207 \$5,257,101 \$3,363,344 \$1,155,679 \$1,690,839 \$1,922,968 \$3,189,906 \$34,996,093 \$700,556 \$520,519 \$569,620 \$131,946 \$1,648,076 \$774,082 \$805,028 \$1,846,846	\$791,208 \$1,387,092 \$850,920 \$3,464,544 \$735,912 \$6,405,156 \$796,296 \$1,589,904 \$989,328 \$5,445,528 \$3,470,748 \$1,151,520 \$2,028,408 \$1,960,020 \$4,424,016 \$38,273,673 \$722,520 \$557,712 \$541,020 \$129,696 \$3,725,340 \$922,824 \$1,004,532 \$2,103,036	\$846,624 \$1,433,136 \$927,432 \$2,515,128 \$777,288 \$6,013,008 \$867,912 \$1,984,668 \$1,548,048 \$5,293,368 \$3,875,508 \$1,398,816 \$2,180,784 \$1,855,728 \$2,340,885 \$40,315,626 \$821,436 \$788,952 \$654,180 \$127,536 \$3,679,524 \$1,077,084 \$1,016,196 \$1,985,640	\$211,656 \$358,284 \$231,858 \$628,782 \$194,322 \$1,503,252 \$216,978 \$496,167 \$387,012 \$1,323,342 \$965,367 \$349,704 \$545,196 \$463,932 \$906,840 \$10,076,706 \$205,359 \$197,238 \$163,545 \$31,884 \$919,881 \$269,271 \$254,049 \$496,410	\$211,656 \$358,284 \$231,858 \$628,782 \$1194,322 \$1,503,252 \$216,978 \$496,167 \$387,012 \$1,323,342 \$970,047 \$349,704 \$545,196 \$463,932 \$552,357 \$10,079,640 \$205,359 \$197,238 \$163,545 \$31,884 \$919,881 \$269,271 \$254,049 \$496,410	\$211,656 \$358,284 \$231,858 \$628,782 \$194,322 \$1,503,252 \$216,978 \$496,167 \$387,012 \$1,323,342 \$970,047 \$545,196 \$463,932 \$440,844 \$10,079,640 \$205,359 \$197,238 \$163,545 \$31,884 \$919,881 \$269,271 \$254,049 \$496,410	\$211,656 \$358,284 \$231,858 \$628,782 \$194,322 \$1,503,252 \$216,978 \$496,167 \$387,012 \$1,323,342 \$970,047 \$349,704 \$545,196 \$463,932 \$440,844 \$10,079,640 \$205,359 \$197,238 \$163,545 \$31,884 \$919,881 \$269,271 \$254,049 \$496,410
492066 492080 492176 492177 492259 492263 492264 492265 492265 492272 492272 492272 494449 495105 TOTAL 150071 150072 150078 150078 150078 150081 150084	DELL TEL CO-OP - NM GTE SOUTHWEST INC-NM VALLEY TEL COOP - NM CON. WEST DBA GTE NM BACA VALLEY TEL CO NEW MEXICO (CONT.) ENMR TEL COOP INC-NM LA JICARITA RURAL LEACO RURAL TEL COOP TULAROSA BASIN TEL. WESTERN NEW MEXICO PENASCO VALLEY TEL ROOSEVELT CNTY RURAL CENTURYTEL SW-NM NAVAJO COMMUN-NM U S WEST, INC NM  NEW YORK ARMSTRONG TEL CO-NY FRONTIER-AUSABLE VAL BERKSHIRE TEL CORP CASSADAGA TEL CORP CHAMPLAIN TEL CO CHAUTAUQUA & ERIE CHAZY & WESTPORT CITIZENS HAMMOND NY TACONIC TEL CORP	\$861,621 \$1,337,689 \$1,026,062 \$3,783,259 \$692,692 \$5,940,115 \$832,078 \$1,617,161 \$920,207 \$5,257,101 \$3,363,344 \$1,155,679 \$1,690,839 \$1,922,968 \$3,189,906 \$34,996,093 \$700,556 \$520,519 \$669,620 \$131,946 \$1,648,076 \$774,082 \$805,028 \$1,846,846 \$1,486,512	\$791,208 \$1,387,092 \$850,920 \$3,464,544 \$735,912 \$6,405,156 \$796,296 \$1,589,904 \$989,328 \$5,445,528 \$3,470,748 \$1,151,520 \$2,028,408 \$1,960,020 \$4,424,016 \$38,273,673 \$722,520 \$557,712 \$541,020 \$129,696 \$3,725,349 \$922,824 \$1,004,532 \$2,103,036 \$1,570,860	\$846,624 \$1,433,136 \$927,432 \$2,515,128 \$777,288 \$6,013,008 \$867,912 \$1,984,668 \$1,548,048 \$5,293,368 \$3,875,508 \$1,398,816 \$2,180,784 \$1,855,728 \$2,340,885 \$40,315,626 \$821,436 \$788,952 \$654,180 \$127,536 \$3,679,524 \$1,077,084 \$1,077,084 \$1,016,196 \$1,985,640 \$1,577,628	\$211,656 \$358,284 \$231,858 \$628,782 \$194,322 \$1,503,252 \$216,978 \$496,167 \$387,012 \$1,323,342 \$965,367 \$349,704 \$545,196 \$463,932 \$906,840 \$10,076,706 \$205,359 \$197,238 \$163,545 \$31,884 \$919,881 \$269,271 \$254,049 \$496,410 \$394,407	\$211,656 \$358,284 \$231,858 \$628,782 \$194,322 \$1,503,252 \$216,978 \$496,167 \$387,012 \$1,323,342 \$970,047 \$349,704 \$545,196 \$463,932 \$552,357 \$10,079,640 \$205,359 \$197,238 \$163,545 \$31,884 \$919,881 \$269,271 \$254,049 \$496,410 \$394,407	\$211,656 \$358,284 \$231,858 \$628,782 \$194,322 \$1,503,252 \$216,978 \$496,167 \$387,012 \$1,323,342 \$970,047 \$349,704 \$545,196 \$463,932 \$440,844 \$10,079,640 \$205,359 \$197,238 \$163,545 \$31,884 \$919,881 \$269,271 \$254,049 \$496,410 \$394,407	\$211,656 \$358,284 \$231,858 \$628,782 \$194,322 \$1,503,252 \$216,978 \$496,167 \$387,012 \$1,323,342 \$970,047 \$349,704 \$545,196 \$463,932 \$440,844 \$10,079,640 \$205,359 \$197,238 \$163,545 \$31,884 \$919,881 \$269,271 \$254,049 \$496,410 \$394,407
492066 492080 492176 492177 492259  492262 492263 492264 492265 492268 492270 492272 492274 494449 495105  TOTAL 150071 150072 150073 150076 150077 150084 150084	DELL TEL CO-OP - NM GTE SOUTHWEST INC-NM VALLEY TEL COOP - NM CON. WEST DBA GTE NM BACA VALLEY TEL CO NEW MEXICO (CONT.) ENMR TEL COOP INC-NM LA JICARITA RURAL LEACO RURAL TEL COOP TULAROSA BASIN TEL. WESTERN NEW MEXICO PENASCO VALLEY TEL ROOSEVELT CNTY RURAL CENTURYTEL SW-NM NAVAJO COMMUN-NM U S WEST, INC NM  NEW YORK ARMSTRONG TEL CO-NY FRONTIER-AUSABLE VAL BERKSHIRE TEL CORP CASSADAGA TEL COC CHAUTAUQUA & ERIE CHAZY & WESTFORT CITIZENS HAMMOND NY TACONIC TEL CORP CROWN POINT TEL CORP	\$861,621 \$1,337,689 \$1,026,062 \$3,783,259 \$692,692 \$5,940,115 \$832,078 \$1,617,161 \$920,207 \$5,257,101 \$3,363,344 \$1,155,679 \$1,690,839 \$1,922,968 \$3,189,906 \$34,996,093 \$700,556 \$520,519 \$569,620 \$131,946 \$1,648,076 \$774,082 \$805,028 \$1,846,846 \$1,486,512 \$947,652	\$791,208 \$1,387,092 \$850,920 \$3,464,544 \$735,912 \$6,405,156 \$796,296 \$1,589,904 \$989,328 \$5,445,528 \$3,470,748 \$1,151,520 \$2,028,408 \$1,960,020 \$4,424,016 \$38,273,673 \$722,520 \$557,712 \$557,712 \$541,020 \$129,696 \$3,725,349 \$922,824 \$1,004,532 \$2,103,036 \$1,570,860 \$866,364	\$846,624 \$1,433,136 \$927,432 \$2,515,128 \$7777,288 \$667,912 \$1,984,668 \$1,548,048 \$5,293,368 \$1,398,816 \$2,180,784 \$1,855,728 \$2,340,885 \$40,315,626 \$821,436 \$788,952 \$654,180 \$127,536 \$3,679,524 \$1,077,084 \$1,016,196 \$1,985,640 \$1,577,628 \$815,724	\$211,656 \$358,284 \$231,858 \$628,782 \$194,322 \$1,503,252 \$216,978 \$496,167 \$387,012 \$1,323,342 \$965,367 \$349,704 \$545,196 \$463,932 \$906,840 \$10,076,706 \$205,359 \$197,238 \$163,545 \$31,884 \$919,881 \$269,271 \$254,049 \$496,410 \$394,407 \$203,931	\$211,656 \$358,284 \$231,858 \$628,782 \$194,322 \$1,503,252 \$216,978 \$496,167 \$387,012 \$1,323,342 \$970,047 \$349,704 \$545,196 \$463,932 \$552,357 \$10,079,640 \$205,359 \$197,238 \$163,545 \$31,884 \$919,881 \$269,271 \$254,049 \$496,410 \$394,407 \$203,931	\$211,656 \$358,284 \$231,858 \$628,782 \$194,322 \$1,503,252 \$216,978 \$496,167 \$387,012 \$1,323,342 \$970,047 \$349,704 \$545,196 \$463,932 \$440,844 \$10,079,640 \$205,359 \$197,238 \$163,545 \$31,884 \$919,881 \$269,271 \$254,049 \$496,410 \$394,407 \$203,931	\$211,656 \$358,284 \$231,858 \$628,782 \$194,322 \$1,503,252 \$216,978 \$496,167 \$387,012 \$1,323,342 \$970,047 \$349,704 \$545,196 \$463,932 \$440,844 \$10,079,640 \$205,359 \$197,238 \$163,545 \$31,844 \$919,881 \$269,271 \$254,049 \$496,410 \$394,407 \$203,931
492066 492080 492176 492177 492259 492262 492263 492264 492265 492270 492272 492274 494449 495105 TOTAL 150071 150072 150073 150076 150077 150078 150081 150084 150085 150088	DELL TEL CO-OP - NM GTE SOUTHWEST INC-NM VALLEY TEL COOP - NM CON. WEST DBA GTE NM BACA VALLEY TEL CO NEW MEXICO (CONT.) ENMR TEL COOP INC-NM LA JICARITA RURAL LEACO RURAL TEL COOP TULAROSA BASIN TEL. WESTERN NEW MEXICO PENASCO VALLEY TEL ROOSEVELT CNTY RURAL CENTURYTEL SW-NM NAVAJO COMMUN-NM U S WEST, INC NM  NEW YORK ARMSTRONG TEL CO-NY FRONTIER-AUSABLE VAL BERKSHIRE TEL CORP CASSADAGA TEL CORP CHAMPLAIN TEL CO CHAUTAUQUA & ERIE CHAZY & WESTPORT CITIZENS HAMMOND NY TACONIC TEL CORP CROWN POINT TEL CORP CROWN POINT TEL CORP DELHI TEL COP	\$861,621 \$1,337,689 \$1,026,062 \$3,783,259 \$692,692 \$5,940,115 \$832,078 \$1,617,161 \$920,207 \$5,257,101 \$3,363,344 \$1,155,679 \$1,690,839 \$1,922,968 \$3,189,906 \$34,996,093 \$700,556 \$520,519 \$569,620 \$131,946 \$1,648,076 \$774,082 \$805,028 \$1,846,846 \$1,846,846 \$1,486,512 \$947,652 \$403,837	\$791,208 \$1,387,092 \$850,920 \$3,464,544 \$735,912 \$6,405,156 \$796,296 \$1,589,904 \$989,328 \$5,445,528 \$3,470,748 \$1,151,520 \$2,028,408 \$1,960,020 \$4,424,016 \$38,273,673 \$722,520 \$557,712 \$541,020 \$129,696 \$3,725,349 \$922,824 \$1,004,532 \$2,103,036 \$1,570,860 \$866,364 \$396,288	\$846,624 \$1,433,136 \$927,432 \$2,515,128 \$777,288 \$6,013,008 \$867,912 \$1,984,668 \$1,548,048 \$5,293,368 \$1,398,816 \$2,180,784 \$1,855,728 \$2,340,885 \$40,315,626 \$821,436 \$788,952 \$654,180 \$1,27,536 \$3,679,524 \$1,077,084 \$1,016,196 \$1,985,640 \$1,985,640 \$1,577,628 \$815,724 \$391,320	\$211,656 \$358,284 \$231,858 \$628,782 \$1194,322 \$1,503,252 \$216,978 \$496,167 \$387,012 \$1,323,342 \$965,367 \$349,704 \$545,196 \$463,932 \$906,840 \$10,076,706 \$205,359 \$197,238 \$163,545 \$31,884 \$919,881 \$269,271 \$254,049 \$496,410 \$394,407 \$203,931 \$97,830	\$211,656 \$358,284 \$231,858 \$628,782 \$1194,322 \$1,503,252 \$216,978 \$496,167 \$387,012 \$1,323,342 \$970,047 \$349,704 \$545,196 \$463,932 \$552,357 \$10,079,640 \$205,359 \$197,238 \$163,545 \$31,884 \$919,881 \$269,271 \$254,049 \$496,410 \$394,407 \$203,931 \$97,830	\$211,656 \$358,284 \$231,858 \$628,782 \$194,322 \$1,503,252 \$216,978 \$496,167 \$387,012 \$1,323,342 \$970,047 \$349,704 \$545,196 \$463,932 \$440,844 \$10,079,640 \$205,359 \$197,238 \$163,545 \$31,884 \$919,881 \$269,271 \$254,049 \$496,410 \$394,407 \$203,931 \$97,830	\$211,656 \$358,284 \$231,858 \$628,782 \$1194,322 \$1,503,252 \$216,978 \$496,167 \$387,012 \$1,323,342 \$970,047 \$349,704 \$545,196 \$463,932 \$440,844 \$10,079,640 \$205,359 \$197,238 \$163,545 \$31,884 \$919,881 \$269,271 \$254,049 \$496,410 \$394,407 \$203,931 \$97,830
492066 492080 492176 492177 492259 492262 492263 492264 492270 492272 492274 494449 495105 TOTAL 150076 150076 150077 150078 150078 150081 150088 150088	DELL TEL CO-OP - NM GTE SOUTHWEST INC-NM VALLEY TEL COOP - NM CON. WEST DBA GTE NM BACA VALLEY TEL CO NEW MEXICO (CONT.) ENMR TEL COOP INC-NM LA JICARITA RURAL LEACO RURAL TEL COOP TULAROSA BASIN TEL. WESTERN NEW MEXICO PENASCO VALLEY TEL ROOSEVELT CNTY RURAL CENTURYTEL SW-NM NAVAJO COMMUN-NM U S WEST, INC NM  NEW YORK ARMSTRONG TEL CO-NY FRONTIER-AUSABLE VAL BERKSHIRE TEL CORP CASSADAGA TEL CORP CHAMPLAIN TEL CO CHAUTAUQUA & ERIE CHAZY & WESTPORT CITIZENS HAMMOND NY TACONIC TEL CORP CROWN POINT TEL CORP DELHI TEL CO DEPOSIT TEL CO	\$861,621 \$1,337,689 \$1,026,062 \$3,783,259 \$692,692 \$5,940,115 \$832,078 \$1,617,161 \$920,207 \$5,257,101 \$3,363,344 \$1,155,679 \$1,690,839 \$1,922,968 \$3,189,906 \$34,996,093 \$700,556 \$520,519 \$569,620 \$131,946 \$1,648,076 \$774,082 \$805,028 \$1,846,846 \$1,486,512 \$947,652 \$403,837 \$1,347,449	\$791,208 \$1,387,092 \$850,920 \$3,464,544 \$735,912 \$6,405,156 \$796,296 \$1,589,904 \$989,328 \$5,445,528 \$3,470,748 \$1,151,520 \$2,028,408 \$1,960,020 \$4,424,016 \$38,273,673 \$722,520 \$557,712 \$541,020 \$129,696 \$3,725,349 \$922,824 \$1,004,532 \$2,103,036 \$1,570,860 \$866,364 \$396,288 \$1,221,000	\$846,624 \$1,433,136 \$927,432 \$2,515,128 \$777,288 \$6,013,008 \$867,912 \$1,984,668 \$1,548,048 \$5,293,368 \$3,875,508 \$1,398,816 \$2,180,784 \$1,855,728 \$2,340,885 \$40,315,626 \$821,436 \$788,952 \$654,180 \$127,536 \$3,679,524 \$1,016,196 \$1,985,640 \$1,577,628 \$815,774,628 \$815,774,628 \$1,577,628 \$1,577,628 \$1,577,628 \$1,577,628 \$1,577,628 \$1,577,628 \$1,577,628 \$1,577,628 \$1,577,628	\$211,656 \$358,284 \$231,858 \$628,782 \$1194,322 \$1,503,252 \$216,978 \$496,167 \$387,012 \$1,323,342 \$965,367 \$349,704 \$545,196 \$463,932 \$906,840 \$10,076,706 \$205,359 \$197,238 \$163,545 \$31,884 \$919,881 \$269,271 \$254,049 \$496,410 \$394,407 \$203,931 \$97,830 \$302,280	\$211,656 \$358,284 \$231,858 \$628,782 \$1194,322 \$1,503,252 \$216,978 \$496,167 \$387,012 \$1,323,342 \$970,047 \$349,704 \$545,196 \$463,932 \$552,357 \$10,079,640 \$205,359 \$197,238 \$163,545 \$31,884 \$919,881 \$269,271 \$254,049 \$496,410 \$394,407 \$203,931 \$97,830 \$302,280	\$211,656 \$358,284 \$231,858 \$628,782 \$194,322 \$1,503,252 \$216,978 \$496,167 \$387,012 \$1,323,342 \$970,047 \$349,704 \$545,196 \$463,932 \$440,844 \$10,079,640 \$205,359 \$197,238 \$163,545 \$31,884 \$919,881 \$269,271 \$254,049 \$496,410 \$394,407 \$203,931 \$97,830 \$302,280	\$211,656 \$358,284 \$231,858 \$628,782 \$1194,322 \$1,503,252 \$216,978 \$496,167 \$387,012 \$1,323,342 \$970,047 \$349,704 \$545,196 \$463,932 \$440,844 \$10,079,640 \$205,359 \$197,238 \$163,545 \$31,884 \$919,881 \$269,271 \$254,049 \$496,410 \$394,407 \$203,931 \$97,830 \$302,280
492066 492080 492176 492177 492259  492262 492263 492265 492265 492272 492272 492274 494449 495105  TOTAL 150071 150078 150078 150079 150081 150084 150089 150091	DELL TEL CO-OP - NM GTE SOUTHWEST INC-NM VALLEY TEL COOP - NM CON. WEST DBA GTE NM BACA VALLEY TEL CO NEW MEXICO (CONT.) ENMR TEL COOP INC-NM LA JICARITA RURAL LEACO RURAL TEL COOP TULAROSA BASIN TEL. WESTERN NEW MEXICO PENASCO VALLEY TEL ROOSEVELT CNTY RURAL CENTURYTEL SW-NM NAVAJO COMMUN-NM U S WEST, INC NM  NEW YORK ARMSTRONG TEL CO-NY FRONTIER-AUSABLE VAL BERKSHIRE TEL CORP CASSADAGA TEL CORP CHAMPLAIN TEL CO CHAUTAUQUA & ERIE CHAZY & WESTPORT CITIZENS HAMMOND NY TACONIC TEL CORP CROWN POINT TEL CORP DELHI TEL CO DEPOSIT TEL CO DUNKIRK & FREDONIA	\$861,621 \$1,337,689 \$1,026,062 \$3,783,259 \$692,692 \$5,940,115 \$832,078 \$1,617,161 \$920,207 \$5,257,101 \$3,363,344 \$1,155,679 \$1,690,839 \$1,922,968 \$3,189,906 \$34,996,093 \$700,556 \$520,519 \$69,620 \$131,946 \$1,648,076 \$774,082 \$805,028 \$1,846,846 \$1,486,512 \$947,652 \$403,837 \$1,3347,449 \$772,380	\$791,208 \$1,387,092 \$850,920 \$3,464,544 \$735,912 \$6,405,156 \$796,296 \$1,589,904 \$989,328 \$5,445,528 \$3,470,748 \$1,151,520 \$2,028,408 \$1,960,020 \$4,424,016 \$38,273,673 \$722,520 \$557,712 \$541,020 \$129,696 \$3,725,349 \$922,824 \$1,004,532 \$2,103,036 \$1,570,860 \$866,364 \$396,288 \$1,221,000 \$600,576	\$846,624 \$1,433,136 \$927,432 \$2,515,128 \$777,288 \$6,013,008 \$867,912 \$1,984,668 \$1,548,048 \$5,293,368 \$3,875,508 \$1,398,816 \$2,180,784 \$1,855,728 \$2,340,885 \$40,315,626 \$821,436 \$788,952 \$654,180 \$127,536 \$3,679,524 \$1,077,084 \$1,077,084 \$1,985,640 \$1,577,628 \$815,724 \$391,320 \$1,209,120 \$697,104	\$211,656 \$358,284 \$231,858 \$628,782 \$194,322 \$1,503,252 \$216,978 \$496,167 \$387,012 \$1,323,342 \$965,367 \$349,704 \$545,196 \$463,932 \$906,840 \$10,076,706 \$205,359 \$197,238 \$163,545 \$31,884 \$919,881 \$269,271 \$254,049 \$496,410 \$394,407 \$203,931 \$97,830 \$302,280 \$174,276	\$211,656 \$358,284 \$231,858 \$628,782 \$194,322 \$1,503,252 \$216,978 \$496,167 \$387,012 \$1,323,342 \$970,047 \$349,704 \$545,196 \$463,932 \$552,357 \$10,079,640 \$205,359 \$197,238 \$163,545 \$31,884 \$919,881 \$269,271 \$254,049 \$496,410 \$394,407 \$203,931 \$97,830 \$302,280 \$174,276	\$211,656 \$358,284 \$231,858 \$628,782 \$194,322 \$1,503,252 \$216,978 \$496,167 \$387,012 \$1,323,342 \$970,047 \$349,704 \$545,196 \$463,932 \$440,844 \$10,079,640 \$205,359 \$197,238 \$163,545 \$31,884 \$919,881 \$269,271 \$254,049 \$496,410 \$394,407 \$203,931 \$97,830 \$302,280 \$174,276	\$211,656 \$358,284 \$231,858 \$628,782 \$194,322 \$1,503,252 \$216,978 \$496,167 \$387,012 \$1,323,342 \$970,047 \$349,704 \$545,196 \$463,932 \$440,844 \$10,079,640 \$205,359 \$197,238 \$163,545 \$31,884 \$919,881 \$269,271 \$254,049 \$496,410 \$394,407 \$203,931 \$97,830 \$302,280 \$174,276
492066 492080 492176 492177 492259  492262 492263 492264 492265 492268 492272 492274 494449 495105  TOTAL 150071 150072 150078 150078 150079 150081 150084 150088 150089 150091	DELL TEL CO-OP - NM GTE SOUTHWEST INC-NM VALLEY TEL COOP - NM CON. WEST DBA GTE NM BACA VALLEY TEL CO NEW MEXICO (CONT.) ENMR TEL COOP INC-NM LA JICARITA RURAL LEACO RURAL TEL COOP TULAROSA BASIN TEL. WESTERN NEW MEXICO PENASCO VALLEY TEL ROOSEVELT CNTY RURAL CENTURYTEL SW-NM NAVAJO COMMUN-NM U S WEST, INC NM  NEW YORK ARMSTRONG TEL CO-NY FRONTIER-AUSABLE VAL BERKSHIRE TEL CORP CASSADAGA TEL CORP CHAMPLAIN TEL CO CHAUTAUQUA & ERIE CHAZY & WESTPORT CITIZENS HAMMOND NY TACONIC TEL CORP CROWN POINT TEL CORP DELHI TEL CO DEPOSIT TEL CO DUNKIRK & FREDONIA EDWARDS TEL CO DUNKIRK & FREDONIA EDWARDS TEL CO	\$861,621 \$1,337,689 \$1,026,062 \$3,783,259 \$692,692 \$5,940,115 \$832,078 \$1,617,161 \$920,207 \$5,257,101 \$3,363,344 \$1,155,679 \$1,690,839 \$1,922,968 \$3,189,906 \$34,996,093 \$700,556 \$520,519 \$569,620 \$131,946 \$1,648,076 \$774,082 \$805,028 \$1,846,846 \$1,486,512 \$947,652 \$403,837 \$1,347,449 \$772,380 \$712,255	\$791,208 \$1,387,092 \$850,920 \$3,464,544 \$735,912 \$6,405,156 \$796,296 \$1,589,904 \$989,328 \$5,445,528 \$3,470,748 \$1,151,520 \$2,028,408 \$1,960,020 \$4,424,016 \$38,273,673 \$722,520 \$557,712 \$541,02 \$129,696 \$3,725,349 \$922,824 \$1,004,532 \$2,103,036 \$1,570,860 \$866,364 \$396,288 \$1,221,000 \$600,576 \$1,300,194	\$846,624 \$1,433,136 \$927,432 \$2,515,128 \$777,288 \$6,013,008 \$867,912 \$1,984,668 \$1,548,048 \$5,293,368 \$3,875,508 \$1,398,816 \$2,180,784 \$1,855,728 \$2,340,885 \$40,315,626 \$821,436 \$788,952 \$654,180 \$127,536 \$3,679,524 \$1,077,084 \$1,016,196 \$1,985,640 \$1,577,628 \$815,724 \$391,320 \$1,209,120 \$697,104 \$1,486,236	\$211,656 \$358,284 \$231,858 \$628,782 \$194,322 \$1,503,252 \$216,978 \$496,167 \$387,012 \$1,323,342 \$965,367 \$349,704 \$545,196 \$463,932 \$906,840 \$10,076,706 \$205,359 \$197,238 \$163,545 \$31,884 \$919,881 \$269,271 \$254,049 \$496,410 \$394,407 \$203,931 \$97,830 \$302,280 \$174,276 \$371,559	\$211,656 \$358,284 \$231,858 \$628,782 \$194,322 \$1,503,252 \$216,978 \$496,167 \$387,012 \$1,323,342 \$970,047 \$349,704 \$545,196 \$463,932 \$552,357 \$10,079,640 \$205,359 \$197,238 \$163,545 \$31,884 \$919,881 \$269,271 \$254,049 \$496,410 \$394,407 \$203,931 \$97,830 \$302,280 \$174,276 \$371,559	\$211,656 \$358,284 \$231,858 \$628,782 \$194,322 \$1,503,252 \$216,978 \$496,167 \$387,012 \$1,323,342 \$970,047 \$349,704 \$545,196 \$463,932 \$440,844 \$10,079,640 \$205,359 \$197,238 \$163,545 \$31,884 \$919,881 \$269,271 \$254,049 \$496,410 \$394,407 \$203,931 \$97,830 \$302,280 \$174,276 \$371,559	\$211,656 \$358,284 \$231,858 \$628,782 \$194,322 \$1,503,252 \$216,978 \$496,167 \$387,012 \$1,323,342 \$970,047 \$349,704 \$545,196 \$463,932 \$440,844 \$10,079,640 \$205,359 \$197,238 \$163,545 \$31,884 \$919,881 \$269,271 \$254,049 \$496,410 \$394,407 \$203,931 \$97,830 \$302,280 \$174,276 \$371,559
492066 492080 492176 492177 492259  492262 492263 492264 492265 492268 492270 492272 492274 494449 495105  TOTAL 150073 150076 150078 150079 150081 150084 150085 150088 150092 150093	DELL TEL CO-OP - NM GTE SOUTHWEST INC-NM VALLEY TEL COOP - NM CON. WEST DBA GTE NM BACA VALLEY TEL CO NEW MEXICO (CONT.) ENMR TEL COOP INC-NM LA JICARITA RURAL LEACO RURAL TEL COOP TULAROSA BASIN TEL. WESTERN NEW MEXICO PENASCO VALLEY TEL ROOSEVELT CNTY RURAL CENTURYTEL SW-NM NAVAJO COMMUN-NM U S WEST, INC NM  NEW YORK ARMSTRONG TEL CO-NY FRONTIER-AUSABLE VAL BERKSHIRE TEL CORP CASSADAGA TEL CORP CHAMPLAIN TEL CO CHAUTAUQUA & ERIE CHAZY & WESTPORT CITIZENS HAMMOND NY TACONIC TEL CORP CROWN POINT TEL CORP DELHI TEL CO DEPOSIT TEL CO DUNKIRK & FREDONIA EDWARDS TEL CO EMPIRE TEL CORP	\$861,621 \$1,337,689 \$1,026,062 \$3,783,259 \$692,692 \$5,940,115 \$832,078 \$1,617,161 \$920,207 \$5,257,101 \$3,363,344 \$1,155,679 \$1,690,839 \$1,922,968 \$3,189,906 \$34,996,093 \$700,556 \$520,519 \$569,620 \$131,946 \$1,648,076 \$774,082 \$805,028 \$1,846,846 \$1,486,512 \$947,652 \$403,837 \$1,347,449 \$772,380 \$712,255 \$1,250,270	\$791,208 \$1,387,092 \$850,920 \$3,464,544 \$735,912 \$6,405,156 \$796,296 \$1,589,904 \$989,328 \$5,445,528 \$3,470,748 \$1,151,520 \$2,028,408 \$1,960,020 \$4,424,016 \$38,273,673 \$722,520 \$557,712 \$541,020 \$129,696 \$3,725,349 \$922,824 \$1,004,532 \$2,103,036 \$1,570,860 \$866,364 \$396,288 \$1,221,000 \$600,576 \$1,300,194 \$1,133,904	\$846,624 \$1,433,136 \$927,432 \$2,515,128 \$7777,288 \$6,013,008 \$867,912 \$1,984,668 \$1,548,048 \$5,293,368 \$1,398,816 \$2,180,784 \$1,855,728 \$2,340,885 \$40,315,626 \$821,436 \$788,952 \$654,180 \$127,536 \$3,679,524 \$1,077,084 \$1,016,196 \$1,077,084 \$1,016,196 \$1,577,628 \$815,724 \$391,320 \$1,209,120 \$697,104 \$1,486,236 \$1,134,852	\$211,656 \$358,284 \$231,858 \$628,782 \$194,322 \$1,503,252 \$216,978 \$496,167 \$387,012 \$1,323,342 \$965,367 \$349,704 \$545,196 \$463,932 \$906,840 \$10,076,706 \$205,359 \$197,238 \$163,545 \$31,884 \$919,881 \$269,271 \$254,049 \$496,410 \$394,407 \$203,931 \$97,830 \$302,280 \$174,276 \$371,559 \$283,713	\$211,656 \$358,284 \$231,858 \$628,782 \$194,322 \$1,503,252 \$216,978 \$496,167 \$387,012 \$1,323,342 \$970,047 \$349,704 \$545,196 \$463,932 \$552,357 \$10,079,640 \$205,359 \$197,238 \$163,545 \$31,884 \$919,881 \$269,271 \$254,049 \$496,410 \$203,931 \$97,830 \$302,280 \$174,276 \$371,559 \$283,713	\$211,656 \$358,284 \$231,858 \$628,782 \$194,322 \$1,503,252 \$216,978 \$496,167 \$387,012 \$1,323,342 \$970,047 \$349,704 \$545,196 \$463,932 \$440,844 \$10,079,640 \$205,359 \$197,238 \$163,545 \$31,884 \$919,881 \$269,271 \$254,049 \$496,410 \$394,407 \$203,931 \$97,830 \$302,280 \$174,276 \$371,559 \$283,713	\$211,656 \$358,284 \$231,858 \$628,782 \$194,322 \$1,503,252 \$216,978 \$496,167 \$387,012 \$1,323,342 \$970,047 \$349,704 \$545,196 \$463,932 \$440,844 \$10,079,640 \$205,359 \$197,238 \$163,545 \$31,884 \$919,881 \$269,271 \$254,049 \$496,410 \$394,407 \$203,931 \$97,830 \$302,280 \$174,276 \$371,559 \$283,713
492066 492080 492176 492177 492259  492262 492263 492264 492265 492268 492270 492272 492274 494449 495105  TOTAL 150071 150078 150078 150081 150081 150084 150088 150089 150091 150092 150093 150095	DELL TEL CO-OP - NM GTE SOUTHWEST INC-NM VALLEY TEL COOP - NM CON. WEST DBA GTE NM BACA VALLEY TEL CO NEW MEXICO (CONT.) ENMR TEL COOP INC-NM LA JICARITA RURAL LEACO RURAL TEL COOP TULAROSA BASIN TEL. WESTERN NEW MEXICO PENASCO VALLEY TEL ROOSEVELT CNTY RURAL CENTURYTEL SW-NM NAVAJO COMMUN-NM U S WEST, INC NM  NEW YORK ARMSTRONG TEL CO-NY FRONTIER-AUSABLE VAL BERKSHIRE TEL CORP CASSADAGA TEL CORP CHAMPLAIN TEL CO CHAUTAUQUA & ERIE CHAZY & WESTPORT CITIZENS HAMMOND NY TACONIC TEL CORP DELHI TEL CO DEPOSIT TEL CO DUNKIRK & FREDONIA EDWARDS TEL CO EMPIRE TEL CORP FISHERS ISLAND TEL	\$861,621 \$1,337,689 \$1,026,062 \$3,783,259 \$692,692 \$5,940,115 \$832,078 \$1,617,161 \$920,207 \$5,257,101 \$3,363,344 \$1,155,679 \$1,690,839 \$1,922,968 \$3,189,906 \$34,996,093 \$700,556 \$520,519 \$669,620 \$131,946 \$1,648,076 \$774,082 \$805,028 \$1,846,846 \$1,486,512 \$805,028 \$1,486,512 \$403,837 \$1,347,449 \$772,380 \$712,255 \$1,250,270 \$124,264	\$791,208 \$1,387,092 \$850,920 \$3,464,544 \$735,912 \$6,405,156 \$796,296 \$1,589,904 \$989,328 \$5,445,528 \$3,470,748 \$1,151,520 \$2,028,408 \$1,960,020 \$4,424,016 \$38,273,673 \$722,520 \$557,712 \$541,020 \$129,696 \$3,725,349 \$922,824 \$1,004,532 \$2,103,036 \$1,570,860 \$866,364 \$396,288 \$1,221,000 \$600,576 \$1,300,7194 \$1,133,904 \$130,848	\$846,624 \$1,433,136 \$927,432 \$2,515,128 \$777,288 \$6,013,008 \$867,912 \$1,984,668 \$1,548,048 \$5,293,368 \$3,875,508 \$1,398,816 \$2,180,784 \$1,855,728 \$2,340,885 \$40,315,626 \$821,436 \$788,952 \$654,180 \$127,536 \$3,679,524 \$1,016,196 \$1,985,640 \$1,985,640 \$1,985,640 \$1,985,640 \$1,985,640 \$1,985,640 \$1,985,640 \$1,985,640 \$1,985,640 \$1,1985,640	\$211,656 \$358,284 \$231,858 \$628,782 \$194,322 \$1,503,252 \$216,978 \$496,167 \$387,012 \$1,323,342 \$965,367 \$349,704 \$545,196 \$463,932 \$906,840 \$10,076,706 \$205,359 \$197,238 \$163,545 \$31,884 \$919,881 \$269,271 \$254,049 \$496,410 \$394,407 \$203,931 \$97,830 \$302,280 \$174,276 \$371,559 \$283,713 \$30,915	\$211,656 \$358,284 \$231,858 \$628,782 \$1194,322 \$1,503,252 \$216,978 \$496,167 \$387,012 \$1,323,342 \$970,047 \$349,704 \$545,196 \$463,932 \$552,357 \$10,079,640 \$205,359 \$197,238 \$163,545 \$31,884 \$919,881 \$269,271 \$254,049 \$496,410 \$394,407 \$203,931 \$97,830 \$302,280 \$174,276 \$371,559 \$283,713 \$30,915	\$211,656 \$358,284 \$231,858 \$628,782 \$194,322 \$1,503,252 \$216,978 \$496,167 \$387,012 \$1,323,342 \$970,047 \$349,704 \$545,196 \$463,932 \$440,844 \$10,079,640 \$205,359 \$197,238 \$163,545 \$31,884 \$919,881 \$269,271 \$254,049 \$496,410 \$394,407 \$203,931 \$97,830 \$302,280 \$174,276 \$371,559 \$283,713 \$30,915	\$211,656 \$358,284 \$231,858 \$628,782 \$194,322 \$1,503,252 \$216,978 \$496,167 \$387,012 \$1,323,342 \$970,047 \$349,704 \$545,196 \$463,932 \$440,844 \$10,079,640 \$205,359 \$197,238 \$163,545 \$31,884 \$919,881 \$269,271 \$254,049 \$496,410 \$394,407 \$203,931 \$97,830 \$302,280 \$174,276 \$371,559 \$283,713 \$30,915
492066 492080 492176 492177 492259  492262 492263 492265 492265 492272 492274 494449 495105  TOTAL 150071 150078 150078 150078 150081 150084 150085 150088 150089 150091 150092 150093 150097	DELL TEL CO-OP - NM GTE SOUTHWEST INC-NM VALLEY TEL COOP - NM CON. WEST DBA GTE NM BACA VALLEY TEL CO NEW MEXICO (CONT.) ENMR TEL COOP INC-NM LA JICARITA RURAL LEACO RURAL TEL COOP TULAROSA BASIN TEL. WESTERN NEW MEXICO PENASCO VALLEY TEL ROOSEVELT CNTY RURAL CENTURYTEL SW-NM NAVAJO COMMUN-NM U S WEST, INC NM  NEW YORK ARMSTRONG TEL CO-NY FRONTIER-AUSABLE VAL BERKSHIRE TEL CORP CASSADAGA TEL CORP CHAMPLAIN TEL CO CHAUTAUQUA & ERIE CHAZY & WESTPORT CITIZENS HAMMOND NY TACONIC TEL CORP CROWN POINT TEL CORP DELHI TEL CO DEPOSIT TEL CO DEPOSIT TEL CO EMPIRE TEL CORP FISHERS ISLAND TEL GERMANTOWN TEL CO	\$861,621 \$1,337,689 \$1,026,062 \$3,783,259 \$692,692 \$5,940,115 \$832,078 \$1,617,161 \$920,207 \$5,257,101 \$3,363,344 \$1,155,679 \$1,690,839 \$1,922,968 \$3,189,906 \$34,996,093 \$700,556 \$520,519 \$569,620 \$131,946 \$1,648,076 \$774,082 \$805,028 \$1,846,846 \$1,486,512 \$947,652 \$403,837 \$1,347,449 \$772,380 \$712,255 \$1,250,270 \$124,264 \$1,386,030	\$791,208 \$1,387,092 \$850,920 \$3,464,544 \$735,912 \$6,405,156 \$796,296 \$1,589,904 \$989,328 \$5,445,528 \$3,470,748 \$1,151,520 \$2,028,408 \$1,960,020 \$4,424,016 \$38,273,673 \$722,520 \$557,712 \$541,020 \$129,696 \$3,725,349 \$922,824 \$1,004,532 \$2,103,036 \$1,570,860 \$866,268 \$1,221,000 \$600,576 \$1,300,194 \$1,133,904 \$130,848 \$1,389,552	\$846,624 \$1,433,136 \$927,432 \$2,515,128 \$777,288 \$6,013,008 \$867,912 \$1,984,668 \$1,548,048 \$5,293,368 \$3,875,508 \$1,398,816 \$2,180,784 \$1,855,728 \$2,340,885 \$40,315,626 \$821,436 \$788,952 \$654,180 \$1,277,536 \$3,679,524 \$1,077,082 \$1,077,082 \$1,077,628 \$1	\$211,656 \$358,284 \$231,858 \$628,782 \$194,322 \$1,503,252 \$216,978 \$496,167 \$387,012 \$1,323,342 \$965,367 \$349,704 \$545,196 \$463,932 \$906,840 \$10,076,706 \$205,359 \$197,238 \$163,545 \$31,884 \$919,881 \$269,271 \$254,049 \$496,410 \$394,407 \$203,931 \$97,830 \$302,280 \$174,276 \$371,559 \$283,713 \$30,915 \$355,146	\$211,656 \$358,284 \$231,858 \$628,782 \$194,322 \$1,503,252 \$216,978 \$496,167 \$387,012 \$1,323,342 \$970,047 \$349,704 \$545,196 \$463,932 \$552,357 \$10,079,640 \$205,359 \$197,238 \$163,545 \$31,884 \$919,881 \$269,271 \$254,049 \$496,410 \$394,407 \$203,931 \$97,830 \$302,280 \$174,276 \$371,559 \$283,713 \$30,915 \$355,146	\$211,656 \$358,284 \$231,858 \$628,782 \$194,322 \$1,503,252 \$216,978 \$496,167 \$387,012 \$1,323,342 \$970,047 \$349,704 \$545,196 \$463,932 \$440,844 \$10,079,640 \$205,359 \$197,238 \$163,545 \$31,884 \$919,881 \$269,271 \$254,049 \$496,410 \$394,407 \$203,931 \$97,830 \$302,280 \$174,276 \$371,559 \$283,713 \$30,915 \$355,146	\$211,656 \$358,284 \$231,858 \$628,782 \$194,322 \$1,503,252 \$216,978 \$496,167 \$387,012 \$1,323,342 \$970,047 \$349,704 \$545,196 \$463,932 \$440,844 \$10,079,640 \$205,359 \$197,238 \$163,545 \$31,884 \$919,881 \$269,271 \$254,049 \$496,410 \$394,407 \$203,931 \$97,830 \$302,280 \$174,276 \$371,559 \$283,713 \$30,915 \$355,146
492066 492080 492176 492177 492259  492262 492263 492265 492265 492272 492272 492274 494449 495105  TOTAL 150071 150072 150078 150079 150081 150084 150084 150085 150088 150089 150091 150092 150093 150097 150099	DELL TEL CO-OP - NM GTE SOUTHWEST INC-NM VALLEY TEL COOP - NM CON. WEST DBA GTE NM BACA VALLEY TEL CO NEW MEXICO (CONT.) ENMR TEL COOP INC-NM LA JICARITA RURAL LEACO RURAL TEL COOP TULAROSA BASIN TEL. WESTERN NEW MEXICO PENASCO VALLEY TEL ROOSEVELT CNTY RURAL CENTURYTEL SW-NM NAVAJO COMMUN-NM U S WEST, INC NM  NEW YORK ARMSTRONG TEL CO-NY FRONTIER-AUSABLE VAL BERKSHIRE TEL CORP CASSADAGA TEL CORP CHAUTAUQUA & ERIE CHAZY & WESTPORT CITIZENS HAMMOND NY TACONIC TEL CORP CROWN POINT TEL CORP DELPOSIT TEL CO DUNKIRK & FREDONIA EDWARDS TEL CO EMPIRE TEL CORP FISHERS ISLAND TEL GERMANTOWN TEL CO HANCOCK TEL CO HANCOCK TEL CO HANCOCK TEL CO	\$861,621 \$1,337,689 \$1,026,062 \$3,783,259 \$692,692 \$5,940,115 \$832,078 \$1,617,161 \$920,207 \$5,257,101 \$3,363,344 \$1,155,679 \$1,690,839 \$1,922,968 \$3,189,906 \$34,996,093 \$700,556 \$520,519 \$69,620 \$131,946 \$1,648,076 \$774,082 \$805,028 \$1,846,846 \$1,486,512 \$947,652 \$403,837 \$1,347,449 \$772,380 \$712,255 \$1,250,270 \$124,264 \$1,386,030 \$614,255	\$791,208 \$1,387,092 \$850,920 \$3,464,544 \$735,912 \$6,405,156 \$796,296 \$1,589,904 \$989,328 \$5,445,528 \$3,470,748 \$1,151,520 \$2,028,408 \$1,960,020 \$4,424,016 \$38,273,673 \$722,520 \$557,712 \$541,02 \$129,696 \$3,725,349 \$922,824 \$1,004,525 \$2,21,03,036 \$1,570,860 \$866,364 \$396,288 \$1,221,000 \$1,339,048 \$1,339,048 \$1,339,048 \$1,339,048 \$1,339,048 \$1,339,048 \$1,339,048 \$1,339,048 \$1,339,048 \$1,339,048 \$1,339,048 \$1,339,048 \$1,339,048 \$1,339,048 \$1,339,048 \$1,339,048 \$1,339,552 \$572,604	\$846,624 \$1,433,136 \$927,432 \$2,515,128 \$777,288 \$6,013,008 \$867,912 \$1,984,668 \$1,548,048 \$5,293,368 \$3,875,508 \$1,398,816 \$2,180,784 \$1,855,728 \$2,340,885 \$40,315,626 \$821,436 \$788,952 \$654,180 \$1127,536 \$3,679,524 \$1,077,084 \$1,077,084 \$1,077,084 \$1,077,084 \$1,077,084 \$1,077,084 \$1,077,084 \$1,077,084 \$1,1985,640 \$1,577,628 \$815,724 \$391,320 \$1,209,120 \$697,104 \$1,486,236 \$1,134,852 \$123,660 \$1,420,584 \$560,688	\$211,656 \$358,284 \$231,858 \$628,782 \$194,322 \$1,503,252 \$216,978 \$496,167 \$387,012 \$1,323,342 \$965,367 \$349,704 \$545,196 \$463,932 \$906,840 \$10,076,706 \$205,359 \$197,238 \$163,545 \$31,884 \$919,881 \$269,271 \$254,049 \$496,410 \$394,407 \$203,931 \$97,830 \$302,280 \$174,276 \$371,559 \$283,713 \$309,15 \$355,146 \$140,172	\$211,656 \$358,284 \$231,858 \$628,782 \$194,322 \$1,503,252 \$216,978 \$496,167 \$387,012 \$1,323,342 \$970,047 \$349,704 \$545,196 \$463,932 \$552,357 \$10,079,640 \$205,359 \$197,238 \$163,545 \$31,884 \$919,881 \$269,271 \$254,049 \$496,410 \$394,407 \$203,931 \$97,830 \$302,280 \$174,276 \$371,559 \$283,713 \$300,155 \$355,146 \$140,172	\$211,656 \$358,284 \$231,858 \$628,782 \$194,322 \$1,503,252 \$216,978 \$496,167 \$387,012 \$1,323,342 \$970,047 \$349,704 \$545,196 \$463,932 \$440,844 \$10,079,640 \$205,359 \$197,238 \$163,545 \$31,884 \$919,881 \$269,271 \$254,049 \$496,410 \$394,407 \$203,931 \$97,830 \$302,280 \$174,276 \$371,559 \$283,713 \$30,915 \$355,146 \$140,172	\$211,656 \$358,284 \$231,858 \$628,782 \$194,322 \$1,503,252 \$216,978 \$496,167 \$387,012 \$1,323,342 \$970,047 \$349,704 \$545,196 \$463,932 \$440,844 \$10,079,640 \$205,359 \$197,238 \$163,545 \$31,884 \$919,881 \$269,271 \$254,049 \$496,410 \$394,407 \$203,931 \$97,830 \$302,280 \$174,276 \$371,559 \$283,713 \$305,146 \$140,172
492066 492080 492176 492177 492259  492262 492263 492264 492265 492268 492270 492272 492274 494449 495105  TOTAL 150071 150072 150073 150076 150077 150084 150084 150089 150091 150092 150093 150095 150097 150099 150100	DELL TEL CO-OP - NM GTE SOUTHWEST INC-NM VALLEY TEL COOP - NM CON. WEST DBA GTE NM BACA VALLEY TEL CO NEW MEXICO (CONT.) ENMR TEL COOP INC-NM LA JICARITA RURAL LEACO RURAL TEL COOP TULAROSA BASIN TEL. WESTERN NEW MEXICO PENASCO VALLEY TEL ROOSEVELT CNTY RURAL CENTURYTEL SW-NM NAVAJO COMMUN-NM U S WEST, INC NM  NEW YORK ARMSTRONG TEL CO-NY FRONTIER-AUSABLE VAL BERKSHIRE TEL CORP CASSADAGA TEL CORP CHAMPLAIN TEL CO CHAUTAUQUA & ERIE CHAZY & WESTFORT CITIZENS HAMMOND NY TACONIC TEL CORP CROWN POINT TEL CORP DELHI TEL CO DEPOSIT TEL CO DEPOSIT TEL CO EMPIRE TEL CORP FISHERS ISLAND TEL GERMANTOWN TEL CO HANCOCK TEL CO FRONTIER COMM OF NY	\$861,621 \$1,337,689 \$1,026,062 \$3,783,259 \$692,692 \$5,940,115 \$832,078 \$1,617,161 \$920,207 \$5,257,101 \$3,363,344 \$1,155,679 \$1,690,839 \$1,922,968 \$3,189,906 \$34,996,093 \$700,556 \$520,519 \$569,620 \$131,946 \$1,648,076 \$774,082 \$805,028 \$1,846,846 \$1,446,5412 \$947,652 \$403,837 \$1,347,449 \$772,380 \$712,255 \$1,250,270 \$124,264 \$1,386,030 \$614,255 \$194,252	\$791,208 \$1,387,092 \$850,920 \$3,464,544 \$735,912 \$6,405,156 \$796,296 \$1,589,904 \$989,328 \$5,445,528 \$3,470,748 \$1,151,520 \$2,028,408 \$1,960,020 \$4,424,016 \$38,273,673 \$722,520 \$557,712 \$541,020 \$129,696 \$3,725,349 \$922,824 \$1,004,532 \$2,103,036 \$1,570,860 \$866,364 \$396,288 \$1,221,000 \$600,576 \$1,300,194 \$1,339,04 \$130,848 \$1,389,552 \$572,604	\$846,624 \$1,433,136 \$927,432 \$2,515,128 \$777,288 \$667,912 \$1,984,668 \$1,548,048 \$5,293,368 \$1,398,816 \$2,180,784 \$1,855,728 \$2,340,885 \$40,315,626 \$821,436 \$788,952 \$654,180 \$1,016,196 \$1,077,084 \$1,016,196 \$1,985,640 \$1,577,628 \$815,724 \$391,320 \$1,209,120 \$697,104 \$1,486,236 \$1,134,852 \$123,660 \$1,436,584 \$560,688 \$0	\$211,656 \$358,284 \$231,858 \$628,782 \$194,322 \$1,503,252 \$216,978 \$496,167 \$387,012 \$1,323,342 \$965,367 \$349,704 \$545,196 \$463,932 \$906,840 \$10,076,706 \$205,359 \$197,238 \$163,545 \$31,884 \$919,881 \$269,271 \$254,049 \$496,410 \$394,407 \$203,931 \$97,830 \$302,280 \$174,276 \$371,559 \$283,713 \$30,915 \$355,146 \$140,172 \$0	\$211,656 \$358,284 \$231,858 \$628,782 \$194,322 \$1,503,252 \$216,978 \$496,167 \$387,012 \$1,323,342 \$970,047 \$349,704 \$545,196 \$463,932 \$552,357 \$10,079,640 \$205,359 \$197,238 \$163,545 \$31,884 \$919,881 \$269,271 \$254,049 \$496,410 \$205,359 \$197,238 \$163,545 \$31,884 \$919,881 \$269,271 \$254,049 \$496,410 \$203,931 \$97,830 \$302,280 \$174,276 \$371,559 \$283,713 \$30,915 \$355,146 \$140,172 \$0	\$211,656 \$358,284 \$231,858 \$628,782 \$194,322 \$1,503,252 \$216,978 \$496,167 \$387,012 \$1,323,342 \$970,047 \$349,704 \$545,196 \$463,932 \$440,844 \$10,079,640 \$205,359 \$197,238 \$163,545 \$31,884 \$919,881 \$269,271 \$254,049 \$496,410 \$394,407 \$203,931 \$97,830 \$302,280 \$174,276 \$371,559 \$283,713 \$30,915 \$355,146 \$140,172 \$0	\$211,656 \$358,284 \$231,858 \$628,782 \$194,322 \$1,503,252 \$216,978 \$496,167 \$387,012 \$1,323,342 \$970,047 \$349,704 \$545,196 \$463,932 \$440,844 \$10,079,640 \$205,359 \$197,238 \$163,545 \$319,881 \$269,271 \$254,049 \$496,410 \$203,931 \$97,830 \$302,280 \$174,276 \$371,559 \$283,713 \$30,915 \$355,146 \$140,172 \$0
492066 492080 492176 492177 492259  492262 492263 492264 492265 492268 492270 492272 492274 494449 495105  TOTAL 150071 150078 150078 150081 150081 150088 150089 150092 150093 150097 150099 150100 150104	DELL TEL CO-OP - NM GTE SOUTHWEST INC-NM VALLEY TEL COOP - NM CON. WEST DBA GTE NM BACA VALLEY TEL CO NEW MEXICO (CONT.) ENMR TEL COOP INC-NM LA JICARITA RURAL LEACO RURAL TEL COOP TULAROSA BASIN TEL. WESTERN NEW MEXICO PENASCO VALLEY TEL ROOSEVELT CNTY RURAL CENTURYTEL SW-NM NAVAJO COMMUN-NM U S WEST, INC NM  NEW YORK ARMSTRONG TEL CO-NY FRONTIER-AUSABLE VAL BERKSHIRE TEL CORP CASSADAGA TEL CORP CHAMPLAIN TEL CO CHAUTAUQUA & ERIE CHAZY & WESTPORT CITIZENS HAMMOND NY TACONIC TEL CORP DELHI TEL CO DEPOSIT TEL CO DUNKIRK & FREDONIA EDWARDS TEL CO EMPIRE TEL CORP FISHERS ISLAND TEL GERMANTOWN TEL CO HANCOCK TEL CO FRONTIER COMM OF NY MARGARETVILLE TEL CO FRONTIER COMM OF NY MARGARETVILLE TEL CO MMARGARETVILLE TEL CO  MMARGARETVILLE TEL CO  NEMPIRE TEL CO FRONTIER COMM OF NY MARGARETVILLE TEL CO	\$861,621 \$1,337,689 \$1,026,062 \$3,783,259 \$692,692 \$5,940,115 \$832,078 \$1,617,161 \$920,207 \$5,257,101 \$3,363,344 \$1,155,679 \$1,690,839 \$1,922,968 \$3,189,906 \$34,996,093 \$700,556 \$520,519 \$569,620 \$131,946 \$1,648,076 \$774,082 \$805,028 \$1,846,846 \$1,486,512 \$947,652 \$403,837 \$1,337,449 \$772,380 \$712,255 \$1,250,270 \$12,564 \$1,386,030 \$614,255 \$1,250,270 \$124,264 \$1,386,030 \$614,255 \$194,252 \$760,586	\$791,208 \$1,387,092 \$850,920 \$3,464,544 \$735,912 \$6,405,156 \$796,296 \$1,589,904 \$989,328 \$5,445,528 \$3,470,748 \$1,151,520 \$2,028,408 \$1,960,020 \$4,424,016 \$38,273,673 \$722,520 \$557,712 \$541,020 \$129,690 \$3,725,349 \$922,824 \$1,004,532 \$2,103,036 \$1,570,860 \$866,364 \$396,288 \$1,221,000 \$600,576 \$1,300,194 \$1,133,904 \$130,848 \$1,389,552 \$572,604 \$0 \$677,280	\$846,624 \$1,433,136 \$927,432 \$2,515,128 \$777,288 \$6,013,008 \$867,912 \$1,984,668 \$1,548,048 \$5,293,368 \$1,398,816 \$2,180,784 \$1,855,728 \$2,340,885 \$40,315,626 \$821,436 \$788,952 \$654,180 \$127,536 \$3,679,524 \$1,077,084 \$1,016,196 \$1,985,640 \$1,577,628 \$815,774 \$391,320 \$1,209,120 \$697,104 \$1,486,236 \$1,134,852 \$123,660 \$1,420,584 \$560,688 \$0 \$598,296	\$211,656 \$358,284 \$231,858 \$628,782 \$194,322 \$1,503,252 \$216,978 \$496,167 \$387,012 \$1,323,342 \$965,367 \$349,704 \$545,196 \$463,932 \$906,840 \$10,076,706 \$205,359 \$197,238 \$163,545 \$31,884 \$919,881 \$269,271 \$254,049 \$496,410 \$394,407 \$203,931 \$97,830 \$302,280 \$174,276 \$371,559 \$283,713 \$30,915 \$355,146 \$140,172 \$0 \$149,574	\$211,656 \$358,284 \$231,858 \$628,782 \$194,322 \$1,503,252 \$216,978 \$496,167 \$387,012 \$1,323,342 \$970,047 \$349,704 \$545,196 \$463,932 \$552,357 \$10,079,640 \$205,359 \$197,238 \$163,545 \$31,884 \$919,881 \$269,271 \$254,049 \$496,410 \$394,407 \$203,931 \$97,830 \$302,280 \$174,276 \$371,559 \$283,713 \$30,915 \$355,146 \$140,172 \$0 \$149,574	\$211,656 \$358,284 \$231,858 \$628,782 \$194,322 \$1,503,252 \$216,978 \$496,167 \$387,012 \$1,323,342 \$970,047 \$349,704 \$545,196 \$463,932 \$440,844 \$10,079,640 \$205,359 \$197,238 \$163,545 \$31,884 \$919,881 \$269,271 \$254,049 \$496,410 \$394,407 \$203,931 \$97,830 \$302,280 \$174,276 \$371,559 \$283,713 \$30,915 \$355,146 \$140,172 \$0 \$149,574	\$211,656 \$358,284 \$231,858 \$628,782 \$1194,322 \$1,503,252 \$216,978 \$496,167 \$387,012 \$1,323,342 \$970,047 \$349,704 \$545,196 \$463,932 \$440,844 \$10,079,640 \$205,359 \$197,238 \$163,545 \$31,884 \$919,881 \$269,271 \$254,049 \$496,410 \$203,931 \$97,830 \$302,280 \$174,276 \$371,559 \$283,713 \$30,915 \$355,146 \$140,172 \$0 \$149,574
492066 492080 492176 492177 492259  492262 492263 492264 492265 492274 494449 495105  TOTAL 150071 150072 150073 150076 150077 150081 150084 150088 150089 150091 150092 150093 150097 150099 150100 150100 150100	DELL TEL CO-OP - NM GTE SOUTHWEST INC-NM VALLEY TEL COOP - NM CON. WEST DBA GTE NM BACA VALLEY TEL CO NEW MEXICO (CONT.) ENMR TEL COOP INC-NM LA JICARITA RURAL LEACO RURAL TEL COOP TULAROSA BASIN TEL. WESTERN NEW MEXICO PENASCO VALLEY TEL ROOSEVELT CNTY RURAL CENTURYTEL SW-NM NAVAJO COMMUN-NM U S WEST, INC NM  NEW YORK ARMSTRONG TEL CO-NY FRONTIER-AUSABLE VAL BERKSHIRE TEL CORP CASSADAGA TEL CORP CHAMPLAIN TEL CO CHAUTAUQUA & ERIE CHAZY & WESTPORT CITIZENS HAMMOND NY TACONIC TEL CORP DELHI TEL CO DEPOSIT TEL CO DEPOSIT TEL CO DEPOSIT TEL CO EMPIRE TEL CORP FISHERS ISLAND TEL GERMANTOWN TEL CO HANCOCK TEL CO FRONTIER COMM OF NY MARGARETVILLE TEL CO MIDDLEBURGH TEL CO MIDDLEBURGH TEL CO MIDDLEBURGH TEL CO MIDDLEBURGH TEL CO	\$861,621 \$1,337,689 \$1,026,062 \$3,783,259 \$692,692 \$5,940,115 \$832,078 \$1,617,161 \$920,207 \$5,257,101 \$3,363,344 \$1,155,679 \$1,690,839 \$1,922,968 \$3,189,906 \$34,996,093 \$700,556 \$520,519 \$569,620 \$131,946 \$1,648,076 \$774,082 \$805,028 \$1,846,846 \$1,486,512 \$947,652 \$947,652 \$947,652 \$1,347,449 \$772,380 \$712,255 \$1,347,449 \$772,380 \$712,255 \$1,347,449 \$772,380 \$712,255 \$1,347,449 \$772,380 \$712,255 \$1,347,449 \$772,380 \$712,255 \$1,347,449 \$772,380 \$712,255 \$1,347,449 \$772,380 \$712,255 \$1,347,449 \$772,380 \$712,255 \$1,347,449 \$772,380 \$712,255 \$1,347,449 \$772,380 \$712,255 \$1,250,270 \$124,264 \$1,386,030 \$614,255 \$194,252 \$760,586 \$729,370	\$791,208 \$1,387,092 \$850,920 \$3,464,544 \$735,912 \$6,405,156 \$796,296 \$1,589,904 \$989,328 \$5,445,528 \$3,470,748 \$1,151,520 \$2,028,408 \$1,960,020 \$4,424,016 \$38,273,673 \$722,520 \$557,712 \$541,020 \$129,696 \$3,725,349 \$922,824 \$1,004,532 \$2,103,036 \$1,570,860 \$663,364 \$396,288 \$1,221,000 \$600,576 \$1,300,194 \$1,133,904 \$130,848 \$1,389,552 \$572,604 \$0 \$677,280 \$857,688	\$846,624 \$1,433,136 \$927,432 \$2,515,128 \$777,288  \$6,013,008 \$867,912 \$1,984,668 \$1,548,048 \$5,293,368 \$3,875,508 \$1,398,816 \$2,180,784 \$1,855,728 \$2,340,885  \$40,315,626 \$821,436 \$788,952 \$654,180 \$127,536 \$3,679,524 \$1,016,196 \$1,985,640 \$1,577,628 \$815,724 \$391,320 \$1,209,120 \$697,104 \$1,486,236 \$1,134,852 \$123,660 \$1,420,584 \$560,688 \$0 \$598,296 \$750,606	\$211,656 \$358,284 \$231,858 \$628,782 \$194,322 \$1,503,252 \$216,978 \$496,167 \$387,012 \$1,323,342 \$965,367 \$349,704 \$545,196 \$463,932 \$906,840 \$10,076,706 \$205,359 \$197,238 \$163,545 \$31,884 \$919,881 \$269,271 \$254,049 \$496,410 \$394,407 \$203,931 \$97,830 \$302,280 \$174,276 \$371,559 \$283,713 \$302,186 \$140,172 \$203,915 \$371,559 \$283,713 \$302,186 \$140,172 \$203,915 \$355,146 \$140,172 \$20 \$149,574 \$185,451	\$211,656 \$358,284 \$231,858 \$628,782 \$1194,322 \$1,503,252 \$216,978 \$496,167 \$387,012 \$1,323,342 \$970,047 \$349,704 \$545,196 \$463,932 \$552,357 \$10,079,640 \$205,359 \$197,238 \$163,545 \$31,884 \$919,881 \$269,271 \$254,049 \$496,410 \$394,407 \$203,931 \$97,830 \$302,280 \$174,276 \$371,559 \$283,713 \$30,915 \$355,146 \$140,172 \$355,146 \$140,172 \$357,474 \$188,385	\$211,656 \$358,284 \$231,858 \$628,782 \$194,322 \$1,503,252 \$216,978 \$496,167 \$387,012 \$1,323,342 \$970,047 \$349,704 \$545,196 \$463,932 \$440,844 \$10,079,640 \$205,359 \$197,238 \$163,545 \$31,884 \$919,881 \$269,271 \$254,049 \$496,410 \$394,407 \$203,931 \$97,830 \$302,280 \$174,276 \$371,559 \$283,713 \$302,186 \$140,172 \$355,146 \$140,172 \$355,146 \$140,172 \$3149,574 \$188,385	\$211,656 \$358,284 \$231,858 \$628,782 \$194,322 \$1,503,252 \$216,978 \$496,167 \$387,012 \$1,323,342 \$97,004 \$545,196 \$463,932 \$440,844 \$10,079,640 \$205,359 \$197,238 \$163,545 \$31,884 \$919,881 \$269,271 \$254,049 \$496,410 \$394,407 \$203,931 \$97,830 \$302,280 \$174,276 \$371,559 \$283,713 \$309,15 \$355,146 \$140,172 \$3149,574 \$188,385
492066 492080 492176 492177 492259  492262 492263 492264 492265 492265 492272 492274 494449 495105  TOTAL 150071 150078 150078 150079 150081 150084 150084 150089 150091 150092 150093 150097 150099 150100 150104 150105	DELL TEL CO-OP - NM GTE SOUTHWEST INC-NM VALLEY TEL COOP - NM CON. WEST DBA GTE NM BACA VALLEY TEL CO NEW MEXICO (CONT.) ENMR TEL COOP INC-NM LA JICARITA RURAL LEACO RURAL TEL COOP TULAROSA BASIN TEL. WESTERN NEW MEXICO PENASCO VALLEY TEL ROOSEVELT CNTY RURAL CENTURYTEL SW-NM NAVAJO COMMUN-NM U S WEST, INC NM  NEW YORK ARMSTRONG TEL CO-NY FRONTIER-AUSABLE VAL BERKSHIRE TEL CORP CASSADAGA TEL CORP CHAMPLAIN TEL CO CHAUTAUQUA & ERIE CHAZY & WESTPORT CITIZENS HAMMOND NY TACONIC TEL CORP DELHI TEL CO DEPOSIT TEL CO DUNKIRK & FREDONIA EDWARDS TEL CO EMPIRE TEL CORP FISHERS ISLAND TEL GERMANTOWN TEL CO HANCOCK TEL CO FRONTIER COMM OF NY MARGARETVILLE TEL CO FRONTIER COMM OF NY MARGARETVILLE TEL CO MMARGARETVILLE TEL CO  MMARGARETVILLE TEL CO  NEMPIRE TEL CO FRONTIER COMM OF NY MARGARETVILLE TEL CO	\$861,621 \$1,337,689 \$1,026,062 \$3,783,259 \$692,692 \$5,940,115 \$832,078 \$1,617,161 \$920,207 \$5,257,101 \$3,363,344 \$1,155,679 \$1,690,839 \$1,922,968 \$3,189,906 \$34,996,093 \$700,556 \$520,519 \$569,620 \$131,946 \$1,648,076 \$774,082 \$805,028 \$1,846,846 \$1,486,512 \$947,652 \$403,837 \$1,337,449 \$772,380 \$712,255 \$1,250,270 \$12,564 \$1,386,030 \$614,255 \$1,250,270 \$124,264 \$1,386,030 \$614,255 \$194,252 \$760,586	\$791,208 \$1,387,092 \$850,920 \$3,464,544 \$735,912 \$6,405,156 \$796,296 \$1,589,904 \$989,328 \$5,445,528 \$3,470,748 \$1,151,520 \$2,028,408 \$1,960,020 \$4,424,016 \$38,273,673 \$722,520 \$557,712 \$541,020 \$129,690 \$3,725,349 \$922,824 \$1,004,532 \$2,103,036 \$1,570,860 \$866,364 \$396,288 \$1,221,000 \$600,576 \$1,300,194 \$1,133,904 \$130,848 \$1,389,552 \$572,604 \$0 \$677,280	\$846,624 \$1,433,136 \$927,432 \$2,515,128 \$777,288 \$6,013,008 \$867,912 \$1,984,668 \$1,548,048 \$5,293,368 \$1,398,816 \$2,180,784 \$1,855,728 \$2,340,885 \$40,315,626 \$821,436 \$788,952 \$654,180 \$127,536 \$3,679,524 \$1,077,084 \$1,016,196 \$1,985,640 \$1,577,628 \$815,774 \$391,320 \$1,209,120 \$697,104 \$1,486,236 \$1,134,852 \$123,660 \$1,420,584 \$560,688 \$0 \$598,296	\$211,656 \$358,284 \$231,858 \$628,782 \$194,322 \$1,503,252 \$216,978 \$496,167 \$387,012 \$1,323,342 \$965,367 \$349,704 \$545,196 \$463,932 \$906,840 \$10,076,706 \$205,359 \$197,238 \$163,545 \$31,884 \$919,881 \$269,271 \$254,049 \$496,410 \$394,407 \$203,931 \$97,830 \$302,280 \$174,276 \$371,559 \$283,713 \$30,915 \$355,146 \$140,172 \$0 \$149,574	\$211,656 \$358,284 \$231,858 \$628,782 \$194,322 \$1,503,252 \$216,978 \$496,167 \$387,012 \$1,323,342 \$970,047 \$349,704 \$545,196 \$463,932 \$552,357 \$10,079,640 \$205,359 \$197,238 \$163,545 \$31,884 \$919,881 \$269,271 \$254,049 \$496,410 \$394,407 \$203,931 \$97,830 \$302,280 \$174,276 \$371,559 \$283,713 \$30,915 \$355,146 \$140,172 \$0 \$149,574	\$211,656 \$358,284 \$231,858 \$628,782 \$194,322 \$1,503,252 \$216,978 \$496,167 \$387,012 \$1,323,342 \$970,047 \$349,704 \$545,196 \$463,932 \$440,844 \$10,079,640 \$205,359 \$197,238 \$163,545 \$31,884 \$919,881 \$269,271 \$254,049 \$496,410 \$394,407 \$203,931 \$97,830 \$302,280 \$174,276 \$371,559 \$283,713 \$30,915 \$355,146 \$140,172 \$0 \$149,574	\$211,656 \$358,284 \$231,858 \$628,782 \$1194,322 \$1,503,252 \$216,978 \$496,167 \$387,012 \$1,323,342 \$970,047 \$349,704 \$545,196 \$463,932 \$440,844 \$10,079,640 \$205,359 \$197,238 \$163,545 \$31,884 \$919,881 \$269,271 \$254,049 \$496,410 \$394,407 \$203,931 \$97,830 \$302,280 \$174,276 \$371,559 \$283,713 \$30,915 \$355,146 \$140,172 \$0 \$149,574

Table 3.15
Total High Cost Support Payment Projections by Study Area

Study Area		1998	1999	2000	2000	2000	2000	2000
ID Code	Study Area Name	Total	Total	Total	1st Quarter	2nd Quarter	3rd Quarter	4th Quarter
			_			_	_	
150108	NICHOLVILLE TEL CO	\$1,305,688	\$1,263,726	\$1,385,388	\$346,347	\$346,347	\$346,347	\$346,347
150109	ALLTEL NY-JAMESTOWN	\$1,088,390	\$1,171,932	\$1,164,540	\$291,135	\$291,135	\$291,135	\$291,135
150110	OGDEN TEL CO	\$666,053	\$654,072	\$635,340	\$158,835	\$158,835	\$158,835	\$158,835
150111	ONEIDA COUNTY RURAL	\$1,164,782	\$1,128,192	\$1,229,712	\$307,428	\$307,428	\$307,428	\$307,428
150112	ONTARIO TEL CO	\$382,457	\$369,888	\$367,164	\$91,791	\$91,791	\$91,791	\$91,791
150113	ALLTEL NY-RED JACKET	\$158,779	\$150,624	\$170,352	\$42,588	\$42,588	\$42,588	\$42,588
150114	ORISKANY FALLS TEL	\$51,768	\$75,099	\$68,664	\$17,166	\$17,166	\$17,166	\$17,166
150116	PATTERSONVILLE TEL	\$220,856	\$248,400	\$291,228	\$72,807	\$72,807	\$72,807	\$72,807
150118	PORT BYRON TEL CO	\$1,232,170	\$1,230,984	\$1,059,468	\$264,867	\$264,867	\$264,867	\$264,867
150121	FRONTIER-ROCHESTER	\$0	\$0	\$0	\$0	\$0	\$0	\$0
150122	FRONTIER-SENECA GORH	\$712,590	\$586,944	\$590,928	\$147,732	\$147,732	\$147,732	\$147,732
150125	STATE TEL CO	\$542,723	\$522,804	\$514,236	\$128,559	\$128,559	\$128,559	\$128,559
150128	FRONTIER-SYLVAN LAKE	\$610,619	\$475,284	\$486,960	\$121,740	\$121,740	\$121,740	\$121,740
150129	TOWNSHIP TEL CO	\$534,898	\$1,309,311	\$1,564,380	\$391,095	\$391,095	\$391,095	\$391,095
150123	TRUMANSBURG HOME TEL	\$815,492	\$825,828	\$947,772	\$236,943	\$236,943	\$236,943	\$236,943
150131	VERNON TEL CO	\$246,774	\$279,480	\$296,256	\$74,064		\$74,064	\$230,943 \$74,064
						\$74,064		
150135	WARWICK VALLEY-NY	\$1,244,130	\$1,381,692	\$1,434,984	\$358,746	\$358,746	\$358,746	\$358,746
154532	CITIZENS TELECOM-NY	\$705,963	\$918,012	\$1,423,896	\$355,974	\$355,974	\$355,974	\$355,974
154533	CITIZENS-RED HOOK	\$824,487	\$946,068	\$873,972	\$218,493	\$218,493	\$218,493	\$218,493
154534	CITIZENS-WEST. CNTY	\$2,898,139	\$2,234,196	\$2,600,988	\$650,247	\$650,247	\$650,247	\$650,247
155130	NEW YORK TEL CO	\$0	\$0	\$0	\$0	\$0	\$0	\$0
TOTAL	NORTH CAROLINA	\$40,935,388	\$31,909,650	\$28,564,983	\$7,486,464	\$7,113,219	\$6,982,650	\$6,982,650
230468	ATLANTIC MEMBERSHIP	\$778,019	\$568,704	\$698,580	\$174,645	\$174,645	\$174,645	\$174,645
230469	BARNARDSVILLE TEL CO	\$399,851	\$498,474	\$455,484	\$113,871	\$113,871	\$113,871	\$113,871
230470	CAROLINA TEL & TEL	\$0	\$0	\$0	\$0	\$0	\$0	\$0
230471	CENTEL OF NC	\$206,608	\$0	\$0	\$0	\$0	\$0	\$0
230473	CITIZENS TEL CO	\$3,642,670	\$4,214,220	\$3,620,496	\$905,124	\$905,124	\$905,124	\$905,124
230474	CONCORD TEL CO	\$1,051,554	\$1,230,048	\$1,242,624	\$310,656	\$310,656	\$310,656	\$310,656
230476	ALLTEL CAROLINA-NO	\$3,006,398	\$344,532	\$348,060	\$87,015	\$87,015	\$87,015	\$87,015
230478	ELLERBE TEL CO	\$214,901	\$190.656	\$199,896	\$49,974	\$49,974	\$49,974	\$49,974
230479	GTE SOUTH INC - NC	\$0	\$0	\$897,363	\$208,338	\$209,889	\$239,568	\$239,568
230483	LEXCOM TELEPHONE CO.	\$5,625,472	\$6,132,606	\$6,554,040	\$1,638,510	\$1,638,510	\$1,638,510	\$1,638,510
230485	MEBTEL, INC.	\$614,746	\$573,480	\$645,288	\$161,322	\$161,322	\$161,322	\$161,322
230403	NORTH STATE TEL CO	\$2,318,701	\$2,389,956	\$2,414,388	\$603,597	\$603,597	\$603,597	\$603,597
230491		\$196,463	\$186,252	\$191,304	\$47,826	\$47,826	\$47,826	\$47,826
230494	PINEVILLE TEL CO	\$196,463	\$100,232	\$191,304	\$47,020	\$47,020	\$47,020	\$47,620
000405	NORTH CAROLINA (CONT.)	C004 044	P004 040	\$000 040	CO4 504	<b>CO4 FO4</b>	CO4 504	<b>CO4 FO4</b>
230495	RANDOLPH TEL CO	\$331,911	\$331,212	\$326,016	\$81,504	\$81,504	\$81,504	\$81,504
230496	RANDOLPH MEMBERSHIP	\$628,743	\$596,676	\$589,644	\$147,411	\$147,411	\$147,411	\$147,411
230497	PIEDMONT MEMBERSHIP	\$280,817	\$265,860	\$256,428	\$64,107	\$64,107	\$64,107	\$64,107
230498	SALUDA MOUNTAIN TEL	\$565,398	\$544,902	\$555,108	\$138,777	\$138,777	\$138,777	\$138,777
230500	SERVICE TEL CO	\$221,548	\$136,668	\$200,748	\$50,187	\$50,187	\$50,187	\$50,187
230501	SKYLINE MEMBERSHIP	\$1,743,223	\$1,484,928	\$1,513,188	\$378,297	\$378,297	\$378,297	\$378,297
230502	STAR MEMBERSHIP CORP	\$1,792,532	\$2,014,896	\$2,238,168	\$559,542	\$559,542	\$559,542	\$559,542
230503	SURRY MEMBERSHIP	\$769,989	\$730,728	\$801,012	\$200,253	\$200,253	\$200,253	\$200,253
230505	TRI COUNTY TEL MEMBR	\$290,940	\$273,324	\$296,736	\$74,184	\$74,184	\$74,184	\$74,184
230509	CONTEL NC DBA GTE NC	\$7,064,079	\$4,207,020	\$695,292	\$535,044	\$160,248	\$0	\$0
230510	WILKES MEMBERSHIP	\$2,392,544	\$2,567,640	\$2,505,168	\$626,292	\$626,292	\$626,292	\$626,292
230511	YADKIN VALLEY TEL	\$1,489,618	\$1,283,376	\$1,319,952	\$329,988	\$329,988	\$329,988	\$329,988
235193	SOUTHERN BELL-NC	\$5,308,664	\$1,143,492	\$0	\$0	\$0	\$0	\$0
		* - / /	* , -, -	* -	**	* -	* -	**
TOTAL	NORTH DAKOTA	\$21,345,997	\$21,480,324	\$24,451,413	\$6,033,054	\$6,054,213	\$6,182,073	\$6.182.073
381447	NORTH DAKOTA TEL CO	\$1,589,426	\$1,933,416	\$1,900,308	\$475,077	\$475,077	\$475,077	\$475,077
381509	WOLVERTON TEL CO	\$114,493	\$93,180	\$91,548	\$22,887	\$22,887	\$22,887	\$22,887
381601	ABSARAKA COOP TEL CO	\$32,469	\$26,676	\$26,640	\$6,660	\$6,660	\$6,660	\$6,660
381604	BEK COMM, COOP.	\$1,432,571	\$1,510,488	\$2,552,295	\$635,439	\$638,952	\$638,952	\$638,952
381607	CONSOLIDATED COOP	\$2,672,048	\$2,897,400	\$3,601,242	\$883,407	\$901,053	\$908,391	\$908,391
381610	DAKOTA CENTRAL COOP							\$453,738
		\$1,285,101 \$1,412,507	\$1,275,660 \$1,102,776	\$1,571,946 \$1,112,259	\$332,235	\$332,235	\$453,738	
381611	DICKEY RURAL COOP	\$1,413,507	\$1,102,776	\$1,112,358	\$278,553	\$278,553	\$277,626	\$277,626
381614	POLAR TELECOMM.	\$315,138	\$260,628	\$260,256	\$65,064	\$65,064	\$65,064	\$65,064
381615	GRIGGS COUNTY TEL CO	\$253,286	\$224,424	\$236,268	\$59,067	\$59,067	\$59,067	\$59,067
381616	INTER-COMMUNITY TEL	\$834,975	\$950,520	\$1,165,212	\$291,330	\$291,330	\$291,276	\$291,276
381617	MIDSTATE TEL CO	\$548,838	\$518,268	\$521,832	\$130,458	\$130,458	\$130,458	\$130,458
381622	MOORE & LIBERTY TEL	\$140,311	\$126,192	\$124,608	\$31,152	\$31,152	\$31,152	\$31,152
381623	NOONAN FARMERS TEL	\$74,167	\$48,780	\$57,708	\$14,427	\$14,427	\$14,427	\$14,427
381625	NORTHWEST COMM COOP	\$916,092	\$770,136	\$768,312	\$192,078	\$192,078	\$192,078	\$192,078
381630	POLAR COMM MUT AID	\$1,167,441	\$1,194,144	\$1,461,624	\$365,406	\$365,406	\$365,406	\$365,406
381631	RED RIVER RURAL TEL	\$579,169	\$506,016	\$508,884	\$127,221	\$127,221	\$127,221	\$127,221
381632	RESERVATION TEL COOP	\$1,231,015	\$1,179,528	\$1,392,984	\$348,246	\$348,246	\$348,246	\$348,246
381636	UNITED TEL MUTUAL	\$710,688	\$639,432	\$680,712	\$170,178	\$170,178	\$170,178	\$170,178
381637	W. RIVER TELECOM.	\$2,811,727	\$3,073,560	\$3,453,744	\$863,436	\$863,436	\$863,436	\$863,436
381638	MIDSTATE COMM.	\$180,270	\$150,612	\$154,884	\$38,721	\$38,721	\$38,721	\$38,721
382247	NEMONT TEL COOP - ND	\$137,681	\$113,124	\$113,604	\$28,401	\$28,401	\$28,401	\$28,401
383303	SRT COMMUNICATIONS	\$2,905,584	\$2,885,364	\$2,694,444	\$673,611	\$673,611	\$673,611	\$673,611
385144	U S WEST, INC ND	\$0	\$2,005,504	\$0	\$073,011	\$073,011	\$073,011	\$073,011
000144	5 5 WEST, 1140 14D	Ψ	ΨΟ	ΨΟ	Ψ	Ψ	Ψ	ΦΟ
TOTAL	NORTHERN MARIANA ISLANDS	\$4,269,284	\$6,827,604	\$3,184,020	\$796,005	\$796,005	\$796,005	\$796,005
653700	MICRONESIAN TELECOMM	\$4,269,284	\$6,827,604	\$3,184,020	\$796,005	\$796,005	\$796,005	\$796,005
033700	INICIONESIAIN TELECUIVIIVI	ψ+,∠υθ,∠04	ψυ,ο∠1,004	ψ3,104,020	\$1 90,005	\$1 90,005	\$1 90,000	\$190,0U5
TOTAL	OHIO	¢14 140 400	\$15,000,000	¢15 600 000	¢2 772 400	¢2 070 4 44	¢2.070.4.44	¢2 070 4 44
TOTAL	OHIO ARCADIA TEL CO	\$14,140,123 \$85,081	\$15,006,696 \$86,640	\$15,689,829	\$3,773,406	\$3,972,141	\$3,972,141 \$22,821	\$3,972,141 \$22,821
300585		*××5 UX1	386 64()	\$91,284	\$22,821	\$22,821	*22 X21	*22 X21

Table 3.15
Total High Cost Support Payment Projections by Study Area

10 Octobe   Salary Amon Name									
December	Study Area		1998 Total	1999 Total	2000 Total	2000	2000	2000	2000 4th Quarter
200888   AVERSYILLE FILE O	ID Code	Study Area Name	lotai	rotai	i otai	1st Quarter	Znd Quarter	3rd Quarter	4th Quarter
200888   AVERSYILLE FILE O	300586	THE ARTHUR MUTUAL	\$129.333	\$126.264	\$125.784	\$31,446	\$31.446	\$31.446	\$31,446
1000001   THE CHILILLOTHE TEL	300589	BASCOM MUTUAL TEL CO	\$65,924	\$68,880	\$71,136	\$17,784	\$17,784	\$17,784	\$17,784
300097   THE-CHILLOTHE TEL. 05									
1,000999   MCLUBUTTETE				,					
3000000   CONNEAUT TEL CO			. ,	. ,				. ,	
3000000   DOVINENTAL OF CHID   \$290.052   \$374.004   \$348.372   \$384.050   \$380.081   \$580.085   \$580.085   \$580.085   \$580.085   \$380.085   \$580.085   \$580.085   \$380.085									
			. ,						
300015   CHE MAMI COMM.   \$72,04   \$78,04   \$7					, .	* ,			. ,
SODOIGH   FORT LENNINGS TEL CO									
300016  GTENORTHINC-OH	300613	LITTLE MIAMI COMM.	\$726,944	\$778,428	\$794,016	\$198,504	\$198,504	\$198,504	\$198,504
3000169   GERMANTOWN NIDEPEND   \$317,074   \$302,568   \$313,500   \$78,375   \$78,375   \$78,375   \$373,75   \$373,75   \$373,75   \$324,782   \$324,282   \$324,	300614	FORT JENNINGS TEL CO	\$85,167	\$85,284	\$94,548	\$23,637	\$23,637	\$23,637	\$23,637
3000696   GLANDORFTEL CO									
S000600   CENTRYTELO FOHID   S0									
\$0,0050   CENTURYTEL OF OHIO   \$9   \$9   \$9   \$9   \$9   \$9   \$9   \$									
3000634   MINDER POINT HOME								. ,	
1900599   THE NEW KNOXVILLE									
				. ,					
3000649   ORNWOOD TEL CO								. ,	
300660 OTTOVILE MUTUAL   \$132,071   \$142,008   \$153,000   \$38,25			. ,	,				. ,	
OHIO (CONT.)   S66,294   S56,866   S56,868   S14,217								. ,	
	300650		\$132,071	\$142,008	\$153,000	\$38,250	\$38,250	\$38,250	\$38,250
300668   RIDGEVILLE TEL CO	0000-		***	A=c	<b>*</b> =	<b></b>	**	**	***
300668   SHERWOOD MUTUAL TEL.   \$121,733   \$112,380   \$142,800   \$31,170   \$31,170   \$31,170   \$31,170   \$300688   \$VOAMORE TEL. CO   \$520,356   \$542,676   \$542,056   \$142,809   \$140,676   \$140,67									
300668   SYCAMORE TEL CO									
300680   TELEPHONE SERVICE   \$58,847   \$57,562   \$37,126   \$142,809   \$142,809   \$142,809   \$00060   \$00060   \$00060   \$00000   \$00000   \$00000   \$00000   \$00000   \$000000   \$00000000									
300661   UTC OF OHIO									
300682   VANILUE TEL CO			. ,						
300663   VAUGHNSVILLE TEL CO									
300665   ALLTEL OHIO INC.   \$54,186   \$103,236   \$104,292   \$2,6073   \$22,073   \$22,073   \$22,073   \$20,	300663	VAUGHNSVILLE TEL CO			\$56,304		\$14,076	\$14,076	\$14,076
300668   WESTERN RESERVE TEL   \$0   \$0   \$0   \$0   \$0   \$0   \$0   \$	300664	WABASH MUTUAL TEL CO	\$85,152	\$84,948	\$92,520	\$23,130	\$23,130	\$23,130	\$23,130
300602   CRONITIER-O-HIO   \$8.311   \$12.204   \$9.972   \$2.493   \$2.493   \$2.493   \$2.493   \$0.5050   \$0.0100   \$0.0100   \$0.0100   \$0.0100   \$0.0100   \$0.0100   \$0.0100   \$									
305062   CINCINNATI BELL-OH									
TOTAL   OKLAHOMA   \$59,020,232   \$57,295,893   \$62,547,366   \$15,455,391   \$16,135,863   \$15,478,056   \$15,478,056   \$431704   LAVACA TEL CO-OK   \$156,023   \$147,084   \$148,716   \$37,179   \$37,1									
TOTAL OKLAHOMA \$59,020,232 \$57,295,893 \$62,547,366 \$15,455,391 \$16,135,863 \$15,478,056 \$15,478,056 \$431704 LAVACA TEL CO-OK \$156,023 \$147,084 \$148,716 \$37,179									
431704   LAVACA TEL CO-OK	305150	OHIO BELL TEL CO	\$0	\$0	\$0	\$0	\$0	\$0	\$0
431704   LAVACA TEL CO-OK	TOTAL	OKI AHOMA	\$59 020 232	\$57 295 893	\$62 547 366	\$15 455 391	\$16 135 863	\$15 478 056	\$15 478 056
431788   KANOKLA TEL ASSN-OK   \$550,521   \$624,183   \$931,197   \$226,536   \$232,329   \$236,166   \$236,166   \$336,18   \$136,218   \$									
431965   ALLTEL OKLAHOMA INC   \$6,932,034   \$7,753,869   \$7,857,732   \$1,964,433   \$1,964,943	431788	KANOKLA TEL ASSN-OK	\$550,521	\$624,183	\$931,197	\$226,536	\$232,329	\$236,166	\$236,166
431966		S. CENTRAL TEL - OK	\$415,429	,	\$544,872	\$136,218	\$136,218	\$136,218	\$136,218
431968   BEGGS TEL CO									
431969   BIXBY TEL CO			. ,			,			
431974   CANADIAN VALLEY TEL   \$531,484   \$575,436   \$315,422   \$102,873									
431976   CARNEGIE TEL CO INC   \$325,223   \$332,304   \$411,492   \$102,873   \$102,873   \$102,873   \$41977   CENTRAL OKLAHOMA TEL   \$1,044,539   \$1,001,772   \$897,768   \$224,442   \$24,442   \$24,44									
431977   CENTRAL OKLAHOMA TEL   \$1,044,539   \$1,001,772   \$897,768   \$224,442   \$224,442   \$224,442   \$324,444   \$324,4									
431979									
431980									
431981   CHOUTEAU TEL CO									
431984   OKLAHOMA COMM SYSTEM   \$3,254,848   \$3,126,507   \$3,163,404   \$790,851   \$790,851   \$790,851   \$790,851   \$3790,851   \$41985   \$41985   \$2,370,012   \$4,218,900   \$1,054,725   \$			\$1,154,417		\$1,540,452		\$385,113	\$385,113	\$385,113
431985   CROSS TEL CO									
431988   DOBSON TEL CO			. , ,		. , ,				
431994         GRAND TEL CO INC         \$537,562         \$733,572         \$846,108         \$211,527         \$221,528         \$221,235         \$226,227         \$226,027         \$26,027         \$26,097									
HINTON TEL CO								. ,	
432006         MCLOUD TEL CO         \$1,924,422         \$1,559,772         \$1,348,920         \$337,230         \$36,007         \$26,097									
432008         MEDICINE PARK TEL CO         \$99,778         \$104,388         \$104,388         \$26,097         \$26,097         \$26,097           432010         MID-AMERICA TEL INC         \$1,023,308         \$956,658         \$1,004,940         \$251,235<								,	
432010         MID-AMERICA TEL INC         \$1,023,308         \$956,658         \$1,004,940         \$251,235         \$242,281         \$251,235         \$251,235			. , ,						
432011         OKLAHOMA ALLTEL, INC         \$5,012,126         \$5,142,144         \$5,130,660         \$1,282,665         \$									
432013         OKLAHOMA TEL & TEL         \$1,047,338         \$1,312,356         \$1,317,252         \$329,313         \$326,667         \$287,667         \$287,667         \$287,667         \$287,667         \$287,667         \$287,667         \$287,667         \$355,701         \$355,701         \$355,701         \$355,701         \$355,701         \$355,701         \$355,701         \$355,701         \$355,701         \$355,701         \$355,701         \$355,701         \$355,701         \$355,701         \$355,70									
432014         OKLAHOMA WESTERN TEL         \$1,025,102         \$1,416,900         \$1,150,668         \$287,667         \$287,									
432017         PINE TELEPHONE CO         \$1,324,157         \$1,469,076         \$1,422,804         \$355,701         \$355,701         \$355,701           432018         PIONEER TEL COOP INC         \$8,551,146         \$6,775,476         \$6,807,252         \$1,701,813 <td>432014</td> <td></td> <td>\$1,025,102</td> <td></td> <td>\$1,150,668</td> <td>\$287,667</td> <td></td> <td>\$287,667</td> <td>\$287,667</td>	432014		\$1,025,102		\$1,150,668	\$287,667		\$287,667	\$287,667
432018         PIONEER TEL COOP INC         \$8,551,146         \$6,775,476         \$6,807,252         \$1,701,813         \$1,15,955         \$341,595         \$341,595         \$341,595         \$341,595         \$341,595         \$341,595         \$341,595         \$341,595         \$341,595         \$341,595         \$341,595         \$341,595         \$341,595         \$341,595         \$3									
432020         POTTAWATOMIE TEL CO         \$1,059,394         \$1,197,732         \$1,366,380         \$341,595         \$341,5									
432022         SALINA-SPAVINAW TEL         \$1,493,079         \$1,632,372         \$1,734,372         \$433,593         \$432,593         \$54,777         \$54,777         \$54,777         \$54,777         \$54,777         \$54,777         \$54,777         \$47,715         \$44,									
432023         SHIDLER TEL CO         \$286,233         \$221,544         \$219,108         \$54,777         \$44,715									
432025         SW OKLAHOMA TEL CO         \$188,432         \$218,370         \$178,860         \$44,715 <td></td> <td></td> <td></td> <td></td> <td></td> <td></td> <td></td> <td>. ,</td> <td></td>								. ,	
432029         TERRAL TEL CO         \$243,301         \$251,172         \$215,244         \$53,811         \$53,811         \$53,811         \$53,811         \$328,377									
432030         TOTAH TELEPHONE CO         \$1,200,602         \$1,221,840         \$1,313,508         \$328,377         \$328,37									
432032         VALLIANT TEL CO         \$289,936         \$337,020         \$411,336         \$85,785         \$85,785         \$119,883         \$119,883           432034         WYANDOTTE TEL CO         \$409,458         \$452,403         \$463,860         \$115,965         \$115,965         \$115,965         \$115,965								. ,	
432034 WYANDOTTE TEL CO \$409,458 \$452,403 \$463,860 \$115,965 \$115,965 \$115,965 \$115,965									
432080   GTE SOUTHWEST INC-OK   \$1,663,704   \$0   \$770,766   \$64,992   \$705,774   \$0   \$0									
	432080	GTE SOUTHWEST INC-OK	\$1,663,704	\$0	\$770,766	\$64,992	\$705,774	\$0	\$0

Table 3.15
Total High Cost Support Payment Projections by Study Area

Semple									
4.03215 SOUTHWESTERN BELL-ON   5.00 SS 50, 200 SS 50, 2	Study Area	ı	1998	1999	2000	2000	2000	2000	2000
495215   SOUTHWESTERN BELLOK   50   50   50   50   50   50   50   5	ID Code	Study Area Name	Total	Total	Total	1st Quarter	2nd Quarter	3rd Quarter	4th Quarter
495215   SOUTHWESTERN BELLOK   50   50   50   50   50   50   50   5		•							
498215   SOUTHWESTERN BELLOK   59   50   50   50   50   50   50   50	432141	SANTA ROSA TEL COOP	\$199.857	\$163,212	\$159.684	\$39.921	\$39.921	\$39.921	\$39.921
TOTAL   OREGON   SIR-296.038   \$38.508.07   \$38.00.307   \$30.705.71   \$30.705.71   \$30.802.710   \$				. ,			* / -		. ,
SECURITY	100210	OOOTHWEOTERN BELE OR	ΨΟ	ΨΟ	ΨΟ	ΨΟ	ΨΟ	ΨΟ	ΨΟ
SECURED   SECU	TOTAL	OPEGON	¢36 200 038	\$36 508 521	\$30,063,357	\$0.602.757	\$0.765.168	\$0.802.716	\$0.802.716
SEAZES   CENTREVITLE AD RECORD   S15,024,035   S15,016,005   S25,006   S25,006   S15,006,005   S15									
SASSISE  CAMPUTTEL-EA ORRECON   \$5.65.92-945   \$50.61.4797   \$16.4894.804   \$4.12.2107   \$4.12.2107   \$51.22.010   \$2.12.2107   \$2.12					. ,				
502306   CARRY TEL ASSN   500.016   577.474   590.006   517.772   577.774   570.272   577.774   570.272				. ,	. , ,		. ,		
S22293   CLEAR CREEK MUTUAL   S982_850   S986_572   S11,6091   S274_591   S291_500   S									
S22296   COLTON TEL CO			\$920,516	\$737,484		\$173,772			
S22500   CAGLE TEL SYSTEMS   \$384.460   \$384.100   \$384.070   \$746,060   \$746,060   \$746,060   \$386,060   \$380,000   \$3	532363	CLEAR CREEK MUTUAL		\$961,512	\$1,148,091	\$274,191	\$291,300	\$291,300	\$291,300
S22500   CAGLE TEL SYSTEMS   \$384.460   \$384.100   \$384.070   \$746,060   \$746,060   \$746,060   \$386,060   \$380,000   \$3	532364	COLTON TEL CO	\$530,123	\$564,924	\$767,988	\$191,997	\$191,997	\$191,997	\$191,997
S22273   GASCADE UTIL INC   S878,066   S876,068   S716,268   S168,466   S186,465   S186,465   S18273   GASCADE UTIL INC   S174,744   S114,528   S158,640   S38,660	532369	EAGLE TEL SYSTEMS		\$382,152	\$439,752	\$109.938	\$109,938	\$109.938	\$109.938
SECURITY   SECURITY   STATE	532371	CASCADE UTIL INC							
S32276	1			. ,					
S22279   HELX TEL CO.   \$136,014   \$360,816   \$371,036   \$22,057   \$365,000   \$56,50									
S32377   HOME-TELEPHONE CO									
\$22328   MCALLA TEL CO									
S22293   MOLALLATELO   S166,700   S2,017,900   S2,041,701   S582,271   S586,488   S586,489   S582,589   S582									
OREGON   COONT									
\$252396   MONTTOR COOP TEL	532383		\$1,856,700	\$2,107,920	\$2,341,701	\$582,237	\$586,488	\$586,488	\$586,488
\$32386   MONROE TELEPHONE CO.   \$344,200   \$442,702   \$3115,608   \$115,608   \$115,608   \$315,608   \$315,608   \$315,608   \$315,608   \$315,808   \$32366   MR. NAGELTEL CO.   \$373,907   \$515,507   \$353,308   \$388,407   \$38		OREGON (CONT.)							
532386   MT. ANGEL TEL CO.   \$173.937   \$165.576   \$160.044   \$40.161   \$4	532384	MONITOR COOP TEL	\$309,946	\$351,828	\$340,776	\$85,194	\$85,194	\$85,194	\$85,194
532386   MT. ANGEL TEL CO.   \$173.937   \$165.576   \$160.044   \$40.161   \$4	532385	MONROE TELEPHONE CO.	\$364,709	\$443,280	\$462,792	\$115,698	\$115,698	\$115,698	\$115,698
\$23287   MEHALEM TEL & TEL   \$365,004   \$337,716   \$383,388   \$88,497   \$88,497   \$88,497   \$88,297   \$32288   \$35238									
S32398   NORTH STATE TEL CO.   \$139,761   \$126,972   \$140,962   \$35,238   \$35,238   \$340,344   \$3									
S32390   OREGONI-DAM UTIL   17,060,096   516,984   5561,456   5140,364   5140,364   5140,364   536,762	1			. ,					
S32399   OREGON-IDAN OUTIL   S1,766,096   S1,709,832   S1,747,116   S496,779   S436,779   S436,779   S36,762   S36,779   S36,760   S32,095   S32									
S32399   PEOPLES TEL CO OR	1								
\$23292   PINE TEL SYSTEM INC.   \$799.673   \$813,888   \$884.012   \$206.503   \$208.503									
\$32398   PIONEER TEL COOP   \$2,169,280   \$2,406,288   \$3,551,882   \$877,260   \$887,276   \$898,679   \$898,679   \$32396   \$75,401   \$70,402   \$70,									
\$22.00   \$20.007   \$20.0			,						
\$23299   SICOMUTUAL TEL ASSN   \$447,676   \$864,402   \$866,708   \$447,600   \$111,765					\$3,551,892	\$877,260	\$887,274		
SA2399   STAYTON COOP TEL CO	532396	ST PAUL COOP ASSN	\$74,251	\$79,152	\$82,428	\$20,607	\$20,607	\$20,607	\$20,607
SA2399   STAYTON COOP TEL CO			\$734,226	\$864,432					
S3240  ASCNIT NEL - OR   S165,736 S151,220 S161,736 S40,434 S40,434 S40,434 S40,434 S32416 GTE NORTHWEST INC-OR   S10,500,00 S0 S	532399	STAYTON COOP TEL CO		\$455,136	\$447.060	\$111.765	\$111.765	\$111.765	\$111.765
\$32416   STE NORTHWEST INC-OR	1								
S3246   GTE NORTHWEST INC-OR   S0   S0   S0   S0   S0   S0   S0   S									
S33401   STIZENS-OREGON   \$2.940,787   \$2.486,400   \$2.21,1576   \$555,378   \$555,378   \$555,378   \$2.496,760   \$2.21,1576   \$555,378   \$555,3	1								
S35163   US WEST, INC. OR   \$2,040,787   \$2,486,400   \$0.221,512   \$555,378	1								
S35163   U S WEST, INC OR							. ,		
TOTAL   PENNSYLVANIA	1								
170145   THE BENTLEYVILLE TEL	535163	U S WEST, INC OR	\$803,868	\$0	\$0	\$0	\$0	\$0	\$0
170145   THE BENTLEYVILLE TEL									
170149   FRONTIER-BREEZEWOOD   \$277,092   \$253,704   \$218,856   \$54,714   \$54,714   \$54,714   \$54,714   \$70151   \$IDPFALO VAILLEY TEL   \$384,059   \$846,20   \$88,000   \$522,075   \$22,075   \$222,075			<u> </u>						
170151   BUFFALO VALLEY TEL   \$884.059   \$846.420   \$888.300   \$222.075   \$22.075   \$222.075   \$222.075   \$222.075   \$222.075   \$222.075   \$22.075   \$22									
170152   FRONTIER-CANTON	170145	THE BENTLEYVILLE TEL	\$294,116	\$284,652	\$286,104	\$71,526	\$71,526	\$71,526	\$71,526
170165   CITIZENS - KECKSBURG   \$383,223   \$396,144   \$392,808   \$58,202   \$88,202   \$58,800.54   \$1,680,05	170145 170149	THE BENTLEYVILLE TEL FRONTIER-BREEZEWOOD	\$294,116 \$277,092	\$284,652 \$253,704	\$286,104 \$218,856	\$71,526 \$54,714	\$71,526 \$54,714	\$71,526 \$54,714	\$71,526 \$54,714
170161   COMMONWEALTH TEL ENT   \$6,818,491   \$6,652,200   \$6,720,216   \$1,680,054   \$1,680,054   \$1,680,054   \$1,680,054   \$1,70162   THE CONESTOGA TEL   \$1,299,924   \$1,259,088   \$1,271,964   \$317,991   \$31	170145 170149 170151	THE BENTLEYVILLE TEL FRONTIER-BREEZEWOOD BUFFALO VALLEY TEL	\$294,116 \$277,092 \$984,059	\$284,652 \$253,704 \$846,420	\$286,104 \$218,856 \$888,300	\$71,526 \$54,714 \$222,075	\$71,526 \$54,714 \$222,075	\$71,526 \$54,714 \$222,075	\$71,526 \$54,714 \$222,075
170162   THE CONESTOGA TEL   \$1,299,924   \$1,259,088   \$1,271,964   \$317,991   \$317,99	170145 170149 170151	THE BENTLEYVILLE TEL FRONTIER-BREEZEWOOD BUFFALO VALLEY TEL	\$294,116 \$277,092 \$984,059	\$284,652 \$253,704 \$846,420	\$286,104 \$218,856 \$888,300	\$71,526 \$54,714 \$222,075	\$71,526 \$54,714 \$222,075	\$71,526 \$54,714 \$222,075	\$71,526 \$54,714 \$222,075 \$26,931
170165	170145 170149 170151 170152	THE BENTLEYVILLE TEL FRONTIER-BREEZEWOOD BUFFALO VALLEY TEL FRONTIER-CANTON	\$294,116 \$277,092 \$984,059 \$134,875	\$284,652 \$253,704 \$846,420 \$113,904	\$286,104 \$218,856 \$888,300 \$107,724	\$71,526 \$54,714 \$222,075 \$26,931	\$71,526 \$54,714 \$222,075 \$26,931	\$71,526 \$54,714 \$222,075 \$26,931	\$71,526 \$54,714 \$222,075 \$26,931
170168   FRONTIFR-PA	170145 170149 170151 170152 170156	THE BENTLEYVILLE TEL FRONTIER-BREEZEWOOD BUFFALO VALLEY TEL FRONTIER-CANTON CITIZENS - KECKSBURG	\$294,116 \$277,092 \$984,059 \$134,875 \$383,223	\$284,652 \$253,704 \$846,420 \$113,904 \$396,144	\$286,104 \$218,856 \$888,300 \$107,724 \$392,808	\$71,526 \$54,714 \$222,075 \$26,931 \$98,202	\$71,526 \$54,714 \$222,075 \$26,931 \$98,202	\$71,526 \$54,714 \$222,075 \$26,931 \$98,202	\$71,526 \$54,714 \$222,075 \$26,931 \$98,202
170168   FRONTIFR-PA	170145 170149 170151 170152 170156 170161	THE BENTLEYVILLE TEL FRONTIER-BREEZEWOOD BUFFALO VALLEY TEL FRONTIER-CANTON CITIZENS - KECKSBURG COMMONWEALTH TEL ENT	\$294,116 \$277,092 \$984,059 \$134,875 \$383,223 \$6,818,491	\$284,652 \$253,704 \$846,420 \$113,904 \$396,144 \$6,652,200	\$286,104 \$218,856 \$888,300 \$107,724 \$392,808 \$6,720,216	\$71,526 \$54,714 \$222,075 \$26,931 \$98,202 \$1,680,054	\$71,526 \$54,714 \$222,075 \$26,931 \$98,202 \$1,680,054	\$71,526 \$54,714 \$222,075 \$26,931 \$98,202 \$1,680,054	\$71,526 \$54,714 \$222,075 \$26,931 \$98,202 \$1,680,054
170169	170145 170149 170151 170152 170156 170161 170162	THE BENTLEYVILLE TEL FRONTIER-BREEZEWOOD BUFFALO VALLEY TEL FRONTIER-CANTON CITIZENS - KECKSBURG COMMONWEALTH TEL ENT THE CONESTOGA TEL	\$294,116 \$277,092 \$984,059 \$134,875 \$383,223 \$6,818,491 \$1,299,924	\$284,652 \$253,704 \$846,420 \$113,904 \$396,144 \$6,652,200 \$1,259,088	\$286,104 \$218,856 \$888,300 \$107,724 \$392,808 \$6,720,216 \$1,271,964	\$71,526 \$54,714 \$222,075 \$26,931 \$98,202 \$1,680,054 \$317,991	\$71,526 \$54,714 \$222,075 \$26,931 \$98,202 \$1,680,054 \$317,991	\$71,526 \$54,714 \$222,075 \$26,931 \$98,202 \$1,680,054 \$317,991	\$71,526 \$54,714 \$222,075 \$26,931 \$98,202 \$1,680,054 \$317,991
170170   CONTEL PA DBA GTE PA   \$0   \$0   \$0   \$0   \$0   \$0   \$170171   HICKORY TEL CO   \$124,674   \$125,472   \$120,144   \$30,036   \$30,036   \$30,036   \$30,036   \$30,036   \$30,036   \$170175   IRONTON TEL CO   \$388,226   \$338,964   \$337,056   \$93,264   \$93,264   \$93,264   \$93,264   \$93,264   \$170176   ALLTEL PENNSYLVANIA   \$1,343,880   \$1,313,976   \$1,327,416   \$331,854	170145 170149 170151 170152 170156 170161 170162 170165	THE BENTLEYVILLE TEL FRONTIER-BREEZEWOOD BUFFALO VALLEY TEL FRONTIER-CANTON CITIZENS - KECKSBURG COMMONWEALTH TEL ENT THE CONESTOGA TEL DENVER & EPHRATA	\$294,116 \$277,092 \$984,059 \$134,875 \$383,223 \$6,818,491 \$1,299,924 \$1,288,139	\$284,652 \$253,704 \$846,420 \$113,904 \$396,144 \$6,652,200 \$1,259,088 \$1,249,824	\$286,104 \$218,856 \$888,300 \$107,724 \$392,808 \$6,720,216 \$1,271,964 \$1,262,604	\$71,526 \$54,714 \$222,075 \$26,931 \$98,202 \$1,680,054 \$317,991 \$315,651	\$71,526 \$54,714 \$222,075 \$26,931 \$98,202 \$1,680,054 \$317,991 \$315,651	\$71,526 \$54,714 \$222,075 \$26,931 \$98,202 \$1,680,054 \$317,991 \$315,651	\$71,526 \$54,714 \$222,075 \$26,931 \$98,202 \$1,680,054 \$317,991 \$315,651
170171   HICKORY TEL CO	170145 170149 170151 170152 170156 170161 170162 170165 170168	THE BENTLEYVILLE TEL FRONTIER-BREEZEWOOD BUFFALO VALLEY TEL FRONTIER-CANTON CITIZENS - KECKSBURG COMMONWEALTH TEL ENT THE CONESTOGA TEL DENVER & EPHRATA FRONTIER-PA	\$294,116 \$277,092 \$984,059 \$134,875 \$383,223 \$6,818,491 \$1,299,924 \$1,288,139 \$863,982	\$284,652 \$253,704 \$846,420 \$113,904 \$396,144 \$6,652,200 \$1,259,088 \$1,249,824 \$792,972	\$286,104 \$218,856 \$888,300 \$107,724 \$392,808 \$6,720,216 \$1,271,964 \$1,262,604 \$821,820	\$71,526 \$54,714 \$222,075 \$26,931 \$98,202 \$1,680,054 \$317,991 \$315,651 \$205,455	\$71,526 \$54,714 \$222,075 \$26,931 \$98,202 \$1,680,054 \$317,991 \$315,651 \$205,455	\$71,526 \$54,714 \$222,075 \$26,931 \$98,202 \$1,680,054 \$317,991 \$315,651 \$205,455	\$71,526 \$54,714 \$222,075 \$26,931 \$98,202 \$1,680,054 \$317,991 \$315,651 \$205,455
170175   RONTON TEL CO	170145 170149 170151 170152 170156 170161 170162 170165 170168 170169	THE BENTLEYVILLE TEL FRONTIER-BREEZEWOOD BUFFALO VALLEY TEL FRONTIER-CANTON CITIZENS - KECKSBURG COMMONWEALTH TEL ENT THE CONESTOGA TEL DENVER & EPHRATA FRONTIER-PA GTE NORTH INC PA	\$294,116 \$277,092 \$984,059 \$134,875 \$383,223 \$6,818,491 \$1,299,924 \$1,288,139 \$863,982	\$284,652 \$253,704 \$846,420 \$113,904 \$396,144 \$6,652,200 \$1,259,088 \$1,249,824 \$792,972 \$0	\$286,104 \$218,856 \$888,300 \$107,724 \$392,808 \$6,720,216 \$1,271,964 \$1,262,604 \$821,820 \$0	\$71,526 \$54,714 \$222,075 \$26,931 \$98,202 \$1,680,054 \$317,991 \$315,651 \$205,455 \$0	\$71,526 \$54,714 \$222,075 \$26,931 \$98,202 \$1,680,054 \$317,991 \$315,651 \$205,455	\$71,526 \$54,714 \$222,075 \$26,931 \$98,202 \$1,680,054 \$317,991 \$315,651 \$205,455 \$0	\$71,526 \$54,714 \$222,075 \$26,931 \$98,202 \$1,680,054 \$317,991 \$315,651 \$205,455
170176	170145 170149 170151 170152 170156 170161 170162 170165 170168 170169 170170	THE BENTLEYVILLE TEL FRONTIER-BREEZEWOOD BUFFALO VALLEY TEL FRONTIER-CANTON CITIZENS - KECKSBURG COMMONWEALTH TEL ENT THE CONESTOGA TEL DENVER & EPHRATA FRONTIER-PA GTE NORTH INC PA CONTEL PA DBA GTE PA	\$294,116 \$277,092 \$984,059 \$134,875 \$383,223 \$6,818,491 \$1,299,924 \$1,288,139 \$863,982 \$0	\$284,652 \$253,704 \$846,420 \$113,904 \$396,144 \$6,652,200 \$1,259,088 \$1,249,824 \$792,972 \$0 \$0	\$286,104 \$218,856 \$888,300 \$107,724 \$392,808 \$6,720,216 \$1,271,964 \$1,262,604 \$821,820 \$0 \$0	\$71,526 \$54,714 \$222,075 \$26,931 \$98,202 \$1,680,054 \$317,991 \$315,651 \$205,455 \$0	\$71,526 \$54,714 \$222,075 \$26,931 \$98,202 \$1,680,054 \$317,991 \$315,651 \$205,455 \$0	\$71,526 \$54,714 \$222,075 \$26,931 \$98,202 \$1,680,054 \$317,991 \$315,651 \$205,455 \$0 \$0	\$71,526 \$54,714 \$222,075 \$26,931 \$98,202 \$1,680,054 \$317,991 \$315,651 \$205,455 \$0
170177	170145 170149 170151 170152 170156 170161 170162 170165 170168 170169 170170 170171	THE BENTLEYVILLE TEL FRONTIER-BREEZEWOOD BUFFALO VALLEY TEL FRONTIER-CANTON CITIZENS - KECKSBURG COMMONWEALTH TEL ENT THE CONESTOGA TEL DENVER & EPHRATA FRONTIER-PA GTE NORTH INC PA CONTEL PA DBA GTE PA HICKORY TEL CO	\$294,116 \$277,092 \$984,059 \$134,875 \$383,223 \$6,818,491 \$1,299,924 \$1,288,139 \$863,982 \$0 \$0 \$124,674	\$284,652 \$253,704 \$846,420 \$113,904 \$396,144 \$6,652,200 \$1,259,088 \$1,249,824 \$792,972 \$0 \$0 \$125,472	\$286,104 \$218,856 \$888,300 \$107,724 \$392,808 \$6,720,216 \$1,271,964 \$1,262,604 \$821,820 \$0 \$0 \$120,144	\$71,526 \$54,714 \$222,075 \$26,931 \$98,202 \$1,680,054 \$317,991 \$315,651 \$205,455 \$0 \$0 \$30,036	\$71,526 \$54,714 \$222,075 \$26,931 \$98,202 \$1,680,054 \$317,991 \$315,651 \$205,455 \$0 \$0 \$30,036	\$71,526 \$54,714 \$222,075 \$26,931 \$98,202 \$1,680,054 \$317,991 \$315,651 \$205,455 \$0 \$0 \$30,036	\$71,526 \$54,714 \$222,075 \$26,931 \$98,202 \$1,680,054 \$317,991 \$315,651 \$205,455 \$0 \$0
170178	170145 170149 170151 170152 170156 170161 170165 170168 170169 170170 170171 170175	THE BENTLEYVILLE TEL FRONTIER-BREEZEWOOD BUFFALO VALLEY TEL FRONTIER-CANTON CITIZENS - KECKSBURG COMMONWEALTH TEL ENT THE CONESTOGA TEL DENVER & EPHRATA FRONTIER-PA GTE NORTH INC PA CONTEL PA DBA GTE PA HICKORY TEL CO IRONTON TEL CO	\$294,116 \$277,092 \$984,059 \$134,875 \$383,223 \$6,818,491 \$1,299,924 \$1,288,139 \$863,982 \$0 \$0 \$124,674 \$388,228	\$284,652 \$253,704 \$846,420 \$113,904 \$396,144 \$6,652,200 \$1,259,088 \$1,249,824 \$792,972 \$0 \$0 \$125,472 \$338,964	\$286,104 \$218,856 \$888,300 \$107,724 \$392,808 \$6,720,216 \$1,271,964 \$1,262,604 \$821,820 \$0 \$0 \$120,144 \$373,056	\$71,526 \$54,714 \$222,075 \$26,931 \$98,202 \$1,680,054 \$317,991 \$315,651 \$205,455 \$0 \$0 \$30,036	\$71,526 \$54,714 \$222,075 \$26,931 \$98,202 \$1,680,054 \$317,991 \$315,651 \$205,455 \$0 \$0 \$30,036	\$71,526 \$54,714 \$222,075 \$26,931 \$98,202 \$1,680,054 \$317,991 \$315,651 \$205,455 \$0 \$0 \$30,036 \$93,264	\$71,526 \$54,714 \$222,075 \$26,931 \$98,202 \$1,680,054 \$317,991 \$315,651 \$205,455 \$0 \$0 \$30,036 \$93,264
170179	170145 170149 170151 170152 170156 170161 170165 170168 170168 170170 170171 170175 170176	THE BENTLEYVILLE TEL FRONTIER-BREEZEWOOD BUFFALO VALLEY TEL FRONTIER-CANTON CITIZENS - KECKSBURG COMMONWEALTH TEL ENT THE CONESTOGA TEL DENVER & EPHRATA FRONTIER-PA GTE NORTH INC PA CONTEL PA DBA GTE PA HICKORY TEL CO IRONTON TEL CO ALLTEL PENNSYLVANIA	\$294,116 \$277,092 \$984,059 \$134,875 \$383,223 \$6,818,491 \$1,299,924 \$1,288,139 \$863,982 \$0 \$124,674 \$338,228 \$1,343,880	\$284,652 \$253,704 \$846,420 \$113,904 \$396,144 \$6,652,200 \$1,259,088 \$1,249,824 \$792,972 \$0 \$0 \$125,472 \$338,964 \$1,313,976	\$286,104 \$218,856 \$888,300 \$107,724 \$392,808 \$6,720,216 \$1,271,964 \$1,262,604 \$821,820 \$0 \$0 \$120,144 \$373,056 \$1,327,416	\$71,526 \$54,714 \$222,075 \$26,931 \$98,202 \$1,680,054 \$317,991 \$315,651 \$205,455 \$0 \$0 \$30,036 \$93,264 \$331,854	\$71,526 \$54,714 \$222,075 \$26,931 \$98,202 \$1,680,054 \$317,991 \$315,651 \$205,455 \$0 \$0 \$30,036 \$93,264 \$331,854	\$71,526 \$54,714 \$222,075 \$26,931 \$98,202 \$1,680,054 \$317,991 \$315,651 \$205,455 \$0 \$0 \$30,036 \$93,264 \$331,854	\$71,526 \$54,714 \$222,075 \$26,931 \$98,202 \$1,680,054 \$317,991 \$315,651 \$205,455 \$0 \$30,036 \$93,264 \$331,854
170183   MAHANOY & MAHANTONGO   \$436,275   \$520,698   \$528,636   \$132,159   \$132,159   \$132,159   \$132,159   \$170185   MARIANNA - SCENERY   \$279,034   \$263,148   \$282,960   \$70,740   \$	170145 170149 170151 170152 170156 170161 170162 170165 170168 170170 170171 170171 170175 170176	THE BENTLEYVILLE TEL FRONTIER-BREEZEWOOD BUFFALO VALLEY TEL FRONTIER-CANTON CITIZENS - KECKSBURG COMMONWEALTH TEL ENT THE CONESTOGA TEL DENVER & EPHRATA FRONTIER-PA GTE NORTH INC PA CONTEL PA DBA GTE PA HICKORY TEL CO IRONTON TEL CO ALLITEL PENNSYLVANIA LACKAWAXEN TEL CO	\$294,116 \$277,092 \$984,059 \$134,875 \$383,223 \$6,818,491 \$1,299,924 \$1,288,139 \$863,982 \$0 \$0 \$124,674 \$388,228 \$1,343,880 \$393,636	\$284,652 \$253,704 \$846,420 \$113,904 \$396,144 \$6,652,200 \$1,259,088 \$1,249,824 \$792,972 \$0 \$0 \$125,472 \$338,964 \$1,313,976 \$318,864	\$286,104 \$218,856 \$888,300 \$107,724 \$392,808 \$6,720,216 \$1,271,964 \$1,262,604 \$821,820 \$0 \$0 \$120,144 \$373,056 \$1,327,416 \$354,852	\$71,526 \$54,714 \$222,075 \$26,931 \$98,202 \$1,680,054 \$317,991 \$315,651 \$205,455 \$0 \$0 \$30,036 \$93,264 \$331,854 \$88,713	\$71,526 \$54,714 \$222,075 \$26,931 \$98,202 \$1,680,054 \$317,991 \$315,651 \$205,455 \$0 \$0 \$30,036 \$93,264 \$331,854 \$88,713	\$71,526 \$54,714 \$222,075 \$26,931 \$98,202 \$1,680,054 \$317,991 \$315,651 \$205,455 \$0 \$0 \$30,036 \$93,264 \$331,854 \$88,713	\$71,526 \$54,714 \$222,075 \$26,931 \$98,202 \$1,680,054 \$317,991 \$315,651 \$205,455 \$0 \$0 \$30,036 \$93,264 \$331,854 \$88,713
170185   MARIANNA - SCENERY   \$279,034   \$263,148   \$282,960   \$70,740   \$70,740   \$70,740   \$70,740   \$170,	170145 170149 170151 170152 170156 170161 170162 170168 170169 170170 170171 170175 170176 170177	THE BENTLEYVILLE TEL FRONTIER-BREEZEWOOD BUFFALO VALLEY TEL FRONTIER-CANTON CITIZENS - KECKSBURG COMMONWEALTH TEL ENT THE CONESTOGA TEL DENVER & EPHRATA FRONTIER-PA GTE NORTH INC PA CONTEL PA DBA GTE PA HICKORY TEL CO IRONTON TEL CO ALLTEL PENNSYLVANIA LACKAWAXEN TEL CO FRONTIER-LAKEWOOD	\$294,116 \$277,092 \$984,059 \$134,875 \$383,223 \$6,818,491 \$1,299,924 \$1,288,139 \$63,982 \$0 \$0 \$124,674 \$388,228 \$1,343,880 \$93,636 \$61,451	\$284,652 \$253,704 \$846,420 \$113,904 \$396,144 \$6,652,200 \$1,259,088 \$1,249,824 \$792,972 \$0 \$0 \$125,472 \$338,964 \$1,313,976 \$318,864 \$55,584	\$286,104 \$218,856 \$888,300 \$107,724 \$392,808 \$6,720,216 \$1,271,964 \$1,262,604 \$821,820 \$0 \$0 \$120,144 \$373,056 \$1,327,416 \$354,852 \$61,452	\$71,526 \$54,714 \$222,075 \$26,931 \$98,202 \$1,680,054 \$317,991 \$315,651 \$205,455 \$0 \$0 \$30,036 \$93,264 \$331,854 \$88,713 \$15,363	\$71,526 \$54,714 \$222,075 \$26,931 \$98,202 \$1,680,054 \$317,991 \$315,651 \$205,455 \$0 \$0 \$30,036 \$93,264 \$331,854 \$88,713 \$15,363	\$71,526 \$54,714 \$222,075 \$26,931 \$98,202 \$1,680,054 \$317,991 \$315,651 \$205,455 \$0 \$0 \$30,036 \$93,264 \$331,854 \$88,713 \$15,363	\$71,526 \$54,714 \$222,075 \$26,931 \$98,202 \$1,680,054 \$317,991 \$315,651 \$205,455 \$0 \$0 \$30,036 \$93,264 \$331,854 \$88,713 \$15,363
170189	170145 170149 170151 170152 170156 170161 170162 170165 170168 170170 170171 170175 170176 170177 170177	THE BENTLEYVILLE TEL FRONTIER-BREEZEWOOD BUFFALO VALLEY TEL FRONTIER-CANTON CITIZENS - KECKSBURG COMMONWEALTH TEL ENT THE CONESTOGA TEL DENVER & EPHRATA FRONTIER-PA GTE NORTH INC PA CONTEL PA DBA GTE PA HICKORY TEL CO IRONTON TEL CO ALLTEL PENNSYLVANIA LACKAWAXEN TEL CO FRONTIER-LAKEWOOD LAUREL HIGHLAND TEL	\$294,116 \$277,092 \$984,059 \$134,875 \$383,223 \$6,818,491 \$1,299,924 \$1,288,139 \$863,982 \$0 \$0 \$124,674 \$388,228 \$1,343,880 \$393,636 \$61,451 \$368,524	\$284,652 \$253,704 \$846,420 \$113,904 \$396,144 \$6,652,200 \$1,259,088 \$1,249,824 \$792,972 \$0 \$0 \$125,472 \$338,964 \$1,313,976 \$318,864 \$55,584 \$361,524	\$286,104 \$218,856 \$888,300 \$107,724 \$392,808 \$6,720,216 \$1,271,964 \$1,262,604 \$821,820 \$0 \$0 \$120,144 \$373,056 \$1,327,416 \$354,852 \$61,452 \$353,460	\$71,526 \$54,714 \$222,075 \$26,931 \$98,202 \$1,680,054 \$317,991 \$315,651 \$205,455 \$0 \$30,036 \$93,264 \$331,854 \$88,713 \$15,363 \$88,365	\$71,526 \$54,714 \$222,075 \$26,931 \$98,202 \$1,680,054 \$317,991 \$315,651 \$205,455 \$0 \$30,036 \$93,264 \$331,854 \$88,713 \$15,363 \$88,365	\$71,526 \$54,714 \$222,075 \$26,931 \$98,202 \$1,680,054 \$317,991 \$315,651 \$205,455 \$0 \$0 \$30,036 \$93,264 \$331,854 \$88,713 \$15,363 \$88,365	\$71,526 \$54,714 \$222,075 \$26,931 \$98,202 \$1,680,054 \$317,991 \$315,651 \$205,455 \$0 \$0 \$30,036 \$93,264 \$331,854 \$88,713 \$15,363 \$88,365
170189	170145 170149 170151 170152 170156 170161 170162 170165 170168 170170 170171 170175 170176 170177 170177	THE BENTLEYVILLE TEL FRONTIER-BREEZEWOOD BUFFALO VALLEY TEL FRONTIER-CANTON CITIZENS - KECKSBURG COMMONWEALTH TEL ENT THE CONESTOGA TEL DENVER & EPHRATA FRONTIER-PA GTE NORTH INC PA CONTEL PA DBA GTE PA HICKORY TEL CO IRONTON TEL CO ALLTEL PENNSYLVANIA LACKAWAXEN TEL CO FRONTIER-LAKEWOOD LAUREL HIGHLAND TEL	\$294,116 \$277,092 \$984,059 \$134,875 \$383,223 \$6,818,491 \$1,299,924 \$1,288,139 \$863,982 \$0 \$0 \$124,674 \$388,228 \$1,343,880 \$393,636 \$61,451 \$368,524	\$284,652 \$253,704 \$846,420 \$113,904 \$396,144 \$6,652,200 \$1,259,088 \$1,249,824 \$792,972 \$0 \$0 \$125,472 \$338,964 \$1,313,976 \$318,864 \$55,584 \$361,524	\$286,104 \$218,856 \$888,300 \$107,724 \$392,808 \$6,720,216 \$1,271,964 \$1,262,604 \$821,820 \$0 \$0 \$120,144 \$373,056 \$1,327,416 \$354,852 \$61,452 \$353,460	\$71,526 \$54,714 \$222,075 \$26,931 \$98,202 \$1,680,054 \$317,991 \$315,651 \$205,455 \$0 \$30,036 \$93,264 \$331,854 \$88,713 \$15,363 \$88,365	\$71,526 \$54,714 \$222,075 \$26,931 \$98,202 \$1,680,054 \$317,991 \$315,651 \$205,455 \$0 \$30,036 \$93,264 \$331,854 \$88,713 \$15,363 \$88,365	\$71,526 \$54,714 \$222,075 \$26,931 \$98,202 \$1,680,054 \$317,991 \$315,651 \$205,455 \$0 \$0 \$30,036 \$93,264 \$331,854 \$88,713 \$15,363 \$88,365	\$71,526 \$54,714 \$222,075 \$26,931 \$98,202 \$1,680,054 \$317,991 \$315,651 \$205,455 \$0 \$0 \$30,036 \$93,264 \$331,854 \$88,713 \$15,363 \$88,365
170191   NORTH EASTERN PA TEL   \$740,790   \$699,828   \$761,652   \$190,413   \$190,413   \$190,413   \$190,413   \$190,413   \$170192   \$1,200,662   \$1,176,300   \$1,349,376   \$337,344   \$337,315,284   \$337,315,284   \$337,315,284   \$337,315,284   \$337,315,284   \$337,315,284   \$337,315,284   \$337,315,284   \$337,315,284   \$337,315,284   \$337,315,284   \$337,315,284   \$337,315,284   \$337,315,284   \$337,315,284   \$337,315,284   \$337,315,284   \$337,315,284   \$337,315,284   \$337,315,384   \$337,315,384   \$337,315,384   \$337,315,384   \$337,315,384   \$337,315,384   \$337,315,384   \$337,315,384   \$337,315,384   \$337,315,384   \$337,315,3	170145 170149 170159 170156 170161 170162 170165 170168 170170 170170 170177 170177 170177 170178 170179 170183	THE BENTLEYVILLE TEL FRONTIER-BREEZEWOOD BUFFALO VALLEY TEL FRONTIER-CANTON CITIZENS - KECKSBURG COMMONWEALTH TEL ENT THE CONESTOGA TEL DENVER & EPHRATA FRONTIER-PA GTE NORTH INC PA CONTEL PA DBA GTE PA HICKORY TEL CO IRONTON TEL CO ALLTEL PENNSYLVANIA LACKAWAXEN TEL CO FRONTIER-LAKEWOOD LAUREL HIGHLAND TEL MAHANOY & MAHANTONGO	\$294,116 \$277,092 \$984,059 \$134,875 \$383,223 \$6,818,491 \$1,298,139 \$863,982 \$0 \$124,674 \$388,228 \$1,343,880 \$393,636 \$61,451 \$368,524 \$436,275	\$284,652 \$253,704 \$846,420 \$113,904 \$396,144 \$6,652,200 \$1,259,088 \$1,249,824 \$792,972 \$0 \$0 \$125,472 \$338,964 \$1,313,976 \$318,864 \$55,584 \$361,524 \$520,698	\$286,104 \$218,856 \$888,300 \$107,724 \$392,808 \$6,720,216 \$1,271,964 \$1,262,604 \$821,820 \$0 \$0 \$120,144 \$373,056 \$1,327,416 \$354,852 \$61,452 \$353,460 \$528,636	\$71,526 \$54,714 \$222,075 \$26,931 \$98,202 \$1,680,054 \$317,991 \$315,651 \$205,455 \$0 \$30,036 \$93,264 \$331,854 \$88,713 \$15,363 \$88,365 \$132,159	\$71,526 \$54,714 \$222,075 \$26,931 \$98,202 \$1,680,054 \$317,991 \$315,651 \$205,455 \$0 \$30,036 \$93,264 \$331,854 \$88,713 \$15,363 \$88,713 \$15,363 \$88,365 \$132,159	\$71,526 \$54,714 \$222,075 \$26,931 \$98,202 \$1,680,054 \$317,991 \$315,651 \$205,455 \$0 \$0 \$30,036 \$93,264 \$331,854 \$88,713 \$15,363 \$88,365 \$132,159	\$71,526 \$54,714 \$222,075 \$26,931 \$98,202 \$1,680,054 \$317,991 \$315,651 \$205,455 \$0 \$30,036 \$93,264 \$331,854 \$88,713 \$15,363 \$88,713 \$15,363 \$88,365 \$132,159
170192   NORTH PENN TEL CO	170145 170149 170151 170156 170161 170162 170165 170165 170169 170170 170171 170175 170176 170177 170178 170179 170183 170183	THE BENTLEYVILLE TEL FRONTIER-BREEZEWOOD BUFFALO VALLEY TEL FRONTIER-CANTON CITIZENS - KECKSBURG COMMONWEALTH TEL ENT THE CONESTOGA TEL DENVER & EPHRATA FRONTIER-PA GTE NORTH INC PA CONTEL PA DBA GTE PA HICKORY TEL CO IRONTON TEL CO ALLTEL PENNSYLVANIA LACKAWAXEN TEL CO FRONTIER-LAKEWOOD LAUREL HIGHLAND TEL MAHANOY & MAHANTONGO MARIANNA - SCENERY	\$294,116 \$277,092 \$984,059 \$134,875 \$383,223 \$6,818,491 \$1,299,924 \$1,288,139 \$863,982 \$0 \$124,674 \$388,228 \$1,343,880 \$393,636 \$61,451 \$368,524 \$436,275 \$279,034	\$284,652 \$253,704 \$846,420 \$113,904 \$396,144 \$6,652,200 \$1,259,088 \$1,249,824 \$792,972 \$0 \$0 \$125,472 \$338,964 \$1,313,976 \$318,864 \$55,584 \$361,524 \$520,698 \$263,148	\$286,104 \$218,856 \$888,300 \$107,724 \$392,808 \$6,720,216 \$1,271,964 \$1,262,604 \$821,820 \$0 \$0 \$120,144 \$373,056 \$1,327,416 \$354,852 \$61,452 \$61,452 \$353,460 \$528,636 \$282,960	\$71,526 \$54,714 \$222,075 \$26,931 \$98,202 \$1,680,054 \$317,991 \$315,651 \$205,455 \$0 \$0 \$30,036 \$93,264 \$331,854 \$88,713 \$15,363 \$88,365 \$132,159 \$70,740	\$71,526 \$54,714 \$222,075 \$26,931 \$98,202 \$1,680,054 \$317,991 \$315,651 \$205,455 \$0 \$0 \$30,036 \$93,264 \$331,854 \$88,713 \$15,363 \$88,365 \$132,159 \$70,740	\$71,526 \$54,714 \$222,075 \$26,931 \$98,202 \$1,680,054 \$317,991 \$315,651 \$205,455 \$0 \$0 \$30,036 \$93,264 \$331,854 \$88,713 \$15,363 \$88,365 \$132,159 \$70,740	\$71,526 \$54,714 \$222,075 \$26,931 \$98,202 \$1,680,054 \$317,991 \$315,651 \$205,455 \$0 \$30,036 \$93,264 \$331,854 \$88,713 \$15,363 \$88,365 \$132,159
170193   NORTH PITTSBURGH TEL   \$986,323   \$926,976   \$936,456   \$234,114   \$234,114   \$234,114   \$234,114   \$70194   FRONTIER-OSWAYO RIVR   \$216,982   \$203,556   \$168,288   \$42,072	170145 170149 170151 170152 170156 170161 170162 170168 170169 170170 170171 170175 170176 170177 170178 170178 170178 170183 170185	THE BENTLEYVILLE TEL FRONTIER-BREEZEWOOD BUFFALO VALLEY TEL FRONTIER-CANTON CITIZENS - KECKSBURG COMMONWEALTH TEL ENT THE CONESTOGA TEL DENVER & EPHRATA FRONTIER-PA GTE NORTH INC PA CONTEL PA DBA GTE PA HICKORY TEL CO IRONTON TEL CO ALLTEL PENNSYLVANIA LACKAWAXEN TEL CO FRONTIER-LAKEWOOD LAUREL HIGHLAND TEL MAHANOY & MAHANTONGO MARIANNA - SCENERY ARMSTRONG TEL CO-PA	\$294,116 \$277,092 \$984,059 \$134,875 \$383,223 \$6,818,491 \$1,299,924 \$1,288,139 \$63,982 \$0 \$0 \$124,674 \$388,228 \$1,343,880 \$393,636 \$61,451 \$368,524 \$436,275 \$279,034 \$501,034	\$284,652 \$253,704 \$846,420 \$113,904 \$396,144 \$6,652,200 \$1,259,088 \$1,249,824 \$792,972 \$0 \$0 \$125,472 \$338,964 \$1,313,976 \$318,864 \$55,584 \$361,524 \$520,698 \$263,148 \$531,492	\$286,104 \$218,856 \$888,300 \$107,724 \$392,808 \$6,720,216 \$1,271,964 \$1,262,604 \$821,820 \$0 \$120,144 \$373,056 \$1,327,416 \$354,852 \$61,452 \$353,460 \$528,636 \$282,960 \$569,592	\$71,526 \$54,714 \$222,075 \$26,931 \$98,202 \$1,680,054 \$317,991 \$315,651 \$205,455 \$0 \$0 \$30,036 \$93,264 \$331,854 \$88,713 \$15,363 \$88,365 \$132,159 \$70,740 \$142,398	\$71,526 \$54,714 \$222,075 \$26,931 \$98,202 \$1,680,054 \$317,991 \$315,651 \$205,455 \$0 \$0 \$30,036 \$93,264 \$331,854 \$88,713 \$15,363 \$88,365 \$132,159 \$70,740 \$142,398	\$71,526 \$54,714 \$222,075 \$26,931 \$98,202 \$1,680,054 \$317,991 \$315,651 \$205,455 \$0 \$0 \$30,036 \$93,264 \$331,854 \$88,713 \$15,363 \$88,365 \$132,159 \$70,740 \$142,398	\$71,526 \$54,714 \$222,075 \$26,931 \$98,202 \$1,680,054 \$317,991 \$315,651 \$205,455 \$0 \$0 \$30,036 \$93,264 \$331,854 \$88,713 \$15,363 \$88,365 \$132,155 \$70,740
170194	170145 170149 170151 170152 170156 170161 170162 170165 170168 170169 170170 170171 170175 170176 170177 170178 170179 170183 170185 170189	THE BENTLEYVILLE TEL FRONTIER-BREEZEWOOD BUFFALO VALLEY TEL FRONTIER-CANTON CITIZENS - KECKSBURG COMMONWEALTH TEL ENT THE CONESTOGA TEL DENVER & EPHRATA FRONTIER-PA GTE NORTH INC PA CONTEL PA DBA GTE PA HICKORY TEL CO IRONTON TEL CO ALLTEL PENNSYLVANIA LACKAWAXEN TEL CO FRONTIER-LAKEWOOD LAUREL HIGHLAND TEL MAHANOY & MAHANTONGO MARIANNA - SCENERY ARMSTRONG TEL CO-PA NORTH EASTERN PA TEL	\$294,116 \$277,092 \$984,059 \$134,875 \$383,223 \$6,818,491 \$1,299,924 \$1,288,139 \$63,982 \$0 \$0 \$124,674 \$388,228 \$1,343,880 \$393,636 \$61,451 \$368,524 \$436,275 \$279,034 \$501,034 \$740,790	\$284,652 \$253,704 \$846,420 \$113,904 \$396,144 \$6,652,200 \$1,259,088 \$1,249,824 \$792,972 \$0 \$0 \$125,472 \$338,964 \$1,313,976 \$318,864 \$55,584 \$361,524 \$520,638 \$263,148 \$5531,492 \$699,828	\$286,104 \$218,856 \$888,300 \$107,724 \$392,808 \$6,720,216 \$1,271,964 \$1,262,604 \$821,820 \$0 \$120,144 \$373,056 \$1,327,416 \$354,852 \$61,452 \$353,460 \$528,636 \$282,960 \$569,592 \$761,652	\$71,526 \$54,714 \$222,075 \$26,931 \$98,202 \$1,680,054 \$317,991 \$315,651 \$205,455 \$0 \$0 \$30,036 \$93,264 \$331,854 \$88,713 \$15,363 \$88,365 \$132,159 \$70,740 \$142,398 \$190,413	\$71,526 \$54,714 \$222,075 \$26,931 \$98,202 \$1,680,054 \$317,991 \$315,651 \$205,455 \$0 \$0 \$30,036 \$93,264 \$331,854 \$88,713 \$15,363 \$88,365 \$132,159 \$70,740 \$142,398 \$190,413	\$71,526 \$54,714 \$222,075 \$26,931 \$98,202 \$1,680,054 \$317,991 \$315,651 \$205,455 \$0 \$0 \$30,036 \$93,264 \$331,854 \$88,713 \$15,363 \$88,365 \$132,159 \$70,740 \$142,398 \$190,413	\$71,526 \$54,714 \$222,075 \$26,931 \$98,202 \$1,680,054 \$317,991 \$315,651 \$205,455 \$0 \$0 \$30,036 \$93,264 \$331,854 \$88,713 \$15,363 \$88,365 \$132,159 \$70,740 \$142,398 \$190,413
170195   ARMSTRONG TEL NORTH   \$76,028   \$74,976   \$77,688   \$19,422   \$19	170145 170149 170151 170152 170156 170161 170162 170165 170168 170170 170171 170175 170176 170177 170178 170178 170183 170189 170189 170191	THE BENTLEYVILLE TEL FRONTIER-BREEZEWOOD BUFFALO VALLEY TEL FRONTIER-CANTON CITIZENS - KECKSBURG COMMONWEALTH TEL ENT THE CONESTOGA TEL DENVER & EPHRATA FRONTIER-PA GTE NORTH INC PA CONTEL PA DBA GTE PA HICKORY TEL CO IRONTON TEL CO ALLTEL PENNSYLVANIA LACKAWAXEN TEL CO FRONTIER-LAKEWOOD LAUREL HIGHLAND TEL MAHANOY & MAHANTONGO MARIANNA - SCENERY ARMSTRONG TEL CO-PA NORTH EASTERN PA TEL NORTH PENN TEL CO	\$294,116 \$277,092 \$984,059 \$134,875 \$383,223 \$6,818,491 \$1,299,924 \$1,288,139 \$863,982 \$0 \$124,674 \$388,228 \$1,343,880 \$393,636 \$61,451 \$368,524 \$436,275 \$279,034 \$501,034 \$501,034 \$740,790 \$1,200,662	\$284,652 \$253,704 \$846,420 \$113,904 \$396,144 \$6,652,200 \$1,259,088 \$1,249,824 \$792,972 \$0 \$0 \$125,472 \$338,964 \$1,313,976 \$318,864 \$55,584 \$361,524 \$520,698 \$263,148 \$5531,492 \$699,828 \$1,176,300	\$286,104 \$218,856 \$888,300 \$107,724 \$392,808 \$6,720,216 \$1,271,964 \$1,262,604 \$821,820 \$0 \$0 \$120,144 \$373,056 \$1,327,416 \$354,852 \$61,452 \$353,460 \$528,636 \$282,960 \$569,592 \$761,652 \$1,349,376	\$71,526 \$54,714 \$222,075 \$26,931 \$98,202 \$1,680,054 \$317,991 \$315,651 \$205,455 \$0 \$30,036 \$93,264 \$331,854 \$88,713 \$15,363 \$88,365 \$132,159 \$70,740 \$142,398 \$190,413 \$337,344	\$71,526 \$54,714 \$222,075 \$26,931 \$98,202 \$1,680,054 \$317,991 \$315,651 \$205,455 \$0 \$30,036 \$93,264 \$331,854 \$88,713 \$15,363 \$88,365 \$132,159 \$70,740 \$142,398 \$190,413 \$337,344	\$71,526 \$54,714 \$222,075 \$26,931 \$98,202 \$1,680,054 \$317,991 \$315,651 \$205,455 \$0 \$0 \$30,036 \$93,264 \$331,854 \$88,713 \$15,363 \$88,365 \$132,159 \$70,740 \$142,398 \$190,413 \$337,344	\$71,526 \$54,714 \$222,075 \$26,931 \$98,202 \$1,680,054 \$317,991 \$315,651 \$205,455 \$0 \$30,036 \$93,264 \$331,854 \$88,713 \$15,363 \$88,365 \$132,159 \$70,740 \$142,398 \$190,413 \$337,344
170196	170145 170149 170151 170152 170156 170161 170162 170165 170168 170170 170171 170175 170176 170177 170178 170178 170183 170189 170191 170192 170193	THE BENTLEYVILLE TEL FRONTIER-BREZEWOOD BUFFALO VALLEY TEL FRONTIER-CANTON CITIZENS - KECKSBURG COMMONWEALTH TEL ENT THE CONESTOGA TEL DENVER & EPHRATA FRONTIER-PA GTE NORTH INC PA CONTEL PA DBA GTE PA HICKORY TEL CO IRONTON TEL CO ALLTEL PENNSYLVANIA LACKAWAXEN TEL CO FRONTIER-LAKEWOOD LAUREL HIGHLAND TEL MAHANOY & MAHANTONGO MARIANNA - SCENERY ARMSTRONG TEL CO-PA NORTH EASTERN PA TEL NORTH PENN TEL CO NORTH PITTSBURGH TEL	\$294,116 \$277,092 \$984,059 \$134,875 \$383,223 \$6,818,491 \$1,298,139 \$863,982 \$0 \$124,674 \$388,228 \$1,343,880 \$393,636 \$61,451 \$368,524 \$436,275 \$279,034 \$501,034 \$740,799 \$1,200,662 \$986,323	\$284,652 \$253,704 \$846,420 \$113,904 \$396,144 \$6,652,200 \$1,259,088 \$1,249,824 \$792,972 \$0 \$125,472 \$338,964 \$1,313,976 \$318,864 \$55,584 \$565,584 \$55,584 \$55,584 \$55,584 \$531,492 \$699,828 \$1,176,300 \$926,976	\$286,104 \$218,856 \$888,300 \$107,724 \$392,808 \$6,720,216 \$1,271,964 \$1,262,604 \$821,820 \$0 \$120,144 \$373,056 \$1,327,416 \$354,852 \$61,452 \$353,460 \$528,636 \$282,960 \$569,592 \$761,652 \$1,349,376 \$936,456	\$71,526 \$54,714 \$222,075 \$26,931 \$98,202 \$1,680,054 \$317,991 \$315,651 \$205,455 \$0 \$30,036 \$93,264 \$331,854 \$88,713 \$15,363 \$88,365 \$132,159 \$70,740 \$142,398 \$190,413 \$337,344 \$234,114	\$71,526 \$54,714 \$222,075 \$26,931 \$98,202 \$1,680,054 \$317,991 \$315,651 \$205,455 \$0 \$30,036 \$93,264 \$331,854 \$88,713 \$15,363 \$88,365 \$132,159 \$70,740 \$142,398 \$190,413 \$337,344 \$234,114	\$71,526 \$54,714 \$222,075 \$26,931 \$98,202 \$1,680,054 \$317,991 \$315,651 \$205,455 \$0 \$0 \$30,036 \$93,264 \$331,854 \$88,713 \$15,363 \$88,365 \$132,159 \$70,740 \$142,398 \$190,413 \$337,344 \$234,114	\$71,526 \$54,714 \$222,075 \$26,931 \$98,202 \$1,680,054 \$317,991 \$315,651 \$205,455 \$0 \$30,036 \$93,264 \$331,854 \$88,713 \$15,363 \$88,365 \$132,159 \$70,740 \$142,398 \$190,413 \$337,344 \$234,114
170197   PENNSYLVANIA TEL CO	170145 170149 170151 170156 170161 170162 170165 170165 170169 170170 170171 170175 170176 170177 170178 170179 170183 170185 170191 170191 170192 170193	THE BENTLEYVILLE TEL FRONTIER-BREEZEWOOD BUFFALO VALLEY TEL FRONTIER-CANTON CITIZENS - KECKSBURG COMMONWEALTH TEL ENT THE CONESTOGA TEL DENVER & EPHRATA FRONTIER-PA GTE NORTH INC PA CONTEL PA DBA GTE PA HICKORY TEL CO IRONTON TEL CO ALLTEL PENNSYLVANIA LACKAWAXEN TEL CO FRONTIER-LAKEWOOD LAUREL HIGHLAND TEL MAHANOY & MAHANTONGO MARIANNA - SCENERY ARMSTRONG TEL CO-PA NORTH PENN TEL CO NORTH PENN TEL CO NORTH PITTSBURGH TEL FRONTIER-OSWAYO RIVR	\$294,116 \$277,092 \$984,059 \$134,875 \$383,223 \$6,818,491 \$1,299,924 \$1,288,139 \$863,982 \$0 \$124,674 \$388,228 \$1,343,880 \$393,636 \$61,451 \$368,524 \$436,275 \$279,034 \$501,034 \$740,790 \$1,200,662 \$986,323 \$216,982	\$284,652 \$253,704 \$846,420 \$113,904 \$396,144 \$6,652,200 \$1,259,088 \$1,249,824 \$792,972 \$0 \$0 \$125,472 \$338,964 \$1,313,976 \$318,864 \$55,584 \$361,524 \$520,698 \$263,148 \$531,492 \$699,828 \$1,176,300 \$926,976 \$203,556	\$286,104 \$218,856 \$888,300 \$107,724 \$392,808 \$6,720,216 \$1,271,964 \$1,262,604 \$821,820 \$0 \$120,144 \$373,056 \$1,327,416 \$354,852 \$61,452 \$61,452 \$528,636 \$282,960 \$528,636 \$282,960 \$569,592 \$761,652 \$1,349,376 \$936,456 \$168,288	\$71,526 \$54,714 \$222,075 \$26,931 \$98,202 \$1,680,054 \$317,991 \$315,651 \$205,455 \$0 \$0 \$30,036 \$93,264 \$331,854 \$88,713 \$15,363 \$88,365 \$132,159 \$70,740 \$142,398 \$190,413 \$337,344 \$234,114 \$42,072	\$71,526 \$54,714 \$222,075 \$26,931 \$98,202 \$1,680,054 \$317,991 \$315,651 \$205,455 \$0 \$30,036 \$93,264 \$331,854 \$88,713 \$15,363 \$88,365 \$132,159 \$70,740 \$142,398 \$190,413 \$337,344 \$234,114 \$42,072	\$71,526 \$54,714 \$222,075 \$26,931 \$98,202 \$1,680,054 \$317,991 \$315,651 \$205,455 \$0 \$0 \$30,036 \$93,264 \$331,854 \$88,713 \$15,363 \$88,365 \$132,159 \$70,740 \$142,398 \$190,413 \$337,344 \$234,114 \$42,072	\$71,526 \$54,714 \$222,075 \$26,931 \$98,202 \$1,680,054 \$317,991 \$315,651 \$205,455 \$0 \$30,036 \$93,264 \$331,854 \$88,713 \$15,363 \$88,365 \$132,159 \$70,740 \$142,398 \$190,413 \$337,344 \$234,114 \$42,072
170200         PYMATUNING IND TEL         \$218,627         \$217,392         \$213,828         \$53,457         \$53,457         \$53,457           170201         GTE NORTH, INC PA         \$991,339         \$1,080,048         \$1,060,860         \$265,215<	170145 170149 170151 170152 170156 170161 170162 170165 170169 170170 170171 170175 170176 170177 170178 170179 170183 170189 170191 170192 170193 170194 170195	THE BENTLEYVILLE TEL FRONTIER-BREEZEWOOD BUFFALO VALLEY TEL FRONTIER-CANTON CITIZENS - KECKSBURG COMMONWEALTH TEL ENT THE CONESTOGA TEL DENVER & EPHRATA FRONTIER-PA GTE NORTH INC PA CONTEL PA DBA GTE PA HICKORY TEL CO IRONTON TEL CO ALLTEL PENNSYLVANIA LACKAWAXEN TEL CO FRONTIER-LAKEWOOD LAUREL HIGHLAND TEL MAHANOY & MAHANTONGO MARIANNA - SCENERY ARMSTRONG TEL CO-PA NORTH PATTS TEL NORTH PITTSBURGH TEL FRONTIER-OSWAYO RIVR ARMSTRONG TEL NORTH	\$294,116 \$277,092 \$984,059 \$134,875 \$383,223 \$6,818,491 \$1,299,924 \$1,288,139 \$863,982 \$0 \$0 \$124,674 \$388,228 \$1,343,880 \$393,636 \$61,451 \$368,524 \$436,275 \$279,034 \$501,034 \$740,790 \$1,200,662 \$986,323 \$216,982 \$76,028	\$284,652 \$253,704 \$846,420 \$113,904 \$396,144 \$6,652,200 \$1,259,088 \$1,249,824 \$792,972 \$0 \$0 \$125,472 \$338,964 \$1,313,976 \$318,864 \$55,584 \$361,524 \$520,698 \$263,148 \$531,492 \$699,828 \$1,176,300 \$926,976 \$203,556 \$74,976	\$286,104 \$218,856 \$888,300 \$107,724 \$392,808 \$6,720,216 \$1,271,964 \$1,262,604 \$821,820 \$0 \$120,144 \$373,056 \$1,327,416 \$354,852 \$61,452 \$353,460 \$528,636 \$282,960 \$569,592 \$761,652 \$1,349,376 \$936,456 \$168,288 \$77,688	\$71,526 \$54,714 \$222,075 \$26,931 \$98,202 \$1,680,054 \$317,991 \$315,651 \$205,455 \$0 \$0 \$30,036 \$93,264 \$331,854 \$88,713 \$15,363 \$88,365 \$132,159 \$70,740 \$142,398 \$190,413 \$337,344 \$234,114 \$42,072 \$19,422	\$71,526 \$54,714 \$222,075 \$26,931 \$98,202 \$1,680,054 \$317,991 \$315,651 \$205,455 \$0 \$0 \$30,036 \$93,264 \$331,854 \$88,713 \$15,363 \$88,365 \$132,159 \$70,740 \$142,398 \$190,413 \$337,344 \$234,114 \$42,072 \$19,422	\$71,526 \$54,714 \$222,075 \$26,931 \$98,202 \$1,680,054 \$317,991 \$315,651 \$205,455 \$0 \$0 \$30,036 \$93,264 \$331,854 \$88,713 \$15,363 \$88,365 \$132,159 \$70,740 \$142,398 \$190,413 \$337,344 \$234,114 \$42,072 \$19,422	\$71,526 \$54,714 \$222,075 \$26,931 \$98,202 \$1,680,054 \$317,991 \$315,651 \$205,455 \$0 \$30,036 \$93,264 \$331,854 \$88,713 \$15,363 \$88,365 \$132,159 \$70,740 \$142,398 \$190,413 \$337,344 \$234,111 \$42,072 \$19,422
170201         GTE NORTH, INC PA         \$991,339         \$1,080,048         \$1,060,860         \$265,215         \$264,277         \$64,797         \$64,797         \$64,797         \$64,797         \$64,797         \$64,797         \$64,797         \$64,797         \$64,797         \$64,797         \$64,797         \$64,797         \$64,797         \$64,797         \$64,797         \$64,797         \$64,797 <t< td=""><td>170145 170149 170151 170152 170156 170161 170162 170168 170169 170170 170171 170175 170176 170177 170178 170179 170183 170189 170191 170192 170193 170194 170195 170196</td><td>THE BENTLEYVILLE TEL FRONTIER-BREEZEWOOD BUFFALO VALLEY TEL FRONTIER-CANTON CITIZENS - KECKSBURG COMMONWEALTH TEL ENT THE CONESTOGA TEL DENVER &amp; EPHRATA FRONTIER-PA GTE NORTH INC PA CONTEL PA DBA GTE PA HICKORY TEL CO IRONTON TEL CO ALLTEL PENNSYLVANIA LACKAWAXEN TEL CO FRONTIER-LAKEWOOD LAUREL HIGHLAND TEL MAHANOY &amp; MAHANTONGO MARIANNA - SCENERY ARMSTRONG TEL CO-PA NORTH PATSTEN PA TEL NORTH PITTSBURGH TEL FRONTIER-OSWAYO RIVR ARMSTRONG TEL NORTH PALMERTON TEL CO</td><td>\$294,116 \$277,092 \$984,059 \$134,875 \$383,223 \$6,818,491 \$1,299,924 \$1,288,139 \$863,982 \$0 \$0 \$124,674 \$388,228 \$1,343,880 \$933,636 \$61,451 \$368,524 \$436,275 \$279,034 \$501,034 \$740,790 \$1,200,662 \$986,323 \$216,982 \$76,028 \$696,993</td><td>\$284,652 \$253,704 \$846,420 \$113,904 \$396,144 \$6,652,200 \$1,259,088 \$1,249,824 \$792,972 \$0 \$0 \$125,472 \$338,964 \$1,313,976 \$318,864 \$55,584 \$361,524 \$520,698 \$263,148 \$531,492 \$699,828 \$1,176,300 \$926,976 \$203,556 \$74,976 \$747,276</td><td>\$286,104 \$218,856 \$888,300 \$107,724 \$392,808 \$6,720,216 \$1,271,964 \$1,262,604 \$821,820 \$0 \$120,144 \$373,056 \$1,327,416 \$354,852 \$61,452 \$353,460 \$528,566 \$282,960 \$569,592 \$761,652 \$1,349,376 \$936,456 \$168,288 \$774,688</td><td>\$71,526 \$54,714 \$222,075 \$26,931 \$98,202 \$1,680,054 \$317,991 \$315,651 \$205,455 \$0 \$0 \$30,036 \$93,264 \$331,854 \$88,713 \$15,363 \$88,365 \$132,159 \$70,740 \$142,398 \$190,413 \$337,344 \$234,114 \$42,072 \$19,422 \$198,630</td><td>\$71,526 \$54,714 \$222,075 \$26,931 \$98,202 \$1,680,054 \$317,991 \$315,651 \$205,455 \$0 \$30,036 \$93,264 \$331,854 \$88,713 \$15,363 \$88,365 \$132,159 \$70,740 \$142,398 \$190,413 \$337,344 \$234,114 \$42,072 \$19,422 \$198,630</td><td>\$71,526 \$54,714 \$222,775 \$26,931 \$98,202 \$1,680,054 \$317,991 \$315,651 \$205,455 \$0 \$0 \$30,036 \$93,264 \$331,854 \$88,713 \$15,363 \$88,365 \$132,159 \$70,740 \$142,398 \$190,413 \$337,344 \$234,114 \$42,072 \$19,422 \$198,630</td><td>\$71,526 \$54,714 \$222,075 \$26,931 \$98,202 \$1,680,054 \$317,991 \$315,651 \$205,455 \$0 \$30,036 \$93,264 \$331,854 \$88,713 \$15,363 \$88,365 \$132,159 \$70,740 \$142,398 \$190,413 \$337,344 \$234,114 \$42,072 \$19,422 \$198,630</td></t<>	170145 170149 170151 170152 170156 170161 170162 170168 170169 170170 170171 170175 170176 170177 170178 170179 170183 170189 170191 170192 170193 170194 170195 170196	THE BENTLEYVILLE TEL FRONTIER-BREEZEWOOD BUFFALO VALLEY TEL FRONTIER-CANTON CITIZENS - KECKSBURG COMMONWEALTH TEL ENT THE CONESTOGA TEL DENVER & EPHRATA FRONTIER-PA GTE NORTH INC PA CONTEL PA DBA GTE PA HICKORY TEL CO IRONTON TEL CO ALLTEL PENNSYLVANIA LACKAWAXEN TEL CO FRONTIER-LAKEWOOD LAUREL HIGHLAND TEL MAHANOY & MAHANTONGO MARIANNA - SCENERY ARMSTRONG TEL CO-PA NORTH PATSTEN PA TEL NORTH PITTSBURGH TEL FRONTIER-OSWAYO RIVR ARMSTRONG TEL NORTH PALMERTON TEL CO	\$294,116 \$277,092 \$984,059 \$134,875 \$383,223 \$6,818,491 \$1,299,924 \$1,288,139 \$863,982 \$0 \$0 \$124,674 \$388,228 \$1,343,880 \$933,636 \$61,451 \$368,524 \$436,275 \$279,034 \$501,034 \$740,790 \$1,200,662 \$986,323 \$216,982 \$76,028 \$696,993	\$284,652 \$253,704 \$846,420 \$113,904 \$396,144 \$6,652,200 \$1,259,088 \$1,249,824 \$792,972 \$0 \$0 \$125,472 \$338,964 \$1,313,976 \$318,864 \$55,584 \$361,524 \$520,698 \$263,148 \$531,492 \$699,828 \$1,176,300 \$926,976 \$203,556 \$74,976 \$747,276	\$286,104 \$218,856 \$888,300 \$107,724 \$392,808 \$6,720,216 \$1,271,964 \$1,262,604 \$821,820 \$0 \$120,144 \$373,056 \$1,327,416 \$354,852 \$61,452 \$353,460 \$528,566 \$282,960 \$569,592 \$761,652 \$1,349,376 \$936,456 \$168,288 \$774,688	\$71,526 \$54,714 \$222,075 \$26,931 \$98,202 \$1,680,054 \$317,991 \$315,651 \$205,455 \$0 \$0 \$30,036 \$93,264 \$331,854 \$88,713 \$15,363 \$88,365 \$132,159 \$70,740 \$142,398 \$190,413 \$337,344 \$234,114 \$42,072 \$19,422 \$198,630	\$71,526 \$54,714 \$222,075 \$26,931 \$98,202 \$1,680,054 \$317,991 \$315,651 \$205,455 \$0 \$30,036 \$93,264 \$331,854 \$88,713 \$15,363 \$88,365 \$132,159 \$70,740 \$142,398 \$190,413 \$337,344 \$234,114 \$42,072 \$19,422 \$198,630	\$71,526 \$54,714 \$222,775 \$26,931 \$98,202 \$1,680,054 \$317,991 \$315,651 \$205,455 \$0 \$0 \$30,036 \$93,264 \$331,854 \$88,713 \$15,363 \$88,365 \$132,159 \$70,740 \$142,398 \$190,413 \$337,344 \$234,114 \$42,072 \$19,422 \$198,630	\$71,526 \$54,714 \$222,075 \$26,931 \$98,202 \$1,680,054 \$317,991 \$315,651 \$205,455 \$0 \$30,036 \$93,264 \$331,854 \$88,713 \$15,363 \$88,365 \$132,159 \$70,740 \$142,398 \$190,413 \$337,344 \$234,114 \$42,072 \$19,422 \$198,630
170204         SOUTH CANAAN TEL CO         \$310,422         \$328,812         \$289,656         \$72,414 </td <td>170145 170149 170152 170156 170161 170162 170165 170168 170170 170170 170177 170177 170178 170179 170183 170189 170191 170192 170193 170194 170196 170197</td> <td>THE BENTLEYVILLE TEL FRONTIER-BREEZEWOOD BUFFALO VALLEY TEL FRONTIER-CANTON CITIZENS - KECKSBURG COMMONWEALTH TEL ENT THE CONESTOGA TEL DENVER &amp; EPHRATA FRONTIER-PA GTE NORTH INC PA CONTEL PA DBA GTE PA HICKORY TEL CO IRONTON TEL CO ALLTEL PENNSYLVANIA LACKAWAXEN TEL CO FRONTIER-LAKEWOOD LAUREL HIGHLAND TEL MAHANOY &amp; MAHANTONGO MARIANNA - SCENERY ARMSTRONG TEL CO-PA NORTH EASTERN PA TEL NORTH PENN TEL CO NORTH PITTSBURGH TEL FRONTIER-OSWAYO RIVR ARMSTRONG TEL NORTH PALMERTON TEL CO PENNSYLVANIA TEL CO</td> <td>\$294,116 \$277,092 \$984,059 \$134,875 \$383,223 \$6,818,491 \$1,299,924 \$1,288,139 \$863,982 \$0 \$124,674 \$338,228 \$1,343,880 \$393,636 \$61,451 \$368,524 \$436,275 \$279,034 \$501,034 \$740,790 \$1,200,662 \$986,323 \$216,982 \$76,028 \$696,993 \$114,131</td> <td>\$284,652 \$253,704 \$846,420 \$113,904 \$396,144 \$6,652,200 \$1,259,088 \$1,249,824 \$792,972 \$0 \$0 \$125,472 \$338,964 \$1,313,976 \$318,864 \$55,584 \$561,524 \$520,698 \$263,148 \$531,492 \$699,828 \$1,176,300 \$926,976 \$203,556 \$74,976 \$747,276 \$107,820</td> <td>\$286,104 \$218,856 \$888,300 \$107,724 \$392,808 \$6,720,216 \$1,271,964 \$1,262,604 \$821,820 \$0 \$120,144 \$373,056 \$1,327,416 \$354,852 \$61,452 \$353,460 \$528,636 \$282,960 \$569,592 \$761,652 \$1,349,376 \$936,456 \$168,288 \$77,688 \$794,520 \$111,840</td> <td>\$71,526 \$54,714 \$222,075 \$26,931 \$98,202 \$1,680,054 \$317,991 \$315,651 \$205,455 \$0 \$30,036 \$93,264 \$331,854 \$88,713 \$15,363 \$88,365 \$132,159 \$70,740 \$142,398 \$190,413 \$337,344 \$234,114 \$42,072 \$194,620 \$198,630 \$27,960</td> <td>\$71,526 \$54,714 \$222,075 \$26,931 \$98,202 \$1,680,054 \$317,991 \$315,651 \$205,455 \$0 \$30,036 \$93,264 \$331,854 \$88,713 \$15,363 \$88,365 \$132,159 \$70,740 \$142,398 \$190,413 \$337,344 \$234,114 \$42,072 \$19,422 \$198,630 \$27,960</td> <td>\$71,526 \$54,714 \$222,075 \$26,931 \$98,202 \$1,680,054 \$317,991 \$315,651 \$205,455 \$0 \$0 \$30,036 \$93,264 \$331,854 \$88,713 \$15,363 \$88,365 \$132,159 \$70,740 \$142,398 \$190,413 \$337,344 \$234,114 \$42,072 \$194,620 \$198,630 \$27,960</td> <td>\$71,526 \$54,714 \$222,075 \$26,931 \$98,202 \$1,680,054 \$317,991 \$315,651 \$205,455 \$0 \$30,036 \$93,264 \$331,854 \$88,713 \$15,363 \$88,365 \$132,159 \$70,740 \$142,398 \$190,413 \$337,344 \$234,114 \$42,072 \$194,22 \$198,630 \$27,960</td>	170145 170149 170152 170156 170161 170162 170165 170168 170170 170170 170177 170177 170178 170179 170183 170189 170191 170192 170193 170194 170196 170197	THE BENTLEYVILLE TEL FRONTIER-BREEZEWOOD BUFFALO VALLEY TEL FRONTIER-CANTON CITIZENS - KECKSBURG COMMONWEALTH TEL ENT THE CONESTOGA TEL DENVER & EPHRATA FRONTIER-PA GTE NORTH INC PA CONTEL PA DBA GTE PA HICKORY TEL CO IRONTON TEL CO ALLTEL PENNSYLVANIA LACKAWAXEN TEL CO FRONTIER-LAKEWOOD LAUREL HIGHLAND TEL MAHANOY & MAHANTONGO MARIANNA - SCENERY ARMSTRONG TEL CO-PA NORTH EASTERN PA TEL NORTH PENN TEL CO NORTH PITTSBURGH TEL FRONTIER-OSWAYO RIVR ARMSTRONG TEL NORTH PALMERTON TEL CO PENNSYLVANIA TEL CO	\$294,116 \$277,092 \$984,059 \$134,875 \$383,223 \$6,818,491 \$1,299,924 \$1,288,139 \$863,982 \$0 \$124,674 \$338,228 \$1,343,880 \$393,636 \$61,451 \$368,524 \$436,275 \$279,034 \$501,034 \$740,790 \$1,200,662 \$986,323 \$216,982 \$76,028 \$696,993 \$114,131	\$284,652 \$253,704 \$846,420 \$113,904 \$396,144 \$6,652,200 \$1,259,088 \$1,249,824 \$792,972 \$0 \$0 \$125,472 \$338,964 \$1,313,976 \$318,864 \$55,584 \$561,524 \$520,698 \$263,148 \$531,492 \$699,828 \$1,176,300 \$926,976 \$203,556 \$74,976 \$747,276 \$107,820	\$286,104 \$218,856 \$888,300 \$107,724 \$392,808 \$6,720,216 \$1,271,964 \$1,262,604 \$821,820 \$0 \$120,144 \$373,056 \$1,327,416 \$354,852 \$61,452 \$353,460 \$528,636 \$282,960 \$569,592 \$761,652 \$1,349,376 \$936,456 \$168,288 \$77,688 \$794,520 \$111,840	\$71,526 \$54,714 \$222,075 \$26,931 \$98,202 \$1,680,054 \$317,991 \$315,651 \$205,455 \$0 \$30,036 \$93,264 \$331,854 \$88,713 \$15,363 \$88,365 \$132,159 \$70,740 \$142,398 \$190,413 \$337,344 \$234,114 \$42,072 \$194,620 \$198,630 \$27,960	\$71,526 \$54,714 \$222,075 \$26,931 \$98,202 \$1,680,054 \$317,991 \$315,651 \$205,455 \$0 \$30,036 \$93,264 \$331,854 \$88,713 \$15,363 \$88,365 \$132,159 \$70,740 \$142,398 \$190,413 \$337,344 \$234,114 \$42,072 \$19,422 \$198,630 \$27,960	\$71,526 \$54,714 \$222,075 \$26,931 \$98,202 \$1,680,054 \$317,991 \$315,651 \$205,455 \$0 \$0 \$30,036 \$93,264 \$331,854 \$88,713 \$15,363 \$88,365 \$132,159 \$70,740 \$142,398 \$190,413 \$337,344 \$234,114 \$42,072 \$194,620 \$198,630 \$27,960	\$71,526 \$54,714 \$222,075 \$26,931 \$98,202 \$1,680,054 \$317,991 \$315,651 \$205,455 \$0 \$30,036 \$93,264 \$331,854 \$88,713 \$15,363 \$88,365 \$132,159 \$70,740 \$142,398 \$190,413 \$337,344 \$234,114 \$42,072 \$194,22 \$198,630 \$27,960
170206         SUGAR VALLEY TEL CO         \$254,126         \$239,520         \$259,188         \$64,797         \$64,497         \$28,497         \$28,497         \$28,497         \$28,497         \$28,497         \$28,497         \$28,497         \$28,497         \$28,497         \$28,497         \$28,497         \$28,497         \$28,497         \$28,497         \$28,497         \$28,497 </td <td>170145 170149 170151 170156 170161 170162 170165 170168 170170 170170 170177 170178 170177 170178 170179 170183 170189 170191 170192 170193 170194 170195 170196 170197 170196</td> <td>THE BENTLEYVILLE TEL FRONTIER-BREEZEWOOD BUFFALO VALLEY TEL FRONTIER-CANTON CITIZENS - KECKSBURG COMMONWEALTH TEL ENT THE CONESTOGA TEL DENVER &amp; EPHRATA FRONTIER-PA GTE NORTH INC PA CONTEL PA DBA GTE PA HICKORY TEL CO IRONTON TEL CO ALLTEL PENNSYLVANIA LACKAWAXEN TEL CO FRONTIER-LAKEWOOD LAUREL HIGHLAND TEL MAHANOY &amp; MAHANTONGO MARIANNA - SCENERY ARMSTRONG TEL CO-PA NORTH EASTERN PA TEL NORTH PENN TEL CO NORTH PITTSBURGH TEL FRONTIER-OSWAYO RIVR ARMSTRONG TEL NORTH PALMERTON TEL CO PENNSYLVANIA TEL CO PENNSYLVANIA TEL CO PENNSYLVANIA TEL CO PENNSYLVANIA TEL CO</td> <td>\$294,116 \$277,092 \$984,059 \$134,875 \$383,223 \$6,818,491 \$1,299,924 \$1,288,139 \$863,982 \$0 \$124,674 \$388,228 \$1,343,880 \$393,636 \$61,451 \$368,524 \$436,275 \$279,034 \$501,034 \$740,790 \$1,200,662 \$986,323 \$216,982 \$76,028 \$696,993 \$114,131 \$218,627</td> <td>\$284,652 \$253,704 \$846,420 \$113,904 \$396,144 \$6,652,200 \$1,259,088 \$1,249,824 \$792,972 \$0 \$125,472 \$338,964 \$1,313,976 \$318,864 \$55,584 \$361,524 \$520,698 \$263,148 \$531,492 \$699,828 \$1,176,300 \$926,976 \$203,556 \$74,976 \$747,276 \$107,820 \$217,392</td> <td>\$286,104 \$218,856 \$888,300 \$107,724 \$392,808 \$6,720,216 \$1,271,964 \$1,262,604 \$821,820 \$0 \$120,144 \$373,056 \$1,327,416 \$354,852 \$61,452 \$528,636 \$282,960 \$569,592 \$761,652 \$1,349,376 \$936,456 \$168,288 \$77,688 \$794,520 \$111,840 \$213,828</td> <td>\$71,526 \$54,714 \$222,075 \$26,931 \$98,202 \$1,680,054 \$317,991 \$315,651 \$205,455 \$0 \$30,036 \$93,264 \$331,854 \$88,713 \$15,363 \$88,365 \$132,159 \$70,740 \$142,398 \$190,413 \$337,344 \$234,114 \$42,072 \$19,422 \$198,630 \$27,960 \$53,457</td> <td>\$71,526 \$54,714 \$222,075 \$26,931 \$98,202 \$1,680,054 \$317,991 \$315,651 \$205,455 \$0 \$30,036 \$93,264 \$331,854 \$88,713 \$15,363 \$88,365 \$132,159 \$70,740 \$142,398 \$190,413 \$337,344 \$234,114 \$42,072 \$19,422 \$198,630 \$27,960 \$53,457</td> <td>\$71,526 \$54,714 \$222,075 \$26,931 \$98,202 \$1,680,054 \$317,991 \$315,651 \$205,455 \$0 \$0 \$30,036 \$93,264 \$331,854 \$88,713 \$15,363 \$88,365 \$132,159 \$70,740 \$142,398 \$190,413 \$337,344 \$234,114 \$42,072 \$19,422 \$19,422 \$19,422 \$19,426 \$27,960 \$53,457</td> <td>\$71,526 \$54,714 \$222,075 \$26,931 \$98,202 \$1,680,054 \$317,991 \$315,651 \$205,455 \$0 \$30,306 \$93,264 \$331,854 \$88,713 \$15,363 \$88,365 \$132,159 \$70,740 \$142,398 \$190,412 \$234,114 \$42,072 \$198,630 \$27,960 \$53,457</td>	170145 170149 170151 170156 170161 170162 170165 170168 170170 170170 170177 170178 170177 170178 170179 170183 170189 170191 170192 170193 170194 170195 170196 170197 170196	THE BENTLEYVILLE TEL FRONTIER-BREEZEWOOD BUFFALO VALLEY TEL FRONTIER-CANTON CITIZENS - KECKSBURG COMMONWEALTH TEL ENT THE CONESTOGA TEL DENVER & EPHRATA FRONTIER-PA GTE NORTH INC PA CONTEL PA DBA GTE PA HICKORY TEL CO IRONTON TEL CO ALLTEL PENNSYLVANIA LACKAWAXEN TEL CO FRONTIER-LAKEWOOD LAUREL HIGHLAND TEL MAHANOY & MAHANTONGO MARIANNA - SCENERY ARMSTRONG TEL CO-PA NORTH EASTERN PA TEL NORTH PENN TEL CO NORTH PITTSBURGH TEL FRONTIER-OSWAYO RIVR ARMSTRONG TEL NORTH PALMERTON TEL CO PENNSYLVANIA TEL CO PENNSYLVANIA TEL CO PENNSYLVANIA TEL CO PENNSYLVANIA TEL CO	\$294,116 \$277,092 \$984,059 \$134,875 \$383,223 \$6,818,491 \$1,299,924 \$1,288,139 \$863,982 \$0 \$124,674 \$388,228 \$1,343,880 \$393,636 \$61,451 \$368,524 \$436,275 \$279,034 \$501,034 \$740,790 \$1,200,662 \$986,323 \$216,982 \$76,028 \$696,993 \$114,131 \$218,627	\$284,652 \$253,704 \$846,420 \$113,904 \$396,144 \$6,652,200 \$1,259,088 \$1,249,824 \$792,972 \$0 \$125,472 \$338,964 \$1,313,976 \$318,864 \$55,584 \$361,524 \$520,698 \$263,148 \$531,492 \$699,828 \$1,176,300 \$926,976 \$203,556 \$74,976 \$747,276 \$107,820 \$217,392	\$286,104 \$218,856 \$888,300 \$107,724 \$392,808 \$6,720,216 \$1,271,964 \$1,262,604 \$821,820 \$0 \$120,144 \$373,056 \$1,327,416 \$354,852 \$61,452 \$528,636 \$282,960 \$569,592 \$761,652 \$1,349,376 \$936,456 \$168,288 \$77,688 \$794,520 \$111,840 \$213,828	\$71,526 \$54,714 \$222,075 \$26,931 \$98,202 \$1,680,054 \$317,991 \$315,651 \$205,455 \$0 \$30,036 \$93,264 \$331,854 \$88,713 \$15,363 \$88,365 \$132,159 \$70,740 \$142,398 \$190,413 \$337,344 \$234,114 \$42,072 \$19,422 \$198,630 \$27,960 \$53,457	\$71,526 \$54,714 \$222,075 \$26,931 \$98,202 \$1,680,054 \$317,991 \$315,651 \$205,455 \$0 \$30,036 \$93,264 \$331,854 \$88,713 \$15,363 \$88,365 \$132,159 \$70,740 \$142,398 \$190,413 \$337,344 \$234,114 \$42,072 \$19,422 \$198,630 \$27,960 \$53,457	\$71,526 \$54,714 \$222,075 \$26,931 \$98,202 \$1,680,054 \$317,991 \$315,651 \$205,455 \$0 \$0 \$30,036 \$93,264 \$331,854 \$88,713 \$15,363 \$88,365 \$132,159 \$70,740 \$142,398 \$190,413 \$337,344 \$234,114 \$42,072 \$19,422 \$19,422 \$19,422 \$19,426 \$27,960 \$53,457	\$71,526 \$54,714 \$222,075 \$26,931 \$98,202 \$1,680,054 \$317,991 \$315,651 \$205,455 \$0 \$30,306 \$93,264 \$331,854 \$88,713 \$15,363 \$88,365 \$132,159 \$70,740 \$142,398 \$190,412 \$234,114 \$42,072 \$198,630 \$27,960 \$53,457
170209         UTC OF PENNSYLVANIA         \$0         \$0         \$0         \$0         \$0         \$0           170210         VENUS TEL CORP         \$135,377         \$135,552         \$135,600         \$33,900         \$28,497	170145 170149 170151 170152 170156 170161 170162 170165 170169 170170 170171 170175 170176 170177 170178 170179 170183 170191 170191 170192 170193 170194 170195 170197 170196	THE BENTLEYVILLE TEL FRONTIER-BREEZEWOOD BUFFALO VALLEY TEL FRONTIER-CANTON CITIZENS - KECKSBURG COMMONWEALTH TEL ENT THE CONESTOGA TEL DENVER & EPHRATA FRONTIER-PA GTE NORTH INC PA CONTEL PA DBA GTE PA HICKORY TEL CO IRONTON TEL CO ALLTEL PENNSYLVANIA LACKAWAXEN TEL CO FRONTIER-LAKEWOOD LAUREL HIGHLAND TEL MAHANOY & MAHANTONGO MARIANNA - SCENERY ARMSTRONG TEL CO-PA NORTH PENN TEL CO NORTH PITTSBURGH TEL FRONTIER-OSWAYO RIVR ARMSTRONG TEL NORTH PALMERTON TEL CO PENNSYLVANIA TEL CO PENNSYLVANIA TEL CO PYMATUNING IND TEL GTE NORTH, INC PA	\$294,116 \$277,092 \$984,059 \$134,875 \$383,223 \$6,818,491 \$1,299,924 \$1,288,139 \$63,982 \$0 \$124,674 \$388,228 \$1,343,880 \$393,636 \$61,451 \$368,524 \$436,275 \$279,034 \$501,034 \$740,790 \$1,200,662 \$986,323 \$216,982 \$76,028 \$696,993 \$114,131 \$218,627 \$991,339	\$284,652 \$253,704 \$846,420 \$113,904 \$396,144 \$6,652,200 \$1,259,088 \$1,249,824 \$792,972 \$338,964 \$1,313,976 \$318,864 \$55,584 \$361,524 \$520,698 \$263,148 \$531,492 \$699,828 \$1,176,300 \$926,976 \$203,556 \$74,976 \$747,276 \$107,820 \$217,392 \$1,080,048	\$286,104 \$218,856 \$888,300 \$107,724 \$392,808 \$6,720,216 \$1,271,964 \$1,262,604 \$821,820 \$0 \$120,144 \$373,056 \$1,327,416 \$354,852 \$61,452 \$353,460 \$528,636 \$282,960 \$569,592 \$761,652 \$1,349,376 \$936,456 \$168,288 \$77,688 \$77,688 \$77,688 \$77,688 \$794,520 \$111,840 \$213,828 \$1,060,860	\$71,526 \$54,714 \$222,075 \$26,931 \$98,202 \$1,680,054 \$317,991 \$315,651 \$205,455 \$0 \$0 \$30,036 \$93,264 \$331,854 \$88,713 \$15,363 \$88,365 \$132,159 \$70,740 \$142,398 \$190,413 \$337,344 \$234,114 \$42,072 \$19,422 \$198,630 \$27,960 \$53,457 \$265,215	\$71,526 \$54,714 \$222,075 \$26,931 \$98,202 \$1,680,054 \$317,991 \$315,651 \$205,455 \$0 \$0 \$30,036 \$93,264 \$331,854 \$88,713 \$15,363 \$88,365 \$132,159 \$70,740 \$142,398 \$190,413 \$337,344 \$234,114 \$42,072 \$198,630 \$27,960 \$53,457 \$265,215	\$71,526 \$54,714 \$222,075 \$26,931 \$98,202 \$1,680,054 \$317,991 \$315,651 \$205,455 \$0 \$0 \$30,036 \$93,264 \$331,854 \$88,713 \$15,363 \$88,65 \$132,159 \$70,740 \$142,398 \$190,413 \$337,344 \$234,114 \$42,072 \$19,422 \$198,630 \$27,960 \$53,457 \$265,215	\$71,526 \$54,714 \$222,075 \$26,931 \$98,202 \$1,680,054 \$317,991 \$315,651 \$205,455 \$0 \$30,036 \$93,264 \$331,854 \$88,713 \$15,363 \$88,365 \$132,159 \$70,740 \$142,398 \$190,413 \$337,344 \$234,114 \$42,072 \$198,630 \$27,960 \$53,457 \$265,215
170209         UTC OF PENNSYLVANIA         \$0         \$33,900         \$33,900         \$33,900         \$33,900         \$33,900         \$33,900         \$33,900         \$33,900         \$33,900         \$33,900         \$33,900         \$33,900         \$33,900         \$28,497	170145 170149 170151 170152 170156 170161 170162 170165 170169 170170 170171 170175 170176 170177 170178 170179 170183 170191 170191 170192 170193 170194 170195 170197 170196	THE BENTLEYVILLE TEL FRONTIER-BREEZEWOOD BUFFALO VALLEY TEL FRONTIER-CANTON CITIZENS - KECKSBURG COMMONWEALTH TEL ENT THE CONESTOGA TEL DENVER & EPHRATA FRONTIER-PA GTE NORTH INC PA CONTEL PA DBA GTE PA HICKORY TEL CO IRONTON TEL CO ALLTEL PENNSYLVANIA LACKAWAXEN TEL CO FRONTIER-LAKEWOOD LAUREL HIGHLAND TEL MAHANOY & MAHANTONGO MARIANNA - SCENERY ARMSTRONG TEL CO-PA NORTH PENN TEL CO NORTH PITTSBURGH TEL FRONTIER-OSWAYO RIVR ARMSTRONG TEL NORTH PALMERTON TEL CO PENNSYLVANIA TEL CO PENNSYLVANIA TEL CO PYMATUNING IND TEL GTE NORTH, INC PA	\$294,116 \$277,092 \$984,059 \$134,875 \$383,223 \$6,818,491 \$1,299,924 \$1,288,139 \$63,982 \$0 \$124,674 \$388,228 \$1,343,880 \$393,636 \$61,451 \$368,524 \$436,275 \$279,034 \$501,034 \$740,790 \$1,200,662 \$986,323 \$216,982 \$76,028 \$696,993 \$114,131 \$218,627 \$991,339	\$284,652 \$253,704 \$846,420 \$113,904 \$396,144 \$6,652,200 \$1,259,088 \$1,249,824 \$792,972 \$338,964 \$1,313,976 \$318,864 \$55,584 \$361,524 \$520,698 \$263,148 \$531,492 \$699,828 \$1,176,300 \$926,976 \$203,556 \$74,976 \$747,276 \$107,820 \$217,392 \$1,080,048	\$286,104 \$218,856 \$888,300 \$107,724 \$392,808 \$6,720,216 \$1,271,964 \$1,262,604 \$821,820 \$0 \$120,144 \$373,056 \$1,327,416 \$354,852 \$61,452 \$353,460 \$528,636 \$282,960 \$569,592 \$761,652 \$1,349,376 \$936,456 \$168,288 \$77,688 \$77,688 \$77,688 \$77,688 \$794,520 \$111,840 \$213,828 \$1,060,860	\$71,526 \$54,714 \$222,075 \$26,931 \$98,202 \$1,680,054 \$317,991 \$315,651 \$205,455 \$0 \$0 \$30,036 \$93,264 \$331,854 \$88,713 \$15,363 \$88,365 \$132,159 \$70,740 \$142,398 \$190,413 \$337,344 \$234,114 \$42,072 \$19,422 \$198,630 \$27,960 \$53,457 \$265,215	\$71,526 \$54,714 \$222,075 \$26,931 \$98,202 \$1,680,054 \$317,991 \$315,651 \$205,455 \$0 \$0 \$30,036 \$93,264 \$331,854 \$88,713 \$15,363 \$88,365 \$132,159 \$70,740 \$142,398 \$190,413 \$337,344 \$234,114 \$42,072 \$198,630 \$27,960 \$53,457 \$265,215	\$71,526 \$54,714 \$222,075 \$26,931 \$98,202 \$1,680,054 \$317,991 \$315,651 \$205,455 \$0 \$0 \$30,036 \$93,264 \$331,854 \$88,713 \$15,363 \$88,65 \$132,159 \$70,740 \$142,398 \$190,413 \$337,344 \$234,114 \$42,072 \$19,422 \$198,630 \$27,960 \$53,457 \$265,215	\$71,526 \$54,714 \$222,075 \$26,931 \$98,202 \$1,680,054 \$317,991 \$315,651 \$205,455 \$0 \$30,036 \$93,264 \$331,854 \$88,713 \$15,363 \$88,365 \$132,159 \$70,740 \$142,398 \$190,413 \$337,344 \$234,114 \$42,072 \$198,630 \$27,960 \$53,457 \$265,215
170210         VENUS TEL CORP         \$135,377         \$135,552         \$135,600         \$33,900         \$33,900         \$33,900         \$33,900         \$33,900         \$33,900         \$33,900         \$33,900         \$33,900         \$33,900         \$33,900         \$33,900         \$33,900         \$33,900         \$33,900         \$33,900         \$33,900         \$33,900         \$28,497	170145 170149 170151 170152 170156 170161 170162 170165 170168 170170 170171 170175 170176 170177 170178 170179 170183 170192 170193 170194 170195 170196 170197 170200 170200 170201	THE BENTLEYVILLE TEL FRONTIER-BREEZEWOOD BUFFALO VALLEY TEL FRONTIER-CANTON CITIZENS - KECKSBURG COMMONWEALTH TEL ENT THE CONESTOGA TEL DENVER & EPHRATA FRONTIER-PA GTE NORTH INC PA CONTEL PA DBA GTE PA HICKORY TEL CO IRONTON TEL CO ALLTEL PENNSYLVANIA LACKAWAXEN TEL CO FRONTIER-LAKEWOOD LAUREL HIGHLAND TEL MAHANOY & MAHANTONGO MARIANNA - SCENERY ARMSTRONG TEL CO-PA NORTH PENN TEL CO NORTH PITTSBURGH TEL FRONTIER-OSWAYO RIVR ARMSTRONG TEL NORTH PALMERTON TEL CO PENNSYLVANIA TEL CO PENNSYLVANIA TEL CO PYMATUNING IND TEL GTE NORTH, INC PA SOUTH CANAAN TEL CO	\$294,116 \$277,092 \$984,059 \$134,875 \$383,223 \$6,818,491 \$1,299,924 \$1,288,139 \$863,982 \$0 \$0 \$124,674 \$388,228 \$1,343,880 \$393,636 \$61,451 \$368,524 \$436,275 \$279,034 \$740,790 \$1,200,662 \$986,323 \$216,982 \$76,028 \$696,993 \$114,131 \$218,627 \$991,339 \$310,422	\$284,652 \$253,704 \$846,420 \$113,904 \$396,144 \$6,652,200 \$1,259,088 \$1,249,824 \$792,972 \$0 \$0 \$125,472 \$338,964 \$1,313,976 \$318,864 \$55,584 \$361,524 \$520,698 \$263,148 \$531,492 \$699,828 \$1,176,300 \$926,976 \$203,556 \$74,976 \$747,276 \$107,820 \$217,392 \$1,080,048 \$328,812	\$286,104 \$218,856 \$888,300 \$107,724 \$392,808 \$6,720,216 \$1,271,964 \$1,262,604 \$821,820 \$0 \$120,144 \$373,056 \$1,327,416 \$354,852 \$61,452 \$353,460 \$528,636 \$282,960 \$569,592 \$761,652 \$1,349,376 \$936,456 \$168,288 \$77,688 \$77,688 \$794,520 \$111,840 \$213,828 \$1,060,860 \$289,656	\$71,526 \$54,714 \$222,075 \$26,931 \$98,202 \$1,680,054 \$317,991 \$315,651 \$205,455 \$0 \$0 \$30,036 \$93,264 \$331,854 \$88,713 \$15,363 \$88,365 \$132,159 \$70,740 \$142,398 \$190,413 \$337,344 \$234,114 \$42,072 \$19,422 \$198,630 \$27,960 \$53,457 \$265,215 \$72,414	\$71,526 \$54,714 \$222,075 \$26,931 \$98,202 \$1,680,054 \$317,991 \$315,651 \$205,455 \$0 \$0 \$30,036 \$93,264 \$331,854 \$88,713 \$15,363 \$88,365 \$132,159 \$70,740 \$142,398 \$190,413 \$337,344 \$234,114 \$42,072 \$19,422 \$198,630 \$27,960 \$53,457 \$265,215 \$72,414	\$71,526 \$54,714 \$222,075 \$26,931 \$98,202 \$1,680,054 \$317,991 \$315,651 \$205,455 \$0 \$0 \$30,036 \$93,264 \$331,854 \$88,713 \$15,363 \$88,365 \$132,159 \$70,740 \$142,398 \$190,413 \$337,344 \$234,114 \$42,072 \$19,422 \$198,630 \$27,960 \$53,457 \$265,215 \$72,414	\$71,526 \$54,714 \$222,075 \$26,931 \$98,202 \$1,680,054 \$317,991 \$315,651 \$205,455 \$0 \$0 \$30,036 \$93,264 \$331,854 \$88,713 \$15,363 \$88,365 \$132,159 \$70,740 \$142,398 \$190,413 \$337,344 \$234,114 \$42,072 \$19,422 \$198,630 \$27,960 \$53,457 \$265,215
170215         YUKON - WALTZ TEL CO         \$111,040         \$112,920         \$113,988         \$28,497<	170145 170149 170152 170156 170161 170162 170168 170168 170170 170177 170177 170177 170178 170179 170183 170189 170191 170192 170193 170194 170195 170197 170196 170197 170200 170204 170204	THE BENTLEYVILLE TEL FRONTIER-BREZEWOOD BUFFALO VALLEY TEL FRONTIER-CANTON CITIZENS - KECKSBURG COMMONWEALTH TEL ENT THE CONESTOGA TEL DENVER & EPHRATA FRONTIER-PA GTE NORTH INC PA CONTEL PA DBA GTE PA HICKORY TEL CO IRONTON TEL CO ALLTEL PENNSYLVANIA LACKAWAXEN TEL CO FRONTIER-LAKEWOOD LAUREL HIGHLAND TEL MAHANOY & MAHANTONGO MARIANNA - SCENERY ARMSTRONG TEL CO-PA NORTH EASTERN PA TEL NORTH PENN TEL CO NORTH PITTSBURGH TEL FRONTIER-OSWAYO RIVR ARMSTRONG TEL NORTH PALMERTON TEL CO PENNSYLVANIA TEL CO PYMATUNING IND TEL GO SUGAR VALLEY TEL CO SUGAR VALLEY TEL CO	\$294,116 \$277,092 \$984,059 \$134,875 \$383,223 \$6,818,491 \$1,298,139 \$863,982 \$0 \$124,674 \$388,228 \$1,343,880 \$393,636 \$61,451 \$368,524 \$436,275 \$279,034 \$501,034 \$740,790 \$1,200,662 \$986,323 \$216,982 \$76,028 \$696,993 \$114,131 \$218,627 \$991,339 \$310,422 \$254,126	\$284,652 \$253,704 \$846,420 \$113,904 \$396,144 \$6,652,200 \$1,259,088 \$1,249,824 \$792,972 \$0 \$0 \$125,472 \$338,964 \$1,313,976 \$318,864 \$55,584 \$361,524 \$520,698 \$263,148 \$531,492 \$699,828 \$1,176,300 \$926,976 \$203,556 \$74,976 \$747,276 \$107,820 \$217,392 \$1,080,048 \$328,812 \$239,520	\$286,104 \$218,856 \$888,300 \$107,724 \$392,808 \$6,720,216 \$1,271,964 \$1,262,604 \$821,820 \$0 \$120,144 \$373,056 \$1,327,416 \$354,852 \$61,452 \$353,460 \$528,960 \$569,592 \$761,652 \$1,349,376 \$936,456 \$168,288 \$77,688 \$774,520 \$111,840 \$213,828 \$1,060,866 \$289,656 \$259,188	\$71,526 \$54,714 \$222,075 \$26,931 \$98,202 \$1,680,054 \$317,991 \$315,651 \$205,455 \$0 \$30,036 \$93,264 \$331,854 \$88,713 \$15,363 \$88,365 \$132,159 \$70,740 \$142,398 \$190,413 \$337,344 \$234,114 \$42,072 \$194,630 \$27,960 \$53,457 \$265,215 \$72,414	\$71,526 \$54,714 \$222,075 \$26,931 \$98,202 \$1,680,054 \$317,991 \$315,651 \$205,455 \$0 \$30,036 \$93,264 \$331,854 \$88,713 \$15,363 \$88,365 \$132,159 \$70,740 \$142,398 \$190,413 \$337,344 \$234,114 \$42,072 \$194,630 \$27,960 \$53,457 \$265,215 \$72,414 \$64,797	\$71,526 \$54,714 \$222,075 \$26,931 \$98,202 \$1,680,054 \$317,991 \$315,651 \$205,455 \$0 \$30,036 \$93,264 \$331,854 \$88,713 \$15,363 \$88,365 \$132,159 \$70,740 \$142,398 \$190,413 \$337,344 \$234,114 \$42,072 \$19,422 \$198,630 \$27,960 \$53,457 \$265,215 \$72,414	\$71,526 \$54,714 \$222,075 \$26,931 \$98,202 \$1,680,054 \$317,991 \$315,651 \$205,455 \$0 \$30,036 \$93,264 \$331,854 \$88,713 \$15,363 \$88,365 \$132,159 \$70,740 \$142,398 \$190,413 \$337,344 \$234,114 \$42,072 \$194,620 \$27,960 \$53,457 \$265,215 \$72,414
170277         WEST SIDE TEL CO-PA         \$33,441         \$26,640         \$27,072         \$6,768         \$6,768         \$6,768         \$6,768           175000         BELL OF PENNSYLVANIA         \$0         \$0         \$0         \$0         \$0         \$0           TOTAL         PUERTO RICO         \$142,676,084         \$133,819,320         \$143,591,433         \$34,446,135         \$34,514,730         \$37,315,284         \$37,315,284           633200         P R T C - CENTRAL         \$39,578,749         \$34,705,752         \$37,063,779         \$8,890,617         \$8,459,442         \$9,856,860         \$9,856,860           633201         PUERTO RICO TEL CO         \$103,097,335         \$98,578,032         \$103,976,094         \$25,089,603         \$25,510,797         \$26,687,847         \$26,687,847	170145 170149 170151 170152 170156 170161 170162 170165 170169 170170 170171 170175 170176 170177 170178 170178 170183 170189 170191 170192 170193 170194 170195 170196 170197 170200 170201 170206 170206	THE BENTLEYVILLE TEL FRONTIER-BREZEWOOD BUFFALO VALLEY TEL FRONTIER-CANTON CITIZENS - KECKSBURG COMMONWEALTH TEL ENT THE CONESTOGA TEL DENVER & EPHRATA FRONTIER-PA GTE NORTH INC PA CONTEL PA DBA GTE PA HICKORY TEL CO IRONTON TEL CO ALLTEL PENNSYLVANIA LACKAWAXEN TEL CO FRONTIER-LAKEWOOD LAUREL HIGHLAND TEL MAHANOY & MAHANTONGO MARIANNA - SCENERY ARMSTRONG TEL CO-PA NORTH EASTERN PA TEL NORTH PENN TEL CO NORTH PITTSBURGH TEL FRONTIER-OSWAYO RIVR ARMSTRONG TEL NORTH PALMERTON TEL CO PENNSYLVANIA TEL CO PENNSYLVANIA TEL CO POPMATUNING IND TEL GTE NORTH, INC PA SOUTH CANAAN TEL CO SUGAR VALLEY TEL CO UTC OF PENNSYLVANIA	\$294,116 \$277,092 \$984,059 \$134,875 \$383,223 \$6,818,491 \$1,299,924 \$1,288,139 \$863,982 \$0 \$124,674 \$388,228 \$1,343,880 \$393,636 \$61,451 \$368,524 \$436,275 \$279,034 \$501,034 \$740,790 \$1,200,662 \$986,323 \$216,982 \$76,028 \$696,993 \$114,131 \$218,627 \$991,339 \$310,422 \$254,126	\$284,652 \$253,704 \$846,420 \$113,904 \$396,144 \$6,652,200 \$1,259,088 \$1,249,824 \$792,972 \$0 \$125,472 \$338,964 \$1,313,976 \$318,864 \$55,584 \$561,524 \$520,698 \$263,148 \$531,492 \$699,828 \$1,176,300 \$926,976 \$203,556 \$74,976 \$747,276 \$107,820 \$217,392 \$1,080,048 \$328,811 \$239,520 \$0	\$286,104 \$218,856 \$888,300 \$107,724 \$392,808 \$6,720,216 \$1,271,964 \$1,262,604 \$821,820 \$0 \$120,144 \$373,056 \$1,327,416 \$354,852 \$61,452 \$353,460 \$528,2960 \$569,592 \$761,652 \$1,349,376 \$936,456 \$168,288 \$77,488 \$794,520 \$111,840 \$213,828 \$1,060,860 \$289,656 \$2259,188	\$71,526 \$54,714 \$222,075 \$26,931 \$98,202 \$1,680,054 \$317,991 \$315,651 \$205,455 \$0 \$30,036 \$93,264 \$331,854 \$88,713 \$15,363 \$88,365 \$132,159 \$70,740 \$142,398 \$190,413 \$337,344 \$234,114 \$42,072 \$19,422 \$198,630 \$23,264 \$31,21,59 \$70,740 \$142,398 \$190,413 \$337,344 \$234,114 \$42,072 \$19,422 \$198,630 \$27,960 \$53,457 \$265,215 \$72,414 \$64,797 \$0	\$71,526 \$54,714 \$222,075 \$26,931 \$98,202 \$1,680,054 \$317,991 \$315,651 \$205,455 \$0 \$30,036 \$93,264 \$331,854 \$88,713 \$15,363 \$88,365 \$132,159 \$70,740 \$142,398 \$190,413 \$337,344 \$234,114 \$42,072 \$19,422 \$198,630 \$27,960 \$53,457 \$265,215 \$72,414 \$64,797	\$71,526 \$54,714 \$222,075 \$26,931 \$98,202 \$1,680,054 \$317,991 \$315,651 \$205,455 \$0 \$30,036 \$93,264 \$331,854 \$88,713 \$15,363 \$88,365 \$132,159 \$70,740 \$142,398 \$190,413 \$337,344 \$234,114 \$42,072 \$19,422 \$198,630 \$23,640 \$23,640 \$23,640 \$23,640 \$23,640 \$23,640 \$23,640 \$23,640 \$23,640 \$23,640 \$23,640 \$23,640 \$23,640 \$24,6	\$71,526 \$54,714 \$222,075 \$26,931 \$317,991 \$315,651 \$205,455 \$0 \$30,036 \$93,264 \$331,854 \$88,713 \$15,363 \$88,365 \$132,159 \$70,740 \$142,398 \$190,413 \$337,344 \$234,114 \$42,072 \$19,422 \$198,630 \$53,457 \$265,215 \$72,414 \$64,797
175000         BELL OF PENNSYLVANIA         \$0         \$0         \$0         \$0         \$0         \$0           TOTAL         PUERTO RICO         \$142,676,084         \$133,819,320         \$143,591,433         \$34,446,135         \$34,514,730         \$37,315,284         \$37,315,284           633200         P R T C - CENTRAL         \$39,578,749         \$34,705,752         \$37,063,779         \$8,890,617         \$8,459,442         \$9,856,860         \$9,856,860           633201         PUERTO RICO TEL CO         \$103,097,335         \$99,578,032         \$103,976,094         \$25,089,603         \$25,510,797         \$26,687,847         \$26,687,847	170145 170149 170151 170152 170156 170161 170162 170165 170169 170170 170171 170175 170176 170177 170178 170179 170183 170189 170191 170192 170193 170194 170195 170196 170197 170200 170201 170209 170209 170209	THE BENTLEYVILLE TEL FRONTIER-BREEZEWOOD BUFFALO VALLEY TEL FRONTIER-CANTON CITIZENS - KECKSBURG COMMONWEALTH TEL ENT THE CONESTOGA TEL DENVER & EPHRATA FRONTIER-PA GTE NORTH INC PA CONTEL PA DBA GTE PA HICKORY TEL CO IRONTON TEL CO ALLTEL PENNSYLVANIA LACKAWAXEN TEL CO FRONTIER-LAKEWOOD LAUREL HIGHLAND TEL MAHANOY & MAHANTONGO MARIANNA - SCENERY ARMSTRONG TEL CO-PA NORTH PENN TEL CO NORTH PENN TEL CO NORTH PITTSBURGH TEL FRONTIER-OSWAYO RIVR ARMSTRONG TEL NORTH PALMERTON TEL CO PENNSYLVANIA TEL CO PENNSYLVANIA TEL CO SUGAR VALLEY TEL CO UTC OF PENNSYLVANIA VENUS TEL CO	\$294,116 \$277,092 \$984,059 \$134,875 \$383,223 \$6,818,491 \$1,299,924 \$1,288,139 \$863,982 \$0 \$124,674 \$388,228 \$1,343,880 \$393,636 \$61,451 \$368,524 \$436,275 \$279,034 \$501,034 \$740,790 \$1,200,662 \$986,323 \$216,982 \$76,028 \$696,993 \$114,131 \$218,627 \$991,339 \$110,422 \$254,126 \$0 \$0 \$135,377	\$284,652 \$253,704 \$846,420 \$113,904 \$396,144 \$6,652,200 \$1,259,088 \$1,249,824 \$792,972 \$0 \$125,472 \$338,964 \$1,313,976 \$318,864 \$55,584 \$361,524 \$520,698 \$263,148 \$531,492 \$699,828 \$1,176,300 \$926,976 \$203,556 \$74,976 \$747,276 \$107,820 \$217,392 \$1,080,048 \$328,812 \$239,520 \$0 \$135,552	\$286,104 \$218,856 \$888,300 \$107,724 \$392,808 \$6,720,216 \$1,271,964 \$1,262,604 \$821,820 \$0 \$120,144 \$373,056 \$1,327,416 \$354,852 \$61,452 \$528,636 \$282,960 \$569,592 \$761,652 \$1,349,376 \$936,456 \$168,288 \$776,688 \$776,688 \$776,688 \$776,688 \$776,688 \$776,688 \$776,688 \$776,688 \$776,688 \$776,688 \$784,520 \$1111,840 \$213,828 \$1,060,860 \$289,656 \$259,188 \$0 \$135,600	\$71,526 \$54,714 \$222,075 \$26,931 \$98,202 \$1,680,054 \$317,991 \$315,651 \$205,455 \$0 \$30,036 \$93,264 \$331,854 \$88,713 \$15,363 \$88,365 \$132,159 \$70,740 \$142,398 \$190,413 \$337,344 \$234,114 \$42,072 \$19,422 \$198,630 \$27,960 \$53,457 \$265,215 \$72,414 \$64,797	\$71,526 \$54,714 \$222,075 \$26,931 \$98,202 \$1,680,054 \$317,991 \$315,651 \$205,455 \$0 \$30,036 \$93,264 \$331,854 \$88,713 \$15,363 \$88,365 \$132,159 \$70,740 \$142,398 \$190,413 \$337,344 \$234,114 \$42,072 \$19,422 \$198,630 \$27,960 \$53,457 \$265,215 \$72,414 \$64,797 \$9	\$71,526 \$54,714 \$222,075 \$26,931 \$98,202 \$1,680,054 \$317,991 \$315,651 \$205,455 \$0 \$0 \$30,036 \$93,264 \$331,854 \$88,713 \$15,363 \$88,365 \$132,159 \$70,740 \$142,398 \$190,413 \$337,344 \$234,114 \$42,072 \$19,422 \$19,422 \$19,422 \$19,422 \$19,425 \$19	\$71,526 \$54,714 \$222,075 \$26,931 \$98,202 \$1,680,054 \$317,991 \$315,651 \$205,455 \$0 \$30,036 \$93,264 \$331,854 \$88,713 \$15,363 \$88,365 \$132,159 \$70,740 \$142,398 \$190,413 \$337,344 \$234,114 \$42,072 \$19,422 \$198,630 \$7,690 \$53,457 \$265,215 \$72,414 \$64,797 \$0 \$33,900
TOTAL PUERTO RICO \$142,676,084 \$133,819,320 \$143,591,433 \$34,446,135 \$34,514,730 \$37,315,284 \$37,315,284 633200 PR T C - CENTRAL \$39,578,749 \$34,705,752 \$37,063,779 \$8,890,617 \$8,459,442 \$9,856,860 \$9,856,860 633201 PUERTO RICO TEL CO \$103,097,335 \$98,578,032 \$103,976,094 \$25,089,603 \$25,510,797 \$26,687,847 \$26,687,847	170145 170149 170151 170152 170156 170161 170162 170165 170169 170170 170171 170175 170176 170177 170178 170179 170183 170191 170192 170193 170194 170195 170196 170197 170200 170201 170204 170209 170210 170210	THE BENTLEYVILLE TEL FRONTIER-BREEZEWOOD BUFFALO VALLEY TEL FRONTIER-CANTON CITIZENS - KECKSBURG COMMONWEALTH TEL ENT THE CONESTOGA TEL DENVER & EPHRATA FRONTIER-PA GTE NORTH INC PA CONTEL PA DBA GTE PA HICKORY TEL CO IRONTON TEL CO IRONTON TEL CO FRONTIER-LAKEWOOD LAUREL HIGHLAND TEL MAHANOY & MAHANTONGO MARIANNA - SCENERY ARMSTRONG TEL CO-PA NORTH PENN TEL CO NORTH PITTSBURGH TEL FRONTIER-OSWAYO RIVR ARMSTRONG TEL NORTH PALMERTON TEL CO PENNSYLVANIA TEL CO PENNSYLVANIA TEL CO PENNSYLVANIA TEL CO OPENNSYLVANIA TEL CO OPENSYLVANIA TEL CO OPENSYLVANIA TEL CO OPENSYLVANIA TEL CO OPENSYLVANIA TEL CO OSUGAR VALLEY TEL CO UTC OF PENNSYLVANIA VENUS TEL COPP YUKON - WALTZ TEL CO	\$294,116 \$277,092 \$984,059 \$134,875 \$383,223 \$6,818,491 \$1,299,924 \$1,288,139 \$63,982 \$0 \$124,674 \$388,228 \$1,343,880 \$393,636 \$61,451 \$368,524 \$436,275 \$279,034 \$501,034 \$740,790 \$1,200,662 \$986,323 \$216,982 \$76,028 \$696,993 \$114,131 \$218,627 \$991,339 \$310,422 \$254,126 \$0 \$135,377 \$111,040	\$284,652 \$253,704 \$846,420 \$113,904 \$396,144 \$6,652,200 \$1,259,088 \$1,249,824 \$792,972 \$338,964 \$1,313,976 \$318,864 \$55,584 \$361,524 \$520,698 \$263,148 \$531,492 \$699,828 \$1,176,300 \$926,976 \$203,556 \$74,976 \$747,276 \$107,820 \$217,392 \$1,080,048 \$328,812 \$239,520 \$0 \$135,552 \$112,920	\$286,104 \$218,856 \$888,300 \$107,724 \$392,808 \$6,720,216 \$1,271,964 \$1,262,604 \$821,820 \$0 \$120,144 \$373,056 \$1,327,416 \$354,852 \$61,452 \$353,460 \$5282,960 \$569,592 \$761,652 \$1,349,376 \$936,456 \$168,288 \$77,688 \$794,520 \$111,840 \$213,828 \$1,060,860 \$289,656 \$259,188 \$9 \$135,600 \$113,988	\$71,526 \$54,714 \$222,075 \$26,931 \$98,202 \$1,680,054 \$317,991 \$315,651 \$205,455 \$0 \$0 \$30,036 \$93,264 \$331,854 \$88,713 \$15,363 \$88,365 \$132,159 \$70,740 \$142,398 \$190,413 \$337,344 \$234,114 \$42,072 \$19,422 \$198,630 \$27,960 \$53,457 \$265,215 \$72,414 \$64,797 \$0 \$33,900 \$33,900 \$28,497	\$71,526 \$54,714 \$222,075 \$26,931 \$98,202 \$1,680,054 \$317,991 \$315,651 \$205,455 \$0 \$0 \$30,036 \$93,264 \$331,854 \$88,713 \$15,363 \$88,365 \$132,159 \$70,740 \$142,398 \$190,413 \$337,344 \$234,114 \$42,072 \$19,422 \$198,630 \$27,960 \$53,457 \$265,215 \$72,414 \$64,797 \$0 \$33,900 \$33,900 \$28,497	\$71,526 \$54,714 \$222,075 \$26,931 \$98,202 \$1,680,054 \$317,991 \$315,651 \$205,455 \$0 \$0 \$30,036 \$93,264 \$331,854 \$88,713 \$15,363 \$88,365 \$132,159 \$70,740 \$142,398 \$190,413 \$337,344 \$234,114 \$42,072 \$19,422 \$198,630 \$27,960 \$53,457 \$265,215 \$72,414 \$64,797 \$0 \$33,900 \$33,900 \$28,497	\$71,526 \$54,714 \$222,075 \$26,931 \$98,202 \$1,680,054 \$317,991 \$315,651 \$205,455 \$0 \$0 \$30,036 \$93,264 \$331,854 \$88,713 \$15,363 \$88,365 \$132,159 \$70,740 \$142,398 \$190,413 \$337,344 \$234,114 \$42,072 \$198,630 \$27,960 \$53,457 \$265,215 \$72,414 \$64,797 \$0 \$33,900 \$28,497
633200 PRTC-CENTRAL \$39,578,749 \$34,705,752 \$37,063,779 \$8,890,617 \$8,459,442 \$9,856,860 \$9,856,860 633201 PUERTO RICO TEL CO \$103,097,335 \$98,578,032 \$103,976,094 \$25,089,603 \$25,510,797 \$26,687,847 \$26,687,847	170145 170149 170151 170152 170156 170161 170162 170165 170168 170169 170170 170171 170175 170178 170179 170183 170192 170193 170194 170195 170196 170197 170200 170201 170204 170209 170210 170215 170215	THE BENTLEYVILLE TEL FRONTIER-BREEZEWOOD BUFFALO VALLEY TEL FRONTIER-CANTON CITIZENS - KECKSBURG COMMONWEALTH TEL ENT THE CONESTOGA TEL DENVER & EPHRATA FRONTIER-PA GTE NORTH INC PA CONTEL PA DBA GTE PA HICKORY TEL CO IRONTON TEL CO ALLTEL PENNSYLVANIA LACKAWAXEN TEL CO FRONTIER-LAKEWOOD LAUREL HIGHLAND TEL MAHANOY & MAHANTONGO MARIANNA - SCENERY ARMSTRONG TEL CO-PA NORTH PENN TEL CO NORTH PITTSBURGH TEL FRONTIER-OSWAYO RIVR ARMSTRONG TEL NORTH PALMERTON TEL CO PENNSYLVANIA TEL CO PENNSYLVANIA TEL CO SUGAR VALLEY TEL CO UTC OF PENNSYLVANIA VENUS TEL COPP YUKON - WALTZ TEL CO WEST SIDE TEL CO-PA	\$294,116 \$277,092 \$984,059 \$134,875 \$383,223 \$6,818,491 \$1,298,139 \$863,982 \$0 \$124,674 \$388,228 \$1,343,880 \$393,636 \$61,451 \$368,524 \$436,275 \$279,034 \$501,034 \$740,790 \$1,200,662 \$986,323 \$216,982 \$76,028 \$696,993 \$114,131 \$218,627 \$991,339 \$310,422 \$254,126 \$0 \$135,377 \$111,040 \$33,441	\$284,652 \$253,704 \$846,420 \$113,904 \$396,144 \$6,652,200 \$1,259,088 \$1,249,824 \$792,972 \$338,964 \$1,313,976 \$318,864 \$55,584 \$361,524 \$520,698 \$263,148 \$531,492 \$699,828 \$1,176,300 \$926,976 \$203,556 \$74,976 \$107,820 \$217,392 \$1,080,048 \$328,812 \$239,520 \$0 \$135,552 \$112,920 \$26,640	\$286,104 \$218,856 \$888,300 \$107,724 \$392,808 \$6,720,216 \$1,271,964 \$1,262,604 \$821,820 \$0 \$120,144 \$373,056 \$1,327,416 \$354,852 \$61,452 \$353,460 \$528,960 \$569,592 \$761,652 \$1,349,376 \$936,456 \$168,288 \$77,688 \$77,688 \$77,688 \$77,688 \$77,688 \$794,520 \$111,840 \$213,828 \$1,060,860 \$289,656 \$259,188 \$0 \$135,600 \$113,988 \$27,072	\$71,526 \$54,714 \$222,075 \$26,931 \$98,202 \$1,680,054 \$317,991 \$315,651 \$205,455 \$0 \$30,036 \$93,264 \$331,854 \$88,713 \$15,363 \$88,365 \$132,159 \$70,740 \$142,398 \$190,413 \$337,344 \$234,114 \$42,072 \$198,630 \$27,960 \$53,457 \$265,215 \$72,414 \$64,797 \$33,900 \$33,900 \$28,497 \$6,768	\$71,526 \$54,714 \$222,075 \$26,931 \$98,202 \$1,680,054 \$317,991 \$315,651 \$205,455 \$0 \$30,036 \$93,264 \$331,854 \$88,713 \$15,363 \$88,365 \$132,159 \$70,740 \$142,398 \$190,413 \$337,344 \$234,114 \$42,072 \$198,630 \$27,960 \$53,457 \$265,215 \$72,414 \$64,797 \$33,900 \$28,497 \$6,768	\$71,526 \$54,714 \$222,075 \$26,931 \$98,202 \$1,680,054 \$317,991 \$315,651 \$205,455 \$0 \$0 \$30,036 \$93,264 \$331,854 \$88,713 \$15,363 \$88,365 \$132,159 \$70,740 \$142,398 \$190,413 \$337,344 \$234,114 \$42,072 \$194,630 \$27,960 \$53,457 \$265,215 \$72,414 \$64,797 \$0 \$33,900 \$33,900 \$28,497 \$6,768	\$71,526 \$54,714 \$222,075 \$26,931 \$98,202 \$1,680,054 \$317,991 \$315,651 \$205,455 \$0 \$30,036 \$93,264 \$331,854 \$88,713 \$15,363 \$88,365 \$132,159 \$70,740 \$142,398 \$190,413 \$337,344 \$234,114 \$42,072 \$198,630 \$27,960 \$53,457 \$265,215 \$72,414 \$64,797 \$33,900 \$28,497 \$6,768
633200 PRTC-CENTRAL \$39,578,749 \$34,705,752 \$37,063,779 \$8,890,617 \$8,459,442 \$9,856,860 \$9,856,860 633201 PUERTO RICO TEL CO \$103,097,335 \$98,578,032 \$103,976,094 \$25,089,603 \$25,510,797 \$26,687,847 \$26,687,847	170145 170149 170151 170152 170156 170161 170162 170165 170168 170169 170170 170171 170175 170178 170179 170183 170192 170193 170194 170195 170196 170197 170200 170201 170204 170209 170210 170215 170215	THE BENTLEYVILLE TEL FRONTIER-BREEZEWOOD BUFFALO VALLEY TEL FRONTIER-CANTON CITIZENS - KECKSBURG COMMONWEALTH TEL ENT THE CONESTOGA TEL DENVER & EPHRATA FRONTIER-PA GTE NORTH INC PA CONTEL PA DBA GTE PA HICKORY TEL CO IRONTON TEL CO ALLTEL PENNSYLVANIA LACKAWAXEN TEL CO FRONTIER-LAKEWOOD LAUREL HIGHLAND TEL MAHANOY & MAHANTONGO MARIANNA - SCENERY ARMSTRONG TEL CO-PA NORTH PENN TEL CO NORTH PITTSBURGH TEL FRONTIER-OSWAYO RIVR ARMSTRONG TEL NORTH PALMERTON TEL CO PENNSYLVANIA TEL CO PENNSYLVANIA TEL CO SUGAR VALLEY TEL CO UTC OF PENNSYLVANIA VENUS TEL COPP YUKON - WALTZ TEL CO WEST SIDE TEL CO-PA	\$294,116 \$277,092 \$984,059 \$134,875 \$383,223 \$6,818,491 \$1,298,139 \$863,982 \$0 \$124,674 \$388,228 \$1,343,880 \$393,636 \$61,451 \$368,524 \$436,275 \$279,034 \$501,034 \$740,790 \$1,200,662 \$986,323 \$216,982 \$76,028 \$696,993 \$114,131 \$218,627 \$991,339 \$310,422 \$254,126 \$0 \$135,377 \$111,040 \$33,441	\$284,652 \$253,704 \$846,420 \$113,904 \$396,144 \$6,652,200 \$1,259,088 \$1,249,824 \$792,972 \$338,964 \$1,313,976 \$318,864 \$55,584 \$361,524 \$520,698 \$263,148 \$531,492 \$699,828 \$1,176,300 \$926,976 \$203,556 \$74,976 \$107,820 \$217,392 \$1,080,048 \$328,812 \$239,520 \$0 \$135,552 \$112,920 \$26,640	\$286,104 \$218,856 \$888,300 \$107,724 \$392,808 \$6,720,216 \$1,271,964 \$1,262,604 \$821,820 \$0 \$120,144 \$373,056 \$1,327,416 \$354,852 \$61,452 \$353,460 \$528,960 \$569,592 \$761,652 \$1,349,376 \$936,456 \$168,288 \$77,688 \$77,688 \$77,688 \$77,688 \$77,688 \$794,520 \$111,840 \$213,828 \$1,060,860 \$289,656 \$259,188 \$0 \$135,600 \$113,988 \$27,072	\$71,526 \$54,714 \$222,075 \$26,931 \$98,202 \$1,680,054 \$317,991 \$315,651 \$205,455 \$0 \$30,036 \$93,264 \$331,854 \$88,713 \$15,363 \$88,365 \$132,159 \$70,740 \$142,398 \$190,413 \$337,344 \$234,114 \$42,072 \$198,630 \$27,960 \$53,457 \$265,215 \$72,414 \$64,797 \$33,900 \$33,900 \$28,497 \$6,768	\$71,526 \$54,714 \$222,075 \$26,931 \$98,202 \$1,680,054 \$317,991 \$315,651 \$205,455 \$0 \$30,036 \$93,264 \$331,854 \$88,713 \$15,363 \$88,365 \$132,159 \$70,740 \$142,398 \$190,413 \$337,344 \$234,114 \$42,072 \$198,630 \$27,960 \$53,457 \$265,215 \$72,414 \$64,797 \$33,900 \$28,497 \$6,768	\$71,526 \$54,714 \$222,075 \$26,931 \$98,202 \$1,680,054 \$317,991 \$315,651 \$205,455 \$0 \$0 \$30,036 \$93,264 \$331,854 \$88,713 \$15,363 \$88,365 \$132,159 \$70,740 \$142,398 \$190,413 \$337,344 \$234,114 \$42,072 \$194,630 \$27,960 \$53,457 \$265,215 \$72,414 \$64,797 \$0 \$33,900 \$33,900 \$28,497 \$6,768	\$71,526 \$54,714 \$222,075 \$26,931 \$98,202 \$1,680,054 \$317,991 \$315,651 \$205,455 \$0 \$30,036 \$93,264 \$331,854 \$88,713 \$15,363 \$88,365 \$132,159 \$70,740 \$142,398 \$190,413 \$337,344 \$234,114 \$42,072 \$198,630 \$27,960 \$53,457 \$265,215 \$72,414 \$64,797 \$33,900 \$28,497 \$6,768
633201 PUERTO RICO TEL CO \$103,097,335 \$98,578,032 \$103,976,094 \$25,089,603 \$25,510,797 \$26,687,847 \$26,687,847	170145 170149 170149 170151 170152 170166 170161 170162 170169 170170 170171 170175 170176 170177 170178 170179 170183 170189 170191 170192 170193 170196 170197 170196 170197 170196 170197 170197 170198	THE BENTLEYVILLE TEL FRONTIER-BREEZEWOOD BUFFALO VALLEY TEL FRONTIER-CANTON CITIZENS - KECKSBURG COMMONWEALTH TEL ENT THE CONESTOGA TEL DENVER & EPHRATA FRONTIER-PA GTE NORTH INC PA CONTEL PA DBA GTE PA HICKORY TEL CO IRONTON TEL CO ALLTEL PENNSYLVANIA LACKAWAXEN TEL CO FRONTIER-LAKEWOOD LAUREL HIGHLAND TEL MAHANOY & MAHANTONGO MARIANNA - SCENERY ARMSTRONG TEL CO-PA NORTH EASTERN PA TEL NORTH PENN TEL CO NORTH PITTSBURGH TEL FRONTIER-OSWAYO RIVR ARMSTRONG TEL NORTH PALMERTON TEL CO PENNSYLVANIA TEL CO PENNSYLVANIA TEL CO OPMATUNING IND TEL GTE NORTH, INC PA SOUTH CANAAN TEL CO UTC OF PENNSYLVANIA VENUS TEL COPP VUKON - WALTZ TEL CO WEST SIDE TEL CO-PA BELL OF PENNSYLVANIA	\$294,116 \$277,092 \$984,059 \$134,875 \$383,223 \$6,818,491 \$1,299,924 \$1,288,139 \$863,982 \$0 \$124,674 \$388,228 \$1,343,880 \$393,636 \$61,451 \$368,524 \$436,275 \$279,034 \$501,034 \$740,790 \$1,200,662 \$986,323 \$216,982 \$76,028 \$696,993 \$114,131 \$218,627 \$991,339 \$110,422 \$254,126 \$0 \$135,377 \$111,040 \$33,441 \$0	\$284,652 \$253,704 \$846,420 \$113,904 \$396,144 \$6,652,200 \$1,259,088 \$1,249,824 \$792,972 \$0 \$0 \$125,472 \$338,964 \$1,313,976 \$318,864 \$55,584 \$361,524 \$520,698 \$263,148 \$531,492 \$699,828 \$1,176,300 \$926,976 \$203,556 \$74,976 \$747,276 \$107,820 \$217,392 \$1,080,048 \$328,812 \$239,520 \$0 \$135,552 \$112,920 \$26,640 \$0	\$286,104 \$218,856 \$888,300 \$107,724 \$392,808 \$6,720,216 \$1,271,964 \$1,262,604 \$821,820 \$0 \$120,144 \$373,056 \$1,327,416 \$354,852 \$61,452 \$528,636 \$282,960 \$569,592 \$761,652 \$1,349,376 \$936,456 \$168,288 \$77,688 \$794,520 \$1111,840 \$213,828 \$1,060,860 \$289,656 \$259,188 \$7,688 \$794,520 \$1113,988 \$27,072 \$0	\$71,526 \$54,714 \$222,075 \$26,931 \$98,202 \$1,680,054 \$317,991 \$315,651 \$205,455 \$0 \$30,036 \$93,264 \$331,854 \$88,713 \$15,363 \$88,365 \$132,159 \$70,740 \$142,398 \$190,413 \$337,344 \$234,114 \$42,072 \$19,422 \$198,630 \$27,960 \$53,457 \$265,215 \$72,414 \$64,797 \$0 \$33,900 \$28,497 \$6,768 \$0	\$71,526 \$54,714 \$222,075 \$26,931 \$98,202 \$1,680,054 \$317,991 \$315,651 \$205,455 \$0 \$30,036 \$93,264 \$331,854 \$88,713 \$15,363 \$88,365 \$132,159 \$70,740 \$142,398 \$190,413 \$337,344 \$234,114 \$42,072 \$19,422 \$198,630 \$27,960 \$27,960 \$27,960 \$33,900 \$28,497 \$6,768 \$0	\$71,526 \$54,714 \$222,075 \$26,931 \$98,202 \$1,680,054 \$317,991 \$315,651 \$205,455 \$0 \$0 \$30,036 \$93,264 \$331,854 \$88,713 \$15,363 \$88,365 \$132,159 \$70,740 \$142,398 \$190,413 \$337,344 \$234,114 \$42,072 \$19,422 \$198,630 \$27,960 \$53,457 \$265,215 \$72,414 \$64,797 \$0 \$33,900 \$28,497 \$6,768 \$0	\$71,526 \$54,714 \$222,075 \$26,931 \$98,202 \$1,680,054 \$317,991 \$315,651 \$205,455 \$0 \$30,036 \$93,264 \$331,854 \$88,713 \$15,363 \$88,365 \$132,159 \$70,740 \$142,398 \$190,413 \$337,344 \$234,114 \$42,072 \$19,422 \$198,630 \$27,960 \$53,457 \$265,215 \$72,414 \$64,797 \$0 \$33,900 \$28,497 \$6,768 \$0
	170145 170149 170151 170152 170156 170161 170162 170168 170170 170171 170175 170176 170177 170178 170179 170183 170185 170191 170192 170193 170194 170195 170196 170197 170200 170201 170204 170209 170201 170207	THE BENTLEYVILLE TEL FRONTIER-BREEZEWOOD BUFFALO VALLEY TEL FRONTIER-CANTON CITIZENS - KECKSBURG COMMONWEALTH TEL ENT THE CONESTOGA TEL DENVER & EPHRATA FRONTIER-PA GTE NORTH INC PA CONTEL PA DBA GTE PA HICKORY TEL CO IRONTON TEL CO ALLTEL PENNSYLVANIA LACKAWAXEN TEL CO FRONTIER-LAKEWOOD LAUREL HIGHLAND TEL MAHANOY & MAHANTONGO MARIANNA - SCENERY ARMSTRONG TEL CO-PA NORTH PENN TEL CO NORTH PITTSBURGH TEL FRONTIER-OSWAYO RIVR ARMSTRONG TEL NORTH PALMERTON TEL CO PENNSYLVANIA TEL CO PENNSYLVANIA TEL CO SUGAR VALLEY TEL CO UTC OF PENNSYLVANIA VENUS TEL CORP YUKON - WALTZ TEL CO WEST SIDE TEL CO-PA BELL OF PENNSYLVANIA	\$294,116 \$277,092 \$984,059 \$134,875 \$383,223 \$6,818,491 \$1,299,924 \$1,288,139 \$863,982 \$0 \$124,674 \$388,228 \$1,343,880 \$393,636 \$61,451 \$368,524 \$436,275 \$279,034 \$501,034 \$740,790 \$1,200,662 \$986,323 \$216,982 \$76,028 \$696,993 \$114,131 \$218,627 \$991,339 \$114,131 \$218,627 \$991,339 \$310,422 \$254,126 \$0 \$135,377 \$111,040 \$33,441 \$0	\$284,652 \$253,704 \$846,420 \$113,904 \$396,144 \$6,652,200 \$1,259,088 \$1,249,824 \$792,972 \$0 \$125,472 \$338,964 \$1,313,976 \$318,864 \$55,584 \$361,524 \$520,698 \$263,148 \$531,492 \$699,828 \$1,176,300 \$926,976 \$203,556 \$747,276 \$107,820 \$217,392 \$1,080,048 \$328,812 \$239,520 \$0 \$135,552 \$112,920 \$26,640 \$0 \$0 \$133,819,320	\$286,104 \$218,856 \$888,300 \$107,724 \$392,808 \$6,720,216 \$1,271,964 \$1,262,604 \$821,820 \$0 \$0 \$120,144 \$373,056 \$1,327,416 \$354,852 \$61,452 \$61,452 \$353,460 \$528,636 \$282,960 \$569,592 \$761,652 \$1,349,376 \$936,456 \$168,288 \$776,688 \$7794,520 \$111,840 \$213,828 \$1,060,860 \$289,656 \$259,188 \$0 \$135,600 \$113,988 \$27,072 \$0	\$71,526 \$54,714 \$222,075 \$26,931 \$98,202 \$1,680,054 \$317,991 \$315,651 \$205,455 \$0 \$30,036 \$93,264 \$331,854 \$88,713 \$15,363 \$88,365 \$132,159 \$70,740 \$142,398 \$190,413 \$337,344 \$234,114 \$42,072 \$194,620 \$27,960 \$53,457 \$265,215 \$72,414 \$64,797 \$66,768 \$0 \$33,900 \$28,497 \$6,768 \$0	\$71,526 \$54,714 \$222,075 \$26,931 \$98,202 \$1,680,054 \$317,991 \$315,651 \$205,455 \$0 \$0 \$30,036 \$93,264 \$331,854 \$88,713 \$15,363 \$88,365 \$132,159 \$70,740 \$142,398 \$190,413 \$337,344 \$234,114 \$42,072 \$19,422 \$198,630 \$27,960 \$53,457 \$265,215 \$72,414 \$64,797 \$0 \$33,900 \$28,497 \$6,768 \$0	\$71,526 \$54,714 \$222,075 \$26,931 \$98,202 \$1,680,054 \$317,991 \$315,651 \$205,455 \$0 \$0 \$30,036 \$93,264 \$331,854 \$88,713 \$15,363 \$88,365 \$132,159 \$70,740 \$142,398 \$190,413 \$337,344 \$234,114 \$42,072 \$194,622 \$198,630 \$27,960 \$53,457 \$265,215 \$72,414 \$64,797 \$66,768 \$0 \$333,900 \$28,497 \$67,688 \$0	\$71,526 \$54,714 \$222,075 \$26,931 \$98,202 \$1,680,054 \$317,991 \$315,651 \$205,455 \$0 \$30,036 \$93,264 \$331,854 \$88,713 \$15,363 \$88,365 \$132,159 \$70,740 \$142,398 \$190,413 \$337,344 \$234,144 \$240,072 \$19,630 \$27,960 \$33,900 \$28,497 \$6,768 \$0
639001   CENTENNIAL PCS OPER   \$0   \$435,312   \$1,765,755   \$346,437   \$354,186   \$532,566   \$532,566	170145 170149 170151 170152 170156 170161 170162 170168 170169 170170 170171 170175 170178 170179 170183 170191 170192 170193 170194 170195 170196 170197 170200 170200 170201 170209 170210 170215 170277 175000	THE BENTLEYVILLE TEL FRONTIER-BREZEWOOD BUFFALO VALLEY TEL FRONTIER-CANTON CITIZENS - KECKSBURG COMMONWEALTH TEL ENT THE CONESTOGA TEL DENVER & EPHRATA FRONTIER-PA GTE NORTH INC PA CONTEL PA DBA GTE PA HICKORY TEL CO IRONTON TEL CO ALLTEL PENNSYLVANIA LACKAWAXEN TEL CO FRONTIER-LAKEWOOD LAUREL HIGHLAND TEL MAHANOY & MAHANTONGO MARIANNA - SCENERY ARMSTRONG TEL CO-PA NORTH EASTERN PA TEL NORTH PENN TEL CO NORTH PITTSBURGH TEL FRONTIER-OSWAYO RIVR ARMSTRONG TEL NORTH PALMERTON TEL CO PYMATUNING IND TEL GTE NORTH, INC PA SOUTH CANAAN TEL CO SUGAR VALLEY TEL CO UTC OF PENNSYLVANIA VENUS TEL COPP BELL OF PENNSYLVANIA PUERTO RICO PR T C - CENTRAL	\$294,116 \$277,092 \$984,059 \$134,875 \$383,223 \$6,818,491 \$1,299,924 \$1,288,139 \$863,982 \$0 \$0 \$124,674 \$388,228 \$1,343,880 \$393,636 \$61,451 \$368,524 \$436,275 \$279,034 \$740,790 \$1,200,662 \$986,323 \$216,982 \$76,028 \$696,993 \$114,131 \$218,627 \$991,339 \$310,422 \$254,126 \$0 \$135,377 \$111,040 \$33,441 \$0	\$284,652 \$253,704 \$846,420 \$113,904 \$396,144 \$6,652,200 \$1,259,088 \$1,249,824 \$792,972 \$338,964 \$1,313,976 \$318,864 \$55,584 \$361,524 \$520,698 \$263,148 \$531,492 \$699,828 \$1,176,300 \$926,976 \$203,556 \$74,776 \$747,276 \$107,820 \$217,392 \$1,080,048 \$328,812 \$239,520 \$1,080,048 \$328,812 \$239,520 \$1,080,048 \$328,812 \$239,520 \$1,080,048 \$328,812 \$239,520 \$1,080,048 \$328,812 \$239,520 \$1,080,048 \$328,812 \$239,520 \$1,080,048 \$328,812 \$239,520 \$1,080,048 \$328,812 \$239,520 \$1,080,048 \$328,812 \$239,520 \$1,080,048 \$328,812 \$239,520 \$1,080,048 \$328,812 \$239,520 \$1,080,048 \$328,812 \$239,520 \$1,080,048 \$328,812 \$239,520 \$1,080,048 \$328,812 \$239,520 \$26,640 \$26,640 \$27,757,752	\$286,104 \$218,856 \$888,300 \$107,724 \$392,808 \$6,720,216 \$1,271,964 \$1,262,604 \$821,820 \$0 \$120,144 \$373,456 \$1,327,416 \$354,852 \$61,452 \$353,460 \$528,960 \$569,592 \$761,652 \$1,349,376 \$936,456 \$168,288 \$77,688 \$794,520 \$111,840 \$213,828 \$1,060,860 \$289,656 \$259,188 \$0 \$135,600 \$113,988 \$27,072 \$0 \$143,591,433 \$37,063,779	\$71,526 \$54,714 \$222,075 \$26,931 \$98,202 \$1,680,054 \$317,991 \$315,651 \$205,455 \$0 \$0 \$30,036 \$93,264 \$331,854 \$88,713 \$15,363 \$88,365 \$132,159 \$70,740 \$142,398 \$190,413 \$337,344 \$234,114 \$42,072 \$19,422 \$198,630 \$27,960 \$53,457 \$265,215 \$72,414 \$64,797 \$0 \$33,900 \$28,497 \$6,768 \$0	\$71,526 \$54,714 \$222,075 \$26,931 \$98,202 \$1,680,054 \$317,991 \$315,651 \$205,455 \$0 \$0 \$30,036 \$93,264 \$331,854 \$88,713 \$15,363 \$88,365 \$132,159 \$70,740 \$142,398 \$190,413 \$337,344 \$234,114 \$42,072 \$19,422 \$198,630 \$27,960 \$53,457 \$6,768 \$0 \$33,900 \$28,497 \$6,768 \$0	\$71,526 \$54,714 \$222,075 \$26,931 \$98,202 \$1,680,054 \$317,991 \$315,651 \$205,455 \$0 \$0 \$30,036 \$93,264 \$331,854 \$88,713 \$15,363 \$88,365 \$132,159 \$70,740 \$142,398 \$190,413 \$337,344 \$234,114 \$42,072 \$19,422 \$198,630 \$27,960 \$53,457 \$265,215 \$72,414 \$64,797 \$6,768 \$0 \$337,315,284 \$9,856,860	\$71,526 \$54,714 \$222,075 \$26,931 \$98,202 \$1,680,054 \$317,991 \$315,651 \$205,455 \$0 \$30,036 \$93,264 \$331,854 \$88,713 \$15,363 \$88,365 \$132,159 \$70,740 \$142,398 \$190,413 \$337,344 \$234,114 \$42,072 \$19,422 \$198,630 \$27,960 \$53,457 \$64,797 \$0 \$33,900 \$28,497 \$6,768 \$0
	170145 170149 170149 170152 170156 170161 170162 170168 170170 170170 170177 170177 170178 170179 170183 170189 170192 170193 170194 170195 170196 170200 170201 170204 170206 170209 170210 170215 170277 175000	THE BENTLEYVILLE TEL FRONTIER-BREZEWOOD BUFFALO VALLEY TEL FRONTIER-CANTON CITIZENS - KECKSBURG COMMONWEALTH TEL ENT THE CONESTOGA TEL DENVER & EPHRATA FRONTIER-PA GTE NORTH INC PA CONTEL PA DBA GTE PA HICKORY TEL CO IRONTON TEL CO ALLTEL PENNSYLVANIA LACKAWAXEN TEL CO FRONTIER-LAKEWOOD LAUREL HIGHLAND TEL MAHANOY & MAHANTONGO MARIANNA - SCENERY ARMSTRONG TEL CO-PA NORTH EASTERN PA TEL NORTH PENN TEL CO NORTH PITTSBURGH TEL FRONTIER-OSWAYO RIVR ARMSTRONG TEL NORTH PALMERTON TEL CO PENNSYLVANIA TEL CO CO SUGAR VALLEY TEL CO UTC OF PENNSYLVANIA VENUS TEL CORP YUKON - WALTZ TEL CO WEST SIDE TEL CO-PA BELL OF PENNSYLVANIA  PUERTO RICO PR T C - CENTRAL PUERTO RICO TEL CO PET C - CENTRAL PUERTO RICO TEL CO PET C - CENTRAL PUERTO RICO TEL CORP	\$294,116 \$277,092 \$984,059 \$134,875 \$383,223 \$6,818,491 \$1,299,924 \$1,288,139 \$863,982 \$0 \$124,674 \$388,228 \$1,343,880 \$393,636 \$61,451 \$368,524 \$436,275 \$279,034 \$501,034 \$740,790 \$1,200,662 \$986,323 \$216,982 \$76,028 \$696,993 \$114,131 \$218,627 \$991,339 \$311,4131 \$218,627 \$991,339 \$311,4131 \$218,627 \$911,339 \$311,4131 \$218,627 \$911,339 \$311,412 \$39,578,749 \$39,578,749 \$103,097,335	\$284,652 \$253,704 \$846,420 \$113,904 \$396,144 \$6,652,200 \$1,259,088 \$1,249,824 \$792,972 \$0 \$0 \$125,472 \$338,964 \$1,313,976 \$318,864 \$55,584 \$361,524 \$520,698 \$263,148 \$531,492 \$699,828 \$1,176,300 \$926,976 \$203,556 \$74,976 \$747,276 \$747,276 \$107,820 \$217,392 \$1,080,048 \$328,812 \$239,520 \$0 \$133,819,320 \$26,640 \$0 \$133,819,320 \$244,705,752 \$98,578,032	\$286,104 \$218,856 \$888,300 \$107,724 \$392,808 \$6,720,216 \$1,271,964 \$1,262,604 \$821,820 \$0 \$120,144 \$373,056 \$1,327,416 \$354,852 \$61,452 \$353,460 \$528,636 \$282,960 \$569,592 \$761,652 \$1,349,376 \$168,288 \$776,888 \$776,88 \$777,688 \$794,520 \$111,840 \$213,828 \$1,060,860 \$289,656 \$259,188 \$0 \$135,600 \$113,988 \$27,072 \$0 \$143,591,433 \$37,063,779 \$103,976,094	\$71,526 \$54,714 \$222,075 \$26,931 \$98,202 \$1,680,054 \$317,991 \$315,651 \$205,455 \$0 \$30,036 \$93,264 \$331,854 \$88,713 \$15,363 \$88,365 \$132,159 \$70,740 \$142,398 \$190,413 \$337,344 \$234,114 \$42,072 \$19,422 \$198,630 \$27,960 \$53,457 \$265,215 \$72,414 \$64,797 \$0 \$33,900 \$28,497 \$6,768 \$0	\$71,526 \$54,714 \$222,075 \$26,931 \$98,202 \$1,680,054 \$317,991 \$315,651 \$205,455 \$0 \$30,036 \$93,264 \$331,854 \$88,713 \$15,363 \$88,365 \$132,159 \$70,740 \$142,398 \$190,413 \$337,344 \$234,114 \$42,072 \$194,22 \$198,630 \$27,960 \$53,457 \$265,215 \$72,414 \$42,072 \$19,422 \$198,630 \$27,960 \$53,457 \$265,215 \$72,414 \$42,072 \$19,422 \$198,630 \$27,960 \$53,457 \$265,215 \$72,414 \$64,797 \$0 \$33,900 \$28,497 \$6,768 \$0 \$34,514,730 \$8,459,442 \$25,510,797	\$71,526 \$54,714 \$222,075 \$26,931 \$98,202 \$1,680,054 \$317,991 \$315,651 \$205,455 \$0 \$0 \$30,036 \$93,264 \$331,854 \$88,713 \$15,363 \$88,365 \$132,159 \$70,740 \$142,398 \$190,413 \$337,344 \$234,114 \$42,072 \$19,422 \$198,630 \$27,960 \$53,457 \$265,215 \$72,414 \$64,797 \$6,768 \$0 \$33,3900 \$28,497 \$6,768 \$0 \$37,315,284 \$9,856,860 \$26,687,847	\$71,526 \$54,714 \$222,075 \$26,931 \$98,202 \$1,680,054 \$317,991 \$315,651 \$205,455 \$0 \$30,036 \$93,264 \$331,854 \$88,713 \$15,363 \$88,365 \$132,159 \$70,740 \$142,398 \$190,413 \$337,344 \$234,114 \$42,072 \$19,422 \$198,630 \$27,960 \$53,457 \$265,215 \$72,414 \$64,797 \$0 \$33,900 \$28,497 \$6,768 \$0 \$37,315,284 \$9,856,860 \$26,687,847

Table 3.15
Total High Cost Support Payment Projections by Study Area

Study Area		1998	1999	2000	2000	2000	2000	2000
ID Code	Study Area Name	Total	Total	Total	1st Quarter	2nd Quarter	3rd Quarter	4th Quarter
639002	LAMBDA OPERATIONS	\$0	\$100,224	\$785,805	\$119,478	\$190,305	\$238,011	\$238,011
000002	E WINDER OF ETUATIONS	ΨΟ	Ψ100,224	ψ100,000	Ψ110,470	Ψ100,000	Ψ200,011	Ψ200,011
TOTAL	RHODE ISLAND	\$0	\$0	\$0	\$0	\$0	\$0	\$0
585114	NEW ENGLAND TEL - RI	\$0	\$0	\$0	\$0	\$0	\$0	\$0
TOTAL	SOUTH CAROLINA	£44.740.40C	£40.670.550	£42,000,270	£10 404 426	\$40.42F.660	¢10 540 700	\$10,540,788
240479	GTE SOUTH INC SC	\$44,719,106 \$926,165	\$42,678,552 \$0	\$42,008,370 \$0	\$10,491,126 \$0	\$10,435,668 \$0	\$10,540,788 \$0	\$10,540,766
240506	UTC OF THE CAROLINAS	\$2,894,982	\$2,730,792	\$1,157,184	\$218,757	\$218,757	\$359,835	\$359,835
240512	BLUFFTON TEL. CO.	\$2,169,161	\$2,793,828	\$2,793,132	\$698,283	\$698,283	\$698,283	\$698,283
	SOUTH CAROLINA (CONT.)		<u> </u>	<u> </u>				
240515 240516	CHESNEE TEL CO CHESTER TEL CO - SC	\$388,992 \$931,414	\$384,084 \$886,512	\$371,952 \$937,464	\$92,988 \$234,366	\$92,988 \$234,366	\$92,988 \$234,366	\$92,988 \$234,366
240510	ALLTEL SO CAROLINA	\$1,351,437	\$1,819,221	\$1,777,290	\$425,247	\$450,681	\$450.681	\$450,681
240520	FARMERS TEL COOP	\$4,994,131	\$6,241,356	\$6,856,212	\$1,714,053	\$1,714,053	\$1,714,053	\$1,714,053
240521	FORT MILL TEL CO	\$1,783,546	\$1,820,376	\$2,094,396	\$523,599	\$523,599	\$523,599	\$523,599
240523	HARGRAY TEL CO	\$5,028,127	\$4,948,020	\$4,906,524	\$1,226,631	\$1,226,631	\$1,226,631	\$1,226,631
240524	HEATH SPRINGS TEL CO	\$132,844	\$119,772	\$126,684	\$31,671	\$31,671	\$31,671	\$31,671
240526 240527	CONTEL-SC DBA GTE SC HOME TEL CO	\$658,316 \$1,738,221	\$873,744 \$2,129,652	\$1,332,720 \$2,364,984	\$333,180 \$591,246	\$333,180 \$591,246	\$333,180 \$591,246	\$333,180 \$591,246
240528	HORRY TEL COOP	\$17,172	\$0	\$0	\$0	\$0	\$0	\$0
240531	LANCASTER TEL CO	\$1,907,290	\$1,906,632	\$1,944,252	\$486,063	\$486,063	\$486,063	\$486,063
240532	LOCKHART TEL CO INC	\$66,026	\$77,760	\$72,576	\$18,144	\$18,144	\$18,144	\$18,144
240533	MCCLELLANVILLE TEL	\$737,048	\$833,808	\$797,430	\$198,216	\$198,216	\$200,499	\$200,499
240535 240536	NORWAY TEL CO PALMETTO RURAL COOP	\$87,619 \$763,459	\$91,200 \$690,828	\$95,280 \$819,216	\$23,820 \$204,804	\$23,820 \$204,804	\$23,820 \$204,804	\$23,820 \$204,804
240536	PIEDMONT RURAL COOP	\$763,459 \$760,663	\$690,828 \$716,976	\$819,216 \$766,212	\$204,804 \$191,553	\$204,804 \$191,553	\$204,804 \$191,553	\$204,804 \$191,553
240539	POND BRANCH TEL CO	\$2,397,670	\$2,262,288	\$2,320,596	\$580,149	\$580,149	\$580,149	\$580,149
240541	RIDGEWAY TEL CO	\$201,556	\$180,720	\$186,096	\$46,524	\$46,524	\$46,524	\$46,524
240542	ROCK HILL TEL CO	\$2,803,812	\$2,429,763	\$1,563,900	\$390,975	\$390,975	\$390,975	\$390,975
240544	ST STEPHEN TEL CO	\$488,773	\$418,860	\$498,540	\$124,635	\$124,635	\$124,635	\$124,635
240546 240550	SANDHILL TEL COOP WEST CAROLINA RURAL	\$805,367 \$654,984	\$769,356 \$1,008,468	\$842,484 \$1,677,012	\$210,621 \$419,253	\$210,621 \$419,253	\$210,621 \$419,253	\$210,621 \$419,253
240551	WILLISTON TEL CO	\$1,183,393	\$1,352,640	\$1,357,224	\$338,877	\$338,877	\$339,735	\$339,735
245194	SOUTHERN BELL-SC	\$8,846,938	\$5,191,896	\$4,349,010	\$1,167,471	\$1,086,579	\$1,047,480	\$1,047,480
TOTAL	SOUTH DAKOTA	\$17,144,205	\$18,321,036	\$20,920,584	\$5,230,146	\$5,230,146	\$5,230,146	\$5,230,146
391640 391642	ARMOUR INDEPENDENT BALTIC TELECOM COOP.	\$200,025 \$296,745	\$195,516 \$367,212	\$181,536 \$366,396	\$45,384 \$91,599	\$45,384 \$91,599	\$45,384 \$91,599	\$45,384 \$91,599
391647	CHEYENNE RIVER SIOUX	\$600,468	\$828,156	\$842,028	\$210,507	\$210,507	\$210,507	\$210,507
391649	BERESFORD MUNICIPAL	\$132,336	\$123,348	\$135,816	\$33,954	\$33,954	\$33,954	\$33,954
391650	CITY OF BROOKINGS	\$649,154	\$632,604	\$762,264	\$190,566	\$190,566	\$190,566	\$190,566
391652	DAKOTA TELECOMM GRP	\$1,624,471	\$2,644,860	\$3,071,580	\$767,895	\$767,895	\$767,895	\$767,895
391653	CITY OF FAITH MUNIC	\$80,158	\$65,664	\$68,016	\$17,004	\$17,004	\$17,004	\$17,004
391654 391657	INTERSTATE TELECOMM. SPLITROCK TELECOM	\$1,053,913 \$531,569	\$927,120 \$521,364	\$1,012,704 \$503,400	\$253,176 \$125,850	\$253,176 \$125,850	\$253,176 \$125,850	\$253,176 \$125,850
391659	GOLDEN WEST TELECOMM	\$2,433,460	\$2,676,756	\$2,935,404	\$733,851	\$733,851	\$733,851	
391660	MT RUSHMORE TEL	\$634,789	\$581,820					\$733,851
391661	LIANGON COUNTY TEL CO			\$558,480	\$139,620	\$139,620	\$139,620	\$733,851 \$139,620
391664	HANSON COUNTY TEL CO	\$167,531	\$163,416	\$163,008	\$40,752	\$40,752	\$40,752	\$139,620 \$40,752
	JAMES VALLEY COOP	\$798,456	\$163,416 \$652,296	\$163,008 \$661,248	\$40,752 \$165,312	\$40,752 \$165,312	\$40,752 \$165,312	\$139,620 \$40,752 \$165,312
391666	JAMES VALLEY COOP JEFFERSON TEL CO -SD	\$798,456 \$126,937	\$163,416 \$652,296 \$231,876	\$163,008 \$661,248 \$342,756	\$40,752 \$165,312 \$85,689	\$40,752 \$165,312 \$85,689	\$40,752 \$165,312 \$85,689	\$139,620 \$40,752 \$165,312 \$85,689
391667	JAMES VALLEY COOP JEFFERSON TEL CO -SD KADOKA TELEPHONE CO	\$798,456 \$126,937 \$197,595	\$163,416 \$652,296 \$231,876 \$193,896	\$163,008 \$661,248 \$342,756 \$220,188	\$40,752 \$165,312 \$85,689 \$55,047	\$40,752 \$165,312 \$85,689 \$55,047	\$40,752 \$165,312 \$85,689 \$55,047	\$139,620 \$40,752 \$165,312 \$85,689 \$55,047
	JAMES VALLEY COOP JEFFERSON TEL CO -SD	\$798,456 \$126,937	\$163,416 \$652,296 \$231,876	\$163,008 \$661,248 \$342,756	\$40,752 \$165,312 \$85,689	\$40,752 \$165,312 \$85,689	\$40,752 \$165,312 \$85,689	\$139,620 \$40,752 \$165,312 \$85,689
391667 391668 391669 391670	JAMES VALLEY COOP JEFFERSON TEL CO -SD KADOKA TELEPHONE CO KENNEBEC TEL CO MCCOOK COOP TEL CO MIDSTATE TEL COMPANY	\$798,456 \$126,937 \$197,595 \$327,520 \$235,241 \$607,490	\$163,416 \$652,296 \$231,876 \$193,896 \$401,556 \$185,556 \$520,188	\$163,008 \$661,248 \$342,756 \$220,188 \$440,460 \$188,184 \$508,128	\$40,752 \$165,312 \$85,689 \$55,047 \$110,115 \$47,046 \$127,032	\$40,752 \$165,312 \$85,689 \$55,047 \$110,115 \$47,046 \$127,032	\$40,752 \$165,312 \$85,689 \$55,047 \$110,115 \$47,046 \$127,032	\$139,620 \$40,752 \$165,312 \$85,689 \$55,047 \$110,115 \$47,046 \$127,032
391667 391668 391669 391670 391671	JAMES VALLEY COOP JEFFERSON TEL CO -SD KADOKA TELEPHONE CO KENNEBEC TEL CO MCCOOK COOP TEL CO MIDSTATE TEL COMPANY MOBRIDGE TELCOMM	\$798,456 \$126,937 \$197,595 \$327,520 \$235,241 \$607,490 \$284,947	\$163,416 \$652,296 \$231,876 \$193,896 \$401,556 \$185,556 \$520,188 \$282,588	\$163,008 \$661,248 \$342,756 \$220,188 \$440,460 \$188,184 \$508,128 \$289,512	\$40,752 \$165,312 \$85,689 \$55,047 \$110,115 \$47,046 \$127,032 \$72,378	\$40,752 \$165,312 \$85,689 \$55,047 \$110,115 \$47,046 \$127,032 \$72,378	\$40,752 \$165,312 \$85,689 \$55,047 \$110,115 \$47,046 \$127,032 \$72,378	\$139,620 \$40,752 \$165,312 \$85,689 \$55,047 \$110,115 \$47,046 \$127,032 \$72,378
391667 391668 391669 391670 391671 391674	JAMES VALLEY COOP JEFFERSON TEL CO -SD KADOKA TELEPHONE CO KENNEBEC TEL CO MCCOOK COOP TEL CO MIDSTATE TEL COMPANY MOBRIDGE TELCOMM ROBERTS COUNTY COOP	\$798,456 \$126,937 \$197,595 \$327,520 \$235,241 \$607,490 \$284,947 \$441,710	\$163,416 \$652,296 \$231,876 \$193,896 \$401,556 \$185,556 \$520,188 \$282,588 \$396,252	\$163,008 \$661,248 \$342,756 \$220,188 \$440,460 \$188,184 \$508,128 \$289,512 \$399,708	\$40,752 \$165,312 \$85,689 \$55,047 \$110,115 \$47,046 \$127,032 \$72,378 \$99,927	\$40,752 \$165,312 \$85,689 \$55,047 \$110,115 \$47,046 \$127,032 \$72,378 \$99,927	\$40,752 \$165,312 \$85,689 \$55,047 \$110,115 \$47,046 \$127,032 \$72,378 \$99,927	\$139,620 \$40,752 \$165,312 \$85,689 \$55,047 \$110,115 \$47,046 \$127,032 \$72,378 \$99,927
391667 391668 391669 391670 391671 391674 391676	JAMES VALLEY COOP JEFFERSON TEL CO -SD KADOKA TELEPHONE CO KENNEBEC TEL CO MCCOOK COOP TEL CO MIDSTATE TEL COMPANY MOBRIDGE TELCOMM ROBERTS COUNTY COOP SANBORN TEL COOP	\$798,456 \$126,937 \$197,595 \$327,520 \$235,241 \$607,490 \$284,947 \$441,710 \$547,860	\$163,416 \$652,296 \$231,876 \$193,896 \$401,556 \$185,556 \$520,188 \$282,588 \$396,252 \$566,916	\$163,008 \$661,248 \$342,756 \$220,188 \$440,460 \$188,184 \$508,128 \$289,512 \$399,708 \$798,660	\$40,752 \$165,312 \$85,689 \$55,047 \$110,115 \$47,046 \$127,032 \$72,378 \$99,927 \$199,665	\$40,752 \$165,312 \$85,689 \$55,047 \$110,115 \$47,046 \$127,032 \$72,378 \$99,927 \$199,665	\$40,752 \$165,312 \$85,689 \$55,047 \$110,115 \$47,046 \$127,032 \$72,378 \$99,927 \$199,665	\$139,620 \$40,752 \$165,312 \$85,689 \$55,047 \$110,115 \$47,046 \$127,032 \$72,378 \$99,927 \$199,665
391667 391668 391669 391670 391671 391674	JAMES VALLEY COOP JEFFERSON TEL CO -SD KADOKA TELEPHONE CO KENNEBEC TEL CO MCCOOK COOP TEL CO MIDSTATE TEL COMPANY MOBRIDGE TELCOMM ROBERTS COUNTY COOP	\$798,456 \$126,937 \$197,595 \$327,520 \$235,241 \$607,490 \$284,947 \$441,710	\$163,416 \$652,296 \$231,876 \$193,896 \$401,556 \$185,556 \$520,188 \$282,588 \$396,252	\$163,008 \$661,248 \$342,756 \$220,188 \$440,460 \$188,184 \$508,128 \$289,512 \$399,708	\$40,752 \$165,312 \$85,689 \$55,047 \$110,115 \$47,046 \$127,032 \$72,378 \$99,927	\$40,752 \$165,312 \$85,689 \$55,047 \$110,115 \$47,046 \$127,032 \$72,378 \$99,927	\$40,752 \$165,312 \$85,689 \$55,047 \$110,115 \$47,046 \$127,032 \$72,378 \$99,927	\$139,620 \$40,752 \$165,312 \$85,689 \$55,047 \$110,115 \$47,046 \$127,032 \$72,378 \$99,927
391667 391668 391669 391670 391671 391674 391676 391677	JAMES VALLEY COOP JEFFERSON TEL CO -SD KADOKA TELEPHONE CO KENNEBEC TEL CO MCCOOK COOP TEL CO MIDSTATE TEL COMPANY MOBRIDGE TELCOMM ROBERTS COUNTY COOP SANBORN TEL COOP SIOUX VALLEY TEL. CO	\$798,456 \$126,937 \$197,595 \$327,520 \$235,241 \$607,490 \$284,947 \$441,710 \$547,860 \$563,300	\$163,416 \$652,296 \$231,876 \$193,896 \$401,556 \$185,556 \$520,188 \$282,588 \$396,252 \$566,916 \$598,380	\$163,008 \$661,248 \$342,756 \$220,188 \$440,460 \$188,184 \$508,128 \$289,512 \$399,708 \$798,660 \$633,828 \$271,572 \$1,817,628	\$40,752 \$165,312 \$85,689 \$55,047 \$110,115 \$47,046 \$127,032 \$72,378 \$99,927 \$199,665 \$158,457	\$40,752 \$165,312 \$85,689 \$55,047 \$110,115 \$47,046 \$127,032 \$72,378 \$99,927 \$199,665 \$158,457 \$67,893 \$454,407	\$40,752 \$165,312 \$85,689 \$55,047 \$110,115 \$47,046 \$127,032 \$72,378 \$99,927 \$199,665 \$158,457	\$139,620 \$40,752 \$165,312 \$85,689 \$55,047 \$110,115 \$47,046 \$127,032 \$72,378 \$99,927 \$199,665 \$158,457
391667 391668 391669 391670 391671 391674 391676 391677 391680 391682	JAMES VALLEY COOP JEFFERSON TEL CO -SD KADOKA TELEPHONE CO KENNEBEC TEL CO MCCOOK COOP TEL CO MIDSTATE TEL COMPANY MOBRIDGE TELCOMM ROBERTS COUNTY COOP SANBORN TEL COOP SIOUX VALLEY TEL. CO STOCKHOLM-STRANDBURG SULLY BUTTES TEL TRI-COUNTY TELCOM	\$798,456 \$126,937 \$197,595 \$327,520 \$235,241 \$607,490 \$284,947 \$441,710 \$547,860 \$563,300 \$338,069 \$1,429,226 \$132,589	\$163,416 \$652,296 \$231,876 \$193,896 \$401,556 \$185,556 \$520,188 \$282,588 \$396,252 \$566,916 \$598,380 \$254,316 \$1,381,800 \$107,388	\$163,008 \$661,248 \$342,756 \$220,188 \$440,460 \$188,184 \$508,128 \$289,512 \$399,708 \$798,660 \$633,828 \$271,572 \$1,817,628 \$105,624	\$40,752 \$165,312 \$85,689 \$55,047 \$110,115 \$47,046 \$127,032 \$72,378 \$99,927 \$199,665 \$158,457 \$67,893 \$454,407 \$26,406	\$40,752 \$165,312 \$85,689 \$55,047 \$110,115 \$47,046 \$127,032 \$72,378 \$99,927 \$199,665 \$158,457 \$67,893 \$454,407 \$26,406	\$40,752 \$165,312 \$85,689 \$55,047 \$110,115 \$47,046 \$127,032 \$72,378 \$99,927 \$199,665 \$158,457 \$67,893 \$454,407 \$26,406	\$139,620 \$40,752 \$165,312 \$85,689 \$55,047 \$110,115 \$47,046 \$127,032 \$72,378 \$99,927 \$199,665 \$158,457 \$67,893 \$454,407 \$26,406
391667 391668 391669 391670 391671 391674 391676 391677 391680 391682 391684	JAMES VALLEY COOP JEFFERSON TEL CO -SD KADOKA TELEPHONE CO KENNEBEC TEL CO MCCOOK COOP TEL CO MIDSTATE TEL COMPANY MOBRIDGE TELCOMM ROBERTS COUNTY COOP SANBORN TEL COOP SIOUX VALLEY TEL. CO STOCKHOLM-STRANDBURG SULLY BUTTES TEL TRI-COUNTY TELCOM UNION TEL CO.	\$798,456 \$126,937 \$197,595 \$327,520 \$235,241 \$607,490 \$284,947 \$441,710 \$547,860 \$563,300 \$338,069 \$1,429,226 \$132,589 \$188,744	\$163,416 \$652,296 \$231,876 \$193,896 \$401,556 \$520,188 \$282,588 \$396,252 \$566,916 \$598,380 \$254,316 \$1,381,800 \$107,388 \$200,880	\$163,008 \$661,248 \$342,756 \$220,188 \$440,460 \$188,184 \$508,128 \$289,512 \$399,708 \$798,660 \$633,828 \$271,572 \$1,817,622 \$105,624 \$203,004	\$40,752 \$165,312 \$85,689 \$55,047 \$110,115 \$47,046 \$127,032 \$72,378 \$99,927 \$199,665 \$158,457 \$67,893 \$454,407 \$26,406 \$50,751	\$40,752 \$165,312 \$85,689 \$55,047 \$110,115 \$47,046 \$127,032 \$72,378 \$99,927 \$199,665 \$158,457 \$67,893 \$454,407 \$26,406 \$50,751	\$40,752 \$165,312 \$85,689 \$55,047 \$110,115 \$47,046 \$127,032 \$72,378 \$99,927 \$199,665 \$158,457 \$67,893 \$454,407 \$26,406 \$50,751	\$139,620 \$40,752 \$165,312 \$85,689 \$55,047 \$110,115 \$47,046 \$127,032 \$72,378 \$99,927 \$199,665 \$158,457 \$67,893 \$454,407 \$26,406 \$50,751
391667 391668 391669 391670 391671 391674 391676 391677 391680 391680 391682 391684 391685	JAMES VALLEY COOP JEFFERSON TEL CO -SD KADOKA TELEPHONE CO KENNEBEC TEL CO MCCOOK COOP TEL CO MIDSTATE TEL COMPANY MOBRIDGE TELCOMM ROBERTS COUNTY COOP SANBORN TEL COOP SIOUX VALLEY TEL. CO STOCKHOLM-STRANDBURG SULLY BUTTES TEL TRI-COUNTY TELCOM UNION TEL CO. VALLEY TELECOMM.	\$798,456 \$126,937 \$197,595 \$327,520 \$235,241 \$607,490 \$284,947 \$441,710 \$547,860 \$563,300 \$338,069 \$1,429,226 \$132,589 \$188,744 \$325,474	\$163,416 \$652,296 \$231,876 \$193,896 \$401,556 \$185,556 \$520,188 \$282,588 \$396,252 \$566,916 \$598,380 \$254,316 \$1,381,800 \$107,388 \$200,880 \$362,016	\$163,008 \$661,248 \$342,756 \$220,188 \$440,460 \$188,184 \$508,128 \$289,512 \$399,708 \$798,660 \$633,828 \$271,572 \$1,817,628 \$105,624 \$203,004 \$783,420	\$40,752 \$165,312 \$85,689 \$55,047 \$110,115 \$47,046 \$127,032 \$72,378 \$99,927 \$199,665 \$158,457 \$67,893 \$454,407 \$26,406 \$50,751 \$195,855	\$40,752 \$165,312 \$85,689 \$55,047 \$110,115 \$47,046 \$127,032 \$72,378 \$99,927 \$199,665 \$158,457 \$67,893 \$454,407 \$26,406 \$50,751 \$195,855	\$40,752 \$165,312 \$85,689 \$55,047 \$110,115 \$47,046 \$127,032 \$72,378 \$99,927 \$199,665 \$158,457 \$67,893 \$454,407 \$26,406 \$50,751 \$195,855	\$139,620 \$40,752 \$165,312 \$85,689 \$55,047 \$110,115 \$47,046 \$127,032 \$72,378 \$99,927 \$199,665 \$158,457 \$67,893 \$454,407 \$26,406 \$50,751 \$195,855
391667 391668 391669 391670 391671 391674 391677 391679 391680 391682 391684 391685 391686	JAMES VALLEY COOP JEFFERSON TEL CO -SD KADOKA TELEPHONE CO KENNEBEC TEL CO MCCOOK COOP TEL CO MIDSTATE TEL COMPANY MOBRIDGE TELCOMM ROBERTS COUNTY COOP SANBORN TEL COOP SIOUX VALLEY TEL. CO STOCKHOLM-STRANDBURG SULLY BUTTES TEL TRI-COUNTY TELCOM UNION TEL CO. VALLEY TELECOMM. VIVIAN TELEPHONE CO	\$798,456 \$126,937 \$197,595 \$327,520 \$235,241 \$607,490 \$284,947 \$441,710 \$547,860 \$563,300 \$338,069 \$1,429,226 \$132,589 \$188,744 \$325,474 \$1,140,818	\$163,416 \$652,296 \$231,876 \$193,896 \$401,556 \$185,556 \$520,188 \$282,588 \$396,252 \$566,916 \$598,380 \$254,316 \$1,381,800 \$107,388 \$200,880 \$362,016 \$1,303,980	\$163,008 \$661,248 \$342,756 \$220,188 \$440,460 \$188,184 \$508,128 \$289,512 \$399,708 \$798,660 \$633,828 \$271,572 \$1,817,628 \$105,624 \$203,004 \$783,420 \$1,637,820	\$40,752 \$165,312 \$85,689 \$55,047 \$110,115 \$47,046 \$127,032 \$72,378 \$99,927 \$199,665 \$158,457 \$67,893 \$454,407 \$26,406 \$50,751 \$195,855 \$409,455	\$40,752 \$165,312 \$85,689 \$55,047 \$110,115 \$47,046 \$127,032 \$72,378 \$99,927 \$199,665 \$158,457 \$67,893 \$454,407 \$26,406 \$50,751 \$195,855 \$409,455	\$40,752 \$165,312 \$85,689 \$55,047 \$110,115 \$47,046 \$127,032 \$72,378 \$99,927 \$199,665 \$158,457 \$67,893 \$454,407 \$26,406 \$50,751 \$195,855 \$409,455	\$139,620 \$40,752 \$165,312 \$85,689 \$55,047 \$110,115 \$47,046 \$127,032 \$72,378 \$99,927 \$199,665 \$158,457 \$67,893 \$454,407 \$26,406 \$50,751 \$195,855 \$409,455
391667 391668 391669 391670 391671 391674 391676 391677 391680 391680 391682 391684 391685	JAMES VALLEY COOP JEFFERSON TEL CO -SD KADOKA TELEPHONE CO KENNEBEC TEL CO MCCOOK COOP TEL CO MIDSTATE TEL COMPANY MOBRIDGE TELCOMM ROBERTS COUNTY COOP SANBORN TEL COOP SIOUX VALLEY TEL. CO STOCKHOLM-STRANDBURG SULLY BUTTES TEL TRI-COUNTY TELCOM UNION TEL CO. VALLEY TELECOMM.	\$798,456 \$126,937 \$197,595 \$327,520 \$235,241 \$607,490 \$284,947 \$441,710 \$547,860 \$563,300 \$338,069 \$1,429,226 \$132,589 \$188,744 \$325,474	\$163,416 \$652,296 \$231,876 \$193,896 \$401,556 \$185,556 \$520,188 \$282,588 \$396,252 \$566,916 \$598,380 \$254,316 \$1,381,800 \$107,388 \$200,880 \$362,016	\$163,008 \$661,248 \$342,756 \$220,188 \$440,460 \$188,184 \$508,128 \$289,512 \$399,708 \$798,660 \$633,828 \$271,572 \$1,817,628 \$105,624 \$203,004 \$783,420	\$40,752 \$165,312 \$85,689 \$55,047 \$110,115 \$47,046 \$127,032 \$72,378 \$99,927 \$199,665 \$158,457 \$67,893 \$454,407 \$26,406 \$50,751 \$195,855	\$40,752 \$165,312 \$85,689 \$55,047 \$110,115 \$47,046 \$127,032 \$72,378 \$99,927 \$199,665 \$158,457 \$67,893 \$454,407 \$26,406 \$50,751 \$195,855	\$40,752 \$165,312 \$85,689 \$55,047 \$110,115 \$47,046 \$127,032 \$72,378 \$99,927 \$199,665 \$158,457 \$67,893 \$454,407 \$26,406 \$50,751 \$195,855	\$139,620 \$40,752 \$165,312 \$85,689 \$55,047 \$110,115 \$47,046 \$127,032 \$72,378 \$99,927 \$199,665 \$158,457 \$67,893 \$454,407 \$26,406 \$50,751 \$195,855
391667 391668 391669 391670 391671 391674 391676 391679 391680 391682 391684 391685 391686 391688	JAMES VALLEY COOP JEFFERSON TEL CO -SD KADOKA TELEPHONE CO KENNEBEC TEL CO MIDSTATE TEL COMPANY MOBRIDGE TELCOMM ROBERTS COUNTY COOP SANBORN TEL COOP SIOUX VALLEY TEL. CO STOCKHOLM-STRANDBURG SULLY BUTTES TEL TRI-COUNTY TELCOM UNION TEL CO. VALLEY TELECOMM. VIVIAN TELEPHONE CO WESTERN TEL CO.	\$798,456 \$126,937 \$197,595 \$327,520 \$235,241 \$607,490 \$284,947 \$441,710 \$547,860 \$563,300 \$338,069 \$1,429,226 \$132,589 \$188,744 \$325,474 \$1,140,818 \$189,831	\$163,416 \$652,296 \$231,876 \$193,896 \$401,556 \$185,556 \$520,188 \$282,588 \$396,252 \$566,916 \$598,380 \$254,316 \$1,381,800 \$107,388 \$200,880 \$362,016 \$1,303,980 \$161,652	\$163,008 \$661,248 \$342,756 \$220,188 \$440,460 \$188,184 \$508,128 \$289,512 \$399,708 \$798,660 \$633,828 \$271,572 \$1,817,628 \$105,624 \$203,004 \$783,420 \$1,637,820 \$163,782	\$40,752 \$165,312 \$85,689 \$55,047 \$110,115 \$47,046 \$127,032 \$72,378 \$99,927 \$199,665 \$158,457 \$67,893 \$454,407 \$26,406 \$50,751 \$195,855 \$409,455 \$42,036	\$40,752 \$165,312 \$85,689 \$55,047 \$110,115 \$47,046 \$127,032 \$72,378 \$99,927 \$199,665 \$158,457 \$67,893 \$454,407 \$26,406 \$50,751 \$195,855 \$409,455 \$42,036	\$40,752 \$165,312 \$85,689 \$55,047 \$110,115 \$47,046 \$127,032 \$72,378 \$99,927 \$199,665 \$158,457 \$67,893 \$454,407 \$26,406 \$50,751 \$195,855 \$409,455 \$42,036	\$139,620 \$40,752 \$165,312 \$85,689 \$55,047 \$110,115 \$47,046 \$127,032 \$72,378 \$99,927 \$199,665 \$158,457 \$67,893 \$454,407 \$26,406 \$50,751 \$195,855 \$409,455 \$42,036
391667 391668 391669 391670 391671 391674 391677 391679 391680 391682 391684 391685 391686 391688 391688	JAMES VALLEY COOP JEFFERSON TEL CO -SD KADOKA TELEPHONE CO KENNEBEC TEL CO MCCOOK COOP TEL CO MIDSTATE TEL COMPANY MOBRIDGE TELCOMM ROBERTS COUNTY COOP SANBORN TEL COOP SIOUX VALLEY TEL. CO STOCKHOLM-STRANDBURG SULLY BUTTES TEL TRI-COUNTY TELCOM UNION TEL CO. VALLEY TELECOMM. VIVIAN TELEPHONE CO WESTERN TEL CO. WEST RIVER COOP U S WEST, INC SD	\$798,456 \$126,937 \$197,595 \$327,520 \$235,241 \$607,490 \$284,947 \$441,710 \$547,860 \$563,300 \$338,069 \$1,429,226 \$132,589 \$188,744 \$325,474 \$1,140,818 \$189,831 \$863,778	\$163,416 \$652,296 \$231,876 \$193,896 \$401,556 \$185,556 \$520,188 \$282,588 \$396,252 \$566,916 \$598,380 \$254,316 \$1,381,800 \$107,388 \$200,880 \$362,016 \$1,303,980 \$161,652 \$791,664	\$163,008 \$661,248 \$342,756 \$220,188 \$440,460 \$188,184 \$508,128 \$289,512 \$399,708 \$798,660 \$633,828 \$271,572 \$1,817,628 \$105,624 \$203,004 \$783,420 \$1,637,820 \$1,637,820 \$168,144 \$850,068	\$40,752 \$165,312 \$85,689 \$55,047 \$110,115 \$47,046 \$127,032 \$72,378 \$99,927 \$199,665 \$158,457 \$67,893 \$454,407 \$26,406 \$50,751 \$195,855 \$409,455 \$42,036 \$212,517 \$0	\$40,752 \$165,312 \$85,689 \$55,047 \$110,115 \$47,046 \$127,032 \$72,378 \$99,927 \$199,665 \$158,457 \$67,893 \$454,407 \$26,406 \$50,751 \$195,855 \$409,455 \$42,036 \$212,517 \$0	\$40,752 \$165,312 \$85,689 \$55,047 \$110,115 \$47,046 \$127,032 \$72,378 \$99,927 \$199,665 \$158,457 \$67,893 \$454,407 \$26,406 \$50,751 \$195,855 \$409,455 \$42,036 \$212,517 \$0	\$139,620 \$40,752 \$165,312 \$85,689 \$55,047 \$110,115 \$47,046 \$127,032 \$72,378 \$99,927 \$199,665 \$158,457 \$67,893 \$454,407 \$26,406 \$50,751 \$195,855 \$409,455 \$42,036 \$212,517 \$0
391667 391668 391669 391670 391671 391674 391677 391679 391680 391682 391684 391685 391688 391688 391688 391688	JAMES VALLEY COOP JEFFERSON TEL CO -SD KADOKA TELEPHONE CO KENNEBEC TEL CO MCCOOK COOP TEL CO MIDSTATE TEL COMPANY MOBRIDGE TELCOMM ROBERTS COUNTY COOP SANBORN TEL COOP SIOUX VALLEY TEL. CO STOCKHOLM-STRANDBURG SULLY BUTTES TEL TRI-COUNTY TELCOM UNION TEL CO. VALLEY TELECOMM. VIVIAN TELEPHONE CO WESTERN TEL CO. WEST RIVER COOP U S WEST, INC SD	\$798,456 \$126,937 \$197,595 \$327,520 \$235,241 \$607,490 \$284,947 \$441,710 \$547,860 \$563,300 \$338,069 \$1,429,226 \$132,589 \$188,744 \$325,474 \$1,140,818 \$189,831 \$863,778 \$0	\$163,416 \$652,296 \$231,876 \$193,896 \$401,556 \$185,556 \$520,188 \$282,588 \$396,252 \$566,916 \$598,380 \$254,316 \$1,381,800 \$107,388 \$200,880 \$362,016 \$1,303,980 \$161,652 \$791,664 \$0	\$163,008 \$661,248 \$342,756 \$220,188 \$440,460 \$188,184 \$508,128 \$289,512 \$399,708 \$798,660 \$633,828 \$271,572 \$1,817,628 \$105,624 \$203,004 \$783,420 \$1,637,820 \$168,144 \$850,068 \$0	\$40,752 \$165,312 \$85,689 \$55,047 \$110,115 \$47,046 \$127,032 \$72,378 \$99,927 \$199,665 \$158,457 \$67,893 \$454,407 \$26,406 \$50,751 \$195,855 \$409,455 \$42,036 \$212,517 \$0	\$40,752 \$165,312 \$85,689 \$55,047 \$110,115 \$47,046 \$127,032 \$72,378 \$99,927 \$199,665 \$158,457 \$67,893 \$454,407 \$26,406 \$50,751 \$195,855 \$409,455 \$42,036 \$212,517 \$0	\$40,752 \$165,312 \$85,689 \$55,047 \$110,115 \$47,046 \$127,032 \$72,378 \$99,927 \$199,665 \$158,457 \$67,893 \$454,407 \$26,406 \$50,751 \$195,855 \$409,455 \$42,036 \$212,517 \$0	\$139,620 \$40,752 \$165,312 \$85,689 \$55,047 \$110,115 \$47,046 \$127,032 \$72,378 \$99,927 \$199,665 \$158,457 \$67,893 \$454,407 \$26,406 \$50,751 \$195,855 \$409,455 \$42,036 \$212,517 \$0
391667 391668 391669 391670 391671 391674 391676 391679 391680 391682 391684 391685 391686 391688 391689 395145 TOTAL	JAMES VALLEY COOP JEFFERSON TEL CO -SD KADOKA TELEPHONE CO KENNEBEC TEL CO MCCOOK COOP TEL CO MIDSTATE TEL COMPANY MOBRIDGE TELCOMM ROBERTS COUNTY COOP SANBORN TEL COOP SIOUX VALLEY TEL. CO STOCKHOLM-STRANDBURG SULLY BUTTES TEL TRI-COUNTY TELCOM UNION TEL CO. VALLEY TELECOMM. VIVIAN TELEPHONE CO WESTERN TEL CO. WEST RIVER COOP U S WEST, INC SD  TENNESSEE ARDMORE TEL CO	\$798,456 \$126,937 \$197,595 \$327,595 \$327,590 \$235,241 \$607,490 \$284,947 \$441,710 \$547,860 \$563,300 \$338,069 \$1,429,226 \$132,589 \$188,744 \$325,474 \$1,140,818 \$189,831 \$863,778 \$0 \$26,005,629 \$1,497,901	\$163,416 \$652,296 \$231,876 \$193,896 \$401,556 \$185,556 \$520,188 \$282,588 \$396,252 \$566,916 \$598,380 \$254,316 \$1,381,800 \$107,388 \$200,880 \$362,016 \$1,303,980 \$161,652 \$791,664 \$0	\$163,008 \$661,248 \$342,756 \$220,188 \$440,460 \$188,184 \$508,128 \$289,512 \$399,708 \$798,660 \$633,828 \$271,572 \$1,817,628 \$105,624 \$203,004 \$783,420 \$1,637,820 \$168,144 \$850,068 \$0	\$40,752 \$165,312 \$85,689 \$55,047 \$110,115 \$47,046 \$127,032 \$72,378 \$99,927 \$199,665 \$158,457 \$67,893 \$454,407 \$26,406 \$50,751 \$195,855 \$409,455 \$409,455 \$42,036 \$212,517 \$0 \$7,361,571 \$281,763	\$40,752 \$165,312 \$85,689 \$55,047 \$110,115 \$47,046 \$127,032 \$72,378 \$99,927 \$199,665 \$158,457 \$67,893 \$454,407 \$26,406 \$50,751 \$195,855 \$409,455 \$409,455 \$42,036 \$212,517 \$0 \$7,463,157 \$281,763	\$40,752 \$165,312 \$85,689 \$55,047 \$110,115 \$47,046 \$127,032 \$72,378 \$99,927 \$199,665 \$158,457 \$67,893 \$454,407 \$26,406 \$50,751 \$195,855 \$409,455 \$409,455 \$42,036 \$212,517 \$0	\$139,620 \$40,752 \$165,312 \$85,689 \$55,047 \$110,115 \$47,046 \$127,032 \$72,378 \$99,927 \$199,665 \$158,457 \$67,893 \$454,407 \$26,406 \$50,751 \$195,855 \$409,455 \$42,036 \$212,517 \$0
391667 391668 391669 391670 391671 391674 391676 391679 391680 391682 391684 391685 391688 391688 391689 395145	JAMES VALLEY COOP JEFFERSON TEL CO -SD KADOKA TELEPHONE CO KENNEBEC TEL CO MCCOOK COOP TEL CO MIDSTATE TEL COMPANY MOBRIDGE TELCOMM ROBERTS COUNTY COOP SANBORN TEL COOP SIOUX VALLEY TEL. CO STOCKHOLM-STRANDBURG SULLY BUTTES TEL TRI-COUNTY TELCOM UNION TEL CO. VALLEY TELECOMM. VIVIAN TELEPHONE CO WESTERN TEL CO. WEST RIVER COOP U S WEST, INC SD  TENNESSEE  ARDMORE TEL CO CENTURYTEL-ADAMSVILL	\$798,456 \$126,937 \$197,595 \$327,520 \$235,241 \$607,490 \$284,947 \$441,710 \$547,860 \$563,300 \$338,069 \$1,429,226 \$132,589 \$188,744 \$325,474 \$1,140,818 \$189,831 \$863,778 \$0 \$26,005,629 \$1,497,901 \$2,327,009	\$163,416 \$652,296 \$231,876 \$193,896 \$401,556 \$520,188 \$282,588 \$396,252 \$566,916 \$598,380 \$254,316 \$1,381,800 \$107,388 \$200,880 \$362,016 \$1,303,980 \$161,652 \$791,664 \$0	\$163,008 \$661,248 \$342,756 \$220,188 \$440,460 \$188,184 \$508,128 \$289,512 \$399,708 \$798,660 \$633,828 \$271,572 \$1,817,628 \$105,624 \$203,004 \$783,420 \$1,637,820 \$168,144 \$850,068 \$0	\$40,752 \$165,312 \$85,689 \$55,047 \$110,115 \$47,046 \$127,032 \$72,378 \$99,927 \$199,665 \$158,457 \$67,893 \$454,407 \$26,406 \$50,751 \$195,855 \$409,455 \$409,455 \$4212,517 \$0 \$7,361,571 \$281,763 \$715,593	\$40,752 \$165,312 \$85,689 \$55,047 \$110,115 \$47,046 \$127,032 \$72,378 \$99,927 \$199,665 \$158,457 \$67,893 \$454,407 \$26,406 \$50,751 \$195,855 \$409,455 \$409,455 \$409,455 \$4212,517 \$0 \$7,463,157 \$281,763 \$730,785	\$40,752 \$165,312 \$85,689 \$55,047 \$110,115 \$47,046 \$127,032 \$72,378 \$99,927 \$199,665 \$158,457 \$67,893 \$454,407 \$26,406 \$50,751 \$195,855 \$420,36 \$212,517 \$0 \$7,515,717	\$139,620 \$40,752 \$165,312 \$85,689 \$55,047 \$110,115 \$47,046 \$127,032 \$72,378 \$99,927 \$199,665 \$158,457 \$67,893 \$454,407 \$26,406 \$50,751 \$195,855 \$409,455 \$409,455 \$42,036 \$212,517 \$0 \$7,515,717 \$281,763 \$741,345
391667 391668 391669 391670 391671 391674 391676 391679 391680 391682 391684 391685 391686 391688 391689 395145 TOTAL	JAMES VALLEY COOP JEFFERSON TEL CO -SD KADOKA TELEPHONE CO KENNEBEC TEL CO MCCOOK COOP TEL CO MIDSTATE TEL COMPANY MOBRIDGE TELCOMM ROBERTS COUNTY COOP SANBORN TEL COOP SIOUX VALLEY TEL. CO STOCKHOLM-STRANDBURG SULLY BUTTES TEL TRI-COUNTY TELCOM UNION TEL CO. VALLEY TELECOMM. VIVIAN TELEPHONE CO WESTERN TEL CO. WEST RIVER COOP U S WEST, INC SD  TENNESSEE ARDMORE TEL CO	\$798,456 \$126,937 \$197,595 \$327,595 \$327,590 \$235,241 \$607,490 \$284,947 \$441,710 \$547,860 \$563,300 \$338,069 \$1,429,226 \$132,589 \$188,744 \$325,474 \$1,140,818 \$189,831 \$863,778 \$0 \$26,005,629 \$1,497,901	\$163,416 \$652,296 \$231,876 \$193,896 \$401,556 \$185,556 \$520,188 \$282,588 \$396,252 \$566,916 \$598,380 \$254,316 \$1,381,800 \$107,388 \$200,880 \$362,016 \$1,303,980 \$161,652 \$791,664 \$0	\$163,008 \$661,248 \$342,756 \$220,188 \$440,460 \$188,184 \$508,128 \$289,512 \$399,708 \$798,660 \$633,828 \$271,572 \$1,817,628 \$105,624 \$203,004 \$783,420 \$1,637,820 \$168,144 \$850,068 \$0	\$40,752 \$165,312 \$85,689 \$55,047 \$110,115 \$47,046 \$127,032 \$72,378 \$99,927 \$199,665 \$158,457 \$67,893 \$454,407 \$26,406 \$50,751 \$195,855 \$409,455 \$409,455 \$42,036 \$212,517 \$0 \$7,361,571 \$281,763	\$40,752 \$165,312 \$85,689 \$55,047 \$110,115 \$47,046 \$127,032 \$72,378 \$99,927 \$199,665 \$158,457 \$67,893 \$454,407 \$26,406 \$50,751 \$195,855 \$409,455 \$409,455 \$42,036 \$212,517 \$0 \$7,463,157 \$281,763	\$40,752 \$165,312 \$85,689 \$55,047 \$110,115 \$47,046 \$127,032 \$72,378 \$99,927 \$199,665 \$158,457 \$67,893 \$454,407 \$26,406 \$50,751 \$195,855 \$409,455 \$409,455 \$42,036 \$212,517 \$0	\$139,620 \$40,752 \$165,312 \$85,689 \$55,047 \$110,115 \$47,046 \$127,032 \$72,378 \$99,927 \$199,665 \$158,457 \$67,893 \$454,407 \$26,406 \$50,751 \$195,855 \$409,455 \$42,036 \$212,517 \$0 \$7,515,717
391667 391668 391669 391670 391671 391674 391676 391679 391680 391682 391684 391688 391688 391688 391689 395145 TOTAL 290280 290552 290553 290554 290557	JAMES VALLEY COOP JEFFERSON TEL CO - SD KADOKA TELEPHONE CO KENNEBEC TEL CO MCCOOK COOP TEL CO MIDSTATE TEL COMPANY MOBRIDGE TELCOMM ROBERTS COUNTY COOP SANBORN TEL COOP SIOUX VALLEY TEL. CO STOCKHOLM-STRANDBURG SULLY BUTTES TEL TRI-COUNTY TELCOM UNION TEL CO. VALLEY TELECOMM. VIVIAN TELEPHONE CO WESTERN TEL CO. WEST RIVER COOP U S WEST, INC SD  TENNESSEE ARDMORE TEL CO CENTURYTEL-ADAMSVILL BEN LOMAND RURAL BLEDSOE TEL COOP CENTURY-CLAIBORNE	\$798,456 \$126,937 \$197,595 \$327,520 \$235,241 \$607,490 \$284,947 \$441,710 \$547,860 \$563,300 \$338,069 \$1,429,226 \$132,589 \$188,744 \$325,474 \$1,140,818 \$189,831 \$863,778 \$0 \$26,005,629 \$1,497,901 \$2,327,009 \$1,724,327 \$555,334 \$1,635,960	\$163,416 \$652,296 \$231,876 \$193,896 \$401,556 \$185,556 \$520,188 \$282,588 \$396,252 \$566,916 \$598,380 \$254,316 \$1,381,800 \$107,388 \$200,880 \$362,016 \$1,303,980 \$161,652 \$791,664 \$0	\$163,008 \$661,248 \$342,756 \$220,188 \$440,460 \$188,184 \$508,128 \$289,512 \$399,708 \$798,660 \$633,828 \$271,572 \$1,817,628 \$105,624 \$203,004 \$783,420 \$1,637,820 \$168,144 \$850,068 \$0 \$29,856,162 \$1,127,052 \$2,929,068 \$1,505,004 \$563,040 \$2,300,985	\$40,752 \$165,312 \$85,689 \$55,047 \$110,115 \$47,046 \$127,032 \$72,378 \$99,927 \$199,665 \$158,457 \$67,893 \$454,407 \$26,406 \$50,751 \$195,855 \$409,455 \$42,036 \$212,517 \$0 \$7,361,571 \$281,763 \$715,593 \$376,251 \$140,760 \$552,327	\$40,752 \$165,312 \$85,689 \$55,047 \$110,115 \$47,046 \$127,032 \$72,378 \$99,927 \$199,665 \$158,457 \$67,893 \$454,407 \$26,406 \$50,751 \$195,855 \$409,455 \$42,036 \$212,517 \$0 \$7,463,157 \$281,763 \$730,785 \$376,251 \$140,760 \$571,146	\$40,752 \$165,312 \$85,689 \$55,047 \$110,115 \$47,046 \$127,032 \$72,378 \$99,927 \$199,665 \$158,457 \$67,893 \$454,407 \$26,406 \$50,751 \$195,855 \$409,455 \$42,036 \$212,517 \$0 \$7,515,717 \$281,763 \$741,345 \$376,251 \$140,760 \$588,756	\$139,620 \$40,752 \$165,312 \$85,689 \$55,047 \$110,115 \$47,046 \$127,032 \$72,378 \$99,927 \$199,665 \$158,457 \$67,893 \$454,407 \$26,406 \$50,751 \$195,855 \$409,455 \$42,036 \$212,517 \$0 \$7,515,717 \$281,763 \$741,345 \$376,251 \$140,760 \$588,756
391667 391668 391669 391670 391671 391674 391676 391680 391682 391684 391685 391688 391688 391689 395145 TOTAL 290280 290552 290553 290554 290557 290559	JAMES VALLEY COOP JEFFERSON TEL CO -SD KADOKA TELEPHONE CO KENNEBEC TEL CO MCCOOK COOP TEL CO MIDSTATE TEL COMPANY MOBRIDGE TELCOMP ROBERTS COUNTY COOP SANBORN TEL COOP SIOUX VALLEY TEL. CO STOCKHOLM-STRANDBURG SULLY BUTTES TEL TRI-COUNTY TELCOM UNION TEL CO, VALLEY TELECOMM. VIVIAN TELEPHONE CO WESTERN TEL CO. WEST RIVER COOP U S WEST, INC SD  TENNESSEE  ARDMORE TEL CO CENTURYTEL-ADAMSVILL BEN LOMAND RURAL BLEDSOE TEL COOP CENTURY-CLAIBORNE CONCORD TEL EXCHANGE	\$798,456 \$126,937 \$197,595 \$327,520 \$235,241 \$607,490 \$284,947 \$441,710 \$547,860 \$563,300 \$338,069 \$1,429,226 \$132,589 \$188,744 \$325,474 \$1,140,818 \$189,831 \$863,778 \$0 \$2,327,009 \$1,724,327 \$555,334 \$1,635,960 \$1,364,012	\$163,416 \$652,296 \$231,876 \$193,896 \$401,556 \$185,556 \$520,188 \$282,588 \$396,252 \$566,916 \$598,380 \$254,316 \$1,381,800 \$107,388 \$200,880 \$362,016 \$1,303,980 \$161,652 \$791,664 \$0 \$29,182,290 \$1,050,576 \$2,583,660 \$1,485,216 \$562,608 \$1,982,592 \$857,796	\$163,008 \$661,248 \$342,756 \$220,188 \$440,460 \$188,184 \$508,128 \$289,512 \$399,708 \$798,660 \$633,828 \$271,572 \$1,817,628 \$105,624 \$203,004 \$783,420 \$1,637,820 \$168,144 \$850,068 \$0 \$29,856,162 \$1,127,052 \$2,929,068 \$1,505,004 \$563,004 \$23,009,85 \$981,168	\$40,752 \$165,312 \$85,689 \$55,047 \$110,115 \$47,046 \$127,032 \$72,378 \$99,927 \$199,665 \$158,457 \$67,893 \$454,407 \$26,406 \$50,751 \$195,855 \$409,455 \$42,036 \$212,517 \$0 \$7,361,571 \$281,763 \$715,593 \$376,251 \$140,760 \$552,327 \$245,292	\$40,752 \$165,312 \$85,689 \$55,047 \$110,115 \$47,046 \$127,032 \$72,378 \$99,927 \$199,665 \$158,457 \$67,893 \$454,407 \$26,406 \$50,751 \$195,855 \$409,455 \$409,455 \$42,036 \$212,517 \$0 \$7,463,157 \$281,763 \$730,785 \$376,251 \$140,760 \$571,146 \$245,292	\$40,752 \$165,312 \$85,689 \$55,047 \$110,115 \$47,046 \$127,032 \$72,378 \$99,927 \$199,665 \$158,457 \$67,893 \$454,407 \$26,406 \$50,751 \$195,855 \$409,455 \$409,455 \$42,036 \$212,517 \$0 \$7,515,717 \$281,763 \$741,345 \$376,251 \$140,760 \$588,756 \$245,292	\$139,620 \$40,752 \$165,312 \$85,689 \$55,047 \$110,115 \$47,046 \$127,032 \$72,378 \$99,927 \$199,665 \$158,457 \$67,893 \$454,407 \$26,406 \$50,751 \$195,855 \$409,455 \$409,455 \$409,455 \$412,517 \$0 \$7,515,717 \$281,763 \$741,345 \$376,251 \$140,760 \$588,756 \$245,292
391667 391668 391669 391670 391671 391674 391676 391680 391682 391684 391685 391688 391688 391689 395145 TOTAL 290280 290552 290553 290554 290557 290559 290561	JAMES VALLEY COOP JEFFERSON TEL CO -SD KADOKA TELEPHONE CO KENNEBEC TEL CO MCCOOK COOP TEL CO MIDSTATE TEL COMPANY MOBRIDGE TELCOMM ROBERTS COUNTY COOP SANBORN TEL COOP SIOUX VALLEY TEL. CO STOCKHOLM-STRANDBURG SULLY BUTTES TEL TRI-COUNTY TELCOM UNION TEL CO. VALLEY TELECOMM. VIVIAN TELEPHONE CO WESTERN TEL CO. WEST RIVER COOP U S WEST, INC SD  TENNESSEE ARDMORE TEL CO CENTURYTEL-ADAMSVILL BEN LOMAND RURAL BLEDSOE TEL COOP CENTURY-CLAIBORNE CONCORD TEL EXCHANGE CROCKETT TEL CO	\$798,456 \$126,937 \$197,595 \$327,520 \$235,241 \$607,490 \$284,947 \$441,710 \$547,860 \$563,300 \$338,069 \$1,429,226 \$132,589 \$188,744 \$325,474 \$1,140,818 \$189,831 \$863,778 \$0 \$26,005,629 \$1,724,327 \$555,334 \$1,635,960 \$1,364,012 \$377,527	\$163,416 \$652,296 \$231,876 \$193,896 \$401,556 \$185,556 \$520,188 \$282,588 \$396,252 \$566,916 \$598,380 \$254,316 \$1,381,800 \$107,388 \$200,880 \$362,016 \$1,303,980 \$161,652 \$791,664 \$0 \$29,182,290 \$1,050,576 \$2,583,660 \$1,485,216 \$562,608 \$1,982,592 \$857,796 \$364,992	\$163,008 \$661,248 \$342,756 \$220,188 \$440,460 \$188,184 \$508,128 \$289,512 \$399,708 \$798,660 \$633,828 \$271,572 \$1,817,628 \$105,624 \$203,004 \$783,420 \$1,637,820 \$168,144 \$850,068 \$0 \$29,856,162 \$1,127,052 \$2,929,068 \$1,505,004 \$563,040 \$2,300,985 \$981,168 \$345,000	\$40,752 \$165,312 \$85,689 \$55,047 \$110,115 \$47,046 \$127,032 \$72,378 \$99,927 \$199,665 \$158,457 \$67,893 \$454,407 \$26,406 \$50,751 \$195,855 \$409,455 \$42,036 \$212,517 \$0 \$7,361,571 \$1,593 \$715,593 \$376,251 \$140,760 \$552,327 \$245,292 \$86,250	\$40,752 \$165,312 \$85,689 \$55,047 \$110,115 \$47,046 \$127,032 \$72,378 \$99,927 \$199,665 \$158,457 \$67,893 \$454,407 \$26,406 \$50,751 \$195,855 \$409,455 \$42,036 \$212,517 \$0 \$7,463,157 \$281,763 \$730,785 \$376,251 \$140,760 \$571,146 \$245,292 \$86,250	\$40,752 \$165,312 \$85,689 \$55,047 \$110,115 \$47,046 \$127,032 \$72,378 \$99,927 \$199,665 \$158,457 \$67,893 \$454,407 \$26,406 \$50,751 \$195,855 \$409,455 \$42,036 \$212,517 \$0 \$7,515,717 \$281,763 \$741,345 \$376,251 \$140,760 \$588,756 \$2445,292 \$86,250	\$139,620 \$40,752 \$165,312 \$85,689 \$55,047 \$110,115 \$47,046 \$127,032 \$72,378 \$99,927 \$199,665 \$158,457 \$67,893 \$454,407 \$26,406 \$50,751 \$195,855 \$409,455 \$42,036 \$212,517 \$0 \$7,515,717 \$281,763 \$741,345 \$376,251 \$140,760 \$588,756 \$245,292 \$86,250
391667 391668 391669 391670 391671 391674 391679 391680 391682 391684 391685 391688 391688 391689 395145 TOTAL 290280 290552 290553 290554 290557 290561 290561 290562	JAMES VALLEY COOP JEFFERSON TEL CO -SD KADOKA TELEPHONE CO KENNEBEC TEL CO MCCOOK COOP TEL CO MIDSTATE TEL COMPANY MOBRIDGE TELCOMM ROBERTS COUNTY COOP SANBORN TEL COOP SIOUX VALLEY TEL. CO STOCKHOLM-STRANDBURG SULLY BUTTES TEL TRI-COUNTY TELCOM UNION TEL CO. VALLEY TELECOMM. VIVIAN TELEPHONE CO WESTERN TEL CO. WEST RIVER COOP U S WEST, INC SD  TENNESSEE ARDMORE TEL CO CENTURYTEL-ADAMSVILL BEN LOMAND RURAL BLEDSOE TEL COOP CENTURY-CLAIBORNE CONCORD TEL EXCHANGE CROCKETT TEL CO DEKALB TEL COOP	\$798,456 \$126,937 \$197,595 \$327,520 \$235,241 \$607,490 \$284,947 \$441,710 \$547,860 \$563,300 \$338,069 \$1,429,226 \$132,589 \$188,744 \$325,474 \$1,140,818 \$189,831 \$863,778 \$0 \$26,005,629 \$1,497,901 \$2,327,009 \$1,724,327 \$555,334 \$1,635,960 \$1,364,012 \$377,527 \$1,504,417	\$163,416 \$652,296 \$231,876 \$193,896 \$401,556 \$185,556 \$520,188 \$282,588 \$396,252 \$566,916 \$598,380 \$254,316 \$1,381,800 \$107,388 \$200,880 \$362,016 \$1,303,980 \$161,652 \$791,664 \$0 \$29,182,290 \$1,050,576 \$2,583,660 \$1,485,216 \$562,608 \$1,982,592 \$857,796 \$364,992 \$3,755,760	\$163,008 \$661,248 \$342,756 \$220,188 \$440,460 \$188,184 \$508,128 \$289,512 \$399,708 \$798,660 \$633,828 \$271,572 \$1,817,622 \$105,624 \$203,004 \$783,420 \$1,637,820 \$168,144 \$850,068 \$0 \$29,856,162 \$1,127,052 \$2,929,068 \$1,505,004 \$563,040 \$2,300,985 \$981,168 \$345,000 \$3,348,336	\$40,752 \$165,312 \$85,689 \$55,047 \$110,115 \$47,046 \$127,032 \$72,378 \$99,927 \$199,665 \$158,457 \$67,893 \$454,407 \$26,406 \$50,751 \$195,855 \$409,455 \$42,036 \$212,517 \$0 \$7,361,571 \$281,763 \$715,593 \$376,251 \$140,760 \$552,327 \$245,292 \$86,250 \$837,084	\$40,752 \$165,312 \$85,689 \$55,047 \$110,115 \$47,046 \$127,032 \$72,378 \$99,927 \$199,665 \$158,457 \$67,893 \$454,407 \$26,406 \$50,751 \$195,855 \$409,455 \$42,036 \$212,517 \$0 \$7,463,157 \$281,763 \$730,785 \$376,251 \$140,760 \$571,146 \$245,292 \$86,250 \$837,084	\$40,752 \$165,312 \$85,689 \$55,047 \$110,115 \$47,046 \$127,032 \$72,378 \$99,927 \$199,665 \$158,457 \$67,893 \$454,407 \$26,406 \$50,751 \$195,855 \$409,455 \$42,036 \$212,517 \$0 \$7,515,717 \$281,763 \$741,345 \$376,251 \$140,760 \$588,756 \$245,292 \$86,250 \$837,084	\$139,620 \$40,752 \$165,312 \$85,689 \$55,047 \$110,115 \$47,046 \$127,032 \$72,378 \$99,927 \$199,665 \$158,457 \$67,893 \$454,407 \$26,406 \$50,751 \$195,855 \$409,455 \$42,036 \$212,517 \$0 \$7,515,717 \$281,763 \$741,345 \$376,251 \$140,760 \$588,756 \$245,292 \$86,250 \$837,084
391667 391668 391669 391670 391671 391674 391676 391677 391680 391682 391684 391685 391688 391688 391689 395145 TOTAL 290280 290552 290553 290554 290557 290561 290562 290562	JAMES VALLEY COOP JEFFERSON TEL CO -SD KADOKA TELEPHONE CO KENNEBEC TEL CO MCCOOK COOP TEL CO MIDSTATE TEL COMPANY MOBRIDGE TELCOMM ROBERTS COUNTY COOP SANBORN TEL COOP SIOUX VALLEY TEL. CO STOCKHOLM-STRANDBURG SULLY BUTTES TEL TRI-COUNTY TELCOM UNION TEL CO. VALLEY TELECOMM. VIVIAN TELEPHONE CO WESTERN TEL CO. WEST RIVER COOP U S WEST, INC SD  TENNESSEE ARDMORE TEL CO CENTURYTEL-ADAMSVILL BEN LOMAND RURAL BLEDSOE TEL COOP CENTURY-CLAIBORNE CONCORD TEL EXCHANGE CROCKETT TEL CO	\$798,456 \$126,937 \$197,595 \$327,520 \$235,241 \$607,490 \$284,947 \$441,710 \$547,860 \$563,300 \$338,069 \$1,429,226 \$132,589 \$188,744 \$325,474 \$1,140,818 \$189,831 \$863,778 \$0 \$26,005,629 \$1,724,327 \$555,334 \$1,635,960 \$1,364,012 \$377,527	\$163,416 \$652,296 \$231,876 \$193,896 \$401,556 \$185,556 \$520,188 \$282,588 \$396,252 \$566,916 \$598,380 \$254,316 \$1,381,800 \$107,388 \$200,880 \$362,016 \$1,303,980 \$161,652 \$791,664 \$0 \$29,182,290 \$1,050,576 \$2,583,660 \$1,485,216 \$562,608 \$1,982,592 \$857,796 \$364,992	\$163,008 \$661,248 \$342,756 \$220,188 \$440,460 \$188,184 \$508,128 \$289,512 \$399,708 \$798,660 \$633,828 \$271,572 \$1,817,628 \$105,624 \$203,004 \$783,420 \$1,637,820 \$168,144 \$850,068 \$0 \$29,856,162 \$1,127,052 \$2,929,068 \$1,505,004 \$563,040 \$2,300,985 \$981,168 \$345,000	\$40,752 \$165,312 \$85,689 \$55,047 \$110,115 \$47,046 \$127,032 \$72,378 \$99,927 \$199,665 \$158,457 \$67,893 \$454,407 \$26,406 \$50,751 \$195,855 \$409,455 \$42,036 \$212,517 \$0 \$7,361,571 \$281,763 \$715,593 \$376,251 \$140,760 \$552,327 \$245,292 \$86,250 \$837,084 \$257,292	\$40,752 \$165,312 \$85,689 \$55,047 \$110,115 \$47,046 \$127,032 \$72,378 \$99,927 \$199,665 \$158,457 \$67,893 \$454,407 \$26,406 \$50,751 \$195,855 \$409,455 \$42,036 \$212,517 \$0 \$7,463,157 \$281,763 \$730,785 \$376,251 \$140,760 \$571,146 \$245,292 \$86,250 \$837,084 \$257,292	\$40,752 \$165,312 \$85,689 \$55,047 \$110,115 \$47,046 \$127,032 \$72,378 \$99,927 \$199,665 \$158,457 \$67,893 \$454,407 \$26,406 \$50,751 \$195,855 \$409,455 \$42,036 \$212,517 \$0 \$7,515,717 \$281,763 \$741,345 \$376,251 \$140,760 \$588,756 \$245,292 \$86,250 \$837,084 \$257,292	\$139,620 \$40,752 \$165,312 \$85,689 \$55,047 \$110,115 \$47,046 \$127,032 \$72,378 \$99,927 \$199,665 \$158,457 \$67,893 \$454,407 \$26,406 \$50,751 \$195,855 \$409,455 \$42,036 \$212,517 \$0 \$7,515,717 \$281,763 \$741,345 \$376,251 \$140,760 \$588,756 \$245,292 \$86,250 \$837,084 \$257,292
391667 391668 391669 391670 391671 391674 391679 391680 391682 391684 391685 391688 391688 391689 395145 TOTAL 290280 290552 290553 290554 290557 290561 290561 290562	JAMES VALLEY COOP JEFFERSON TEL CO - SD KADOKA TELEPHONE CO KENNEBEC TEL CO MCCOOK COOP TEL CO MIDSTATE TEL COMPANY MOBRIDGE TELCOMM ROBERTS COUNTY COOP SANBORN TEL COOP SIOUX VALLEY TEL. CO STOCKHOLM-STRANDBURG SULLY BUTTES TEL TRI-COUNTY TELCOM UNION TEL CO. VALLEY TELECOMM. VIVIAN TELEPHONE CO WESTERN TEL CO. WEST RIVER COOP U S WEST, INC SD  TENNESSEE ARDMORE TEL CO CENTURYTEL-ADAMSVILL BELDSOE TEL COOP CENTURY-CLAIBORNE CONCORD TEL EXCHANGE CROCKETT TEL CO DEKALB TEL COOP HIGHLAND TEL COOP-TN	\$798,456 \$126,937 \$197,595 \$327,520 \$235,241 \$607,490 \$284,947 \$441,710 \$547,860 \$563,300 \$338,069 \$1,429,226 \$132,589 \$188,744 \$325,474 \$1,140,818 \$189,831 \$863,778 \$0 \$26,005,629 \$1,497,901 \$2,327,009 \$1,724,327 \$555,334 \$1,635,960 \$1,364,012 \$377,527 \$1,504,417 \$1,166,035	\$163,416 \$652,296 \$231,876 \$193,896 \$401,556 \$185,556 \$520,188 \$282,588 \$396,252 \$566,916 \$598,380 \$254,316 \$1,381,800 \$107,388 \$200,880 \$362,016 \$1,303,980 \$161,652 \$791,664 \$0 \$2,583,660 \$1,485,216 \$562,608 \$1,982,592 \$857,796 \$364,992 \$3,755,760 \$1,060,992	\$163,008 \$661,248 \$342,756 \$220,188 \$440,460 \$188,184 \$508,128 \$289,512 \$399,708 \$798,660 \$633,828 \$271,572 \$1,817,628 \$105,624 \$203,004 \$783,420 \$1,637,820 \$168,144 \$850,068 \$0 \$29,856,162 \$1,127,052 \$2,929,068 \$1,505,004 \$563,040 \$2,300,985 \$981,168 \$345,000 \$3,348,336 \$1,029,168	\$40,752 \$165,312 \$85,689 \$55,047 \$110,115 \$47,046 \$127,032 \$72,378 \$99,927 \$199,665 \$158,457 \$67,893 \$454,407 \$26,406 \$50,751 \$195,855 \$409,455 \$42,036 \$212,517 \$0 \$7,361,571 \$281,763 \$715,593 \$376,251 \$140,760 \$552,327 \$245,292 \$86,250 \$837,084	\$40,752 \$165,312 \$85,689 \$55,047 \$110,115 \$47,046 \$127,032 \$72,378 \$99,927 \$199,665 \$158,457 \$67,893 \$454,407 \$26,406 \$50,751 \$195,855 \$409,455 \$42,036 \$212,517 \$0 \$7,463,157 \$281,763 \$730,785 \$376,251 \$140,760 \$571,146 \$245,292 \$86,250 \$837,084	\$40,752 \$165,312 \$85,689 \$55,047 \$110,115 \$47,046 \$127,032 \$72,378 \$99,927 \$199,665 \$158,457 \$67,893 \$454,407 \$26,406 \$50,751 \$195,855 \$409,455 \$42,036 \$212,517 \$0 \$7,515,717 \$281,763 \$741,345 \$376,251 \$140,760 \$588,756 \$245,292 \$86,250 \$837,084	\$139,620 \$40,752 \$165,312 \$85,689 \$55,047 \$110,115 \$47,046 \$127,032 \$72,378 \$99,927 \$199,665 \$158,457 \$67,893 \$454,407 \$26,406 \$50,751 \$195,855 \$409,455 \$42,036 \$212,517 \$0 \$7,515,717 \$281,763 \$741,345 \$376,251 \$140,760 \$588,756 \$245,292 \$86,250 \$837,084

Table 3.15
Total High Cost Support Payment Projections by Study Area

				•				
Study Area		1998	1999	2000	2000	2000	2000	2000
ID Code	Study Area Name	Total	Total	Total	1st Quarter	2nd Quarter	3rd Quarter	4th Quarter
	TENNESSEE (CONT.)							
290571	MILLINGTON TEL CO	\$904,700	\$1,278,444	\$1,177,032	\$294,258	\$294,258	\$294,258	\$294,258
290573	NORTH CENTRAL COOP	\$1,984,470	\$2,252,292	\$2,483,013	\$560,310	\$627,885	\$647,409	\$647,409
290574	CENTURYTEL-OOLTEWAH	\$676,137	\$545,316	\$609,156	\$152,289	\$152,289	\$152,289	\$152,289
290575	TENNESSEE TEL CO	\$3,013,992	\$4,099,908	\$3,919,008	\$977,319	\$977,319	\$982,185	\$982,185
290576	PEOPLES TEL CO	\$408,360	\$402,216	\$371,124	\$92,781	\$92,781	\$92,781	\$92,781
290578	TELLICO TEL CO	\$732,158	\$938,391	\$1,053,912	\$263,478	\$263,478	\$263,478	\$263,478
290579	TWIN LAKES TEL COOP	\$2,308,827	\$1,968,600	\$1,732,644	\$433,161	\$433,161	\$433,161	\$433,161
290580	CITIZENS-VOLUNTEER	\$410,255	\$748,788	\$567,228	\$141,807	\$141,807	\$141,807	\$141,807
290581	UTC OF TN	\$704,721	\$662,688	\$738,756	\$184,689	\$184,689	\$184,689	\$184,689
290583	WEST TENNESSEE TEL	\$383,051	\$380,148	\$380,988	\$95,247	\$95,247	\$95,247	\$95,247
290584	YORKVILLE TEL COOP	\$303,615	\$293,064	\$286,884	\$71,721	\$71,721	\$71,721	\$71,721
294336	CUC DBA CITIZENS-TN	\$1,380,609	\$1,161,180	\$1,595,292	\$398,823	\$398,823	\$398,823	\$398,823
295185	SO. CENTRAL BELL -TN	\$0	\$0	\$0	\$0	\$0	\$0	\$0
TOTAL	TEVAC	\$122 102 E10	¢110 EEE E20	¢117 625 007	\$20.24E.644	¢20 424 065	¢20,402,640	¢20,402,640
440425	TEXAS  CAMERON TEL CO TEXAS	\$122,103,519	\$119,556,528	\$117,635,907	\$29,215,644 \$133,953	\$29,434,965	\$29,492,649	\$29,492,649 \$133,953
440425	BLOSSOM TEL CO	\$330,261	\$470,628 \$110,952	\$535,812 \$110,916		\$133,953	\$133,953	\$27,729
	BIG BEND TEL CO INC	\$115,033 \$6,652,190	\$6,540,000	\$6,558,756	\$27,729 \$1,639,689	\$27,729 \$1,639,689	\$27,729 \$1,639,689	\$27,729
	BRAZORIA TEL CO	\$2,087,607	\$2,612,292	\$2,658,336	\$664,584	\$664,584	\$664,584	\$664,584
442040	BRAZONIA TEL CO BRAZOS TEL COOP INC	\$1,184,118	\$1,220,040	\$1,169,835	\$265,236	\$268,569	\$318,015	\$318,015
442041	NORTH TEXAS TEL. CO.						\$30,096	
442043 442046	CAP ROCK TEL COOP	\$125,706 \$754,283	\$107,208 \$785,016	\$120,384 \$757,488	\$30,096 \$189,372	\$30,096 \$189,372	\$30,096 \$189,372	\$30,096 \$189,372
442046	CENTRAL TEXAS CO-OP	\$3,482,497	\$3,614,088	\$3,658,728	\$914,682	\$169,372	\$169,372 \$914,682	\$169,372
442052 442057	COLEMAN COUNTY CO-OP	\$3,482,497 \$788,204	\$3,614,088	\$3,658,728 \$1,042,872	\$260,718	\$914,682	\$914,682 \$260,718	\$914,682
442057	COLORADO VALLEY TEL	\$2,429,515	\$2,603,568	\$2,929,212	\$732,303	\$732,303	\$732,303	\$732,303
442059 442060	COLORADO VALLEY TEL	\$2,429,515 \$683,845	\$2,603,568	\$2,929,212 \$862,428	\$732,303 \$215,607	\$732,303 \$215,607	\$732,303 \$215,607	\$732,303 \$215,607
442060	COMMUNITY TEL CO	\$588,709	\$669,756	\$604,500	\$215,607 \$151,125	\$215,607 \$151,125	\$215,607 \$151,125	\$215,607
442061	CUMBY TEL COOP INC	\$340,301	\$287,004	\$415,152	\$103,788	\$103,788	\$103,788	\$103,788
442066	DELL TEL. CO-OP - TX	\$1,774,462	\$1,991,676	\$2,018,232	\$504,558	\$504,558	\$504,558	\$504,558
442068	EASTEX TEL COOP INC	\$6,938,623	\$6,657,504	\$7,126,608	\$1,781,652	\$1,781,652	\$1,781,652	\$1,781,652
	ELECTRA TELEPHONE CO	\$1,462,127	\$1,386,168	\$1,519,164	\$379,791	\$379,791	\$379,791	\$379,791
442070	ETEX TEL COOP INC	\$3,001,389	\$3,319,728	\$3,519,972	\$879,993	\$879,993	\$879,993	\$879,993
442070	FIVE AREA TEL CO-OP	\$1,135,008	\$1,432,728	\$1,213,872	\$287,754	\$302,766	\$311,676	\$311,676
	FORT BEND TEL CO	\$2,169,125	\$1,827,180	\$2,145,864	\$536,466	\$536,466	\$536,466	\$536,466
442072	BORDER TO BORDER	\$550,779	\$594,852	\$613,536	\$153,384	\$153,384	\$153,384	\$153,384
442076	GANADO TELEPHONE CO	\$646,650	\$897,672	\$1,003,740	\$250,935	\$250,935	\$250,935	\$250,935
442080	GTE SOUTHWEST INC-TX	\$51,428	\$0	\$0	\$0	\$0	\$0	\$0
442083	GUADALUPE VALLEY TEL	\$4,533,497	\$4,322,688	\$4,369,140	\$1,092,285	\$1,092,285	\$1,092,285	\$1,092,285
442084	UTC OF TEXAS INC	\$21,267,144	\$18,813,204	\$18,652,461	\$4,471,377	\$4,681,872	\$4,749,606	\$4,749,606
	HILL COUNTRY CO-OP	\$3,162,819	\$3,037,008	\$2,943,936	\$735,984	\$735,984	\$735,984	\$735,984
442090	ALENCO COMMUNICATION	\$2,101,020	\$1,533,240	\$2,067,516	\$516,879	\$516,879	\$516,879	\$516,879
442091	ETS TEL. CO., INC.	\$590,592	\$976,632	\$976,776	\$244,194	\$244,194	\$244,194	\$244,194
	INDUSTRY TEL CO	\$1,117,148	\$1,471,596	\$1,134,252	\$283,563	\$283,563	\$283,563	\$283,563
442097	KERRVILLE TEL CO	\$1,162,861	\$848,820	\$889,896	\$222,474	\$222,474	\$222,474	\$222,474
442101	CENTURYTEL-LK DALLAS	\$2,457,133	\$1,979,004	\$2,373,708	\$593,427	\$593,427	\$593,427	\$593,427
	LA WARD TEL EXCHANGE	\$518,676	\$600,180	\$611,004	\$152,751	\$152,751	\$152,751	\$152,751
	LAKE LIVINGSTON TEL	\$852,575	\$960,636	\$880,200	\$220,050	\$220,050	\$220,050	\$220,050
442105	LIPAN TEL CO	\$725,342	\$814,344	\$810,957	\$200,649	\$203,436	\$203,436	\$203,436
	LIVINGSTON TEL CO	\$518,054	\$492,156	\$487,068	\$121,767	\$121,767	\$121,767	\$121,767
442109	LUFKIN-CONROE TEL EX	\$8,205,282	\$8,472,768	\$6,820,128	\$1,705,032	\$1,705,032	\$1,705,032	\$1,705,032
	MID-PLAINS RURAL TEL	\$1,278,364	\$1,264,680	\$1,297,296	\$324,324	\$324.324	\$324,324	\$324,324
	CENTEL OF TEXAS	\$3,564,838	\$4,794,720	\$401,982	\$140,820	\$112,716	\$74,223	\$74,223
	MUENSTER TEL CORP-TX	\$1,565,198	\$1,836,300	\$1,987,821	\$483,705	\$501,372	\$501,372	\$501,372
-	CENTURYTEL-PORT ARAN	\$803,829	\$745,116	\$846,456	\$204,789	\$204,789	\$218,439	\$218,439
	PEOPLES TEL COOP -TX	\$2,138,563	\$2,577,300	\$2,598,816	\$649,704	\$649,704	\$649,704	\$649,704
	POKA-LAMBRO TEL COOP	\$1,781,514	\$1,468,224	\$1,497,924	\$374,481	\$374,481	\$374,481	\$374,481
	RIVIERA TEL CO INC	\$964,470	\$1,152,345	\$1,051,500	\$262,875	\$262,875	\$262,875	\$262,875
	SOUTHWEST TEXAS TEL	\$1,970,216	\$2,376,300	\$2,344,428	\$586,107	\$586,107	\$586,107	\$586,107
442140	CENTURYTEL-SAN MARCO	\$2,040,019	\$2,175,540	\$2,274,669	\$541,104	\$573,297	\$580,134	\$580,134
	SANTA ROSA TEL COOP	\$766,588	\$881,700	\$919,020	\$229,755	\$229,755	\$229,755	\$229,755
	SOUTH PLAINS TEL	\$579,942	\$584,688	\$572,352	\$143,088	\$143,088	\$143,088	\$143,088
	SUGAR LAND TEL CO	\$66,594	\$0	\$0	\$0	\$0	\$0	\$0
	TATUM TEL CO	\$692,722	\$667,176	\$673,884	\$168,471	\$168,471	\$168,471	\$168,471
442151	TAYLOR TEL CO-OP INC	\$1,534,280	\$942,204	\$913,620	\$228,405	\$228,405	\$228,405	\$228,405
442153	TEXAS-ALLTEL, INC.	\$4,909,033	\$4,670,760	\$4,992,768	\$1,248,192	\$1,248,192	\$1,248,192	\$1,248,192
	CONTEL TX DBA GTE TX	\$1,785,189	\$435,252	\$1,034,418	\$309,351	\$275,289	\$224,889	\$224,889
442159	VALLEY TEL CO-OP -TX	\$6,412,837	\$5,620,332	\$5,710,800	\$1,427,700	\$1,427,700	\$1,427,700	\$1,427,700
442166	WEST TEXAS RURAL TEL	\$2,057,861	\$1,753,923	\$2,175,072	\$543,768	\$543,768	\$543,768	\$543,768
	WES-TEX TEL CO-OP	\$679,739	\$566,640	\$709,488	\$177,372	\$177,372	\$177,372	\$177,372
442170	XIT RURAL TEL CO-OP	\$1,990,595	\$2,052,000	\$2,014,620	\$503,655	\$503,655	\$503,655	\$503,655
	ENMR TEL COOP-TX	\$17,123	\$21,240	\$16,524	\$4,131	\$4,131	\$4,131	\$4,131
	TEXAS (CONT.)				*			* *
	SOUTHWESTERN BELL-TX	\$0	\$0	\$0	\$0	\$0	\$0	\$0
445216			\$0	\$0	\$0	\$0	\$0	\$0
	W. T. SERVICES, INC	\$0	Ψ0					
449001		\$0 \$0	\$0	\$0	\$0	\$0	\$0	\$0
449001	W. T. SERVICES, INC			\$0	\$0	\$0	\$0	
449001	W. T. SERVICES, INC			\$0 \$10,763,100	\$0 \$2,690,775	\$0 \$2,690,775	\$0 \$2,690,775	
449001 449002 TOTAL 502277	W. T. SERVICES, INC XIT TELECOM & TECH  UTAH  CENTRAL UTAH TEL INC	\$0	\$0		\$2,690,775 \$110,991			\$2,690,775 \$110,991
449001 449002 TOTAL 502277	W. T. SERVICES, INC XIT TELECOM & TECH UTAH	\$0 \$9,109,789	\$0 \$11,405,544	\$10,763,100	\$2,690,775	\$2,690,775	\$2,690,775	\$2,690,775 \$110,991 \$149,832

Table 3.15
Total High Cost Support Payment Projections by Study Area

HASSIGN   VIRGINIA   S12,810,965   S12,863,007   S11,807,266   S6,038,214   S6,038,214   S6,038,214   S6,038,214   S7,007,007   S2,966,601   S2,96				ost Support Payrr		,,			
Section   Sect	Study Area		1998	1999	2000	2000	2000	2000	2000
Sevent Personal Service Telecom  1916-70	ID Code	Study Area Name	Total	Total	Total	1st Quarter	2nd Quarter	3rd Quarter	4th Quarter
Sevent Personal Service Telecom  1916-70									
502266   SUTION   STATE   ST								\$40,008	
SOUTH CENTRAL UTM    \$2,000.284   \$2,226.400   \$24,128.88   \$600.222   \$600									
S002200   S002									
Section   Sect									
STATE   STATE   COMM					. , ,				
504449    ANALOGOMURIA   12,410,626    23,400,626    23,									
SOUTH   SOUTH   STATE   SOUTH   SOUT									
SOSTING   STATES   SOSTING   SOSTI									
TOTAL VERMONT									
HADDSS   LUDIO TEL CO	505107	U S WEST, INC UT	\$0	\$0	\$0	\$0	\$0	\$0	\$0
HADDSS   LUDIO TEL CO	TOTAL	VERMONT	\$10.1E0.466	¢11 047 626	¢10.052.070	¢2.760.417	¢0 760 715	¢2 710 /10	¢2 710 410
140060   NORTHELOO   \$499.46   \$499.26   \$490.308   \$101.577   \$10									
14006    MORTHFIELD TELCO   S734,088   S490,294   S496,928   S324,908   S322,900   S32						* ,			
140006   SHOREMAM TEL CO INC.   S461,617   S496,818   S481,318   S121,284									
140066   HORFHAM TEL CO									
140069   WAITSTRIEDFAYSTON   \$3,474,068   \$3,222,002   \$3,042,002									
140969   WAITSFIELDFAYSTON   \$3.474.026   \$3.422.00   \$3.449.201   \$882.305   \$882.305   \$882.305   \$882.305   \$882.305   \$1.43331   \$1.43331   \$1.441.03T EL.OVT   \$1.943.641   \$1.92.792   \$2.313.440   \$5.373.690   \$7.373.69									
143331 MORTHLAND TELC CO-VT									
145115 NEW ENGLAND TEL-VT S1,943,441 \$1,382,792 \$331,791 \$124,164 \$116,793 \$44,647 \$476,607 \$763,600 \$7763									
147322 VERMONT TEL. CO-VT S3,146,083 S3,555,192 S3,134,640 \$783,66									
TOTAL VIRGINI SIANDS									
64390   VIRGINI SILANDS TEL				,		,	,	,	,-
HASSIGN   VIRGINIA	TOTAL	VIRGIN ISLANDS	\$16,251,136	\$23,004,864	\$24,152,856	\$6,038,214	\$6,038,214	\$6,038,214	\$6,038,214
190217   MARELIA TEL CORP   \$840.092   \$981.129   \$1.008.192   \$252.048   \$	643300	VIRGIN ISLANDS TEL		\$23,004,864	\$24,152,856				\$6,038,214
190217   MARELIA TEL CORP   \$840.092   \$981.129   \$1.008.192   \$252.048   \$									
190219   BUGGS ISLAND COOP		_							
190225   DURKE'S CARDENTEL   \$44,75   \$38,868   \$38,412   \$9,000   \$9,600   \$9,600   \$9,600   \$19025   CILFERN TEL COOP   \$496,291   \$471,396   \$1,505,028   \$376,257   \$376,2									\$252,048
190226   CITZENS TEL COOP   S-996.291   S471.396   S493.296   \$123.324   \$123.324   \$123.324   \$123.324   \$190236   CITTON FORGE WAYNES   \$1,771.423   \$1,546.272   \$15,050.288   \$376,257   \$376,25									
190226   CLIFTON FORGE WAYNES   \$1,771,423   \$1,546,272   \$1,505,028   \$376,257   \$376,257   \$376,257   \$376,257   \$376,257   \$397,256   \$10,304   \$27,576									
190233   CONTEL VA DEA GTE VA   \$20, 447   \$50									
19026  NORTH RIVER TEL COOP   \$105,379   \$99,756   \$110,304   \$27,576   \$2							. ,		
190237   HIGHLAND TEL COOP   \$188,392   \$195,694   \$176,496   \$44,124   \$44,124   \$44,124   \$44,124   \$94,129   \$190238   NEW HOPE TEL CO - VA   \$91,000   \$83,352   \$237,612   \$24,453									
190239   MT GROVE-WILLIAMSVIL   \$309,930   \$21,708   \$237,612   \$59,403   \$59,403   \$59,403   \$59,403   \$90,239   PEMBROKE TEL COOP   \$251,983   \$21,544   \$22,455   \$24,455									
190239   NEW HOPE TEL CO - VA   S91 .030   S83.352   S97.812   \$24.453   \$24.453   \$24.453   \$24.453   \$24.453   \$24.453   \$24.453   \$24.454   \$25.043   \$24.654   \$25.043   \$25.760   \$25.1983   \$24.553   \$24.553   \$24.455   \$25.760   \$25.760   \$25.1983   \$24.553   \$24.455   \$25.760   \$25.760   \$25.960									
190242   PEDPLES MUTLAL TEL   \$530,594   \$438,000   \$497,666   \$124,416   \$124,416   \$124,416   \$124,416   \$124,416   \$124,416   \$124,416   \$124,416   \$124,416   \$124,416   \$124,416   \$124,416   \$124,416   \$124,416   \$124,416   \$124,416   \$124,416   \$140,000   \$497,666   \$124,410   \$1,000,000   \$497,666   \$124,410   \$1,000,000   \$497,666   \$124,410   \$1,000,000   \$497,666   \$124,400   \$1,015,188   \$1,026,960   \$256,740   \$2									
190248   PEOPLES MUTUAL TEL									
190248   SCOTT COUNTY COOP   \$553.273   \$539.676   \$599.272   \$148,068   \$148,068   \$144,068   \$144,068   \$149.068   \$144.621   \$1									
190249   ROANOKE & BOTETOURT   \$1,426,363   \$1,623,288   \$1,614,852   \$403,713   \$403,									
190250   SHENANDOAH TEL CO   \$1,244 001   \$1,015,188   \$1,026,980   \$256,74									
190253   VIRGINIA TEL CO									
190254   CENTEL OF VIRGINIA   \$1,395,827   \$1,184,748   \$1,457,808   \$225,909   \$473,352   \$379,233   \$379,233   \$390,479   GT E SOUTH INCVA   \$2,044,354   \$2,558,664   \$1,583,928   \$395,982									
199079   GTE SOUTH INC VA   \$2,044,354   \$2,558,664   \$1,583,228   \$395,982   \$395,									
190567   UNITED INTER-MT-VA									
193020   NEW CASTLE TEL. CO.   \$614,197   \$615,246   \$578,484   \$1144,621   \$144,621   \$144,621   \$144,621   \$10,684,621   \$10									
TOTAL   WASHINGTON			-						
TOTAL WASHINGTON \$41,764,358 \$43,010,808 \$42,612,474 \$10,634,517 \$10,641,825 \$10,668,066 \$10,668,066 \$22400 UTC OF THE NW-WA \$1,249,035 \$1,181,616 \$240,624 \$47,970 \$47,970 \$72,342 \$72,342 \$22,404 \$301,712 \$1,000 \$12,280 \$122,280									
522400         UTC OF THE NW-WA         \$1,249,035         \$1,11,616         \$240,624         \$47,970         \$47,970         \$72,342         \$72,342         \$72,342         \$12,280         \$12,2180         \$12,280         \$12,280         \$12,280         \$12,280         \$12,280         \$12,280         \$12,280         \$12,280         \$12,280         \$12,280<			* -	* -	**	**	* -	* -	
522404         ASOTIN TEL - WA         \$496,725         \$555,828         \$489,120         \$122,280         \$132,280         \$122,280         \$122,280         \$132,280         \$122,280         \$122,280         \$122,280         \$122,280         \$122,280         \$122,280         \$122,280         \$132,280         \$122,280         \$132,280         \$122,280         \$132,280         \$122,280	TOTAL	WASHINGTON	\$41,764,358	\$43,010,808	\$42,612,474	\$10,634,517	\$10,641,825	\$10,668,066	\$10,668,066
522404         ASOTIN TEL - WA         \$496,725         \$555,828         \$489,120         \$122,280         \$10,172         \$5,810,	522400	UTC OF THE NW-WA	\$1,249,035	\$1,181,616	\$240,624	\$47,970		\$72,342	\$72,342
522408         CENTURYTEL-WASHINGTO         \$23,016,700         \$23,152,692         \$23,240,688         \$5,810,172         \$5,912         \$5		ASOTIN TEL - WA	4		<b>.</b>		<b>.</b>	<u> </u>	\$122,280
522412         ELLENSBURG TEL CO         \$986,385         \$1,151,220         \$1,721,784         \$430,446         \$430,446         \$430,446         \$430,446         \$430,446         \$430,446         \$2416         GTE NORTHWEST INC-WA         \$399,272         \$0 <td< td=""><td></td><td>CENTURYTEL-WASHINGTO</td><td>\$23,016,700</td><td>\$23,152,692</td><td></td><td>\$5,810,172</td><td>\$5,810,172</td><td>\$5,810,172</td><td>\$5,810,172</td></td<>		CENTURYTEL-WASHINGTO	\$23,016,700	\$23,152,692		\$5,810,172	\$5,810,172	\$5,810,172	\$5,810,172
522416         GTE NORTHWEST INC-WA         \$399,272         \$0         \$0         \$0         \$0         \$0           522417         HAT ISLAND TEL CO         \$17,203         \$13,584         \$20,076         \$5,019         \$5,024         \$159,024         \$159,024         \$159,024									\$89,802
522417         HAT ISLAND TEL CO         \$17,203         \$13,584         \$20,076         \$5,019         \$5,019         \$5,019         \$5,019         \$5,019         \$5,019         \$5,019         \$5,019         \$5,019         \$5,019         \$5,019         \$50,019         \$50,019         \$22418         HODD CANAL TEL CO         \$575,273         \$560,952         \$636,096         \$159,024						. ,	. ,	. ,	\$430,446
522418         PEND OREILLE TEL.         \$461,195         \$1,273,596         \$1,212,360         \$303,090         \$303,090         \$303,090           522419         HOOD CANAL TEL CO         \$575,273         \$560,952         \$636,096         \$159,024         \$15,024         \$15,024         \$15,024         \$15,024         \$15,024									
522419         HOOD CANAL TEL CO         \$575,273         \$560,952         \$636,096         \$159,024         \$159,024         \$159,024         \$159,024         \$290,024         \$159,024         \$159,024         \$159,024         \$159,024         \$290,024         \$252,223         \$315,951         \$253,293         \$205,011         \$205,011				. ,					
522423         INLAND TEL CO -WA         \$1,277,662         \$1,272,720         \$1,263,804         \$315,951         \$315,951         \$315,951           522426         KALAMA TEL CO         \$921,734         \$925,092         \$1,013,172         \$253,293         \$257,546         \$207,546         \$207,546         \$207,546         \$207,546         \$207,546         \$207,546         \$207,546         \$207,546         \$207,546         \$207,546         \$207,546         \$207,546         \$207,546 </td <td></td> <td></td> <td></td> <td></td> <td></td> <td></td> <td></td> <td></td> <td></td>									
522426         KALAMA TEL CO         \$921,734         \$925,092         \$1,013,172         \$253,293         \$253,293         \$253,293           522427         LEWIS RIVER TEL CO         \$615,509         \$896,463         \$825,780         \$205,011         \$205,677         \$207,546         \$207,546           522430         MCDANIEL TEL CO         \$333,716         \$321,252         \$327,600         \$81,900         \$81,900         \$81,900           WASHINGTON (CONT.)         WASHINGTON (CONT.)         \$314,401         \$328,776         \$375,108         \$93,777         \$							. ,		
522427         LEWIS RIVER TEL CO         \$615,509         \$896,463         \$825,780         \$205,011         \$205,677         \$207,546         \$207,546           522430         MCDANIEL TEL CO         \$333,716         \$321,252         \$327,600         \$81,900         \$81,900         \$81,900           WASHINGTON (CONT.)           522431         MASHELL TELECOM INC         \$1,137,266         \$1,127,712         \$1,214,424         \$303,606         \$303,606         \$303,606           522437         PIONEER TEL CO         \$314,401         \$328,776         \$375,108         \$93,777         \$93,775         \$93,775         \$93,775					. , ,				* /
S22430   MCDANIEL TEL CO	-								
WASHINGTON (CONT.)									
522431         MASHELL TELECOM INC         \$1,137,266         \$1,127,712         \$1,214,424         \$303,606         \$303,777         \$93	JZZ43U		φ333,/16	Φ3∠1,∠5∠	Φ3∠1,0UU	φο i ,900	φο1,900	Ф01,900	φο1,900
522437         PIONEER TEL CO         \$314,401         \$328,776         \$375,108         \$93,777         \$93,777         \$93,777           522442         ST JOHN TEL CO         \$265,230         \$259,512         \$257,892         \$64,473 <td>522/21</td> <td></td> <td>\$1 127 266</td> <td>\$1 127 712</td> <td>\$1 214 424</td> <td>\$303 e0e</td> <td>\$303 e0e</td> <td>\$303 606</td> <td>\$3U3 EUE</td>	522/21		\$1 127 266	\$1 127 712	\$1 214 424	\$303 e0e	\$303 e0e	\$303 606	\$3U3 EUE
522442         ST JOHN TEL CO         \$265,230         \$259,512         \$257,892         \$64,473         \$64,473         \$64,473           522446         TENINO TELEPHONE CO         \$797,633         \$996,948         \$1,090,548         \$272,637			. , ,						
522446         TENINO TELEPHONE CO         \$797,633         \$996,948         \$1,090,548         \$272,637         \$272,637         \$272,637           522447         TOLEDO TELEPHONE CO         \$1,011,697         \$1,428,384         \$1,488,864         \$372,216         \$375,216         \$375,216         \$3									
522447         TOLEDO TELEPHONE CO         \$1,011,697         \$1,428,384         \$1,488,864         \$372,216         \$375,216         \$376,218         \$398,565         \$398,565         \$398,565         \$398,565         \$398,565         \$398,565         \$398,5	-								
522449         CONTEL NW DBA GTE-WA         \$1,405,629         \$429,036         \$0         \$398,565         \$396,565         \$396,565         \$398,565									
522451         WESTERN WAHKIAKUM         \$1,510,588         \$1,515,396         \$1,587,618         \$391,923         \$398,565         \$398,565         \$398,565           522452         WHIDBEY TEL CO.         \$3,155,527         \$3,571,824         \$3,830,232         \$957,558         \$957					. , ,		. ,		\$0
522452         WHIDBEY TEL CO.         \$3,155,527         \$3,571,824         \$3,830,232         \$957,558         \$957,558         \$957,558           522453         YELM TELEPHONE CO         \$1,450,523         \$1,548,780         \$1,417,476         \$354,369         \$354									\$398,565
522453         YELM TELEPHONE CO         \$1,450,523         \$1,548,780         \$1,417,476         \$354,369									\$957,558
525161         U S WEST, INC WA         \$0         \$0         \$0         \$0         \$0           529001         MCDANIEL CELLULAR TEL         \$0         \$0         \$0         \$0         \$0         \$0           529002         MCDANIEL CELLULAR TEL         \$0         \$0         \$0         \$0         \$0         \$0           529003         YAKIMA MSA LTD         \$0         \$0         \$0         \$0         \$0         \$0           529004         WESTERN SUB-RSA LTD         \$0         \$0         \$0         \$0         \$0         \$0           TOTAL         WEST VIRGINIA         \$21,478,371         \$23,138,808         \$23,154,519         \$5,852,208         \$5,769,927         \$5,766,192         \$5,766,192									\$354,369
529001         MCDANIEL CELLULAR TEL         \$0         \$0         \$0         \$0         \$0           529002         MCDANIEL CELLULAR TEL         \$0         \$0         \$0         \$0         \$0         \$0           529003         YAKIMA MSA LTD         \$0         \$0         \$0         \$0         \$0         \$0         \$0           529004         WESTERN SUB-RSA LTD         \$0         \$0         \$0         \$0         \$0         \$0         \$0           TOTAL         WEST VIRGINIA         \$21,478,371         \$23,138,808         \$23,154,519         \$5,852,208         \$5,769,927         \$5,766,192         \$5,766,192									\$0
529002         MCDANIEL CELLULAR TEL         \$0			\$0						\$0
529003         YAKIMA MSA LTD         \$0				\$0		\$0			\$0
TOTAL WEST VIRGINIA \$21,478,371 \$23,138,808 \$23,154,519 \$5,852,208 \$5,769,927 \$5,766,192 \$5,766,192	529003	YAKIMA MSA LTD				\$0	\$0		\$0
	529004	WESTERN SUB-RSA LTD	\$0	\$0	\$0	\$0	\$0	\$0	\$0
200256 ARMSTRONG OF WV \$231,208 \$218,100 \$233,796 \$58,449 \$58,449 \$58,449 \$58,449									\$5,766,192
	200256	ARMSTRONG OF WV	\$231,208	\$218,100	\$233,796	\$58,449	\$58,449	\$58,449	\$58,449

Table 3.15
Total High Cost Support Payment Projections by Study Area

Study Area	Otal A	1998	1999	2000	2000	2000	2000	2000
ID Code	Study Area Name	Total	Total	Total	1st Quarter	2nd Quarter	3rd Quarter	4th Quarter
200257	SPRUCE KNOB SENECA	\$105,746	\$108,096	\$112,644	\$28,161	\$28,161	\$28.161	\$28,161
200257	BRIDGES/WAR TELECOM	\$105,746 \$192,207	\$106,096	\$112,644 \$177,708	\$44,427	\$44,427	\$44,427	\$44,427
200258	HARDY TELECOM	\$1,641,868	\$1,999,680	\$1,872,504	\$468,126	\$468,126	\$468,126	\$468,126
200267	ARMSTRONG TEL. CO.	\$789,081	\$840,684	\$911,784	\$227,946	\$227,946	\$227,946	\$227,946
200271	CITIZENS-MT. STATE	\$6,046,040	\$6,279,864	\$5,918,268	\$1,479,567	\$1,479,567	\$1,479,567	\$1,479,567
200277	WEST SIDE TEL-WV	\$280,833	\$280,344	\$298,164	\$74,541	\$74,541	\$74,541	\$74,541
204338	CUC DBA CITIZENS WVA	\$4,566,118	\$5,337,396	\$4,937,508	\$1,234,377	\$1,234,377	\$1,234,377	\$1,234,377
204339	CUC DBA CITIZENS WVA	\$5,487,959	\$6,447,972	\$7,672,260	\$1,918,065	\$1,918,065	\$1,918,065	\$1,918,065
205050	C & P TEL CO OF WV	\$2,137,312	\$1,453,080	\$1,019,883	\$318,549	\$236,268	\$232,533	\$232,533
		<b>A</b> 10 100 000			<b>^</b> 10 11= 10=	****	********	
330841	WISCONSIN CENTURYTEL-MW-WI	\$49,469,620	\$50,613,120 \$1,595,850	\$52,568,142	\$13,117,437	\$13,118,967	\$13,165,869	\$13,165,869 \$569,382
330842	AMERY TELCOM, INC.	\$2,030,616 \$497,168	\$475,932	\$2,277,528 \$476,568	\$569,382 \$119,142	\$569,382 \$119,142	\$569,382 \$119,142	\$119,142
330843	AMHERST TEL CO	\$366,243	\$330,204	\$359,352	\$89,838	\$89,838	\$89,838	\$89,838
330844	BADGER TELECOM, INC.	\$483,527	\$688,884	\$777,354	\$193,074	\$193,074	\$195,603	\$195,603
330846	BALDWIN TELECOM	\$387,349	\$369,924	\$379,032	\$94,758	\$94,758	\$94,758	\$94,758
330847	BELMONT TEL CO	\$90,017	\$95,076	\$96,480	\$24,120	\$24,120	\$24,120	\$24,120
330848	BERGEN TEL CO	\$96,799	\$80,868	\$80,196	\$20,049	\$20,049	\$20,049	\$20,049
330849	BLACK EARTH TEL CO	\$122,209	\$116,040	\$119,244	\$29,811	\$29,811	\$29,811	\$29,811
330850	BLOOMER TEL CO	\$256,959	\$248,388	\$250,908	\$62,727	\$62,727	\$62,727	\$62,727
330851	BONDUEL TEL CO	\$132,092	\$130,764	\$128,520	\$32,130	\$32,130	\$32,130	\$32,130
330855	BRUCE TEL CO, INC BURLINGTON B&W	\$229,652 \$430,004	\$197,712	\$181,980	\$40,206	\$40,206	\$50,784 \$102,081	\$50,784
330856 330857	CENTURYTEL-MW-WI	\$429,094 \$62,633	\$352,608 \$70,152	\$408,324 \$59,328	\$102,081 \$14,832	\$102,081 \$14,832	\$102,081 \$14,832	\$102,081 \$14,832
330859	CENTRAL STATE TEL CO	\$1,546,084	\$1,568,724	\$1,856,364	\$464,091	\$464,091	\$464,091	\$14,632 \$464,091
330860	CHEQUAMEGON TEL COOP	\$1,672,705	\$1,866,528	\$2,054,256	\$513,564	\$513,564	\$513,564	\$513,564
330861	CHIBARDUN TEL COOP	\$517,385	\$519,228	\$543,084	\$135,771	\$135,771	\$135,771	\$135,771
330863	CITIZENS TEL COOP-WI	\$233,174	\$243,180	\$251,652	\$62,913	\$62,913	\$62,913	\$62,913
330865	CLEAR LAKE TEL CO-WI	\$154,135	\$147,108	\$152,460	\$38,115	\$38,115	\$38,115	\$38,115
330866	COCHRANE COOP TEL CO	\$158,245	\$166,272	\$172,248	\$43,062	\$43,062	\$43,062	\$43,062
330868	COON VALLEY FARMERS	\$220,306	\$231,420	\$247,656	\$61,914	\$61,914	\$61,914	\$61,914
330870	CRANDON TEL CO	\$727,248	\$1,052,652	\$565,224	\$141,306	\$141,306	\$141,306	\$141,306
330872	CUBA CITY EXCHANGE	\$177,589	\$176,412	\$172,188	\$43,047	\$43,047	\$43,047	\$43,047
330875 330877	DICKEYVILLE TEL CORP	\$116,859	\$113,400	\$118,680	\$29,670	\$29,670	\$29,670	\$29,670
330879	CENTURYTEL-FAIRWATER FARMERS INDEPENDENT	\$229,079 \$312,996	\$163,620 \$322,572	\$173,688 \$328,308	\$40,587 \$82,077	\$42,117 \$82,077	\$45,492 \$82,077	\$45,492 \$82,077
330880	FARMERS TEL CO - WI	\$485,313	\$458,064	\$460,980	\$115,245	\$115,245	\$115,245	\$115,245
330881	MID-PLAINS TEL CO	\$1,561,921	\$1,228,800	\$1,199,796	\$299,949	\$299,949	\$299,949	\$299,949
330884	CENTURYTEL-FORESTVIL	\$1,167,342	\$1,143,096	\$1,177,836	\$294,459	\$294,459	\$294,459	\$294,459
330886	GTE NORTH INC WI	\$415,608	\$0	\$0	\$0	\$0	\$0	\$0
330889	HAGER TELECOM INC.	\$221,686	\$226,140	\$235,212	\$58,803	\$58,803	\$58,803	\$58,803
330891	HEADWATERS TEL CO	\$427,201	\$348,720	\$231,996	\$57,999	\$57,999	\$57,999	\$57,999
330892	HILLSBORO TEL CO	\$143,273	\$133,788	\$136,788	\$34,197	\$34,197	\$34,197	\$34,197
330895	CENTURYTEL-WISCONSIN	\$0	\$0	\$0	\$0 \$40.704	\$0	\$0 \$40.704	\$0
330896 330898	LAKEFIELD TEL CO CENTURY-LARSEN-RDFLD	\$158,895 \$501,331	\$166,164 \$548,034	\$174,924 \$594,216	\$43,731 \$148,554	\$43,731 \$148,554	\$43,731 \$148,554	\$43,731 \$148,554
330899	LA VALLE TEL COOP	\$180,829	\$182,028	\$190,476	\$47,619	\$47,619	\$47,619	\$47,619
330900	LEMONWEIR VALLEY TEL	\$280,703	\$275,628	\$268,500	\$67,125	\$67,125	\$67,125	\$67,125
330902	LUCK TEL CO	\$243,623	\$236,196	\$243,960	\$60,990	\$60,990	\$60,990	\$60,990
330905	MANAWA TEL CO	\$203,737	\$188,592	\$204,996	\$51,249	\$51,249	\$51,249	\$51,249
330908	MARQUETTE-ADAMS COOP	\$326,510	\$349,224	\$408,696	\$98,100	\$98,100	\$106,248	\$106,248
	MIDWAY TEL CO	\$440,631	\$595,827	\$678,888	\$169,722	\$169,722	\$169,722	\$169,722
	MILLTOWN MUTUAL TEL	\$162,304	\$136,356	\$135,864	\$33,966	\$33,966	\$33,966	\$33,966
330912	FRONTIER-MONDOVI	\$100,331	\$106,356	\$100,332	\$25,083	\$25,083	\$25,083	\$25,083
330913	WISCONSIN (CONT.) CENTURY-MONROE CNTY	\$838,057	\$909,756	\$1,075,920	\$268,980	\$268,980	\$268,980	\$268,980
330913	EASTCOAST TELECOM	\$434,112	\$909,756 \$412,764	\$1,075,920 \$420,468	\$268,980 \$105,117	\$268,980 \$105,117	\$268,980 \$105,117	\$268,980
	MOSINEE TEL CO	\$359,982	\$349,020	\$354,876	\$88,719	\$88,719	\$88.719	\$88,719
	MOUNT HOREB TEL CO	\$993,368	\$1,258,608	\$1,256,724	\$314,181	\$314,181	\$314,181	\$314,181
	MT VERNON TEL CO	\$497,279	\$454,872	\$379,848	\$94,962	\$94,962	\$94,962	\$94,962
330918	NELSON TEL COOP	\$364,519	\$365,952	\$383,184	\$95,796	\$95,796	\$95,796	\$95,796
330920	NIAGARA TEL CO	\$350,427	\$561,732	\$546,516	\$136,629	\$136,629	\$136,629	\$136,629
330922	CENTURYTEL-MW-WI/NW	\$757,903	\$162,708	\$164,376	\$41,094	\$41,094	\$41,094	\$41,094
330924	CENTURYTEL-MW-KENDAL	\$31,483	\$401,781	\$23,880	\$5,970	\$5,970	\$5,970	\$5,970
330925	BAYLAND TEL CO	\$161,961	\$155,148	\$159,336 \$450,733	\$39,834	\$39,834	\$39,834	\$39,834
330930 330931	GRANTLAND TELECOM CENTURYTEL-SO WI	\$423,065	\$431,100	\$450,732 \$702,364	\$112,683 \$190,973	\$112,683	\$112,683 \$170,350	\$112,683 \$170,350
330931 330934	CENTURYTEL-SO WI CENTURYTEL-MW-WI	\$792,229 \$405,899	\$401,700 \$479,220	\$702,264 \$442,068	\$180,873 \$110,517	\$180,873 \$110,517	\$170,259 \$110,517	\$170,259 \$110,517
330934	INDIANHEAD TEL CO	\$858,239	\$1,145,166	\$1,129,782	\$271,521	\$271,521	\$293,370	\$293,370
330937	PRICE COUNTY TEL CO	\$688,767	\$669,132	\$685,476	\$171,369	\$171,369	\$171,369	\$171,369
330938	NORTHEAST TEL CO	\$478,258	\$454,812	\$456,036	\$114,009	\$114,009	\$114,009	\$114,009
330940	RHINELANDER TEL CO	\$979,153	\$904,860	\$840,936	\$210,234	\$210,234	\$210,234	\$210,234
330941	RIB LAKE TEL CO	\$344,037	\$306,288	\$298,380	\$74,595	\$74,595	\$74,595	\$74,595
330942	RICHLAND-GRANT COOP	\$336,740	\$328,980	\$354,768	\$88,692	\$88,692	\$88,692	\$88,692
330943	RIVERSIDE TELECOM	\$352,731	\$300,120	\$380,028	\$95,007	\$95,007	\$95,007	\$95,007
330944	FRONTIER-ST. CROIX	\$664,947	\$616,872	\$592,032	\$148,008	\$148,008	\$148,008	\$148,008
330945	SCANDINAVIA TEL CO	\$219,229	\$213,840	\$213,024	\$53,256	\$53,256	\$53,256	\$53,256
330946	SHARON TEL CO	\$171,130	\$170,124	\$185,736	\$46,434	\$46,434	\$46,434	\$46,434
330949 330950	SIREN TEL CO, INC	\$214,357 \$6,350,178	\$216,552 \$7,168,224	\$208,236 \$7,442,556	\$52,059 \$1,860,639	\$52,059 \$1,860,630	\$52,059 \$1,860,630	\$52,059 \$1,860,639
	CENTURY TEL-NW WI SOMERSET TEL CO	\$6,350,178 \$249,664	\$7,168,224 \$207,984	\$7,442,556 \$254,220	\$1,860,639 \$63,555	\$1,860,639 \$63,555	\$1,860,639 \$63,555	\$1,860,639 \$63,555
330951	DOWERSET TEL CO	<b>⊅∠49,664</b>	\$ZU1,984	φ <b>∠</b> 54, <b>∠</b> 20	GCC,600	\$03,555	\$65,555	\$03,555

Table 3.15
Total High Cost Support Payment Projections by Study Area

Study Area	il	1998	1999	2000	2000	2000	2000	2000
ID Code	Study Area Name	Total	Total	Total	1st Quarter	2nd Quarter	3rd Quarter	4th Quarter
	•							
330952	SE TEL OF WISCONSIN	\$748,507	\$725,280	\$617,928	\$154,482	\$154,482	\$154,482	\$154,482
330953	SPRING VALLEY TEL CO	\$113,334	\$186,120	\$231,594	\$52,380	\$52,380	\$63,417	\$63,417
330954	STOCKBRIDGE & SHERWD	\$297,263	\$301,524	\$587,040	\$146,760	\$146,760	\$146,760	\$146,760
330955	STATE LONG DISTANCE	\$576,218	\$551,004	\$524,520	\$131,130	\$131,130	\$131,130	\$131,130
330956	CENTURY-NORTHERN WI	\$5,595,236	\$5,976,336	\$6,596,940	\$1,649,235	\$1,649,235	\$1,649,235	\$1,649,235
330958	TENNEY TEL CO	\$174,803	\$170,550	\$188,640	\$47,160	\$47,160	\$47,160	\$47,160
330959	CENTURYTEL-MW-WI	\$95,233	\$98,532	\$91,332	\$22,833	\$22,833	\$22,833	\$22,833
330960	TRI-COUNTY TEL COOP	\$386,442	\$369,492	\$427,536	\$106,884	\$106,884	\$106,884	\$106,884
330962	UNION TEL CO	\$381,748	\$370,920	\$395,472	\$98,868	\$98,868	\$98,868	\$98,868
330963	UTELCO, INC	\$788,361	\$993,684	\$952,308	\$238,077	\$238,077	\$238,077	\$238,077
330964	FRONTIER-WISCONSIN	\$508,661	\$614,916	\$508,656	\$127,164	\$127,164	\$127,164	\$127,164
330966	VERNON TEL COOP	\$571,214	\$598,836	\$632,148	\$158,037	\$158,037	\$158,037	\$158,037
330967	FRONTIER OF VIROQUA	\$292,688	\$277,164	\$289,536	\$72,384	\$72,384	\$72,384	\$72,384
330968	WAUNAKEE TEL CO	\$474,676	\$539,532	\$382,692	\$95,673	\$95,673	\$95,673	\$95,673
330970	CENTURYTEL-MW-WI	\$512,794	\$482,088	\$493,920	\$123,480	\$123,480	\$123,480	\$123,480
330971	W. WISCONSIN TELCOM	\$510,052	\$525,324	\$541,476	\$135,369	\$135,369	\$135,369	\$135,369
330973	WITTENBERG TEL CO	\$149,531	\$309,552	\$325,452	\$81,363	\$81,363	\$81,363	\$81,363
330974	WOOD COUNTY TEL CO	\$703,742	\$828,420	\$705,468	\$176,367	\$176,367	\$176,367	\$176,367
335220	WISCONSIN BELL	\$0	\$0	\$0	\$0	\$0	\$0	\$0
339001	CTC TELECOM, INC.	\$0	\$0	\$0	\$0	\$0	\$0	\$0
TOTAL	WYOMING	\$21,756,317	\$25,367,736	\$26,758,218	\$6,948,489	\$6,653,367	\$6,578,181	\$6,578,181
511595	UTC OF THE WEST-WY	\$1,477,804	\$1,556,208	\$1,944,228	\$460,857	\$494,457	\$494,457	\$494,457
512251	RANGE TEL COOP - WY	\$6,179,592	\$7,830,252	\$7,807,608	\$1,951,902	\$1,951,902	\$1,951,902	\$1,951,902
512289	CHUGWATER TEL CO	\$148,972	\$140,928	\$156,900	\$39,225	\$39,225	\$39,225	\$39,225
512290	ALL WEST COMMWY	\$55,609	\$82,080	\$87,192	\$21,798	\$21,798	\$21,798	\$21,798
512291	DUBOIS TEL EXCHANGE	\$1,868,466	\$1,945,596	\$1,908,468	\$477,117	\$477,117	\$477,117	\$477,117
512295	SILVER STAR TEL-WY	\$1,140,734	\$1,323,840	\$1,250,388	\$312,597	\$312,597	\$312,597	\$312,597
512296	TRI COUNTY TEL ASSN	\$3,191,996	\$4,456,404	\$4,605,780	\$1,151,445	\$1,151,445	\$1,151,445	\$1,151,445
512297	UNION TELEPHONE CO	\$3,707,263	\$2,971,224	\$3,843,420	\$960,855	\$960,855	\$960,855	\$960,855
512299	CENTURYTEL OF WY.	\$744,104	\$657,192	\$848,004	\$210,339	\$210,339	\$213,663	\$213,663
515108	U S WEST, INC WY	\$3,241,777	\$4,404,012	\$4,306,230	\$1,362,354	\$1,033,632	\$955,122	\$955,122
TOTAL	INDUSTRY	\$1,691,260,613	\$1,720,407,969	\$1,763,509,521	\$437,290,338	\$439,738,353	\$443,240,415	\$443,240,415

Table 3.16
Universal Service Funding by Carrier
Projected High Cost Support for Non-Rural Carriers for 2000

	Study					Projected
State or	Area		New High Cost	Old High Cost	Hold-Harmless	Annual
Jurisdiction	Code	Study Area Name	Model Support	Support	Support	Support
AL	250281	Contel of the South dba GTE Alabama	\$11,873,749	\$3,132,975	\$0	\$11,873,749
AL	250293	GTE South of Alabama	\$8,152,091	\$6,128,646	\$0	\$8,152,091
AL	255181	South Central Bell-Alabama	\$31,717,816	\$0	\$0	\$31,717,816
AK	613000	Alaska Comm Sys - Anchorage Tel Util	\$0	\$0	\$0	\$0
AZ	455101	US West-Arizona	\$0	\$0	\$0	\$0
AR	405211	Southwestern Bell-Arkansas	\$0	\$3,100,323	\$3,100,323	\$3,100,323
CA		Contel of California-California	\$0	\$0	\$0	\$0
CA		GTE of California	\$0	\$0		\$0
CA		Pacific Bell	\$0	\$0	·	\$0
CA		Roseville Telephone Company	\$0	\$6,175,854		\$6,175,854
CO		US West-Colorado	\$0	\$1,264,752	\$1,264,752	\$1,264,752
CT		Southern New England Tel	\$0	\$0	\$0	\$0
DE		Diamond State Tel Co	\$0	\$0	\$0	\$0
DC		C and P Telephone Company of DC	\$0	\$0	\$0	\$0
FL		GTE Florida	\$0	\$0	\$0	\$0
FL		Southern Bell-Florida	\$0	\$0	\$0	\$0
FL		Sprint-Florida	\$0	\$0	\$0	\$0
GA		Southern Bell-Georgia	\$0	\$0	\$0	\$0
HI		GTE Hawaiian Telephone Co Inc	\$0	\$0	\$0	\$0
ID		US West-Idaho	\$0	\$0	\$0	\$0
IL		Contel of Illinois Inc dba GTE - Illinois	\$0	\$0		\$0
IL		GTE North of Illinois	\$0	\$0		\$0
IL		Illinois Bell Tel Co	\$0	\$0	\$0	\$0
IN		Contel of Indiana dba GTE - Indiana	\$0	\$0	\$0	\$0
IN		GTE North of Indiana	\$0	\$121,674		\$121,674
IN		Indiana Bell Tel Co	\$0	\$0	\$0	\$0
IA		US West-lowa	\$0	\$0	\$0	\$0
KS		Southwestern Bell-Kansas	\$0	\$0	\$0	\$0
KY		Cincinnati Bell-Kentucky	\$92,915	\$2,139		\$92,915
KY		GTE South Inc - Kentucky	\$115,572	\$769,140		\$769,140
KY		South Central Bell-Kentucky	\$1,119,195	\$226,824		\$1,119,195
LA		South Central Bell-Louisiana	\$0	\$0	\$0	\$0
ME		New England Tel-Maine	\$10,775,773	\$0	\$0	\$10,775,773
MD		C and P Tel Co of Md	\$0	\$0		\$0
MA		New England Tel-Massachusetts	\$0	\$0	\$0 \$495,153	\$0
MI		GTE North Inc-Michigan	\$0 \$0	\$495,153	· · ·	\$495,153
MI MN		Michigan Bell Tel Co Contel of Minnesota dba GTE Minnesota	\$0 \$0	\$0 \$0		\$0 \$0
			\$0	\$0 \$0		\$0 \$0
MN		US West-Minnesota South Central Bell-Mississippi	\$103,707,452	\$6,741,129		\$103,707,452
MS						\$3,688,254
MO MO		Contel Missouri dba GTE Missouri GTE North Inc - Missouri	\$0 \$0	\$3,688,254 \$6,758,685		\$3,688,254 \$6,758,685
MO MT		Southwestern Bell-Missouri US West-Montana	\$0 \$1,541,525	\$0 \$535,260		\$0 \$1,541,525
		Aliant Comm Co				
NE NE		US West-Nebraska	\$0 \$0	\$0 \$0		\$0 \$0
NV NV		Central Telephone Company - Nevada	\$0	\$0 \$0		\$0 \$0
		Nevada Bell	\$0 \$0	\$0 \$0		
NV NI		New England Tel-New Hampshire	\$0	\$0 \$0		\$0 \$0
NH			\$0	\$0 \$0		\$0 \$0
NJ NM		New Jersey Bell	\$0	\$0 \$2,340,885	\$0 \$2,340,885	\$2,340,885
NM NY		US West-New Mexico New York Tel	\$0	\$2,340,885		\$2,340,885
NY	150121	Frontier-Rochester	\$0	\$0	\$0	\$0

Table 3.16
Universal Service Funding by Carrier
Projected High Cost Support for Non-Rural Carriers for 2000

	Study					Projected
State or	Area		New High Cost	Old High Cost	Hold-Harmless	Annual
Jurisdiction	Code	Study Area Name	Model Support	Support	Support	Support
NC	230470	Carolina Tel and Tel Co	\$0	\$0	\$0	\$0
NC	230471	Central Tel Co-North Carolina	\$0	\$0	\$0	\$0
NC	230509	Contel of North Carolina dba GTE No Carolina	\$0	\$695,292	\$695,292	\$695,292
NC	230479	GTE South Inc - North Carolina	\$0	\$897,363	\$897,363	\$897,363
NC	230491	North State Tel Co-North Carolina	\$0	\$2,414,388	\$2,414,388	\$2,414,388
NC	235193	Southern Bell-North Carolina	\$0	\$0	\$0	\$0
ND	385144	US West-North Dakota	\$0	\$0	\$0	\$0
OH	305062	Cincinnati Bell-Ohio	\$0	\$0	\$0	\$0
OH	300615	GTE North Inc-Ohio	\$0	\$0	\$0	\$0
OH	305150	Ohio Bell Tel Co	\$0	\$0	\$0	\$0
OH	300661	United Tel Co of Ohio	\$0	\$0	\$0	\$0
OK	432080	GTE Southwest Inc - Oklahoma	\$0	\$770,766	\$770,766	\$770,766
OK		Southwestern Bell-Oklahoma	\$0	\$0	\$0	\$0
OR		GTE of the Northwest-Oregon	\$0	\$0	\$0	\$0
OR		US West-Oregon	\$0	\$0	\$0	\$0
PA		Bell of Pennsylvania	\$0	\$0	\$0	\$0
PA		GTE North Inc-Pennsylvania	\$0	\$0		\$0
PR		PRTC-Central	\$0	\$37,063,779		\$37,063,779
PR	633201	Puerto Rico Tel Co	\$0	\$103,976,094		\$103,976,094
PR	639001	Centennial PCS	\$0	\$1,765,755		\$1,765,755
PR		Lambda Operations	\$0	\$785,805	\$785,805	\$785,805
RI		New England Tel-Rhode Island	\$0	\$0	\$0	\$0
SC		GTE South Inc - South Carolina	\$0	\$0	\$0	\$0
SC	245194	Southern Bell-South Carolina	\$0	\$4,349,010	\$4,349,010	\$4,349,010
SD	395145	US West-South Dakota	\$0	\$0	\$0	\$0
TN	295185	South Central Bell-Tennessee	\$0	\$0	\$0	\$0
TN	290567	United Inter-Mountain Tel Co-Tennessee	\$0	\$0		\$0
TX	442114	Central Telephone Company of Texas	\$0	\$401,982	\$401,982	\$401,982
TX	_	Contel of Texas Inc dba GTE Texas	\$0	\$1,034,418		\$1,034,418
TX		GTE Southwest Inc - Texas	\$0	\$0	\$0	\$0
TX		Southwestern Bell-Texas	\$0	\$0	\$0	\$0
UT		US West-Utah	\$0	\$0	\$0	\$0
VT	145115	New England Tel-Vermont	\$15,103,587	\$331,791	\$0	\$15,103,587
VA		C and P Tel Co of Virginia	\$0	\$0	\$0	\$0
VA	190254	Central Tel Co of Va	\$0	\$1,457,808		\$1,457,808
VA		Contel of Virginia Inc dba GTE Virginia	\$0	\$0	\$0	\$0
VA	190567	United Inter-Mountain Tel Co-Virginia	\$0	\$0	\$0	\$0
WA		GTE Northwest Inc - Washington	\$0	\$0	\$0	\$0
WA	525161	US West-Washington	\$0	\$0	\$0	\$0
WV		C and P Tel Co of West Virginia	\$31,234,865	\$1,019,883	\$0	\$31,234,865
WI	330886	GTE North Inc-Wisconsin	\$0	\$0	\$0	\$0
WI	335220	Wisconsin Bell	\$0	\$0	\$0	\$0
WY	515108	US West-Wyoming	\$4,810,511	\$4,306,230	\$1,362,354	\$4,974,534
		TOTAL	\$220,245,050	\$202,752,057	\$181,689,534	\$400,620,681

## 4. Schools and Libraries Support

Eligible schools and libraries can receive telecommunications services, Internet access, and internal connections at discounts that range from 20 percent to 90 percent. The level of the discount is based on eligibility for the national school lunch program, location in a rural area, the total amount of money requested by all eligible schools and libraries, and the total amount of funds available for the mechanism.

These schools and libraries are eligible to receive support for services that qualify as telecommunications services, Internet access, or internal connections. Schools and libraries may not receive discounts for items such as asbestos removal, teacher training, telephone handsets, personal computers, fax machines, or modems.

The Schools and Libraries Division (SLD) of USAC determines the eligibility and discount level for which schools and libraries are eligible. All eligible applicants must submit three separate forms to the Schools and Libraries Division in sequential order to participate in the program. First, eligible schools and libraries must file FCC Form 470, which describes the services an applicant intends to purchase. Except under limited circumstances, Form 470 is posted to the SLD web site for 28 days so that providers have an opportunity to submit competing bids to perform the services. After selecting a service provider and contracting for services, applicants must file FCC Form 471, which details services for which a contract has been signed. Applicants must then submit FCC Form 486, which confirms that the applicants' technology plan has been approved, and that the contracted services have begun. Service providers must then complete the FCC Form 473 (Service Provider Annual Certification Form). USAC then performs another review of the documentation. If satisfactory, USAC authorizes payment. If the service provider built the applicant's discount into the bill that the applicant paid, then the Administrator will disburse funds to the service provider after the service provider submits the FCC Form 474 (Service Provider Invoice Form). If, however, the service provider billed the applicant for the entire amount up front, then the applicant must file FCC Form 472 (Billed Entity Applicant Reimbursement Form) before the Administrator disburses money to the service provider. The service provider must then reimburse the applicant before depositing the funds from the Administrator.

In June of 1998, the funding year for schools and libraries was changed from a calendar year cycle (January 1 - December 31) to a fiscal year cycle (July 1 - June 30). For transition purposes, the first funding period was the 18-month period that ran from January 1, 1998 through June 30, 1999. The second funding period ran from July 1, 1999 through June 30, 2000. Subsequent funding periods will run from July 1 to June 30 of the following calendar year.

In the first funding period, the USAC was directed to collect and disburse no more than \$1.925 billion for the schools and libraries program. In the first funding period, requests exceeded available funding, so the Commission established rules governing funding commitments in such situations. The rules are designed to ensure that schools and libraries receive discounts for telecommunications services

<sup>1</sup> The posted FCC Forms 470 can be viewed at <a href="http://www.sl.universalservice.org">http://www.sl.universalservice.org</a>.

<sup>2</sup> Fifth Reconsideration Order, 13 FCC Rcd at 14916 and 14920, paras. 1 and 8.

and Internet access services before internal connections, and that the neediest schools and libraries (i.e., those eligible for an 80 or 90 percent discount) receive funding priority within any discount category.

Under the Commission's rules of priority, when the filing window closes, the Administrator will calculate total requests for support submitted during that filing window. If total requests exceed total support available in that funding year, SLD will: 1) Calculate the requests for telecommunications services and Internet access for all discount categories. These services shall receive first priority for funding; 2) Allocate the remaining funds to the requests for support for internal connections, beginning with the most disadvantaged schools and libraries, (those eligible for a 90 percent discount); (3) Commit remaining funds for internal connections to the applicants at each descending discount level until there are no funds remaining (i.e. 89%, 88%, etc).

If the remaining funds are not sufficient to support all of eligible discount requests within a particular discount level, the Administrator will divide the total amount of remaining support available by the amount of support requested within that discount level to produce a pro-rata factor. That is, each of the schools and libraries within that discount level will receive the same proportion of the support they requested.

The filing window (for FCC Forms 470 and 471) for the first funding period ran from January 30, 1998 to April 15, 1998. The Administrator received more than 30,000 FCC Forms 471, requesting \$2.02 billion. Although USAC completed its initial review of year one applications in February 1999 it has continued to grant year one commitments where schools and libraries have mounted successful appeals. USAC reports that as of June 30, 2000, it had committed a total of \$1.735 billion for schools and libraries in all 50 states, the District of Columbia, American Samoa, Puerto Rico, and the Virgin Islands, and that it had disbursed \$1.392 billion.

The administrator believes that it will not disburse all of the \$1.735 billion of the first period funding commitments. USAC reports that some applicants have given no indication that the indicated services have been or will be provided, and that some applicants did not use the entire amount of their funding commitment. USAC expects that \$448 million that had been collected for Year 1 will not be disbursed. As of June 30, 2000, \$277.8 million of the \$448 million has been used to offset collections in subsequent quarters.

In June of 1999, the Commission set the size of the second funding and future funding periods of the Schools and Libraries program equal to \$2.25 billion. <sup>6</sup> The filing period for the second funding year

<sup>3</sup> Universal Service Administrative Company Federal Universal Service Programs, Fund Size Projections and Contribution Base for the Fourth Quarter 2000, page 27.

<sup>4</sup> Universal Service Administrative Company, Federal Universal Service Programs, Fund Size Projections and Contribution Base for the Fourth Quarter 2000, page 29.

<sup>5</sup> See, for example, *Public Notice*, DA 99-2780 (Rel. Dec. 10, 1999) and *Public Notice*, DA 00-517 (rel. Mar. 7, 2000).

<sup>6 47</sup> C.F.R. § 54.507 (a).

(July 1, 1999 - June 30, 2000) ran from December 1, 1998 through April 6, 1999. Because the \$2.25 billion cap was sufficient to cover all applicants that filed before April 6, 1999, USAC continued to accept year 2 funding applications until March 1, 2000. About 32,000 parties submitted both FCC forms 470 and 471 during the original 127-day filing window. As of June 30, 2000, SLD had committed \$1.988 billion, authorized \$804.355 million for disbursement, and actually disbursed \$782.5 million. Regarding the second funding year applications that were received after the filing window closed, but were received by March 1, 2000, USAC reports that it will issue funding commitments to those applicants after it issues commitments to applicants in the third funding year. Therefore, second year funding commitments may rise in the future.

The filing period for the third funding year (July 1, 2000 – June 30, 2001) began on November 10, 1999, and closed on January 19, 2000. USAC reports that 36,350 applications were received within the filing window, asking for \$4.721 billion. As of June 30, 2000, USAC had committed \$1.026 billion. No third year funds have been disbursed as of June 30, 2000.

USAC supplied the Commission with funding commitments information for all three funding years. There were four types of applicants: libraries (or library consortia), schools, school districts, and other consortia. USAC submitted the list of schools and libraries to which SLD issued funding commitment letters as of August 8, 2000. Table 4.1a summarizes the first funding period commitments by state and by type of applicant. Similarly, Tables 4.1b and 4.1c summarize the second and third funding period commitments, respectively. Tables 4.2a, 4.2b and 4.2c are based on the same data as Tables 4.1a, 4.1b and 4.1c, and show on a state by state basis, funding commitments for the three types of services: internal connections, Internet access, and telecommunications & dedicated access. Because the data in these tables show commitments through August 8, 2000, the commitment totals in these tables differ from the commitment totals reported above, which reflect commitments made through June

- The 1.988 billion figure was arrived at by adding the 1.958 billion dollars of commitments reported by USAC last quarter (see Universal Service Administrative Company, Federal Universal Service Programs, Fund Size Projections and Contribution Base for the Third Quarter 2000, page 27) and the additional 30 million dollars of funding commitments that USAC reports in this quarter (see Universal Service Administrative Company, Federal Universal Service Programs, Fund Size Projections and Contribution Base for the Fourth Quarter 2000, page 28).
- 8 Universal Service Administrative Company Federal Universal Service Programs, Fund Size Projections and Contribution Base for the Fourth Quarter 2000, page 28.
- According to USAC, larger funding requests from larger applicants and a 12% increase in the number of applicants has caused the total funding requests to nearly double from the prior year. Universal Service Administrative Company *Federal Universal Service Programs*, *Fund Size Projections and Contribution Base for the Second Quarter 2000*, page 25.
- Universal Service Administrative Company Federal Universal Service Programs, Fund Size Projections and Contribution Base for the Fourth Quarter 2000, page 29.

30, 2000. The lists of funding commitments are too lengthy to include in this report, but are available at our web site. 11

Tables 4.3a and 4.3b summarize the fund disbursements by the nature of how USAC was billed (whether through the school/library, or by the service provider directly), and by type of service provider business. Table 4.3a summarizes the first funding period, and Table 4.3b summarizes the second funding period. As of June 30, 2000, no disbursements have been made for the third funding year. USAC also provided a complete list of funding authorizations on behalf of individual schools and libraries (funding authorizations are the penultimate step before funds are actually disbursed). The file is available at the FCC's Web site. 12

Table 4.4 shows, for the second funding period, and by state, the total amount of funding commitments, the estimated contributions towards Schools and Libraries funding commitments, estimated contributions towards USAC's Schools and Libraries-related administrative expenses, and the net revenue the state receives.<sup>13</sup> As of August 8, 2000, USAC had issued \$1.989 billion of funding commitments. In addition, administrative expenses for the second funding period were expected to be \$30.9 million. The far right column of Table 4.4 shows each state's share of total contributions towards the schools and libraries program and towards administration expenses.<sup>14</sup> Each state's share of contributions is based on data from Table 2.3 of *State-by-State Telephone Revenue and Universal Service Data*. The amount that consumers in a given state pay into the fund was calculated by taking that state's share of contributions times the total amount of commitments. The same was done for administrative expenses.

The spreadsheet is compressed, and can be found on the FCC-State Link web site at <a href="http://www.fcc.gov/ccb/stats">http://www.fcc.gov/ccb/stats</a>. Funding commitments for all three years are in the file <SLCom9-2000.zip >.

- 13 The same information for the first funding period (January 1, 1998 June 30, 1999) can be found in Table 4.4 of the December 1999 Monitoring Report.
- 14 Carriers make the actual payments into the fund. The size of the each carrier's payment into the fund is a function of that carrier's prior-year's end-user revenues. The carriers generally pass the amount of their contributions through to their customers, based on a percentage of their bill. Because the Commission has good estimates of state by state revenue, the amount of contributions coming from consumers in each state can be estimated.

The list of authorizations was broken out by funding period, and is available in one zipped spreadsheet on the FCC-State Link web site at <a href="http://www.fcc.gov/ccb/stats">http://www.fcc.gov/ccb/stats</a>. The file is named <SLDisb9-2000.zip</a>. The first tab of the spreadsheet contains information for the first funding period; the second tab contains information for the second funding period.

Table 4.1a

Schools and Libraries Funding Commitments by State and by Type of Applicant 
Funding Period: January 1, 1998 through June 30, 1999

Funds Committed through August 8, 2000\*

	Library/Librar	•	Scho			School Districts Other Consortium			<u>Totals</u>	
	Funds	Funding	Funds	Funding	Funds	Funding	Funds	Funding	Funds	Funding
State/territory	Committed	Commitments	Committed	Commitments	Committed	Commitments	Committed	Commitments	Committed	Commitments
Alabama	\$817,435	135	\$1,447,546	218	\$43,565,870	304	\$1,054,365	31	\$46,885,216	688
Alaska	100,325	34	187,496	5	11,295,199	145	1,904,869	7	13,487,889	191
American Samoa	0	0	0	0	0	0	3,557,348	3	3,557,348	3
Arizona	479,644	77	2,077,833	73	32,061,878	268	1,079,106	46	35,698,462	464
Arkansas	149,829		669,572	38	8,520,102	367	4,101,168	26	13,440,670	467
California	2,150,470		21,669,768	769	174,961,659	1,264	13,297,703	109	212,079,600	2,275
Colorado	574,137		439,187	47	12,921,810	347	381,671	15	14,316,805	492
Connecticut	639,915		1,264,156	135	14,202,221	251	8,086,646	8	24,192,938	490
Delaware	95,517		44,308	15	670,269	22	207,178	7	1,017,272	74
Dist. of Columbia	511,928		215,750	19	3,792,966	3	345,928	6	4,866,571	31
Florida	4,212,784	174	3,486,690	175	40,070,266	346	1,907,223	21	49,676,963	716
Georgia	4,318,544	160	514,490	39	35,320,316	422	38,205,256	23	78,358,606	644
Hawaii	56,195		5,060,521	388	774,592	6	0	0	5,891,308	443
Idaho	136,358		308,182	14	4,107,371	194	69,029	13	4,620,940	279
Illinois	3,104,486		12,935,532	631	61,392,695	834	3,542,260	20	80,974,973	1,877
Indiana	1,117,621	174	2,172,501	152	12,953,168	445	5,663,624	92	21,906,914	863
Iowa	326,997	269	924,111	224	5,816,986 9,216,916	647	275,716	33	7,343,810	1,173
Kansas	370,016 1.111.183		562,600	71	- , - ,	448	288,187	13	10,437,720	670 552
Kentucky	2,360,002		135,669	36 300	46,822,976 35,075,508	363 319	2,285,157 1,834,987	3 19	50,354,985	552 735
Louisiana Maine	35,790		883,457 938,026	64	1,946,416	135	78,589	6	40,153,955 2,998,821	228
	,	23 65	489,752	173	9,553,731	110	3,501,146	0 19	15,026,602	228 367
Maryland Massachusetts	1,481,973 2,450,873	105	2,149,341	291	21,258,966	417	4,405,789	22	30,264,968	835
Michigan	2,430,873		2,149,341	283	52,276,911	1,217	1,962,039	63	58,533,261	1,819
Minnesota	182,587	40	799,020	119	15,102,088	402	8,673,635	52	24,757,330	613
Mississippi	1,142,879		983,686	117	19,536,583	361	2,710,014	6	24,373,162	625
Missouri	637,427		684,452	168	18,062,106	425	5,530,763	14	24,914,747	682
Montana	97,841	61	521,347	94	2,919,757	255	133,522	16	3,672,468	426
Nebraska	214,649		319,387	132	2,731,567	297	1,661,255	88	4,926,858	624
Nevada	213,430		15,339	9	5,152,040	49	0	0	5,380,808	82
New Hampshire	62,059		242,921	45	1,204,306	116	110,560	11	1,619,847	214
New Jersey	1,123,150		2,180,432	290	58,893,882	597	530,626	18	62,728,090	1,041
New Mexico	291,836		2,702,454	73	15,422,846	189	891,762	10	19,308,898	309
New York	17,604,218	631	21,802,642	1,042	109,913,878	768	22,939,222	143	172,259,961	2,584
North Carolina	1,162,207	96	1,787,632	155	21,832,845	439	2,162,359	45	26,945,042	735
North Dakota	29,545	15	483,853	46	1,634,127	219	448,791	14	2,596,316	294
Ohio	3,969,997	107	1,697,743	243	46,484,448	816	5,984,509	69	58,136,696	1,235
Oklahoma	665,999	132	2,368,242	128	30,484,301	960	193,693	12	33,712,235	1,232
Oregon	252,166	54	601,065	50	7,727,834	321	1,014,972	37	9,596,037	462
Pennsylvania	1,910,523	338	3,353,129	521	45,092,357	811	1,844,026	125	52,200,036	1,795
Puerto Rico	0	0	1,424,174	42	0	0	46,222,681	3	47,646,855	45
Rhode Island	212,171	39	196,376	35	4,559,047	30	1,042,804	2	6,010,398	106
South Carolina	46,508	8	639,111	73	19,182,867	262	6,469,535	4	26,338,021	347
South Dakota	63,365	30	384,620	30	2,452,006	312	65,181	7	2,965,172	379
Tennessee	468,829	158	159,085	18	13,083,625	34	37,952,471	190	51,664,010	400
Texas	1,465,794		2,124,619	165	121,669,084	1,209	4,542,969	40	129,802,466	1,604
Utah	275,031	31	144,491	31	3,827,314	73	2,139,260	33	6,386,095	168
Vermont	63,705		933,832	179	617,600	47	458,193	9	2,073,329	274
Virgin Islands	0		178,444	4	0	0	2,002,000	3	2,180,444	7
Virginia	1,410,630		570,835	136	21,124,515	330	2,388,980	26	25,494,960	614
Washington	1,486,551	70	794,397	117	21,962,630	480	5,194,441	65	29,438,019	732
West Virginia	681,496		671,859	257	6,195,151	398	1,803,042	7	9,351,548	773
Wisconsin	2,488,254		775,684	160	34,247,552	658	732,639	12	38,244,130	1,007
Wyoming	39,955	13	72,698	25	1,023,401	55	85,210	3	1,221,264	96
Totals	\$66,952,215	5,761	\$110,396,977	8,664	\$1,290,718,549	19,787	\$263,964,099	1,669	\$1,732,031,840	35,881

<sup>\*</sup> Because of the appeals process, funding commitments have been made after the program year ended on June 30, 1999.

Table 4.1b Schools and Libraries Funding Commitments by State and by Type of Applicant Funding Period: July 1, 1999 through June 30, 2000 Funds Committed through August 8,  $2000^{\circ}$ 

r r										
	Library/Librar	y Consortium	Scho	ools	School I	<u>Districts</u>	Other Co	nsortium	To	<u>tals</u>
	Funds	Funding	Funds	Funding	Funds	Funding	Funds	Funding	Funds	Funding
State/territory	Committed	Commitments	Committed	Commitments	Committed	Commitments	Committed	Commitments	Committed	Commitments
Alabama	\$603,724	156	\$1,187,246	225	\$24,456,736	317	\$404,679	25	\$26,652,385	723
Alaska	97,246	47	137,875	4	10,335,776	173	1,618,216	11	12,189,112	235
American Samoa	97,240	0	0	0	10,333,770	0	2,703,821	3	2,703,821	3
Arizona	483,268	91	2,409,571		35,280,667	362	543,487	30	38,716,993	593
	84,344	48	289,233	110 39		408				593 511
Arkansas California	3,045,304	150	21,895,933	847	6,754,855 225,096,279	1,766	3,368,808 6,637,975	16 80	10,497,240	2,843
California	672,199	106	658,238	66	9,852,439	335	595,920	29	256,675,491 11,778,797	536
			-							
Connecticut	469,703	62 29	6,721,154 139,780	177	10,828,822	241	14,113,807 550,934	47 8	32,133,485	527 97
Delaware Dist. of Columbia	88,833 362,269	29	139,780 484,787	35 44	614,142 2,037,655	25 5	6,464,079	8 39	1,393,689 9,348,790	97
		174	5,532,214	262			6,861,788	34		903
Florida	3,182,640				57,446,229	433	-,,		73,022,871	
Georgia	6,727,779	134 97	1,192,394	49	58,490,838	487	25,154,604	15	91,565,615	685
Hawaii	92,804		4,300,385	474	907,995	10	0	0	5,301,184	581
Idaho	126,986	61	63,700	14	4,867,003	203	66,411	6	5,124,100	284
Illinois	2,115,328	319	47,733,768	808	107,834,241	817	4,922,247	23	162,605,584	1,967
Indiana	830,662	173	660,158	116	15,515,030	509	5,870,168	136	22,876,019	934
Iowa Vancas	368,948	294	990,866	206	6,605,655	715	175,204	13	8,140,673	1,228
Kansas	299,514	159	520,312	105	13,950,631	586	219,662	14	14,990,119	864
Kentucky	682,478	150	495,258	125	54,330,461	471	2,091,175	3	57,599,372	749
Louisiana	1,465,405	76	1,032,989	421	35,227,017	376	0	0	37,725,412	873
Maine	127,113	42	860,475	125	2,477,492	241	184,387	7	3,649,468	415
Maryland	1,020,120	75	2,895,443	156	14,866,125	134	3,280,842	10	22,062,531	375
Massachusetts	2,623,883	112	2,011,851	334	14,715,786	456	14,485,422	29	33,836,941	931
Michigan	1,657,916	239	3,607,344	417	70,556,573	1,354 499	3,179,599	83 76	79,001,433	2,093
Minnesota	531,509	35 141	870,998	137	20,473,782		7,409,496		29,285,785	747 751
Mississippi	1,078,083	54	1,104,336	88	22,682,603	516	5,375,157	6	30,240,179 28,776,549	
Missouri	548,097	122	1,114,428	196	15,742,167	579	11,371,858	19 13		848
Montana	126,439		249,587	87	3,359,822	367	40,481		3,776,330	589
Nebraska	181,287	105 19	332,513	144	4,220,853	406 40	2,077,196 0	51	6,811,849	706
Nevada	101,323 67,163	61	606 180,732	69	3,045,997	110	58,303	12	3,147,926	60 252
New Hampshire New Jersey	1,358,052	132	3,799,115	373	962,905 37,583,908	718	199,231	12	1,269,104 42,940,307	1,234
New Mexico	41,339	23	1,149,614	51		177	143,885	3		254
New York	10,675,686	602	30,337,123	1,429	27,834,068 124,708,160	1,032	29,315,044	235	29,168,907 195,036,013	3,298
North Carolina	1,678,526	108	2,533,035	1,429	28,356,985	433	5,203,397	41	37,771,943	5,298 689
North Dakota	16,956	14	264,483	70	1,509,096	214	421.776	20	2,212,311	318
Northern Marianas	14,308	2	204,483	0	81,093	1	421,776	0	95,401	318
Ohio	3,203,986	81	909,676	225	33,751,851	863	4,749,626	87	42,615,139	1,256
Oklahoma	582,429	164	1,848,015	170	31,596,723	1,133	87,830	4	34,114,997	1,471
Oregon	563,398	80	481,294	56	9,249,167	414	808,086	24	11,101,944	574
Pennsylvania Pennsylvania	2,072,973	407	4,224,170	560	47,964,554	949	2,371,741	142	56,633,439	2,058
Puerto Rico	3,206,057	110	7,191,407	296	47,904,334	0	57,445,270	5	67,842,733	411
Rhode Island	138,810	47	352,327	70	4,927,545	64	2,412,428	6	7,831,110	187
South Carolina	54,335	8	1,649,743	113	19,642,781	321	11,021,884	6	32,368,742	448
South Dakota	18,226	22	362,746	54	1,743,628	278	26,142	6	2,150,741	360
Tennessee	870,487	225	183,650	28	43,899,155	354	16,674,977	26	61,628,268	633
Texas	1,861,894	213	3,713,808	223	125,853,328	1,688	4,484,910	58	135,913,941	2,182
Utah	157,763	30	101,090	25	2,549,686	66	2,622,326	39	5,430,865	160
Vermont	69,075	53	779,046	199	570,131	83	186,499	23	1,604,750	358
Virgin Islands	0,075	0	334,692	12	0	0	2,012,824	2	2,347,516	14
Virginia	1,562,739	137	537,964	110	22,286,351	357	897,888	19	25,284,942	623
Washington	1,390,954	75	1,673,637	107	27,013,010	641	1,264,155	14	31,341,756	837
West Virginia	498,749	101	495,406	234	5,570,513	441	2,816,655	13	9,381,323	789
Wisconsin	905,928	148	1,177,233	187	19,268,189	732	4,782,999	42	26,134,348	1,109
Wyoming	131,654	24	264,034	26	2,712,026	64	1,876,180	69	4,983,894	183
Totals	\$60,936,692	6,139	\$174,037,482	10,606	\$1,472,208,524	23,964	\$281,651,477	1,733	\$1,988,834,175	42,442

Source: Universal Service Administrative Company
\* Because of the appeals process, funding commitments have been made after the program year ended on June 30, 2000.

Table 4.1c

Schools and Libraries Funding Commitments by State and by Type of Applicant 
Funding Period: July 1, 2000 through June 30, 2001

Funds Committed through August 8, 2000

	Library/Librar	y Consortium	Scho	ools	School I	Districts	Other Co	nsortium	Tot	als
	Funds	Funding	Funds	Funding	Funds	Funding	Funds	Funding	Funds	Funding
State/territory	Committed	Commitments	Committed	Commitments	Committed	Commitments	Committed	Commitments	Committed	Commitments
41.1	D112 505	120	A1 215 717	210	#12.20¢.011	250	Φ.Σ.Ο. Ο.Σ. <b>Ο</b>	22	Ф1 4 <b>5</b> 12 205	640
Alabama	\$442,605	129	\$1,315,717	218	\$12,396,011	270	\$559,052	23	\$14,713,385	640
Alaska American Samoa	98,774 0	47 0	13,650 0	1	943,163 0	59 0	2,503	2 5	1,058,091	109 5
		-					2,070,977		2,070,977	
Arizona	403,118	84	5,359,541	156	31,581,268	287	168,793	13 12	37,512,720	540
Arkansas California	60,488 2,281,630	65 145	233,340 13,022,671	510	4,818,680 338,007,660	342 1,291	4,626,288 1,023,428	20	9,738,797 354,335,389	457 1,966
		133	356,791			254		40		
Colorado Connecticut	617,087 251,959	40	2,624,661	37 174	8,647,121 6,879,474	201	3,744,133 2,936,280	8	13,365,132 12,692,374	464 423
Delaware	54,303	20		35		23		2		423 80
Dist. of Columbia			103,130		661,774		567,036		1,386,243	
Florida	57,190 3,006,447	134	266,750 1,511,868	233	1,934,537 39,719,401	3 347	4,680 7,103,909	23	2,263,157 51,341,624	737
	5,297,994	61	182,059	43	21,862,993	321	809,340	3	28,152,387	428
Georgia		99	-			4		0		404
Hawaii	115,716	99 40	1,701,933	301 12	751,234 2,282,340	173	0	0	2,568,883	225
Idaho	88,460 1,242,899		151,868						2,522,668	
Illinois	778,802	357 175	4,813,358 873,844	456 82	105,763,860	786 351	106,639	14 89	111,926,756	1,613 697
Indiana Iowa	256,297	175 374	244,223	82 125	7,669,355 4,538,661	658	2,698,867 72,184	89 6	12,020,868	1,163
		374 167	-			574			5,111,365	
Kansas	352,353		345,271	66	6,190,118		250,339	15 15	7,138,081	822
Kentucky	822,245	137	114,349	63	22,313,813	248	1,960,831 0	15	25,211,238	463
Louisiana	1,279,819 81,099	25	1,119,843 352,457	319 70	21,774,920	240 172	62,880	7	24,174,581	605 274
Maine Maryland	1,012,397	50	578,982	87	2,481,625 11,463,633	78	2,460,827	2	2,978,061 15,515,839	217
Massachusetts		44		245	, , , , , , , , , , , , , , , , , , ,	301	922,698	18		608
	1,236,050	255	1,059,116 4,570,084	243	15,733,734	820		18 79	18,951,597	
Michigan Minnesoto	1,081,481 201,092	255 45	, ,	107	25,771,985	385	2,710,480	55	34,134,029	1,372 592
Minnesota Mississippi	954,334	109	401,887 839,283	122	8,443,813 20,619,020	415	5,362,576 5,869,646	5	14,409,367 28,282,283	651
Mississippi Missouri	279,910	56	691,270	156	56,694,329	415	4,520,192	16	62,185,702	643
Montana	138,272	124	133,164	66	2,807,735	351	26,549	6	3,105,720	547
Nebraska	204,250	158	280,348	169	2,910,833	384	695,571	24	4,091,001	735
Nevada	26,013	9	280,348	0	1,606,373	36	093,371	0	1,632,386	45
New Hampshire	58,391	35	185,486	56	760,684	74	18,441	1	1,023,002	166
New Jersey	1,041,193	127	2,418,572	359	33,181,753	528	150,833	12	36,792,351	1,026
New Mexico	418,891	48	1,854,972	82	15,122,604	199	166,056	2	17,562,523	331
New York	10,216,613	576	12,762,962	1,076	33,429,422	716	3,418,004	91	59,827,002	2,459
North Carolina	1,751,413	110	567,094	68	17,698,663	339	30,935	7	20,048,104	524
North Dakota	15,536	15	272,300	86	868,871	168	457,303	14	1,614,010	283
Northern Marianas	0	0	0	0	498,872	2	0	0	498,872	2
Ohio	1,433,708	57	573,307	170	13,058,488	694	5,931,664	94	20,997,167	1,015
Oklahoma	661,784	240	1,101,953	116	19,722,667	970	234,002	4	21,720,406	1,330
Oregon	479,876	72	271,561	60	6,884,731	319	459,008	20	8,095,176	471
Pennsylvania	1,521,360	407	3,456,927	600	40,791,242	957	2,526,446	60	48,295,975	2,024
Puerto Rico	1,166,066	56	2,491,333	140	0	0	0	0	3,657,400	196
Rhode Island	75,888	22	110,070	41	464,898	38	118,802	6	769,658	107
South Carolina	113,028	23	818,611	41	24,932,648	256	139,948	5	26,004,235	325
South Dakota	10,568	23	170,225	30	959,684	161	400,043	7	1,540,521	221
Tennessee	1,224,185	279	193,557	26	33,355,561	261	11,541,282	19	46,314,585	585
Texas	5,316,191	314	1,772,712	152	115,969,601	1,786	9,211,374		132,269,878	2,317
Utah	171,633	29	46,008	24	2,734,830	99	0		2,952,470	152
Vermont	63,829	56	656,066	196	419,196	50	34,144		1,173,235	306
Virgin Islands	79,100	2	652,760	26	0	0	0		731,860	28
Virginia	1,195,971	108	526,349	100	12,742,267	304	161,522		14,626,109	518
Washington	1,412,184	116	407,783	95	10,257,973	338	284,875		12,362,814	554
West Virginia	167,617	92	191,967	125	3,222,047	158	1,571,323		5,152,954	385
Wisconsin	1,314,534	120	2,150,408	178	8,242,905	734	4,942,997	18	16,650,845	1,050
Wyoming	58,856	35	35,921	2	581,899	18	105,688		782,364	56
Totals	\$52,691,497	6,092	\$76,950,362	7,992	\$1,183,170,974	18,958	\$93,241,388		\$1,406,054,220	33,996
	402,071,171	5,572	4.0,750,502	.,//=	1,100,170,277	10,750	4,5,2,2,11,500	751	,,	22,770

Table 4.2a

Schools and Libraries Funding Commitments by State and by Type of Service Funding Period: January 1, 1998 through June 30, 1999

Funds Committed through May 20, 2000\*

	Internal Co	onnections	Internet	Access	Telecom. &	Dedicated	Tot	als
	Funds	Funding	Funds	Funding	Funds	Funding	Funds	Funding
State/territory	Committed	Commitments	Committed	Commitments	Committed	Commitments	Committed	Commitments
ž					40.04=040		******	
Alabama	\$35,952,617	167	\$2,065,558	112	\$8,867,042	409	\$46,885,216	688
Alaska	2,701,828	46	1,691,739	36	9,094,322	109	13,487,889	191
American Samoa	2,483,023	1	725,610	1	348,716	1	3,557,348	3
Arizona	22,300,250	168	5,156,470	76	8,241,742	220	35,698,462	464
Arkansas	5,438,424	169	3,562,785	23	4,439,461	275	13,440,670	467
California	149,599,951	965	4,545,358	252	57,934,291	1,058	212,079,600	2,275
Colorado	4,945,890	92	607,531	97	8,763,384	303	14,316,805	492
Connecticut	13,668,482	32	1,236,565	109	9,287,891	349	24,192,938	490
Delaware	13,806	3	41,977	3	961,489	68	1,017,272	74
District of Columbia	1,494,775	9	116,200	5	3,255,597	17	4,866,571	31
Florida	19,397,311	290	4,123,244	94	26,156,408	332	49,676,963	716
Georgia	53,116,976	236	7,611,070	73	17,630,560	335	78,358,606	644
Hawaii	4,270,409	127	673,587	6	947,311	310	5,891,308	443
Idaho	2,025,957	73	303,948	66	2,291,035	140	4,620,940	279
Illinois	46,846,818	280	3,678,678	373	30,449,477	1,224	80,974,973	1,877
Indiana	5,542,940	110	6,332,077	115	10,031,897	638	21,906,914	863
Iowa	1,843,460	117	1,080,658	353	4,419,692	703	7,343,810	1,173
Kansas	1,817,738	92	1,296,100	187	7,323,882	391	10,437,720	670
Kentucky	33,972,470	203	1,357,485	57	15,025,030	292	50,354,985	552
Louisiana	27,820,481	211	3,242,779	134	9,090,694	390	40,153,955	735
Maine	1,182,159	57	128,069	15	1,688,593	156	2,998,821	228
Maryland	2,808,617	45	897,313	52	11,320,671	270	15,026,602	367
Massachusetts	15,091,786	79	2,269,973	206	12,903,209	550	30,264,968	835
Michigan	27,764,667	355	3,173,571	337	27,595,022	1,127	58,533,261	1,819
Minnesota	8,604,648	96	1,037,860	94	15,114,823	423	24,757,330	613
Mississippi	11,957,733	198	2,672,532	135	9,742,896	292	24,373,162	625
Missouri	6,736,279	147	5,090,548	62	13,087,920	473	24,914,747	682
Montana	1,063,641	59	459,989	140	2,148,838	227	3,672,468	426
Nebraska	256,400	37	443,566	135	4,226,892	452	4,926,858	624
Nevada	1,525,148	13	44,740	11	3,810,920	58	5,380,808	82
New Hampshire	301,136	20	135,616	29	1,183,095	165	1,619,847	214
New Jersey	42,680,348	125	1,863,824	227	18,183,918	689	62,728,090	1,041
New Mexico	12,070,923	120	1,167,432	71	6,070,542	118	19,308,898	309
New York	76,932,879	332	13,511,477	434	81,815,605	1,818	172,259,961	2,584
North Carolina	10,739,803	194	2,294,693	101	13,910,546	440	26,945,042	735
North Dakota	918,891	67	162,153	51	1,515,273	176	2,596,316	294
Ohio	32,453,600	177	5,927,384	148	19,755,712	910	58,136,696	1,235
Oklahoma	20,983,619	407	3,776,386	277	8,952,231	548	33,712,235	1,232
Oregon	2,327,267	118	575,324	75	6,693,446	269	9,596,037	462
Pennsylvania	29,458,843	188	2,074,711	295	20,666,481	1,312	52,200,036	1,795
Puerto Rico	12,177,166	21	191,778	2	35,277,911	22	47,646,855	45
Rhode Island	3,966,163	20	432,647	14	1,611,588	72	6,010,398	106
South Carolina	13,366,701	174	492,119	16	12,479,201	157	26,338,021	347
South Dakota	1,038,062	80	476,469	120	1,450,641	179	2,965,172	379
Tennessee	11,593,160	75	24,328,075	25	15,742,775	300	51,664,010	400
Texas	84,457,606	452	3,794,068	313	41,550,792	839	129,802,466	1,604
Utah	605,617	6	1,491,637	48	4,288,842	114	6,386,095	168
Vermont	386,897	55	161,172	35	1,525,260	184	2,073,329	274
Virgin Islands	1,296,674	3	80,960	1	802,810	3	2,180,444	7
Virginia	6,910,321	100	2,034,669	131	16,549,970	383	25,494,960	614
Washington	12,637,622	173	1,222,158	118	15,578,240	441	29,438,019	732
West Virginia	3,689,346	118	2,208,315	185	3,453,888	470	9,351,548	773
Wisconsin	23,551,174	74	1,432,712	298	13,260,245	635	38,244,130	1,007
Wyoming	443,162	13	56,788	9	721,314	74	1,221,264	96
• •								
Totals	\$917,231,661	7,589	\$135,560,148	6,382	\$679,240,031	21,910	\$1,732,031,840	35,881

<sup>\*</sup> Because of the appeals process, funding commitments have been made after the program year ended on June 30, 1999.

Table 4.2b

Schools and Libraries Funding Commitments by State and by Type of Service

Funding Period: July 1, 1999 through June 30, 2000

Funds Committed through August 8, 2000\*

	Internal Co	nnections	Internet	Access	Telecom. &	Dedicated	Tota	als_
	Funds	Funding	Funds	Funding	Funds	Funding	Funds	Funding
State/territory	Committed	Commitments	Committed	Commitments	Committed	Commitments	Committed	Commitments
Alabama	\$16,731,065	185	\$3,307,547	164	\$6.613.773	374	\$26,652,385	723
Alaska	3,615,055	67	624,718	48	7,949,339	120	12,189,112	235
American Samoa	1,179,617	1	1,046,886	1	477,318	120	2,703,821	3
Arizona	31,239,892	220	1,339,035	122	6,138,065	251	38,716,993	593
Arkansas	3,351,205	155	2,589,054	28	4,556,981	328	10,497,240	511
California	196,957,608	1,357	9,268,979	372	50,448,904	1,114	256,675,491	2,843
Colorado	3,885,537	1,337	651,469	133	7,241,791	274	11,778,797	536
Connecticut		161	·		6,299,208	247	32,133,485	527
Delaware	24,243,142		1,591,135 42,826	119		81	1,393,689	97
	33,192	8 21		8 17	1,317,671			90
District of Columbia	4,950,853		454,669		3,943,269	52	9,348,790	
Florida	39,780,130	435	5,474,055	105	27,768,686	363	73,022,871	903
Georgia	67,215,207	297	4,654,351	114	19,696,057	274	91,565,615	685
Hawaii	3,549,428	212	206,035	9	1,545,721	360	5,301,184	581
Idaho	2,896,997	72	369,884	74	1,857,219	138	5,124,100	284
Illinois	133,937,332	607	3,569,256	361	25,098,995	999	162,605,584	1,967
Indiana	9,436,242	201	1,928,658	127	11,511,119	606	22,876,019	934
Iowa	3,835,578	235	919,636	327	3,385,458	666	8,140,673	1,228
Kansas	7,575,128	162	1,502,808	276	5,912,182	426	14,990,119	864
Kentucky	43,014,149	292	1,423,937	102	13,161,285	355	57,599,372	749
Louisiana	22,952,980	291	5,014,558	174	9,757,874	408	37,725,412	873
Maine	1,450,788	141	249,179	22	1,949,500	252	3,649,468	415
Maryland	10,489,885	118	827,593	66	10,745,052	191	22,062,531	375
Massachusetts	20,149,908	204	1,580,591	235	12,106,442	492	33,836,941	931
Michigan	51,286,844	694	5,327,393	373	22,387,196	1,026	79,001,433	2,093
Minnesota	14,370,951	195	1,374,290	130	13,540,544	422	29,285,785	747
Mississippi	16,182,832	267	2,029,223	129	12,028,124	355	30,240,179	751
Missouri	9,109,607	265	9,254,585	101	10,412,358	482	28,776,549	848
Montana	1,404,084	109	580,809	201	1,791,438	279	3,776,330	589
Nebraska	927,382	64	522,755	150	5,361,711	492	6,811,849	706
Nevada	122,812	4	92,298	13	2,932,816	43	3,147,926	60
New Hampshire	185,336	30	204,434	64	879,334	158	1,269,104	252
New Jersey	24,884,601	279	2,032,588	301	16,023,117	654	42,940,307	1,234
New Mexico	22,937,210	94	717,464	65	5,514,233	95	29,168,907	254
New York	109,798,375	862	15,888,012	626	69,349,626	1,810	195,036,013	3,298
North Carolina	19,244,767	210	3,832,094	168	14,695,082	311	37,771,943	689
North Dakota	653,040	72	234,400	65	1,324,872	181	2,212,311	318
Northern Marianas Is.	0	0	9,757	1	85,643	2	95,401	3
Ohio	21,009,529	296	5,045,451	131	16,560,159	829	42,615,139	1,256
Oklahoma	20,545,380	455	3,602,175	329	9,967,442	687	34,114,997	1,471
Oregon	4,397,092	184	592,760	78	6,112,092	312	11,101,944	574
Pennsylvania	34,461,458	346	3,554,908	445	18,617,073	1,267	56,633,439	2,058
Puerto Rico	42,683,867	149	8,306,875	112	16,851,991	150	67,842,733	411
Rhode Island	4,007,839	43	401,588	34	3,421,683	110	7,831,110	187
South Carolina	20,302,614	264	229,899	11	11,836,229	173	32,368,742	448
South Dakota	615,057	80	530,722	123	1,004,962	157	2,150,741	360
Tennessee	31,281,593	143	19,553,173	164	10,793,503	326	61,628,268	633
Texas	89,376,474	656	5,393,973	514	41,143,495	1,012	135,913,941	2,182
Utah	486,263	15	2,000,767	43	2,943,835	102	5,430,865	160
Vermont	203,569	57	292,606	84	1,108,575	217	1,604,750	358
Virgin Islands	2,044,407	5	220,321	4	82,789	5	2,347,516	14
Virginia	10,141,991	161	1,817,077	125	13,325,873	337	25,284,942	623
Washington	20,253,338	367	628,020	87	10,460,398	383	31,341,756	837
West Virginia	4,545,091	148	2,301,487	179	2,534,744	462	9,381,323	789
Wisconsin	10,114,970	214	2,995,902	328	13,023,476	567	26,134,348	1,109
Wyoming	2,941,437	44	180,353	32	1,862,104	107	4,983,894	183
Totals	\$1,242,990,726	12,343	\$148,385,021	8,214	\$597,458,428	21,885	\$1,988,834,175	42,442
	,- :-,>>0,720	1-,515	71.0,000,021	٠,١	7077,100,120	-1,000	+1,700,001,170	,

<sup>\*</sup> Because of the appeals process, funding commitments have been made after the program year ended on June 30, 1999.

Table 4.2c

Schools and Libraries Funding Commitments by State and by Type of Service 
Funding Period: July 1, 2000 through June 30, 2001

Funds Committed through August 8, 2000

	Internal Connections		Internet Access		Telecom. & Dedicated		<u>Totals</u>	
	Funds	Funding	Funds	Funding	Funds	Funding	Funds	Funding
State/territory	Committed	Commitments	Committed	Commitments	Committed	Commitments	Committed	Commitments
Alabama	\$2,175,939	34	\$4,295,279	156	\$8,242,167	450	\$14,713,385	640
Alaska	96,503	3	402,149	47	559,439	59	1,058,091	109
American Samoa	554,452	1	1,073,639	2	442,886	2	2,070,977	5
Arizona	26,934,981	97	1,964,201	168	8,613,539	275	37,512,720	540
Arkansas	1,176,983	44	4,009,321	34	4,552,494	379	9,738,797	457
California	296,123,048	409	5,187,726		53,024,616	1,106	354,335,389	1,966
Colorado	1,948,277	12	883,823	141	10,533,032	311	13,365,132	464
Connecticut	5,441,005	35	2,216,048	144	5,035,321	244	12,692,374	423
Delaware	9,285	1	67,514	13	1,309,445	66	1,386,243	80
District of Columbia	53,003	3	139,522	16	2,070,632	21	2,263,157	40
Florida	8,384,034	127	8,293,472		34,664,117	455	51,341,624	737
Georgia	7,295,815	68	7,025,670	85	13,830,901	275	28,152,387	428
Hawaii	341,147	23	326,283	12	1,901,453	369	2,568,883	404
Idaho	136,507	5	469,705	83	1,916,456	137	2,522,668	225
Illinois	86,419,331	55	2,582,940		22,924,485	1,058	111,926,756	1,613
Indiana	1,675,182	32	4,045,850	196	6,299,836	469	12,020,868	697
Iowa	216,301	11	1,411,454	434	3,483,610	718	5,111,365	1,163
Kansas	178,371	5	1,905,940	334	5,053,770	483	7,138,081	822
Kansas Kentucky	9,231,108	49	1,387,968	98	14,592,163	316	25,211,238	463
Louisiana	7,662,626	66	5,082,633	143	11,429,322	396	23,211,238	605
Maine	13,544	1	139,919	11	2,824,598	262	2,978,061	274
Maryland	4,822,310	6	941,006		9,752,523	148	15,515,839	217
Massachusetts	5,083,922	25	1,439,768	215	12,427,908	368	18,951,597	608
Michigan	6,733,050	29	3,641,763	366	23,759,216	977	34,134,029	1,372
Minnesota	542,268	7	1,625,718	147	12,241,382	438		592
Mississippi	8,931,150	121	1,936,788	64	17,414,345	456	14,409,367 28,282,283	651
Missouri	48,999,164	29	4,466,158	101	8,720,379	513	62,185,702	643
Montana	48,999,104	15	781,315	231	1,912,443	301	3,105,720	547
Nebraska	56,907	5	553,552		3,480,542	517	4,091,001	735
Nevada	0	0	29,799	8	1,602,587	37	1,632,386	45
New Hampshire	12,639	1	282,634	68	727,729	97	1,023,002	166
New Jersey	16,184,823	66	2,453,158		18,154,369	609	36,792,351	1,026
New Mexico	10,194,976	59	1,631,266		5,736,281	154	17,562,523	331
New York	21,581,007	139	8,076,906	782	30,169,088	1,538	59,827,002	2,459
North Carolina	4,274,884	34	5,315,404	196	10,457,817	294	20,048,104	524
North Dakota	35,363	2	342,527	110	1,236,120	171	1,614,010	283
Northern Marianas Is.	0	0	342,327	1	1,230,120	1	498,872	203
Ohio	559,618	14	7,004,575	179	13,432,974	822	20,997,167	1,015
Oklahoma	7,935,579	142	3,990,445		9,794,383	644	21,720,406	1,330
Oregon	378,584				6,682,374			471
Pennsylvania	19,823,751	37	1,034,218 5,679,772		22,792,451	368 1,349	8,095,176 48,295,975	2,024
Puerto Rico	1,043,767	46	2,440,093		173,539	75		
Rhode Island	18,869	1	325,829		424,960	62	3,657,400 769,658	196 107
South Carolina	18,792,535	115	323,829 141,336		7,070,364		26,004,235	325
South Caronna South Dakota	166,284	113	130,400		1,243,837	191 158	1,540,521	221
Tennessee	18,104,803	19	14,256,653		13,953,129	357	46,314,585	585
Texas	76,426,771	223	10,638,916		45,204,191	1,302	132,269,878	2,317
Utah	342,829	4	531,363		2,078,277	1,302	2,952,470	152
Vermont	0	0	378,362		794,873	183	1,173,235	306
Virgin Islands	573,410		87,224		71,226	11	731,860	
Virginia	652,546		2,641,287		11,332,276	350	14,626,109	518
Washington	2,696,934	61	422,366		9,243,515	412	12,362,814	554
West Virginia	1,468,637	19	365,216		3,319,101	334	5,152,954	385
Wisconsin	3,853,518	26	2,754,194		10,043,133	644	16,650,845	1,050
Wyoming	396,783	20	24,088		361,493	48	782,364	56
Totals	\$737,167,085	2,371	\$139,603,814	9,728	\$529,283,320	21,897	\$1,406,054,220	33,996
Totals	\$131,101,083	4,371	\$137,003,814	7,140	φυ4υ,40υ,520	41,097	φ1,400,034,220	22,770

Table 4.3a

Schools and Libraries Fund Cumulative Disbursements by Service Provider Type

Fund Period: January 1, 1998 through June 30, 1999

Funds Disbursed through July 7, 2000

Service Provider Type	Billed to USAC Directly by the Service Provider	Billed to USAC Through Schools and Libraries	Total Payments
Cellular Providers	\$186,891	\$5,058,512	\$5,245,403
Competitive Access Providers	11,936,454	7,824,430	19,760,885
Interexchange Companies	11,495,774	34,954,185	46,449,959
Internet Service Providers	43,877,006	32,272,280	76,149,287
Local Exchange Carriers	51,100,044	446,323,660	497,423,704
Local Resale Companies	4,156,748	3,180,751	7,337,499
Non-telecommunications Providers	471,320,565	210,750,200	682,070,766
Operator Service Providers	0	35,679	35,679
Other Local Providers	14,195,170	8,900,709	23,095,879
Other Mobile Providers	10,996	1,158	12,154
Other Toll Providers	432,449	91,674	524,124
Paging Carriers	381,924	700,010	1,081,934
Payphone Providers	21,333	117,190	138,523
Prepaid Calling Card Providers	0	26,702	26,702
Private Line Providers	15,369,154	10,020,438	25,389,592
Satelite Providers	7,546	1,036,760	1,044,306
Shared Tenant Providers	128,504	190,980	319,485
Specialized Mobile Radio Carriers	187,816	35,738	223,555
Toll Resellers	1,902,370	4,198,629	6,100,999
Wireless Data Communications Providers	494,364	1,252,557	1,746,920
Not Specified	853,848	201,589	1,055,437
Totals	\$628,058,956	\$767,173,833	\$1,395,232,789

Source: Universal Service Administrative Company Federal Universal Service Programs Fund Size Projections & Contributions Base for the Fourth Quarter 2000 . Appendix SL 5

Table 4.3b

Schools and Libraries Fund Cumulative Disbursements by Service Provider Type

Fund Period: July 1, 1999 through June 30, 2000

Funds Disbursed through July 7, 2000

Service Provider Type	Billed to USAC Directly by the Service Provider	Billed to USAC Through Schools and Libraries	Total Payments
Cellular Providers	\$944,637	\$2,205,840	\$3,150,477
Competitive Access Providers	2,933,518	3,801,156	6,734,674
Interexchange Companies	8,366,004	11,007,621	19,373,625
Internet Service Providers	44,927,774	9,162,617	54,090,391
Local Exchange Carriers	29,261,343	132,809,811	162,071,154
Local Resale Companies	1,860,172	837,882	2,698,054
Non-telecommunications Providers	435,174,785	77,461,329	512,636,114
Operator Service Providers	4,369	40,103	44,473
Other Local Providers	22,816,816	1,990,578	24,807,395
Other Toll Providers	106,374	171,632	278,006
Paging Carriers	282,879	306,911	589,789
Payphone Providers	748,543	15,133	763,675
Prepaid Calling Card Providers	0	4,669	4,669
Private Line Providers	12,023,812	2,756,646	14,780,457
Satelite Providers	542,190	253,090	795,280
Shared Tenant Providers	48,233	0	48,233
Specialized Mobile Radio Carriers	15,653	34,896	50,548
Toll Resellers	1,375,241	1,195,859	2,571,100
Wireless Data Communications Providers	683,607	85,066	768,673
Not Specified	275,069	44,449	319,518
Totals	\$562,391,018	\$244,185,287	\$806,576,305

Source: Universal Service Administrative Company Federal Universal Service Programs Fund Size Projections & Contributions Base for the Fourth Quarter 2000 . Appendix SL 6

Table 4.4

Net Revenue from Schools and Libraries Mechanism, by State
Funding Period: July 1, 1999 through June 30, 2000
Funds Committed through May 20, 2000

	Funding Commitments	Contributions towards Funding Commitments	Contributions towards Administrative Expenses	Commitments Less Total	State's Share of
State	(Payments from USAC)	(Payments to USAC)	(Payments to USAC)	Contributions <sup>(1)</sup>	Contributions <sup>(2)</sup>
Alabama	\$26,652,385	\$27,362,095	\$425,475	-\$1,135,186	1.4%
Alaska	12,189,112	4,903,349	76,246	7,209,518	0.2%
American Samoa	2,703,821	0	0	2,703,821	0.0%
Arizona	38,716,993	35,299,218	548,896	2,868,878	1.8%
Arkansas	10,497,240	16,201,375	251,928	-5,956,063	0.8%
California	256,675,491	215,374,822	3,349,038	37,951,631	10.8%
Colorado	11,778,797	36,686,159	570,463	-25,477,826	1.8%
Connecticut	32,133,485	28,094,962	436,871	3,601,652	1.4%
Delaware	1,393,689	6,644,283	103,317	-5,353,912	0.3%
Dist. of Columbia	9,348,790	9,556,764	148,606	-356,580	0.5%
Florida	73,022,871	125,191,056	1,946,698	-54,114,882	6.3%
Georgia	91,565,615	61,943,105	963,204	28,659,307	3.1%
Guam	0	833,739	12,964	-846,703	0.0%
Hawaii	5,301,184	7,959,613	123,771	-2,782,200	0.4%
Idaho	5,124,100	8,753,932	136,122	-3,765,954	0.4%
Illinois	162,605,584	88,953,944	1,383,217	72,268,423	4.5%
Indiana	22,876,019	37,458,201	582,468	-15,164,651	1.9%
Iowa	8,140,673	18,341,095	285,201	-10,485,622	0.9%
Kansas	14,990,119	18,993,063	295,339	-4,298,283	1.0%
Kentucky	57,599,372	24,446,672	380,141	32,772,559	1.2%
Louisiana	37,725,412	27,744,665	431,424	9,549,322	1.4%
Maine	3,649,468	8,984,464	139,707	-5,474,703	0.5%
Maryland	22,062,531	41,776,369	649,615	-20,363,453	2.1%
Massachusetts	33,836,941	53,296,370	828,749	-20,288,177	2.7%
Michigan	79,001,433	63,725,140	990,914	14,285,380	3.2%
Minnesota	29,285,785	33,398,225	519,336	-4,631,776	1.7%
Mississippi	30,240,179	16,558,213	257,477	13,424,489	0.8%
Missouri	28,776,549	36,694,692	570,596	-8,488,738	1.8%
Montana	3,776,330	6,623,560	102,995	-2,950,226	0.3%
Nebraska	6,811,849	12,491,171	194,235	-5,873,558	0.6%
Nevada	3,147,926	15,105,569	234,889	-12,192,532	0.8%
New Hampshire	1,269,104	11,273,883	175,307	-10,180,086	0.6%
New Jersey	42,940,307	79,307,026	1,233,209	-37,599,929	4.0%
New Mexico	29,168,907	12,164,671	189,158	16,815,077	0.6%
New York	195,036,013	145,579,043	2,263,727	47,193,243	7.3%
North Carolina	37,771,943	57,900,086	900,336	-21,028,478	2.9%
North Dakota	2,212,311	4,955,432	77,056	-2,820,177	0.2%
Northern Marianas Is.	95,401	248,655	3,867	-157,121	0.2%
Ohio	42,615,139	72,159,453	1,122,066	-30,666,380	3.6%
Oklahoma	34,114,997	21,417,898	333,044	12,364,055	1.1%
Oregon	11,101,944	24,268,457	377,370	-13,543,884	1.2%
Pennsylvania	56,633,439	83,208,948	1,293,884	-27,869,393	4.2%
Puerto Rico			162,179		0.5%
Rhode Island	67,842,733 7,831,110	10,429,645 7,704,699	119,807	57,250,909 6,604	0.4%
South Carolina	32,368,742	27,798,703	432,265	4,137,775	1.4%
South Dakota	2,150,741 61,628,268	5,407,296 37,953,331	84,082 500,167	-3,340,637 23,084,770	0.3% 1.9%
Tennessee			590,167 2,057,034	1,570,190	1.9% 6.7%
Texas	135,913,941 5,430,865	132,286,717	2,057,034		
Utah		13,665,586	212,497	-8,447,218	0.7%
Vermont Virgin Islands	1,604,750	5,146,468	80,027	-3,621,744	0.3%
Virgin Islands	2,347,516	980,311	15,244	1,351,961	0.0%
Virginia	25,284,942	55,367,694	860,957	-30,943,710	2.8%
Washington	31,341,756	41,707,953	648,551	-11,014,748	2.1%
West Virginia	9,381,323	11,188,703	173,982	-1,981,363	0.6%
Wisconsin	26,134,348	33,240,708	516,887	-7,623,247	1.7%
Wyoming	4,983,894	4,076,922	63,395	843,576	0.2%
Totals	\$1,988,834,175	\$1,988,834,175	\$30,926,000	-\$30,926,000	100.0%

Notes:

 $<sup>^{(1)}</sup>$  This column sums to a negative number because of administrative costs.

<sup>&</sup>lt;sup>(2)</sup> State's share of contributions is based on data from Table 2.3 of *State-by-State Telephone Revenue and Universal Service Data*. Carriers make payments into the fund, and generally pass the charges through to their customers, based on a percentage of their bill. The method of determining carrier contributions into Universal Service was recently changed by the FCC. These figures account for the fact that starting in November 1999, carrier contributions are based on interstate revenues, instead of interstate and intrastate revenues. See Public Notice CC Docket No 96-45, released October 8, 1999.

## 5. Rural Health Care Support

The portion of Universal Service support designated for health care providers is designed to allow rural health care providers to purchase telecommunications services at the same rates that health care providers located in urban areas pay for those services.<sup>1</sup> The Commission's Universal Service rules permit eligible<sup>2</sup> health care providers to receive support for any telecommunications service<sup>3</sup> and for long distance charges for the distance between the rural health care provider and the nearest large city.<sup>4</sup> The Commission defined "nearest large city" as the closest city in the state with a population of at least 50,000.<sup>5</sup> In addition, any health care provider that cannot obtain toll-free Internet access is entitled to receive the lesser of \$180 of toll charges per month, or the toll charges incurred for 30 hours per month, for telecommunications access to an Internet service provider.<sup>6</sup>

An eligible rural health care provider must first submit FCC Form 465 (description of services requested and certification form) to the Rural Health Care Division (RHCD).<sup>7</sup> The RHCD then determines eligibility, and then posts the Form 465 on its Web site for 28 days, so that eligible service providers may bid for the projects.<sup>8</sup>

After 28 days, the rural health care provider may contract with the most cost-effective bidder. The service provider then fills out FCC Form 468 (verification of services to be provided), and submits it to the rural health care provider. The rural health care provider must then complete FCC Form 466 (services ordered and certification form). The rural health care provider must then submit both FCC forms to RHCD.

Upon receipt and approval of FCC Forms 466 and 468, the RHCD sends a funding commitment letter to the rural health care provider that notifies it of the preliminary approval of the request for support, and provides an estimate of the amount of support that can be expected. The rural

<sup>1</sup> See 47 U.S.C. § 254(h)(1)(A).

<sup>2</sup> See 47 C.F.R. § 54.601(a).

For the first two funding periods, health care providers may employ transmission services at speeds up to 1.544 Mbps. The Commission removed the bandwidth cap for the third and future funding periods.

<sup>4</sup> See 47 C.F.R. § 54.601(c).

<sup>5</sup> See 47 C.F.R. § 54.605(c).

<sup>6</sup> See 47 C.F.R. § 54.621.

The Rural Health Care Corporation merged into the Universal Service Administrative and became the Rural Health Care Division on January 1, 1999. See *Eighth Order on Reconsideration*, adopted November 19, 1998, para. 12.

<sup>8</sup> The forms may be viewed at http://www.rhc.universalservice.org

health care provider must respond by submitting FCC Form 467 (receipt of service confirmation form) to verify the type of services provided and date that the services began. RHCD then sends a support schedule to the carrier. The carrier provides support to the rural health care provider, then invoices RHCD for the support, and upon approval, RHCD instructs USAC to reimburse the carrier.

For the first funding period (January 1, 1998 to June 30, 1999), the Rural Health Care Division established a 75-day filing window for FCC Forms 465. The window opened on May 1, 1998, and closed on July 14, 1998. Because there were more than sufficient funds available to support all qualified applicants that applied before July 14, 1998, RHCD continued to accept Forms 465 until June 30, 1999. In the Universal Service Order, the Commission placed a \$400 million cap on the amount that could be collected for the rural health care mechanism for each year. The Commission later determined that USAC could collect no more than \$100 million for the 1998 funding period.<sup>9</sup>

USAC reports that all activity for the first funding year has been completed. As of March 31, 2000, all eligible applications had been processed, and that \$3.398 million had been committed.<sup>10</sup> Of that \$3.398 million, it disbursed \$3.375 million, or all but about \$22,800 of the funds set aside for those providers.<sup>11</sup>

On May 27, 1999, the FCC adopted the *Twelfth Order on Reconsideration*, establishing a \$12 million commitment and collection level for the second funding period of the Rural Health Care Support Mechanism.<sup>12</sup> The second funding period was from July 1, 1999 through June 30, 2000. The RHCD began accepting applications for the second funding period on March 1, 1999. USAC reports that as of June 30, 2000, it received 1,234 FCC Forms 465, and that it has committed \$5.4 million, of which \$300,000 has been authorized for disbursement. USAC estimates that when it completes processing for all of the applications, it will have committed approximately \$6.7 million for the second funding period.<sup>13</sup>

The third program year began on July 1, 2000, and runs through June 30, 2001. The filing window for FCC Forms 465 opened on March 30, 2000, and closed on June 7, 2000. As of June 30,

Universal Service Administrative Company Federal Universal Service Programs Fund size Projections & Contributions Base for the Third Quarter 2000. Page 23.

- Universal Service Administrative Company Federal Universal Service Programs Fund size Projections & Contributions Base for the Third Quarter 2000, Appendix 12C and 12D.
- 12 Twelfth Order on Reconsideration in CC Docket 96-45, adopted May 27, 1999, released May 28, 1999.
- Universal Service Administrative Company Federal Universal Service Programs Fund size Projections & Contributions Base for the Fourth Quarter 2000. Page 25. USAC reports that of the 1,243 Forms 465 that have been filed, 1,097 have bee posted, 29 are under review, 25 have been denied due to ineligibility, and 92 have been withdrawn.

<sup>9</sup> See 47 C.F.R. § 54.623(a).

2000, 840 FCC Forms 465 had been received. USAC estimates that program demand will be \$10.1 million for year 3<sup>14</sup>, which is below the \$400 million funding cap set by the FCC.<sup>15</sup>

In 1999, The FCC adopted two orders that significantly changed the Universal Service support program for rural health care providers. The Fifteenth Order on Reconsideration is mostly applicable to the third and future funding periods. This order 1) removed the funding cap for individual telemedicine locations; 2) ended the 1.544 Mbs of bandwidth restriction and authorized support for any commercially available telecommunications service; 3) simplified the application process by allowing discounts to be based on actual long distance charges instead of basing them on a comparison of tariffed rates in urban and rural areas; and 4) affirmed the ability of rural health care providers to join consortia and allowed new members to be added to a consortium at any time. The Fourteenth Order on Reconsideration eliminated the requirement that rural health care providers receive services from eligible telecommunications carriers. For more information on the Universal Service Program for Rural Health Care providers, visit the RHCD Web site: <a href="http://www.rhc.universalservice.org">http://www.rhc.universalservice.org</a>.

USAC provides information on funding commitments and all funding authorizations made during each of the funding periods. These files are available at the FCC Website. Table 5.1a and 5.1b summarize funding commitments and authorizations on a state-by-state basis. Table 5.1a shows that in the first funding year, \$3.398 million was committed, and that \$3.375 million was disbursed. Table 5.1b shows that as of June 30, 2000, \$5.396 million has been committed, and that \$290,000 had been authorized for disbursement. Table 5.2 shows first funding year disbursements to rural health care providers in each state, estimated contributions towards those disbursements, contributions towards administrative expenses for the Rural Health Care Mechanism, and the net revenue to entities within each state.

Universal Service Administrative Company Federal Universal Service Programs Fund size Projections & Contributions Base for the Fourth Quarter 2000. Page 26.

<sup>15</sup> See 47 C.F.R. § 54.623(a).

<sup>16</sup> Fifteenth Order on Reconsideration in CC Docket 96-45 adopted September 30, 1999 and released November 1, 1999.

<sup>17</sup> Fourteenth Order on Reconsideration in CC Docket 96-45 adopted September 21, 1999 and released November 3, 1999.

Funding authorizations are the penultimate step before payment is actually made.

Funding commitments and authorizations for disbursements the first two funding years are available in the file RHCJune2000.zip. The file is located under the "National Exchange Carrier Association Data" link at <a href="http://www.fcc.gov/ccb/stats">http://www.fcc.gov/ccb/stats</a>>.

Rural Health Care Funding Commitments and Authorizations for Payment by State

Funding Period: January 1, 1998 through June 30, 1999

Program Year Finalized

Table 5.1a

	Total Funds	Commitments	Total Funds Authorized	Authorizations for
State	Committed	Providers	for Payment	Providers
Alabama	\$9,199	1	\$9,199	1
Alaska	629,582	33	627,981	32
Arizona	302,740	34	302,740	34
Arkansas	13,354	8	13,354	8
California	9,982	4	9,982	4
Colorado	59,471	8	59,471	8
Connecticut	0	0	0	0
Delaware	0	0	0	0
District of Columbia	0	0	0	0
Florida	0	0	0	0
Georgia	0	0	0	0
Hawaii	100,823	9	100,823	9
Idaho	21,645	5	21,625	5
Illinois	89,858	12	89,858	12
Indiana	0	0	0	0
Iowa	69,116	29	69,116	29
Kansas	91,974	20	91,974	20
Kentucky	0	0	0	0
Louisiana	0	0	0	0
Maine	1,150	1	0	0
Maryland	0	0	0	0
Massachusetts	247	1	247	1
Michigan	208,000	27	208,000	27
Minnesota	276,854	46	276,666	46
Mississippi	45,050	9	44,185	8
Missouri	60,959	8	60,120	8
Montana	246,626	31	246,626	31
Nebraska	79,848	11	75,644	8
Nevada	58,236	6	58,236	6
New Hampshire	13,558	6	13,558	6
New Jersey	0	0	0	0
New Mexico	122,723	25	121,976	24
New York		12	•	12
	124,386		124,181	
North Carolina	29,679	6	29,679	6
North Dakota	317,292	29	311,250	29
Ohio	38,389	10	38,389	10
Oklahoma	20,537	3	20,537	3
Oregon	13,219	4	13,219	4
Pennsylvania	49,104	2	49,104	2
Rhode Island	0	0	0	0
South Carolina	13,199	1	13,199	1
South Dakota	75,517	17	75,517	17
Tennessee	9,991	3	9,991	3
Texas	15,749	15	15,749	15
Utah	29,535	1	29,535	1
Vermont	4,613	3	4,613	3
Virgin Islands	7,987	2	2,971	1
Virginia	44,902	4	44,902	4
Washington	30,659	19	29,449	15
West Virginia	16,922	5	16,259	4
Wisconsin	14,941	8	14,881	8
Wyoming	30,602	3	30,602	3
_				
Totals	\$3,398,219	481	\$3,375,405	468

Rural Health Care Funding Commitments and Authorizations for Payment by State

Funding Period: July 1, 1999 through June 30, 2000

Activity through June 30, 2000

Table 5.1b

	Total Funds	Commitments	Total Funds Authorized	Authorizations for
State	Committed	Providers	for Payment	Providers
Alabama	\$0	0	\$0	0
Alaska	4,301,048	99	174,032	12
Arizona	28,663	6	13,113	4
Arkansas	22,531	6	2,167	1
California	85,711	50	25,967	11
Colorado	11,823	1	0	0
Connecticut	0	0	0	0
Delaware	0	0	0	0
District of Columbia	0	0	0	0
Florida	0	0	0	0
Georgia	0	0	0	0
Hawaii	86,491	10	0	0
Idaho	17,027	3	7,220	<u>0</u>
Illinois	0	0	0	0
Indiana	0		0	
	-	0	-	0
Iowa Vengas	1,739	3	10.406	7
Kansas	87,301	60	10,406	
Kentucky	0	0	0	0
Louisiana	0	0	0	0
Maine	0	0	0	0
Maryland	0	0	0	0
Massachusetts	0	0	0	0
Michigan	49,986	6	0	0
Minnesota	109,603	25	6,735	1
Mississippi	7,007	3	0	0
Missouri	16,371	4	10,097	1
Montana	81,398	18	18,697	5
Nebraska	236,215	14	762	1
Nevada	0	0	0	0
New Hampshire	18,463	5	0	0
New Jersey	0	0	0	0
New Mexico	31,330	7	0	0
New York	0	0	0	0
North Carolina	68,577	10	827	1
North Dakota	35,782	9	0	0
Ohio	27,527	7	11,138	2
Oklahoma	9,931	3	2,456	2
Oregon	4,993	3	0	0
Pennsylvania	0	0	0	0
Rhode Island	0	0	0	0
South Carolina	4,636	1	0	0
South Dakota	6,333	5	0	0
Tennessee	0	0	0	0
Texas	35,068	11	5,684	7
Utah	0	0	0	0
Vermont	0	0	0	0
Virginia	0	0	0	0
Washington	9,764	5	322	1
West Virginia	9,764	2	0	0
Wisconsin	804 69	1	0	0
Wyoming	0	0	0	0
Totals	\$5,396,191	377	\$289,623	57

Table 5.2

Net Revenue from Rural Health Care Mechanism, by State
Funding Period: January 1, 1998 through June 30, 1999
Program Year Finalized

	Disbursements	Contributions towards Disbursements	Contributions towards Administrative Expenses	Disbursements Less	State's Share of all
State	(Payments from USAC)	(Payments to USAC)	(Payments to USAC)	Contributions	Contributions <sup>(2)</sup>
Alabama	\$9,199	\$46,752	\$42,663	-\$80,217	1.4%
Alaska	629,582	8,378	7,645	613,559	0.2%
Arizona	302,740	60,314	55,039	187,387	1.8%
Arkansas	13,354	27,682	25,261	-39,590	0.8%
California	9,982	368,000	335,813	-693,832	10.8%
Colorado	59,471	62,684	57,201	-60,414	1.8%
Connecticut	0	48,004	43,806	-91,810	1.4%
Delaware	0	11,353	10,360	-21,713	0.3%
Dist. of Columbia	0	16,329	14,901	-31,230	0.5%
Florida	0	213,908	195,199	-409,106	6.3%
Georgia	0	105,839	96,582	-202,421	3.1%
Guam	0	1,425	1,300	-2,725	0.0%
Hawaii	100,823	13,600	12,411	74,812	0.4%
Idaho	21,645	14,957	13,649	-6,961	0.4%
Illinois	89,858	151,991	138,697	-200,831	4.5%
Indiana	0	64,003	58,405	-122,408	1.9%
Iowa	69,116	31,338	28,598	9,180	0.9%
Kansas	91,974	32,452	29,614	29,908	1.0%
Kentucky	0	41,771	38,117	-79,888	1.2%
Louisiana	0	47,406	43,260	-90,665	1.4%
Maine	1,150	15,351	14,009	-28,210	0.5%
Maryland	0	71,381	65,138	-136,519	2.1%
Massachusetts	247	91,065	83,100	-173,918	2.7%
Michigan	208,000	108,884	99,361	-244	3.2%
Minnesota	276,854	57,066	52,075	167,714	1.7%
Mississippi	45,050	28,292	25,818	-9,060	0.8%
Missouri	60,959	62,698	57,215	-58,954	1.8%
Montana	246,626	11,317	10,327	224,981	0.3%
Nebraska	79,848	21,343	19,476	39,029	0.6%
Nevada	58,236	25,810	23,553	8,874	0.8%
New Hampshire	13,558	19,263	17,578	-23,283	0.6%
New Jersey	0	135,508	123,656	-259,164	4.0%
New Mexico	122,723	20,785	18,967	82,971	0.6%
New York	124,386	248,743	226,988	-351,345	7.3%
North Carolina	29,679	98,931	90,278	-159,530	2.9%
North Dakota	317,292	8,467	7,727	301,098	0.2%
Northern Marianas Is.	0	425	388	-813	0.0%
Ohio	38,389	123,295	112,511	-197,417	3.6%
Oklahoma	20,537	36,596	33,395	-49,453	1.1%
Oregon	13,219	41,466	37,839	-66,087	1.2%
Pennsylvania	49,104	142,175	129,740	-222,810	4.2%
Puerto Rico	0	17,821	16,262	-34,083	0.5%
Rhode Island	13,199	13,165	12,013	-11,979	0.4%
South Carolina	75,517	47,498	43,344	-15,325	1.4%
South Dakota	9,991	9,239	8,431	-7,680	0.3%
Tennessee	15,749	64,849	59,177	-108,277	1.9%
Texas	29,535	226,032	206,262	-402,759	6.7%
Utah	4,613	23,350	21,307	-40,045	0.7%
Vermont	7,987	8,794	8,024	-8,831	0.3%
Virgin Islands	44,902	1,675	1,529	41,699	0.0%
Virginia	30,659	94,604	86,330	-150,274	2.8%
Washington	16,922	71,264	65,031	-119,373	2.1%
West Virginia	14,941	19,118	17,445	-21,622	0.6%
Wisconsin	30,602	56,797	51,829	-78,023	1.7%
Wyoming	0	6,966	6,357	-13,323	0.2%
Totals	3,398,219	3,398,219	3,101,000	-3,101,000 <sup>(1)</sup>	100.0%

<sup>&</sup>lt;sup>(1)</sup>Commitments less Contributions sums to a negative number because of administration costs.

<sup>&</sup>lt;sup>(2)</sup> State's share of contributions is based on data from Table 2.3 of *State-by-State Telephone Revenue and Universal Service Data*. Carriers make payments into the fund, which generally pass the charges through to their customers. The method of determining carrier contributions into Universal Service was recently changed by the FCC. These figures account for the fact that starting in November 1999, carrier contributions are based on interstate revenues, instead of interstate and intrastate revenues. See *Public Notice* CC Docket No 96-45, Released October 8, 1999.

## 6. Subscribership and Penetration

The number and percentage of households that have telephone service represent the most basic measures of the extent of universal service. Continuing analysis of telephone penetration statistics allows us to examine the aggregate effects of Commission actions on households' decisions to maintain, acquire or drop telephone service. This section presents comprehensive data on telephone penetration statistics collected by the Bureau of the Census under contract with the Federal Communications Commission. Along with telephone penetration statistics for the United States and each of the states from November 1983 to March 2000, data are provided on penetration based on various demographic characteristics. This section also updates information on telephone penetration by income by state. This information is designed to help evaluate the degree of success of making telephone service available to low-income households in each state.

The most widely used measure of telephone subscribership is the percentage of households with telephone service, sometimes called a measure of telephone penetration. Prior to the 1980s, precise measurements of telephone subscribership received little attention. Traditionally, telephone penetration was measured by dividing the number of residential telephone lines by the number of households. Measures of penetration based on the number of residential lines, however, became subject to a large margin of error as more households added second telephone lines and more consumers acquired second homes. By 1980, the traditional penetration measure (residential lines divided by the number of households) reached 96%, while the number of households reporting that they had telephones in the 1980 census was 92.9%.

Recognizing the need for precise periodic measurements of subscribership, the Commission requested that the Bureau of the Census include questions on telephones as part of its Current Population Survey (CPS), which monitors demographic trends between the decennial censuses. This survey is a staggered panel survey in which the people residing at particular addresses are included for four consecutive months in one year and the same four months in the following year. Use of the CPS has several advantages: it is conducted every month by an independent and expert agency, the sample is large, and the questions are consistent. Thus, changes in the results can be compared over time with a great deal of confidence.

Unfortunately, the results of the CPS cannot be directly compared with the penetration figures contained in the 1980 and 1990 decennial censuses. This is due to differences in sampling and survey methodologies and because of differences in the context in which the questions were asked. The 1990 decennial census reported 94.8% of all households in the United States had telephones, whereas the CPS data showed a penetration rate of 93.3% for 1990. This difference is statistically significant and appears to indicate that the CPS value may be on the low side and the decennial census value may be on the high side, with the truth lying somewhere in between. In the 2000 decennial census the telephone question was changed from asking whether there was a telephone instrument to asking whether there was telephone service.

This information was included in the FCC report, "Telephone Penetration by Income by State," released March 30, 2000. That report contains information on the number of households in each state as well as the percentages reported here.

The specific questions asked in the CPS are: "Is there a telephone in this house/apartment?" and, if the answer to the first question is "no," this is followed up with, "Is there a telephone elsewhere on which people in this household can be called?" If the answer to the first question is "yes," the household is counted as having a telephone "in unit." If the answer to either the first or second question is "yes," the household is counted as having a telephone "available." Although the survey is conducted every month, not all questions are asked every month. The telephone questions are asked once every four months, in the month that a household is first included in the sample and in the month that the household reenters the sample a year later. Since the sample is staggered, the reported information for any given month actually reflects responses over the preceding four months. Aggregated summaries of the responses are reported to the Commission, based on the surveys conducted through March, July, and November of each year. The CPS later provides the Commission with the raw data files containing all the responses to all of the questions on the CPS questionnaires in those months.

The Census Bureau data are based on a nationwide sample of about 48,000 households in the 50 states and the District of Columbia. (The CPS does not cover outlying areas that are not states, such as Puerto Rico, Guam, the Virgin Islands, and the Northern Mariana Islands. Because a sample is used, the estimates are subject to sampling error. For the nationwide totals, changes in telephone penetration between consecutive reports of less than 0.4% may be due to sampling error and cannot be regarded as statistically significant. As explained below, when comparing the same month in two consecutive years, changes of less than or equal to 0.3% are not statistically significant. When comparing annual averages, changes of less than or equal to 0.2% are not statistically significant. The annual averages are the average of the three surveys of the year in question. For individual states or other subgroups of the U.S. population, the amount of sampling variability is much greater, because the sample sizes are smaller.

Once a year, in March, the CPS augments its sample with about 2,500 additional Hispanic households, and supplements its survey with additional questions, which include detailed information about income. In the July and November surveys, only broad income categories are reported. (These are the categories that appear in Table 6.5.)

The data in this section are not seasonally adjusted. Seasonal analysis of the data indicates that, for the nation as a whole, there is no significant seasonal variation in these data.

Census Bureau figures for March 2000, the most recent data available, show that the

Tables 6.3, 6.9, and 6.15 of this section are derived from these raw data files.

The determination of the statistical significance of a change over time is discussed below. The critical value is dependent on the sizes of the samples from which the change is computed.

The responses from the additional Hispanic households are not included in Tables 6.4 through 6.8, but they are included in Table 6.9. Thus, in some cases, there may be small discrepancies between the percentages in Table 6.4 and Table 6.9.

percentage of households subscribing to telephone service is 94.6%, which is up 0.6% from March 1999. This increase is statistically significant. As a result of this and an increasing number of households, 1.1 million households were added to the nation's telephone system between March 1999 and March 2000.

This section includes figures showing subscribership percentages by state, by householder's age and race, by household size, by income, and for adult individuals by labor force status. The March 2000 data show that 95.2% of adult individuals in the civilian non-institutionalized population have a telephone in their household. This figure is up 0.2% from the March 1999 level. This increase is not statistically significant.

This section contains fifteen tables and nine charts presenting penetration statistics for various geographic and demographic characteristics. The charts and the first three tables present summaries of the available information. Tables 6.4 through 6.9 present more detailed information. In Tables 6.4 through 6.8, only the annual averages are included for the years 1984 through 1996. March, July, and November data for those years are available in Monitoring Reports in CC Docket No. 87-339. Tables 6.10 through 6.15 provide information necessary to determine the statistical significance of changes in the penetration rates over time.

Table 6.1 summarizes the telephone penetration for the United States, combining information on the number of households with the penetration rates.

Chart 6.1 depicts the nationwide penetration rates for households graphically over time.

Table 6.2 summarizes the telephone penetration rates by state, showing the rates for November 1983 and March 2000, the change between those two months, and an indication as to whether the change is statistically significant. The statistical significance of a change is determined not only by the magnitude of that change, but also by the sizes of the samples used to estimate the change.

Many households that do not currently have service are ones that formerly had service but were disconnected for non-payment. Through December 1998, eighteen states had implemented a policy where local telephone companies are prohibited from disconnecting their consumers from the local telephone network as long as the consumers pay the local portion of their telephone bills. Such a policy is called a "do not disconnect" (DND) policy. Local telephone companies have traditionally billed their customers for local service as well as for long distance service provided by AT&T or other companies. Most local telephone companies continue to act as billing agents for long distance carriers, and many local telephone companies bill for other services too, including enhanced services and pay-per-call services (900 and 976 numbers). Local telephone companies make excellent billing and collection agents for three reasons: they send their customers a bill every month, their operating systems have been designed to collect for others, and the demand for local telephone service is very strong.

If a local telephone company is unimpeded by a state DND policy, it can present its customer with an ultimatum: either pay the phone bill in its entirety (local charges plus long distance and other types of charges), or be disconnected from the network entirely. The consumer may not be given the option of paying just the local charges, which would allow the consumer to remain connected to the local network. If the local telephone company allowed the consumer to remain connected to the local

network, but blocked the consumer from making toll calls, the consumer would still be able to make local and emergency calls, and receive long distance calls. Some consumers cannot pay their entire phone bill and they become disconnected from the network, even though they could pay their local telephone charges.<sup>5</sup>

In states with a DND policy, consumers that pay the local portion of their bill<sup>6</sup> cannot be disconnected from the local telephone network. The long distance or other companies with unpaid charges can, of course, discontinue their services to those customers who don't remit payment. Typically the customer will enter an arrangement, such as toll blocking, to prevent further use of the services unpaid for, until they are paid.

An earlier analysis of DND policies showed that the length of time the DND policy has been in effect affects the penetration rate. Table 6.3 compares penetration rates of states without DND policies as of December 1998 with states that had them for less than five years and states that had them for more than five years. It shows that penetration increases between March 1984 and March 1999 have been greater for states that have had DND policies in effect for more than five years than for either of the other two groups. However, it also shows that the penetration increases have been smaller for states that have had DND policies for less than five years than for states with no DND policy. These findings indicate that a DND policy might not have a noticeable beneficial effect on penetration until it has been in effect for several years. We solicit comments on these preliminary findings.

Chart 6.2 depicts the states with March 2000 penetration rates (as shown in Table 6.2) more than 1% below the national average, within 1% of the national average, or more than 1% above the national average.

Chart 6.3 depicts changes in household penetration rates by state (as shown in Table 6.2) between the November 1983 and March 2000 rates. States with statistically significant increases are shown, along with other states with increases or decreases. There were no states with statistically significant decreases.

Chart 6.4 depicts the relationship between telephone penetration and household income, using

Some states have a "soft dialtone", which is a dialtone that allows people with disconnected phone service to call 911, and to call the local telephone company so that service can be reestablished.

In some states with a do not disconnect policy, the local telephone company has discretion on how to apply any funds that the consumer remits, unless the consumer specifies which portion of the bill is being paid. In such states, the local telephone company may decide to prorate any payment evenly across all charges. Upon finding that the local telephone charges were not paid in full, the local telephone company may then lawfully decide to disconnect that consumer, even though the consumer has sent the local telephone company sufficient money to cover the local charges on the bill.

<sup>7</sup> See *Monitoring Report*, CC Docket No. 98-202, December 1999, section 6.

March 2000 penetration rates, for all households, and for households headed by white, black, and Hispanic persons. It is based on data in Table 6.5.

Chart 6.5 depicts the relationship between telephone penetration and household size, using March 2000 penetration rates, for all households, and for households headed by white, black, and Hispanic persons. It is based on data in Table 6.6.

Chart 6.6 depicts the relationship between telephone penetration and householder's age, using March 2000 penetration rates, for all households, and for households headed by white, black, and Hispanic persons. It is based on data in Table 6.7.

Chart 6.7 depicts the relationship between telephone penetration and labor force status for civilian non-institutionalized adults, using March 2000 penetration rates, for all households, and for white, black, and Hispanic persons. It is based on data in Table 6.8.

Chart 6.8 depicts the nationwide penetration rates for civilian non-institutionalized adults graphically over time. It is also based on data in Table 6.8.

Chart 6.9 shows the telephone penetration rates in March of each year through 1999 for each of five income categories for the total United States. It is based on data in Table 6.9. The income categories (expressed in March 1984 dollars) are: \$9,999 or less; \$10,000 - \$19,999; \$20,000 - \$29,999; \$30,000 - \$39,999; and \$40,000 or more. These categories were chosen because they are of approximately equal size, both in terms of income ranges and the number of households in each category. As can be seen from the chart, most income categories have experienced increases in penetration over time, with the largest increases being in the lowest income categories. The changes between 1984 and 1997 are statistically significant for the two lowest income categories and for all households, but not for the three highest income categories. Not all of the increases in the national total penetration rate can be explained by increases in real income, because real income increases are reflected in the movement of households between categories. Thus penetration changes within each income category represent changes holding real income constant.

Table 6.4 shows the Current Population Survey responses for the United States and for each state beginning with November 1983. Because the Current Population Survey began collecting this data only in 1983, comparable values are not available prior to November 1983. For each of the surveys, the column headed "Unit" indicates the percentage of households for which there is a telephone in the housing unit. The column headed "Avail." indicates the percentage of households which have telephone service available for incoming calls, either in the housing unit or elsewhere (such as at work or at a neighbor's home).

Table 6.5 shows the nationwide penetration rates for households by income and the race of the householder. It shows a strong relationship between income and penetration. Caution should be taken in comparing these figures over time, because these income levels are not adjusted for inflation. Thus, the same nominal income level at two points in time will reflect different real incomes in terms of

-

<sup>8</sup> See footnote 9 for the critical values for these significance tests.

purchasing power. Also, the income categories have changed over time due to the changing value of the dollar. Consequently, when evaluating penetration changes by income levels over time, Table 6.9 should be used.

Table 6.6 shows the nationwide penetration rates for households by the size of the household and the race of the householder. It shows that penetration is higher for households of 2 to 5 people than it is for single-person households or those with 6 or more people.

Table 6.7 shows the nationwide penetration rates for households by the age and race of the householder. It shows that the penetration rate is lowest for young and nonwhite households.

Table 6.8 shows the nationwide penetration rates for all persons that are at least 15 years old in the civilian non-institutionalized population by their race and employment status. Since this table is for individual adults rather than households, the total penetration rates are different from those in the previous tables. It shows that penetration is lowest among the unemployed.

Table 6.9 shows the penetration rates for each of the income categories shown in Chart 6.9 for each state for March of each year through 1998. The more detailed information from the March surveys makes it possible to adjust the income categories for inflation. The relative levels of the March Consumer Price Index for all items (as reported in Table 7.4) were used to make the inflation adjustment. Thus, for example, \$10,000 in March 1984 dollars had the same purchasing power as \$15,809 in March 1998 dollars. The precise current dollar values in each year are reported at the end of Table 6.9.

Tables 6.10 through 6.14 present the critical values at the 95% confidence level for testing the statistical significance of changes over time in the earlier tables. These critical values are relevant because changes less than or equal to the values shown are likely to be due to sampling error and thus cannot be regarded as demonstrating that a change in telephone penetration has occurred. In some cases these critical values are very large because the sample sizes are very small for these subcategories, rendering the estimated penetration rates unreliable. Because there is an overlap of half of the sample from year to year, but no overlap in the sample between surveys that are four months apart, annual changes are less subject to variations in sampling error. Consequently, the critical values should be multiplied by 0.8 when making a comparison for the same month in two consecutive years. When comparing the annual averages, the critical values should be multiplied by 0.5774, since these averages are based on three surveys and hence have a lower standard error. When comparing annual averages of two consecutive years, the critical values should be multiplied by .46, taking into account both of the above factors.

Table 6.15 shows the sample sizes on which the estimates of Table 6.9 are based. The sampling variability is inversely related to the square root of the sample size. The critical values for individual income categories in Table 6.9 can therefore be estimated by taking the critical value for the state "In Unit" total and multiplying it by the square root of the ratio of the sample size for the state total to the sample size for the income category. In most cases the critical value for an individual income category will be between two and three times the critical value for the state total. <sup>9</sup> In some cases these

9

For example, using this methodology to calculate critical values for comparing the 1984 and

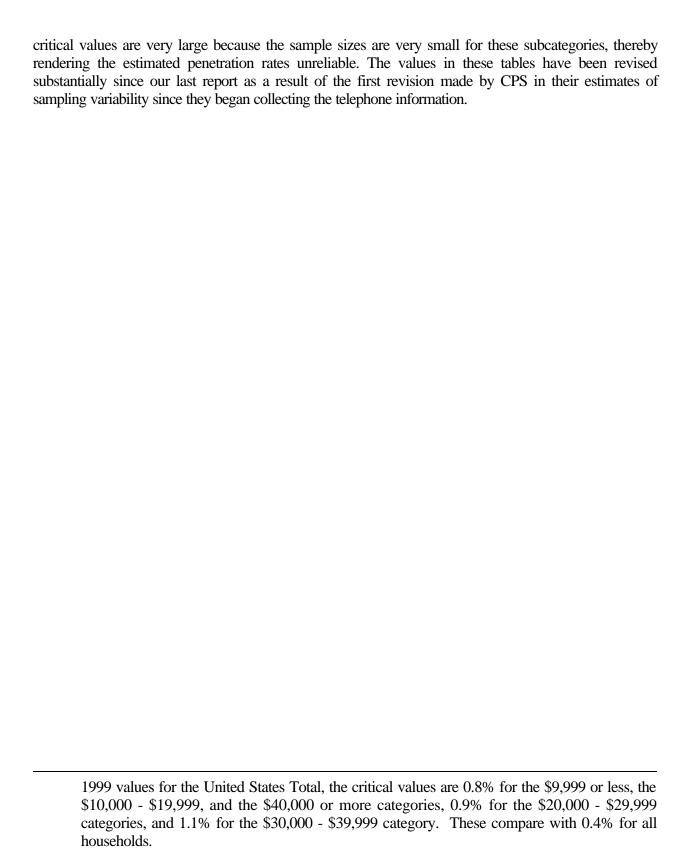


Table 6.1

Household Telephone Subscribership in the United States

			Households with	Percentage with	Households without	Percentage without
Date		Households (millions)	Telephones (millions)	Telephones	Telephones (millions)	Telephones
November	1983	85.8	78.4	91.4%	7.4	8.6%
March	1984	86.0	78.9	91.8%	7.1	8.2%
July	1984	86.6	79.3	91.6%	7.3	8.4%
November	1984	87.4	79.9	91.4%	7.5	8.6%
March	1985	87.4	80.2	91.8%	7.2	8.2%
July	1985	88.2	81.0	91.8%	7.2	8.2%
November	1985	88.8	81.6	91.9%	7.2	8.1%
March	1986	89.0	82.1	92.2%	6.9	7.8%
July	1986	89.5	82.5	92.2%	7.0	7.8%
November	1986	89.9	83.1	92.4%	6.8	7.6%
March	1987	90.2	83.4	92.5%	6.8	7.5%
July	1987	90.7	83.7	92.3%	7.0	7.7%
November	1987	91.3	84.3	92.3%	7.0	7.7%
March	1988	91.8	85.3	92.9%	6.5	7.1%
July	1988	92.4	85.7	92.8%	6.7	7.2%
November	1988	92.6	85.7	92.5%	6.9	7.5%
March	1989	93.6	87.0	93.0%	6.6	7.0%
July	1989	93.8	87.5	93.3%	6.3	6.7%
November	1989	93.9	87.3	93.0%	6.6	7.0%
March	1990	94.2	87.9	93.3%	6.3	6.7%
July	1990	94.8	88.4	93.3%	6.4	6.7%
November	1990	94.7	88.4	93.3%	6.3	6.7%
March	1991	95.3	89.2	93.6%	6.1	6.4%
July	1991	95.5	89.1	93.3%	6.4	6.7%
November	1991	95.7	89.4	93.4%	6.3	6.6%
March	1992	96.6	90.7	93.9%	5.9	6.1%
July	1992	96.6	90.6	93.8%	6.0	6.2%
November	1992	97.0	91.0	93.8%	6.0	6.2%
March	1993	97.3	91.6	94.2%	5.7	5.8%
July	1993	97.9	92.2	94.2%	5.7	5.8%
November	1993	98.8	93.0	94.2%	5.8	5.8%
March	1994	98.1	92.1	93.9%	6.0	6.1%
July	1994	98.6	92.4	93.7%	6.2	6.3%
November	1994	99.8	93.7	93.8%	6.2	6.2%
March	1995	99.9	93.8	93.9%	6.1	6.1%
July	1995	100.0	94.0	94.0%	6.0	6.0%
November	1995	100.4	94.2	93.9%	6.2	6.1%
March	1996	100.6	94.4	93.8%	6.2	6.2%
July	1996	101.2	95.0	93.9%	6.1	6.1%
November	1996	101.3	95.1	93.9%	6.2	6.1%
March	1997	102.0	95.8	93.9%	6.2	6.1%
July	1997	102.3	96.1	93.9%	6.2	6.1%
November	1997	102.8	96.5	93.8%	6.3	6.2%
March	1998	103.4	97.4	94.1%	6.1	5.9%
July	1998	103.4	97.3	94.1%	6.1	5.9%
November	1998	104.1	98.0	94.2%	6.1	5.8%
March	1999	104.8	98.5	94.0%	6.3	6.0%
July	1999	105.1	99.2	94.4%	5.9	5.6%
November	1999	105.4	99.1	94.1%	6.3	5.9%
March	2000	105.3	99.6	94.6%	5.7	5.4%

Details may not appear to add to totals due to rounding.

## **Telephone Penetration**

Households

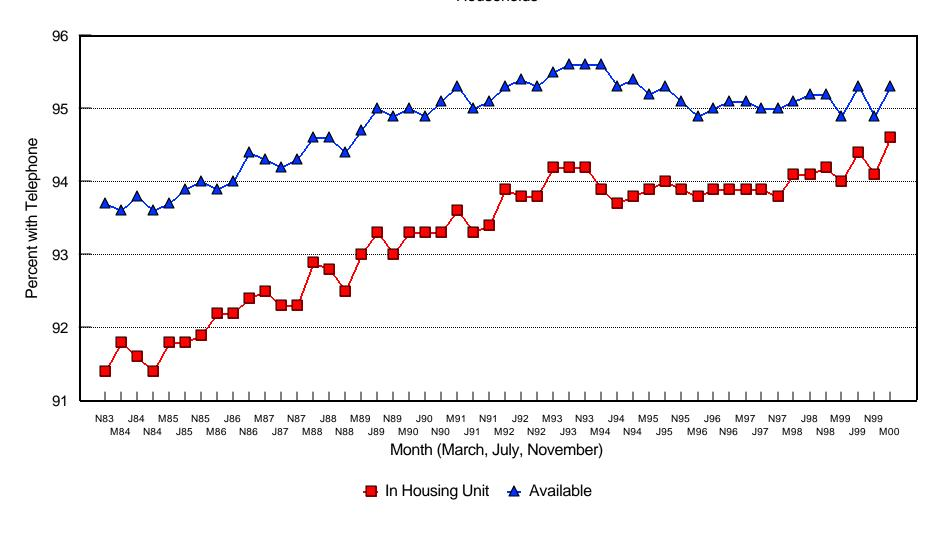


Table 6.2

Telephone Penetration by State
(Percentage of Households with Telephone Service)

State	November 1983	March 2000	Change
Alabama	87.9 %	91.2 %	3.3 %
Alaska	83.8	95.4	11.6 *
Arizona	88.8	94.8	6.1 *
Arkansas	88.2	90.1	1.9
California	91.7	95.6	3.9 *
Colorado	94.4	95.7	1.3
Connecticut	95.5	95.8	0.3
Delaware	95.0	97.2	2.2
District of Columbia	94.7	90.8	-3.9
Florida	85.5	92.2	6.7 *
Georgia	88.9	91.8	2.9
Hawaii	94.6	93.6	-1.0
Idaho	89.5	93.6	4.1 *
Illinois	95.0	93.0	-2.0
Indiana	90.3	95.7	5.4 *
Iowa	95.4	96.7	1.3
Kansas	94.9	94.6	-0.3
Kentucky	86.9	93.9	7.0 *
Louisiana	88.9	90.8	1.9
Maine	90.7	98.5	7.8 *
Maryland	96.3	96.3	0.0
Massachusetts	94.3	94.1	-0.2
Michigan	93.8	95.9	2.1 *
Minnesota	96.4	97.8	1.5
Mississippi	82.4	88.8	6.4 *
Missouri	92.1	95.7	3.6 *
Montana	92.8	95.1	2.3
Nebraska	94.0	97.8	3.8 *
Nevada	89.4	95.5	6.1 *
New Hampshire	95.0	98.1	3.2 *
New Jersey	94.1	94.6	0.5
New Mexico	85.3	92.2	6.9 *
New York	90.8	96.3	5.5 *
North Carolina	89.3	93.3	4.0 *
North Dakota	95.1	94.8	-0.3
Ohio	92.2	94.7	2.5
Oklahoma	91.5	90.5	-1.0
Oregon	91.2	94.0	2.8
Pennsylvania	95.1	97.4	2.3
Rhode Island	93.3	95.1	1.8
South Carolina	81.8	94.2	12.4
South Dakota	92.7	95.5	2.8 8.7 *
Tennessee	87.6	96.3	0.7
Texas Utah	89.0 90.3	94.0 96.0	5.0 * 5.7 *
Vermont	90.3 92.7	95.6	2.9
Virginia	93.1	95.0 95.0	1.9
Washington	92.5	93.4	1.0
West Virginia	92.5 88.1	93.4	5.2 *
Wisconsin	94.8	93.3 94.1	-0.7
Wyoming	94.6 89.7	94.1	-0.7 5.2 *
vvyoninig	03.1	∂ <b>⊤</b> .∂	J.Z
Total United States	91.4	94.6	3.2 *
. 3.2 304 3.4.00	· · · · ·	3	O. <u>L</u>

<sup>\*</sup> Increase is statistically significant at the 95% confidence level.

Differences may not appear to equal changes due to rounding.

TABLE 6.3 - COMPARISON OF PENETRATION RATES FOR STATES WITH AND WITHOUT DO NOT DISCONNECT POLICIES

		All Households		Households v	vith Incomes und	er \$10,000	#
State	March 1984	March 1999	Change	March 1984	March 1999	Change	
	States With Do No	t Disconnect Poli	cies For At Least	5 Years			
Delaware	95.5%	98.2%	2.7%	87.3%	97.2%	9.9%	*
Hawaii	94.0%	95.8%	1.7%	76.1%	87.2%	11.1%	*
Iowa	95.8%	96.2%	0.4%	89.7%	92.5%	2.8%	
Minnesota	95.9%	95.7%	-0.2%	85.2%	86.5%	1.3%	
Montana	90.3%	95.6%	5.3%	79.6%	88.0%	8.4%	
New York	91.4%	95.1%	3.7% *	78.4%	90.7%	12.3%	*
North Dakota	93.9%	95.7%	1.9%	85.2%	89.3%	4.1%	
Oregon	91.4%	95.1%	3.7% *	76.4%	87.8%	11.4%	*
Pennsylvania	94.4%	96.9%	2.5% *	85.6%	92.3%	6.7%	
	States With Do Not	Disconnect Polic	ies For Less Tha	n 5 Years			
Arizona	90.0%	91.7%	1.6%	73.6%	79.1%	5.6%	
Colorado	94.6%	95.4%	0.8%	86.9%	89.5%	2.6%	
Idaho	90.6%	93.3%	2.8%	78.4%	81.9%	3.5%	
Massachusetts	95.7%	95.2%	-0.5%	88.2%	90.2%	2.0%	
Ohio	93.2%	95.6%	2.4% *	81.0%	87.8%	6.8%	*
South Dakota	93.0%	91.4%	-1.6%	84.6%	73.8%	-10.8%	
Utah	92.4%	95.6%	3.2%	81.5%	89.0%	7.4%	
Washington	92.9%	96.0%	3.1%	82.7%	83.1%	0.3%	
Wyoming	89.2%	95.0%	5.7% *	74.2%	91.1%	16.9%	*
	States W	ithout Do Not Dis	connect Policies				
Alabama	89.0%	92.0%	3.0%	77.4%	79.5%	2.1%	
Alaska	85.9%	94.8%	8.9% *	61.5%	86.8%	25.3%	*
Arkansas	87.2%	88.8%	1.6%	78.3%	77.7%	-0.6%	
California	92.6%	94.6%	2.0% *	82.9%	89.2%	6.3%	*
Connecticut	94.7%	95.3%	0.7%	80.5%	80.9%	0.4%	
District of Columbia	95.9%	92.4%	-3.4%	92.5%	88.4%	-4.1%	
Florida	89.9%	92.6%	2.7%	80.2%	87.8%	7.6%	*
Georgia	85.9%	92.5%	6.6% *	69.1%	78.7%	9.6%	
Illinois	95.6%	91.3%	-4.3% *	87.8%	75.3%	-12.5%	*
Indiana	92.0%	93.8%	1.7%	80.4%	83.3%	2.9%	
Kansas	94.5%	97.0%	2.5% *	86.5%	94.4%	7.9%	*
Kentucky	87.1%	93.4%	6.3% *	72.1%	81.1%	9.0%	
Romacky	07.170	93.4 <i>7</i> 6 6 - 11	0.576	12.1/0	01.170	3.0 /0	
		n - 11					

TABLE 6.3 - COMPARISON OF PENETRATION RATES FOR STATES WITH AND WITHOUT DO NOT DISCONNECT POLICIES

		All Households		Households v	vith Incomes und	er \$10,000	#
State	March 1984	March 1999	Change	March 1984	March 1999	Change	
	States Witho	ut Do Not Discon	nect Policies (co	nt.)			
Louisiana	89.6%	90.6%	1.0%	80.9%	82.3%	1.4%	
Maine	94.3%	97.6%	3.3%	83.1%	94.5%	11.4%	*
Maryland	96.2%	97.0%	0.8%	87.0%	91.6%	4.5%	
Michigan	93.3%	93.9%	0.7%	80.9%	83.5%	2.6%	
Mississippi	81.9%	87.2%	5.2% *	71.3%	75.2%	3.9%	
Missouri	92.2%	94.8%	2.6%	82.5%	82.7%	0.2%	
Nebraska	96.6%	94.6%	-2.0%	90.7%	85.1%	-5.5%	
Nevada	93.0%	92.5%	-0.5%	78.4%	78.2%	-0.2%	
New Hampshire	94.8%	95.7%	0.9%	82.2%	90.2%	8.0%	
New Jersey	93.6%	94.9%	1.3%	83.2%	88.9%	5.7%	*
New Mexico	82.1%	86.7%	4.6%	61.8%	76.6%	14.8%	*
North Carolina	89.0%	93.3%	4.4% *	73.5%	84.3%	10.8%	*
Oklahoma	91.0%	90.8%	-0.2%	81.9%	80.0%	-1.9%	
Rhode Island	94.0%	94.7%	0.7%	86.4%	85.8%	-0.7%	
South Carolina	85.1%	94.6%	9.5% *	66.1%	89.9%	23.7%	*
Tennessee	87.1%	93.3%	6.3% *	71.1%	83.3%	12.2%	*
Texas	88.4%	92.1%	3.6% *	74.0%	83.1%	9.0%	*
Vermont	91.5%	95.5%	4.0%	75.3%	89.0%	13.7%	*
Virginia	93.2%	93.2%	0.0%	80.4%	79.5%	-0.9%	
West Virginia	87.3%	93.0%	5.8% *	75.7%	87.9%	12.2%	*
Wisconsin	96.0%	96.3%	0.3%	88.4%	83.2%	-5.3%	
Total United States	91.8%	94.0%	2.1% *	80.1%	85.5%	5.5%	*
States With Policies For At Least 5 Years	93.1%	95.8%	2.7% *	81.8%	90.6%	8.7%	*
States With Policies For Less Than 5 Years	93.3%	94.9%	1.6% *	82.1%	86.1%	4.0%	*
Total States Without Policies	91.2%	93.4%	2.1% *	79.2%	84.2%	4.9%	*

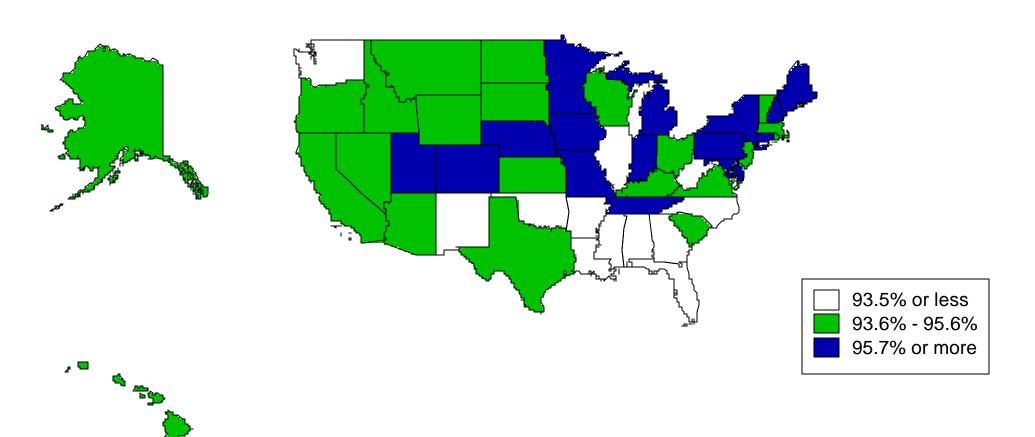
<sup>#</sup> Income expressed in March 1984 dollars.

Changes may not appear to be the same as calculated differences due to rounding.

<sup>\*</sup> Change is statistically significant at the 95% confidence level.

Chart 6.2

# **March 2000 Telephone Penetration**



# 11/83 - 3/00 Penetration Changes

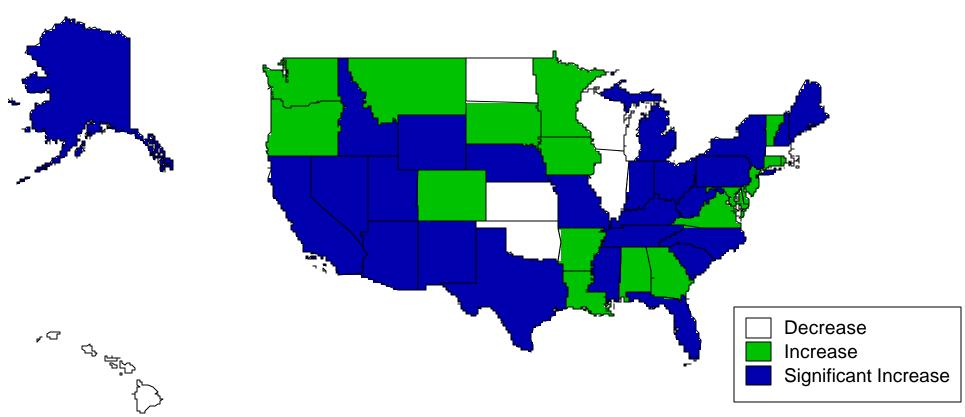


Chart 6.4

### Telephone Penetration by Income Level

March 2000

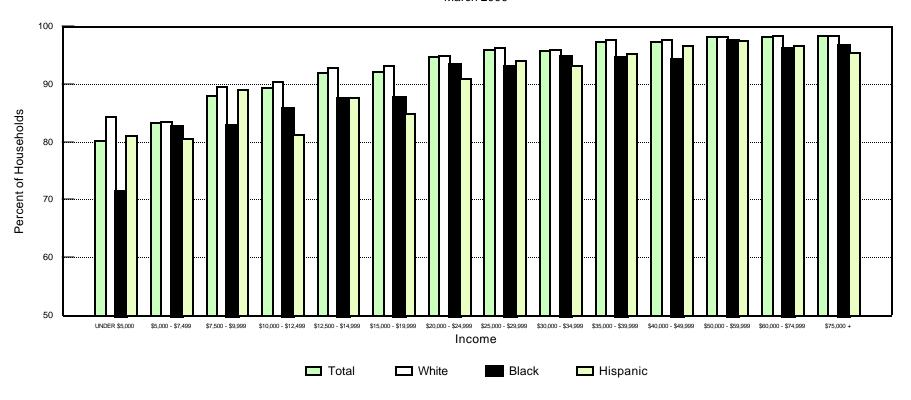


Chart 6.5

#### Telephone Penetration by Household Size

March 2000

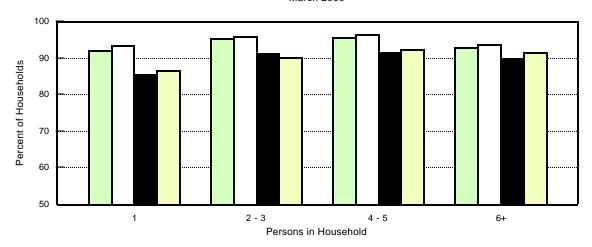
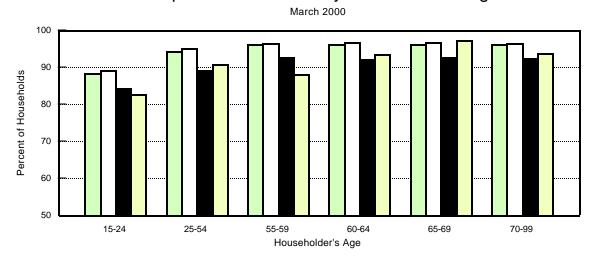


Chart 6.6

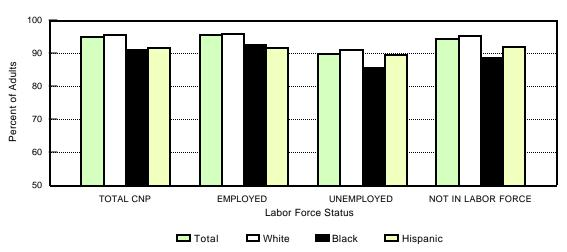
#### Telephone Penetration by Householder's Age



#### Chart 6.7

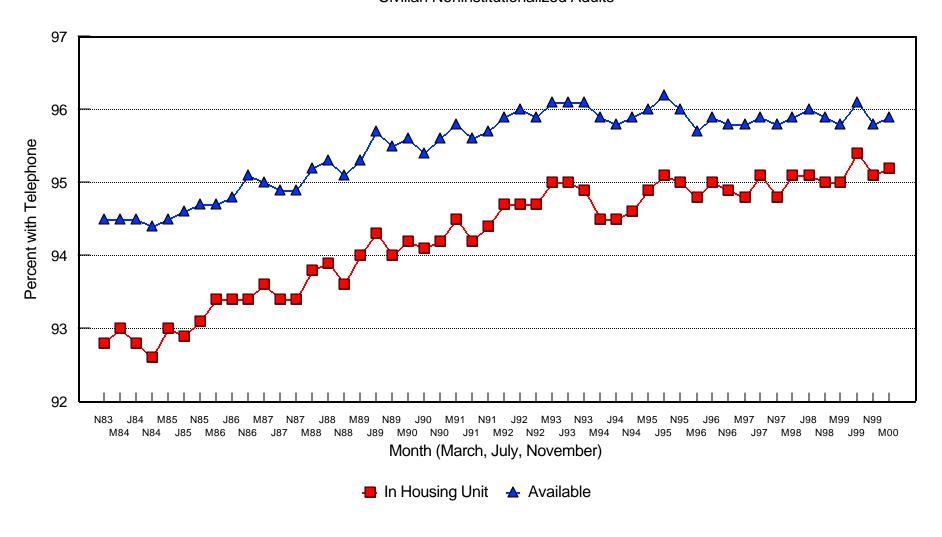
#### Telephone Penetration by Labor Force Status

March 2000



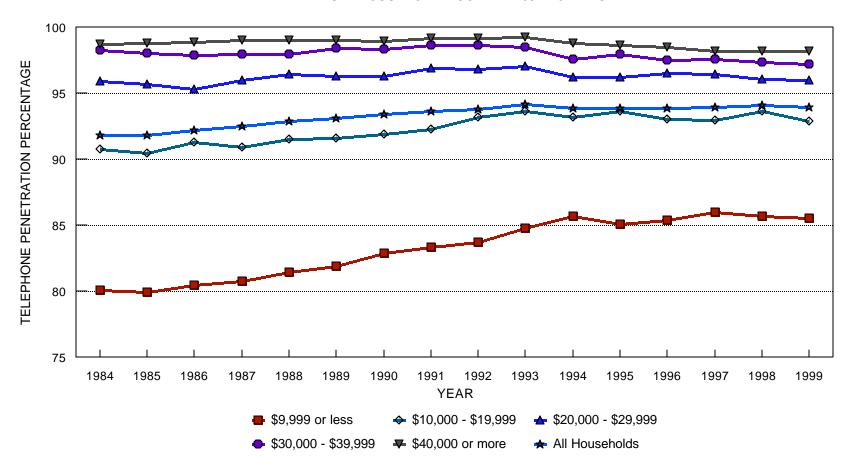
## **Telephone Penetration**

Civilian Noninstitutionalized Adults



### TELEPHONE PENETRATION BY INCOME

ANNUAL HOUSEHOLD INCOME IN 1984 DOLLARS



	1983		1984		1985		1986	
			ANNUA		ANNUA		ANNUA	
	NOVEMB	ER	AVERA	GE	AVERA	GE	AVERA	GE
	Unit	Avail	Unit	Avail	Unit	Avail	Unit	Avail
UNITED STATES	91.4	93.7	91.6	93.7	91.8	93.9	92.3	94.1
ALABAMA	87.9	90.2	88.4	90.5	89.1	91.0	88.7	90.4
ALASKA	83.8	88.8	86.5	89.0	87.1	89.5	86.4	88.9
ARIZONA	88.8	90.7	86.9	89.4	87.3	89.6	89.4	90.9
ARKANSAS	88.2	91.4	86.6	90.6	85.9	89.9	86.4	90.4
CALIFORNIA	91.7	93.5	92.5	93.8	92.9	94.1	93.0	94.0
COLORADO	94.4	96.5	93.2	95.4	94.3	96.2	94.1	96.0
CONNECTICUT	95.5	98.4	95.5	97.0	96.2	97.6	97.0	97.9
DELAWARE	95.0	96.6	94.3	95.7	94.8	96.2	94.7	96.3
DIST OF COLUMBIA	94.7	95.6	94.9	96.3	93.6	95.2	92.2	94.0
FLORIDA	85.5	89.9	88.7	91.3	89.6	91.7	90.0	92.5
GEORGIA	88.9	92.1	86.2	89.1	87.6	89.7	88.4	91.0
HAWAII	94.6	96.4	93.5	94.9	93.0	95.0	92.2	94.4
IDAHO	89.5	92.2	90.7	91.7	91.8	93.1	91.5	93.1
ILLINOIS	95.0	95.9	94.2	95.8	93.7	95.3	93.6	95.2
INDIANA	90.3	93.5	91.6	93.6	92.3	94.7	92.2	94.3
IOWA	95.4	97.2	96.2	97.4	95.1	96.4	95.7	96.5
KANSAS	94.9	96.7	94.3	95.8	94.4	96.4	94.6	96.1
KENTUCKY	86.9	90.9	88.1	91.0	87.4	91.1	86.2	90.6
LOUISIANA	88.9	93.3	89.7	92.7	90.3	93.6	88.7	91.9
MAINE	90.7	93.1	93.4	95.3	94.0	95.6	93.4	95.4
MARYLAND	96.3	96.7	95.7	96.5	95.5	96.7	95.7	96.7
MASSACHUSETTS	94.3	95.9	95.9	96.9	95.2	96.3	96.4	97.1
MICHIGAN	93.8	94.9	92.8	94.5	92.9	94.2	93.4	94.5
MINNESOTA	96.4	97.5	95.8	97.1	96.4	97.4	96.2	97.2
MISSISSIPPI	82.4	89.1	82.4	87.5	80.9	87.6	80.1	87.3
MISSOURI	92.1	94.1	91.5	93.7	92.5	94.8	93.4	94.9
MONTANA	92.8	94.5	91.0	94.0	91.4	93.9	90.9	93.7
NEBRASKA	94.0	95.3	95.7	96.8	95.3	96.6	95.6	96.8
NEVADA	89.4	91.9	90.4	92.8	91.8	93.8	92.4	93.7
NEW HAMPSHIRE	95.0	96.9	94.3	95.8	93.2	94.6	94.0	95.0
NEW JERSEY	94.1	95.1	94.8	96.1	94.9	96.2	94.9	96.1
NEW MEXICO	85.3	90.9	82.0	87.0	84.1	88.2	85.1	89.1
NEW YORK	90.8	92.2	91.8	93.6	92.1	93.6	93.2	94.3
NORTH CAROLINA	89.3	92.9	88.3	91.9	89.4	92.4	90.2	92.5
NORTH DAKOTA	95.1	97.3	94.6	96.8	95.3	96.7	96.1	97.0
OHIO	92.2	93.9	92.4	94.4	92.2	94.5	93.1	94.4
OKLAHOMA	91.5	93.7	90.3	92.5	88.8	91.7	90.4	93.0
OREGON PENNSYLVANIA	91.2	93.5	90.6	92.3	90.3	92.1	92.7	94.3
RHODE ISLAND	95.1	97.1 94.6	94.9	96.5	95.3	96.6	96.3	97.4
SOUTH CAROLINA	93.3 81.8	94.6 84.9	93.6 83.7	94.6 87.7	94.0 86.8	95.1 90.5	95.9 86.3	96.8 90.6
SOUTH DAKOTA								
TENNESSEE	92.7 87.6	95.0 92.6	93.2 88.5	94.9 92.0	92.6 89.3	94.5 92.6	92.6 89.6	94.2 93.6
TEXAS	89.0	92.6	88.4	92.0	88.1	91.6	88.9	93.6
UTAH	90.3	92.6	88.4 92.5	91.6	93.9	91.6	93.0	91.9
VERMONT	90.3 92.7	94.3	92.3 92.3	94.2	93.9 92.9	94.1	93.8	95.6
VIRGINIA	92.7 93.1	94.3	92.3 93.1	9 <del>4</del> .0	92.9 91.7	93.8	93.6 92.1	95.6
WASHINGTON	92.5	93.7	93.1	94.4	94.7	96.2	94.6	96.3
WEST VIRGINIA	92.5 88.1	91.1	93.0 87.7	91.8	94.7 87.6	90.2	88.2	90.3
WISCONSIN	94.8	96.1	95.2	96.6	94.1	95.4	95.1	95.9
WYOMING	89.7	93.3	89.9	92.8	93.4	94.9	92.1	95.9
** 1 OHIH 13	03.1	30.0	۳.50	32.0	JU.4	J <del>+</del> .∃	J∠. I	∌J. I

NITTED STATES   92.4   94.2   92.7   94.5   93.1   94.9   93.3   95.5		1987		1988		1989	I	1990	
UNITED STATES  92.4  94.2  92.7  94.5  93.1  94.9  93.3  95.  ALABAMA  87.5  89.6  87.8  90.2  87.6  89.9  86.8  89.9  89.3  92.4  ARIZONA  88.6  90.7  90.6  92.3  91.6  93.2  93.0  93.2  93.0  93.2  93.0  94.6  95.2  94.9  96.0  94.6  95.5  94.9  96.0  94.6  95.5  94.9  96.0  94.6  95.5  94.9  96.0  94.6  95.5  94.9  96.0  94.6  95.5  94.9  96.0  94.6  95.5  94.9  96.0  94.6  95.5  94.9  96.0  94.6  95.5  94.9  96.0  94.6  95.5  94.9  96.0  94.6  95.5  94.9  96.0  94.6  95.5  94.9  96.0  94.6  95.5  94.9  96.0  94.6  95.5  94.9  96.0  94.6  95.5  96.3  97.1  97.0  97.0  97.0  98.0  96.3  98.3  98.1  98.5  97.1  97.0  97.0  97.0  97.9  96.6  97.5  96.0  97.7  97.0  97.0  97.9  96.6  97.5  96.0  97.7  97.0  97.9  96.6  97.5  96.0  97.7  97.0  97.9  96.6  97.5  96.0  97.7  97.0  97.9  96.6  97.5  96.0  97.7  97.0  97.0  98.0  98.7  99.8  99.7  99.8  90.9		ANNUA	\L	ANNUA	۸L	ANNU	٩L	ANNUA	<b>AL</b>
NITED STATES   92.4   94.2   92.7   94.5   93.1   94.9   93.3   95		AVERA	GE	AVERA	GE	AVERA	GE	AVERA	GE
ALABAMA  87.8 89.6 87.3 89.6 89.9 91.3 89.5 91  ALASKA  87.8 90.2 87.6 89.9 86.8 89.9 89.3 92  ARIZONA  88.6 90.7 90.6 92.3 91.6 93.2 93.0 92  ARIZONA  88.6 90.7 90.6 92.3 91.6 93.2 93.0 93  CALIFORNIA  93.8 95.0 94.4 95.5 94.9 96.0 94.6 95  COLORADO  92.9 95.5 93.8 95.4 94.6 96.0 94.7 96  COLORADO  92.9 95.5 93.8 95.4 94.6 96.0 94.7 97  DELAWARE  96.5 97.3 97.0 97.9 96.6 97.5 96.0 97.1 97  DELAWARE  96.5 97.3 97.0 97.9 96.6 97.5 96.0 97  DIST OF COLUMBIA  91.7 93.8 92.7 94.5 92.9 94.5 93.0 94.8 91.4 93.0 94  HAWAII  94.2 96.6 94.5 96.3 95.1 96.3 95.1 96.9 95.3 96.1 96.9 95.3 96.1 96.1 96.1 96.1 96.1 96.1 96.1 96.1		Unit	Avail	Unit	Avail	Unit	Avail	Unit	Avail
ALASKA  ARIZONA  BR.6  BR.7  B	UNITED STATES	92.4	94.2	92.7	94.5	93.1	94.9	93.3	95.0
ARIZONA         88.6         90.7         90.6         92.3         91.6         93.2         93.0         95.0           CALIFORNIA         93.8         95.0         94.4         95.5         94.9         96.0         94.6         95.5           COLORADO         92.9         95.5         93.8         95.4         94.6         96.0         94.7         96.0           COLORADO         92.9         95.5         93.8         95.4         94.6         96.0         94.7         96.0           DELAWARE         96.5         97.3         97.0         97.0         97.9         96.6         97.5         96.0         97.1	ALABAMA	87.5	89.6	87.3	89.6	89.0	91.3	89.5	91.1
ARKANSAS	ALASKA	87.8	90.2	87.6	89.9	86.8	89.9	89.3	92.6
CALIFORNIA         93.8         95.0         94.4         95.5         94.9         96.0         94.6         95.0           COLORADO         92.9         95.5         93.8         95.4         94.6         96.0         94.7         96           COLORADO         92.9         95.5         93.8         95.4         94.6         96.0         94.7         96           DELAWARE         96.5         97.3         97.0         97.9         96.6         97.5         96.0         97.1         97           DIST OF COLUMBIA         92.4         94.2         94.6         95.9         92.7         94.8         91.4         93.0         94           GEORGIA         88.7         91.3         90.1         92.4         90.2         92.9         90.9         93           JAWAIII         94.2         96.6         94.5         96.3         95.1         96.9         95.3         96.9         95.3         96.9         95.3         96.9         95.3         96.9         95.3         96.9         95.3         96.4         94.3         95.1         96.0         95.3         96.4         94.3         95.1         96.0         97.3         97.4         96.9	ARIZONA	88.6	90.7	90.6	92.3	91.6	93.2	93.0	95.1
COLORADO         92.9         95.5         93.8         95.4         94.6         96.0         94.7         96           CONNECTICUT         97.0         98.0         96.3         98.9         98.1         98.5         97.1         97           DELAWARE         96.5         97.3         97.0         97.9         96.6         97.5         96.0         97.7         97.0         97.9         96.6         97.5         96.0         97.7         91.3         97.0         97.9         96.6         97.5         96.0         97.7         94.5         92.9         94.8         91.4         93.0         94.6         95.9         92.7         94.8         91.4         93.0         94.6         95.9         92.7         94.8         91.4         93.0         94.2         96.0         94.5         96.3         95.1         96.9         95.3         94.5         96.3         95.1         96.9         95.3         96.1         94.9         92.2         90.9         95.3         96.8         94.3         95.1         96.9         95.3         96.9         95.3         96.9         96.9         93.9         95.9         93.2         95.9         92.8         95.9         95.9	ARKANSAS	86.3	90.7	86.1	90.2	87.5	91.0	88.7	91.9
CONNECTICUT         97.0         98.0         96.3         98.9         98.1         98.5         97.1         97           DELAWARE         96.5         97.3         97.0         97.9         96.6         97.5         96.0         97           DIST OF COLUMBIA         92.4         94.2         94.6         95.9         92.7         94.8         91.4         93.0         94           FLORIDA         91.7         93.8         92.7         94.5         92.9         94.5         93.0         94           GEORGIA         88.7         91.3         90.1         92.4         90.2         92.9         90.9         93           IDAHO         91.1         92.5         92.2         93.3         95.1         96.9         95.3         96           ILINOIS         93.7         95.2         94.2         95.6         93.9         95.4         94.3         95           IOWA         95.1         96.3         95.4         96.9         96.3         97.5         96.1         96           KANSAS         95.2         96.6         94.4         95.7         94.4         95.8         95.4         96           KOUISIANA         87.5	CALIFORNIA	93.8	95.0	94.4	95.5	94.9	96.0	94.6	95.5
DELAWARE         96.5         97.3         97.0         97.9         96.6         97.5         96.0         97.           DIST OF COLUMBIA         92.4         94.2         94.6         95.9         92.7         94.8         91.4         93.0         94.5         192.9         94.5         93.0         94.5         93.0         94.5         93.0         94.5         93.0         94.5         93.0         94.5         93.0         94.5         93.0         95.3         96.0         94.5         96.3         95.1         96.9         95.3         96.0         96.3         95.1         96.9         95.3         96.0         95.3         96.0         96.3         95.1         96.9         95.3         96.0         96.3         95.3         96.0         96.3         95.3         96.0         96.3         95.3         96.1         96.0         96.3         95.4         94.3         95.0         95.3         96.1         96.0         96.1         96.0         96.1         96.0         96.1         96.0         96.1         96.0         96.1         96.0         96.1         96.0         96.1         96.0         96.1         96.0         96.1         96.0         96.1         96.0 <th>COLORADO</th> <th>92.9</th> <th>95.5</th> <th>93.8</th> <th>95.4</th> <th>94.6</th> <th>96.0</th> <th>94.7</th> <th>96.3</th>	COLORADO	92.9	95.5	93.8	95.4	94.6	96.0	94.7	96.3
DIST OF COLUMBIA         92.4         94.2         94.6         95.9         92.7         94.8         91.4         93.0         94.5         93.0         94.5         93.0         94.5         93.0         94.5         93.0         94.5         93.0         94.5         93.0         94.5         93.0         94.5         93.0         94.5         93.0         94.5         93.0         94.5         93.0         94.5         93.0         94.5         93.0         94.5         93.0         94.5         93.0         94.5         96.9         95.3         96.9         95.3         96.9         95.3         96.9         95.3         96.9         95.3         96.9         95.3         96.9         95.3         96.9         96.3         95.1         96.9         95.1         96.9         95.2         94.2         95.6         93.9         95.4         96.1         96.8         96.7         96.3         97.5         96.1         96.8         96.7         96.9         96.3         97.5         96.1         96.8         96.7         96.9         96.3         97.5         96.1         96.8         96.7         97.0         96.9         97.3         91.1         88.6         91.3         89.4	CONNECTICUT	97.0	98.0	96.3	98.9	98.1	98.5	97.1	97.7
FLORIDA         91.7         93.8         92.7         94.5         92.9         94.5         93.0         94           GEORGIA         88.7         91.3         90.1         92.4         90.2         92.9         90.9         99.9         99.9         99.9         99.9         90.9         95.3         96.1         96.9         95.3         96.1         96.9         95.3         96.1         96.9         95.3         96.1         96.9         95.3         96.1         96.9         95.3         96.1         96.9         95.3         96.1         96.9         95.3         96.1         96.9         95.3         96.1         96.9         95.3         96.1         96.1         96.0         92.5         96.6         93.9         95.4         94.3         95.1         96.1         96.0         96.6         94.9         93.2         95.9         95.3         96.1         96.0         96.0         97.0         96.3         94.4         95.8         95.4         96.1         96.4         96.7         96.1         96.4         96.1         96.4         96.7         97.4         96.1         96.9         97.3         97.1         97.8         99.1         99.1         99.3 <t< th=""><th>DELAWARE</th><th>96.5</th><th>97.3</th><th>97.0</th><th>97.9</th><th>96.6</th><th>97.5</th><th>96.0</th><th>97.1</th></t<>	DELAWARE	96.5	97.3	97.0	97.9	96.6	97.5	96.0	97.1
GEORGIA         88.7         91.3         90.1         92.4         90.2         92.9         90.9         93           HAWAIII         94.2         96.6         94.5         96.3         95.1         96.9         95.3         96.1           IDHO         91.1         92.5         92.2         93.3         92.5         93.6         92.8         94           ILLINOIS         93.7         95.2         94.2         96.6         93.9         95.4         94.3         95           INDIANA         91.2         93.2         92.3         94.9         93.2         95.9         92.8         95           IOWA         95.1         96.3         95.4         96.9         96.3         97.5         96.1         96           KANSAS         95.2         96.6         94.4         95.7         94.4         95.8         95.4         96           KENTUCKY         86.5         90.6         87.5         90.9         88.9         92.7         89.1         93           LOUISIANA         87.5         90.8         87.3         91.1         88.6         91.3         89.4         92.7           MAINE         93.5         95.2	DIST OF COLUMBIA	92.4	94.2	94.6	95.9	92.7	94.8	91.4	93.2
HAWAII	FLORIDA	91.7	93.8	92.7	94.5	92.9	94.5	93.0	94.9
IDAHO									93.4
ILLINOIS	HAWAII	94.2	96.6	94.5	96.3	95.1	96.9	95.3	96.8
NDIANA									94.1
IOWA									95.7
KANSAS         95.2         96.6         94.4         95.7         94.4         95.8         95.4         96           KENTUCKY         86.5         90.6         87.5         90.9         88.9         92.7         89.1         93           LOUISIANA         87.5         90.8         87.3         91.1         88.6         91.3         89.4         93           MAINE         93.5         95.2         94.2         95.9         95.3         96.4         95.7         97           MARYLAND         95.4         96.6         95.9         97.2         95.0         96.6         95.4         96           MASSACHUSETTS         96.4         97.0         96.9         97.3         97.1         97.8         96.6         97           MICHIGAN         93.7         94.8         93.9         95.0         93.7         94.9         94.1         95           MISSISSIPPI         81.5         86.3         83.3         86.6         85.5         90.3         87.0         90           MISSISSIPPI         81.5         86.3         93.5         95.6         91.0         93.4         92.0         95           MONTANA         90.9 <t< th=""><th></th><th></th><th></th><th></th><th></th><th></th><th></th><th></th><th>95.9</th></t<>									95.9
KENTUCKY         86.5         90.6         87.5         90.9         88.9         92.7         89.1         93           LOUISIANA         87.5         90.8         87.3         91.1         88.6         91.3         89.4         92           MAINE         93.5         95.2         94.2         95.9         95.3         96.4         95.7         97           MARYLAND         95.4         96.6         95.9         97.2         95.0         96.6         95.4         96           MICHIGAN         93.7         94.8         93.9         95.0         93.7         94.9         94.1         95           MINNESOTA         96.0         97.4         97.2         98.4         96.8         97.8         96.9         98           MISSOURI         93.0         95.3         93.5         95.6         91.0         93.4         92.0         98           MESASKA         94.6         96.1         95.4         96.1         95.2         96.3         96.2         97           NEW HAMPSHIRE         94.1         96.2         95.2         96.1         95.4         96.1         95.4         96.1         95.4         97.1         96.0									96.9
LOUISIANA         87.5         90.8         87.3         91.1         88.6         91.3         89.4         92           MAINE         93.5         95.2         94.2         95.9         95.3         96.4         95.7         97           MARYLAND         95.4         96.6         95.9         97.2         95.0         96.6         95.4         96           MICHIGAN         93.7         94.8         93.9         95.0         93.7         94.9         94.1         95           MINNESOTA         96.0         97.4         97.2         98.4         96.8         97.8         96.9         98.8           MISSISSISIPPI         81.5         86.3         83.3         88.6         85.5         90.3         87.0         90           MISSOURI         93.0         95.3         93.5         95.6         91.0         93.4         92.0         95           MONTANA         90.9         93.9         91.7         94.2         91.7         94.3         92.0         94           NEW ASKA         94.6         96.1         95.4         96.1         95.2         96.3         96.2         97           NEW HAMPSHIRE         94.1									96.5
MAINE         93.5         95.2         94.2         95.9         95.3         96.4         95.7         97           MARYLAND         95.4         96.6         95.9         97.2         95.0         96.6         95.4         96           MICHIGAN         93.7         94.8         93.9         95.0         93.7         94.9         94.1         95           MISSISSISIPI         81.5         86.3         83.3         88.6         85.5         90.3         87.0         90           MISSOURI         93.0         95.3         93.5         95.6         91.0         93.4         92.0         95           MEBRASKA         94.6         96.1         95.4         96.1         95.2         96.3         96.2         97           NEW JAMPSHIRE         94.1         96.2         95.2         96.3         96.2         97           NEW JERSEY         95.0         96.3         85.7         89.1         85.8         89.6         85.8         89           NEW YORK         92.7         94.2         92.4         94.0         92.3         94.0         91.1         92.9           NORTH DAKOTA         96.8         97.4         96.8	KENTUCKY			87.5					93.3
MARYLAND         95.4         96.6         95.9         97.2         95.0         96.6         95.4         96           MASSACHUSETTS         96.4         97.0         96.9         97.3         97.1         97.8         96.6         97           MICHIGAN         93.7         94.8         93.9         95.0         93.7         94.9         94.1         95           MINNESOTA         96.0         97.4         97.2         98.4         96.8         97.8         96.9         98           MISSOURI         93.0         95.3         83.3         88.6         85.5         90.3         87.0         90           MONTANA         90.9         93.9         91.7         94.2         91.7         94.3         92.0         95           NEWBRASKA         94.6         96.1         95.4         96.1         95.2         96.3         96.2         97           NEW HAMPSHIRE         94.1         96.2         95.2         96.1         95.4         97.1         95.0         96           NEW JERSEY         95.0         96.3         94.4         95.9         94.8         96.1         94.7         95           NEW MEXICO         86.0									92.0
MASSACHUSETTS         96.4         97.0         96.9         97.3         97.1         97.8         96.6         97           MICHIGAN         93.7         94.8         93.9         95.0         93.7         94.9         94.1         95           MINNESOTA         96.0         97.4         97.2         98.4         96.8         97.8         96.9         98           MISSOURI         93.0         95.3         83.3         88.6         85.5         90.3         87.0         90           MISSOURI         93.0         95.3         93.5         95.6         91.0         93.4         92.0         95           MONTANA         90.9         93.9         91.7         94.2         91.7         94.3         92.0         94           NEWADA         94.6         96.1         95.4         96.1         95.2         96.3         96.2         97           NEW HAMPSHIRE         94.1         96.2         95.2         96.1         95.4         97.1         95.0         96           NEW JERSEY         95.0         96.3         85.7         89.1         85.8         89.6         85.8         89           NEW MEXICO         86.0					95.9				97.6
MICHIGAN         93.7         94.8         93.9         95.0         93.7         94.9         94.1         95           MINNESOTA         96.0         97.4         97.2         98.4         96.8         97.8         96.9         98           MISSISSIPPI         81.5         86.3         83.3         88.6         85.5         90.3         87.0         90           MISSOURI         93.0         95.3         93.5         95.6         91.0         93.4         92.0         95           MONTANA         90.9         93.9         91.7         94.2         91.7         94.3         92.0         94           NEW RESAKA         94.6         96.1         95.4         96.1         95.2         96.3         92.6         93           NEW HAMPSHIRE         94.1         96.2         95.2         96.1         95.2         96.1         95.4         97.1         95.0         96           NEW HAMPSHIRE         94.1         96.2         96.3         94.4         95.9         94.8         96.1         94.7         95.0         96           NEW MEXICO         86.0         89.3         85.7         89.1         85.8         89.6         85.8 <th></th> <th></th> <th></th> <th></th> <th></th> <th></th> <th></th> <th></th> <th>96.7</th>									96.7
MINNESOTA         96.0         97.4         97.2         98.4         96.8         97.8         96.9         98           MISSISSIPPI         81.5         86.3         83.3         88.6         85.5         90.3         87.0         90           MISSOURI         93.0         95.3         93.5         95.6         91.0         93.4         92.0         95           MONTANA         90.9         93.9         91.7         94.2         91.7         94.3         92.0         94           NEWADA         94.6         96.1         95.4         96.1         95.2         96.3         96.2         97           NEW HAMPSHIRE         94.1         96.2         95.2         96.1         95.4         97.1         95.0         96           NEW JERSEY         95.0         96.3         94.4         95.9         94.8         96.1         94.7         95.0         96           NEW MEXICO         86.0         89.3         85.7         89.1         85.8         89.6         85.8         89           NEW YORK         92.7         94.2         92.4         94.0         92.3         94.0         91.1         92           NORTH CAROLINA									97.4
MISSISSIPPI       81.5       86.3       83.3       88.6       85.5       90.3       87.0       90         MISSOURI       93.0       95.3       93.5       95.6       91.0       93.4       92.0       95         MONTANA       90.9       93.9       91.7       94.2       91.7       94.3       92.0       94         NEBRASKA       94.6       96.1       95.4       96.1       95.2       96.3       96.2       97         NEVADA       92.4       93.7       92.4       93.4       92.7       93.3       92.6       93         NEW HAMPSHIRE       94.1       96.2       95.2       96.1       95.4       97.1       95.0       96         NEW JERSEY       95.0       96.3       94.4       95.9       94.8       96.1       94.7       95         NEW MEXICO       86.0       89.3       85.7       89.1       85.8       89.6       85.8       89         NEW YORK       92.7       94.2       92.4       94.0       92.3       94.0       91.1       92         NORTH CAROLINA       89.2       91.7       90.4       92.8       91.9       94.1       91.9       94									95.5
MISSOURI         93.0         95.3         93.5         95.6         91.0         93.4         92.0         95           MONTANA         90.9         93.9         91.7         94.2         91.7         94.3         92.0         94           NEBRASKA         94.6         96.1         95.4         96.1         95.2         96.3         96.2         97           NEVADA         92.4         93.7         92.4         93.4         92.7         93.3         92.6         93           NEW HAMPSHIRE         94.1         96.2         95.2         96.1         95.4         97.1         95.0         96           NEW JERSEY         95.0         96.3         94.4         95.9         94.8         96.1         94.7         95           NEW MEXICO         86.0         89.3         85.7         89.1         85.8         89.6         85.8         89           NEW YORK         92.7         94.2         92.4         94.0         92.3         94.0         91.1         92           NORTH CAROLINA         89.2         91.7         90.4         92.8         91.9         94.1         91.9         94           OHIO         93.4									98.1
MONTANA         90.9         93.9         91.7         94.2         91.7         94.3         92.0         94           NEBRASKA         94.6         96.1         95.4         96.1         95.2         96.3         96.2         97           NEVADA         92.4         93.7         92.4         93.4         92.7         93.3         92.6         93           NEW HAMPSHIRE         94.1         96.2         95.2         96.1         95.4         97.1         95.0         96           NEW JERSEY         95.0         96.3         94.4         95.9         94.8         96.1         94.7         95           NEW MEXICO         86.0         89.3         85.7         89.1         85.8         89.6         85.8         89           NEW YORK         92.7         94.2         92.4         94.0         92.3         94.0         91.1         92           NORTH CAROLINA         89.2         91.7         90.4         92.8         91.9         94.1         91.9         94.1           NORTH DAKOTA         96.8         97.4         96.8         97.5         97.0         98.0         97.0         97           OHIO         93.4									90.9
NEBRASKA         94.6         96.1         95.4         96.1         95.2         96.3         96.2         97           NEVADA         92.4         93.7         92.4         93.4         92.7         93.3         92.6         93           NEW HAMPSHIRE         94.1         96.2         95.2         96.1         95.4         97.1         95.0         96           NEW JERSEY         95.0         96.3         94.4         95.9         94.8         96.1         94.7         95           NEW MEXICO         86.0         89.3         85.7         89.1         85.8         89.6         85.8         89           NEW YORK         92.7         94.2         92.4         94.0         92.3         94.0         91.1         92           NORTH CAROLINA         89.2         91.7         90.4         92.8         91.9         94.1         91.9         94.1           NORTH DAKOTA         96.8         97.4         96.8         97.5         97.0         98.0         97.0         97.0           OHIO         93.4         94.7         94.4         95.2         94.6         95.5         95.2         96.           OKLAHOMA         88.7 <th></th> <th></th> <th></th> <th></th> <th></th> <th></th> <th></th> <th></th> <th>95.3</th>									95.3
NEVADA         92.4         93.7         92.4         93.4         92.7         93.3         92.6         93           NEW HAMPSHIRE         94.1         96.2         95.2         96.1         95.4         97.1         95.0         96           NEW JERSEY         95.0         96.3         94.4         95.9         94.8         96.1         94.7         95           NEW MEXICO         86.0         89.3         85.7         89.1         85.8         89.6         85.8         89           NEW YORK         92.7         94.2         92.4         94.0         92.3         94.0         91.1         92           NORTH CAROLINA         89.2         91.7         90.4         92.8         91.9         94.1         91.9         94.1         91.9         94.1         91.9         94.1         91.9         94.1         91.9         94.1         91.9         94.1         91.9         94.1         91.9         94.1         91.9         94.1         91.9         94.1         91.9         94.1         91.9         94.1         91.9         94.1         91.9         94.1         91.9         94.1         91.9         94.1         91.9         94.1         91.9									94.2
NEW HAMPSHIRE       94.1       96.2       95.2       96.1       95.4       97.1       95.0       96         NEW JERSEY       95.0       96.3       94.4       95.9       94.8       96.1       94.7       95         NEW MEXICO       86.0       89.3       85.7       89.1       85.8       89.6       85.8       89         NEW YORK       92.7       94.2       92.4       94.0       92.3       94.0       91.1       92         NORTH CAROLINA       89.2       91.7       90.4       92.8       91.9       94.1       91.9       94.1         NORTH DAKOTA       96.8       97.4       96.8       97.5       97.0       98.0       97.0       97         OHIO       93.4       94.7       94.4       95.2       94.6       95.5       95.2       96         OKLAHOMA       88.7       91.8       88.9       91.6       88.2       91.2       89.5       92         OREGON       93.3       94.8       92.0       93.5       92.3       93.9       94.5       95         PENNSYLVANIA       96.4       97.3       96.2       97.1       97.0       97.5       96.9       97      <	_								97.1
NEW JERSEY       95.0       96.3       94.4       95.9       94.8       96.1       94.7       95         NEW MEXICO       86.0       89.3       85.7       89.1       85.8       89.6       85.8       89         NEW YORK       92.7       94.2       92.4       94.0       92.3       94.0       91.1       92         NORTH CAROLINA       89.2       91.7       90.4       92.8       91.9       94.1       91.9       94         NORTH DAKOTA       96.8       97.4       96.8       97.5       97.0       98.0       97.0       97         OHIO       93.4       94.7       94.4       95.2       94.6       95.5       95.2       96         OKLAHOMA       88.7       91.8       88.9       91.6       88.2       91.2       89.5       92         OREGON       93.3       94.8       92.0       93.5       92.3       93.9       94.5       95         PENNSYLVANIA       96.4       97.3       96.2       97.1       97.0       97.5       96.9       97         RHODE ISLAND       95.2       96.3       95.4       96.5       95.4       96.3       95.6       96									93.6
NEW MEXICO         86.0         89.3         85.7         89.1         85.8         89.6         85.8         89           NEW YORK         92.7         94.2         92.4         94.0         92.3         94.0         91.1         92           NORTH CAROLINA         89.2         91.7         90.4         92.8         91.9         94.1         91.9         94           NORTH DAKOTA         96.8         97.4         96.8         97.5         97.0         98.0         97.0         97           OHIO         93.4         94.7         94.4         95.2         94.6         95.5         95.2         96           OKLAHOMA         88.7         91.8         88.9         91.6         88.2         91.2         89.5         92           OREGON         93.3         94.8         92.0         93.5         92.3         93.9         94.5         95           PENNSYLVANIA         96.4         97.3         96.2         97.1         97.0         97.5         96.9         97           RHODE ISLAND         95.2         96.3         95.4         96.5         95.4         96.3         95.6         96           SOUTH CAROLINA         87.7 </th <th></th> <th></th> <th></th> <th></th> <th></th> <th></th> <th></th> <th></th> <th>96.5</th>									96.5
NEW YORK         92.7         94.2         92.4         94.0         92.3         94.0         91.1         92           NORTH CAROLINA         89.2         91.7         90.4         92.8         91.9         94.1         91.9         94           NORTH DAKOTA         96.8         97.4         96.8         97.5         97.0         98.0         97.0         97           OHIO         93.4         94.7         94.4         95.2         94.6         95.5         95.2         96           OKLAHOMA         88.7         91.8         88.9         91.6         88.2         91.2         89.5         92           OREGON         93.3         94.8         92.0         93.5         92.3         93.9         94.5         95           PENNSYLVANIA         96.4         97.3         96.2         97.1         97.0         97.5         96.9         97           RHODE ISLAND         95.2         96.3         95.4         96.5         95.4         96.3         95.6         96           SOUTH CAROLINA         87.7         90.6         88.5         91.4         87.8         90.8         90.2         93           SOUTH DAKOTA         92.8									95.9
NORTH CAROLINA         89.2         91.7         90.4         92.8         91.9         94.1         91.9         94.1           NORTH DAKOTA         96.8         97.4         96.8         97.5         97.0         98.0         97.5         95.2         96.9         97.0         97.0         97.5         96.9         97.0         97.5         96.9         97.0         97.5         96.9         97.0         97.5         96.9         97.0         97.5         96.9         97.0         97.5         96.9         97.0         97.5         96.9         97.0         97.5         96.9         97.0         97.5         96.9         97.0         97.5         96.9         97.0         97.5         96.9         97.0         97.5         96.9         97.0         97.5         96.9         97.0         97.5         96.9         97.0         97.5         96.9 </th <th></th> <th></th> <th></th> <th></th> <th></th> <th></th> <th></th> <th></th> <th>89.5</th>									89.5
NORTH DAKOTA         96.8         97.4         96.8         97.5         97.0         98.0         97.0         97           OHIO         93.4         94.7         94.4         95.2         94.6         95.5         95.2         96           OKLAHOMA         88.7         91.8         88.9         91.6         88.2         91.2         89.5         92           OREGON         93.3         94.8         92.0         93.5         92.3         93.9         94.5         95           PENNSYLVANIA         96.4         97.3         96.2         97.1         97.0         97.5         96.9         97           RHODE ISLAND         95.2         96.3         95.4         96.5         95.4         96.3         95.6         96           SOUTH CAROLINA         87.7         90.6         88.5         91.4         87.8         90.8         90.2         93           SOUTH DAKOTA         92.8         95.0         92.9         95.4         93.3         95.0         93.4         95           TENNESSEE         89.2         92.6         90.3         93.5         91.9         95.1         91.6         89.4         92           UTAH									
OHIO         93.4         94.7         94.4         95.2         94.6         95.5         95.2         96           OKLAHOMA         88.7         91.8         88.9         91.6         88.2         91.2         89.5         92           OREGON         93.3         94.8         92.0         93.5         92.3         93.9         94.5         95           PENNSYLVANIA         96.4         97.3         96.2         97.1         97.0         97.5         96.9         97           RHODE ISLAND         95.2         96.3         95.4         96.5         95.4         96.3         95.6         96           SOUTH CAROLINA         87.7         90.6         88.5         91.4         87.8         90.8         90.2         93           SOUTH DAKOTA         92.8         95.0         92.9         95.4         93.3         95.0         93.4         95           TENNESSEE         89.2         92.6         90.3         93.5         91.9         95.1         91.6         94           TEXAS         89.5         92.2         88.5         91.3         88.8         91.6         89.4         92           UTAH         92.3 <t< th=""><th></th><th></th><th></th><th></th><th></th><th></th><th></th><th></th><th></th></t<>									
OKLAHOMA         88.7         91.8         88.9         91.6         88.2         91.2         89.5         92           OREGON         93.3         94.8         92.0         93.5         92.3         93.9         94.5         95           PENNSYLVANIA         96.4         97.3         96.2         97.1         97.0         97.5         96.9         97           RHODE ISLAND         95.2         96.3         95.4         96.5         95.4         96.3         95.6         96           SOUTH CAROLINA         87.7         90.6         88.5         91.4         87.8         90.8         90.2         93           SOUTH DAKOTA         92.8         95.0         92.9         95.4         93.3         95.0         93.4         95           TENNESSEE         89.2         92.6         90.3         93.5         91.9         95.1         91.6         94           TEXAS         89.5         92.2         88.5         91.3         88.8         91.6         89.4         92           UTAH         92.3         94.6         92.5         94.5         95.9         96.5         95.6         96.6									
OREGON         93.3         94.8         92.0         93.5         92.3         93.9         94.5         95           PENNSYLVANIA         96.4         97.3         96.2         97.1         97.0         97.5         96.9         97           RHODE ISLAND         95.2         96.3         95.4         96.5         95.4         96.3         95.6         96           SOUTH CAROLINA         87.7         90.6         88.5         91.4         87.8         90.8         90.2         93           SOUTH DAKOTA         92.8         95.0         92.9         95.4         93.3         95.0         93.4         95           TENNESSEE         89.2         92.6         90.3         93.5         91.9         95.1         91.6         94           TEXAS         89.5         92.2         88.5         91.3         88.8         91.6         89.4         92           UTAH         92.3         94.6         92.5         94.5         95.9         96.5         95.6         96.6									90.3
PENNSYLVANIA         96.4         97.3         96.2         97.1         97.0         97.5         96.9         97           RHODE ISLAND         95.2         96.3         95.4         96.5         95.4         96.3         95.6         96           SOUTH CAROLINA         87.7         90.6         88.5         91.4         87.8         90.8         90.2         93           SOUTH DAKOTA         92.8         95.0         92.9         95.4         93.3         95.0         93.4         95           TENNESSEE         89.2         92.6         90.3         93.5         91.9         95.1         91.6         94           TEXAS         89.5         92.2         88.5         91.3         88.8         91.6         89.4         92           UTAH         92.3         94.6         92.5         94.5         95.9         96.5         95.6         96									95.9
RHODE ISLAND       95.2       96.3       95.4       96.5       95.4       96.3       95.6       96         SOUTH CAROLINA       87.7       90.6       88.5       91.4       87.8       90.8       90.2       93         SOUTH DAKOTA       92.8       95.0       92.9       95.4       93.3       95.0       93.4       95         TENNESSEE       89.2       92.6       90.3       93.5       91.9       95.1       91.6       94         TEXAS       89.5       92.2       88.5       91.3       88.8       91.6       89.4       92         UTAH       92.3       94.6       92.5       94.5       95.9       96.5       95.6       96									97.6
SOUTH CAROLINA         87.7         90.6         88.5         91.4         87.8         90.8         90.2         93           SOUTH DAKOTA         92.8         95.0         92.9         95.4         93.3         95.0         93.4         95           TENNESSEE         89.2         92.6         90.3         93.5         91.9         95.1         91.6         94           TEXAS         89.5         92.2         88.5         91.3         88.8         91.6         89.4         92           UTAH         92.3         94.6         92.5         94.5         95.9         96.5         95.6         96									96.5
SOUTH DAKOTA         92.8         95.0         92.9         95.4         93.3         95.0         93.4         95           TENNESSEE         89.2         92.6         90.3         93.5         91.9         95.1         91.6         94           TEXAS         89.5         92.2         88.5         91.3         88.8         91.6         89.4         92           UTAH         92.3         94.6         92.5         94.5         95.9         96.5         95.6         96									93.2
TENNESSEE         89.2         92.6         90.3         93.5         91.9         95.1         91.6         94           TEXAS         89.5         92.2         88.5         91.3         88.8         91.6         89.4         92           UTAH         92.3         94.6         92.5         94.5         95.9         96.5         95.6         96									95.3
TEXAS         89.5         92.2         88.5         91.3         88.8         91.6         89.4         92           UTAH         92.3         94.6         92.5         94.5         95.9         96.5         95.6         96									94.1
<b>UTAH</b> 92.3 94.6 92.5 94.5 95.9 96.5 95.6 96									92.0
									96.3
									96.9
									94.9
									97.7
									91.7
									97.7
									95.9

	1991		1992	2	1993	3	1994	,
	ANNUA	L	ANNUA	۸L	ANNU	AL.	ANNUA	\L
	AVERAG	E	AVERA	GE	AVERA	GE	AVERA	GE
	Unit	Avail	Unit	Avail	Unit	Avail	Unit	Avail
UNITED STATES	93.4	95.1	93.8	95.3	94.2	95.6	93.8	95.4
ALABAMA	91.4	93.3	90.8	93.2	91.9	94.3	91.3	94.3
ALASKA	90.8	93.5	91.7	94.4	89.9	93.8	91.8	94.6
ARIZONA	93.4	94.9	93.3	94.7	93.3	94.4	93.9	95.3
ARKANSAS	87.6	91.4	87.3	91.0	87.8	91.0	90.2	93.5
CALIFORNIA	95.0	95.9	95.6	96.5	95.8	96.7	94.8	95.7
COLORADO	95.4	97.0	95.5	96.3	96.1	96.5	96.7	97.7
CONNECTICUT	96.2	97.3	96.6	97.3	96.7	97.5	96.5	97.5
DELAWARE	96.4	97.5	96.5	97.8	96.5	96.8	95.5	97.1
DIST OF COLUMBIA	90.9	92.6	88.7	90.5	90.2	91.7	90.0	91.2
FLORIDA	93.3	95.0	93.5	95.1	93.8	95.1	93.5	94.9
GEORGIA	89.9	91.7	90.2	91.9	93.2	94.2	91.1	93.2
HAWAII	95.1	96.4	95.3	96.8	94.4	96.3	94.3	96.1
IDAHO	92.0	93.6	93.0	94.7	94.4	95.7	94.7	96.2
ILLINOIS	93.8	95.6	93.8	95.5	93.6	95.3	93.6	95.2
INDIANA	92.2	94.6	91.9	93.2	93.7	95.1	93.6	94.8
IOWA	95.6	97.4	95.4	97.4	96.4	97.4	96.8	98.0
KANSAS	94.5	95.7	95.2	96.6	95.6	96.3	94.7	96.2
KENTUCKY	88.1	92.9	89.6	92.6	89.8	93.1	91.2	93.8
LOUISIANA	91.1	93.9	91.7	93.9	90.4	92.2	91.4	93.9
MAINE	94.4	96.6	93.2	95.3	96.0	98.1	96.0	97.8
MARYLAND	96.3	97.2	96.0	97.4	96.7 96.9	97.9	95.6	96.6
MASSACHUSETTS MICHIGAN	96.4 94.1	97.4 95.5	96.8 94.4	97.5 95.5	96.9 95.6	97.9 96.5	96.5 95.0	97.1 96.6
MINNESOTA	9 <del>4</del> .1 97.1	97.9	94.4 96.7	98.1	95.6 96.1	97.3	95.0 95.6	97.2
MISSISSIPPI	86.0	90.9	86.3	90.4	87.2	90.6	88.6	92.5
MISSOURI	93.6	95.2	94.0	96.0	93.1	95.3	93.8	96.0
MONTANA	92.5	94.4	93.2	95.7	94.6	96.3	93.9	95.5
NEBRASKA	95.9	96.4	96.4	97.1	96.6	97.2	96.7	98.0
NEVADA	93.3	94.5	93.7	94.6	95.4	95.9	93.0	93.5
NEW HAMPSHIRE	96.2	97.5	95.4	96.4	96.0	96.9	96.4	97.3
NEW JERSEY	93.6	95.2	94.4	95.3	94.3	95.1	92.9	94.1
NEW MEXICO	87.1	89.9	88.4	90.9	90.2	93.3	88.3	91.2
NEW YORK	91.9	93.4	93.4	94.5	93.5	94.8	93.1	94.4
NORTH CAROLINA	91.8	94.2	92.5	94.5	92.7	94.6	92.6	95.2
NORTH DAKOTA	96.3	97.6	95.8	97.1	97.1	98.0	96.5	97.7
ОНЮ	94.5	95.8	94.6	95.6	94.9	96.0	94.8	96.0
OKLAHOMA	89.3	91.9	90.9	93.1	92.1	94.0	91.8	93.6
OREGON	94.7	95.4	93.9	94.7	94.8	95.7	96.1	97.0
PENNSYLVANIA	96.8	97.8	96.9	97.7	97.3	98.0	97.0	98.0
RHODE ISLAND	94.7	96.3	94.8	96.0	95.5	96.7	95.9	97.3
SOUTH CAROLINA	90.0	93.3	89.2	92.9	89.8	91.9	89.4	92.3
SOUTH DAKOTA	93.7	95.7	94.1	95.6	93.7	95.4	94.7	96.1
TENNESSEE	92.2	94.6	93.1	95.2	92.0	93.9	93.1	95.6
TEXAS	91.1	93.6	91.5	94.2	91.6	94.3	90.8	93.2
UTAH	96.2	97.0	95.9	96.5	96.0	96.8	95.7	97.1
VERMONT	94.4	96.5	94.2	95.6	94.6	95.9	94.6	96.3
VIRGINIA	92.6	94.7	94.8	96.4	94.3	95.9	94.8	96.7
WASHINGTON WEST VIDGINIA	96.8	97.3	96.0	96.9	96.8	98.0	96.0	97.2
WEST VIRGINIA	89.0	93.0	89.3	92.6	90.6	93.6	90.8	94.2
WISCONSIN	96.5 94.6	97.5	97.0 92.7	97.7	96.9	97.6	96.1	97.6 05.5
WYOMING	94.6	96.3	92.7	94.9	93.9	95.7	93.5	95.5

	1995		1996	6		199	7	
	ANNUA		ANNUA	<b>\L</b>				
	AVERAG	GE	AVERA	GE	MARC	Н	JULY	
	Unit	Avail	Unit	Avail	Unit	Avail	Unit	Avail
UNITED STATES	93.9	95.2	93.9	95.0	93.9	95.1	93.9	95.0
ALABAMA	92.2	94.0	92.2	93.9	91.4	92.7	93.0	94.7
ALASKA	93.6	95.6	94.4	95.4	94.4	96.1	93.5	96.5
ARIZONA	93.8	95.1	93.1	94.1	89.5	91.6	93.4	94.6
ARKANSAS	89.4	92.5	86.9	89.7	88.7	90.9	90.8	92.0
CALIFORNIA	94.5	95.3	95.0	95.6	94.2	95.0	94.3	94.9
COLORADO	96.6	97.2	95.5	96.4	96.6	98.2	94.5	96.9
CONNECTICUT	96.9	98.0	97.5	98.2	95.5	96.1	93.8	94.3
DELAWARE	96.2	96.8	96.1	97.1	95.0	96.3	95.3	96.7
DIST OF COLUMBIA	90.9	92.3	93.0	94.2	91.3	92.1	91.7	93.2
FLORIDA	93.9	94.8	93.1	94.2	92.0	93.4	93.1	94.0
GEORGIA	90.0	91.8	89.7	91.1	90.4	91.5	93.1	93.7
HAWAII	94.7	96.0	94.8	95.9	94.7	96.6	94.6	95.5
IDAHO	95.1	96.1	92.9	94.3	95.2	95.8	92.6	93.5
ILLINOIS	93.6	95.0	93.0	94.2	93.5	95.0	93.1	94.1
INDIANA	94.4	95.9	93.7	95.1	94.2	95.4	93.6	94.5
IOWA	96.4	97.6	96.6	96.9	96.0	97.0	97.3	97.9
KANSAS	93.9	95.0	93.9	95.2	94.5	95.5	93.6	94.9
KENTUCKY	92.1	94.2	92.3	93.3	93.1	94.8	93.2	94.3
LOUISIANA	92.6	95.3	91.1	93.3	91.3	93.5	91.5	94.3
MAINE	95.7	96.9	96.5	97.8	93.6	95.1	97.4	98.1
MARYLAND	96.4	96.8	96.7	97.2	95.3	95.6	95.5	96.2
MASSACHUSETTS	95.9	96.7	95.7	96.7	95.9	96.9	95.7	96.8
MICHIGAN	95.2	96.0	95.0	95.6	94.9	95.6	93.3	94.2
MINNESOTA	97.3	98.1	97.1	98.0	97.4	98.4	96.4	97.6
MISSISSIPPI	86.5	91.1	87.5	91.6	89.3	92.9	89.8	92.9
MISSOURI	94.4	95.7	95.3	96.7	97.5	98.5	93.7	94.9
MONTANA NEBRASKA	94.2	95.3	94.3	95.5	94.1	94.7	94.4	95.1
	97.1	97.8	96.0	96.9	96.9	97.9	97.9	98.1
NEW HAMBSHIDE	92.6	93.6	93.5	94.1	94.1	94.4	94.6	94.9
NEW HAMPSHIRE NEW JERSEY	96.2 92.3	97.2 93.2	96.1 93.6	96.9 94.8	97.1 95.9	97.5 97.1	95.5 95.6	97.1 96.1
NEW MEXICO	92.3 86.4	88.8	93.0 86.2	88.6	95.9 86.4	89.5	90.7	92.7
NEW YORK	92.9	93.9	93.4	94.3	94.3	95.6	93.7	94.3
NORTH CAROLINA	93.4	95.1	93.5	95.1	93.5	94.8	93.2	94.3
NORTH DAKOTA	97.2	97.9	96.3	96.7	96.1	97.0	94.6	96.8
OHIO	94.0	95.0	94.5	95.6	94.9	95.8	94.3	95.2
OKLAHOMA	91.5	92.9	91.3	92.6	91.6	93.8	89.9	91.1
OREGON	96.4	96.9	96.0	96.8	95.6	96.1	95.2	96.1
PENNSYLVANIA	96.8	97.5	96.9	97.5	97.3	97.8	96.4	97.0
RHODE ISLAND	96.0	97.4	95.7	96.3	94.6	95.4	94.7	95.8
SOUTH CAROLINA	90.5	92.3	91.3	93.6	92.3	93.3	92.0	93.8
SOUTH DAKOTA	94.3	95.9	93.3	94.5	94.4	95.6	92.9	93.6
TENNESSEE	93.0	95.5	94.0	96.2	94.1	95.3	94.5	97.1
TEXAS	91.3	93.3	91.0	92.6	90.8	92.8	91.7	93.4
UTAH	97.6	97.9	96.7	97.0	97.4	98.0	96.3	97.2
VERMONT	96.5	98.0	95.9	97.7	93.8	95.7	96.7	97.6
VIRGINIA	95.9	97.3	94.9	96.1	93.5	94.9	94.6	95.3
WASHINGTON	95.7	96.6	94.5	95.5	95.9	96.8	96.6	97.5
WEST VIRGINIA	92.7	94.9	92.9	95.0	93.5	95.2	93.4	94.8
WISCONSIN	97.3	97.7	97.0	97.7	96.2	96.4	96.7	97.7
WYOMING	94.1	95.5	95.0	95.7	94.5	96.1	92.7	94.5

		199	97			199	98	
			ANNUA	\L				
	NOVEME	BER	AVERA	GE	MARC	Н	JULY	
	Unit	Avail	Unit	Avail	Unit	Avail	Unit	Avail
UNITED STATES	93.8	95.0	93.9	95.0	94.1	95.1	94.1	95.2
ALABAMA	92.5	93.5	92.3	93.6	93.5	94.4	93.2	94.8
ALASKA	95.6	96.7	94.5	96.4	92.3	94.5	94.4	96.3
ARIZONA	92.0	93.3	91.6	93.2	91.9	93.0	91.0	92.3
ARKANSAS	89.8	92.5	89.8	91.8	86.6	89.1	88.2	89.3
CALIFORNIA	94.4	94.9	94.3	94.9	94.9	95.4	95.3	95.9
COLORADO	96.5	96.7	95.9	97.3	93.9	95.2	95.8	96.5
CONNECTICUT	93.2	94.1	94.2	94.8	92.7	93.9	96.2	96.8
DELAWARE	96.9	97.1	95.7	96.7	97.2	97.6	96.8	97.2
DIST OF COLUMBIA	89.4	91.6	90.8	92.3	91.6	93.0	90.6	92.3
FLORIDA	93.2	94.5	92.8	94.0	93.3	94.0	92.2	93.2
GEORGIA	92.4	93.7	92.0	93.0	89.9	90.5	92.2	93.6
HAWAII	94.1	94.6	94.5	95.6	95.1	96.0	96.1	96.9
IDAHO	94.2	94.7	94.0	94.7	92.7	93.5	93.4	94.4
ILLINOIS	90.0	92.0	92.2	93.7	92.7	93.9	93.3	94.7
INDIANA	93.6	95.4	93.8	95.1	93.8	94.4	94.5	96.2
IOWA	96.8	97.5	96.7	97.5	96.6	97.7	97.3	98.0
KANSAS	93.8	95.1	94.0	95.2	95.4	96.2	93.2	94.5
KENTUCKY	93.2	93.9	93.2	94.3	94.1	96.0	93.6	95.6
LOUISIANA	90.3	92.8	91.0	93.5	93.5	94.2	91.7	92.7
MAINE	97.4	98.6	96.1	97.3	95.8	97.6	97.7	98.3
MARYLAND	96.3	97.1	95.7	96.3	96.1	96.4	96.9	97.7
MASSACHUSETTS	94.6	95.3	95.4	96.3	94.0	94.9	94.0	94.6
MICHIGAN	94.6	95.8	94.3	95.2	95.1	96.1	95.3	96.0
MINNESOTA	97.0	98.1	96.9	98.0	97.4	98.0	97.7	97.8
MISSISSIPPI	88.5	93.7	89.2	93.2	89.1	92.0	89.3	92.0
MISSOURI	93.9	95.3	95.0	96.2	95.0	95.8	93.6	95.5
MONTANA	92.6	94.6	93.7	94.8	93.2	93.9	93.9	95.3
NEBRASKA	96.4	97.4	97.1	97.8	95.7	96.3	96.7	97.5
NEVADA	93.7	93.9	94.1	94.4	93.0	94.0	90.7	92.0
NEW HAMPSHIRE	96.9	97.5	96.5	97.4	95.3	96.6	95.6	96.4
NEW JERSEY	93.3	94.8	94.9	96.0	95.7	96.5	93.7	94.4
NEW MEXICO	87.2	90.3	88.1	90.8	88.2	91.2	89.8	92.2
NEW YORK	94.6	95.4	94.2	95.1	95.2	96.1	94.7	95.6
NORTH CAROLINA	92.6	93.6	93.1	94.2	93.2	94.4	92.8	93.5
NORTH DAKOTA	96.8	97.2	95.8	97.0	96.5	97.1	96.5	97.2
OHIO	94.5	94.9	94.6	95.3	95.9	96.6	95.4	96.2
OKLAHOMA	92.7	94.5	91.4	93.1	90.4	91.8	91.5	91.9
OREGON DENINGVI VANIA	96.1 07.7	96.6	95.6	96.3	95.6	96.5	96.8	97.9
PENNSYLVANIA RHODE ISLAND	97.7	98.1	97.1	97.6	96.9	97.8	95.9 05.4	96.6
	94.1 93.3	95.5 94.2	94.5	95.6	96.0	97.0	95.1 92.2	96.0 94.0
SOUTH CAROLINA			92.5	93.8	92.3	93.7		94.8
SOUTH DAKOTA TENNESSEE	94.3 94.9	95.8 96.7	93.9	95.0 96.4	88.9	89.8 95.4	93.1	98.1
TEXAS	94.9 91.3	96.7	94.5 91.3	93.0	93.9 92.9	94.4	95.1 91.8	93.3
UTAH	91.3 97.1	92.8 97.8	91.3 96.9	93.0	92.9 98.3	98.9	91.8 97.4	93.3
VERMONT	94.8	96.8	96.9 95.1	96.7	96.3 95.7	96.8	97.4 94.9	95.6
VIRGINIA	94.8 95.5	96.8	95.1 94.5	96.7 95.7	95.7 94.9	95.6	94.9 93.6	95.6
WASHINGTON	95.5 95.1	96.4	94.5 95.9	95.7 96.9	94.9 94.8	95.8	93.6 95.5	94.3
WEST VIRGINIA	95.1 92.8	96.4 94.7	95.9 93.2	96.9	94.8 93.8	95.3	95.5 93.8	95.5
WISCONSIN	92.8 96.1	94.7 97.4	93.2 96.3	94.9	93.8 94.9	95.4	93.8 97.0	95.5
WYOMING	96.1	97.4	96.3 93.4	97.2 95.0	94.9 92.5	93.7	97.0 94.8	97.9 95.2
TT I CIVILITG	33.0	₹.5	33.4	90.0	32.0	33.1	₹.0	30.2

		199	98			199	9	
			ANNUA					
	NOVEME		AVERA		MARC		JULY	
	Unit	Avail	Unit	Avail	Unit	Avail	Unit	Avail
UNITED STATES	94.2	95.2	94.1	95.2	94.0	94.9	94.4	95.3
ALABAMA	93.1	94.1	93.3	94.4	91.9	93.3	92.6	94.2
ALASKA	95.4	97.3	94.0	96.0	94.9	96.3	94.6	96.7
ARIZONA	92.8	93.7	91.9	93.0	92.8	93.5	92.4	92.9
ARKANSAS	89.2	91.0	88.0	89.8	88.9	90.5	90.5	92.4
CALIFORNIA	95.3	96.3	95.2	95.9	94.7	95.5	96.5	96.9
COLORADO	95.3	96.2	95.0	96.0	95.9	96.2	97.2	97.9
CONNECTICUT	97.5	97.9	95.5	96.2	94.9	95.2	97.6	97.9
DELAWARE	96.1	96.3	96.7	97.0	98.2	98.6	94.4	96.0
DIST OF COLUMBIA	90.8	91.5	91.0	92.3	92.3	93.5	92.7	93.5
FLORIDA	92.3	93.4	92.6	93.5	92.6	93.7	93.3	94.1
GEORGIA	92.2	93.3	91.4	92.5	92.3	93.3	91.2	92.6
HAWAII	94.9	95.9	95.4	96.3	95.6	96.7	97.4	97.6
IDAHO	93.9	94.6	93.3	94.2	93.6	94.6	95.1	96.1
ILLINOIS	92.3	93.2	92.8	93.9	91.2	92.4	91.7	93.1
INDIANA	94.8	96.5	94.4	95.7	93.8	95.4	93.7	94.5
IOWA	96.2	96.8	96.7	97.5	96.1	96.9	96.3	96.9
KANSAS	94.4	95.1	94.3	95.3	97.1	97.4	92.1	93.4
KENTUCKY	92.3	93.6	93.3	95.1	93.5	95.3	93.3	94.0
LOUISIANA	91.6	93.1	92.3	93.3	90.3	91.8	92.2	93.7
MARYLAND	97.2	97.9	96.9	97.9	97.5	98.0	96.9	97.8
MARYLAND MASSACHUSETTS	96.4 95.4	97.0 96.8	96.5 94.5	97.0 95.4	96.8 95.4	97.1 95.8	94.1 94.7	94.6 95.4
MICHIGAN	94.5	95.8	9 <del>4</del> .5	96.0	94.0	94.7	94.7	95.2
MINNESOTA	98.4	99.0	97.8	98.3	95.9	96.5	97.5	97.8
MISSISSIPPI	90.0	92.0	89.5	92.0	87.1	89.6	89.1	93.1
MISSOURI	95.1	96.3	94.6	95.9	94.6	95.4	97.1	97.8
MONTANA	95.1	95.9	94.1	95.0	95.4	96.5	95.4	96.0
NEBRASKA	96.1	97.2	96.2	97.0	94.8	95.7	97.0	97.7
NEVADA	93.3	93.9	92.3	93.3	93.4	94.0	94.9	94.9
NEW HAMPSHIRE	95.7	96.8	95.5	96.6	95.8	97.2	97.9	97.9
NEW JERSEY	94.2	94.9	94.5	95.3	95.0	95.3	92.4	92.8
NEW MEXICO	86.7	90.5	88.2	91.3	90.0	91.6	90.9	92.3
NEW YORK	94.4	95.3	94.8	95.7	95.2	96.0	95.4	96.1
NORTH CAROLINA	93.2	94.1	93.1	94.0	93.3	94.2	94.3	95.1
NORTH DAKOTA	97.3	98.1	96.8	97.5	95.7	96.6	98.9	99.1
OHIO	95.5	96.2	95.6	96.3	95.5	96.0	94.8	95.8
OKLAHOMA	89.9	91.3	90.6	91.7	90.8	91.6	91.3	92.6
OREGON	95.6	97.1	96.0	97.2	95.1	95.5	95.8	96.9
PENNSYLVANIA RHODE ISLAND	97.6	97.9	96.8	97.4	96.9	97.3	96.9	97.1
SOUTH CAROLINA	95.6 94.2	96.4 94.7	95.6 92.9	96.5 94.1	95.1 94.4	95.5 95.2	94.6 91.1	95.1 92.7
SOUTH DAKOTA	89.8	90.6	90.6	91.7	91.3	91.8	94.5	95.6
TENNESSEE	94.7	95.4	90.6 94.6	96.3	93.3	94.8	94.5 94.9	96.9
TEXAS	91.9	93.5	92.2	93.7	92.2	93.2	93.5	94.9
UTAH	95.5	96.2	97.1	97.7	95.5	96.9	94.6	95.8
VERMONT	95.1	95.8	95.2	96.1	95.4	97.2	94.5	95.9
VIRGINIA	93.3	93.8	93.9	94.6	93.1	94.9	93.0	93.7
WASHINGTON	95.3	96.1	95.2	95.9	95.9	96.6	96.8	97.0
WEST VIRGINIA	93.9	95.5	93.8	95.5	93.1	94.7	92.7	93.9
WISCONSIN	95.9	96.7	95.9	96.8	96.0	97.5	95.7	96.0
WYOMING	93.8	94.8	93.7	94.6	95.2	96.0	95.0	95.6

		199	9		2000	
			ANNUA			
	NOVEME		AVERAC		MARCH	
	Unit	Avail	Unit	Avail	Unit	Avail
UNITED STATES	94.1	94.9	94.2	95.0	94.6	95.3
ALABAMA	89.9	91.4	91.5	93.0	91.2	92.5
ALASKA	94.2	96.4	94.6	96.5	95.4	97.4
ARIZONA	94.4	95.0	93.2	93.8	94.8	95.6
ARKANSAS	87.2	88.6	88.9	90.5	90.1	91.2
CALIFORNIA	95.9	96.3	95.7	96.2	95.6	96.1
COLORADO	97.1	97.6	96.7	97.2	95.7	96.3
CONNECTICUT	97.0	97.4	96.5	96.8	95.8	96.2
DELAWARE	94.6	96.1	95.7	96.9	97.2	97.8
DIST OF COLUMBIA	92.1	93.4	92.4	93.5	90.8	91.8
FLORIDA	92.0	92.9	92.6	93.6	92.2	92.9
GEORGIA	92.8	93.7	92.1	93.2	91.8	92.9
HAWAII	95.9	97.0	96.3	97.1	93.6	94.5
IDAHO ILLINOIS	92.8 92.4	93.0 93.6	93.8 91.8	94.6 93.0	93.6 93.0	94.2 93.4
INDIANA	92.4 94.0	95.8	93.8	95.0	95.0 95.7	96.3
IOWA	94.0 95.0	95.6	95.8	96.5	95.7 96.7	90.3
KANSAS	92.2	93.6	93.8	94.8	94.6	94.9
KENTUCKY	91.5	93.0	92.8	94.1	93.9	94.7
LOUISIANA	92.1	93.7	91.5	93.1	90.8	92.0
MAINE	97.3	98.0	97.2	97.9	98.5	99.2
MARYLAND	95.0	95.6	95.3	95.8	96.3	97.0
MASSACHUSETTS	96.1	96.9	95.4	96.0	94.1	95.5
MICHIGAN	94.2	94.7	94.2	94.9	95.9	96.1
MINNESOTA	97.3	97.6	96.9	97.3	97.8	98.0
MISSISSIPPI	87.8	90.8	88.0	91.2	88.8	91.5
MISSOURI	95.0	96.6	95.6	96.6	95.7	96.8
MONTANA	95.0	96.2	95.3	96.2	95.1	95.7
NEBRASKA	95.8	96.4	95.9	96.6	97.8	98.4
NEVADA	91.1	91.6	93.1	93.5	95.5	95.9
NEW HAMPSHIRE	97.3	97.6	97.0	97.6	98.1	98.5
NEW JERSEY	94.4	94.7	93.9	94.3	94.6	95.1
NEW MEXICO	88.6	90.2	89.8	91.4	92.2	93.0
NEW YORK	95.3	96.1	95.3	96.1	96.3	96.7
NORTH CAROLINA	94.0	95.1	93.9	94.8	93.3	94.5
NORTH DAKOTA	97.2	97.9	97.3	97.9	94.8	95.7
OHIO	93.8	95.1	94.7	95.6	94.7	95.6
OKLAHOMA	91.5	93.4	91.2	92.5	90.5	91.7
OREGON PENNSYLVANIA	94.7	95.8	95.2	96.1	94.0	94.7
RHODE ISLAND	97.5	97.7 93.6	97.1 94.3	97.4 94.7	97.4 95.1	97.9 95.9
SOUTH CAROLINA	93.1 93.3	93.6	94.3 92.9	94.7	94.2	94.9
SOUTH DAKOTA	92.2	92.8	92.7	93.4	95.5	96.0
TENNESSEE	95.2	96.4	94.5	96.0	96.3	97.3
TEXAS	91.4	92.5	92.4	93.5	94.0	95.0
UTAH	96.6	96.8	95.6	96.5	96.0	96.7
VERMONT	96.1	97.0	95.3	96.7	95.6	96.4
VIRGINIA	93.4	93.7	93.2	94.1	95.0	95.8
WASHINGTON	94.9	95.6	95.9	96.4	93.4	94.7
WEST VIRGINIA	92.4	95.1	92.7	94.6	93.3	94.9
WISCONSIN	95.4	96.2	95.7	96.6	94.1	95.1
WYOMING	94.9	95.3	95.0	95.6	94.9	96.0

TABLE 6.5 - PERCENTAGE OF HOUSEHOLDS WITH A TELEPHONE BY INCOME

	RACE						HISPA	
	TOT		WHIT		BLA Unit		ORIO Unit	
	Unit	Avail	Unit	Avail	Unit	Avail	Unit	Avail
NOVEMBER 1983								
TOTAL	91.4	93.7	93.1	95.0	78.8	83.9	80.7	84.6
UNDER \$5,000	71.7	78.4	75.7	81.9	62.7	70.4	58.3	64.6
\$5,000 - \$7,499	82.7	87.2	84.5	88.5	74.7	82.0	71.1	76.5
\$7,500 - \$9,999	88.2	90.9	89.6	92.2	80.5	83.9	72.6	77.9
\$10,000 - \$12,499	89.7	92.7	91.2	93.9	82.0	86.2	76.8	82.1
\$12,500 - \$14,999	92.1	94.6	93.4	95.2	82.5	90.7	89.8	91.7
\$15,000 - \$17,499	94.6	96.2	94.9	96.4	91.7	95.1	86.9	90.8
\$17,500 - \$19,999	95.7	97.4	96.1	97.7	91.4	95.0	88.4	91.5
\$20,000 - \$24,999	96.9	97.8	97.4	98.2	91.2	93.2	93.1	94.3
\$25,000 - \$29,999	98.0	98.9	98.2	99.0	96.1	97.2	98.3	99.0
\$30,000 - \$34,999	98.8	99.1	99.0	99.2	95.1	97.7	97.7	98.9
\$35,000 - \$39,999	99.0	99.5	99.1	99.5	98.4	98.4	92.1	98.2
\$40,000 - \$49,999	99.2	99.5	99.4	99.7	97.3	97.3	100.0	100.0
\$50,000 - \$74,999	99.4	99.7	99.5	99.7	98.5	100.0	99.6	100.0
\$75,000 +	99.4	99.6	99.4	99.6	100.0	100.0	100.0	100.0
1984 ANNUAL AVERAGE								
TOTAL	91.6	93.7	93.2	94.9	79.8	84.5	80.9	84.3
UNDER \$5,000	71.2	77.5	74.5	80.4	63.2	70.5	55.1	62.3
\$5,000 - \$7,499	83.3	86.9	85.5	88.7	74.8	80.2	69.8	73.6
\$7,500 - \$9,999	86.5	89.6	88.3	91.0	77.2	82.7	75.0	79.7
\$10,000 - \$12,499	89.7	92.6	91.1	93.6	81.1	86.3	79.7	84.6
\$12,500 - \$14,999	92.1	94.4	93.0	95.0	85.4	89.5	87.3	90.5
\$15,000 - \$17,499	93.7	95.7	94.2	96.0	88.5	92.2	88.4	90.0
\$17,500 - \$19,999	95.1	96.4	95.6	96.7	91.7	94.4	91.0	92.8
\$20,000 - \$24,999	96.8	97.8	97.1	98.0	93.3	95.8	92.5	94.5
\$25,000 - \$29,999	98.1	98.8	98.4	98.9	95.1	97.2	96.4	97.2
\$30,000 - \$34,999	98.7	99.1	98.8	99.3	96.8	97.2	98.8	99.1
\$35,000 - \$39,999	99.2	99.5	99.3	99.6	97.7	98.3	98.2	98.5
\$40,000 - \$49,999	99.3	99.6	99.4	99.7	96.6	96.9	98.9	99.3
\$50,000 - \$74,999	99.4	99.8	99.5	99.8	98.0	98.4	100.0	100.0
\$75,000 +	98.9	99.6	98.9	99.6	96.5	100.0	98.0	100.0
1985 ANNUAL AVERAGE								
TOTAL	91.8	93.9	93.3	95.0	81.1	85.2	81.3	84.4
UNDER \$5,000	71.9	78.1	75.3	81.3	63.9	70.6	61.6	67.0
\$5,000 - \$7,499	82.7	86.5	84.8	88.1	74.0	79.8	66.6	71.3
\$7,500 - \$9,999	86.8	90.0	88.1	90.9	80.3	85.0	75.0	79.4
\$10,000 - \$12,499	89.6	92.2	90.8	93.2	82.3	86.0	80.4	82.8
\$12,500 - \$14,999	91.0	93.7	92.2	94.5	82.7	87.8	82.8	85.8
\$15,000 - \$17,499	93.4	95.6	94.2	96.2	88.2	91.8	85.7	88.6
\$17,500 - \$19,999	94.7	96.2	95.1	96.6	91.5	93.4	90.4	92.8
\$20,000 - \$24,999	96.3	97.5	96.5	97.6	94.4	96.3	91.3	93.7
\$25,000 - \$29,999	97.6	98.5	97.8	98.6	95.8	97.3	93.0	95.9
\$30,000 - \$34,999	98.6	99.0	98.7	99.1	97.3	98.4	97.3	97.3
\$35,000 - \$39,999 \$40,000 - \$40,000	98.8	99.2	98.9	99.4	96.9	97.8	98.2	99.4
\$40,000 - \$49,999 \$50,000 - \$74,000	99.1	99.4	99.1	99.4	97.8	98.2	97.5	98.2
\$50,000 - \$74,999	99.3	99.7	99.4	99.7	97.9	98.8	99.5	99.5
\$75,000 +	99.2	99.5	99.2	99.5	97.6	97.6	98.5	98.5

TABLE 6.5 - PERCENTAGE OF HOUSEHOLDS WITH A TELEPHONE BY INCOME

			RAC				HISPA	
	TOT		WHIT		BLA		ORIO	
	Unit	Avail	Unit	Avail	Unit	Avail	Unit	Avail
1986 ANNUAL AVERAGE								
TOTAL	92.3	94.1	93.7	95.2	81.6	85.9	81.4	84.1
UNDER \$5,000	71.6	77.4	74.9	80.1	63.9	71.0	57.5	62.9
\$5,000 - \$7,499	83.1	86.5	85.2	88.2	74.3	79.6	68.1	72.1
\$7,500 - \$9,999	86.9	90.2	88.4	91.1	78.6	85.2	72.9	75.8
\$10,000 - \$12,499	89.6	92.1	90.7	93.0	82.6	86.4	80.3	82.6
\$12,500 - \$14,999	91.2	93.8	91.9	94.4	86.4	90.3	83.9	87.8
\$15,000 - \$17,499	93.1	95.1	94.3	95.7	85.3	91.6	86.3	88.9
\$17,500 - \$19,999	94.9	96.3	95.3	96.7	92.2	94.2	87.2	90.1
\$20,000 - \$24,999	96.5	97.5	96.9	97.9	92.8	94.6	93.0	94.1
\$25,000 - \$29,999	97.7	98.4	98.0	98.7	94.5	95.9	93.9	95.2
\$30,000 - \$34,999	98.4	98.9	98.6	99.0	96.7	97.5	97.5	98.4
\$35,000 - \$39,999	98.9	99.3	99.0	99.4	97.6	97.9	98.1	99.3
\$40,000 - \$49,999	99.1	99.4	99.1	99.4	98.2	98.2	98.5	98.8
\$50,000 - \$74,999	99.5	99.8	99.6	99.8	99.4	99.4	99.4	99.7
\$75,000 <b>+</b>	99.4	99.6	99.4	99.6	98.0	99.5	97.5	100.0
1987 ANNUAL AVERAGE								
TOTAL	92.4	94.2	93.8	95.4	81.8	85.9	83.0	85.4
UNDER \$5,000	71.5	77.4	75.0	80.3	63.7	71.0	60.7	65.7
\$5,000 - \$7,499	83.4	86.7	85.5	88.4	74.8	80.2	69.9	72.4
\$7,500 - \$9,999	86.7	89.6	88.1	90.6	79.3	84.0	75.8	78.9
\$10,000 - \$12,499	89.5	92.3	90.4	93.1	83.2	87.5	81.0	84.1
\$12,500 - \$14,999	90.8	93.2	91.9	94.1	83.8	87.7	85.2	86.9
\$15,000 - \$17,499	92.6	94.9	93.5	95.5	86.9	90.8	85.6	88.7
\$17,500 - \$19,999	94.4	96.0	95.1	96.4	89.0	92.7	89.3	90.6
\$20,000 - \$24,999	96.4	97.6	96.8	97.9	93.5	95.1	93.1	94.9
\$25,000 - \$29,999	97.5	98.4	98.0	98.7	93.4	95.3	96.4	97.1
\$30,000 - \$34,999	98.1	98.9	98.3	99.0	96.1	97.2	96.9	97.7
\$35,000 - \$39,999	98.8	99.2	98.9	99.3	96.5	98.6	97.4	97.7
\$40,000 - \$49,999	99.4	99.7	99.5	99.7	98.7	98.7	99.7	99.8
\$50,000 - \$74,999	99.5	99.8	99.5	99.8	99.1	99.4	98.7	99.6
\$75,000 +	99.5	99.8	99.5	99.8	98.5	99.6	98.6	100.0
1988 ANNUAL AVERAGE								
TOTAL	92.7	94.5	94.1	95.6	83.0	86.8	82.1	85.1
UNDER \$5,000	72.0	78.4	74.9	80.8	65.8	73.2	58.5	64.5
\$5,000 - \$7,499	83.3	87.1	85.1	88.4	76.9	82.3	66.4	71.7
\$7,500 - \$9,999	85.6	88.7	87.2	90.3	77.7	81.4	67.3	72.8
\$10,000 - \$12,499 \$43,500 - \$44,000	88.8	91.5	90.1	92.4	81.7	86.5	77.5	80.9
\$12,500 - \$14,999 \$45,000 - \$40,000	91.3	93.7	92.2	94.4	85.1	88.8	81.5	84.5
\$15,000 - \$19,999 \$20,000	93.6	95.3	94.3	95.9	88.5	91.1	88.6	90.6
\$20,000 - \$24,999 \$25,000 - \$29,999	96.2	97.4 98.4	96.5	97.6	93.5	95.7	91.1	93.1
\$30,000 - \$29,999 \$30,000 - \$34,999	97.6 98.4	98.4	97.9 98.7	98.5 99.2	94.4 95.4	96.7 96.7	95.0	96.4 99.0
\$35,000 - \$34,999 \$35,000 - \$39,999	98.4 98.8	99.0	98.7			98.4	98.6	
\$35,000 - \$39,999 \$40,000 - \$49,999	98.8 99.3	99.2	98.9	99.3 99.7	97.8 97.3	98.4	97.2	97.7 99.7
\$50,000 - \$74,999 \$50,000 - \$74,999	99.3 99.5	99.8	99.4 99.6	99.7	97.3 99.2	98.5	98.7 99.4	99.7
\$75,000 +	99.5 99.5	99.9	99.6 99.4	99.8	100.0	100.0	99.4 97.8	100.0
φι J,UUU +	99.5	99.9	99.4	99.9	100.0	100.0	91.0	100.0

TABLE 6.5 - PERCENTAGE OF HOUSEHOLDS WITH A TELEPHONE BY INCOME

			RAC				HISPA	
	TOT		WHIT		BLA		ORIO	
	Unit	Avail	Unit	Avail	Unit	Avail	Unit	Avail
1989 ANNUAL AVERAGE								
TOTAL	93.1	94.9	94.5	95.9	83.2	87.1	83.0	86.0
UNDER \$5,000	74.4	80.4	78.1	83.2	65.6	73.5	62.1	67.3
\$5,000 - \$7,499	83.7	87.4	85.7	89.1	77.4	82.0	68.8	73.8
\$7,500 - \$9,999	86.6	89.8	88.5	91.3	78.4	83.6	75.9	80.2
\$10,000 - \$12,499	88.4	91.3	90.0	92.6	79.3	84.9	73.2	76.8
\$12,500 - \$14,999	91.3	93.7	92.4	94.5	84.5	88.8	79.2	83.7
\$15,000 - \$19,999	93.2	95.0	94.2	95.8	85.9	89.2	86.3	88.8
\$20,000 - \$24,999	95.9	97.2	96.4	97.5	91.6	94.3	92.0	94.4
\$25,000 - \$29,999	97.5	98.4	97.9	98.6	94.0	96.0	93.3	96.3
\$30,000 - \$34,999	98.3	98.8	98.5	98.9	96.1	97.0	95.6	96.2
\$35,000 - \$39,999	98.7	99.3	98.9	99.4	96.7	98.0	95.8	97.5
\$40,000 - \$49,999	99.1	99.5	99.2	99.6	97.2	97.7	97.0	98.2
\$50,000 - \$59,999	99.5	99.7	99.5	99.8	98.7	99.0	98.7	99.2
\$60,000 - \$74,999	99.5	99.7	99.5	99.7	99.3	99.3	95.7	96.8
\$75,000 +	99.5	99.8	99.5	99.8	99.5	99.5	99.7	99.7
1990 ANNUAL AVERAGE								
TOTAL	93.3	95.0	94.6	96.1	83.5	87.0	82.7	85.3
UNDER \$5,000	75.4	81.0	79.1	84.2	66.1	72.8	61.1	66.1
\$5,000 - \$7,499	82.6	86.8	84.9	88.8	74.9	80.1	66.7	70.6
\$7,500 - \$9,999	86.9	89.9	89.0	91.6	77.3	82.4	74.8	77.8
\$10,000 - \$12,499	88.9	91.7	90.2	92.8	81.9	85.5	74.1	77.1
\$12,500 - \$14,999	91.7	93.9	92.7	94.7	85.9	88.7	82.0	84.3
\$15,000 - \$19,999	93.3	95.3	94.2	96.0	87.7	91.0	85.1	88.6
\$20,000 - \$24,999	95.6	97.0	96.1	97.4	91.9	93.7	89.4	91.3
\$25,000 - \$29,999	97.0	98.0	97.7	98.5	90.9	93.2	94.2	95.5
\$30,000 - \$34,999	97.9	98.6	98.4	98.9	93.3	95.4	96.0	97.0
\$35,000 - \$39,999	98.7	99.3	98.8	99.4	97.0	98.0	94.1	96.3
\$40,000 - \$49,999	99.1	99.4	99.2	99.5	98.5	98.8	97.8	97.8
\$50,000 - \$59,999	99.4	99.6	99.5	99.7	98.7	98.7	97.5	98.2
\$60,000 - \$74,999	99.5	99.7	99.6	99.8	98.3	98.8	98.8	99.1
\$75,000 +	99.5	99.8	99.5	99.8	98.6	98.6	97.7	99.6
1991 ANNUAL AVERAGE								
TOTAL	93.4	95.1	94.8	96.2	83.5	87.2	84.1	86.7
UNDER \$5,000	73.9	80.1	78.3	83.7	63.3	71.2	65.2	71.3
\$5,000 - \$7,499	82.9	86.8	85.2	88.8	75.0	80.3	69.6	74.7
\$7,500 - \$9,999	86.5	89.7	88.1	91.0	79.1	83.7	73.1	76.9
\$10,000 - \$12,499	88.9	91.6	90.0	92.5	82.4	86.2	76.0	79.2
\$12,500 - \$14,999	91.1	93.4	92.1	94.3	85.5	88.4	82.4	84.6
\$15,000 - \$19,999	93.4	95.2	94.3	95.9	87.1	90.7	87.0	89.8
\$20,000 - \$24,999 \$35,000 - \$30,000	95.5	97.0	96.0	97.5	91.2	93.3	91.6	93.5
\$25,000 - \$29,999 \$30,000 - \$34,000	96.8	97.9	97.3	98.2	93.6	96.0	90.9	92.4
\$30,000 - \$34,999 \$35,000 - \$30,000	98.3	98.9	98.6	99.2	95.4	97.1	95.8	97.1
\$35,000 - \$39,999 \$40,000 - \$40,000	98.7	99.1	98.8	99.3	97.0	97.7	96.2	97.3
\$40,000 - \$49,999 \$50,000 - \$59,999	99.1 99.5	99.5 99.7	99.2 99.5	99.6 99.7	98.1 98.6	98.6 99.0	98.2 97.9	98.8 98.6
\$60,000 - \$74,999	99.5 99.7	99.7	99.5 99.7	99.7	99.3	99.5	97.9 98.8	99.2
1 · · · · · · · · · · · · · · · · · · ·								
\$75,000 +	99.7	99.9	99.7	99.9	99.6	100.0	98.5	99.6

TABLE 6.5 - PERCENTAGE OF HOUSEHOLDS WITH A TELEPHONE BY INCOME

	RACE						HISPANIC	
	TOT	AL	WHI	ГЕ	BLA	CK	ORI	GIN
	Unit	Avail	Unit	Avail	Unit	Avail	Unit	Avail
1992 ANNUAL AVERAGE								
TOTAL	93.8	95.3	95.2	96.4	84.2	87.9	85.8	88.2
UNDER \$5,000	72.0	78.1	75.5	81.1	64.1	71.3	65.0	70.7
\$5,000 - \$7,499	83.2	86.8	85.4	88.3	76.3	82.3	72.0	75.5
\$7,500 - \$9,999	87.5	90.2	89.2	91.4	79.9	84.9	76.2	79.9
\$10,000 - \$12,499	90.5	92.9	91.6	93.9	84.6	87.9	82.1	85.3
\$12,500 - \$14,999	91.5	93.7	92.7	94.7	85.1	88.4	85.7	88.8
\$15,000 - \$19,999	93.3	95.0	94.3	95.7	86.6	90.6	86.7	89.5
\$20,000 - \$24,999	95.9	97.1	96.5	97.5	91.2	93.7	93.2	94.5
\$25,000 - \$29,999	97.1	98.0	97.6	98.5	92.6	94.6	94.8	95.6
\$30,000 - \$34,999	98.2	98.9	98.4	99.0	96.3	97.4	96.1	97.1
\$35,000 - \$39,999	98.6	99.0	98.9	99.3	96.4	97.4	96.6	97.5
\$40,000 - \$49,999	99.2	99.5	99.4	99.6	97.6	98.5	98.2	98.7
\$50,000 - \$59,999	99.4	99.7	99.4	99.7	98.9	99.6	98.3	98.5
\$60,000 - \$74,999	99.5	99.8	99.5	99.8	99.3	99.6	98.9	99.7
\$75,000 +	99.4	99.7	99.5	99.8	97.7	97.9	99.1	99.1
1993 ANNUAL AVERAGE								
TOTAL	94.2	95.6	95.5	96.6	85.2	88.3	86.7	88.8
UNDER \$5,000	72.9	78.9	76.4	82.0	65.5	72.7	66.3	70.7
\$5,000 - \$7,499	84.0	87.2	85.7	88.8	78.7	82.4	75.7	78.6
\$7,500 - \$9,999	87.4	90.1	89.1	91.4	80.1	84.6	79.7	82.8
\$10,000 - \$12,499	90.6	92.7	91.9	93.8	82.9	86.7	85.7	88.3
\$12,500 - \$14,999	92.0	94.1	93.2	95.1	84.8	88.7	84.0	86.2
\$15,000 - \$19,999	93.6	95.2	94.5	96.0	88.0	90.4	85.3	88.3
\$20,000 - \$24,999	96.3	97.5	96.8	97.8	92.6	94.6	91.9	94.6
\$25,000 - \$29,999	97.7	98.5	98.1	98.8	94.5	96.1	95.5	96.9
\$30,000 - \$34,999	98.3	98.9	98.6	99.1	96.3	96.9	96.2	97.3
\$35,000 - \$39,999	98.6	99.0	98.8	99.2	96.3	97.1	95.7	96.3
\$40,000 - \$49,999	99.2	99.5	99.3	99.5	98.2	98.6	96.9	97.4
\$50,000 - \$59,999	99.5	99.7	99.5	99.7	99.0	99.3	98.4	99.1
\$60,000 - \$74,999	99.6	99.8	99.6	99.8	99.3	99.3	100.0	100.0
\$75,000 +	99.5	99.8	99.5	99.8	99.4	100.0	100.0	100.0
1994 ANNUAL AVERAGE								
TOTAL	93.8	95.4	95.1	96.4	85.7	89.4	86.0	88.3
UNDER \$5,000	76.1	82.1	79.8	84.6	68.7	77.4	66.3	71.8
\$5,000 - \$7,499	82.7	87.0	84.9	88.9	77.2	82.4	73.1	77.3
\$7,500 - \$9,999	87.3	90.5	89.1	92.1	81.4	84.9	81.1	83.8
\$10,000 - \$12,499	89.6	92.2	90.9	93.1	81.5	88.6	83.3	86.2
\$12,500 - \$14,999	91.5	94.0	92.9	95.0	85.5	89.2	84.6	87.8
\$15,000 - \$19,999	93.6	95.3	94.4	95.8	86.6	92.2	87.6	89.7
\$20,000 - \$24,999	95.2	96.7	95.8	97.2	90.3	93.5	91.4	93.5
\$25,000 - \$29,999	96.6	97.6	97.0	97.9	93.9	95.8	92.1	93.3
\$30,000 - \$34,999	97.3	98.2	97.7	98.5	93.8	95.7	91.7	93.9
\$35,000 - \$39,999	97.8	98.5	98.1	98.6	94.4	97.3	95.2	96.0
\$40,000 - \$49,999	98.6	99.1	98.8	99.3	97.2	97.8	96.4	96.6
\$50,000 - \$59,999	99.0	99.3	99.2	99.4	96.3	98.1	99.5	99.7
\$60,000 - \$74,999	99.4	99.5	99.4	99.5	99.5	99.7	98.3	98.5
\$75,000 +	99.1	99.4	99.2	99.4	98.6	99.3	98.7	98.7

TABLE 6.5 - PERCENTAGE OF HOUSEHOLDS WITH A TELEPHONE BY INCOME

			RAC				HISPANIC	
	TOTA		WHIT		BLAC		ORIO	
	Unit	Avail	Unit	Avail	Unit	Avail	Unit	Avail
1995 ANNUAL AVERAGE								
TOTAL	93.9	95.2	95.2	96.2	86.2	89.2	85.9	87.8
UNDER \$5,000	75.3	80.5	79.1	83.0	67.4	75.1	68.8	72.2
\$5,000 - \$7,499	82.8	86.3	84.8	87.7	77.9	83.0	72.6	75.5
\$7,500 - \$9,999	87.3	89.6	89.5	91.5	79.0	83.3	78.0	80.4
\$10,000 - \$12,499	89.8	92.1	91.2	93.2	83.5	87.6	84.2	86.4
\$12,500 - \$14,999	91.7	93.5	92.8	94.4	86.4	89.3	84.9	86.8
\$15,000 - \$19,999	93.1	95.0	94.1	95.6	88.5	92.4	84.9	87.6
\$20,000 - \$24,999	95.4	96.4	96.0	96.9	92.4	94.1	90.2	92.1
\$25,000 - \$29,999	96.6	97.6	97.0	97.9	93.7	95.6	92.2	94.3
\$30,000 - \$34,999	97.6	98.0	97.9	98.3	94.3	95.2	94.2	95.1
\$35,000 - \$39,999	98.3	98.7	98.5	98.8	96.9	97.5	97.3	98.4
\$40,000 - \$49,999	98.6	98.9	98.8	99.0	97.1	97.8	96.6	96.6
\$50,000 - \$59,999	98.8	99.1	99.0	99.3	97.7	98.2	95.7	97.0
\$60,000 - \$74,999	99.2	99.3	99.2	99.4	98.8	99.0	98.6	99.4
\$75,000 +	99.0	99.2	99.0	99.2	99.1	99.5	99.0	99.0
1996 ANNUAL AVERAGE								
TOTAL	93.9	95.0	94.9	95.8	87.3	89.8	86.4	88.0
UNDER \$5,000	75.6	80.3	78.0	81.7	70.1	76.9	68.0	71.4
\$5,000 - \$7,499	83.1	85.8	84.5	86.6	79.9	84.3	76.9	78.8
\$7,500 - \$9,999	87.2	89.8	88.6	90.7	81.9	86.7	79.7	82.3
\$10,000 - \$12,499	88.8	91.4	90.2	92.3	83.5	88.1	82.0	84.3
\$12,500 - \$14,999	91.7	93.5	92.8	94.4	86.1	89.5	85.1	87.0
\$15,000 - \$19,999	93.0	94.6	93.7	95.1	88.7	91.3	86.5	88.7
\$20,000 - \$24,999	94.5	95.6	95.1	96.0	91.3	92.6	86.5	88.6
\$25,000 - \$29,999	96.2	97.1	96.5	97.3	93.3	95.0	94.5	95.4
\$30,000 - \$34,999	97.5	98.1	97.7	98.3	96.4	97.4	95.7	96.3
\$35,000 - \$39,999	97.9	98.3	97.8	98.2	97.5	98.0	95.2	95.7
\$40,000 - \$49,999	98.5	98.9	98.7	99.0	96.7	97.0	96.1	97.5
\$50,000 - \$59,999	98.8	99.0	99.0	99.1	97.3	97.6	97.5	98.2
\$60,000 - \$74,999 \$75,000 +	98.8 98.9	99.1 99.2	99.0 99.0	99.3 99.2	97.3 98.7	97.3 99.2	97.9 98.4	99.4 98.7
MARCH 1997 TOTAL	93.9	95.1	95.0	95.9	87.3	89.9	86.3	88.6
UNDER \$5,000	77.1	82.3	95.0 79.8	84.5	67.3 71.1	77.4	69.9	74.2
\$5,000 - \$7,499	83.4	85.8	79.6 85.3	87.4	71.1 77.9	81.2	76.9	74.2 78.6
\$7,500 - \$9,999	86.9	89.5	89.7	91.5	77.9 77.1	82.5	70.9 79.6	82.5
\$10,000 - \$12,499	89.0	91.3	90.5	92.2	82.5	87.3	80.0	84.4
\$12,500 - \$14,999	90.4	93.1	91.9	94.1	81.6	86.4	82.1	85.8
\$15,000 - \$19,999	93.0	94.6	93.9	95.2	89.8	92.7	81.8	84.7
\$20,000 - \$24,999	95.0	95.8	95.5 95.5	96.2	92.3	93.9	89.2	90.8
\$25,000 - \$29,999	95.2	96.3	95.8	96.8	91.4	93.8	90.7	93.2
\$30,000 - \$34,999	97.3	98.1	97.6	98.4	94.3	96.0	92.4	94.0
\$35,000 - \$39,999	97.7	98.1	98.0	98.3	96.1	96.8	95.5	96.8
\$40,000 - \$49,999	98.2	98.7	98.4	98.7	97.5	98.6	96.4	97.3
\$50,000 - \$59,999	98.4	98.7	98.4	98.8	97.2	97.3	96.7	97.6
\$60,000 - \$74,999	98.8	99.0	98.8	99.0	99.5	99.5	99.9	99.9
\$75,000 +	99.0	99.2	99.2	99.3	96.7	97.6	100.0	100.0

TABLE 6.5 - PERCENTAGE OF HOUSEHOLDS WITH A TELEPHONE BY INCOME

			RAC				HISPA	
	TOT		WHI		BLA		ORIO	
	Unit	Avail	Unit	Avail	Unit	Avail	Unit	Avail
JULY 1997								
TOTAL	93.9	95.0	95.0	95.9	86.9	89.2	87.0	88.6
UNDER \$5,000	72.9	78.3	76.4	81.3	66.0	72.6	64.4	69.8
\$5,000 - \$7,499	82.8	86.9	84.6	88.5	78.4	83.0	75.7	78.7
\$7,500 - \$9,999	85.7	88.5	87.8	90.2	78.2	82.1	78.6	80.0
\$10,000 - \$12,499	90.1	92.0	90.5	92.4	87.7	89.5	80.9	85.0
\$12,500 - \$14,999	92.1	93.7	92.8	94.2	87.9	90.7	85.7	86.8
\$15,000 - \$19,999	94.2	95.4	95.0	95.9	90.4	92.7	91.2	91.6
\$20,000 - \$24,999	94.7	95.8	95.2	96.2	90.8	92.6	90.4	91.6
\$25,000 - \$29,999	96.5	97.3	96.8	97.4	94.5	96.3	92.3	93.6
\$30,000 - \$34,999	97.3	97.6	97.6	97.9	94.5	94.5	95.5	95.9
\$35,000 - \$39,999	97.3	97.7	97.7	97.9	95.0	96.5	94.2	96.3
\$40,000 - \$49,999	98.5	98.7	98.6	98.7	97.6	98.4	97.2	97.2
\$50,000 - \$59,999	98.3	98.7	98.4	98.8	97.0	97.4	98.0	98.7
\$60,000 - \$74,999	99.4	99.5	99.4	99.5	99.2	99.9	100.0	100.0
\$75,000 +	99.2	99.4	99.3	99.5	99.2	99.2	97.1	97.7
NOVEMBER 1997								
TOTAL	93.8	95.0	95.0	95.9	86.6	89.4	86.8	88.6
UNDER \$5,000	77.2	81.8	81.1	84.8	68.2	75.3	71.1	76.4
\$5,000 - \$7,499	82.1	84.9	83.7	85.5	78.0	83.1	71.2	73.6
\$7,500 - \$9,999	87.5	90.5	89.5	92.0	80.4	85.4	79.8	81.7
\$10,000 - \$12,499	90.5	92.4	91.7	93.6	85.8	87.4	86.3	88.5
\$12,500 - \$14,999	90.5	92.4	92.4	93.7	82.1	87.2	85.7	86.7
\$15,000 - \$19,999	92.2	93.9	93.4	94.7	86.1	90.1	87.2	88.8
\$20,000 - \$24,999	95.3	96.1	95.5	96.1	93.3	95.1	89.3	90.2
\$25,000 - \$29,999	95.6	96.7	96.0	97.1	92.0	94.0	92.3	94.4
\$30,000 - \$34,999	97.1	97.9	97.2	98.0	96.4	97.2	92.8	94.8
\$35,000 - \$39,999	97.3	97.8	97.9	98.2	93.4	95.3	95.1	96.2
\$40,000 - \$49,999	98.0	98.4	98.2	98.6	96.0	96.3	96.3	97.7
\$50,000 - \$59,999	98.5	99.0	98.7	99.1	96.4	97.3	98.4	99.5
\$60,000 - \$74,999	98.9	99.1	98.8	99.1	99.9	99.9	95.4	95.4
\$75,000 +	98.7	99.0	98.8	99.0	99.6	99.6	97.2	97.2
1997 ANNUAL AVERAGE								
TOTAL	93.9	95.0	95.0	95.9	86.9	89.5	86.7	88.6
UNDER \$5,000	75.7	80.8	79.1	83.5	68.4	75.1	68.5	73.5
\$5,000 - \$7,499	82.8	85.9	84.5	87.1	78.1	82.4	74.6	77.0
\$7,500 - \$9,999	86.7	89.5	89.0	91.2	78.6	83.3	79.3	81.4
\$10,000 - \$12,499	89.9	91.9	90.9	92.7	85.3	88.1	82.4	86.0
\$12,500 - \$14,999	91.0	93.1	92.4	94.0	83.9	88.1	84.5	86.4
\$15,000 - \$19,999	93.1	94.6	94.1	95.3	88.8	91.8	86.7	88.4
\$20,000 - \$24,999	95.0	95.9	95.4	96.2	92.1	93.9	89.6	90.9
\$25,000 - \$29,999	95.8	96.8	96.2	97.1	92.6	94.7	91.8	93.7
\$30,000 - \$34,999	97.2	97.9	97.5	98.1	95.1	95.9	93.6	94.9
\$35,000 - \$39,999	97.4	97.9	97.9	98.1	94.8	96.2	94.9	96.4
\$40,000 - \$49,999	98.2	98.6	98.4	98.7	97.0	97.8	96.6	97.4
\$50,000 - \$59,999	98.4	98.8	98.5	98.9	96.9	97.3	97.7	98.6
\$60,000 - \$74,999	99.0	99.2	99.0	99.2	99.5	99.8	98.4	98.4
\$75,000 +	99.0	99.2	99.1	99.3	98.5	98.8	98.1	98.3

TABLE 6.5 - PERCENTAGE OF HOUSEHOLDS WITH A TELEPHONE BY INCOME

			RAC				HISPA	
	TOTA		WHIT		BLAC		ORIO	
	Unit	Avail	Unit	Avail	Unit	Avail	Unit	Avail
MARCH 1998								
TOTAL	94.1	95.1	95.1	96.0	88.1	89.7	88.8	90.2
UNDER \$5,000	75.7	79.5	78.4	82.1	69.2	73.4	74.3	77.1
\$5,000 - \$7,499	82.4	85.3	84.0	87.0	77.7	80.9	77.8	80.0
\$7,500 - \$9,999	88.7	90.3	89.7	91.1	86.4	88.7	82.5	83.9
\$10,000 - \$12,499	90.2	92.2	90.6	92.7	88.1	89.9	81.8	84.2
\$12,500 - \$14,999	91.6	93.7	92.1	94.3	87.0	88.5	87.0	88.1
\$15,000 - \$19,999	93.3	94.4	94.2	95.3	89.3	90.2	92.4	93.9
\$20,000 - \$24,999	94.2	95.6	94.8	96.0	91.7	94.6	88.7	90.3
\$25,000 - \$29,999	96.2	96.9	96.4	97.1	94.3	95.3	92.4	93.9
\$30,000 - \$34,999	96.8	97.3	97.5	98.0	92.0	93.0	96.7	97.6
\$35,000 - \$39,999	97.5	98.1	97.9	98.4	94.3	95.4	95.2	95.7
\$40,000 - \$49,999	98.0	98.3	98.4	98.6	94.7	95.8	96.5	97.5
\$50,000 - \$59,999	98.2	98.4	98.1	98.4	98.5	98.5	92.5	93.7
\$60,000 - \$74,999	98.6	98.9	98.7	99.0	98.2	98.6	99.1	99.1
\$75,000 +	99.1	99.3	99.1	99.3	98.8	98.8	98.6	99.1
JULY 1998								
TOTAL	94.1	95.2	95.1	96.0	87.9	90.0	87.4	89.3
UNDER \$5,000	77.7	82.7	80.8	85.3	71.0	77.4	66.4	71.0
\$5,000 - \$7,499	83.5	86.3	85.5	88.3	77.5	80.4	73.2	78.9
\$7,500 - \$9,999	85.9	88.1	87.6	89.7	80.6	82.8	78.8	80.4
\$10,000 - \$12,499	88.8	90.7	90.0	91.5	84.2	87.7	82.8	83.8
\$12,500 - \$14,999	91.3	92.7	92.3	93.4	87.7	90.7	83.8	85.4
\$15,000 - \$19,999	93.1	94.3	94.0	95.2	88.8	89.9	86.5	88.8
\$20,000 - \$24,999	93.2	94.5	94.0	95.1	87.9	90.1	89.0	90.0
\$25,000 - \$29,999	95.2	96.4	95.8	96.6	91.9	95.8	90.9	92.9
\$30,000 - \$34,999	97.3	98.1	97.3	98.0	97.1	98.6	93.8	96.1
\$35,000 - \$39,999	97.7	98.3	97.9	98.4	96.0	96.9	97.7	98.3
\$40,000 - \$49,999	98.1	98.5	98.1	98.6	97.5	97.5	94.9	95.6
\$50,000 - \$59,999	98.5	98.8	98.6	98.9	96.7	97.3	97.3	97.3
\$60,000 - \$74,999	98.8	99.0	98.9	99.1	99.1	99.1	98.2	98.2
\$75,000 +	98.9	99.2	98.9	99.2	99.4	99.4	98.3	98.3
NOVEMBER 1998								
TOTAL	94.2	95.2	95.2	96.0	87.7	89.4	88.9	90.4
UNDER \$5,000	78.3	81.7	81.2	84.1	70.6	74.8	75.4	77.9
\$5,000 - \$7,499	83.2	86.1	85.3	87.6	77.7	81.6	79.9	82.8
\$7,500 - \$9,999	87.5	89.4	89.1	91.1	82.9	83.5	77.8	80.4
\$10,000 - \$12,499	90.3	92.3	91.5	93.3	84.7	88.0	89.3	90.5
\$12,500 - \$14,999	90.1	92.0	91.6	93.3	82.6	85.5	85.1	85.6
\$15,000 - \$19,999	92.7	94.0	93.9	95.0	86.7	88.8	89.9	90.4
\$20,000 - \$24,999	94.4	95.6	95.0	96.3	90.9	91.9	87.6	90.4
\$25,000 - \$29,999	95.4	96.5	95.3	96.5	95.8	96.5	90.5	93.7
\$30,000 - \$34,999	97.1	98.0	97.7	98.5	93.8	95.3	95.5	96.5
\$35,000 - \$39,999	97.3	97.7	97.6	98.0	96.0	96.8	94.9	96.3
\$40,000 - \$49,999	98.3	98.7	98.5	98.8	96.5	96.9	99.2	99.2
\$50,000 - \$59,999	97.7	98.3	97.9	98.4	95.1	96.7	97.2	99.1
\$60,000 - \$74,999	98.3	98.5	98.7	98.8	93.3	94.4	95.2	95.2
\$75,000 +	99.0	99.2	99.0	99.2	99.1	99.1	99.0	99.0

TABLE 6.5 - PERCENTAGE OF HOUSEHOLDS WITH A TELEPHONE BY INCOME

	RACE						HISPANIC	
	TOT	AL	WHI	ГЕ	BLA	CK	ORIO	∃IN
	Unit	Avail	Unit	Avail	Unit	Avail	Unit	Avail
1998 ANNUAL AVERAGE								
TOTAL	94.1	95.2	95.1	96.0	87.9	89.7	88.4	90.0
UNDER \$5,000	77.2	81.3	80.1	83.8	70.3	75.2	72.0	75.3
\$5,000 - \$7,499	83.0	85.9	84.9	87.6	77.6	81.0	77.0	80.6
\$7,500 - \$9,999	87.4	89.3	88.8	90.6	83.3	85.0	79.7	81.6
\$10,000 - \$12,499	89.8	91.7	90.7	92.5	85.7	88.5	84.6	86.2
\$12,500 - \$14,999	91.0	92.8	92.0	93.7	85.8	88.2	85.3	86.4
\$15,000 - \$19,999	93.0	94.2	94.0	95.2	88.3	89.6	89.6	91.0
\$20,000 - \$24,999	93.9	95.2	94.6	95.8	90.2	92.2	88.4	90.2
\$25,000 - \$29,999	95.6	96.6	95.8	96.7	94.0	95.9	91.3	93.5
\$30,000 - \$34,999	97.1	97.8	97.5	98.2	94.3	95.6	95.3	96.7
\$35,000 - \$39,999	97.5	98.0	97.8	98.3	95.4	96.4	95.9	96.8
\$40,000 - \$49,999	98.1	98.5	98.3	98.7	96.2	96.7	96.9	97.4
\$50,000 - \$59,999	98.1	98.5	98.2	98.6	96.8	97.5	95.7	96.7
\$60,000 - \$74,999	98.6	98.8	98.8	99.0	96.9	97.4	97.5	97.5
\$75,000 +	99.0	99.2	99.0	99.2	99.1	99.1	98.6	98.8
MARCH 1999								
TOTAL	94.0	94.9	95.1	95.8	87.3	89.2	89.2	90.2
UNDER \$5,000	75.9	79.6	78.8	82.4	70.5	74.9	73.4	76.7
\$5,000 - \$7,499	81.4	84.1	83.2	85.5	76.4	80.6	79.5	82.1
\$7,500 - \$9,999	89.7	91.7	90.8	92.6	86.0	89.3	85.5	86.5
\$10,000 - \$12,499	88.7	89.9	90.4	91.3	81.6	83.8	83.1	83.9
\$12,500 - \$14,999	89.6	91.4	90.4	92.0	85.9	88.0	82.9	83.4
\$15,000 - \$19,999	92.4	93.8	93.5	94.5	87.2	90.1	87.2	88.0
\$20,000 - \$24,999	93.5	94.2	94.3	95.0	89.6	90.6	90.4	92.0
\$25,000 - \$29,999	95.4	96.2	95.9	96.7	91.6	92.0	95.4	96.4
\$30,000 - \$34,999	96.5	97.2	97.0	97.6	93.8	95.6	93.8	93.8
\$35,000 - \$39,999	97.3	97.9	97.9	98.4	93.6	95.0	95.1	95.6
\$40,000 - \$49,999	98.2	98.4	98.4	98.5	96.6	97.3	96.4	96.8
\$50,000 - \$59,999	97.9	98.3	98.0	98.4	97.0	97.0	97.7	97.7
\$60,000 - \$74,999	98.5	98.9	98.6	99.0	96.3	97.6	98.8	99.4
\$75,000 +	98.6	99.0	98.7	99.0	97.8	98.2	97.7	97.7
JULY 1999								
TOTAL	94.4	95.3	95.4	96.1	88.2	90.1	90.7	91.8
UNDER \$5,000	76.7	80.9	79.3	83.3	71.3	76.2	72.2	74.9
\$5,000 - \$7,499	84.6	86.6	86.6	88.7	79.2	80.8	83.6	85.5
\$7,500 - \$9,999	88.3	90.6	90.5	92.4	79.6	83.6	84.0	85.5
\$10,000 - \$12,499	89.2	91.1	91.1	92.7	81.1	84.4	87.6	89.6
\$12,500 - \$14,999	90.2	91.6	90.7	91.7	87.4	90.0	83.6	85.1
\$15,000 - \$19,999	92.6	94.4	93.8	95.1	85.8	90.3	90.7	92.4
\$20,000 - \$24,999	94.4	95.4	94.9	95.8	91.5	93.1	92.5	93.3
\$25,000 - \$29,999	95.8	96.6	96.1	96.8	93.7	94.9	95.2	95.5
\$30,000 - \$34,999	96.8	97.5	96.9	97.5	96.0	98.0	96.1	97.2
\$35,000 - \$39,999	97.4	97.8	98.0	98.3	93.6	94.6	97.2	98.2
\$40,000 - \$49,999	98.4	98.7	98.5	98.8	97.5	97.8	96.2	96.7
\$50,000 - \$59,999	98.5	98.8	98.5	98.9	98.6	98.6	98.0	98.8
\$60,000 - \$74,999	98.7	98.8	98.7	98.8	99.2	100.0	99.5	99.5
\$75,000 +	98.9	99.1	99.0	99.2	97.1	97.5	98.1	98.7

TABLE 6.5 - PERCENTAGE OF HOUSEHOLDS WITH A TELEPHONE BY INCOME

			RAG				HISPANIC	
	TOT		WHI		BLA		ORIG	
	Unit	Avail	Unit	Avail	Unit	Avail	Unit	Avail
NOVEMBER 1999								
TOTAL	94.1	94.9	95.0	95.8	87.7	89.5	89.7	90.8
UNDER \$5,000	75.4	78.8	79.0	82.0	66.8	71.4	72.7	75.3
\$5,000 - \$7,499	82.6	85.3	84.0	86.7	79.4	82.3	76.3	82.2
\$7,500 - \$9,999	86.8	88.5	88.4	89.5	79.8	83.5	85.4	85.4
\$10,000 - \$12,499	88.7	90.4	89.8	91.3	83.6	86.4	84.9	85.9
\$12,500 - \$14,999	91.1	93.0	91.9	93.5	88.0	91.3	87.9	89.2
\$15,000 - \$19,999	92.4	93.8	93.3	94.6	87.9	90.2	87.0	88.2
\$20,000 - \$24,999	94.4	95.6	95.2	96.2	90.3	92.5	91.7	93.1
\$25,000 - \$29,999	94.7	95.8	95.6	96.4	90.2	93.7	94.9	95.2
\$30,000 - \$34,999	96.9	97.4	97.6	98.0	91.8	93.0	94.3	94.7
\$35,000 - \$39,999	97.2	97.7	97.4	97.9	95.7	95.8	96.1	96.1
\$40,000 - \$49,999	98.0	98.4	98.1	98.5	97.6	97.6	94.9	95.9
\$50,000 - \$59,999	98.2	98.4	98.4	98.7	96.0	96.6	98.5	98.9
\$60,000 - \$74,999	98.5	98.8	98.5	98.8	97.2	97.5	96.4	96.4
\$75,000 +	98.9	99.0	98.9	99.0	98.5	98.9	97.3	98.2
1999 ANNUAL AVERAGE								
TOTAL	94.2	95.0	95.2	95.9	87.7	89.6	89.9	90.9
UNDER \$5,000	76.0	79.8	79.0	82.6	69.5	74.2	72.8	75.6
\$5,000 - \$7,499	82.9	85.3	84.6	87.0	78.3	81.2	79.8	83.3
\$7,500 - \$9,999	88.3	90.3	89.9	91.5	81.8	85.5	85.0	85.8
\$10,000 - \$12,499	88.9	90.5	90.4	91.8	82.1	84.9	85.2	86.5
\$12,500 - \$14,999	90.3	92.0	91.0	92.4	87.1	89.8	84.8	85.9
\$15,000 - \$19,999	92.5	94.0	93.5	94.7	87.0	90.2	88.3	89.5
\$20,000 - \$24,999	94.1	95.1	94.8	95.7	90.5	92.1	91.5	92.8
\$25,000 - \$29,999	95.3	96.2	95.9	96.6	91.8	93.5	95.2	95.7
\$30,000 - \$34,999	96.7	97.4	97.2	97.7	93.9	95.5	94.7	95.2
\$35,000 - \$39,999	97.3	97.8	97.8	98.2	94.3	95.1	96.1	96.6
\$40,000 - \$49,999	98.2	98.5	98.3	98.6	97.2	97.6	95.8	96.5
\$50,000 - \$59,999	98.2	98.5	98.3	98.7	97.2	97.4	98.1	98.5
\$60,000 - \$74,999	98.6	98.8	98.6	98.9	97.6	98.4	98.2	98.4
\$75,000 +	98.8	99.0	98.9	99.1	97.8	98.2	97.7	98.2
MARCH 2000								
TOTAL	94.6	95.3	95.4	96.0	89.7	91.2	90.6	91.5
UNDER \$5,000	80.3	83.3	84.4	87.2	71.4	74.5	81.1	83.8
\$5,000 - \$7,499	83.5	85.8	83.6	85.8	82.8	85.6	80.6	84.4
\$7,500 - \$9,999	88.1	90.5	89.7	91.7	82.9	86.1	89.2	90.9
\$10,000 - \$12,499	89.5	91.2	90.5	92.1	85.8	87.9	81.4	83.8
\$12,500 - \$14,999	92.0	93.1	92.9	94.0	87.6	88.6	87.7	88.3
\$15,000 - \$19,999	92.3	93.7	93.3	94.5	87.7	89.7	84.9	86.5
\$20,000 - \$24,999	94.8	95.3	95.0	95.5	93.5	94.3	91.0	91.0
\$25,000 - \$29,999	96.0	96.5	96.4	96.8	93.1	94.6	94.1	94.5
\$30,000 - \$34,999	95.9	96.6	96.0	96.8	94.9	95.4	93.3	94.4
\$35,000 - \$39,999	97.4	97.8	97.8	98.3	94.6	95.6	95.4	95.4
\$40,000 - \$49,999	97.4	97.8	97.8	98.1	94.4	94.7	96.8	97.2
\$50,000 - \$59,999	98.3	98.5	98.3	98.5	97.7	98.1	97.6	97.6
\$60,000 - \$74,999	98.4	98.5	98.5	98.7	96.3	96.6	96.8	97.4
\$75,000 +	98.5	98.7	98.5	98.7	96.8	97.2	95.6	96.1

TABLE 6.6 - PERCENTAGE OF HOUSEHOLDS WITH A TELEPHONE BY HOUSEHOLD SIZE

			RAC	Œ			HISPANIC	
	TOT	AL	WHI	TE	BLA	CK	ORIG	IN
	Unit	Avail	Unit	Avail	Unit	Avail	Unit	Avail
NOVEMBER 1983								
TOTAL	91.4	93.7	93.1	95.0	78.8	83.9	80.7	84.6
1 PERSON	87.5	91.3	90.2	93.7	71.2	77.1	73.8	82.0
2 - 3	93.3	95.0	94.5	95.9	82.5	87.8	80.7	84.3
4 - 5	92.4	94.2	93.6	95.0	83.1	87.3	83.4	86.2
6 +	86.6	88.9	90.5	92.2	74.5	78.5	81.0	84.0
1984 ANNUAL AVERAGE								
TOTAL	91.6	93.7	93.2	94.9	79.8	84.5	80.9	84.3
1 PERSON	88.3	91.8	90.3	93.4	74.9	80.7	72.9	79.4
2 - 3	93.2	94.9	94.5	95.9	82.3	86.8	82.0	85.2
4 - 5	92.5	94.0	93.9	95.1	81.8	85.7	83.9	86.2
6 +	86.9	88.8	89.8	91.1	76.3	80.1	79.2	81.8
1985 ANNUAL AVERAGE								
TOTAL	91.8	93.9	93.3	95.0	81.1	85.2	81.3	84.4
1 PERSON	87.6	91.2	89.9	93.1	73.6	79.8	71.9	78.5
2 - 3	93.5	95.0	94.5	95.8	84.9	87.9	83.6	86.0
4 - 5	94.2	95.3	95.2	96.1	87.6	90.4	85.6	87.0
6 +	90.3	91.8	92.8	93.6	81.3	84.9	85.6	86.1
1986 ANNUAL AVERAGE								
TOTAL	92.3	94.1	93.7	95.2	81.6	85.9	81.4	84.1
1 PERSON	88.1	91.4	90.4	93.2	75.4	81.0	73.9	79.3
2 - 3	94.0	95.3	95.0	96.1	85.3	88.9	83.1	85.4
4 - 5	94.4	95.3	95.4	96.1	87.9	90.4	85.5	86.7
6 +	90.1	91.5	92.9	93.5	77.8	82.8	83.3	84.1
1987 ANNUAL AVERAGE								
TOTAL	92.4	94.2	93.8	95.4	81.8	85.9	83.0	85.4
1 PERSON	89.5	92.7	91.3	94.1	77.8	83.1	79.5	83.5
2 - 3	93.9	95.3	95.1	96.3	83.9	87.3	83.8	86.3
4 - 5	93.0	94.5	94.3	95.4	83.6	87.4	84.4	86.4
6 +	87.4	89.1	89.8	91.0	77.4	81.5	80.6	81.6
1988 ANNUAL AVERAGE								
TOTAL	92.7	94.5	94.1	95.6	83.0	86.8	82.1	85.1
1 PERSON	92.7 88.4	94.5	94.1 90.6	93.5	76.4	82.0	62.1 74.4	79.5
2 - 3	94.5	91.7	90.6 95.4	96.4	76.4 86.8	89.7	74.4 84.2	86.9
4 - 5	94.5	95.7 95.8	95.4 95.8	96.4	89.0	90.7	84.4	85.6
6+	94.9	94.3	93.7	96.5	87.2	90.7	86.1	88.0
	] 32.0				- · · <del>-</del>		- 3	20.0
1989 ANNUAL AVERAGE	00.4	0.4.0	0.4.5	05.0	00.0	07.4	00.0	00.0
TOTAL	93.1	94.9	94.5	95.9	83.2	87.1	83.0	86.0
1 PERSON	90.0	93.0	91.9	94.6	79.1	83.8	75.5	81.3
2 - 3	94.5	95.8	95.6	96.7	85.8	89.3	84.3	87.3
4 - 5	94.5	95.5	95.7	96.4	85.7	88.8	86.9	88.5
6 +	90.5	92.0	92.7	93.8	82.4	85.8	84.9	86.5

TABLE 6.6 - PERCENTAGE OF HOUSEHOLDS WITH A TELEPHONE BY HOUSEHOLD SIZE

			RAC	E			HISPA	ANIC
	TOT	AL	WHI	TE	BLA	CK	ORIG	IN
	Unit	Avail	Unit	Avail	Unit	Avail	Unit	Avail
1990 ANNUAL AVERAGE								
TOTAL	93.3	95.0	94.6	96.1	83.5	87.0	82.7	85.3
1 PERSON	90.9	93.7	92.5	95.1	80.2	84.8	76.2	80.5
2 - 3	94.7	96.0	95.8	96.9	86.0	89.0	84.2	86.7
4 - 5	93.6	95.0	95.0 95.0	96.1	84.0	87.1	84.6	86.8
6+	87.8	89.6	90.2	91.5	78.5	81.8	80.6	81.8
0 7	07.0	03.0	30.2	31.3	70.5	01.0	00.0	01.0
1991 ANNUAL AVERAGE								
TOTAL	93.4	95.1	94.8	96.2	83.5	87.2	84.1	87.7
1 PERSON	91.1	93.9	92.8	95.3	79.8	84.9	77.7	83.3
2 - 3	94.9	96.2	96.0	97.1	85.8	88.9	86.2	88.4
4 - 5	93.7	95.0	95.1	96.1	84.3	87.4	85.1	87.5
6 +	88.8	90.4	90.5	91.8	81.0	83.9	82.0	83.3
1992 ANNUAL AVERAGE								
TOTAL	93.8	95.3	95.2	96.4	84.2	87.9	85.8	88.2
1 PERSON	91.8	94.1	93.4	95.4	81.4	86.1	81.3	85.4
2 - 3	95.1	96.3	96.2	97.2	86.1	89.2	86.3	88.9
4 - 5	93.9	95.2	95.3	96.2	84.4	88.0	87.4	89.2
6 +	89.9	91.4	91.7	92.7	82.8	85.4	85.7	86.6
1993 ANNUAL AVERAGE								
TOTAL	94.2	95.6	95.5	96.6	85.2	88.3	86.7	88.8
1 PERSON	92.3	94.6	93.9	95.8	82.5	86.8	81.9	86.4
2 - 3	95.3	96.4	96.3	97.2	87.1	89.6	87.3	89.1
4 - 5	94.5	95.6	95.9	96.7	85.7	88.3	88.4	90.2
6 +	89.9	91.5	92.0	93.0	81.2	84.9	85.7	87.1
1994 ANNUAL AVERAGE								
TOTAL	93.8	95.4	95.1	96.4	85.7	89.4	86.0	88.3
1 PERSON	91.8	94.2	93.4	95.4	82.2	86.7	82.1	85.9
2 - 3	95.0	96.2	96.0	97.0	87.9	91.1	86.6	88.9
4 - 5	94.2	95.6	95.5	96.6	86.6	89.9	88.1	89.5
6 +	89.4	91.7	91.3	93.1	82.3	86.9	83.4	85.9
4005 ANNUAL AVEDAGE								
1995 ANNUAL AVERAGE TOTAL	02.0	05.0	05.0	06.0	06.0	90.3	05.0	07.0
1 PERSON	93.9	95.2	95.2	96.2	86.2	89.2	85.9	87.8 82.7
2 - 3	91.6 95.2	93.4 96.1	93.2 96.2	94.6 96.9	82.1 88.2	85.9 90.7	80.6 86.4	88.2
4 - 5	95.2 94.5	95.6	96.2 95.6	96.5	87.9	90.7	88.0	89.8
6+	94.5	92.3	93.6	93.6	84.4	90.5 87.8	85.2	87.1
1996 ANNUAL AVERAGE	20.0	05.0	040	05.0	07.0	00.0	00.4	00.0
TOTAL	93.9	95.0	94.9	95.8	87.3	89.8	86.4	88.0
1 PERSON	91.5	93.1	92.7	94.2	83.8	86.5	80.5	83.4
2 - 3	95.2	96.1	96.1	96.7	88.9	91.5	87.5	88.9
4 - 5	94.5	95.5	95.3	96.1	88.9	91.3	87.8	89.5
6 +	89.8	91.1	91.1	92.1	84.6	87.5	85.4	86.5

TABLE 6.6 - PERCENTAGE OF HOUSEHOLDS WITH A TELEPHONE BY HOUSEHOLD SIZE

			RAC		HISPANIC			
	TOT	AL	WHI		BLA	CK	ORIG	
	Unit	Avail	Unit	Avail	Unit	Avail	Unit	Avail
MARCH 1997								
TOTAL	93.9	95.1	95.0	95.9	87.3	89.9	86.3	88.6
1 PERSON	92.0	93.7	93.1	94.4	85.1	88.4	79.3	84.4
2 - 3	95.0	96.0	95.9	96.7	89.6	91.7	87.6	89.6
4 - 5	94.5	95.5	95.7	96.4	87.2	89.7	88.5	89.7
6 +	89.0	90.8	91.0	92.3	78.7	83.3	85.0	88.1
JULY 1997								
TOTAL	93.9	95.0	95.0	95.9	86.9	89.2	87.0	88.6
1 PERSON	91.0	92.8	92.5	94.1	82.5	85.3	82.9	86.0
2 - 3	95.2	96.0	96.1	96.7	89.3	91.1	87.0	88.7
4 - 5	94.9	95.8	95.9	96.6	88.1	90.5	89.2	90.2
6 +	90.9	92.0	92.5	93.1	85.0	87.6	86.5	87.2
NOVEMBER 1997								
TOTAL	93.8	95.0	95.0	95.9	86.6	89.4	86.8	88.6
1 PERSON	91.3	92.9	92.9	94.3	82.4	85.2	78.2	80.7
2 - 3	94.9	95.9	95.7	96.5	88.6	91.3	88.2	90.0
4 - 5	95.0	96.0	96.0	96.8	88.3	91.4	89.6	91.1
6 +	91.1	92.3	92.3	93.2	85.4	87.8	85.6	87.4
1997 ANNUAL AVERAGE								
TOTAL	93.9	95.0	95.0	95.9	86.9	89.5	86.7	88.6
1 PERSON	91.4	93.1	92.8	94.3	83.3	86.3	80.1	83.7
2 - 3	95.0	96.0	95.9	96.6	89.2	91.4	87.6	89.4
4 - 5	94.8	95.8	95.9	96.6	87.9	90.5	89.1	90.3
6 +	90.3	91.7	91.9	92.9	83.0	86.2	85.7	87.6
MARCH 1998								
TOTAL	94.1	95.1	95.1	96.0	88.1	89.7	88.8	90.2
1 PERSON	91.2	92.8	92.9	94.3	82.4	84.7	83.3	85.0
2 - 3	95.5	96.2	96.1	96.7	91.2	92.5	89.5	90.7
4 - 5	95.0	95.7	95.7	96.4	89.7	90.9	90.6	92.2
6 +	91.9	92.7	93.1	93.6	87.8	90.3	88.4	89.2
JULY 1998								
TOTAL	94.1	95.2	95.1	96.0	87.9	90.0	87.4	89.3
1 PERSON	91.1	92.7	92.6	93.9	82.4	85.7	79.2	82.0
2 - 3	95.5	96.4	96.4	97.2	89.8	91.7	89.3	91.5
4 - 5	94.8	95.7	95.3	96.1	91.3	92.5	88.5	90.1
6+	91.6	92.7	92.5	93.2	87.2	89.5	88.9	89.2
NOVEMBER 1000								
NOVEMBER 1998 TOTAL	94.2	95.2	95.2	96.0	87.7	89.4	88.9	90.4
1 PERSON	94.2	93.3	93.2	94.7	83.5	85.3	83.2	86.5
2 - 3	95.3	96.1	95.9	96.6	90.5	92.0	89.7	90.9
4 - 5	94.9	95.7	96.1	96.6	90.3 87.4	89.4	90.7	91.7
6+	91.8	93.3	92.5	93.9	88.7	89.9	88.0	89.7

TABLE 6.6 - PERCENTAGE OF HOUSEHOLDS WITH A TELEPHONE BY HOUSEHOLD SIZE

			RAC	CE			HISPA	ANIC
	TOT	AL	WHI	TE	BLA	CK	ORIG	IN
	Unit	Avail	Unit	Avail	Unit	Avail	Unit	Avail
1998 ANNUAL AVERAGE								
TOTAL	94.1	95.2	95.1	96.0	87.9	89.7	88.4	90.0
1 PERSON	91.4	92.9	92.9	94.3	82.8	85.2	81.9	84.5
2 - 3	95.4	96.2	96.1	96.8	90.5	92.1	89.5	91.0
4 - 5	94.9	95.7	95.7	96.4	89.5	90.9	89.9	91.3
6+	91.8	92.9	92.7	93.6	87.9	89.9	88.4	89.4
MARCH 1999								
TOTAL	94.0	94.9	95.1	95.8	87.3	89.2	89.2	90.2
1 PERSON	90.9	92.3	92.6	93.8	82.0	84.7	82.6	84.0
2 - 3	95.3	96.0	96.1	96.7	89.6	91.2	89.9	91.4
4 - 5	95.1	95.8	95.9	96.5	90.5	92.0	91.4	92.0
6+	92.1	93.2	93.6	94.3	84.0	86.9	89.2	89.2
JULY 1999								
TOTAL	94.4	95.3	95.4	96.1	88.2	90.1	90.7	91.8
1 PERSON	91.2	92.6	92.9	94.0	82.1	85.2	83.4	84.4
2 - 3	95.5	96.2	96.1	96.7	90.8	92.3	90.8	92.1
4 - 5	96.2	96.8	96.9	97.4	91.9	93.2	93.2	94.4
6+	92.3	93.2	93.7	94.6	85.7	87.5	91.4	91.9
NOVEMBER 1999								
TOTAL	94.1	94.9	95.0	95.8	87.7	89.5	89.7	90.8
1 PERSON	90.7	92.2	92.2	93.5	82.2	84.8	82.0	84.7
2 - 3	95.4	96.0	96.1	96.6	90.6	92.0	89.6	90.3
4 - 5	95.4	96.0	96.3	96.9	89.4	90.8	92.9	93.7
6+	92.2	93.8	93.0	94.2	87.9	91.1	90.3	91.3
4000 41111111 41/50405								
1999 ANNUAL AVERAGE TOTAL	94.2	95.0	95.2	95.9	87.7	89.6	89.9	90.9
1 PERSON	90.9	92.4	92.6	93.8	82.1	84.9	82.7	84.4
2 - 3	95.4	96.1	96.1	96.7	90.3	91.8	90.1	91.3
4 - 5	95.4 95.6	96.1	96.1	96.7	90.5	92.0	92.5	93.4
6+	92.2	93.4	93.4	94.4	85.9	88.5	90.3	90.8
MARCH 2000								
TOTAL	94.6	95.3	95.4	96.0	89.7	91.2	90.6	91.5
1 PERSON	92.2	93.5	93.4	94.5	85.6	88.0	86.7	88.4
2 - 3	95.5	96.1	96.1	96.6	91.3	92.6	90.2	91.4
4 - 5	95.6	96.1	96.4	96.8	91.6	92.5	92.3	92.8
6+	93.0	93.7	93.8	94.6	90.0	90.4	91.6	92.3

	RACE						HISPANIC	
	TOTA		WHIT		BLAC		ORIG	
	Unit	Avail	Unit	Avail	Unit	Avail	Unit	Avail
NOVEMBER 1983								
TOTAL HOUSEHOLDS	91.4	93.7	93.1	95.0	78.8	83.9	80.7	84.6
16-24 YRS OLD	76.6	84.1	80.2	86.2	49.9	68.2	64.9	71.9
25-54 YRS OLD	91.5	93.7	93.4	95.2	78.7	83.3	81.8	85.6
55-59 YRS OLD	95.0	96.1	96.1	97.0	86.3	88.5	89.3	89.3
60-64 YRS OLD	95.5	96.4	96.4	97.2	89.5	90.7	87.3	90.2
65-69 YRS OLD	95.5	96.2	96.5	97.0	87.2	89.0	90.7	90.7
70-99 YRS OLD	95.4	96.5	96.0	97.0	90.1	92.3	85.5	89.1
1984 ANNUAL AVERAGE								
TOTAL HOUSEHOLDS	91.6	93.7	93.2	94.9	79.8	84.5	80.9	84.3
16-24 YRS OLD	77.0	83.6	79.6	85.4	58.2	70.8	60.9	69.2
25-54 YRS OLD	91.7	93.7	93.4	95.1	79.6	84.1	83.1	85.7
55-59 YRS OLD	94.9	96.1	96.1	97.1	86.6	89.2	87.1	90.1
60-64 YRS OLD	94.9	96.0	96.0	97.0	86.6	88.8	87.1	89.1
65-69 YRS OLD	96.2	96.8	97.1	97.6	87.9	89.9	90.2	91.5
70-99 YRS OLD	95.3	96.5	96.0	97.1	88.2	90.9	84.4	87.6
1985 ANNUAL AVERAGE								
TOTAL HOUSEHOLDS	91.8	93.9	93.3	95.0	81.1	85.2	81.3	84.4
16-24 YRS OLD	77.9	83.8	80.3	85.8	60.0	69.4	64.8	70.8
25-54 YRS OLD	91.9	93.9	93.5	95.2	80.7	85.0	82.5	85.2
55-59 YRS OLD	94.9	96.0	95.8	96.8	87.8	90.0	87.4	89.2
60-64 YRS OLD	94.9	95.9	95.8	96.5	88.4	90.2	89.7	91.3
65-69 YRS OLD	95.9	96.8	96.8	97.5	88.2	90.9	89.1	91.7
70-99 YRS OLD	95.5	96.6	96.2	97.3	89.1	90.7	87.6	90.9
1986 ANNUAL AVERAGE								
TOTAL HOUSEHOLDS	92.3	94.1	93.7	95.2	81.6	85.9	81.4	84.1
16-24 YRS OLD	79.0	84.4	81.5	85.9	59.8	72.2	63.4	67.4
25-54 YRS OLD	92.2	94.0	93.8	95.3	81.1	85.2	82.9	85.5
55-59 YRS OLD 60-64 YRS OLD	95.2 95.4	96.3 96.2	96.1 96.2	97.0	88.0 88.9	91.3 90.4	87.6 89.1	90.4 90.3
65-69 YRS OLD	95.4 95.8	96.7	96.2 96.7	97.0 97.4	88.4	90.4	90.4	90.3
70-99 YRS OLD	96.0	97.0	96.5	97.4	91.3	92.9	87.5	89.8
1987 ANNUAL AVERAGE	00.4	24.0	00.0	05.4	04.0	05.0	00.0	05.4
TOTAL HOUSEHOLDS	92.4	94.2	93.8	95.4	81.8	85.9	83.0	85.4
16-24 YRS OLD 25-54 YRS OLD	78.9	84.4	81.4	86.1	61.8	72.3	65.2	70.8
55-59 YRS OLD	92.3	94.2	93.9	95.4	81.4	85.5	84.4	86.5 90.7
60-64 YRS OLD	95.2 95.7	96.2 96.4	96.4 96.6	97.2 97.3	87.0 88.0	89.6 90.2	89.1 90.9	90.7
65-69 YRS OLD	95.9	96.7	97.0	97.5	87.1	89.3	88.8	88.8
70-99 YRS OLD	96.0	97.0	96.5	97.5	91.9	93.0	91.6	93.1
4000 ANNUAL AVERAGE								
1988 ANNUAL AVERAGE TOTAL HOUSEHOLDS	92.7	94.5	94.1	95.6	83.0	86.8	82.1	85.1
16-24 YRS OLD	92.7 80.2	85.1	82.3	86.8	65.6	73.5	64.0	70.9
25-54 YRS OLD	92.6	94.4	94.1	95.6	82.2	86.3	83.5	86.1
55-59 YRS OLD	95.1	96.4	96.1	97.2	88.3	91.0	88.5	89.9
60-64 YRS OLD	95.3	96.2	96.3	97.0	87.6	89.9	87.3	90.0
65-69 YRS OLD	96.4	97.1	97.2	97.7	89.6	92.0	89.6	91.2
70-99 YRS OLD	96.2	97.5	96.7	97.9	92.3	93.9	92.2	94.3

	RACE						HISPANIC	
	TOTAL		WHITE		BLACK		ORIGIN	
	Unit	Avail	Unit	Avail	Unit	Avail	Unit	Avail
1989 ANNUAL AVERAGE								
TOTAL HOUSEHOLDS	93.1	94.9	94.5	95.9	83.2	87.1	83.0	86.0
16-24 YRS OLD	80.5	85.9	82.9	87.7	65.3	75.2	64.8	72.3
25-54 YRS OLD	92.7	94.6	94.3	95.8	82.2	86.4	83.6	86.5
55-59 YRS OLD	95.4	96.5	96.4	97.4	88.7	90.7	90.1	91.2
60-64 YRS OLD	95.7	96.7	96.6	97.3	89.2	91.6	89.8	90.0
65-69 YRS OLD	96.3	97.0	97.1	97.7	90.3	91.9	88.8	91.0
70-99 YRS OLD	96.4	97.4	97.1	97.9	91.1	92.6	89.8	92.0
1990 ANNUAL AVERAGE								
TOTAL HOUSEHOLDS	93.3	95.0	94.6	96.1	83.5	87.0	82.7	85.3
16-24 YRS OLD	81.2	86.5	83.6	88.2	66.4	75.3	67.8	73.5
25-54 YRS OLD	92.6	94.5	94.1	95.7	82.4	86.1	82.0	84.6
55-59 YRS OLD	95.4	96.4	96.5	97.4	87.3	89.6	89.9	90.7
60-64 YRS OLD	96.2	96.9	97.1	97.6	89.7	91.6	90.6	91.1
65-69 YRS OLD	96.3	97.1	97.0	97.8	90.7	91.7	90.7	92.5
70-99 YRS OLD	96.9	97.8	97.4	98.3	91.9	93.3	93.2	94.1
1991 ANNUAL AVERAGE								
TOTAL HOUSEHOLDS	93.4	95.1	94.8	96.2	83.5	87.2	84.1	86.7
16-24 YRS OLD	81.0	86.1	83.4	88.0	65.7	74.5	68.5	73.9
25-54 YRS OLD	92.7	94.6	94.3	95.8	82.3	86.3	84.1	86.7
55-59 YRS OLD	95.5	96.7	96.5	97.5	88.0	90.9	89.8	90.5
60-64 YRS OLD	95.9	96.9	96.9	97.6	88.5	90.8	88.3	90.4
65-69 YRS OLD	96.7	97.5	97.5	98.2	89.8	91.8	92.9	94.0
70-99 YRS OLD	97.3	98.1	97.8	98.6	92.8	93.5	92.1	94.0
1992 ANNUAL AVERAGE								
TOTAL HOUSEHOLDS	93.8	95.3	95.2	96.4	84.2	87.9	85.8	88.2
15-24 YRS OLD	82.0	87.4	85.0	89.6	64.2	74.1	72.8	80.4
25-54 YRS OLD 55-59 YRS OLD	93.1	94.8	94.6	95.9	82.9	87.0	85.5	87.7
60-64 YRS OLD	96.0 96.3	96.8 97.1	97.0 97.0	97.5 97.7	89.6 91.2	91.9 92.6	91.5 89.3	92.3 91.2
65-69 YRS OLD	96.5 96.6	97.1	97.0 97.5	98.0	89.8	92.0	92.0	91.2
70-99 YRS OLD	90.6 97.5	98.0	98.0	98.5	93.1	94.0	94.2	95.0
1993 ANNUAL AVERAGE	04.2	05.6	0E E	06.6	05.0	00.0	06.7	00.0
TOTAL HOUSEHOLDS 15-24 YRS OLD	94.2 83.3	95.6 87.3	95.5 85.7	96.6 89.2	85.2 70.1	88.3 77.3	86.7 71.8	88.8 76.3
25-54 YRS OLD	93.5	95.1	95.0	96.3	83.5	87.0	86.4	88.7
55-59 YRS OLD	95.5 95.9	96.8	96.7	90.5	90.0	92.2	91.3	92.1
60-64 YRS OLD	97.0	97.6	90.7 97.7	98.3	91.9	93.3	92.5	93.7
65-69 YRS OLD	97.0	97.6	97.5	98.1	92.8	93.5	92.9	93.9
70-99 YRS OLD	97.6	98.2	98.0	98.6	93.2	94.1	94.7	95.4
1994 ANNUAL AVERAGE								
TOTAL HOUSEHOLDS	93.8	95.4	95.1	96.4	85.7	89.4	86.0	88.3
15-24 YRS OLD	84.3	89.2	86.1	90.4	74.0	83.0	71.8	77.1
25-54 YRS OLD	93.3	95.0	94.7	96.0	84.8	88.7	86.1	88.4
55-59 YRS OLD	95.6	96.6	96.3	97.2	90.7	92.9	89.4	91.1
60-64 YRS OLD	96.3	97.2	97.1	97.9	90.1	91.9	91.8	92.4
65-69 YRS OLD	96.7	97.3	97.3	97.8	91.8	93.2	93.3	93.5
70-99 YRS OLD	96.7	97.6	97.2	98.1	91.7	93.1	92.3	93.7

	RACE					HISPANIC		
	TOTA		WHIT		BLAC		ORIG	
	Unit	Avail	Unit	Avail	Unit	Avail	Unit	Avail
1995 ANNUAL AVERAGE								
TOTAL HOUSEHOLDS	93.9	95.2	95.2	96.2	86.2	89.2	85.9	87.8
15-24 YRS OLD	84.6	88.5	87.0	90.2	73.2	80.6	74.8	78.0
25-54 YRS OLD	93.6	94.9	95.0	96.0	85.4	88.5	86.1	88.0
55-59 YRS OLD	95.7	96.4	96.2	96.8	92.5	93.9	88.6	90.0
60-64 YRS OLD	95.8	96.5	96.3	96.9	91.7	93.4	90.0	90.9
65-69 YRS OLD	96.4	96.8	96.9	97.4	92.2	93.1	91.2	92.6
70-99 YRS OLD	96.4	97.1	97.0	97.5	91.4	92.8	90.4	92.1
1996 ANNUAL AVERAGE								
TOTAL HOUSEHOLDS	93.9	95.0	94.9	95.8	87.3	89.8	86.4	88.0
15-24 YRS OLD	84.9	88.4	86.8	89.6	74.5	81.2	72.9	76.4
25-54 YRS OLD	93.5	94.8	94.6	95.6	86.6	89.4	87.1	88.8
55-59 YRS OLD	95.7	96.3	96.3	96.8	91.0	92.5	90.3	90.7
60-64 YRS OLD	95.7	96.2	96.3	96.8	92.0	93.0	88.2	88.8
65-69 YRS OLD	95.8	96.3	96.4	96.8	92.5	93.3	89.5	90.4
70-99 YRS OLD	96.5	97.0	96.8	97.3	93.5	94.3	90.9	92.3
MARCH 1997								
TOTAL HOUSEHOLDS	93.9	95.1	95.0	95.9	87.3	89.9	86.3	88.6
15-24 YRS OLD	85.0	89.0	86.2	89.8	77.3	83.9	72.9	77.8
25-54 YRS OLD	93.5	94.8	94.7	95.8	86.1	89.1	86.9	89.1
55-59 YRS OLD	95.6	96.2	96.7	97.2	89.9	91.7	89.5	93.8
60-64 YRS OLD 65-69 YRS OLD	96.6	97.0	97.1	97.4	93.2	93.7	92.6	92.6
70-99 YRS OLD	96.2 96.2	96.7 96.7	96.8 96.3	97.2 96.9	92.2 95.2	93.3 95.4	95.1 85.7	97.1 86.2
70-99 TK3 OLD	90.2	90.7	90.3	90.9	95.2	95.4	65.7	00.2
JULY 1997								
TOTAL HOUSEHOLDS	93.9	95.0	95.0	95.9	86.9	89.2	87.0	88.6
15-24 YRS OLD	84.1	87.8	86.1	89.6	72.2	78.0	76.2	80.4
25-54 YRS OLD 55-59 YRS OLD	93.8	94.9	94.9	95.8	86.6	89.1	87.3 92.1	88.8
60-64 YRS OLD	95.9 95.6	96.7 96.2	96.6 96.2	97.1 96.8	92.4 91.0	94.1 91.5	90.4	92.8 91.7
65-69 YRS OLD	95.7	96.1	96.4	96.8	91.5	92.3	84.1	84.8
70-99 YRS OLD	96.0	96.5	96.6	97.0	91.9	92.0	93.7	94.6
NOVEMBER 4007								
NOVEMBER 1997	02.0	05.0	05.0	05.0	06.6	90.4	06.0	00.6
TOTAL HOUSEHOLDS 15-24 YRS OLD	93.8 85.7	95.0 89.6	95.0 87.8	95.9 91.0	86.6 75.1	89.4 83.0	86.8 75.9	88.6 79.9
25-54 YRS OLD	93.4	94.6	94.6	95.6	86.3	88.9	75.9 87.2	88.9
55-59 YRS OLD	94.6	95.3	95.9	96.5	85.4	86.7	88.7	89.9
60-64 YRS OLD	95.9	96.4	96.5	96.9	92.0	93.0	88.7	89.2
65-69 YRS OLD	96.7	97.3	97.0	97.4	94.2	95.8	93.4	95.3
70-99 YRS OLD	96.4	97.0	96.8	97.3	91.9	93.6	91.5	93.2
1997 ANNUAL AVERAGE								
TOTAL HOUSEHOLDS	93.9	95.0	95.0	95.9	86.9	89.5	86.7	88.6
15-24 YRS OLD	84.9	88.8	86.7	90.1	74.9	81.6	75.0	79.4
25-54 YRS OLD	93.6	94.8	94.7	95.7	86.3	89.0	87.1	88.9
55-59 YRS OLD	95.4	96.1	96.4	96.9	89.2	90.8	90.1	92.2
60-64 YRS OLD	96.0	96.5	96.6	97.0	92.1	92.7	90.6	91.2
65-69 YRS OLD	96.2	96.7	96.7	97.1	92.6	93.8	90.9	92.4
70-99 YRS OLD	96.2	96.7	96.6	97.1	93.0	93.7	90.3	91.3

	RACE						HISPANIC	
	TOTA		WHIT		BLAC		ORIG	
	Unit	Avail	Unit	Avail	Unit	Avail	Unit	Avail
MARCH 1998								
TOTAL HOUSEHOLDS	94.1	95.1	95.1	96.0	88.1	89.7	88.8	90.2
15-24 YRS OLD	86.8	89.4	88.2	90.6	80.7	84.1	81.9	84.8
25-54 YRS OLD	93.8	94.8	94.8	95.7	87.2	89.0	88.8	90.0
55-59 YRS OLD	95.8	96.4	96.2	96.9	93.5	93.6	90.4	92.9
60-64 YRS OLD	95.7	96.3	96.5	97.1	90.9	92.0	90.6	92.7
65-69 YRS OLD	96.3	96.8	97.0	97.6	90.3	90.3	99.9	100.0
70-99 YRS OLD	96.2	96.8	96.6	97.1	93.8	94.9	90.6	91.3
JULY 1998								
TOTAL HOUSEHOLDS	94.1	95.2	95.1	96.0	87.9	90.0	87.4	89.3
15-24 YRS OLD	87.0	90.4	88.6	91.8	77.9	82.8	78.9	83.3
25-54 YRS OLD	93.7	94.9	94.7	95.7	87.4	89.7	87.5	89.3
55-59 YRS OLD	95.4	96.2	96.3	96.9	89.8	91.7	92.1	93.4
60-64 YRS OLD	95.8	96.3	96.5	96.9	92.8	93.5	90.8	92.5
65-69 YRS OLD	95.6	95.9	96.1	96.5	92.0	92.4	89.8	91.8
70-99 YRS OLD	96.4	96.8	96.8	97.1	92.7	93.6	89.9	89.9
NOVEMBER 1998								
TOTAL HOUSEHOLDS	94.2	95.2	95.2	96.0	87.7	89.4	88.9	90.4
15-24 YRS OLD	87.3	89.7	88.5	90.7	81.1	84.6	79.3	82.5
25-54 YRS OLD	93.9	95.0	95.0	95.9	87.0	88.9	89.1	90.5
55-59 YRS OLD	95.5	96.1	96.0	96.6	91.1	92.2	91.6	92.2
60-64 YRS OLD	95.8	96.4	96.4	97.0	91.8	92.9	92.1	92.6
65-69 YRS OLD	95.3	96.1	96.3	97.0	88.4	89.5	95.5	95.5
70-99 YRS OLD	96.3	96.9	96.6	97.2	92.7	93.0	92.6	94.6
1998 ANNUAL AVERAGE								
TOTAL HOUSEHOLDS	94.1	95.2	95.1	96.0	87.9	89.7	88.4	90.0
15-24 YRS OLD	87.0	89.8	88.4	91.0	79.9	83.8	80.0	83.5
25-54 YRS OLD	93.8	94.9	94.8	95.8	87.2	89.2	88.5	89.9
55-59 YRS OLD	95.6	96.2	96.2	96.8	91.5	92.5	91.4	92.8
60-64 YRS OLD	95.8	96.3	96.5	97.0	91.8	92.8	91.2	92.6
65-69 YRS OLD 70-99 YRS OLD	95.7 96.3	96.3 96.8	96.5 96.7	97.0 97.1	90.2 93.1	90.7 93.8	95.1 91.0	95.8 91.9
70-33 TKO OLD	90.5	30.0	30.7	37.1	90.1	93.0	31.0	31.3
MARCH 1999								
TOTAL HOUSEHOLDS	94.0	94.9	95.1	95.8	87.3	89.2	89.2	90.2
15-24 YRS OLD	86.3	88.7	88.5	90.3	74.8	80.5	81.3	84.6
25-54 YRS OLD	93.8	94.8	95.0	95.8	87.1	89.0	89.3	90.2
55-59 YRS OLD 60-64 YRS OLD	95.7 95.7	96.3 96.4	96.5 96.2	97.0 96.9	89.8 92.2	91.0 93.3	92.5 93.4	94.0 93.4
65-69 YRS OLD	95.7 95.4	96.0	96.2	96.7	92.2 89.4	91.0	93.4	93.4
70-99 YRS OLD	95.8	96.3	96.2	96.7	92.3	92.9	92.0	92.5
JULY 1999	04.4	05.3	OF 4	06.4	00.0	00.4	00.7	04.0
TOTAL HOUSEHOLDS 15-24 YRS OLD	94.4 87.5	95.3 90.2	95.4 89.2	96.1 91.4	88.2 80.2	90.1 84.6	90.7 82.6	91.8 84.3
25-54 YRS OLD	94.2	95.1	95.3	96.1	80.2 87.7	89.9	8∠.6 91.0	92.2
55-59 YRS OLD	94.2 95.6	96.0	95.3 96.1	96.5	91.8	91.9	91.6	92.2
60-64 YRS OLD	96.3	96.6	96.7	97.1	93.2	93.2	92.9	93.7
65-69 YRS OLD	96.3	96.7	97.2	97.5	89.9	91.1	95.7	97.6
70-99 YRS OLD	96.0	96.4	96.4	96.7	92.1	92.8	94.0	94.0

TABLE 6.7 - PERCENTAGE OF HOUSEHOLDS WITH A TELEPHONE BY HOUSEHOLDER'S AGE

	RACE						HISPANIC		
	TOT	AL	WHI	TE	BLA	CK	ORIG	IN	
	Unit	Avail	Unit	Avail	Unit	Avail	Unit	Avail	
NOVEMBER 1999									
TOTAL HOUSEHOLDS	94.1	94.9	95.0	95.8	87.7	89.5	89.7	90.8	
15-24 YRS OLD	85.5	87.8	87.0	88.9	77.6	81.8	79.0	80.5	
25-54 YRS OLD	94.0	94.9	95.0	95.9	87.7	89.6	90.3	91.4	
55-59 YRS OLD	95.9	96.5	96.7	97.1	89.8	91.5	95.1	96.3	
60-64 YRS OLD	95.1	95.7	96.2	96.5	87.4	89.5	90.4	91.3	
65-69 YRS OLD	95.9	96.1	96.4	96.7	90.8	91.3	93.5	93.5	
70-99 YRS OLD	95.7	96.2	96.1	96.6	92.1	92.6	91.3	92.8	
1999 ANNUAL AVERAGE									
TOTAL HOUSEHOLDS	94.2	95.0	95.2	95.9	87.7	89.6	89.9	90.9	
15-24 YRS OLD	86.4	88.9	88.2	90.2	77.5	82.3	81.0	83.1	
25-54 YRS OLD	94.0	94.9	95.1	95.9	87.5	89.5	90.2	91.3	
55-59 YRS OLD	95.7	96.3	96.4	96.9	90.5	91.5	93.1	94.3	
60-64 YRS OLD	95.7	96.2	96.4	96.8	90.9	92.0	92.2	92.8	
65-69 YRS OLD	95.9	96.3	96.6	97.0	90.0	91.1	94.1	94.8	
70-99 YRS OLD	95.8	96.3	96.2	96.7	92.2	92.8	92.4	93.1	
MARCH 2000									
TOTAL HOUSEHOLDS	94.6	95.3	95.4	96.0	89.7	91.2	90.6	91.5	
15-24 YRS OLD	88.3	90.2	89.1	91.1	84.4	86.2	82.6	84.4	
25-54 YRS OLD	94.3	95.2	95.2	95.9	89.2	90.9	90.9	91.8	
55-59 YRS OLD	96.1	96.6	96.5	97.0	92.7	93.1	88.1	89.2	
60-64 YRS OLD	96.2	96.5	96.9	97.1	92.1	92.9	93.6	94.5	
65-69 YRS OLD	96.2	96.4	96.7	96.9	92.7	93.7	97.4	97.4	
70-99 YRS OLD	96.1	96.6	96.5	96.9	92.4	93.2	93.9	95.2	

TABLE 6.8 - PERCENTAGE OF ADULTS WITH A TELEPHONE BY LABOR FORCE STATUS

			RAC	E			HISPA	NIC
	TOT	AL	WHI	TE	BLA	CK	ORIG	IN
	Unit	Avail	Unit	Avail	Unit	Avail	Unit	Avail
NOVEMBER 83								
TOTAL CNP	92.8	94.5	94.1	95.6	82.7	86.6	83.4	86.5
EMPLOYED	94.1	95.9	95.0	96.6	85.7	89.8	86.3	89.6
UNEMPLOYED	94.1 82.5	86.5		88.1	74.6	81.2	76.6	79.9
NOT IN LABOR FORCE			84.8			83.7		
NOT IN LABOR FORCE	92.1	93.4	93.8	94.9	80.8	03.7	80.4	83.0
1984 ANNUAL AVERAGE								
TOTAL CNP	92.8	94.5	94.1	95.5	82.9	86.7	83.0	85.6
EMPLOYED	94.0	95.7	95.0	96.4	85.9	89.8	85.7	88.3
UNEMPLOYED	81.7	85.3	84.0	87.0	74.7	80.2	74.0	77.4
NOT IN LABOR FORCE	92.1	93.5	93.8	95.0	80.7	83.9	80.3	82.8
NOT IN EXISON FORCE	02.1	00.0	00.0	00.0	00.7	00.0	00.0	02.0
1985 ANNUAL AVERAGE								
TOTAL CNP	93.0	94.6	94.2	95.6	84.1	87.4	83.5	85.8
EMPLOYED	94.2	95.8	95.0	96.5	87.3	90.4	85.1	87.5
UNEMPLOYED	82.3	85.8	84.2	87.3	76.3	81.1	73.8	76.9
NOT IN LABOR FORCE	92.2	93.6	93.8	94.9	81.5	84.5	82.6	84.6
1986 ANNUAL AVERAGE								
TOTAL CNP	93.4	94.8	94.6	95.8	84.6	88.1	83.3	85.4
EMPLOYED	94.7	96.1	95.5	96.6	87.7	91.1	85.3	87.4
UNEMPLOYED	82.3	86.0	84.5	87.6	74.8	80.7	75.3	78.2
NOT IN LABOR FORCE	92.6	93.9	94.1	95.1	82.3	85.4	81.4	83.4
1987 ANNUAL AVERAGE								
TOTAL CNP	93.5	94.9	94.7	95.9	84.7	88.1	84.5	86.4
EMPLOYED	94.6	96.1	95.4	96.7	87.9	91.0	86.3	88.3
UNEMPLOYED	82.7	86.1	85.3	88.2	74.0	79.3	77.0	79.6
NOT IN LABOR FORCE	92.7	93.9	94.2	95.2	82.2	85.5	82.5	84.1
	-							
1988 ANNUAL AVERAGE								
TOTAL CNP	93.8	95.2	94.9	96.1	85.6	88.7	83.6	86.1
EMPLOYED	94.9	96.2	95.6	96.8	88.5	91.5	85.4	87.7
UNEMPLOYED	83.3	86.8	85.9	88.9	75.4	80.5	76.7	80.3
NOT IN LABOR FORCE	92.8	94.2	94.3	95.5	83.1	86.0	81.5	84.0
1989 ANNUAL AVERAGE								
TOTAL CNP	94.1	95.5	95.3	96.4	85.8	89.0	84.7	87.0
EMPLOYED	95.2	96.5	96.0	97.1	88.8	91.7	86.6	89.0
UNEMPLOYED	83.9	87.1	86.2	88.8	77.0	82.5	75.1	78.6
NOT IN LABOR FORCE	93.1	94.4	94.7	95.7	82.8	85.9	82.6	84.6
1990 ANNUAL AVERAGE								
TOTAL CNP	94.2	95.5	95.3	96.5	86.1	88.8	84.5	86.6
EMPLOYED	94.2 95.3	96.6	95.3 96.0	96.5	89.4	91.8	86.3	88.4
UNEMPLOYED	95.3 85.0	88.0	90.0 87.9	90.4	75.3	80.0	77.0	80.4
NOT IN LABOR FORCE	93.0	94.3	94.6	95.6	83.2	85.8	82.4	84.1
INOT IN LABOR FURGE	ჟა.0	54.5	54.0	95.6	03.2	00.0	02.4	04. I

TABLE 6.8 - PERCENTAGE OF ADULTS WITH A TELEPHONE BY LABOR FORCE STATUS

TOTAL   Unit   Avail   Unit   Unit
1991 ANNUAL AVERAGE   70TAL CNP
TOTAL CNP         94.3         95.7         95.5         96.6         86.3         89.1         85.5         8           EMPLOYED         95.6         96.8         96.3         97.3         89.8         92.4         87.5         8           UNEMPLOYED         86.4         89.5         88.3         91.0         78.9         84.1         78.2         8           NOT IN LABOR FORCE         93.1         94.4         94.7         95.8         82.6         85.3         83.5         8           1992 ANNUAL AVERAGE         TOTAL CNP         94.7         95.9         95.8         96.8         86.9         89.8         87.8         8           EMPLOYED         95.8         97.0         96.5         97.5         90.1         92.8         89.5         9           UNEMPLOYED         98.1         90.3         90.0         91.8         81.2         85.0         83.4         8           1993 ANNUAL AVERAGE         95.0         96.1         96.0         97.0         87.5         90.0         88.2         8           EMPLOYED         96.1         96.9         97.0         87.5         90.0         88.2         8           1994 ANNUAL AVERAGE
TOTAL CNP         94.3         95.7         95.5         96.6         86.3         89.1         85.5         8           EMPLOYED         95.6         96.8         96.3         97.3         89.8         92.4         87.5         8           UNEMPLOYED         86.4         89.5         88.3         91.0         78.9         84.1         78.2         8           NOT IN LABOR FORCE         93.1         94.4         94.7         95.8         82.6         85.3         83.5         8           1992 ANNUAL AVERAGE         TOTAL CNP         94.7         95.9         95.8         96.8         86.9         89.8         87.8         8           EMPLOYED         95.8         97.0         96.5         97.5         90.1         92.8         89.5         9           UNEMPLOYED         98.1         90.3         90.0         91.8         81.2         85.0         83.4         8           1993 ANNUAL AVERAGE         95.0         96.1         96.0         97.0         87.5         90.0         88.2         8           EMPLOYED         96.1         96.9         97.0         87.5         90.0         88.2         8           1994 ANNUAL AVERAGE
EMPLOYED         95.6         96.8         96.3         97.3         89.8         92.4         87.5         8           NOT IN LABOR FORCE         93.1         94.4         94.7         95.8         82.6         85.3         83.5         8           1992 ANNUAL AVERAGE         70.7         95.8         96.8         86.9         89.8         87.8         8           EMPLOYED         95.8         97.0         96.5         97.5         90.1         92.8         89.5         89.6         89.5         89.6         89.7         99.0         88.2         88.5         89.7         99
UNEMPLOYED   86.4   89.5   88.3   91.0   78.9   84.1   78.2   8   83.5   83.5   8   83.5   8   82.6   85.3   83.5   8   83.5   8   8   82.6   85.3   83.5   8   8   8   8   8   8   8   8   8
NOT IN LABOR FORCE
1992 ANNUAL AVERAGE   70TAL CNP
TOTAL CNP         94.7         95.9         95.8         96.8         86.9         89.8         87.8         8           EMPLOYED         95.8         97.0         96.5         97.5         90.1         92.8         89.5         9           UNEMPLOYED         88.1         90.3         90.0         91.8         81.2         85.0         83.4         8           1993 ANNUAL AVERAGE         707.1         96.0         97.0         87.5         90.0         88.2         8           EMPLOYED         96.1         97.1         96.8         97.6         90.6         92.8         89.7         9           UNEMPLOYED         88.6         90.6         90.7         92.3         80.9         84.7         85.0         8           1994 ANNUAL AVERAGE         93.8         94.9         95.3         96.2         87.9         91.0         87.3         8           1994 ANNUAL AVERAGE         95.9         95.6         96.7         87.9         91.0         87.3         8           1995 ANNUAL AVERAGE         95.9         95.6         96.8         96.3         97.3         90.4         93.2         88.5         95.7         8           1995 ANNUAL
TOTAL CNP         94.7         95.9         95.8         96.8         86.9         89.8         87.8         8           EMPLOYED         95.8         97.0         96.5         97.5         90.1         92.8         89.5         9           UNEMPLOYED         88.1         90.3         90.0         91.8         81.2         85.0         83.4         8           1993 ANNUAL AVERAGE         707.1         96.0         97.0         87.5         90.0         88.2         8           EMPLOYED         96.1         97.1         96.8         97.6         90.6         92.8         89.7         9           UNEMPLOYED         88.6         90.6         90.7         92.3         80.9         84.7         85.0         8           1994 ANNUAL AVERAGE         93.8         94.9         95.3         96.2         87.9         91.0         87.3         8           1994 ANNUAL AVERAGE         95.9         95.6         96.7         87.9         91.0         87.3         8           1995 ANNUAL AVERAGE         95.9         95.6         96.8         96.3         97.3         90.4         93.2         88.5         95.7         8           1995 ANNUAL
EMPLOYED         95.8         97.0         96.5         97.5         90.1         92.8         89.5         9           UNEMPLOYED         88.1         90.3         90.0         91.8         81.2         85.0         83.4         8           NOT IN LABOR FORCE         93.6         94.8         95.2         96.1         83.6         86.5         85.8         8           1993 ANNUAL AVERAGE         95.0         96.1         96.0         97.0         87.5         90.0         88.2         8           EMPLOYED         96.1         97.1         96.8         97.6         90.6         92.8         89.7         9           UNEMPLOYED         88.6         90.6         90.7         92.3         80.9         84.7         85.0         8           1994 ANNUAL AVERAGE         93.8         94.9         95.3         96.2         87.9         91.0         87.3         8           EMPLOYED         95.6         96.8         96.3         97.3         90.4         93.2         88.5         9           UNEMPLOYED         87.8         90.8         89.8         92.2         81.1         86.1         8           1995 ANNUAL AVERAGE         95.9
NOT IN LABOR FORCE
NOT IN LABOR FORCE         93.6         94.8         95.2         96.1         83.6         86.5         85.8         8           1993 ANNUAL AVERAGE         TOTAL CNP         95.0         96.1         96.0         97.0         87.5         90.0         88.2         8           EMPLOYED         96.1         97.1         96.8         97.6         90.6         92.8         89.7         9           UNEMPLOYED         88.6         90.6         90.7         92.3         80.9         84.7         85.0         8           1994 ANNUAL AVERAGE         93.8         94.9         95.3         96.2         84.5         87.0         86.1         8           1994 ANNUAL AVERAGE         95.6         96.8         96.3         97.3         90.4         93.2         85.5         9           EMPLOYED         95.6         96.8         96.3         97.3         90.4         93.2         88.5         9           NOT IN LABOR FORCE         93.4         94.8         94.8         95.9         85.4         88.5         85.7         8           1995 ANNUAL AVERAGE         95.9         96.1         95.9         96.8         89.1         91.4         88.0         8
1993 ANNUAL AVERAGE   70TAL CNP   95.0   96.1   96.0   97.0   87.5   90.0   88.2   88   88   88   97.6   90.6   92.8   89.7   99   96.1   97.1   96.8   97.6   90.6   92.8   89.7   99   99.0   97.0   88.6   90.6   90.7   92.3   80.9   84.7   85.0   88   88   88   88   89.7   99   95.3   96.2   84.5   87.0   86.1   88   88   88   88   88   88   88
TOTAL CNP         95.0         96.1         96.0         97.0         87.5         90.0         88.2         8           EMPLOYED         96.1         97.1         96.8         97.6         90.6         92.8         89.7         9           UNEMPLOYED         88.6         90.6         90.7         92.3         80.9         84.7         85.0         8           NOT IN LABOR FORCE         93.8         94.9         95.3         96.2         84.5         87.0         86.1         8           1994 ANNUAL AVERAGE         94.5         95.9         95.6         96.7         87.9         91.0         87.3         8           EMPLOYED         95.6         96.8         96.3         97.3         90.4         93.2         88.5         9           NOT IN LABOR FORCE         93.4         94.8         94.8         95.9         85.4         88.5         85.7         8           1995 ANNUAL AVERAGE         95.0         96.1         95.9         96.8         89.1         91.4         88.0         8           EMPLOYED         95.8         96.7         96.5         97.2         91.2         93.2         88.9         9           UNEMPLOYED
EMPLOYED         96.1         97.1         96.8         97.6         90.6         92.8         89.7         9           UNEMPLOYED         88.6         90.6         90.7         92.3         80.9         84.7         85.0         8           NOT IN LABOR FORCE         93.8         94.9         95.3         96.2         84.5         87.0         86.1         8           1994 ANNUAL AVERAGE         94.5         95.9         95.6         96.7         87.9         91.0         87.3         8           EMPLOYED         95.6         96.8         96.3         97.3         90.4         93.2         88.5         9           UNEMPLOYED         87.8         90.8         89.8         92.2         81.1         86.7         84.1         8           1995 ANNUAL AVERAGE         95.0         96.1         95.9         96.8         89.1         91.4         88.0         8           EMPLOYED         95.8         96.7         96.5         97.2         91.2         93.2         88.9         9           UNEMPLOYED         88.8         91.7         90.8         93.1         82.3         87.4         84.4         8           NOT IN LABOR FORCE
UNEMPLOYED       88.6       90.6       90.7       92.3       80.9       84.7       85.0       8         NOT IN LABOR FORCE       93.8       94.9       95.3       96.2       84.5       87.0       86.1       8         1994 ANNUAL AVERAGE       94.5       95.9       95.6       96.7       87.9       91.0       87.3       8         EMPLOYED       95.6       96.8       96.3       97.3       90.4       93.2       88.5       9         UNEMPLOYED       87.8       90.8       89.8       92.2       81.1       86.7       84.1       8         NOT IN LABOR FORCE       93.4       94.8       95.9       96.8       89.1       91.4       88.0       8         1995 ANNUAL AVERAGE       95.8       96.7       96.5       97.2       91.2       93.2       88.9       9         UNEMPLOYED       88.8       91.7       90.8       93.1       82.3       87.4       84.4       8         NOT IN LABOR FORCE       93.4       94.4       94.8       95.7       84.9       87.3       86.0       8         1996 ANNUAL AVERAGE       94.9       95.8       95.6       96.4       89.7       91.8       88
NOT IN LABOR FORCE       93.8       94.9       95.3       96.2       84.5       87.0       86.1       8         1994 ANNUAL AVERAGE       TOTAL CNP       94.5       95.9       95.6       96.7       87.9       91.0       87.3       8         EMPLOYED       95.6       96.8       96.3       97.3       90.4       93.2       88.5       9         UNEMPLOYED       87.8       90.8       89.8       92.2       81.1       86.7       84.1       8         1995 ANNUAL AVERAGE       93.4       94.8       94.8       95.9       96.8       89.1       91.4       88.0       8         EMPLOYED       95.8       96.7       96.5       97.2       91.2       93.2       88.9       9         UNEMPLOYED       88.8       91.7       90.8       93.1       82.3       87.4       84.4       8         NOT IN LABOR FORCE       93.4       94.4       94.8       95.7       84.9       87.3       86.0       8         1996 ANNUAL AVERAGE       94.9       95.8       95.6       96.4       89.7       91.8       88.4       8
1994 ANNUAL AVERAGE   70TAL CNP   94.5   95.9   95.6   96.7   87.9   91.0   87.3   8   8   8   96.3   97.3   90.4   93.2   88.5   9   95.6   96.8   96.3   97.3   90.4   93.2   88.5   9   95.6   96.8   96.3   97.3   90.4   93.2   88.5   9   96.7   96.7   96.8   95.9   85.4   88.5   85.7   8   99.5   85.4   88.5   85.7   8   99.5   96.8   89.1   91.4   88.0   8   8   8   91.7   96.5   97.2   91.2   93.2   88.9   9   9   96.8   96.7   96.5   97.2   91.2   93.2   88.9   9   9   9   9   9   9   9   9   9
TOTAL CNP         94.5         95.9         95.6         96.7         87.9         91.0         87.3         8           EMPLOYED         95.6         96.8         96.3         97.3         90.4         93.2         88.5         9           UNEMPLOYED         87.8         90.8         89.8         92.2         81.1         86.7         84.1         8           1995 ANNUAL AVERAGE         93.4         94.8         95.9         96.8         89.1         91.4         88.0         8           EMPLOYED         95.8         96.7         96.5         97.2         91.2         93.2         88.9         9           UNEMPLOYED         88.8         91.7         90.8         93.1         82.3         87.4         84.4         8           NOT IN LABOR FORCE         93.4         94.4         94.8         95.7         84.9         87.3         86.0         8           1996 ANNUAL AVERAGE         94.9         95.8         95.6         96.4         89.7         91.8         88.4         8
TOTAL CNP         94.5         95.9         95.6         96.7         87.9         91.0         87.3         8           EMPLOYED         95.6         96.8         96.3         97.3         90.4         93.2         88.5         9           UNEMPLOYED         87.8         90.8         89.8         92.2         81.1         86.7         84.1         8           1995 ANNUAL AVERAGE         93.4         94.8         95.9         96.8         89.1         91.4         88.0         8           EMPLOYED         95.8         96.7         96.5         97.2         91.2         93.2         88.9         9           UNEMPLOYED         88.8         91.7         90.8         93.1         82.3         87.4         84.4         8           NOT IN LABOR FORCE         93.4         94.4         94.8         95.7         84.9         87.3         86.0         8           1996 ANNUAL AVERAGE         94.9         95.8         95.6         96.4         89.7         91.8         88.4         8
EMPLOYED         95.6         96.8         96.3         97.3         90.4         93.2         88.5         9           UNEMPLOYED         87.8         90.8         89.8         92.2         81.1         86.7         84.1         8           NOT IN LABOR FORCE         93.4         94.8         94.8         95.9         85.4         88.5         85.7         8           1995 ANNUAL AVERAGE           TOTAL CNP         95.0         96.1         95.9         96.8         89.1         91.4         88.0         8           EMPLOYED         95.8         96.7         96.5         97.2         91.2         93.2         88.9         9           UNEMPLOYED         88.8         91.7         90.8         93.1         82.3         87.4         84.4         8           NOT IN LABOR FORCE         93.4         94.4         94.8         95.7         84.9         87.3         86.0         8           1996 ANNUAL AVERAGE         94.9         95.8         95.6         96.4         89.7         91.8         88.4         8
UNEMPLOYED       87.8       90.8       89.8       92.2       81.1       86.7       84.1       8         NOT IN LABOR FORCE       93.4       94.8       94.8       95.9       85.4       88.5       85.7       8         1995 ANNUAL AVERAGE       95.0       96.1       95.9       96.8       89.1       91.4       88.0       8         EMPLOYED       95.8       96.7       96.5       97.2       91.2       93.2       88.9       9         UNEMPLOYED       88.8       91.7       90.8       93.1       82.3       87.4       84.4       8         NOT IN LABOR FORCE       93.4       94.4       94.8       95.7       84.9       87.3       86.0       8         1996 ANNUAL AVERAGE       94.9       95.8       95.6       96.4       89.7       91.8       88.4       8
NOT IN LABOR FORCE       93.4       94.8       94.8       95.9       85.4       88.5       85.7       8         1995 ANNUAL AVERAGE         TOTAL CNP       95.0       96.1       95.9       96.8       89.1       91.4       88.0       8         EMPLOYED       95.8       96.7       96.5       97.2       91.2       93.2       88.9       9         UNEMPLOYED       88.8       91.7       90.8       93.1       82.3       87.4       84.4       8         NOT IN LABOR FORCE       93.4       94.4       94.8       95.7       84.9       87.3       86.0       8         1996 ANNUAL AVERAGE       94.9       95.8       95.6       96.4       89.7       91.8       88.4       8
TOTAL CNP         95.0         96.1         95.9         96.8         89.1         91.4         88.0         8           EMPLOYED         95.8         96.7         96.5         97.2         91.2         93.2         88.9         9           UNEMPLOYED         88.8         91.7         90.8         93.1         82.3         87.4         84.4         8           NOT IN LABOR FORCE         93.4         94.4         94.8         95.7         84.9         87.3         86.0         8           1996 ANNUAL AVERAGE         94.9         95.8         95.6         96.4         89.7         91.8         88.4         8
TOTAL CNP         95.0         96.1         95.9         96.8         89.1         91.4         88.0         8           EMPLOYED         95.8         96.7         96.5         97.2         91.2         93.2         88.9         9           UNEMPLOYED         88.8         91.7         90.8         93.1         82.3         87.4         84.4         8           NOT IN LABOR FORCE         93.4         94.4         94.8         95.7         84.9         87.3         86.0         8           1996 ANNUAL AVERAGE         94.9         95.8         95.6         96.4         89.7         91.8         88.4         8
EMPLOYED       95.8       96.7       96.5       97.2       91.2       93.2       88.9       9         UNEMPLOYED       88.8       91.7       90.8       93.1       82.3       87.4       84.4       8         NOT IN LABOR FORCE       93.4       94.4       94.8       95.7       84.9       87.3       86.0       8         1996 ANNUAL AVERAGE       94.9       95.8       95.6       96.4       89.7       91.8       88.4       8
UNEMPLOYED       88.8       91.7       90.8       93.1       82.3       87.4       84.4       8         NOT IN LABOR FORCE       93.4       94.4       94.8       95.7       84.9       87.3       86.0       8         1996 ANNUAL AVERAGE       94.9       95.8       95.6       96.4       89.7       91.8       88.4       8
NOT IN LABOR FORCE       93.4       94.4       94.8       95.7       84.9       87.3       86.0       8         1996 ANNUAL AVERAGE       94.9       95.8       95.6       96.4       89.7       91.8       88.4       8
<b>TOTAL CNP</b> 94.9 95.8 95.6 96.4 89.7 91.8 88.4 8
<b>TOTAL CNP</b> 94.9 95.8 95.6 96.4 89.7 91.8 88.4 8
<b>EMPLOYED</b>
UNEMPLOYED         88.8         91.1         90.1         91.9         85.0         89.5         84.6         8
NOT IN LABOR FORCE         93.4         94.4         94.5         95.3         86.4         88.8         85.6         8
MARCH 97
<b>TOTAL CNP</b> 94.8 95.8 95.7 96.5 89.1 91.4 88.5 9
<b>EMPLOYED</b> 95.5 96.4 96.2 96.9 90.6 92.5 89.5 9
<b>UNEMPLOYED</b> 88.2 91.1 89.9 91.7 82.8 89.3 84.3 8
NOT IN LABOR FORCE         93.4         94.5         94.6         95.5         86.9         88.8         86.0         8
JULY 97
TOTAL CNP 95.1 95.9 95.8 96.5 89.9 91.7 88.6 9
EMPLOYED 95.8 96.6 96.4 97.0 91.9 93.3 89.7 9
UNEMPLOYED 88.3 90.7 90.1 92.1 82.7 86.5 80.7 8
NOT IN LABOR FORCE 93.4 94.3 94.8 95.5 86.2 88.2 87.0 8

TABLE 6.8 - PERCENTAGE OF ADULTS WITH A TELEPHONE BY LABOR FORCE STATUS

			RAC	Œ			HISPA	NIC
	TOT	AL	WHI	TE	BLA	CK	ORIG	IN
	Unit	Avail	Unit	Avail	Unit	Avail	Unit	Avail
NOVEMBER 97								
TOTAL CNP	94.8	95.8	95.6	96.4	88.9	91.3	88.7	90.3
EMPLOYED	95.4	96.4	96.1	96.9	90.7	92.8	89.4	91.0
UNEMPLOYED	86.8	89.5	89.1	90.4	79.1	85.6	82.2	83.5
NOT IN LABOR FORCE	93.7	94.5	94.9	95.6	86.2	88.3	87.8	89.2
	00	0	0	00.0	00.2	33.3	0.10	00.2
1997 ANNUAL AVERAGE								
TOTAL CNP	94.9	95.8	95.7	96.5	89.3	91.5	88.6	90.2
EMPLOYED	95.6	96.5	96.2	96.9	91.1	92.9	89.5	91.1
UNEMPLOYED	87.8	90.4	89.7	91.4	81.5	87.1	82.4	84.3
NOT IN LABOR FORCE	93.5	94.4	94.8	95.5	86.4	88.4	86.9	88.4
MARCH 98								
TOTAL CNP	95.1	95.9	95.7	96.5	90.5	91.8	90.1	91.4
EMPLOYED	95.7	96.4	96.2	96.8	92.0	93.2	90.6	91.9
UNEMPLOYED	88.3	90.5	90.6	92.6	80.9	83.9	84.8	88.2
NOT IN LABOR FORCE	94.0	94.7	95.0	95.6	88.4	89.5	89.7	90.6
JULY 1998								
TOTAL CNP	95.1	96.0	95.7	96.5	90.9	92.5	89.4	91.0
EMPLOYED	95.6	96.5	96.0	96.8	92.3	93.8	90.0	91.4
UNEMPLOYED	90.7	92.5	92.4	93.9	86.0	88.6	85.9	88.9
NOT IN LABOR FORCE	94.1	94.9	95.1	95.8	87.8	89.6	88.1	89.8
NOVEMBER 1998								
TOTAL CNP	95.0	95.9	95.8	96.5	89.9	91.3	90.1	91.5
EMPLOYED	95.6	96.4	96.2	96.9	91.4	92.8	90.6	92.1
UNEMPLOYED	89.0	91.1	91.4	93.1	81.8	84.3	85.4	88.7
NOT IN LABOR FORCE	93.7	94.5	94.7	95.4	87.1	88.2	89.3	90.2
1998 ANNUAL AVERAGE								
TOTAL CNP	95.1	95.9	95.7	96.5	90.4	91.9	89.9	91.3
EMPLOYED	95.6	96.4	96.1	96.8	91.9	93.3	90.4	91.8
UNEMPLOYED	89.3	91.4	91.5	93.2	82.9	85.6	85.4	88.6
NOT IN LABOR FORCE	93.9	94.7	94.9	95.6	87.8	89.1	89.0	90.2
MARCH 1999								
TOTAL CNP	95.0	95.8	95.8	96.4	89.7	91.3	90.8	91.6
EMPLOYED	95.7	96.4	96.2	96.8	91.2	92.7	91.2	92.0
UNEMPLOYED	89.1	90.6	91.3	92.5	81.9	83.9	90.4	91.2
NOT IN LABOR FORCE	93.8	94.5	94.9	95.5	87.0	88.7	89.7	90.4
JULY 1999								
TOTAL CNP	95.4	96.1	96.2	96.7	90.5	92.0	92.0	93.0
EMPLOYED	96.0	96.7	96.5	97.1	92.3	93.8	92.5	93.4
UNEMPLOYED	89.6	91.2	92.7	94.0	81.3	83.6	88.9	90.2
NOT IN LABOR FORCE	94.2	94.8	95.3	95.8	87.7	88.7	91.0	92.1

TABLE 6.8 - PERCENTAGE OF ADULTS WITH A TELEPHONE BY LABOR FORCE STATUS

			RA	CE			HISP	ANIC
	TOT	AL	WH	ITE	BLA	CK	ORIG	IN
	Unit	Avail	Unit	Avail	Unit	Avail	Unit	Avail
NOVEMBER 99								
TOTAL CNP	95.1	95.8	95.8	96.4	90.8	92.2	90.8	91.7
EMPLOYED	95.6	96.2	96.1	96.7	91.8	93.2	90.9	91.7
UNEMPLOYED	90.0	91.8	90.9	92.6	86.5	88.8	88.1	89.3
NOT IN LABOR FORCE	94.2	94.9	95.1	95.7	88.4	89.8	91.3	92.2
1999 ANNUAL AVERAGE								
TOTAL CNP	95.2	95.9	95.9	96.5	90.3	91.8	91.2	92.1
EMPLOYED	95.8	96.4	96.3	96.9	91.8	93.2	91.5	92.4
UNEMPLOYED	89.6	91.2	91.6	93.0	83.2	85.4	89.1	90.2
NOT IN LABOR FORCE	94.1	94.7	95.1	95.7	87.7	89.1	90.7	91.6
MARCH 2000								
TOTAL CNP	95.2	95.9	95.9	96.4	91.2	92.3	91.8	92.5
EMPLOYED	95.8	96.4	96.2	96.8	92.8	94.0	91.8	92.5
UNEMPLOYED	89.9	91.3	91.2	92.4	85.6	88.2	89.6	91.8
NOT IN LABOR FORCE	94.6	95.2	95.5	96.0	88.9	89.9	92.1	92.6

TABLE 6.9 - PERCENTAGE OF HOUSEHOLDS WITH TELEPHONE SERVICE IN MARCH

Total Household Income								
in March 1984 Dollars *	1984	1985	1986	1987	1988	1989	1990	1991
			ALAB	BAMA				
\$9,999 or less	77.4%	77.8%	76.7%	72.8%	75.8%	81.4%	79.6%	81.8%
\$10,000 - \$19,999	91.2%	85.1%	89.9%	91.3%	89.1%	88.9%	85.0%	89.0%
\$20,000 - \$29,999	91.0%	96.6%	96.2%	92.2%	94.1%	97.6%	94.9%	95.5%
\$30,000 - \$39,999	100.0%	99.2%	100.0%	97.0%	100.0%	98.6%	98.6%	96.9%
\$40,000 or more	98.3%	100.0%	99.4%	99.1%	99.0%	100.0%	99.1%	98.3%
All Households	89.0%	88.5%	89.3%	87.4%	88.6%	90.8%	88.6%	90.2%
,	00.070	00.070			00.070	00.070	00.070	00.270
			ALA	SKA				
\$9,999 or less	61.5%	69.3%	62.8%	73.5%	69.8%	59.9%	71.7%	66.1%
\$10,000 - \$19,999	80.2%	83.6%	74.2%	74.0%	78.8%	76.2%	83.3%	84.4%
\$20,000 - \$29,999	90.9%	90.7%	93.2%	88.1%	89.8%	86.5%	91.1%	90.9%
\$30,000 - \$39,999	92.3%	95.3%	94.5%	97.8%	91.4%	93.3%	96.4%	96.1%
\$40,000 or more	96.0%	95.7%	96.7%	99.7%	98.1%	96.8%	98.5%	98.7%
All Households	85.9%	89.4%	88.5%	88.5%	87.5%	84.2%	89.9%	89.7%
			ARIZ	ONA				
\$9,999 or less	73.6%	69.4%	82.9%	76.6%	80.4%	73.6%	74.6%	83.5%
\$9,999 or less \$10,000 - \$19,999	91.7%	90.0%	84.2%	83.5%	85.2%	87.9%	91.5%	93.0%
\$20,000 - \$29,999	94.1%	88.9%	94.5%	92.3%	92.5%	95.7%	92.6%	94.2%
\$30,000 - \$39,999 \$40,000 or more	97.3% 99.6%	92.5% 97.7%	97.2% 95.4%	93.5% 97.0%	98.9% 97.3%	98.1% 98.4%	98.2% 99.5%	99.0% 100.0%
All Households	99.6%	97.7% 86.6%	90.3%	97.0% 88.4%	97.3%	90.4%	99.5%	93.5%
All Households	90.0 %	00.076	90.376	00.470	90.7 %	90.076	91.270	93.576
			ARKA	NSAS				
\$9,999 or less	78.3%	74.4%	77.0%	74.9%	69.6%	72.3%	75.6%	77.4%
\$10,000 - \$19,999	85.7%	88.9%	81.6%	85.0%	81.8%	80.4%	91.4%	87.3%
\$20,000 - \$29,999	95.1%	91.5%	94.9%	98.6%	94.3%	92.0%	91.9%	93.0%
\$30,000 - \$39,999	96.5%	91.7%	97.2%	95.5%	99.0%	100.0%	98.3%	100.0%
\$40,000 or more	98.4%	100.0%	96.8%	97.6%	93.7%	98.9%	96.5%	97.6%
All Households	87.2%	85.7%	85.9%	87.1%	83.8%	84.3%	88.3%	88.1%
			CALIFO	ORNIA				
\$9,999 or less	82.9%	80.3%	82.3%	84.5%	86.9%	85.9%	84.3%	87.5%
\$10,000 - \$19,999	90.5%	90.6%	92.3%	91.1%	93.6%	94.7%	93.9%	92.9%
\$20,000 - \$29,999	95.5%	95.4%	93.6%	95.8%	95.4%	94.7 %	96.7%	96.3%
\$30,000 - \$39,999	97.7%	96.6%	97.3%	98.1%	97.2%	98.5%	97.7%	98.6%
\$40,000 or more	98.1%	99.1%	99.0%	99.1%	98.5%	99.2%	98.2%	99.1%
All Households	92.6%	92.6%	93.3%	94.1%	94.7%	95.0%	94.7%	95.1%
7 III T TOGOGNOIGO	02.070	02.070	00.070	01.170	0 1.1 70	00.070	0 1.1 70	00.170
			COLO	RADO				
\$9,999 or less	86.9%	93.0%	85.9%	85.2%	82.8%	90.0%	86.1%	80.3%
\$10,000 - \$19,999	90.4%	93.1%	94.2%	90.4%	93.9%	96.6%	97.1%	93.0%
\$20,000 - \$29,999	97.8%	98.0%	96.3%	95.1%	98.4%	97.5%	95.1%	98.9%
\$30,000 - \$39,999	98.6%	99.3%	98.4%	97.0%	100.0%	100.0%	99.1%	99.0%
\$40,000 or more	99.6%	97.6%	97.6%	97.5%	100.0%	99.1%	99.0%	100.0%
All Households	94.6%	96.2%	94.8%	93.0%	94.9%	96.2%	94.8%	94.0%
			CONNE	CTICUT				
\$9,999 or less	80.5%	71.4%	91.7%	92.5%	91.4%	86.9%	88.6%	85.6%
\$10,000 - \$19,999	93.5%	94.8%	97.2%	95.6%	91.4%	98.0%	95.8%	98.2%
\$20,000 - \$29,999	97.0%	99.0%	97.6%	97.8%	96.0%	98.3%	100.0%	98.2%
\$30,000 - \$39,999	97.0%	100.0%	98.6%	100.0%	100.0%	96.3% 100.0%	97.7%	100.0%
						99.4%	97.7% 99.3%	100.0%
\$40,000 or more All Households	99.3% 94.7%	99.4% 94.1%	100.0% 97.6%	100.0% 97.7%	99.5% 96.0%	99.4% 97.4%	99.3% 97.3%	97.2%
All Households	34.170	34.170	31.0%	31.170	30.070	31.470	31.370	31.∠70

<sup>\*</sup> Current dollar equivalents are at the end of Table 6.9

TABLE 6.9 - PERCENTAGE OF HOUSEHOLDS WITH TELEPHONE SERVICE IN MARCH

Total Household Income								
in March 1984 Dollars *	1992	1993	1994	1995	1996	1997	1998	1999
			ALAE	BAMA				
\$9,999 or less	79.1%	85.2%	83.1%	79.9%	81.9%	78.0%	83.6%	79.5%
\$10,000 - \$19,999	93.2%	93.4%	92.7%	95.6%	95.6%	92.5%	94.7%	90.4%
\$20,000 - \$29,999	95.0%	96.3%	94.1%	96.1%	97.3%	95.7%	97.2%	96.6%
\$30,000 - \$39,999	99.0%	95.5%	96.1%	100.0%	92.9%	100.0%	98.2%	98.3%
\$40,000 or more	97.6%	99.1%	94.4%	98.7%	97.2%	97.5%	99.1%	100.0%
All Households	90.5%	92.7%	90.8%	92.5%	91.8%	91.3%	93.6%	92.0%
7 7 10 000 110 100	00.070	02 /0			01.070	01.070	00.070	02.070
			ALA	SKA				
\$9,999 or less	81.5%	63.8%	72.0%	76.1%	82.9%	74.1%	79.7%	86.8%
\$10,000 - \$19,999	83.9%	88.4%	82.2%	95.0%	95.0%	91.5%	89.8%	88.2%
\$20,000 - \$29,999	90.8%	90.5%	94.9%	95.0%	96.7%	94.9%	96.7%	95.7%
\$30,000 - \$39,999	94.3%	91.9%	100.0%	94.9%	100.0%	100.0%	96.3%	99.0%
\$40,000 or more	97.2%	99.1%	98.9%	99.7%	96.3%	99.1%	95.9%	98.7%
All Households	90.9%	90.0%	91.6%	94.0%	95.4%	94.3%	92.8%	94.8%
			ARIZ	ONA				
\$9,999 or less	84.2%	79.3%	87.5%	81.9%	86.9%	82.4%	79.5%	79.1%
\$10,000 - \$19,999	90.7%	94.6%	91.9%	91.3%	88.4%	86.8%	92.0%	90.2%
\$20,000 - \$29,999	97.0%	98.2%	94.3%	94.3%	98.0%	96.4%	95.0%	94.8%
\$30,000 - \$39,999	97.7%	97.2%	96.5%	98.7%	99.1%	95.2%	95.6%	94.0%
\$40,000 or more	99.1%	98.9%	100.0%	96.9%	98.1%	95.7%	97.9%	98.8%
All Households	93.6%	93.3%	93.7%	92.0%	93.0%	90.3%	91.5%	91.7%
			ARKA	NSAS				
£0.000 as less	7F 70/	00.00/	04.70/	00.00/	70.40/	70.00/	77.00/	77 70/
\$9,999 or less \$10,000 - \$19,999	75.7% 88.0%	80.2% 86.0%	81.7%	80.8% 88.5%	72.4% 86.9%	78.8%	77.2% 83.8%	77.7%
			89.7%			87.7%		87.7%
\$20,000 - \$29,999 \$30,000 - \$39,999	91.4%	94.1%	95.5%	94.0%	90.7%	94.2%	92.9%	94.7%
φου,σου φου,σου	97.9%	97.6%	97.0%	96.3%	96.7%	96.7%	96.7%	96.6%
\$40,000 or more All Households	97.1%	98.8% 88.7%	98.1%	97.1% 89.3%	97.8%	98.7%	98.9% 86.4%	100.0% 88.8%
All Households	87.2%	00.7 /0	90.1%	09.376	86.1%	88.7%	00.47	00.0 /0
			CALIF	ORNIA				
\$9,999 or less	85.9%	87.7%	89.0%	87.7%	87.0%	87.7%	89.4%	89.2%
\$10,000 - \$19,999	94.3%	94.1%	93.0%	95.0%	94.1%	91.6%	95.4%	92.6%
\$20,000 - \$29,999	96.6%	96.1%	95.6%	95.1%	97.0%	96.0%	95.0%	96.0%
\$30,000 - \$39,999	98.6%	98.4%	97.3%	97.9%	97.2%	97.3%	96.3%	97.1%
\$40,000 or more	98.8%	99.3%	98.9%	99.1%	98.3%	97.8%	97.4%	97.8%
All Households	95.0%	95.2%	94.8%	95.0%	94.6%	94.0%	94.9%	94.6%
			COLO	RADO				
\$9,999 or less	86.9%	90.7%	91.6%	86.0%	87.4%	88.0%	81.1%	89.5%
\$10,000 - \$19,999	94.5%	95.5%	94.7%	96.9%	94.7%	96.9%	96.0%	92.2%
\$20,000 - \$29,999	96.0%	97.5%	95.8%	99.2%	99.0%	97.9%	97.0%	95.9%
\$30,000 - \$39,999	100.0%	100.0%	98.3%	99.3%	99.1%	99.1%	93.7%	95.6%
\$40,000 or more	100.0%	99.3%	97.8%	98.2%	98.5%	98.8%	97.7%	99.3%
All Households	95.4%	96.5%	95.6%	96.3%	96.2%	96.5%	94.2%	95.4%
			CONNE					
\$9,999 or less	85.5%	89.1%	88.7%	87.3%	96.6%	85.9%	74.2%	80.9%
\$10,000 - \$19,999	95.7%	97.0%	91.3%	95.9%	96.9%	95.2%	96.9%	98.4%
\$20,000 - \$29,999	100.0%	98.2%	99.3%	100.0%	99.3%	98.5%	95.5%	99.4%
\$30,000 - \$39,999	98.9%	100.0%	98.7%	100.0%	98.6%	100.0%	95.0%	98.3%
\$40,000 or more	99.5%	100.0%	100.0%	98.9%	99.4%	98.3%	97.9%	98.7%
All Households	97.1%	97.5%	96.2%	96.3%	98.3%	95.6%	92.7%	95.3%

<sup>\*</sup> Current dollar equivalents are at the end of Table 6.9

TABLE 6.9 - PERCENTAGE OF HOUSEHOLDS WITH TELEPHONE SERVICE IN MARCH

Total Household Income								
in March 1984 Dollars *	1984	1985	1986	1987	1988	1989	1990	1991
			DELA	WARE				
\$9,999 or less	87.3%	89.6%	87.2%	90.3%	95.0%	86.6%	89.0%	94.4%
\$10,000 - \$19,999	92.1%	94.8%	93.6%	96.3%	92.6%	93.8%	92.8%	96.6%
\$20,000 - \$29,999	98.4%	98.3%	98.1%	97.9%	97.4%	96.9%	96.7%	96.2%
\$30,000 - \$39,999	98.4%	98.1%	100.0%	100.0%	100.0%	98.9%	100.0%	98.3%
\$40,000 or more	99.5%	100.0%	98.8%	99.4%	100.0%	99.2%	99.1%	98.5%
All Households	95.5%	96.3%	95.2%	96.6%	97.1%	95.3%	95.8%	96.8%
			DISTRICT OF	- COLUMBIA				
\$9,999 or less	92.5%	84.8%	81.7%	81.5%	81.8%	89.5%	84.8%	87.3%
\$10,000 - \$19,999	94.6%	91.5%	91.8%	88.6%	91.5%	95.0%	91.4%	87.7%
\$20,000 - \$29,999	97.2%	93.9%	95.4%	94.0%	96.8%	98.5%	97.4%	95.2%
\$30,000 - \$39,999	98.6%	99.0%	97.4%	93.0%	98.7%	100.0%	96.5%	97.4%
\$40,000 or more	98.7%	97.5%	98.3%	99.2%	96.9%	97.0%	99.4%	98.4%
All Households	95.9%	92.0%	91.9%	91.4%	92.9%	95.6%	93.2%	92.4%
			FLO	RIDA				
\$9,999 or less	80.2%	77.0%	74.7%	80.2%	82.4%	83.2%	83.6%	84.2%
\$10,000 - \$19,999	87.9%	87.6%	88.2%	89.0%	91.6%	88.0%	91.4%	91.4%
\$20,000 - \$29,999	94.8%	92.6%	93.3%	94.6%	95.5%	95.5%	94.8%	96.2%
\$30,000 - \$39,999	96.8%	98.3%	96.6%	96.5%	97.3%	97.6%	97.7%	99.3%
\$40,000 or more	99.1%	97.7%	98.1%	98.9%	99.0%	98.1%	98.8%	99.7%
All Households	89.9%	88.9%	89.1%	91.2%	92.8%	91.7%	92.6%	93.2%
			GEO	RGIA				
\$9,999 or less	60.19/	75.0%	72 20/	70.0%	81.9%	79.5%	90.20/	76.5%
\$9,999 or less \$10,000 - \$19,999	69.1% 85.7%	86.4%	73.3% 88.3%	81.8%	88.7%	88.5%	80.3% 88.2%	90.1%
\$20,000 - \$29,999	91.5%	95.7%	92.4%	95.8%	94.2%	94.2%	92.6%	97.1%
\$30,000 - \$39,999	98.7%	100.0%	97.2%	97.8%	98.9%	98.4%	98.7%	98.7%
\$40,000 - \$39,999 \$40,000 or more	97.8%	99.8%	99.1%	98.1%	99.3%	98.8%	98.7%	98.5%
All Households	85.9%	89.3%	88.0%	87.7%	99.3%	91.0%	91.0%	91.1%
All Households	03.976	09.576	00.076	07.770	92.076	91.076	91.076	91.176
			HAV	VAII				
\$9,999 or less	76.1%	74.6%	80.1%	85.7%	85.9%	83.4%	89.6%	81.1%
\$10,000 - \$19,999	93.4%	93.7%	92.6%	90.0%	95.4%	96.5%	94.2%	92.2%
\$20,000 - \$29,999	100.0%	98.7%	100.0%	98.9%	95.2%	95.5%	98.4%	97.0%
\$30,000 - \$39,999	97.2%	96.6%	98.5%	97.2%	98.7%	98.5%	99.1%	98.3%
\$40,000 or more	99.3%	98.7%	98.0%	99.4%	97.4%	100.0%	99.4%	99.4%
All Households	94.0%	93.4%	94.4%	94.7%	95.3%	95.7%	96.7%	94.8%
			IDA	HO				
\$9,999 or less	78.4%	78.6%	79.6%	81.4%	82.8%	79.8%	86.7%	86.9%
\$10,000 - \$19,999	89.6%	92.4%	92.0%	89.3%	93.4%	92.3%	88.9%	88.5%
\$20,000 - \$29,999	94.7%	96.7%	96.3%	96.0%	95.4 <i>%</i> 96.8%	98.0%	97.6%	96.7%
\$30,000 - \$39,999	98.7%	98.2%	98.0%	98.1%	98.8%	100.0%	96.5%	97.8%
\$40,000 - \$39,999 \$40,000 or more	99.1%	100.0%	98.9%	100.0%	97.3%	96.8%	99.6%	98.4%
All Households	99.1%	92.0%	91.8%	91.2%	92.7%	92.0%	92.8%	92.3%
All Households	90.076	92.076	91.070	91.270	92.7 70	92.076	92.076	92.376
			ILLIN	NOIS				
\$9,999 or less	87.8%	84.6%	82.5%	85.2%	84.5%	85.8%	84.4%	83.3%
\$10,000 - \$19,999	95.8%	94.2%	94.5%	92.0%	93.6%	92.5%	92.5%	91.4%
\$20,000 - \$29,999	96.8%	98.1%	95.6%	96.6%	96.7%	98.4%	96.9%	98.1%
\$30,000 - \$39,999	99.7%	97.9%	98.0%	97.9%	99.2%	97.6%	99.3%	97.9%
\$40,000 or more	99.0%	98.9%	98.3%	99.3%	99.4%	98.8%	99.2%	99.1%
All Households	95.6%	94.4%	93.4%	94.1%	94.4%	94.6%	94.5%	93.9%

<sup>\*</sup> Current dollar equivalents are at the end of Table 6.9

TABLE 6.9 - PERCENTAGE OF HOUSEHOLDS WITH TELEPHONE SERVICE IN MARCH

Total Household Income								
in March 1984 Dollars *	1992	1993	1994	1995	1996	1997	1998	1999
			DELAWAI	RE				
\$9,999 or less	89.1% 9	95.1% 8	38.7%	89.7%	88.7%	94.4%	97.3%	97.2%
\$10,000 - \$19,999			92.3%	94.7%	98.0%	91.5%	96.0%	97.2%
\$20,000 - \$29,999			97.5%	96.9%	94.2%	97.7%	99.1%	97.1%
\$30,000 - \$39,999	98.6%	00.0% 10	00.0%	97.4%	97.4%	100.0%	95.1%	98.8%
\$40,000 or more				100.0%	97.4%	95.2%	98.5%	100.0%
All Households			95.6%	96.0%	95.3%	95.2%	97.4%	98.2%
		DIS	TRICT OF C	OLUMBIA				
¢0.000 ar lass	70 F0/	20.20/	70.00/	00.00/	04.40/	04.40/	00 40/	00.40/
\$9,999 or less \$10,000 - \$19,999			72.9% 92.8%	83.2%	81.4%	81.1%	86.1% 93.7%	88.4% 91.2%
				91.4%	93.6%	93.7%		
\$20,000 - \$29,999			96.7%	96.8%	97.4%	93.2%	89.7%	89.1%
\$30,000 - \$39,999			94.1%	98.5%	98.4%	98.5%	94.3%	93.8%
\$40,000 or more All Households			96.1% 39.1%	97.2% 92.3%	98.1% 92.5%	97.5% 91.4%	96.1% 91.7%	98.8% 92.4%
All Flouseriolus	30.270	77.570	JJ. 1 70	32.570	32.370	31.470	31.770	32.470
			FLORID	A				
\$9,999 or less	86.4%	34.7% 8	34.2%	86.7%	86.6%	84.4%	85.4%	87.8%
\$10,000 - \$19,999	93.0%	3.8%	91.1%	93.7%	94.0%	92.0%	93.6%	91.5%
\$20,000 - \$29,999	97.2%	5.9%	96.1%	97.2%	95.8%	95.4%	95.6%	92.8%
\$30,000 - \$39,999	98.9%	8.4%	97.1%	97.2%	95.9%	94.7%	97.8%	95.2%
\$40,000 or more	98.5% 9	9.3%	98.7%	98.0%	97.8%	97.7%	97.3%	97.3%
All Households	94.1%	3.5%	92.4%	93.9%	93.4%	92.1%	93.3%	92.6%
			GEORGI	IA				
\$9,999 or less	77.7% 8	31.9% 8	38.6%	81.0%	86.1%	81.6%	78.4%	78.7%
\$10,000 - \$19,999			91.2%	90.6%	88.4%	87.8%	90.0%	90.7%
\$20,000 - \$29,999			94.1%	96.8%	94.8%	95.4%	91.1%	94.7%
\$30,000 - \$39,999			94.1% 95.7%	96.5%		97.9%	93.3%	98.5%
\$40,000 - \$39,999 \$40,000 or more			98.0%	95.4%	97.0% 95.7%	93.9%	93.3%	99.0%
All Households			93.2%	91.4%	92.0%	90.4%	90.3%	92.5%
7 111 110 000 110 100	00.070	0.070	70.270	01.170	02.070	00.170	00.070	02.070
			HAWAI	I				
\$9,999 or less	78.0%	86.7% 8	34.6%	83.5%	88.8%	89.9%	85.4%	87.2%
\$10,000 - \$19,999	95.1%	1.5%	92.7%	91.7%	86.7%	89.8%	92.8%	93.2%
\$20,000 - \$29,999	97.8%	3.7%	93.3%	99.1%	97.1%	96.4%	97.6%	97.6%
\$30,000 - \$39,999	96.8%	7.5%	98.2%	100.0%	92.7%	97.2%	98.2%	100.0%
\$40,000 or more	99.5%	8.6%	98.0%	98.8%	98.7%	99.3%	100.0%	100.0%
All Households	95.1% 9	94.6% 9	94.6%	95.5%	93.9%	94.9%	95.0%	95.8%
			IDAHO					
\$9,999 or less	82.3% 8	37.5% 8	37.0%	83.9%	85.6%	87.9%	85.6%	81.9%
\$10,000 - \$19,999			93.6%	94.8%	91.0%	95.8%	90.2%	93.6%
\$20,000 - \$29,999			98.3%	98.2%	98.2%	96.5%	93.0%	95.8%
\$30,000 - \$29,999			99.1%	98.9%	96.7%	97.1%	98.6%	97.9%
								97.9%
\$40,000 or more All Households			99.1% 95.0%	95.7% 94.2%	99.1% 93.6%	98.4% 95.0%	98.5% 92.5%	93.3%
All Households	92.276	14.5%	95.0%	94.270	93.0%	95.0%	92.5%	93.3%
			ILLINOIS	S				
\$9,999 or less	83.7%	32.3% 8	31.3%	81.4%	83.3%	83.2%	81.7%	75.3%
\$10,000 - \$19,999	94.0%	3.3%	92.8%	92.3%	92.0%	92.5%	91.4%	89.9%
\$20,000 - \$29,999			97.7%	95.3%	95.8%	96.7%	93.0%	94.2%
\$30,000 - \$39,999			97.5%	97.0%	93.6%	96.8%	97.4%	96.9%
\$40,000 or more			99.3%	98.9%	98.6%	97.9%	97.6%	97.1%
All Households			93.5%	92.9%	93.1%	93.5%	92.6%	91.3%
	0,0					- 3.0 / 0		5 7

<sup>\*</sup> Current dollar equivalents are at the end of Table 6.9

TABLE 6.9 - PERCENTAGE OF HOUSEHOLDS WITH TELEPHONE SERVICE IN MARCH

Total Household Income								
in March 1984 Dollars *	1984	1985	1986	1987	1988	1989	1990	1991
			INDI	ANA				
\$9,999 or less	80.4%	78.1%	82.9%	81.5%	80.1%	76.7%	85.5%	85.6%
\$10,000 - \$19,999	90.9%	89.0%	92.4%	88.5%	90.0%	93.0%	89.2%	89.9%
\$20,000 - \$29,999	97.7%	98.6%	96.0%	95.3%	97.3%	98.6%	94.7%	97.4%
\$30,000 - \$39,999	98.8%	99.3%	97.3%	97.5%	96.5%	99.2%	98.2%	98.0%
\$40,000 or more	98.0%	98.3%	98.6%	98.6%	99.3%	98.5%	98.9%	97.9%
All Households	92.0%	91.7%	93.0%	91.3%	91.6%	93.0%	92.3%	92.8%
			IOV	WA				
\$9,999 or less	89.7%	91.1%	87.8%	86.8%	83.8%	91.0%	93.8%	88.9%
\$10,000 - \$19,999	96.6%	95.5%	97.0%	96.8%	96.3%	97.9%	95.2%	94.6%
\$20,000 - \$29,999	97.3%	96.7%	96.9%	98.2%	98.2%	99.4%	98.9%	98.7%
								100.0%
\$30,000 - \$39,999 \$40,000 or more	100.0%	100.0%	100.0%	100.0%	99.1%	100.0%	100.0%	
\$40,000 or more All Households	99.0% 95.8%	99.7% 95.9%	99.1% 95.5%	98.1% 95.6%	98.9% 94.6%	99.1% 97.3%	100.0% 97.2%	100.0% 95.7%
7 til 1 lodocholdo	30.070	30.370	30.070	30.070	04.070	01.070	37.270	30.770
			KAN	SAS				
\$9,999 or less	86.5%	88.8%	90.1%	92.2%	86.9%	91.6%	89.2%	86.8%
\$10,000 - \$19,999	92.9%	91.2%	91.1%	93.9%	93.4%	88.4%	94.0%	93.1%
\$20,000 - \$29,999	97.7%	97.0%	93.7%	96.5%	98.5%	98.6%	97.2%	96.2%
\$30,000 - \$39,999	99.0%	99.5%	99.2%	98.7%	100.0%	98.0%	98.8%	98.5%
\$40,000 or more	100.0%	99.1%	97.9%	97.9%	100.0%	99.4%	100.0%	98.6%
All Households	94.5%	94.8%	93.8%	95.5%	95.3%	94.5%	95.5%	94.3%
			KENT	UCKY				
\$9,999 or less	72.1%	79.1%	75.4%	73.8%	76.0%	78.8%	79.2%	75.2%
\$10,000 - \$19,999	89.2%	88.7%	86.8%	90.4%	90.9%	89.0%	87.9%	89.7%
\$20,000 - \$29,999	93.5%	94.6%	94.8%	90.5%	96.2%	95.1%	98.4%	93.9%
\$30,000 - \$39,999	94.2%	95.8%	95.8%	97.3%	94.4%	98.6%	98.7%	100.0%
\$40,000 or more	97.3%	98.4%	100.0%	98.9%	100.0%	100.0%	98.8%	99.0%
All Households	87.1%	89.1%	87.3%	87.5%	89.5%	89.5%	90.4%	89.2%
			LOUIS	SIANA				
			200.0					
\$9,999 or less	80.9%	79.6%	78.2%	72.2%	68.8%	79.7%	77.5%	85.3%
\$10,000 - \$19,999	88.0%	91.1%	89.8%	82.5%	88.1%	89.8%	94.3%	93.7%
\$20,000 - \$29,999	94.1%	95.1%	94.9%	95.2%	97.8%	98.8%	97.2%	98.0%
\$30,000 - \$39,999	97.0%	99.2%	97.3%	100.0%	97.9%	98.7%	99.1%	97.2%
\$40,000 or more	98.0%	99.1%	100.0%	100.0%	100.0%	98.3%	99.0%	100.0%
All Households	89.6%	90.7%	90.6%	87.1%	87.1%	90.8%	90.5%	93.0%
			MAI	INE				
\$9,999 or less	83.1%	87.3%	83.9%	92.1%	88.0%	86.6%	91.7%	86.9%
\$10,000 - \$19,999	94.0%	91.4%	96.0%	88.4%	92.6%	94.8%	95.0%	96.4%
\$20,000 - \$29,999	98.5%	99.3%	94.8%	97.1%	96.8%	98.7%	96.7%	96.9%
\$30,000 - \$39,999	100.0%	98.9%	96.0%	97.0%	98.9%	97.8%	100.0%	100.0%
\$40,000 or more	100.0%	98.2%	98.6%	100.0%	98.2%	100.0%	100.0%	99.0%
All Households	94.3%	94.2%	92.8%	94.2%	94.3%	95.2%	96.5%	95.6%
			MARY					
<b>(</b> 0.000 - 1	07.004	05.004			00.004	70 70/	00.007	00.001
\$9,999 or less	87.0%	85.3%	82.5%	85.4%	86.3%	78.7%	83.0%	92.2%
\$10,000 - \$19,999	94.9%	90.6%	95.4%	95.5%	95.2%	97.1%	94.6%	94.6%
\$20,000 - \$29,999	97.9%	97.6%	97.9%	97.3%	99.1%	95.5%	96.8%	100.0%
\$30,000 - \$39,999	99.4%	100.0%	100.0%	100.0%	98.4%	100.0%	98.5%	97.3%
\$40,000 or more	98.5%	99.7%	99.6%	100.0%	99.2%	100.0%	99.5%	99.2%
All Households	96.2%	95.3%	95.8%	96.3%	96.5%	95.8%	95.5%	97.3%

<sup>\*</sup> Current dollar equivalents are at the end of Table 6.9

TABLE 6.9 - PERCENTAGE OF HOUSEHOLDS WITH TELEPHONE SERVICE IN MARCH

Total Household Income								
in March 1984 Dollars *	1992	1993	1994	1995	1996	1997	1998	1999
			INDIA	ANA				
\$9,999 or less	70.0%	79.8%	87.7%	83.2%	92.7%	91.6%	84.5%	83.3%
\$10,000 - \$19,999	89.4%	86.5%	89.8%	94.8%	92.3%	93.3%	90.6%	97.1%
\$20,000 - \$29,999	97.6%	98.6%	95.8%	98.2%	96.8%	94.6%	98.7%	95.1%
\$30,000 - \$39,999	98.6%	97.8%	93.7%	100.0%	94.8%	96.8%	97.9%	96.4%
\$40,000 or more	100.0%	99.4%	100.0%	99.2%	97.6%	95.9%	97.2%	96.9%
All Households	89.4%	91.3%	92.8%	94.2%	94.7%	94.3%	93.9%	93.8%
			IOV	VA				
00.000	0= 00/	22.42/	22.424	00.00/	24.00/		22.22/	20 =2/
\$9,999 or less	87.8%	89.1%	93.1%	88.8%	91.3%	87.7%	93.3%	92.5%
\$10,000 - \$19,999	96.1%	95.8%	95.4%	95.6%	92.5%	96.3%	96.8%	97.1%
\$20,000 - \$29,999	96.7%	98.8%	98.0%	98.7%	99.2%	98.1%	95.1%	94.2%
\$30,000 - \$39,999 \$40,000 or more	98.5%	100.0%	98.2%	99.0%	99.1%	97.9%	100.0%	99.4%
\$40,000 or more All Households	100.0% 95.3%	98.0% 96.0%	100.0% 96.5%	99.3% 96.0%	98.1% 95.8%	100.0% 96.1%	98.5% 96.6%	97.9% 96.2%
All Flouseriolus	33.370	30.070	30.370	30.070	33.070	30.170	30.070	30.270
			KAN	SAS				
\$9,999 or less	86.6%	89.7%	82.1%	89.3%	85.5%	87.0%	91.2%	94.4%
\$10,000 - \$19,999	95.2%	95.8%	94.0%	93.1%	93.7%	92.4%	89.9%	94.7%
\$20,000 - \$29,999	94.9%	99.0%	99.6%	97.8%	96.9%	98.6%	100.0%	96.8%
\$30,000 - \$39,999	100.0%	99.1%	98.5%	98.7%	99.2%	100.0%	97.2%	100.0%
\$40,000 or more	100.0%	100.0%	99.1%	99.7%	97.4%	100.0%	99.0%	100.0%
All Households	94.8%	96.5%	94.1%	94.8%	93.6%	94.9%	95.2%	97.0%
			KENTI	JCKY				
\$9,999 or less	77.6%	80.8%	78.9%	78.1%	81.0%	87.7%	83.4%	81.1%
\$10,000 - \$19,999	91.8%	91.8%	94.7%	93.9%	91.7%	90.0%	94.7%	94.7%
\$20,000 - \$29,999	96.0%	97.6%	92.3%	97.1%	96.5%	96.9%	98.1%	96.4%
\$30,000 - \$39,999	97.9%	97.3%	96.3%	97.8%	100.0%	99.1%	98.7%	98.7%
\$40,000 or more	100.0%	100.0%	99.3%	100.0%	94.8%	96.2%	99.2%	99.4%
All Households	90.2%	90.9%	90.1%	91.2%	91.3%	93.1%	94.1%	93.4%
			LOUIS					
\$9,999 or less	84.2%	77.3%	81.7%	81.9%	79.5%	81.7%	84.2%	82.3%
\$10,000 - \$19,999	91.2%	92.5%	93.4%	90.3%	95.0%	93.6%	93.6%	91.7%
\$20,000 - \$29,999	97.9%	95.7%	95.0%	96.4%	93.2%	95.0%	97.1%	90.5%
\$30,000 - \$39,999	99.5%	100.0%	98.4%	100.0%	93.9%	92.4%	97.9%	94.1%
\$40,000 or more	100.0%	100.0%	98.1%	98.1%	97.8%	98.3%	98.0%	98.8%
All Households	92.7%	90.4%	91.6%	91.0%	90.5%	91.2%	93.5%	90.6%
			MAI	NE				
\$9,999 or less	82.4%	91.8%	86.7%	88.4%	91.9%	90.5%	92.6%	94.5%
\$10,000 - \$19,999	89.3%	95.7%	96.7%	94.0%	94.8%	90.3%	93.2%	95.6%
\$20,000 - \$29,999	95.8%	99.3%	96.4%	98.9%	98.7%	95.6%	97.8%	98.6%
\$30,000 - \$39,999	98.5%	100.0%	100.0%	100.0%	100.0%	95.3%	98.5%	100.0%
\$40,000 or more	98.6%	100.0%	100.0%	100.0%	98.1%	98.9%	100.0%	100.0%
All Households	91.8%	96.9%	95.0%	95.4%	96.5%	93.7%	95.9%	97.6%
			MARY					
\$9,999 or less	86.2%	86.6%	95.5%	87.1%	92.1%	85.9%	89.7%	91.6%
\$10,000 - \$19,999	93.8%	94.7%	94.3%	93.3%	93.3%	96.9%	93.7%	93.7%
\$20,000 - \$29,999	97.8%	98.3%	94.1%	96.2%	95.6%	96.2%	94.9%	99.3%
\$30,000 - \$39,999	98.8%	96.1%	95.8%	98.0%	96.8%	97.0%	97.3%	100.0%
\$40,000 or more	98.9%	100.0%	97.3%	98.0%	100.0%	98.0%	100.0%	98.3%
All Households	95.7%	95.9%	95.6%	94.8%	96.2%	95.3%	96.1%	97.0%

<sup>\*</sup> Current dollar equivalents are at the end of Table 6.9

TABLE 6.9 - PERCENTAGE OF HOUSEHOLDS WITH TELEPHONE SERVICE IN MARCH

Total Household Income in March 1984 Dollars *	1984	1985	1986	1987	1988	1989	1990	1991
III Walcii 1904 Dollais	1904	1905			1900	1909	1990	1991
			MASSACI	HUSETTS				
\$9,999 or less	88.2%	87.9%	89.0%	89.9%	88.7%	88.3%	90.0%	90.1%
\$10,000 - \$19,999	93.1%	95.0%	95.4%	94.8%	96.9%	95.0%	94.5%	95.4%
\$20,000 - \$29,999	97.7%	97.3%	97.2%	99.2%	98.6%	99.1%	98.3%	98.2%
\$30,000 - \$39,999	100.0%	98.5%	98.7%	98.8%	98.7%	98.4%	99.5%	99.7%
\$40,000 or more	99.1%	99.4%	99.5%	99.4%	99.8%	99.8%	99.6%	99.6%
All Households	95.7%	95.9%	96.2%	96.7%	96.9%	96.6%	96.7%	96.6%
			MICH	IIGAN				
\$9,999 or less	80.9%	81.0%	85.0%	82.7%	84.5%	84.3%	82.7%	84.2%
\$10,000 - \$19,999	93.2%	92.2%	91.8%	95.3%	93.6%	94.2%	93.2%	94.6%
\$20,000 - \$29,999	97.8%	96.9%	97.2%	95.9%	97.1%	95.9%	97.0%	98.9%
\$30,000 - \$39,999	99.1%	98.7%	97.7%	99.1%	99.1%	99.1%	98.7%	98.4%
\$40,000 or more	99.7%	99.5%	98.9%	98.8%	99.2%	99.6%	99.5%	99.5%
All Households	93.3%	92.7%	93.6%	94.2%	94.5%	94.6%	94.2%	94.7%
			MINNE	ESOTA				
\$9,999 or less	85.2%	90.4%	85.5%	87.3%	92.3%	90.4%	89.6%	92.6%
\$10,000 - \$19,999	95.7%	97.9%	95.7%	96.1%	95.5%	96.6%	96.1%	97.5%
\$20,000 - \$29,999	99.7%	99.3%	99.2%	98.2%	100.0%	98.2%	98.5%	98.0%
\$30,000 - \$39,999	99.7%	97.8%	99.1%	98.9%	98.4%	97.6%	98.8%	97.4%
\$40,000 or more	99.5%	99.5%	100.0%	99.4%	99.3%	100.0%	99.3%	100.0%
All Households	95.9%	97.1%	95.6%	95.9%	97.1%	96.5%	96.5%	97.2%
			M1001	201001				
			MISSI	SSIPPI				
\$9,999 or less	71.3%	69.1%	65.5%	68.2%	74.2%	68.7%	76.9%	73.5%
\$10,000 - \$19,999	79.0%	81.4%	86.5%	84.3%	79.4%	86.3%	87.5%	88.3%
\$20,000 - \$29,999	92.0%	92.7%	90.8%	94.2%	93.1%	95.0%	94.4%	93.8%
\$30,000 - \$39,999	96.3%	91.6%	93.9%	96.5%	93.3%	98.9%	100.0%	100.0%
\$40,000 or more	98.4%	97.2%	97.9%	95.4%	98.9%	98.9%	100.0%	98.8%
All Households	81.9%	81.7%	82.1%	82.8%	83.9%	84.7%	88.1%	86.4%
			MISS	OURI				
\$0,000 or loss	92 50/	02 20/	02 00/	70 00/	70 /10/	77 60/	01 20/	85.6%
\$9,999 or less \$10,000 - \$19,999	82.5%	83.3%	83.8% 91.1%	78.8% 92.3%	78.4% 96.1%	77.6%	81.2%	
	90.4% 96.9%	90.8%		92.3%	96.1%	91.9%	87.9%	92.9% 99.0%
\$20,000 - \$29,999 \$30,000 - \$39,999	99.2%	96.9% 98.5%	97.4% 99.2%	98.4%	98.1%	98.5% 96.1%	96.3% 98.7%	98.9%
\$40,000 - \$39,999 \$40,000 or more	99.4%	100.0%	98.0%	100.0%	99.4%	97.5%	100.0%	98.2%
All Households	92.2%	92.8%	93.1%	91.5%	93.0%	91.0%	91.9%	94.2%
All Flouseriolus	32.270	32.070	33.170	31.570	33.070	31.070	31.370	34.270
			MON'	TANA				
\$9,999 or less	79.6%	84.0%	81.2%	78.3%	81.4%	80.4%	80.2%	77.9%
\$10,000 - \$19,999	88.7%	90.2%	95.8%	93.0%	95.6%	94.5%	92.7%	94.2%
\$20,000 - \$29,999	96.4%	97.8%	97.8%	94.9%	90.7%	96.9%	95.0%	95.9%
\$30,000 - \$39,999	97.4%	97.7%	98.9%	100.0%	98.9%	100.0%	98.3%	98.6%
\$40,000 or more	100.0%	98.2%	98.6%	97.7%	97.9%	97.5%	100.0%	100.0%
All Households	90.3%	92.2%	93.1%	91.3%	91.1%	92.6%	91.7%	91.5%
			NEBR	ASKA				
Ф0 000   a =	00.70/	04.00/			00.40/	07.00/	00.00/	00.404
\$9,999 or less	90.7%	94.2%	92.0%	89.0%	88.1%	87.0%	86.3%	89.4%
\$10,000 - \$19,999	97.1%	93.8%	93.4%	93.1%	97.2%	96.6%	97.6%	95.4%
\$20,000 - \$29,999	99.2%	98.1%	98.9%	97.2%	100.0%	100.0%	97.4%	97.4%
\$30,000 - \$39,999	100.0%	100.0%	97.3%	100.0%	100.0%	100.0%	100.0%	100.0%
\$40,000 or more	100.0%	98.7%	100.0%	99.1%	98.4%	100.0%	100.0%	100.0%
All Households	96.6%	96.5%	95.8%	94.9%	96.4%	96.4%	95.8%	95.9%

<sup>\*</sup> Current dollar equivalents are at the end of Table 6.9

TABLE 6.9 - PERCENTAGE OF HOUSEHOLDS WITH TELEPHONE SERVICE IN MARCH

Total Household Income								
in March 1984 Dollars *	1992	1993	1994	1995	1996	1997	1998	1999
			MASSACH	HUSETTS				
\$9,999 or less	91.8%	91.3%	92.0%	90.7%	87.3%	91.7%	84.3%	90.2%
\$10,000 - \$19,999	94.8%	97.0%	95.6%	94.7%	94.5%	93.0%	93.3%	93.8%
\$20,000 - \$29,999	98.4%	98.9%	96.0%	96.4%	96.1%	97.1%	97.8%	94.5%
\$30,000 - \$39,999	99.2%	99.3%	98.0%	99.2%	98.6%	100.0%	97.7%	97.0%
\$40,000 or more	99.7%	99.9%	98.8%	98.7%	99.1%	98.2%	97.4%	98.7%
All Households	96.9%	97.4%	96.2%	96.0%	95.2%	95.9%	94.1%	95.2%
			MICH	IGAN				
\$9,999 or less	81.1%	90.2%	89.6%	87.6%	84.2%	86.0%	87.1%	83.5%
\$10,000 - \$19,999	94.9%	95.1%	93.8%	96.2%	92.9%	92.9%	95.0%	93.3%
\$20,000 - \$29,999	97.8%	97.8%	98.1%	97.1%	96.1%	98.3%	96.9%	95.3%
\$30,000 - \$39,999	99.1%	99.7%	98.5%	96.5%	97.8%	98.6%	96.7%	97.3%
\$40,000 or more	99.3%	99.6%	99.2%	98.7%	99.3%	98.5%	98.9%	98.4%
All Households	94.1%	96.3%	95.6%	95.3%	94.0%	94.9%	95.1%	93.9%
			NAININIT	COTA				
			MINNE	:501A				
\$9,999 or less	86.2%	93.5%	87.4%	93.9%	95.8%	91.7%	90.0%	86.5%
\$10,000 - \$19,999	99.5%	98.8%	97.5%	96.9%	96.5%	96.8%	98.3%	92.6%
\$20,000 - \$29,999	100.0%	98.5%	98.4%	95.6%	96.6%	100.0%	97.7%	98.8%
\$30,000 - \$39,999	100.0%	99.0%	100.0%	98.4%	99.0%	97.1%	98.9%	97.9%
\$40,000 or more	100.0%	99.4%	100.0%	99.4%	100.0%	100.0%	99.4%	99.1%
All Households	97.0%	97.7%	96.5%	96.8%	97.7%	97.4%	97.3%	95.7%
			MISSIS	SSIPPI				
\$9,999 or less	76.9%	75.7%	78.6%	73.6%	76.1%	76.6%	76.4%	75.2%
\$10,000 - \$19,999	88.5%	88.9%	91.5%	88.5%	86.1%	90.2%	89.1%	85.0%
\$20,000 - \$29,999	94.0%	95.9%	94.5%	96.7%	91.5%	96.8%	98.5%	94.3%
\$30,000 - \$39,999	97.7%	96.0%	96.0%	94.5%	98.6%	98.0%	96.0%	93.1%
\$40,000 or more	97.3%	97.3%	96.1%	99.1%	95.6%	99.0%	97.3%	100.0%
All Households	86.9%	87.0%	88.9%	87.2%	86.7%	89.4%	89.3%	87.2%
			MISS	OURI				
\$0,000 or loss	00.00/	00.40/	00.00/	05 50/	07.00/	05.00/	0.4.40/	00.70/
\$9,999 or less	88.6%	80.1%	83.2%	85.5%	87.3%	95.2%	84.4%	82.7%
\$10,000 - \$19,999	91.5%	94.7%	91.8%	93.6%	98.1%	96.2%	96.7%	94.6%
\$20,000 - \$29,999	100.0%	97.6%	96.4%	98.4%	96.6%	96.7%	96.5%	95.6%
\$30,000 - \$39,999 \$40,000 or more	100.0%	99.2%	94.4%	96.6%	99.0%	100.0%	98.9% 99.3%	99.2%
\$40,000 or more All Households	99.0% 94.8%	100.0% 92.8%	100.0% 92.1%	100.0% 94.1%	100.0% 96.3%	100.0% 97.5%	99.3% 95.0%	100.0% 94.8%
All Households	94.076	92.070	92.170	34.170	90.376	91.576	93.076	94.0 /0
			MON	TANA				
\$9,999 or less	80.5%	84.6%	91.3%	91.1%	89.4%	86.3%	87.2%	88.0%
\$10,000 - \$19,999	94.4%	95.1%	94.6%	96.7%	92.8%	93.1%	91.3%	96.9%
\$20,000 - \$29,999	96.6%	97.9%	96.4%	97.3%	97.8%	98.1%	97.9%	98.7%
\$30,000 - \$39,999	98.5%	100.0%	98.5%	99.1%	100.0%	98.8%	97.8%	99.1%
\$40,000 or more	100.0%	98.7%	99.2%	100.0%	95.6%	99.2%	97.2%	97.6%
All Households	92.6%	94.5%	95.4%	96.3%	94.2%	94.1%	93.2%	95.6%
711111000110100	02.070	01.070	00.170	00.070	01.270	01.170	00.270	00.070
			NEBR	ASKA				
\$9,999 or less	91.2%	91.1%	90.7%	90.9%	90.1%	92.8%	92.5%	85.1%
\$10,000 - \$19,999	98.0%	98.7%	96.2%	98.8%	97.5%	97.5%	94.4%	94.8%
\$20,000 - \$29,999	98.3%	97.6%	99.4%	99.3%	98.0%	97.4%	96.8%	98.6%
\$30,000 - \$39,999	99.2%	100.0%	99.3%	98.0%	95.5%	100.0%	98.5%	97.5%
\$40,000 or more	100.0%	100.0%	100.0%	97.8%	99.2%	98.0%	97.9%	98.9%
All Households	97.2%	97.3%	97.0%	97.1%	96.0%	97.0%	95.7%	94.6%

<sup>\*</sup> Current dollar equivalents are at the end of Table 6.9

TABLE 6.9 - PERCENTAGE OF HOUSEHOLDS WITH TELEPHONE SERVICE IN MARCH

Total Household Income in March 1984 Dollars *	1984	1985	1986	1987	1988	1989	1990	1991
			NEV					
\$9,999 or less	78.4%	85.2%	76.9%	78.8%	77.9%	74.9%	80.4%	78.4%
\$10,000 - \$19,999	89.8%	84.5%	92.5%	91.1%	89.6%	91.3%	91.8%	89.2%
\$20,000 - \$29,999	97.7%	96.6%	93.0%	91.7%	96.2%	95.5%	98.1%	97.2%
\$30,000 - \$39,999	98.2%	95.4%	96.7%	97.9%	96.6%	97.1%	96.2%	99.3%
\$40,000 or more	98.6%	96.3%	100.0%	100.0%	98.7%	96.8%	99.1%	99.4%
All Households	93.0%	91.4%	91.3%	92.5%	92.0%	91.5%	93.6%	92.9%
			NEW HAI	MPSHIRE				
\$9,999 or less	82.2%	87.8%	84.9%	91.7%	90.2%	88.7%	88.3%	86.1%
\$10,000 - \$19,999	94.3%	89.7%	88.1%	88.2%	95.3%	92.2%	91.6%	95.9%
\$20,000 - \$29,999	98.4%	92.6%	97.1%	92.4%	98.0%	98.0%	96.9%	95.3%
\$30,000 - \$39,999	99.0%	98.7%	97.5%	97.5%	95.7%	98.0%	97.6%	100.0%
\$40,000 or more	100.0%	97.7%	100.0%	98.5%	99.3%	98.6%	100.0%	100.0%
All Households	94.8%	93.3%	94.0%	94.1%	96.4%	95.8%	95.9%	96.7%
			NEW J	ERSEV				
\$9,999 or less	83.2%	84.3%	80.0%	81.6%	85.4%	86.8%	86.6%	83.5%
\$10,000 - \$19,999	91.1%	94.6%	93.9%	93.6%	89.0%	92.5%	94.3%	92.1%
\$20,000 - \$29,999	96.1%	96.6%	96.9%	94.4%	95.4%	95.9%	95.0%	96.6%
\$30,000 - \$39,999	99.1%	100.0%	98.4%	98.3%	98.1%	96.5%	98.5%	97.8%
\$40,000 or more	98.6%	99.4%	98.9%	99.3%	99.2%	99.0%	98.7%	99.0%
All Households	93.6%	95.2%	94.5%	94.2%	94.3%	95.1%	95.5%	94.8%
			NEW M	IEXICO				
\$9,999 or less	61.8%	67.4%	67.8%	73.6%	70.3%	73.8%	75.3%	71.5%
\$10,000 - \$19,999	81.7%	80.8%	83.1%	87.3%	84.7%	84.5%	83.3%	85.7%
\$20,000 - \$29,999	89.8%	90.7%	89.9%	96.8%	92.6%	97.1%	89.2%	96.5%
\$30,000 - \$39,999	98.1%	96.3%	98.1%	94.7%	93.9%	93.4%	97.3%	93.6%
\$40,000 or more	99.0%	98.2%	98.4%	99.3%	98.6%	98.7%	99.3%	98.9%
All Households	82.1%	84.3%	85.2%	88.2%	85.5%	86.5%	86.4%	87.3%
			NEW '	YORK				
40.000	70.40/	00.40/			22.22/	00.00/	75.40/	<b>77 7</b> 0/
\$9,999 or less	78.4%	80.4%	81.6%	82.9%	82.2%	80.6%	75.4%	77.7%
\$10,000 - \$19,999	91.9%	91.8%	92.7%	91.8%	92.3%	94.1%	90.7%	89.8%
\$20,000 - \$29,999	97.1%	96.8%	96.9%	97.4%	96.5%	94.1%	94.1%	95.6%
\$30,000 - \$39,999	98.0%	98.1%	98.2%	97.6%	96.8%	98.4%	96.4%	98.5%
\$40,000 or more	98.5%	98.8%	98.4%	99.1%	98.9%	98.9%	98.3%	98.6%
All Households	91.4%	92.2%	92.9%	93.3%	93.0%	92.9%	90.9%	91.5%
			NORTH C	AROLINA				
\$9,999 or less	73.5%	75.7%	78.4%	77.5%	77.1%	82.4%	82.7%	84.1%
\$10,000 - \$19,999	87.0%	89.2%	88.1%	88.0%	88.2%	88.3%	91.0%	91.2%
\$20,000 - \$29,999	96.4%	94.6%	94.3%	94.1%	95.5%	96.3%	95.5%	95.3%
\$30,000 - \$39,999	98.5%	99.4%	98.2%	98.0%	98.5%	99.4%	97.9%	98.1%
\$40,000 or more	98.4%	99.5%	98.9%	99.1%	99.7%	100.0%	99.8%	100.0%
All Households	89.0%	89.9%	90.1%	89.8%	90.2%	92.1%	92.5%	92.8%
			NORTH					
\$9,999 or less	85.2%	85.5%	89.5%	94.1%	92.1%	88.9%	89.8%	90.6%
\$10,000 - \$19,999	95.0%	94.9%	93.1%	98.3%	95.0%	98.3%	97.9%	97.6%
\$20,000 - \$29,999	95.7%	98.9%	98.1%	98.6%	100.0%	97.7%	98.3%	99.2%
\$30,000 - \$39,999	98.7%	100.0%	99.1%	100.0%	100.0%	99.2%	99.0%	99.2%
\$40,000 or more	99.0%	100.0%	99.2%	100.0%	100.0%	100.0%	100.0%	99.0%
All Households	93.9%	94.9%	95.0%	97.9%	96.8%	96.5%	96.7%	96.7%
		2 , 3	20.070		20.070	20.070	- 5 70	33.77

<sup>\*</sup> Current dollar equivalents are at the end of Table 6.9

TABLE 6.9 - PERCENTAGE OF HOUSEHOLDS WITH TELEPHONE SERVICE IN MARCH

Total Household Income								
in March 1984 Dollars *	1992	1993	1994	1995	1996	1997	1998	1999
			NEV	ADA				
\$9,999 or less	90.0%	88.0%	78.3%	78.5%	88.4%	90.8%	79.3%	78.2%
\$10,000 - \$19,999	91.1%	92.7%	92.3%	92.1%	90.0%	91.3%	88.8%	93.3%
\$20,000 - \$29,999	97.0%	96.2%	96.6%	93.4%	96.0%	92.3%	95.4%	97.0%
\$30,000 - \$39,999	97.5%	98.8%	95.3%	97.7%	97.4%	96.3%	100.0%	95.1%
\$40,000 or more	98.4%	100.0%	97.2%	98.8%	99.3%	98.0%	98.6%	95.2%
All Households	94.7%	95.1%	92.6%	92.3%	94.1%	93.8%	92.5%	92.5%
7 1 10000110100	0 /0	00.170			0 , 0	00.070	02.070	02.070
			NEW HA	MPSHIRE				
\$9,999 or less	82.1%	87.4%	89.0%	89.7%	96.1%	93.6%	88.6%	90.2%
\$10,000 - \$19,999	92.9%	97.6%	94.8%	92.5%	97.8%	97.3%	93.3%	96.3%
\$20,000 - \$29,999	97.0%	98.1%	94.0%	97.4%	98.2%	96.4%	94.5%	96.4%
\$30,000 - \$39,999	100.0%	100.0%	100.0%	96.4%	95.2%	98.3%	100.0%	95.5%
\$40,000 or more	98.6%	100.0%	100.0%	99.4%	99.1%	99.1%	98.7%	97.6%
All Households	94.6%	97.2%	95.9%	95.2%	97.6%	97.1%	95.4%	95.7%
			NEW J	ERSEY				
\$9,999 or less	84.8%	83.2%	83.4%	81.9%	83.4%	88.6%	90.0%	88.9%
\$10,000 - \$19,999	91.1%	93.5%	93.6%	88.4%	88.3%	94.9%	94.4%	93.4%
\$20,000 - \$29,999	98.6%	94.5%	96.0%	91.9%	91.6%	97.1%	95.2%	95.6%
\$30,000 - \$39,999	98.2%	98.5%	97.7%	97.5%	96.1%	97.1%	95.8%	97.7%
\$40,000 or more	98.9%	99.0%	97.4%	96.9%	98.2%	99.2%	99.0%	97.0%
All Households	94.9%	94.3%	94.0%	92.0%	92.4%	96.1%	95.7%	94.9%
All Households	34.370	34.570	34.070	32.070	32.470	30.170	33.1 70	34.370
			NEW M	IEXICO				
\$9,999 or less	71.7%	75.5%	80.3%	78.0%	68.5%	69.6%	76.2%	76.6%
\$10,000 - \$19,999	89.5%	88.0%	87.2%	87.4%	87.1%	90.1%	87.8%	85.6%
\$20,000 - \$29,999	95.1%	93.7%	93.5%	92.4%	91.1%	93.0%	93.4%	91.5%
\$30,000 - \$39,999	99.5%	97.2%	97.3%	97.5%	96.4%	95.2%	89.8%	94.5%
\$40,000 or more	98.7%	99.1%	96.2%	100.0%	97.9%	100.0%	97.6%	93.1%
All Households	88.6%	88.7%	89.4%	89.0%	84.3%	86.0%	87.8%	86.7%
			NEW '	YORK				
\$9,999 or less	83.2%	84.2%	83.7%	84.8%	85.4%	87.5%	88.5%	90.7%
\$10,000 - \$19,999	92.9%	94.5%	93.5%	94.4%	93.3%	95.3%	95.3%	94.3%
\$20,000 - \$29,999	94.6%	96.1%	95.7%	95.4%	96.3%	95.4%	97.4%	96.2%
\$30,000 - \$39,999	97.6%	97.6%	98.0%	96.2%	97.6%	97.3%	98.4%	97.5%
\$40,000 or more	99.3%	98.5%	99.1%	98.5%	98.4%	98.8%	98.7%	98.1%
All Households	93.1%	93.7%	93.4%	93.4%	93.6%	94.5%	95.2%	95.1%
7 11 1 10 00 110 100	00.170	00.1 70			00.070	01.070	00.270	00.170
			NORTH C	AROLINA				
\$9,999 or less	83.6%	85.0%	83.9%	83.5%	85.5%	83.6%	85.5%	84.3%
\$10,000 - \$19,999	91.4%	90.9%	93.6%	92.3%	87.9%	91.8%	91.0%	92.6%
\$20,000 - \$29,999	96.7%	96.3%	94.5%	95.7%	95.9%	96.3%	94.5%	95.7%
\$30,000 - \$39,999	97.5%	98.5%	97.0%	97.6%	98.2%	98.9%	97.2%	99.0%
\$40,000 or more	99.5%	99.8%	99.1%	98.7%	99.1%	98.4%	98.1%	98.0%
All Households	92.7%	93.1%	92.9%	92.6%	92.5%	93.5%	93.1%	93.3%
			NORTH					
\$9,999 or less	90.0%	91.9%	89.8%	94.4%	91.3%	93.6%	91.2%	89.3%
\$10,000 - \$19,999	97.2%	98.2%	97.1%	97.8%	95.5%	95.4%	94.9%	95.7%
\$20,000 - \$29,999	98.9%	97.5%	98.3%	98.9%	98.1%	96.8%	100.0%	99.4%
\$30,000 - \$39,999	99.2%	100.0%	97.9%	100.0%	100.0%	98.7%	100.0%	98.8%
\$40,000 or more	99.0%	100.0%	100.0%	98.8%	100.0%	98.6%	100.0%	100.0%
All Households	96.3%	97.2%	96.3%	97.6%	96.2%	96.2%	96.5%	95.7%

<sup>\*</sup> Current dollar equivalents are at the end of Table 6.9

TABLE 6.9 - PERCENTAGE OF HOUSEHOLDS WITH TELEPHONE SERVICE IN MARCH

Total Household Income in March 1984 Dollars *	1984	1985	1986	1987	1988	1989	1990	1991
III March 1904 Dollars	1904	1903	1900	1907	1900	1909	1990	1991
			OH	lIO				
\$9,999 or less	81.0%	77.4%	79.1%	80.6%	82.8%	82.2%	88.6%	85.9%
\$10,000 - \$19,999	93.2%	91.0%	94.7%	94.0%	93.5%	94.3%	95.8%	94.2%
\$20,000 - \$29,999	97.0%	96.8%	96.4%	97.6%	97.4%	97.5%	98.0%	97.1%
\$30,000 - \$39,999	98.4%	96.9%	99.2%	98.0%	99.4%	99.5%	98.3%	97.9%
\$40,000 or more	99.4%	99.3%	99.4%	98.5%	99.4%	99.6%	99.6%	99.8%
All Households	93.2%	91.6%	93.5%	93.4%	94.2%	94.3%	96.0%	94.8%
			OKLA	НОМА				
\$9,999 or less	81.9%	77.5%	80.8%	67.8%	74.7%	67.5%	75.8%	76.7%
\$10,000 - \$19,999	90.8%	88.4%	86.2%	89.7%	88.5%	86.5%	91.4%	87.2%
\$20,000 - \$29,999	94.7%	93.5%	93.1%	95.9%	96.7%	96.8%	96.7%	96.3%
\$30,000 - \$39,999	94.4%	98.7%	98.8%	98.9%	100.0%	95.5%	98.4%	98.7%
\$40,000 or more	99.0%	99.2%	98.2%	100.0%	100.0%	99.1%	99.2%	100.0%
All Households	91.0%	90.3%	89.9%	88.3%	89.7%	86.6%	90.5%	89.6%
			ORE	GON				
Φο οοο	70.40/	70 50/	00.00/	70.50/	00.007	74.00/	00.00/	00.00/
\$9,999 or less	76.4%	73.5%	83.6%	72.5%	68.6%	71.2%	82.0%	88.6%
\$10,000 - \$19,999	94.2%	89.9%	91.9%	92.1%	88.2%	87.6%	88.7%	96.9%
\$20,000 - \$29,999	95.0%	94.4%	93.5%	97.5%	98.7%	95.1%	97.9%	98.6%
\$30,000 - \$39,999	100.0%	100.0%	97.2%	98.8%	100.0%	95.3%	100.0%	100.0%
\$40,000 or more All Households	96.9%	93.9% 89.6%	99.1% 92.4%	100.0% 91.5%	100.0%	99.0%	97.9%	98.2% 96.2%
All Households	91.4%	09.0%	92.470	91.5%	89.7%	89.6%	92.8%	90.2%
			PENNS	YLVANIA				
\$9,999 or less	85.6%	85.2%	88.4%	88.7%	89.8%	90.5%	91.0%	91.9%
\$10,000 - \$19,999	95.2%	95.0%	96.8%	95.7%	95.2%	96.4%	96.6%	96.9%
\$20,000 - \$29,999	98.0%	97.5%	98.0%	98.2%	99.0%	98.2%	98.4%	98.8%
\$30,000 - \$39,999	99.0%	99.5%	98.4%	98.6%	98.3%	99.4%	98.6%	100.0%
\$40,000 or more	99.2%	99.6%	99.0%	99.6%	99.3%	99.6%	99.2%	99.4%
All Households	94.4%	94.4%	95.9%	96.0%	96.1%	96.7%	96.7%	97.2%
			RHODE	ISLAND				
\$9,999 or less	86.4%	80.7%	87.8%	91.2%	92.9%	83.5%	82.4%	83.8%
\$10,000 - \$19,999	93.2%	96.4%	91.9%	89.2%	93.5%	94.9%	96.3%	94.8%
\$20,000 - \$29,999	97.8%	96.7%	96.1%	97.3%	95.3%	98.8%	95.5%	95.5%
\$30,000 - \$39,999	98.5%	100.0%	100.0%	100.0%	98.8%	100.0%	100.0%	98.3%
\$40,000 or more	98.3%	98.0%	100.0%	100.0%	100.0%	99.2%	99.3%	99.2%
All Households	94.0%	93.3%	94.8%	95.4%	96.1%	95.3%	94.8%	94.6%
			SOUTH C	AROLINA				
\$9,999 or less	66.1%	73.0%	77.1%	75.5%	75.7%	72.2%	76.8%	75.3%
\$10,000 - \$19,999	88.2%	82.7%	86.3%	86.9%	85.1%	81.8%	86.8%	85.2%
\$20,000 - \$29,999	96.1%	98.2%	94.7%	95.7%	89.7%	93.1%	97.9%	96.9%
\$30,000 - \$39,999	93.5%	98.3%	100.0%	97.6%	98.9%	98.2%	98.3%	96.3%
\$40,000 or more	99.1%	95.7%	99.1%	98.4%	98.4%	99.3%	100.0%	100.0%
All Households	85.1%	87.5%	88.9%	89.1%	88.5%	87.2%	89.7%	89.7%
7 111 1 10 00 0110 100	00.170	01.070	00.070	00.170	00.070	01.270	00.1 70	00.1 70
			SOUTH	DAKOTA				
\$9,999 or less	84.6%	85.6%	84.4%	82.0%	80.0%	84.9%	88.7%	85.8%
\$10,000 - \$19,999	92.5%	89.6%	93.9%	94.8%	92.7%	93.7%	93.5%	93.8%
\$20,000 - \$29,999	98.4%	97.8%	99.3%	95.9%	98.4%	97.5%	97.8%	95.4%
\$30,000 - \$39,999	98.8%	97.9%	98.8%	99.2%	98.4%	96.3%	98.2%	99.0%
\$40,000 or more	100.0%	99.0%	97.9%	97.1%	100.0%	98.9%	99.1%	98.4%
All Households	93.0%	92.4%	93.5%	92.3%	92.3%	93.4%	94.4%	93.5%

<sup>\*</sup> Current dollar equivalents are at the end of Table 6.9

TABLE 6.9 - PERCENTAGE OF HOUSEHOLDS WITH TELEPHONE SERVICE IN MARCH

Total Household Income in March 1984 Dollars *	1992	1993	1994	1995	1996	1997	1998	1999
III Walon 1004 Bollars	1002	1000	1004	1000	1000	1007	1000	1000
			OF	lIO				
\$9,999 or less	84.4%	86.3%	85.8%	83.4%	87.3%	88.5%	87.7%	87.8%
\$10,000 - \$19,999	93.6%	93.7%	94.8%	95.8%	92.9%	94.7%	95.1%	94.0%
\$20,000 - \$29,999	97.8%	98.0%	96.7%	95.5%	98.7%	96.8%	98.9%	98.7%
\$30,000 - \$39,999	99.4%	99.1%	98.8%	98.3%	99.2%	97.0%	98.6%	98.3%
\$40,000 or more	99.0%	99.7%	98.7%	99.3%	98.8%	99.3%	99.3%	99.2%
All Households	94.3%	95.1%	94.6%	93.9%	95.0%	95.0%	95.8%	95.6%
			OKLA	НОМА				
\$9,999 or less	78.5%	82.5%	84.6%	76.5%	80.4%	78.9%	80.0%	80.0%
\$10,000 - \$19,999	90.8%	91.2%	93.8%	92.9%	90.0%	95.4%	89.5%	89.2%
\$20,000 - \$29,999	97.8%	96.1%	98.1%	99.5%	95.9%	98.3%	95.6%	98.1%
\$30,000 - \$39,999	100.0%	100.0%	95.2%	100.0%	96.4%	98.0%	97.8%	95.5%
\$40,000 or more	100.0%	98.9%	99.2%	99.1%	98.2%	96.1%	96.0%	96.0%
All Households	91.2%	91.8%	93.0%	91.4%	90.3%	91.8%	90.6%	90.8%
			ORE	GON				
\$9,999 or less	83.5%	82.4%	92.6%	90.3%	88.1%	90.5%	86.8%	87.8%
\$10,000 - \$19,999	90.2%	91.3%	92.6%	98.1%	95.9%	95.0%	94.7%	94.1%
\$20,000 - \$29,999	92.4%	100.0%	100.0%	97.0%	100.0%	96.1%	96.8%	98.4%
\$30,000 - \$39,999	96.8%	92.7%	97.9%	97.0%	98.9%	97.4%	100.0%	100.0%
\$40,000 or more	99.3%	99.3%	98.7%	100.0%	100.0%	97.7%	98.4%	97.1%
All Households	91.8%	92.8%	96.2%	96.4%	96.7%	95.3%	95.3%	95.1%
			PENNS	YLVANIA				
\$9,999 or less	93.4%	92.3%	91.9%	91.8%	92.4%	93.6%	92.1%	92.3%
\$10,000 - \$19,999	97.8%	98.2%	97.6%	95.7%	98.2%	97.0%	97.6%	96.5%
\$20,000 - \$29,999	99.0%	99.0%	98.7%	98.3%	98.1%	98.6%	97.7%	98.7%
\$30,000 - \$39,999	99.7%	99.7%	99.4%	99.4%	98.1%	99.5%	98.8%	97.5%
\$40,000 or more	99.8%	99.6%	99.2%	99.2%	99.4%	99.1%	98.9%	99.1%
All Households	97.8%	97.5%	97.1%	96.6%	97.1%	97.3%	96.9%	96.9%
			RHODE	ISLAND				
\$9,999 or less	87.0%	85.6%	87.6%	92.9%	90.7%	87.6%	92.5%	85.8%
\$10,000 - \$19,999	93.0%	96.0%	96.0%	94.4%	94.3%	91.9%	95.9%	96.3%
\$20,000 - \$29,999	98.2%	98.1%	97.8%	98.8%	97.2%	96.1%	98.5%	96.6%
\$30,000 - \$39,999	98.2%	96.8%	100.0%	98.8%	99.3%	100.0%	98.5%	98.9%
\$40,000 or more	100.0%	98.9%	99.6%	99.0%	98.2%	100.0%	97.7%	97.3%
All Households	94.9%	94.8%	95.9%	96.5%	95.5%	94.6%	96.2%	94.7%
			SOUTH C	AROLINA				
\$9,999 or less	73.1%	76.4%	74.9%	79.5%	80.6%	76.2%	80.5%	89.9%
\$10,000 - \$19,999	88.3%	88.3%	85.7%	90.8%	93.2%	91.3%	92.5%	93.3%
\$20,000 - \$29,999	98.1%	92.6%	94.6%	93.1%	97.3%	95.7%	94.8%	95.3%
\$30,000 - \$39,999	97.3%	96.0%	98.2%	100.0%	96.4%	98.5%	94.5%	96.1%
\$40,000 or more	97.9%	100.0%	100.0%	97.6%	98.9%	100.0%	99.1%	100.0%
All Households	89.2%	89.2%	88.1%	90.9%	92.0%	92.0%	92.1%	94.6%
			SOUTH	DAKOTA				
\$9,999 or less	90.6%	87.5%	87.6%	86.8%	82.7%	90.5%	68.5%	73.8%
\$10,000 - \$19,999	91.5%	93.3%	97.3%	95.9%	93.3%	92.5%	94.1%	93.9%
\$20,000 - \$29,999	97.9%	95.5%	95.4%	97.6%	97.6%	98.8%	95.7%	97.8%
\$30,000 - \$39,999	99.2%	99.2%	100.0%	96.7%	99.0%	96.7%	100.0%	96.9%
\$40,000 or more	97.6%	98.4%	98.2%	99.0%	98.9%	98.8%	98.2%	100.0%
All Households	94.3%	93.6%	94.8%	94.7%	93.1%	94.7%	89.0%	91.4%
					· · · ·			

<sup>\*</sup> Current dollar equivalents are at the end of Table 6.9

TABLE 6.9 - PERCENTAGE OF HOUSEHOLDS WITH TELEPHONE SERVICE IN MARCH

Total Household Income in March 1984 Dollars *	1984	1985	1986	1987	1988	1989	1990	1991
			TENNE					
\$9,999 or less	71.1%	75.0%	79.4%	80.4%	80.5%	86.7%	86.0%	75.6%
\$10,000 - \$19,999	88.3%	91.2%	89.4%	89.5%	93.9%	90.0%	88.2%	93.4%
\$20,000 - \$29,999	94.5%	91.2%	94.1%	95.4%	97.5%	97.6%	97.0%	97.6%
\$30,000 - \$39,999	100.0%	97.5%	100.0%	96.0%	93.7%	97.7%	100.0%	100.0%
\$40,000 or more	100.0%	98.8%	100.0%	97.4%	99.0%	100.0%	99.1%	97.9%
All Households	87.1%	88.0%	89.8%	89.5%	91.6%	93.0%	92.3%	90.8%
			TEX					
\$9,999 or less	74.0%	73.8%	72.8%	77.5%	70.8%	73.3%	77.5%	78.8%
\$10,000 - \$19,999	84.6%	84.5%	85.4%	86.0%	83.9%	84.0%	86.5%	88.8%
\$20,000 - \$29,999	91.7%	90.1%	91.2%	95.8%	95.5%	93.1%	95.9%	94.9%
\$30,000 - \$39,999	97.0%	96.9%	94.5%	96.2%	97.9%	98.2%	98.7%	98.3%
\$40,000 or more	98.5%	98.9%	99.3%	99.0%	98.7%	97.8%	98.5%	99.3%
All Households	88.4%	88.1%	88.1%	90.2%	88.2%	87.8%	90.0%	91.2%
			UTA	AH				
\$9,999 or less	81.5%	87.9%	78.3%	73.0%	79.1%	87.7%	85.3%	96.1%
\$10,000 - \$19,999	88.4%	95.9%	91.2%	91.9%	91.0%	93.6%	96.8%	95.4%
\$20,000 - \$29,999	97.0%	96.9%	98.3%	97.8%	97.2%	99.2%	99.2%	98.2%
\$30,000 - \$39,999	100.0%	97.8%	100.0%	97.8%	92.7%	99.1%	98.4%	98.6%
\$40,000 or more	100.0%	98.2%	100.0%	100.0%	100.0%	98.9%	100.0%	99.0%
All Households	92.4%	95.5%	94.0%	92.9%	92.6%	95.6%	0.0%	97.3%
			VERM	IONT				
\$9,999 or less	75.3%	77.2%	83.5%	90.8%	88.4%	87.7%	90.8%	83.5%
\$9,999 or less \$10,000 - \$19,999	93.3%	90.3%	89.9%	96.4%	93.9%	95.0%	96.4%	94.8%
\$20,000 - \$29,999	96.3%	96.0%	97.7%	95.3%	100.0%	97.3%	90.4%	95.9%
\$30,000 - \$39,999	97.6%	94.0%	100.0%	98.9%	98.7%	98.6%	99.0%	100.0%
\$40,000 - \$39,999 \$40,000 or more	100.0%	97.4%	98.4%	99.0%	100.0%	99.2%	99.0%	100.0%
All Households	91.5%	90.7%	94.1%	95.9%	95.9%	95.8%	96.8%	94.8%
All Households	91.576	30.776			93.976	93.076	90.076	34.076
			VIRG	INIA				
\$9,999 or less	80.4%	82.5%	74.7%	73.1%	80.0%	79.8%	82.1%	71.6%
\$10,000 - \$19,999	90.2%	86.9%	90.2%	91.0%	94.8%	88.7%	89.4%	91.2%
\$20,000 - \$29,999	95.7%	96.9%	94.4%	96.2%	95.0%	96.0%	94.8%	95.6%
\$30,000 - \$39,999	98.2%	98.4%	99.2%	98.7%	98.0%	97.1%	98.3%	99.0%
\$40,000 or more	98.9%	98.3%	98.9%	99.1%	100.0%	98.6%	99.3%	100.0%
All Households	93.2%	92.9%	92.2%	93.0%	94.4%	92.8%	93.4%	92.3%
			WASHIN	IGTON				
\$9,999 or less	82.7%	82.9%	80.2%	81.2%	83.3%	84.8%	92.1%	92.3%
\$10,000 - \$19,999	91.1%	89.5%	92.5%	93.5%	89.8%	96.7%	96.7%	95.6%
\$20,000 - \$29,999	95.9%	96.1%	93.3%	94.6%	96.8%	98.5%	97.0%	98.7%
\$30,000 - \$39,999	96.2%	98.6%	96.7%	99.1%	98.0%	99.1%	99.3%	100.0%
\$40,000 or more	98.4%	97.7%	97.3%	98.5%	99.6%	100.0%	99.4%	100.0%
All Households	92.9%	93.1%	92.1%	93.4%	93.5%	96.6%	97.2%	97.4%
All Flodoctions	J2.J70	30.170			30.070	30.070	37.270	37.470
			WEST VI	RGINIA				
\$9,999 or less	75.7%	74.4%	79.9%	77.1%	75.8%	76.7%	77.1%	77.4%
\$10,000 - \$19,999	88.8%	90.9%	94.0%	91.9%	93.2%	88.6%	89.3%	87.7%
\$20,000 - \$29,999	91.2%	93.8%	97.3%	95.4%	92.7%	93.7%	94.2%	97.8%
\$30,000 - \$39,999	98.9%	97.6%	97.2%	97.2%	97.1%	97.5%	95.3%	99.0%
\$40,000 or more	100.0%	97.1%	98.7%	100.0%	97.2%	97.6%	98.9%	95.3%
All Households	87.3%	88.0%	90.7%	88.7%	88.0%	87.6%	88.7%	89.0%

<sup>\*</sup> Current dollar equivalents are at the end of Table 6.9

TABLE 6.9 - PERCENTAGE OF HOUSEHOLDS WITH TELEPHONE SERVICE IN MARCH

Total Household Income								
in March 1984 Dollars *	1992	1993	1994	1995	1996	1997	1998	1999
			TENNE	COEE				
			TENNE	SSEE				
\$9,999 or less	89.6%	83.0%	84.6%	82.5%	82.6%	89.3%	87.1%	83.3%
\$10,000 - \$19,999		93.1%	91.6%	93.9%	93.4%	92.9%	93.3%	92.9%
\$20,000 - \$29,999	98.0%	99.2%	98.4%	94.4%	99.3%	96.2%	97.7%	97.4%
\$30,000 - \$39,999	97.8%	97.8%	100.0%	100.0%	100.0%	98.3%	95.7%	97.2%
\$40,000 or more	100.0%	99.3%	100.0%	100.0%	97.5%	97.6%	98.3%	98.4%
All Households	94.1%	92.8%	92.9%	92.7%	93.4%	94.1%	93.9%	93.3%
			<b></b>					
			TEX	AS				
\$9,999 or less	80.7%	79.7%	82.6%	82.2%	79.7%	79.6%	83.2%	83.1%
\$10,000 - \$19,999		91.7%	91.9%	88.7%	89.6%	90.6%	90.9%	91.1%
\$20,000 - \$29,999	94.5%	96.5%	93.9%	92.7%	94.3%	94.2%	95.5%	93.9%
\$30,000 - \$39,999	98.0%	98.6%	96.9%	97.6%	97.4%	96.3%	98.0%	94.4%
\$40,000 or more	99.3%	99.0%	98.5%	97.9%	98.2%	97.5%	98.0%	98.1%
All Households	91.8%	92.0%	92.0%	91.0%	91.0%	91.0%	92.4%	92.1%
			UTA	ιН				
			0.,					
\$9,999 or less		86.9%	87.7%	91.2%	84.5%	98.3%	94.1%	89.0%
\$10,000 - \$19,999		95.3%	96.5%	96.4%	95.5%	94.1%	98.5%	94.0%
\$20,000 - \$29,999		96.3%	97.4%	99.5%	97.1%	97.8%	98.8%	97.2%
\$30,000 - \$39,999		100.0%	97.9%	99.1%	99.1%	100.0%	99.0%	98.2%
\$40,000 or more		98.2%	98.9%	100.0%	99.7%	99.3%	98.2%	97.4%
All Households	94.4%	95.6%	96.2%	97.3%	96.0%	97.5%	98.0%	95.6%
			VERM	ONT				
\$9,999 or less	83.6%	87.9%	87.7%	88.4%	91.7%	84.6%	85.8%	89.0%
\$10,000 - \$19,999		88.9%	95.8%	95.3%	96.3%	91.7%	97.2%	96.2%
\$20,000 - \$29,999		97.3%	96.6%	99.2%	93.8%	98.0%	99.0%	95.6%
\$30,000 - \$39,999		96.3%	98.2%	99.1%	97.1%	99.0%	98.3%	96.1%
\$40,000 or more		97.6%	96.1%	100.0%	100.0%	100.0%	98.2%	99.1%
All Households		93.4%	94.7%	96.4%	95.7%	93.9%	95.6%	95.5%
			VIRGI	NIA				
				14174				
\$9,999 or less		84.0%	87.1%	89.6%	86.2%	84.7%	84.7%	79.5%
\$10,000 - \$19,999		87.3%	93.0%	96.0%	96.3%	90.0%	96.1%	92.7%
\$20,000 - \$29,999		97.9%	96.2%	98.8%	97.4%	97.8%	94.3%	98.1%
\$30,000 - \$39,999		99.2%	97.4%	99.0%	98.9%	94.7%	99.1%	93.4%
\$40,000 or more		99.1%	97.9%	99.5%	99.5%	99.1%	99.1%	97.6%
All Households	94.3%	94.1%	94.6%	97.0%	95.8%	93.6%	95.0%	93.2%
			WASHIN	GTON				
\$9,999 or less	87.5%	93.1%	88.8%	89.9%	83.6%	89.0%	87.1%	83.1%
\$10,000 - \$19,999		97.6%	94.9%	95.4%	91.6%	95.3%	91.7%	95.2%
\$20,000 - \$29,999		97.1%	95.1%	95.8%	100.0%	98.4%	99.0%	99.4%
\$30,000 - \$39,999		98.6%	97.7%	98.1%	100.0%	98.7%	96.4%	100.0%
\$40,000 or more		100.0%	99.2%	98.2%	97.1%	98.9%	97.8%	97.8%
All Households		97.4%	95.4%	95.4%	94.4%	96.1%	95.0%	96.0%
			WEST VI	KGINIA				
\$9,999 or less	79.4%	78.6%	78.1%	84.1%	81.7%	83.8%	85.6%	87.9%
\$10,000 - \$19,999	89.2%	93.1%	92.9%	94.4%	96.9%	97.1%	96.2%	94.9%
\$20,000 - \$29,999	96.2%	95.5%	99.3%	97.8%	98.3%	97.4%	97.8%	92.3%
\$30,000 - \$39,999	97.6%	95.7%	98.4%	96.9%	100.0%	100.0%	95.5%	96.8%
\$40,000 or more	97.9%	100.0%	98.6%	98.2%	99.1%	100.0%	99.5%	98.5%
All Households	89.6%	89.4%	90.6%	92.4%	93.1%	93.6%	93.6%	93.0%

<sup>\*</sup> Current dollar equivalents are at the end of Table 6.9

TABLE 6.9 - PERCENTAGE OF HOUSEHOLDS WITH TELEPHONE SERVICE IN MARCH

Total Household Income in March 1984 Dollars *	1984	1985	1986	1987	1988	1989	1990	1991
			WISC	ONSIN				
\$9,999 or less	88.4%	83.5%	81.4%	85.1%	86.1%	88.4%	89.6%	90.4%
\$10,000 - \$19,999	96.0%	95.1%	95.1%	97.7%	96.7%	95.7%	94.9%	95.3%
\$20,000 - \$29,999	98.1%	99.4%	99.5%	98.8%	100.0%	98.7%	98.9%	99.4%
\$30,000 - \$39,999	99.1%	99.2%	100.0%	100.0%	98.5%	100.0%	100.0%	100.0%
\$40,000 or more	100.0%	98.4%	100.0%	100.0%	98.2%	100.0%	100.0%	99.4%
All Households	96.0%	93.8%	94.6%	96.2%	95.8%	96.8%	96.6%	96.8%
			WYO	MING				
\$9,999 or less	74.2%	84.6%	73.1%	85.6%	79.6%	84.3%	83.1%	84.0%
\$10,000 - \$19,999	86.0%	90.6%	92.6%	92.3%	91.1%	96.1%	95.0%	96.6%
\$20,000 - \$29,999	91.7%	91.8%	96.6%	94.8%	99.3%	100.0%	97.0%	98.1%
\$30,000 - \$39,999	100.0%	96.9%	96.0%	98.4%	100.0%	100.0%	100.0%	98.9%
\$40,000 or more	98.0%	97.3%	99.2%	98.8%	98.2%	97.9%	100.0%	100.0%
All Households	89.2%	92.2%	90.7%	93.5%	93.5%	95.4%	95.3%	95.5%
			UNITED STA	ATES TOTAL				
\$9,999 or less	80.1%	80.0%	80.5%	80.8%	81.4%	81.9%	82.9%	83.4%
\$10,000 - \$19,999	90.8%	90.5%	91.3%	90.9%	91.5%	91.6%	91.9%	92.3%
\$20,000 - \$29,999	95.9%	95.7%	95.3%	96.1%	96.5%	96.3%	96.3%	96.9%
\$30,000 - \$39,999	98.3%	98.1%	97.9%	98.0%	98.0%	98.4%	98.4%	98.7%
\$40,000 or more	98.8%	98.9%	98.9%	99.0%	99.1%	99.1%	99.0%	99.2%
All Households	91.8%	91.8%	92.2%	92.5%	92.9%	93.1%	93.4%	93.7%
1984 Dollars			Equivalent in	Current Dollars	3			
\$10,000	\$10,000	\$10,370	\$10,604	\$10,926	\$11,354	\$11,920	\$12,514	\$13,158
\$20,000	\$20,000	\$20,740	\$21,208	\$21,852	\$22,708	\$23,840	\$25,028	\$26,316
\$30,000	\$30,000	\$31,110	\$31,812	\$32,778	\$34,062	\$35,760	\$37,542	\$39,474
\$40,000	\$40,000	\$41,480	\$42,416	\$43,704	\$45,416	\$47,680	\$50,056	\$52,632

<sup>\*</sup> Current dollar equivalents are at the end of Table 6.9

TABLE 6.9 - PERCENTAGE OF HOUSEHOLDS WITH TELEPHONE SERVICE IN MARCH

Total Household Income	4000	4000			4000		4000	4000
in March 1984 Dollars *	1992	1993	1994	1995	1996	1997	1998	1999
			WISC	ONSIN				
\$9,999 or less	90.5%	93.3%	92.8%	93.3%	90.9%	87.8%	86.5%	83.2%
\$10,000 - \$19,999	97.4%	98.2%	96.2%	96.7%	95.9%	94.8%	94.4%	96.4%
\$20,000 - \$29,999	99.7%	97.1%	97.8%	99.6%	98.6%	99.1%	95.8%	99.2%
\$30,000 - \$39,999	100.0%	98.0%	99.4%	99.1%	98.9%	100.0%	98.3%	100.0%
\$40,000 or more	100.0%	100.0%	100.0%	100.0%	99.4%	99.4%	98.5%	100.0%
All Households	97.7%	97.4%	97.1%	97.9%	97.2%	96.4%	94.9%	96.3%
			WYO	MING				
\$9,999 or less	76.4%	85.5%	85.4%	86.2%	87.1%	89.5%	83.4%	91.1%
\$10,000 - \$19,999	95.6%	92.6%	91.5%	93.6%	96.1%	93.9%	93.4%	92.1%
\$20,000 - \$29,999	96.0%	96.8%	96.0%	94.0%	99.2%	97.7%	96.3%	98.3%
\$30,000 - \$39,999	98.8%	98.7%	97.1%	96.4%	98.8%	97.5%	97.7%	97.0%
\$40,000 or more	100.0%	98.8%	98.3%	98.5%	99.1%	98.8%	95.7%	98.2%
All Households	92.8%	94.1%	92.9%	93.6%	95.5%	94.9%	92.6%	95.0%
			UNITED STA	ATES TOTAL				
\$9,999 or less	83.7%	84.8%	85.7%	85.1%	85.4%	86.0%	85.7%	85.5%
\$10,000 - \$19,999	93.2%	93.7%	93.2%	93.7%	93.0%	93.0%	93.7%	92.9%
\$20,000 - \$29,999	96.9%	97.1%	96.2%	96.2%	96.5%	96.5%	96.1%	96.0%
\$30,000 - \$39,999	98.7%	98.5%	97.6%	98.0%	97.6%	97.6%	97.4%	97.2%
\$40,000 or more	99.2%	99.3%	98.8%	98.6%	98.5%	98.2%	98.2%	98.2%
All Households	93.9%	94.2%	93.9%	93.9%	93.9%	94.0%	94.1%	94.0%
1984 Dollars			Equivalent in	Current Dollars	3			
\$10,000	\$13,578	\$13,996	\$14,347	\$14,756	\$15,175	\$15,595	\$15,809	\$16,082
\$20,000	\$27,156	\$27,992	\$28,694	\$29,512	\$30,350	\$31,190	\$31,618	\$32,164
\$30,000	\$40,734	\$41,988	\$43,041	\$44,268	\$45,525	\$46,785	\$47,427	\$48,246
\$40,000	\$54,312	\$55,984	\$57,388	\$59,024	\$60,700	\$62,380	\$63,236	\$64,328

<sup>\*</sup> Current dollar equivalents are at the end of Table 6.9

	In Unit	Available
UNITED STATES	0.4%	0.3%
ALABAMA	4.1%	4.0%
ALASKA	3.4%	2.7%
ARIZONA	2.7%	2.4%
ARKANSAS	3.6%	3.5%
CALIFORNIA	1.1%	1.0%
COLORADO	2.1%	1.9%
CONNECTICUT	2.6%	2.5%
DELAWARE	2.8%	2.4%
DIST OF COLUMBIA	4.6%	4.1%
FLORIDA	1.7%	1.7%
GEORGIA	3.3%	3.1%
HAWAII	3.1%	2.6%
IDAHO	2.5%	2.4%
ILLINOIS	2.4%	2.0%
INDIANA	3.1%	3.0%
IOWA	2.8%	2.6%
KANSAS	3.0%	2.8%
KENTUCKY	3.5%	3.1%
LOUISIANA	3.4%	3.1%
MAINE	2.0%	1.7%
MARYLAND	2.9%	2.8%
MASSACHUSETTS	2.1%	1.9%
MICHIGAN	1.7%	1.6%
MINNESOTA	2.3%	2.2%
MISSISSIPPI	3.9%	3.2%
MISSOURI	3.2%	2.9%
MONTANA	2.5%	2.3%
NEBRASKA	2.2%	2.0%
NEVADA NEW HAMPSHIRE	3.6%	3.5%
_	2.7%	2.4% 2.2%
NEW JERSEY NEW MEXICO	2.3% 3.5%	3.5%
NEW YORK	1.4%	1.3%
NORTH CAROLINA	2.0%	1.8%
NORTH DAKOTA	1.9%	1.7%
OHIO	1.9%	1.7%
OKLAHOMA	3.5%	3.2%
OREGON	3.0%	2.7%
PENNSYLVANIA	1.4%	1.3%
RHODE ISLAND	3.3%	3.2%
SOUTH CAROLINA	3.6%	3.4%
SOUTH DAKOTA	4.0%	3.8%
TENNESSEE	2.9%	2.6%
TEXAS	1.8%	1.6%
UTAH	2.6%	2.5%
VERMONT	3.4%	3.0%
VIRGINIA	3.4%	3.3%
WASHINGTON	2.3%	2.1%
WEST VIRGINIA	3.3%	2.8%
WISCONSIN	2.7%	2.5%
WYOMING	2.8%	2.5%

## TABLE 6.11 CRITICAL VALUES FOR DETERMINING SIGNIFICANT DIFFERENCES BY INCOME

LICDANIC

	TOTA	L	WHIT	E	BLAC	K	HISPANIC ORIGIN	
	In Unit	Available	In Unit	Available	In Unit	Available	In Unit	Available
TOTAL	0.4%	0.3%	0.4%	0.3%	1.6%	1.4%	1.6%	1.6%
UNDER \$5,000	3.8%	3.6%	4.2%	4.0%	7.5%	7.1%	9.6%	9.3%
\$5,000 - \$7,499	2.9%	2.9%	3.2%	3.1%	7.3%	7.1%	8.8%	8.4%
\$7,500 - \$9,999	2.4%	2.2%	2.6%	2.5%	7.2%	6.3%	8.3%	8.2%
\$10,000 - \$12,499	2.1%	1.9%	2.3%	2.1%	7.1%	6.5%	6.9%	6.6%
\$12,500 - \$14,999	2.1%	1.9%	2.2%	1.9%	6.8%	6.3%	7.1%	7.0%
\$15,000 - \$19,999	1.5%	1.3%	1.4%	1.2%	5.7%	5.0%	5.3%	4.9%
\$20,000 - \$24,999	1.2%	1.1%	1.2%	1.1%	3.7%	3.4%	5.0%	4.8%
\$25,000 - \$29,999	1.1%	1.0%	1.1%	1.0%	4.6%	4.3%	4.0%	3.7%
\$30,000 - \$34,999	1.0%	0.9%	1.0%	0.9%	5.1%	4.6%	4.6%	4.1%
\$35,000 - \$39,999	0.9%	0.9%	0.9%	0.9%	4.8%	4.5%	3.7%	3.6%
\$40,000 - \$49,999	0.7%	0.6%	0.7%	0.6%	3.0%	2.8%	4.1%	3.7%
\$50,000 - \$59,999	0.6%	0.6%	0.6%	0.6%	3.2%	3.2%	3.0%	2.7%
\$60,000 - \$74,999	0.6%	0.5%	0.6%	0.5%	4.0%	3.8%	2.1%	2.0%
\$75,000 <b>+</b>	0.4%	0.4%	0.4%	0.4%	2.6%	2.4%	3.0%	2.8%

TABLE 6.12
CRITICAL VALUES FOR DETERMINING SIGNIFICANT DIFFERENCES BY HOUSEHOLD SIZE

	TOTA	L	WHITE		BLAC	K	HISPANIC ORIGIN	
	In Unit	Available	In Unit	Available	In Unit	Available	In Unit	Available
TOTAL	0.4%	0.3%	0.4%	0.3%	1.6%	1.4%	1.6%	1.6%
1 PERSON	0.9%	0.8%	0.9%	0.8%	3.4%	3.2%	5.3%	5.0%
2 - 3	0.4%	0.4%	0.4%	0.4%	2.0%	1.9%	2.3%	2.2%
4 - 5	0.6%	0.6%	0.6%	0.5%	2.9%	2.7%	2.3%	2.0%
6+	1.8%	1.7%	2.0%	1.9%	6.3%	6.0%	4.5%	4.4%

TABLE 6.13
CRITICAL VALUES FOR DETERMINING SIGNIFICANT DIFFERENCES BY HOUSEHOLDER'S AGE

	TOTA	L	WHIT	E	BLAC	K	HISPANIC ORIGIN		
	In Unit	Available	In Unit	Available	In Unit	Available	In Unit	Available	
TOTAL	0.4%	0.3%	0.4%	0.3%	1.6%	1.4%	1.6%	1.6%	
15-24 YRS OLD	2.3%	2.1%	2.4%	2.2%	7.2%	6.6%	5.9%	5.8%	
25-54 YRS OLD	0.5%	0.4%	0.4%	0.4%	2.0%	1.8%	1.9%	1.7%	
55-59 YRS OLD	1.1%	1.0%	1.0%	1.0%	4.8%	4.5%	5.8%	5.4%	
60-64 YRS OLD	1.1%	1.0%	1.1%	1.0%	4.9%	4.5%	6.2%	6.1%	
65-69 YRS OLD	1.1%	1.1%	1.1%	1.1%	5.4%	5.0%	7.2%	7.2%	
70-99 YRS OLD	0.7%	0.7%	0.7%	0.7%	3.6%	3.3%	5.8%	5.4%	

TABLE 6.14
CRITICAL VALUES FOR DETERMINING SIGNIFICANT DIFFERENCES BY LABOR FORCE STATUS

	TOTAL		WHITE		BLACK		HISPANIC ORIGIN	
	In Unit	Available	In Unit	Available	In Unit	Available	In Unit	Available
TOTAL CNP	0.3%	0.3%	0.3%	0.3%	1.4%	1.3%	1.4%	1.3%
EMPLOYED	0.3%	0.3%	0.3%	0.3%	1.5%	1.4%	1.5%	1.5%
UNEMPLOYED	2.0%	1.8%	2.0%	1.9%	5.4%	4.9%	5.8%	5.2%
NOT IN LABOR FORCE	0.5%	0.5%	0.5%	0.5%	2.2%	2.1%	2.0%	1.9%

TABLE 6.15 - SAMPLE SIZE

Total Household Income	4004	4005	4000	4007	4000	4000	4000	4004
in March 1984 Dollars *	1984	1985	1986	1987	1988	1989	1990	1991
			ALAE	BAMA				
\$9,999 or less	271	210	177	221	225	196	210	222
\$10,000 - \$19,999	274	233	155	174	167	212	185	187
\$20,000 - \$29,999	149	132	106	122	134	125	135	142
\$30,000 - \$39,999	111	87	65	95	75	82	83	84
\$40,000 or more	111	89	74	101	119	86	100	93
All Households	916	751	577	713	720	701	713	728
			ALA	SKA				
Ф0 000 I	444	00	00	0.4	400	404	400	400
\$9,999 or less	144	92	82	94	123	124	108	100
\$10,000 - \$19,999	155	155	140	157	126	167	137	149
\$20,000 - \$29,999	161	147	163	131	131	142	151	135
\$30,000 - \$39,999	104	115	140	116	102	114	107	116
\$40,000 or more	290	340	353	297	287	264	274	269
All Households	854	849	878	795	769	811	777	769
			ARI7	ZONA				
			71112	.014/1				
\$9,999 or less	192	173	120	118	112	127	130	147
\$10,000 - \$19,999	235	194	154	158	160	179	189	173
\$20,000 - \$29,999	198	172	139	120	150	134	160	149
\$30,000 - \$39,999	94	88	91	91	87	92	88	91
\$40,000 or more	122	116	123	139	143	138	143	133
All Households	841	743	627	626	652	670	710	693
7 III 1 10 do 0 1 10 do	0	0	02.	020	332	0.0		000
			ARKA	NSAS				
\$9,999 or less	230	263	223	238	223	220	225	220
\$10,000 - \$19,999	233	232	193	176	219	252	224	240
\$20,000 - \$29,999	136	147	144	138	155	155	147	156
\$30,000 - \$39,999	69	69	74	91	88	81	106	98
\$40,000 or more	71	72	70	86	92	89	85	86
All Households	739	783	704	729	777	797	787	800
			CALIF	ORNIA				
\$9,999 or less	1,127	1,013	906	838	816	531	842	923
\$10,000 - \$19,999	1,386	1,252	1,032	1,006	1,073	675	1,061	1,150
\$20,000 - \$29,999	1,071	1,100	944	862	878	559	957	990
\$30,000 - \$39,999	711	756	685	721	707	465	713	688
\$40,000 or more	1,235	1,294	1,245	1,296	1,342	722	1,380	1,365
All Households	5,530	5,415	4,812	4,723	4,816	2,952	4,953	5,116
			COLO	RADO				
Ф0 000 I	405	400	440	400	405	400	450	4.40
\$9,999 or less	185	136	112	136	135	139	153	142
\$10,000 - \$19,999	254	186	128	137	153	176	171	159
\$20,000 - \$29,999	193	172	135	138	135	141	135	155
\$30,000 - \$39,999	157	135	117	98	91	86	82	94
\$40,000 or more	232	177	154	160	150	141	153	152
All Households	1,021	806	646	669	664	683	694	702
			CONNE	CTICUT				
\$9,999 or less	110	102	99	90	105	65	60	80
\$10,000 - \$19,999	136	113	116	115	111	79	85	87
\$20,000 - \$29,999	119	128	121	97	96	111	86	108
\$30,000 - \$39,999	114	103	92	93	100	82	<b>75</b>	71
\$40,000 or more	177	201	229	197	191	183	219	193
All Households	656	647	657	592	603	520	525	539

<sup>\*</sup> Current dollar equivalents are at the end of Table 6.9

TABLE 6.15 - SAMPLE SIZE

	otal Household Income n March 1984 Dollars *	1992	1993	1994	1995	1996	1997	1998	1999
				ALAE	BAMA				
\$1	9,999 or less 10,000 - \$19,999 20,000 - \$29,999	228 193 135	210 189 141	195 189 122	194 178 133	199 172 127	173 180 116	171 163 112	166 131 117
	30,000 - \$39,999 40,000 or more All Households	93 106 755	85 99 724	80 105 691	75 136 716	65 111 674	99 117 685	113 123 682	83 159 656
				ALA	SKA				
\$1 \$2 \$3	9,999 or less 10,000 - \$19,999 20,000 - \$29,999 30,000 - \$39,999 40,000 or more All Households	97 166 128 112 290 793	90 154 139 117 281 781	96 129 130 106 250 711	91 98 115 92 223 619	50 97 90 85 189 511	59 95 88 87 215 544	72 101 88 81 181 523	76 92 97 83 211 559
				ARIZ	ONA				
\$1 \$2 \$3	9,999 or less 10,000 - \$19,999 20,000 - \$29,999 30,000 - \$39,999 40,000 or more All Households	123 163 129 80 136 631	144 172 126 88 117 647	132 180 131 87 126 656	157 194 161 82 153 747	179 207 386 109 144 771	207 217 147 105 150 826	191 240 144 90 176 841	165 233 162 104 203 867
				ARKA	NSAS				
\$1 \$2 \$3	9,999 or less 10,000 - \$19,999 20,000 - \$29,999 30,000 - \$39,999 40,000 or more All Households	229 232 140 83 97 781	234 204 155 77 98 768	210 219 144 65 79 717	191 189 121 86 89 676	199 207 126 87 96 715	198 186 129 87 72 672	209 188 133 64 82 676	189 194 118 70 106 677
				CALIF	ORNIA				
\$1 \$2 \$3	19,999 or less 10,000 - \$19,999 20,000 - \$29,999 30,000 - \$39,999 40,000 or more All Households	970 1,160 923 669 1,298 5,020	1,001 1,116 918 638 1,254 4,927	1,003 1,059 840 537 1,200 4,639	1,048 1,029 800 519 1,194 4,590	983 1,016 714 551 1,113 4,377	996 1,007 758 562 1,173 4,496	913 1,012 737 566 1,237 4,465	916 1,000 801 548 1,260 4,525
				COLO	RADO				
\$1 \$2 \$3	9,999 or less 10,000 - \$19,999 20,000 - \$29,999 30,000 - \$39,999 40,000 or more All Households	141 178 150 90 166 725	152 184 140 107 166 749	138 171 133 102 181 725	124 153 158 119 171 725	103 153 128 122 178 684	133 161 146 122 196 758	118 156 152 114 233 773	104 159 154 118 244 779
				CONNE	CTICUT				
\$1 \$2 \$3	9,999 or less 10,000 - \$19,999 20,000 - \$29,999 30,000 - \$39,999 40,000 or more All Households	60 102 94 83 171 510	90 102 92 92 173 549	85 102 105 76 164 532	95 100 75 66 168 504	85 101 91 66 155 498	97 92 85 60 161 495	93 89 102 62 189 535	96 104 75 65 200 540

<sup>\*</sup> Current dollar equivalents are at the end of Table 6.9

TABLE 6.15 - SAMPLE SIZE

Total Household Income	4004	4005	4000	400-	4.000	4000	4000	
in March 1984 Dollars *	1984	1985	1986	1987	1988	1989	1990	1991
			DELA	WARE				
\$9,999 or less	86	103	111	105	93	102	95	90
\$10,000 - \$19,999	137	147	139	123	104	129	120	133
\$20,000 - \$29,999	111	125	104	102	145	120	127	99
\$30,000 - \$39,999	92	96	83	79	77	98	91	69
\$40,000 or more	129	125	118	132	145	145	142	138
All Households	555	596	555	541	564	594	575	529
7.11.110400110140		000					0.0	020
			DISTRICT O	F COLUMBIA				
\$9,999 or less	140	181	152	115	127	122	161	145
\$10,000 - \$19,999	145	135	163	169	140	135	136	118
\$20,000 - \$29,999	94	109	97	114	119	134	125	109
\$30,000 - \$39,999	73	64	69	67	83	63	68	56
\$40,000 or more	130	134	136	162	165	144	143	123
All Households	582	623	617	627	634	598	633	551
			FLO	RIDA				
<b>*</b>	- 40				242		.=.	
\$9,999 or less	549	614	595	597	610	681	673	703
\$10,000 - \$19,999	622	730	794	783	800	782	837	831
\$20,000 - \$29,999	422	506	544	589	599	623	640	646
\$30,000 - \$39,999	271	301	352	385	428	403	428	389
\$40,000 or more	290	395	490	564	587	648	584	537
All Households	2,154	2,546	2,775	2,918	3,024	3,137	3,162	3,106
			GEO	RGIA				
\$9,999 or less	272	209	180	147	164	168	154	147
\$10,000 - \$19,999	274	217	161	162	157	146	153	159
\$20,000 - \$29,999	192	162	125	121	124	143	128	117
\$30,000 - \$39,999	133	108	89	96	98	88	86	85
\$40,000 or more	168	153	123	146	162	150	147	134
All Households	1,039	849	678	672	705	695	668	642
			HAV	WAII				
\$9,999 or less	101	87	76	73	64	80	80	68
\$10,000 - \$19,999	120	108	109	119	105	108	106	100
\$20,000 - \$29,999	117	92	84	85	91	107	99	89
\$30,000 - \$39,999	110	88	75	76	81	84	74	67
\$40,000 or more	143	153	154	146	181	151	162	170
All Households	591	528	498	499	522	530	521	494
			IDA	AHO				
\$9,999 or less	173	176	167	172	170	182	186	205
\$10,000 - \$19,999	248	210	217	206	224	187	202	213
\$20,000 - \$29,999	151	169	153	165	141	174	164	163
\$30,000 - \$39,999	93	99	96	96	88	87	87	103
\$40,000 - \$39,999 \$40,000 or more	93 79	86	89	69	99	95	126	95
All Households	744	740	722	708	722	725	765	785
All Households	744	740	122	700	122	725	705	700
			ILLII	NOIS				
\$9,999 or less	444	514	527	483	511	480	473	500
\$10,000 - \$19,999	504	501	495	498	474	491	504	504
\$20,000 - \$29,999	437	492	500	470	430	457	475	476
\$30,000 - \$39,999	311	325	356	365	347	343	374	364
\$40,000 or more	456	471	527	522	593	605	616	591
All Households	2,152	2,303	2,405	2,338	2,355	2,376	2,442	2,435
	_,	_,000	_, .00	_,500	_,555	_,5.0	_,	_, 100

<sup>\*</sup> Current dollar equivalents are at the end of Table 6.9

TABLE 6.15 - SAMPLE SIZE

Same	Total Household Income	4000	4000	1004	1005	1000	1007	4000	1000
\$9,999 or less 84 79 79 82 92 89 71 88 \$10,000 - \$19,999 114 102 1110 93 126 109 101 106 95 83 97 99 \$30,000 - \$29,999 173 88 72 66 77 65 68 77 99 \$30,000 - \$39,999 73 88 72 66 77 65 68 77 84 94 94 94 97 503 \$30,000 - \$39,999 73 88 72 66 77 65 68 77 86 87 74 81 81 81 81 81 81 81 81 81 81 81 81 81	in March 1984 Dollars *	1992	1993	1994	1995	1996	1997	1998	1999
\$30,000 - \$19,999   114   102   110   93   126   109   101   100   95   83   20,000 - \$329,999   73   88   72   66   77   65   69   74   74   75   75   75   75   75   75				DELA	WARE				
\$30,000 - \$19,999   114   102   110   93   126   109   101   100   95   83   20,000 - \$329,999   73   88   72   66   77   65   69   74   74   75   75   75   75   75   75	\$9,999 or less	84	79	79	82	92	89	71	88
\$20,000 - \$29,999 115 99 89 89 100 95 83 97 99 \$30,000 - \$29,999 73 89 72 66 77 65 69 74 \$40,000 or more 121 125 120 111 111 112 125 159 136 All Households 507 494 470 452 501 498 497 503 BDISTRICT OF COLUMBIA  ***DISTRICT OF COLUMBIA**  ***DISTRICT OF COLUMBIA**  ***DISTRICT OF COLUMBIA**  ***S10,000 - \$19,999 128 133 124 131 139 124 136 128 \$10,000 - \$29,999 106 97 74 90 97 104 91 85 \$30,000 - \$39,999 54 52 47 66 60 57 55 45 \$40,000 or more 122 138 131 130 123 122 122 128 144 All Households 542 527 505 553 564 561 548 528 \$40,000 or more 122 138 131 130 123 122 122 128 144 All Households 542 527 505 553 564 561 548 528 \$40,000 or more 529 586 584 556 486 506 486 481 505 \$30,000 - \$39,999 54 52 527 505 553 564 561 548 528 \$40,000 or more 529 511 522 512 504 45 506 486 481 505 \$30,000 - \$39,999 54 52 527 505 553 445 468 525 \$40,000 or more 529 511 525 500 445 488 525 \$40,000 or more 529 511 525 500 445 488 525 588 All Households 2,332 2,911 2,862 2,723 2,618 2,608 2,608 2,613 2,691 \$40,000 or more 529 511 525 500 445 488 525 588 All Households 2,332 2,911 2,862 2,723 2,618 2,608 2,608 2,613 2,618 \$50,000 - \$39,999 148 329 332 302 310 328 335 347 \$40,000 or more 529 511 525 530 445 488 525 588 \$40,000 or more 1529 511 2,862 2,723 2,618 2,608 2,608 2,613 2,618 \$50,000 - \$39,999 148 112 2,802 2,723 2,618 2,608 2,608 2,613 2,618 \$50,000 - \$39,999 111 125 131 246 173 145 147 137 137 145 147 147 147 147 147 147 147 147 147 147		114	102	110	93	126	109	101	106
\$40,000 - \$39,999 73 89 72 66 77 65 69 74 \$40,000 or more 121 125 120 111 111 111 152 159 136 All Households 507 494 470 452 501 498 497 503    ***DISTRICT OF COLUMBIA***  ***DISTRICT OF COLUMBIA***  ***S10,000 - \$19,999 108 132 107 129 136 145 154 138 126 128 20,000 - \$29,999 106 97 74 90 97 104 91 85 30,000 - \$39,999 54 52 47 66 60 57 755 45 40,000 or more 122 138 131 130 123 122 128 144 All Households 542 527 505 553 564 561 548 541    ***S40,000 or more 122 138 131 130 123 122 128 144 All Households 542 527 505 553 564 561 564 561 548 528    ***FLORIDA***  ***FLORIDA***  ***S10,000 - \$19,999 820 778 705 745 691 706 678 654   \$20,000 - \$29,999 348 329 372 302 310 328 335 347    ***S40,000 or more 529 511 525 530 445 468 525 586   All Households 2,932 2,911 2,862 2,723 2,618 2,608 2,613 2,691    ***S40,000 or more 529 511 525 530 445 468 525 586   All Households 2,932 2,911 2,862 2,723 2,618 2,608 2,613 2,691    ***S40,000 or more 529 511 525 530 445 468 525 586   All Households 2,932 3,991 11 2,862 2,723 2,618 2,608 2,613 2,691    ***S40,000 or more 529 511 525 530 445 468 525 586   All Households 2,932 3,991 2,811 2,862 2,723 2,618 2,608 2,613 2,691    ***S40,000 or more 529 511 525 530 445 468 525 586   All Households 2,932 3,991									
S40,000 or more   121   125   120   111   111   152   159   136   All Households   507   494   470   452   501   498   497   503   503									
Sample									
\$9,999 or less 132 107 129 136 145 154 138 126 \$10,000 - \$19,999 128 133 124 131 139 124 136 128 \$30,000 - \$29,999 106 97 74 90 97 7104 91 85 \$30,000 - \$39,999 54 52 47 66 60 57 55 45 \$40,000 or more 122 138 131 130 123 122 122 128 144 All Households 542 527 505 553 564 561 548 528 \$40,000 or sess 649 709 774 660 60 57 55 45 \$40,000 or more 122 138 131 130 123 122 122 128 144 All Households 542 527 505 553 564 561 548 528 \$40,000 or sess 649 709 774 660 666 638 594 528 \$40,000 or sess 649 709 774 660 666 666 538 594 598 510,000 - \$19,999 546 584 556 486 506 488 481 506 530,000 - \$29,999 546 584 556 486 506 488 481 506 530,000 - \$29,999 548 329 329 323 302 310 328 335 337 347 \$40,000 or more 529 511 525 530 445 488 525 586 All Households 2,932 2,911 2,862 2,723 2,618 2,608 2,613 2,691 \$30,000 - \$19,999 148 148 149 290 175 209 133 192 \$20,000 - \$29,999 148 148 149 290 175 209 133 192 \$20,000 - \$29,999 148 148 149 290 175 209 133 192 \$20,000 - \$29,999 148 173 145 167 137 345 167 137 345 167 137 79 152 103 108 122 120 \$40,000 or more 177 127 153 264 167 187 213 207 All Households 62 52 53 658 1,194 782 621 846 797 47 38 30,000 - \$19,999 110 81 99 84 82 83 83 101 \$40,000 or more 177 127 153 145 147 136 115 139 All Households 492 501 468 440 458 447 417 438 10AHOUS 53,999 166 154 149 199 149 149 148 143 144 149 149 149 149 149 149 149 149 149									
\$9,999 or less 132 107 129 136 145 154 138 126 \$10,000 - \$19,999 128 133 124 131 139 124 136 128 \$30,000 - \$29,999 106 97 74 90 97 104 91 85 \$30,000 - \$39,999 54 52 47 66 60 57 55 45 \$40,000 or more 122 138 131 130 123 122 128 144 All Households 542 527 505 553 564 561 561 548 528 \$40,000 or more 122 138 131 130 123 122 128 144 All Households 542 527 505 553 564 561 561 548 528 \$40,000 or more 122 138 131 130 123 122 128 144 \$40,000 or more 128 \$40,000 or more 128 \$40,000 or more 128 \$40,000 or more 129 511 525 131 2,662 137 248 248 \$40,000 or more 129 511 52 133 2,618 2,608 2,613 2,691 \$40,000 or more 129 511 52 133 2,641 167 187 213 207 All Households 622 633 658 1,194 782 621 846 794 \$41,000 or more 129 511 525 530 445 546 \$45,000 or more 529 511 52 133 2,618 2,608 2,613 2,691 \$40,000 or more 529 511 52 133 2,618 2,608 2,613 2,691 \$40,000 or more 129 511 525 530 445 546 \$45,000 \$40,000 or more 529 511 522 530 445 546 \$45,000 \$40,000 or more 129 511 525 530 455 540 545 545 545 545 545 545 545 54									
\$10,000 - \$19,999   128   133   124   131   139   124   136   128   \$30,000 - \$29,999   106   97   74   90   97   104   91   85   \$30,000 - \$39,999   54   52   47   66   60   57   55   45   54   54   54   54   54				DISTRICTO	F COLUMBIA				
\$20,000 - \$29,999				129	136	145	154		126
\$40,000 - \$39,999	\$10,000 - \$19,999	128	133	124	131	139	124	136	128
\$40,000 or more 122 138 131 130 123 122 128 144 AII Households 542 527 505 553 564 561 581 588 528    FLORIDA  \$9,999 or less 649 709 744 660 666 638 594 599 \$10,000 - \$19,999 820 778 705 745 691 706 678 654 \$20,000 - \$29,999 586 584 556 486 506 468 481 505 330,000 - \$39,999 348 329 332 302 310 328 35 347 \$40,000 or more 529 511 525 530 445 468 525 586 AII Households 2,932 2,911 2,862 2,723 2,618 2,609 2,613 2,691    \$9,999 or less 165 160 146 242 164 172 151 138 \$10,000 - \$19,999 118 148 148 149 290 175 209 193 192 \$20,000 - \$29,999 111 125 131 246 173 145 167 137 AII Households 622 633 658 1,194 782 821 846 794    \$9,999 or less 61 74 54 64 71 83 821 846 794    HAWAII  \$9,999 or less 61 74 54 64 71 83 85 75 \$10,000 - \$19,999 110 81 99 84 82 82 83 83 101 \$20,000 - \$29,999 110 81 99 84 82 82 83 83 101 \$20,000 - \$29,999 95 97 85 75 97 87 74 73 \$30,000 - \$29,999 95 97 85 75 97 87 74 73 \$30,000 - \$29,999 95 97 85 75 97 87 74 73 \$30,000 - \$29,999 91 100 81 99 84 82 82 83 83 101 \$20,000 - \$29,999 95 97 85 75 97 87 74 73 \$30,000 - \$29,999 95 97 85 75 97 87 74 73 \$30,000 - \$29,999 95 97 85 75 97 87 74 73 \$30,000 - \$29,999 95 97 85 75 97 87 74 73 \$30,000 - \$39,999 166 173 153 145 147 136 115 139 \$40,000 or more 166 173 153 145 147 136 115 139 \$40,000 or more 166 173 153 145 147 136 115 139 \$40,000 or more 166 173 153 145 147 136 115 139 \$40,000 or more 166 173 153 145 147 136 115 139 \$40,000 or more 166 173 153 145 147 136 115 139 \$40,000 or more 166 173 153 145 147 136 115 139 \$40,000 or more 100 100 132 126 121 130 127 156 \$40,000 or more 100 100 132 126 121 130 127 156 \$40,000 or more 100 100 132 126 121 130 127 156 \$40,000 or more 100 100 132 126 121 130 127 156 \$40,000 or more 100 100 132 126 121 130 127 156 \$40,000 or more 100 100 132 126 121 130 127 156 \$40,000 or more 578 550 550 516 519 448 349 369 381 370 345 \$40,000 or more 578 551 540 627 582 574 579 806 290	\$20,000 - \$29,999								85
## FLORIDA  ## FLO									
\$9,999 or less 649 709 744 660 666 638 594 599 \$10,000 - \$19,999 820 778 705 745 691 706 678 654 \$20,000 - \$29,999 586 584 566 486 506 468 481 505 \$330,000 - \$39,999 348 329 332 302 310 328 335 347 \$40,000 or more 529 511 525 530 445 468 525 586 All Households 2,932 2,911 2,862 2,723 2,618 2,608 2,613 2,691 \$\$9,999 or less 165 160 146 242 164 172 151 138 \$10,000 - \$19,999 148 148 148 149 290 175 209 193 192 \$20,000 or more 117 127 153 264 167 187 213 207 All Households 622 633 658 1,194 782 821 846 794 \$\$10,000 or more 117 127 153 264 167 187 213 207 All Households 622 633 658 1,194 782 821 846 794 \$\$\$10,000 - \$19,999 110 81 99 84 82 83 83 101 \$20,000 - \$29,999 110 81 99 84 82 83 83 101 \$20,000 - \$39,999 9 10 10 81 99 84 82 83 83 101 \$20,000 - \$39,999 9 10 10 81 99 84 82 83 83 101 \$20,000 - \$39,999 9 10 10 81 99 84 82 83 83 101 \$20,000 - \$39,999 9 10 10 81 99 84 82 83 83 101 \$20,000 - \$39,999 9 10 10 81 99 84 82 83 83 101 \$20,000 - \$39,999 9 10 10 81 99 84 82 83 83 101 \$20,000 - \$39,999 9 10 10 81 99 84 82 83 83 101 \$20,000 - \$39,999 9 10 10 81 99 84 82 83 83 101 \$20,000 - \$39,999 9 10 10 81 99 84 82 83 83 101 \$20,000 - \$39,999 9 5 97 85 75 97 87 74 73 \$30,000 - \$39,999 9 10 10 81 99 84 82 83 83 101 \$20,000 - \$39,999 9 10 10 81 99 84 82 83 83 101 \$30,000 - \$39,999 9 10 10 81 99 84 82 83 83 101 \$30,000 - \$39,999 9 10 10 81 99 84 82 83 83 101 \$30,000 - \$39,999 9 10 9 10 81 99 84 82 83 83 101 \$30,000 - \$39,999 9 10 9 10 81 99 84 82 83 83 83 101 \$30,000 - \$39,999 9 10 9 10 81 99 84 84 82 83 83 83 101 \$30,000 - \$39,999 9 10 9 10 81 99 84 84 82 83 83 83 101 \$30,000 - \$39,999 9 10 9 10 81 99 84 84 82 83 83 83 101 \$30,000 - \$39,999 9 10 9 10 81 99 84 84 82 83 83 83 101 \$30,000 - \$39,999 9 10 9 10 81 90 90 90 90 90 90 90 90 90 90 90 90 90									
\$9,999 or less 649 709 744 660 666 638 594 599 \$10,000 - \$19,999 820 778 705 745 691 706 678 654 \$20,000 - \$22,9999 586 584 556 486 506 486 481 505 \$330,000 - \$339,999 348 329 332 302 310 328 335 347 \$40,000 or more 529 511 525 530 445 468 525 586 All Households 2,932 2,911 2,862 2,723 2,618 2,608 2,613 2,691  \$9,999 or less 165 160 146 242 164 172 151 138 \$10,000 - \$19,999 148 148 149 290 175 209 193 192 \$20,000 - \$22,999 111 125 131 246 173 145 167 137 \$30,000 - \$339,999 81 73 79 152 103 108 122 120 \$40,000 or more 117 127 153 264 167 187 213 207 All Households 622 633 658 1,194 782 821 846 794  HAWAII  \$9,999 or less 61 74 54 64 71 83 85 75 \$10,000 - \$19,999 110 81 99 84 82 83 83 101 \$20,000 - \$29,999 95 97 85 75 97 87 74 73 \$30,000 - \$339,999 60 76 77 72 61 58 60 50 \$40,000 or more 166 173 153 145 147 136 115 139 All Households 492 501 468 440 458 447 417 438  \$20,000 - \$39,999 170 81 168 173 199 148 149 139 149 148 143 144 \$30,000 - \$39,999 173 96 104 191 192 101 106 109 \$40,000 or more 166 173 153 145 147 136 115 139 All Households 492 501 468 440 458 447 417 473 \$30,000 - \$39,999 73 96 104 91 92 101 106 109 \$40,000 or more 166 154 149 139 149 148 143 144 \$30,000 - \$39,999 73 96 104 91 92 101 106 109 \$40,000 or more 100 100 132 126 121 130 127 156 All Households 713 714 740 674 684 699 741 742  \$39,999 or less 181 164 155 125 155 152 152 152 All Households 713 714 740 674 684 699 741 742  ILLINOIS	All Households	542	527	505	553	564	561	548	528
\$10,000 - \$19,999				FLO	RIDA				
\$10,000 - \$19,999	\$0,000 or loss	640	700	711	660	666	638	504	500
\$20,000 - \$29,999									
\$30,000 - \$39,999									
\$40,000 or more 529 511 525 530 445 488 525 586 All Households 2,932 2,911 2,862 2,723 2,618 2,608 2,613 2,691  ***GEORGIA**  \$9,999 or less 165 160 146 242 164 172 151 138 \$10,000 - \$19,999 148 148 149 290 175 209 193 192 200,000 - \$29,999 81 73 79 152 103 108 122 120 \$40,000 or more 117 127 153 264 167 187 213 207 All Households 622 633 658 1,194 782 821 846 794  ***Secondary or less 61 74 54 64 71 83 85 75 \$10,000 - \$19,999 110 81 99 84 82 83 83 101 \$20,000 - \$29,999 95 97 85 75 97 87 74 73 \$30,000 - \$39,999 60 76 77 72 61 58 40,000 or more 166 173 153 145 147 136 115 139 All Households 492 501 468 440 458 447 417 438  ***Secondary or less 181 164 155 125 155 152 152 145 \$10,000 - \$19,999 166 154 149 139 149 148 143 144 \$30,000 - \$29,999 166 154 149 139 149 148 143 144 \$30,000 - \$29,999 166 154 149 139 149 148 143 144 \$30,000 - \$29,999 166 154 149 139 149 148 143 144 \$30,000 - \$29,999 166 52  148 149 139 149 148 143 144 \$30,000 - \$29,999 166 52  148 149 139 149 148 143 144 \$30,000 - \$29,999 166 52  148 510,000 - \$29,999 166 52  148 510,000 - \$29,999 166 52  148 510,000 - \$29,999 166 52  148 510,000 - \$29,999 166 52  148 510,000 - \$29,999 166 52  148 510,000 - \$29,999 166 52  148 510,000 - \$29,999 166 52  148 510,000 - \$29,999 166 52  148 510,000 - \$20,999 160 52  148 510,000 - \$20,999 160 52  148 510,000 - \$20,999 160 52  148 510,000 - \$20,999 160 52  148 510,000 - \$20,999 160 52  148 510,000 - \$20,999 160 52  148 510,000 - \$20,999 160 52  148 510,000 - \$20,999 160 52  148 510,000 - \$20,999 160 52  148 510,000 - \$20,999 160 52  148 510,000 - \$20,999 160 52  148 510,000 - \$20,999 160 52  148 510,000 - \$20,999 160 52  148 510,000 - \$20,999 160 52  148 510,000 - \$20,999 160 52  148 510,000									
Second									
\$9,999 or less 165 160 146 242 164 172 151 138 \$10,000 - \$19,999 148 148 148 149 290 175 209 193 192 \$20,000 - \$29,999 111 125 131 246 173 145 167 137 \$30,000 - \$39,999 81 73 79 152 103 108 122 120 \$40,000 or more 117 127 153 264 167 187 213 207 All Households 622 633 658 1,194 782 821 846 794 \$									
\$9,999 or less 165 160 146 242 164 172 151 138 \$10,000 - \$19,999 148 148 148 149 290 175 209 193 192 \$20,000 - \$29,999 111 125 131 246 173 145 167 137 \$30,000 - \$39,999 81 73 79 152 103 108 122 120 \$40,000 or more 117 127 153 264 167 187 213 207 \$All Households 622 633 658 1,194 782 821 846 794 \$	All Households	2,952	2,911	2,002	2,723	2,010	2,000	2,013	2,091
\$10,000 - \$19,999				GEO	RGIA				
\$20,000 - \$29,999	\$9,999 or less	165	160	146	242	164	172	151	138
\$30,000 - \$39,999	\$10,000 - \$19,999	148	148	149	290	175	209	193	192
\$40,000 or more 117 127 153 264 167 187 213 207 All Households 622 633 658 1,194 782 821 846 794    HAWAII  \$9,999 or less 61 74 54 64 71 83 85 75 \$10,000 - \$19,999 110 81 99 84 82 83 83 101 \$20,000 - \$29,999 95 97 85 77 72 61 58 60 50 \$40,000 or more 166 173 153 145 145 147 136 115 139 All Households 492 501 468 440 458 447 417 438    \$9,999 or less 181 164 155 125 155 152 152 145 \$10,000 - \$19,999 183 200 200 193 167 168 213 188 \$20,000 - \$29,999 166 154 149 139 149 148 143 144 \$30,000 - \$39,999 73 96 104 91 92 101 106 109 \$40,000 or more 100 100 132 126 121 130 127 156 All Households 713 714 740 674 684 699 741 742    \$9,999 or less 496 521 488 489 369 381 370 345 \$10,000 - \$19,999 556 550 516 519 418 399 433 416 \$20,000 - \$29,999 453 459 451 444 372 348 355 360 \$30,000 - \$39,999 336 346 320 310 257 289 306 290 \$30,000 or more 578 551 540 627 582 574 579 650	\$20,000 - \$29,999	111	125	131	246	173	145	167	137
## HAWAII  ### HAWAII  ### HAWAII  ### HAWAII  ### HAWAII  ### HAWAII  ### HAWAII  #### HAWAII  #### HAWAII  #### HAWAII  #################################	\$30,000 - \$39,999	81	73	79	152	103	108	122	120
\$9,999 or less 61 74 54 64 71 83 85 75 \$10,000 - \$19,999 110 81 99 84 82 83 83 101 \$20,000 - \$29,999 95 97 85 75 97 87 74 73 \$30,000 or more 166 173 153 145 147 136 115 139 All Households 492 501 468 440 458 447 417 438    IDAHO	\$40,000 or more	117	127	153	264	167	187	213	207
\$9,999 or less 61 74 54 64 71 83 85 75 \$10,000 - \$19,999 110 81 99 84 82 83 83 101 \$20,000 - \$29,999 95 97 85 75 97 87 74 73 \$30,000 - \$39,999 60 76 77 72 61 58 60 50 \$40,000 or more 166 173 153 145 147 136 115 139 All Households 492 501 468 440 458 447 417 438 \$10,000 - \$19,999 193 200 200 193 167 168 213 188 \$20,000 - \$19,999 166 154 149 139 149 148 143 144 \$30,000 - \$29,999 166 154 149 139 149 148 143 144 \$30,000 or more 100 100 132 126 121 130 127 156 All Households 713 714 740 674 684 699 741 742 \$\$\$\$1,000 - \$19,999 556 550 516 519 418 399 433 416 \$20,000 - \$29,999 453 459 451 444 372 348 395 306 290 \$40,000 or more 578 551 540 627 582 574 579 650	All Households	622	633	658	1,194	782	821	846	794
\$10,000 - \$19,999				HA	WAII				
\$10,000 - \$19,999	\$0,000 or loss	61	74	E4	64	71	02	95	75
\$20,000 - \$29,999 95 97 85 77 74 73 \$30,000 - \$39,999 60 76 77 72 61 58 60 50 \$40,000 or more 166 173 153 145 147 136 115 139 All Households 492 501 468 440 458 447 417 438    IDAHO									
\$30,000 - \$39,999 60 76 77 72 61 58 60 50 \$40,000 or more 166 173 153 145 147 136 115 139 All Households 492 501 468 440 458 447 417 438 ***IDAHO**  ***IDAHO**  ***IDAHO*									
\$40,000 or more 166 173 153 145 147 136 115 139 All Households 492 501 468 440 458 447 417 438 IDAHO  \$9,999 or less 181 164 155 125 155 152 152 145 \$10,000 - \$19,999 193 200 200 193 167 168 213 188 \$20,000 - \$29,999 166 154 149 139 149 148 143 144 \$30,000 or more 100 100 132 126 121 130 127 156 All Households 713 714 740 674 684 699 741 742  \$9,999 or less 496 521 488 489 369 381 370 345 \$10,000 - \$19,999 556 550 516 519 418 399 433 416 \$20,000 - \$29,999 453 459 451 444 372 348 355 360 \$30,000 - \$39,999 336 346 320 310 257 289 306 290 \$40,000 or more 578 551 540 627 582 574 579 650									
All Households 492 501 468 440 458 447 417 438    Sample									
\$9,999 or less 181 164 155 125 155 152 152 145 \$10,000 - \$19,999 193 200 200 193 167 168 213 188 \$20,000 - \$29,999 166 154 149 139 149 148 143 144 \$30,000 - \$39,999 73 96 104 91 92 101 106 109 \$40,000 or more 100 100 132 126 121 130 127 156 All Households 713 714 740 674 684 699 741 742    Selection of the sele	' '								
\$9,999 or less 181 164 155 125 155 152 152 145 \$10,000 - \$19,999 193 200 200 193 167 168 213 188 \$20,000 - \$29,999 166 154 149 139 149 148 143 144 \$30,000 - \$39,999 73 96 104 91 92 101 106 109 \$40,000 or more 100 100 132 126 121 130 127 156 All Households 713 714 740 674 684 699 741 742    Solution									
\$10,000 - \$19,999				IDA	AHO				
\$20,000 - \$29,999	\$9,999 or less	181	164	155	125	155	152	152	145
\$20,000 - \$29,999	\$10,000 - \$19,999	193	200	200	193	167	168	213	188
\$40,000 or more 100 100 132 126 121 130 127 156 All Households 713 714 740 674 684 699 741 742    Substituting the state of the state o	\$20,000 - \$29,999	166	154	149	139	149	148	143	144
All Households 713 714 740 674 684 699 741 742  ILLINOIS  \$9,999 or less 496 521 488 489 369 381 370 345 \$10,000 - \$19,999 556 550 516 519 418 399 433 416 \$20,000 - \$29,999 453 459 451 444 372 348 355 360 \$30,000 - \$39,999 336 346 320 310 257 289 306 290 \$40,000 or more 578 551 540 627 582 574 579 650	\$30,000 - \$39,999	73	96	104	91	92	101	106	109
\$9,999 or less 496 521 488 489 369 381 370 345 \$10,000 - \$19,999 556 550 516 519 418 399 433 416 \$20,000 - \$29,999 453 459 451 444 372 348 355 360 \$30,000 - \$39,999 336 346 320 310 257 289 306 290 \$40,000 or more 578 551 540 627 582 574 579 650	\$40,000 or more	100	100	132	126	121	130	127	156
\$9,999 or less 496 521 488 489 369 381 370 345 \$10,000 - \$19,999 556 550 516 519 418 399 433 416 \$20,000 - \$29,999 453 459 451 444 372 348 355 360 \$30,000 - \$39,999 336 346 320 310 257 289 306 290 \$40,000 or more 578 551 540 627 582 574 579 650	All Households	713	714	740	674	684	699	741	742
\$10,000 - \$19,999 556 550 516 519 418 399 433 416 \$20,000 - \$29,999 453 459 451 444 372 348 355 360 \$30,000 - \$39,999 336 346 320 310 257 289 306 290 \$40,000 or more 578 551 540 627 582 574 579 650				ILLII	NOIS				
\$10,000 - \$19,999 556 550 516 519 418 399 433 416 \$20,000 - \$29,999 453 459 451 444 372 348 355 360 \$30,000 - \$39,999 336 346 320 310 257 289 306 290 \$40,000 or more 578 551 540 627 582 574 579 650	40.000	400	<b>5</b> 0 /	466	465	0.55	051	0-0	- · -
\$20,000 - \$29,999 453 459 451 444 372 348 355 360 \$30,000 - \$39,999 336 346 320 310 257 289 306 290 \$40,000 or more 578 551 540 627 582 574 579 650									
\$30,000 - \$39,999 336 346 320 310 257 289 306 290 \$40,000 or more 578 551 540 627 582 574 579 650									
\$40,000 or more 578 551 540 627 582 574 579 650									
All Households 2,419 2,427 2,315 2,389 1,998 1,991 2,043 2,061									
	All Households	2,419	2,427	2,315	2,389	1,998	1,991	2,043	2,061

<sup>\*</sup> Current dollar equivalents are at the end of Table 6.9

TABLE 6.15 - SAMPLE SIZE

Total Household Income in March 1984 Dollars *	1984	1985	1986	1987	1988	1989	1990	1991
			INDI	ANA				
\$9,999 or less \$10,000 - \$19,999 \$20,000 - \$29,999 \$30,000 - \$39,999 \$40,000 or more All Households	259 273 220 151 157 1,060	215 247 209 140 159 970	190 237 210 140 148 925	188 215 194 120 130 847	187 245 183 116 128 859	127 187 143 110 124 691	159 177 155 98 104 693	177 158 150 81 111 677
			IO\	WA				
\$9,999 or less \$10,000 - \$19,999 \$20,000 - \$29,999 \$30,000 - \$39,999 \$40,000 or more All Households	228 256 199 116 140 939	191 232 168 82 146 819	172 202 159 94 103 730	161 209 165 102 111 748	169 212 163 114 94 752	158 207 162 96 121 744	167 190 168 105 119 749	176 197 183 114 123 793
			KAN	SAS				
\$9,999 or less \$10,000 - \$19,999 \$20,000 - \$29,999 \$30,000 - \$39,999 \$40,000 or more All Households	171 197 173 111 96 748	138 182 161 119 141 741	158 178 135 107 147 725	149 180 163 96 146 734	150 177 148 100 143 718	140 192 141 98 144 715	166 184 145 96 168 759	154 174 168 106 154 756
			KENT	UCKY				
\$9,999 or less \$10,000 - \$19,999 \$20,000 - \$29,999 \$30,000 - \$39,999 \$40,000 or more All Households	214 208 164 95 103 784	204 189 142 82 88 705	209 204 113 82 86 694	197 167 142 79 84 669	185 181 130 73 97 666	207 186 108 70 101 672	184 162 127 79 100 652	190 157 124 94 99 664
			LOUIS	SIANA				
\$9,999 or less \$10,000 - \$19,999 \$20,000 - \$29,999 \$30,000 - \$39,999 \$40,000 or more All Households	259 185 126 101 120 791	210 180 135 86 112 723	169 148 115 81 121 634	171 119 96 69 119 574	177 138 83 83 111 592	176 143 102 80 85 586	193 112 109 64 92 570	188 128 97 76 89 578
			MA	INE				
\$9,999 or less \$10,000 - \$19,999 \$20,000 - \$29,999 \$30,000 - \$39,999 \$40,000 or more All Households	153 197 153 108 90 701	149 181 126 97 95 648	154 147 135 77 74 587	122 154 133 74 104 587	131 161 131 87 104 614	139 133 137 98 113 620	105 165 117 78 126 591	120 163 99 90 112 584
			MARY	LAND				
\$9,999 or less \$10,000 - \$19,999 \$20,000 - \$29,999 \$30,000 - \$39,999 \$40,000 or more All Households	129 183 183 142 302 939	140 171 151 128 311 901	140 156 153 122 276 847	126 133 142 122 240 763	108 124 131 135 262 760	75 104 95 79 202 555	91 107 123 88 190 599	86 101 111 94 187 579

<sup>\*</sup> Current dollar equivalents are at the end of Table 6.9

TABLE 6.15 - SAMPLE SIZE

Total Household Income in March 1984 Dollars *	1992	1993	1994	1995	1996	1997	1998	1999
III Walcii 1904 Dollais	1332	1333			1550	1557	1550	1333
			INDI	ANA				
\$9,999 or less	153	142	147	122	105	140	123	135
\$10,000 - \$19,999	173	178	171	172	182	163	153	146
\$20,000 - \$29,999	138	147	129	121	153	136	149	135
\$30,000 - \$39,999	84	93	90	60	81	103	111	102
\$40,000 or more	108	110	113	107	119	124	148	150
All Households	656	670	650	582	640	666	684	668
All Households	030	070	030	302	040	000	004	000
			IO\	NA				
\$9,999 or less	158	169	174	138	128	113	118	107
\$10,000 - \$19,999	210	213	202	157	154	188	187	180
\$20,000 - \$29,999	183	176	141	134	142	127	126	135
\$30,000 - \$39,999	119	123	105	107	104	93	93	84
\$40,000 or more	113	102	110	118	119	122	133	141
All Households	783	783	732	654	647	643	657	647
			KAN	SAS				
\$9,999 or less	153	146	151	160	159	139	127	133
\$10,000 - \$19,999	190	216	190	191	174	170	156	159
\$20,000 - \$29,999	172	163	131	136	117	107	135	130
\$30,000 - \$39,999	93	100	102	70	76	70	89	95
\$40,000 or more	139	149	134	127	134	144	144	148
All Households	747	774	708	684	660	630	651	665
			KENT	UCKY				
\$9,999 or less	215	247	219	187	159	174	149	153
\$10,000 - \$19,999	187	159	178	172	147	140	155	144
\$20,000 - \$29,999	123	120	109	107	131	106	99	119
\$30,000 - \$39,999	90	85	57	63	69	109	87	82
\$40,000 or more	103	113	120	115	117	112	142	153
All Households	718	724	683	644	623	641	632	651
			LOUIS	SIANA				
\$9,999 or less	165	169	153	194	177	179	155	188
\$10,000 - \$19,999	144	130	136	156	163	153	157	159
\$20,000 - \$19,999	100	101	93	110	131	126	114	119
				76	70	77	85	
φου,σου φου,σου	76 04	70	64					79
\$40,000 or more	94	83	90	102	91	113	140	144
All Households	579	553	536	638	632	648	651	689
			MA	INE				
\$9,999 or less	132	132	153	132	103	109	113	94
\$10,000 - \$19,999	148	132	157	132	130	130	149	140
\$20,000 - \$29,999	123	129	115	111	134	119	113	123
\$30,000 - \$39,999	85	89	73	57	72	82	67	77
\$40,000 or more	91	89	88	91	81	84	97	116
All Households	579	571	586	523	520	524	539	550
All Households	313	371	300	323	320	324	559	330
			MARY	LAND				
\$9,999 or less	85	91	70	102	92	94	72	77
\$10,000 - \$19,999	111	134	117	124	125	107	111	97
\$20,000 - \$29,999	115	93	101	93	102	94	107	95
\$30,000 - \$39,999	85	94	73	79	66	76	77	92
\$40,000 or more	175	173	164	158	184	180	197	189
All Households	571	585	525	556	569	551	564	550
All Households	371	505	525	990	อบช	JJI	504	550

<sup>\*</sup> Current dollar equivalents are at the end of Table 6.9

TABLE 6.15 - SAMPLE SIZE

Total Household Income								
in March 1984 Dollars *	1984	1985	1986	1987	1988	1989	1990	1991
			MASSAC	HUSETTS				
\$9,999 or less	246	331	420	410	418	414	426	481
\$10,000 - \$19,999	293	378	420	412	412	395	383	414
\$20,000 - \$29,999	262	340	446	388	383	398	370	342
\$30,000 - \$39,999	197	278	371	346	347	311	303	335
\$40,000 or more	345	483	603	651	712	721	761	697
All Households	1,343	1,810	2,260	2,207	2,272	2,239	2,243	2,269
			MICH	IIGAN				
\$9,999 or less	418	523	529	460	476	456	472	541
\$10,000 - \$19,999	408	445	529 527	474	465	454	510	547
\$20,000 - \$29,999	384	385	415	433	432	478	444	440
\$30,000 - \$39,999	273	302	337	332	328	341	368	352
\$40,000 or more	303	429	537	573	600	558	577	550
All Households	1,786	2,084	2,345	2,272	2,301	2,287	2,371	2,430
			MINNE	ESOTA				
\$9,999 or less	201	165	154	130	131	137	120	118
\$10,000 - \$19,999	255	212	161	142	131	134	130	145
\$20,000 - \$29,999	225	175	141	121	124	125	125	118
\$30,000 - \$39,999	197	140	110	94	120	99	86	86
\$40,000 or more All Households	210 1,088	192 884	152 718	157 644	153 659	141 636	153 614	153 620
All Households	1,000	004	710	044	039	030	014	020
			MISSI	SSIPPI				
\$9,999 or less	296	259	254	259	240	249	264	267
\$10,000 - \$19,999	201	222	212	192	205	199	196	218
\$20,000 - \$29,999	148	125	124	113	121	127	139	125
\$30,000 - \$39,999	70	66	67	82	82	81	100	78
\$40,000 or more	79	77	84	84	87	89	80	74
All Households	794	749	741	730	735	745	779	762
			MISS	OURI				
\$9,999 or less	266	249	197	189	188	174	148	156
\$10,000 - \$19,999	294	257	238	214	197	183	173	172
\$20,000 - \$29,999	182	198	193	145	162	114	132	126
\$30,000 - \$39,999	130	134	131	119	114	91	84	79
\$40,000 or more	173	171	148	148	147	120	121	112
All Households	1,045	1,009	907	815	808	682	658	645
			MON	TANA				
\$9,999 or less	230	185	207	201	233	192	207	210
\$10,000 - \$19,999	220	201	207	227	233	221	207	232
\$20,000 - \$19,999	180	143	139	154	152	167	153	160
\$30,000 - \$39,999	104	98	97	90	91	99	121	90
\$40,000 or more	96	102	131	125	106	94	106	101
All Households	830	729	777	797	792	773	793	793
7 111 110 000 110 100	000	720		707	702	7.70	700	700
			NEBR	RASKA				
\$9,999 or less	202	164	167	158	160	156	170	166
\$10,000 - \$19,999	192	209	193	206	204	206	201	199
\$20,000 - \$29,999	155	171	166	158	161	166	147	165
\$30,000 - \$39,999	93	104	99	100	107	100	113	115
\$40,000 or more	109	117	104	106	117	121	130	118
All Households	751	765	729	728	749	749	761	763

<sup>\*</sup> Current dollar equivalents are at the end of Table 6.9

TABLE 6.15 - SAMPLE SIZE

Total Household Income in March 1984 Dollars *	1992	1993	1994	1995	1996	1997	1998	1999
			MASSAC	HUSETTS				
\$9,999 or less \$10,000 - \$19,999 \$20,000 - \$29,999 \$30,000 - \$39,999	455 437 374 323	448 431 387 317	477 415 393 293	487 429 328 328	250 230 189 143	245 247 188 159	251 217 194 136	227 263 173 159
\$40,000 or more All Households	636 2,225	646 2,229	662 2,240	703 2,275	339 1,151	346 1,185	389 1,187	381 1,203
All Flouseriolus	2,220	2,223		IIGAN	1,101	1,100	1,107	1,200
\$9,999 or less \$10,000 - \$19,999 \$20,000 - \$29,999 \$30,000 - \$39,999 \$40,000 or more All Households	523 536 465 340 581 2,445	514 562 449 325 565 2,415	504 534 446 318 542 2,344	480 519 467 332 597 2,395	327 349 287 224 468 1,655	304 366 284 250 477 1,681	312 340 308 221 481 1,662	291 345 278 239 512 1,665
			MINNE	ESOTA				
\$9,999 or less \$10,000 - \$19,999 \$20,000 - \$29,999 \$30,000 - \$39,999 \$40,000 or more All Households	137 164 138 86 120 645	149 154 134 95 149 681	134 134 138 90 156 652	135 145 122 80 151 633	123 158 126 96 182 685	117 147 126 110 176 676	112 141 136 93 209 691	110 127 112 106 226 681
			MISSI	SSIPPI				
\$9,999 or less \$10,000 - \$19,999 \$20,000 - \$29,999 \$30,000 - \$39,999 \$40,000 or more All Households	285 202 129 83 71 770	294 198 131 78 95 796	251 200 115 85 96 747	207 182 106 70 90 655	184 160 106 70 75 595	181 158 118 56 99 612	167 153 114 73 84 591	166 158 97 67 101 589
			MISS	SOURI				
\$9,999 or less \$10,000 - \$19,999 \$20,000 - \$29,999 \$30,000 - \$39,999 \$40,000 or more All Households	192 142 128 81 114 657	188 171 123 98 114 694	171 154 123 96 97 641	130 147 129 79 83 568	110 149 122 90 115 586	120 162 113 92 125 612	118 145 103 95 135 596	98 142 96 99 144 579
			MON	TANA				
\$9,999 or less \$10,000 - \$19,999 \$20,000 - \$29,999 \$30,000 - \$39,999 \$40,000 or more All Households	186 216 142 82 113 739	168 232 148 99 108 755	182 225 145 84 121 757	173 220 152 84 111 740	165 210 141 72 104 692	161 210 136 72 109 688	167 206 146 84 104 707	157 204 159 74 124 718
			NEBR	RASKA				
\$9,999 or less \$10,000 - \$19,999 \$20,000 - \$29,999 \$30,000 - \$39,999 \$40,000 or more All Households	163 204 176 126 113 782	163 205 175 128 125 796	147 191 179 106 129 752	128 193 139 96 131 687	153 157 147 78 119 654	140 170 136 95 122 663	141 169 133 80 147 670	149 163 132 95 149 688

<sup>\*</sup> Current dollar equivalents are at the end of Table 6.9

TABLE 6.15 - SAMPLE SIZE

Total Household Income in March 1984 Dollars *	1984	1985	1986	1987	1988	1989	1990	1991
			NEV	/ADA				
\$9,999 or less	98	88	114	77	97	94	100	124
\$10,000 - \$19,999	143	147	135	138	153	144	159	161
\$20,000 - \$29,999	135	118	101	122	129	143	160	152
\$30,000 - \$39,999	114	104	87	82	94	87	105	107
\$40,000 or more	123	120	106	128	124	134	126	158
All Households	613	577	543	547	597	602	650	702
			NEW HA	MPSHIRE				
\$9,999 or less	104	86	61	65	63	83	77	58
\$10,000 - \$19,999	135	116	111	97	112	81	84	74
\$20,000 - \$29,999	120	111	107	102	100	99	94	83
\$30,000 - \$39,999	86	86	69	82	93	85	85	83
\$40,000 or more	94	107	103	134	149	147	166	136
All Households	539	506	451	480	517	495	506	434
			NEW J	IERSEY				
\$9,999 or less	300	353	375	409	389	355	359	387
\$10,000 - \$19,999	311	363	432	398	398	396	429	406
\$20,000 - \$29,999	292	335	384	384	362	382	351	438
\$30,000 - \$39,999	206	302	377	349	366	346	372	335
\$40,000 or more	382	563	739	740	741	793	821	820
All Households	1,491	1,916	2,307	2,280	2,256	2,272	2,332	2,386
			NEW N	MEXICO				
\$9,999 or less	250	232	202	208	206	242	231	203
\$10,000 - \$19,999	219	214	221	246	249	257	247	235
\$20,000 - \$29,999	163	162	148	154	155	165	175	155
\$30,000 - \$39,999	102	101	102	94	84	80	87	91
\$40,000 or more	129	150	132	112	111	108	137	124
All Households	863	859	805	814	805	852	877	808
			NEW	YORK				
\$9,999 or less	1,044	1,025	1,028	995	971	628	1,000	1,083
\$10,000 - \$19,999	800	914	950	870	885	553	877	879
\$20,000 - \$29,999	663	740	726	745	708	487	766	792
\$30,000 - \$39,999	493	498	542	569	541	376	584	605
\$40,000 or more	676	825	956	947	1,007	677	1,213	1,077
All Households	3,676	4,002	4,202	4,126	4,112	2,721	4,440	4,436
			NORTH (	CAROLINA				
\$9,999 or less	255	434	551	576	575	542	572	563
\$10,000 - \$19,999	294	458	561	588	589	607	611	632
\$20,000 - \$29,999	237	346	474	478	441	471	484	464
\$30,000 - \$39,999	154	220	284	314	323	321	356	329
\$40,000 or more	132	266	368	359	402	422	445	401
All Households	1,072	1,724	2,238	2,315	2,330	2,363	2,468	2,389
			NORTH	DAKOTA				
\$9,999 or less	187	196	173	180	195	175	167	187
\$10,000 - \$19,999	185	206	196	206	213	220	219	217
\$20,000 - \$29,999	157	171	153	153	179	165	176	168
\$30,000 - \$39,999	102	100	113	127	117	115	110	104
\$40,000 or more	108	110	106	97	109	114	97	103
All Households	739	783	741	763	813	789	769	779

<sup>\*</sup> Current dollar equivalents are at the end of Table 6.9

TABLE 6.15 - SAMPLE SIZE

Total Household Income in March 1984 Dollars *	1992	1993	1994	1995	1996	1997	1998	1999
			NEV	/ADA				
\$9,999 or less	112	120	100	120	115	83	119	111
\$10,000 - \$19,999	185	152	136	137	142	156	146	168
\$20,000 - \$29,999	139	149	145	118	107	140	130	169
\$30,000 - \$39,999	93	101	89	98	94	77	102	97
\$40,000 or more	166	126	145	141	131	155	171	186
All Households	695	648	615	614	589	611	668	731
			NEW HA	MPSHIRE				
\$9,999 or less	79	74	66	77	80	77	71	77
\$10,000 - \$19,999	81	85	91	121	98	116	111	85
\$20,000 - \$29,999	88 63	108 82	98 71	82 79	108 64	86 69	88 69	108 73
\$30,000 - \$39,999 \$40,000 or more	132	129	109	111	128	115	148	157
All Households	443	478	435	470	478	463	487	500
			NEW J	ERSEY				
\$9,999 or less	433	453	447	432	284	256	239	252
\$10,000 - \$19,999	452	465	442	426	250	292	258	279
\$20,000 - \$29,999	385	395	389	364	247	205	229	209
\$30,000 - \$39,999	317	307	318	345	226	231	183	207
\$40,000 or more	834	775	790	771	481	522	547	552
All Households	2,421	2,395	2,386	2,338	1,488	1,506	1,456	1,499
			NEW N	MEXICO				
\$9,999 or less	225	216	192	233	287	295	229	241
\$10,000 - \$19,999	199	189	203	211	227	263	245	224
\$20,000 - \$29,999	153	126	112	149	152	144	166	152
\$30,000 - \$39,999 \$40,000 or more	106 122	110 117	96 122	100 117	89 112	91 124	101 142	117 178
All Households	805	758	725	810	867	917	883	912
			NEW	YORK				
\$9,999 or less	1,111	1,067	1,072	1,107	909	899	895	848
\$10,000 - \$19,999	878	941	907	878	751	715	673	650
\$20,000 - \$29,999	741	704	681	673	559	533	535	522
\$30,000 - \$39,999	560	546	517	447	407	438	384	406
\$40,000 or more	1,049	971	931	959	779	804	863	861
All Households	4,339	4,229	4,108	4,064	3,405	3,389	3,350	3,287
			NORTH (	CAROLINA				
\$9,999 or less	583	567	530	512	278	261	229	281
\$10,000 - \$19,999	633	619	600	511	288	314	311	283
\$20,000 - \$29,999	444	437	429	390	221	249	237	232
\$30,000 - \$39,999	331	334	314	261	156	191	171	169
\$40,000 or more All Households	398 2,389	443 2,400	405 2,278	390 2,064	249 1,192	290 1,305	290 1,238	304 1,269
All Households	2,309	2,400	2,210	2,004	1,192	1,303	1,230	1,209
			NORTH	DAKOTA				
\$9,999 or less	195	168	180	173	161	158	162	163
\$10,000 - \$19,999	221	227	237	197	172	162	161	181
\$20,000 - \$29,999	170	177	157	145	116	148	133	89
\$30,000 - \$39,999 \$40,000 or more	97 97	78 107	100 119	94 92	94 91	84 89	85 103	91 113
All Households	780	757	793	92 701	634	641	644	637
			. 30					

<sup>\*</sup> Current dollar equivalents are at the end of Table 6.9

TABLE 6.15 - SAMPLE SIZE

Total Household Income in March 1984 Dollars *	1984	1985	1986	1987	1988	1989	1990	1991
			ОН	Ю				
<b>A . . . . .</b>	400		4=0					=00
\$9,999 or less	462	501	479	495	509	518	503	533
\$10,000 - \$19,999 \$20,000 - \$29,999	531 485	546 503	540 491	555 491	577 522	544 509	608 504	644 493
\$30,000 - \$29,999	308	357	376	355	360	384	366	365
\$40,000 or more	373	404	486	497	521	519	551	570
All Households	2,159	2,311	2,372	2,393	2,489	2,474	2,532	2,605
	_,	_,			_,	_,	_,	_,,,,,
			OKLAF	IOIVIA				
\$9,999 or less	228	189	196	170	189	184	178	177
\$10,000 - \$19,999	245	214	202	189	180	169	187	214
\$20,000 - \$29,999	159	151	167	128	131	130	115	137
\$30,000 - \$39,999	113	106	105 127	78 124	87	71	80	82 111
\$40,000 or more All Households	144 889	155 815	797	689	119 706	128 682	131 691	721
			OREC	SON				
\$9,999 or less	181	137	123	126	134	107	119	129
\$10,000 - \$19,999	197	196	150	133	124	143	157	161
\$20,000 - \$29,999	184	135 95	108 76	142	133 87	131 98	132 94	140
\$30,000 - \$39,999 \$40,000 or more	111 118	95 122	76 104	85 99	103	98 110	94 108	84 127
All Households	791	685	561	585	581	589	610	641
			PENNSY	Ι ΜΑΝΙΑ				
<b>*</b>						400		= 40
\$9,999 or less	575	602	533	494	539	493	513	549
\$10,000 - \$19,999 \$20,000 \$20,000	564 488	656 475	652	625 497	585 509	608 493	590	648
\$20,000 - \$29,999 \$30,000 - \$39,999	466 297	475 321	500 358	326	353	493 354	488 361	522 352
\$40,000 or more	369	410	470	469	493	508	554	513
All Households	2,293	2,464	2,513	2,411	2,479	2,456	2,506	2,584
			RHODE I	ISLAND				
Ф0 000 I	4.47	4.44			07	407	404	00
\$9,999 or less	147	141	115	101	97	107	104	88
\$10,000 - \$19,999 \$20.000 - \$29.999	143 124	129 127	109 109	110 105	117	109 90	121 109	121 105
\$20,000 - \$29,999 \$30,000 - \$39,999	96	82	82	85	100 89	90 81	86	63
\$40,000 or more	95	98	99	117	119	145	125	123
All Households	605	577	514	518	522	532	545	500
			SOUTH C	AROLINA				
40.000	.=0				400	400		
\$9,999 or less	178	151	183	186	163	192	228	171
\$10,000 - \$19,999 \$20,000 - \$29,999	178	159 121	168 115	172 144	177 140	174 160	204 141	173
\$20,000 - \$29,999 \$30,000 - \$39,999	132 68	81	78	90	140	160	141	164 102
\$40,000 or more	66	104	135	138	144	147	142	148
All Households	622	616	679	730	739	784	824	758
,	V==	0.0			. 00		<u></u>	
			SOUTH D					
\$9,999 or less	253	232	225	232	222	196	218	189
\$10,000 - \$19,999	249	218	260	255	248	234	203	247
\$20,000 - \$29,999	185	190	169	182	184	158	185	167
\$30,000 - \$39,999	85	104	90	104	98	91	98	114
\$40,000 or more	99	96	96	91	118	129	109	95
All Households	871	840	840	864	870	808	813	812

<sup>\*</sup> Current dollar equivalents are at the end of Table 6.9

TABLE 6.15 - SAMPLE SIZE

Total Household Income								
in March 1984 Dollars *	1992	1993	1994	1995	1996	1997	1998	1999
			OH	HIO				
\$9,999 or less	554	541	543	548	378	397	364	357
\$10,000 - \$19,999	636	639	641	578	438	439	449	429
\$20,000 - \$29,999	505	521	461	477	306	316	319	287
\$30,000 - \$39,999	371	400	353	317	268	247	264	263
\$40,000 or more	503	521	543	516	442	423	475	538
All Households	2,569	2,622	2,541	2,436	1,832	1,822	1,871	1,874
			OKLA	HOMA				
\$9,999 or less	212	219	223	217	213	219	186	176
\$10,000 - \$19,999	182	197	189	203	214	212	202	185
\$20,000 - \$29,999	131	125	156	134	127	136	165	145
\$30,000 - \$39,999	100	91	85	95	81	93	86	98
\$40,000 or more	116	121	108	119	118	125	129	156
All Households	741	753	761	768	753	785	768	760
			ORE	GON				
\$9,999 or less	135	136	122	131	112	115	119	133
\$10,000 - \$19,999	169	152	152	167	150	163	148	131
\$20,000 - \$29,999	135	108	132	128	136	129	110	115
\$30,000 - \$39,999	95	102	74	93	94	78	83	89
\$40,000 or more	121	141	143	123	131	133	160	169
All Households	655	639	623	642	623	618	620	637
			PENNS	YLVANIA				
\$9,999 or less	560	590	563	547	456	445	418	407
\$10,000 - \$19,999	612	626	604	609	470	494	445	461
\$20,000 - \$29,999	500	482	479	491	413	387	383	373
\$30,000 - \$39,999	387	332	311	339	307	276	280	273
\$40,000 or more	509	520	519	522	473	491	524	572
All Households	2,568	2,550	2,476	2,508	2,119	2,093	2,050	2,086
			RHODE	ISLAND				
\$9,999 or less	116	121	119	118	143	141	137	119
\$10,000 - \$19,999	115	127	111	125	103	88	110	105
\$20,000 - \$29,999	106	109	99	101	106	114	76	72
\$30,000 - \$39,999	72	69	80	72	87	73	54	69
\$40,000 or more	106	100	116	113	103	111	143	165
All Households	515	526	525	529	542	527	520	530
			SOUTH C	CAROLINA				
\$9,999 or less	183	179	201	147	133	105	122	123
\$10,000 - \$19,999	181	184	174	147	131	132	125	138
\$20,000 - \$29,999	129	136	121	99	82	107	108	91
\$30,000 - \$39,999	105	105	67	69	60	66	58	79
\$40,000 or more	142	126	137	118	99	112	127	112
All Households	740	730	700	580	505	522	540	543
			SOUTH	DAKOTA				
\$9,999 or less	199	229	223	189	175	179	147	132
\$10,000 - \$19,999	257	242	232	203	180	187	182	175
\$20,000 - \$29,999	171	196	182	161	149	150	126	130
\$30,000 - \$39,999	98	105	105	94	69	70	73	72
\$40,000 or more	94	107	115	121	113	98	111	129
All Households	819	879	857	768	686	684	639	638

<sup>\*</sup> Current dollar equivalents are at the end of Table 6.9

TABLE 6.15 - SAMPLE SIZE

Total Household Income								
in March 1984 Dollars *	1984	1985	1986	1987	1988	1989	1990	1991
			TENNI	ESSEE				
			IEININ	ESSEE				
\$9,999 or less	256	249	194	212	198	199	213	190
\$10,000 - \$19,999	229	214	201	188	180	196	164	212
\$20,000 - \$29,999	154	141	123	134	143	133	132	129
\$30,000 - \$39,999	96	94	72	73	79	79	86	81
\$40,000 or more	107	111	78	87	110	115	105	104
All Households	842	809	668	694	710	722	700	716
			TE	XAS				
\$9,999 or less	698	703	687	714	735	782	801	721
\$10,000 - \$19,999	787	785	750	734	759	800	813	818
\$20,000 - \$29,999	602	637	552	550	509	612	562	601
\$30,000 - \$39,999	410	390	404	379	429	345	387	377
\$40,000 or more	605	606	615	597	586	567	567	547
All Households	3,102	3,121	3,008	2,974	3,018	3,106	3,130	3,064
			UI	TAH .				
\$9,999 or less	165	119	84	93	92	103	92	109
\$10,000 - \$19,999	221	165	154	150	170	171	157	169
\$20,000 - \$29,999	208	155	131	150	135	133	144	147
\$30,000 - \$39,999	109	97	78	93	94	102	108	94
\$40,000 or more	131	132	119	123	127	97	131	121
All Households	834	668	566	609	618	606	632	640
			VER	MONT				
\$9,999 or less	132	106	81	101	108	84	75	90
\$10,000 - \$19,999	175	140	111	131	134	120	115	127
\$20,000 - \$29,999	114	109	106	112	104	110	111	101
\$30,000 - \$39,999	89	85	79	82	82	72	81	67
\$40,000 or more	78	80	112	99	106	116	109	106
All Households	588	520	489	525	534	502	491	491
			VIRO	SINIA				
\$9,999 or less	167	154	134	122	137	138	152	144
\$10,000 - \$19,999	237	214	163	167	173	164	169	180
\$20,000 - \$29,999	215	190	143	165	173	142	148	166
\$30,000 - \$39,999	163	137	132	123	98	112	111	139
\$40,000 or more	267	240	202	239	263	264	283	226
All Households	1,049	935	774	816	844	820	863	855
			WASHI	NGTON				
¢0,000 or loss	160	100	111	100	100	07	104	400
\$9,999 or less	160	126	114	123	122	97 454	104	109
\$10,000 - \$19,999 \$20,000 - \$29,999	229 210	182 171	156 129	138 133	154 131	154	176	185
\$20,000 - \$29,999 \$30,000 - \$39,999	136	117	95	100	107	139 120	143 131	152 125
\$40,000 - \$39,999 \$40,000 or more	170	167	143	153	151	167	175	155
All Households	905	763	637	647	665	677	729	726
All Households	303	703	037	047	005	011	725	720
			WEST \	/IRGINIA				
\$9,999 or less	216	203	235	243	238	227	207	207
\$10,000 - \$19,999	205	201	215	191	191	207	217	200
\$20,000 - \$29,999	126	132	111	129	131	131	134	134
\$30,000 - \$39,999	74	78	76	76	71	71	83	91
\$40,000 or more	68	75	69	67	73	84	89	76
All Households	689	689	706	706	704	720	730	708

<sup>\*</sup> Current dollar equivalents are at the end of Table 6.9

TABLE 6.15 - SAMPLE SIZE

Total Household Income in March 1984 Dollars *	1992	1993	1994	1995	1996	1997	1998	1999
			TENN	ESSEE				
\$9,999 or less \$10,000 - \$19,999 \$20,000 - \$29,999 \$30,000 - \$39,999 \$40,000 or more All Households	213 219 145 89 114 780	216 223 140 94 103 776	216 197 141 77 95 726	173 174 142 72 105 666	153 186 118 84 96 637	172 159 120 98 106 655	142 185 122 90 106 645	140 165 130 90 131 656
			TE	XAS				
\$9,999 or less \$10,000 - \$19,999 \$20,000 - \$29,999 \$30,000 - \$39,999 \$40,000 or more All Households	755 796 571 334 517 2,973	770 787 521 342 538 2,958	744 810 502 331 554 2,941	709 717 490 314 565 2,795	667 668 491 304 531 2,661	627 699 481 317 559 2,683	657 657 487 336 576 2,713	602 720 502 321 632 2,777
			TU	ГАН				
\$9,999 or less \$10,000 - \$19,999 \$20,000 - \$29,999 \$30,000 - \$39,999 \$40,000 or more All Households	135 169 129 80 104 617	95 132 136 94 120 577	75 145 125 100 121 566	110 141 131 89 133 604	77 167 142 107 125 618	74 177 135 102 136 624	83 133 126 118 166 626	87 126 123 93 172 601
			VERI	MONT				
\$9,999 or less \$10,000 - \$19,999 \$20,000 - \$29,999 \$30,000 - \$39,999 \$40,000 or more All Households	111 120 94 67 100 492	79 110 106 70 67 432	88 112 104 56 82 442	89 119 94 74 112 488	99 131 110 71 96 507	112 134 92 88 81 507	103 129 109 65 107 513	82 122 96 72 112 484
			VIRO	GINIA				
\$9,999 or less \$10,000 - \$19,999 \$20,000 - \$29,999 \$30,000 - \$39,999 \$40,000 or more All Households	120 175 153 111 217 776	120 157 151 126 215 769	124 172 126 108 214 744	171 252 218 183 357 1,181	132 169 135 86 195 717	132 169 139 96 211 747	141 144 118 100 233 736	118 165 122 93 251 749
			WASHI	INGTON				
\$9,999 or less \$10,000 - \$19,999 \$20,000 - \$29,999 \$30,000 - \$39,999 \$40,000 or more All Households	108 155 137 102 170 672	105 145 149 82 157 638	109 135 123 96 160 623	129 174 130 75 155 663	111 152 124 87 155 629	116 169 105 86 167 643	110 119 136 101 203 669	94 122 134 115 218 683
			WEST \	/IRGINIA				
\$9,999 or less \$10,000 - \$19,999 \$20,000 - \$29,999 \$30,000 - \$39,999 \$40,000 or more All Households	217 213 130 84 81 725	245 214 110 69 68 706	219 208 132 64 74 697	223 195 125 76 79 698	214 195 127 68 98 702	224 181 119 68 96 688	206 168 134 78 96 682	206 185 120 64 107 682

<sup>\*</sup> Current dollar equivalents are at the end of Table 6.9

TABLE 6.15 - SAMPLE SIZE

Total Household Income								
in March 1984 Dollars *	1984	1985	1986	1987	1988	1989	1990	1991
			WISCO	ONSIN				
\$9,999 or less	175	221	172	161	157	135	154	163
\$10,000 - \$19,999	246	191	192	163	184	174	197	209
\$20,000 - \$29,999	191	154	171	179	142	164	180	172
\$30,000 - \$39,999	144	117	121	123	130	130	128	137
\$40,000 or more	149	126	128	157	167	169	169	169
All Households	905	809	784	783	780	772	828	850
			WYON	MING				
\$9,999 or less	106	101	119	99	94	103	87	111
\$10,000 - \$19,999	145	131	140	107	102	127	131	120
\$20,000 - \$29,999	140	133	82	83	92	96	110	113
\$30,000 - \$39,999	81	91	81	74	80	85	84	84
\$40,000 or more	97	113	106	88	114	97	106	94
All Households	569	569	528	451	482	508	518	522
			UNITED STA	TES TOTAL				
\$9,999 or less	13,633	13,345	12,825	12,530	12,661	11,801	12,676	13,007
\$10,000 - \$19,999	14,753	14,478	13,991	13,578	13,729	13,014	13,841	14,240
\$20,000 - \$29,999	11,789	11,789	11,303	11,263	11,185	10,831	11,527	11,637
\$30,000 - \$39,999	7,968	8,053	8,176	8,157	8,326	7,637	8,337	8,182
\$40,000 or more	10,536	11,609	12,198	12,457	13,074	12,052	13,560	12,863
All Households	58,679	59,274	58,493	57,985	58,975	55,335	59,941	59,929

<sup>\*</sup> Current dollar equivalents are at the end of Table 6.9

TABLE 6.15 - SAMPLE SIZE

Total Household Income								
in March 1984 Dollars *	1992	1993	1994	1995	1996	1997	1998	1999
			WISC	ONSIN				
\$9,999 or less	141	158	158	119	108	130	119	113
\$10,000 - \$19,999	216	196	196	170	145	150	149	154
\$20,000 - \$29,999	178	173	149	159	151	140	155	139
\$30,000 - \$39,999	136	137	134	105	133	113	99	114
\$40,000 or more	160	191	162	167	179	196	183	187
All Households	831	855	799	720	716	729	705	707
			WYO	MING				
\$9,999 or less	109	102	114	120	150	138	157	129
\$10,000 - \$19,999	138	137	118	150	167	180	150	164
\$20,000 - \$29,999	118	108	90	114	119	118	131	126
\$30,000 - \$39,999	89	75	76	105	90	90	93	93
\$40,000 or more	82	95	78	109	112	105	117	128
All Households	536	517	476	598	638	631	648	640
			UNITED STA	ATES TOTAL				
\$9,999 or less	13,224	13,325	13,015	12,867	11,130	11,103	10,608	10,304
\$10,000 - \$19,999	14,329	14,174	13,768	13,540	11,833	11,998	11,625	11,542
\$20,000 - \$29,999	11,289	11,169	10,631	10,513	9,271	9,061	9,176	9,016
\$30,000 - \$39,999	7,875	7,910	7,342	7,275	6,482	6,714	6,607	6,714
\$40,000 or more	12,502	12,392	12,323	12,746	10,966	11,435	12,337	13,209
All Households	59,219	58,970	57,079	56,941	49,682	50,311	50,353	50,785

<sup>\*</sup> Current dollar equivalents are at the end of Table 6.9

#### 7. Rates and Price Indices

This section contains information on telephone price indices and rate levels.<sup>1</sup> It describes and presents a series of price indices maintained by the Bureau of Labor Statistics (BLS). It also discusses rate levels and changes in average rate levels.

#### A. Telephone Service Price Indices

The BLS collects a variety of information on telephone service as part of three separate programs -- the Consumer Price Index (CPI), the Producer Price Index (PPI), and the Consumer Expenditure Survey. They can be found on the internet at <a href="http://www.bls.gov/datahome.htm">http://www.bls.gov/datahome.htm</a> on the World Wide Web. The monthly price indices represent prices sampled in the middle of the month.

A Consumer Price Index for telephone services was first published in 1935.<sup>2</sup> Since that time, telephone prices have tended to increase at a slower pace than most other prices. Table 7.1 shows long-run changes in the Consumer Price Indices for all items, all services, telephone services, each of the seven major categories that currently constitute the overall CPI, and several services that are often characterized as public utilities. The price of telephone service has increased less rapidly than the prices of most of these categories when viewed over a long period of time. Chart 7.1 shows the levels of the overall CPI and the CPI for telephone services over time.

The CPI index of telephone services is based on a "market basket" intended to represent the telephone-related expenditures of a typical urban household. It includes both local and long distance services. The annual rate of change during recent years is shown in Table 7.2 for the overall CPI (which measures the impact of inflation on consumers), and the CPI for telephone services. In addition, Table 7.2 shows the Gross Domestic Product chain-type price index (which reflects inflation throughout the economy) prepared by the Bureau of Economic Analysis. Chart 7.2 shows the changes in the overall CPI and the CPI for telephone services over time.

For 1999 the nation's overall level of prices (measured by the CPI for all items) rose by 2.7%. The CPI for telephone services rose by 0.4% during 1999. The CPI for telephone services is composed of three subindices. During 1999, the local service component (including subscriber line charges) rose by 2.8%, while the price index for interstate toll calls fell by 0.7%, and the price index for state toll calls fell by 1.6%. The changes in these subindices over time are shown in Chart 7.3.

2 BLS publishes two sets of Consumer Price Indices. The CPI-U, used herein, is based on expenditures of all urban consumers. The CPI-W series is based on expenditures of urban wage earners and clerical workers.

For more detailed information, see *Reference Book of Rates, Price Indices, and Household Expenditures for Telephone Service*, published by the FCC's Industry Analysis Division in June 1999.

The Bureau of Labor Statistics publishes a number of price indices related to local telephone service, two of which are important to the monitoring program. The CPI index of local telephone charges is based on a broadly defined "market basket" of local services that includes monthly service charges, message unit charges, leased equipment, installation, service enhancements (such as tone dialing and call waiting), taxes, subscriber line charges, and all other consumer expenditures associated with local telephone services except long distance charges. In contrast, the PPI index of monthly residential rates is much more narrowly defined. It is based only on monthly service charges for residential service, optional tone dialing service, and subscriber line charges. It excludes taxes and all other telephone service charges. The annual rates of change for these two indices are presented in Table 7.3.

CPI data are available for intrastate toll and interstate toll services since December 1977. Table 7.3 also presents the annual changes in these series for recent years.

Price indices are less reliable when industries are changing rapidly. For example, in 1992, long distance carriers began to increase basic long distance rates while at the same time greatly expanding their range of discount offerings aimed at medium and heavy users of long distance service. The fixed market basket of toll calls measured for the CPI did not fully reflect these discounts. In 1998, the CPI for telephone services was altered to include cellular telephone services, making the new index not directly comparable to prior years. In 1995, BLS made major changes to the PPI telephone series, and there are no data after July 1995 comparable with prior data. At that time the BLS introduced revenue-weighted telephone price indices. The new indices categorize the telephone industry into much finer detail, though the new series are not comparable to the old in many categories. Because of these sorts of difficulties, measures of average revenues are sometimes used as alternatives to price indices.

Monthly data for the CPI telephone indices are shown in Table 7.4. Monthly data for the new CPI indices are shown in Table 7.5, and the current PPI indices are shown in Table 7.6.<sup>3</sup>

#### B. Information on Rate Levels

Local rates are regulated by state regulatory agencies and vary greatly from area to area. Characterization of any rate as "typical" is therefore difficult. Table 7.7 presents average local residential rates in urban areas. The price indices published by the BLS indicate percentage changes in the price of the telephone services. The BLS does not publish the actual level of rates. The averages shown in Table 7.7 are based on an FCC survey using the same sampling areas and weights used by the BLS in constructing the Consumer Price Index. In October 1999 the national average for the representative total residential service charge was \$19.87 monthly. The average charge for connecting new phone service was \$43.88.

Table 7.8 presents average monthly local rates for single-line business customers in urban areas. Like the residential rates presented above, they are based on a FCC survey using the same

\_

The discontinued Producer Price Indices through July 1995 can be found in Table 5.6 of the May 1997 Monitoring Report in CC Docket No. 87-339.

sampling areas and weights used by the BLS in constructing the Consumer Price Index. In October 1999, the representative average monthly charge was \$41.00, while the average charge for connecting phone service was \$72.48. Table 7.9 presents comparable data for businesses with a key system line, showing an average monthly charge of \$50.09 in October 1999, and an average connection charge of \$176.67. Table 7.10 presents comparable data for business with a PBX trunk, showing an average monthly charge of \$53.65 in October 1999 and an average connection charge of \$176.26.

Basic schedule rates of AT&T, MCI, and Sprint for representative directly dialed interstate long distance calls are shown on an annual basis for 1980 through 1999 in Table 7.11 for residential customers and Table 7.12 for business customers. Higher charges apply to other types of calls, such as those using operator assistance. Lower prices are available through calling plans and other volume discounts. In 1993, AT&T first began to charge different rates to residential and business customers. Since 1984, as a result of telephone rates becoming less distance sensitive, basic schedule charges for directly dialed interstate calls have fallen for calls over longer distances and risen for calls over shorter distances.

Table 7.13 contains average revenue per minute for interstate calls. From 1984 to 1994, AT&T's average revenue per minute declined from 32 cents per minute to 18 cents per minute -- a drop of over 40%. Table 7.13 also shows revenue-per-minute estimates calculated by the FCC staff for all carriers. These estimates show that billed revenue per minute has continued to decline for both international and domestic services.

# C. Subscriber Line and Access Charges

Long distance companies rely on the loops, switches, and transport facilities of local telephone companies for access to their customers. As a result, local telephone companies recover a portion of their costs from long distance companies accessing their networks. Both the manner in which these access charges have been assessed and the proportion of the costs they have recovered have varied considerably over time.

In the early 1980s, AT&T provided about three-quarters of the nation's local telephone service and almost all interstate long distance service. Because revenue sharing was largely an internal process for AT&T, it was able to charge prices above cost for long distance calls and share the revenues with local telephone companies. These transfers, while reducing the pressures on the local companies to raise monthly local rates, contributed to inefficiently high long distance rates. The high rates were responsible for suppressing demand for long distance calls and inducing large corporations to bypass the public switched network. Moreover, while such revenue sharing arrangements were sustainable in an industry where one firm monopolized both long distance and local service, they were not compatible with a competitive long distance industry.

In mid-1984 the FCC, in cooperation with a Federal-State Joint Board comprised of both federal and state regulators, introduced sweeping changes to the way that local companies charged for their services. The historic method of sharing revenues was replaced with a new system of access charges that provided a uniform method for local telephone companies to charge for the origination and termination of interstate traffic on their local networks. In

particular, monthly subscriber line charges (SLCs) were introduced to recover a portion of the fixed costs of the local telephone companies' loops directly from end users on a per-line basis. Since local telephone companies were required to reduce their charges to long distance carriers --dollar for dollar -- the introduction of SLCs permitted reductions in implicit subsidies from long distance service to local service. The rebalancing of prices between local service and interstate long distance calls during the 1980s had a fundamental impact on the telephone industry as the price of long distance service fell and the volume of long distance calling surged.

In mid-1997, as part of its implementation of the 1996 Telecommunications Act, the FCC introduced further interstate access charge reform. Presubscribed interexchange carrier charges (PICCs) were created in order to allow local carriers to recover the remaining portion of their fixed loop costs from long distance carriers on a per-line, instead of a per-minute, basis. Flat cost recovery on a per-line basis not only eliminates the remaining inefficiency in the pricing of long distance access, but allows local companies to recover costs in a competitively neutral manner, consistent with the goals of the 1996 Act. A further access charge reform was adopted on May 31, 2000, which eliminated the PICC and consolidated it with the SLC. This took effect on July 1, 2000.<sup>4</sup>

Average monthly SLCs and PICCs are shown in Table 7.14 and average per-minute rates charged to long distance carriers are shown in Table 7.15. Both tables report historical averages for all local exchange carriers (LECs) that file access tariffs subject to price-cap regulation and LECs in the National Exchange Carrier Association (NECA) pool. These LECs control over 98% of the industry's regulated access lines. Current per-line charges and per-minute charges are reported for each of the carriers in Tables 7.16 and 7.17, respectively.

The averages in Table 7.15 clearly illustrate the effectiveness of access reform in reducing the prices long distance carriers pay per minute for access to the local telephone companies' networks. The reductions in per-minute access prices over time have been a major contributing factor to reductions in long distance prices.

-

Although the changes took effect on July 1, some companies made subsequent adjustments to their tariffs, which did not take effect until August 11.

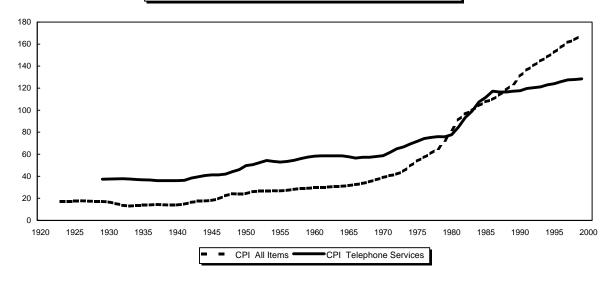
TABLE 7.1
LONG-TERM CHANGES FOR VARIOUS PRICE INDICES
(ANNUAL RATES OF CHANGE)

	1936 - 1999	1989 - 1999
CPI all items	4.0 %	3.2 %
CPI all services	4.4	3.7
CPI telephone services***	2.0	0.9
CPI major categories:		
- food & beverages	*	3.1
- housing	*	3.0
- apparel	2.9	1.4
- transportation	3.7	2.8
- medical care	5.1	5.5
- recreation **	*	1.9
- other goods & services	*	5.9
CPI public transportation	4.9	4.3
CPI utility natural gas service	3.5	2.0
CPI electricity	2.1	1.2
CPI sewer & water maintenance	*	4.7
CPI postage	4.1	3.5

Source: Bureau of Labor Statistics.

CHART 7.1





<sup>\*</sup> Series not established until after 1935.

<sup>\*\*</sup> Series not established until 1993. Figure reflects annual change between 1993 and 1999.

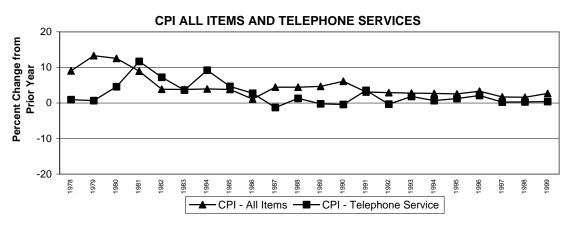
<sup>\*\*\*</sup> The CPI telephone service index was revised in December of 1997.

TABLE 7.2
ANNUAL CHANGES IN MAJOR PRICE INDICES

	GDP Chain-type Price Index	CPI - All Items	CPI - Telephone Services	
1978	7.4 %	9.0 %	0.9 %	
1979	8.3	13.3	0.7	
1980	9.6	12.5	4.6	
1981	8.3	8.9	11.7	
1982	5.1	3.8	7.2	
1983	3.6	3.8	3.6	
1984	3.5	3.9	9.2	
1985	3.0	3.8	4.7	
1986	2.2	1.1	2.7	
1987	3.1	4.4	-1.3	
1988	3.7	4.4	1.3	
1989	3.6	4.6	-0.3	
1990	4.1	6.1	-0.4	
1991	2.8	3.1	3.5	
1992	2.2	2.9	-0.3	
1993	2.7	2.7	1.8	
1994	2.0	2.7	0.7	
1995	2.1	2.5	1.2	
1996	1.7	3.3	2.1	
1997	1.6	1.7	0.2	
1998	1.3	1.6	0.3 *	
1999	1.6	2.7	0.4	

Sources: Bureau of Labor Statistics and Bureau of Economic Analysis.

CHART 7.2



<sup>\*</sup> The CPI telephone service index was revised in December of 1997.

TABLE 7.3

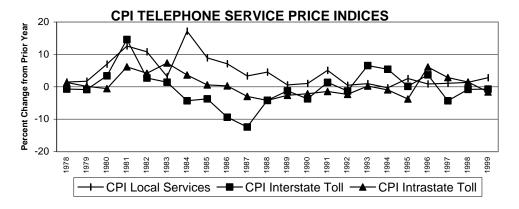
ANNUAL CHANGES IN PRICE INDICES FOR

LOCAL AND LONG DISTANCE TELEPHONE SERVICES

	Local Reside	ential Camilan		Toll S	ervice *	
	Local Reside	initial Service	Inte	rstate	Intra	astate
	CPI	PPI	CPI	PPI	CPI	PPI
1978	1.4 %	3.1 %	-0.7 %	0.0 %	1.3 %	0.1 %
1979	1.7	1.6	-0.8	-0.9	0.1	-0.7
1980	7.0	7.1	3.4	5.5	-0.6	2.3
1981	12.6	15.6	14.6	15.9	6.2	8.0
1982	10.8	9.0	2.7	3.9	4.2	1.7
1983	3.1	0.2	1.4	0.0	7.4	3.9
1984	17.2	10.4	-4.3	-5.1	3.6	3.8
1985	8.9	12.4	-3.7	-3.0	0.6	2.1
1986	7.1	8.9	-9.4	-10.0	0.3	-3.5
1987	3.3	2.6	-12.4	-11.8	-3.0	-3.0
1988	4.5	4.6	-4.2	-2.1	-4.2	-3.8
1989	0.6	1.9	-1.3	-1.7	-2.6	0.5
1990	1.0	1.5	-3.7	-0.1	-2.2	-2.2
1991	5.1	2.1	1.3	-1.3	-1.5	-2.6
1992	0.5	-0.2	-1.3	1.0	-2.4	1.3
1993	1.0	0.8	6.5	3.8	0.2	-1.1
1994	-0.3	0.7	5.4	6.1	-1.0	-1.4
1995	2.6	**	0.1	**	-3.8	**
1996	0.9	0.2	3.7	2.5	6.1	0.5
1997	1.0	0.2	-4.3	3.6	2.8	-4.0
1998	1.3	-0.1	-0.8	0.0	1.5	-3.3
1999	2.8	0.2	-0.7	1.2	-1.6	-2.0

Source: Bureau of Labor Statistics.

**CHART 7.3** 



<sup>\*</sup> CPI toll indices represent rates for households. Through 1994, PPI toll indices represent rate changes for both business and residential consumers. Since 1995, PPI indices reflect rates for residential customers.

<sup>\*\*</sup> The PPI telephone indices were revised in June of 1995. The series are not comparable. Due to substantial month to month variation in the new PPI indices, PPI price levels are determined using a five-month weighted average.

Table 7.4
Consumer Price Indexes

	All Goods & Services	All Telephone Services	Local Services	Interstate Toll Service	Intrastate Toll Service
BLS Series ID	CUUR0000SA0	CUUR0000SE270A	CUUR0000SEED01	CUUR0000SS27051	CUUR0000SS27061
1983 January	97.8	98.1	97.2	100.9	97.3
February	97.9	98.3	96.8	101.6	98.9
March	97.9	98.5	97.0	101.6	99.3
April	98.6	98.4	96.8	101.6	99.5
May	99.2	98.9	97.5	101.6	100.0
June	99.5	99.3	98.1	101.6	100.2
July	99.9	99.5	98.1	101.7	100.9
August	100.2	99.6	98.3	101.7	101.0
September	100.7	99.9	98.6	101.7	101.2
October	101.0	99.7	98.3	101.4	101.6
November	101.2	100.4	99.5	101.4	102.3
December	101.3	99.8	98.3	101.3	102.2
1984 January	101.9	105.0	106.7	101.3	104.2
February	102.4	107.0	110.0	102.1	104.2
March	102.6	106.4	109.1	102.1	104.1
April	103.1	106.7	109.1	102.0	105.6
May	103.4	106.9	109.5	102.3	105.1
June	103.7	107.1	110.7	98.9	106.5
July	104.1	107.7	112.3	96.9	107.5
August	104.5	107.9	112.9	96.8	106.6
September	105.0	108.7	114.3	96.8	106.5
October	105.3	108.8	114.5	97.0	106.5
November	105.3	109.4	115.4	96.9	107.1
December	105.3	109.0	115.2	96.9	105.9
1985 January	105.5	109.3	115.6	96.9	105.9
February	106.0	108.3	113.8	96.9	105.8
March	106.4	109.5	116.0	96.9	106.1
April	106.9	109.4	115.8	96.9	106.0
May	107.3	109.6	116.0	97.4	105.8
June	107.6	112.1	121.3	94.7	106.2
July	107.8	112.9	123.0	93.1	107.5
August	108.0	113.6	123.9	93.3	107.8
September	108.3	113.7	124.2	93.3	107.8
October	108.7	113.8	124.3	93.3	108.0
November	109.0	114.2	125.2	93.3	107.9
December	109.3	114.1	125.5	93.3	106.5
1986 January	109.6	114.6	126.2	93.3	106.7
February	109.3	114.8	126.4	93.3	107.0
March	108.8	115.3	127.2	93.3	107.1
April	108.6	116.5	129.5	93.3	106.8
May	108.9	116.5	129.5	93.3	106.9
June	109.5	118.7	135.6	88.0	106.7
July	109.5	118.7	137.0	84.7	106.7
August	109.7	118.8	137.2	84.4	107.0
September	110.2	118.3	136.5	84.4	106.5
October	110.3	118.9	137.5	84.4	106.8
November	110.4	117.6	135.1	84.4	106.5
December	110.5	117.2	134.4	84.5	106.8

Table 7.4
Consumer Price Indexes

	All Goods & Services	All Telephone Services	Local Services	Interstate Toll Service	Intrastate Toll Service
BLS Series ID	CUUR0000SA0	CUUR0000SE270A	CUUR0000SEED01	CUUR0000SS27051	CUUR0000SS27061
1987 January	111.2	116.6	137.6	77.1	107.0
February	111.6	116.4	137.5	77.1	106.4
March	112.1	116.4	137.4	77.1	106.4
April	112.7	116.7	138.2	77.0	106.3
May	113.1	116.4	138.1	76.7	105.2
June	113.5	115.6	137.5	76.7	102.7
July	113.8	116.6	141.0	73.4	104.0
August	114.4	117.0	141.9	73.4	103.8
September	115.0	116.6	140.9	73.7	103.5
October	115.3	117.0	141.3	73.7	104.1
November	115.4	116.9	141.4	73.7	103.6
December	115.4	115.7	138.9	74.0	103.6
1988 January	115.7	115.8	139.9	72.2	104.1
February	116.0	116.6	141.6	72.2	103.6
March	116.5	116.2	141.1	72.0	103.2
April	117.1	116.6	142.0	72.1	102.9
May	117.5	116.6	142.0	72.1	102.8
June	118.0	115.8	140.8	72.1	102.3
July	118.5	115.8	141.4	72.1	100.3
August	119.0	114.8	139.4	72.1	100.3
September	119.8	115.6	140.6	73.1	100.0
October	120.2	115.8	141.1	73.1	99.4
November	120.3	115.7	140.9	73.1	99.4
December	120.5	117.2	145.2	70.9	99.2
1989 January	121.1	116.8	145.0	70.9	97.4
February	121.6	116.6	144.7	70.8	97.4
March	122.3	116.2	144.1	70.8	96.9
April	123.1	117.2	146.6	70.0	96.8
May	123.8	117.9	147.8	69.8	97.4
June	124.1	117.6	147.2	69.8	97.4
July	124.4	117.8	147.8	69.6	97.0
August	124.6	117.7	147.6	69.6	97.0
September	125.0	117.8	147.9	69.6	96.9
October	125.6	116.9	146.2	69.6	96.7
November	125.9	117.2	146.8	69.6	96.8
December	126.1	116.9	146.0	70.0	96.6
1990 January	127.4	117.6	148.4	69.1	95.2
February	128.0	117.9	149.0	69.0	95.1
March	128.4	118.2	149.7	69.0	95.0
April	128.9	118.4	150.0	69.0	95.1
May	129.2	118.0	149.2	69.0	95.2
June	129.9	118.0	149.2	69.0	95.3
July	130.4	115.5	145.4	67.4	95.4
August	130.6	117.7	149.7	67.4	95.3
September	132.7	117.9	150.1	67.4	95.2
October	133.5	118.6	151.4	67.4	94.8
November	133.8	118.6	151.4	67.4	94.7
December	133.8	116.4	147.5	67.4	94.5

Table 7.4
Consumer Price Indexes

	All Goods & Services	All Telephone Services	Local Services	Interstate Toll Service	Intrastate Toll Service
BLS Series ID	CUUR0000SA0	CUUR0000SE270A	CUUR0000SEED01	CUUR0000SS27051	CUUR0000SS27061
1991 January	134.6	119.3	153.4	67.1	93.4
February	134.8	119.2	153.2	67.1	93.4
March	135.0	119.3	153.2	67.5	93.3
April	135.2	119.3	153.4	67.5	92.9
May	135.6	119.3	153.6	67.5	92.6
June	136.0	119.5	153.6	67.5	93.1
July	136.2	119.6	153.8	67.5	93.2
August	136.6	119.7	154.1	67.5	93.2
September	137.2	119.9	154.2	68.0	93.1
October	137.4	120.0	154.5	68.0	92.9
November	137.8	120.4	155.0	68.2	93.3
December	137.9	120.5	155.0	68.3	93.1
1992 January	138.1	120.8	155.8	68.6	92.5
February	138.6	120.8	155.8	68.6	92.2
March	139.3	120.9	156.2	68.6	91.8
April	139.5	120.8	156.2	68.6	91.4
May	139.7	120.8	156.2	68.6	91.4
June	140.2	119.9	154.7	68.2	91.2
July	140.5	120.3	155.7	67.5	91.4
August	140.9	120.1	155.4	67.6	91.2
September	141.3	120.0	155.3	67.4	91.1
October	141.8	120.0	155.4	67.4	91.0
November	142.0	120.0	155.4	67.4	90.9
December	141.9	120.1	155.7	67.4	90.9
1993 January	142.6	120.7	156.4	68.3	90.6
February	143.1	120.7	156.3	68.3	90.6
March	143.6	120.9	156.3	69.0	90.7
April	144.0	120.3	155.3	69.0	90.5
May	144.2	120.9	156.3	69.0	90.6
June	144.4	120.7	156.0	69.0	90.3
July	144.4	121.0	156.2	69.3	90.7
August	144.8	121.2	156.3	70.1	90.7
September	145.1	121.6	156.7	70.3	90.9
October	145.7	121.8	156.8	70.8	91.0
November	145.8	121.9	157.0	70.8	91.0
December	145.8	122.3	157.2	71.8	91.1
1994 January	146.2	122.0	156.8	71.8	90.5
February	146.7	123.3	156.9	75.6	90.5
March	147.2	123.2	156.9	75.6	90.2
April	147.4	123.0	156.8	75.3	90.0
May	147.5	123.1	157.0	75.2	90.0
June	148.0	123.3	157.2	75.3	90.3
July	148.4	123.2	157.1	75.3	90.3
August	149.0	123.3	157.1	75.6	90.3
September	149.4	123.3	156.9	75.7	90.3
October	149.5	123.2	156.9	75.7	90.2
November	149.7	123.1	156.6	75.7	90.1
December	149.7	123.1	156.7	75.7	90.2

Table 7.4
Consumer Price Indexes

	Services	All Telephone Services	Local Services	Interstate Toll Service	Intrastate Toll Service
BLS Series ID	CUUR0000SA0	CUUR0000SE270A	CUUR0000SEED01	CUUR0000SS27051	CUUR0000SS27061
1995 January	150.3	124.7	160.9	76.3	85.9
February	150.9	123.8	160.4	74.3	85.6
March	151.4	123.6	160.1	74.1	85.5
April	151.9	123.7	160.0	74.9	85.5
May	152.2	123.5	159.5	74.9	85.7
June	152.5	124.0	160.5	74.9	85.5
July	152.5	124.1	160.4	74.9	86.2
August	152.9	123.9	160.2	74.9	86.0
September	153.2	124.1	160.5	74.9	86.1
October	153.7	124.2	160.5	74.9	86.8
November	153.6	124.1	160.6	74.4	86.7
December	153.5	124.6	160.7	75.8	86.8
1996 January	154.4	124.7	160.6	75.8	87.2
February	154.9	124.7	160.7	75.8	87.2
March	155.7	125.4	160.6	78.0	87.5
April	156.3	123.5	156.8	78.0	88.0
May	156.6	125.4	160.3	78.0	88.6
June	156.7	126.0	161.0	78.4	88.9
July	157.0	126.2	161.3	78.4	89.1
August	157.3	126.5	161.3	78.4	90.9
September	157.8	126.7	161.4	78.6	91.0
October	158.3	126.9	161.9	78.6	91.0
November	158.6	127.0	161.9	78.6	91.3
December	158.6	127.2	162.1	78.6	92.1
1997 January	159.1	127.6	161.7	80.4	91.9
February	159.6	127.6	162.3	78.8	93.6
March	160.0	127.9	162.6	78.8	93.9
April	160.2	128.0	162.7	78.8	93.8
May	160.1	128.0	162.9	78.8	93.8
June	160.3	128.3	163.5	78.8	93.8
July	160.5	128.3	163.4	78.7	94.1
August	160.8	127.1	163.4	74.8	94.1
September	161.2	127.1	163.3	74.8	94.5
October	161.6	127.3	163.7	75.1	93.9
November	161.5	127.6	163.8	75.1	95.0
December	161.3	127.5	163.8	75.2	94.7
1998 January	161.6		163.8	75.2	94.3
February	161.9	Discontinued	164.4	75.3	93.7
March	162.2	Refer to Table 7.5	165.6	75.3	94.4
April	162.5	for revised index	165.6	75.3	95.6
May	162.8	of telephone	165.7	76.3	96.2
June	163.0	service.	166.1	76.3 76.1	97.1
July	163.2	351 VICE.	166.2	76.7 76.7	95.9
August	163.4		166.0	76.7 74.5	96.2
	163.6		166.1	74.5 75.2	96.0
September October			166.3	75.2 75.2	96.2
November	164.0 164.0		166.4	75.2 75.8	96.2 96.7
December	163.9		166.0	75.8 74.6	96.7 96.1

# Table 7.4 Consumer Price Indexes

	All Goods & Services	All Telephone Services	Local Services	Interstate Toll Service	Intrastate Toll Service
BLS Series ID	CUUR0000SA0	CUUR0000SE270A	CUUR0000SEED01	CUUR0000SS27051	CUUR0000SS27061
1999 January	164.3		167.4	74.7	95.9
February	164.5		167.1	74.5	95.4
March	165.0		167.6	74.0	95.0
April	166.2		165.3	74.8	95.4
May	166.2		168.2	72.5	94.9
June	166.2		169.1	72.4	94.9
July	166.7		169.8	71.7	94.7
August	167.1		170.0	72.1	94.5
September	167.9		169.8	72.1	93.9
October	168.2		169.5	72.9	93.6
November	168.3		170.2	74.5	93.9
December	168.3		170.7	74.1	94.6
2000 January	168.7		171.6	73.9	94.8
February	169.7		171.9	70.7	93.9
March	171.1		172.2	70.0	93.3
April	171.2		172.3	69.5	92.6
May	171.3		172.4	69.2	92.4
June	172.3		173.3	66.9	90.0
July	172.6		175.8	67.5	90.6

Table 7.5
New Consumer Price Indexes (December 1997 = 100)

		Telephone Services	Local Telephone	Long Distance Charges	Interstate Toll Service	Intrastate Toll Service	Cellular Telephone
BLS	Series ID	CUUR0000SEED	CUUR0000SEED01	CUUR0000SEED02	CUUR0000SS27051	CUUR0000SS27061	CUUR0000SEED03
1997	December	100.0	100.0	100.0	100.0	100.0	100.0
1998	January	99.9	100.0	99.8	100.0	99.6	99.0
	February	100.0	100.4	99.7	100.1	98.9	98.1
	March	100.4	101.1	99.9	100.1	99.7	97.4
	April	100.5	101.1	100.1	100.1	101.0	96.4
	May	101.1	101.2	101.3	101.5	101.6	96.2
	June	101.4	101.4	101.7	101.2	102.5	94.4
	July	101.5	101.5	101.9	102.0	101.3	94.2
	August	100.4	101.3	99.9	99.1	101.6	93.9
	September	100.7	101.4	100.4	100.0	101.4	94.1
	October	100.7	101.5	100.4	100.0	101.6	93.7
	November	101.1	101.6	101.0	100.8	102.1	92.4
	December	100.3	101.3	99.9	99.2	101.5	91.7
1999	January	100.7	102.2	99.9	99.3	101.3	90.9
	February	100.4	102.0	99.5	99.1	100.7	89.7
	March	100.2	102.3	98.9	98.4	100.3	89.0
	April	100.0	100.9	99.8	99.5	100.7	87.8
	May	99.6	102.7	97.5	96.4	100.2	85.8
	June	99.7	103.2	97.4	96.3	100.2	84.0
	July	99.5	103.7	96.7	95.3	100.0	82.9
	August	99.8	103.8	97.1	95.9	99.8	82.3
	September	99.6	103.7	96.8	95.9	99.2	82.6
	October	99.8	103.5	97.4	96.9	98.8	82.0
	November	100.6	103.9	98.7	99.1	99.2	81.2
	December	100.7	104.2	98.6	98.5	99.9	81.1
2000	January	100.9	104.8	98.5	98.3	100.1	80.6
	February	99.4	104.9	95.5	94.0	99.2	79.7
	March	98.9	105.1	94.4	93.1	98.5	79.2
	April	98.6	105.2	93.7	92.4	97.8	78.9
	May	98.5	105.3	93.4	92.0	97.6	78.2
	June	97.2	105.8	90.6	89.0	95.0	76.8
	July	98.2	107.3	91.3	89.8	95.7	74.9

Table 7.6 Producer Price Indexes (June 1995 = 100)

		Final Demand	Telephone Communications except Radiotelephone	Local Service, except Private Lines	Residence Local Service	Business Local Service	Coin Local Service	Other Local Service
BLS S	Series ID	pcubfd1#	pcu4813#	pcu4813#1	pcu4813#111	pcu4813#112	pcu4813#113	pcu4813#114
199	5 June	100.0	100.0	100.0	100.0	100.0	100.0	100.0
1//	July	100.0	102.8	100.0	100.0	100.0	100.0	100.0
	August	99.9	100.7	100.0	100.0	100.0	100.0	100.0
	September	99.8	100.6	100.1	100.0	100.2	100.6	100.0
	October	100.4	100.4	100.0	99.8	100.2	100.6	100.0
	November	100.4	99.6	100.0	99.8	100.2	100.6	100.0
	December	100.8	99.6	100.0	99.8	100.2	100.6	100.0
199	6 January	101.1	99.3	100.0	99.8	100.1	100.6	100.0
	February	101.1	99.6	100.0	99.8	100.2	100.6	100.0
	March	101.6	99.5	100.1	99.8	100.2	101.9	100.0
	April	102.0	99.7	100.1	99.8	100.2	101.9	100.0
	May	102.6	99.5	100.1	99.8	100.2	101.9	100.0
	June	102.9	99.9	100.2	100.0	100.2	101.9	100.0
	July	102.8	100.3	100.3	100.0	100.4	102.0	100.0
	August	103.0	100.6	100.4	100.0	100.5	102.0	100.0
	September	102.9	100.5	100.4	100.0	100.5	102.0	100.0
	October	103.7	100.4	100.4	100.0	100.5	102.0	100.0
	November	103.4	100.1	100.4	100.0	100.5	102.0	100.0
100	December	103.4	99.5	100.4	100.0	100.5	102.0	100.0
199	7 January	103.5	100.5	100.4	100.0	100.5	102.0	100.0
	February March	103.3 103.1	99.8 99.0	100.4 100.3	100.0 100.0	100.5 100.5	102.0 102.0	100.0 100.0
	April	103.1	99.0 99.2	100.3	100.0	100.5	102.0	100.0
	May	102.8	99.2	100.4	100.0	100.7	102.0	100.0
	June	102.7	100.4	100.5	100.2	100.7	102.1	100.0
	July	102.7	100.1	100.4	100.1	100.7	102.1	100.0
	August	102.8	100.4	100.4	100.1	100.5	102.1	100.0
	September	102.9	99.3	100.4	100.1	100.5	102.1	100.0
	October	103.3	99.0	100.4	100.2	100.5	102.1	100.0
	November	102.9	99.0	100.5	100.2	100.5	102.1	102.3
	December	102.5	99.1	100.4	100.2	100.5	101.4	102.3
1998	January	101.8	99.2	100.5	100.2	100.6	101.7	102.3
	February	101.7	99.0	100.5	100.2	100.6	101.7	102.3
	March	101.6	98.7	100.5	100.2	100.6	101.7	102.3
	April	101.9	98.6	100.5	100.2	100.6	101.7	102.3
	May	102.0	98.7	100.4	100.0	100.5	101.7	102.3
	June	102.0	98.2	100.3	100.0	100.4	101.7	102.3
	July	102.3	99.0	100.3	100.1	100.3	101.7	102.3
	August	102.0	98.7	100.3	100.1	100.3	101.7	102.3
	September	102.0	98.5	100.3	100.1	100.4	101.7	102.3
	October	102.7	97.9	100.3	100.1	100.3	101.7	102.3
	November	102.1	97.3	100.3	100.1	100.3	101.7	102.3
1000	December	102.2	97.4	100.3	100.1	100.4	101.7	102.3
1999	January February	102.5	96.9 96.2	100.4 100.4	100.2 100.2	100.4 100.5	101.7	102.3 102.3
	March	102.1 102.3		100.4	100.2	100.5	101.7 101.7	102.3
	Marcn April	102.3	96.6 97.3	100.4	100.2	100.5	101.7	102.3
	Aprii May	103.0	97.3 97.0	100.5	100.2	100.5	101.7	102.3
	June	103.4	97.0 97.1	100.5	100.2	100.5	101.7	102.3
	July	104.0	95.5	100.5	100.2	100.5	101.8	102.5
	August	104.5	95.8	100.5	100.2	100.5	101.8	102.5
	September	105.3	95.7	100.5	100.4	100.5	101.8	102.5
	October	105.7	95.2	100.5	100.4	100.5	101.8	102.5
	November	105.6	94.3	100.5	100.4	100.5	101.8	102.5
	December	105.7	94.5	100.5	100.3	100.5	101.8	102.5
200	0 January	105.5	94.8	100.6	100.3	100.6	101.8	102.5
	February	106.6	94.1	100.6	100.3	100.6	101.8	102.5
	March	107.0	94.8	100.7	100.3	100.9	101.8	102.5
	April *	107.0	94.0	100.6	100.3	100.6	101.8	102.5
	May *	107.6	93.7	100.6	100.3	100.6	101.8	102.5
	June *	108.3	94.2	100.6	100.3	100.6	101.8	102.5
	July *	108.3	94.3	100.8	100.5	101.0	101.8	102.5

Table 7.6 Producer Price Indexes (June 1995 = 100)

		Directory Assistance	Other Local Service, except Directory Assistance	Public Switched Toll Service	Residence Switched Toll Service	Intrastate Residence Switched Toll Service	Interstate Residence Switched Toll Service	International Residence Switched Toll Service
BLS S	Series ID	pcu4813#11401	pcu4813#11409	pcu4813#2	pcu4813#21	pcu4813#211	pcu4813#212	pcu4813#213
199	5 June	100.0	100.0	100.0	100.0	100.0	100.0	100.0
	July	100.0	100.0	105.2	102.6	101.2	105.2	99.4
	August	100.0	100.0	101.3	101.3	101.1	103.7	95.7
	September	100.0	100.0	101.0	101.0	103.2	100.1	97.2
	October	100.0	100.0	100.8	102.0	105.8	100.9	96.4
	November	100.0	100.0	99.3	99.7	102.9	98.1	94.3
	December	100.0	100.0	99.1	100.1	104.2	96.3	97.1
199	6 January	100.0	100.0	98.8	99.6	101.6	99.3	95.0
	February	100.0	100.0	99.3	100.3	104.7	98.2	95.0
	March	100.0	100.0	99.0	101.3	106.3	98.8	92.9
	April	100.0	100.0	99.3	100.6	104.2	98.6	93.3
	May	100.0	100.0	98.8	100.8	106.0	97.9	93.8
	June	100.0	100.0	99.5	101.2	106.0	98.2	94.2
	July	100.0	100.0	100.2	102.8	106.4	102.3	92.8
	August	100.0	100.0	100.9	103.3	110.4	99.2	90.5
	September	100.0 100.0	100.0 100.0	100.6	102.1	107.8	98.1	89.3 85.0
	October November			100.4 99.9	101.2 100.1	104.0 105.7	101.3 99.1	85.9 79.8
	November December	100.0 100.0	100.0 100.0	99.9 98.8	99.2	105.7	99.1 97.0	79.8 77.8
100	7 January	100.0	100.0	100.6	102.7	103.5	105.4	82.0
177	February	100.0	100.0	99.3	102.7	103.1	104.1	79.6
	March	100.0	100.0	97.7	99.5	102.2	99.0	80.2
	April	100.0	100.0	98.2	100.2	101.0	102.2	80.1
	May	100.0	100.0	99.3	101.4	101.8	105.0	80.1
	June	100.0	100.0	100.3	101.8	101.4	104.9	84.4
	July	100.0	100.0	99.7	102.2	99.9	107.0	85.1
	August	100.0	100.0	100.4	103.4	100.9	107.1	85.6
	September	100.0	100.0	98.4	100.9	100.5	104.2	85.6
	October	100.0	100.0	97.8	99.4	100.7	102.0	84.7
	November	103.6	100.0	97.6	98.2	103.9	97.3	80.7
	December	103.6	100.0	97.9	99.7	100.6	104.6	83.4
1998	January	103.6	100.0	98.0	100.5	99.0	107.2	82.7
	February	103.6	100.0	97.7	100.2	96.7	110.0	76.8
	March	103.6	100.0	97.2	100.8	94.0	115.1	78.1
	April	103.6	100.0	97.0	99.1	97.8	107.3	78.0
	May	103.6	100.0	97.2	99.9	99.2	107.3	79.6
	June	103.6	100.0	96.4	98.9	99.3	105.3	77.6
	July	103.6	100.0	97.9	100.9	99.0	108.7	76.3
	August	103.6	100.0	97.2	99.6	97.8	109.1	76.7
	September	103.6	100.0	96.8	98.7	97.2	108.3	74.2
	October	103.6	100.0	95.7	98.9	97.5	107.8	76.4
	November	103.6	100.0	94.6	96.3	96.9	102.4	73.2
1999	December	103.6 103.6	100.0	94.8 93.9	96.2 97.3	96.9 97.2	104.2 105.0	68.3 72.7
1777	January February	103.6	100.0	93.9	97.3 95.4	97.2 96.4	102.0	69.6
	March	103.6	100.0	93.3	96.9	97.0	106.0	68.0
	April	103.6	100.0	93.3	96.9 97.6	96.6	108.0	69.1
	May	103.6	100.0	93.9	97.0	96.8	106.8	69.5
	June	103.6	100.0	94.2	97.3	96.7	107.2	69.3
	July	104.0	100.0	91.1	98.4	97.2	108.7	71.6
	August	104.0	100.0	91.7	99.4	97.5	110.1	73.9
	September	104.0	100.0	91.4	99.0	96.6	110.1	73.1
	October	104.0	100.0	90.5	97.6	96.9	107.5	69.7
	November	104.0	100.0	88.8	95.4	95.2	104.0	67.0
	December	104.0	100.0	89.3	95.8	94.3	106.6	65.8
200	0 January	104.0	100.0	89.7	96.5	94.8	107.4	67.5
	February	104.0	100.0	88.4	94.1	96.2	100.1	65.9
	March	104.0	100.0	89.7	96.2	95.0	105.9	68.2
	April *	104.0	100.0	88.3	94.8	93.7	104.3	66.2
	May *	104.0	100.0	87.7	93.3	93.5	100.4	66.1
	June *	104.0	100.0	88.6	95.9	95.5	105.2	66.9
	July *	104.0	100.0	88.7	95.9	95.1	105.2	67.8

Table 7.6 Producer Price Indexes (June 1995 = 100)

		Business Switched Toll Service	Business Switched Access Toll Service	Outbound Business Switched Access Toll Service	Intrastate Business Switched Access Toll Service, Outbound	Interstate Business Switched Access Toll Service, Outbound	International Business Switched Access Toll Service, Outbound	Inbound Business Switched Access Toll Service
BLS S	Series ID	pcu4813#22	pcu4813#221	pcu4813#2211	pcu4813#22111	pcu4813#22112	pcu4813#22113	pcu4813#2212
199	5 June	100.0	100.0	100.0	100.0	100.0	100.0	100.0
	July	108.2	104.0	103.8	100.6	102.7	116.4	104.4
	August	101.4	101.4	101.3	100.7	102.7	99.2	101.6
	September	101.0	102.1	103.1	101.0	103.3	109.4	100.3
	October	99.5	100.3	99.4	100.8	98.9	97.0	101.9
	November	98.8	99.2	99.4	100.8	98.5	97.9	98.9
	December	98.0	98.4	99.2	100.3	98.5	98.9	97.1
199	6 January	97.8	98.7	99.1	100.9	95.9	102.7	98.0
	February	98.0	99.0	98.3	101.5	96.5	94.0	100.1
	March	96.3	96.5	96.2	100.7	93.7	88.7	97.0
	April	97.8	98.4	98.0	101.2	94.8	96.3	99.0
	May	96.5	96.7	97.8	101.6	95.1	93.9	94.7
	June	97.5	97.2	97.5	101.1	96.5	87.6	96.5
	July	97.1	97.4	97.2	101.6	95.3	88.8	97.7
	August	98.0 98.9	99.4 100.3	99.7 101.7	102.0 102.2	101.6 108.2	88.5 84.0	98.9 97.7
	September October	98.9 99.4	100.3 102.5	101.7	102.2	108.2 114.5	84.0 87.4	97.7
	November	99.4	102.3	105.0	103.1	106.0	89.1	98.1 101.0
	December	98.2	99.2	97.8	101.7	98.2	89.1 82.2	101.5
199	7 January	98.0	100.1	97.6	102.6	96.1	86.6	104.4
• • • • • • • • • • • • • • • • • • • •	February	96.4	98.8	97.5	102.4	98.8	81.1	101.0
	March	95.7	98.3	97.9	101.0	98.2	89.1	98.9
	April	95.8	98.7	98.7	100.8	100.5	88.7	98.8
	May	96.9	100.7	100.7	101.3	106.5	85.8	100.8
	June	98.5	103.2	103.7	100.4	113.6	90.7	102.4
	July	96.7	103.0	105.9	100.4	121.0	86.0	98.1
	August	96.9	104.2	107.0	100.8	124.0	85.2	99.4
	September	95.5	103.2	107.9	101.9	125.9	83.1	95.2
	October	95.8	103.3	107.6	102.1	124.0	86.7	95.9
	November	96.9	104.6	108.3	101.7	125.9	88.3	98.2
	December	95.8	104.4	108.8	103.0	126.3	87.2	96.6
1998	January	95.0	102.9	108.7	102.6	126.3	85.3	92.8
	February	94.6	103.0	111.1	102.5	132.1	87.5	88.9
	March	93.0	100.5	108.9	102.3	128.2	83.6	85.9
	April	94.4	103.0	112.6	102.5	137.3	85.8	86.4
	May	94.0	102.7	111.5	101.6	135.6	86.5	87.3
	June	93.5	102.2	111.2	102.8	132.8	87.0	86.5
	July	94.3	103.4	112.0	103.7	134.6	85.3	88.4
	August	94.3	102.3	112.9	104.2	135.4	87.9	84.1
	September	94.6	105.8	115.6	105.6	142.1	85.2	88.7
	October	92.0	102.6	111.2	106.9	130.0	82.3	87.6
	November	92.5	102.3	111.4	106.4	129.1	87.1	86.6 87.5
1999	December	93.1 89.9	103.4 100.0	112.5 108.1	106.3 104.7	132.1 122.2	87.8 88.1	87.5 86.0
1777	January February	89.9 89.1	100.0 99.7	108.1	104.7	118.4	86.2	86.0 88.0
	March	89.0	100.0	100.4	104.9	120.3	88.0	87.0
	April	90.8	100.0	107.5	104.9	120.3	88.1	87.0 89.4
	May	89.9	101.2	107.9	104.3	120.6	92.3	87.8
	June	90.5	100.5	110.5	104.7	123.8	100.2	86.9
	July	82.4	93.8	100.0	102.5	104.6	84.2	83.0
	August	82.5	95.8	103.2	102.9	112.9	83.5	83.0
	September	82.4	94.8	101.8	102.5	110.4	82.1	82.5
	October	82.1	94.1	100.0	102.3	109.6	72.6	83.7
	November	80.9	92.4	98.8	101.9	108.1	69.3	81.3
	December	81.5	93.4	99.3	101.9	107.0	75.4	83.1
200	00 January	81.6	95.4	102.1	102.4	109.9	85.2	83.8
	February	81.6	92.9	98.5	101.5	104.8	76.9	83.2
	March	82.1	95.3	101.4	103.0	113.6	69.3	84.6
	April *	80.5	93.4	100.1	102.4	110.2	71.0	81.8
	May *	81.0	93.8	100.9	102.6	111.0	73.9	81.5
	June *	79.9	93.2	100.9	102.8	111.6	71.8	79.9
	July *	80.1	93.5	101.4	103.0	112.3	72.8	79.8

Table 7.6 Producer Price Indexes (June 1995 = 100)

		Intrastate Business Switched Access Toll Service, Inbound	Interstate Business Switched Access Toll Service, Inbound	International Business Switched Access Toll Service, Inbound	Business Special Access Switched Toll Service, except Private Lines	Outbound Business Special Access Switched Toll Service	Intrastate Business Special Access Switched Toll Service, Outbound
BLS S	Series ID	pcu4813#22121	pcu4813#22122	pcu4813#22123	pcu4813#222	pcu4813#2221	pcu4813#22211
199	5 June	100.0	100.0	100.0	100.0	100.0	100.0
	July	100.6	107.5	94.6	115.4	119.9	119.0
	August	100.7	101.8	103.9	101.3	100.3	105.6
	September	98.9	101.1	92.4	99.1	97.7	98.9
	October	98.3	104.1	99.3	98.0	98.3	107.4
	November	99.5	99.5	95.5	98.0	98.5	105.8
	December	101.0	93.5	107.1	97.3	97.8	100.0
199	6 January	96.2	95.6	106.6	96.3	95.8	105.2
	February	97.4	98.8	101.2	96.4	95.1	103.6
	March	95.3	90.4	93.4	95.8	94.3	101.2
	April	95.9	94.9	91.0	96.9	95.3	102.1
	May	91.2	92.3	88.1	96.2	96.6	93.8
	June	96.6	90.0	93.9	98.2	96.2	102.2
	July	95.6	89.6	93.2	96.7	95.1	112.2
	August	91.4	94.8	100.6	95.6	95.9	110.6
	September	92.3	94.2	92.9	96.6	95.1	100.7
	October	91.0	94.4	93.6	94.2	93.3	96.0
	November	91.6	97.9	86.7	96.9	93.6	93.8
	December	90.8	91.5	93.2	96.7	90.7	90.3
199	7 January	87.1	95.6	101.5	94.6	90.5	85.5
	February	90.5	95.5	91.8	92.3	89.6	87.9
	March	90.3	93.0	82.8	91.2	88.5	86.3
	April	90.7	92.2	90.2	91.0	89.0	88.3
	May	87.8	99.0	86.9	90.5	86.7	87.0
	June	86.9	100.5	91.7	90.5	87.3	82.0
	July	82.2	94.0	84.4	86.1	83.3	83.4
	August	81.7	97.4	79.4	84.4	81.0	83.5
	September	79.7	88.9	72.5	82.4	76.9	82.8
	October	80.8	87.4	74.3	83.2	77.9	81.2
	November	79.5	92.0	79.8	83.8	77.8	85.5
	December	75.6	90.9	73.9	81.3	76.8	86.0
1998	January	76.0	85.4	68.8	81.7	75.9	83.4
	February	74.2	84.7	74.3	80.6	73.2	79.7
	March	75.7	80.6	74.8	80.3	76.7	85.8
	April	72.9	84.2	67.3	79.7	74.7	77.9
	May	69.5	85.8	62.3	79.2	73.0	79.8
	June	70.0	85.0	59.8	78.8	68.7	76.0
	July	75.6	85.6	60.1	79.0	67.4	65.2
	August	74.2	78.6	62.8	80.7	70.5	70.4
	September	75.6	86.7	61.1	75.8	66.1	70.5
	October	74.6	85.4	55.7	74.1	65.4	65.7
	November	70.5	84.8	60.1	76.0	70.1	71.4
1999	December	73.8	84.6	65.6	75.9	67.2	70.1
1999	January	75.3	79.6	69.9 65.2	72.9	65.4	67.0 63.0
	February	78.0	83.4		71.2	63.5	
	March	74.7	82.9 86.8	65.4 70.9	70.5 73.3	62.3 64.7	63.5 69.5
	April May	76.5 74.4	86.8 83.7	70.9 75.7	73.3	63.1	69.5 66.0
	May June	73.6	83.7 82.4	75.7 74.5	72.0	60.0	61.9
	July				63.0		61.5
	July August	70.7 70.0	74.5 75.3	79.3 74.4	63.0	58.3 51.5	54.5
	September	69.8	74.8	69.0	61.4	54.2	54.5 58.7
	October	70.5	76.1	79.9	61.9	57.6	60.8
	November	68.3	72.3	74.7	61.4	53.9	54.0
	December	69.7	75.0	81.2	61.5	56.0	56.3
200	0 January	70.7	76.6	76.2	58.2	50.6	47.0
250	February	70.2	75.7	75.0	62.4	55.5	55.3
	March	76.1	74.9	80.1	59.7	52.6	52.3
	April *	69.5	74.5	59.3	58.8	51.9	53.1
	May *	69.1	74.0	58.0	59.5	54.4	51.9
	June *	67.5	71.2	59.1	57.3	51.0	52.0
Ì	July *	67.4	71.0	59.0	57.5	51.3	52.0

Table 7.6 Producer Price Indexes (June 1995 = 100)

		Interstate Business Special Access Switched Toll Service, Outbound	International Business Special Access Switched Toll Service, Outbound	Inbound Business Special Access Switched Toll Service	Special Access	Interstate Business Special Access Switched Toll Service, Inbound	International Business Special Access Switched Toll Service, Inbound
BLS S	eries ID	pcu4813#22212	pcu4813#22213	pcu4813#2222	pcu4813#22221	pcu4813#22222	pcu4813#22223
		·	100.0	100.0	100.0	100.0	100.0
199:	5 June	100.0 98.9	152.8	107.3	101.6	100.0	99.6
	July	98.9	100.4	103.3	107.4	102.2	98.5
	August	95.3	99.7	101.7	104.9	99.9	98.3 97.6
	September October	92.9	105.7	97.5	93.8	99.7	97.3
	November	94.9	105.1	97.0	93.3	98.7	97.3 97.2
	December	95.3	103.1	96.4	94.2	97.1	97.1
100/	5 January	92.6	97.8	97.1	93.5	97.7	97.0
1))(	February	91.7	96.6	98.9	96.7	101.5	97.3
	March	89.4	98.7	98.5	92.5	100.8	97.4
	April	92.4	97.1	99.9	108.5	98.8	97.6
	May	92.2	100.6	95.5	98.3	96.0	97.5
	June	86.6	103.2	101.6	102.2	105.4	97.7
	July	82.9	101.7	99.4	101.2	101.1	97.5
	August	89.6	101.7	95.0	101.2	91.1	97.3 97.2
	September	89.6 91.6	98.7	95.0	101.7	100.1	97.2 97.1
	October	91.0	93.2	95.9	103.0	97.8	97.1
	November	94.3	91.5	102.9	113.1	107.5	96.9
	December	94.3 87.7	93.7	107.3	103.0	118.1	96.9 96.7
100	7 January	86.9	97.4	102.0	106.0	106.4	96.7
199	February	88.8	94.4	97.3	109.9	96.0	96.5
	March	85.2	95.3	96.2	106.7	96.5	96.6
	April	87.8	93.1	94.6	101.3	96.3 97.4	96.8
	May	85.6	88.8	97.3	102.5	101.1	97.2
	June	83.7	89.3	96.1	99.9	99.4	97.2 97.3
	July	77.7	90.5	91.1	98.5	90.0	96.9
	•	74.0	90.5 89.0	90.6	96.0	91.4	97.1
	August September	68.5	83.2	92.3	86.6	97.2	97.0
	October	72.4	83.2 81.7	92.3	88.4	97.2	96.9
	November	72.4	82.1	94.6	80.3	99.1	96.7
	December	69.3	79.3	89.5	79.1	89.7	96.7
1998	January	69.0	82.3	92.2	71.7	96.3	96.5
1770	February	65.7	82.6	93.9	73.6	104.0	96.5
	March	69.9	86.0	86.7	68.4	94.4	96.4
	April	70.3	80.9	88.8	65.6	103.5	96.6
	May	69.6	75.2	90.4	71.2	101.8	96.4
	June	63.5	72.3	96.9	76.8	110.9	96.5
	July	64.6	70.2	99.9	79.0	120.4	96.5
	August	65.1	78.1	99.0	74.9	121.6	96.4
	September	62.9	66.4	93.3	80.4	109.7	96.5
	October	62.1	67.7	89.6	74.9	104.3	96.5
	November	68.0	72.4	86.5	77.2	98.0	96.2
	December	63.3	70.3	91.4	79.3	106.5	96.1
1999	January	61.4	68.5	86.3	77.3	97.6	96.0
	February	58.3	68.0	84.9	84.6	93.0	96.1
	March	58.5	63.8	85.2	80.3	94.7	96.0
	April	63.6	61.5	88.6	79.8	101.2	96.2
	May	63.5	57.7	88.0	79.9	100.0	96.2
	June	60.0	54.2	91.2	83.8	104.9	96.9
	July	56.6	53.6	71.6	64.0	74.2	97.1
	August	53.1	38.7	75.7	67.4	80.7	96.5
	September	55.0	43.4	74.4	65.5	79.0	96.2
	October	57.3	50.6	69.5	59.5	71.6	92.1
	November	51.2	50.1	74.8	65.6	79.6	85.0
	December	53.7	52.5	71.2	61.6	74.3	84.5
2000	) January	44.9	51.3	71.9	62.4	75.2	90.6
2000	February	51.9	53.8	74.8	66.0	79.5	90.0
	March	49.4	49.1	72.5	63.1	76.1	90.8
	April *	51.2	43.7	71.1	61.4	74.0	85.6
	May *	50.3	53.6	68.7	58.5	70.4	80.3
	June *	50.3	42.4	68.4	58.2	70.4	90.4
	June	50.5	74.7	68.4	58.2	70.0	90.4

Table 7.6 Producer Price Indexes (June 1995 = 100)

		Other Toll Service	Private Line Service	Intrastate Private Line Service	LEC Intrastate Private Line Service	Other Telephone Services	Directory Advertising	Other Telephone Services
BLS S	Series ID	pcu4813#29	pcu4813#3	pcu4813#31	pcu4813#311	pcu4813#9	pcu4813#91	pcu4813#99
199	5 June	100.0	100.0	100.0	100.0	100.0	100.0	100.0
	July	100.0	100.0	100.0	100.0	100.0	100.0	100.0
	August	100.0	100.0	100.0	100.0	100.0	100.0	100.0
	September	100.0	100.0	100.0	100.0	100.0	100.0	100.0
	October	100.0	100.0	100.0	100.0	100.0	100.0	100.0
	November	100.0	100.0	100.0	100.0	100.2	100.3	100.0
	December	100.0	100.0	100.0	100.0	100.2	100.3	100.0
199	6 January	100.0	100.0	100.0	100.0	100.2	100.3	100.0
	February	100.0	100.0	99.9	99.9	100.2	100.3	100.0
	March	100.0	100.0	99.9	99.9	100.2	100.3	100.0
	April	100.0	100.4	101.1	101.2	100.2	100.3	100.0
	May	100.1	100.4	101.1	101.2	100.2	100.3	100.0
	June	99.8	100.4	101.1	101.2	100.2	100.3	100.0
	July	100.3	100.4	101.1	101.2	100.2	100.2	100.0
	August	100.9	100.4	101.1	101.2	100.2	100.3	100.0
	September	100.2	100.4	101.1	101.2	100.2	100.2	100.0
	October	100.2	100.3	100.8	100.9	100.4	100.5	100.0
	November	100.2	100.3	100.8	100.9	100.6	100.7	100.0
	December	100.2	100.3	100.8	100.9	100.6	100.7	100.0
199	7 January	100.2	100.3	100.8	100.9	100.5	100.7	100.0
	February	100.2	100.3	100.8	100.9	100.6	100.7	100.0
	March	100.2	100.3	100.8	100.9	100.5	100.6	100.0
	April	100.2	100.3	100.8	100.9	100.5	100.7	100.0
	May	100.2	100.3	100.9	101.1	100.5	100.7	100.0
	June	100.2	100.3	100.9	101.1	100.5	100.6	100.0
	July	100.2	100.3	100.9	101.1	100.5	100.6	100.0
	August	100.2	100.3	100.9	101.1	100.5	100.6	100.0
	September	100.2	100.3	100.8	100.9	100.5	100.6	100.0
	October	100.6	100.3	100.8	100.9	100.7	100.8	100.0
	November December	100.6 100.7	100.3 100.3	100.8 100.8	100.9 100.9	100.7 100.7	100.9 100.8	100.0 100.0
1998		100.7	100.3	100.8	100.9	100.7	100.8	100.0
1998	January February	101.3	100.3	100.8	100.9	100.7	100.8	100.0
	March	101.0	100.3	100.8	100.9	100.3	100.9	100.0
	April	101.8	100.3	100.8	100.9	100.7	100.9	100.0
	May	101.8	100.3	100.8	100.9	100.7	100.8	100.0
	June	101.8	100.3	100.8	100.9	100.7	100.8	100.0
	July	102.0	100.3	100.8	100.9	100.7	100.8	100.0
	August	101.4	100.3	100.8	100.9	100.7	100.8	100.0
	September	102.3	100.3	100.8	100.9	100.6	100.8	100.0
	October	102.0	100.3	100.8	100.9	100.8	101.0	100.0
	November	101.8	100.3	100.8	100.9	100.8	101.0	100.0
	December	102.0	100.3	100.8	100.9	100.8	101.0	100.0
1999	January	101.5	100.2	100.6	100.7	100.8	101.0	100.0
	February	101.5	100.3	100.8	101.0	100.8	101.0	100.0
	March	101.5	100.3	100.8	101.0	100.8	101.0	100.0
	April	101.4	100.3	100.8	101.0	100.8	101.0	100.0
	May	102.0	100.3	100.8	101.0	100.8	101.0	100.0
	June	100.1	100.3	100.8	101.0	100.8	101.0	100.0
	July	101.6	100.3	100.8	100.9	100.2	100.2	100.0
	August	100.0	100.3	100.8	100.9	100.2	100.2	100.0
	September	101.9	100.3	100.8	100.9	100.8	101.0	100.0
	October	100.0	100.3	100.8	100.9	100.8	100.9	100.0
	November	98.8	100.3	100.8	100.9	100.9	101.1	100.0
	December	99.1	100.4	101.2	101.4	100.4	100.5	100.0
200	0 January	99.1	100.4	101.2	101.4	100.7	100.9	100.0
	February	99.6	100.4	101.2	101.4	100.9	101.0	100.0
	March	100.2	100.4	101.2	101.4	100.5	100.7	100.0
	April *	97.8	100.4	101.2	101.4	100.5	100.7	100.0
	May *	100.3	100.4	101.2	101.4	100.0	100.1	100.0
	June *	100.9	100.4	101.2	101.4	100.0	100.1	100.0
	July *	101.0	100.4	101.2	101.4	100.7	100.9	100.0

Table 7.7
Average Residential Rates for Local Service in Urban Areas, 1986-1999
(as of October 15)

	1986	1987	1988	1989	1990	1991	1992	1993	1994	1995	1996	1997	1998	1999
Representative Monthly Charge *	\$12.58	\$12.44	\$12.32	\$12.30	\$12.36	\$13.03	\$13.05	\$13.16	\$13.19	\$13.62	\$13.71	\$13.67	\$13.75	\$13.75
Subscriber Line Charges	2.04	2.66	2.67	3.53	3.55	3.56	3.55	3.55	3.55	3.54	3.54	3.53	3.52	3.58
Additional Monthly Charge for Touch-tone Service	1.57	1.52	1.54	1.52	1.33	1.06	0.97	0.94	0.77	0.44	0.30	0.25	0.10	0.09
Taxes 911 and Other Charges	1.51	1.56	1.58	1.70	2.00	2.12	2.15	2.29	2.31	2.41	2.40	2.42	2.39	2.45
Total Monthly Charge	17.70	18.18	18.11	19.05	19.24	19.77	19.72	19.95	19.81	20.01	19.95	19.88	19.76	19.87
Basic Connection Charge	45.63	44.04	42.94	43.06	43.06	42.00	41.50	41.38	41.28	40.91	41.11	41.04	41.24	41.24
Additional Connection Charge for Touch-tone Service	1.34	1.31	1.55	1.76	1.77	1.27	1.22	1.23	0.85	0.23	0.23	0.17	0.12	0.12
Taxes, 911 and Other Charges	2.28	2.20	2.11	2.44	2.32	2.30	2.29	2.30	2.33	2.44	2.36	2.46	2.38	2.52
Total Connection Charge	49.25	47.55	46.60	47.26	47.15	45.57	45.01	44.92	44.46	43.58	43.70	43.67	43.74	43.88
Additional Charge if Drop Line and Connection Block Needed	n.a.	n.a.	6.04	6.07	6.89	6.89	6.50	7.29	6.74	5.90	5.74	5.65	5.64	5.76
Lowest-cost Inside Wiring Maintenance Plan	0.58	0.85	0.89	1.07	1.07	1.20	1.25	1.31	1.45	1.52	1.78	1.68	2.22	2.65

<sup>\*</sup> Rate is based upon flat-rate service where available, and measured/message service with 100 five-minute, same-zone business-day calls elsewhere.

 Table 7.8

 Average Local Rates for Businesses with a Single Line in Urban Areas

	1989	1990	1991	1992	1993	1994	1995	1996	1997	1998	1999
Monthly Representative Service Charge*	\$31.06	\$30.97	\$32.29	\$32.45	\$32.70	\$32.25	\$32.48	\$32.58	\$32.76	\$32.44	\$32.22
Subscriber Line Charges	3.55	3.57	3.57	3.56	3.57	3.57	3.57	3.54	3.54	3.54	3.52
Extra for Touch-tone	2.43	2.35	1.84	1.71	1.67	1.21	0.97	0.82	0.38	0.32	0.25
Taxes, 911 and Other Charges	4.21	4.32	4.42	4.57	4.63	4.61	4.79	4.87	4.99	4.97	5.01
Total Monthly Charge	41.25	41.21	42.12	42.29	42.57	41.64	41.80	41.81	41.67	41.27	41.00
Monthly Charge for Flat-rate Service	\$33.04	\$33.29	\$34.12	\$34.06	\$34.85	\$34.39	\$34.45	\$34.42	\$34.68	\$34.39	\$33.84
Subscriber Line Charges	3.65	3.69	3.70	3.70	3.70	3.70	3.69	3.61	3.61	3.56	3.52
Extra for Touch-tone	2.12	2.11	1.87	1.84	1.76	1.12	1.00	0.89	0.53	0.49	0.47
Taxes, 911 and other Charges	4.90	4.98	5.22	5.34	5.50	5.36	5.58	5.55	5.58	5.63	5.56
Total Monthly Charge for Flat-rate Service	43.71	44.07	44.91	44.94	45.81	44.57	44.71	44.47	44.39	44.07	43.39
Number of Sample Cities with Flat-rate Service	59	56	54	54	54	53	53	53	53	54	54
Monthly Charge for Measured/Message Service	\$16.18	\$16.17	\$16.76	\$16.55	\$16.60	\$16.74	\$17.06	\$17.26	\$17.28	\$17.16	17.12
200 Five-minute Business-day Same-zone Calls	16.11	16.19	16.70	17.23	17.57	17.38	17.15	17.10	17.18	17.15	17.06
Subscriber Line Charges	3.54	3.55	3.55	3.54	3.55	3.55	3.54	3.51	3.51	3.53	3.52
Extra for Touch-tone	2.48	2.39	1.87	1.73	1.68	1.22	0.98	0.83	0.39	0.33	0.25
Tax including 911 Charges	4.41	4.53	4.56	4.77	4.86	4.83	5.01	5.13	5.22	5.19	5.27
Total Monthly Charge for Measured/Message Service	42.72	42.83	43.44	43.82	44.26	43.72	43.75	43.84	43.57	43.35	43.22
Number of Sample Cities with Measured/Message Service	83	83	84	84	84	87	87	86	85	85	85
Cost of a Five-minute Business-day Same-zone Call	\$0.09	\$0.09	\$0.09	\$0.09	\$0.09	\$0.09	\$0.09	\$0.09	\$0.09	\$0.09	\$0.09
Basic Connection Charge	\$71.05	\$71.36	\$72.75	\$72.55	\$71.41	\$69.88	\$67.87	\$68.47	\$68.67	\$65.83	\$67.87
Additional Connection Charge for Touch-tone Service	1.70	1.89	1.13	1.19	1.17	0.92	0.27	0.17	0.17	0.12	0.12
Tax	4.06	4.15	4.32	4.33	4.25	4.13	4.17	4.20	4.45	4.13	4.49
Total Connection Charge	76.81	77.40	78.20	78.07	76.83	74.93	72.31	72.85	73.29	70.09	72.48
Additional Charge if Drop Line and Connection Block Needed	\$5.92	\$7.87	\$6.90	\$6.83	\$6.64	\$6.49	\$7.28	\$6.98	\$6.54	\$6.54	\$6.65
Lowest-cost Inside Wiring Maintenance Plan	\$1.78	\$1.91	\$2.05	\$2.03	\$2.08	\$2.26	\$2.39	\$2.63	\$2.84	\$3.04	\$3.51

 Table 7.9

 Average Local Rates for Businesses with a Key System Line in Urban Areas

	1989	1990	1991	1992	1993	1994	1995	1996	1997	1998	1999
Monthly Representative Service Charge*	\$37.19	\$36.74	\$36.92	\$37.18	\$37.36	\$36.98	\$37.34	\$36.98	\$37.25	\$37.30	\$37.10
Subscriber Line Charges	4.87	4.98	4.85	4.78	5.36	5.45	5.61	5.50	5.75	5.82	6.78
Extra for Touch-tone	2.65	2.49	1.94	1.82	1.67	1.23	1.00	0.85	0.41	0.33	0.27
Taxes, 911 and Other Charges	5.18	5.23	5.13	5.29	5.39	5.37	5.59	5.66	5.81	6.11	5.95
Total Monthly Charge	49.89	49.44	48.84	49.08	49.78	49.04	49.54	49.00	49.22	49.56	50.09
Monthly Charge for Flat-rate Service	\$44.84	\$44.75	\$44.35	\$44.44	\$44.85	\$44.88	\$45.31	\$45.33	\$44.71	\$45.05	\$43.87
Subscriber Line Charges	5.65	5.68	5.55	5.52	6.02	6.16	6.17	6.10	6.63	7.06	7.38
Extra for Touch-tone	2.25	2.15	1.87	1.84	1.76	1.13	1.07	0.96	0.60	0.49	0.47
Taxes, including 911 and other Charges	6.77	6.73	6.70	6.83	6.96	6.96	7.16	7.16	7.17	7.79	7.17
Total Monthly Charge for Flat-rate Service	59.51	59.32	58.48	58.64	59.60	59.14	59.70	59.55	59.11	60.39	58.90
Number of Sample Cities with Flat-rate Service	59	56	54	54	54	53	53	53	53	54	54
	1										
Monthly Charge for Measured/Message Service	\$20.38	\$20.48	\$19.81	\$19.38	\$19.98	\$19.81	\$20.16	\$20.13	\$21.10	\$20.41	\$20.83
200 Five-minute Business-day Same-zone Calls	16.01	16.10	16.88	17.45	17.86	17.66	17.36	17.40	17.33	17.39	17.50
Subscriber Line Charges	4.78	4.88	4.74	4.67	5.24	5.35	5.53	5.46	5.61	6.17	6.74
Extra for Touch-tone	2.77	2.59	1.99	1.86	1.70	1.24	1.00	0.86	0.36	0.27	0.19
Taxes, including 911 and other Charges	4.93	5.10	4.91	5.05	5.20	5.18	5.35	5.55	5.70	6.08	5.95
Total Monthly Charge for Measured/Message Service	48.87	49.14	48.33	48.41	49.98	49.24	49.40	49.40	50.10	50.32	51.22
Number of Sample Cities with Measured/Message Service	77	77	78	78	80	81	81	79	77	80	80
Cost of a Five-minute Business-day Same-zone Call	\$0.0932	\$0.0948	\$0.0935	\$0.0955	\$0.0969	\$0.0947	\$0.0928	\$0.0927	\$0.0922	\$0.0921	\$0.0900
		<b>A</b>	<b>.</b>	<b>.</b>	A		<b>.</b>		<b>.</b>		<b>A</b>
Basic Connection Charge for Three Lines	\$166.89	\$165.13	\$178.14	\$178.25	\$170.59	\$169.78	\$167.99	\$167.93	\$167.17	\$166.34	\$165.02
Additional Connection Charge for Touch-tone Service	5.10	5.68	3.40	3.39	3.48	2.75	0.67	0.67	0.52	0.37	0.37
Taxes	9.43	9.30	9.67	9.61	9.02	9.00	9.84	10.04	11.04	10.54	11.27
Total Connection Charge for Three Lines	181.42	180.11	191.21	191.25	183.08	181.54	178.49	178.64	178.74	177.28	176.67
Additional Charge if Drop Line and Connection Block Needed	13.39	14.09	20.79	12.76	13.28	11.58	11.69	9.89	9.57	9.57	9.69

<sup>\*</sup> Rate is based upon flat-rate service where available, and measured/message service with 200 five-minute, same-zone business-day calls elsewhere.

Table 7.10

Average Local Rates for Businesses with a PBX Trunk in Urban Areas

	1989	1990	1991	1992	1993	1994	1995	1996	1997	1998	1999
Monthly Representative Service Charge*	\$39.24	\$39.18	\$40.86	\$40.96	\$40.35	\$39.83	\$40.10	\$40.13	\$40.07	\$40.36	\$40.08
Subscriber Line Charges	4.98	4.98	4.85	4.78	5.36	5.45	5.61	5.57	5.74	5.17	6.79
Extra for Touch-tone	3.29	3.29	2.66	2.47	2.38	1.74	1.36	1.13	0.58	0.49	0.39
Taxes, including 911 and Other Charges	5.63	5.65	5.71	5.90	5.89	5.83	6.05	6.12	6.24	6.27	6.39
Total Monthly Charge	53.14	53.10	54.08	54.11	53.98	52.85	53.12	52.95	52.63	52.29	53.65
M 41 01 / Fl	0.40.40	<b>#</b> 40.00	054.40	054.04	054.04	054.05	054.00	<b>#</b> 50.00	Ø50.40	054.40	<b>0</b> 50.04
Monthly Charge for Flat-rate Service	\$49.40	\$49.36	\$51.49	\$51.24	\$51.21	\$51.05	\$51.09	\$50.92	\$50.46	\$51.13	\$50.04
Subscriber Line Charges	5.68	5.68	5.55 2.32	5.52	6.02	6.16	6.17	6.10	6.61	6.93	7.40
Extra for Touch-tone	3.29	2.65	_	2.29	2.14	1.40	1.28	1.15	0.73	0.63	0.61
Taxes, including 911 and Other Charges	7.44	7.49	7.75	7.95	7.98	7.95	8.12	8.09	8.08	8.68	8.11
Total Monthly Charge for Flat-rate Service	65.81	65.19	67.11	66.99	67.36	66.56	66.66	66.26	65.87	67.36	66.16
Number of Sample Cities with Flat-rate Service	53	56	54	54	54	53	53	53	53	54	54
Monthly Charge for Measured/Message Service	\$20.53	\$20.45	\$20.88	\$20.65	\$20.23	\$20.03	\$20.42	\$20.44	\$21.16	\$20.81	\$21.17
200 Five-minute Business-day Same-zone Calls	16.10	16.10	16.57	17.18	17.61	17.41	17.10	17.04	17.22	17.12	17.28
Subscriber Line Charges	4.89	4.85	4.76	4.68	5.27	5.34	5.52	5.47	5.63	5.55	6.75
Extra for Touch-tone	3.41	3.41	2.69	2.47	2.37	1.72	1.33	1.08	0.54	0.42	0.30
Tax including 911 Charges	5.16	5.16	5.04	5.22	5.25	5.21	5.36	5.51	5.76	5.82	5.99
Total Monthly Charge for Measured/Message Service	50.09	49.97	49.93	50.20	50.73	49.71	49.73	49.54	50.31	49.72	51.49
Number of Sample Cities with Measured/Message Service	77	74	76	76	78	79	79	78	76	78	78
Cost of a Five-minute Business-day Same-zone Call	\$0.10	\$0.10	\$0.09	\$0.10	\$0.10	\$0.09	\$0.09	\$0.09	\$0.09	\$0.09	\$0.09
Basic Connection Charge for Three Lines	\$164.60	\$164.60	\$178.28	\$178.39	\$170.74	\$169.93	\$168.08	\$168.02	\$166.42	\$165.91	\$164.60
Additional Connection Charge for Touch-tone Service	5.51	5.51	3.22	3.39	3.48	2.75	0.67	0.67	0.52	0.67	0.37
Tax	9.20	9.20	9.65	9.61	9.02	9.01	9.84	10.05	11.04	10.56	11.29
Total Connection Charge for Three Lines	179.31	179.31	191.16	191.39	183.23	181.69	178.59	178.73	177.99	177.14	176.26
Additional Charge if Drop Line and Connection Block Needed	14.09	14.09	20.79	12.58	13.28	11.58	11.69	10.46	10.10	10.10	9.87

Table 7.11

Basic Schedule Rates of AT&T, MCI, and Sprint for Residential Customers as of December 31

10-minute Call

											R	esiden	ce Rate	es for a	a 10 Mir	nute Ca	all										
				5	Mile C	all								Mile								245	5 Mile	Call			
		Day			Evening			Night			Day			venin			Night			Day			Evenin			Night	
	AT&T	MCI	Sprint	AT&T	MCI	Sprint	AT&T	MCI	Sprint	AT&T	MCI	Sprint	AT&T	MCI	Sprint	AT&T	MCI	Sprint	AT&T	MCI	Sprint	AT&T	MCI	Sprint	AT&T	MCI	Sprint
1980	\$1.01			\$0.65			\$0.40			\$3.54	\$2.58	<b>+-</b>	\$2.30	\$0.77	\$1.00		\$0.77	\$1.00	\$4.17	\$3.82	\$3.30	\$2.71	\$1.15	\$1.32	\$1.66	\$1.15	\$1.32
1981	1.13			0.73			0.45			4.07	3.39	2.90	2.64	1.57	1.16	1.62	1.12	1.16	4.80	4.00	3.83	3.11	1.85	1.53	1.92	1.33	1.53
1982	1.76	\$1.53	\$1.53	1.05	\$0.65	\$0.61	0.70	\$0.51	\$0.36	4.09	3.42	3.43	2.45	1.45	1.44	1.63	1.20	1.19	5.15	4.32	4.32	3.09	1.93	1.82	2.06	1.50	1.31
1983	1.76		1.54	1.05	0.92	0.89	0.70		0.59	4.09	3.42	3.43	2.45	1.70		1.63	1.32	1.30	5.15	4.32	4.32	3.09	2.13	1.99	2.06	1.66	1.56
1984	1.65	1.48	1.62	0.99	0.90	0.97	0.66	0.60	0.64	3.87	3.48	3.63	2.32	2.19		1.54	1.44	1.49	4.83	4.47	4.67	2.89	2.73	2.69	1.93	1.82	1.81
1985	1.98	1.80	1.70	1.18	1.10	1.12	0.79	0.73	0.92	3.66	3.48	3.45	2.19	2.09	2.13	1.46	1.39	1.45	4.43	4.28	4.10	2.65	2.59	2.56	1.77	1.71	1.73
1986	1.75	1.67	1.61	1.05	0.99	0.98	0.77	0.72	0.62	3.14	3.04	3.03	1.88	1.80	1.79	1.38	1.31	1.30	3.79	3.68	3.67	2.27	2.24	2.23	1.66	1.62	1.61
1987	1.48	1.45	1.46	0.91	0.86	0.90	0.69	0.67	0.68	2.56	2.51	2.52	1.58	1.44	1.56	1.20	1.18	1.04	3.08	3.04	3.04	1.90	1.89	1.89	1.44	1.42	1.43
1988	1.47	1.44	1.44	0.98	0.86	0.90	0.70	0.66	0.68	2.34	2.40	2.40	1.56	1.44	1.56	1.12	1.17	1.04	2.75	2.84	2.84	1.84	1.85	1.86	1.32	1.41	1.42
1989	1.71	1.70	1.70	1.14	1.12	1.12	0.97	0.92	0.85	2.30	2.15	2.25	1.54	1.45	1.45	1.21	1.15	1.15	2.50	2.45	2.45	1.67	1.55	1.55	1.32	1.25	1.25
1990	1.71	1.70	1.71	1.14	1.12	1.12	0.97	0.92	0.95	2.15	2.10	2.10	1.45	1.38	1.40	1.21	1.15	1.20	2.49	2.40	2.40	1.49	1.40	1.40	1.32	1.25	1.30
1991	1.70	1.70	1.71	1.11	1.10	1.11	1.05	1.00	1.00	2.10	2.10	2.10	1.45	1.35	1.40	1.22	1.20	1.20	2.45	2.40	2.40	1.49	1.40	1.40	1.35	1.30	1.30
1992	2.00	1.99	2.00	1.30	1.30	1.30	1.10	1.09	1.10	2.20	2.10	2.10	1.40	1.35		1.30	1.18	1.30	2.50	2.50	2.40	1.50	1.48	1.50	1.30	1.25	1.30
1993	2.20	2.20	2.20	1.20	1.20	1.20	1.10	1.10	1.10	2.40	2.40	2.40	1.50	1.48	1.50	1.30	1.18	1.30	2.50	2.50	2.50	1.50	1.49	1.50	1.30	1.29	1.30
1994	2.40	2.40	2.40	1.40	1.40	1.40	1.20	1.20	1.20	2.70	2.70	2.70	1.60	1.60		1.40	1.40	1.40	2.80	2.80	2.80	1.70	1.70	1.70	1.50	1.50	1.50
1995	2.40	2.40	2.40	1.40	1.40	1.40	1.20	1.20	1.20	2.70	2.70	2.70	1.60	1.60		1.40	1.40	1.40	2.80	2.80	2.80	1.70	1.70	1.70	1.50	1.50	1.50
1996	2.60	2.60	2.60	1.40	1.40	1.40	1.30	1.30	1.30	2.90	2.80	2.90	1.70	1.70	1.70	1.50	1.50	1.50	3.10	3.10	3.10	1.90	1.90	1.90	1.60	1.60	1.60
1997	2.80	2.60	2.60	1.60	1.30	1.40	1.30	1.30	1.30	2.80	2.90	2.90	1.60	1.80	1.70	1.30	1.80	1.50	2.80	2.90	3.10	1.60	1.80	1.90	1.30	1.80	1.60
1998	2.80	2.60	2.50	1.60	1.30	1.00	1.30	1.30	1.00	2.80	2.90	2.50	1.60	1.80		1.30	1.80	1.00	2.80	2.90	2.50	1.60	1.80	1.00	1.30	1.80	1.00
1999	2.60	2.60	2.60	1.60	1.30	1.40	1.15	1.30	1.30	2.60	2.90	2.90	1.60	1.80	1.70	1.15	1.80	1.50	2.60	2.90	3.10	1.60	1.80	1.90	1.15	1.80	1.60
							l			l						l						1					
													,		om 198	4 to 19	999					•					
	58%	76%	61%	62%	44%	44%	74%	116%	102%	-33%	-17%	-20%	-31%	-18%	-24%	-25%	25%	1%	-46%	-35%	-34%	-45%	-34%	-29%	-40%	-1%	-12%

**Table 7.12** Basic Schedule Rates of AT&T, MCI, and Sprint for Business Customers as of December 31 10-minute Day Call

											Busine	ss Day	Rates f	or 10 N	/linute o	calls											
	5	Mile C	all	16	6 Mile C	all	39	Mile C	all	90	Mile C	all	200	) Mile C	Call	33	4 Mile C	Call	678	3 Mile C	Call	141	8 Mile (	Call	245	5 Mile (	Call
	AT&T	MCI	Sprint	AT&T	MCI	Sprint		MCI	Sprint		MCI	Sprint	AT&T	MCI	Sprint	-	MCI	Sprint		MCI	Sprint		MCI	Sprint	AT&T		Sprint
1980	\$1.01			\$1.41			\$2.35			\$3.15	\$2.37		\$3.54		\$2.50	\$3.74	\$2.81	\$2.70	* -		\$2.90	\$3.97	\$3.61	\$3.20	\$4.17	\$3.82	\$3.30
1981	1.13			1.63			2.77			3.67	3.07	2.67	4.07	3.39	2.90	4.36	3.62	3.13	4.39	3.66	3.36	4.60	3.84	3.71	4.80	4.00	3.83
1982	1.76	\$1.53	\$1.53	2.38	\$1.54	\$1.55	3.00	\$1.94	\$1.92	3.90	3.28	3.27	4.09	3.42	3.43	4.37	3.63	3.62	4.49	3.74	3.74	4.60	3.84	3.85	5.15	4.32	4.32
1983	1.76	1.54	1.54	2.38	2.10	2.09	3.00	2.70	2.69	3.90	3.28	3.29	4.09	3.42	3.43	4.37	3.63	3.62	4.49	3.74	3.74	4.60	3.84	3.83	5.15	4.32	4.32
1984	1.65	1.48	1.62	2.27	1.96	2.19	2.79	2.56	2.76	3.69	3.33	3.49	3.87	3.48	3.63	4.06	3.72	3.80	4.18	3.84	3.98	4.29	3.96	4.06	4.83	4.47	4.67
1985	1.98	1.80	1.70	2.59	2.33	2.00	3.00	2.82	2.20	3.48	3.29	3.34	3.66	3.48	3.45	3.85	3.72	3.63	3.97	3.84	3.70	4.07	3.96	3.80	4.43	4.28	4.10
1986	1.75	1.67	1.61	2.26	2.12	2.11	2.57	2.47	2.46	2.95	2.85	2.84	3.14	3.04	3.03	3.33	3.25	3.24	3.44	3.35	3.34	3.54	3.46	3.45	3.79	3.68	3.67
1987	1.48	1.45	1.46	1.89	1.85	1.86	2.09	2.04	2.06	2.38	2.32	2.34	2.56	2.51	2.52	2.75	2.70	2.70	2.95	2.90	2.92	2.96	2.91	2.93	3.08	3.04	3.04
1988	1.47	1.44	1.44	1.78	1.75	1.76	1.98	1.94	1.94	2.16	2.12	2.13	2.34	2.40	2.40	2.43	2.50	2.50	2.64	2.69	2.71	2.64	2.71	2.73	2.75	2.84	2.84
1989	1.71	1.70	1.70	2.01	2.00	2.00	2.21	2.15	2.20	2.21	2.15	2.20	2.30	2.15	2.25	2.31	2.15	2.30	2.40	2.35	2.35	2.50	2.45	2.45	2.50	2.45	2.45
1990	1.71	1.70	1.71	1.97	1.90	1.90	1.97	1.90	1.90	2.15	2.10	2.10	2.15	2.10	2.10	2.30	2.10	2.30	2.39	2.30	2.30	2.49	2.40	2.40	2.49	2.40	2.40
1991	1.70	1.70	1.71	1.80	1.80	1.80	1.90	1.90	1.90	2.10	2.10	2.10	2.10	2.10	2.10	2.30	2.30	2.30	2.30	2.30	2.30	2.44	2.40	2.40	2.45	2.40	2.40
1992	2.00	1.99	2.00	2.20	2.20	2.20	2.20	2.20	2.20	2.20	2.20	2.20	2.20	2.10	2.10	2.30	2.29	2.30	2.30	2.30	2.30	2.40	2.39	2.40	2.50	2.50	2.40
1993	2.20	2.27	2.27	2.20	2.27	2.27	2.20	2.27	2.27	2.40	2.45	2.45	2.40	2.45	2.45	2.40	2.51	2.51	2.40	2.51	2.51	2.58	2.62	2.62	2.58	2.63	2.63
1994	2.20	2.27	2.54	2.20	2.27	2.54	2.20	2.26	2.54	2.40	2.45	2.77	2.40	2.45	2.77	2.40	2.51	2.77	2.40	2.51	2.77	2.58	2.62	2.98	2.58	2.63	2.98
1995	2.82	2.61	2.72	2.82	2.61	2.72	2.82	2.61	2.72	3.04	2.82	2.94	3.04	2.82	2.94	3.04	2.82	2.94	3.04	2.80	2.94	3.19	2.95	3.08	3.19	2.95	3.08
1996	3.10	3.09	2.72	3.10	3.09	2.72	3.10	3.09	2.72	3.35	3.34	2.72	3.35	3.34	2.94	3.35	3.34	2.94	3.35	3.34	2.94	3.51	3.50	3.08	3.51	3.50	3.08
1997	3.64		2.89	3.64	3.87	2.89	3.64	3.87	2.89	3.64	3.87	3.12	3.64	3.87	3.12	3.64	3.87	3.12	3.64	3.87	3.12	3.64	3.87	3.26	3.64	3.87	3.26
1998	3.64	3.87	3.34	3.64	3.87	3.34	3.64	3.87	3.34	3.64	3.87	3.60	3.64	3.87	3.60	3.64	3.87	3.60	3.64	3.87	3.60	3.64	3.87	3.77	3.64	3.87	3.77
1999	3.64	4.30	3.51	3.64	4.30	3.51	3.64	4.30	3.51	3.64	4.30	3.78	3.64	4.30	3.78	3.64	4.30	3.78	3.64	4.30	3.78	3.64	4.30	3.96	3.64	4.30	3.96
												Perd	ent cha	ange 19	984 to 1	1999											
	121%	191%	117%	60%	120%	61%	30%	68%	27%	-1%	29%	8%	-6%	24%	4%	-10%	16%	-1%	-13%	12%	-5%	-15%	9%	-2%	-25%	-4%	-15%
Note: 9	Sprint h	nas not	offered	hasic	"dial1" l	MTS to	new hi	ısiness	custon	ners sir	nce7/30	)/95													<u> </u>		

TABLE 7.13
AVERAGE REVENUE PER MINUTE

	AT&T	All Carriers **				
	All Interstate and International Switched Services *	All Interstate and International Switched Services	International Switched Services ***	All Interstate Switched Services		
1984	\$0.32					
1985	0.31					
1986	0.28					
1987	0.25					
1988	0.23					
1989	0.22					
1990	0.20					
1991	0.20					
1992	0.19	\$0.19	\$1.04	\$0.15		
1993	0.19	0.19	1.03	0.15		
1994	0.18	0.18	0.96	0.14		
1995	N/A	0.17	0.92	0.13		
1996	N/A	0.16	0.78	0.12		
1997	N/A	0.15	0.71	0.11		
1998	N/A	0.14	0.68	0.11		
1999	N/A	0.14	0.56 ***	0.11		

Data for some prior years have been revised.

\* Source: AT&T.

\*\* Source: Industry Analysis Division, Telecommunications Industry Revenue.

\*\*\* Preliminary data

#### **TABLE 7.14**

#### INTERSTATE PER-LINE ACCESS CHARGES

(National Average per Month per Line) \*

Rates in Effect			ed to End User		Charged to Long Distance Carriers *** (Presubscribed Interexchange Carrier Charges)			
From	То	Residential and Single-Line Business	Non-Primary Residential	Multiline Business and Centrex	Residential and Single-Line Business	Non-Primary Residential	Multiline Business	Centrex
05/26/84 06/01/85 10/01/85 06/01/86 01/01/87 07/01/87 01/01/88 12/01/88 04/01/89 01/01/90 07/01/90 01/01/91 11/28/91 07/01/92 07/01/93 07/01/94 07/01/95 07/01/96 07/01/97 01/01/98 07/01/98	05/31/85 09/30/85 05/31/86 12/31/86 06/30/87 12/31/87 11/30/88 03/31/89 12/31/89 06/30/90 12/31/90 06/30/91 11/27/91 06/30/92 06/30/93 06/30/94 06/30/95 06/30/97 12/31/97 06/30/98 12/31/98 06/30/99	\$0.00 1.00 1.00 2.00 2.00 2.60 2.60 3.20 3.50 3.48 3.48 3.49 3.49 3.49 3.50 3.50 3.50 3.50 3.50 3.50 3.50 3.50	\$4.98 4.99 5.88	\$4.99 4.97 4.97 5.12 5.12 5.01 5.01 4.94 4.84 4.83 4.77 4.74 4.76 4.68 5.37 5.45 5.50 5.53 5.68 6.92 7.11 7.05	\$0.49 0.49 0.49	\$1.50 1.38 1.38	\$2.52 2.38 2.22	\$0.35 0.38 0.32
07/01/99 01/01/00 08/11/00	12/31/99 06/30/00 12/31/00	3.50 3.50 4.28	5.84 5.81 5.99	6.94 6.94 6.88	0.95 0.92 0.00	1.77 1.70 0.00	2.78 2.44 2.30	0.42 0.35 0.37

Source: Industry Analysis Division, Monitoring Report and access tariff filings.

<sup>\*</sup> This table shows average rates (weighted by access lines) for all local exchange carriers (LECs) that file access tariffs subject to price-cap regulation and all LECs in the National Exchange Carrier Association (NECA) pool.

<sup>\*\*</sup> Prior to 1/01/98 carriers did not charge separate subscriber line charge (SLC) rates for primary and non-primary residential lines. Therefore, the residential and single-line business average SLCs reported prior to 1/01/98 include all residential SLC charges. The average residential and single-line business SLC rate as of 1/01/98 excludes non-primary residential SLC charges. Non-primary SLC charges are now reported separately, except for the LECs in the NECA pool, which continue to charge a single residential SLC. Under price-cap regulation, as of July 1, 2000, the caps on SLCs for primary residential and single-line business, non-primary residential, and multiline business and Centrex lines equal \$4.35, \$7.00, and \$9.20, respectively. For NECA pool companies, the residential SLC cap is \$3.50, while the multiline business and Centrex SLC cap equals \$6.00.

<sup>\*\*\*</sup> On 1/01/98 price-cap carriers began to charge presubscribed interexchange carrier charges (PICCs). The reported PICCs are averages per line including both price-cap and NECA pool lines. While carriers do not charge different rates for Centrex and multiline business SLCs, they do charge different PICC rates for these lines. Therefore, the average multiline business and Centrex PICC rates are reported separately. However, multiline business line counts, used to compute average PICC rates, include Centrex lines for LECs in the NECA pool, which do not charge PICCs or distinguish in access filings between the two line types. On 7/01/00 price-cap carriers stopped charging residential and single line business PICCs. Therefore, under price-cap regulation, as of July 1, 1999, the caps on PICCs for primary residential and single-line business, non-primary residential, and multiline business lines equal \$0.00, \$0.00, and \$4.31, respectively. Centrex groups of 9 or fewer lines are capped at the multiline business PICC rate of \$4.31 per group. Centrex groups with more than 9 lines are capped \$0.48 per line (1/9th the multiline business rate).

## **TABLE 7.15**

### INTERSTATE PER-MINUTE ACCESS CHARGES

(National Average in Cents per Minute) \*

Rates in Effect		Interstate Charges for Switched Access Service								
From	То	Carrier Common Line per Originating Access Minute*	Carrier Common Line per Terminating Access Minute*	Traffic Sensitive per Switched Minute	Non-Traffic Sensitive per Switched Minute**	Total Charge per Conversation Minute ***				
05/26/84 01/15/85 06/01/85 10/01/85 06/01/86 01/01/87 07/01/87 01/01/88 12/01/88 02/15/89 04/01/89 01/01/90 07/01/91 07/01/91 07/01/91 07/01/93 07/01/93 07/01/95 07/01/95 07/01/98 07/01/98	01/14/85 05/31/85 09/30/85 05/31/86 12/31/86 06/30/87 12/31/87 11/30/88 02/14/89 03/31/89 12/31/89 06/30/90 12/31/90 06/30/91 06/30/92 06/30/93 06/30/94 06/30/95 06/30/95 06/30/97 12/31/97 06/30/98 12/31/98	5.24 ¢ 5.43 4.71 4.33 3.04 1.55 0.69 0.00 0.00 0.00 1.00 1.00 1.00 1.00 0.88 0.79 0.88 0.79 0.88 0.84 0.74 0.72 0.64 0.68 0.91	5.24 ¢ 5.43 4.71 4.33 4.33 4.33 4.33 4.14 3.39 3.25 1.83 1.53 1.23 1.14 1.06 0.95 1.16 1.08 0.89 0.89 0.89 0.89 0.89 0.84 0.23 0.20	3.10 ¢ 3.10 3.10 3.10 3.10 3.10 3.10 3.10 3.10	0.28 ¢ 0.21 0.17 0.14 0.21 0.30	17.26 ¢ 17.66 16.17 15.38 14.00 12.41 11.49 10.56 9.60 9.46 9.11 7.78 7.48 7.18 6.97 6.76 6.66 6.89 6.16 6.04 5.18 4.04 3.82				
01/01/99 07/01/99 01/01/00 08/11/00	06/30/99 12/31/99 06/30/00 12/31/00	0.82 0.37 0.32 0.23	0.16 0.10 0.10 0.07	0.98 0.86 0.86 0.52	0.32 0.28 0.31 0.26	3.71 2.82 2.85 1.91				

Source: Industry Analysis Division, Monitoring Report and access tariff filings.

<sup>\*</sup> This table shows average rates (weighted by minutes of use) for all local exchange carriers (LECs) that file access tariffs subject to price-cap regulation and all LECs in the National Exchange Carrier Association (NECA) pool. The average rates reported here do not include the average revenue per minute from subscriber line charges (SLCs) or primary interexchange carrier charges (PICCs), which are reported in Table 1.1.

<sup>\*\*</sup> Non-traffic sensitive charges include charges assessed on a per-month per-unit basis. Prior to 07/01/94 these charges were included in the average traffic-sensitive rates.

<sup>\*\*\*</sup> The total charge per conversation minute consists of charges on the originating end of the call, which are adjusted for dialing and call setup time, plus charges on the terminating end. Originating charges per conversation minute equal the carrier common line charge per originating access minute plus the traffic-sensitive charge per switched minute, both multiplied by 1.07 to account for dialing and call setup time, plus the non-traffic-sensitive charge per switched minute. Terminating charges per conversation minute equal carrier common line charges per terminating access minute plus both traffic-sensitive and non-traffic-sensitive charges per switched minute.

# **TABLE 7.16**

# INTERSTATE PER-LINE ACCESS CHARGES BY CARRIER

(In Dollars per Month per Line)\*

	Rates Effective From 08/11/00 To 12/31/00									
	Subscriber Line Charges			Presubscribed Interexchange Carrier Charges				1999 Average Monthly Access Lines** (Thousands)		
Company	Residential and Single-Line Business	Non-Primary Residential	Multiline Business and Centrex	Residential and Single-Line Business	Non-Primary Residential	Multiline Business	Centrex	Residential and Single-Line Business	Non-Primary Residential	Multiline Business and Centrex
AllTel BellSouth Cincinnati Bell Citizens Global Crossing lowa Telecom Qwest SBC Sprint Verizon	\$4.35 4.35 4.34 4.35 4.35 4.35 4.35 4.35	\$5.41 6.96 6.07 6.97 6.05 7.00 6.39 5.14 6.37 6.40	\$6.04 7.84 6.22 9.12 8.34 9.20 8.33 5.65 8.13 7.41	\$0.00 0.00 0.00 0.00 0.00 0.00 0.00 0.0	\$0.00 0.00 0.00 0.00 0.00 0.00 0.00 0.0	\$0.00 4.31 0.69 4.22 1.47 4.31 2.78 0.53 3.28 3.55	\$0.00 0.48 0.08 0.63 0.24 0.86 2.78 0.11 0.45 0.55	180 14,845 650 765 648 225 10,371 31,160 5,138 35,491	17 2,527 87 39 81 12 1,767 7,093 736 6,458	82 6,736 297 201 263 47 4,748 19,038 1,794 16,905
All Price Caps NECA	4.35 3.50	5.99 N/A	6.92 5.97	0.00 N/A	0.00 N/A	2.43 N/A	0.37 N/A	99,472 9,003	18,819 N/A	50,112 2,062
All Price Caps And NECA	\$4.28	\$5.99	\$6.88	\$0.00	\$0.00	\$2.30	\$0.37	108,475	18,819	52,174

Source: Access tariff filings.

<sup>\*</sup> This table shows average rates (weighted by access lines) for all local exchange carriers (LECs) that file access tariffs subject to price-cap regulation and all LECs in the National Exchange Carrier Association (NECA) pool. Rates are composites of all regions and subsidiaries of each local exchange carrier. No information is available for those carriers that are not in the NECA pool, but are subject to rate-of-return regulation.

<sup>\*\*</sup> Access line counts measure lines that companies report as qualified to receive subscriber line charges (SLCs). ISDN-BRI lines, which are charged non-primary SLC and PICC rates are included in the non-primary residential line counts. ISDN-PRI lines, which are charged rates equal to five times the multiline business SLC and PICC rates, are multiplied by five and added to multiline business counts.

TABLE 7.17

INTERSTATE PER-MINUTE ACCESS CHARGES BY CARRIER
(In Cents per Minute) \*

		Rates Effective	1999 Minutes of Use					
Company	Carrier Common Line per Originating Access Minute	Carrier Common Line per Terminating Access Minute	Switched Traffic Sensitive per Access Minute	Switched Non-Traffic Sensitive per Access Minute**	Total Charge per Conversation Minute***	CCL Originating	(Millions)  CCL Terminating	Local Switching
AllTel	0.00 ¢	0.00 ¢	0.97 ¢	0.46 ¢	2.93 ¢	246	561	815
BellSouth	0.02	0.00	0.38	0.26	1.33	28,738	52,997	81,100
Cincinnati Bell	0.00	0.00	0.52	0.19	1.47	1,059	2,191	3,251
Citizens	1.28	0.00	0.92	1.14	5.56	1,550	1,486	3,015
Global Crossing	0.64	0.00	0.72	0.42	3.02	774	1,826	2,604
lowa Telecom	1.66	0.00	0.84	0.22	3.96	252	516	770
Qwest	0.00	0.00	0.49	0.19	1.41	21,588	40,107	62,239
SBC	0.00	0.00	0.50	0.21	1.46	63,313	86,767	152,856
Sprint	0.30	0.00	0.70	0.18	2.12	9,467	14,759	24,349
Verizon	0.35	0.00	0.48	0.21	1.79	61,426	127,515	190,453
All Price Caps	0.16	0.00	0.49	0.22	1.63	188,412	328,724	521,451
NECA	1.00	1.39	1.59	1.43	8.62	14,074	16,181	15,903
All Price Caps And NECA	0.23 ¢	0.07 ¢	0.52 ¢	0.26 ¢	1.91 ¢	202,487	344,905	537,355

Source: Access tariff filings.

<sup>\*</sup> This table shows average rates (weighted by minutes of use) for all local exchange carriers (LECs) that file access tariffs subject to price-cap regulation and all LECs in the National Exchange Carrier Association (NECA) pool. Rates are composites of all regions and subsidiaries of each local exchange carrier. No information is available for those carriers that are not in the NECA pool, but are subject to rate-of-return regulation. The average rates reported here do not include the average revenue per minute from subscriber line charges (SLCs) or primary interexchange carrier charges (PICCs), which are reported in Table 1.1.

<sup>\*\*</sup> Non-traffic sensitive charges include charges assessed on a per-month per-unit basis. Prior to 07/01/94 these charges were included in the average traffic-sensitive rates.

<sup>\*\*\*</sup> The total charge per conversation minute consists of charges on the originating end of the call, which are adjusted for dialing and call setup time, plus charges on the terminating end. Originating charges per conversation minute equal the carrier common line charge per originating access minute plus the traffic-sensitive charge per switched minute, both multiplied by 1.07 to account for dialing and call setup time, plus the non-traffic-sensitive charge per switched minute. Terminating charges per conversation minute equal carrier common line charges per terminating access minute plus both traffic-sensitive and non-traffic-sensitive charges per switched minute.

#### 8. Network Usage and Growth

To monitor use of the public switched telephone network, the National Exchange Carrier Association (NECA) provides quarterly reports to the Commission on the volume of interstate access minutes of use (MOU) passing through the local switches. To supplement this information, local telephone companies that settle on a cost basis also provide, on an annual basis, their dial equipment minutes (DEM) and factors. The Joint Board recognizes that much of this information is not otherwise collected by any single entity and that reports should be received and consolidated by NECA.

The data reported in this section include new annual data for 1998 and revisions of the data that were contained in our previous reports. Also included are the latest quarterly estimates of industry total access minutes, through the first quarter of 2000. The minutes reported here are those minutes that pass through the incumbent local exchange carriers' switches.

Beginning with data for 1999, local switching access minutes are now reported instead of CCL access minutes for non-participants in the NECA common line tariff. Also, only total minutes are being reported and we no longer receive monthly data. NECA now reports total local switching minutes quarterly instead of the monthly carrier common line (CCL) access minutes, which were previously reported and shown in prior monitoring reports. There are three reasons for this.

First, access reform changes that were implemented on January 1, 1998, have already caused the CCL rates for some price-cap incumbent local exchange carriers (ILECs) to go to zero, and will eventually cause the CCL rates for all price-cap ILECs to go to zero. Since ILECs derive their reported CCL rates by dividing the CCL revenue by the CCL rate, this presents a reporting problem where a price-cap ILEC's CCL rates are zero.<sup>2</sup>

Second, the amount of non-premium minutes in the quarterly reports has declined to a level where it is no longer significant. Non-premium minutes for 1984, which was the first period for which data are available, represented 13% of the total access minutes. For 1998, non-premium minutes represented only 0.07% of the total minutes.

Third, quarterly data, rather than monthly data, are sufficient and less burdensome for the carriers to maintain.

Table 8.1 presents NECA's latest available information on local switching access minutes for interstate traffic that pass through the ILECs' switches. Quarterly data are shown for totals of the tier 1 carriers, the non-tier 1 carriers, and the industry. These figures do not include the minutes from the closed end of WATS or toll-free (800/888/877) calls. Table 8.2 provides quarterly industry total access minutes back to mid-1984.

Table 8.3 summarizes annual data for the total industry for 1980 through 1998 on local, state,

Because the revenues are also zero, this calculation becomes zero divided by zero, which is undefined.

Data for 1999 are scheduled to be submitted by NECA on March 1, 2001.

interstate, and total DEM minutes. It also shows annual percentage growth rates and the distribution between categories of usage. Table 8.4 summarizes industry total lines.<sup>3</sup> Table 8.5 shows the average daily line usage. It is calculated from the values in Tables 8.3 and 8.4.

The NECA compilation of data provided at the study area level appears in Tables 8.6 through 8.12. These tables provide annual data for the years 1995 through 1998. In order to be responsive to state concerns, the study areas are sorted by state, and state totals or averages (where applicable) are provided. Within each state's listing, the study areas are arranged in numerical order by their NECA study area code. The second column identifies whether a study area is part of a Tier 1 cost company, a Tier 2 cost company, or an average schedule company (designated by a 1, 2, or A, respectively). The data in these tables are revised and supersede the usage data in previous reports. Table 8.6 provides data on interstate access minutes of use. This table includes data for the study areas of average schedule companies. Tables 8.7 through 8.10 provide data on dial equipment minutes for cost companies only. Table 8.7 has local minutes; Table 8.8 has state toll minutes; Table 8.9 has interstate minutes; and Table 8.10 has total minutes.

Tables 8.11 and 8.12 present data on interstate separations factors. Table 8.11 presents DEM factors for the years 1995 through 1998. These are the ratios of interstate DEM to total DEM. Table 8.12 presents weighted (or transitional) DEM factors.

Table 8.13 provides a cross-reference table of the NECA state codes that are part of their study area codes.

The following descriptions of minutes of use measures are based on information provided by NECA:

Access MOU are "earned MOU" which are derived by dividing the earned revenues by the corresponding rate. This definition of access minutes is in agreement with the tariff review plan and ARMIS reports. Access minutes of use generating revenues have been discounted, which can produce distortions in revenue amounts. Further, revenues are normalized to include changes in terminating/originating and percent interstate use factors, billing adjustments, and the imputations of

These lines are loops reported for the universal service high cost loop support. These were most recently reported in the December 1999 Monitoring Report, Table 3.12.

4 Similar data (for cost companies) going back to 1992 appear in the June 1999 Monitoring Report, data going back to 1984 appear in the May 1993 Monitoring Report, and data going back to 1980 appear in the January 1992 Monitoring Report.

A study area is usually an operating company's operations in one state. The first two digits of the NECA study area code identify the state, and the remaining four digits identify the study area. The numerical code for each state is shown in Table 8.13.

In cases where study areas have merged, the historical data have been restated to reflect the merger.

access charges (where applicable). Revenues are also calendarized, which will change derived minutes.

Access MOU include only the domestic portion of international calls. Similarly, WATS and toll-free (800/888/877) calls are counted only on one end of the call. Finally, minutes include time for incomplete calls and setup time.

WATS calls generate access minutes only at the terminating end of the call and toll-free (800/888/877) calls generate access minutes only at the originating end of the call; both types of minutes are counted in the terminating minutes.

Table 8.1

National Exchange Carrier Association, Inc.
Interstate Switched Access Minutes of Use

	Tier 1	Non Tier 1	Industry
PERIOD	TOTAL	TOTAL	TOTAL
1996			
1st Quarter	107,570,464,000	8,089,343,000	115,659,810,000
2nd Quarter	106,524,939,000	8,187,681,000	114,712,623,000
3rd Quarter	108,902,184,000	8,600,591,000	117,502,779,000
4th Quarter	111,720,544,000	8,500,839,000	120,221,387,000
1997			
1st Quarter	113,497,760,000	8,598,360,000	122,096,123,000
2nd Quarter	115,501,511,000	8,945,571,000	124,447,085,000
3rd Quarter	115,754,878,000	9,152,451,000	124,907,331,000
4th Quarter	116,707,302,000	9,141,090,000	125,848,395,000
1998			
1st Quarter	115,248,457,000	8,786,650,000	124,035,110,000
2nd Quarter	121,838,616,000	9,508,850,000	131,347,468,000
3rd Quarter	121,067,675,000	9,597,459,000	130,665,136,000
4th Quarter	122,923,425,000	9,856,457,000	132,779,884,000
1999			
1st Quarter	126,486,353,692	9,207,183,561	135,693,537,253
2nd Quarter	135,988,768,625	9,521,130,126	145,509,898,751
3rd Quarter	135,583,925,961	9,792,795,401	145,376,721,362
4th Quarter	137,797,785,624	9,876,784,220	147,674,569,844
2000			
1st Quarter	140,308,416,989	10,134,564,936	150,442,981,925

TABLE 8.2
INTERSTATE SWITCHED ACCESS MINUTES
(In Billions)

<b>X</b> 7	D 1 1	Access	<b>3</b> 7	D ' 1	Acces		<b>X</b> 7	D 1 1	Access
Year	Period	Minutes	Year	Period	Minute	=	Year	Period	Minutes
			1990 I	First Quarter	74.7		1996 I	First Quarter	115.7
				Second Quarter	75.8			Second Quarter	114.7
1984 '	Third Quarter	37.5		Third Quarter	77.9		,	Third Quarter	117.5
]	Fourth Quarter	39.6	]	Fourth Quarter	79.1		]	Fourth Quarter	120.2
				Total 1990	307.4			Гotal 1996	468.1
1985	First Quarter	39.6	1991 I	First Quarter	79.2		1997 I	First Quarter	122.1
;	Second Quarter	41.5	5	Second Quarter	81.9		5	Second Quarter	124.4
,	Third Quarter	42.8	7	Third Quarter	82.6			Third Quarter	124.9
]	Fourth Quarter	43.3	]	Fourth Quarter	84.4		1	Fourth Quarter	125.8
,	Total 1985	167.1		Total 1991	328.0			Γotal 1997	497.3
1986	First Quarter	43.0	1992 I	First Quarter	85.6		1998 I	First Quarter	124.0
	Second Quarter	44.8		Second Quarter	86.5			Second Quarter	131.3
,	Third Quarter	46.7	7	Third Quarter	87.9			Third Quarter	130.7
	Fourth Quarter	48.5	]	Fourth Quarter	89.8		1	Fourth Quarter	132.8
,	Total 1986	183.1		Total 1992	349.7			Γotal 1998	518.8
1987	First Quarter	51.2	1993 I	First Quarter	90.6		1999 I	First Quarter	135.7
	Second Quarter	52.5		Second Quarter	91.2			Second Quarter	145.5
,	Third Quarter	55.0		Third Quarter	93.6		-	Third Quarter	145.4
	Fourth Quarter	57.0	]	Fourth Quarter	95.9		1	Fourth Quarter	147.7
,	Total 1987	215.7		Total 1993	371.2		r	Гotal 1999	574.3
	First Quarter	59.0	1994 I	First Quarter	98.7		2000 I	First Quarter	150.4
,	Second Quarter	59.6		Second Quarter	97.9				
,	Third Quarter	62.1		Third Quarter	101.9				
]	Fourth Quarter	64.0	1	Fourth Quarter	102.9				
	Total 1988	244.6		Total 1994	401.4				
	First Quarter	66.2	1995 I	First Quarter	105.6	1			
;	Second Quarter	68.5		Second Quarter	106.8				
	Third Quarter	69.7	7	Third Quarter	109.0				
]	Fourth Quarter	72.6	]	Fourth Quarter	110.6				
,	Total 1989	277.1	-	Total 1995	431.9				

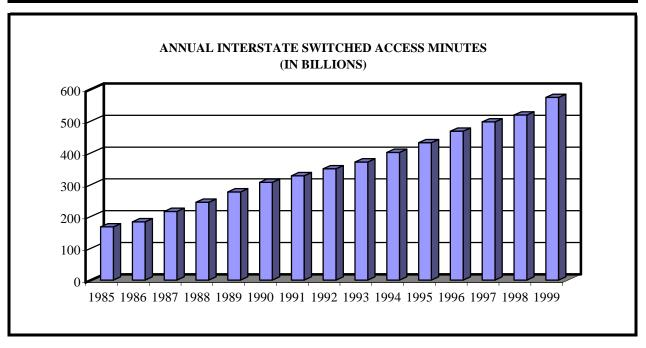


TABLE 8.3

DIAL EQUIPMENT MINUTES (BILLIONS OF MINUTES)

Year	Local	Intrastate Toll	Interstate Toll	Total
1980	1,458	141	133	1,733
1981	1,492	151	144	1,787
1982	1,540	158	154	1,853
1983	1,587	166	169	1,923
1984	1,639	198	208	2,045
1985	1,673	222	250	2,145
1986	1,699	237	270	2,207
1987	1,713	253	295	2,261
1988 1989	1,795 1,829	269 286	321 344	2,384 2,459
1999	1,846	298	353	2,439
1991	1,860	302	366	2,527
1992	1,926	311	381	2,622
1993	2,027	316	396	2,743
1994	2,126	327	420	2,877
1995	2,224	346	454	3,025
1996	2,402	373	490	3,265
1997	2,695	407	528	3,630
1998	2,986	422	555	3,962
	Incre	ase over Prior Yea	ar	
1981	2%	7%	8%	3%
1982	3%	5%	7%	4%
1983	3%	5%	10%	4%
1984	3%	19% 12%	23%	6%
1985 1986	2% 2%	7%	20% 8%	5% 3%
1987	1%	7%	9%	2%
1988	5%	6%	9%	5%
1989	2%	6%	7%	3%
1990	1%	4%	3%	2%
1991	1%	1%	4%	1%
1992	4%	3%	4%	4%
1993	5%	2%	4%	5%
1994 1995	5% 5%	3% 6%	6% 8%	5% 5%
1996	8%	8%	8%	8%
1997	12%	9%	8%	11%
1998	11%	4%	5%	9%
	Pe	rcent Distribution		
1980	84%	8%	8%	100%
1981	83%	8%	8%	100%
1982	83%	9%	8%	100%
1983	83%	9%	9%	100%
1984	80%	10%	10%	100%
1985	78%	10%	12%	100%
1986	77%	11%	12%	100%
1987 1988	76% 75%	11% 11%	13% 13%	100%
1989	75% 74%	12%	14%	100% 100%
1990	74%	12%	14%	100%
1991	74%	12%	14%	100%
1992	73%	12%	15%	100%
1993	74%	12%	14%	100%
1994	74%	11%	15%	100%
1995	74%	11%	15%	100%
1996	74%	11%	15%	100%
1997 1998	74% 75%	11% 11%	15% 14%	100% 100%
1990	1 J /0	1 1 /0	1 7 /0	10070

TABLE 8.4

TOTAL U.S. TELEPHONE LINES

Year	Local Loops	Annual Growth
1980	102,216,367	NA
1981	105,559,222	3.3%
1982	107,519,214	1.9%
1983	110,612,689	2.9%
1984	112,550,739	1.8%
1985	115,985,813	3.1%
1986	118,289,121	2.0%
1987	122,789,249	3.8%
1988	127,086,765	3.5%
1989	131,504,568	3.5%
1990	136,114,201	3.5%
1991	139,412,884	2.4%
1992	143,341,581	2.8%
1993	148,106,159	3.3%
1994	153,447,946	3.6%
1995	159,659,411	4.0%
1996	166,443,124	4.2%
1997	173,858,146	4.5%
1998	179,822,123	3.4%

TABLE 8.5

# LINE USAGE PER DAY (DIAL EQUIPMENT MINUTES PER LOCAL LOOP)

Year	Local	Intrastate Toll	Interstate Toll	Total
1980	39	4	4	46
1981	39	4	4	46
1982	39	4	4	47
1983	39	4	4	48
1984	40	5	5	50
1985	40	5	6	51
1986	39	5	6	51
1987	38	6	7	50
1988	39	6	7	51
1989	38	6	7	51
1990	37 37	6	7 7	50
1991 1992	37 37	6 6	7 7	50 50
1992	37 37	6	7	50 51
1994	38	6	8	51
1995	38	6	8	52
1996	39	6	8	54
1997	42	6	8	57
1998	45	6	8	60
1330	40	O	O	00
	Incre	ase over Prior Ye	ar	
1981	-1%	4%	5%	0%
1982	1%	3%	5%	2%
1983	0%	2%	7%	1%
1984	1%	17%	21%	4%
1985	-1%	9%	17%	2%
1986	-0%	5%	6%	1%
1987	-3%	3%	5%	-1%
1988	1%	2%	5%	2%
1989	-1%	3%	4%	-0%
1990	-2%	1%	-1%	-2%
1991	-2%	-1%	1%	-1%
1992	0%	-0%	1%	1%
1993	2%	-1%	1%	2%
1994	1%	-0%	3%	1%
1995	1%	2%	4%	1% 3%
1996 1997	3% 8%	3% 5%	3% 3%	3% 7%
1997	7%	0%	2%	6%
1330	1 /0	0 /0	∠ /0	0 /0

SACODE TYPE NAME 1995 1996 1997 1998 TOTAL ALABAMA 5.793.491 6,276,233 6,737,712 6.976.930 CONTEL OF THE SOUTH, INC. - AL 250281 216,911 236,908 264,276 235,476 5,736 250282 2 BLOUNTSVILLE TEL. CO., INC. 5,398 6,602 8,489 BRINDLEE MOUNTAIN 29,653 32,797 250283 Α 24,664 32, 359 250284 2 BUTLER TEL. CO., INC. 13,672 14,451 18,061 22,373 250285 CASTLEBERRY TEL CO 2,029 2,370 2,770 2,119 250286 NATIONAL OF ALABAMA A 5,270 5,515 5,898 6,026 250290 FARMERS TEL COOP INC - ALABAMA 30.881 34,641 38,655 39,853 2 GTE SOUTH INC. - ALABAMA GRACEBA TOTAL COMM 250293 1 431.562 457 466 467,294 465 141 250295 Α 11.432 9,643 12.131 13,122 250296 2 GOSHEN TEL. CO. 1,757 1,702 1,686 1,792 250297 2 GROVE HILL TEL. CORP. 4,553 5,244 5.520 5,249 2 250298 GULF TEL. CO.-AL 120,250 135,371 153,418 161,143 2 250299 HAYNEVILLE TEL. CO., INC. 3 318 5 430 4 707 4 463 2 HOPPER TEL. CO., INC. 250300 4,620 5.185 6,642 6,307 250301 FRONTIER-LAMAR CNTY 5.555 7,891 8,176 7,437 250302 2 ALLTEL ALABAMA 42,074 47,865 52,128 58,303 2 MILLRY TEL. CO., INC 250304 14,546 15,662 15,638 17,441 2 250305 MON-CRE TEL. COOP. INC. 4,895 5,580 7,908 5.812 2 FRONTIER COMM. OF AL. INC. 250306 31 225 33 671 34 053 34 458 MOUNDVILLE TEL CO 250307 Α 2.509 2,797 3,358 3,368 250308 A NEW HOPE TEL COOP 8,741 11,264 16,052 14,670 250311 OAKMAN TEL CO (TDS) 3.517 Α 3,609 4,028 4,524 ONEONTA TEL CO 250312 A 10,792 12,199 13,400 13,911 250314 2 PEOPLES TEL. CO. 29.599 32,354 35,254 37,139 2 5,842 250315 PINE BELT TEL. CO. 5.123 5,612 6.932 RAGLAND TEL. CO. 250316 1.796 2.168 2.487 1,920 250317 A ROANOKE TEL CO 12,344 13,744 15,200 16,133 250318 2 FRONTIER COMM. OF THE SOUTH, INC. 32,377 36,893 37,891 37,274 250322 A UNION SPRINGS TEL CO 11,760 12,260 12,613 13,327 4,700,322 5,083,457 255181 SOUTH CENTRAL BELL-AL 5,459,426 5,694,065 TOTAL 1,134,633 1,217,345 1,279,906 1,279,645 ALASKA COMMUNICATIONS SYSTEMS, INC. D/B/A ATU 613000 491,965 520,992 536,534 515,984 ARCTIC SLOPE TEL. ASSOCIATION COOP.INC. 613001 2 11,121 13,433 12,021 12,244 2 613002 BETTLES TELEPHONE CO. INC 219 204 218 249 613003 2 BRISTOL BAY TELEPHONE COOP. INC. 4,373 4,533 5,598 5,015 2 BUSH-TELL INC. 613004 940 1,135 1,376 1,707 613005 A CIRCLE UTILITIES 30 43 49 50 613006 COPPER VALLEY TEL. COOP. INC. 14.182 14.452 13.503 2 13.133 CORDOVA TELEPHONE COOPERATIVE, INC. 2 613007 5,721 6,107 6,303 6,224 2 613008 FAIRBANKS MUNICIPAL UTILITIES SYSTEM 98,798 104,487 107,197 100,064 613009 2 GTE ALASKA INCORPORATED 44,075 50,960 52,693 54,187 150,748 613010 2 GLACIER STATE TELEPHONE COMPANY 136,581 140,115 161,576 2 INTERIOR TELEPHONE COMPANY INC. 613011 20.297 21.352 21.888 22.111 2 613012 JUNEAU & DOUGLAS TELEPHONE COMPANY 68.830 86,531 73.287 82,875 2 KETCHIKAN PUBLIC UTILITIES 613013 34,864 40,120 43,718 44,340 613015 2 MATANUSKA TELEPHONE ASSOC., INC. 116,588 135,498 147,097 148,690 613016 2 MUKLUK TEL. COMPANY, INC. 1.100 1.435 1.589 2.183 613018 2 NUSHAGAK TELEPHONE COOPERATIVE, INC. 4,444 4,886 4.101 5.129 2 OTZ TELEPHONE COOPERATIVE, INC. 613019 6.899 4.933 5.771 8.226 2 2 SITKA TELEPHONE COMPANY 613020 38.573 39,472 43,320 45,446 TELEPHONE UTILITIES OF ALASKA 613022 30,744 33,544 32,248 34,221 613023 2 UNITED UTILITIES INC. 5,970 7,074 9,284 5.357 2 YUKON TELEPHONE COMPANY, INC. 613025 778 778 947 1,025 613026 NORTH COUNTRY TEL CO 401 Α 253 314 313 613028 SUMMIT TEL & TEL CO OF ALASKA 357 356 432 395 TOTAL 8,202,851 9,480,518 10,131,957 10,912,326 SAN CARLOS APACHE TELECOMM. UTILITY, INC. 452169 340 2,413 2 ARIZONA TEL. CO. 6 9 3 5 7.121 7,291 452171 7.173 2 CITIZENS UTILITIES RURAL COMPANY INC. 452172 292,326 342,391 328,439 323,962 452173 2 PAPAGO TRIBAL UTILITY AUTHORITY 2,590 4,580 3,334 3,240 452174 SOUTHWESTERN TEL. CO. 12,479 14,204 21,297 15,936 452175 2 CENTURY TELEPHONE OF SOUTHWEST, INC.-AZ 4,076 4,514 3,765 4.156 VALLEY TELEPHONE COOPERATIVE INC-AZ 2 17.568 26,244 22.513 452176 24,342 2 GILA RIVER TELECOMMUNICATIONS, INC. 452179 10,208 13,189 11,978 11,485 452191 ACCIPITER COMMUNICATIONS, INC 309 76 452200 FORT MOJAVE TELECOMMUNICATIONS, INC. 7,414 1,468 6,612 3,241 MIDVALE TELEPHONE EXCHANGE, INC.-ARIZONA 452226 1,162 1,614 1,191 619 CONTEL OF CALIFORNIA - ARIZONA 452302 17,947 20.218 27.230 24,739 ARIZONA (CONT.) TABLE TOP TELEPHONE COMPANY, INC. 453334 2 10.300 15,304 17,637 17,900 454426 2 CITIZENS UTILITIES CO. DBA CITIZENS-ARIZONA 90.566 118,119 120,338 87,032 NAVAJO COMMUNICATIONS CO INC-AZ 454449 1 8,584 52,111 55,173 59,404 455101 MOUNTAIN BELL-ARIZONA 7,727,184 8 855 989 9 503 731 10 324 346

1995

1996

1997

1998

SACODE TYPE NAME

TOTAL ARKANSAS 3,503,121 3,843,822 4.223.883 4.225.758 ALLTEL ARKANSAS, INC. 401691 201,387 243,695 252,136 268,571 14,028 2 ARKANSAS TELEPHONE COMPANY 17,494 17,385 18,599 401692 2 CENTRAL ARKANSAS TEL. COOP INC. 5,641 6.861 7,262 401697 6.844 2 CLEVELAND CTY TEL. CO. 401698 4.358 4,485 5.186 4.942 401699 2 DECATUR TELEPHONE CO INC- ARKANSAS 3,665 4,151 3,941 3,843 401702 2 SOUTH ARKANSAS TEL. CO.,INC. 8,141 8,409 9,616 11,130 401704 Α LAVACA TEL CO-AR 2.536 2.992 3,626 3,869 CENTURY TELEPHONE OF ARKANSAS, INC. 49,380 401705 2 49 912 46,472 51,772 2 MADISON COUNTY TEL. CO. INC. 401709 7,475 8.216 8,400 8.226 MAGAZINE TEL CO 401710 1,648 2,159 2,094 2,048 401711 2 CENTURY TELEPHONE OF MOUNTAIN HOME, INC. 62.671 69,247 67,815 74,901 MOUNTAIN VIEW TEL CO 401712 A 13,923 15,970 18,727 18,023 401713 2 NORTHERN ARKANSAS TEL. CO., INC. 23 306 24 309 24 354 24 694 PRAIRIE GROVE TEL CO 18,499 Α 20,932 401718 16,182 19,654 CENTURY TELEPHONE OF REDFIELD, INC. 401720 2 3,390 3.444 3,794 4,274 401721 A RICE BELT TEL CO 1,647 1,969 2,134 2,075 401722 E RITTER TEL CO A 9,796 10,230 9,708 10,304 2 401724 SOUTHWEST ARKANSAS TEL. COOP. INC. 13,848 14,363 17,751 17,864 2 TRI-COUNTY TEL. CO. INC.-AR 401726 11 874 14 190 14 151 15.681 2 CENTURY TELEPHONE OF SOUTH ARKANSAS, INC. 4,105 401727 3,620 4,118 4,431 401729 WALNUT HILL TELEPHONE COMPANY 16,413 16,734 22,143 25,891 401730 2 CONTEL OF AR, INC. DBA GTE ARKANSAS 257,829 297,679 223,037 204,451 2 401733 YELCOT TEL. CO., INC. 9,536 9,790 10,789 12,190 401734 2 YELL COUNTY TELEPHONE COMPANY 13.918 8.389 8.805 9.016 CONTEL KS DBA GTE SYSTEMS OF ARKANSAS 401790 2 55,861 56,008 51.213 60,813 GTE SOUTHWEST INC. - ARKANSAS SCOTT COUNTY TELEPHONE COMPANY 402080 209,126 225,221 231,374 250,196 403031 2 331 416 400 530 SOUTHWESTERN BELL-ARKANSAS 2,520,472 405211 2,744,991 3,147,545 3,000,912 47,951,305 CALIFORNIA TOTAL 40,705,446 44,628,601 46,794,340 CALAVERAS TELEPHONE COMPANY 542301 4,175 4.298 1 CONTEL OF CALIFORNIA - CALIFORNIA 644,621 704,581 542302 723,782 667,306 542308 2 CITIZENS UTILITIES CO. OF CALIF. 221,562 271,380 254,835 181,964 CAL-ORE TELEPHONE CO. 2 7,928 542311 7.665 7 959 8.407 2 DUCOR TELEPHONE COMPANY 542313 1,399 1,713 1,185 1,440 542315 2 EVANS TELEPHONE COMPANY 17,868 17,398 18,872 22,378 542318 2 FORESTHILL TELEPHONE COMPANY 4,340 4,570 4,694 4,646 542319 1 GENERAL TEL CO OF CALIFORNIA 7,910,376 8,292,676 8,722,238 8,972,627 542321 HAPPY VALLEY TELEPHONE COMPANY 5,257 2 4.718 4.547 5.012 2 HORNITOS TELEPHONE COMPANY 542322 1,070 1,141 1,271 1,067 2 542323 WINTERHAVEN TELEPHONE COMPANY 7,111 7,851 8,484 8,131 542324 2 KERMAN TELEPHONE COMPANY 6,501 7,336 8,924 10,650 542332 2 THE PONDEROSA TELEPHONE COMPANY 11,387 12,025 13,148 13,063 2 ROSEVILLE TELEPHONE COMPANY 542334 187.475 217.738 232,781 255,104 2 29,590 542338 SIERRA TELEPHONE COMPANY, INC. 34 047 30,563 27,150 2 THE SISKIYOU TELEPHONE CO. 542339 8,243 9,322 10,406 10,069 542343 2 THE VOLCANO TELEPHONE COMPANY 13,053 13,077 11,012 14,143 542344 WEST COAST TEL. CO. OF CALIFORNIA 28,490 24,987 35,338 32,400 542346 2 PINNACLES TELEPHONE COMPANY 500 494 471 407 2 CITIZENS TELECOMMUNICATIONS OF GOLDEN STATE 543402 26,401 25.395 0 24,267 2 11,994 544342 CITIZENS TELECOMMUNICATIONS CO. OF TUOLUMNE n 6,783 11.790 545170 PACIFIC BELL 31,641,745 35,009,811 37,798,714 36,441,427 TOTAL COLORADO 8,465,958 9,250,225 10,143,204 10,800,860 SUNFLOWER TELEPHONE CO., INC. - CO 461835 2 1,161 1,394 1,415 1,414 462178 AGATE TEL CO 286 370 352 332 BIJOU TEL COOPERATIVE ASSOC. INC 5,001 462181 3,678 4,565 3,401 2 BLANCA TELEPHONE CO. 2,359 2,498 2,392 2,541 462182 2 DELTA COUNTY TELE-COMM INC. 462184 25,060 25.568 27,082 27,688 2 CENTURYTEL OF EAGLE, INC. 462185 183,639 221.543 226,118 225,051 462186 EASTERN SLOPE RURAL TEL ASSN INC 12,742 13,431 10,945 15,322 462187 EL PASO COUNTY MUTUAL TEL CO 3,787 3,787 3,787 3,787 FARMERS TEL CO, INC. - COLORADO HAXTUN TELEPHONE COMPANY 462188 1,219 1,421 1,459 1,980 462190 4,173 5,448 5,802 6,020 COLORADO (CONT.) 2 228 2.421 462192 BIG SANDY TELECOM INC. 1.920 2.065 462193 NUCLA-NATURITA TEL. CO. 3,891 4,224 4,028 4,451 NUNN TEL. COMPANY 1,254 462194 974 1,071 1,596 2 SOUTH PARK TELEPHONE COMPANY 462195 0 0 0 82 PEETZ COOP. TEL. CO. 2 741 818 842 817 462196 462197 Α PHILLIPS COUNTY TEL. 5 489 6,113 6.178 6.224 462198 PINE DRIVE TEL CO 1,577 1,777 1,969 1,857 4,431 4,334 462199 PLAINS COOPERATIVE TEL. ASSOC. INC. 3,798 3,929 2 462201 RICO TEL. CO. 624 697 638 657 462202 2 ROGGEN TELEPHONE COOPERATIVE CO. 651 611 681 731 THE RYE TELEPHONE CO. INC. 7.315 462203 5.728 6.094 6.849

		BY STUDY AREA (IN THOUS	(ANDS)			
SACODE	TYPE	NAME	1995	1996	1997	1998
DITCODE			1//0	1,,,0	1,,,,	1,,,0
462204	2	COLUMBINE ACQ CORP DBA COLUMBINE TELECOM CO	3,971	4,544	4,337	4,611
462206	A	STONEHAM COOP TEL CO	256	323	335	298
462207	2	STRASBURG TEL. CO.	2,801	2,979	3,224	3,531
462208	2	CENTURY TELEPHONE OF COLORADO, INC.	28,990	27,918	28,819	35,915
462209	2	WIGGINS TEL. ASSOC.	3,279	3,502	3,333	3,494
462210	Α	WILLARD TEL CO	189	223	212	245
465102	1	MOUNTAIN BELL-COLORADO	8,162,977	8,902,193	9,790,210	10,435,149
TOTAL		CONNECTICUT	7,351,250	7,976,491	8.373.940	8,701,833
132454	A	THE WOODBURY TEL CO	71,986	77,711	87,543	90,258
135200	1	SOUTHERN NEW ENGLAND TEL.	7,279,264	7,898,780	8,286,397	8,611,575
			.,,	.,,	-, -,	
TOTAL		DELAWARE	1,873,143	2,084,082	2,188,852	2,330,220
565010	1	DIAMOND STATE TEL. CO.	1,873,143	2,084,082	2,188,852	2,330,220
		DAMES OF GOLLAR CO.	• • • • • • • • • • • • • • • • • • • •			
TOTAL	- 1	DISTRICT OF COLUMBIA	2,824,908	2,934,516	2,968,049	3,044,558
575020	1	C & P TELEPHONE COMPANY OF WA D.C.	2,824,908	2,934,516	2,968,049	3,044,558
TOTAL		FLORIDA	27,387,823	29,582,350	32,247,098	34,369,609
210291	2	FLORALA TELEPHONE COMPANY- FLORIDA	9,920	10,405	11,561	11,261
210231	2	FRONTIER COMM. OF THE SOUTH-FL	7,764	8,695	9,950	11,013
210328	1	GTE FLORIDA INCORPORATED	5,795,733	6,177,229	6,821,881	6.846.812
210329	2	GTC, INC.(GULF)	15,849	16,413	18,044	20,368
210330	2	VISTA-UNITED TELECOMM. SYSTEMS	104,725	128,612	147,889	152,938
210331	$\frac{1}{2}$	INDIANTOWN TEL. SYSTEM	9,259	8,701	10,241	8,388
210335	2	NORTHEAST FLORIDA TEL. CO., INC.	12,253	13,727	15,121	18,234
210336	2	ALLTEL FLORIDA INC.	154,000	165,900	185,683	195,635
210338	2	QUINCY TEL. COFL DIV.	24,062	24,894	29,187	32,545
210339	2	GTC, INC.(ST. JOSEPH)	62,457	65,502	73,387	75,680
210341	1	SPRINT-FLORIDA, INCORPORATED	3,929,445	4,370,225	4,649,650	5,653,483
215191	1	SOUTHERN BELL-FL	17,262,355	18,592,049	20,274,504	21,343,252
mom . r		GEORGIA	10.015.550	14.500.510	16106050	15001510
TOTAL		GEORGIA	13,315,770	14,523,718	16,196,253	16,921,643
220324	A	VALLEY TEL CO	41,098	39,487	13,118	14,260
220338	2	QUINCY TEL. COGA DIV.	2,725	2,825	3,064	3,107
220344 220346	2 A	ALMA TEL. CO., INC. BLUE RIDGE TEL CO	10,901 16,289	13,272 19,782	14,092	15,366 22,945
220340	2	BRANTLEY TEL. CO., INC.	8,461	8,028	22,432 9,536	10,862
220347	2	BULLOCH CNTY. RURAL TEL. COOP., INC.	13,727	16,513	19,602	20,806
220348	2	CAMDEN TEL & TEL CO INC - GEORGIA	93,626	103,109	112,266	119,722
220354	2	CHICKAMAUGA TEL. CORP.	9,354	10,854	15,647	15,430
220355	2	CITIZENS TEL. CO., INCGA	9,264	10,247	10,169	11,245
220356	2	COASTAL UTILITIES INC	157,042	165,651	163,042	172,736
220357	$\frac{1}{2}$	ALLTEL GEORGIA INC.	107,637	122,500	138,434	149,498
220358	2	DARIEN TEL. CO., INC.	12,611	12,117	13,591	13,180
220360	2	ELLIJAY TEL. CO.	16,430	19,528	22,309	27,486
220362	2	FAIRMOUNT TELEPHONE CO. INC.	3,017	3,564	4,107	4,790
220364	A	GEORGIA TEL CORP	18,413	18,670	16,440	18,528
220365	Α	GLENWOOD TEL CO	1,693	1,575	1,811	2,231
220368	2	HART TEL. CO.	50,924	9,344	16,299	22,404
220369	2	COMSOUTH TELECOMMUNICATIONS, INC.	8,851	11,331	12,027	15,889
220371	2	INTERSTATE TEL. CO.	26,050	33,535	42,544	57,741
220375 220376	A 2	NELSON-BALL GROUND DEMARDOKE TELL COLLING	9,224 5,472	9,506 6,047	12,156 6,461	13,415 8,206
220376		PEMBROKE TEL. CO., INC. PINELAND TEL. COOP.				
220377	2 2	PLANTERS RURAL TEL. COOP INC.	18,064 11,626	21,919 12,952	23,564 15,681	30,237 16,178
220378	2	PLANT TEL. CO.	16,975	18,674	16,891	27,666
220380	Ā	PROGRESSIVE RURAL	5,316	6,766	8,290	7,948
220381	2	PUBLIC SERVICE TEL. CO.	14,659	15,742	18,378	23,529
		GEORGIA (CONT.)	,			
220382	A	RINGGOLD TEL CO	29,982	34,822	38,747	39,864
220386	2	STANDARD TEL. CO.	126,302	149,216	182,268	206,448
220387	Α	FRONTIER OF GEORGIA	62,409	69,237	72,129	63,496
220389	Α	TRENTON TEL CO	15,389	17,945	17,444	15,484
220392	2	WAVERLY HALL TEL. CO., INC.	3,816	4,255	4,545	4,392
220394	2	WILKES TEL & ELECTRIC CO.	19,419	21,657	23,855	25,132
220395	A	ACCUCOMM TELECOMM.	6,252	7,545	8,615	11,173
223036	1	GEORGIA ALLTEL TELECOM	161,593	185,040	189,959	205,379
223037 225192	1 1	ALLTEL GEORGIA COMMUNICATIONS CORP. SOUTHERN BELL-GA	579,334 11,621,823	655,265	688,747	734,399 14,770,471
223192	1	SOOTHEMN DELL-OA	11,021,823	12,665,200	14,217,994	14, / /0,4 / 1
TOTAL		GUAM	0	0	61,592	155,817
663800	2	GUAM TELEPHONE AUTHORITY	0	0	61,592	155,817
2.20000	_	*	· ·	•	,	,,
TOTAL		HAWAII	1,777,683	1,899,145	2,005,011	2,034,388
623021	2	SANDWICH ISLES COMMUNICATIONS, INC.	0	0	0	63
623100	1	GTE HAWAIIAN TEL. CO. INC.	1,777,683	1,899,145	2,005,011	2,034,313

1995

1996

1997

1998

SACODE TYPE NAME

623205 2 TELHAWAII, INC. 0 0 0 12 TOTAL 2,168,612 2,383,777 2,514,234 2,603,384 ALBION TEL. CO. INC. 472213 2 3,895 6,618 19,066 20.511 2 CAMBRIDGE TEL. CO., INC.-ID 472215 2,802 3,756 7,823 8.281 472218 CUSTER TEL. COOPERATIVE INC. 5,881 7,093 7,222 8,090 472220 2 FILER MUTUAL TELEPHONE COMPANY - ID 7,234 5,588 7,181 6,593 472221 FARMERS MUTUAL TEL 8.965 9,554 9.296 Α 8,611 472222 FREMONT TELCOM CO. 20,502 17,052 2 673 0 2 CENTURYTEL OF THE GEM STATE - ID 472223 3,707 4.672 5.382 4,300 472225 CENTURY TELEPHONE OF IDAHO 2 17,673 16,976 15,978 15,854 472226 2 MIDVALE TEL. EXCH. INC. 1,319 1,473 3,942 3,560 472227 MUD LAKE TEL COOP A 4,641 5,440 5,890 5,467 472230 2 POTLATCH TELEPHONE COMPANY INC. 3 709 4 223 3.568 3 775 2 PROJECT MUTUAL TEL. COOP. ASSN. 472231 17,114 15.928 23.552 23.897 472232 2 DIRECT COMMUNICATIONS ROCKLAND, INC. 1,581 1,880 5,677 5,496 472233 RURAL TELEPHONE COMPANY - ID 1,081 1,856 2,454 4,089 472234 TROY TELEPHONE COMPANY 3,261 3,610 4,092 3,879 2 472295 SILVER STAR TEL. CO. INC.-ID 9,903 18,600 1.469 1.778 1 GTE NORTHWEST INC. - IDAHO 455,965 499,821 472416 522,473 479 674 INLAND TELEPHONE COMPANY - ID 472423 2 1,296 1,413 1,417 1,336 474427 2 CITIZENS TELECOMMUNICATIONS COMPANY OF IDAHO 53,059 69,978 63,994 54,357 475103 MOUNTAIN BELL-IDAHO 1,620,083 1.672.576 1,799,449 1,484,090 PACIFIC NORTHWEST BELL-IDAHO 475162 1 93,055 99,173 105,178 106,583 20,729,105 22,952,785 TOTAL ILLINOIS 18,966,000 21,834,433 340976 ADAMS TEL COOP 7,677 9,427 11,976 13,380 340978 2 ALHAMBRA-GRANTFORK TEL. CO. 2,289 2,442 2,872 3,236 340983 Α CAMBRIDGE TEL CO -IL 4 016 4 068 3.924 4 095 CASS COUNTY TEL. CO. 340984 2 5,891 6,868 7,215 7,864 2 340985 CENTRAL TEL. CO. OF IL 602,104 668,525 647,210 122,409 340990 Α CLARKSVILLE MUTUAL 344 408 590 553 2,092 340993 A CROSSVILLE TEL CO 1,932 1,866 1.946 340998 FRONTIER-DEPUE 1,503 1,793 1,903 1,817 Α EGYPTIAN TEL. COOP. ASSN. 341003 2 6.249 6,945 7.196 6.295 2 EL PASO TEL. CO. 341004 5,081 4,219 6,057 6,041 341009 2 C-R TEL. CO. 2,180 2,039 2,272 2,312 2 FRONTIER COMM. OF LAKESIDE, INC. 2.251 1.915 341011 2.381 2,468 FLAT ROCK MUTUAL TELEPHONE COMPANY 341012 1,088 1,189 1,367 1,604 341015 GTE NORTH INC. - ILLINOIS 1.351.318 1,479,332 1,586,186 1,462,548 1 GENESEO TEL CO 23,085 341016 A 19,692 19,761 21,422 GLASFORD TEL CO 341017 A 1,849 2,165 2.558 2,659 341020 2 GRAFTON TEL. CO. 1,979 2,001 2,130 2,710 341021 Α GRANDVIEW MUTUAL TEL 141 160 235 265 GRIDLEY TEL. CO. 341023 2 3.059 3.537 4.159 4.210 HAMILTON COUNTY COOP 341024 Α 4.789 5.598 5.029 5.225 341025 2 SHAWNEE TEL. CO. 8,619 9,079 10,667 19,607 341026 2 HARRISONVILLE TEL. CO. 54,022 60,651 65,104 69,224 341029 A HENRY COUNTY TEL CO 3,525 3,565 3,502 3,523 341032 2 HOME TEL. CO.-ST. JACOB 2,021 2,310 2,777 3.130 CONTEL OF IL, INC. DBA GTE IL 491,218 441,940 341036 411,858 462,218 341037 2 ILLINOIS CONS. TEL. CO. 210,369 227.821 229,685 228,711 FRONTIER COMM. OF ILLINOIS, INC. 341038 9,841 12,285 12,925 13,231 ILLINOIS (CONT.) KINSMAN MUTUAL TEL 341041 147 149 141 156 A 2 341043 LA HARPE TEL. CO. 2,509 2,897 2.382 2.812 1,914 341045 2 LEAF RIVER TEL. CO. 1.685 2.113 2,151 341046 A LEONORE MUTUAL TEL 460 505 572 574 341047 Α MCDONOUGH TEL COOP 9,063 9,812 10,031 9,204 MCNABB TEL. CO. 341048 905 1,052 1,233 1,314 341049 2 MADISON TEL. CO. 3,400 3,638 4,206 4,197 MARSEILLES TEL CO 15,782 341050 10.133 14.258 Α 7.689 METAMORA TEL CO 11,657 341053 Α 9,428 9,450 13.288 MID CENTURY TEL COOP 341054 A 7,450 7,868 8,520 9,720 341055 FRONTIER COMM.-MIDLAND, INC. 14,629 18,679 23,272 17,614 GALLATIN RIVER COMMUNICATIONS L.L.C. 341057 0 0 0 19,318 2 MONTROSE MUTUAL TEL. CO. 2,677 2.831 3.020 2,962 341058 2 MOULTRIE INDEPENDENT TEL. CO. 1.634 3.031 341060 1 334 2.500 2 341061 FRONTIER COMM. OF MT. PULASKI, INC. 25,979 13.505 4 240 4.096 341062 NEW WINDSOR TEL CO 1,324 1,341 1,470 1,521 ODIN TEL. EXCHANGE, INC. 2,379 341065 2,588 3,187 1,772 2 341066 ONEIDA TEL. EXCHANGE 1.149 1.253 1.356 1.267 5,314 2 FRONTIER COMM. OF ORION, INC. 5,491 5,709 341067 4 754 2 FRONTIER COMM.-PRAIRIE, INC. 341073 1 997 2.595 2.268 2,840 341075 REYNOLDS TEL CO, INC 1,496 1,486 1,674 1,709 11,471 341079 2 FRONTIER COMM.-SCHUYLER, INC. 10,029 9,736 11,632 341086 TONICA TEL CO 1,227 1,203 1,071 1,171

		BY STUDY AREA (IN THOUSANDS)				
SACODE	TYPE	NAME	1995	1996	1997	1998
341087	Α	VIOLA HOME TEL CO	1,676	1,713	1,912	1,975
341088	2	WABASH TEL. COOP., INC.	7,962	9,695	10,523	10,341
341091	2	WOODHULL COMMUNITY TEL. CO.	1,516	1,821	2,027	2,097
341092	Ā	STELLE TEL CO	168	147	227	243
341093	2	YATES CITY TEL. CO.	824	1,104	1,099	1,203
343035	2	GTE SOUTH INC ILLINOIS	79,960	85,437	93,139	86,952
345070	1	ILLINOIS BELL TEL CO	16,036,505	17,518,159	18,473,863	20,262,156
343070	1	ILLINOIS BELL TEL CO	10,030,303	17,510,157	10,475,005	20,202,130
TOTAL		INDIANA	8,118,975	8,867,790	9,276,273	9,306,727
320742	2	BLOOMINGDALE HOME TEL. CO. INC.	1,211	1,279	1,325	1,341
320742	Ā	CAMDEN TEL CO - IN	2,905	3,267	2,567	2,719
320747	2	CENTRAL INDIANA TEL. CO., INC.	6,221	6,247	6,408	7,301
320750	Ā	FRONTIER OF INDIANA	4,272	4,581	4,850	5,110
320750	A	CITIZENS TEL CORP	4,160	5,441	6,330	6,781
320753	2	CLAY CTY RURAL TEL. COOP. INC.	21,086	24,365	25,207	29,810
320756	Ā	CRAIGVILLE TEL CO	1,620	1,843	1,933	2,309
320759	2	DAVIESS-MARTIN CTY RURAL TEL CORP	4,263	3,903	4,144	4,048
320737	Ā	GEETINGSVILLE TEL CO	850	946	982	1,122
320771	1	GTE NORTH INC INDIANA	1,874,368	2,071,409	2,184,654	2,042,633
320776	2	COMM. CORP. OF INDIANA	19,883	21,142	22,632	24,253
320777	Ā	HOME CO OF PITTSBORO	4,130	4,544	5,588	6,269
320778	A	HOME TEL CO INC	2,877	3,182	3,224	3,269
320779	2	CONTEL OF INDIANA, INC.	376,401	411,317	438,930	409,671
320783	Ā	LIGONIER TEL CO	7,034	7,448	9,533	10,639
320788	2	MERCHANTS & FARMERS TEL. CO.	1,302	1,280	1,178	1,132
320788	Ā	MONON TEL CO	4,326	4,365	4,152	5,001
320792	A	MULBERRY COOP TEL CO	3,845	4,340	4,456	4,818
320792	A	NEW LISBON TEL CO	2,107	2,472	2,690	2,660
320790	2	NEW PARIS TEL., INC.	6,004	6,179	5,766	6,144
320800	2	NORTHWESTERN INDIANA TEL. CO. INC.	37,942	42,591	44,756	50,318
320800	2		3,111		3,190	3,005
320807	Ā	CENTURY TELEPHONE OF ODON, INC.	9,426	3,062 10,254	9,710	11,141
320807		PERRY-SPENCER RURAL COMM CORP OF S. IN	3,906	4,208	4,146	3,896
	A		3,906			
320813 320815	A A	PULASKI-WHITE RURAL		3,755	4,088	4,917
		ROCHESTER TEL CO	14,382	15,727	16,647	18,260
320816	A	S & W TEL CO	844 51 267	892 52 502	915	1,053
320818	A	SMITHVILLE TEL CO	51,267	53,592	57,932	66,462
320819	2	SOUTHEASTERN IND. RURAL TEL. COOP INC.	10,136	10,201	10,321	11,452
320825	A	SUNMAN TEL CO	9,988	11,300	11,825	13,366
320826	A	SWAYZEE TEL CO	2,351	2,403	2,264	2,372
320827	A	SWEETSER RURAL TEL	3,995	4,293	4,321	4,492
320828	2	FRONTIER COMM. OF THORNTOWN, INC.	5,175	5,417	5,494	5,818
320829	A	TIPTON TEL CO	8,233	8,079	8,742	13,735
320830	A	TRI-COUNTY TEL CO	5,454	6,155	6,208	6,869
320832	1	UNITED TEL. CO. OF INDIANA, INC.	499,947	598,219	545,181	576,235
320834	A	WASHINGTON CTY RURAL	7,262	7,842	7,882	8,440
320837	A	WEST POINT TEL CO	1,350	1,599	1,886	1,349
220020		INDIANA (CONT.)	1.005	2 1 5 5	2 (11	2.010
320839	A	YEOMAN TEL CO, INC	1,997	2,157	2,611	2,819
323034	1	CONTEL OF SOUTH, INC. DBA GTE SYSTEMS OF IN	18,972	20,320	22,550	20,952
325080	1	INDIANA BELL TEL CO	5,071,095	5,466,175	5,769,056	5,902,748
TOTAL		IOWA	4,305,988	4,528,586	4,573,630	4,913,911
351096	A	AMANA COLONIES TEL	3,401	2,507	31,116	46,703
351097	A	ANDREW TEL CO INC	426	496	508	497
351098	Α	ARCADIA TEL CO	465	494	512	493
351101	Α	ATKINS TEL CO, INC	1,204	1,119	1,267	1,290
351105	2	AYRSHIRE FMRS. MUT. TEL. CO.	579	539	551	586
351106	2	ALPINE COMMUNICATIONS, L.C.	0	0	12,052	14,628
351107	Α	BALDWIN-NASHVILLE	476	449	454	429
351108	Α	BARNES CITY COOP	240	216	236	227
351110	2	BERNARD TEL. CO., INC.	2,034	2,278	1,141	1,377
351112	A	BREDA TEL COOP	4,113	3,530	4,253	4,132
351113	Α	BROOKLYN MUTUAL TEL	3,322	3,065	3,790	5,262
351114	Α	THE BURT TEL CO	869	824	798	784
351115	Α	BUTLER-BREMER MUTUAL	2,627	2,685	3,795	3,905
351118	A	CASCADE TEL CO	2,725	2,817	2,845	2,803
351119	A	CASEY MUTUAL TEL CO	1,097	1,128	1,047	995
351121	A	CENTER JUNCTION TEL	172	184	187	164
351125	Α	CENTRAL SCOTT TEL CO	13,774	15,166	15,782	15,550
351126	Α	CENTURYTEL-CHESTER	708	800	851	979
351127	2	CENTRAL TELEPHONE COMPANY - IOWA	131,297	147,195	153,925	154,152
351129	A	THE CITIZENS MUTUAL	9,793	9,995	10,119	9,907
351130	A	CLARENCE TEL CO	1,524	1,601	1,546	1,554
351132	Α	CLEAR LAKE INDEPEND	13,306	12,487	13,703	13,408
351133	A	C-M-L TEL COOP ASSN	1,485	1,527	1,623	1,578
351134	Α	COLO TEL CO	1,532	1,188	1,255	1,288

		BY STUDY AREA (IN THOUSANDS)				1000
SACODE	TYPE	NAME	1995	1996	1997	1998
351136	A	COON CREEK TEL CO	1,021	1,006	930	1,010
351137	A	COON VALLEY COOP TEL	937	952	950 950	1,010
351139	A	COOPERATIVE TEL CO	3,197	3,515	3,381	3,209
351141	A	CORN BELT TEL CO	1,368	1,447	1,547	1,376
351146	A	CUMBERLAND TEL CO	846	879	862	828
351147	A	DANVILLE MUTUAL TEL	1,877	1,952	1,995	2,115
351149	A	DEFIANCE TEL CO	522	576	596	558
351150	A	DIXON TEL CO	1,759	1,601	1,237	1,140
351152 351153	A A	DUMONT TEL CO DUNKERTON TEL COOP	6,254 1,428	4,888 1,839	5,325 1,933	4,751 1,995
351156	A	EAST BUCHANAN COOP	1,428	1,790	1,797	1,952
351157	A	ELLSWORTH COOP ASSN	1,270	1,256	1,259	1,180
351160	A	FARMERS & BUSINESSME	1,555	1,528	1,783	1,884
351162	A	FARMERS COOP TEL CO	2,107	2,103	2,119	2,137
351166	A	FARMERS & MERCHANTS	1,668	1,821	1,683	1,996
351168	A	FARMERS MUTUAL COOP-HARLAN	7,839	8,933	9,349	8,539
351169	A	FARMERS MUTUAL COOP-MOULTON	1,008	1,010	1,009	1,024
351171 351172	A A	FARMERS MUTUAL TEL-JESUP FARMERS MUTUAL TEL-NORA SPRINGS	3,512 4,033	4,033 4,073	4,053 4,204	4,312 4,589
351172	A	FARMERS MUTUAL COOP-SHELLSBURG	3,382	3,402	3,703	3,696
351174	A	FARMERS MUTUAL TEL-STANTON	3,454	3,488	2,587	2,581
351175	Α	FARMERS TEL CO - BAT	575	619	596	609
351176	A	FARMERS TEL CO-ESSEX	3,204	3,126	1,425	2,830
351177	Α	FARMERS TEL CO -RICE	3,367	3,484	3,621	3,803
351179	A	FENTON CO-OP TEL CO	644	644	664	620
351186	1	GTE NORTH INC IOWA	269,129	296,725	310,767	266,408
351187 351188	A	MID-IOWA TEL CO	2,156 1,195	2,071 1,224	1,688 1,241	1,507 1,130
351189	A A	GOLDFIELD TEL CO RIVER VALLEY COOP	2,047	1,224	1,241	1,978
351191	A	GRAND MOUND COOP TEL	1,097	1,184	1,267	1,169
351195	A	GRISWOLD CO-OP TEL	3,712	3,937	4,191	4,190
351199	A	HAWKEYE TEL CO	727	757	722	753
351202	A	HOSPERS TEL EXCH INC	1,517	1,582	1,583	1,445
351203	A	HUBBARD COOP ASSN	1,472	1,376	1,294	1,249
351205	A	HUXLEY COOP TEL CO	6,627	6,059	3,435	3,383
351206	A	IAMO TEL CO - IA	969	1,006	1,004	1,019
351207 351209	1 A	CONTEL OF IA, INC., DBA GTE IA INTERSTATE 35 TEL CO	176,641 1,881	187,681 1,872	197,392 1,910	210,710 2,071
351212	A	JEFFERSON TEL CO -IA	28,148	6,738	6,699	7,009
351213	A	JORDAN SOLDIER VLY	3,960	3,314	3,781	4,114
351214	A	KALONA COOP TEL CO	3,715	4,039	4,119	4,255
		IOWA (CONT.)	1.010			
351217	A	KEYSTONE FRMS COOP	1,863	1,616	1,646	1,601
351220 351222	A A	LA PORTE CITY TEL CO LA MOTTE TEL CO	3,201 1,216	3,105 1,556	3,085 1,496	3,028 1,425
351223	A	LAUREL TEL CO, INC	551	649	526	408
351225	A	LEHIGH VALLEY COOP	2,915	2,698	2,862	2,652
351228	A	LONE ROCK CO-OP TEL	479	428	445	455
351229	2	LOST NATION - ELWOOD TEL. CO.	7,325	8,175	6,106	6,233
351230	A	NORTHEAST IOWA TEL	5,277	4,019	3,830	4,399
351232	A	LYNNVILLE TEL. CO.	433	450	442	472
351235	A	MANILLA TEL CO	1,038	1,069	1,061	1,057
351237 351238	A A	MARNE & ELK HORN TEL MARTELLE COOP ASSN	2,407 428	2,436 478	2,389 520	2,608 505
351239	A	MASSENA TEL CO	1,093	1,153	1,112	1,157
351241	A	MECHANICSVILLE TEL	1,386	1,386	1,363	1,339
351242	Α	MILES COOP TEL ASSN	1,315	1,323	1,278	1,274
351243	A	MILLER TEL CO - IA	255	302	272	177
351245	Α	MINBURN TEL CO	990	940	951	973
351246	A	MINERVA VALLEY TEL	1,370	1,324	1,263	1,258
351247	A	MODERN COOP TEL CO	1,319	1,357	1,256	1,295
351248 351250	A A	MONTEZUMA MUTUAL TEL MUTUAL TEL CO.OF MORNING SUN	3,987 1,151	3,959 1,151	4,207 1,024	4,371 1,102
351250	A	MEDIAPOLIS TEL CO	4,293	4,249	4,212	4,487
351252	A	MUTUAL TEL CO	11,581	11,855	12,788	12,666
351257	A	NORTH ENGLISH COOP	1,162	1,200	1,104	1,109
351259	A	NORTHERN IOWA TEL CO	5,636	5,575	5,885	5,790
351260	A	NORTHWEST IOWA TEL	144,171	18,198	12,732	75,486
351261	A	NORTHWEST TEL COOP	2,192	2,197	2,141	1,946
351262	A	NORWAY RURAL TEL CO	1,282	1,252	1,290	1,205
351263	A	OGDEN TEL CO INC	3,228	3,194	3,143	3,051
351264 351265	A A	OLIN TEL CO, INC ONSLOW COOP TEL ASSN	1,224 385	1,201 409	1,279 375	1,300 351
351265	A	ORAN MUTUAL TEL CO	374	334	323	335
351269	A	PALO COOP TEL ASSN	1,238	1,460	1,324	1,454
351270	A	PALMER MUTUAL TEL CO	535	548	532	481
351271	A	PANORA COOP TEL ASSN	6,059	6,654	5,708	4,739
351273	Α	PEOPLES TEL CO - IA	1,514	1,559	1,656	1,531

G L GODE	TI DE	BY STUDY AREA (II		1006	1005	1000
SACODE	TYPE	NAME	1995	1996	1997	1998
351274	A	POSTVILLE DBA PTI	4,137	4,226	4,543	5,409
351275	A	PRAIRIEBURG TEL CO	322	313	331	315
351276	A	PRESTON TEL CO	1,360	1,463	1,574	1,547
351277	A	RADCLIFFE TEL CO	840	805	859	866
351278	A	READLYN TEL CO	1,062	1,056	1,062	1,090
351280	Α	RINGSTED TEL CO	914	950	990	944
351282	A	ROCKWELL COOP ASSN	2,089	2,130	2,033	2,024
351283	A	ROYAL TEL CO	3,028	5,880	6,610	6,600
351284	A	RUTHVEN TEL EXCHANGE	1,336	1,360	1,518	1,553
351285	A	SAC COUNTY MUTUAL	1,818	1,861	1,916	1,836
351291	A	SCHALLER TEL CO	6,459	4,902	6,586	7,736
351292 351293	A A	SEARSBORO TEL CO SHARON TEL CO	410 2,238	813 2,255	1,055 2,389	8,470 2,444
351293	A	SCRANTON TEL CO	1,395	1,177	1,019	1,175
351295	A	SHELL ROCK TEL CO	1,606	1,572	1,734	1,890
351297	A	HEART OF IOWA COOP	3,785	4,111	4,311	3,321
351298	A	SOUTH SLOPE COOP TEL	13,172	14,286	16,750	20,212
351301	A	SOUTHWEST TEL EXCH	1,726	1,733	1,665	1,597
351302	Α	SPRINGVILLE COOP TEL	1,903	1,864	1,988	1,808
351303	A	COOP TEL EXCHANGE	1,241	1,133	1,109	1,083
351304	Α	SWISHER TEL CO	1,268	1,424	1,534	1,618
351305	Α	STRATFORD MUTUAL TEL	2,809	2,549	2,312	1,731
351306	A	SULLY TEL ASSOC	1,607	1,578	1,533	1,644
351307	A	SUPERIOR TEL COOP	526	614	634	630
351308 351309	A	TEMPLETON TEL CO TERRIL TEL CO	567 4,882	562 5,130	599 5,371	511 5,103
351310	A A	TITONKA TEL CO	1,068	1,003	1,010	930
351316	2	UNITED FARMERS TEL. CO.	5,832	6,357	6,844	5,449
351319	Ā	VAN BUREN TEL CO	3,883	4,087	4,417	4,323
351320	A	VAN HORNE COOP TEL	5,418	5,184	5,776	5,259
351322	Α	VENTURA TEL CO, INC	1,120	1,008	1,030	1,031
351324	A	VILLISCA FARMERS TEL	2,648	2,705	2,540	2,559
351326	A	WALNUT TEL CO, INC	1,816	1,878	1,879	1,719
351327	2	WEBB-DICKENS TEL. CORP.	985	927	943	972
251220		IOWA (CONT.)	0.670	10.400	6.706	0.251
351328 351329	A A	WEBSTER-CALHOUN COOP WELLMAN COOP TEL	9,659 2,067	10,480 2,149	6,786 2,121	8,251 2,227
351329	A	WEST IOWA TEL CO	2,007 8,641	8,993	9,911	8,752
351331	A	WEST LIBERTY TEL CO	7,812	8,025	8,715	8,877
351334	A	WESTERN IOWA ASSN	6,691	6,499	6,981	6,945
351335	A	WESTSIDE INDEPENDENT	622	675	681	571
351336	A	WILTON TEL CO	3,601	3,837	4,706	3,630
351337	A	WINNEBAGO COOP ASSN	13,916	13,102	13,859	14,433
351341	2	FRONTIER COMMSCHUYLER, INC.	1,968	1,819	1,711	1,850
351342	A	WOOLSTOCK MUTUAL	423	472	464	451
351343	A	WYOMING MUTUAL TEL	1,075	1,112	1,098	1,002
351344 351346	A 2	PRAIRIE TEL CO ACE TEL. ASSNIA	2,590 7,163	2,448 7,091	3,731 7,854	2,386 7,240
351405	Ā	HILLS TEL CO, INC-IA	6,591	6,906	6,769	7,218
351424	A	MABEL COOP TEL-IA	1,974	2,147	2,252	2,310
351790	2	CONTEL OF KANSAS DBA CONTEL SYSTEM OF IOWA	167,875	191,806	196,533	206,446
351888	2	GRAND RIVER MUT. TEL. CORPIA	13,473	13,003	18,539	21,904
355141	1	NORTHWESTERN BELL-IA	2,978,968	3,265,867	3,227,774	3,495,464
TOTAL		KANSAS	4,249,624	4,599,618	4,889,765	5,130,726
411317	2	THE UTC OF IOWA DBA UTC OF EASTERN KANSAS	114,505	126,590	119,453	124,669
411746 411756	2 A	BLUE VALLEY TELEPHONE COMPANY COLUMBUS TELEPHONE	10,045 7,075	12,492 6,641	11,092 6,405	10,631 6,203
411758	A A	COUNCIL GROVE TEL CO	7,073 4,787	4,400	4,280	6,203 4,711
411761	2	CUNNINGHAM TELEPHONE CO. INC.	3,033	3,509	3,277	3,400
411764	2	ELKHART TELEPHONE COMPANY INC.	5,789	5,985	6,528	6,645
411777	2	GOLDEN BELT TELEPHONE ASSN. INC.	6,665	7,073	8,618	13,103
411778	Α	GORHAM TEL CO	745	809	673	772
411780	A	HAVILAND TEL CO	8,743	10,936	10,829	10,023
411781	2	H & B COMMUNICATIONS INC.	1,634	1,809	2,225	3,005
411782	2	HOME TELEPHONE COMPANY INC.	4,200	4,400	3,201	4,481
411785	2	J. B. N. TELEPHONE COMPANY INC.	4,072	5,012	6,030	5,437
411788	2	KANOKLA TEL. ASSOC. INC KS	5,582	5,861	5,415	5,240
411791 411801	A	LA HARPE TEL CO INC	778 4,180	787 7,968	710 6.065	1,421
411801	2 2	MADISON TEL. CO. INC KS MOKAN DIAL, INC KS	4,180 8,382	7,968 9,343	6,065 9,668	4,143 9,381
411808	$\frac{2}{2}$	MOUNDRIDGE TEL. CO.	9,115	11,073	12,300	14,338
411809	2	MUTUAL TELEPHONE COMPANY	1,254	1,723	1,053	1,122
411814	2	PEOPLES MUTUAL TEL. COKS	3,458	4,164	4,338	3,750
411817	2	PIONEER TELEPHONE ASSOCIATION INC.	40,066	43,186	47,079	54,311
411818	2	CRAW-KAN TELEPHONE COOP INC- KS	43,460	38,819	44,666	35,588
411820	A	RAINBOW TEL COOP	3,666	3,660	4,025	4,125

		BY STUDY AREA (IN THOUSANDS)				
SACODE	TYPE	NAME	1995	1996	1997	1998
411826	2	RURAL TEL. SERVICE CO.,INC.	16,599	17.482	22,645	28,506
411827	2	S & T TEL. COOP. ASSN.	4,210	5,429	6,957	7,066
411829	2	S & A TEL. CO.,INC.	1,139	1,895	1,430	1,468
411831	2	SOUTH CENTRAL TEL. ASSN. INCKS	4,837	9,112	7,191	6,308
411833	2	SOUTHERN KANSAS TEL. CO.,INC.	16,131	18,522	23,560	21,915
411835	2	SUNFLOWER TEL. CO.,INC.	9,597	12,473	13,752	14,759
411839	A	TRI-COUNTY TEL ASSN	6,503	6,422	6,665	7,248
411840	2	TWIN VALLEY TEL. INCKS	4,939	5,059	7,915	11,549
411841	2	UNITED TELEPHONE ASSN. INC.	16,373	17,052	17,077	15,319
411842	2	UNITED TELEPHONE CO OF KS	210,903	221,608	222,839	222,124
411845	A	WAMEGO TEL CO INC	10,706	10,921	11,748	11,261
411847	2	WHEAT STATE TELEPHONE, INC.	4,163	4,094	3,973	5,092
411849	2	WILSON TELEPHONE COMPANY INC.	5,518	5,571	4,841	5,285
411852	2	ZENDA TELEPHONE COMPANY INC.	413	373	399	442
411957	2	THE UTC OF MO DBA UTC OF SE. KS	23,024	26,244	26,299	26,772
412030	2	TOTAH TELEPHONE CO. INC.	3,262	3,592	4,512	6,859
415214	1	SOUTHWESTERN BELL-KANSAS	3,620,074	3,917,527	4,190,036	4,412,252
TOTAL		KENTUCKY	5,043,412	5,440,254	5,882,518	6,058,012
260396	A	BALLARD RURAL COOP	16,342	15,968	18,757	19,976
260398	A	BRANDENBURG TEL CO	65,938	71,358	77,835	80,174
260401	A	DUO COUNTY TEL COOP	21,409	23,472	21,053	22,135
260402	2	ALLTEL KENTUCKY, INC.	39,274	45,358	46,996	55,734
260402	Ā	FOOTHILLS RURAL COOP	23,492	25,788	28,739	33,118
260400						
	1	GTE SOUTH INC KENTUCKY	1,093,191	1,184,757	1,258,714	1,283,237
260408	A	GEARHEART-COALFIELDS	10,270	11,427	13,878	13,134
260410	2	CONTEL KY, INC. DBA GTE KENTUCKY	173,305	189,500	199,391	184,474
260411	2	LESLIE COUNTY TEL. CO., INC.	13,003	14,191	15,472	14,406
		KENTUCKY (CONT.)				
260412	A	LEWISPORT TEL CO	3,078	3,721	4,577	4,502
260413	Α	LOGAN TEL. COOP. INC	12,842	14,503	16,064	16,490
260414	Α	MOUNTAIN RURAL COOP	21,702	23,745	25,346	25,987
260415	Α	PEOPLES RURAL COOP	9,964	11,147	11,761	11,745
260417	Α	SALEM TEL CO	3,784	4,399	4,500	4,484
260418	A	SOUTH CENTRAL RURAL	39,631	42,117	44,270	47,074
260419	Α	THACKER/GRIGSBY TEL	11,290	13,008	15,153	16,072
260421	Α	WEST KENTUCKY RURAL	36,354	38,744	43,124	42,957
265061	1	CINCINNATI BELL-KENTUCKY	464,794	512,908	569,192	486,006
265182	1	SOUTH CENTRAL BELL-KENTUCKY	2,983,749	3,194,143	3,467,696	3,696,307
TOTAL		LOUISIANA	5,696,970	6,116,197	6,562,269	7,338,839
270423	2	CENTRAL LOUISIANA TELEPHONE COMPANY	33,247	34,916	34,834	37,116
270424	2	CENTURY TEL. OF SOUTHEAST LA, INC.	18,000	17,812	19,232	21,760
270425	2	CAMERON TEL. CO LA	18,895	21,538	22,409	23,413
270426	Ā	CAMPTI-PLEASANT HILL	5,123	5,299	4,977	4,235
270420	2	CENTURY TEL. OF CHATHAM, INC.	2,987	3,505	3,609	3,734
270428	A	DELCAMBRE TEL CO	1,757	1,990	2,808	2,481
270429	2	EAST ASCENSION TEL. CO.	59,847	67,138	77,409	90,502
270430	2	ELIZABETH TEL. CO., INC.	5,410	6,089	6,750	8,396
270431	2	CADDOAN TELEPHONE COMPANY	26,543	27,881	26,919	30,390
270432	Α	KAPLAN TEL CO	6,595	7,650	8,306	8,946
270433	2	LAFOURCHE TEL. CO.	23,178	26,820	28,501	33,215
270434	2	CENTURY TEL. OF EVANGELINE, INC.	56,651	60,000	60,497	67,034
270435	2	NORTHEAST LOUISIANA TEL. CO., INC.	2,707	3,393	2,191	3,007
270436	2	CENTURY TEL. OF NORTH LOUISIANA, INC.	18,814	19,432	19,160	21,600
270438						
270439	2	RESERVE TEL. CO.	7,802	11,006	12,646	14,103
			7,802			
270440	2 2 2	CENTURY TELEPHONE OF RINGGOLD, INC. CENTURY TEL. CO. OF EAST LA		11,006 4,059 7,203	12,646 4,147 6,362	4,390 6,658
	2	CENTURY TELEPHONE OF RINGGOLD, INC.	7,802 3,586 6,344	4,059 7,203	4,147 6,362	4,390 6,658
270441	2 2 2	CENTURY TELEPHONE OF RINGGOLD, INC. CENTURY TEL. CO. OF EAST LA STAR TEL. CO., INC.	7,802 3,586 6,344 7,038	4,059 7,203 7,726	4,147 6,362 9,468	4,390 6,658 11,964
270441 270442	2 2 2 2	CENTURY TELEPHONE OF RINGGOLD, INC. CENTURY TEL. CO. OF EAST LA STAR TEL. CO., INC. CENTURY TEL. OF SOUTHWEST LA, INC.	7,802 3,586 6,344 7,038 11,018	4,059 7,203 7,726 12,053	4,147 6,362 9,468 12,215	4,390 6,658 11,964 13,751
270441	2 2 2	CENTURY TELEPHONE OF RINGGOLD, INC. CENTURY TEL. CO. OF EAST LA STAR TEL. CO., INC.	7,802 3,586 6,344 7,038	4,059 7,203 7,726	4,147 6,362 9,468	4,390 6,658 11,964
270441 270442 275183	2 2 2 2	CENTURY TELEPHONE OF RINGGOLD, INC. CENTURY TEL. CO. OF EAST LA STAR TEL. CO., INC. CENTURY TEL. OF SOUTHWEST LA, INC. SOUTH CENTRAL BELL-LA	7,802 3,586 6,344 7,038 11,018 5,381,428	4,059 7,203 7,726 12,053 5,770,687	4,147 6,362 9,468 12,215 6,199,830	4,390 6,658 11,964 13,751 6,932,145
270441 270442 275183 TOTAL	2 2 2 2 1	CENTURY TELEPHONE OF RINGGOLD, INC. CENTURY TEL. CO. OF EAST LA STAR TEL. CO., INC. CENTURY TEL. OF SOUTHWEST LA, INC. SOUTH CENTRAL BELL-LA MAINE	7,802 3,586 6,344 7,038 11,018 5,381,428	4,059 7,203 7,726 12,053 5,770,687	4,147 6,362 9,468 12,215 6,199,830 2,177,117	4,390 6,658 11,964 13,751 6,932,145 2,426,356
270441 270442 275183 TOTAL 100002	2 2 2 2 1	CENTURY TELEPHONE OF RINGGOLD, INC. CENTURY TEL. CO. OF EAST LA STAR TEL. CO., INC. CENTURY TEL. OF SOUTHWEST LA, INC. SOUTH CENTRAL BELL-LA  MAINE BRYANT POND TEL. CO.	7,802 3,586 6,344 7,038 11,018 5,381,428 1,896,262 1,193	4,059 7,203 7,726 12,053 5,770,687 1,987,224 1,404	4,147 6,362 9,468 12,215 6,199,830 2,177,117 15,275	4,390 6,658 11,964 13,751 6,932,145 2,426,356 20,249
270441 270442 275183 TOTAL 100002 100003	2 2 2 2 1	CENTURY TELEPHONE OF RINGGOLD, INC. CENTURY TEL. CO. OF EAST LA STAR TEL. CO., INC. CENTURY TEL. OF SOUTHWEST LA, INC. SOUTH CENTRAL BELL-LA  MAINE BRYANT POND TEL. CO. LINCOLNVILLE TEL. CO.	7,802 3,586 6,344 7,038 11,018 5,381,428 1,896,262 1,193 4,730	4,059 7,203 7,726 12,053 5,770,687 1,987,224 1,404 3,377	4,147 6,362 9,468 12,215 6,199,830 2,177,117 15,275 23,460	4,390 6,658 11,964 13,751 6,932,145 2,426,356 20,249 32,048
270441 270442 275183 TOTAL 100002 100003 100004	2 2 2 2 1 2 2 2 2 2 2 2 2 2 2 2 2 2 2 2	CENTURY TELEPHONE OF RINGGOLD, INC. CENTURY TEL. CO. OF EAST LA STAR TEL. CO., INC. CENTURY TEL. OF SOUTHWEST LA, INC. SOUTH CENTRAL BELL-LA  MAINE BRYANT POND TEL. CO. LINCOLNVILLE TEL. CO. CHINA TEL. CO.	7,802 3,586 6,344 7,038 11,018 5,381,428 1,896,262 1,193 4,730 6,442	4,059 7,203 7,726 12,053 5,770,687 1,987,224 1,404 3,377 7,996	4,147 6,362 9,468 12,215 6,199,830 2,177,117 15,275 23,460 8,482	4,390 6,658 11,964 13,751 6,932,145 2,426,356 20,249 32,048 10,726
270441 270442 275183 TOTAL 100002 100003 100004 100005	2 2 2 2 1 2 2 2 2 2 4	CENTURY TELEPHONE OF RINGGOLD, INC. CENTURY TEL. CO. OF EAST LA STAR TEL. CO., INC. CENTURY TEL. OF SOUTHWEST LA, INC. SOUTH CENTRAL BELL-LA  MAINE BRYANT POND TEL. CO. LINCOLNVILLE TEL. CO. CHINA TEL. CO. COBBOSSEECONTEE TEL	7,802 3,586 6,344 7,038 11,018 5,381,428 1,896,262 1,193 4,730 6,442 1,382	4,059 7,203 7,726 12,053 5,770,687 1,987,224 1,404 3,377 7,996 1,418	4,147 6,362 9,468 12,215 6,199,830 2,177,117 15,275 23,460 8,482 1,248	4,390 6,658 11,964 13,751 6,932,145 2,426,356 20,249 32,048 10,726 1,119
270441 270442 275183 TOTAL 100002 100003 100004 100005 100007	2 2 2 2 1 1 2 2 2 4 2 A 2	CENTURY TELEPHONE OF RINGGOLD, INC. CENTURY TEL. CO. OF EAST LA STAR TEL. CO., INC. CENTURY TEL. OF SOUTHWEST LA, INC. SOUTH CENTRAL BELL-LA  MAINE BRYANT POND TEL. CO. LINCOLNVILLE TEL. CO. CHINA TEL. CO. COBBOSSEECONTEE TEL ISLAND TEL. CO.	7,802 3,586 6,344 7,038 11,018 5,381,428 1,896,262 1,193 4,730 6,442 1,382 977	4,059 7,203 7,726 12,053 5,770,687  1,987,224 1,404 3,377 7,996 1,418 1,332	4,147 6,362 9,468 12,215 6,199,830 2,177,117 15,275 23,460 8,482 1,248 1,077	4,390 6,658 11,964 13,751 6,932,145 2,426,356 20,249 32,048 10,726 1,119 1,507
270441 270442 275183 TOTAL 100002 100003 100004 100005 100007 100010	2 2 2 2 1 2 2 2 2 2 A 2 2 2	CENTURY TELEPHONE OF RINGGOLD, INC. CENTURY TEL. CO. OF EAST LA STAR TEL. CO., INC. CENTURY TEL. OF SOUTHWEST LA, INC. SOUTH CENTRAL BELL-LA  MAINE BRYANT POND TEL. CO. LINCOLNVILLE TEL. CO. CHINA TEL. CO. COBBOSSEECONTEE TEL ISLAND TEL. CO. HAMPDEN TEL. CO.	7,802 3,586 6,344 7,038 11,018 5,381,428 1,896,262 1,193 4,730 6,442 1,382 977 9,299	1,987,224 1,404 3,377 7,96 11,987,224 1,404 3,377 7,996 1,418 1,332 8,873	4,147 6,362 9,468 12,215 6,199,830 2,177,117 15,275 23,460 8,482 1,248 1,077 9,605	4,390 6,658 11,964 13,751 6,932,145 2,426,356 20,249 32,048 10,726 1,119 1,507 9,870
270441 270442 275183 TOTAL 100002 100003 100004 100005 100007 100010 100011	2 2 2 2 1 2 2 2 2 2 4 2 2 2 2 2 2 2 2 2	CENTURY TELEPHONE OF RINGGOLD, INC. CENTURY TEL. CO. OF EAST LA STAR TEL. CO., INC. CENTURY TEL. OF SOUTHWEST LA, INC. SOUTH CENTRAL BELL-LA  MAINE BRYANT POND TEL. CO. LINCOLNVILLE TEL. CO. CHINA TEL. CO. COBBOSSEECONTEE TEL ISLAND TEL. CO. HAMPDEN TEL. CO. HARTLAND & ST. ALBANS TEL. CO.	7,802 3,586 6,344 7,038 11,018 5,381,428 1,896,262 1,193 4,730 6,442 1,382 977 9,299 6,461	1,987,224 1,404 3,377 7,996 1,418 1,332 8,873 7,243	4,147 6,362 9,468 12,215 6,199,830 2,177,117 15,275 23,460 8,482 1,248 1,077 9,605 7,613	4,390 6,658 11,964 13,751 6,932,145 2,426,356 20,249 32,048 10,726 1,119 1,507 9,870 8,497
270441 270442 275183 TOTAL 100002 100003 100004 100005 100007 100010 100011 100015	2 2 2 2 1 2 2 2 2 2 A 2 2 2 2 2 4 2 2 2 2 2 4 4 2 2 2 4 4 2 2 2 4 4 4 2 2 2 4 4 4 4 4 4 2 2 2 4	CENTURY TELEPHONE OF RINGGOLD, INC. CENTURY TEL. CO. OF EAST LA STAR TEL. CO., INC. CENTURY TEL. OF SOUTHWEST LA, INC. SOUTH CENTRAL BELL-LA  MAINE BRYANT POND TEL. CO. LINCOLNVILLE TEL. CO. CHINA TEL. CO. COBBOSSECONTEE TEL ISLAND TEL. CO. HAMPDEN TEL. CO. HAMPDEN TEL. CO. HARTLAND & ST. ALBANS TEL. CO. COMMUNITY SERVICE	7,802 3,586 6,344 7,038 11,018 5,381,428 1,896,262 1,193 4,730 6,442 1,382 977 9,299 6,461 19,117	1,987,224 1,404 3,377 7,996 1,418 1,332 8,873 7,243 21,099	4,147 6,362 9,468 12,215 6,199,830 2,177,117 15,275 23,460 8,482 1,248 1,077 9,605 7,613 23,241	4,390 6,658 11,964 13,751 6,932,145 2,426,356 20,249 32,048 10,726 1,119 1,507 9,870 8,497 30,395
270441 270442 275183 TOTAL 100002 100003 100004 100005 100007 100010 100011 100015 100019	2 2 2 2 1 2 2 2 2 A 2 2 2 A A A	CENTURY TELEPHONE OF RINGGOLD, INC. CENTURY TEL. CO. OF EAST LA STAR TEL. CO., INC. CENTURY TEL. OF SOUTHWEST LA, INC. SOUTH CENTRAL BELL-LA  MAINE BRYANT POND TEL. CO. LINCOLNVILLE TEL. CO. CHINA TEL. CO. COBBOSSEECONTEE TEL ISLAND TEL. CO. HAMPDEN TEL. CO. HARTLAND & ST. ALBANS TEL. CO. COMMUNITY SERVICE OXFORD COUNTY TEL	7,802 3,586 6,344 7,038 11,018 5,381,428 1,896,262 1,193 4,730 6,442 1,382 977 9,299 6,461 19,117 10,963	4,059 7,203 7,726 12,053 5,770,687  1,987,224  1,404 3,377 7,996 1,418 1,332 8,873 7,243 21,099 11,648	4,147 6,362 9,468 12,215 6,199,830 2,177,117 15,275 23,460 8,482 1,248 1,077 9,605 7,613 23,241 12,837	4,390 6,658 11,964 13,751 6,932,145 2,426,356 20,249 32,048 10,726 1,119 1,507 9,870 8,497 30,395 15,176
270441 270442 275183 TOTAL 100002 100003 100004 100005 100007 100010 100011 100015 100019 100020	2 2 2 1 2 2 2 2 2 A 2 2 2 A A A A A	CENTURY TELEPHONE OF RINGGOLD, INC. CENTURY TEL. CO. OF EAST LA STAR TEL. CO., INC. CENTURY TEL. OF SOUTHWEST LA, INC. SOUTH CENTRAL BELL-LA  MAINE BRYANT POND TEL. CO. LINCOLNVILLE TEL. CO. CHINA TEL. CO. COBBOSSEECONTEE TEL ISLAND TEL. CO. HAMPDEN TEL. CO. HARTLAND & ST. ALBANS TEL. CO. COMMUNITY SERVICE OXFORD COUNTY TEL PINE TREE TEL & TEL	7,802 3,586 6,344 7,038 11,018 5,381,428 1,896,262 1,193 4,730 6,442 1,382 977 9,299 6,461 19,117 10,963 14,566	4,059 7,203 7,726 12,053 5,770,687  1,987,224  1,404 3,377 7,996 1,418 1,332 8,873 7,243 21,099 11,648 14,852	4,147 6,362 9,468 12,215 6,199,830 2,177,117 15,275 23,460 8,482 1,248 1,077 9,605 7,613 23,241 12,837 15,466	4,390 6,658 11,964 13,751 6,932,145 2,426,356 20,249 32,048 10,726 1,119 1,507 9,870 8,497 30,395 15,176 18,192
270441 270442 275183 TOTAL 100002 100003 100004 100005 100007 100010 100011 100015 100019 100020 100022	2 2 2 1 2 2 2 2 2 4 A 2 2 2 2 A A A A A A A	CENTURY TELEPHONE OF RINGGOLD, INC. CENTURY TEL. CO. OF EAST LA STAR TEL. CO., INC. CENTURY TEL. OF SOUTHWEST LA, INC. SOUTH CENTRAL BELL-LA  MAINE BRYANT POND TEL. CO. LINCOLNVILLE TEL. CO. CHINA TEL. CO. COBBOSSEE CONTEE TEL ISLAND TEL. CO. HAMPDEN TEL. CO. HARTLAND & ST. ALBANS TEL. CO. COMMUNITY SERVICE OXFORD COUNTY TEL PINE TREE TEL & TEL SACO RIVER TEL & TEL	7,802 3,586 6,344 7,038 11,018 5,381,428 1,896,262 1,193 4,730 6,442 1,382 977 9,299 6,461 19,117 10,963 14,566 17,275	4,059 7,203 7,726 12,053 5,770,687  1,987,224  1,404 3,377 7,996 1,418 1,332 8,873 7,243 21,099 11,648 14,852 20,046	4,147 6,362 9,468 12,215 6,199,830 2,177,117 15,275 23,460 8,482 1,248 1,077 9,605 7,613 23,241 12,837 15,466 22,006	4,390 6,658 11,964 13,751 6,932,145 2,426,356 20,249 32,048 10,726 1,119 1,507 9,870 8,497 30,395 15,176 18,192 27,597
270441 270442 275183 TOTAL 100002 100003 100004 100005 100007 100010 100011 100015 100019 100022 100022	2 2 2 1 2 2 2 2 A 2 2 2 2 A A A A A A	CENTURY TELEPHONE OF RINGGOLD, INC. CENTURY TEL. CO. OF EAST LA STAR TEL. CO., INC. CENTURY TEL. OF SOUTHWEST LA, INC. SOUTH CENTRAL BELL-LA  MAINE BRYANT POND TEL. CO. LINCOLNVILLE TEL. CO. CHINA TEL. CO. COBBOSSEECONTEE TEL ISLAND TEL. CO. HAMPDEN TEL. CO. HARTLAND & ST. ALBANS TEL. CO. COMMUNITY SERVICE OXFORD COUNTY TEL PINE TREE TEL & TEL SACO RIVER TEL & TEL SOMERSET TEL. CO.	7,802 3,586 6,344 7,038 11,018 5,381,428 1,896,262 1,193 4,730 6,442 1,382 977 9,299 6,461 19,117 10,963 14,566 17,275 22,340	4,059 7,203 7,726 12,053 5,770,687  1,987,224 1,404 3,377 7,996 1,418 1,332 8,873 7,243 21,099 11,648 14,852 20,046 23,916	4,147 6,362 9,468 12,215 6,199,830 2,177,117 15,275 23,460 8,482 1,248 1,077 9,605 7,613 23,241 12,837 15,466 22,006 25,522	4,390 6,658 11,964 13,751 6,932,145 2,426,356 20,249 32,048 10,726 1,119 1,507 9,870 8,497 30,395 15,176 18,192 27,597 26,372
270441 270442 275183 TOTAL 100002 100003 100004 100005 100010 100011 100015 100019 100020 100022 100024 100025	2 2 2 1 2 2 2 2 2 A 2 2 2 2 A A A A A A	CENTURY TELEPHONE OF RINGGOLD, INC. CENTURY TEL. CO. OF EAST LA STAR TEL. CO., INC. CENTURY TEL. OF SOUTHWEST LA, INC. SOUTH CENTRAL BELL-LA  MAINE BRYANT POND TEL. CO. LINCOLNVILLE TEL. CO. CHINA TEL. CO. COBBOSSEECONTEE TEL ISLAND TEL. CO. HAMPDEN TEL. CO. HAMPDEN TEL. CO. HARTLAND & ST. ALBANS TEL. CO. COMMUNITY SERVICE OXFORD COUNTY TEL PINE TREE TEL & TEL SACO RIVER TEL & TEL SOMERSET TEL. CO. STANDISH TEL. CO.	7,802 3,586 6,344 7,038 11,018 5,381,428 1,896,262 1,193 4,730 6,442 1,382 977 9,299 6,461 19,117 10,963 14,566 17,275 22,340 16,677	1,987,224 1,987,224 1,404 3,377 7,996 1,418 1,332 8,873 7,243 21,099 11,648 14,852 20,046 23,916 17,918	4,147 6,362 9,468 12,215 6,199,830 2,177,117 15,275 23,460 8,482 1,248 1,077 9,605 7,613 23,241 12,837 15,466 22,006 25,522 43,013	4,390 6,658 11,964 13,751 6,932,145 2,426,356 20,249 32,048 10,726 1,119 1,507 9,870 8,497 30,395 15,176 18,192 27,597 26,372 56,375
270441 270442 275183 TOTAL 100002 100003 100004 100005 100007 100010 100011 100015 100019 100020 100022 100024	2 2 2 1 2 2 2 2 A 2 2 2 2 A A A A A A	CENTURY TELEPHONE OF RINGGOLD, INC. CENTURY TEL. CO. OF EAST LA STAR TEL. CO., INC. CENTURY TEL. OF SOUTHWEST LA, INC. SOUTH CENTRAL BELL-LA  MAINE BRYANT POND TEL. CO. LINCOLNVILLE TEL. CO. CHINA TEL. CO. COBBOSSEECONTEE TEL ISLAND TEL. CO. HAMPDEN TEL. CO. HARTLAND & ST. ALBANS TEL. CO. COMMUNITY SERVICE OXFORD COUNTY TEL PINE TREE TEL & TEL SACO RIVER TEL & TEL SOMERSET TEL. CO.	7,802 3,586 6,344 7,038 11,018 5,381,428 1,896,262 1,193 4,730 6,442 1,382 977 9,299 6,461 19,117 10,963 14,566 17,275 22,340	4,059 7,203 7,726 12,053 5,770,687  1,987,224 1,404 3,377 7,996 1,418 1,332 8,873 7,243 21,099 11,648 14,852 20,046 23,916	4,147 6,362 9,468 12,215 6,199,830 2,177,117 15,275 23,460 8,482 1,248 1,077 9,605 7,613 23,241 12,837 15,466 22,006 25,522	4,390 6,658 11,964 13,751 6,932,145 2,426,356 20,249 32,048 10,726 1,119 1,507 9,870 8,497 30,395 15,176 18,192 27,597 26,372

			BY STUDY AREA (IN THOUSANDS)				
SACODE	TYPE	NAME	,	1995	1996	1997	1998
100029	2	UNITY TEL. CO., INC.		10,170	11.606	12,446	15,054
100031	2	WARREN TEL. CO.		3,934	4,231	3,904	3,989
100034	2	WEST PENOBSCOT TEL. & TEL. CO.		4,140	4,711	4,939	5,398
103313	2	NORTHLAND TEL. CO. OF MAINE		0	0	46,718	54,371
103315	2	MID MAINE TELECOM, INC.		Ö	0	9,253	11,731
105313	1	NEW ENGLAND TELMAINE		1,744,769	1,823,510	1,888,759	2,075,352
103111	1	THE W ENGERGER TEE. WHITE		1,744,707	1,023,310	1,000,757	2,073,332
TOTAL		MARYLAND		9,901,365	10,862,267	11,364,941	12,022,514
	Α.	ARMSTRONG TEL OF MD			23,773	22,911	
180216	A 1			21,844			24,158
185030	1	C & P TEL. CO. OF MD		9,879,521	10,838,494	11,342,030	11,998,356
TOTAL		MAGGAGIHIGETETG		12 206 7 12	12 120 070	12 702 000	14 406 470
TOTAL		MASSACHUSETTS		12,286,543	13,130,879	13,793,808	14,406,479
110036	A	GRANBY TEL & TEL -MA		6,929	7,008	7,849	8,372
110037	2	RICHMOND TEL. CO.		3,593	3,959	4,052	4,181
115112	1	NEW ENGLAND TELMA		12,276,021	13,119,913	13,781,907	14,393,927
TOTAL		MICHIGAN		11,768,238	12,588,337	13,139,328	13,827,346
310669	Α	ALLENDALE TEL CO		9,291	9,642	11,195	12,925
310671	2	CENTURY TEL. MIDWEST, INC.		39,093	40,605	44,573	50,020
310672	2	COMM. CORP. OF MICHIGAN		8,903	8,800	9,163	9,348
310675	Α	BARAGA TEL CO		9,292	10,352	9,970	9,645
310676	Α	BARRY COUNTY TEL CO		10,117	11,000	12,546	13,863
		MICHIGAN (CONT.)					
310677	2	ISLAND TEL. CO.		1,419	1,510	1,029	1,533
310678	A	BLANCHARD TEL ASSN		1,857	1,958	2,854	3,545
310679	2	BLOOMINGDALE TEL. CO.		3,343	3,755	4,096	4,478
310680	2	CHIPPEWA COUNTY TEL. CO.		2,197	2,637	2,600	2,902
310682	2	C, C & S TELCO, INC MICHIGAN		39,713	48,161	53,582	57,627
310683	2	CARR TEL. CO.		2,128	1,780	1,808	2,152
310685	2	CHATHAM TEL. COMI		5,184	5,608	5,558	5,688
310688	Ā	CLIMAX TEL CO		9,803	8,607	9,445	11,882
310689	2	CENTURYTEL OF UPPER MICHIGAN	I	0,009	0,007	3,658	24,779
310691	2	DEERFIELD FARMERS TEL. CO.	•	7,059	7,350	7,976	8,522
310692	Ā	DRENTHE TEL CO		851	932	1,106	1,179
310694	A	FARMERS DBA CHAPIN		737	779	1,188	1,459
310695	1	GTE NORTH INC MICHIGAN		1,190,037	1,326,843	1,362,340	1,548,736
310702	2				83,171	85,378	91,868
		CENTURY TEL. OF MICHIGAN, INC.		76,643			
310703	A	KALEVA TEL CO		3,269	3,347	3,885	4,485
310704	2	ACE TEL. CO. OF MI, INC.		5,562	6,166	6,603	6,667
310705	A	CENTURY-NORTHN MICH.		3,803	3,761	4,132	4,438
310708	A	LENNON TEL CO		3,269	3,483	4,104	4,790
310711	2	MIDWAY TEL. CO.		1,608	1,807	1,917	1,940
310713	2	HIAWATHA TEL. CO.		10,258	10,515	9,788	10,551
310714	2	OGDEN TEL. CO.		1,178	1,175	1,290	1,189
310717	2	ONTONAGON COUNTY TEL. CO.		11,048	10,949	11,045	9,718
310720	2	PENINSULA TEL. COMI		3,118	3,349	3,250	3,462
310721	2	PIGEON TEL. CO.		5,539	6,569	4,213	7,770
310725	Α	SAND CREEK TEL CO		2,528	2,601	2,648	2,779
310726	2	SHIAWASSEE TEL. CO.		8,792	9,115	9,467	9,342
310728	2	SPRINGPORT TEL. CO.		3,067	3,165	3,245	3,350
310732	2	UPPER PENINSULA TEL. CO.		13,938	13,529	13,540	14,694
310734	2	WALDRON TEL. CO.		1,637	1,652	1,837	1,859
310735	Α	WESTPHALIA TEL CO		1,179	1,139	1,775	1,998
310737	2	WINN TEL. CO.		1,886	2,167	2,106	2,458
310738	2	WOLVERINE TEL. CO.		13,638	12,915	13,719	13,562
313033	1	CONTEL OF SOUTH, INC. DBA GTE	SYSTEMS OF MI	96,574	105,317	110,060	100.866
315090	1	MICHIGAN BELL TEL CO		10,158,679	10,812,125	11,300,641	11,759,276
				-,,	-,- , -	, , -	,,
TOTAL		MINNESOTA		6,727,051	7,442,160	8,018,941	8,515,680
361140	2	CONTEL OF MINNESOTA, INC.		231,764	258,445	274,730	246,262
361186	1	GTE NORTH INC MINNESOTA		10,256	8,505	8,875	7,382
361337	A	WINNEBAGO COOP ASSN		1,270	1,321	1,566	1,472
361346	2	ACE TEL. ASSNMN		25,866	27,381	30,485	34,092
361347							
361348	A A	ALBANY MUTUAL ASSN WILDERNESS VALLEY		3,848	4,292	4,475	5,668 31
361350	A 2	ARVIG TEL. CO.		21,390	15,853	19,461	20,904
		CITY OF BARNESVILLE					
361353 361356	A			3,067	3,191 4,206	3,434	3,312
361356	A	BENTON COOP TEL CO		4,314	4,296	4,808	5,680
361357	2	BLACKDUCK TEL. CO.		2,779	3,566	3,386	3,291
361358	A	BLUE EARTH VALLEY		13,040	12,827	13,332	14,900
361362	A	BRIDGEWATER TEL CO		13,378	13,675	13,547	21,486
361365	A	CALLAWAY TEL CO	M	647	798	857	953
361367	2	CENTRAL TELEPHONE COMPANY -	MIN	264,378	306,437	331,470	338,472
361370	2	CLARA CITY TEL. EXCH. CO.		3,003	2,722	2,551	2,587
361372	A	CLEMENTS TEL CO		252	427	332	387
361373	A	CONSOLIDATED TEL CO		12,114	13,708	13,553	12,622
361374	2	ARROWHEAD COMM. CORP.		926	966	1,133	1,438

SACODE	TYPE	NAME	BY STUDY AREA (IN THOUSANDS)	1995	1996	1997	1998
361375	A	MID-COMMUNICATIONS		14,089	15,732	17,136	20,431
361380	A	DELAVAN TEL CO		666	675	684	837
361381	A	DUNNELL TEL CO		873	887	937	887
361383	A	EAGLE VALLEY TEL CO		1,018	987	1,255	1,240
361384	A	EASTON TEL CO		474	427	459	583
361385	2	EAST OTTER TAIL TEL. CO.		28,352	29,995	32,539	31,909
361386	Α	ECKLES TEL CO		5,838	5,873	6,421	7,280
361387	2	EMILY COOP. TEL. CO.		2,037	2,260	2,028	1,994
361389	A	FARMERS MUTUAL TEL		2,651	2,845	3,134	2,860
361390	A	FEDERATED TEL COOP		6,161	6,623	3,412	4,324
361391	2	FELTON TEL. CO., INC.		1,479	1,588	1,771	1,780
361395	2	GARDEN VALLEY TEL. CO.		28,631	27,935	31,282	31,328
361396	A	GARDONVILLE COOP TEL		3,643	3,776	4,633	5,285
361399 361401	2	GRANADA TEL. CO. HALSTAD TEL CO		432 4,185	513 4,152	523	541 4,191
361401	A A	FEDERATED UTILITIES		1,433	1,481	4,794 1,631	1,476
301403	71	MINNESOTA (CONT.)		1,433	1,401	1,031	1,470
361404	Α	HARMONY TEL CO		1,969	2,111	2,525	2,847
361405	A	HILLS TEL CO, INC		1,810	1,855	1,832	1,722
361408	A	HOME TEL CO - MN		3,187	3,143	3,498	4,852
361409	Α	HUTCHINSON TEL CO		18,874	20,968	23,173	23,605
361410	2	JOHNSON TELEPHONE COMPANY		2,836	2,672	2,587	2,846
361412	A	KASSON & MANTORVILLE		9,059	8,114	8,335	7,531
361413	A	MID STATE DBA KMP		3,751	4,777	5,167	4,136
361414 361419	2 A	LAKEDALE TELEPHONE COMPANY LISMORE COOP TEL CO		18,100 926	18,921 988	18,371 1,117	25,795 751
361422	A	LONSDALE TEL CO		1,370	1,811	1,992	2,073
361423	A	LOWRY TEL CO		1,082	1,210	1,349	1,670
361424	A	MABEL COOP TEL - MN		1,848	2,075	2,270	2,367
361425	A	CHRISTENSEN-MADELIA		3,790	3,507	3,890	4,032
361426	A	MANCHESTER-HARTLAND		1,558	1,284	1,491	1,210
361427	Α	MANKATO CITIZENS TEL		88,721	90,591	100,894	116,224
361430	A	MELROSE TEL CO		9,279	11,234	15,352	14,024
361431	A	MIDWEST TEL CO		5,299	5,224	5,327	6,309
361433 361437	2 A	MID STATE TELEPHONE COMPANY		10,997 923	11,397 898	11,608 955	12,405
361439	A	MINNESOTA LAKE TEL MINNESOTA VALLEY TEL		1,403	1,604	1,853	1,283 1,858
361440	A	CANNON VLY TELECOM		5,080	7,068	8,311	6,416
361442	2	NEW ULM TELECOM, INC.		22,770	24,223	23,526	24,024
361443	Ā	LORETEL SYSTEMS, INC		26,149	27,422	30,898	32,034
361445	2	CENTURYTEL OF MINNESOTA, INC.		1,162	1,226	16,349	65,149
361448	A	OSAKIS TEL CO		3,192	3,180	3,316	3,556
361450	Α	PARK REGION MUTUAL		10,213	14,996	15,644	17,958
361451	2	PAUL BUNYAN RURAL TEL. COOP.		17,818	17,901	19,080	21,543
361453	2	PEOPLES TELEPHONE COMPANY - N		3,104	3,217	3,482	4,783
361454	2	PINE ISLAND TELEPHONE COMPAN	Y	4,929	5,143	5,395	6,071
361456 361472	2 A	UNITED TELEPHONE CO OF MINN REDWOOD COUNTY TEL		275,435 9,008	307,141 9,939	333,381 10,848	354,335 12,159
361474	A	ROTHSAY TEL CO, INC		1,049	1,064	1,224	1,099
361475	A	RUNESTONE TEL ASSN		7,003	7,021	7,235	8,379
361476	A	SACRED HEART TEL CO		928	928	980	850
361479	A	SCOTT RICE TEL CO		27,633	31,355	34,944	36,315
361482	Α	SHERBURNE CTY RURAL		21,410	24,061	25,919	23,924
361483	2	SLEEPY EYE TEL. CO.		8,844	9,825	11,713	11,745
361485	A	SPRING GROVE COOP		3,301	3,571	3,720	3,713
361487	A	STARBUCK TEL CO		2,302	2,123	2,173	2,166
361491	2	TWIN VALLEY-ULEN TEL CO INC.		7,580	5,822	7,205	6,649
361494 361495	A A	UPSALA COOP TEL ASSN VALLEY TEL CO - MN		1,099 2,062	1,309 8,218	1,563 11,485	1,417 11,857
361499	A	CROSSLAKE TEL CO		3,197	3,519	3,419	3,683
361500	A	NORTHERN TEL CO - MN		73	69	83	132
361501	A	WEST CENTRAL TEL		6,490	7,373	7,537	6,840
361502	A	WESTERN TEL CO		4,344	4,660	4,234	4,349
361505	Α	WIKSTROM TEL CO, INC		10,747	11,432	11,975	12,683
361507	Α	WINSTED TEL CO		3,203	3,713	3,348	2,844
361508	A	WINTHROP TEL CO		1,920	2,053	2,253	2,207
361510	A	WOODSTOCK TEL CO		2,488	2,263	2,380	2,468
361512	A	WOLVERTON TEL CO		409	446	434	456
361515 361654	A A	ZUMBROTA TEL CO INTERSTATE TELECOMM.		4,482 3,017	4,641 3,348	4,746 3,516	4,293 3,493
365142	A 1	NORTHWESTERN BELL-MINNESOTA	Α.	5,323,576	5,903,348	6,342,401	6,740,668
505712	-			-,,-10	2,200,010	-, <b>-</b> , 101	-,0,000
TOTAL		MISSISSIPPI		3,582,886	3,825,653	4,068,293	4,362,100
280446	2	BAY SPRINGS TEL. CO., INC.		21,170	26,635	29,832	30,300
280447	A	BRUCE TEL CO - MS		4,685	4,943	6,336	5,799
280451	A	DECATUR TEL CO INC		3,062	3,708	3,775	4,225
280452	2	DELTA TEL. CO., INC.		8,357	9,376	9,255	9,165

SACODE	TVDE	BY STUDY AREA (IN THOUSANDS) NAME	1995	1996	1997	1998
SACODE	TYPE	NAME	1995	1996	1997	1998
280453	2	ALLTEL MISSISSIPPI INC.	22,788	24,351	26,466	26,865
280454	2	FRANKLIN TEL. CO., INCMS	16,591	18,327	19,157	20,840
280455	A	FULTON TEL CO	16,815	17,342	18,548	16,983
280456	2	GEORGETOWN TELE. CO., INC.	619	662	663	725
280457	2	LAKESIDE TEL. CO., INC.	954	982	1,000	1,210
280458	2	CENTURY TEL. OF NORTH MISSISSIPPI, INC.	51,627	55,791	63,580	74,883
280460 280461	A 2	FRONTIER-MISSISSIPPI NOXAPATER TEL. CO.	10,470 1,487	12,126 1,732	12,430 1,924	12,836 1,976
280462	Ā	MOUND BAYOU TEL & CO	3,869	4,057	4,346	4,115
280466	2	SLEDGE TEL. CO., INC.	1,393	1,450	1,606	1,668
		MISSISSIPPI (CONT.)	,	,	,	,
280467	A	SMITHVILLE TEL CO	1,653	1,904	2,029	2,088
283301	2	SOUTHEAST MISSISSIPPI TEL. CO.	10,364	11,857	10,695	11,249
285184 287449	1 A	SOUTH CENTRAL BELL-MISSISSIPPI MYRTLE TEL CO	3,406,982	3,629,936 474	3,854,600 2,049	4,135,260 1,913
20744)	А	MIRIEL IEL CO		4/4	2,047	1,713
TOTAL		MISSOURI	8,069,871	8,764,918	9,477,183	9,707,291
420463	2	BPS TELEPHONE COMPANY	0	8,231	11,605	10,951
420472	2	CASS COUNTY TELEPHONE COMPANY	0	14,223	19,173	18,076
421186	1	GTE NORTH INC MISSOURI	293,488	313,084	329,363	368,297
421206 421759	A A	IAMO TEL CO - MO CRAW-KAN TEL COOP-MO	2,870 5,947	3,157 6,177	2,474 6,894	2,757 7,323
421789	2	THE KS STATE TEL CO DBA CONTEL OF E. MO	17,363	11,030	8,985	8,179
421807	2	MOKAN DIAL, INC MO	1,209	1,189	1,373	1,348
421846	1	CONTEL SYSTEMS MO DBA GTE SYSTEMS OF MO	122,839	125,598	136,535	127,286
421860	A	ALMA TEL CO	520	789	625	687
421864	2	CHARITON VALLEY TELEPHONE CO.	11,736	11,759	13,986	15,739
421865	2	CITIZENS TELEPHONE CO - MISSOURI	7,578	8,460	9,071	10,267
421866 421874	2 A	OZARK TELEPHONE COMPANY ELLINGTON TEL CO	0 3,088	7,176 3,245	8,740 3,295	8,595 3,339
421876	A	FARBER TEL CO	529	3,243 447	3,293 467	637
421882	2	FIDELITY TELEPHONE COMPANY	22,925	26,472	29,876	35,752
421885	2	ALLTEL MISSOURI INC.	103,897	119,346	127,360	132,357
421886	2	GOODMAN TEL. CO.	4,740	4,704	4,749	5,517
421887	Α	GRANBY TEL CO - MO	7,523	10,109	7,498	6,097
421888	2	GRAND RIVER MUTUAL TEL CORP - MO	31,082	29,662	33,026	34,861
421890 421893	2	GREEN HILLS TELEPHONE CORP. CHOCTAW TELEPHONE CO	9,053 957	7,015 948	24,396	6,652 1,500
421893	A A	KLM TEL CO	2,556	3,022	1,155 3,024	3,249
421901	2	KINGDOM TELEPHONE COMPANY	8,952	6,916	8,641	9,898
421908	2	LE-RU TELEPHONE COMPANY	4,065	3,155	4,478	4,835
421912	2	MCDONALD COUNTY TELEPHONE CO.	9,919	9,851	10,834	11,673
421914	2	MARK TWAIN RURAL TELEPHONE CO.	10,651	9,569	8,957	8,433
421917	2	MID-MISSOURI TELEPHONE CO.	6,293	6,408	7,755	8,606
421920 421922	A 2	MILLER TEL CO - MO CONTEL OF MISSOURI, INC.	1,938 554,681	1,874 588,456	2,510 632,232	3,073 617,055
421922	Ā	NEW FLORENCE TEL CO	820	918	900	892
421928	2	NEW LONDON TEL. CO.	1,714	1,486	1,993	2,090
421929	2	HOLWAY TELEPHONE COMPANY	1,144	1,250	1,243	1,165
421931	2	NORTHEAST MISSOURI RURAL TEL. CO.	11,299	14,288	20,798	22,768
421932	A	LATHROP TEL COMPANY	2,429	2,432	2,698	3,058
421934	2	ORCHARD FARM TELEPHONE COMPANY	830	737	1,072	1,038
421935 421936	A	OREGON FARMERS MUT PEACE VALLEY TEL CO	2,119 873	2,126 1,268	2,175 1,478	2,099 1,496
421942	A A	ROCK PORT TEL CO	6,288	6,852	6,005	6,164
421945	A	SENECA TEL CO	7,527	7,733	8,396	9,225
421949	2	STEELVILLE TEL. EXCH. INC.	6,305	6,371	7,375	7,152
421951	2	STOUTLAND TELEPHONE COMPANY	2,425	2,444	3,152	2,977
421957	2	UNITED TELEPHONE CO. OF MISSOURI	484,130	556,366	579,119	604,129
425213	1	SOUTHWESTERN BELL-MISSOURI	6,295,567	6,818,575	7,381,702	7,569,998
TOTAL		MONTANA	1,626,606	1,786,684	1,806,577	1,942,103
482235	2	BLACKFOOT TEL. COOPERATIVE INC.	25,524	29,058	30,986	30,219
482241	2	HOT SPRINGS TEL. CO.	2,299	2,569	3,005	2,739
482242	2	INTERBEL TEL. COOPERATIVE INC.	5,760	6,178	6,137	6,885
482244	2	LINCOLN TEL. CO. INC.	2,623	3,099	3,040	3,008
482246 482247	2 2	MID-RIVERS TEL. COOPERATIVE INC. NEMONT TELEPHONE COOP MONTANA	29,413 37,343	34,968 43,601	33,920 43,796	35,548 43,977
482247	2	NORTHERN TEL. COOP INC MT	37,343 4,725	43,601 4,667	43,796	43,977
482249	2	CENTURYTEL OF MONTANA, INC.	159,980	174,802	188,716	195,733
482250	2	PROJECT TEL. CO.	15,788	17,239	17,892	17,561
482251	2	RANGE TEL. COOP INCMT	13,707	13,150	11,520	14,712
482252	A	RONAN TEL CO	10,255	11,284	12,430	11,731
482254	2	SOUTHERN MONTANA TEL. CO.	2,968	2,868	2,347	2,889
482255 482257	2 2	3-RIVERS TEL. COOPERATIVE INC. TRIANGLE TEL. COOPERATIVE ASSN. INC.	47,090 24,019	53,553 28,703	55,219 31,519	57,117 34,389
483308	2	CLARK FORK TELECOMMUNICATIONS, INC.	28,456	31,725	34,807	34,463
	-		_3,.53	21,.20	- 1,007	2.,.05

		BY STUDY AREA (IN THOUSANDS)				
SACODE	TYPE	NAME	1995	1996	1997	1998
100010	_	and the state of t			•= •••	
483310	2	CENTRAL MONTANA COMMUNICATIONS, INC.	20,453	24,198	27,000	29,853
484322	2	CITIZENS TELECOMMUNICATIONS CO. OF MONTANA	25,239	28,947	30,090	25,831
485104	1	MOUNTAIN BELL-MONTANA	1,170,961	1,276,074	1,269,385	1,390,833
mom . r		ATTION A GIVA	2 (77 520	2055250	2017004	2 207 107
TOTAL		NEBRASKA	2,675,539	2,955,269	3,015,904	3,297,105
371186	1	GTE NORTH INC NEBRASKA	130,358	142,902	137,384	155,004
371516	2	ARAPAHOE TELEPHONE COMPANY	2,612	2,707	6,154	8,391
371517	2	ARLINGTON TELEPHONE COMPANY	2,457	2,565	2,418	2,279
371518	2	ELSIE COMMUNICATIONS, INC.	619	665	832	1,018
371524	2	BLAIR TELEPHONE COMPANY	25,796	31,682	30,299	28,321
371525	2	THREE RIVER TELCO	3,280	3,620	3,847	3,239
371526	2	CAMBRIDGE TELEPHONE COMPANY - NE	3,019	3,064	3,427	3,513
371530	Α	CONSOLIDATED TELCO	3,964	4,361	5,611	6,813
371531	2	CLARKS TELEPHONE COMPANY	1,638	1,766	1,818	2,177
371532	A	CONSOLIDATED TEL CO	6,227	7,232	9,814	12,092
371534	2	COZAD TELEPHONE COMPANY	7,432	7,898	7,603	6,947
371536	2	CURTIS TELEPHONE COMPANY	1,796	2,082	2,359	2,315
371537	2	DALTON TEL. CO.,INC.	3,653	4,715	4,495	4,397
371540	2	DILLER TELEPHONE COMPANY	1,804	1,839	2,045	2,161
371542	2	EASTERN NEBRASKA TELEPHONE COMPANY	7,948	8,786	8,378	7,783
371545	Α	EUSTIS TEL EXCHANGE	786	937	1,083	1,187
371553	2	GLENWOOD TELEPHONE MEMBERSHIP CORP.	4,847	6,499	5,497	4,983
371555	Α	HAMILTON TEL CO	15,903	19,231	19,629	19,790
371556	Α	HARTINGTON TEL CO	13,088	16,216	14,501	13,292
371557	2	HARTMAN TELEPHONE EXCHANGES INC.	1,410	1,342	1,309	1,339
371558	2	HEMINGFORD COOP. TELEPHONE COMPANY	2,325	2,734	2,580	2,493
371559	Α	HENDERSON CO-OP TEL	2,487	2,578	2,709	2,646
371561	Α	HERSHEY COOP TEL CO	3,193	3,386	3,273	2,796
371562	Α	HOME TEL CO OF NE	1,955	2,245	2,425	2,571
371563	Α	HOOPER TEL CO	2,310	2,720	2,604	2,633
371565	A	K & M TEL CO, INC	1,364	1,393	1,305	1,314
371567	2	KEYSTONE-ARTHUR TELEPHONE COMPANY	1,644	1,791	1,613	1,750
371568	1	ALIANT COMMUNICATIONS CO.	633,324	666,683	694,883	774,084
371574	2	NEBRASKA CENTRAL TELEPHONE COMPANY	12,524	14,621	22,421	23,269
371576	Α	NORTHEAST NEBRASKA	9,080	10,200	18,714	20,059
371577	2	GREAT PLAINS COMMUNICATIONS, INC.	56,791	61,734	80,365	83,507
371581	Α	PIERCE TEL CO	3,600	3,984	3,853	3,787
371582	A	PLAINVIEW TEL CO	2,339	2,619	2,450	2,312
371586	2	ROCK COUNTY TEL. CO.	2,208	2,488	2,528	2,342
371590	Α	SODTOWN TEL CO	180	213	209	226
371591	2	SOUTHEAST NEBRASKA TEL. CO.	12,602	14,609	14,400	12,687
371592	2	STANTON TEL. CO.,INC.	7,903	9,992	11,534	9,712
371595	2	UNITED TELEPHONE CO. OF THE WEST-NE	81,272	87,839	91,108	97,814
371597	2	WAUNETA TEL. CO.	1,595	1,536	1,469	1,570
372455	2	BENKELMAN TELEPHONE COMPANY INC.	3,415	3,481	3,304	3,248
375143	1	NORTHWESTERN BELL-NEBRASKA	1,594,790	1,788,312	1,783,654	1,959,242
TOTAL		NEVADA	3,942,843	4,528,152	5,120,195	4,963,683
552220	2	FILER MUTUAL TELEPHONE COMPANY - NV	4,389	4,455	4,051	3,783
552223	2	CENTURYTEL OF THE GEM STATE-NV	1,433	1,776	2,203	1,367
552233	2	RURAL TELEPHONE COMPANY - NV	4,210	6,049	8,117	9,796
552284	2	BEEHIVE TELEPHONE COMPANY, INC., NV	334	260	220	2,849
552302	1	CONTEL OF CALIFORNIA - NEVADA	130,789	141,249	151,491	139,323
552348	1	CENTRAL TELEPHONE COMPANY - NEVADA	2,660,436	3,051,251	3,463,718	3,649,625
552349	2	CHURCHILL CO. TEL. & TEL. SYSTEM	44,669	50,341	50,306	51,386
552351	2	LINCOLN COUNTY TELEPHONE SYSTEM INC.	5,148	5,622	6,874	6,661
552353	2	MOAPA VALLEY TELEPHONE COMPANY	9,754	11,031	11,980	12,344
552356	2	RIO VIRGIN TELEPHONE COMPANY	18,515	22,801	28,026	32,134
553304	2	HUMBOLDT TELEPHONE COMPANY	874	3,423	3,589	3,557
554431	2	CITIZENS TELECOMMUNICATIONS OF NEVADA-NORTH	0	73,506	129,101	76,213
554432	2	CITIZENS TELECOMMUNICATIONS OF NEVADA-SOUTH	0	5,595	9,001	5,223
555173	1	NEVADA BELL	1,062,292	1,150,793	1,251,516	969,422
TOTAL		NEW HAMPSHIRE	2,925,216	3,208,741	3,384,744	3,613,129
120038	2	BRETTON WOODS TEL. CO.	1,247	1,468	2,039	2,266
120039	2	GRANITE STATE TEL., INC.	30,636	34,298	37,007	40,681
120040	2	CHICHESTER TEL. CO.	3,913	4,269	5,349	8,735
120042	Α	DIXVILLE TEL CO	504	417	482	405
120043	Α	DUNBARTON TEL CO	4,087	4,666	5,585	6,245
120045	2	KEARSARGE TEL. CO.	25,320	27,188	28,284	28,568
120046	2	MERIDEN TEL. CO.	2,866	2,907	3,046	3,208
120047	2	MERRIMACK COUNTY TEL. CO.	22,882	25,611	26,555	28,064
120049	2	UNION TEL. CO.	16,710	18,488	19,523	21,900
120050	2	WILTON TEL. CO NH	14,351	13,877	13,264	16,395
123321	2	MCTA, INC.	42,486	48,649	51,926	54,113
		NEW HAMPSHIRE (CONT.)				
125113	1	NEW ENGLAND TELNH	2,760,214	3,026,902	3,191,684	3,402,549

SACODE TYPE NAME 1995 1996 1997 1998

TOTAL		NEW JERSEY	19,928,849	21,513,910	22,628,636	23,121,720
160135	2	WARWICK VALLEY TEL. CONJ	23,679	25,234	26,464	28,610
160138	1	UNITED TEL. CO. OF NJ, INC.	592,098	670,660	708,030	739,119
165120	1	NEW JERSEY BELL	19,313,072	20,818,016	21,894,142	22,353,991
TOTAL		NEW MEVICO	2.020.400	2 162 929	2 212 021	2 501 720
TOTAL 492066	2	NEW MEXICO DELL TELEPHONE CO-OP. INCNM	2,930,499 711	3,163,828 700	3,312,921 802	3,501,739 802
492080	1	GTE SOUTHWEST INC NEW MEXICO	140,532	144,014	152,137	169,848
492176	2	VALLEY TELEPHONE COOPERATIVE INC-NM	6,334	6,424	6,248	6,652
492177	2	CONTEL OF THE WEST - NEW MEXICO	108,569	116,772	123,721	138,614
492259	2	BACA VALLEY TEL. CO.	2,629	2,448	2,563	2,908
492262	2	E.N.M.R. TEL COOP. INCNM	44,669	41,883	41,701	45,012
492263	2	LA JICARITA RURAL TEL. COOP. INC.	4,093	5,184	5,542	6,611
492264 492265	2 2	LEACO RURAL TEL. COOPERATIVE INC. TULAROSA BASIN TELEPHONE COMPANY, INC.	3,687 0	4,352 4,928	7,787 14,744	7,861 18,559
492268	2	WESTERN NEW MEXICO TEL. CO., INC.	22,567	23,988	29,428	26,671
492270	2	PENASCO VALLEY TEL. COOPERATIVE INC.	8,143	9,032	9,727	10,207
492272	2	ROOSEVELT COUNTY RURAL TEL. COOP.,INC.	4,710	4,656	5,397	7,807
492274	2	CENTURY TELEPHONE OF SOUTHWEST, INCNM	16,810	16,636	16,418	16,590
494449	2	NAVAJO COMMUNICATIONS CO INC-NM	3,011	19,580	19,706	14,736
495105	1	MOUNTAIN BELL-NEW MEXICO	2,564,034	2,763,231	2,877,001	3,028,860
TOTAL		NEW VODV	22 720 901	25 121 020	25 050 754	27 520 502
TOTAL 150071	2	NEW YORK ARMSTRONG TEL. CONY	33,729,891 6,764	35,121,920 7,585	35,950,754 8,068	37,530,592 7,623
150071	2	AU SABLE VALLEY TEL. CO. INC.	13,137	14,066	13,991	14,912
150072	2	BERKSHIRE TEL. CORP.	11,726	13,248	14,084	14,388
150076	Ā	CASSADAGA TEL CORP	2,994	3,250	3,279	3,231
150077	2	CHAMPLAIN TEL. CO.	17,709	19,153	20,212	19,939
150078	2	CHAUTAUQUA & ERIE TEL. CORP.	26,132	27,420	28,789	28,641
150079	2	CHAZY & WESTPORT TEL. CORP.	7,522	8,315	8,488	9,057
150081	2	CITIZENS TEL. CO. OF HAMMOND, NY	1,987	2,224	1,864	2,715
150084	2	TACONIC TEL. CORP.	60,629	64,991	70,808	75,752
150085 150088	2 A	CROWN POINT TEL. CORP. DELHI TEL CO	1,844 10,022	1,995 10,997	2,137 12,605	2,191 12,949
150089	2	DEPOSIT TELEPHONE CO. INC.	13,743	15,053	14,593	12,223
150091	2	DUNKIRK AND FREDONIA TEL. CO.	20,106	20,173	22,688	22,886
150092	2	EDWARDS TELEPHONE CO. INC.	2,674	2,957	3,210	3,618
150093	2	EMPIRE TELEPHONE CORP - NEW YORK	15,088	17,027	18,036	20,046
150095	2	THE FISHERS ISLAND TEL. CO.	2,593	2,629	2,897	2,871
150097	2	GERMANTOWN TEL. CO., INC.	5,336	5,708	6,478	6,947
150099	2	HANCOCK TEL. CONY	3,599	3,934	4,486	4,583
150100	2	FRONTIER COMM. OF NY, INC.	188,994	209,056	216,392	233,662
150104 150105	2 2	MARGARETVILLE TEL. CO. INC. MIDDLEBURGH TELEPHONE CO.	5,898 9,553	6,695 10,069	6,871 11,293	7,746 12,221
150105	2	ALLTEL NEW YORK INC FULTON	9,333 95,148	105,968	110,069	110,962
150107	2	NEWPORT TEL. CO.,INC.	4,613	5,422	5,588	6,232
150108	2	NICHOLVILLE TEL. CO. INC.	3,901	4,212	4,393	5,435
150109	2	ALLTEL NEW YORK INC JAMESTOWN	110,089	118,110	122,021	126,785
150110	2	OGDEN TELEPHONE COMPANY - NY	36,309	33,853	33,853	33,853
150111	2	ONEIDA COUNTY RURAL TEL. CO.	5,718	6,404	7,092	7,930
150112	A	ONTARIO TEL CO	7,910	8,896	11,019	11,946
150113	2 2	ALLTEL NY INC RED JACKET	6,244 960	7,058	7,297	7,077
150114 150116	2	ORISKANY FALLS TEL. CORP. PATTERSONVILLE TEL CO- NEW YORK	2,953	1,147 3,268	1,220 3,455	1,244 3,710
150118	2	PORT BYRON TEL. CO.	5,229	5,542	6,097	5,985
150121	1	FRONTIER CORP.	1,178,886	1,212,142	1,248,879	1,283,355
150122	2	FRONTIER COMM. OF SENECA GORHAM, INC.	15,948	17,030	18,183	20,176
150125	A	STATE TEL CO	13,485	15,579	16,088	16,424
150128	2	FRONTIER COMM. OF SYLVAN LAKE, INC.	50,452	50,665	53,530	57,443
150129	2	TOWNSHIP TEL. CO., INC.	6,933	7,621	7,062	8,466
150131	2	TRUMANSBURG HOME TEL. CO.	11,806	13,069	13,880	15,945
150133 150135	2 2	VERNON TEL. CO., INC. WARWICK VALLEY TEL. CONY	5,291 51,532	5,343 57,129	5,893 64,398	5,723 71,525
154532	1	CITIZENS TELECOMM. CO. OF NY-NY	481,562	528,537	569,607	608,200
154533	1	CITIZENS TELECOMM. CO. OF NY-RED HOOK	37,216	39,485	41,050	43,733
154534	1	CITIZENS TELECOMM. CO. OF NY-WEST. CNTY	45,247	46,162	50,469	53,669
155130	1	NEW YORK TEL.	31,124,408	32,362,732	33,058,342	34,506,577
TOTAL		NORTH CAROLINA	11,395,859	12,702,934	13,699,070	14,670,720
230468	2	ATLANTIC TEL. MEMB. CORP.	63,353	73,558	80,504	94,939
230469	2	BARNARDSVILLE TEL. CO.	2,549	2,482	3,580	3,984
230470	1	CAROLINA TEL. & TEL. CO.	2,603,319	2,892,522	3,047,359	3,323,072
230471	2	CENTRAL TEL. CO NORTH CAROLINA	461,859	493,195	535,856	597,240
230473	2	CITIZENS TEL. CONC	46,084	50,039	52,767	55,380
230474	2	THE CONCORD TEL. CO.	187,577	212,273	228,848	265,470
230476	2	ALLTEL CAROLINA INC NORTH	476,459	532,717	589,272	671,963

CACODE	TVDE	BY STUDY AREA (IN THOUSANDS)	1005	1006	1007	1009
SACODE	TYPE	NAME	1995	1996	1997	1998
230478	Α	ELLERBE TEL CO	3,274	3,409	5,129	5,563
230479	1	GTE SOUTH INC NORTH CAROLINA	627,152	688,137	753,463	696,586
230483	2	LEXCOM TELEPHONE COMPANY	59,435	59,833	64,984	74,294
230485	A	MEBTEL, INC.	16,793	19,853	23,571	27,219
230491	A	NORTH STATE TEL CO	238,152	260,798	270,912	296,572
230494	A	PINEVILLE TEL CO	4,700	5,645	6,037	6,392
230495	A	RANDOLPH TEL CO	7,634	8,351	9,158	9,434
230496	Α	RANDOLPH MEMBERSHIP	10,755	11,418	13,640	15,102
230497	Α	PIEDMONT MEMBERSHIP	3,804	5,057	5,605	6,741
230498	2	SALUDA MOUNTAIN TEL. CO.	4,065	4,376	4,503	7,175
230500	Α	SERVICE TEL CO	2,565	2,510	4,258	10,528
230501	A	SKYLINE MEMBERSHIP	61,819	68,451	71,691	75,954
230502	2	STAR TEL. MEMB. CORP.	24,462	29,143	31,627	35,953
230503	A	SURRY MEMBERSHIP	19,022	21,167	24,595	26,395
230505 230509	A 1	TRI COUNTY TEL MEMBR CONTEL OF NC, INC. DBA GTE NC	4,116	4,569 311,086	5,213 336,472	5,699 322,441
230510	2	WILKES TEL. MEMB. CORP.	273,654 11,670	13,655	14,828	17,918
230510	A	YADKIN VALLEY TEL	39,438	43,272	47,183	52,015
235193	1	SOUTHERN BELL-NC	6,142,148	6,885,416	7,468,015	7,966,692
233173	•	SOUTHLING BEEF NO	0,1 12,1 10	0,000,110	7,100,013	7,500,052
TOTAL		NORTH DAKOTA	1,103,695	1,230,046	1,278,254	1,305,491
381447	2	CONTEL OF ND, INC., DBA GTE ND	29,608	47,939	64,617	65,295
381509	Α	WOLVERTON TEL CO	719	770	946	835
381601	Α	ABSARAKA COOP TEL CO	97	105	100	103
381604	2	BEK COMMUNICATIONS COOPERATIVE	8,331	13,596	15,887	13,531
381607	2	CONSOLIDATED TELEPHONE COOPERATIVE	11,914	21,271	29,283	34,119
381610	2	DAKOTA CENTRAL RURAL TEL COOP ASSN	5,766	10,711	16,046	18,494
381611	A	DICKEY RURAL COOP	7,123	14,671	19,962	19,943
381614 381615	A A	POLAR COMM., INC. GRIGGS COUNTY TEL CO	734 4,315	2,912 5,324	4,377 5,898	4,221 5,304
381616	2	INTER-COMMUNITY TELEPHONE COMPANY	3,450	6,129	11,380	10,442
381617	2	MIDSTATE TELEPHONE COMPANY	6,061	6,742	5,764	4,338
381622	Ā	MOORE & LIBERTY TEL	2,395	3,002	3,231	2,689
381623	A	NOONAN FARMERS TEL	446	487	636	1,042
381625	A	NORTHWEST COMM COOP	8,294	13,757	17,954	21,375
381630	2	POLAR COMMUNICATIONS MUTUAL AID CORP	22,236	25,606	29,069	25,472
381631	Ā	RED RIVER RURAL TEL	5,137	7,364	10,742	10,061
381632	2	RESERVATION TELEPHONE COOPERATIVE	13,056	17,327	21,875	20,824
381634	2	SOURIS RIVER TELECOMMUNICATIONS COOPERATIVE	35,420	45,243	44,710	43,864
381636	Α	UNITED TEL MUTUAL	11,023	16,880	23,965	34,960
381637	2	WEST RIVER MUTUAL AID TELEPHONE CORP	27,144	37,582	47,210	49,915
381638	Α	MIDSTATE COMM.	113	2,129	4,585	4,210
382247	Α	NEMONT TEL COOP - ND	1,160	1,033	865	814
383303	Α	SRT COMMUNICATIONS	79,618	83,736	85,406	92,868
385144	1	NORTHWESTERN BELL-NORTH DAKOTA	819,538	845,730	813,744	820,771
TOTAL		NORTHERN MARIANA ISLANDS	24,446	25,396	25,436	57,982
653700	1	MICRONESIAN TELECOMMUNICATIONS CORPORATION	24,446	25,396	25,436	57,982
TOTAL		OHIO	14,435,988	15,419,825	16,303,046	16,782,279
300585	A	ARCADIA TEL CO	1,203	1,232	1,436	1,601
300586	A	THE ARTHUR MUTUAL	2,474	2,694	2,880	3,010
300588	A	AYERSVILLE TEL CO	2,122	2,243	2,252	2,648
300589 300590	A A	BASCOM MUTUAL TEL CO BENTON RIDGE TEL CO	910 2,233	1,026 2,215	915 2,166	938 2,427
300591	A	BUCKLAND MUTUAL TEL	1,290	1,351	1,426	1,631
300594	A	THE CHAMPAIGN TEL CO	22,969	24,948	19,091	17,583
300597	2	CHILLICOTHE TEL. CO.	57,791	72,066	73,780	55,014
300598	2	MCCLURE TEL. CO.	1,424	1,582	1,607	2,008
300604	Α	COLUMBUS GROVE TEL	2,437	2,680	3,002	3,571
300606	Α	CONNEAUT TEL CO	16,387	16,509	15,828	15,816
300607	2	CONTINENTAL TEL. CO. OF OHIO	3,645	3,940	3,990	3,999
300609	A	DOYLESTOWN TEL CO	6,669	7,712	7,907	9,449
200.512		OHIO (CONT.)	707	7.50	720	1.000
300612	2	THE FARMERS MUTUAL TEL CO - OKOLONA, OH	707	750	728	1,090
300613	2	LITTLE MIAMI COMM. CORP.	5,094	4,956	5,094	5,323
300614 300615	A	FORT JENNINGS TEL CO GTE NORTH INC OHIO	1,044	1,273	1,245	1,587 2,229,051
300618	1 A	GERMANTOWN INDEPEND	1,672,336 6,486	1,816,834 6,681	1,974,172 7,262	2,229,051 8,049
300619	A	GLANDORF TEL CO	961	995	1,127	1,592
300625	A	KALIDA TEL CO	1,976	2,144	2,482	2,392
300630	2	CENTRAL TELEPHONE COMPANY OF OHIO	160,365	175,444	173,544	169,182
300633	Ā	MIDDLE POINT HOME	1,163	1,424	1,589	1,851
300634	A	MINFORD TEL CO	4,410	4,897	5,136	5,860
300639	A	THE NEW KNOXVILLE	3,247	3,452	3,340	3,654
300644	2	THE NOVA TEL. CO.	1,871	2,325	1,664	3,339
300645	Α	OAKWOOD TEL CO	1,980	1,943	2,045	2,066

SACODE	TYPE	NAME	(SANDS) 1995	5	1996	1997	1998
300649	A	ORWELL TEL CO	1	2,494	13,007	12,858	14,547
300650	A	OTTOVILLE MUTUAL		1,925	2,139	2,161	2,167
300651	A	PATTERSONVILLE TEL		451	488	673	668
300654	A	RIDGEVILLE TEL CO		1,522	1,655	1,666	1,813
300656	A	SHERWOOD MUTUAL TEL		2,210	2,326	2,517	2,903
300658	2	SYCAMORE TEL. CO.		2,947	3,131	3,389	4,370
300659	A	TELEPHONE SERVICE		8,022	19,471	22,388	26,133
300661	1	UNITED TEL. CO. OF OHIO	1,08	30,705	1,198,273	1,231,634	1,351,954
300662 300663	A A	VANLUE TEL CO VAUGHNSVILLE TEL CO		1,253 558	1,658 585	1,599 659	1,648 727
300664	A	WABASH MUTUAL TEL CO		1,272	1,307	1,329	1,643
300665	2	ALLTEL OHIO INC - WESTERN OHIO	2.5	51,257	280,551	288,675	309,705
300666	2	WESTERN RESERVE TEL. CO.		30,320	489,404	495,823	526,064
300682	2	C, C & S TELCO, INC OHIO		1,589	1,625	1,847	2,029
305062	1	CINCINNATI BELL-OHIO		86,177	2,200,656	2,355,054	1,958,691
305150	1	OHIO BELL TEL CO	8,61	0,092	9,040,232	9,565,065	10,022,485
TOTAL 431704	Α.	OKLAHOMA		14,936	5,097,030	5,497,432	5,796,805
431704	A 2	LAVACA TEL CO-OK KANOKLA TELEPHONE ASSN.INC OK		3,580 3,459	2,941 4,293	3,544 4,506	3,933 4,663
431831	2	SOUTH CENTRAL TEL. ASSN., INCOK		883	1,023	1,049	1,359
431965	2	ALLTEL OKLAHOMA, INC.	3	32,762	36,649	37,505	36,629
431966	2	ATLAS TELEPHONE CO.		4,840	5,348	5,960	7,128
431968	Ā	BEGGS TEL CO		2,743	3,057	3,314	3,077
431969	2	BIXBY TELEPHONE CO.	1	5,732	17,258	18,564	21,910
431974	2	CANADIAN VALLEY TELEPHONE CO.		2,316	2,492	2,875	2,483
431976	2	CARNEGIE TELEPHONE CO.INC.		2,172	2,927	3,462	3,743
431977	2	CENTRAL OKLAHOMA TELEPHONE CO.		4,432	4,996	4,943	5,042
431979	2 2	CHEROKEE TELEPHONE CO.		15,531 25,145	18,761	18,434 28,533	18,255
431980 431981	2	CHICKASAW TELEPHONE CO. CHOUTEAU TELEPHONE CO.		7,385	26,895 6,530	28,333 7,581	30,690 7,398
431984	2	OKLAHOMA COMMUNICATION SYSTEMS INC.		7,565 80.593	33,243	35,268	36,404
431985	2	CROSS TELEPHONE CO.		7,704	19,271	20,729	21,575
431988	2	DOBSON TELEPHONE CO.		1,530	12,481	11,641	12,407
431994	2	GRAND TELEPHONE CO. INC.		7,586	6,215	6,941	7,180
431995	2	HINTON TELEPHONE CO.		6,200	8,067	8,432	8,847
432006	2	MCLOUD TELEPHONE CO.		2,829	14,493	16,155	21,396
432008	A	MEDICINE PARK TEL CO		2,223	2,024	1,958	2,331
432010	2	MID-AMERICA TEL.,INC.	,	3,147	3,979	3,918	3,712
432011 432013	2 2	OKLAHOMA ALLTEL, INC. OKLAHOMA TELEPHONE & TELEGRAPH INC.	4	17,726 3,811	53,662 4,591	55,357 5,138	55,452 4,606
432013	2	OKLAHOMA VESTERN TELEPHONE CO.		7,442	9,652	9,507	8,836
432014	2	PANHANDLE TELEPHONE COOPERATIVE INC.		55,241	71,890	72,740	81,072
432017	2	PINE TELEPHONE CO INC- OK		6,422	17,217	20,402	23,935
432018	2	PIONEER TEL. COOP. INC.	11	0,696	123,328	132,182	130,313
432020	2	POTTAWATOMIE TELEPHONE CO.		2,913	4,176	4,407	4,355
432022	2	SALINA-SPAVINAW TEL. CO.,INC.		3,198	14,698	15,378	18,361
432023	A	SHIDLER TEL CO		1,501	1,494	1,606	1,564
432025	2	SOUTHWEST OKLAHOMA TEL. CO.		2,012	2,285	2,167	2,446
432029 432030	2 2	TERRAL TEL. CO. TOTAH TELEPHONE CO. INC.		1,245 4,352	1,255 5,025	1,294 5,888	1,004 7,919
432030	2	VALLIANT TELEPHONE COMPANY		5,989	5,375	5,637	6,707
432032	2	WYANDOTTE TELEPHONE COMPANY		2,471	2,615	2,768	2,955
432080	1	GTE SOUTHWEST INC OKLAHOMA	28	30,788	306,872	336,087	375,697
432141	A	SANTA ROSA TEL COOP		2,285	2,252	2,460	2,277
435215	1	SOUTHWESTERN BELL-OKLAHOMA	4,06	54,051	4,237,700	4,579,101	4,809,143
TOTAL		OREGON OREGON	5,76	55,224	6,468,835	6,481,775	6,958,054
532226	2	MIDVALE TEL. EXCH. INC OR		681	738	963	981
532359	2	BEAVER CREEK COOPERATIVE TEL. CO.	10	9,649	10,338	9,919	11,539
532361	2	CENTURYTEL OF EASTERN OREGON		34,946	193,840	191,760	196,875
532362 532363	2 2	CANBY TELEPHONE ASSOCIATION CLEAR CREEK MUTUAL TELEPHONE CO.		21,270 8,237	24,829 8,918	24,589 9,258	27,117 10,152
532364	2	COLTON TELEPHONE COMPANY		3,119	3,182	3,162	3,520
532369	2	EAGLE TELEPHONE SYSTEM INC.		1,061	1,264	1,510	1,264
532371	2	CASCADE UTILITIES INC.		23,198	21,652	21,573	24,763
532373	Α	GERVAIS TELEPHONE CO		2,528	2,916	2,734	2,889
532375	2	ROOME TELECOMMUNICATIONS INC.		2,782	3,159	3,527	3,355
532376	2	HELIX TELEPHONE COMPANY		647	735	742	852
532377	2	HOME TELEPHONE COMPANY		1,390	1,573	1,872	1,694
532378	2	TRANS-CASCADES TELEPHONE COMPANY MOLALLA TELEPHONE COMPANY		333	379 14 142	422	537
532383 532384	2 2	MOLALLA TELEPHONE COMPANY MONITOR COOPERATIVE TELEPHONE CO	j	1,3369 1,336	14,142 1,431	13,890 1,695	16,132 1,748
532384	2	MONROE TELEPHONE COMPANY		1,536	1,431	1,695 1,694	1,748 1,575
532386	A	MT. ANGEL TEL CO.		4,077	3,986	4,499	4,737
532387	2	NEHALEM TELEPHONE AND TELEGRAPH		5,554	5,239	5,663	5,900
532388	2	NORTH STATE TELEPHONE COMPANY - OR		1,552	1,683	1,782	2,082

SACODE	TVDE	BY STUDY AREA (IN THOUSANDS)	1005	1006	1007	1009
SACODE	TYPE	NAME	1995	1996	1997	1998
532389	2	OREGON TELEPHONE CORPORATION	5,002	5,579	5,800	6,259
532390	2	OREGON-IDAHO UTILITIES, INC.	3,228	3,327	4,014	3,881
532390	A	PEOPLES TEL CO OR	3,247	3,554	3,838	3,322
532392	2	PINE TELEPHONE SYSTEM INC OR	2,577	2,468	2,185	2,825
532393	2	PIONEER TELEPHONE COOPERATIVE	33,684	37,835	37,483	41,227
532396	Ā	ST PAUL COOP ASSN	1,078	1,723	1,282	1,354
532397	2	SCIO MUTUAL TEL. ASSOCIATION	4,467	4,778	4,720	5,222
532399	Ā	STAYTON COOP TEL CO	14,717	16,064	16,465	16,989
532400	2	UNITED TELEPHONE CO OF THE NW - OR	170,251	176,709	183,499	197,800
532404	2	ASOTIN TELEPHONE COMPANY - OREGON	429	488	410	429
532416	1	GTE NORTHWEST INC OREGON	1,329,261	1,465,598	1,580,824	1,584,966
532456	2	MALHEUR HOME TELEPHONE COMPANY	53,513	57,918	57,838	58,181
533401	2	CITIZENS TELECOMMUNICATIONS COMPANY OF OREGON	21,082	42,911	44,359	44,958
535163	1	PACIFIC NORTHWEST BELL-OREGON	3,885,432	4,348,144	4,237,803	4,672,930
			, ,			
TOTAL		PENNSYLVANIA	18,785,800	20,467,722	21,065,892	21,692,308
170145	A	THE BENTLEYVILLE TEL	6,176	7,278	8,015	8,649
170149	2	BREEZEWOOD TELEPHONE COMPANY	13,464	14,024	14,742	15,302
170151	Α	BUFFALO VALLEY TEL	54,156	56,358	55,230	54,104
170152	2	CANTON TELEPHONE COMPANY	7,653	8,045	8,267	8,750
170156	A	CITIZENS - KECKSBURG	7,500	8,781	9,432	9,663
170161	Α	COMMONWEALTH TEL ENT	464,290	480,483	497,749	527,343
170162	Α	THE CONESTOGA TEL	77,667	86,560	105,311	117,108
170165	Α	DENVER & EPHRATA	98,450	104,484	111,901	126,734
170168	2	ENTERPRISE TELEPHONE COMPANY	57,220	60,413	64,584	67,934
170169	1	GTE NORTH INC PENNSYLVANIA	1,108,217	1,187,305	1,312,871	1,263,894
170170	1	CONTEL OF PA, INC. DBA GTE PA	134,368	144,695	151,123	150,302
170171	Α	HICKORY TEL CO	1,814	2,797	2,927	2,929
170175	Α	IRONTON TEL CO	8,004	8,209	10,507	12,758
170176	2	ALLTEL PENNSYLVANIA INC.	439,915	473,958	494,472	504,588
170177	2	LACKAWAXEN TEL. CO.	10,408	12,093	11,546	10,619
170178	2	FRONTIER COMMLAKEWOOD, INC.	2,509	2,667	2,878	3,162
170179	Α	LAUREL HIGHLAND TEL	10,093	7,876	8,114	8,289
170183	2	MAHANOY & MAHANTONGO TEL. CO.	5,541	5,994	5,817	6,018
170185	A	MARIANNA - SCENERY	5,226	5,527	5,936	6,957
170189	2	ARMSTRONG TEL. COPA	4,198	4,339	4,120	4,137
170191	A	NORTH EASTERN PA TEL	29,309	34,806	31,086	34,831
170192	2	NORTH PENN TEL. CO.	16,305	16,180	18,071	19,370
170193	A	NORTH PITTSBURGH TEL	180,634	193,408	211,032	217,587
170194	2	FRONTIER COMMOSWAYO RIVER, INC.	4,680	6,033	6,150	6,480
170195	A	ARMSTRONG TEL NORTH	1,266	1,291	1,279	1,398
170196	A	PALMERTON TEL CO	26,526	28,636	31,368	35,186
170197	A	PENNSYLVANIA TEL CO	2,006	1,689	1,939	2,157
170200	A	PYMATUNING IND TEL	6,265	6,358	6,491	6,407
170201	1	GTE NORTH, INC PA	102,681	112,199	107,806	107,784
170204 170206	A	SOUTH CANAAN TEL CO	6,169	5,981	8,625	9,167
170200	2 1	SUGAR VALLEY TEL. CO. UNITED TEL. CO. OF PA	2,074 741,653	2,034 814,880	2,035 857,774	2,237 906,118
170209	A	VENUS TEL CORP	2,948	3,279	3,215	3,463
170210	A	YUKON - WALTZ TEL CO	2,928	2,630	2,635	2,648
170277	A	WEST SIDE TEL CO-PA	75	88	94	133
170277	71	PENNSYLVANIA (CONT.)	13	- 00	7-7	133
175000	1	BELL OF PENNSYLVANIA	15,143,411	16,556,345	16,890,750	17,428,103
TOTAL		PUERTO RICO	1,661,942	1,815,850	1,961,777	2,154,952
633200	1	PUERTO RICO COMMUNICATION AUTHORITY	194,224	218,281	246,442	270,449
633201	1	PUERTO RICO TEL. CO.	1,467,718	1,597,569	1,715,336	1,884,503
TOTAL		RHODE ISLAND	2,019,095	2,151,932	2,254,975	2,383,904
585114	1	NEW ENGLAND TELRI	2,019,095	2,151,932	2,254,975	2,383,904
TOTAL		SOUTH CAROLINA	5,889,708	6,445,101	6,975,519	7,495,555
240479	1	GTE SOUTH INC SOUTH CAROLINA	547,224	591,695	627,885	637,838
240506	2	UNITED TEL. CO. OF THE CAROLINAS	252,148	267,620	293,081	311,629
240512	2	BLUFFTON TEL. CO., INC.	17,829	23,726	27,553	41,482
240515	A	CHESNEE TEL CO	8,839	9,842	11,121	11,203
240516	A	CHESTER TEL CO - SC	44,141 105,720	46,305	45,841	50,064
240517 240520	2	ALLTEL SOUTH CAROLINA INC.	105,720 128,724	116,599	132,400	153,226
240520	2 2	FARMERS TEL COOP INC - SC FORT MILL TEL. CO.	51,793	144,024 60,462	169,071 69,023	167,012 77,802
240521	2	HARGRAY TEL. CO. INC.	173,681	190,689	202,545	205,909
240524	A	HEATH SPRINGS TEL CO	2,290	2,805	3,149	3,259
240524	1	CONTEL OF SC, INC. DBA GTE SC	68,359	75,204	79,252	69,965
240527	2	HOME TEL. CO., INCSC	40,469	44,433	47,254	50,400
240528	2	HORRY TEL. COOP. INC.	184,071	205,637	228,218	252,875
240531	2	LANCASTER TEL. CO.	36,524	41,718	47,201	54,052
240532	Ā	LOCKHART TEL CO INC	1,156	1,250	1,292	1,062
			-,100	-,===	-,	-,002

SACODE	TVDE	BY STUDY AREA (IN THOUSANDS)	1005	1996	1007	1998
SACODE	TIPE	NAME	1995	1996	1997	1998
240533	2	MCCLELLANVILLE TEL. CO. INC.	3,988	4,135	4,457	4,461
240535	Α	NORWAY TEL CO	1,444	1,500	1,555	1,715
240536	A	PALMETTO RURAL COOP	30,957	33,509	32,931	38,070
240538	A	PIEDMONT RURAL COOP	21,123	22,800	25,568	29,974
240539	2	PBT TELECOM, INC.	17,731	22,828	26,502	31,682
240541	A	RIDGEWAY TEL CO	3,688	4,574	4,847	5,297
240542	2	ROCK HILL TEL. CO.	122,706	139,681	150,408	170,530
240544 240546	A A	ST STEPHEN TEL CO SANDHILL TEL COOP	11,430 31,404	11,907 33,454	12,677 35,961	16,117 37,087
240550	A	WEST CAROLINA RURAL	23,017	25,507	27,679	26,862
240551	2	WILLISTON TEL. CO.	9,785	10,404	11,230	11,899
245194	1	SOUTHERN BELL-SC	3,949,465	4,312,793	4,656,818	5,034,084
TOTAL		SOUTH DAKOTA	1,308,145	1,457,721	1,334,496	1,486,306
391640	A	ARMOUR INDEPENDENT	1,703	3,132	5,691	4,344
391642	A	BALTIC TELECOM COOP.	4,065	4,239	6,293	7,466
391647	2	CHEYENNE RIVER SIOUX TRIBAL TEL AUTH	6,869	7,898	8,623	9,557
391649	A	BERESFORD MUNICIPAL	4,074	3,930	3,510	3,496
391650	Α	CITY OF BROOKINGS	45,346	49,932	50,056	45,756
391652	2	DAKOTA COOP TELECOMMUNICATIONS CO INC	13,971	15,424	17,568	16,843
391653 391654	A	CITY OF FAITH MUNIC INTERSTATE TELECOMM.	1,099 16,279	1,413 24,548	1,268 36,435	1,336 35,822
391657	A A	SPLITROCK TELECOM	10,279	24,348 14,754	19,394	33,822 18,715
391659	2	GOLDEN WEST TELECOMM. COOP, INC.	36,775	45,499	39,252	42,921
391660	Ā	MT RUSHMORE TEL	1,316	8,008	19,409	22,088
391661	Α	HANSON COUNTY TEL CO	1,920	2,985	4,795	4,238
391664	A	JAMES VALLEY COOP	6,379	8,120	11,593	10,528
391666	2	JEFFERSON TELEPHONE COMPANY - SD	3,014	3,224	3,538	3,081
391667	2	KADOKA TELEPHONE COMPANY	1,821	2,058	2,519	1,646
391668	2	KENNEBEC TELEPHONE COMPANY	944	1,901	2,571	2,465
391669	A	MCCOOK COOP TEL CO	1,669	1,726	1,740	1,703
391670 391671	A A	MIDSTATE TEL COMPANY MOBRIDGE TELCOMM	7,242	9,137 4,269	12,648 9,462	12,697 10,173
391674	A	ROBERTS COUNTY COOP	1,441	3,156	6,344	5,061
391676	2	SANBORN TEL. COOP.	6,372	10,609	14,628	16,913
391677	Ā	SIOUX VALLEY TEL. CO	11,652	12,452	14,598	15,805
391679	2	STOCKHOLM-STRANDBURG TEL. CO.	564	1,927	2,554	2,048
391680	2	SULLY BUTTES TELEPHONE COOP. INC.	11,080	21,242	30,980	30,896
391682	A	TRI-COUNTY TELCOM	1,190	1,480	1,643	1,571
391684	A	UNION TEL CO.	3,354	4,218	4,323	4,236
391685	2	VALLEY TELECOMM. COOP. ASSN.,INC.	5,503	7,600	10,166	9,795
391686 391688	A A	VIVIAN TELEPHONE CO WESTERN TEL CO.	60,031 2,409	85,095 2,838	46,897 2,921	51,160 2,488
391689	2	WESTERN TEL CO. WEST RIVER COOPERATIVE TEL. CO.	4,790	10,200	15,015	16,043
395145	1	NORTHWESTERN BELL-SOUTH DAKOTA	1,033,266	1,084,707	928,061	1,075,415
TOTAL		TENNESSEE	8,511,914	9,192,728	9,898,101	10,291,183
290280	2	ARDMORE TEL. CO., INC.	21,424	21,398	23,239	23,650
290552	2	ADAMSVILLE TELEPHONE COMPANY INC.	17,272	19,707	19,528	20,973
290553	A	BEN LOMAND RURAL	51,891	57,624	61,458	64,241
290554 290557	A 2	BLEDSOE TEL COOP CENTURY TEL. OF CLAIBORNE, INC.	17,319 17,142	19,348 19,815	19,713 18,323	20,064 21,234
290559	Ā	CONCORD TEL EXCHANGE	72,281	80,073	90,641	99,709
290561	A	CROCKETT TEL CO	7,451	8,845	10,102	10.116
290562	2	DEKALB TEL. COOP, INC.	31,461	36,785	37,765	40,832
290565	Α	HIGHLAND TEL COOP-TN	34,829	39,733	45,391	39,803
290567	1	UNITED INTER-MOUNTAIN TEL. COTN	573,656	637,637	640,306	667,209
290570	A	LORETTO TEL CO	10,919	12,540	12,735	13,212
290571	2	MILLINGTON TEL. CO., INC.	77,589	80,773	76,534	67,252
290573 290574	2 A	NORTH CENTRAL TEL COOP, INC. CENTURYTEL-OOLTEWAH	28,395 27,229	30,924 28,752	35,958 32,064	34,569 33,940
290575	2	TENNESSEE TEL. CO.	133,770	141,699	163,633	176,268
290576	Ā	PEOPLES TEL CO	8,444	9,500	11,313	12,013
290578	2	TELLICO TEL. CO., INC.	14,534	15,669	16,926	17,193
290579	2	TWIN LAKES TEL. COOP. CORP.	63,637	69,762	76,599	74,513
290580	2	CITIZENS TELECOM OF THE VOLUNTEER STATE, LLC	9,363	43,314	47,382	73,819
290581	A	UTC OF TN	27,478	24,366	23,389	28,622
290583	A	WEST TENNESSEE TEL	7,014	8,553	9,464	9,088
290584	A	YORKVILLE TEL COOP CITIZENS LITH ITIES DRA CITIZENS OF TENNI	2,714	3,580	4,711	5,426
294336 295185	1 1	CITIZENS UTILITIES DBA CITIZENS OF TENN SOUTH CENTRAL BELL-TENNESSEE	178,010 7,078,092	191,883 7,590,449	219,581 8,201,347	223,248 8,514,189
		550 III CENTRAL DELLE TENTRESCEE				
TOTAL		TEXAS	24,446,363	27,024,914	29,830,786	31,283,930
440425	2	CAMERON TELEPHONE COMPANY - TEXAS	1,665	1,772	2,222	2,502
442038	A	BLOSSOM TEL CO	1,574	1,771	2,000	2,139
442039 442040	2 2	BIG BEND TELEPHONE COMPANY INC. BRAZORIA TEL. CO.	10,241 8,142	11,369 7,917	12,316 8,824	11,514 9,836
442040	2	BRAZOS TELEPHONE COOPERATIVE INC.	2,592	9,106	9,396	9,836 9,066
112071	-	The state of the s	2,372	>,100	7,370	>,000

		BY STUDY AREA (IN THOUSANDS)				
SACODE	TYPE	NAME	1995	1996	1997	1998
442043	A	NORTH TEXAS TEL. CO.	1,305	1,386	1,192	1,436
			,	,	,	
442046	2	CAP ROCK TELEPHONE COMPANY INC.	4,733	7,910	9,845	11,555
442052	2	CENTRAL TEXAS TELEPHONE CO-OP. INC.	4,122	6,039	9,233	9,037
442057	2	COLEMAN COUNTY TELEPHONE CO-OP. INC.	2,207	2,283	2,933	3,329
442059	2	COLORADO VALLEY TELEPHONE CO-OP. INC.	6,976	7,398	10,324	12,374
442060	2	COMANCHE COUNTY TEL COMPANY INC.	7,720	7,422	9,160	10,004
442061	2	COMMUNITY TELEPHONE COMPANY, INC.	2,059	2,556	2,732	2,929
442065	2	CUMBY TELEPHONE COOPERATIVE INC.	1,405	1,542	1,222	1,393
442066	2	DELL TELEPHONE CO-OP. INC TX	1,973	1,408	1,989	1,793
442068	2	EASTEX TELEPHONE COOPERATIVE INC.	42,705	43,452	47,572	54,643
442069	2	ELECTRA TELEPHONE COMPANY, INC.	3,467	4,882	4,302	4,522
442070	2	ETEX TELEPHONE COOPERATIVE INC.	19,469	23,534	23,334	27,233
442071	2	FIVE AREA TELEPHONE CO-OP. INC.	5,696	14,998	16,939	16,020
442072	2	FORT BEND TELEPHONE COMPANY	64,306	64,014	67,527	75,560
442073	2	BORDER TO BORDER COMMUNICATIONS	35	98	109	106
442076	2	GANADO TELEPHONE COMPANY INC.	1,600	2,785	4,014	4,813
442080	1	GTE SOUTHWEST INC TEXAS	3,535,916	3,820,638	4,242,479	4,111,314
442083	2	GUADALUPE VALLEY TEL CO-OP. INC.	48,533	57,661	65,298	82,374
442084	2	UNITED TELEPHONE CO. OF TEXAS INC.	201,724	219,134	243,592	278,923
442086	2	HILL COUNTRY TELEPHONE CO-OP. INC.	21,838	24,148	27,192	29,263
442090	2	ALENCO COMMUNICATIONS, INC.	1,118	2,137	3,064	3,561
442091	2	ETS TELEPHONE COMPANY, INC.	0	20	234	1,233
442093	2	INDUSTRY TELEPHONE COMPANY	3,460	3,146	3,717	3,876
442097	2	KERRVILLE TELEPHONE COMPANY	36,161	41,197	43,251	46,985
442101	2	CENTURY TELEPHONE OF LAKE DALLAS, INC.	16,845	20,950	23,476	29,736
442103	2	LA WARD TELEPHONE EXCHANGE INC.	1,751	2,107	2,242	2,596
442104						,
	2	LAKE LIVINGSTON TEL. CO.	1,508	1,606	2,199	2,126
442105	2	LIPAN TELEPHONE COMPANY	1,747	1,944	1,951	2,151
442107	Α	LIVINGSTON TEL CO	10,307	10,936	15,097	16,641
442109	2	LUFKIN-CONROE TELEPHONE EXCHANGE, INC.	173,117	200,400	238,063	274,422
442112	2	MID-PLAINS RURAL TEL. CO-OP. INC.	4,867	4,995	5,400	5,806
	2					
442114		CENTRAL TELEPHONE COMPANY OF TEXAS	557,165	595,309	639,177	721,845
442116	2	MUENSTER TELEPHONE CORP. OF TEXAS	3,583	3,675	4,711	5,891
442117	2	CENTURY TELEPHONE OF PORT ARANSAS, INC.	9,851	9,809	10,606	10,703
442130	2	PEOPLES TELEPHONE COOPERATIVE - TX	18,809	29,163	24,031	27,714
442131	2	POKA-LAMBRO TELEPHONE COOPERATIVE, INC.	6,392	8,030	8,447	7,971
			,			
442134	2	RIVIERA TELEPHONE COMPANY INC.	2,560	2,222	2,348	3,025
442135	2	SOUTHWEST TEXAS TELEPHONE COMPANY	5,484	5,813	6,716	7,960
442140	2	CENTURY TELEPHONE OF SAN MARCOS, INC.	66,099	69,904	72,830	87,559
		TEXAS (CONT.)				
442141	2	SANTA ROSA TEL. COOP.,INC.	2,558	3,421	4,024	4,233
			,	8,095	9,041	9,622
442143	7	SOUTH DIAINS TEL COOD INC				
442143	2	SOUTH PLAINS TEL. COOP.,INC.	7,468			
442147	2	SUGAR LAND TEL. CO.	147,849	165,624	178,919	186,641
442147	2	SUGAR LAND TEL. CO.	147,849	165,624	178,919	186,641
442147 442150 442151	2 2 2	SUGAR LAND TEL. CO. TATUM TEL. CO. TAYLOR TEL. CO-OP.,INC.	147,849 2,554 11,533	165,624 3,211 10,249	178,919 3,505 10,964	186,641 2,398 12,238
442147 442150 442151 442153	2 2 2 2	SUGAR LAND TEL. CO. TATUM TEL. CO. TAYLOR TEL. CO-OP.,INC. TEXAS-ALLTEL, INC.	147,849 2,554 11,533 41,146	165,624 3,211 10,249 49,054	178,919 3,505 10,964 59,739	186,641 2,398 12,238 58,242
442147 442150 442151 442153 442154	2 2 2 2 1	SUGAR LAND TEL. CO. TATUM TEL. CO. TAYLOR TEL. CO-OP.,INC. TEXAS-ALLTEL, INC. CONTEL OF TEXAS, INC.	147,849 2,554 11,533 41,146 368,693	165,624 3,211 10,249 49,054 394,023	178,919 3,505 10,964 59,739 396,554	186,641 2,398 12,238 58,242 369,802
442147 442150 442151 442153 442154 442159	2 2 2 2 1 2	SUGAR LAND TEL. CO. TATUM TEL. CO. TAYLOR TEL. CO-OP.,INC. TEXAS-ALLTEL, INC. CONTEL OF TEXAS, INC. VALLEY TELEPHONE CO-OP. INC TX	147,849 2,554 11,533 41,146 368,693 7,597	165,624 3,211 10,249 49,054 394,023 10,219	178,919 3,505 10,964 59,739 396,554 11,229	186,641 2,398 12,238 58,242 369,802 13,271
442147 442150 442151 442153 442154 442159 442166	2 2 2 2 1 2 2	SUGAR LAND TEL. CO. TATUM TEL. CO. TAYLOR TEL. CO-OP.,INC. TEXAS-ALLTEL, INC. CONTEL OF TEXAS, INC. VALLEY TELEPHONE CO-OP. INC TX WEST TEXAS RURAL TEL. CO-OP. INC.	147,849 2,554 11,533 41,146 368,693 7,597 5,103	165,624 3,211 10,249 49,054 394,023 10,219 5,286	178,919 3,505 10,964 59,739 396,554 11,229 5,473	186,641 2,398 12,238 58,242 369,802 13,271 5,596
442147 442150 442151 442153 442154 442159	2 2 2 2 1 2	SUGAR LAND TEL. CO. TATUM TEL. CO. TAYLOR TEL. CO-OP.,INC. TEXAS-ALLTEL, INC. CONTEL OF TEXAS, INC. VALLEY TELEPHONE CO-OP. INC TX	147,849 2,554 11,533 41,146 368,693 7,597	165,624 3,211 10,249 49,054 394,023 10,219	178,919 3,505 10,964 59,739 396,554 11,229	186,641 2,398 12,238 58,242 369,802 13,271
442147 442150 442151 442153 442154 442159 442166 442168	2 2 2 2 1 2 2 2 2	SUGAR LAND TEL. CO. TATUM TEL. CO. TAYLOR TEL. CO-OP.,INC. TEXAS-ALLTEL, INC. CONTEL OF TEXAS, INC. VALLEY TELEPHONE CO-OP. INC TX WEST TEXAS RURAL TEL. CO-OP. INC. WES-TEX TELEPHONE CO-OP.	147,849 2,554 11,533 41,146 368,693 7,597 5,103 4,674	165,624 3,211 10,249 49,054 394,023 10,219 5,286 5,023	178,919 3,505 10,964 59,739 396,554 11,229 5,473 5,211	186,641 2,398 12,238 58,242 369,802 13,271 5,596 5,218
442147 442150 442151 442153 442154 442159 442166 442168 442170	2 2 2 2 1 2 2 2 2 2 2	SUGAR LAND TEL. CO. TATUM TEL. CO. TAYLOR TEL. CO-OP.,INC. TEXAS-ALLTEL, INC. CONTEL OF TEXAS, INC. VALLEY TELEPHONE CO-OP. INC TX WEST TEXAS RURAL TEL. CO-OP. INC. WES-TEX TELEPHONE CO-OP. XIT RURAL TELEPHONE CO-OP. INC.	147,849 2,554 11,533 41,146 368,693 7,597 5,103 4,674 4,516	165,624 3,211 10,249 49,054 394,023 10,219 5,286 5,023 5,194	178,919 3,505 10,964 59,739 396,554 11,229 5,473 5,211 7,107	186,641 2,398 12,238 58,242 369,802 13,271 5,596 5,218 7,030
442147 442150 442151 442153 442154 442159 442166 442168 442170 442262	2 2 2 2 1 2 2 2 2 2 2	SUGAR LAND TEL. CO. TATUM TEL. CO. TAYLOR TEL. CO-OP.,INC. TEXAS-ALLTEL, INC. CONTEL OF TEXAS, INC. VALLEY TELEPHONE CO-OP. INC TX WEST TEXAS RURAL TEL. CO-OP. INC. WES-TEX TELEPHONE CO-OP. XIT RURAL TELEPHONE CO-OP. INC. E.N.M.R. TEL. COOP.,INCTX	147,849 2,554 11,533 41,146 368,693 7,597 5,103 4,674 4,516 2,500	165,624 3,211 10,249 49,054 394,023 10,219 5,286 5,023 5,194 2,692	178,919 3,505 10,964 59,739 396,554 11,229 5,473 5,211 7,107 2,698	186,641 2,398 12,238 58,242 369,802 13,271 5,596 5,218 7,030 2,492
442147 442150 442151 442153 442154 442159 442166 442168 442170	2 2 2 2 1 2 2 2 2 2 2	SUGAR LAND TEL. CO. TATUM TEL. CO. TAYLOR TEL. CO-OP.,INC. TEXAS-ALLTEL, INC. CONTEL OF TEXAS, INC. VALLEY TELEPHONE CO-OP. INC TX WEST TEXAS RURAL TEL. CO-OP. INC. WES-TEX TELEPHONE CO-OP. XIT RURAL TELEPHONE CO-OP. INC.	147,849 2,554 11,533 41,146 368,693 7,597 5,103 4,674 4,516	165,624 3,211 10,249 49,054 394,023 10,219 5,286 5,023 5,194	178,919 3,505 10,964 59,739 396,554 11,229 5,473 5,211 7,107	186,641 2,398 12,238 58,242 369,802 13,271 5,596 5,218 7,030
442147 442150 442151 442153 442154 442159 442166 442168 442170 442262 445216	2 2 2 2 1 2 2 2 2 2 2	SUGAR LAND TEL. CO. TATUM TEL. CO. TAYLOR TEL. CO-OP.,INC. TEXAS-ALLTEL, INC. CONTEL OF TEXAS, INC. VALLEY TELEPHONE CO-OP. INC TX WEST TEXAS RURAL TEL. CO-OP. INC. WES-TEX TELEPHONE CO-OP. XIT RURAL TELEPHONE CO-OP. INC. E.N.M.R. TEL. COOP.,INCTX SOUTHWESTERN BELL-TEXAS	147,849 2,554 11,533 41,146 368,693 7,597 5,103 4,674 4,516 2,500 18,917,346	165,624 3,211 10,249 49,054 394,023 10,219 5,286 5,023 5,194 2,692 21,004,236	178,919 3,505 10,964 59,739 396,554 11,229 5,473 5,211 7,107 2,698 23,203,013	186,641 2,398 12,238 58,242 369,802 13,271 5,596 5,218 7,030 2,492 24,571,670
442147 442150 442151 442153 442154 442159 442166 442168 442170 442262	2 2 2 2 1 2 2 2 2 2 2	SUGAR LAND TEL. CO. TATUM TEL. CO. TAYLOR TEL. CO-OP.,INC. TEXAS-ALLTEL, INC. CONTEL OF TEXAS, INC. VALLEY TELEPHONE CO-OP. INC TX WEST TEXAS RURAL TEL. CO-OP. INC. WES-TEX TELEPHONE CO-OP. XIT RURAL TELEPHONE CO-OP. INC. E.N.M.R. TEL. COOP.,INCTX	147,849 2,554 11,533 41,146 368,693 7,597 5,103 4,674 4,516 2,500	165,624 3,211 10,249 49,054 394,023 10,219 5,286 5,023 5,194 2,692	178,919 3,505 10,964 59,739 396,554 11,229 5,473 5,211 7,107 2,698	186,641 2,398 12,238 58,242 369,802 13,271 5,596 5,218 7,030 2,492
442147 442150 442151 442153 442154 442159 442166 442168 442170 442262 445216	2 2 2 2 1 2 2 2 2 2 2 1	SUGAR LAND TEL. CO. TATUM TEL. CO. TAYLOR TEL. CO-OP.,INC. TEXAS-ALLTEL, INC. CONTEL OF TEXAS, INC. VALLEY TELEPHONE CO-OP. INC TX WEST TEXAS RURAL TEL. CO-OP. INC. WES-TEX TELEPHONE CO-OP. XIT RURAL TELEPHONE CO-OP. INC. E.N.M.R. TEL. COOP.,INCTX SOUTHWESTERN BELL-TEXAS	147,849 2,554 11,533 41,146 368,693 7,597 5,103 4,674 4,516 2,500 18,917,346	165,624 3,211 10,249 49,054 394,023 10,219 5,286 5,023 5,194 2,692 21,004,236	178,919 3,505 10,964 59,739 396,554 11,229 5,473 5,211 7,107 2,698 23,203,013	186,641 2,398 12,238 58,242 369,802 13,271 5,596 5,218 7,030 2,492 24,571,670
442147 442150 442151 442153 442154 442159 442166 442168 442170 442262 445216 TOTAL 502277	2 2 2 2 1 2 2 2 2 2 2 1 1	SUGAR LAND TEL. CO. TATUM TEL. CO. TAYLOR TEL. CO-OP.,INC. TEXAS-ALLTEL, INC. CONTEL OF TEXAS, INC. VALLEY TELEPHONE CO-OP. INC TX WEST TEXAS RURAL TEL. CO-OP. INC. WES-TEX TELEPHONE CO-OP. XIT RURAL TELEPHONE CO-OP. INC. E.N.M.R. TEL. COOP.,INCTX SOUTHWESTERN BELL-TEXAS  UTAH CENTRAL UTAH TEL. INC.	147,849 2,554 11,533 41,146 368,693 7,597 5,103 4,674 4,516 2,500 18,917,346 3,182,015 2,096	165,624 3,211 10,249 49,054 394,023 10,219 5,286 5,023 5,194 2,692 21,004,236 3,587,659 3,775	178,919 3,505 10,964 59,739 396,554 11,229 5,473 5,211 7,107 2,698 23,203,013 3,884,595 4,128	186,641 2,398 12,238 58,242 369,802 13,271 5,596 5,218 7,030 2,492 24,571,670 4,079,602 3,969
442147 442150 442151 442153 442154 442159 442166 442168 442170 442262 445216 TOTAL 502277 502278	2 2 2 2 1 2 2 2 2 2 2 1 1 2 2 2 2 2 2 2	SUGAR LAND TEL. CO. TATUM TEL. CO. TAYLOR TEL. CO-OP.,INC. TEXAS-ALLTEL, INC. CONTEL OF TEXAS, INC. VALLEY TELEPHONE CO-OP. INC TX WEST TEXAS RURAL TEL. CO-OP. INC. WES-TEX TELEPHONE CO-OP. XIT RURAL TELEPHONE CO-OP. INC. E.N.M.R. TEL. COOP.,INCTX SOUTHWESTERN BELL-TEXAS  UTAH CENTRAL UTAH TEL. INC. EMERY COUNTY FARMERS UNION TEL ASSN	147,849 2,554 11,533 41,146 368,693 7,597 5,103 4,674 4,516 2,500 18,917,346 3,182,015 2,096 12,612	165,624 3,211 10,249 49,054 394,023 10,219 5,286 5,023 5,194 2,692 21,004,236 3,587,659 3,775 13,580	178,919 3,505 10,964 59,739 396,554 11,229 5,473 5,211 7,107 2,698 23,203,013 3,884,595 4,128 15,173	186,641 2,398 12,238 58,242 369,802 13,271 5,596 5,218 7,030 2,492 24,571,670 4,079,602 3,969 16,166
442147 442150 442151 442153 442154 442159 442166 442168 442170 442262 445216 TOTAL 502277 502278 502279	2 2 2 2 1 2 2 2 2 2 2 1 1 2 2 2 2 2 2 2	SUGAR LAND TEL. CO. TATUM TEL. CO. TAYLOR TEL. CO-OP.,INC. TEXAS-ALLTEL, INC. CONTEL OF TEXAS, INC. VALLEY TELEPHONE CO-OP. INC TX WEST TEXAS RURAL TEL. CO-OP. INC. WES-TEX TELEPHONE CO-OP. XIT RURAL TELEPHONE CO-OP. INC. E.N.M.R. TEL. COOP.,INCTX SOUTHWESTERN BELL-TEXAS  UTAH CENTRAL UTAH TEL. INC. EMERY COUNTY FARMERS UNION TEL ASSN GUNNISON TEL CO	147,849 2,554 11,533 41,146 368,693 7,597 5,103 4,674 4,516 2,500 18,917,346 3,182,015 2,096 12,612 3,088	165,624 3,211 10,249 49,054 394,023 10,219 5,286 5,023 5,194 2,692 21,004,236 3,587,659 3,775 13,580 3,883	178,919 3,505 10,964 59,739 396,554 11,229 5,473 5,211 7,107 2,698 23,203,013 3,884,595 4,128 15,173 4,316	186,641 2,398 12,238 58,242 369,802 13,271 5,596 5,218 7,030 2,492 24,571,670 4,079,602 3,969 16,166 3,926
442147 442150 442151 442153 442154 442159 442166 442168 442170 442262 445216 TOTAL 502277 502278 502279 502282	2 2 2 2 1 2 2 2 2 2 2 1 1 2 2 2 2 2 1 1 2 2 2 1	SUGAR LAND TEL. CO. TATUM TEL. CO. TAYLOR TEL. CO-OP.,INC. TEXAS-ALLTEL, INC. CONTEL OF TEXAS, INC. VALLEY TELEPHONE CO-OP. INC TX WEST TEXAS RURAL TEL. CO-OP. INC. WES-TEX TELEPHONE CO-OP. XIT RURAL TELEPHONE CO-OP. INC. E.N.M.R. TEL. COOP.,INCTX SOUTHWESTERN BELL-TEXAS  UTAH CENTRAL UTAH TEL. INC. EMERY COUNTY FARMERS UNION TEL ASSN GUNNISON TEL CO MANTI TEL CO	147,849 2,554 11,533 41,146 368,693 7,597 5,103 4,674 4,516 2,500 18,917,346 3,182,015 2,096 12,612 3,088 3,456	165,624 3,211 10,249 49,054 394,023 10,219 5,286 5,023 5,194 2,692 21,004,236 3,587,659 3,775 13,580 3,883 3,750	178,919 3,505 10,964 59,739 396,554 11,229 5,473 5,211 7,107 2,698 23,203,013 3,884,595 4,128 15,173 4,316 4,686	186,641 2,398 12,238 58,242 369,802 13,271 5,596 5,218 7,030 2,492 24,571,670 4,079,602 3,969 16,166 3,926 4,967
442147 442150 442151 442153 442154 442159 442166 442168 442170 442262 445216 TOTAL 502277 502278 502279	2 2 2 2 1 2 2 2 2 2 2 1 1 2 2 2 2 2 2 2	SUGAR LAND TEL. CO. TATUM TEL. CO. TAYLOR TEL. CO-OP.,INC. TEXAS-ALLTEL, INC. CONTEL OF TEXAS, INC. VALLEY TELEPHONE CO-OP. INC TX WEST TEXAS RURAL TEL. CO-OP. INC. WES-TEX TELEPHONE CO-OP. XIT RURAL TELEPHONE CO-OP. INC. E.N.M.R. TEL. COOP.,INCTX SOUTHWESTERN BELL-TEXAS  UTAH CENTRAL UTAH TEL. INC. EMERY COUNTY FARMERS UNION TEL ASSN GUNNISON TEL CO	147,849 2,554 11,533 41,146 368,693 7,597 5,103 4,674 4,516 2,500 18,917,346 3,182,015 2,096 12,612 3,088	165,624 3,211 10,249 49,054 394,023 10,219 5,286 5,023 5,194 2,692 21,004,236 3,587,659 3,775 13,580 3,883	178,919 3,505 10,964 59,739 396,554 11,229 5,473 5,211 7,107 2,698 23,203,013 3,884,595 4,128 15,173 4,316	186,641 2,398 12,238 58,242 369,802 13,271 5,596 5,218 7,030 2,492 24,571,670 4,079,602 3,969 16,166 3,926
442147 442150 442151 442153 442154 442166 442166 442168 442170 442262 445216 TOTAL 502277 502278 502279 502282 502283	2 2 2 2 1 2 2 2 2 2 1 1 2 2 2 2 2 1 2 2 2 2 2 1 1 1 1 1 2 2 2 4 1 1 1 2 2 2 2	SUGAR LAND TEL. CO. TATUM TEL. CO. TAYLOR TEL. CO-OP.,INC. TEXAS-ALLTEL, INC. CONTEL OF TEXAS, INC. VALLEY TELEPHONE CO-OP. INC TX WEST TEXAS RURAL TEL. CO-OP. INC. WES-TEX TELEPHONE CO-OP. XIT RURAL TELEPHONE CO-OP. INC. E.N.M.R. TEL. COOP.,INCTX SOUTHWESTERN BELL-TEXAS  UTAH CENTRAL UTAH TEL. INC. EMERY COUNTY FARMERS UNION TEL ASSN GUNNISON TEL CO MANTI TEL CO SKYLINE TELECOM	147,849 2,554 11,533 41,146 368,693 7,597 5,103 4,674 4,516 2,500 18,917,346 3,182,015 2,096 12,612 3,088 3,456 842	165,624 3,211 10,249 49,054 394,023 10,219 5,286 5,023 5,194 2,692 21,004,236 3,587,659 3,775 13,580 3,883 3,750 2,025	178,919 3,505 10,964 59,739 396,554 11,229 5,473 5,211 7,107 2,698 23,203,013 3,884,595 4,128 15,173 4,316 4,686 3,319	186,641 2,398 12,238 58,242 369,802 13,271 5,596 5,218 7,030 2,492 24,571,670 4,079,602 3,969 16,166 3,926 4,967 3,863
442147 442150 442151 442153 442154 442159 442166 442168 442170 442262 445216 TOTAL 502277 502278 502279 502282 502283 502284	2 2 2 2 1 2 2 2 2 2 1 1 2 2 2 2 2 2 2 1 1 2 2 2 4 A A A A A A A A A A A A A A A A	SUGAR LAND TEL. CO. TATUM TEL. CO. TATUM TEL. CO. TAYLOR TEL. CO-OP.,INC. TEXAS-ALLTEL, INC. CONTEL OF TEXAS, INC. VALLEY TELEPHONE CO-OP. INC TX WEST TEXAS RURAL TEL. CO-OP. INC. WES-TEX TELEPHONE CO-OP. XIT RURAL TELEPHONE CO-OP. INC. E.N.M.R. TEL. COOP.,INCTX SOUTHWESTERN BELL-TEXAS  UTAH  CENTRAL UTAH TEL. INC. EMERY COUNTY FARMERS UNION TEL ASSN GUNNISON TEL CO MANTI TEL CO SKYLINE TELECOM BEEHIVE TELEPHONE CO., INC., UT	147,849 2,554 11,533 41,146 368,693 7,597 5,103 4,674 4,516 2,500 18,917,346 3,182,015 2,096 12,612 3,088 3,456 842 26,062	165,624 3,211 10,249 49,054 394,023 10,219 5,286 5,023 5,194 2,692 21,004,236 3,587,659 3,775 13,580 3,883 3,750 2,025 30,490	178,919 3,505 10,964 59,739 396,554 11,229 5,473 5,211 7,107 2,698 23,203,013 3,884,595 4,128 15,173 4,316 4,686 3,319 21,113	186,641 2,398 12,238 58,242 369,802 13,271 5,596 5,218 7,030 2,492 24,571,670 4,079,602 3,969 16,166 3,926 4,967 3,863 30,616
442147 442150 442151 442153 442154 442159 442166 442168 442170 442262 445216 TOTAL 502277 502278 502279 502282 502283 502284 502286	2 2 2 2 1 2 2 2 2 2 1 1 2 2 2 2 2 2 1 4 A A A A A A A A A A A A A A A A A A A	SUGAR LAND TEL. CO. TATUM TEL. CO. TATUM TEL. CO. TAYLOR TEL. CO-OP.,INC. TEXAS-ALLTEL, INC. CONTEL OF TEXAS, INC. VALLEY TELEPHONE CO-OP. INC TX WEST TEXAS RURAL TEL. CO-OP. INC. WES-TEX TELEPHONE CO-OP. XIT RURAL TELEPHONE CO-OP. INC. E.N.M.R. TEL. COOP.,INCTX SOUTHWESTERN BELL-TEXAS  UTAH  CENTRAL UTAH TEL. INC. EMERY COUNTY FARMERS UNION TEL ASSN GUNNISON TEL CO MANTI TEL CO SKYLINE TELECOM BEEHIVE TELEPHONE CO., INC., UT SOUTH CENTRAL UTAH TEL. ASSN. INC.	147,849 2,554 11,533 41,146 368,693 7,597 5,103 4,674 4,516 2,500 18,917,346 3,182,015 2,096 12,612 3,088 3,456 842 26,062 20,150	165,624 3,211 10,249 49,054 394,023 10,219 5,286 5,023 5,194 2,692 21,004,236 3,587,659 3,775 13,580 3,883 3,750 2,025 30,490 26,310	178,919 3,505 10,964 59,739 396,554 11,229 5,473 5,211 7,107 2,698 23,203,013 3,884,595 4,128 15,173 4,316 4,686 3,319 21,113 42,678	186,641 2,398 12,238 58,242 369,802 13,271 5,596 5,218 7,030 2,492 24,571,670 4,079,602 3,969 16,166 3,926 4,967 3,863 30,616 34,699
442147 442150 442151 442153 442154 442159 442166 442168 442170 442262 445216 TOTAL 502277 502278 502278 502279 502282 502283 502284 502286 502287	2 2 2 2 1 2 2 2 2 2 2 1 1 2 2 2 2 2 2 2	SUGAR LAND TEL. CO. TATUM TEL. CO. TATUM TEL. CO. TAYLOR TEL. CO-OP.,INC. TEXAS-ALLTEL, INC. CONTEL OF TEXAS, INC. VALLEY TELEPHONE CO-OP. INC TX WEST TEXAS RURAL TEL. CO-OP. INC. WES-TEX TELEPHONE CO-OP. XIT RURAL TELEPHONE CO-OP. INC. E.N.M.R. TEL. COOP.,INCTX SOUTHWESTERN BELL-TEXAS  UTAH  CENTRAL UTAH TEL. INC. EMERY COUNTY FARMERS UNION TEL ASSN GUNNISON TEL CO MANTI TEL CO SKYLINE TELECOM BEEHIVE TELEPHONE CO., INC., UT SOUTH CENTRAL UTAH TEL. ASSN. INC. UINTAH BASIN TEL. ASSN. INC.	147,849 2,554 11,533 41,146 368,693 7,597 5,103 4,674 4,516 2,500 18,917,346 3,182,015 2,096 12,612 3,088 3,456 842 26,062 20,150 7,666	165,624 3,211 10,249 49,054 394,023 10,219 5,286 5,023 5,194 2,692 21,004,236 3,587,659 3,775 13,580 3,883 3,750 2,025 30,490 26,310 6,771	178,919 3,505 10,964 59,739 396,554 11,229 5,473 5,211 7,107 2,698 23,203,013 3,884,595 4,128 15,173 4,316 4,686 3,319 21,113 42,678 7,501	186,641 2,398 12,238 58,242 369,802 13,271 5,596 5,218 7,030 2,492 24,571,670 4,079,602 3,969 16,166 3,926 4,967 3,863 30,616 34,699 8,668
442147 442150 442151 442153 442154 442159 442166 442168 442170 442262 445216 TOTAL 502277 502278 502278 502282 502283 502284 502284 502286 502287	2 2 2 1 2 2 2 2 2 2 1 1 2 2 2 2 2 2 2 2	SUGAR LAND TEL. CO. TATUM TEL. CO. TAYLOR TEL. CO-OP, INC. TEXAS-ALLTEL, INC. CONTEL OF TEXAS, INC. VALLEY TELEPHONE CO-OP. INC TX WEST TEXAS RURAL TEL. CO-OP. INC. WES-TEX TELEPHONE CO-OP. INC. WES-TEX TELEPHONE CO-OP. INC. EN.M.R. TEL. COOP, INCTX SOUTHWESTERN BELL-TEXAS  UTAH  CENTRAL UTAH TEL. INC. EMERY COUNTY FARMERS UNION TEL ASSN GUNNISON TEL CO MANTI TEL CO SKYLINE TELECOM BEEHIVE TELEPHONE CO., INC., UT SOUTH CENTRAL UTAH TEL. ASSN. INC. UINTAH BASIN TEL. ASSN. INC. ALL WEST COMMUNICATIONS-UT	147,849 2,554 11,533 41,146 368,693 7,597 5,103 4,674 4,516 2,500 18,917,346 3,182,015 2,096 12,612 3,088 3,456 842 26,062 20,150 7,666 7,282	165,624 3,211 10,249 49,054 394,023 10,219 5,286 5,023 5,194 2,692 21,004,236 3,587,659 3,775 13,580 3,883 3,750 2,025 30,490 26,310 6,771 8,375	178,919 3,505 10,964 59,739 396,554 11,229 5,473 5,211 7,107 2,698 23,203,013  3,884,595 4,128 15,173 4,316 4,686 3,319 21,113 42,678 7,501 8,839	186,641 2,398 12,238 58,242 369,802 13,271 5,596 5,218 7,030 2,492 24,571,670 4,079,602 3,969 16,166 3,926 4,967 3,863 30,616 34,699 8,668 9,339
442147 442150 442151 442153 442154 442159 442166 442168 442170 442262 445216 TOTAL 502277 502278 502278 502279 502282 502283 502284 502286 502287	2 2 2 2 1 2 2 2 2 2 2 1 1 2 2 2 2 2 2 2	SUGAR LAND TEL. CO. TATUM TEL. CO. TAYLOR TEL. CO-OP.,INC. TEXAS-ALLTEL, INC. CONTEL OF TEXAS, INC. VALLEY TELEPHONE CO-OP. INC TX WEST TEXAS RURAL TEL. CO-OP. INC. WES-TEX TELEPHONE CO-OP. INC. WES-TEX TELEPHONE CO-OP. INC. EN.M.R. TEL. COOP.,INCTX SOUTHWESTERN BELL-TEXAS  UTAH CENTRAL UTAH TEL. INC. EMERY COUNTY FARMERS UNION TEL ASSN GUNNISON TEL CO MANTI TEL CO SKYLINE TELEPHONE CO., INC., UT SOUTH CENTRAL UTAH TEL. ASSN. INC. UINTAH BASIN TEL. ASSN. INC. ALL WEST COMMUNICATIONS-UT BEAR LAKE COMMUNICATIONS	147,849 2,554 11,533 41,146 368,693 7,597 5,103 4,674 4,516 2,500 18,917,346 3,182,015 2,096 12,612 3,088 3,456 842 26,062 20,150 7,666	165,624 3,211 10,249 49,054 394,023 10,219 5,286 5,023 5,194 2,692 21,004,236 3,587,659 3,775 13,580 3,883 3,750 2,025 30,490 26,310 6,771	178,919 3,505 10,964 59,739 396,554 11,229 5,473 5,211 7,107 2,698 23,203,013 3,884,595 4,128 15,173 4,316 4,686 3,319 21,113 42,678 7,501	186,641 2,398 12,238 58,242 369,802 13,271 5,596 5,218 7,030 2,492 24,571,670 4,079,602 3,969 16,166 3,926 4,967 3,863 30,616 34,699 8,668
442147 442150 442151 442153 442154 442159 442166 442168 442170 442262 445216 TOTAL 502277 502278 502278 502282 502283 502284 502284 502286 502287	2 2 2 1 2 2 2 2 2 2 1 1 2 2 2 2 2 2 2 2	SUGAR LAND TEL. CO. TATUM TEL. CO. TAYLOR TEL. CO-OP, INC. TEXAS-ALLTEL, INC. CONTEL OF TEXAS, INC. VALLEY TELEPHONE CO-OP. INC TX WEST TEXAS RURAL TEL. CO-OP. INC. WES-TEX TELEPHONE CO-OP. INC. WES-TEX TELEPHONE CO-OP. INC. EN.M.R. TEL. COOP, INCTX SOUTHWESTERN BELL-TEXAS  UTAH  CENTRAL UTAH TEL. INC. EMERY COUNTY FARMERS UNION TEL ASSN GUNNISON TEL CO MANTI TEL CO SKYLINE TELECOM BEEHIVE TELEPHONE CO., INC., UT SOUTH CENTRAL UTAH TEL. ASSN. INC. UINTAH BASIN TEL. ASSN. INC. ALL WEST COMMUNICATIONS-UT	147,849 2,554 11,533 41,146 368,693 7,597 5,103 4,674 4,516 2,500 18,917,346 3,182,015 2,096 12,612 3,088 3,456 842 26,062 20,150 7,666 7,282	165,624 3,211 10,249 49,054 394,023 10,219 5,286 5,023 5,194 2,692 21,004,236 3,587,659 3,775 13,580 3,883 3,750 2,025 30,490 26,310 6,771 8,375	178,919 3,505 10,964 59,739 396,554 11,229 5,473 5,211 7,107 2,698 23,203,013  3,884,595 4,128 15,173 4,316 4,686 3,319 21,113 42,678 7,501 8,839	186,641 2,398 12,238 58,242 369,802 13,271 5,596 5,218 7,030 2,492 24,571,670 4,079,602 3,969 16,166 3,926 4,967 3,863 30,616 34,699 8,668 9,339
442147 442150 442151 442153 442154 442159 442166 442168 442170 442262 445216 TOTAL 502277 502278 502279 502282 502283 502284 502286 502287 502288 503032 504429	2 2 2 1 2 2 2 2 2 1 2 2 2 1 2 2 2 2 2 2	SUGAR LAND TEL. CO. TATUM TEL. CO. TAYLOR TEL. CO-OP.,INC. TEXAS-ALLTEL, INC. CONTEL OF TEXAS, INC. VALLEY TELEPHONE CO-OP. INC TX WEST TEXAS RURAL TEL. CO-OP. INC. WES-TEX TELEPHONE CO-OP. INC. EN.MR. TEL. COOP.,INCTX SOUTHWESTERN BELL-TEXAS  UTAH CENTRAL UTAH TEL. INC. EMERY COUNTY FARMERS UNION TEL ASSN GUNNISON TEL CO MANTI TEL CO SKYLINE TELECOM BEEHIVE TELEPHONE CO., INC., UT SOUTH CENTRAL UTAH TEL. ASSN. INC. UINTAH BASIN TEL. ASSN. INC. ALL WEST COMMUNICATIONS-UT BEAR LAKE COMMUNICATIONS CITIZENS TELECOMMUNICATIONS COMPANY OF UTAH	147,849 2,554 11,533 41,146 368,693 7,597 5,103 4,674 4,516 2,500 18,917,346 3,182,015 2,096 12,612 3,088 3,456 842 26,062 20,150 7,666 7,282 997 65,043	165,624 3,211 10,249 49,054 394,023 10,219 5,286 5,023 5,194 2,692 21,004,236 3,587,659 3,775 13,580 3,883 3,750 2,025 30,490 26,310 6,771 8,375 972 74,701	178,919 3,505 10,964 59,739 396,554 11,229 5,473 5,211 7,107 2,698 23,203,013  3,884,595  4,128 15,173 4,316 4,686 3,319 21,113 42,678 7,501 8,839 1,614 75,104	186,641 2,398 12,238 58,242 369,802 13,271 5,596 5,218 7,030 2,492 24,571,670 4,079,602 3,969 16,166 3,926 4,967 3,863 30,616 34,699 8,668 9,339 1,436 47,102
442147 442150 442151 442153 442154 442159 442166 442168 442170 442262 445216 TOTAL 502277 502278 502279 502282 502283 502284 502286 502287 502288 503032 504429 504449	2 2 2 2 1 2 2 2 2 2 1 2 2 2 2 2 1 1 2	SUGAR LAND TEL. CO. TATUM TEL. CO. TATUM TEL. CO. TAYLOR TEL. CO-OP, INC. TEXAS-ALLTEL, INC. CONTEL OF TEXAS, INC. VALLEY TELEPHONE CO-OP. INC TX WEST TEXAS RURAL TEL. CO-OP. INC. WES-TEX TELEPHONE CO-OP. INC. WES-TEX TELEPHONE CO-OP. INC. EN.M.R. TEL. COOP, INCTX SOUTHWESTERN BELL-TEXAS  UTAH  CENTRAL UTAH TEL. INC. EMERY COUNTY FARMERS UNION TEL ASSN GUNNISON TEL CO MANTI TEL CO SKYLINE TELECOM BEEHIVE TELEPHONE CO., INC., UT SOUTH CENTRAL UTAH TEL. ASSN. INC. UINTAH BASIN TEL. ASSN. INC. ALL WEST COMMUNICATIONS-UT BEAR LAKE COMMUNICATIONS CITIZENS TELECOMMUNICATIONS COMPANY OF UTAH NAVAJO COMMUNICATIONS CO INC-UT	147,849 2,554 11,533 41,146 368,693 7,597 5,103 4,674 4,516 2,500 18,917,346 3,182,015 2,096 12,612 3,088 3,456 842 26,062 20,150 7,666 7,282 997 65,043 454	165,624 3,211 10,249 49,054 394,023 10,219 5,286 5,023 5,194 2,692 21,004,236 3,587,659 3,775 13,580 3,883 3,750 2,025 30,490 26,310 6,771 8,375 972 74,701 2,341	178,919 3,505 10,964 59,739 396,554 11,229 5,473 5,211 7,107 2,698 23,203,013  3,884,595  4,128 15,173 4,316 4,686 3,319 21,113 42,678 7,501 8,839 1,614 75,104 2,020	186,641 2,398 12,238 58,242 369,802 13,271 5,596 5,218 7,030 2,492 24,571,670 4,079,602 3,969 16,166 3,926 4,967 3,863 30,616 34,699 8,668 9,339 1,436 47,102 6,402
442147 442150 442151 442153 442154 442159 442166 442168 442170 442262 445216 TOTAL 502277 502278 502279 502282 502283 502284 502286 502287 502288 503032 504429	2 2 2 1 2 2 2 2 2 1 2 2 2 1 2 2 2 2 2 2	SUGAR LAND TEL. CO. TATUM TEL. CO. TAYLOR TEL. CO-OP.,INC. TEXAS-ALLTEL, INC. CONTEL OF TEXAS, INC. VALLEY TELEPHONE CO-OP. INC TX WEST TEXAS RURAL TEL. CO-OP. INC. WES-TEX TELEPHONE CO-OP. INC. EN.MR. TEL. COOP.,INCTX SOUTHWESTERN BELL-TEXAS  UTAH CENTRAL UTAH TEL. INC. EMERY COUNTY FARMERS UNION TEL ASSN GUNNISON TEL CO MANTI TEL CO SKYLINE TELECOM BEEHIVE TELEPHONE CO., INC., UT SOUTH CENTRAL UTAH TEL. ASSN. INC. UINTAH BASIN TEL. ASSN. INC. ALL WEST COMMUNICATIONS-UT BEAR LAKE COMMUNICATIONS CITIZENS TELECOMMUNICATIONS COMPANY OF UTAH	147,849 2,554 11,533 41,146 368,693 7,597 5,103 4,674 4,516 2,500 18,917,346 3,182,015 2,096 12,612 3,088 3,456 842 26,062 20,150 7,666 7,282 997 65,043	165,624 3,211 10,249 49,054 394,023 10,219 5,286 5,023 5,194 2,692 21,004,236 3,587,659 3,775 13,580 3,883 3,750 2,025 30,490 26,310 6,771 8,375 972 74,701	178,919 3,505 10,964 59,739 396,554 11,229 5,473 5,211 7,107 2,698 23,203,013  3,884,595  4,128 15,173 4,316 4,686 3,319 21,113 42,678 7,501 8,839 1,614 75,104	186,641 2,398 12,238 58,242 369,802 13,271 5,596 5,218 7,030 2,492 24,571,670 4,079,602 3,969 16,166 3,926 4,967 3,863 30,616 34,699 8,668 9,339 1,436 47,102
442147 442150 442151 442153 442154 442159 442166 442168 442170 442262 445216 TOTAL 502277 502278 502279 502282 502283 502284 502286 502287 502288 503032 504429 504449	2 2 2 2 1 2 2 2 2 2 1 2 2 2 2 2 1 1 2	SUGAR LAND TEL. CO. TATUM TEL. CO. TATUM TEL. CO. TAYLOR TEL. CO-OP, INC. TEXAS-ALLTEL, INC. CONTEL OF TEXAS, INC. VALLEY TELEPHONE CO-OP. INC TX WEST TEXAS RURAL TEL. CO-OP. INC. WES-TEX TELEPHONE CO-OP. INC. WES-TEX TELEPHONE CO-OP. INC. EN.M.R. TEL. COOP, INCTX SOUTHWESTERN BELL-TEXAS  UTAH  CENTRAL UTAH TEL. INC. EMERY COUNTY FARMERS UNION TEL ASSN GUNNISON TEL CO MANTI TEL CO SKYLINE TELECOM BEEHIVE TELEPHONE CO., INC., UT SOUTH CENTRAL UTAH TEL. ASSN. INC. UINTAH BASIN TEL. ASSN. INC. ALL WEST COMMUNICATIONS-UT BEAR LAKE COMMUNICATIONS CITIZENS TELECOMMUNICATIONS COMPANY OF UTAH NAVAJO COMMUNICATIONS CO INC-UT	147,849 2,554 11,533 41,146 368,693 7,597 5,103 4,674 4,516 2,500 18,917,346 3,182,015 2,096 12,612 3,088 3,456 842 26,062 20,150 7,666 7,282 997 65,043 454	165,624 3,211 10,249 49,054 394,023 10,219 5,286 5,023 5,194 2,692 21,004,236 3,587,659 3,775 13,580 3,883 3,750 2,025 30,490 26,310 6,771 8,375 972 74,701 2,341	178,919 3,505 10,964 59,739 396,554 11,229 5,473 5,211 7,107 2,698 23,203,013  3,884,595  4,128 15,173 4,316 4,686 3,319 21,113 42,678 7,501 8,839 1,614 75,104 2,020	186,641 2,398 12,238 58,242 369,802 13,271 5,596 5,218 7,030 2,492 24,571,670 4,079,602 3,969 16,166 3,926 4,967 3,863 30,616 34,699 8,668 9,339 1,436 47,102 6,402
442147 442150 442151 442153 442154 442159 442166 442168 442170 442262 445216 TOTAL 502277 502278 502278 502282 502283 502284 502286 502287 502288 503032 504429 504449 505107	2 2 2 2 1 2 2 2 2 2 1 2 2 2 2 2 1 1 2	SUGAR LAND TEL. CO. TATUM TEL. CO. TAYLOR TEL. CO-OP, INC. TEXAS-ALLTEL, INC. CONTEL OF TEXAS, INC. VALLEY TELEPHONE CO-OP. INC TX WEST TEXAS RURAL TEL. CO-OP. INC. WES-TEX TELEPHONE CO-OP. INC. WES-TEX TELEPHONE CO-OP. INC. EN.M.R. TEL. COOP, INCTX SOUTHWESTERN BELL-TEXAS  UTAH  CENTRAL UTAH TEL. INC. EMERY COUNTY FARMERS UNION TEL ASSN GUNNISON TEL CO MANTI TEL CO SKYLINE TELECOM BEEHIVE TELEPHONE CO., INC., UT SOUTH CENTRAL UTAH TEL. ASSN. INC. UINTAH BASIN TEL. ASSN. INC. ALL WEST COMMUNICATIONS-UT BEAR LAKE COMMUNICATIONS CITIZENS TELECOMMUNICATIONS COMPANY OF UTAH NAVAJO COMMUNICATIONS CO INC-UT MOUNTAIN BELL-UTAH	147,849 2,554 11,533 41,146 368,693 7,597 5,103 4,674 4,516 2,500 18,917,346 3,182,015 2,096 12,612 3,088 3,456 842 26,062 20,150 7,666 7,282 997 65,043 454 3,032,267	165,624 3,211 10,249 49,054 394,023 10,219 5,286 5,023 5,194 2,692 21,004,236  3,587,659 3,775 13,580 3,883 3,750 2,025 30,490 26,310 6,771 8,375 972 74,701 2,341 3,410,686	178,919 3,505 10,964 59,739 396,554 11,229 5,473 5,211 7,107 2,698 23,203,013  3,884,595 4,128 15,173 4,316 4,686 3,319 21,113 42,678 7,501 8,839 1,614 75,104 2,020 3,694,104	186,641 2,398 12,238 58,242 369,802 13,271 5,596 5,218 7,030 2,492 24,571,670 4,079,602 3,969 16,166 3,926 4,967 3,863 30,616 34,699 8,668 9,339 1,436 47,102 6,402 3,908,448
442147 442150 442151 442153 442154 442159 442166 442168 442170 442262 445216  TOTAL  502277 502278 502278 502278 502283 502284 502286 502287 502288 503032 504429 504449 505107	2 2 2 2 1 2 2 2 2 2 1 1 2 2 2 2 2 2 2 2	SUGAR LAND TEL. CO. TATUM TEL. CO. TAYLOR TEL. CO-OP, INC. TEXAS-ALLTEL, INC. CONTEL OF TEXAS, INC. VALLEY TELEPHONE CO-OP. INC TX WEST TEXAS RURAL TEL. CO-OP. INC. WES-TEX TELEPHONE CO-OP. INC. WES-TEX TELEPHONE CO-OP. INC. EN.M.R. TEL. COOP, INCTX SOUTHWESTERN BELL-TEXAS  UTAH CENTRAL UTAH TEL. INC. EMERY COUNTY FARMERS UNION TEL ASSN GUNNISON TEL CO MANTI TEL CO SKYLINE TELEPHONE CO., INC., UT SOUTH CENTRAL UTAH TEL. ASSN. INC. UINTAH BASIN TEL. ASSN. INC. ALL WEST COMMUNICATIONS-UT BEAR LAKE COMMUNICATIONS CITIZENS TELECOMMUNICATIONS COMPANY OF UTAH NAVAJO COMMUNICATIONS CO INC-UT MOUNTAIN BELL-UTAH  VERMONT FRANKLIN TEL CO - VT	147,849 2,554 11,533 41,146 368,693 7,597 5,103 4,674 4,516 2,500 18,917,346 3,182,015 2,096 12,612 3,088 3,456 842 26,062 20,150 7,666 7,282 997 65,043 454 3,032,267 1,218,639 1,225	165,624 3,211 10,249 49,054 394,023 10,219 5,286 5,023 5,194 2,692 21,004,236 3,587,659 3,775 13,580 3,883 3,750 2,025 30,490 26,310 6,771 8,375 972 74,701 2,341 3,410,686 1,355,352 1,221	178,919 3,505 10,964 59,739 396,554 11,229 5,473 5,211 7,107 2,698 23,203,013  3,884,595 4,128 15,173 4,316 4,686 3,319 21,113 42,678 7,501 8,839 1,614 75,104 2,020 3,694,104  1,472,800 1,418	186,641 2,398 12,238 58,242 369,802 13,271 5,596 5,218 7,030 2,492 24,571,670 4,079,602 3,969 16,166 3,926 4,967 3,863 30,616 34,699 8,668 9,339 1,436 47,102 6,402 3,908,448 1,545,607 1,417
442147 442150 442151 442153 442154 442166 442168 442160 442262 445216 TOTAL 502277 502278 502279 502282 502283 502284 502284 502286 502287 502288 503032 504429 504449 505107	2 2 2 1 2 2 2 2 2 1 2 2 2 1 2 2 2 2 2 2	SUGAR LAND TEL. CO. TATUM TEL. CO. TATUM TEL. CO. TAYLOR TEL. CO-OP, INC. TEXAS-ALLTEL, INC. CONTEL OF TEXAS, INC. VALLEY TELEPHONE CO-OP. INC TX WEST TEXAS RURAL TEL. CO-OP. INC. WEST TEXAS RURAL TEL. CO-OP. INC. WESTEX TELEPHONE CO-OP. XIT RURAL TELEPHONE CO-OP. INC. EN.M.R. TEL. COOP, INCTX SOUTHWESTERN BELL-TEXAS  UTAH CENTRAL UTAH TEL. INC. EMERY COUNTY FARMERS UNION TEL ASSN GUNNISON TEL CO MANTI TEL COO SKYLINE TELECOM BEEHIVE TELEPHONE CO., INC., UT SOUTH CENTRAL UTAH TEL. ASSN. INC. UINTAH BASIN TEL. ASSN. INC. ALL WEST COMMUNICATIONS-UT BEAR LAKE COMMUNICATIONS CITIZENS TELECOMMUNICATIONS CITIZENS TELECOMMUNICATIONS COMPANY OF UTAH NAVAJO COMMUNICATIONS CO INC-UT MOUNTAIN BELL-UTAH  VERMONT FRANKLIN TEL CO - VT LUDLOW TEL. CO.	147,849 2,554 11,533 41,146 368,693 7,597 5,103 4,674 4,516 2,500 18,917,346 3,182,015 2,096 12,612 3,088 3,456 842 26,062 20,150 7,666 7,282 997 65,043 454 3,032,267 1,218,639 1,225 13,803	165,624 3,211 10,249 49,054 394,023 10,219 5,286 5,023 5,194 2,692 21,004,236  3,587,659  3,775 13,580 3,883 3,750 2,025 30,490 26,310 6,771 8,375 972 74,701 2,341 3,410,686  1,355,352 1,221 15,050	178,919 3,505 10,964 59,739 396,554 11,229 5,473 5,211 7,107 2,698 23,203,013  3,884,595  4,128 15,173 4,316 4,686 3,319 21,113 42,678 7,501 8,839 1,614 75,104 2,020 3,694,104  1,472,800 1,418 15,502	186,641 2,398 12,238 58,242 369,802 13,271 5,596 5,218 7,030 2,492 24,571,670 4,079,602 3,969 16,166 3,926 4,967 3,863 30,616 34,699 8,668 9,339 1,436 47,102 6,402 3,908,448 1,545,607 1,417 15,428
442147 442150 442151 442153 442154 442159 442166 442168 442170 442262 445216 TOTAL  502277 502278 502279 502282 502283 502284 502286 502287 502288 503032 504429 504449 505107	2 2 2 2 1 2 2 2 2 2 1 1 2 2 2 2 2 2 2 2	SUGAR LAND TEL. CO. TATUM TEL. CO. TATUM TEL. CO. TAYLOR TEL. CO-OP, INC. TEXAS-ALLTEL, INC. CONTEL OF TEXAS, INC. VALLEY TELEPHONE CO-OP. INC TX WEST TEXAS RURAL TEL. CO-OP. INC. WES-TEX TELEPHONE CO-OP. XIT RURAL TELEPHONE CO-OP. INC. E.N.M.R. TEL. COOP, INCTX SOUTHWESTERN BELL-TEXAS  UTAH  CENTRAL UTAH TEL. INC. EMERY COUNTY FARMERS UNION TEL ASSN GUNNISON TEL CO MANTI TEL CO SKYLINE TELECOM BEEHIVE TELEPHONE CO., INC., UT SOUTH CENTRAL UTAH TEL. ASSN. INC. UINTAH BASIN TEL. ASSN. INC. ALL WEST COMMUNICATIONS-UT BEAR LAKE COMMUNICATIONS CITIZENS TELECOMMUNICATIONS CITIZENS TELECOMMUNICATIONS COMPANY OF UTAH NAVAJO COMMUNICATIONS CO INC-UT MOUNTAIN BELL-UTAH  VERMONT FRANKLIN TEL CO - VT LUDLOW TEL. CO. NORTHFIELD TEL. CO.	147,849 2,554 11,533 41,146 368,693 7,597 5,103 4,674 4,516 2,500 18,917,346 3,182,015 2,096 12,612 3,088 3,456 842 26,062 20,150 7,666 7,282 997 65,043 454 3,032,267 1,218,639 1,225 13,803 12,442	165,624 3,211 10,249 49,054 394,023 10,219 5,286 5,023 5,194 2,692 21,004,236  3,587,659  3,775 13,580 3,883 3,750 2,025 30,490 26,310 6,771 8,375 972 74,701 2,341 3,410,686  1,355,352 1,221 15,050 12,799	178,919 3,505 10,964 59,739 396,554 11,229 5,473 5,211 7,107 2,698 23,203,013  3,884,595  4,128 15,173 4,316 4,686 3,319 21,113 42,678 7,501 8,839 1,614 75,104 2,020 3,694,104  1,472,800 1,418 15,502 12,969	186,641 2,398 12,238 58,242 369,802 13,271 5,596 5,218 7,030 2,492 24,571,670 4,079,602 3,969 16,166 3,926 4,967 3,863 30,616 34,699 8,668 9,339 1,436 47,102 6,402 3,908,448 1,545,607 1,417 15,428 13,482
442147 442150 442151 442153 442154 442159 442166 442168 442170 442262 445216  TOTAL 502277 502278 502278 502282 502283 502284 502286 502287 502288 503032 504429 504449 505107  TOTAL 140053 140058 140061 140062	2 2 2 2 1 2 2 2 2 2 1 2 2 2 2 2 2 2 2 1 2 2 2 2 2 1 2 2 2 2 2 1 1 2 2 2 2 2 2 1	SUGAR LAND TEL. CO. TATUM TEL. CO. TAYLOR TEL. CO-OP,INC. TEXAS-ALLTEL, INC. CONTEL OF TEXAS, INC. VALLEY TELEPHONE CO-OP. INC TX WEST TEXAS RURAL TEL. CO-OP. INC. WES-TEX TELEPHONE CO-OP. XIT RURAL TELEPHONE CO-OP. XIT RURAL TELEPHONE CO-OP. SUTHWESTERN BELL-TEXAS  UTAH  CENTRAL UTAH TEL. INC. EMERY COUNTY FARMERS UNION TEL ASSN GUNNISON TEL CO MANTI TEL CO SKYLINE TELECOM BEEHIVE TELEPHONE CO., INC., UT SOUTH CENTRAL UTAH TEL. ASSN. INC. UINTAH BASIN TEL. ASSN. INC. ALL WEST COMMUNICATIONS-UT BEAR LAKE COMMUNICATIONS COMPANY OF UTAH NAVAJO COMMUNICATIONS CO INC-UT MOUNTAIN BELL-UTAH  VERMONT FRANKLIN TEL CO - VT LUDLOW TEL. CO. PERKINSVILLE TEL. CO.	147,849 2,554 11,533 41,146 368,693 7,597 5,103 4,674 4,516 2,500 18,917,346 3,182,015 2,096 12,612 3,088 3,456 842 26,062 20,150 7,666 7,282 997 65,043 454 3,032,267 1,218,639 1,225 13,803 12,442 3,671	165,624 3,211 10,249 49,054 394,023 10,219 5,286 5,023 5,194 2,692 21,004,236  3,587,659 3,775 13,580 3,883 3,750 2,025 30,490 26,310 6,771 8,375 972 74,701 2,341 3,410,686  1,355,352 1,221 15,050 12,799 3,438	178,919 3,505 10,964 59,739 396,554 11,229 5,473 5,211 7,107 2,698 23,203,013  3,884,595 4,128 15,173 4,316 4,686 3,319 21,113 42,678 7,501 8,839 1,614 75,104 2,020 3,694,104  1,472,800 1,418 15,502 12,969 3,419	186,641 2,398 12,238 58,242 369,802 13,271 5,596 5,218 7,030 2,492 24,571,670  4,079,602 3,969 16,166 3,926 4,967 3,863 30,616 34,699 8,668 9,339 1,436 47,102 6,402 3,908,448  1,545,607 1,417 15,428 13,482 3,744
442147 442150 442151 442153 442154 442159 442166 442168 442170 442262 445216  TOTAL 502277 502278 502278 502278 502282 502283 502284 502286 502287 502288 503032 504429 504449 505107  TOTAL 140053 140058 140061 140062 140064	2 2 2 2 1 2 2 2 2 2 1 1 2 2 2 2 2 2 2 2	SUGAR LAND TEL. CO. TATUM TEL. CO. TAYLOR TEL. CO-OP, INC. TEXAS-ALLTEL, INC. CONTEL OF TEXAS, INC. VALLEY TELEPHONE CO-OP. INC TX WEST TEXAS RURAL TEL. CO-OP. INC. WES-TEX TELEPHONE CO-OP. INC. WES-TEX TELEPHONE CO-OP. INC. EN.M.R. TEL. COOP, INCTX SOUTHWESTERN BELL-TEXAS  UTAH  CENTRAL UTAH TEL. INC. EMERY COUNTY FARMERS UNION TEL ASSN GUNNISON TEL CO MANTI TEL CO SKYLINE TELECOM BEEHIVE TELEPHONE CO., INC., UT SOUTH CENTRAL UTAH TEL. ASSN. INC. UINTAH BASIN TEL. ASSN. INC. ALL WEST COMMUNICATIONS-UT BEAR LAKE COMMUNICATIONS CITIZENS TELECOMMUNICATIONS COMPANY OF UTAH NAVAJO COMMUNICATIONS CO INC-UT MOUNTAIN BELL-UTAH  VERMONT FRANKLIN TEL CO - VT LUDLOW TEL. CO. PERKINSVILLE TEL. CO. SHOREHAM TEL CO INC.	147,849 2,554 11,533 41,146 368,693 7,597 5,103 4,674 4,516 2,500 18,917,346 3,182,015 2,096 12,612 3,088 3,456 842 26,062 20,150 7,666 7,282 997 65,043 4,545 3,032,267 1,218,639 1,225 13,803 12,442 3,671 10,193	165,624 3,211 10,249 49,054 394,023 10,219 5,286 5,023 5,194 2,692 21,004,236  3,587,659 3,775 13,580 3,883 3,750 2,025 30,490 26,310 6,771 8,375 972 74,701 2,341 3,410,686  1,355,352 1,221 15,050 12,799 3,438 10,842	178,919 3,505 10,964 59,739 396,554 11,229 5,473 5,211 7,107 2,698 23,203,013  3,884,595 4,128 15,173 4,316 4,686 3,319 21,113 42,678 7,501 8,839 1,614 75,104 2,020 3,694,104  1,472,800 1,418 15,502 12,969 3,419 11,548	186,641 2,398 12,238 58,242 369,802 13,271 5,596 5,218 7,030 2,492 24,571,670  4,079,602 3,969 16,166 3,926 4,967 3,863 30,616 34,699 8,668 9,339 1,436 47,102 6,402 3,908,448  1,545,607 1,417 15,428 13,482 3,744 11,579
442147 442150 442151 442153 442154 442159 442166 442168 442170 442262 445216  TOTAL 502277 502278 502278 502282 502283 502284 502286 502287 502288 503032 504429 504449 505107  TOTAL 140053 140058 140061 140062	2 2 2 2 1 2 2 2 2 2 1 2 2 2 2 2 2 2 2 1 2 2 2 2 2 1 2 2 2 2 2 1 1 2 2 2 2 2 2 1	SUGAR LAND TEL. CO. TATUM TEL. CO. TAYLOR TEL. CO-OP,INC. TEXAS-ALLTEL, INC. CONTEL OF TEXAS, INC. VALLEY TELEPHONE CO-OP. INC TX WEST TEXAS RURAL TEL. CO-OP. INC. WES-TEX TELEPHONE CO-OP. XIT RURAL TELEPHONE CO-OP. XIT RURAL TELEPHONE CO-OP. SUTHWESTERN BELL-TEXAS  UTAH  CENTRAL UTAH TEL. INC. EMERY COUNTY FARMERS UNION TEL ASSN GUNNISON TEL CO MANTI TEL CO SKYLINE TELECOM BEEHIVE TELEPHONE CO., INC., UT SOUTH CENTRAL UTAH TEL. ASSN. INC. UINTAH BASIN TEL. ASSN. INC. ALL WEST COMMUNICATIONS-UT BEAR LAKE COMMUNICATIONS COMPANY OF UTAH NAVAJO COMMUNICATIONS CO INC-UT MOUNTAIN BELL-UTAH  VERMONT FRANKLIN TEL CO - VT LUDLOW TEL. CO. PERKINSVILLE TEL. CO.	147,849 2,554 11,533 41,146 368,693 7,597 5,103 4,674 4,516 2,500 18,917,346 3,182,015 2,096 12,612 3,088 3,456 842 26,062 20,150 7,666 7,282 997 65,043 454 3,032,267 1,218,639 1,225 13,803 12,442 3,671	165,624 3,211 10,249 49,054 394,023 10,219 5,286 5,023 5,194 2,692 21,004,236  3,587,659 3,775 13,580 3,883 3,750 2,025 30,490 26,310 6,771 8,375 972 74,701 2,341 3,410,686  1,355,352 1,221 15,050 12,799 3,438	178,919 3,505 10,964 59,739 396,554 11,229 5,473 5,211 7,107 2,698 23,203,013  3,884,595 4,128 15,173 4,316 4,686 3,319 21,113 42,678 7,501 8,839 1,614 75,104 2,020 3,694,104  1,472,800 1,418 15,502 12,969 3,419	186,641 2,398 12,238 58,242 369,802 13,271 5,596 5,218 7,030 2,492 24,571,670  4,079,602 3,969 16,166 3,926 4,967 3,863 30,616 34,699 8,668 9,339 1,436 47,102 6,402 3,908,448  1,545,607 1,417 15,428 13,482 3,744
442147 442150 442151 442153 442154 442159 442166 442168 442170 442262 445216  TOTAL 502277 502278 502278 502278 502282 502283 502284 502286 502287 502288 503032 504429 504449 505107  TOTAL 140053 140058 140061 140062 140064	2 2 2 2 1 2 2 2 1 1 2 2 2 2 2 1 1 2	SUGAR LAND TEL. CO. TATUM TEL. CO. TAYLOR TEL. CO-OP, INC. TEXAS-ALLTEL, INC. CONTEL OF TEXAS, INC. VALLEY TELEPHONE CO-OP. INC TX WEST TEXAS RURAL TEL. CO-OP. INC. WES-TEX TELEPHONE CO-OP. INC. WES-TEX TELEPHONE CO-OP. INC. EN.M.R. TEL. COOP, INCTX SOUTHWESTERN BELL-TEXAS  UTAH  CENTRAL UTAH TEL. INC. EMERY COUNTY FARMERS UNION TEL ASSN GUNNISON TEL CO MANTI TEL CO SKYLINE TELECOM BEEHIVE TELEPHONE CO., INC., UT SOUTH CENTRAL UTAH TEL. ASSN. INC. UINTAH BASIN TEL. ASSN. INC. ALL WEST COMMUNICATIONS-UT BEAR LAKE COMMUNICATIONS CITIZENS TELECOMMUNICATIONS COMPANY OF UTAH NAVAJO COMMUNICATIONS CO INC-UT MOUNTAIN BELL-UTAH  VERMONT FRANKLIN TEL CO - VT LUDLOW TEL. CO. PERKINSVILLE TEL. CO. SHOREHAM TEL CO INC.	147,849 2,554 11,533 41,146 368,693 7,597 5,103 4,674 4,516 2,500 18,917,346 3,182,015 2,096 12,612 3,088 3,456 842 26,062 20,150 7,666 7,282 997 65,043 4,545 3,032,267 1,218,639 1,225 13,803 12,442 3,671 10,193	165,624 3,211 10,249 49,054 394,023 10,219 5,286 5,023 5,194 2,692 21,004,236  3,587,659 3,775 13,580 3,883 3,750 2,025 30,490 26,310 6,771 8,375 972 74,701 2,341 3,410,686  1,355,352 1,221 15,050 12,799 3,438 10,842	178,919 3,505 10,964 59,739 396,554 11,229 5,473 5,211 7,107 2,698 23,203,013  3,884,595 4,128 15,173 4,316 4,686 3,319 21,113 42,678 7,501 8,839 1,614 75,104 2,020 3,694,104  1,472,800 1,418 15,502 12,969 3,419 11,548	186,641 2,398 12,238 58,242 369,802 13,271 5,596 5,218 7,030 2,492 24,571,670  4,079,602 3,969 16,166 3,926 4,967 3,863 30,616 34,699 8,668 9,339 1,436 47,102 6,402 3,908,448  1,545,607 1,417 15,428 13,482 3,744 11,579

		BY STUDY AREA (IN THOUSA	ANDS)			
SACODE	TYPE	NAME	1995	1996	1997	1998
Bricobl		TURIE	1773	1770	1,,,,	1770
1.42221	2	MODITHI AND TELEBHONE COMBANIA OF VERMONT	0	0.021	17.001	10.206
143331	2	NORTHLAND TELEPHONE COMPANY OF VERMONT	0	9,031	17,091	18,286
145115	1	NEW ENGLAND TELVT	1,150,115	1,209,162	1,245,898	1,314,094
147332	2	VERMONT TELEPHONE COMPANY, INC.	0	41,726	86,222	83,995
TOTAL		VIRGIN ISLANDS	238,630	262,455	290,344	300,212
643300	2	VIRGIN ISLANDS TELEPHONE CORPORATION	238,630	262,455	290,344	300,212
043300	_	VIRGINISERINDS TEEEI HONE CORTORY	230,030	202,433	270,544	300,212
TOTAL		VIDCINIA	12 201 007	14 202 226	15 225 022	16 671 504
TOTAL		VIRGINIA	13,201,806	14,302,326	15,335,033	16,671,584
190217	2	AMELIA TEL. CORP.	8,343	9,267	9,723	10,330
190219	Α	BUGGS ISLAND COOP	8,134	11,167	10,503	11,108
190220	Α	BURKE'S GARDEN TEL	156	156	205	161
190225	Α	CITIZENS TEL COOP	11,335	12,700	14,225	14,031
190226	A	CLIFTON FORGE WAYNES	71,417	85,463	89,294	93,503
190233	1	CONTEL OF VA, INC. DBA GTE VA	1,466,341	1,604,327	1,764,321	2,090,827
						, ,
190236	A	NORTH RIVER TEL COOP	1,514	1,781	1,687	2,156
190237	Α	HIGHLAND TEL COOP	1,979	2,071	2,132	2,185
190238	Α	MT GROVE-WILLIAMSVIL	2,158	2,695	2,824	3,102
190239	Α	NEW HOPE TEL CO - VA	1,295	1,420	1,652	1,807
190243	Α	PEMBROKE TEL COOP	4,561	5,014	5,509	6,380
190244	Α	PEOPLES MUTUAL TEL	10,155	11,684	13,036	14,584
190248	A	SCOTT COUNTY COOP	14.112	14,163	14,239	15,429
			,			,
190249	2	ROANOKE & BOTETOURT TEL. CO.	26,646	30,835	28,302	23,992
190250	Α	SHENANDOAH TEL CO	49,038	53,348	58,908	66,542
190253	Α	VIRGINIA TEL CO	6,091	6,653	8,966	10,431
190254	2	CENTRAL TEL. CO. OF VA	710,703	702,090	791,021	836,105
190479	1	GTE SOUTH INC VIRGINIA	87,353	96,740	100,836	118,513
190479	1	UNITED INTER-MOUNTAIN TEL. COVA	258,010		249,133	281,337
			,	257,385		,
193029	2	NEW CASTLE TEL. CO.	3,341	3,599	3,793	3,867
195040	1	C & P TEL. CO. OF VA	10,459,123	11,389,768	12,164,725	13,065,194
TOTAL		WASHINGTON	9,502,645	10,342,972	11,042,750	11,418,654
522400	2	UNITED TELEPHONE CO OF THE NW - WA	174,393	189,394	204,007	208,472
522404	2	ASOTIN TELEPHONE COMPANY - WA	3,205	3,509	3,323	3,222
322404		WASHINGTON (CONT.)	3,203	3,307	3,323	3,222
522408	2		327,814	406,575	423,894	442,826
		CENTURYTEL OF WASHINGTON, INC.		,	,	,
522410	2	CENTURYTEL OF COWICHE, INC.	3,229	3,498	4,113	4,948
522412	2	ELLENSBURG TELEPHONE COMPANY	51,417	56,524	60,693	64,426
522416	1	GTE NORTHWEST INC WASHINGTON	1,858,788	2,038,381	2,199,076	2,140,030
522417	2	HAT ISLAND TELEPHONE COMPANY	62	95	102	94
522418	2	PEND OREILLE TELEPHONE COMPANY	0	0	4,385	6,356
522419	2	HOOD CANAL TELEPHONE COMPANY	2,069	2,193	2,273	2,353
522423	2	INLAND TELEPHONE COMPANY - WA	5,627	6,713	7,347	7,298
522426	2	KALAMA TELEPHONE COMPANY	7,916	8,555	9,162	8,231
522427	2	LEWIS RIVER TELEPHONE COMPANY INC.	14,685	16,374	18,379	17,125
522430	Α	MCDANIEL TEL CO	8,075	7,779	8,589	8,267
522431	2	MASHELL TELECOM INC.	5,914	6,186	7,457	8,114
522437	2	PIONEER TELEPHONE COMPANY	2,564	2,527	2,858	2,510
522442	2	ST. JOHN TELEPHONE CO.	1,454	1,630	1,383	1,370
522446	2	TENINO TEL. CO.	6,788	6,839	6,519	6,418
522447	2	TOLEDO TELEPHONE COMPANY INC.	5,771	7,634	8,824	6,631
522449	1	CONTEL NORTHWEST INC. DBA GTE SYSTEMS NW-WA	186,691	206,254	213,412	217,513
522451	2	WESTERN WAHKIAKUM COUNTY TEL COMPANY	3,283	3,480	3,718	3,642
522452	2	WHIDBEY TEL. CO.	30,579	31,346	35,045	35,867
522453	2	YCOM NETWORKS, INC.	23,613	25,477	27,982	29,413
525161	1	PACIFIC NORTHWEST BELL-WASHINGTON	6,778,708	,		
323101	1	1 ACITE NORTHWEST DELL-WASHINGTUN	0,778,708	7,312,006	7,790,209	8,193,528
mom: r		WEGE LUD ON TA		267767	0.000	2 222 :
TOTAL		WEST VIRGINIA	2,600,706	2,855,891	2,906,622	3,022,108
200256	A	ARMSTRONG OF WV	5,432	5,281	5,143	5,522
200257	Α	SPRUCE KNOB SENECA	2,477	2,306	2,429	2,381
200259	2	HARDY TEL. CO.	6,323	7,183	7,376	7,920
200257	2	ARMSTRONG TEL. CO.	8,950	9,473	9,929	9,111
200271	2	CITIZENS MOUNTAIN STATE TEL. CO.	29,704	61,603	59,296	72,760
200277	Α	WEST SIDE TEL-WV	7,701	8,666	6,023	7,009
204338	2	CITIZENS UTILITIES CO. DBA CITIZENS OF W VA	75,844	81,955	85,355	72,165
204339	2	CITIZENS UTILITIES CO. DBA CITIZENS OF W VA	262,276	286,794	289,381	285,307
205050	1	C & P TEL. CO. OF W VA	2,201,999	2,392,630	2,441,690	2,559,934
			, . ,	, ,	, ,	, -,
TOTAL		WISCONSIN	6,864,046	7,342,448	7,717,796	8,124,880
330841	2	CENCOM OF WISCONSIN INC DBA PTI COMMUNICATION	44,704	48,966	48,200	53,971
			,	,	,	
330842	A	AMERY TELCOM, INC.	14,748	15,846	17,079	16,952
330843	Α	AMHERST TEL CO	7,331	7,033	7,055	8,637
330844	2	BADGER TELECOM, INC.	14,981	9,591	9,790	10,790
330846	Α	BALDWIN TELECOM	10,168	11,280	12,191	12,666
330847	A	BELMONT TEL CO	1,614	1,755	1,921	1,913
330848	A	BERGEN TEL CO	611	583	643	613
330848		BLACK EARTH TEL CO	2,120	2,030		
	A		,	,	2,112	2,336
330850	Α	BLOOMER TEL CO	4,975	5,509	6,401	6,745

SACODE	TVDE	BY STUDY AREA (IN THOUSANDS) NAME	1995	1996	1997	1998
SACODE	TIFE	NAME	1993	1990	1997	1990
330851	A	BONDUEL TEL CO	2,521	2,346	2,445	2,341
330855	2	BRUCE TEL. CO., INC.	2,665	2,997	3,109	3,447
330856	A	BURLINGTON B&W	10,734	11,335	13,316	16,059
330857 330859	2 2	CASCO TEL. CO. CENTRAL STATE TEL. CO.	1,216 14,218	1,284 15,089	1,641 15,482	1,850 15,506
330859	2	CHEQUAMEGON TEL. COOP., INC.	17,972	19,305	19,101	20.592
330861	Ā	CHIBARDUN TEL COOP	9,891	11,369	12,757	14,106
330863	A	CITIZENS TEL COOP-WI	3,161	3,546	4,266	4,561
330865	A	CLEAR LAKE TEL CO-WI	3,009	3,205	3,702	4,104
330866	A	COCHRANE COOP TEL CO	2,891	3,030	3,302	3,426
330868 330870	A 2	COON VALLEY FARMERS	2,963 3,883	3,456 4,591	3,707 4,173	4,056 5,344
330870	Å	CRANDON TEL. CO. CUBA CITY EXCHANGE	3,863 4,267	4,518	4,864	4,881
330875	A	DICKEYVILLE TEL CORP	3,697	2,517	2,657	2,688
330877	2	CENTURY TEL. OF FAIRWATER-BRANDON-ALTO, INC.	1,769	1,848	2,485	2,315
330879	A	FARMERS INDEPENDENT	5,732	8,010	8,795	8,646
330880	A	FARMERS TEL CO - WI	11,646	13,289	14,198	14,969
330881 330884	A 2	MID-PLAINS TEL CO CENTURY TELEPHONE OF FORESTVILLE, INC.	89,105 2,808	98,335 3,077	108,471 2,617	117,059 2,968
330886	1	GTE NORTH INC WISCONSIN	934,290	1,022,565	1,079,260	1,149,823
330889	Ā	HAGER TELECOM INC.	5,652	6,092	5,948	5,922
330891	2	HEADWATERS TEL. CO.	6,100	7,317	8,179	10,308
330892	A	HILLSBORO TEL CO	2,658	2,780	3,010	3,304
330895	2	CENTURY TEL. OF WISCONSIN, INC.	150,605	152,072	152,738	169,363
330896 330898	A 2	LAKEFIELD TEL CO CENTURY TEL. OF LARSEN-READFIELD, INC.	2,077 3,155	2,316 3,420	2,560 4,078	2,839 4,626
330899	A	LA VALLE TEL COOP	2,815	2,991	3,091	3,286
330077	71	WISCONSIN (CONT.)	2,013	2,771	3,071	3,200
330900	A	LEMONWEIR VALLEY TEL	6,937	6,789	7,064	7,228
330902	A	LUCK TEL CO	4,670	5,882	5,868	6,088
330905 330908	A 2	MANAWA TEL CO MARQUETTE-ADAMS TEL. COOP. INC.	2,922 6,222	3,232 6,345	3,489 5,677	4,119 6,887
330908	2	MIDWAY TEL. CO.	13,229	13,202	13,313	13,566
330910	2	MILLTOWN MUTUAL TEL. CO.	4,202	5,482	5,411	5,583
330912	2	FRONTIER COMM. OF MONDOVI, INC.	4,543	5,204	5,581	5,742
330913	2	CENTURY TEL. OF MONROE COUNTY, INC.	23,390	26,586	26,992	29,303
330914	A	EASTCOAST TELECOM	8,418	8,774	9,463	9,595
330915 330916	A 2	MOSINEE TEL CO MOUNT HOREB TEL. CO.	9,277 7,790	9,355 8,221	9,774 8,608	9,720 9,220
330917	2	MOUNT VERNON TEL. CO.	18,308	18,596	20,367	24,438
330918	Ā	NELSON TEL COOP	6,917	7,677	8,352	9,025
330920	2	NIAGARA TEL. CO.	11,360	11,616	12,417	12,994
330922	2	CENTURYTEL OF THE MIDWEST-WI/NORTHWEST	145,134	161,706	162,247	189,678
330924	2	CENTURYTEL OF THE MIDWEST-KENDALL, INC.	671	753	874	18,406
330925 330930	A A	BAYLAND TEL CO GRANTLAND TELECOM	2,416 6,267	2,743 6,188	3,187 8,270	3,584 10,197
330931	2	CENTURY TEL. OF SOUTHERN WISCONSIN, INC.	11,062	12,242	16,351	14,827
330934	2	CENTURYTEL OF THE MIDWEST-WI/PLATTEVILLE	21,498	21,869	23,067	22,602
330936	2	INDIANHEAD TEL. CO.	4,079	4,363	4,521	5,079
330937	2	PRICE COUNTY TEL. CO.	10,332	11,040	11,033	11,051
330938		NORTHEAST TEL CO	9,872	10,793	11,912	13,129
330940 330941	2 2	RHINELANDER TEL. CO. RIB LAKE TEL. CO.	25,515 2,191	29,071 2,674	29,558 2,462	36,660 2,647
330941	Ä	RICHLAND-GRANT COOP	4,410	4,914	5,269	5,867
330943	A	RIVERSIDE TELECOM	4,729	5,061	7,093	10,402
330944	A	FRONTIER-ST. CROIX	20,667	22,601	27,737	31,200
330945	A	SCANDINAVIA TEL CO	5,147	4,739	4,688	4,621
330946 330949	A	SHARON TEL CO SIREN TEL CO, INC	3,752 4,281	3,462 5,269	3,660 5,537	4,059
330949	A 2	CENTURY TEL. OF NORTHWEST WISCONSIN, INC.	43,471	49,445	49,219	5,620 56,447
330951	Ā	SOMERSET TEL CO	8,114	8,454	9,148	9,246
330952	2	SOUTHEAST TEL. CO. OF WIS., INC.	17,132	17,606	18,779	21,475
330954	A	STOCKBRIDGE & SHERWD	3,210	3,512	4,989	6,431
330955	A	STATE LONG DISTANCE	22,010	22,723	24,898	26,076
330956 330958	2 2	CENTURY TEL. OF NORTHERN WISCONSIN, INC. TENNEY TEL. CO.	24,946 1,949	26,517 2,361	25,824 2,374	29,507 2,706
330959	2	CENTURYTEL OF MIDWEST-WI/THORP	3,302	3,738	3,873	4,672
330960	Ā	TRI-COUNTY TEL COOP	5,856	6,467	7,806	7,308
330962	A	UNION TEL CO	7,399	7,999	8,563	9,294
330963	2	UTELCO, INC	30,886	32,008	32,750	37,394
330964	2	FRONTIER COMM. OF WISCONSIN, INC.	32,744	37,279	39,380	44,208
330966 330967	A A	VERNON TEL COOP FRONTIER OF VIROQUA	10,966 5,786	12,044 6,505	12,613 7,050	13,662 8,036
330968	A	WAUNAKEE TEL CO	11,411	13,539	20,782	19,182
330970	A	CENTURYTEL-MW-WI	20,416	12,084	13,339	14,684
330971	Α	W. WISCONSIN TELCOM	14,145	15,069	15,933	16,252
330973	2	WITTENBERG TEL. CO.	2,872	3,305	3,493	4,311
330974	2	WOOD COUNTY TEL. CO.	41,979	48,335	51,373	61,044

SACODE	TYPE	NAME	1995	1996	1997	1998
335220	1	WISCONSIN BELL	4,742,492	5,051,716	5,300,428	5,476,797
TOTAL		WYOMING	1,106,569	1,167,037	1,228,629	1,289,761
511595	2	UNITED TELEPHONE CO. OF THE WEST-WY	26,924	29,615	27,256	28,307
512251	2	RANGE TEL. COOPERATIVE INCWY	56,690	56,426	66,236	78,465
512289	2	CHUGWATER TELEPHONE COMPANY	1,053	1,143	1,205	1,216
512290	2	ALL WEST COMMUNICATIONS-WY	1,821	2,018	1,804	1,686
512291	2	DUBOIS TELEPHONE EXCHANGE INC.	8,482	8,675	8,645	8,774
512295	2	SILVER STAR TEL. CO WY	7,770	8,698	9,527	10,146
512296	2	TRI-COUNTY TEL. ASSN. INCWY	20,538	22,776	27,286	27,121
512297	2	UNION TELEPHONE CO.	32,476	29,789	33,430	34,243
512299	2	CENTURYTEL OF WYOMING, INC.	14,778	16,540	17,535	16,732
515108	1	MOUNTAIN BELL-WYOMING	936,036	991,356	1,035,703	1,083,071
		TOTAL TIER 1 COST COMPANIES	402,491,563	436,390,377	463,743,262	483,335,974
		TOTAL TIER 2 COST COMPANIES	23,203,585	25,963,599	28,017,053	29,088,372
		TOTAL COST COMPANIES	425,695,149	462,353,976	491,760,315	512,424,346
		TOTAL AVERAGE SCHEDULE COMPANIES	5,290,338	5,604,513	6,026,037	6,477,680
		TOTAL INDUSTRY	430,985,487	467,958,489	497,786,352	518,902,026

SACODE	TYPE	NAME	BY STUDY AREA (IN THOUSANDS	1995	1996	1997	1998
SACODE	IIIL	IVAIVIL		1773	1770	1771	1770
TOTAL		ALABAMA		41,590,623	45,822,387	52,273,833	59,613,539
250281	2	CONTEL OF THE SOUTH, INC AL		1,249,810	1,305,821	1,442,043	1,630,373
250282	2	BLOUNTSVILLE TEL. CO., INC.		32,834	34,004	66,063	41,582
250284	2	BUTLER TEL. CO., INC.		83,213	92,072	92,796	93,757
250290	2	FARMERS TEL COOP INC - ALABAMA		0	0	0	452,456
250293	1	GTE SOUTH INC ALABAMA		1,872,528	2,020,075	2,185,231	2,476,429
250296	2	GOSHEN TEL. CO.		9,839	10,611	11,160	11,503
250297	2	GROVE HILL TEL. CORP.		27,019	30,845	35,459	36,228
250298	2	GULF TEL. COAL		352,004	383,235	411,652	426,280
250299	2	HAYNEVILLE TEL. CO., INC.		0	51,419	52,544	54,974
250300	2	HOPPER TEL. CO., INC.		28,482	34,115	42,288	52,515
250302	2	ALLTEL ALABAMA		197,444	197,444	276,531	359,485
250304	2	MILLRY TEL. CO., INC.		74,118	75,020	77,244	77,021
250305	2	MON-CRE TEL. COOP. INC.		50,911	52,499	70,171	64,323
250306	2	FRONTIER COMM. OF AL, INC.		165,220	169,516	168,307	175,266
250314	2	PEOPLES TEL. CO.		178,164	189,348	201,873	226,777
250315	2	PINE BELT TEL. CO.		32,839	30,004	23,954	21,649
250316	2	RAGLAND TEL. CO.		13,863	12,212	20,337	19,168
250318	2	FRONTIER COMM. OF THE SOUTH, IN	C.	119,668	123,976	124,718	126,002
255181	1	SOUTH CENTRAL BELL-AL		37,102,668	41,010,172	46,971,464	53,267,750
TOTAL		ALASKA		4,468,284	4,761,741	5,313,598	5,786,894
613000	2	ALASKA COMMUNICATIONS SYSTEM	IS, INC, D/B/A ATU	2,274,578	2,327,680	2,487,289	2,814,668
613001	2	ARCTIC SLOPE TEL. ASSOCIATION CO		10,815	10,640	11,615	12,400
613002	2	BETTLES TELEPHONE CO. INC.		0	55	53	192
613003	2	BRISTOL BAY TELEPHONE COOP. INC.	2.	9,800	10,592	11,533	11,836
613004	2	BUSH-TELL INC.		4,699	5,030	5,598	5,835
613006	2	COPPER VALLEY TEL. COOP. INC.		32,924	35,511	36,679	37,437
613007	2	CORDOVA TELEPHONE COOPERATIV	E. INC.	11,124	11,050	10,730	11,217
613008	2	FAIRBANKS MUNICIPAL UTILITIES S		463,549	572,137	734,890	715,455
613009	2	GTE ALASKA INCORPORATED		121,651	121,651	172,099	172,099
613010	2	GLACIER STATE TELEPHONE COMPA	NY	478,243	535,000	548,696	559,461
613011	2	INTERIOR TELEPHONE COMPANY IN		22,909	23,071	25,158	26,017
613012	2	JUNEAU & DOUGLAS TELEPHONE CO		236,722	251,126	265,123	277,861
613013	2	KETCHIKAN PUBLIC UTILITIES	MIANI	101,113	106,888	107,574	102,501
613015	2	MATANUSKA TELEPHONE ASSOC., IN	IC.	486,294	527,010	661,397	785,009
613016	2	MUKLUK TEL. COMPANY, INC.	ic.	4,417	4,896	5,421	5,435
613018	2	NUSHAGAK TELEPHONE COOPERATI	VE INC	15,445	16,680	17,232	17,356
613019	2	OTZ TELEPHONE COOPERATIVE, INC		17,538	18,600	20,259	21,435
613020	2	SITKA TELEPHONE COMPANY	•	80,252	82,289	82,494	91,084
613022	2	TELEPHONE UTILITIES OF ALASKA		59,708	61,779	65,394	67,842
613023	2	UNITED UTILITIES INC.		35,228	38,641	42,682	49,960
613025	2	YUKON TELEPHONE COMPANY, INC.		1,128	1,222	1,400	1,517
613028	2	SUMMIT TEL & TEL CO OF ALASKA		1,128	1,222	280	276
013028	2	SUMMIT TEL & TEL CO OF ALASKA		146	193	200	270
TOTAL		ARIZONA		34.344.197	38,172,509	44,869,521	49,055,923
452169	2	SAN CARLOS APACHE TELECOMM, U	TH ITV INC	0	0	7,861	7,097
452171	2	ARIZONA TEL. CO.	TILIT I, INC.	5,004	5,447	6,338	6,080
452171	2	CITIZENS UTILITIES RURAL COMPAN	IV INC	515,026	563,454	775,145	372,185
452172	2	PAPAGO TRIBAL UTILITY AUTHORIT		16,475	18,358	22,002	23,582
		SOUTHWESTERN TEL. CO.	1				
452174 452175	2 2	CENTURY TELEPHONE OF SOUTHWE	ST INC A7	8,402 7,844	10,724 7,867	10,678 8,107	11,407 8,816
452175 452176	2	VALLEY TELEPHONE COOPERATIVE		7,844 7,165	10,503	8,107 52,577	56,271
452176 452179	2			11,195	10,503	52,577 11,798	23,578
452179 452191	2	GILA RIVER TELECOMMUNICATIONS ACCIPITER COMMUNICATIONS, INC.	), IIVC.	11,195	11,095	11,798	23,578 381
452191		FORT MOJAVE TELECOMMUNICATIONS, INC.	INC INC				
	2		,	1,681	2,216	3,112	4,431
452226	2	MIDVALE TELEPHONE EXCHANGE, I	NCAKIZUNA	1,320	1,926	2,769 51,352	3,812
452302	1	CONTEL OF CALIFORNIA - ARIZONA	NC	43,963	44,302	51,352	65,771
453334	2	TABLE TOP TELEPHONE COMPANY,		18,703	22,385	22,763	30,553
454426	2	CITIZENS UTILITIES CO. DBA CITIZEI		186,576	172,836	181,478	376,562
454449	1	NAVAJO COMMUNICATIONS CO INC-	AL	59,013	58,689	61,623	43,130
455101	1	MOUNTAIN BELL-ARIZONA		33,461,829	37,242,708	43,651,701	48,022,267
TOTAL		A DIZ A NIC A C		15 016 442	16 540 100	17 245 052	20 152 020
TOTAL	2	ARKANSAS		15,816,443	16,548,189	17,245,053	20,153,029
401691	2	ALLTEL ARKANSAS, INC.		837,419	893,300	905,048	945,397
401692	2	ARKANSAS TELEPHONE COMPANY		55,853	63,929	64,253	61,903
401697	2	CENTRAL ARKANSAS TEL. COOP INC	•	32,211	25,297	24,763	26,794
401698	2	CLEVELAND CTY TEL. CO.	NGAG	26,079	25,524	29,903	31,121
401699	2	DECATUR TELEPHONE CO INC- ARKA	ANSAS	6,687	10,331	8,675	8,942
401702	2	SOUTH ARKANSAS TEL. CO.,INC.	a nuc	38,994	36,623	31,694	32,301
401705	2	CENTURY TELEPHONE OF ARKANSA	S, INC.	144,531	150,838	139,989	144,434
401709	2	MADISON COUNTY TEL. CO. INC.		31,673	31,863	33,270	31,702
401711	2	CENTURY TELEPHONE OF MOUNTAI	N HOME, INC.	182,844	210,095	220,336	228,948
10:-:-		ARKANSAS (CONT.)			,		
401713	2	NORTHERN ARKANSAS TEL. CO.,INC		33,197	41,516	47,390	52,710

		BY STUDY AREA (IN THOU	USANDS)			
SACODE	TYPE	NAME	1995	1996	1997	1998
401720	2	CENTURY TELEPHONE OF REDFIELD, INC.	12,298	12,202	12,768	13,346
401724	2	SOUTHWEST ARKANSAS TEL. COOP. INC.	81,654	75,833	100,353	104,503
401726	2	TRI-COUNTY TEL. CO. INCAR	61,368	66,668	70,101	72,127
401727	2	CENTURY TELEPHONE OF SOUTH ARKANSAS, INC.	8,984	8,983	9,139	9,139
401727	2	WALNUT HILL TELEPHONE COMPANY	43,434	43,075	44,798	45,178
						,
401730	2	CONTEL OF AR, INC. DBA GTE ARKANSAS	811,996	949,327	1,068,271	1,116,349
401733	2	YELCOT TEL. CO.,INC.	28,312	30,385	30,385	43,013
401734	2	YELL COUNTY TELEPHONE COMPANY	42,744	47,937	46,203	41,407
401790	2	CONTEL KS DBA GTE SYSTEMS OF ARKANSAS	186,788	189,449	161,785	150,336
402080	1	GTE SOUTHWEST INC ARKANSAS	820,156	869,815	977,431	1,116,248
403031	2	SCOTT COUNTY TELEPHONE COMPANY	398	244	42	9
405211	1	SOUTHWESTERN BELL-ARKANSAS	12,328,825	12,764,956	13,218,458	15,877,123
TOTAL		CALIFORNIA	233,349,648	249,048,170	269,624,788	288,228,682
542301	2	CALAVERAS TELEPHONE COMPANY	11,832	17,038	21,684	21,031
542302	1	CONTEL OF CALIFORNIA - CALIFORNIA	3,156,705	3,150,972	3,156,462	3,169,263
542308	2	CITIZENS UTILITIES CO. OF CALIF.	799,235	726,269	762,582	1,498,262
542311	2	CAL-ORE TELEPHONE CO.	12,024	13,741	14,335	14,961
542313	2	DUCOR TELEPHONE COMPANY	4,425	4,297	4,793	5,930
542315	2	EVANS TELEPHONE COMPANY	93,895	86,864	88,801	93,154
542318	2	FORESTHILL TELEPHONE COMPANY	11,193	11,767	10,503	12.912
542319	1	GENERAL TEL CO OF CALIFORNIA	40,200,494	41,112,869	44,676,879	49,546,622
542321	2	HAPPY VALLEY TELEPHONE COMPANY	29,563	32,136	36,009	35,852
542322	2	HORNITOS TELEPHONE COMPANY	875	858	1,157	1,195
542323	2	WINTERHAVEN TELEPHONE COMPANY	4,220	4,791	5,232	7,065
542324	2	KERMAN TELEPHONE COMPANY	15,734	70,040	74,245	78,781
542332	2	THE PONDEROSA TELEPHONE COMPANY	42,399	44,642	46,678	49,029
542334	2	ROSEVILLE TELEPHONE COMPANY	1,191,658	1,325,927	1,701,922	1,845,976
542338	2	SIERRA TELEPHONE COMPANY, INC.	122,678	137,293	151,879	156,658
542339	2	THE SISKIYOU TELEPHONE CO.	26,956	29,306	29,877	30,650
542343	2	THE VOLCANO TELEPHONE COMPANY	31,303	31,954	33,000	34,459
542344	1	WEST COAST TEL. CO. OF CALIFORNIA	101,889	118,746	120,650	126,580
542346	2	PINNACLES TELEPHONE COMPANY	443	421	496	478
543402	2	CITIZENS TELECOMMUNICATIONS OF GOLDEN STATE	95,312	97,939	101,741	154,202
544342	2	CITIZENS TELECOMMUNICATIONS CO. OF TUOLUMNE	37,028	37,028	38,702	56,708
545170			187,359,785	201,993,272	,	231,288,915
343170	1	PACIFIC BELL	187,339,783	201,995,272	218,547,164	231,288,913
TOTAL		COLOBADO	24 000 067	27 071 602	12 209 621	40 551 512
TOTAL	2	COLORADO	34,099,067	37,071,602	43,308,634	49,551,512
461835	2	SUNFLOWER TELEPHONE CO.,INC CO	3,091	3,391	3,392	3,235
461835 462181	2	SUNFLOWER TELEPHONE CO.,INC CO BIJOU TEL COOPERATIVE ASSOC. INC	3,091 8,889	3,391 8,876	3,392 10,028	3,235 10,028
461835 462181 462182	2 2	SUNFLOWER TELEPHONE CO.,INC CO BIJOU TEL COOPERATIVE ASSOC. INC BLANCA TELEPHONE CO.	3,091 8,889 4,657	3,391 8,876 5,885	3,392 10,028 6,224	3,235 10,028 7,092
461835 462181 462182 462184	2 2 2	SUNFLOWER TELEPHONE CO.,INC CO BIJOU TEL COOPERATIVE ASSOC. INC BLANCA TELEPHONE CO. DELTA COUNTY TELE-COMM INC.	3,091 8,889 4,657 79,880	3,391 8,876 5,885 83,443	3,392 10,028 6,224 90,189	3,235 10,028 7,092 97,371
461835 462181 462182 462184 462185	2 2 2 2	SUNFLOWER TELEPHONE CO.,INC CO BIJOU TEL COOPERATIVE ASSOC. INC BLANCA TELEPHONE CO. DELTA COUNTY TELE-COMM INC. CENTURYTEL OF EAGLE, INC.	3,091 8,889 4,657 79,880 488,329	3,391 8,876 5,885 83,443 622,543	3,392 10,028 6,224 90,189 659,909	3,235 10,028 7,092 97,371 698,869
461835 462181 462182 462184 462185 462186	2 2 2 2 2	SUNFLOWER TELEPHONE CO.,INC CO BIJOU TEL COOPERATIVE ASSOC. INC BLANCA TELEPHONE CO. DELTA COUNTY TELE-COMM INC.	3,091 8,889 4,657 79,880 488,329 35,613	3,391 8,876 5,885 83,443 622,543 34,470	3,392 10,028 6,224 90,189 659,909 37,432	3,235 10,028 7,092 97,371
461835 462181 462182 462184 462185	2 2 2 2 2 2 2	SUNFLOWER TELEPHONE CO.,INC CO BIJOU TEL COOPERATIVE ASSOC. INC BLANCA TELEPHONE CO. DELTA COUNTY TELE-COMM INC. CENTURYTEL OF EAGLE, INC.	3,091 8,889 4,657 79,880 488,329 35,613 34,736	3,391 8,876 5,885 83,443 622,543 34,470 40,397	3,392 10,028 6,224 90,189 659,909 37,432 50,469	3,235 10,028 7,092 97,371 698,869
461835 462181 462182 462184 462185 462186	2 2 2 2 2	SUNFLOWER TELEPHONE CO.,INC CO BIJOU TEL COOPERATIVE ASSOC. INC BLANCA TELEPHONE CO. DELTA COUNTY TELE-COMM INC. CENTURYTEL OF EAGLE, INC. EASTERN SLOPE RURAL TEL ASSN INC	3,091 8,889 4,657 79,880 488,329 35,613	3,391 8,876 5,885 83,443 622,543 34,470	3,392 10,028 6,224 90,189 659,909 37,432	3,235 10,028 7,092 97,371 698,869 40,477
461835 462181 462182 462184 462185 462186 462187	2 2 2 2 2 2 2	SUNFLOWER TELEPHONE CO.,INC CO BIJOU TEL COOPERATIVE ASSOC. INC BLANCA TELEPHONE CO. DELTA COUNTY TELE-COMM INC. CENTURYTEL OF EAGLE, INC. EASTERN SLOPE RURAL TEL ASSN INC EL PASO COUNTY MUTUAL TEL CO	3,091 8,889 4,657 79,880 488,329 35,613 34,736	3,391 8,876 5,885 83,443 622,543 34,470 40,397	3,392 10,028 6,224 90,189 659,909 37,432 50,469	3,235 10,028 7,092 97,371 698,869 40,477 63,104
461835 462181 462182 462184 462185 462186 462187 462188	2 2 2 2 2 2 2 2	SUNFLOWER TELEPHONE CO.,INC CO BIJOU TEL COOPERATIVE ASSOC. INC BLANCA TELEPHONE CO. DELTA COUNTY TELE-COMM INC. CENTURYTEL OF EAGLE, INC. EASTERN SLOPE RURAL TEL ASSN INC EL PASO COUNTY MUTUAL TEL CO FARMERS TEL CO, INC COLORADO	3,091 8,889 4,657 79,880 488,329 35,613 34,736 3,265	3,391 8,876 5,885 83,443 622,543 34,470 40,397 3,720	3,392 10,028 6,224 90,189 659,909 37,432 50,469 4,129	3,235 10,028 7,092 97,371 698,869 40,477 63,104 4,632
461835 462181 462182 462184 462185 462186 462187 462188 462190 462192	2 2 2 2 2 2 2 2 2 2 2 2 2 2 2 2 2 2 2	SUNFLOWER TELEPHONE CO.,INC CO BIJOU TEL COOPERATIVE ASSOC. INC BLANCA TELEPHONE CO. DELTA COUNTY TELE-COMM INC. CENTURYTEL OF EAGLE, INC. EASTERN SLOPE RURAL TEL ASSN INC EL PASO COUNTY MUTUAL TEL CO FARMERS TEL CO, INC COLORADO HAXTUN TELEPHONE COMPANY BIG SANDY TELECOM INC.	3,091 8,889 4,657 79,880 488,329 35,613 34,736 3,265 9,212 8,741	3,391 8,876 5,885 83,443 622,543 34,470 40,397 3,720 10,759 9,196	3,392 10,028 6,224 90,189 659,909 37,432 50,469 4,129 11,404 11,842	3,235 10,028 7,092 97,371 698,869 40,477 63,104 4,632 16,714 13,018
461835 462181 462182 462184 462185 462186 462187 462188 462190 462192 462193	2 2 2 2 2 2 2 2 2 2 2 2 2 2 2 2 2 2 2	SUNFLOWER TELEPHONE CO.,INC CO BIJOU TEL COOPERATIVE ASSOC. INC BLANCA TELEPHONE CO. DELTA COUNTY TELE-COMM INC. CENTURYTEL OF EAGLE, INC. EASTERN SLOPE RURAL TEL ASSN INC EL PASO COUNTY MUTUAL TEL CO FARMERS TEL CO, INC COLORADO HAXTUN TELEPHONE COMPANY BIG SANDY TELECOM INC. NUCLA-NATURITA TEL. CO.	3,091 8,889 4,657 79,880 488,329 35,613 34,736 3,265 9,212 8,741 12,704	3,391 8,876 5,885 83,443 622,543 34,470 40,397 3,720 10,759 9,196 14,232	3,392 10,028 6,224 90,189 659,909 37,432 50,469 4,129 11,404 11,842 15,511	3,235 10,028 7,092 97,371 698,869 40,477 63,104 4,632 16,714 13,018 17,538
461835 462181 462182 462184 462185 462186 462187 462188 462190 462192 462193 462194	2 2 2 2 2 2 2 2 2 2 2 2 2 2 2 2 2 2 2	SUNFLOWER TELEPHONE CO.,INC CO BIJOU TEL COOPERATIVE ASSOC. INC BLANCA TELEPHONE CO. DELTA COUNTY TELE-COMM INC. CENTURYTEL OF EAGLE, INC. EASTERN SLOPE RURAL TEL ASSN INC EL PASO COUNTY MUTUAL TEL CO FARMERS TEL CO, INC COLORADO HAXTUN TELEPHONE COMPANY BIG SANDY TELECOM INC. NUCLA-NATURITA TEL. CO. NUNN TEL. COMPANY	3,091 8,889 4,657 79,880 488,329 35,613 34,736 3,265 9,212 8,741 12,704 3,087	3,391 8,876 5,885 83,443 622,543 34,470 40,397 3,720 10,759 9,196 14,232 3,745	3,392 10,028 6,224 90,189 659,909 37,432 50,469 4,129 11,404 11,842 15,511 4,163	3,235 10,028 7,092 97,371 698,869 40,477 63,104 4,632 16,714 13,018 17,538 4,807
461835 462181 462182 462184 462185 462186 462187 462188 462190 462192 462193 462194 462195	2 2 2 2 2 2 2 2 2 2 2 2 2 2 2 2 2 2 2	SUNFLOWER TELEPHONE CO.,INC CO BIJOU TEL COOPERATIVE ASSOC. INC BLANCA TELEPHONE CO. DELTA COUNTY TELE-COMM INC. CENTURYTEL OF EAGLE, INC. EASTERN SLOPE RURAL TEL ASSN INC EL PASO COUNTY MUTUAL TEL CO FARMERS TEL CO, INC COLORADO HAXTUN TELEPHONE COMPANY BIG SANDY TELECOM INC. NUCLA-NATURITA TEL. CO. NUNN TEL. COMPANY SOUTH PARK TELEPHONE COMPANY	3,091 8,889 4,657 79,880 488,329 35,613 34,736 3,265 9,212 8,741 12,704 3,087 0	3,391 8,876 5,885 83,443 622,543 34,470 40,397 3,720 10,759 9,196 14,232 3,745	3,392 10,028 6,224 90,189 659,909 37,432 50,469 4,129 11,404 11,842 15,511 4,163	3,235 10,028 7,092 97,371 698,869 40,477 63,104 4,632 16,714 13,018 17,538 4,807 217
461835 462181 462182 462184 462185 462186 462187 462188 462190 462192 462193 462194 462195 462196	2 2 2 2 2 2 2 2 2 2 2 2 2 2 2 2 2 2 2	SUNFLOWER TELEPHONE CO.,INC CO BIJOU TEL COOPERATIVE ASSOC. INC BLANCA TELEPHONE CO. DELTA COUNTY TELE-COMM INC. CENTURYTEL OF EAGLE, INC. EASTERN SLOPE RURAL TEL ASSN INC EL PASO COUNTY MUTUAL TEL CO FARMERS TEL CO, INC COLORADO HAXTUN TELEPHONE COMPANY BIG SANDY TELECOM INC. NUCLA-NATURITA TEL. CO. NUNN TEL. COMPANY SOUTH PARK TELEPHONE COMPANY PEETZ COOP. TEL. CO.	3,091 8,889 4,657 79,880 488,329 35,613 34,736 3,265 9,212 8,741 12,704 3,087 0 1,808	3,391 8,876 5,885 83,443 622,543 34,470 40,397 3,720 10,759 9,196 14,232 3,745 0	3,392 10,028 6,224 90,189 659,909 37,432 50,469 4,129 11,404 11,842 15,511 4,163 0 2,391	3,235 10,028 7,092 97,371 698,869 40,477 63,104 4,632 16,714 13,018 17,538 4,807 217 2,165
461835 462181 462182 462184 462185 462186 462187 462188 462190 462192 462193 462194 462195 462199	2 2 2 2 2 2 2 2 2 2 2 2 2 2 2 2 2 2 2	SUNFLOWER TELEPHONE CO.,INC CO BIJOU TEL COOPERATIVE ASSOC. INC BLANCA TELEPHONE CO. DELTA COUNTY TELE-COMM INC. CENTURYTEL OF EAGLE, INC. EASTERN SLOPE RURAL TEL ASSN INC EL PASO COUNTY MUTUAL TEL CO FARMERS TEL CO, INC COLORADO HAXTUN TELEPHONE COMPANY BIG SANDY TELECOM INC. NUCLA-NATURITA TEL. CO. NUNN TEL. COMPANY SOUTH PARK TELEPHONE COMPANY PEETZ COOP. TEL. CO. PLAINS COOPERATIVE TEL. ASSOC. INC.	3,091 8,889 4,657 79,880 488,329 35,613 34,736 3,265 9,212 8,741 12,704 3,087 0 1,808 14,169	3,391 8,876 5,885 83,443 622,543 34,470 40,397 3,720 10,759 9,196 14,232 3,745 0 1,866 16,574	3,392 10,028 6,224 90,189 659,909 37,432 50,469 4,129 11,404 11,842 15,511 4,163 0 2,391 18,235	3,235 10,028 7,092 97,371 698,869 40,477 63,104 4,632 16,714 13,018 17,538 4,807 217 2,165 22,927
461835 462181 462182 462184 462185 462186 462187 462188 462190 462192 462193 462194 462195 462199 462199 462201	2 2 2 2 2 2 2 2 2 2 2 2 2 2 2 2 2 2 2	SUNFLOWER TELEPHONE CO.,INC CO BIJOU TEL COOPERATIVE ASSOC. INC BLANCA TELEPHONE CO. DELTA COUNTY TELE-COMM INC. CENTURYTEL OF EAGLE, INC. EASTERN SLOPE RURAL TEL ASSN INC EL PASO COUNTY MUTUAL TEL CO FARMERS TEL CO, INC COLORADO HAXTUN TELEPHONE COMPANY BIG SANDY TELECOM INC. NUCLA-NATURITA TEL. CO. NUNN TEL. COMPANY SOUTH PARK TELEPHONE COMPANY PEETZ COOP. TEL. CO. PLAINS COOPERATIVE TEL. ASSOC. INC. RICO TEL. CO.	3,091 8,889 4,657 79,880 488,329 35,613 34,736 3,265 9,212 8,741 12,704 3,087 0 1,808 14,169 450	3,391 8,876 5,885 83,443 622,543 34,470 40,397 3,720 10,759 9,196 14,232 3,745 0 1,866 16,574 469	3,392 10,028 6,224 90,189 659,909 37,432 50,469 4,129 11,404 11,842 15,511 4,163 0 2,391 18,235 554	3,235 10,028 7,092 97,371 698,869 40,477 63,104 4,632 16,714 13,018 17,538 4,807 217 2,165 22,927 878
461835 462181 462182 462184 462185 462186 462187 462188 462190 462192 462193 462194 462195 462196 462199 462201 462202	2 2 2 2 2 2 2 2 2 2 2 2 2 2 2 2 2 2 2	SUNFLOWER TELEPHONE CO.,INC CO BIJOU TEL COOPERATIVE ASSOC. INC BLANCA TELEPHONE CO. DELTA COUNTY TELE-COMM INC. CENTURYTEL OF EAGLE, INC. EASTERN SLOPE RURAL TEL ASSN INC EL PASO COUNTY MUTUAL TEL CO FARMERS TEL CO, INC COLORADO HAXTUN TELEPHONE COMPANY BIG SANDY TELECOM INC. NUCLA-NATURITA TEL. CO. NUNN TEL. COMPANY SOUTH PARK TELEPHONE COMPANY PEETZ COOP. TEL. CO. PLAINS COOPERATIVE TEL. ASSOC. INC. RICO TEL. CO. ROGGEN TELEPHONE COOPERATIVE CO.	3,091 8,889 4,657 79,880 488,329 35,613 34,736 3,265 9,212 8,741 12,704 3,087 0 1,808 14,169 450 1,240	3,391 8,876 5,885 83,443 622,543 34,470 40,397 3,720 10,759 9,196 14,232 3,745 0 1,866 16,574 469 1,327	3,392 10,028 6,224 90,189 659,909 37,432 50,469 4,129 11,404 11,842 15,511 4,163 0 2,391 18,235 554 1,499	3,235 10,028 7,092 97,371 698,869 40,477 63,104 4,632 16,714 13,018 17,538 4,807 217 2,165 22,927 878 2,788
461835 462181 462182 462184 462185 462186 462187 462188 462190 462192 462193 462194 462195 462196 462199 462201 462202 462203	2 2 2 2 2 2 2 2 2 2 2 2 2 2 2 2 2 2 2	SUNFLOWER TELEPHONE CO.,INC CO BIJOU TEL COOPERATIVE ASSOC. INC BLANCA TELEPHONE CO. DELTA COUNTY TELE-COMM INC. CENTURYTEL OF EAGLE, INC. EASTERN SLOPE RURAL TEL ASSN INC EL PASO COUNTY MUTUAL TEL CO FARMERS TEL CO, INC COLORADO HAXTUN TELEPHONE COMPANY BIG SANDY TELECOM INC. NUCLA-NATURITA TEL. CO. NUNN TEL. COMPANY SOUTH PARK TELEPHONE COMPANY PEETZ COOP. TEL. CO. PLAINS COOPERATIVE TEL. ASSOC. INC. RICO TEL. CO. ROGGEN TELEPHONE COOPERATIVE CO. THE RYE TELEPHONE CO. INC.	3,091 8,889 4,657 79,880 488,329 35,613 34,736 3,265 9,212 8,741 12,704 3,087 0 1,808 14,169 450 1,240 17,295	3,391 8,876 5,885 83,443 622,543 34,470 40,397 3,720 10,759 9,196 14,232 3,745 0 1,866 16,574 469 1,327 21,902	3,392 10,028 6,224 90,189 659,909 37,432 50,469 4,129 11,404 11,842 15,511 4,163 0 2,391 18,235 554 1,499 20,507	3,235 10,028 7,092 97,371 698,869 40,477 63,104 4,632 16,714 13,018 17,538 4,807 217 2,165 22,927 878 2,788 24,593
461835 462181 462182 462184 462185 462186 462187 462188 462190 462192 462193 462194 462195 462196 462199 462201 462203 462203	2 2 2 2 2 2 2 2 2 2 2 2 2 2 2 2 2 2 2	SUNFLOWER TELEPHONE CO.,INC CO BIJOU TEL COOPERATIVE ASSOC. INC BLANCA TELEPHONE CO. DELTA COUNTY TELE-COMM INC. CENTURYTEL OF EAGLE, INC. EASTERN SLOPE RURAL TEL ASSN INC EL PASO COUNTY MUTUAL TEL CO FARMERS TEL CO, INC COLORADO HAXTUN TELEPHONE COMPANY BIG SANDY TELECOM INC. NUCLA-NATURITA TEL. CO. NUNN TEL. COMPANY SOUTH PARK TELEPHONE COMPANY PEETZ COOP. TEL. CO. PLAINS COOPERATIVE TEL. ASSOC. INC. RICO TEL. CO. ROGGEN TELEPHONE COOPERATIVE CO. THE RYE TELEPHONE CO. INC. COLUMBINE ACQ CORP DBA COLUMBINE TELECOM CO	3,091 8,889 4,657 79,880 488,329 35,613 34,736 3,265 9,212 8,741 12,704 3,087 0 1,808 14,169 450 1,240 17,295 6,479	3,391 8,876 5,885 83,443 622,543 34,470 40,397 3,720 10,759 9,196 14,232 3,745 0 1,866 16,574 469 1,327 21,902 10,105	3,392 10,028 6,224 90,189 659,909 37,432 50,469 4,129 11,404 11,842 15,511 4,163 0 2,391 18,235 554 1,499 20,507 9,940	3,235 10,028 7,092 97,371 698,869 40,477 63,104 4,632 16,714 13,018 17,538 4,807 217 2,165 22,927 878 2,788 24,593 12,429
461835 462181 462182 462184 462185 462186 462187 462188 462190 462192 462193 462194 462195 462199 462201 462202 462203 462204 462207	2 2 2 2 2 2 2 2 2 2 2 2 2 2 2 2 2 2 2	SUNFLOWER TELEPHONE CO.,INC CO BIJOU TEL COOPERATIVE ASSOC. INC BLANCA TELEPHONE CO. DELTA COUNTY TELE-COMM INC. CENTURYTEL OF EAGLE, INC. EASTERN SLOPE RURAL TEL ASSN INC EL PASO COUNTY MUTUAL TEL CO FARMERS TEL CO, INC COLORADO HAXTUN TELEPHONE COMPANY BIG SANDY TELECOM INC. NUCLA-NATURITA TEL. CO. NUNN TEL. COMPANY SOUTH PARK TELEPHONE COMPANY PEETZ COOP. TEL. CO. PLAINS COOPERATIVE TEL. ASSOC. INC. RICO TEL. CO. ROGGEN TELEPHONE COOPERATIVE CO. THE RYE TELEPHONE CO. INC. COLUMBINE ACQ CORP DBA COLUMBINE TELECOM CO	3,091 8,889 4,657 79,880 488,329 35,613 34,736 3,265 9,212 8,741 12,704 3,087 0 1,808 14,169 450 1,240 17,295 6,479 8,977	3,391 8,876 5,885 83,443 622,543 34,470 40,397 3,720 10,759 9,196 14,232 3,745 0 1,866 16,574 469 1,327 21,902 10,105 7,774	3,392 10,028 6,224 90,189 659,909 37,432 50,469 4,129 11,404 11,842 15,511 4,163 0 2,391 18,235 554 1,499 20,507 9,940 8,861	3,235 10,028 7,092 97,371 698,869 40,477 63,104 4,632 16,714 13,018 17,538 4,807 217 2,165 22,927 878 2,788 24,593 12,429 9,802
461835 462181 462182 462184 462185 462186 462187 462188 462190 462192 462193 462194 462195 462199 462201 462202 462203 462204 462207 462208	2 2 2 2 2 2 2 2 2 2 2 2 2 2 2 2 2 2 2	SUNFLOWER TELEPHONE CO.,INC CO BIJOU TEL COOPERATIVE ASSOC. INC BLANCA TELEPHONE CO. DELTA COUNTY TELE-COMM INC. CENTURYTEL OF EAGLE, INC. EASTERN SLOPE RURAL TEL ASSN INC EL PASO COUNTY MUTUAL TEL CO FARMERS TEL CO, INC COLORADO HAXTUN TELEPHONE COMPANY BIG SANDY TELECOM INC. NUCLA-NATURITA TEL. CO. NUNN TEL. COMPANY SOUTH PARK TELEPHONE COMPANY PEETZ COOP. TEL. CO. PLAINS COOPERATIVE TEL. ASSOC. INC. RICO TEL. CO. ROGGEN TELEPHONE COOPERATIVE CO. THE RYE TELEPHONE CO. INC. COLUMBINE ACQ CORP DBA COLUMBINE TELECOM CO STRASBURG TEL. CO. CENTURY TELEPHONE OF COLORADO, INC.	3,091 8,889 4,657 79,880 488,329 35,613 34,736 3,265 9,212 8,741 12,704 3,087 0 1,808 14,169 450 1,240 17,295 6,479 8,977 41,015	3,391 8,876 5,885 83,443 622,543 34,470 40,397 3,720 10,759 9,196 14,232 3,745 0 1,866 16,574 469 1,327 21,902 10,105 7,774 52,764	3,392 10,028 6,224 90,189 659,909 37,432 50,469 4,129 11,404 11,842 15,511 4,163 0 2,391 18,235 554 1,499 20,507 9,940 8,861 59,406	3,235 10,028 7,092 97,371 698,869 40,477 63,104 4,632 16,714 13,018 17,538 4,807 217 2,165 22,927 878 2,788 24,593 12,429 9,802 65,610
461835 462181 462182 462184 462185 462186 462187 462188 462190 462192 462193 462194 462195 462199 462201 462202 462203 462204 462207 462208 462209	2 2 2 2 2 2 2 2 2 2 2 2 2 2 2 2 2 2 2	SUNFLOWER TELEPHONE CO.,INC CO BIJOU TEL COOPERATIVE ASSOC. INC BLANCA TELEPHONE CO. DELTA COUNTY TELE-COMM INC. CENTURYTEL OF EAGLE, INC. EASTERN SLOPE RURAL TEL ASSN INC EL PASO COUNTY MUTUAL TEL CO FARMERS TEL CO, INC COLORADO HAXTUN TELEPHONE COMPANY BIG SANDY TELECOM INC. NUCLA-NATURITA TEL. CO. NUNN TEL. COMPANY SOUTH PARK TELEPHONE COMPANY PEETZ COOP. TEL. CO. PLAINS COOPERATIVE TEL. ASSOC. INC. RICO TEL. CO. ROGGEN TELEPHONE COOPERATIVE CO. THE RYE TELEPHONE CO. INC. COLUMBINE ACQ CORP DBA COLUMBINE TELECOM CO STRASBURG TEL. CO. CENTURY TELEPHONE OF COLORADO, INC. WIGGINS TEL. ASSOC.	3,091 8,889 4,657 79,880 488,329 35,613 34,736 3,265 9,212 8,741 12,704 3,087 0 1,808 14,169 450 1,240 17,295 6,479 8,977 41,015 14,155	3,391 8,876 5,885 83,443 622,543 34,470 40,397 3,720 10,759 9,196 14,232 3,745 0 1,866 16,574 469 1,327 21,902 10,105 7,774 52,764 12,485	3,392 10,028 6,224 90,189 659,909 37,432 50,469 4,129 11,404 11,842 15,511 4,163 0 2,391 18,235 554 1,499 20,507 9,940 8,861 59,406 16,217	3,235 10,028 7,092 97,371 698,869 40,477 63,104 4,632 16,714 13,018 17,538 4,807 217 2,165 22,927 878 2,788 24,593 12,429 9,802 65,610 21,347
461835 462181 462182 462184 462185 462186 462187 462188 462190 462192 462193 462194 462195 462199 462201 462202 462203 462204 462207 462208	2 2 2 2 2 2 2 2 2 2 2 2 2 2 2 2 2 2 2	SUNFLOWER TELEPHONE CO.,INC CO BIJOU TEL COOPERATIVE ASSOC. INC BLANCA TELEPHONE CO. DELTA COUNTY TELE-COMM INC. CENTURYTEL OF EAGLE, INC. EASTERN SLOPE RURAL TEL ASSN INC EL PASO COUNTY MUTUAL TEL CO FARMERS TEL CO, INC COLORADO HAXTUN TELEPHONE COMPANY BIG SANDY TELECOM INC. NUCLA-NATURITA TEL. CO. NUNN TEL. COMPANY SOUTH PARK TELEPHONE COMPANY PEETZ COOP. TEL. CO. PLAINS COOPERATIVE TEL. ASSOC. INC. RICO TEL. CO. ROGGEN TELEPHONE COOPERATIVE CO. THE RYE TELEPHONE CO. INC. COLUMBINE ACQ CORP DBA COLUMBINE TELECOM CO STRASBURG TEL. CO. CENTURY TELEPHONE OF COLORADO, INC.	3,091 8,889 4,657 79,880 488,329 35,613 34,736 3,265 9,212 8,741 12,704 3,087 0 1,808 14,169 450 1,240 17,295 6,479 8,977 41,015	3,391 8,876 5,885 83,443 622,543 34,470 40,397 3,720 10,759 9,196 14,232 3,745 0 1,866 16,574 469 1,327 21,902 10,105 7,774 52,764	3,392 10,028 6,224 90,189 659,909 37,432 50,469 4,129 11,404 11,842 15,511 4,163 0 2,391 18,235 554 1,499 20,507 9,940 8,861 59,406	3,235 10,028 7,092 97,371 698,869 40,477 63,104 4,632 16,714 13,018 17,538 4,807 217 2,165 22,927 878 2,788 24,593 12,429 9,802 65,610
461835 462181 462182 462184 462185 462186 462187 462188 462190 462192 462193 462194 462195 462199 462201 462202 462203 462204 462207 462208 462209 465102	2 2 2 2 2 2 2 2 2 2 2 2 2 2 2 2 2 2 2	SUNFLOWER TELEPHONE CO.,INC CO BIJOU TEL COOPERATIVE ASSOC. INC BLANCA TELEPHONE CO. DELTA COUNTY TELE-COMM INC. CENTURYTEL OF EAGLE, INC. EASTERN SLOPE RURAL TEL ASSN INC EL PASO COUNTY MUTUAL TEL CO FARMERS TEL CO, INC COLORADO HAXTUN TELEPHONE COMPANY BIG SANDY TELECOM INC. NUCLA-NATURITA TEL. CO. NUNN TEL. COMPANY SOUTH PARK TELEPHONE COMPANY PEETZ COOP. TEL. CO. PLAINS COOPERATIVE TEL. ASSOC. INC. RICO TEL. CO. ROGGEN TELEPHONE COOPERATIVE CO. THE RYE TELEPHONE CO. INC. COLUMBINE ACQ CORP DBA COLUMBINE TELECOM CO STRASBURG TEL. CO. CENTURY TELEPHONE OF COLORADO, INC. WIGGINS TEL. ASSOC. MOUNTAIN BELL-COLORADO	3,091 8,889 4,657 79,880 488,329 35,613 34,736 3,265 9,212 8,741 12,704 3,087 0 1,808 14,169 450 1,240 17,295 6,479 8,977 41,015 14,155 33,301,276	3,391 8,876 5,885 83,443 622,543 34,470 40,397 3,720 10,759 9,196 14,232 3,745 0 1,866 16,574 469 1,327 21,902 10,105 7,774 52,764 12,485 36,105,680	3,392 10,028 6,224 90,189 659,909 37,432 50,469 4,129 11,404 11,842 15,511 4,163 0 2,391 18,235 554 1,499 20,507 9,940 8,861 59,406 16,217 42,266,333	3,235 10,028 7,092 97,371 698,869 40,477 63,104 4,632 16,714 13,018 17,538 4,807 217 2,165 22,927 878 2,788 24,593 12,429 9,802 65,610 21,347 48,411,870
461835 462181 462182 462184 462185 462186 462187 462188 462190 462192 462193 462194 462195 462199 462201 462202 462203 462204 462207 462208 462209	2 2 2 2 2 2 2 2 2 2 2 2 2 2 2 2 2 2 2	SUNFLOWER TELEPHONE CO.,INC CO BIJOU TEL COOPERATIVE ASSOC. INC BLANCA TELEPHONE CO. DELTA COUNTY TELE-COMM INC. CENTURYTEL OF EAGLE, INC. EASTERN SLOPE RURAL TEL ASSN INC EL PASO COUNTY MUTUAL TEL CO FARMERS TEL CO, INC COLORADO HAXTUN TELEPHONE COMPANY BIG SANDY TELECOM INC. NUCLA-NATURITA TEL. CO. NUNN TEL. COMPANY SOUTH PARK TELEPHONE COMPANY PEETZ COOP. TEL. CO. PLAINS COOPERATIVE TEL. ASSOC. INC. RICO TEL. CO. ROGGEN TELEPHONE COOPERATIVE CO. THE RYE TELEPHONE CO. INC. COLUMBINE ACQ CORP DBA COLUMBINE TELECOM CO STRASBURG TEL. CO. CENTURY TELEPHONE OF COLORADO, INC. WIGGINS TEL. ASSOC. MOUNTAIN BELL-COLORADO	3,091 8,889 4,657 79,880 488,329 35,613 34,736 3,265 9,212 8,741 12,704 3,087 0 1,808 14,169 450 1,240 17,295 6,479 8,977 41,015 14,155 33,301,276	3,391 8,876 5,885 83,443 622,543 34,470 40,397 3,720 10,759 9,196 14,232 3,745 0 1,866 16,574 469 1,327 21,902 10,105 7,774 52,764 12,485	3,392 10,028 6,224 90,189 659,909 37,432 50,469 4,129 11,404 11,842 15,511 4,163 0 2,391 18,235 554 1,499 20,507 9,940 8,861 59,406 16,217	3,235 10,028 7,092 97,371 698,869 40,477 63,104 4,632 16,714 13,018 17,538 4,807 217 2,165 22,927 878 2,788 24,593 12,429 9,802 65,610 21,347 48,411,870
461835 462181 462182 462184 462185 462186 462187 462188 462190 462192 462193 462194 462195 462199 462201 462202 462203 462204 462207 462208 462209 465102	2 2 2 2 2 2 2 2 2 2 2 2 2 2 2 2 2 2 2	SUNFLOWER TELEPHONE CO.,INC CO BIJOU TEL COOPERATIVE ASSOC. INC BLANCA TELEPHONE CO. DELTA COUNTY TELE-COMM INC. CENTURYTEL OF EAGLE, INC. EASTERN SLOPE RURAL TEL ASSN INC EL PASO COUNTY MUTUAL TEL CO FARMERS TEL CO, INC COLORADO HAXTUN TELEPHONE COMPANY BIG SANDY TELECOM INC. NUCLA-NATURITA TEL. CO. NUNN TEL. COMPANY SOUTH PARK TELEPHONE COMPANY PEETZ COOP. TEL. CO. PLAINS COOPERATIVE TEL. ASSOC. INC. RICO TEL. CO. ROGGEN TELEPHONE COOPERATIVE CO. THE RYE TELEPHONE CO. INC. COLUMBINE ACQ CORP DBA COLUMBINE TELECOM CO STRASBURG TEL. CO. CENTURY TELEPHONE OF COLORADO, INC. WIGGINS TEL. ASSOC. MOUNTAIN BELL-COLORADO	3,091 8,889 4,657 79,880 488,329 35,613 34,736 3,265 9,212 8,741 12,704 3,087 0 1,808 14,169 450 1,240 17,295 6,479 8,977 41,015 14,155 33,301,276	3,391 8,876 5,885 83,443 622,543 34,470 40,397 3,720 10,759 9,196 14,232 3,745 0 1,866 16,574 469 1,327 21,902 10,105 7,774 52,764 12,485 36,105,680	3,392 10,028 6,224 90,189 659,909 37,432 50,469 4,129 11,404 11,842 15,511 4,163 0 2,391 18,235 554 1,499 20,507 9,940 8,861 59,406 16,217 42,266,333	3,235 10,028 7,092 97,371 698,869 40,477 63,104 4,632 16,714 13,018 17,538 4,807 21,7 2,165 22,927 878 2,788 24,593 12,429 9,802 65,610 21,347 48,411,870
461835 462181 462182 462184 462185 462186 462187 462188 462190 462192 462193 462194 462195 462199 462201 462202 462203 462204 462207 462208 462208 462209 465102	2 2 2 2 2 2 2 2 2 2 2 2 2 2 2 2 2 2 2	SUNFLOWER TELEPHONE CO.,INC CO BIJOU TEL COOPERATIVE ASSOC. INC BLANCA TELEPHONE CO. DELTA COUNTY TELE-COMM INC. CENTURYTEL OF EAGLE, INC. EASTERN SLOPE RURAL TEL ASSN INC EL PASO COUNTY MUTUAL TEL CO FARMERS TEL CO, INC COLORADO HAXTUN TELEPHONE COMPANY BIG SANDY TELECOM INC. NUCLA-NATURITA TEL. CO. NUNN TEL. COMPANY SOUTH PARK TELEPHONE COMPANY PEETZ COOP. TEL. CO. PLAINS COOPERATIVE TEL. ASSOC. INC. RICO TEL. CO. ROGGEN TELEPHONE COOPERATIVE CO. THE RYE TELEPHONE CO. INC. COLUMBINE ACQ CORP DBA COLUMBINE TELECOM CO STRASBURG TEL. CO. CENTURY TELEPHONE OF COLORADO, INC. WIGGINS TEL. ASSOC. MOUNTAIN BELL-COLORADO	3,091 8,889 4,657 79,880 488,329 35,613 34,736 3,265 9,212 8,741 12,704 3,087 0 1,808 14,169 450 1,240 17,295 6,479 8,977 41,015 14,155 33,301,276	3,391 8,876 5,885 83,443 622,543 34,470 40,397 3,720 10,759 9,196 14,232 3,745 0 1,866 16,574 469 1,327 21,902 10,105 7,774 52,764 12,485 36,105,680	3,392 10,028 6,224 90,189 659,909 37,432 50,469 4,129 11,404 11,842 15,511 4,163 0 2,391 18,235 554 1,499 20,507 9,940 8,861 59,406 16,217 42,266,333	3,235 10,028 7,092 97,371 698,869 40,477 63,104 4,632 16,714 13,018 17,538 4,807 217 2,165 22,927 878 2,788 24,593 12,429 9,802 65,610 21,347 48,411,870
461835 462181 462182 462184 462185 462186 462187 462188 462190 462192 462193 462194 462195 462199 462201 462202 462203 462204 462207 462208 462209 465102 TOTAL	2 2 2 2 2 2 2 2 2 2 2 2 2 2 2 2 2 2 2	SUNFLOWER TELEPHONE CO.,INC CO BIJOU TEL COOPERATIVE ASSOC. INC BLANCA TELEPHONE CO. DELTA COUNTY TELE-COMM INC. CENTURYTEL OF EAGLE, INC. EASTERN SLOPE RURAL TEL ASSN INC EL PASO COUNTY MUTUAL TEL CO FARMERS TEL CO, INC COLORADO HAXTUN TELEPHONE COMPANY BIG SANDY TELECOM INC. NUCLA-NATURITA TEL. CO. NUNN TEL. COMPANY SOUTH PARK TELEPHONE COMPANY PEETZ COOP. TEL. CO. PLAINS COOPERATIVE TEL. ASSOC. INC. RICO TEL. CO. ROGGEN TELEPHONE COOPERATIVE CO. THE RYE TELEPHONE CO. INC. COLUMBINE ACQ CORP DBA COLUMBINE TELECOM CO STRASBURG TEL. CO. CENTURY TELEPHONE OF COLORADO, INC. WIGGINS TEL. ASSOC. MOUNTAIN BELL-COLORADO  CONNECTICUT SOUTHERN NEW ENGLAND TEL.	3,091 8,889 4,657 79,880 488,329 35,613 34,736 3,265 9,212 8,741 12,704 3,087 0 1,808 14,169 450 1,240 17,295 6,479 8,977 41,015 14,155 33,301,276	3,391 8,876 5,885 83,443 622,543 34,470 40,397 3,720 10,759 9,196 14,232 3,745 0 1,866 16,574 469 1,327 21,902 10,105 7,774 52,764 12,485 36,105,680 28,697,160	3,392 10,028 6,224 90,189 659,909 37,432 50,469 4,129 11,404 11,842 15,511 4,163 0 2,391 18,235 554 1,499 20,507 9,940 8,861 59,406 16,217 42,266,333 31,638,584 31,638,584	3,235 10,028 7,092 97,371 698,869 40,477 63,104 4,632 16,714 13,018 17,538 4,807 217 2,165 22,927 878 2,788 24,593 12,429 9,802 65,610 21,347 48,411,870 33,040,741
461835 462181 462182 462184 462185 462186 462187 462188 462190 462192 462193 462194 462199 462199 462201 462202 462203 462204 462207 462208 462209 465102 TOTAL	2 2 2 2 2 2 2 2 2 2 2 2 2 2 2 2 2 2 2	SUNFLOWER TELEPHONE CO.,INC CO BIJOU TEL COOPERATIVE ASSOC. INC BLANCA TELEPHONE CO. DELTA COUNTY TELE-COMM INC. CENTURYTEL OF EAGLE, INC. EASTERN SLOPE RURAL TEL ASSN INC EL PASO COUNTY MUTUAL TEL CO FARMERS TEL CO, INC COLORADO HAXTUN TELEPHONE COMPANY BIG SANDY TELECOM INC. NUCLA-NATURITA TEL. CO. NUNN TEL. COMPANY SOUTH PARK TELEPHONE COMPANY PEETZ COOP. TEL. CO. PLAINS COOPERATIVE TEL. ASSOC. INC. RICO TEL. CO. ROGGEN TELEPHONE COOPERATIVE CO. THE RYE TELEPHONE CO. INC. COLUMBINE ACQ CORP DBA COLUMBINE TELECOM CO STRASBURG TEL. CO. CENTURY TELEPHONE OF COLORADO, INC. WIGGINS TEL. ASSOC. MOUNTAIN BELL-COLORADO  CONNECTICUT SOUTHERN NEW ENGLAND TEL.	3,091 8,889 4,657 79,880 488,329 35,613 34,736 3,265 9,212 8,741 12,704 3,087 0 1,808 14,169 450 1,240 17,295 6,479 8,977 41,015 14,155 33,301,276 26,700,010 26,700,010	3,391 8,876 5,885 83,443 622,543 34,470 40,397 3,720 10,759 9,196 14,232 3,745 0 1,866 16,574 469 1,327 21,902 10,105 7,774 52,764 12,485 36,105,680 28,697,160 28,697,160	3,392 10,028 6,224 90,189 659,909 37,432 50,469 4,129 11,404 11,842 15,511 4,163 0 2,391 18,235 554 1,499 20,507 9,940 8,861 59,406 16,217 42,266,333 31,638,584 31,638,584	3,235 10,028 7,092 97,371 698,869 40,477 63,104 4,632 16,714 13,018 17,538 4,807 217 2,165 22,927 878 2,788 24,593 12,429 9,802 65,610 21,347 48,411,870 33,040,741 8,646,916
461835 462181 462182 462184 462185 462186 462187 462188 462190 462192 462193 462194 462195 462199 462201 462202 462203 462204 462207 462208 462209 465102 TOTAL	2 2 2 2 2 2 2 2 2 2 2 2 2 2 2 2 2 2 2	SUNFLOWER TELEPHONE CO.,INC CO BIJOU TEL COOPERATIVE ASSOC. INC BLANCA TELEPHONE CO. DELTA COUNTY TELE-COMM INC. CENTURYTEL OF EAGLE, INC. EASTERN SLOPE RURAL TEL ASSN INC EL PASO COUNTY MUTUAL TEL CO FARMERS TEL CO, INC COLORADO HAXTUN TELEPHONE COMPANY BIG SANDY TELECOM INC. NUCLA-NATURITA TEL. CO. NUNN TEL. COMPANY SOUTH PARK TELEPHONE COMPANY PEETZ COOP. TEL. CO. PLAINS COOPERATIVE TEL. ASSOC. INC. RICO TEL. CO. ROGGEN TELEPHONE COOPERATIVE CO. THE RYE TELEPHONE CO. INC. COLUMBINE ACQ CORP DBA COLUMBINE TELECOM CO STRASBURG TEL. CO. CENTURY TELEPHONE OF COLORADO, INC. WIGGINS TEL. ASSOC. MOUNTAIN BELL-COLORADO  CONNECTICUT SOUTHERN NEW ENGLAND TEL.	3,091 8,889 4,657 79,880 488,329 35,613 34,736 3,265 9,212 8,741 12,704 3,087 0 1,808 14,169 450 1,240 17,295 6,479 8,977 41,015 14,155 33,301,276	3,391 8,876 5,885 83,443 622,543 34,470 40,397 3,720 10,759 9,196 14,232 3,745 0 1,866 16,574 469 1,327 21,902 10,105 7,774 52,764 12,485 36,105,680 28,697,160	3,392 10,028 6,224 90,189 659,909 37,432 50,469 4,129 11,404 11,842 15,511 4,163 0 2,391 18,235 554 1,499 20,507 9,940 8,861 59,406 16,217 42,266,333 31,638,584 31,638,584	3,235 10,028 7,092 97,371 698,869 40,477 63,104 4,632 16,714 13,018 17,538 4,807 217 2,165 22,927 878 2,788 24,593 12,429 9,802 65,610 21,347 48,411,870 33,040,741
461835 462181 462182 462184 462185 462186 462187 462188 462190 462192 462193 462194 462195 462199 462201 462202 462203 462204 462207 462208 462209 465102 TOTAL 135200	2 2 2 2 2 2 2 2 2 2 2 2 2 2 2 2 2 2 2	SUNFLOWER TELEPHONE CO.,INC CO BIJOU TEL COOPERATIVE ASSOC. INC BLANCA TELEPHONE CO. DELTA COUNTY TELE-COMM INC. CENTURYTEL OF EAGLE, INC. EASTERN SLOPE RURAL TEL ASSN INC EL PASO COUNTY MUTUAL TEL CO FARMERS TEL CO, INC COLORADO HAXTUN TELEPHONE COMPANY BIG SANDY TELECOM INC. NUCLA-NATURITA TEL. CO. NUNN TEL. COMPANY SOUTH PARK TELEPHONE COMPANY PEETZ COOP. TEL. CO. PLAINS COOPERATIVE TEL. ASSOC. INC. RICO TEL. CO. ROGGEN TELEPHONE COOPERATIVE CO. THE RYE TELEPHONE CO. INC. COLUMBINE ACQ CORP DBA COLUMBINE TELECOM CO STRASBURG TEL. CO. CENTURY TELEPHONE OF COLORADO, INC. WIGGINS TEL. ASSOC. MOUNTAIN BELL-COLORADO  CONNECTICUT SOUTHERN NEW ENGLAND TEL.	3,091 8,889 4,657 79,880 488,329 35,613 34,736 3,265 9,212 8,741 12,704 3,087 0 1,808 14,169 450 1,240 17,295 6,479 8,977 41,015 14,155 33,301,276 26,700,010 26,700,010 6,948,000 6,948,000	3,391 8,876 5,885 83,443 622,543 34,470 40,397 3,720 10,759 9,196 14,232 3,745 0 1,866 16,574 469 1,327 21,902 10,105 7,774 52,764 12,485 36,105,680 28,697,160 28,697,160 7,431,445	3,392 10,028 6,224 90,189 659,909 37,432 50,469 4,129 11,404 11,842 15,511 4,163 0 2,391 18,235 554 1,499 20,507 9,940 8,861 59,406 16,217 42,266,333 31,638,584 31,638,584 8,325,138 8,325,138	3,235 10,028 7,092 97,371 698,869 40,477 63,104 4,632 16,714 13,018 17,538 4,807 217 2,165 22,927 878 2,788 24,593 12,429 9,802 65,610 21,347 48,411,870 33,040,741 33,040,741 8,646,916
461835 462181 462182 462184 462185 462186 462187 462188 462190 462192 462193 462194 462195 462199 462201 462202 462203 462204 462207 462208 462209 465102 TOTAL 565010	2 2 2 2 2 2 2 2 2 2 2 2 2 2 2 2 2 2 2	SUNFLOWER TELEPHONE CO.,INC CO BIJOU TEL COOPERATIVE ASSOC. INC BLANCA TELEPHONE CO. DELTA COUNTY TELE-COMM INC. CENTURYTEL OF EAGLE, INC. EASTERN SLOPE RURAL TEL ASSN INC EL PASO COUNTY MUTUAL TEL CO FARMERS TEL CO, INC COLORADO HAXTUN TELEPHONE COMPANY BIG SANDY TELECOM INC. NUCLA-NATURITA TEL. CO. NUNN TEL. COMPANY SOUTH PARK TELEPHONE COMPANY PEETZ COOP. TEL. CO. PLAINS COOPERATIVE TEL. ASSOC. INC. RICO TEL. CO. ROGGEN TELEPHONE COOPERATIVE CO. THE RYE TELEPHONE CO. INC. COLUMBINE ACQ CORP DBA COLUMBINE TELECOM CO STRASBURG TEL. CO. CENTURY TELEPHONE OF COLORADO, INC. WIGGINS TEL. ASSOC. MOUNTAIN BELL-COLORADO  CONNECTICUT SOUTHERN NEW ENGLAND TEL.  DELAWARE DIAMOND STATE TEL. CO.	3,091 8,889 4,657 79,880 488,329 35,613 34,736 3,265 9,212 8,741 12,704 3,087 0 1,808 14,169 450 1,240 17,295 6,479 8,977 41,015 14,155 33,301,276 26,700,010 26,700,010 6,948,000 6,948,000	3,391 8,876 5,885 83,443 622,543 34,470 40,397 3,720 10,759 9,196 14,232 3,745 0 1,866 16,574 469 1,327 21,902 10,105 7,774 52,764 12,485 36,105,680 28,697,160 28,697,160 7,431,445 7,431,445	3,392 10,028 6,224 90,189 659,909 37,432 50,469 4,129 11,404 11,842 15,511 4,163 0 2,391 18,235 554 1,499 20,507 9,940 8,861 59,406 16,217 42,266,333 31,638,584 31,638,584 8,325,138 8,325,138	3,235 10,028 7,092 97,371 698,869 40,477 63,104 4,632 16,714 13,018 17,538 4,807 217 2,165 22,927 878 2,788 24,593 12,429 9,802 65,610 21,347 48,411,870 33,040,741 33,040,741 8,646,916 8,646,916
461835 462181 462182 462184 462185 462186 462187 462188 462190 462192 462193 462194 462195 462199 462201 462202 462203 462204 462207 462208 462209 465102 TOTAL 135200	2 2 2 2 2 2 2 2 2 2 2 2 2 2 2 2 2 2 2	SUNFLOWER TELEPHONE CO.,INC CO BIJOU TEL COOPERATIVE ASSOC. INC BLANCA TELEPHONE CO. DELTA COUNTY TELE-COMM INC. CENTURYTEL OF EAGLE, INC. EASTERN SLOPE RURAL TEL ASSN INC EL PASO COUNTY MUTUAL TEL CO FARMERS TEL CO, INC COLORADO HAXTUN TELEPHONE COMPANY BIG SANDY TELECOM INC. NUCLA-NATURITA TEL. CO. NUNN TEL. COMPANY SOUTH PARK TELEPHONE COMPANY PEETZ COOP. TEL. CO. PLAINS COOPERATIVE TEL. ASSOC. INC. RICO TEL. CO. ROGGEN TELEPHONE COOPERATIVE CO. THE RYE TELEPHONE CO. INC. COLUMBINE ACQ CORP DBA COLUMBINE TELECOM CO STRASBURG TEL. CO. CENTURY TELEPHONE OF COLORADO, INC. WIGGINS TEL. ASSOC. MOUNTAIN BELL-COLORADO  CONNECTICUT SOUTHERN NEW ENGLAND TEL.	3,091 8,889 4,657 79,880 488,329 35,613 34,736 3,265 9,212 8,741 12,704 3,087 0 1,808 14,169 450 1,240 17,295 6,479 8,977 41,015 14,155 33,301,276 26,700,010 26,700,010 6,948,000 6,948,000	3,391 8,876 5,885 83,443 622,543 34,470 40,397 3,720 10,759 9,196 14,232 3,745 0 1,866 16,574 469 1,327 21,902 10,105 7,774 52,764 12,485 36,105,680 28,697,160 28,697,160 7,431,445	3,392 10,028 6,224 90,189 659,909 37,432 50,469 4,129 11,404 11,842 15,511 4,163 0 2,391 18,235 554 1,499 20,507 9,940 8,861 59,406 16,217 42,266,333 31,638,584 31,638,584 8,325,138 8,325,138	3,235 10,028 7,092 97,371 698,869 40,477 63,104 4,632 16,714 13,018 17,538 4,807 217 2,165 22,927 878 2,788 24,593 12,429 9,802 65,610 21,347 48,411,870 33,040,741 33,040,741 8,646,916
461835 462181 462182 462184 462185 462186 462187 462188 462190 462192 462193 462194 462195 462199 462201 462202 462203 462204 462207 462208 46209 465102  TOTAL  TOTAL  575020	2 2 2 2 2 2 2 2 2 2 2 2 2 2 2 2 2 2 2	SUNFLOWER TELEPHONE CO.,INC CO BIJOU TEL COOPERATIVE ASSOC. INC BLANCA TELEPHONE CO. DELTA COUNTY TELE-COMM INC. CENTURYTEL OF EAGLE, INC. EASTERN SLOPE RURAL TEL ASSN INC EL PASO COUNTY MUTUAL TEL CO FARMERS TEL CO, INC COLORADO HAXTUN TELEPHONE COMPANY BIG SANDY TELECOM INC. NUCLA-NATURITA TEL. CO. NUNN TEL. COMPANY SOUTH PARK TELEPHONE COMPANY PEETZ COOP. TEL. CO. PLAINS COOPERATIVE TEL. ASSOC. INC. RICO TEL. CO. ROGGEN TELEPHONE COOPERATIVE CO. THE RYE TELEPHONE CO. INC. COLUMBINE ACQ CORP DBA COLUMBINE TELECOM CO STRASBURG TEL. CO. CENTURY TELEPHONE OF COLORADO, INC. WIGGINS TEL. ASSOC. MOUNTAIN BELL-COLORADO  CONNECTICUT SOUTHERN NEW ENGLAND TEL.  DELAWARE DIAMOND STATE TEL. CO. DISTRICT OF COLUMBIA C & P TELEPHONE COMPANY OF WA D.C.	3,091 8,889 4,657 79,880 488,329 35,613 34,736 3,265 9,212 8,741 12,704 3,087 0 1,808 14,169 450 1,240 17,295 6,479 8,977 41,015 14,155 33,301,276 26,700,010 26,700,010 6,948,000 6,948,000 11,885,000 11,885,000	3,391 8,876 5,885 83,443 622,543 34,470 40,397 3,720 10,759 9,196 14,232 3,745 0 1,866 16,574 469 1,327 21,902 10,105 7,774 52,764 12,485 36,105,680 28,697,160 28,697,160 7,431,445 7,431,445 7,431,445	3,392 10,028 6,224 90,189 659,909 37,432 50,469 4,129 11,404 11,842 15,511 4,163 0 2,391 18,235 554 1,499 20,507 9,940 8,861 59,406 16,217 42,266,333 31,638,584 31,638,584 31,638,584 8,325,138 8,325,138 12,825,686	3,235 10,028 7,092 97,371 698,869 40,477 63,104 4,632 16,714 13,018 17,538 4,807 217 2,165 22,927 878 2,788 24,593 12,429 9,802 65,610 21,347 48,411,870 33,040,741 33,040,741 38,646,916 8,646,916
461835 462181 462182 462184 462185 462186 462187 462188 462190 462192 462193 462194 462195 462199 462201 462202 462203 462204 462207 462208 462009 465102  TOTAL  TOTAL  565010  TOTAL  TOTAL  575020	2 2 2 2 2 2 2 2 2 2 2 2 2 2 2 2 2 2 2	SUNFLOWER TELEPHONE CO.,INC CO BIJOU TEL COOPERATIVE ASSOC. INC BLANCA TELEPHONE CO. DELTA COUNTY TELE-COMM INC. CENTURYTEL OF EAGLE, INC. EASTERN SLOPE RURAL TEL ASSN INC EL PASO COUNTY MUTUAL TEL CO FARMERS TEL CO, INC COLORADO HAXTUN TELEPHONE COMPANY BIG SANDY TELECOM INC. NUCLA-NATURITA TEL. CO. NUNN TEL. COMPANY SOUTH PARK TELEPHONE COMPANY PEETZ COOP. TEL. CO. PLAINS COOPERATIVE TEL. ASSOC. INC. RICO TEL. CO. ROGGEN TELEPHONE COOPERATIVE CO. THE RYE TELEPHONE CO. INC. COLUMBINE ACQ CORP DBA COLUMBINE TELECOM CO STRASBURG TEL. CO. CENTURY TELEPHONE OF COLORADO, INC. WIGGINS TEL. ASSOC. MOUNTAIN BELL-COLORADO  CONNECTICUT SOUTHERN NEW ENGLAND TEL.  DELAWARE DIAMOND STATE TEL. CO.  DISTRICT OF COLUMBIA C & P TELEPHONE COMPANY OF WA D.C.	3,091 8,889 4,657 79,880 488,329 35,613 34,736 3,265 9,212 8,741 12,704 3,087 0 1,808 14,169 450 1,240 17,295 6,479 8,977 41,015 14,155 33,301,276 26,700,010 26,700,010 6,948,000 11,885,000 11,885,000 11,885,000	3,391 8,876 5,885 83,443 622,543 34,470 40,397 3,720 10,759 9,196 14,232 3,745 0 1,866 16,574 469 1,327 21,902 10,105 7,774 52,764 12,485 36,105,680 28,697,160 28,697,160 28,697,160 12,317,539 12,317,539 131,420,447	3,392 10,028 6,224 90,189 659,909 37,432 50,469 4,129 11,404 11,842 15,511 4,163 0 2,391 18,235 554 1,499 20,507 9,940 8,861 59,406 16,217 42,266,333 31,638,584 31,638,584 31,638,584 8,325,138 8,325,138 12,825,686 169,141,555	3,235 10,028 7,092 97,371 698,869 40,477 63,104 4,632 16,714 13,018 17,538 4,807 217 2,165 22,927 878 2,788 24,593 12,429 9,802 65,610 21,347 48,411,870 33,040,741 33,040,741 35,646,916 8,646,916 12,556,263 12,556,263 208,329,401
461835 462181 462182 462184 462185 462186 462187 462188 462190 462192 462193 462199 462191 462201 462202 462203 462204 462207 462208 462209 465102  TOTAL 565010  TOTAL 575020  TOTAL 210291	2 2 2 2 2 2 2 2 2 2 2 2 2 2 2 2 2 2 2	SUNFLOWER TELEPHONE CO.,INC CO BIJOU TEL COOPERATIVE ASSOC. INC BLANCA TELEPHONE CO. DELTA COUNTY TELE-COMM INC. CENTURYTEL OF EAGLE, INC. EASTERN SLOPE RURAL TEL ASSN INC EL PASO COUNTY MUTUAL TEL CO FARMERS TEL CO, INC COLORADO HAXTUN TELEPHONE COMPANY BIG SANDY TELECOM INC. NUCLA-NATURITA TEL. CO. NUNN TEL. COMPANY SOUTH PARK TELEPHONE COMPANY PEETZ COOP. TEL. CO. PLAINS COOPERATIVE TEL. ASSOC. INC. RICO TEL. CO. ROGGEN TELEPHONE COOPERATIVE CO. THE RYE TELEPHONE CO. INC. COLUMBINE ACQ CORP DBA COLUMBINE TELECOM CO STRASBURG TEL. CO. CENTURY TELEPHONE OF COLORADO, INC. WIGGINS TEL. ASSOC. MOUNTAIN BELL-COLORADO  CONNECTICUT SOUTHERN NEW ENGLAND TEL.  DELAWARE DIAMOND STATE TEL. CO.  FLORIDA FLORALA TELEPHONE COMPANY-FLORIDA	3,091 8,889 4,657 79,880 488,329 35,613 34,736 3,265 9,212 8,741 12,704 3,087 0 1,808 14,169 450 1,240 17,295 6,479 8,977 41,015 14,155 33,301,276 26,700,010 26,700,010 6,948,000 11,885,000 11,885,000 1120,859,194 26,538	3,391 8,876 5,885 83,443 622,543 34,470 40,397 3,720 10,759 9,196 14,232 3,745 0 1,866 16,574 469 1,327 21,902 10,105 7,774 52,764 12,485 36,105,680 28,697,160 28,697,160 7,431,445 7,431,445 7,431,445 12,317,539 12,317,539 131,420,447 51,787	3,392 10,028 6,224 90,189 659,909 37,432 50,469 4,129 11,404 11,842 15,511 4,163 0 2,391 18,235 554 1,499 20,507 9,940 8,861 59,406 16,217 42,266,333 31,638,584 31,638,584 8,325,138 8,325,138 12,825,686 169,141,555 56,535	3,235 10,028 7,092 97,371 698,869 40,477 63,104 4,632 16,714 13,018 17,538 4,807 217 2,165 22,927 878 2,788 24,593 12,429 9,802 65,610 21,347 48,411,870 33,040,741 33,040,741 8,646,916 12,556,263 12,556,263 208,329,401 65,993
461835 462181 462182 462184 462185 462186 462187 462188 462190 462192 462193 462199 462199 462201 462202 462203 462204 462207 462208 462209 465102  TOTAL 565010  TOTAL 575020  TOTAL 210291 210318	2 2 2 2 2 2 2 2 2 2 2 2 2 2 2 2 2 2 2	SUNFLOWER TELEPHONE CO.,INC CO BIJOU TEL COOPERATIVE ASSOC. INC BLANCA TELEPHONE CO. DELTA COUNTY TELE-COMM INC. CENTURYTEL OF EAGLE, INC. EASTERN SLOPE RURAL TEL ASSN INC EL PASO COUNTY MUTUAL TEL CO FARMERS TEL CO, INC COLORADO HAXTUN TELEPHONE COMPANY BIG SANDY TELECOM INC. NUCLA-NATURITA TEL. CO. NUNN TEL. COMPANY SOUTH PARK TELEPHONE COMPANY PEETZ COOP. TEL. CO. PLAINS COOPERATIVE TEL. ASSOC. INC. RICO TEL. CO. ROGGEN TELEPHONE COOPERATIVE CO. THE RYE TELEPHONE CO. INC. COLUMBINE ACQ CORP DBA COLUMBINE TELECOM CO STRASBURG TEL. CO. CENTURY TELEPHONE OF COLORADO, INC. WIGGINS TEL. ASSOC. MOUNTAIN BELL-COLORADO  CONNECTICUT SOUTHERN NEW ENGLAND TEL.  DELAWARE DIAMOND STATE TEL. CO.  DISTRICT OF COLUMBIA C & P TELEPHONE COMPANY OF WA D.C. FLORIDA FLORALA TELEPHONE COMPANY - FLORIDA FRONTIER COMM. OF THE SOUTH-FL	3,091 8,889 4,657 79,880 488,329 35,613 34,736 3,265 9,212 8,741 12,704 3,087 0 1,808 14,169 450 1,240 17,295 6,479 8,977 41,015 14,155 33,301,276 26,700,010 26,700,010 6,948,000 6,948,000 11,885,000 11,885,000 120,859,194 26,538 74,944	3,391 8,876 5,885 83,443 622,543 34,470 40,397 3,720 10,759 9,196 14,232 3,745 0 1,866 16,574 469 1,327 21,902 10,105 7,774 52,764 12,485 36,105,680 28,697,160 28,697,160 7,431,445 7,431,445 7,431,445 7,431,445 7,431,445 7,431,445 7,431,445 7,431,445 7,431,445 7,431,445 7,431,445 7,431,445 7,431,445 7,431,445 7,431,445 7,431,445 7,431,445	3,392 10,028 6,224 90,189 659,909 37,432 50,469 4,129 11,404 11,842 15,511 4,163 0 2,391 18,235 554 1,499 20,507 9,940 8,861 59,406 16,217 42,266,333 31,638,584 31,638,584 8,325,138 8,325,138 12,825,686 169,141,555 56,535 98,308	3,235 10,028 7,092 97,371 698,869 40,477 63,104 4,632 16,714 13,018 17,538 4,807 217 2,165 22,927 878 2,788 24,593 12,429 9,802 65,610 21,347 48,411,870 33,040,741 33,040,741 8,646,916 12,556,263 12,556,263 208,329,401 65,993 107,156
461835 462181 462182 462184 462185 462186 462187 462188 462190 462192 462193 462199 462191 462201 462202 462203 462204 462207 462208 462209 465102  TOTAL 565010  TOTAL 575020  TOTAL 210291	2 2 2 2 2 2 2 2 2 2 2 2 2 2 2 2 2 2 2	SUNFLOWER TELEPHONE CO.,INC CO BIJOU TEL COOPERATIVE ASSOC. INC BLANCA TELEPHONE CO. DELTA COUNTY TELE-COMM INC. CENTURYTEL OF EAGLE, INC. EASTERN SLOPE RURAL TEL ASSN INC EL PASO COUNTY MUTUAL TEL CO FARMERS TEL CO, INC COLORADO HAXTUN TELEPHONE COMPANY BIG SANDY TELECOM INC. NUCLA-NATURITA TEL. CO. NUNN TEL. COMPANY SOUTH PARK TELEPHONE COMPANY PEETZ COOP. TEL. CO. PLAINS COOPERATIVE TEL. ASSOC. INC. RICO TEL. CO. ROGGEN TELEPHONE COOPERATIVE CO. THE RYE TELEPHONE CO. INC. COLUMBINE ACQ CORP DBA COLUMBINE TELECOM CO STRASBURG TEL. CO. CENTURY TELEPHONE OF COLORADO, INC. WIGGINS TEL. ASSOC. MOUNTAIN BELL-COLORADO  CONNECTICUT SOUTHERN NEW ENGLAND TEL.  DELAWARE DIAMOND STATE TEL. CO.  FLORIDA FLORALA TELEPHONE COMPANY-FLORIDA	3,091 8,889 4,657 79,880 488,329 35,613 34,736 3,265 9,212 8,741 12,704 3,087 0 1,808 14,169 450 1,240 17,295 6,479 8,977 41,015 14,155 33,301,276 26,700,010 26,700,010 6,948,000 11,885,000 11,885,000 1120,859,194 26,538	3,391 8,876 5,885 83,443 622,543 34,470 40,397 3,720 10,759 9,196 14,232 3,745 0 1,866 16,574 469 1,327 21,902 10,105 7,774 52,764 12,485 36,105,680 28,697,160 28,697,160 7,431,445 7,431,445 7,431,445 12,317,539 12,317,539 131,420,447 51,787	3,392 10,028 6,224 90,189 659,909 37,432 50,469 4,129 11,404 11,842 15,511 4,163 0 2,391 18,235 554 1,499 20,507 9,940 8,861 59,406 16,217 42,266,333 31,638,584 31,638,584 8,325,138 8,325,138 12,825,686 169,141,555 56,535	3,235 10,028 7,092 97,371 698,869 40,477 63,104 4,632 16,714 13,018 17,538 4,807 217 2,165 22,927 878 2,788 24,593 12,429 9,802 65,610 21,347 48,411,870 33,040,741 33,040,741 8,646,916 12,556,263 12,556,263 208,329,401 65,993

SACODE	TYPE	NAME BY STUDY AREA (IN THO	1995	1996	1997	1998
210329	2	CTC INC (CHI E)	114 624	124 727	121 020	146 626
	2 2	GTC, INC.(GULF) VISTA-UNITED TELECOMM. SYSTEMS	114,634 279,996	124,727	131,939	146,636 464,928
210330 210331	2	INDIANTOWN TEL. SYSTEM	18,981	371,609 19,770	406,569 20,249	21,085
210331	2	NORTHEAST FLORIDA TEL. CO., INC.	105,458	113,705	144,708	165,168
210333	2	ALLTEL FLORIDA INC.	783,910	838,516	903,587	914,908
210338	2	OUINCY TEL. COFL DIV.	275,337	306.788	311,478	61,783
210339	2	GTC, INC.(ST. JOSEPH)	260,787	291,392	329,846	369,377
210341	1	SPRINT-FLORIDA, INCORPORATED	4,473,493	4,622,615	19,414,347	29,685,159
215191	1	SOUTHERN BELL-FL	89,627,653	97,279,062	116,143,740	140,892,382
TOTAL		GEORGIA	75,854,368	87,446,753	104,285,071	122,035,276
220338	2	QUINCY TEL. COGA DIV.	13,251	13,620	14,938	15,493
220344	2	ALMA TEL. CO., INC.	85,506	91,789	120,825	125,001
220347	2	BRANTLEY TEL. CO., INC.	49,761	54,110	56,633	67,082
220348	2	BULLOCH CNTY. RURAL TEL. COOP., INC.	79,818	120,640	126,043	130,309
220351	2	CAMDEN TEL & TEL CO INC - GEORGIA	222,290	246,913	265,937	289,235
220354	2	CHICKAMAUGA TEL. CORP.	101,806	100,801	108,679	109,778
220355	2	CITIZENS TEL. CO., INCGA	59,571	65,215	67,335	71,090
220356	2	COASTAL UTILITIES INC	304,846	330,332	347,438	368,779
220357	2	ALLTEL GEORGIA INC.	483,535	595,316	895,258	969,488
220358	2	DARIEN TEL. CO., INC.	49,131	54,160	68,271	66,645
220360	2	ELLIJAY TEL. CO. FAIRMOUNT TELEPHONE CO. INC.	111,225	124,287	138,086	158,488
220362 220368	2 2	HART TEL. CO.	6,851 0	7,221 0	45,185 141,648	44,124 92,013
220369	2	COMSOUTH TELECOMMUNICATIONS, INC.	54,917	56,504	58,402	64,710
220309	2	INTERSTATE TEL. CO.	196,379	211,082	198,742	253,108
220371	2	PEMBROKE TEL. CO., INC.	190,579	0	63,118	98,493
220377	2	PINELAND TEL. COOP.	128,975	132,324	143,839	129,189
220378	2	PLANTERS RURAL TEL. COOP INC.	0	110,872	106,393	119,170
220379	2	PLANT TEL. CO.	93.802	107.986	76,431	74,505
220381	2	PUBLIC SERVICE TEL. CO.	145,142	159,928	170,490	201,543
220386	2	STANDARD TEL. CO.	553,909	612,037	683,990	733,434
220392	2	WAVERLY HALL TEL. CO., INC.	12,428	15,039	20,767	21,630
220394	2	WILKES TEL & ELECTRIC CO.	147,420	151,332	153,971	160,968
223036	1	GEORGIA ALLTEL TELECOM	877,324	903,663	1,053,336	1,070,654
223037	1	ALLTEL GEORGIA COMMUNICATIONS CORP.	3,058,032	3,277,190	4,097,992	4,465,374
225192	1	SOUTHERN BELL-GA	69,018,449	79,904,390	95,061,326	112,134,974
223172	•	SOCIALIAN BELL GI	07,010,447	, ,	, , , , , , , , , , , ,	, - ,
TOTAL		GUAM	0	0	1,643,389	1,644,104
	2					
TOTAL 663800 TOTAL	2	GUAM GUAM TELEPHONE AUTHORITY HAWAII	0	0	1,643,389	1,644,104 1,644,104 10,682,829
TOTAL 663800 TOTAL 623021	2	GUAM GUAM TELEPHONE AUTHORITY  HAWAII SANDWICH ISLES COMMUNICATIONS, INC.	0 0 8,933,118 0	9,060,644 0	1,643,389 1,643,389 10,166,113 0	1,644,104 1,644,104 10,682,829 535
TOTAL 663800 TOTAL 623021 623100	2 2 1	GUAM GUAM TELEPHONE AUTHORITY  HAWAII SANDWICH ISLES COMMUNICATIONS, INC. GTE HAWAIIAN TEL. CO. INC.	0 0 8,933,118 0 8,933,118	9,060,644 0 9,060,644	1,643,389 1,643,389 10,166,113 0 10,166,113	1,644,104 1,644,104 10,682,829 535 10,682,294
TOTAL 663800 TOTAL 623021	2	GUAM GUAM TELEPHONE AUTHORITY  HAWAII SANDWICH ISLES COMMUNICATIONS, INC.	0 0 8,933,118 0	9,060,644 0	1,643,389 1,643,389 10,166,113 0	1,644,104 1,644,104 10,682,829 535
TOTAL 663800  TOTAL 623021 623100 623205  TOTAL	2 1 2	GUAM GUAM TELEPHONE AUTHORITY  HAWAII SANDWICH ISLES COMMUNICATIONS, INC. GTE HAWAIIAN TEL. CO. INC. TELHAWAII, INC.  IDAHO	0 0 8,933,118 0 8,933,118 0 6,734,702	9,060,644 0 9,060,644 0 7,567,866	1,643,389 1,643,389 10,166,113 0 10,166,113 0 9,180,450	1,644,104 1,644,104 10,682,829 535 10,682,294 0
TOTAL 663800  TOTAL 623021 623100 623205  TOTAL 472213	2 1 2	GUAM GUAM TELEPHONE AUTHORITY  HAWAII SANDWICH ISLES COMMUNICATIONS, INC. GTE HAWAIIAN TEL. CO. INC. TELHAWAII, INC.  IDAHO ALBION TEL. CO. INC.	0 0 8,933,118 0 8,933,118 0 6,734,702 7,595	9,060,644 0 9,060,644 0 7,567,866 12,038	1,643,389 1,643,389 10,166,113 0 10,166,113 0 9,180,450 39,573	1,644,104 1,644,104 10,682,829 535 10,682,294 0 10,582,106 48,568
TOTAL 663800  TOTAL 623021 623100 623205  TOTAL 472213 472215	2 1 2 2 2 2 2	GUAM GUAM TELEPHONE AUTHORITY  HAWAII SANDWICH ISLES COMMUNICATIONS, INC. GTE HAWAIIAN TEL. CO. INC. TELHAWAII, INC.  IDAHO ALBION TEL. CO. INC. CAMBRIDGE TEL. CO.,INCID	0 0 8,933,118 0 8,933,118 0 6,734,702 7,595 4,291	9,060,644 0 9,060,644 0 7,567,866 12,038 5,727	1,643,389 1,643,389 10,166,113 0 10,166,113 0 9,180,450 39,573 11,861	1,644,104 1,644,104 10,682,829 535 10,682,294 0 10,582,106 48,568 15,969
TOTAL 663800  TOTAL 623021 623100 623205  TOTAL 472213 472215 472218	2 1 2 1 2 2 2 2 2	GUAM GUAM TELEPHONE AUTHORITY  HAWAII SANDWICH ISLES COMMUNICATIONS, INC. GTE HAWAIIAN TEL. CO. INC. TELHAWAII, INC.  IDAHO ALBION TEL. CO. INC. CAMBRIDGE TEL. CO.,INCID CUSTER TEL. COOPERATIVE INC.	0 0 8,933,118 0 8,933,118 0 6,734,702 7,595 4,291 12,602	0 0 9,060,644 0 9,060,644 0 7,567,866 12,038 5,727 13,482	1,643,389 1,643,389 10,166,113 0 10,166,113 0 9,180,450 39,573 11,861 14,052	1,644,104 1,644,104 10,682,829 535 10,682,294 0 10,582,106 48,568 15,969 14,384
TOTAL 663800  TOTAL 623021 623100 623205  TOTAL 472213 472215 472218 472220	2 1 2 2 2 2 2 2 2	GUAM GUAM TELEPHONE AUTHORITY  HAWAII SANDWICH ISLES COMMUNICATIONS, INC. GTE HAWAIIAN TEL. CO. INC. TELHAWAII, INC.  IDAHO ALBION TEL. CO. INC. CAMBRIDGE TEL. CO.,INCID CUSTER TEL. COOPERATIVE INC. FILER MUTUAL TELEPHONE COMPANY - ID	0 0 8,933,118 0 8,933,118 0 6,734,702 7,595 4,291 12,602 7,801	0 9,060,644 0 9,060,644 0 7,567,866 12,038 5,727 13,482 10,263	1,643,389 1,643,389 10,166,113 0 10,166,113 0 9,180,450 39,573 11,861 14,052 21,586	1,644,104 1,644,104 10,682,829 535 10,682,294 0 10,582,106 48,568 15,969 14,384 35,023
TOTAL 663800  TOTAL 623021 623100 623205  TOTAL 472213 472215 472218 472220 472222	2 1 2 2 2 2 2 2 2 2 2	GUAM GUAM TELEPHONE AUTHORITY  HAWAII SANDWICH ISLES COMMUNICATIONS, INC. GTE HAWAIIAN TEL. CO. INC. TELHAWAII, INC.  IDAHO ALBION TEL. CO. INC. CAMBRIDGE TEL. CO.,INCID CUSTER TEL. COOPERATIVE INC. FILER MUTUAL TELEPHONE COMPANY - ID FREMONT TELCOM CO.	0 0 8,933,118 0 8,933,118 0 6,734,702 7,595 4,291 12,602 7,801 0	0 0 9,060,644 0 9,060,644 0 7,567,866 12,038 5,727 13,482 10,263 1,186	1,643,389 1,643,389 10,166,113 0 10,166,113 0 9,180,450 39,573 11,861 14,052 21,586 31,641	1,644,104 1,644,104 10,682,829 535 10,682,294 0 10,582,106 48,568 15,969 14,384 35,023 31,536
TOTAL 663800  TOTAL 623021 623100 623205  TOTAL 472213 472215 472218 472220 472222 472223	2 1 2 2 2 2 2 2 2 2 2 2 2	GUAM GUAM TELEPHONE AUTHORITY  HAWAII  SANDWICH ISLES COMMUNICATIONS, INC. GTE HAWAIIAN TEL. CO. INC. TELHAWAII, INC.  IDAHO ALBION TEL. CO. INC. CAMBRIDGE TEL. CO.,INCID CUSTER TEL. COOPERATIVE INC. FILER MUTUAL TELEPHONE COMPANY - ID FREMONT TELCOM CO. CENTURYTEL OF THE GEM STATE - ID	0 0 8,933,118 0 8,933,118 0 6,734,702 7,595 4,291 12,602 7,801 0 6,181	9,060,644 0 9,060,644 0 7,567,866 12,038 5,727 13,482 10,263 1,186 7,157	1,643,389 1,643,389 10,166,113 0 10,166,113 0 9,180,450 39,573 11,861 14,052 21,586 31,641 6,565	1,644,104 1,644,104 10,682,829 535 10,682,294 0 10,582,106 48,568 15,969 14,384 35,023 31,536 6,944
TOTAL 663800  TOTAL 623021 623100 623205  TOTAL 472213 472215 472218 472220 472222 472223 472225	2 1 2 2 2 2 2 2 2 2 2 2 2 2 2 2	GUAM GUAM TELEPHONE AUTHORITY  HAWAII  SANDWICH ISLES COMMUNICATIONS, INC. GTE HAWAIIAN TEL. CO. INC. TELHAWAII, INC.  IDAHO ALBION TEL. CO. INC. CAMBRIDGE TEL. CO.,INCID CUSTER TEL. COOPERATIVE INC. FILER MUTUAL TELEPHONE COMPANY - ID FREMONT TELCOM CO. CENTURYTEL OF THE GEM STATE - ID CENTURY TELEPHONE OF IDAHO	0 0 8,933,118 0 8,933,118 0 6,734,702 7,595 4,291 12,602 7,801 0 6,181 28,275	9,060,644 0 9,060,644 0 7,567,866 12,038 5,727 13,482 10,263 1,186 7,157 29,970	1,643,389 1,643,389 10,166,113 0 10,166,113 0 9,180,450 39,573 11,861 14,052 21,586 31,641 6,565 30,771	1,644,104 1,644,104 10,682,829 535 10,682,294 0 10,582,106 48,568 15,969 14,384 35,023 31,536 6,944 31,413
TOTAL 663800  TOTAL 623021 623100 623205  TOTAL 472213 472215 472218 472220 472222 472223 472225 472225	2 1 2 2 2 2 2 2 2 2 2 2 2 2 2 2 2 2 2	GUAM GUAM TELEPHONE AUTHORITY  HAWAII  SANDWICH ISLES COMMUNICATIONS, INC. GTE HAWAIIAN TEL. CO. INC. TELHAWAII, INC.  IDAHO ALBION TEL. CO. INC. CAMBRIDGE TEL. CO.,INCID CUSTER TEL. COOPERATIVE INC. FILER MUTUAL TELEPHONE COMPANY - ID FREMONT TELCOM CO. CENTURYTEL OF THE GEM STATE - ID	0 0 8,933,118 0 8,933,118 0 6,734,702 7,595 4,291 12,602 7,801 0 6,181 28,275 1,932	9,060,644 0 9,060,644 0 7,567,866 12,038 5,727 13,482 10,263 1,186 7,157 29,970 2,640	1,643,389 1,643,389 10,166,113 0 10,166,113 0 9,180,450 39,573 11,861 14,052 21,586 31,641 6,565	1,644,104 1,644,104 10,682,829 535 10,682,294 0 10,582,106 48,568 15,969 14,384 35,023 31,536 6,944
TOTAL 663800  TOTAL 623021 623100 623205  TOTAL 472213 472215 472218 472222 472222 472223 472225 472226 472230	2 1 2 2 2 2 2 2 2 2 2 2 2 2 2 2	GUAM GUAM TELEPHONE AUTHORITY  HAWAII  SANDWICH ISLES COMMUNICATIONS, INC. GTE HAWAIIAN TEL. CO. INC. TELHAWAII, INC.  IDAHO ALBION TEL. CO. INC. CAMBRIDGE TEL. CO.,INCID CUSTER TEL. COOPERATIVE INC. FILER MUTUAL TELEPHONE COMPANY - ID FREMONT TELCOM CO. CENTURYTEL OF THE GEM STATE - ID CENTURY TELEPHONE OF IDAHO MIDVALE TEL. EXCH. INC.	0 0 8,933,118 0 8,933,118 0 6,734,702 7,595 4,291 12,602 7,801 0 6,181 28,275 1,932 5,206	9,060,644 0 9,060,644 0 7,567,866 12,038 5,727 13,482 10,263 1,186 7,157 29,970 2,640 5,393	1,643,389 1,643,389 10,166,113 0 10,166,113 0 9,180,450 39,573 11,861 14,052 21,586 31,641 6,565 30,771 6,446 9,295	1,644,104 1,644,104 10,682,829 535 10,682,294 0 10,582,106 48,568 15,969 14,384 35,023 31,536 6,944 31,413 7,191 9,675
TOTAL 663800  TOTAL 623021 623100 623205  TOTAL 472213 472215 472218 472220 472222 472223 472225 472225	2 1 2 2 2 2 2 2 2 2 2 2 2 2 2 2 2 2 2 2	GUAM GUAM TELEPHONE AUTHORITY  HAWAII  SANDWICH ISLES COMMUNICATIONS, INC. GTE HAWAIIAN TEL. CO. INC. TELHAWAII, INC.  IDAHO ALBION TEL. CO. INC. CAMBRIDGE TEL. CO.,INCID CUSTER TEL. COOPERATIVE INC. FILER MUTUAL TELEPHONE COMPANY - ID FREMONT TELCOM CO. CENTURYTEL OF THE GEM STATE - ID CENTURY TELEPHONE OF IDAHO MIDVALE TEL. EXCH. INC. POTLATCH TELEPHONE COMPANY INC.	0 0 8,933,118 0 8,933,118 0 6,734,702 7,595 4,291 12,602 7,801 0 6,181 28,275 1,932	9,060,644 0 9,060,644 0 7,567,866 12,038 5,727 13,482 10,263 1,186 7,157 29,970 2,640	1,643,389 1,643,389 10,166,113 0 10,166,113 0 9,180,450 39,573 11,861 14,052 21,586 31,641 6,565 30,771 6,446	1,644,104 1,644,104 10,682,829 535 10,682,294 0 10,582,106 48,568 15,969 14,384 35,023 31,536 6,944 31,413 7,191
TOTAL 663800  TOTAL 623021 623100 623205  TOTAL 472213 472215 472218 472220 472222 472223 472225 472223 472225 472230 472231	2 1 2 2 2 2 2 2 2 2 2 2 2 2 2 2 2 2 2 2	GUAM GUAM TELEPHONE AUTHORITY  HAWAII SANDWICH ISLES COMMUNICATIONS, INC. GTE HAWAIIAN TEL. CO. INC. TELHAWAII, INC.  IDAHO ALBION TEL. CO. INC. CAMBRIDGE TEL. CO.,INCID CUSTER TEL. COOPERATIVE INC. FILER MUTUAL TELEPHONE COMPANY - ID FREMONT TELCOM CO. CENTURYTEL OF THE GEM STATE - ID CENTURY TELEPHONE OF IDAHO MIDVALE TEL. EXCH. INC. POTLATCH TELEPHONE COMPANY INC. PROJECT MUTUAL TEL. COOP. ASSN.	0 0 8,933,118 0 8,933,118 0 6,734,702 7,595 4,291 12,602 7,801 0 6,181 28,275 1,932 5,206 93,040	0 9,060,644 0 9,060,644 0 7,567,866 12,038 5,727 13,482 10,263 1,186 7,157 29,970 2,640 5,393 115,275	1,643,389 1,643,389 1,643,389 10,166,113 0 10,166,113 0 9,180,450 39,573 11,861 14,052 21,586 31,641 6,565 30,771 6,446 9,295 138,837	1,644,104 1,644,104 10,682,829 535 10,682,294 0 10,582,106 48,568 15,969 14,384 35,023 31,536 6,944 31,413 7,191 9,675 167,535
TOTAL 663800  TOTAL 623021 623100 623205  TOTAL 472213 472215 472218 472222 472223 472225 472226 472230 472231 472231 472232 472233 472233 472233	2 1 2 2 2 2 2 2 2 2 2 2 2 2 2 2 2 2 2 2	GUAM GUAM TELEPHONE AUTHORITY  HAWAII  SANDWICH ISLES COMMUNICATIONS, INC. GTE HAWAIIAN TEL. CO. INC. TELHAWAII, INC.  IDAHO ALBION TEL. CO. INC. CAMBRIDGE TEL. CO.,INCID CUSTER TEL. COOPERATIVE INC. FILER MUTUAL TELEPHONE COMPANY - ID FREMONT TELCOM CO. CENTURYTEL OF THE GEM STATE - ID CENTURY TELEPHONE OF IDAHO MIDVALE TEL. EXCH. INC. POTLATCH TELEPHONE COMPANY INC. PROJECT MUTUAL TEL. COOP. ASSN. DIRECT COMMUNICATIONS ROCKLAND, INC. RURAL TELEPHONE COMPANY - ID TROY TELEPHONE COMPANY	0 0 8,933,118 0 8,933,118 0 6,734,702 7,595 4,291 12,602 7,801 0 6,181 28,275 1,932 5,206 93,040 2,235 754 2,952	0 0 9,060,644 0 9,060,644 0 7,567,866 12,038 5,727 13,482 10,263 1,186 7,157 29,970 2,640 5,393 115,275 4,106 867 3,316	1,643,389 1,643,389 1,643,389 10,166,113 0 10,166,113 0 9,180,450 39,573 11,861 14,052 21,586 31,641 6,565 30,771 6,446 9,295 138,837 10,942 767 3,498	1,644,104 1,644,104 10,682,829 535 10,682,294 0 10,582,106 48,568 15,969 14,384 35,023 31,536 6,944 31,413 7,191 9,675 167,535 22,722 1,124 3,610
TOTAL 663800  TOTAL 623021 623100 623205  TOTAL 472213 472215 472218 472220 472222 472223 472225 472226 472230 472231 472231 472232 472233 472234 472234 472295	2 1 2 2 2 2 2 2 2 2 2 2 2 2 2 2 2 2 2 2	GUAM GUAM TELEPHONE AUTHORITY  HAWAII  SANDWICH ISLES COMMUNICATIONS, INC. GTE HAWAIIAN TEL. CO. INC. TELHAWAII, INC.  IDAHO  ALBION TEL. CO. INC. CAMBRIDGE TEL. CO.,INCID CUSTER TEL. COOPERATIVE INC. FILER MUTUAL TELEPHONE COMPANY - ID FREMONT TELCOM CO. CENTURYTEL OF THE GEM STATE - ID CENTURY TELEPHONE OF IDAHO MIDVALE TEL. EXCH. INC. POTLATCH TELEPHONE COMPANY INC. PROJECT MUTUAL TEL. COOP. ASSN. DIRECT COMMUNICATIONS ROCKLAND, INC. RURAL TELEPHONE COMPANY - ID TROY TELEPHONE COMPANY SILVER STAR TEL. CO. INCID	0 0 8,933,118 0 8,933,118 0 6,734,702 7,595 4,291 12,602 7,801 0 6,181 28,275 1,932 5,206 93,040 2,235 754 2,952 1,638	0 0 9,060,644 0 9,060,644 0 7,567,866 12,038 5,727 13,482 10,263 1,186 7,157 29,970 2,640 5,393 115,275 4,106 867 3,316 1,758	1,643,389 1,643,389 1,643,389 10,166,113 0 10,166,113 0 9,180,450 39,573 11,861 14,052 21,586 31,641 6,565 30,771 6,446 9,295 138,837 10,942 767 3,498 11,639	1,644,104 1,644,104 10,682,829 535 10,682,294 0 10,582,106 48,568 15,969 14,384 35,023 31,536 6,944 31,413 7,191 9,675 167,535 22,722 1,124 3,610 37,456
TOTAL 663800  TOTAL 623021 623100 623205  TOTAL 472213 472215 472218 472220 472222 472223 472225 472226 472230 472231 472231 472231 472232 472233 472234 472234 472235 472234	2 1 2 2 2 2 2 2 2 2 2 2 2 2 2 2 2 2 2 2	GUAM GUAM TELEPHONE AUTHORITY  HAWAII  SANDWICH ISLES COMMUNICATIONS, INC. GTE HAWAIIAN TEL. CO. INC. TELHAWAII, INC.  IDAHO  ALBION TEL. CO. INC. CAMBRIDGE TEL. CO.,INCID CUSTER TEL. COOPERATIVE INC. FILER MUTUAL TELEPHONE COMPANY - ID FREMONT TELCOM CO. CENTURYTEL OF THE GEM STATE - ID CENTURY TELEPHONE OF IDAHO MIDVALE TEL. EXCH. INC. POTLATCH TELEPHONE COMPANY INC. PROJECT MUTUAL TEL. COOP. ASSN. DIRECT COMMUNICATIONS ROCKLAND, INC. RURAL TELEPHONE COMPANY - ID TROY TELEPHONE COMPANY - ID TROY TELEPHONE COMPANY SILVER STAR TEL. CO. INCID GTE NORTHWEST INC IDAHO	0 0 8,933,118 0 8,933,118 0 6,734,702 7,595 4,291 12,602 7,801 0 6,181 28,275 1,932 5,206 93,040 2,235 754 2,952 1,638 779,821	9,060,644 0 9,060,644 0 7,567,866 12,038 5,727 13,482 10,263 1,186 7,157 29,970 2,640 5,393 115,275 4,106 867 3,316 1,758 882,374	1,643,389 1,643,389 1,643,389 10,166,113 0 10,166,113 0 9,180,450 39,573 11,861 14,052 21,586 31,641 6,565 30,771 6,446 9,295 138,837 10,942 767 3,498 11,639 1,114,795	1,644,104 1,644,104 1,644,104 10,682,829 535 10,682,294 0 10,582,106 48,568 15,969 14,384 35,023 31,536 6,944 31,413 7,191 9,675 167,535 22,722 1,124 3,610 37,456 1,297,261
TOTAL 663800  TOTAL 623021 623100 623205  TOTAL 472213 472215 472218 472220 472222 472223 472223 472225 472223 472230 472231 472232 472233 472234 472234 472295 472416 472423	2 1 2 2 2 2 2 2 2 2 2 2 2 2 2 2 2 2 2 2	GUAM GUAM TELEPHONE AUTHORITY  HAWAII  SANDWICH ISLES COMMUNICATIONS, INC. GTE HAWAIIAN TEL. CO. INC. TELHAWAII, INC.  IDAHO  ALBION TEL. CO. INC. CAMBRIDGE TEL. CO.,INCID CUSTER TEL. COOPERATIVE INC. FILER MUTUAL TELEPHONE COMPANY - ID FREMONT TELCOM CO. CENTURYTEL OF THE GEM STATE - ID CENTURY TELEPHONE OF IDAHO MIDVALE TEL. EXCH. INC. POTLATCH TELEPHONE COMPANY INC. PROJECT MUTUAL TEL. COOP. ASSN. DIRECT COMMUNICATIONS ROCKLAND, INC. RURAL TELEPHONE COMPANY - ID TROY TELEPHONE COMPANY SILVER STAR TEL. CO. INCID GTE NORTHWEST INC IDAHO INLAND TELEPHONE COMPANY - ID	0 0 8,933,118 0 8,933,118 0 6,734,702 7,595 4,291 12,602 7,801 0 6,181 28,275 1,932 5,206 93,040 2,235 754 2,952 1,638 779,821 2,755	0 9,060,644 0 9,060,644 0 7,567,866 12,038 5,727 13,482 10,263 1,186 7,157 29,970 2,640 5,393 115,275 4,106 867 3,316 1,758 882,374 3,194	1,643,389 1,643,389 1,643,389 10,166,113 0 10,166,113 0 9,180,450 39,573 11,861 14,052 21,586 31,641 6,565 30,771 6,446 9,295 138,837 10,942 767 3,498 11,639 1,114,795 3,463	1,644,104 1,644,104 1,644,104 10,682,829 535 10,682,294 0 10,582,106 48,568 15,969 14,384 35,023 31,536 6,944 31,413 7,191 9,675 167,535 22,722 1,124 3,610 37,456 1,297,261 4,939
TOTAL 663800  TOTAL 623021 623100 623205  TOTAL 472213 472215 472218 472220 472222 472223 472223 472225 472223 472223 472231 472232 472233 472234 472235 472416	2 1 2 2 2 2 2 2 2 2 2 2 2 2 2 2 2 2 2 2	GUAM GUAM TELEPHONE AUTHORITY  HAWAII  SANDWICH ISLES COMMUNICATIONS, INC. GTE HAWAIIAN TEL. CO. INC. TELHAWAII, INC.  IDAHO  ALBION TEL. CO. INC. CAMBRIDGE TEL. CO.,INCID CUSTER TEL. COOPERATIVE INC. FILER MUTUAL TELEPHONE COMPANY - ID FREMONT TELCOM CO. CENTURYTEL OF THE GEM STATE - ID CENTURY TELEPHONE OF IDAHO MIDVALE TEL. EXCH. INC. POTLATCH TELEPHONE COMPANY INC. PROJECT MUTUAL TEL. COOP. ASSN. DIRECT COMMUNICATIONS ROCKLAND, INC. RURAL TELEPHONE COMPANY - ID TROY TELEPHONE COMPANY SILVER STAR TEL. CO. INCID GTE NORTHWEST INC IDAHO INLAND TELEPHONE COMPANY - ID CITIZENS TELECOMMUNICATIONS COMPANY OF IDAHO	0 0 8,933,118 0 8,933,118 0 6,734,702 7,595 4,291 12,602 7,801 0 6,181 28,275 1,932 5,206 93,040 2,235 754 2,952 1,638 779,821 2,755 84,619	0 9,060,644 0 9,060,644 0 7,567,866 12,038 5,727 13,482 10,263 1,186 7,157 29,970 2,640 5,393 115,275 4,106 867 3,316 1,758 882,374 3,194 84,730	1,643,389 1,643,389 1,643,389 10,166,113 0 10,166,113 0 9,180,450 39,573 11,861 14,052 21,586 31,641 6,565 30,771 6,446 9,295 138,837 10,942 767 3,498 11,639 1,114,795 3,463 88,967	1,644,104 1,644,104 10,682,829 535 10,682,294 0 10,582,106 48,568 15,969 14,384 35,023 31,536 6,944 31,413 7,191 9,675 167,535 22,722 1,124 3,610 37,456 1,297,261 4,939 128,000
TOTAL 663800  TOTAL 623021 623100 623205  TOTAL 472213 472215 472218 472220 472222 472223 472225 472223 472225 472231 472231 472232 472233 472234 472234 472234 472234 472235 472234 472237 472237 47237 472423 472423 472423 472423 472423 472423 472423 472423 472423 472423 472423 472423	2 1 2 2 2 2 2 2 2 2 2 2 2 2 2 2 2 2 2 2	GUAM GUAM TELEPHONE AUTHORITY  HAWAII  SANDWICH ISLES COMMUNICATIONS, INC. GTE HAWAIIAN TEL. CO. INC. TELHAWAII, INC.  IDAHO ALBION TEL. CO. INC. CAMBRIDGE TEL. CO.,INCID CUSTER TEL. COOPERATIVE INC. FILER MUTUAL TELEPHONE COMPANY - ID FREMONT TELCOM CO. CENTURYTEL OF THE GEM STATE - ID CENTURY TELEPHONE OF IDAHO MIDVALE TEL. EXCH. INC. POTLATCH TELEPHONE COMPANY INC. PROJECT MUTUAL TEL. COOP. ASSN. DIRECT COMMUNICATIONS ROCKLAND, INC. RURAL TELEPHONE COMPANY - ID TROY TELEPHONE COMPANY SILVER STAR TEL. CO. INCID GTE NORTHWEST INC IDAHO INLAND TELEPHONE COMPANY - ID CITIZENS TELECOMMUNICATIONS COMPANY OF IDAHO MOUNTAIN BELL-IDAHO	0 0 8,933,118 0 8,933,118 0 6,734,702 7,595 4,291 12,602 7,801 0 6,181 28,275 1,932 5,206 93,040 2,235 754 2,952 1,638 779,821 2,755 84,619 5,294,260	0 9,060,644 0 9,060,644 0 7,567,866 12,038 5,727 13,482 10,263 1,186 7,157 29,970 2,640 5,393 115,275 4,106 867 3,316 1,758 882,374 3,194 84,730 5,920,643	1,643,389 1,643,389 1,643,389 10,166,113 0 10,166,113 0 9,180,450 39,573 11,861 14,052 21,586 31,641 6,565 30,771 6,446 9,295 138,837 10,942 767 3,498 11,639 1,114,795 3,463 88,967 7,064,796	1,644,104 1,644,104 1,644,104 10,682,829 535 10,682,294 0 10,582,106 48,568 15,969 14,384 35,023 31,536 6,944 31,413 7,191 9,675 167,535 22,722 1,124 3,610 37,456 1,297,261 4,939 128,000 8,025,287
TOTAL 663800  TOTAL 623021 623100 623205  TOTAL 472213 472215 472218 472220 472222 472223 472223 472225 472223 472223 472231 472232 472233 472234 472235 472416	2 1 2 2 2 2 2 2 2 2 2 2 2 2 2 2 2 2 2 2	GUAM GUAM TELEPHONE AUTHORITY  HAWAII  SANDWICH ISLES COMMUNICATIONS, INC. GTE HAWAIIAN TEL. CO. INC. TELHAWAII, INC.  IDAHO  ALBION TEL. CO. INC. CAMBRIDGE TEL. CO.,INCID CUSTER TEL. COOPERATIVE INC. FILER MUTUAL TELEPHONE COMPANY - ID FREMONT TELCOM CO. CENTURYTEL OF THE GEM STATE - ID CENTURY TELEPHONE OF IDAHO MIDVALE TEL. EXCH. INC. POTLATCH TELEPHONE COMPANY INC. PROJECT MUTUAL TEL. COOP. ASSN. DIRECT COMMUNICATIONS ROCKLAND, INC. RURAL TELEPHONE COMPANY - ID TROY TELEPHONE COMPANY SILVER STAR TEL. CO. INCID GTE NORTHWEST INC IDAHO INLAND TELEPHONE COMPANY - ID CITIZENS TELECOMMUNICATIONS COMPANY OF IDAHO	0 0 8,933,118 0 8,933,118 0 6,734,702 7,595 4,291 12,602 7,801 0 6,181 28,275 1,932 5,206 93,040 2,235 754 2,952 1,638 779,821 2,755 84,619	0 9,060,644 0 9,060,644 0 7,567,866 12,038 5,727 13,482 10,263 1,186 7,157 29,970 2,640 5,393 115,275 4,106 867 3,316 1,758 882,374 3,194 84,730	1,643,389 1,643,389 1,643,389 10,166,113 0 10,166,113 0 9,180,450 39,573 11,861 14,052 21,586 31,641 6,565 30,771 6,446 9,295 138,837 10,942 767 3,498 11,639 1,114,795 3,463 88,967	1,644,104 1,644,104 10,682,829 535 10,682,294 0 10,582,106 48,568 15,969 14,384 35,023 31,536 6,944 31,413 7,191 9,675 167,535 22,722 1,124 3,610 37,456 1,297,261 4,939 128,000
TOTAL 663800  TOTAL 623021 623100 623205  TOTAL 472213 472215 472218 472220 472222 472223 472225 472223 472225 472231 472231 472232 472233 472234 472234 472234 472234 472235 472234 472237 472237 47237 472423 472423 472423 472423 472423 472423 472423 472423 472423 472423 472423 472423	2 1 2 2 2 2 2 2 2 2 2 2 2 2 2 2 2 2 2 2	GUAM GUAM TELEPHONE AUTHORITY  HAWAII  SANDWICH ISLES COMMUNICATIONS, INC. GTE HAWAIIAN TEL. CO. INC. TELHAWAII, INC.  IDAHO ALBION TEL. CO. INC. CAMBRIDGE TEL. CO.,INCID CUSTER TEL. COOPERATIVE INC. FILER MUTUAL TELEPHONE COMPANY - ID FREMONT TELCOM CO. CENTURYTEL OF THE GEM STATE - ID CENTURY TELEPHONE OF IDAHO MIDVALE TEL. EXCH. INC. POTLATCH TELEPHONE COMPANY INC. PROJECT MUTUAL TEL. COOP. ASSN. DIRECT COMMUNICATIONS ROCKLAND, INC. RURAL TELEPHONE COMPANY - ID TROY TELEPHONE COMPANY SILVER STAR TEL. CO. INCID GTE NORTHWEST INC IDAHO INLAND TELEPHONE COMPANY - ID CITIZENS TELECOMMUNICATIONS COMPANY OF IDAHO MOUNTAIN BELL-IDAHO	0 0 8,933,118 0 8,933,118 0 6,734,702 7,595 4,291 12,602 7,801 0 6,181 28,275 1,932 5,206 93,040 2,235 754 2,952 1,638 779,821 2,755 84,619 5,294,260	0 9,060,644 0 9,060,644 0 7,567,866 12,038 5,727 13,482 10,263 1,186 7,157 29,970 2,640 5,393 115,275 4,106 867 3,316 1,758 882,374 3,194 84,730 5,920,643	1,643,389 1,643,389 1,643,389 10,166,113 0 10,166,113 0 9,180,450 39,573 11,861 14,052 21,586 31,641 6,565 30,771 6,446 9,295 138,837 10,942 767 3,498 11,639 1,114,795 3,463 88,967 7,064,796	1,644,104 1,644,104 1,644,104 10,682,829 535 10,682,294 0 10,582,106 48,568 15,969 14,384 35,023 31,536 6,944 31,413 7,191 9,675 167,535 22,722 1,124 3,610 37,456 1,297,261 4,939 128,000 8,025,287
TOTAL 663800  TOTAL 623021 623100 623205  TOTAL 472213 472215 472218 472220 472222 472223 472223 472225 472223 472231 472232 472233 472234 472234 472295 472416 472423 474427 475103 475162	2 1 2 2 2 2 2 2 2 2 2 2 2 2 2 2 2 2 2 2	GUAM GUAM TELEPHONE AUTHORITY  HAWAII SANDWICH ISLES COMMUNICATIONS, INC. GTE HAWAIIAN TEL. CO. INC. TELHAWAII, INC.  IDAHO ALBION TEL. CO. INC. CAMBRIDGE TEL. CO.,INCID CUSTER TEL. COOPERATIVE INC. FILER MUTUAL TELEPHONE COMPANY - ID FREMONT TELCOM CO. CENTURYTEL OF THE GEM STATE - ID CENTURY TELEPHONE OF IDAHO MIDVALE TEL. EXCH. INC. POTLATCH TELEPHONE COMPANY INC. PROJECT MUTUAL TEL. COOP. ASSN. DIRECT COMMUNICATIONS ROCKLAND, INC. RURAL TELEPHONE COMPANY - ID TROY TELEPHONE COMPANY SILVER STAR TEL. CO. INC ID GTE NORTHWEST INC IDAHO INLAND TELEPHONE COMPANY - ID CITIZENS TELECOMMUNICATIONS COMPANY OF IDAHO MOUNTAIN BELL-IDAHO PACIFIC NORTHWEST BELL-IDAHO	0 0 8,933,118 0 8,933,118 0 6,734,702 7,595 4,291 12,602 7,801 0 6,181 28,275 1,932 5,206 93,040 2,235 754 2,952 1,638 779,821 2,755 84,619 5,294,260 398,746	0 9,060,644 0 9,060,644 0 7,567,866 12,038 5,727 13,482 10,263 1,186 7,157 29,970 2,640 5,393 115,275 4,106 867 3,316 1,758 882,374 3,194 84,730 5,920,643 463,744	1,643,389 1,643,389 1,643,389 10,166,113 0 10,166,113 0 9,180,450 39,573 11,861 14,052 21,586 31,641 6,565 30,771 6,446 9,295 138,837 10,942 767 3,498 11,639 1,114,795 3,463 88,967 7,064,796 570,957	1,644,104 1,644,104 1,644,104 10,682,829 535 10,682,294 0 10,582,106 48,568 15,969 14,384 35,023 31,536 6,944 31,413 7,191 9,675 167,535 22,722 1,124 3,610 37,456 1,297,261 4,939 128,000 8,025,287 693,470
TOTAL 663800  TOTAL 623021 623100 623205  TOTAL 472213 472215 472218 472222 472223 472223 472225 472223 472225 472230 472231 472232 472233 472234 472234 472234 472234 472234 472236 472231 472234 472236 472231 472236 472231 472232 472233 472234 472234 472236 472423 47427 475103 475162	2 1 2 2 2 2 2 2 2 2 2 2 2 2 2 2 2 2 2 2	GUAM GUAM TELEPHONE AUTHORITY  HAWAII  SANDWICH ISLES COMMUNICATIONS, INC. GTE HAWAIIAN TEL. CO. INC. TELHAWAII, INC.  IDAHO  ALBION TEL. CO. INC. CAMBRIDGE TEL. CO.,INCID CUSTER TEL. COOPERATIVE INC. FILER MUTUAL TELEPHONE COMPANY - ID FREMONT TELCOM CO. CENTURYTEL OF THE GEM STATE - ID CENTURY TELEPHONE OF IDAHO MIDVALE TEL. EXCH. INC. POTLATCH TELEPHONE COMPANY INC. PROJECT MUTUAL TEL. COOP. ASSN. DIRECT COMMUNICATIONS ROCKLAND, INC. RURAL TELEPHONE COMPANY - ID TROY TELEPHONE COMPANY SILVER STAR TEL. CO. INC ID GTE NORTHWEST INC IDAHO INLAND TELEPHONE COMPANY - ID CITIZENS TELECOMMUNICATIONS COMPANY OF IDAHO MOUNTAIN BELL-IDAHO PACIFIC NORTHWEST BELL-IDAHO  ILLINOIS  ALHAMBRA-GRANTFORK TEL. CO.	0 0 8,933,118 0 8,933,118 0 6,734,702 7,595 4,291 12,602 7,801 0 6,181 28,275 1,932 5,206 93,040 2,235 754 2,952 1,638 779,821 2,755 84,619 5,294,260 398,746	0 9,060,644 0 9,060,644 0 7,567,866 12,038 5,727 13,482 10,263 1,186 7,157 29,970 2,640 5,393 115,275 4,106 867 3,316 1,758 882,374 3,194 84,730 5,920,643 463,744 107,609,455 4,839	1,643,389 1,643,389 1,643,389 10,166,113 0 10,166,113 0 9,180,450 39,573 11,861 14,052 21,586 31,641 6,565 30,771 6,446 9,295 138,837 10,942 767 3,498 11,639 1,114,795 3,463 88,967 7,064,796 570,957	1,644,104 1,644,104 1,644,104 10,682,829 535 10,682,294 0 10,582,106 48,568 15,969 14,384 35,023 31,536 6,944 31,413 7,191 9,675 167,535 22,722 1,124 3,610 37,456 1,297,261 4,939 128,000 8,025,287 693,470
TOTAL 663800  TOTAL 623021 623100 623205  TOTAL 472213 472215 472218 472220 472222 472223 472225 472223 472225 472230 472231 472232 472233 472234 472295 472416 472423 472423 472423 472423 472423 472423 472423 472423 472423 472423 472423 472423 472423 472423 472423 472423 472423 472423 473103 475162	2 1 2 2 2 2 2 2 2 2 2 2 2 2 2 2 2 2 2 2	GUAM GUAM TELEPHONE AUTHORITY  HAWAII  SANDWICH ISLES COMMUNICATIONS, INC. GTE HAWAIIAN TEL. CO. INC. TELHAWAII, INC.  IDAHO ALBION TEL. CO. INC. CAMBRIDGE TEL. CO.,INCID CUSTER TEL. COOPERATIVE INC. FILER MUTUAL TELEPHONE COMPANY - ID FREMONT TELCOM CO. CENTURYTEL OF THE GEM STATE - ID CENTURY TELEPHONE OF IDAHO MIDVALE TEL. EXCH. INC. POTLATCH TELEPHONE COMPANY INC. PROJECT MUTUAL TEL. COOP. ASSN. DIRECT COMMUNICATIONS ROCKLAND, INC. RURAL TELEPHONE COMPANY - ID TROY TELEPHONE COMPANY SILVER STAR TEL. CO. INCID GTE NORTHWEST INC IDAHO INLAND TELEPHONE COMPANY - ID CITIZENS TELECOMMUNICATIONS COMPANY OF IDAHO MOUNTAIN BELL-IDAHO PACIFIC NORTHWEST BELL-IDAHO  ILLINOIS  ALHAMBRA-GRANTFORK TEL. CO. CASS COUNTY TEL. CO.	0 0 8,933,118 0 8,933,118 0 6,734,702 7,595 4,291 12,602 7,801 0 6,181 28,275 1,932 5,206 93,040 2,235 754 2,952 1,638 779,821 2,755 84,619 5,294,260 398,746	0 0 9,060,644 0 9,060,644 0 7,567,866 12,038 5,727 13,482 10,263 1,186 7,157 29,970 2,640 5,393 115,275 4,106 867 3,316 1,758 882,374 3,194 84,730 5,920,643 463,744	1,643,389 1,643,389 1,643,389 10,166,113 0 10,166,113 0 9,180,450 39,573 11,861 14,052 21,586 31,641 6,565 30,771 6,446 9,295 138,837 10,942 767 3,498 11,639 1,114,795 3,463 88,967 7,064,796 570,957	1,644,104 1,644,104 1,644,104 10,682,829 535 10,682,294 0 10,582,106 48,568 15,969 14,384 35,023 31,536 6,944 31,413 7,191 9,675 167,535 22,722 1,124 3,610 37,456 1,297,261 4,939 128,000 8,025,287 693,470  113,367,014 4,156 24,028
TOTAL 663800  TOTAL 623021 623100 623205  TOTAL 472213 472213 472215 472222 472223 472225 472226 472230 472231 472232 472233 472234 472295 472416 472423 474427 475103 475162	2 1 2 2 2 2 2 2 2 2 2 2 2 2 2 2 2 2 2 2	GUAM GUAM TELEPHONE AUTHORITY  HAWAII  SANDWICH ISLES COMMUNICATIONS, INC. GTE HAWAIIAN TEL. CO. INC. TELHAWAII, INC.  IDAHO ALBION TEL. CO. INC. CAMBRIDGE TEL. CO.,INCID CUSTER TEL. COOPERATIVE INC. FILER MUTUAL TELEPHONE COMPANY - ID FREMONT TELCOM CO. CENTURYTEL OF THE GEM STATE - ID CENTURY TELEPHONE OF IDAHO MIDVALE TEL. EXCH. INC. POTLATCH TELEPHONE COMPANY INC. PROJECT MUTUAL TEL. COOP. ASSN. DIRECT COMMUNICATIONS ROCKLAND, INC. RURAL TELEPHONE COMPANY - ID TROY TELEPHONE COMPANY SILVER STAR TEL. CO. INCID GTE NORTHWEST INC IDAHO INLAND TELEPHONE COMPANY - ID CITIZENS TELECOMMUNICATIONS COMPANY OF IDAHO MOUNTAIN BELL-IDAHO PACIFIC NORTHWEST BELL-IDAHO  ILLINOIS ALHAMBRA-GRANTFORK TEL. CO. CASS COUNTY TEL. CO. CENTRAL TEL. CO. OF IL	0 0 8,933,118 0 8,933,118 0 6,734,702 7,595 4,291 12,602 7,801 0 6,181 28,275 1,932 5,206 93,040 2,235 754 2,952 1,638 779,821 2,755 84,619 5,294,260 398,746	0 0 9,060,644 0 9,060,644 0 7,567,866 12,038 5,727 13,482 10,263 1,186 7,157 29,970 2,640 5,393 115,275 4,106 867 3,316 1,758 882,374 3,194 84,730 5,920,643 463,744	1,643,389 1,643,389 1,643,389 10,166,113 0 10,166,113 0 9,180,450 39,573 11,861 14,052 21,586 31,641 6,565 30,771 6,446 9,295 138,837 10,942 767 3,498 11,639 1,114,795 3,463 88,967 7,064,796 570,957	1,644,104 1,644,104 1,644,104 10,682,829 535 10,682,294 0 10,582,106 48,568 15,969 14,384 35,023 31,536 6,944 31,413 7,191 9,675 167,535 22,722 1,124 3,610 37,456 1,297,261 4,939 128,000 8,025,287 693,470  113,367,014 4,156 24,028 0
TOTAL 663800  TOTAL 623021 623100 623205  TOTAL 472213 472215 472218 472220 472222 472223 472225 472223 472225 472230 472231 472232 472233 472234 472295 472416 472423 472423 472423 472423 472423 472423 472423 472423 472423 472423 472423 472423 472423 472423 472423 472423 472423 472423 473103 475162	2 1 2 2 2 2 2 2 2 2 2 2 2 2 2 2 2 2 2 2	GUAM GUAM TELEPHONE AUTHORITY  HAWAII  SANDWICH ISLES COMMUNICATIONS, INC. GTE HAWAIIAN TEL. CO. INC. TELHAWAII, INC.  IDAHO ALBION TEL. CO. INC. CAMBRIDGE TEL. CO.,INCID CUSTER TEL. COOPERATIVE INC. FILER MUTUAL TELEPHONE COMPANY - ID FREMONT TELCOM CO. CENTURYTEL OF THE GEM STATE - ID CENTURY TELEPHONE OF IDAHO MIDVALE TEL. EXCH. INC. POTLATCH TELEPHONE COMPANY INC. PROJECT MUTUAL TEL. COOP. ASSN. DIRECT COMMUNICATIONS ROCKLAND, INC. RURAL TELEPHONE COMPANY - ID TROY TELEPHONE COMPANY SILVER STAR TEL. CO. INCID GTE NORTHWEST INC IDAHO INLAND TELEPHONE COMPANY - ID CITIZENS TELECOMMUNICATIONS COMPANY OF IDAHO MOUNTAIN BELL-IDAHO PACIFIC NORTHWEST BELL-IDAHO  ILLINOIS  ALHAMBRA-GRANTFORK TEL. CO. CASS COUNTY TEL. CO.	0 0 8,933,118 0 8,933,118 0 6,734,702 7,595 4,291 12,602 7,801 0 6,181 28,275 1,932 5,206 93,040 2,235 754 2,952 1,638 779,821 2,755 84,619 5,294,260 398,746	0 0 9,060,644 0 9,060,644 0 7,567,866 12,038 5,727 13,482 10,263 1,186 7,157 29,970 2,640 5,393 115,275 4,106 867 3,316 1,758 882,374 3,194 84,730 5,920,643 463,744	1,643,389 1,643,389 1,643,389 10,166,113 0 10,166,113 0 9,180,450 39,573 11,861 14,052 21,586 31,641 6,565 30,771 6,446 9,295 138,837 10,942 767 3,498 11,639 1,114,795 3,463 88,967 7,064,796 570,957	1,644,104 1,644,104 1,644,104 10,682,829 535 10,682,294 0 10,582,106 48,568 15,969 14,384 35,023 31,536 6,944 31,413 7,191 9,675 167,535 22,722 1,124 3,610 37,456 1,297,261 4,939 128,000 8,025,287 693,470  113,367,014 4,156 24,028

1996

1997

1998

SACODE TYPE NAME

Bricobb	1112	THINE	1775	1770	1///	1770
341009	2	C-R TEL. CO.	6,217	7,176	7,176	7,176
341011	2	FRONTIER COMM. OF LAKESIDE, INC.	5,552	5,829	6,906	7,706
341012	2	FLAT ROCK MUTUAL TELEPHONE COMPANY	2,024	1,885	3,122	1,970
341015	1	GTE NORTH INC ILLINOIS	5,159,771	5,423,704	5,829,785	6,478,087
341020	2	GRAFTON TEL. CO.	2,990	3,614	6,055	3,574
341023	2	GRIDLEY TEL. CO.	6,630	8,857	11,187	11,183
341025	2	SHAWNEE TEL. CO.	35,536	33,151	37,300	54,829
341026	2	HARRISONVILLE TEL. CO.	0	149,001	171,612	211,234
341032	2	HOME TEL. COST. JACOB	3,097	3,895	6,149	6,197
341036 341037	1 2	CONTEL OF IL, INC. DBA GTE IL ILLINOIS CONS. TEL. CO.	1,183,864 762,179	1,181,290 823,994	1,181,761 823,994	1,192,754 823,994
341037	2	FRONTIER COMM. OF ILLINOIS, INC.	18,769	19,100	18,755	30,101
341043	2	LA HARPE TEL. CO.	6,657	7,954	8,992	8,897
341045	2	LEAF RIVER TEL. CO.	2,198	2,387	2,158	2,065
341048	2	MCNABB TEL. CO.	1,789	1,840	3,215	1,935
341049	2	MADISON TEL. CO.	5,061	5,061	5,061	8,747
341055	2	FRONTIER COMMMIDLAND, INC.	21,431	21,737	22,310	26,982
341057	2	GALLATIN RIVER COMMUNICATIONS L.L.C.	0	0	0	0
341058	2	MONTROSE MUTUAL TEL. CO.	9,080	9,523	9,523	9,523
341060	2	MOULTRIE INDEPENDENT TEL. CO.	4,273	5,080	5,437	4,706
341061	2	FRONTIER COMM. OF MT. PULASKI, INC.	10,775	13,192	14,978	16,505
341065	2	ODIN TEL. EXCHANGE, INC.	6,043	6,026	6,129	6,301
341066	2	ONEIDA TEL. EXCHANGE	3,222	3,904	3,904	3,892
341067	2	FRONTIER COMM. OF ORION, INC.	16,125	18,875	20,187	21,318
341073	2	FRONTIER COMMPRAIRIE, INC.	5,916	6,795	9,011	9,749
341079	2	FRONTIER COMMSCHUYLER, INC.	21,885	28,367	29,841	29,808
341088 341091	2	WABASH TEL. COOP., INC. WOODHULL COMMUNITY TEL. CO.	32,250 4,611	36,629 4,913	36,629 5,781	36,629 5,781
341091	2 2	YATES CITY TEL. CO.	4,611	2,944	3,168	3,781
343035	2	GTE SOUTH INC ILLINOIS	311,614	305,433	320,662	538
345070	1	ILLINOIS BELL TEL CO	93,616,291	97,420,680	99,532,013	104,287,547
343070	1	ILLINOIS BLEETEE CO	73,010,271	77,420,000	77,332,013	104,207,347
TOTAL		INDIANA	42,620,393	45,427,208	49,639,130	52,755,629
320742	2	BLOOMINGDALE HOME TEL. CO. INC.	5,394	5,135	5,286	5,458
320747	2	CENTRAL INDIANA TEL. CO., INC.	32,696	37,019	37,915	39,409
320753	2	CLAY CTY RURAL TEL. COOP. INC.	40,690	47,346	49,006	95,122
320759	2	DAVIESS-MARTIN CTY RURAL TEL CORP	31,174	34,679	38,526	37,419
320772	1	GTE NORTH INC INDIANA	8,165,587	8,438,533	8,928,933	10,024,032
320776	2	COMM. CORP. OF INDIANA	147,077	165,300	195,505	209,713
320779	2	CONTEL OF INDIANA, INC.	1,660,669	1,636,450	1,593,531	1,634
320788	2	MERCHANTS & FARMERS TEL. CO.	3,416	4,334	5,028	8,829
320797 320800	2 2	NEW PARIS TEL., INC.	17,365 91,386	18,128 94,913	18,889 102,955	19,797 116,275
320800	2	NORTHWESTERN INDIANA TEL. CO. INC. CENTURY TELEPHONE OF ODON, INC.	16,719	94,913 16,786	102,933	17,451
320801	2	SOUTHEASTERN IND. RURAL TEL. COOP INC.	48,714	50,960	53,887	55,144
320819	2	FRONTIER COMM. OF THORNTOWN, INC.	25,449	26,328	26,600	24,960
320828	1	UNITED TEL. CO. OF INDIANA, INC.	1,782,402	1,816,056	1,953,532	2,272,150
323034	1	CONTEL OF SOUTH, INC. DBA GTE SYSTEMS OF IN	56,043	56,906	61,221	129,648
325080	1	INDIANA BELL TEL CO	30,495,612	32,978,335	36,551,181	39,698,588
			,,	,,		
TOTAL		IOWA	15,354,535	15,990,632	18,800,089	21,062,086
351105	2	AYRSHIRE FMRS. MUT. TEL. CO.	1,154	1,115	1,173	1,111
351106	2	ALPINE COMMUNICATIONS, L.C.	0	0	47,789	60,221
351110	2	BERNARD TEL. CO., INC.	7,449	7,725	3,504	3,939
351127	2	CENTRAL TELEPHONE COMPANY - IOWA	425,422	457,577	572,262	689,605
351186	1	GTE NORTH INC IOWA	791,163	799,988	886,228	1,092,734
351207	1	CONTEL OF IA, INC., DBA GTE IA	603,352	615,612	663,359	725,782
351229	2 2	LOST NATION - ELWOOD TEL. CO.	2,438 2,593	3,156 2,404	2,325 2,446	2,434 2,161
351316 351327	2	UNITED FARMERS TEL. CO. WEBB-DICKENS TEL. CORP.	1,309	1,286	1,294	1,178
351341	2	FRONTIER COMMSCHUYLER, INC.	8,071	9,367	8,969	10,040
351346	2	ACE TEL. ASSNIA	25,689	26,269	27,120	28,323
351790	2	CONTEL OF KANSAS DBA CONTEL SYSTEM OF IOWA	519,415	537,909	665,321	778
351888	2	GRAND RIVER MUT. TEL. CORPIA	49,243	52,412	78,330	75,051
355141	1	NORTHWESTERN BELL-IA	12,917,236	13,475,812	15,839,969	18,368,728
			,,	,,	,,	,,
TOTAL		IZ A NIC A C	15 425 252	10 222 626	22 501 902	25 152 794
TOTAL 411317	2	KANSAS THE UTC OF IOWA DBA UTC OF EASTERN KANSAS	17,437,353 324,081	19,333,636 348,890	22,501,802 377,359	25,152,784 336,451
411317	2	BLUE VALLEY TELEPHONE COMPANY	13,701	12,488	377,339 11,743	11,614
411746	2	CUNNINGHAM TELEPHONE CO. INC.	7,652	6,820	8,215	7,002
411764	2	ELKHART TELEPHONE COMPANY INC.	10,306	13,172	15,019	15,685
411777	2	GOLDEN BELT TELEPHONE ASSN. INC.	15,155	14,859	21,508	28,526
411781	2	H & B COMMUNICATIONS INC.	6,535	5,782	5,917	4,272
411782	2	HOME TELEPHONE COMPANY INC.	3,411	7,343	8,031	9,378

			BY STUDY AREA (IN THOUSANDS)			
SACODE	TYPE	NAME	1995	1996	1997	1998
411705	2	I D M TELEDIJONE COMBANIVING	12.147	11.000	11 441	20.701
411785 411788	2 2	J. B. N. TELEPHONE COMPANY INC.	12,147	11,988 12,247	11,441 12,247	20,791 13,349
411/88	2	KANOKLA TEL. ASSOC. INC KS MADISON TEL. CO. INC KS	11,441 4,055	4,908	4,841	13,349 5,976
411807	2	MOKAN DIAL, INC KS	11,532	11,725	18,203	26,090
411808	2	MOUNDRIDGE TEL. CO.	11,332	17,812	20,029	19,025
411809	2	MUTUAL TELEPHONE COMPANY	1,808	1,950	2,281	2,873
411814	2	PEOPLES MUTUAL TEL. COKS	6,836	7,850	8,033	11,470
411817	2	PIONEER TELEPHONE ASSOCIATION		122,254	152,997	120,165
411818	2	CRAW-KAN TELEPHONE COOP INC-		76,368	78,148	91,831
411826	2	RURAL TEL. SERVICE CO.,INC.	31,817	34,159	34,159	55,183
411827	2	S & T TEL. COOP. ASSN.	6,998	7,196	12,464	11,827
411829	2	S & A TEL. CO.,INC.	3,789	3,757	4,216	6,947
411831	2	SOUTH CENTRAL TEL. ASSN. INCKS		9,506	9,375	14,104
411833	2	SOUTHERN KANSAS TEL. CO.,INC.	21,099	21,761	19,419	20,864
411835	2	SUNFLOWER TEL. CO.,INC.	27,286	26,236	30,600	29,897
411840	2	TWIN VALLEY TEL. INCKS	8,933	8,919	9,112	8,542
411841	2	UNITED TELEPHONE ASSN. INC.	26,732	26,976	26,549	25,145
411842	2	UNITED TELEPHONE CO OF KS	556,880	554,040	557,986	850,649
411847	2	WHEAT STATE TELEPHONE, INC.	11,722	11,722	11,722	14,585
411849	2	WILSON TELEPHONE COMPANY INC.	8,692	7,887	7,916	6,286
411852	2	ZENDA TELEPHONE COMPANY INC.	1,516	1,561	1,668	1,894
411957	2	THE UTC OF MO DBA UTC OF SE. KS	47,797	49,659	49,659	49,873
412030	2	TOTAH TELEPHONE CO. INC.	4,068	4,568	7,647	7,792
415214	1	SOUTHWESTERN BELL-KANSAS	16,041,677	17,889,235	20,963,297	23,324,701
TOTAL		KENELCKY	20.062.102	24.592.046	29 (47 020	42.792.691
TOTAL 260402	2	KENTUCKY ALLTEL KENTUCKY, INC.	30,963,103 312,471	34,582,046 318,252	38,647,930 349,893	42,782,681 375,754
260407	1	GTE SOUTH INC KENTUCKY	5,845,024	6,141,308	6,398,815	6,809,770
260410	2	CONTEL KY, INC. DBA GTE KENTUCH		1,243,101	1,530,492	1,644
260411	2	LESLIE COUNTY TEL. CO., INC.	161,347	166,695	150.094	156,192
265061	1	CINCINNATI BELL-KENTUCKY	3.167.375	3.463.676	3,780,526	5,218,356
265182	1	SOUTH CENTRAL BELL-KENTUCKY	20,538,424	23,249,014	26,438,110	30,220,965
TOTAL		LOUISIANA	44,238,364	46,902,508	51,944,942	60,919,241
270423	2	CENTRAL LOUISIANA TELEPHONE C		221,098	226,581	231,279
270424	2	CENTURY TEL. OF SOUTHEAST LA, II		144,549	150,234	156,026
270425	2	CAMERON TEL. CO LA	58,798	60,091	69,505	105,993
270427	2	CENTURY TEL. OF CHATHAM, INC.	9,432	8,659	9,018	9,187
270429	2	EAST ASCENSION TEL. CO.	353,885	377,882	380,898	426,559
270430	2	ELIZABETH TEL. CO., INC.	32,353	34,623	37,825	44,581
270431	2	CADDOAN TELEPHONE COMPANY	84,699	100,827	103,088	105,550
270433	2	LAFOURCHE TEL. CO.	118,497	126,611	151,274	188,484
270434	2	CENTURY TEL. OF EVANGELINE, INC	· · · · · · · · · · · · · · · · · · ·	449,401	463,423	478,533
270435 270436	2 2	NORTHEAST LOUISIANA TEL. CO., IN		6,892	7,133 70,372	10,302
270438	2	CENTURY TEL. OF NORTH LOUISIAN RESERVE TEL. CO.	A, INC. 68,747 48,501	68,711	52,323	71,348 53,600
270438	2	CENTURY TELEPHONE OF RINGGOLI		42,051 0	20,092	,
270449	2	CENTURY TEL. CO. OF EAST LA	29,568	34,520	35,508	19,889 35,111
270441	2	STAR TEL. CO., INC.	29,308	56,568	66,710	71,411
270441	2	CENTURY TEL. OF SOUTHWEST LA, I		48,066	49,204	50,114
275183	1	SOUTH CENTRAL BELL-LA	42,620,933	45,121,958	50,051,756	58,861,274
273103		SOCIAL CENTRALE BEEF EN	12,020,733	13,121,730	50,051,750	30,001,271
TOTAL		MAINE	6,171,224	6,974,190	8,242,946	9,956,592
100002	2	BRYANT POND TEL. CO.	0	0	0	38,552
100003	2	LINCOLNVILLE TEL. CO.	54,311	60,439	61,239	72,325
100004	2	CHINA TEL. CO.	14,670	15,447	16,428	17,788
100007	2	ISLAND TEL. CO.	2,305	2,213	2,079	2,148
100010	2	HAMPDEN TEL. CO.	25,418	27,954	29,350	31,029
100011	2	HARTLAND & ST. ALBANS TEL. CO.	16,942	23,044	23,816	26,723
100024	2	SOMERSET TEL. CO.	59,970	73,699	106,839	113,902
100025	2	STANDISH TEL. CO.	95,427	104,982	83,066	91,984
100027	2	UNION RIVER TEL. CO.	5,559	5,170	5,330	5,647
100029	2	UNITY TEL. CO., INC.	20,917	28,016	36,282	40,677
100031	2	WARREN TEL. CO.	10,784	11,906	13,262	18,197
100034	2	WEST PENOBSCOT TEL. & TEL. CO. MAINE (CONT.)	10,116	13,272	14,936	26,154
103313	2	NORTHLAND TEL. CO. OF MAINE	142,008	158,547	182,705	249,900
103315	2	MID MAINE TELECOM, INC.	35,781	39,948	46,035	54,622
105111	1	NEW ENGLAND TELMAINE	5,677,015	6,409,552	7,621,580	9,166,945
		NA PARA AND		24		
TOTAL	1	MARYLAND	60,268,367	61,697,709	63,386,230	68,510,518
185030	1	C & P TEL. CO. OF MD	60,268,367	61,697,709	63,386,230	68,510,518
TOTAL		MASSACHUSETTS	49,894,396	50,083,448	54,363,805	66,633,057
110037	2	RICHMOND TEL. CO.	6,619	7,398	6,843	12,417
			*,**	. ,	.,	, .

SACODE TYPE NAME 1996 1997 1998 115112 1 NEW ENGLAND TEL.-MA 49,887,777 50,076,050 54,356,962 66,620,640 75.039.980 79.155.225 82,698,856 TOTAL MICHIGAN 84,666,078 310671 CENTURY TEL. MIDWEST, INC. 151,742 166,246 173,952 180,612 2 COMM. CORP. OF MICHIGAN 310672 71,019 0 0 0 2 ISLAND TEL. CO. 2,967 2,999 3,556 310677 4.585 2 310679 BLOOMINGDALE TEL. CO. 6,470 6,528 6,774 5,996 2 CHIPPEWA COUNTY TEL. CO. 310680 4,478 5,553 7,968 7,274 310682 2 C, C & S TELCO, INC. - MICHIGAN 159.580 173,959 206,977 279.258 2 3,916 310683 CARR TEL. CO. 3,734 3,803 3,138 310685 2 CHATHAM TEL. CO.-MI 18,289 17,805 17,784 17,287 2 310689 CENTURYTEL OF UPPER MICHIGAN 0 0 135,639 310691 2 DEERFIELD FARMERS TEL. CO. 15,513 16,765 17 778 19.010 310695 GTE NORTH INC. - MICHIGAN 5,401,309 5,568,111 6,040,525 6,637,096 310702 2 CENTURY TEL. OF MICHIGAN, INC. 298,092 329,216 347,849 365,317 310704 2 ACE TEL. CO. OF MI. INC. 14,690 14.553 14.156 16.182 2 MIDWAY TEL. CO. 310711 3,670 4,679 3.789 3,865 2 30,874 310713 HIAWATHA TEL. CO. 31,411 32,342 32,860 310714 OGDEN TEL. CO. 3,889 4,090 4,392 4,290 310717 2 ONTONAGON COUNTY TEL. CO. 33.961 26.586 25.434 25.044 PENINSULA TEL. CO.-MI 2 10,701 10,006 310720 8,758 10,231 310721 2 PIGEON TEL. CO. 3,790 4,315 4,818 5,487 2 310726 SHIAWASSEE TEL. CO. 67.147 0 0 0 SPRINGPORT TEL. CO. 2,015 2 2,043 2 552 310728 2,232 310732 2 UPPER PENINSULA TEL. CO. 20,283 21,097 20,534 24,419 WALDRON TEL. CO. 310734 3,600 3,727 3,825 5,425 2 WINN TEL. CO. 1.879 310737 1.781 1.794 1.866 WOLVERINE TEL. CO. 310738 2 71,642 72,820 75,377 76,233 313033 1 CONTEL OF SOUTH, INC. DBA GTE SYSTEMS OF MI 389,427 389,398 437,460 477,339 315090 MICHIGAN BELL TEL CO 68,388,385 72,279,041 75,234,723 76,186,745 TOTAL MINNESOTA 36,050,727 38,412,024 43,166,658 46,448,241 CONTEL OF MINNESOTA, INC. 361140 827,289 1,099,666 1,215,305 954,562 361186 1 GTE NORTH INC. - MINNESOTA 22,671 24,040 23,667 28,724 65,171 361346 2 ACE TEL. ASSN.-MN 61,432 71,059 75,244 2 361350 ARVIG TEL. CO. 53,933 57,269 60,021 60,642 2 361357 BLACKDUCK TEL. CO. 8.988 9,683 9 920 9 980 2 CENTRAL TELEPHONE COMPANY - MN 361367 1,354,493 1,451,083 1,661,565 1,861,492 361370 CLARA CITY TEL. EXCH. CO. 11,509 11,474 11.587 11,564 2 361374 ARROWHEAD COMM. CORP. 2,253 3,507 3,812 4.323 2 361385 EAST OTTER TAIL TEL. CO. 107,606 110,829 120,404 128,465 361387 EMILY COOP. TEL. CO. 4,581 4,795 4,584 4,606 361391 2 FELTON TEL. CO., INC. 7,936 6,445 6,240 7,710 361395 2 GARDEN VALLEY TEL. CO. 92,806 96,842 95.320 93.955 2 361399 GRANADA TEL. CO. 830 883 1,313 1,085 2 361410 JOHNSON TELEPHONE COMPANY 7,842 8,118 8,956 8,895 LAKEDALE TELEPHONE COMPANY 53,046 361414 57,913 60,505 62,055 361433 2 MID STATE TELEPHONE COMPANY 59.084 63.655 67.418 83.389 NEW ULM TELECOM, INC 2 361442 84,907 103,456 109,689 118,746 361445 2 CENTURYTEL OF MINNESOTA, INC. 286,966 0 0 0 361451 2 PAUL BUNYAN RURAL TEL. COOP. 85,910 90,127 89,753 94,168 PEOPLES TELEPHONE COMPANY - MN 2 9.280 361453 11,173 0 0 2 361454 PINE ISLAND TELEPHONE COMPANY 25,712 29.584 33,037 36,035 361456 2 UNITED TELEPHONE CO OF MINN 1,468,964 1,543,294 1,699,012 2,014,501 361483 2 SLEEPY EYE TEL. CO. 32,934 35,804 41,993 36.617 2 TWIN VALLEY-ULEN TEL CO INC. 361491 24,975 23,074 22.965 23,807 NORTHWESTERN BELL-MINNESOTA 365142 1 31,652,516 33,660,621 37,858,572 40,163,416 TOTAL MISSISSIPPI 21,173,220 22,684,585 25,027,407 28,814,145 280446 BAY SPRINGS TEL. CO., INC. 183,932 209,230 196,018 211,526 280452 2 DELTA TEL. CO., INC. 44,594 47,908 51.550 48,473 ALLTEL MISSISSIPPI INC. 2 138,059 280453 138,059 168.398 190,871 280454 FRANKLIN TEL. CO., INC.-MS 80,939 91,934 96,000 102,327 MISSISSIPPI (CONT.) 280456 GEORGETOWN TELE, CO., INC. 3,748 1.897 3,763 1.880 2 LAKESIDE TEL. CO., INC. 280457 3,694 3,703 4,030 4,279 280458 2 CENTURY TEL. OF NORTH MISSISSIPPI, INC. 259,437 306,921 336,686 368,097 2 280461 NOXAPATER TEL. CO. 16,706 17,247 17,756 18,554 2 280466 11.856 SLEDGE TEL, CO., INC 11.706 10.982 12.538 283301 2 SOUTHEAST MISSISSIPPI TEL. CO. 36,570 38,816 38,845 56,434 SOUTH CENTRAL BELL-MISSISSIPPI 285184 20,393,835 21,817,905 24,107,448 27,794,205 TOTAL MISSOURI 44,746,242 48,218,933 52,240,701 57,412,569 BPS TELEPHONE COMPANY 420463 0 5,509 24,385 24,533 2 CASS COUNTY TELEPHONE COMPANY 420472 0 38,622 37.116 38,759

GAGODE	TYDE	BY STUDY AREA (IN THOUSANDS		1006	1007	1000
SACODE	TYPE	NAME	1995	1996	1997	1998
421186	1	GTE NORTH INC MISSOURI	1,125,782	1,127,426	1,371,402	1,721,239
421789	2	THE KS STATE TEL CO DBA CONTEL OF E. MO	49,199	29,000	13,255	17
421807	2	MOKAN DIAL, INC MO	11,032	10,996	12,196	14,121
421846	1	CONTEL SYSTEMS MO DBA GTE SYSTEMS OF MO	407,799	479,568	544,451	660,843
421864	2	CHARITON VALLEY TELEPHONE CO.	45,876	41,923	46,069	42,044
421865	2	CITIZENS TELEPHONE CO - MISSOURI	27,847	29,210	31,372	28,214
421866	2	OZARK TELEPHONE COMPANY		3,521	4,517	5,859
			0			
421882	2	FIDELITY TELEPHONE COMPANY	106,153	112,371	139,668	142,824
421885	2	ALLTEL MISSOURI INC.	402,574	419,990	439,707	459,693
421886	2	GOODMAN TEL. CO.	6,648	6,202	5,677	6,443
421888	2	GRAND RIVER MUTUAL TEL CORP - MO	109,552	121,691	109,110	130,846
421890	2	GREEN HILLS TELEPHONE CORP.	0	0	16,472	17,857
421901	2	KINGDOM TELEPHONE COMPANY	23,694	28,175	30,365	33,446
421908	2	LE-RU TELEPHONE COMPANY	5,456	6,176	5,648	6,431
421912	2	MCDONALD COUNTY TELEPHONE CO.	0,430	0,170	0	0,431
421914	2	MARK TWAIN RURAL TELEPHONE CO.	0	19,363	21,239	20,169
421917	2	MID-MISSOURI TELEPHONE CO.	0	0	15,085	15,426
421922	2	CONTEL OF MISSOURI, INC.	1,279,915	1,382,810	1,949,898	2,557,201
421928	2	NEW LONDON TEL. CO.	3,932	3,278	3,471	6,184
421929	2	HOLWAY TELEPHONE COMPANY	3,720	2,830	3,114	2,947
421931	2	NORTHEAST MISSOURI RURAL TEL. CO.	21,764	32,802	51,130	50,969
421934	2	ORCHARD FARM TELEPHONE COMPANY	7,451	8,175	8,972	9,093
421949		STEELVILLE TEL. EXCH. INC.	33,693	36,561	43,852	,
	2					43,852
421951	2	STOUTLAND TELEPHONE COMPANY	6,971	7,451	7,551	7,945
421957	2	UNITED TELEPHONE CO. OF MISSOURI	2,163,146	2,300,556	2,300,556	2,725,436
425213	1	SOUTHWESTERN BELL-MISSOURI	38,904,037	41,964,728	45,004,424	48,640,178
TOTAL		MONTANA	4,746,431	5,161,196	6,062,124	6,821,906
482235	2	BLACKFOOT TEL. COOPERATIVE INC.	31,352	31,418	33,003	34,653
		HOT SPRINGS TEL. CO.				
482241	2		3,298	3,756	5,190	5,508
482242	2	INTERBEL TEL. COOPERATIVE INC.	10,433	11,118	11,704	12,721
482244	2	LINCOLN TEL. CO. INC.	3,142	3,555	3,436	3,508
482246	2	MID-RIVERS TEL. COOPERATIVE INC.	63,622	65,518	65,377	68,597
482247	2	NEMONT TELEPHONE COOP MONTANA	103,352	79,709	78,533	77,494
482248	2	NORTHERN TEL. COOP INC MT	7,823	7,970	7,378	7,328
482249	2	CENTURYTEL OF MONTANA, INC.	562,341	618,358	609,175	634,002
482250	2	PROJECT TEL. CO.	27,398	27,407	32,403	34,792
482251	2	RANGE TEL. COOP INCMT	26,494	29,849	30,879	31,034
482254	2	SOUTHERN MONTANA TEL. CO.	2,539	2,747	2,744	2,830
482255	2	3-RIVERS TEL. COOPERATIVE INC.	93,413	104,242	87,093	88,415
482257	2	TRIANGLE TEL. COOPERATIVE ASSN. INC.	58,506	70,638	63,669	61,569
483308	2	CLARK FORK TELECOMMUNICATIONS, INC.	37,260	38,507	41,694	43,752
483310	2	CENTRAL MONTANA COMMUNICATIONS, INC.	37,988	45,087	46,995	49,603
484322	2	CITIZENS TELECOMMUNICATIONS CO. OF MONTANA	67,374	64,256	67,469	68,089
485104	1	MOUNTAIN BELL-MONTANA	3,610,096	3,957,061	4,875,381	5,598,012
403104	1	WOONTAIN BELL-WONTAINA	3,010,090	3,937,001	4,073,301	3,390,012
TOTAL		NEDD ACIZA	11 257 727	10.154.067	14.005.202	15.006.055
TOTAL		NEBRASKA	11,356,737	12,154,967	14,005,382	15,286,055
371186	1	GTE NORTH INC NEBRASKA	420,456	455,917	563,681	628,840
371516	2	ARAPAHOE TELEPHONE COMPANY	6,873	7,259	15,497	21,406
371517	2	ARLINGTON TELEPHONE COMPANY	5,310	6,307	1,133	1,443
371518	2	ELSIE COMMUNICATIONS, INC.	0	0	1,133	1,443
371524	2	BLAIR TELEPHONE COMPANY	45,041	61,614	84,064	111,995
371525	2	THREE RIVER TELCO	7,223	7,158	7,569	7,569
371526	2	CAMBRIDGE TELEPHONE COMPANY - NE	8,761	11,116	11,768	13,598
371531	2	CLARKS TELEPHONE COMPANY	4,965	5,235	5,496	5,745
371534	2	COZAD TELEPHONE COMPANY	16,648	18,341	19,845	20,837
371536	2	CURTIS TELEPHONE COMPANY	5,403	5,855	5,983	6,061
371537	2	DALTON TEL. CO.,INC.	5,212	5,040	5,301	4,836
371540	2	DILLER TELEPHONE COMPANY	3,790	3,929	4,489	4,860
371542	2	EASTERN NEBRASKA TELEPHONE COMPANY	16,755	17,037	18,642	23,064
371553	2	GLENWOOD TELEPHONE MEMBERSHIP CORP.	17,790	19,309	19,903	19,903
0,1000		NEBRASKA (CONT.)	17,770	17,007	17,700	17,700
371557	2	HARTMAN TELEPHONE EXCHANGES INC.	1,938	1,904	1,917	1,919
						,
371558	2	HEMINGFORD COOP. TELEPHONE COMPANY	9,970	9,932	9,983	10,025
371567	2	KEYSTONE-ARTHUR TELEPHONE COMPANY	1,146	1,152	1,408	1,989
371568	1	ALIANT COMMUNICATIONS CO.	2,717,538	2,934,370	3,271,720	3,622,768
371574	2	NEBRASKA CENTRAL TELEPHONE COMPANY	45,863	45,543	64,004	52,609
371577	2	GREAT PLAINS COMMUNICATIONS, INC.	151,224	149,318	180,140	230,989
371586	2	ROCK COUNTY TEL. CO.	6,538	7,743	8,209	8,925
371591	2	SOUTHEAST NEBRASKA TEL. CO.	37,062	37,399	38,303	37,253
371592	2	STANTON TEL. CO.,INC.	6,359	6,957	8,710	10,383
371595	2	UNITED TELEPHONE CO. OF THE WEST-NE	289,229	301,117	317,311	344,831
371597	2	WAUNETA TEL. CO.				
			3,793	3,950	3,849	3,519
372455	2	BENKELMAN TELEPHONE COMPANY INC.	8,779	9,358	9,510	8,291
375143	1	NORTHWESTERN BELL-NEBRASKA	7,513,071	8,022,106	9,325,818	10,080,954

SACODE TYPE NAME 1995 1996 1997 1998

TOTAL		NEVADA	13,352,480	14,461,527	16,665,853	22,436,184
552220	2	FILER MUTUAL TELEPHONE COMPANY - NV	2,569	1,794	3,292	5,279
552223	2	CENTURYTEL OF THE GEM STATE-NV	3,195	3,241	3,672	3,836
552233	2	RURAL TELEPHONE COMPANY - NV	1,797	2,431	1,867	1,765
552284	2	BEEHIVE TELEPHONE COMPANY, INC., NV	774	840	879	2,138
552302	1	CONTEL OF CALIFORNIA - NEVADA CENTRAL TELEPHONE COMPANY - NEVADA	198,597	198,597	198,597	198,597 16,030,452
552348 552349	1 2	CHURCHILL CO. TEL. & TEL. SYSTEM	9,347,890 95,408	9,873,530 102,123	10,929,010 115,211	10,030,432
552351	2	LINCOLN COUNTY TELEPHONE SYSTEM INC.	8,746	9,494	9,655	10,243
552353	2	MOAPA VALLEY TELEPHONE COMPANY	19,798	23,462	26,200	28,191
552356	2	RIO VIRGIN TELEPHONE COMPANY	18,898	28,512	34,034	67,374
553304	2	HUMBOLDT TELEPHONE COMPANY	137	2,558	2,836	3,138
554431	2	CITIZENS TELECOMMUNICATIONS OF NEVADA-NORTH	162,351	208,954	322,649	249,756
554432	2	CITIZENS TELECOMMUNICATIONS OF NEVADA-SOUTH	10,851	10,851	11,393	18,894
555173	1	NEVADA BELL	3,481,469	3,995,141	5,006,559	5,694,838
TOTAL		NEW HAMPSHIRE	6,483,026	7,500,858	9,386,902	11,576,892
120038	2	BRETTON WOODS TEL. CO.	561	554	554	554
120039	2	GRANITE STATE TEL., INC.	48,981	64,973	68,932	78,771
120040	2	CHICHESTER TEL. CO.	7,677	8,655	9,109	9,714
120045	2	KEARSARGE TEL. CO.	30,700	41,045	45,404	59,477
120046	2 2	MERIDEN TEL. CO.	1,658	2,688	3,154	3,448
120047 120049	2	MERRIMACK COUNTY TEL. CO. UNION TEL. CO.	30,659 23,474	37,233 25,877	23,283 28,098	59,457 80,701
120049	2	WILTON TEL. CO NH	23,474 17,419	18,121	32,536	34.658
123321	2	MCTA, INC.	27,385	29,571	55,630	80,711
125321	1	NEW ENGLAND TELNH	6,294,512	7,272,141	9,120,201	11,169,402
TOTAL		NEW JERSEY	56,066,610	64,518,976	75,163,199	84,583,678
160135	2	WARWICK VALLEY TEL. CONJ	44,194	46,663	49,852	49,852
160138	1	UNITED TEL. CO. OF NJ, INC.	1,138,416	1,191,708	1,299,907	2,281,957
165120	1	NEW JERSEY BELL	54,884,000	63,280,605	73,813,440	82,251,869
TOTAL		NEW MEXICO	11,225,186	12,136,398	14,049,897	14,418,831
492066	2	DELL TELEPHONE CO-OP. INCNM	1,475	1,842	1,892	1,925
492080	1	GTE SOUTHWEST INC NEW MEXICO	526,916	531,375	838,189	825,670
492176	2	VALLEY TELEPHONE COOPERATIVE INC-NM	7,466	8,675	8,213	8,675
492177	2	CONTEL OF THE WEST - NEW MEXICO	243,144	253,594	323,244	357
492259	2	BACA VALLEY TEL. CO.	3,173	3,392	3,635	4,775
492262 492263	2 2	E.N.M.R. TEL COOP. INCNM	68,114 17,609	81,945 19,869	84,245 21,488	92,965
492264	2	LA JICARITA RURAL TEL. COOP. INC. LEACO RURAL TEL. COOPERATIVE INC.	3,736	4,222	7,936	23,459 8,941
492265	2	TULAROSA BASIN TELEPHONE COMPANY, INC.	0,730	18,546	47,449	53,354
492268	2	WESTERN NEW MEXICO TEL. CO., INC.	32,293	39,608	46,519	51,716
492270	2	PENASCO VALLEY TEL. COOPERATIVE INC.	15,240	15,561	13,149	13,132
492272	2	ROOSEVELT COUNTY RURAL TEL. COOP.,INC.	14,171	16,226	28,774	42,030
492274	2	CENTURY TELEPHONE OF SOUTHWEST, INCNM	16,715	22,474	23,737	25,445
494449	2	NAVAJO COMMUNICATIONS CO INC-NM	13,966	14,256	14,256	12,927
495105	1	MOUNTAIN BELL-NEW MEXICO	10,261,166	11,104,813	12,587,172	13,253,460
TOTAL		NEW YORK	172,560,890	181,388,263	203,103,455	204,694,562
150071	2	ARMSTRONG TEL. CONY	0	22,183	21,842	20,385
150072	2	AU SABLE VALLEY TEL. CO. INC.	29,402	29,359	29,548	32,562
150073	2	BERKSHIRE TEL. CORP.	54,201	56,615	59,020	62,289
150077	2	CHAMPLAIN TEL. CO.	27,910	39,554	47,704	47,955
150078	2	CHAUTAUQUA & ERIE TEL. CORP.	84,676	84,845	84,693	89,132
150079	2	CHAZY & WESTPORT TEL. CORP.	34,135	33,848	34,372	37,937
150081	2	CITIZENS TEL. CO. OF HAMMOND, NY NEW YORK (CONT.)	6,338	5,654	7,748	7,805
150084	2	TACONIC TEL. CORP.	169,272	188,788	137,040	142,546
150085	2	CROWN POINT TEL. CORP.	7,343	7,535	7,787	8,141
150089	2	DEPOSIT TELEPHONE CO. INC.	80,229	82,041	84,589	87,549
150091	2	DUNKIRK AND FREDONIA TEL. CO.	102,000	109,859	116,946	121,677
150092	2	EDWARDS TELEPHONE CO. INC.	11,697	13,783	14,617	18,873
150093	2	EMPIRE TELEPHONE CORP - NEW YORK	51,703	51,095	55,192	63,267
150095	2	THE FISHERS ISLAND TEL. CO.	1,610	1,812	1,724	1,377
150097	2 2	GERMANTOWN TEL. CO., INC.	16,742	18,612	46,709 5,676	47,849
150099 150100	2	HANCOCK TEL. CONY FRONTIER COMM. OF NY, INC.	11,300 686,318	5,598 770,099	5,676 818,265	5,868 902,886
150100	2	MARGARETVILLE TEL. CO. INC.	15,491	17,204	18,475	20,028
150104	2	MIDDLEBURGH TELEPHONE CO.	32,860	32,178	32,752	32,715
150105	2	ALLTEL NEW YORK INC FULTON	611,595	645,481	716,634	713,756
150100	2	NEWPORT TEL. CO.,INC.	35,241	37,007	38,227	68,059
	2	NICHOLVILLE TEL. CO. INC.	22,618	23,316	24,605	26,288
150108				,		

8 - 37

SACODE	TVDE	NAME	1995	1996	1997	1998
SACODE	TYPE	NAME	1995	1996	1997	1998
150100	•	ALLEEL MENLYODIC DIG. LAMEGROUNI	(16.062	610.000		co c 4 c 5
150109	2	ALLTEL NEW YORK INC JAMESTOWN	616,862	619,022	664,675	696,465
150110	2	OGDEN TELEPHONE COMPANY - NY	314,246	266,446	266,446	266,446
150111	2	ONEIDA COUNTY RURAL TEL. CO.	39,102	47,001	48,861	51,808
150113	2	ALLTEL NY INC RED JACKET	21,128	21,128	23,146	23,146
150114	2	ORISKANY FALLS TEL. CORP.	7,835	8,847	8,818	9,694
150116	2	PATTERSONVILLE TEL CO- NEW YORK	15,822	16,074	16,291	15,138
150118	2	PORT BYRON TEL. CO.	38,111	42,095	40,750	44,207
150121	1	FRONTIER CORP.	9,165,505	9,005,000	9,033,571	10,758,030
150122	2	FRONTIER COMM. OF SENECA GORHAM, INC.	48,134	51,917	57,052	63,446
150128	2	FRONTIER COMM. OF SYLVAN LAKE, INC.	257,755	279,439	300,426	313,560
150129	2	TOWNSHIP TEL. CO., INC.	32,433	32,296	29,784	35,028
150131	2	TRUMANSBURG HOME TEL. CO.	43,860	46,186	48,796	76,624
150133	2	VERNON TEL. CO., INC.	32,019	32,402	41,158	42,662
150135	2	WARWICK VALLEY TEL. CONY	102,117	114,313	125,447	125,447
154532	1	CITIZENS TELECOMM. CO. OF NY-NY	2,166,739	2,219,073	5,781,121	2,213,543
154533	1	CITIZENS TELECOMM. CO. OF NY-RED HOOK	119,697	119,004	217,097	179,385
154534	1	CITIZENS TELECOMM. CO. OF NY-WEST. CNTY	138,641	135,366	460,959	232,375
155130	1	NEW YORK TEL.	157,308,200	166,056,187	183,534,894	186,988,613
TOTAL		NORTH CAROLINA	59,942,657	67,046,436	77,476,499	94,491,579
230468	2	ATLANTIC TEL. MEMB. CORP.	245,426	288,782	312,222	337.689
230469	2	BARNARDSVILLE TEL. CO.	20,772	21,347	22,650	23,937
230470	1	CAROLINA TEL. & TEL. CO.	14,494,660	15,102,680	16,857,300	18,710,089
230470	2	CENTRAL TEL. CO NORTH CAROLINA	3,201,676	3,461,577	3,844,428	4,074,863
230473	2	CITIZENS TEL. CONC	164,601	185,966	185,825	196,617
230474	2	THE CONCORD TEL. CO.	1,176,295	1,240,267	1,310,853	1,402,853
230476	2	ALLTEL CAROLINA INC NORTH	2,143,522	2,381,460	3,105,313	3,365,077
230479	1	GTE SOUTH INC NORTH CAROLINA	2,553,219	3,307,631	3,955,132	4,279,033
230483	2	LEXCOM TELEPHONE COMPANY	0	0	483,027	577,143
230498	2	SALUDA MOUNTAIN TEL. CO.	13,033	13,739	18,350	26,079
230502	2	STAR TEL. MEMB. CORP.	235,724	248,955	262,318	274,655
230509	1	CONTEL OF NC, INC. DBA GTE NC	1,109,184	1,280,014	1,401,719	1,533,430
230510	2	WILKES TEL. MEMB. CORP.	165,855	178,780	191,408	220,241
235193	1	SOUTHERN BELL-NC	34,418,690	39,335,239	45,525,955	59,469,872
TOTAL		NORTH DAKOTA	3,872,467	4,339,860	4,861,593	5,232,894
381447	2	CONTEL OF ND, INC., DBA GTE ND	99,926	149,631	155,588	152,489
381604	2	BEK COMMUNICATIONS COOPERATIVE	48,032	70,202	73,627	71,573
381607	2	CONSOLIDATED TELEPHONE COOPERATIVE	35,672	59,240	67,412	67,212
381610	2	DAKOTA CENTRAL RURAL TEL COOP ASSN	19,591	37,067	38,011	35,395
381616	2	INTER-COMMUNITY TELEPHONE COMPANY	7,067	15,510	17,010	17,076
381617	2	MIDSTATE TELEPHONE COMPANY	9,439	9,558	9,935	11,244
381630	2	POLAR COMMUNICATIONS MUTUAL AID CORP	70,021	72,190	74,421	78,217
381632	2	RESERVATION TELEPHONE COOPERATIVE	42,573	60,931	66,628	61,886
381634	2	SOURIS RIVER TELECOMMUNICATIONS COOPERATIVE	102,180	125,763	130,350	109,612
381637	2	WEST RIVER MUTUAL AID TELEPHONE CORP	85,406	128,023	161,819	166,191
385144	1	NORTHWESTERN BELL-NORTH DAKOTA	3,352,560	3,611,744	4,066,792	4,461,999
TOTAL		MODTHEDN MADIANA ICI ANDC	77 402	77 402	415 225	125 275
653700	1	NORTHERN MARIANA ISLANDS MICRONESIAN TELECOMMUNICATIONS CORPORATION	77,423 77,423	77,423	415,235	435,275
033700	1	MICRONESIAN TELECOMMUNICATIONS CORPORATION	11,423	77,423	415,235	435,275
TOTAL		OHIO	96,746,493	102,691,410	108,606,216	114,036,986
300597	2	CHILLICOTHE TEL. CO.	453,986	523,704	575,031	628,618
300598	2	MCCLURE TEL. CO.	3,141	3,308	3,595	3,517
300607	2	CONTINENTAL TEL. CO. OF OHIO	20,934	22,455	24,069	24,910
300612	2	THE FARMERS MUTUAL TEL CO - OKOLONA, OH	2,431	2,701	2,759	4,322
300613	2	LITTLE MIAMI COMM. CORP.	23,055	27,378	31,899	34,326
300013		OHIO (CONT.)	25,033	27,370	31,077	31,320
300615	1	GTE NORTH INC OHIO	7,960,606	7,922,084	8,121,466	8,315,786
300630	2	CENTRAL TELEPHONE COMPANY OF OHIO	1,035,383	1,130,195	1,167,953	1,206,098
300644	2	THE NOVA TEL. CO.	6,588	7,593	9,782	10,528
300658	2	SYCAMORE TEL. CO.	12,373	14,626	16,042	16,768
300661	1	UNITED TEL. CO. OF OHIO	5,787,242	5,830,860	6,345,143	7,677,605
300665	2	ALLTEL OHIO INC - WESTERN OHIO	1,432,272	1,447,426	1,473,321	1,510,251
300666	2	WESTERN RESERVE TEL. CO.	1,937,963	1,961,274	2,075,014	2,140,341
300682	2	C, C & S TELCO, INC OHIO	3,172	3,125	2,933	4,802
305062	1	CINCINNATI BELL-OHIO	15,223,701	16,647,840	16,740,378	18,359,744
305150	1	OHIO BELL TEL CO	62,843,643	67,146,841	72,016,831	74,099,371
		OW LYON			00.555	
TOTAL		OKLAHOMA	23,906,536	26,491,025	30,305,577	33,666,136
431788	2	KANOKLA TELEPHONE ASSN.INC OK	6,156	5,761	5,788	5,503
431831	2	SOUTH CENTRAL TEL. ASSN., INCOK	1,533	1,605	1,525	4,839
431965	2	ALLTEL OKLAHOMA, INC.	87,926 10,052	88,779	94,196	96,101
431966 431969	2 2	ATLAS TELEPHONE CO.	10,052	9,743	8,148	8,148 199,139
		BIXBY TELEPHONE CO.	120,696	135,000	170,249	177,139

SACODE	TYPE	NAME BY STUDY A	REA (IN THOUSANDS) 1995	1996	1997	1998
SACODE	IIIL	MANIE	1773	1770	1777	1770
431974	2	CANADIAN VALLEY TELEPHONE CO.	4,262	3,532	3,771	3,806
431976	2	CARNEGIE TELEPHONE CO.INC.	10,382	11,110	12,389	10,100
431977	2	CENTRAL OKLAHOMA TELEPHONE CO.	13,954	13,954	13,954	13,954
431979	2	CHEROKEE TELEPHONE CO.	35,522	34,981	34,983	34,981
431980	2	CHICKASAW TELEPHONE CO.	69,292	73,503	88,459	94,817
431981	2	CHOUTEAU TELEPHONE CO.	23,775	23,775	25,789	30,714
431984	2 2	OKLAHOMA COMMUNICATION SYSTEMS INC.	233,396 57,294	255,520 56,255	267,711 37,518	275,888 54,240
431985 431988	2	CROSS TELEPHONE CO. DOBSON TELEPHONE CO.	37,294	56,355 31,906	31,763	29,288
431994	2	GRAND TELEPHONE CO. INC.	21,607	27,037	27,758	24,036
431995	2	HINTON TELEPHONE CO.	26,232	26,793	25,158	27,330
432006	2	MCLOUD TELEPHONE CO.	39,931	58,091	61,534	65,484
432010	2	MID-AMERICA TEL.,INC.	9,221	9,853	9,715	9,696
432011	2	OKLAHOMA ALLTEL, INC.	139,171	148,743	154,708	162,007
432013	2	OKLAHOMA TELEPHONE & TELEGRAPH INC.	12,036	10,493	13,292	13,238
432014	2	OKLAHOMA WESTERN TELEPHONE CO.	18,299	18,016	18,252	18,252
432016	2	PANHANDLE TELEPHONE COOPERATIVE INC.	106,126	106,148	105,552	104,999
432017 432018	2 2	PINE TELEPHONE CO INC- OK PIONEER TEL. COOP. INC.	57,058 367,654	54,725 373,199	77,028 387,699	72,361 406,815
432020	2	POTTAWATOMIE TELEPHONE CO.	12,990	16,059	17,416	19,893
432022	2	SALINA-SPAVINAW TEL. CO.,INC.	47,475	45,790	46,105	52,475
432025	2	SOUTHWEST OKLAHOMA TEL. CO.	4,274	4,315	5,702	6,909
432029	2	TERRAL TEL. CO.	1,721	1,905	1,593	1,593
432030	2	TOTAH TELEPHONE CO. INC.	5,970	6,621	7,696	7,945
432032	2	VALLIANT TELEPHONE COMPANY	22,537	22,760	21,615	27,497
432034	2	WYANDOTTE TELEPHONE COMPANY	2,267	2,485	2,589	2,712
432080	1	GTE SOUTHWEST INC OKLAHOMA	1,183,499	1,428,530	1,743,152	2,187,219
435215	1	SOUTHWESTERN BELL-OKLAHOMA	21,123,508	23,383,942	26,782,770	29,594,157
TOTAL		OREGON	22,310,791	25,142,153	29,569,248	33,720,948
532226	2	MIDVALE TEL. EXCH. INC OR	975	918	1,004	1,449
532359	2	BEAVER CREEK COOPERATIVE TEL. CO.	48,813	51,360	53,280	54,443
532361	2	CENTURYTEL OF EASTERN OREGON	398,460	490,687	581,538	672,657
532362	2	CANBY TELEPHONE ASSOCIATION	107,332	117,673	126,542	130,530
532363	2	CLEAR CREEK MUTUAL TELEPHONE CO.	49,309	51,759	51,993	52,402
532364 532369	2 2	COLTON TELEPHONE COMPANY EAGLE TELEPHONE SYSTEM INC.	9,589 1,462	10,208 1,827	10,112 1,735	10,198 1,764
532309	2	CASCADE UTILITIES INC.	122,050	125,596	134,581	113,468
532375	2	ROOME TELECOMMUNICATIONS INC.	2,359	3,142	3,859	6,411
532376	2	HELIX TELEPHONE COMPANY	710	432	465	463
532377	2	HOME TELEPHONE COMPANY	3,143	3,145	3,788	3,910
532378	2	TRANS-CASCADES TELEPHONE COMPANY	630	631	605	1,154
532383	2	MOLALLA TELEPHONE COMPANY	42,512	49,060	50,884	58,798
532384	2	MONITOR COOPERATIVE TELEPHONE CO	3,679	3,754	3,868	4,111
532385 532387	2 2	MONROE TELEPHONE COMPANY NEHALEM TELEPHONE AND TELEGRAPH	3,619 8,883	4,384	7,611 9,039	7,941 9,089
532388	2	NORTH STATE TELEPHONE COMPANY - OR	1,866	9,161 1,637	1,655	2,582
532389	2	OREGON TELEPHONE CORPORATION	6,484	6,534	7,984	11,582
532390	2	OREGON-IDAHO UTILITIES, INC.	3,741	3,797	3,700	3,875
532392	2	PINE TELEPHONE SYSTEM INC OR	3,997	4,787	4,906	5,114
532393	2	PIONEER TELEPHONE COOPERATIVE	89,065	107,119	128,549	135,534
532397	2	SCIO MUTUAL TEL. ASSOCIATION	12,197	14,336	18,740	19,408
532400	2	UNITED TELEPHONE CO OF THE NW - OR	493,914	493,914	578,166	950,079
532404	2	ASOTIN TELEPHONE COMPANY - OREGON	147	291	312	308
532416	1	GTE NORTHWEST INC OREGON OREGON (CONT.)	4,274,867	4,859,234	5,914,491	6,872,897
532456	2	MALHEUR HOME TELEPHONE COMPANY	139,133	151,932	171,178	186,418
533401	2	CITIZENS TELECOMMUNICATIONS COMPANY OF		92,220	96,831	150,295
535163	1	PACIFIC NORTHWEST BELL-OREGON	16,392,974	18,482,617	21,601,830	24,254,066
		DEL DIGITAL DEL CONTROL DE LA CONTROL DE	01.001.000	101 011 015	100 50 600 5	117.070.055
TOTAL		PENNSYLVANIA  PREEZEWOOD TELEPHONE COMPANY	94,284,982	101,014,346	109,596,897	115,872,366
170149 170152	2 2	BREEZEWOOD TELEPHONE COMPANY CANTON TELEPHONE COMPANY	34,337 32,674	35,092 34,831	35,729 35,476	36,836 37,002
170132	2	ENTERPRISE TELEPHONE COMPANY	218,797	233,019	241,375	253,202
170169	1	GTE NORTH INC PENNSYLVANIA	5,973,332	6,145,725	6,509,167	6,830,833
170170	1	CONTEL OF PA, INC. DBA GTE PA	461,590	464,492	573,261	610,266
170176	2	ALLTEL PENNSYLVANIA INC.	2,164,096	2,324,715	2,555,460	2,756,291
170177	2	LACKAWAXEN TEL. CO.	8,282	8,429	8,580	8,429
170178	2	FRONTIER COMMLAKEWOOD, INC.	14,884	15,285	15,213	16,096
170183	2	MAHANOY & MAHANTONGO TEL. CO.	31,224	29,806	31,340	32,546
170189 170192	2 2	ARMSTRONG TEL. COPA NORTH PENN TEL. CO.	10,128 25,948	10,517 28,346	11,054 29,676	11,267 30,465
170192	2	FRONTIER COMMOSWAYO RIVER, INC.	14,358	28,346 14,817	14,662	15,233
170201	1	GTE NORTH, INC PA	288,129	307,081	327,852	354,690
170206	2	SUGAR VALLEY TEL. CO.	5,902	6,582	6,689	11,116
			- 1- 4-	,	,	, -

	TYPE	NAME	1995	1996	1997	1998
170209	1	UNITED TEL. CO. OF PA	3,420,302	3,593,431	3,829,590	5,141,172
175000	1	BELL OF PENNSYLVANIA	81,581,000	87,762,177	95,371,773	99,726,921
TOTAL		PUERTO RICO	13,356,805	11,634,197	12,121,038	13,944,921
633200	1	PUERTO RICO COMMUNICATION AUTHORITY	1,730,189	1,137,110	1,280,117	1.727.377
633201	1	PUERTO RICO TEL. CO.	11,626,616	10,497,087	10,840,921	12,217,544
TOTAL		RHODE ISLAND	7,736,539	8,149,709	9,180,254	10,727,456
585114	1	NEW ENGLAND TELRI	7,736,539	8,149,709	9,180,254	10,727,456
TOTAL		SOUTH CAROLINA	29,670,773	32,590,434	38,327,886	44,617,886
240479	1	GTE SOUTH INC SOUTH CAROLINA	2,218,728	2.481.720	2,642,777	2,792,274
240506	2	UNITED TEL. CO. OF THE CAROLINAS	1,278,476	1,359,020	1,441,445	1,802,545
240512	2	BLUFFTON TEL. CO., INC.	21,222	34,979	34,979	34,979
240517	2	ALLTEL SOUTH CAROLINA INC.	599,789	612,949	668,518	704,421
240520 240521	2 2	FARMERS TEL COOP INC - SC FORT MILL TEL. CO.	873,490 0	948,450 0	956,251 181,623	1,032,757 191,566
240523	2	HARGRAY TEL. CO. INC.	307,640	346,102	346,102	366,423
240526	1	CONTEL OF SC, INC. DBA GTE SC	265,234	260,361	382,607	515,876
240527	2	HOME TEL. CO., INCSC	0	0	264,264	336,165
240528	2	HORRY TEL. COOP. INC.	632,354	741,793	732,089	948,794
240531	2	LANCASTER TEL. CO.	0	0	383,158	404,975
240533	2	MCCLELLANVILLE TEL. CO. INC.	21,210	21,562	24,046	27,346
240539 240542	2 2	PBT TELECOM, INC. ROCK HILL TEL. CO.	191,628 0	214,412 0	232,384 838,021	252,140 889,929
240551	2	WILLISTON TEL. CO.	78,511	100,650	116.791	121,503
245194	1	SOUTHERN BELL-SC	23,182,491	25,468,436	29,082,831	34,196,192
(						
TOTAL		SOUTH DAKOTA	3,476,742	3,551,969	3,959,530	4,000,433
391647	2	CHEYENNE RIVER SIOUX TRIBAL TEL AUTH	32,570	34,319	37,314	37,096
391652 391659	2 2	DAKOTA COOP TELECOMMUNICATIONS CO INC GOLDEN WEST TELECOMM. COOP, INC.	51,585 128,756	55,434 143,378	55,855 150,845	58,949 160,329
391666	2	JEFFERSON TELEPHONE COMPANY - SD	1,853	1,984	1,907	1,951
391667	2	KADOKA TELEPHONE COMPANY	2,866	3,007	3,537	3,387
391668	2	KENNEBEC TELEPHONE COMPANY	1,457	1,911	5,078	4,038
391676	2	SANBORN TEL. COOP.	18,227	33,681	45,412	46,706
391679	2	STOCKHOLM-STRANDBURG TEL. CO.	1,489	2,572	4,374	5,462
391680 391685	2 2	SULLY BUTTES TELEPHONE COOP. INC.	35,668	70,621	93,057	101,675 31,774
391689	2	VALLEY TELECOMM. COOP. ASSN.,INC. WEST RIVER COOPERATIVE TEL. CO.	18,163 11,799	32,606 26,057	31,282 27,233	26,023
395145	1	NORTHWESTERN BELL-SOUTH DAKOTA	3,172,309	3,146,400	3,503,636	3,523,042
TOTAL		TENNESSEE	54,061,608	60,447,173	68,937,445	82,900,178
290280	2	ARDMORE TEL. CO., INC.	0	0	177,406	185,929
290552 290557	2					
Z9U.3.3 /	2	ADAMSVILLE TELEPHONE COMPANY INC.	100,232	108,160	111,869	114,182
	2	CENTURY TEL. OF CLAIBORNE, INC.	139,202	150,628	157,231	164,614
290562	2	CENTURY TEL. OF CLAIBORNE, INC. DEKALB TEL. COOP, INC.	139,202 263,820	150,628 267,642	157,231 238,688	164,614 409,781
		CENTURY TEL. OF CLAIBORNE, INC. DEKALB TEL. COOP, INC. UNITED INTER-MOUNTAIN TEL. COTN	139,202 263,820 3,342,701	150,628 267,642 3,720,797	157,231 238,688 4,070,552	164,614 409,781 4,509,364
290562 290567	2 1 2 2	CENTURY TEL. OF CLAIBORNE, INC. DEKALB TEL. COOP, INC.	139,202 263,820	150,628 267,642 3,720,797 558,785 274,970	157,231 238,688	164,614 409,781 4,509,364 613,455 282,647
290562 290567 290571 290573 290575	2 1 2 2 2	CENTURY TEL. OF CLAIBORNE, INC. DEKALB TEL. COOP, INC. UNITED INTER-MOUNTAIN TEL. COTN MILLINGTON TEL. CO., INC. NORTH CENTRAL TEL COOP, INC. TENNESSEE TEL. CO.	139,202 263,820 3,342,701 526,471 256,126 858,697	150,628 267,642 3,720,797 558,785 274,970 916,924	157,231 238,688 4,070,552 578,488 275,659 994,194	164,614 409,781 4,509,364 613,455 282,647 1,142,757
290562 290567 290571 290573 290575 290578	2 1 2 2 2 2	CENTURY TEL. OF CLAIBORNE, INC. DEKALB TEL. COOP, INC. UNITED INTER-MOUNTAIN TEL. COTN MILLINGTON TEL. CO., INC. NORTH CENTRAL TEL COOP, INC. TENNESSEE TEL. CO. TELLICO TEL. CO., INC.	139,202 263,820 3,342,701 526,471 256,126 858,697 0	150,628 267,642 3,720,797 558,785 274,970 916,924	157,231 238,688 4,070,552 578,488 275,659 994,194	164,614 409,781 4,509,364 613,455 282,647 1,142,757 120,182
290562 290567 290571 290573 290575	2 1 2 2 2	CENTURY TEL. OF CLAIBORNE, INC. DEKALB TEL. COOP, INC. UNITED INTER-MOUNTAIN TEL. COTN MILLINGTON TEL. CO., INC. NORTH CENTRAL TEL COOP, INC. TENNESSEE TEL. CO. TELLICO TEL. CO., INC. TWIN LAKES TEL. COOP. CORP.	139,202 263,820 3,342,701 526,471 256,126 858,697	150,628 267,642 3,720,797 558,785 274,970 916,924	157,231 238,688 4,070,552 578,488 275,659 994,194	164,614 409,781 4,509,364 613,455 282,647 1,142,757
290562 290567 290571 290573 290575 290578	2 1 2 2 2 2	CENTURY TEL. OF CLAIBORNE, INC. DEKALB TEL. COOP, INC. UNITED INTER-MOUNTAIN TEL. COTN MILLINGTON TEL. CO., INC. NORTH CENTRAL TEL COOP, INC. TENNESSEE TEL. CO. TELLICO TEL. CO., INC.	139,202 263,820 3,342,701 526,471 256,126 858,697 0	150,628 267,642 3,720,797 558,785 274,970 916,924	157,231 238,688 4,070,552 578,488 275,659 994,194	164,614 409,781 4,509,364 613,455 282,647 1,142,757 120,182 618,591
290562 290567 290571 290573 290575 290578 290579	2 1 2 2 2 2 2 2 2	CENTURY TEL. OF CLAIBORNE, INC. DEKALB TEL. COOP, INC. UNITED INTER-MOUNTAIN TEL. COTN MILLINGTON TEL. CO., INC. NORTH CENTRAL TEL COOP, INC. TENNESSEE TEL. CO. TELLICO TEL. CO., INC. TWIN LAKES TEL. COOP. CORP. TENNESSEE (CONT.)	139,202 263,820 3,342,701 526,471 256,126 858,697 0 467,524	150,628 267,642 3,720,797 558,785 274,970 916,924 0 538,699	157,231 238,688 4,070,552 578,488 275,659 994,194 0 594,225	164,614 409,781 4,509,364 613,455 282,647 1,142,757 120,182 618,591 155,612 1,371,746
290562 290567 290571 290573 290575 290578 290579	2 1 2 2 2 2 2 2 2	CENTURY TEL. OF CLAIBORNE, INC. DEKALB TEL. COOP, INC. UNITED INTER-MOUNTAIN TEL. COTN MILLINGTON TEL. CO., INC. NORTH CENTRAL TEL COOP, INC. TENNESSEE TEL. CO. TELLICO TEL. CO., INC. TWIN LAKES TEL. COOP, CORP. TENNESSEE (CONT.) CITIZENS TELECOM OF THE VOLUNTEER STATE, LLC	139,202 263,820 3,342,701 526,471 256,126 858,697 0 467,524	150,628 267,642 3,720,797 558,785 274,970 916,924 0 538,699	157,231 238,688 4,070,552 578,488 275,659 994,194 0 594,225	164,614 409,781 4,509,364 613,455 282,647 1,142,757 120,182 618,591
290562 290567 290571 290573 290575 290578 290579 290580 294336 295185	2 1 2 2 2 2 2 2 2 2	CENTURY TEL. OF CLAIBORNE, INC. DEKALB TEL. COOP, INC. UNITED INTER-MOUNTAIN TEL. COTN MILLINGTON TEL. CO., INC. NORTH CENTRAL TEL COOP, INC. TENNESSEE TEL. CO. TELLICO TEL. CO., INC. TWIN LAKES TEL. COOP. CORP. TENNESSEE (CONT.) CITIZENS TELECOM OF THE VOLUNTEER STATE, LLC CITIZENS UTILITIES DBA CITIZENS OF TENN SOUTH CENTRAL BELL-TENNESSEE	139,202 263,820 3,342,701 526,471 256,126 858,697 0 467,524 301,964 781,081 47,023,789	150,628 267,642 3,720,797 558,785 274,970 916,924 0 538,699 437,686 786,373 52,686,508	157,231 238,688 4,070,552 578,488 275,659 994,194 0 594,225 224,564 1,125,396 60,389,174	164,614 409,781 4,509,364 613,455 282,647 1,142,757 120,182 618,591 155,612 1,371,746 73,211,317
290562 290567 290571 290573 290575 290578 290579 290580 294336 295185	2 1 2 2 2 2 2 2 2 2 1 1	CENTURY TEL. OF CLAIBORNE, INC. DEKALB TEL. COOP, INC. UNITED INTER-MOUNTAIN TEL. COTN MILLINGTON TEL. CO., INC. NORTH CENTRAL TEL COOP, INC. TENNESSEE TEL. CO. TELLICO TEL. CO., INC. TWIN LAKES TEL. COOP. CORP. TENNESSEE (CONT.) CITIZENS TELECOM OF THE VOLUNTEER STATE, LLC CITIZENS UTILITIES DBA CITIZENS OF TENN SOUTH CENTRAL BELL-TENNESSEE	139,202 263,820 3,342,701 526,471 256,126 858,697 0 467,524 301,964 781,081 47,023,789	150,628 267,642 3,720,797 558,785 274,970 916,924 0 538,699 437,686 786,373 52,686,508	157,231 238,688 4,070,552 578,488 275,659 994,194 0 594,225 224,564 1,125,396 60,389,174 209,429,395	164,614 409,781 4,509,364 613,455 282,647 1,142,757 120,182 618,591 155,612 1,371,746 73,211,317
290562 290567 290571 290573 290575 290578 290579 290580 294336 295185 TOTAL 440425	2 1 2 2 2 2 2 2 2 2 1 1	CENTURY TEL. OF CLAIBORNE, INC. DEKALB TEL. COOP, INC. UNITED INTER-MOUNTAIN TEL. COTN MILLINGTON TEL. CO., INC. NORTH CENTRAL TEL COOP, INC. TENNESSEE TEL. CO. TELLICO TEL. CO., INC. TWIN LAKES TEL. COOP. CORP. TENNESSEE (CONT.) CITIZENS TELECOM OF THE VOLUNTEER STATE, LLC CITIZENS UTILITIES DBA CITIZENS OF TENN SOUTH CENTRAL BELL-TENNESSEE  TEXAS CAMERON TELEPHONE COMPANY - TEXAS	139,202 263,820 3,342,701 526,471 256,126 858,697 0 467,524 301,964 781,081 47,023,789 165,983,024 5,609	150,628 267,642 3,720,797 558,785 274,970 916,924 0 538,699 437,686 786,373 52,686,508	157,231 238,688 4,070,552 578,488 275,659 994,194 0 594,225 224,564 1,125,396 60,389,174 209,429,395 7,867	164,614 409,781 4,509,364 613,455 282,647 1,142,757 120,182 618,591 155,612 1,371,746 73,211,317 234,130,810 10,167
290562 290567 290571 290573 290575 290578 290579 290580 294336 295185	2 1 2 2 2 2 2 2 2 2 1 1	CENTURY TEL. OF CLAIBORNE, INC. DEKALB TEL. COOP, INC. UNITED INTER-MOUNTAIN TEL. COTN MILLINGTON TEL. CO., INC. NORTH CENTRAL TEL COOP, INC. TENNESSEE TEL. CO. TELLICO TEL. CO., INC. TWIN LAKES TEL. COOP. CORP. TENNESSEE (CONT.) CITIZENS TELECOM OF THE VOLUNTEER STATE, LLC CITIZENS UTILITIES DBA CITIZENS OF TENN SOUTH CENTRAL BELL-TENNESSEE	139,202 263,820 3,342,701 526,471 256,126 858,697 0 467,524 301,964 781,081 47,023,789 165,983,024 5,609 19,219	150,628 267,642 3,720,797 558,785 274,970 916,924 0 538,699 437,686 786,373 52,686,508 184,782,593 7,027 19,976	157,231 238,688 4,070,552 578,488 275,659 994,194 0 594,225 224,564 1,125,396 60,389,174 209,429,395	164,614 409,781 4,509,364 613,455 282,647 1,142,757 120,182 618,591 155,612 1,371,746 73,211,317 234,130,810 10,167 18,047
290562 290567 290571 290573 290575 290578 290579 290580 294336 295185 TOTAL 440425 442039	2 1 2 2 2 2 2 2 2 2 1 1	CENTURY TEL. OF CLAIBORNE, INC. DEKALB TEL. COOP, INC. UNITED INTER-MOUNTAIN TEL. COTN MILLINGTON TEL. CO., INC. NORTH CENTRAL TEL COOP, INC. TENNESSEE TEL. CO. TELLICO TEL. CO., INC. TWIN LAKES TEL. COOP. CORP. TENNESSEE (CONT.) CITIZENS TELECOM OF THE VOLUNTEER STATE, LLC CITIZENS UTILITIES DBA CITIZENS OF TENN SOUTH CENTRAL BELL-TENNESSEE  TEXAS CAMERON TELEPHONE COMPANY - TEXAS BIG BEND TELEPHONE COMPANY INC.	139,202 263,820 3,342,701 526,471 256,126 858,697 0 467,524 301,964 781,081 47,023,789 165,983,024 5,609	150,628 267,642 3,720,797 558,785 274,970 916,924 0 538,699 437,686 786,373 52,686,508	157,231 238,688 4,070,552 578,488 275,659 994,194 0 594,225 224,564 1,125,396 60,389,174 209,429,395 7,867 24,945	164,614 409,781 4,509,364 613,455 282,647 1,142,757 120,182 618,591 155,612 1,371,746 73,211,317 234,130,810 10,167
290562 290567 290571 290573 290575 290578 290579 290580 294336 295185 TOTAL 440425 442039 442040 442041 442046	2 1 2 2 2 2 2 2 2 1 1 1	CENTURY TEL. OF CLAIBORNE, INC. DEKALB TEL. COOP, INC. UNITED INTER-MOUNTAIN TEL. COTN MILLINGTON TEL. CO., INC. NORTH CENTRAL TEL COOP, INC. TENNESSEE TEL. CO. TELLICO TEL. CO., INC. TWIN LAKES TEL. COOP, CORP. TENNESSEE (CONT.) CITIZENS TELECOM OF THE VOLUNTEER STATE, LLC CITIZENS UTILITIES DBA CITIZENS OF TENN SOUTH CENTRAL BELL-TENNESSEE  TEXAS CAMERON TELEPHONE COMPANY - TEXAS BIG BEND TELEPHONE COMPANY INC. BRAZORIA TEL. CO. BRAZOS TELEPHONE COOPERATIVE INC. CAP ROCK TELEPHONE COMPANY INC.	139,202 263,820 3,342,701 526,471 256,126 858,697 0 467,524 301,964 781,081 47,023,789 165,983,024 5,609 19,219 90,005 1,948 16,020	150,628 267,642 3,720,797 558,785 274,970 916,924 0 538,699 437,686 786,373 52,686,508 184,782,593 7,027 19,976 108,268 31,003 28,515	157,231 238,688 4,070,552 578,488 275,659 994,194 0 594,225 224,564 1,125,396 60,389,174 209,429,395 7,867 24,945 192,902 45,886 26,599	164,614 409,781 4,509,364 613,455 282,647 1,142,757 120,182 618,591 155,612 1,371,746 73,211,317 234,130,810 10,167 18,047 118,434 52,622 29,300
290562 290567 290571 290573 290575 290578 290579 290580 294336 295185 TOTAL 440425 442039 442040 442041 442046 442052	2 1 2 2 2 2 2 2 1 1 1	CENTURY TEL. OF CLAIBORNE, INC. DEKALB TEL. COOP, INC. UNITED INTER-MOUNTAIN TEL. COTN MILLINGTON TEL. CO., INC. NORTH CENTRAL TEL COOP, INC. TENNESSEE TEL. CO. TELLICO TEL. CO., INC. TWIN LAKES TEL. COOP. CORP. TENNESSEE (CONT.) CITIZENS TELECOM OF THE VOLUNTEER STATE, LLC CITIZENS UTILITIES DBA CITIZENS OF TENN SOUTH CENTRAL BELL-TENNESSEE  TEXAS CAMERON TELEPHONE COMPANY - TEXAS BIG BEND TELEPHONE COMPANY INC. BRAZOR TELEPHONE COOPERATIVE INC. CAP ROCK TELEPHONE COMPANY INC. CENTRAL TEXAS TELEPHONE CO-OP. INC.	139,202 263,820 3,342,701 526,471 256,126 858,697 0 467,524 301,964 781,081 47,023,789 165,983,024 5,609 19,219 90,005 1,948 16,020 22,321	150,628 267,642 3,720,797 558,785 274,970 916,924 0 538,699 437,686 786,373 52,686,508 184,782,593 7,027 19,976 108,268 31,003 28,515 33,811	157,231 238,688 4,070,552 578,488 275,659 994,194 0 594,225 224,564 1,125,396 60,389,174 209,429,395 7,867 24,945 192,902 45,886 26,599 42,273	164,614 409,781 4,509,364 613,455 282,647 1,142,757 120,182 618,591 155,612 1,371,746 73,211,317 234,130,810 10,167 18,047 118,434 52,622 29,300 44,289
290562 290567 290571 290573 290578 290578 290579 290580 294336 295185 TOTAL 440425 442039 442040 442041 442046 442052 442057	2 1 2 2 2 2 2 2 1 1 1	CENTURY TEL. OF CLAIBORNE, INC. DEKALB TEL. COOP, INC. UNITED INTER-MOUNTAIN TEL. COTN MILLINGTON TEL. CO., INC. NORTH CENTRAL TEL COOP, INC. TENNESSEE TEL. CO. TELLICO TEL. CO., INC. TWIN LAKES TEL. COOP. CORP. TENNESSEE (CONT.) CITIZENS TELECOM OF THE VOLUNTEER STATE, LLC CITIZENS UTILITIES DBA CITIZENS OF TENN SOUTH CENTRAL BELL-TENNESSEE  TEXAS CAMERON TELEPHONE COMPANY - TEXAS BIG BEND TELEPHONE COMPANY INC. BRAZORIA TEL. CO. BRAZOS TELEPHONE COOPERATIVE INC. CAP ROCK TELEPHONE COMPANY INC. CENTRAL TEXAS TELEPHONE CO-OP. INC. COLEMAN COUNTY TELEPHONE CO-OP. INC.	139,202 263,820 3,342,701 526,471 256,126 858,697 0 467,524 301,964 781,081 47,023,789 165,983,024 5,609 19,219 90,005 1,948 16,020 22,321 10,571	150,628 267,642 3,720,797 558,785 274,970 916,924 0 538,699 437,686 786,373 52,686,508 184,782,593 7,027 19,976 108,268 31,003 28,515 33,811 10,283	157,231 238,688 4,070,552 578,488 275,659 994,194 0 594,225 224,564 1,125,396 60,389,174 209,429,395 7,867 24,945 192,902 45,886 26,599 42,273 10,645	164,614 409,781 4,509,364 613,455 282,647 1,142,757 120,182 618,591 155,612 1,371,746 73,211,317 234,130,810 10,167 18,047 118,434 52,622 29,300 44,289 10,669
290562 290567 290571 290573 290578 290578 290579 290580 294336 295185 TOTAL 440425 442039 442040 442041 442046 442057 442057	2 1 2 2 2 2 2 2 1 1 1	CENTURY TEL. OF CLAIBORNE, INC. DEKALB TEL. COOP, INC. UNITED INTER-MOUNTAIN TEL. COTN MILLINGTON TEL. CO., INC. NORTH CENTRAL TEL COOP, INC. TENNESSEE TEL. CO. TELLICO TEL. CO., INC. TWIN LAKES TEL. COOP. CORP. TENNESSEE (CONT.) CITIZENS TELECOM OF THE VOLUNTEER STATE, LLC CITIZENS UTILITIES DBA CITIZENS OF TENN SOUTH CENTRAL BELL-TENNESSEE  TEXAS  CAMERON TELEPHONE COMPANY - TEXAS BIG BEND TELEPHONE COMPANY INC. BRAZORIA TEL. CO. BRAZOS TELEPHONE COOPERATIVE INC. CAP ROCK TELEPHONE COMPANY INC. CCENTRAL TEXAS TELEPHONE CO-OP. INC. COLEMAN COUNTY TELEPHONE CO-OP. INC.	139,202 263,820 3,342,701 526,471 256,126 858,697 0 467,524 301,964 781,081 47,023,789 165,983,024 5,609 19,219 90,005 1,948 16,020 22,321 10,571 33,126	150,628 267,642 3,720,797 558,785 274,970 916,924 0 538,699 437,686 786,373 52,686,508 184,782,593 7,027 19,976 108,268 31,003 28,515 33,811 10,283 34,488	157,231 238,688 4,070,552 578,488 275,659 994,194 0 594,225 224,564 1,125,396 60,389,174 209,429,395 7,867 24,945 192,902 45,886 26,599 42,273 10,645 39,627	164,614 409,781 4,509,364 613,455 282,647 1,142,757 120,182 618,591 155,612 1,371,746 73,211,317 234,130,810 10,167 18,047 118,434 52,622 29,300 44,289 10,669 48,086
290562 290567 290571 290573 290575 290578 290579 290580 294336 295185 TOTAL 440425 442039 442040 442041 442046 442052 442057 442059 442060	2 1 2 2 2 2 2 2 1 1 2 2 2 2 2 2 2 2 2 2	CENTURY TEL. OF CLAIBORNE, INC. DEKALB TEL. COOP, INC. UNITED INTER-MOUNTAIN TEL. COTN MILLINGTON TEL. CO., INC. NORTH CENTRAL TEL COOP, INC. TENNESSEE TEL. CO. TELLICO TEL. CO., INC. TWIN LAKES TEL. COOP. CORP. TENNESSEE (CONT.) CITIZENS TELECOM OF THE VOLUNTEER STATE, LLC CITIZENS UTILITIES DBA CITIZENS OF TENN SOUTH CENTRAL BELL-TENNESSEE  TEXAS CAMERON TELEPHONE COMPANY - TEXAS BIG BEND TELEPHONE COMPANY INC. BRAZORIA TEL. CO. BRAZOS TELEPHONE COOPERATIVE INC. CAP ROCK TELEPHONE COOPENATIVE INC. CCENTRAL TEXAS TELEPHONE CO-OP. INC. COLEMAN COUNTY TELEPHONE CO-OP. INC. COLORADO VALLEY TELEPHONE CO-OP. INC.	139,202 263,820 3,342,701 526,471 256,126 858,697 0 467,524 301,964 781,081 47,023,789 165,983,024 5,609 19,219 90,005 1,948 16,020 22,321 10,571 33,126 43,443	150,628 267,642 3,720,797 558,785 274,970 916,924 0 538,699 437,686 786,373 52,686,508 184,782,593 7,027 19,976 108,268 31,003 28,515 33,811 10,283 34,488 46,835	157,231 238,688 4,070,552 578,488 275,659 994,194 0 594,225 224,564 1,125,396 60,389,174 209,429,395 7,867 24,945 192,902 45,886 26,599 42,273 10,645 39,627 44,701	164,614 409,781 4,509,364 613,455 282,647 1,142,757 120,182 618,591 155,612 1,371,746 73,211,317 234,130,810 10,167 18,047 118,434 52,622 29,300 44,289 10,669 48,086 43,248
290562 290567 290571 290573 290575 290578 290579 290580 294336 295185 TOTAL 440425 442039 442040 442041 442046 442052 442057 442059 442060 442060	2 1 2 2 2 2 2 2 1 1 2 2 2 2 2 2 2 2 2 2	CENTURY TEL. OF CLAIBORNE, INC. DEKALB TEL. COOP, INC. UNITED INTER-MOUNTAIN TEL. COTN MILLINGTON TEL. CO., INC. NORTH CENTRAL TEL COOP, INC. TENNESSEE TEL. CO. TELLICO TEL. CO., INC. TWIN LAKES TEL. COOP, CORP. TENNESSEE (CONT.) CITIZENS TELECOM OF THE VOLUNTEER STATE, LLC CITIZENS UTILITIES DBA CITIZENS OF TENN SOUTH CENTRAL BELL-TENNESSEE  TEXAS CAMERON TELEPHONE COMPANY - TEXAS BIG BEND TELEPHONE COMPANY INC. BRAZOS TELEPHONE COOPERATIVE INC. CAP ROCK TELEPHONE COMPANY INC. CENTRAL TEXAS TELEPHONE CO-OP. INC. COLEMAN COUNTY TELEPHONE CO-OP. INC. COLORADO VALLEY TELEPHONE CO-OP. INC. COMMUNITY TELEPHONE COMPANY INC.	139,202 263,820 3,342,701 526,471 256,126 858,697 0 467,524 301,964 781,081 47,023,789 165,983,024 5,609 19,219 90,005 1,948 16,020 22,321 10,571 33,126 43,443 15,401	150,628 267,642 3,720,797 558,785 274,970 916,924 0 538,699 437,686 786,373 52,686,508 184,782,593 7,027 19,976 108,268 31,003 28,515 33,811 10,283 34,488 46,835 16,880	157,231 238,688 4,070,552 578,488 275,659 994,194 0 594,225 224,564 1,125,396 60,389,174 209,429,395 7,867 24,945 192,902 45,886 26,599 42,273 10,645 39,627 44,701 13,890	164,614 409,781 4,509,364 613,455 282,647 1,142,757 120,182 618,591 155,612 1,371,746 73,211,317 234,130,810 10,167 18,047 118,434 52,622 29,300 44,289 10,669 48,086 43,248 14,245
290562 290567 290571 290573 290575 290578 290579 290580 294336 295185 TOTAL 440425 442039 442040 442041 442046 442052 442057 442059 442060	2 1 2 2 2 2 2 2 1 1 2 2 2 2 2 2 2 2 2 2	CENTURY TEL. OF CLAIBORNE, INC. DEKALB TEL. COOP, INC. UNITED INTER-MOUNTAIN TEL. COTN MILLINGTON TEL. CO., INC. NORTH CENTRAL TEL COOP, INC. TENNESSEE TEL. CO. TELLICO TEL. CO., INC. TWIN LAKES TEL. COOP. CORP. TENNESSEE (CONT.) CITIZENS TELECOM OF THE VOLUNTEER STATE, LLC CITIZENS UTILITIES DBA CITIZENS OF TENN SOUTH CENTRAL BELL-TENNESSEE  TEXAS CAMERON TELEPHONE COMPANY - TEXAS BIG BEND TELEPHONE COMPANY INC. BRAZORIA TEL. CO. BRAZOS TELEPHONE COOPERATIVE INC. CAP ROCK TELEPHONE COOPENATIVE INC. CCENTRAL TEXAS TELEPHONE CO-OP. INC. COLEMAN COUNTY TELEPHONE CO-OP. INC. COLORADO VALLEY TELEPHONE CO-OP. INC.	139,202 263,820 3,342,701 526,471 256,126 858,697 0 467,524 301,964 781,081 47,023,789 165,983,024 5,609 19,219 90,005 1,948 16,020 22,321 10,571 33,126 43,443	150,628 267,642 3,720,797 558,785 274,970 916,924 0 538,699 437,686 786,373 52,686,508 184,782,593 7,027 19,976 108,268 31,003 28,515 33,811 10,283 34,488 46,835	157,231 238,688 4,070,552 578,488 275,659 994,194 0 594,225 224,564 1,125,396 60,389,174 209,429,395 7,867 24,945 192,902 45,886 26,599 42,273 10,645 39,627 44,701	164,614 409,781 4,509,364 613,455 282,647 1,142,757 120,182 618,591 155,612 1,371,746 73,211,317 234,130,810 10,167 18,047 118,434 52,622 29,300 44,289 10,669 48,086 43,248
290562 290567 290571 290573 290578 290578 290579 290580 294336 295185 TOTAL 440425 442039 442040 442041 442046 442057 442059 442060 442061 442066 442066 442066	2 1 2 2 2 2 2 1 1 1 2 2 2 2 2 2 2 2 2 2	CENTURY TEL. OF CLAIBORNE, INC. DEKALB TEL. COOP, INC. UNITED INTER-MOUNTAIN TEL. COTN MILLINGTON TEL. CO., INC. NORTH CENTRAL TEL COOP, INC. TENNESSEE TEL. CO. TELLICO TEL. CO., INC. TWIN LAKES TEL. COOP. CORP. TENNESSEE (CONT.) CITIZENS TELECOM OF THE VOLUNTEER STATE, LLC CITIZENS UTILITIES DBA CITIZENS OF TENN SOUTH CENTRAL BELL-TENNESSEE  TEXAS CAMERON TELEPHONE COMPANY - TEXAS BIG BEND TELEPHONE COMPANY INC. BRAZORIA TEL. CO. BRAZOS TELEPHONE COOPERATIVE INC. CAP ROCK TELEPHONE COMPANY INC. CENTRAL TEXAS TELEPHONE CO-OP. INC. COLEMAN COUNTY TELEPHONE CO-OP. INC. COLORADO VALLEY TELEPHONE CO-OP. INC. COMMUNITY TELEPHONE COMPANY INC. COMMUNITY TELEPHONE COMPANY, INC. COMMUNITY TELEPHONE COMPANY, INC.	139,202 263,820 3,342,701 526,471 256,126 858,697 0 467,524 301,964 781,081 47,023,789 165,983,024 5,609 19,219 90,005 1,948 16,020 22,321 10,571 33,126 43,443 15,401 3,199	150,628 267,642 3,720,797 558,785 274,970 916,924 0 538,699 437,686 786,373 52,686,508 184,782,593 7,027 19,976 108,268 31,003 28,515 33,811 10,283 34,488 46,835 16,880 3,288	157,231 238,688 4,070,552 578,488 275,659 994,194 0 594,225 224,564 1,125,396 60,389,174 209,429,395 7,867 24,945 192,902 45,886 26,599 42,273 10,645 39,627 44,701 13,890 3,494	164,614 409,781 4,509,364 613,455 282,647 1,142,757 120,182 618,591 155,612 1,371,746 73,211,317 234,130,810 10,167 18,047 118,434 52,622 29,300 44,289 10,669 48,086 43,248 14,245 3,775 3,250 317,437
290562 290567 290571 290573 290578 290578 290579 290580 294336 295185 TOTAL 440425 442039 442040 442041 442046 442057 442059 442060 442061 442065 442065 442066 442068 442068	2 1 2 2 2 2 2 1 1 1 2 2 2 2 2 2 2 2 2 2	CENTURY TEL. OF CLAIBORNE, INC. DEKALB TEL. COOP, INC. UNITED INTER-MOUNTAIN TEL. COTN MILLINGTON TEL. CO., INC. NORTH CENTRAL TEL COOP, INC. TENNESSEE TEL. CO. TELLICO TEL. CO., INC. TWIN LAKES TEL. COOP. CORP. TENNESSEE (CONT.) CITIZENS TELECOM OF THE VOLUNTEER STATE, LLC CITIZENS UTILITIES DBA CITIZENS OF TENN SOUTH CENTRAL BELL-TENNESSEE  TEXAS  CAMERON TELEPHONE COMPANY - TEXAS BIG BEND TELEPHONE COMPANY INC. BRAZORIA TEL. CO. BRAZOS TELEPHONE COOPERATIVE INC. CAP ROCK TELEPHONE COMPANY INC. CENTRAL TEXAS TELEPHONE CO-OP. INC. COLEMAN COUNTY TELEPHONE CO-OP. INC. COLORADO VALLEY TELEPHONE CO-OP. INC. COMMUNITY TELEPHONE COMPANY INC. COMMUNITY TELEPHONE COMPANY, INC. CUMBY TELEPHONE COOPERATIVE INC. DELL TELEPHONE CO-OP. INC TX EASTEX TELEPHONE CO-OPENT TX EASTEX TELEPHONE COOPERATIVE INC. ELECTRA TELEPHONE COMPANY, INC.	139,202 263,820 3,342,701 526,471 256,126 858,697 0 467,524 301,964 781,081 47,023,789 165,983,024 5,609 19,219 90,005 1,948 16,020 22,321 10,571 33,126 43,443 15,401 3,199 2,597 273,714 13,057	150,628 267,642 3,720,797 558,785 274,970 916,924 0 538,699 437,686 786,373 52,686,508 184,782,593 7,027 19,976 108,268 31,003 28,515 33,811 10,283 34,488 46,835 16,880 3,288 2,897 312,666 12,823	157,231 238,688 4,070,552 578,488 275,659 994,194 0 594,225 224,564 1,125,396 60,389,174 209,429,395 7,867 24,945 192,902 45,886 26,599 42,273 10,645 39,627 44,701 13,890 3,494 3,055 300,490 18,229	164,614 409,781 4,509,364 613,455 282,647 1,142,757 120,182 618,591 155,612 1,371,746 73,211,317 234,130,810 10,167 18,047 118,434 52,622 29,300 44,289 10,669 48,086 43,248 14,245 3,775 3,250 317,437 32,146
290562 290567 290571 290573 290578 290578 290579 290580 294336 295185 TOTAL 440425 442039 442040 442041 442046 442057 442059 442060 442061 442066 442066 442066	2 1 2 2 2 2 2 1 1 1 2 2 2 2 2 2 2 2 2 2	CENTURY TEL. OF CLAIBORNE, INC. DEKALB TEL. COOP, INC. UNITED INTER-MOUNTAIN TEL. COTN MILLINGTON TEL. CO., INC. NORTH CENTRAL TEL COOP, INC. TENNESSEE TEL. CO. TELLICO TEL. CO., INC. TWIN LAKES TEL. COOP. CORP. TENNESSEE (CONT.) CITIZENS TELECOM OF THE VOLUNTEER STATE, LLC CITIZENS UTILITIES DBA CITIZENS OF TENN SOUTH CENTRAL BELL-TENNESSEE  TEXAS CAMERON TELEPHONE COMPANY - TEXAS BIG BEND TELEPHONE COMPANY INC. BRAZORIA TEL. CO. BRAZOS TELEPHONE COOPERATIVE INC. CAP ROCK TELEPHONE COMPANY INC. CENTRAL TEXAS TELEPHONE CO-OP. INC. COLEMAN COUNTY TELEPHONE CO-OP. INC. COLORADO VALLEY TELEPHONE CO-OP. INC. COMMUNITY TELEPHONE COMPANY, INC. CUMBY TELEPHONE COOPERATIVE INC. DELL TELEPHONE COOPERATIVE INC. DELL TELEPHONE COOPERATIVE INC.	139,202 263,820 3,342,701 526,471 256,126 858,697 0 467,524 301,964 781,081 47,023,789 165,983,024 5,609 19,219 90,005 1,948 16,020 22,321 10,571 33,126 43,443 15,401 3,199 2,597 273,714	150,628 267,642 3,720,797 558,785 274,970 916,924 0 538,699 437,686 786,373 52,686,508 184,782,593 7,027 19,976 108,268 31,003 28,515 33,811 10,283 34,488 46,835 16,880 3,288 2,897 312,666	157,231 238,688 4,070,552 578,488 275,659 994,194 0 594,225 224,564 1,125,396 60,389,174 209,429,395 7,867 24,945 192,902 45,886 26,599 42,273 10,645 39,627 44,701 13,890 3,494 3,055 300,490	164,614 409,781 4,509,364 613,455 282,647 1,142,757 120,182 618,591 155,612 1,371,746 73,211,317 234,130,810 10,167 18,047 118,434 52,622 29,300 44,289 10,669 48,086 43,248 14,245 3,775 3,250 317,437

SACODE	TYPE	BY STUDY AREA (IN THO NAME	USANDS) 1995	1996	1997	1998
442072	2	FORT BEND TELEPHONE COMPANY	393,154	444,859	498,935	549,413
442073	2	BORDER TO BORDER COMMUNICATIONS	6	35	42	70
442076	2	GANADO TELEPHONE COMPANY INC.	9,430	17,527	22,892	35,882
442080 442083	1 2	GTE SOUTHWEST INC TEXAS GUADALUPE VALLEY TEL CO-OP. INC.	17,202,345 129,713	18,456,285 144,407	21,396,112 158,992	24,221,569 174,259
442084	2	UNITED TELEPHONE CO. OF TEXAS INC.	1,105,879	1,183,964	1,307,689	1,021,020
442086	2	HILL COUNTRY TELEPHONE CO-OP. INC.	73,966	77,378	95,558	106,238
442090	2	ALENCO COMMUNICATIONS, INC.	1,931	2,365	5,336	5,756
442091	2	ETS TELEPHONE COMPANY, INC.	0	571	1,789	8,173
442093	2	INDUSTRY TELEPHONE COMPANY	6,846	7,196	7,460	7,366
442097	2	KERRVILLE TELEPHONE COMPANY	157,200	194,717	194,717	256,762
442101	2	CENTURY TELEPHONE OF LAKE DALLAS, INC.	68,241	86,774	92,279	107,409
442103	2	LA WARD TELEPHONE EXCHANGE INC.	4,323	4,274	9,244	12,809
442104 442105	2 2	LAKE LIVINGSTON TEL. CO. LIPAN TELEPHONE COMPANY	4,302 7,273	3,455 7,649	5,056 7,765	5,342 6,509
442103	2	LUFKIN-CONROE TELEPHONE EXCHANGE, INC.	1,177,037	1,371,433	1,744,578	2,361,625
442112	2	MID-PLAINS RURAL TEL. CO-OP. INC.	14,129	18,103	20,196	20,997
442114	2	CENTRAL TELEPHONE COMPANY OF TEXAS	2,552,766	2,825,912	3,088,807	3,965,435
442116	2	MUENSTER TELEPHONE CORP. OF TEXAS	18,833	20,514	22,866	29,195
442117	2	CENTURY TELEPHONE OF PORT ARANSAS, INC.	11,135	18,263	22,487	23,863
442130	2	PEOPLES TELEPHONE COOPERATIVE - TX	64,956	61,922	81,895	96,980
442131	2	POKA-LAMBRO TELEPHONE COOPERATIVE, INC.	23,167	24,632	31,221	38,731
442134	2	RIVIERA TELEPHONE COMPANY INC.	5,741	6,292	6,794	7,226
442135 442140	2 2	SOUTHWEST TEXAS TELEPHONE COMPANY CENTURY TELEPHONE OF SAN MARCOS, INC.	19,486 280,641	20,977 295,663	21,276 308,916	22,463 330,976
442141	2	SANTA ROSA TEL. COOP.,INC.	11,191	14,427	14,273	18,818
442143	2	SOUTH PLAINS TEL. COOP.,INC.	44,323	49,530	52,410	55,588
442147	2	SUGAR LAND TEL. CO.	937,435	1,143,120	1,317,662	1,553,907
442150	2	TATUM TEL. CO.	5,816	6,514	8,178	24,410
442151	2	TAYLOR TEL. CO-OP.,INC.	53,413	63,398	76,093	77,009
442153	2	TEXAS-ALLTEL, INC.	190,849	220,090	252,072	288,556
442154	1	CONTEL OF TEXAS, INC.	1,628,351	2,000,952	2,395,702	2,844,905
442159	2	VALLEY TELEPHONE CO-OP. INC TX	37,214	38,323	10,225	41,386
442166 442168	2 2	WEST TEXAS RURAL TEL. CO-OP. INC. WES-TEX TELEPHONE CO-OP.	16,262 26,942	16,069	17,385 28,103	14,412 34,576
442170	2	XIT RURAL TELEPHONE CO-OP. INC.	7,701	26,196 7,774	7,656	6,926
	_		7,701	7,77	7,030	0,720
	2	FNMR TEL COOP INCTX	10.822	13 891	12 008	11 295
442262 445216	2 1	E.N.M.R. TEL. COOP.,INCTX SOUTHWESTERN BELL-TEXAS	10,822 139,003,342	13,891 155,063,848	12,008 175,150,462	11,295 194,810,712
442262 445216		SOUTHWESTERN BELL-TEXAS	139,003,342	155,063,848	175,150,462	194,810,712
442262 445216 TOTAL	1	SOUTHWESTERN BELL-TEXAS  UTAH	139,003,342	155,063,848	175,150,462 18,848,796	194,810,712 20,612,154
442262 445216 TOTAL 502277	2	UTAH CENTRAL UTAH TEL. INC.	139,003,342 14,671,793 12,766	155,063,848 16,304,518 16,422	175,150,462 18,848,796 15,291	194,810,712 20,612,154 19,220
442262 445216 TOTAL 502277 502278	2 2	UTAH CENTRAL UTAH TEL. INC. EMERY COUNTY FARMERS UNION TEL ASSN	139,003,342 14,671,793 12,766 50,043	155,063,848 16,304,518 16,422 54,023	175,150,462 18,848,796 15,291 60,095	20,612,154 19,220 62,584
442262 445216 TOTAL 502277 502278 502284	1 2 2 2 2	UTAH  CENTRAL UTAH TEL. INC. EMERY COUNTY FARMERS UNION TEL ASSN BEEHIVE TELEPHONE CO., INC., UT	139,003,342 14,671,793 12,766 50,043 9,080	155,063,848 16,304,518 16,422 54,023 9,191	175,150,462 18,848,796 15,291 60,095 19,397	20,612,154 19,220 62,584 23,397
442262 445216 TOTAL 502277 502278 502284 502286	1 2 2 2 2 2	UTAH  CENTRAL UTAH TEL. INC. EMERY COUNTY FARMERS UNION TEL ASSN BEEHIVE TELEPHONE CO., INC., UT SOUTH CENTRAL UTAH TEL. ASSN. INC.	139,003,342 14,671,793 12,766 50,043 9,080 41,326	155,063,848 16,304,518 16,422 54,023 9,191 54,543	175,150,462 18,848,796 15,291 60,095 19,397 84,660	194,810,712 20,612,154 19,220 62,584 23,397 84,660
442262 445216 TOTAL 502277 502278 502284	1 2 2 2 2	UTAH  CENTRAL UTAH TEL. INC. EMERY COUNTY FARMERS UNION TEL ASSN BEEHIVE TELEPHONE CO., INC., UT	139,003,342 14,671,793 12,766 50,043 9,080	155,063,848 16,304,518 16,422 54,023 9,191	175,150,462 18,848,796 15,291 60,095 19,397	20,612,154 19,220 62,584 23,397
442262 445216 TOTAL 502277 502278 502284 502286 502287	2 2 2 2 2 2	UTAH CENTRAL UTAH TEL. INC. EMERY COUNTY FARMERS UNION TEL ASSN BEEHIVE TELEPHONE CO., INC., UT SOUTH CENTRAL UTAH TEL. ASSN. INC. UINTAH BASIN TEL. ASSN. INC.	139,003,342 14,671,793 12,766 50,043 9,080 41,326 16,605	155,063,848 16,304,518 16,422 54,023 9,191 54,543 20,358 18,509 2,467	175,150,462 18,848,796 15,291 60,095 19,397 84,660 26,390	194,810,712 20,612,154 19,220 62,584 23,397 84,660 27,429 24,114 3,370
442262 445216 TOTAL 502277 502278 502284 502286 502287 502288 503032 504429	1 2 2 2 2 2 2 2 2 2 2 2 2 2 2 2 2 2 2 2	UTAH CENTRAL UTAH TEL. INC. EMERY COUNTY FARMERS UNION TEL ASSN BEEHIVE TELEPHONE CO., INC., UT SOUTH CENTRAL UTAH TEL. ASSN. INC. UINTAH BASIN TEL. ASSN. INC. ALL WEST COMMUNICATIONS-UT	139,003,342 14,671,793 12,766 50,043 9,080 41,326 16,605 15,744 2,449 149,070	155,063,848 16,304,518 16,422 54,023 9,191 54,543 20,358 18,509	175,150,462 18,848,796 15,291 60,095 19,397 84,660 26,390 24,701	194,810,712 20,612,154 19,220 62,584 23,397 84,660 27,429 24,114 3,370 167,334
442262 445216 TOTAL 502277 502278 502284 502286 502287 502288 503032 504429 504449	1 2 2 2 2 2 2 2 2 2 2 2 2 2 2 2 2 2 2 2	UTAH  CENTRAL UTAH TEL. INC. EMERY COUNTY FARMERS UNION TEL ASSN BEEHIVE TELEPHONE CO., INC., UT SOUTH CENTRAL UTAH TEL. ASSN. INC. UINTAH BASIN TEL. ASSN. INC. ALL WEST COMMUNICATIONS-UT BEAR LAKE COMMUNICATIONS CITIZENS TELECOMMUNICATIONS COMPANY OF UTAH NAVAJO COMMUNICATIONS CO INC-UT	139,003,342 14,671,793 12,766 50,043 9,080 41,326 16,605 15,744 2,449 149,070 862	155,063,848 16,304,518 16,422 54,023 9,191 54,543 20,358 18,509 2,467 125,572 856	175,150,462 18,848,796 15,291 60,095 19,397 84,660 26,390 24,701 2,812 131,851 856	194,810,712 20,612,154 19,220 62,584 23,397 84,660 27,429 24,114 3,370 167,334 955
442262 445216 TOTAL 502277 502278 502284 502286 502287 502288 503032 504429	1 2 2 2 2 2 2 2 2 2 2 2 2 2 2 2 2 2 2 2	UTAH CENTRAL UTAH TEL. INC. EMERY COUNTY FARMERS UNION TEL ASSN BEEHIVE TELEPHONE CO., INC., UT SOUTH CENTRAL UTAH TEL. ASSN. INC. UINTAH BASIN TEL. ASSN. INC. ALL WEST COMMUNICATIONS-UT BEAR LAKE COMMUNICATIONS CITIZENS TELECOMMUNICATIONS COMPANY OF UTAH	139,003,342 14,671,793 12,766 50,043 9,080 41,326 16,605 15,744 2,449 149,070	155,063,848 16,304,518 16,422 54,023 9,191 54,543 20,358 18,509 2,467 125,572	175,150,462 18,848,796 15,291 60,095 19,397 84,660 26,390 24,701 2,812 131,851	194,810,712 20,612,154 19,220 62,584 23,397 84,660 27,429 24,114 3,370 167,334
442262 445216 TOTAL 502277 502278 502284 502286 502287 502288 503032 504429 504449	1 2 2 2 2 2 2 2 2 2 2 2 2 2 2 2 2 2 2 2	UTAH  CENTRAL UTAH TEL. INC. EMERY COUNTY FARMERS UNION TEL ASSN BEEHIVE TELEPHONE CO., INC., UT SOUTH CENTRAL UTAH TEL. ASSN. INC. UINTAH BASIN TEL. ASSN. INC. ALL WEST COMMUNICATIONS-UT BEAR LAKE COMMUNICATIONS CITIZENS TELECOMMUNICATIONS COMPANY OF UTAH NAVAJO COMMUNICATIONS CO INC-UT	139,003,342 14,671,793 12,766 50,043 9,080 41,326 16,605 15,744 2,449 149,070 862	155,063,848 16,304,518 16,422 54,023 9,191 54,543 20,358 18,509 2,467 125,572 856	175,150,462 18,848,796 15,291 60,095 19,397 84,660 26,390 24,701 2,812 131,851 856	194,810,712 20,612,154 19,220 62,584 23,397 84,660 27,429 24,114 3,370 167,334 955
442262 445216 TOTAL 502277 502278 502284 502286 502287 502288 503032 504429 504449 505107	1 2 2 2 2 2 2 2 2 2 2 2 2 2 2 2 2 2 2 2	UTAH  CENTRAL UTAH TEL. INC. EMERY COUNTY FARMERS UNION TEL ASSN BEEHIVE TELEPHONE CO., INC., UT SOUTH CENTRAL UTAH TEL. ASSN. INC. UINTAH BASIN TEL. ASSN. INC. ALL WEST COMMUNICATIONS-UT BEAR LAKE COMMUNICATIONS CITIZENS TELECOMMUNICATIONS COMPANY OF UTAH NAVAJO COMMUNICATIONS CO INC-UT MOUNTAIN BELL-UTAH	139,003,342 14,671,793 12,766 50,043 9,080 41,326 16,605 15,744 2,449 149,070 862 14,373,847	155,063,848 16,304,518 16,422 54,023 9,191 54,543 20,358 18,509 2,467 125,572 856 16,002,578	175,150,462 18,848,796 15,291 60,095 19,397 84,660 26,390 24,701 2,812 131,851 856 18,482,744	194,810,712 20,612,154 19,220 62,584 23,397 84,660 27,429 24,114 3,370 167,334 955 20,199,091
442262 445216 TOTAL 502277 502278 502284 502286 502287 502288 503032 504429 504449 505107 TOTAL 140058 140061	1 2 2 2 2 2 2 2 2 2 2 2 2 1	UTAH CENTRAL UTAH TEL. INC. EMERY COUNTY FARMERS UNION TEL ASSN BEEHIVE TELEPHONE CO., INC., UT SOUTH CENTRAL UTAH TEL. ASSN. INC. UINTAH BASIN TEL. ASSN. INC. ALL WEST COMMUNICATIONS-UT BEAR LAKE COMMUNICATIONS CITIZENS TELECOMMUNICATIONS COMPANY OF UTAH NAVAJO COMMUNICATIONS CO INC-UT MOUNTAIN BELL-UTAH  VERMONT LUDLOW TEL. CO. NORTHFIELD TEL. CO.	139,003,342 14,671,793 12,766 50,043 9,080 41,326 16,605 15,744 2,449 149,070 862 14,373,847 3,309,627 15,161 20,373	155,063,848 16,304,518 16,422 54,023 9,191 54,543 20,358 18,509 2,467 125,572 856 16,002,578 4,037,820 20,684 30,556	175,150,462 18,848,796 15,291 60,095 19,397 84,660 26,390 24,701 2,812 131,851 856 18,482,744 4,732,867 23,692 36,099	194,810,712 20,612,154 19,220 62,584 23,397 84,660 27,429 24,114 3,370 167,334 955 20,199,091 5,419,603 25,484 35,882
442262 445216 TOTAL 502277 502278 502284 502286 502287 502288 503032 504429 504449 505107 TOTAL 140058 140061 140062	1 2 2 2 2 2 2 2 2 2 2 2 2 2 2 2 2 2 2 2	UTAH CENTRAL UTAH TEL. INC. EMERY COUNTY FARMERS UNION TEL ASSN BEEHIVE TELEPHONE CO., INC., UT SOUTH CENTRAL UTAH TEL. ASSN. INC. UINTAH BASIN TEL. ASSN. INC. ALL WEST COMMUNICATIONS-UT BEAR LAKE COMMUNICATIONS CITIZENS TELECOMMUNICATIONS COMPANY OF UTAH NAVAJO COMMUNICATIONS CO INC-UT MOUNTAIN BELL-UTAH  VERMONT LUDLOW TEL. CO. NORTHFIELD TEL. CO. PERKINSVILLE TEL. CO.	139,003,342 14,671,793 12,766 50,043 9,080 41,326 16,605 15,744 2,449 149,070 862 14,373,847 3,309,627 15,161 20,373 1,819	155,063,848 16,304,518 16,422 54,023 9,191 54,543 20,358 18,509 2,467 125,572 856 16,002,578 4,037,820 20,684 30,556 3,598	175,150,462 18,848,796 15,291 60,095 19,397 84,660 26,390 24,701 2,812 131,851 856 18,482,744 4,732,867 23,692 36,099 4,125	194,810,712 20,612,154 19,220 62,584 23,397 84,660 27,429 24,114 3,370 167,334 955 20,199,091 5,419,603 25,484 35,882 4,436
442262 445216 TOTAL 502277 502278 502284 502286 502287 502288 503032 504429 505107 TOTAL 140058 140061 140062 140068	2 2 2 2 2 2 2 2 2 2 2 2 1	UTAH  CENTRAL UTAH TEL. INC. EMERY COUNTY FARMERS UNION TEL ASSN BEEHIVE TELEPHONE CO., INC., UT SOUTH CENTRAL UTAH TEL. ASSN. INC. UINTAH BASIN TEL. ASSN. INC. ALL WEST COMMUNICATIONS-UT BEAR LAKE COMMUNICATIONS CITIZENS TELECOMMUNICATIONS COMPANY OF UTAH NAVAJO COMMUNICATIONS CO INC-UT MOUNTAIN BELL-UTAH  VERMONT LUDLOW TEL. CO. NORTHFIELD TEL. CO. PERKINSVILLE TEL. CO. TOPSHAM TEL. CO., INC.	139,003,342 14,671,793 12,766 50,043 9,080 41,326 16,605 15,744 2,449 149,070 862 14,373,847 3,309,627 15,161 20,373 1,819 9,753	155,063,848 16,304,518 16,422 54,023 9,191 54,543 20,358 18,509 2,467 125,572 856 16,002,578 4,037,820 20,684 30,556 3,598 10,186	175,150,462  18,848,796  15,291 60,095 19,397 84,660 26,390 24,701 2,812 131,851 856 18,482,744  4,732,867 23,692 36,099 4,125 10,561	194,810,712 20,612,154 19,220 62,584 23,397 84,660 27,429 24,114 3,370 167,334 955 20,199,091 5,419,603 25,484 35,882 4,436 13,379
442262 445216 TOTAL 502277 502278 502284 502286 502287 502288 503032 504429 505107 TOTAL 140058 140061 140062 140068 140069	2 2 2 2 2 2 2 2 2 2 2 2 2 2 2 2 2 2 2	UTAH  CENTRAL UTAH TEL. INC. EMERY COUNTY FARMERS UNION TEL ASSN BEEHIVE TELEPHONE CO., INC., UT SOUTH CENTRAL UTAH TEL. ASSN. INC. UINTAH BASIN TEL. ASSN. INC. ALL WEST COMMUNICATIONS-UT BEAR LAKE COMMUNICATIONS CITIZENS TELECOMMUNICATIONS COMPANY OF UTAH NAVAJO COMMUNICATIONS CO INC-UT MOUNTAIN BELL-UTAH  VERMONT LUDLOW TEL. CO. NORTHFIELD TEL. CO. TOPSHAM TEL. CO., INC. WAITSFIELD/FAYSTON TEL. CO.	139,003,342 14,671,793 12,766 50,043 9,080 41,326 16,605 15,744 2,449 149,070 862 14,373,847 3,309,627 15,161 20,373 1,819 9,753 90,861	155,063,848 16,304,518 16,422 54,023 9,191 54,543 20,358 18,509 2,467 125,572 856 16,002,578 4,037,820 20,684 30,556 3,598 10,186 152,649	175,150,462  18,848,796  15,291 60,095 19,397 84,660 26,390 24,701 2,812 131,851 856 18,482,744  4,732,867 23,692 36,099 4,125 10,561 173,158	194,810,712 20,612,154 19,220 62,584 23,397 84,660 27,429 24,114 3,370 167,334 955 20,199,091 5,419,603 25,484 35,882 4,436 13,379 181,971
442262 445216 TOTAL 502277 502278 502284 502286 502287 502288 503032 504429 504449 505107 TOTAL 140058 140061 140062 140068 140069 143331	1 2 2 2 2 2 2 2 2 2 2 2 2 2 2 2 2 2 2 2	UTAH  CENTRAL UTAH TEL. INC. EMERY COUNTY FARMERS UNION TEL ASSN BEEHIVE TELEPHONE CO., INC., UT SOUTH CENTRAL UTAH TEL. ASSN. INC. UINTAH BASIN TEL. ASSN. INC. ALL WEST COMMUNICATIONS-UT BEAR LAKE COMMUNICATIONS CITIZENS TELECOMMUNICATIONS CITIZENS TELECOMMUNICATIONS COMPANY OF UTAH NAVAJO COMMUNICATIONS CO INC-UT MOUNTAIN BELL-UTAH  VERMONT LUDLOW TEL. CO. NORTHFIELD TEL. CO. PERKINSVILLE TEL. CO. TOPSHAM TEL. CO., INC. WAITSFIELD/FAYSTON TEL. CO. NORTHLAND TELEPHONE COMPANY OF VERMONT	139,003,342 14,671,793 12,766 50,043 9,080 41,326 16,605 15,744 2,449 149,070 862 14,373,847 3,309,627 15,161 20,373 1,819 9,753 90,861 16,778	155,063,848 16,304,518 16,422 54,023 9,191 54,543 20,358 18,509 2,467 125,572 856 16,002,578 4,037,820 20,684 30,556 3,598 10,186 152,649 34,479	175,150,462  18,848,796  15,291 60,095 19,397 84,660 26,390 24,701 2,812 131,851 856 18,482,744  4,732,867 23,692 36,099 4,125 10,561 173,158 39,149	194,810,712 20,612,154 19,220 62,584 23,397 84,660 27,429 24,114 3,370 167,334 955 20,199,091 5,419,603 25,484 35,882 4,436 13,379 181,971 50,242
442262 445216 TOTAL 502277 502278 502284 502286 502287 502288 503032 504429 504449 505107 TOTAL 140058 140061 140062 140068 140069 143331 145115	2 2 2 2 2 2 2 2 2 2 2 2 2 2 2 2 2 2 2	UTAH  CENTRAL UTAH TEL. INC. EMERY COUNTY FARMERS UNION TEL ASSN BEEHIVE TELEPHONE CO., INC., UT SOUTH CENTRAL UTAH TEL. ASSN. INC. UINTAH BASIN TEL. ASSN. INC. ALL WEST COMMUNICATIONS-UT BEAR LAKE COMMUNICATIONS CITIZENS TELECOMMUNICATIONS CITIZENS TELECOMMUNICATIONS COMPANY OF UTAH NAVAJO COMMUNICATIONS CO INC-UT MOUNTAIN BELL-UTAH  VERMONT LUDLOW TEL. CO. NORTHFIELD TEL. CO. TOPSHAM TEL. CO., INC. WAITSFIELD/FAYSTON TEL. CO. NORTHLAND TELEPHONE COMPANY OF VERMONT NEW ENGLAND TELVT	139,003,342 14,671,793 12,766 50,043 9,080 41,326 16,605 15,744 2,449 149,070 862 14,373,847 3,309,627 15,161 20,373 1,819 9,753 90,861 16,778 3,082,763	155,063,848 16,304,518 16,422 54,023 9,191 54,543 20,358 18,509 2,467 125,572 856 16,002,578 4,037,820 20,684 30,556 3,598 10,186 152,649 34,479 3,637,458	175,150,462  18,848,796  15,291 60,095 19,397 84,660 26,390 24,701 2,812 131,851 856 18,482,744  4,732,867 23,692 36,099 4,125 10,561 173,158 39,149 4,272,833	194,810,712 20,612,154 19,220 62,584 23,397 84,660 27,429 24,114 3,370 167,334 955 20,199,091 5,419,603 25,484 35,882 4,436 13,379 181,971 50,242 4,961,983
442262 445216 TOTAL 502277 502278 502284 502286 502287 502288 503032 504429 504449 505107 TOTAL 140058 140061 140062 140068 140069 143331 145115 147332	1 2 2 2 2 2 2 2 2 2 2 1	UTAH  CENTRAL UTAH TEL. INC. EMERY COUNTY FARMERS UNION TEL ASSN BEEHIVE TELEPHONE CO., INC., UT SOUTH CENTRAL UTAH TEL. ASSN. INC. UINTAH BASIN TEL. ASSN. INC. ALL WEST COMMUNICATIONS-UT BEAR LAKE COMMUNICATIONS CITIZENS TELECOMMUNICATIONS COMPANY OF UTAH NAVAJO COMMUNICATIONS CO INC-UT MOUNTAIN BELL-UTAH  VERMONT  LUDLOW TEL. CO. NORTHFIELD TEL. CO. PERKINSVILLE TEL. CO. TOPSHAM TEL. CO., INC. WAITSFIELD/FAYSTON TEL. CO. NORTHLAND TELEPHONE COMPANY OF VERMONT NEW ENGLAND TELVT VERMONT TELEPHONE COMPANY, INC.	139,003,342 14,671,793 12,766 50,043 9,080 41,326 16,605 15,744 2,449 149,070 862 14,373,847 3,309,627 15,161 20,373 1,819 9,753 90,861 16,778 3,082,763 72,120	155,063,848 16,304,518 16,422 54,023 9,191 54,543 20,358 18,509 2,467 125,572 856 16,002,578 4,037,820 20,684 30,556 3,598 10,186 152,649 34,479 3,637,458 148,209	175,150,462  18,848,796 15,291 60,095 19,397 84,660 26,390 24,701 2,812 131,851 856 18,482,744  4,732,867 23,692 36,099 4,125 10,561 173,158 39,149 4,272,833 173,251	194,810,712 20,612,154 19,220 62,584 23,397 84,660 27,429 24,114 3,370 167,334 955 20,199,091 5,419,603 25,484 35,882 4,436 13,379 181,971 50,242 4,961,983 146,226
442262 445216 TOTAL 502277 502278 502284 502286 502287 502288 503032 504429 505107 TOTAL 140058 140061 140062 140068 140069 143331 145115 147332	2 2 2 2 2 2 2 2 2 2 1	UTAH  CENTRAL UTAH TEL. INC. EMERY COUNTY FARMERS UNION TEL ASSN BEEHIVE TELEPHONE CO., INC., UT SOUTH CENTRAL UTAH TEL. ASSN. INC. UINTAH BASIN TEL. ASSN. INC. ALL WEST COMMUNICATIONS-UT BEAR LAKE COMMUNICATIONS CITIZENS TELECOMMUNICATIONS COMPANY OF UTAH NAVAJO COMMUNICATIONS CO INC-UT MOUNTAIN BELL-UTAH  VERMONT  LUDLOW TEL. CO. NORTHFIELD TEL. CO. TOPSHAM TEL. CO., INC. WAITSFIELD/FAYSTON TEL. CO. NORTHLAND TELEPHONE COMPANY OF VERMONT NEW ENGLAND TELVT VERMONT TELEPHONE COMPANY, INC.	139,003,342  14,671,793  12,766 50,043 9,080 41,326 16,605 15,744 2,449 149,070 862 14,373,847  3,309,627 15,161 20,373 1,819 9,753 90,861 16,778 3,082,763 72,120  1,339,654	155,063,848 16,304,518 16,422 54,023 9,191 54,543 20,358 18,509 2,467 125,572 856 16,002,578 4,037,820 20,684 30,556 3,598 10,186 152,649 34,479 3,637,458 148,209 1,491,121	175,150,462  18,848,796  15,291 60,095 19,397 84,660 26,390 24,701 2,812 131,851 856 18,482,744  4,732,867 23,692 36,099 4,125 10,561 173,158 39,149 4,272,833 173,251  1,602,669	194,810,712 20,612,154 19,220 62,584 23,397 84,660 27,429 24,114 3,370 167,334 955 20,199,091 5,419,603 25,484 35,882 4,436 13,379 181,971 50,242 4,961,983 146,226
442262 445216 TOTAL 502277 502278 502284 502286 502287 502288 503032 504429 504449 505107 TOTAL 140058 140061 140062 140068 140069 143331 145115 147332	1 2 2 2 2 2 2 2 2 2 2 1	UTAH  CENTRAL UTAH TEL. INC. EMERY COUNTY FARMERS UNION TEL ASSN BEEHIVE TELEPHONE CO., INC., UT SOUTH CENTRAL UTAH TEL. ASSN. INC. UINTAH BASIN TEL. ASSN. INC. ALL WEST COMMUNICATIONS-UT BEAR LAKE COMMUNICATIONS CITIZENS TELECOMMUNICATIONS COMPANY OF UTAH NAVAJO COMMUNICATIONS CO INC-UT MOUNTAIN BELL-UTAH  VERMONT  LUDLOW TEL. CO. NORTHFIELD TEL. CO. PERKINSVILLE TEL. CO. TOPSHAM TEL. CO., INC. WAITSFIELD/FAYSTON TEL. CO. NORTHLAND TELEPHONE COMPANY OF VERMONT NEW ENGLAND TELVT VERMONT TELEPHONE COMPANY, INC.	139,003,342 14,671,793 12,766 50,043 9,080 41,326 16,605 15,744 2,449 149,070 862 14,373,847 3,309,627 15,161 20,373 1,819 9,753 90,861 16,778 3,082,763 72,120	155,063,848 16,304,518 16,422 54,023 9,191 54,543 20,358 18,509 2,467 125,572 856 16,002,578 4,037,820 20,684 30,556 3,598 10,186 152,649 34,479 3,637,458 148,209	175,150,462  18,848,796 15,291 60,095 19,397 84,660 26,390 24,701 2,812 131,851 856 18,482,744  4,732,867 23,692 36,099 4,125 10,561 173,158 39,149 4,272,833 173,251	194,810,712 20,612,154 19,220 62,584 23,397 84,660 27,429 24,114 3,370 167,334 955 20,199,091 5,419,603 25,484 35,882 4,436 13,379 181,971 50,242 4,961,983 146,226
442262 445216 TOTAL 502277 502278 502284 502286 502287 502288 503032 504429 504429 504449 505107 TOTAL 140058 140062 140068 140069 143331 145115 147332 TOTAL 643300 TOTAL	2 2 2 2 2 2 2 2 2 2 1	UTAH  CENTRAL UTAH TEL. INC. EMERY COUNTY FARMERS UNION TEL ASSN BEEHIVE TELEPHONE CO., INC., UT SOUTH CENTRAL UTAH TEL. ASSN. INC. UINTAH BASIN TEL. ASSN. INC. ALL WEST COMMUNICATIONS-UT BEAR LAKE COMMUNICATIONS COMPANY OF UTAH NAVAJO COMMUNICATIONS COINC-UT MOUNTAIN BELL-UTAH  VERMONT  LUDLOW TEL. CO. NORTHFIELD TEL. CO. TOPSHAM TEL. CO., INC. WAITSFIELD/FAYSTON TEL. CO. NORTHLAND TELEPHONE COMPANY OF VERMONT NEW ENGLAND TELVT VERMONT TELEPHONE COMPANY, INC.  VIRGIN ISLANDS VIRGIN ISLANDS TELEPHONE CORPORATION	139,003,342  14,671,793  12,766 50,043 9,080 41,326 16,605 15,744 2,449 149,070 862 14,373,847  3,309,627 15,161 20,373 1,819 9,753 90,861 16,778 3,082,763 72,120  1,339,654	155,063,848 16,304,518 16,422 54,023 9,191 54,543 20,358 18,509 2,467 125,572 856 16,002,578 4,037,820 20,684 30,556 3,598 10,186 152,649 34,479 3,637,458 148,209 1,491,121	175,150,462  18,848,796  15,291 60,095 19,397 84,660 26,390 24,701 2,812 131,851 856 18,482,744  4,732,867 23,692 36,099 4,125 10,561 173,158 39,149 4,272,833 173,251  1,602,669	194,810,712 20,612,154 19,220 62,584 23,397 84,660 27,429 24,114 3,370 167,334 955 20,199,091 5,419,603 25,484 35,882 4,436 13,379 181,971 50,242 4,961,983 146,226 1,670,376 83,777,883
442262 445216 TOTAL 502277 502278 502284 502286 502287 502288 503032 504429 504449 505107 TOTAL 140058 140061 140062 140068 140069 143331 145115 147332 TOTAL 643300 TOTAL 190217	2 2 2 2 2 2 2 2 2 2 1	UTAH  CENTRAL UTAH TEL. INC. EMERY COUNTY FARMERS UNION TEL ASSN BEEHIVE TELEPHONE CO., INC., UT SOUTH CENTRAL UTAH TEL. ASSN. INC. UINTAH BASIN TEL. ASSN. INC. ALL WEST COMMUNICATIONS-UT BEAR LAKE COMMUNICATIONS CITIZENS TELECOMMUNICATIONS COMPANY OF UTAH NAVAJO COMMUNICATIONS CO INC-UT MOUNTAIN BELL-UTAH  VERMONT LUDLOW TEL. CO. NORTHFIELD TEL. CO. PERKINSVILLE TEL. CO. TOPSHAM TEL. CO., INC. WAITSFIELD/FAYSTON TEL. CO. NORTHLAND TELEPHONE COMPANY OF VERMONT NEW ENGLAND TELVT VERMONT TELEPHONE COMPANY, INC.  VIRGIN ISLANDS VIRGIN ISLANDS TELEPHONE CORPORATION  VIRGINIA AMELIA TEL. CORP.	139,003,342  14,671,793  12,766 50,043 9,080 41,326 16,605 15,744 2,449 149,070 862 14,373,847  3,309,627  15,161 20,373 1,819 9,753 90,861 16,778 3,082,763 72,120  1,339,654 1,339,654 58,757,540 62,936	155,063,848  16,304,518  16,422 54,023 9,191 54,543 20,358 18,509 2,467 125,572 856 16,002,578  4,037,820  20,684 30,556 3,598 10,186 152,649 34,479 3,637,458 148,209  1,491,121 1,491,121 66,714,184 78,309	175,150,462  18,848,796  15,291 60,095 19,397 84,660 26,390 24,701 2,812 131,851 856 18,482,744  4,732,867 23,692 36,099 4,125 10,561 173,158 39,149 4,272,833 173,251  1,602,669  75,717,727 85,512	194,810,712 20,612,154 19,220 62,584 23,397 84,660 27,429 24,114 3,370 167,334 955 20,199,091 5,419,603 25,484 35,882 4,436 13,379 181,971 50,242 4,961,983 146,226 1,670,376 1,670,376 83,777,883 87,510
442262 445216 TOTAL 502277 502278 502284 502286 502287 502288 503032 504429 504449 505107 TOTAL 140058 140061 140062 140068 140069 143331 145115 147332 TOTAL 643300 TOTAL 190217 190233	1 2 2 2 2 2 2 2 2 1 2 2 2 2 2 2 2 2 2 2 2 2 2	UTAH  CENTRAL UTAH TEL. INC. EMERY COUNTY FARMERS UNION TEL ASSN BEEHIVE TELEPHONE CO., INC., UT SOUTH CENTRAL UTAH TEL. ASSN. INC. UINTAH BASIN TEL. ASSN. INC. ALL WEST COMMUNICATIONS-UT BEAR LAKE COMMUNICATIONS CITIZENS TELECOMMUNICATIONS COMPANY OF UTAH NAVAJO COMMUNICATIONS CO INC-UT MOUNTAIN BELL-UTAH  VERMONT  LUDLOW TEL. CO. NORTHFIELD TEL. CO. PERKINSVILLE TEL. CO. TOPSHAM TEL. CO., INC. WAITSFIELD/FAYSTON TEL. CO. NORTHLAND TELEPHONE COMPANY OF VERMONT NEW ENGLAND TELVT VERMONT TELEPHONE COMPANY, INC.  VIRGIN ISLANDS  VIRGINIA  AMELIA TEL. CORP. CONTEL OF VA, INC. DBA GTE VA	139,003,342  14,671,793  12,766 50,043 9,080 41,326 16,605 15,744 2,449 149,070 862 14,373,847  3,309,627 15,161 20,373 1,819 9,753 90,861 16,778 3,082,763 72,120  1,339,654 1,339,654 58,757,540 62,936 5,121,600	155,063,848  16,304,518  16,422 54,023 9,191 54,543 20,358 18,509 2,467 125,572 856 16,002,578  4,037,820 20,684 30,556 3,598 10,186 152,649 34,479 3,637,458 148,209  1,491,121 1,491,121 66,714,184 78,309 6,553,629	175,150,462  18,848,796  15,291 60,095 19,397 84,660 26,390 24,701 2,812 131,851 856 18,482,744  4,732,867 23,692 36,099 4,125 10,561 173,158 39,149 4,272,833 173,251  1,602,669 1,602,669 75,717,727 85,512 8,215,976	194,810,712 20,612,154 19,220 62,584 23,397 84,660 27,429 24,114 3,370 167,334 955 20,199,091 5,419,603 25,484 35,882 4,436 13,379 181,971 50,242 4,961,983 146,226 1,670,376 1,670,376 1,670,376 10,159,311
442262 445216 TOTAL 502277 502278 502284 502286 502287 502288 503032 504429 504449 505107 TOTAL 140058 140061 140062 140068 140069 143331 145115 147332 TOTAL 643300 TOTAL 190217 190233 190249	1 2 2 2 2 2 2 2 2 2 1 2 2 2 2 2 2 2 2 2	UTAH  CENTRAL UTAH TEL. INC. EMERY COUNTY FARMERS UNION TEL ASSN BEEHIVE TELEPHONE CO., INC., UT SOUTH CENTRAL UTAH TEL. ASSN. INC. UINTAH BASIN TEL. ASSN. INC. ALL WEST COMMUNICATIONS-UT BEAR LAKE COMMUNICATIONS CITIZENS TELECOMMUNICATIONS COMPANY OF UTAH NAVAJO COMMUNICATIONS CO INC-UT MOUNTAIN BELL-UTAH  VERMONT  LUDLOW TEL. CO. NORTHFIELD TEL. CO. PERKINSVILLE TEL. CO. TOPSHAM TEL. CO., INC. WAITSFIELD/FAYSTON TEL. CO. NORTHLAND TELEPHONE COMPANY OF VERMONT NEW ENGLAND TELVT VERMONT TELEPHONE COMPANY, INC.  VIRGIN ISLANDS VIRGIN ISLANDS VIRGIN ISLANDS TELEPHONE CORPORATION  VIRGINIA  AMELIA TEL. CORP. CONTEL OF VA, INC. DBA GTE VA ROANOKE & BOTETOURT TEL. CO.	139,003,342  14,671,793  12,766 50,043 9,080 41,326 16,605 15,744 2,449 149,070 862 14,373,847  3,309,627 15,161 20,373 1,819 9,753 90,861 16,778 3,082,763 72,120  1,339,654 1,339,654 58,757,540 62,936 5,121,600 107,420	155,063,848  16,304,518  16,422 54,023 9,191 54,543 20,358 18,509 2,467 125,572 856 16,002,578  4,037,820 20,684 30,556 3,598 10,186 152,649 34,479 3,637,458 148,209  1,491,121 1,491,121 66,714,184 78,309 6,553,629 174,609	175,150,462  18,848,796  15,291 60,095 19,397 84,660 26,390 24,701 2,812 131,851 856 18,482,744  4,732,867 23,692 36,099 4,125 10,561 173,158 39,149 4,272,833 173,251  1,602,669 1,602,669 75,717,727 85,512 8,215,976 190,389	194,810,712 20,612,154 19,220 62,584 23,397 84,660 27,429 24,114 3,370 167,334 955 20,199,091 5,419,603 25,484 35,882 4,436 13,379 181,971 50,242 4,961,983 146,226 1,670,376 1,670,376 1,670,376 10,159,311 198,658
442262 445216 TOTAL 502277 502278 502284 502286 502287 502288 503032 504429 505107 TOTAL 140058 140061 140062 140068 140069 143331 145115 147332 TOTAL 643300 TOTAL 190217 190233 190249 190254	2 2 2 2 2 2 2 2 2 2 2 2 2 2 2 2 2 2 2	UTAH  CENTRAL UTAH TEL. INC. EMERY COUNTY FARMERS UNION TEL ASSN BEEHIVE TELEPHONE CO., INC., UT SOUTH CENTRAL UTAH TEL. ASSN. INC. UINTAH BASIN TEL. ASSN. INC. ALL WEST COMMUNICATIONS-UT BEAR LAKE COMMUNICATIONS CITIZENS TELECOMMUNICATIONS COMPANY OF UTAH NAVAJO COMMUNICATIONS CO INC-UT MOUNTAIN BELL-UTAH  VERMONT  LUDLOW TEL. CO. NORTHFIELD TEL. CO. TOPSHAM TEL. CO., INC. WAITSFIELD/FAYSTON TEL. CO. NORTHLAND TELEPHONE COMPANY OF VERMONT NEW ENGLAND TELVT VERMONT TELEPHONE COMPANY, INC.  VIRGIN ISLANDS VIRGIN ISLANDS VIRGIN ISLANDS TELEPHONE CORPORATION  VIRGINIA  AMELIA TEL. CORP. CONTEL OF VA, INC. DBA GTE VA ROANOKE & BOTETOURT TEL. CO. CENTRAL TEL. CO. OF VA	139,003,342  14,671,793  12,766 50,043 9,080 41,326 16,605 15,744 2,449 149,070 862 14,373,847  3,309,627 15,161 20,373 1,819 9,753 90,861 16,778 3,082,763 72,120  1,339,654 1,339,654 1,339,654 58,757,540 62,936 5,121,600 107,420 3,155,151	155,063,848  16,304,518  16,422 54,023 9,191 54,543 20,358 18,509 2,467 125,572 856 16,002,578  4,037,820 20,684 30,556 3,598 10,186 152,649 34,479 3,637,458 148,209  1,491,121 1,491,121  66,714,184 78,309 6,553,629 174,609 3,535,804	175,150,462  18,848,796  15,291 60,095 19,397 84,660 26,390 24,701 2,812 131,851 856 18,482,744  4,732,867 23,692 36,099 4,125 10,561 173,158 39,149 4,272,833 173,251  1,602,669 1,602,669 75,717,727 85,512 8,215,976 190,389 3,875,241	194,810,712  20,612,154  19,220 62,584 23,397 84,660 27,429 24,114 3,370 167,334 955 20,199,091  5,419,603 25,484 35,882 4,436 13,379 181,971 50,242 4,961,983 146,226  1,670,376 1,670,376 1,670,376 1,670,376 10,159,311 198,658 4,704,723
442262 445216 TOTAL 502277 502278 502284 502286 502287 502288 503032 504429 505107 TOTAL 140058 140061 140062 140068 140069 143331 145115 147332 TOTAL 643300 TOTAL 190217 190233 190249 190254 190479	1 2 2 2 2 2 2 2 2 2 2 2 2 2	UTAH  CENTRAL UTAH TEL. INC. EMERY COUNTY FARMERS UNION TEL ASSN BEEHIVE TELEPHONE CO., INC., UT SOUTH CENTRAL UTAH TEL. ASSN. INC. UINTAH BASIN TEL. ASSN. INC. ALL WEST COMMUNICATIONS-UT BEAR LAKE COMMUNICATIONS CITIZENS TELECOMMUNICATIONS COMPANY OF UTAH NAVAJO COMMUNICATIONS CO INC-UT MOUNTAIN BELL-UTAH  VERMONT  LUDLOW TEL. CO. PORTHIFIELD TEL. CO. TOPSHAM TEL. CO., INC. WAITSFIELD/FAYSTON TEL. CO. NORTHLAND TELEPHONE COMPANY OF VERMONT NEW ENGLAND TELVT VERMONT TELEPHONE COMPANY, INC.  VIRGIN ISLANDS  VIRGIN ISLANDS  VIRGINIA  AMELIA TEL. CORP. CONTEL OF VA, INC. DBA GTE VA ROANOKE & BOTETOURT TEL. CO. CENTRAL TEL. CO. OF VA GTE SOUTH INC VIRGINIA	139,003,342  14,671,793  12,766 50,043 9,080 41,326 16,605 15,744 2,449 149,070 862 14,373,847  3,309,627 15,161 20,373 1,819 9,753 90,861 16,778 3,082,763 72,120  1,339,654 1,339,654 1,339,654 58,757,540 62,936 5,121,600 107,420 3,155,151 510,288	155,063,848  16,304,518  16,422 54,023 9,191 54,543 20,358 18,509 2,467 125,572 856 16,002,578  4,037,820 20,684 30,556 3,598 10,186 152,649 34,479 3,637,458 148,209  1,491,121 1,491,121 1,491,121 66,714,184 78,309 6,553,629 174,609 3,535,804 600,778	175,150,462  18,848,796  15,291 60,095 19,397 84,660 26,390 24,701 2,812 131,851 856 18,482,744  4,732,867 23,692 36,099 4,125 10,561 173,158 39,149 4,272,833 173,251  1,602,669 1,602,669 75,717,727 85,512 8,215,976 190,389 3,875,241 701,306	194,810,712  20,612,154  19,220 62,584 23,397 84,660 27,429 24,114 3,370 167,334 955 20,199,091  5,419,603 25,484 35,882 4,436 13,379 181,971 50,242 4,961,983 146,226  1,670,376 1,670,376 1,670,376  83,777,883 87,510 10,159,311 198,658 4,704,723 789,622
442262 445216 TOTAL 502277 502278 502284 502286 502287 502288 503032 504429 505107 TOTAL 140058 140061 140062 140068 140069 143331 145115 147332 TOTAL 643300 TOTAL 190217 190233 190249 190254 190479 190567	1 2 2 2 2 2 2 2 2 2 2 2 2 2	UTAH  CENTRAL UTAH TEL. INC. EMERY COUNTY FARMERS UNION TEL ASSN BEEHIVE TELEPHONE CO., INC., UT SOUTH CENTRAL UTAH TEL. ASSN. INC. UINTAH BASIN TEL. ASSN. INC. ALL WEST COMMUNICATIONS-UT BEAR LAKE COMMUNICATIONS COMPANY OF UTAH NAVAJO COMMUNICATIONS COINC-UT MOUNTAIN BELL-UTAH  VERMONT  LUDLOW TEL. CO. NORTHFIELD TEL. CO. PERKINSVILLE TEL. CO. TOPSHAM TEL. CO., INC. WAITSFIELD/FAYSTON TEL. CO. NORTHLAND TELEPHONE COMPANY OF VERMONT NEW ENGLAND TELVT VERMONT TELEPHONE COMPANY, INC.  VIRGIN ISLANDS  VIRGIN ISLANDS  VIRGIN ISLANDS TELEPHONE CORPORATION  VIRGINIA  AMELIA TEL. CORP. CONTEL OF VA, INC. DBA GTE VA ROANOKE & BOTETOURT TEL. CO. CENTRAL TEL. CO. OF VA GTE SOUTH INC VIRGINIA UNITED INTER-MOUNTAIN TEL. COVA	139,003,342  14,671,793  12,766 50,043 9,080 41,326 16,605 15,744 2,449 149,070 862 14,373,847  3,309,627 15,161 20,373 1,819 9,753 90,861 16,778 3,082,763 72,120  1,339,654 1,339,654 1,339,654 58,757,540 62,936 5,121,600 107,420 3,155,151 510,288 1,259,613	155,063,848  16,304,518  16,422 54,023 9,191 54,543 20,358 18,509 2,467 125,572 856 16,002,578  4,037,820 20,684 30,556 3,598 10,186 152,649 34,479 3,637,458 148,209  1,491,121 1,491,121 66,714,184 78,309 6,553,629 174,609 3,535,804 600,778 1,268,645	175,150,462  18,848,796  15,291 60,095 19,397 84,660 26,390 24,701 2,812 131,851 856 18,482,744  4,732,867 23,692 36,099 4,125 10,561 173,158 39,149 4,272,833 173,251  1,602,669 75,717,727 85,512 8,215,976 190,389 3,875,241 701,306 1,397,285	194,810,712  20,612,154  19,220 62,584 23,397 84,660 27,429 24,114 3,370 167,334 955 20,199,091  5,419,603 25,484 35,882 4,436 13,379 181,971 50,242 4,961,983 146,226  1,670,376 1,670,376  83,777,883 87,510 10,159,311 198,658 4,704,723 789,622 1,626,716
442262 445216 TOTAL 502277 502278 502284 502286 502287 502288 503032 504429 505107 TOTAL 140058 140061 140062 140068 140069 143331 145115 147332 TOTAL 643300 TOTAL 190217 190233 190249 190254 190479	1 2 2 2 2 2 2 2 2 2 2 2 2 2	UTAH  CENTRAL UTAH TEL. INC. EMERY COUNTY FARMERS UNION TEL ASSN BEEHIVE TELEPHONE CO., INC., UT SOUTH CENTRAL UTAH TEL. ASSN. INC. UINTAH BASIN TEL. ASSN. INC. ALL WEST COMMUNICATIONS-UT BEAR LAKE COMMUNICATIONS COMPANY OF UTAH NAVAJO COMMUNICATIONS COINC-UT MOUNTAIN BELL-UTAH  VERMONT  LUDLOW TEL. CO. NORTHFIELD TEL. CO. PERKINSVILLE TEL. CO. TOPSHAM TEL. CO., INC. WAITSFIELD/FAYSTON TEL. CO. NORTHLAND TELEPHONE COMPANY OF VERMONT NEW ENGLAND TELVT VERMONT TELEPHONE COMPANY, INC.  VIRGIN ISLANDS  VIRGIN ISLANDS  VIRGIN ISLANDS TELEPHONE CORPORATION  VIRGINIA  AMELIA TEL. CORP. CONTEL OF VA, INC. DBA GTE VA ROANOKE & BOTETOURT TEL. CO. CENTRAL TEL. CO. OF VA GTE SOUTH INC VIRGINIA UNITED INTER-MOUNTAIN TEL. COVA NEW CASTLE TEL. CO.	139,003,342  14,671,793  12,766 50,043 9,080 41,326 16,605 15,744 2,449 149,070 862 14,373,847  3,309,627  15,161 20,373 1,819 9,753 90,861 16,778 3,082,763 72,120  1,339,654 1,339,654  58,757,540 62,936 5,121,600 107,420 3,155,151 510,288 1,259,613 17,532	155,063,848  16,304,518  16,422 54,023 9,191 54,543 20,358 18,509 2,467 125,572 856 16,002,578  4,037,820  20,684 30,556 3,598 10,186 152,649 34,479 3,637,458 148,209  1,491,121 1,491,121 66,714,184 78,309 6,553,629 174,609 3,535,804 600,778 1,268,645 18,396	175,150,462  18,848,796  15,291 60,095 19,397 84,660 26,390 24,701 2,812 131,851 856 18,482,744  4,732,867 23,692 36,099 4,125 10,561 173,158 39,149 4,272,833 173,251  1,602,669  75,717,727 85,512 8,215,976 190,389 3,875,241 701,306 1,397,285 19,246	194,810,712  20,612,154  19,220 62,584 23,397 84,660 27,429 24,114 3,370 167,334 955 20,199,091  5,419,603 25,484 35,882 4,436 13,379 181,971 50,242 4,961,983 146,226  1,670,376  1,670,376  83,777,883 87,510 10,159,311 198,658 4,704,723 789,622 1,626,716 23,995
442262 445216 TOTAL 502277 502278 502284 502286 502287 502288 503032 504429 504449 505107 TOTAL 140058 140062 140068 140069 143331 145115 147332 TOTAL 643300 TOTAL 190217 190233 190249 190567 193029	1 2 2 2 2 2 2 2 2 2 2 2 2 2	UTAH  CENTRAL UTAH TEL. INC. EMERY COUNTY FARMERS UNION TEL ASSN BEEHIVE TELEPHONE CO., INC., UT SOUTH CENTRAL UTAH TEL. ASSN. INC. UINTAH BASIN TEL. ASSN. INC. ALL WEST COMMUNICATIONS-UT BEAR LAKE COMMUNICATIONS COMPANY OF UTAH NAVAJO COMMUNICATIONS COINC-UT MOUNTAIN BELL-UTAH  VERMONT  LUDLOW TEL. CO. NORTHFIELD TEL. CO. PERKINSVILLE TEL. CO. TOPSHAM TEL. CO., INC. WAITSFIELD/FAYSTON TEL. CO. NORTHLAND TELEPHONE COMPANY OF VERMONT NEW ENGLAND TELVT VERMONT TELEPHONE COMPANY, INC.  VIRGIN ISLANDS  VIRGIN ISLANDS  VIRGIN ISLANDS TELEPHONE CORPORATION  VIRGINIA  AMELIA TEL. CORP. CONTEL OF VA, INC. DBA GTE VA ROANOKE & BOTETOURT TEL. CO. CENTRAL TEL. CO. OF VA GTE SOUTH INC VIRGINIA UNITED INTER-MOUNTAIN TEL. COVA	139,003,342  14,671,793  12,766 50,043 9,080 41,326 16,605 15,744 2,449 149,070 862 14,373,847  3,309,627 15,161 20,373 1,819 9,753 90,861 16,778 3,082,763 72,120  1,339,654 1,339,654 1,339,654 58,757,540 62,936 5,121,600 107,420 3,155,151 510,288 1,259,613	155,063,848  16,304,518  16,422 54,023 9,191 54,543 20,358 18,509 2,467 125,572 856 16,002,578  4,037,820 20,684 30,556 3,598 10,186 152,649 34,479 3,637,458 148,209  1,491,121 1,491,121 66,714,184 78,309 6,553,629 174,609 3,535,804 600,778 1,268,645	175,150,462  18,848,796  15,291 60,095 19,397 84,660 26,390 24,701 2,812 131,851 856 18,482,744  4,732,867 23,692 36,099 4,125 10,561 173,158 39,149 4,272,833 173,251  1,602,669 75,717,727 85,512 8,215,976 190,389 3,875,241 701,306 1,397,285	194,810,712  20,612,154  19,220 62,584 23,397 84,660 27,429 24,114 3,377 167,334 955 20,199,091  5,419,603 25,484 35,882 4,436 13,379 181,971 50,242 4,961,983 146,226  1,670,376  83,777,883 87,510 10,159,311 198,658 4,704,723 789,622 1,626,716

SACODE	TYPE	NAME	1995	1996	1997	1998
522400	2	UNITED TELEPHONE CO OF THE NW - WA	624,386	707,876	762,839	1,140,479
522404	2			,	,	, ,
		ASOTIN TELEPHONE COMPANY - WA	10,935	12,358	12,724	13,069
522408	2	CENTURYTEL OF WASHINGTON, INC.	1,131,608	1,423,284	1,544,874	1,724,536
522410	2	CENTURYTEL OF COWICHE, INC.	19,542	22,334	23,037	24,097
522412	2	ELLENSBURG TELEPHONE COMPANY	117,662	148,567	180,143	244,437
522416	1	GTE NORTHWEST INC WASHINGTON	6,629,177	7,421,207	9,243,030	10,800,878
522417	2	HAT ISLAND TELEPHONE COMPANY	0	0	0	0
522418	2	PEND OREILLE TELEPHONE COMPANY	0	0	8,569	21,884
522419	2	HOOD CANAL TELEPHONE COMPANY	3,758	4,033	5,777	5,921
522423	2	INLAND TELEPHONE COMPANY - WA	11,704	12,600	11,197	12,189
522426	2	KALAMA TELEPHONE COMPANY	21,160	23,187	25,548	24,925
522427	2	LEWIS RIVER TELEPHONE COMPANY INC.	49,531	54,914	63,316	111,572
522431	2	MASHELL TELECOM INC.	6,640	7,641	8,469	8,476
522437	2	PIONEER TELEPHONE COMPANY	4,465	4,950	7,640	9,679
522442	2	ST. JOHN TELEPHONE CO.	3,273	3,637	3,312	4,579
522446	2	TENINO TEL. CO.	13,474	14,733	15,637	16,088
522447	2	TOLEDO TELEPHONE COMPANY INC.	12,261	14,883	18,288	21,473
522449	1	CONTEL NORTHWEST INC. DBA GTE SYSTEMS NW-WA	515,616	780,508	1,137,640	1,521,865
522451	2	WESTERN WAHKIAKUM COUNTY TEL COMPANY	0	0	0	0
522452	2	WHIDBEY TEL. CO.	0	Ö	0	ő
522453	2	YCOM NETWORKS, INC.	99,312	123,726	133,408	146,586
525161	1	PACIFIC NORTHWEST BELL-WASHINGTON	32,325,698	36,001,813	42,986,946	49,481,173
323101	1	There is not invest been washington	32,323,070	30,001,013	42,700,740	47,401,173
TOTAL		WEST VIRGINIA	14,941,482	15,969,148	17,604,674	17,984,398
200259	2	HARDY TEL. CO.	26,269	28,901	32,448	34,963
200267	2	ARMSTRONG TEL. CO.	55,905	60,984	60,253	62,136
200271	2	CITIZENS MOUNTAIN STATE TEL. CO.	258,655	367,386	473,995	159,734
204338	2	CITIZENS UTILITIES CO. DBA CITIZENS OF W VA	373,216	352,159	530,184	250,195
204339	2	CITIZENS UTILITIES CO. DBA CITIZENS OF W VA	906,437	915,533	966,510	837,538
205050	1	C & P TEL. CO. OF W VA	13,321,000	14,244,185	15,541,285	16,639,831
203030	1	Caller Co. of WVA	13,321,000	14,244,163	13,541,265	10,032,031
TOTAL		WISCONSIN	33,763,659	36,558,799	39,365,211	42,182,274
330841	2	CENCOM OF WISCONSIN INC DBA PTI COMMUNICATION	187,455	197,670	203,059	207,421
330844	2	BADGER TELECOM, INC.	0	0	0	68,044
330855	2	BRUCE TEL. CO., INC.	11,606	11,028	10,644	15,895
330857	2	CASCO TEL. CO.	13,224	14,195	14,662	14,945
330859	2	CENTRAL STATE TEL. CO.	75,146	95,577	104,368	111,551
330860	2	CHEQUAMEGON TEL. COOP., INC.	43,211	37,015	43,158	43,848
330870	2	CRANDON TEL. CO.	25,896	27,921	29,418	29,418
330870	2	CENTURY TEL. OF FAIRWATER-BRANDON-ALTO, INC.	10,396	13,287	20,420	20,600
	2					19,961
330884		CENTURY TELEPHONE OF FORESTVILLE, INC.	19,573	19,187	19,593	,
330886	1	GTE NORTH INC WISCONSIN	3,154,337	3,319,690	3,364,571	3,464,647
330891	2	HEADWATERS TEL. CO.	24,403	28,434	29,066	29,066
330895	2	CENTURY TEL. OF WISCONSIN, INC.	676,602	717,975	750,568	779,880
330898	2	CENTURY TEL. OF LARSEN-READFIELD, INC.	22,090	22,782	23,649	24,672
330908	2	MARQUETTE-ADAMS TEL. COOP. INC.	13,065	12,384	24,321	26,047
330909	2	MIDWAY TEL. CO.	70,045	72,906	75,732	79,150
330910	2	MILLTOWN MUTUAL TEL. CO.	13,604	17,658	15,838	23,970
330912	2	FRONTIER COMM. OF MONDOVI, INC.	29,107	30,690	36,255	28,575
220012		WISCONSIN (CONT.)	00.015	01.250	0.6.001	102 240
330913	2	CENTURY TEL. OF MONROE COUNTY, INC.	80,915	91,359	96,081	102,348
330916	2	MOUNT HOREB TEL. CO.	39,701	40,751	42,789	48,503
330917	2	MOUNT VERNON TEL. CO.	81,613	141,395	96,880	102,008
330920	2	NIAGARA TEL. CO.	26,272	29,196	27,854	20,987
330922	2	CENTURYTEL OF THE MIDWEST-WI/NORTHWEST	829,895	723,909	745,118	778,742
330924	2	CENTURYTEL OF THE MIDWEST-KENDALL, INC.	0	0	0	0
330931	2	CENTURY TEL. OF SOUTHERN WISCONSIN, INC.	51,738	53,150	80,158	82,758
330934	2	CENTURYTEL OF THE MIDWEST-WI/PLATTEVILLE	97,433	100,749	103,981	108,086
330936	2	INDIANHEAD TEL. CO.	11,153	12,792	14,189	18,030
330937	2	PRICE COUNTY TEL. CO.	31,203	34,928	34,928	42,431
330940	2	RHINELANDER TEL. CO.	97,931	108,956	113,589	113,589
330941	2	RIB LAKE TEL. CO.	7,902	8,870	9,694	9,694
330950	2	CENTURY TEL. OF NORTHWEST WISCONSIN, INC.	104,244	127,328	132,584	138,208
330952	2	SOUTHEAST TEL. CO. OF WIS., INC.	72,383	79,842	83,332	88,584
330956	2	CENTURY TEL. OF NORTHERN WISCONSIN, INC.	81,821	87,096	89,636	92,266
330958	2	TENNEY TEL. CO.	7,268	7,719	7,308	9,493
330959	2	CENTURYTEL OF MIDWEST-WI/THORP	16,920	17,751	18,890	19,381
330963	2	UTELCO, INC	140,267	155,494	164,448	185,719
330964	2	FRONTIER COMM. OF WISCONSIN, INC.	194,474	194,594	202,148	222,740
330973	2	WITTENBERG TEL. CO.	19,204	18,945	23,949	30,493
330973	2	WOOD COUNTY TEL. CO.	260,417	269,785	277,947	288,211
335220	1	WISCONSIN BELL	27,121,142	29,615,791	32,234,386	34,692,311
333220			21,121,172	27,013,771	52,254,500	51,072,511
TOTAL		WYOMING	2,792,741	2,979,562	3,427,082	3,737,529
511595	2	UNITED TELEPHONE CO. OF THE WEST-WY	57,003	58,713	61,871	61,595

SACODE	TYPE	NAME	1995	1996	1997	1998
512251	2	RANGE TEL. COOPERATIVE INCWY	115,924	132,715	156,475	173,410
512289	2	CHUGWATER TELEPHONE COMPANY	1,138	1,206	1,249	1,316
512290	2	ALL WEST COMMUNICATIONS-WY	2,072	2,484	2,501	2,501
512291	2	DUBOIS TELEPHONE EXCHANGE INC.	10,644	11,546	11,770	15,188
512295	2	SILVER STAR TEL. CO WY	10,079	16,680	21,837	25,644
512296	2	TRI-COUNTY TEL. ASSN. INCWY	40,916	43,712	53,639	55,289
512297	2	UNION TELEPHONE CO.	46,457	46,805	51,518	56,269
512299	2	CENTURYTEL OF WYOMING, INC.	22,320	23,377	25,478	26,713
515108	1	MOUNTAIN BELL-WYOMING	2,486,188	2,642,324	3,040,743	3,319,603
		TOTAL TIER 1 COST COMPANIES	2,097,275,196	2,265,610,921	2,541,838,951	2,822,787,517
		TOTAL TIER 2 COST COMPANIES	94,236,838	102,945,447	116,050,049	123,914,431
		TOTAL COST COMPANIES	2,191,512,034	2,368,556,367	2,657,888,999	2,946,701,948
		TOTAL AVERAGE SCHEDULE COMPANIES	32,899,392	33,785,939	36,949,677	38,845,424
		TOTAL INDUSTRY	2,224,411,426	2,402,342,306	2,694,838,676	2,985,547,372

SACODE TYPE NAME 1995 1996 1997 1998 TOTAL ALABAMA 3,454,289 3,736,308 3,997,765 4,366,365 CONTEL OF THE SOUTH, INC. - AL 404,466 250281 205,268 243,645 372,082 250282 2 BLOUNTSVILLE TEL. CO., INC. 5 178 5 564 7.886 5 356 2 BUTLER TEL. CO., INC. 250284 12,005 14,070 14,748 15,553 2 FARMERS TEL COOP INC - ALABAMA 250290 37,139 0 250293 GTE SOUTH INC. - ALABAMA 350,648 415,167 515,086 594,635 250296 2 GOSHEN TEL. CO. 1,828 1,824 2,173 2,041 250297 2 GROVE HILL TEL. CORP. 9,418 11.162 10.719 11.255 2 2 2 GULF TEL. CO.-AL 83,691 250298 65,611 70,255 81,084 250299 HAYNEVILLE TEL. CO., INC. 2,879 3.325 3.352 250300 HOPPER TEL. CO., INC. 21,528 27,196 4,914 5,195 250302 2 ALLTEL ALABAMA 54,632 54,632 50,670 46,301 2 MILLRY TEL. CO., INC. 250304 21,631 24,914 27,547 29,136 250305 MON-CRE TEL. COOP. INC. 21,549 3,025 2 2 2 22.857 3,634 FRONTIER COMM. OF AL, INC. 250306 13,434 14,353 16,292 18,689 250314 PEOPLES TEL. CO. 23,584 21,241 22,213 25,115 16,929 250315 2 PINE BELT TEL. CO. 11,400 14,920 13,121 2 250316 RAGLAND TEL. CO. 6,666 9,415 2.534 8,108 2 FRONTIER COMM. OF THE SOUTH, INC. 250318 13.156 13.973 14.589 15.193 SOUTH CENTRAL BELL-AL 2,770,039 3,040,577 255181 1 2,616,754 2,833,959 TOTAL 689,665 731,149 725,709 741,503 ALASKA 613000 ALASKA COMMUNICATIONS SYSTEMS, INC. D/B/A ATU 204 792 218 713 224 914 221 404 2 613001 ARCTIC SLOPE TEL. ASSOCIATION COOP.INC. 15,795 15,706 16,574 19,412 613002 2 BETTLES TELEPHONE CO. INC. 234 125 449 2 BRISTOL BAY TELEPHONE COOP. INC. 6,086 6,830 6,930 6,520 613003 613004 2 BUSH-TELL INC. 4,771 4,837 5,136 5,470 2 COPPER VALLEY TEL. COOP. INC. 13,559 613006 14.336 15.120 13.111 2 2 CORDOVA TELEPHONE COOPERATIVE, INC. 613007 4.153 4.249 4.277 3.894 FAIRBANKS MUNICIPAL UTILITIES SYSTEM 613008 52,141 54,233 56,851 72,246 613009 2 GTE ALASKA INCORPORATED 50,917 50,917 39,502 39,502 613010 2 GLACIER STATE TELEPHONE COMPANY 85,919 91.556 86,922 90,640 2 613011 INTERIOR TELEPHONE COMPANY INC. 13,092 14,082 13,759 12,990 2 JUNEAU & DOUGLAS TELEPHONE COMPANY 613012 38.130 39,214 36,721 39.784 2 2 KETCHIKAN PUBLIC UTILITIES 613013 13,799 15,713 15,453 15,787 613015 MATANUSKA TELEPHONE ASSOC., INC. 100,059 103,296 101,358 99,596 613016 2 MUKLUK TEL. COMPANY, INC. 4,424 5,164 5,784 5,337 2 NUSHAGAK TELEPHONE COOPERATIVE, INC. 613018 6,108 7,042 7,357 7,407 2 OTZ TELEPHONE COOPERATIVE, INC. 14,888 613019 11.742 12.948 13.626 2 SITKA TELEPHONE COMPANY 613020 36.380 39 497 38 978 35,922 2 613022 TELEPHONE UTILITIES OF ALASKA 3.081 3,335 5,781 6,038 613023 2 UNITED UTILITIES INC. 23,926 25,432 27,587 28,344 YUKON TELEPHONE COMPANY, INC. 613025 1,857 2,116 2,143 2,171 613028 SUMMIT TEL & TEL CO OF ALASKA 345 344 633 715 TOTAL ARIZONA 2,303,981 2,091,183 2,665,910 2,964,371 452169 SAN CARLOS APACHE TELECOMM. UTILITY, INC. 2 0 0 2,579 3,558 2 ARIZONA TEL. CO. 7,272 7,228 8,371 8,890 452171 CITIZENS UTILITIES RURAL COMPANY INC. 2 198,674 452172 53,782 53,961 122,621 2 PAPAGO TRIBAL UTILITY AUTHORITY 452173 6,630 7.541 9.118 9.751 452174 2 SOUTHWESTERN TEL. CO. 3,230 3,294 4,170 4,995 2 CENTURY TELEPHONE OF SOUTHWEST, INC.-AZ 452175 3,967 4,072 4,222 4,136 2 VALLEY TELEPHONE COOPERATIVE INC-AZ 452176 6,705 8,968 19,522 26,236 2 GILA RIVER TELECOMMUNICATIONS, INC. 19,581 23,049 24,629 18,277 452179 2 ACCIPITER COMMUNICATIONS, INC. 452191 0 294 363 2 FORT MOJAVE TELECOMMUNICATIONS, INC. 452200 1.128 654 657 1,000 452226 2 MIDVALE TELEPHONE EXCHANGE, INC.-ARIZONA 1,005 1,570 1,639 2,001 CONTEL OF CALIFORNIA - ARIZONA 452302 1 16,464 16,294 19,179 20,157 TABLE TOP TELEPHONE COMPANY, INC. 453334 2 7.167 8 618 9.107 9.708 CITIZENS UTILITIES CO. DBA CITIZENS-ARIZONA 138 076 454426 119,471 78,752 43,885 NAVAJO COMMUNICATIONS CO INC-AZ 454449 1 30,398 29,671 22.991 29,232 455101 MOUNTAIN BELL-ARIZONA 2,067,900 1,882,377 2,297,341 2,489,318 ARKANSAS 4,261,027 5,338,827 5,095,810 TOTAL 3,377,673 ALLTEL ARKANSAS, INC 401691 295,679 326,078 420,666 458,032 2 19,202 401692 ARKANSAS TELEPHONE COMPANY 14.824 17.224 20,732 401697 2 CENTRAL ARKANSAS TEL. COOP INC. 10,408 13,933 18,207 14,540 2 401698 CLEVELAND CTY TEL. CO. 14 756 17.262 20.775 21,997 2 DECATUR TELEPHONE CO INC- ARKANSAS 401699 4.840 9,458 6,401 8.815 2 401702 SOUTH ARKANSAS TEL. CO., INC. 11,443 12,913 16,258 15,779 401705 2 CENTURY TELEPHONE OF ARKANSAS, INC. 33,423 39,089 67,662 74,062 401709 2 MADISON COUNTY TEL. CO. INC. 9,501 14,502 18,166 21,206 CENTURY TELEPHONE OF MOUNTAIN HOME, INC. 401711 30,122 31,390 35,161 37,385 ARKANSAS (CONT.) NORTHERN ARKANSAS TEL. CO., INC. 29,909 401713 2 25,020 42,730 67,383 401720 CENTURY TELEPHONE OF REDFIELD, INC. 10,938 12,316 14,901 20,005 401724 2 SOUTHWEST ARKANSAS TEL. COOP. INC. 13,574 14,188 17,179 14,811

		BY STUDY AREA (IN THOUSANDS)	)			
SACODE	TYPE	NAME	1995	1996	1997	1998
BITCODE			1,,,,	1,,,0	1,,,,	1,,,0
401726	2	TRI-COUNTY TEL. CO. INCAR	17,476	21,138	22,508	26,500
401727	2	CENTURY TELEPHONE OF SOUTH ARKANSAS, INC.	4,507	6,436	8,310	8,048
401727	2	WALNUT HILL TELEPHONE COMPANY		20,547		23,530
			16,107	349.902	23,424	
401730	2	CONTEL OF AR, INC. DBA GTE ARKANSAS	270,855		412,546	441,181
401733	2	YELCOT TEL. CO.,INC.	9,987	10,497	10,497	7,459
401734	2	YELL COUNTY TELEPHONE COMPANY	11,267	44,824	48,168	33,539
401790	2	CONTEL KS DBA GTE SYSTEMS OF ARKANSAS	44,877	51,127	60,236	69,730
402080	1	GTE SOUTHWEST INC ARKANSAS	232,076	311,921	391,302	424,528
403031	2	SCOTT COUNTY TELEPHONE COMPANY	383	659	921	863
405211	1	SOUTHWESTERN BELL-ARKANSAS	2,295,609	2,908,768	3,659,663	3,286,571
TOTAL		CALIFORNIA	81,178,013	87,132,197	93,363,220	93,540,491
542301	2	CALAVERAS TELEPHONE COMPANY	14,858	16,780	19,385	20,907
542302	1	CONTEL OF CALIFORNIA - CALIFORNIA	1,645,759	1,640,239	1,644,297	1,652,132
542308	2	CITIZENS UTILITIES CO. OF CALIF.	401,046	331,192	517,489	551,750
542311	2	CAL-ORE TELEPHONE CO.	7,230	7,846	10,000	9,666
542313	2	DUCOR TELEPHONE COMPANY	5,892	6,380	6,991	7,418
	2		59,017			69,122
542315		EVANS TELEPHONE COMPANY	,	61,601	66,703	
542318	2	FORESTHILL TELEPHONE COMPANY	16,450	19,201	20,277	20,258
542319	1	GENERAL TEL CO OF CALIFORNIA	13,938,311	14,847,383	15,923,372	16,380,108
542321	2	HAPPY VALLEY TELEPHONE COMPANY	12,893	13,591	16,397	17,923
542322	2	HORNITOS TELEPHONE COMPANY	3,584	3,585	4,445	5,049
542323	2	WINTERHAVEN TELEPHONE COMPANY	1,563	1,784	2,302	3,147
542324	2	KERMAN TELEPHONE COMPANY	5,846	26,330	27,814	28,281
542332	2	THE PONDEROSA TELEPHONE COMPANY	42,800	46,237	47,315	51,870
542334	2	ROSEVILLE TELEPHONE COMPANY	396,689	468,261	466,732	503,080
542338	2	SIERRA TELEPHONE COMPANY, INC.	79,484	84,900	93,438	100,955
542339	2	THE SISKIYOU TELEPHONE CO.	19,166	21,093	22,988	23,073
542343	2	THE VOLCANO TELEPHONE COMPANY	46,368	45,346	47,530	50,992
542344	1	WEST COAST TEL. CO. OF CALIFORNIA	32,887	37,141	38,937	38,051
542346	2	PINNACLES TELEPHONE COMPANY	1,629	1,492	1,779	1,777
543402	2	CITIZENS TELECOMMUNICATIONS OF GOLDEN STATE	54,763	59,810	54,287	88,724
544342	2	CITIZENS TELECOMMUNICATIONS OF GOLDEN STATE	24,582	24,936	21,832	26,362
545170			,	,	,	,
343170	1	PACIFIC BELL	64,367,197	69,367,068	74,308,909	73,889,846
TOTAL I		GOT OD TD O	2 500 540	2 000 001	2.021.220	2 22 4 27 4
TOTAL		COLORADO	2,699,549	2,809,801	3,031,328	3,334,874
461835	2	SUNFLOWER TELEPHONE CO.,INC CO	793	713	591	628
462181	2	BIJOU TEL COOPERATIVE ASSOC. INC	3,308	3,537	3,934	3,934
462182	2	BLANCA TELEPHONE CO.	932	1,289	1,770	1,955
462184	2	DELTA COUNTY TELE-COMM INC.	12,219	12,741	13,471	14,255
462185	2	CENTURYTEL OF EAGLE, INC.	97,051	112,102	143,987	133,541
462186	2	EASTERN SLOPE RURAL TEL ASSN INC	11,936	12,803	13,624	14,230
462187	2	EL PASO COUNTY MUTUAL TEL CO	4,997	5,956	7,262	8,254
462188						
	2	FARMERS TEL CO, INC COLORADO	443	523	554	563
462190	2 2	FARMERS TEL CO, INC COLORADO HAXTUN TELEPHONE COMPANY	443 5,266	523 6,995	554 6,328	563 3,140
		HAXTUN TELEPHONE COMPANY	5,266	6,995	6,328	3,140
462192	2	HAXTUN TELEPHONE COMPANY BIG SANDY TELECOM INC.	5,266 2,213	6,995 2,365	6,328 2,821	3,140 2,840
462192 462193	2 2 2	HAXTUN TELEPHONE COMPANY BIG SANDY TELECOM INC. NUCLA-NATURITA TEL. CO.	5,266 2,213 2,173	6,995 2,365 2,395	6,328 2,821 2,295	3,140 2,840 2,256
462192 462193 462194	2 2 2 2	HAXTUN TELEPHONE COMPANY BIG SANDY TELECOM INC. NUCLA-NATURITA TEL. CO. NUNN TEL. COMPANY	5,266 2,213 2,173 712	6,995 2,365 2,395 733	6,328 2,821 2,295 749	3,140 2,840 2,256 757
462192 462193 462194 462195	2 2 2 2 2	HAXTUN TELEPHONE COMPANY BIG SANDY TELECOM INC. NUCLA-NATURITA TEL. CO. NUNN TEL. COMPANY SOUTH PARK TELEPHONE COMPANY	5,266 2,213 2,173 712 0	6,995 2,365 2,395 733 0	6,328 2,821 2,295 749 0	3,140 2,840 2,256 757 49
462192 462193 462194 462195 462196	2 2 2 2 2 2	HAXTUN TELEPHONE COMPANY BIG SANDY TELECOM INC. NUCLA-NATURITA TEL. CO. NUNN TEL. COMPANY SOUTH PARK TELEPHONE COMPANY PEETZ COOP. TEL. CO.	5,266 2,213 2,173 712 0 412	6,995 2,365 2,395 733 0 446	6,328 2,821 2,295 749 0 441	3,140 2,840 2,256 757 49 417
462192 462193 462194 462195 462196 462199	2 2 2 2 2 2 2 2	HAXTUN TELEPHONE COMPANY BIG SANDY TELECOM INC. NUCLA-NATURITA TEL. CO. NUNN TEL. COMPANY SOUTH PARK TELEPHONE COMPANY PEETZ COOP. TEL. CO. PLAINS COOPERATIVE TEL. ASSOC. INC.	5,266 2,213 2,173 712 0 412 3,413	6,995 2,365 2,395 733 0 446 3,462	6,328 2,821 2,295 749 0 441 3,907	3,140 2,840 2,256 757 49 417 3,785
462192 462193 462194 462195 462196 462199 462201	2 2 2 2 2 2 2 2 2 2	HAXTUN TELEPHONE COMPANY BIG SANDY TELECOM INC. NUCLA-NATURITA TEL. CO. NUNN TEL. COMPANY SOUTH PARK TELEPHONE COMPANY PEETZ COOP. TEL. CO. PLAINS COOPERATIVE TEL. ASSOC. INC. RICO TEL. CO.	5,266 2,213 2,173 712 0 412 3,413 229	6,995 2,365 2,395 733 0 446 3,462 273	6,328 2,821 2,295 749 0 441 3,907 250	3,140 2,840 2,256 757 49 417 3,785 219
462192 462193 462194 462195 462196 462199 462201 462202	2 2 2 2 2 2 2 2 2 2 2 2 2 2 2 2 2 2 2	HAXTUN TELEPHONE COMPANY BIG SANDY TELECOM INC. NUCLA-NATURITA TEL. CO. NUNN TEL. COMPANY SOUTH PARK TELEPHONE COMPANY PEETZ COOP. TEL. CO. PLAINS COOPERATIVE TEL. ASSOC. INC. RICO TEL. CO. ROGGEN TELEPHONE COOPERATIVE CO.	5,266 2,213 2,173 712 0 412 3,413 229 1,334	6,995 2,365 2,395 733 0 446 3,462 273 1,177	6,328 2,821 2,295 749 0 441 3,907 250 1,142	3,140 2,840 2,256 757 49 417 3,785 219 761
462192 462193 462194 462195 462196 462199 462201 462202 462203	2 2 2 2 2 2 2 2 2 2 2 2 2 2 2 2 2 2 2	HAXTUN TELEPHONE COMPANY BIG SANDY TELECOM INC. NUCLA-NATURITA TEL. CO. NUNN TEL. COMPANY SOUTH PARK TELEPHONE COMPANY PEETZ COOP. TEL. CO. PLAINS COOPERATIVE TEL. ASSOC. INC. RICO TEL. CO. ROGGEN TELEPHONE COOPERATIVE CO. THE RYE TELEPHONE CO. INC.	5,266 2,213 2,173 712 0 412 3,413 229 1,334 2,651	6,995 2,365 2,395 733 0 446 3,462 273 1,177 2,890	6,328 2,821 2,295 749 0 441 3,907 250 1,142 2,794	3,140 2,840 2,256 757 49 417 3,785 219 761 3,169
462192 462193 462194 462195 462196 462199 462201 462202 462203 462204	2 2 2 2 2 2 2 2 2 2 2 2 2 2 2 2 2 2 2	HAXTUN TELEPHONE COMPANY BIG SANDY TELECOM INC. NUCLA-NATURITA TEL. CO. NUNN TEL. COMPANY SOUTH PARK TELEPHONE COMPANY PEETZ COOP. TEL. CO. PLAINS COOPERATIVE TEL. ASSOC. INC. RICO TEL. CO. ROGGEN TELEPHONE COOPERATIVE CO. THE RYE TELEPHONE CO. INC. COLUMBINE ACQ CORP DBA COLUMBINE TELECOM CO	5,266 2,213 2,173 712 0 412 3,413 229 1,334 2,651 1,693	6,995 2,365 2,395 733 0 446 3,462 273 1,177 2,890 1,873	6,328 2,821 2,295 749 0 441 3,907 250 1,142 2,794 2,851	3,140 2,840 2,256 757 49 417 3,785 219 761 3,169 2,903
462192 462193 462194 462195 462196 462199 462201 462202 462203 462204 462207	2 2 2 2 2 2 2 2 2 2 2 2 2 2 2 2 2 2 2	HAXTUN TELEPHONE COMPANY BIG SANDY TELECOM INC. NUCLA-NATURITA TEL. CO. NUNN TEL. COMPANY SOUTH PARK TELEPHONE COMPANY PEETZ COOP. TEL. CO. PLAINS COOPERATIVE TEL. ASSOC. INC. RICO TEL. CO. ROGGEN TELEPHONE COOPERATIVE CO. THE RYE TELEPHONE CO. INC. COLUMBINE ACQ CORP DBA COLUMBINE TELECOM CO STRASBURG TEL. CO.	5,266 2,213 2,173 712 0 412 3,413 229 1,334 2,651 1,693 2,221	6,995 2,365 2,395 733 0 446 3,462 273 1,177 2,890 1,873 2,996	6,328 2,821 2,295 749 0 441 3,907 250 1,142 2,794 2,851 2,736	3,140 2,840 2,256 757 49 417 3,785 219 761 3,169 2,903 3,291
462192 462193 462194 462195 462196 462199 462201 462202 462203 462204 462207 462208	2 2 2 2 2 2 2 2 2 2 2 2 2 2 2 2 2 2 2	HAXTUN TELEPHONE COMPANY BIG SANDY TELECOM INC. NUCLA-NATURITA TEL. CO. NUNN TEL. COMPANY SOUTH PARK TELEPHONE COMPANY PEETZ COOP. TEL. CO. PLAINS COOPERATIVE TEL. ASSOC. INC. RICO TEL. CO. ROGGEN TELEPHONE COOPERATIVE CO. THE RYE TELEPHONE CO. INC. COLUMBINE ACQ CORP DBA COLUMBINE TELECOM CO STRASBURG TEL. CO. CENTURY TELEPHONE OF COLORADO, INC.	5,266 2,213 2,173 712 0 412 3,413 229 1,334 2,651 1,693 2,221 8,163	6,995 2,365 2,395 733 0 446 3,462 273 1,177 2,890 1,873 2,996 6,855	6,328 2,821 2,295 749 0 441 3,907 250 1,142 2,794 2,851 2,736 7,386	3,140 2,840 2,256 757 49 417 3,785 219 761 3,169 2,903 3,291 8,080
462192 462193 462194 462195 462196 462199 462201 462202 462203 462204 462207 462208 462208	2 2 2 2 2 2 2 2 2 2 2 2 2 2 2 2 2 2 2	HAXTUN TELEPHONE COMPANY BIG SANDY TELECOM INC. NUCLA-NATURITA TEL. CO. NUNN TEL. COMPANY SOUTH PARK TELEPHONE COMPANY PEETZ COOP. TEL. CO. PLAINS COOPERATIVE TEL. ASSOC. INC. RICO TEL. CO. ROGGEN TELEPHONE COOPERATIVE CO. THE RYE TELEPHONE CO. INC. COLUMBINE ACQ CORP DBA COLUMBINE TELECOM CO STRASBURG TEL. CO. CENTURY TELEPHONE OF COLORADO, INC. WIGGINS TEL. ASSOC.	5,266 2,213 2,173 712 0 412 3,413 229 1,334 2,651 1,693 2,221 8,163 3,501	6,995 2,365 2,395 733 0 446 3,462 273 1,177 2,890 1,873 2,996 6,855 3,575	6,328 2,821 2,295 749 0 441 3,907 250 1,142 2,794 2,851 2,736 7,386 3,721	3,140 2,840 2,256 757 49 417 3,785 219 761 3,169 2,903 3,291 8,080 3,518
462192 462193 462194 462195 462196 462199 462201 462202 462203 462204 462207 462208	2 2 2 2 2 2 2 2 2 2 2 2 2 2 2 2 2 2 2	HAXTUN TELEPHONE COMPANY BIG SANDY TELECOM INC. NUCLA-NATURITA TEL. CO. NUNN TEL. COMPANY SOUTH PARK TELEPHONE COMPANY PEETZ COOP. TEL. CO. PLAINS COOPERATIVE TEL. ASSOC. INC. RICO TEL. CO. ROGGEN TELEPHONE COOPERATIVE CO. THE RYE TELEPHONE CO. INC. COLUMBINE ACQ CORP DBA COLUMBINE TELECOM CO STRASBURG TEL. CO. CENTURY TELEPHONE OF COLORADO, INC.	5,266 2,213 2,173 712 0 412 3,413 229 1,334 2,651 1,693 2,221 8,163	6,995 2,365 2,395 733 0 446 3,462 273 1,177 2,890 1,873 2,996 6,855	6,328 2,821 2,295 749 0 441 3,907 250 1,142 2,794 2,851 2,736 7,386	3,140 2,840 2,256 757 49 417 3,785 219 761 3,169 2,903 3,291 8,080
462192 462193 462194 462195 462196 462199 462201 462202 462203 462204 462207 462208 462209 465102	2 2 2 2 2 2 2 2 2 2 2 2 2 2 2 2 2 2 2	HAXTUN TELEPHONE COMPANY BIG SANDY TELECOM INC. NUCLA-NATURITA TEL. CO. NUNN TEL. COMPANY SOUTH PARK TELEPHONE COMPANY PEETZ COOP. TEL. CO. PLAINS COOPERATIVE TEL. ASSOC. INC. RICO TEL. CO. ROGGEN TELEPHONE COOPERATIVE CO. THE RYE TELEPHONE CO. INC. COLUMBINE ACQ CORP DBA COLUMBINE TELECOM CO STRASBURG TEL. CO. CENTURY TELEPHONE OF COLORADO, INC. WIGGINS TEL. ASSOC. MOUNTAIN BELL-COLORADO	5,266 2,213 2,173 712 0 412 3,413 229 1,334 2,651 1,693 2,221 8,163 3,501 2,533,891	6,995 2,365 2,395 733 0 446 3,462 273 1,177 2,890 1,873 2,996 6,855 3,575 2,624,101	6,328 2,821 2,295 749 0 441 3,907 250 1,142 2,794 2,851 2,736 7,386 3,721 2,808,713	3,140 2,840 2,256 757 49 417 3,785 219 761 3,169 2,903 3,291 8,080 3,518 3,122,330
462192 462193 462194 462195 462196 462199 462201 462202 462203 462204 462207 462208 462209 465102	2 2 2 2 2 2 2 2 2 2 2 2 2 2 2 2 2 2 2	HAXTUN TELEPHONE COMPANY BIG SANDY TELECOM INC. NUCLA-NATURITA TEL. CO. NUNN TEL. COMPANY SOUTH PARK TELEPHONE COMPANY PEETZ COOP. TEL. CO. PLAINS COOPERATIVE TEL. ASSOC. INC. RICO TEL. CO. ROGGEN TELEPHONE COOPERATIVE CO. THE RYE TELEPHONE CO. INC. COLUMBINE ACQ CORP DBA COLUMBINE TELECOM CO STRASBURG TEL. CO. CENTURY TELEPHONE OF COLORADO, INC. WIGGINS TEL. ASSOC. MOUNTAIN BELL-COLORADO	5,266 2,213 2,173 712 0 412 3,413 229 1,334 2,651 1,693 2,221 8,163 3,501 2,533,891	6,995 2,365 2,395 733 0 446 3,462 273 1,177 2,890 1,873 2,996 6,855 3,575 2,624,101	6,328 2,821 2,295 749 0 441 3,907 250 1,142 2,794 2,851 2,736 7,386 3,721 2,808,713	3,140 2,840 2,256 757 49 417 3,785 219 761 3,169 2,903 3,291 8,080 3,518 3,122,330
462192 462193 462194 462195 462196 462199 462201 462202 462203 462204 462207 462208 462209 465102	2 2 2 2 2 2 2 2 2 2 2 2 2 2 2 2 2 2 2	HAXTUN TELEPHONE COMPANY BIG SANDY TELECOM INC. NUCLA-NATURITA TEL. CO. NUNN TEL. COMPANY SOUTH PARK TELEPHONE COMPANY PEETZ COOP. TEL. CO. PLAINS COOPERATIVE TEL. ASSOC. INC. RICO TEL. CO. ROGGEN TELEPHONE COOPERATIVE CO. THE RYE TELEPHONE CO. INC. COLUMBINE ACQ CORP DBA COLUMBINE TELECOM CO STRASBURG TEL. CO. CENTURY TELEPHONE OF COLORADO, INC. WIGGINS TEL. ASSOC. MOUNTAIN BELL-COLORADO	5,266 2,213 2,173 712 0 412 3,413 229 1,334 2,651 1,693 2,221 8,163 3,501 2,533,891	6,995 2,365 2,395 733 0 446 3,462 273 1,177 2,890 1,873 2,996 6,855 3,575 2,624,101	6,328 2,821 2,295 749 0 441 3,907 250 1,142 2,794 2,851 2,736 7,386 3,721 2,808,713	3,140 2,840 2,256 757 49 417 3,785 219 761 3,169 2,903 3,291 8,080 3,518 3,122,330
462192 462193 462194 462195 462196 462199 462201 462202 462203 462204 462207 462208 462209 465102	2 2 2 2 2 2 2 2 2 2 2 2 2 2 2 2 2 2 2	HAXTUN TELEPHONE COMPANY BIG SANDY TELECOM INC. NUCLA-NATURITA TEL. CO. NUNN TEL. COMPANY SOUTH PARK TELEPHONE COMPANY PEETZ COOP. TEL. CO. PLAINS COOPERATIVE TEL. ASSOC. INC. RICO TEL. CO. ROGGEN TELEPHONE COOPERATIVE CO. THE RYE TELEPHONE CO. INC. COLUMBINE ACQ CORP DBA COLUMBINE TELECOM CO STRASBURG TEL. CO. CENTURY TELEPHONE OF COLORADO, INC. WIGGINS TEL. ASSOC. MOUNTAIN BELL-COLORADO  CONNECTICUT SOUTHERN NEW ENGLAND TEL.	5,266 2,213 2,173 712 0 412 3,413 229 1,334 2,651 1,693 2,221 8,163 3,501 2,533,891	6,995 2,365 2,395 733 0 446 3,462 273 1,177 2,890 1,873 2,996 6,855 3,575 2,624,101	6,328 2,821 2,295 749 0 441 3,907 250 1,142 2,794 2,851 2,736 7,386 3,721 2,808,713	3,140 2,840 2,256 757 49 417 3,785 219 761 3,169 2,903 3,291 8,080 3,518 3,122,330 6,029,763 6,029,763
462192 462193 462194 462195 462196 462199 462201 462202 462203 462204 462207 462208 462209 465102	2 2 2 2 2 2 2 2 2 2 2 2 2 2 2 2 2 2 2	HAXTUN TELEPHONE COMPANY BIG SANDY TELECOM INC. NUCLA-NATURITA TEL. CO. NUNN TEL. COMPANY SOUTH PARK TELEPHONE COMPANY PEETZ COOP. TEL. CO. PLAINS COOPERATIVE TEL. ASSOC. INC. RICO TEL. CO. ROGGEN TELEPHONE COOPERATIVE CO. THE RYE TELEPHONE CO. INC. COLUMBINE ACQ CORP DBA COLUMBINE TELECOM CO STRASBURG TEL. CO. CENTURY TELEPHONE OF COLORADO, INC. WIGGINS TEL. ASSOC. MOUNTAIN BELL-COLORADO	5,266 2,213 2,173 712 0 412 3,413 229 1,334 2,651 1,693 2,221 8,163 3,501 2,533,891	6,995 2,365 2,395 733 0 446 3,462 273 1,177 2,890 1,873 2,996 6,855 3,575 2,624,101	6,328 2,821 2,295 749 0 441 3,907 250 1,142 2,794 2,851 2,736 7,386 3,721 2,808,713	3,140 2,840 2,256 757 49 417 3,785 219 761 3,169 2,903 3,291 8,080 3,518 3,122,330
462192 462193 462194 462195 462196 462199 462201 462202 462203 462204 462207 462208 462209 465102 TOTAL	2 2 2 2 2 2 2 2 2 2 2 2 2 2 2 2 2 2 2	HAXTUN TELEPHONE COMPANY BIG SANDY TELECOM INC. NUCLA-NATURITA TEL. CO. NUNN TEL. COMPANY SOUTH PARK TELEPHONE COMPANY PEETZ COOP. TEL. CO. PLAINS COOPERATIVE TEL. ASSOC. INC. RICO TEL. CO. ROGGEN TELEPHONE COOPERATIVE CO. THE RYE TELEPHONE CO. INC. COLUMBINE ACQ CORP DBA COLUMBINE TELECOM CO STRASBURG TEL. CO. CENTURY TELEPHONE OF COLORADO, INC. WIGGINS TEL. ASSOC. MOUNTAIN BELL-COLORADO  CONNECTICUT SOUTHERN NEW ENGLAND TEL.	5,266 2,213 2,173 712 0 412 3,413 229 1,334 2,651 1,693 2,221 8,163 3,501 2,533,891 4,597,819	6,995 2,365 2,395 733 0 446 3,462 273 1,177 2,890 1,873 2,996 6,855 3,575 2,624,101 5,298,813 5,298,813	6,328 2,821 2,295 749 0 441 3,907 250 1,142 2,794 2,851 2,736 7,386 3,721 2,808,713 5,856,140 5,856,140	3,140 2,840 2,256 757 49 417 3,785 219 761 3,169 2,903 3,291 8,080 3,518 3,122,330 6,029,763 6,029,763
462192 462193 462194 462195 462196 462199 462201 462202 462203 462204 462207 462208 462209 465102 TOTAL	2 2 2 2 2 2 2 2 2 2 2 2 2 2 2 2 2 2 2	HAXTUN TELEPHONE COMPANY BIG SANDY TELECOM INC. NUCLA-NATURITA TEL. CO. NUNN TEL. COMPANY SOUTH PARK TELEPHONE COMPANY PEETZ COOP. TEL. CO. PLAINS COOPERATIVE TEL. ASSOC. INC. RICO TEL. CO. ROGGEN TELEPHONE COOPERATIVE CO. THE RYE TELEPHONE CO. INC. COLUMBINE ACQ CORP DBA COLUMBINE TELECOM CO STRASBURG TEL. CO. CENTURY TELEPHONE OF COLORADO, INC. WIGGINS TEL. ASSOC. MOUNTAIN BELL-COLORADO  CONNECTICUT SOUTHERN NEW ENGLAND TEL.	5,266 2,213 2,173 712 0 412 3,413 229 1,334 2,651 1,693 2,221 8,163 3,501 2,533,891  4,597,819 4,597,819	6,995 2,365 2,395 733 0 446 3,462 273 1,177 2,890 1,873 2,996 6,855 3,575 2,624,101 5,298,813 5,298,813	6,328 2,821 2,295 749 0 441 3,907 250 1,142 2,794 2,851 2,736 7,386 3,721 2,808,713 5,856,140 427,640	3,140 2,840 2,256 757 49 417 3,785 219 761 3,169 2,903 3,291 8,080 3,518 3,122,330 6,029,763 525,886
462192 462193 462194 462195 462196 462199 462201 462202 462203 462204 462207 462208 462209 465102 TOTAL 135200	2 2 2 2 2 2 2 2 2 2 2 2 2 2 2 2 2 2 2	HAXTUN TELEPHONE COMPANY BIG SANDY TELECOM INC. NUCLA-NATURITA TEL. CO. NUNN TEL. COMPANY SOUTH PARK TELEPHONE COMPANY PEETZ COOP. TEL. CO. PLAINS COOPERATIVE TEL. ASSOC. INC. RICO TEL. CO. ROGGEN TELEPHONE COOPERATIVE CO. THE RYE TELEPHONE CO. INC. COLUMBINE ACQ CORP DBA COLUMBINE TELECOM CO STRASBURG TEL. CO. CENTURY TELEPHONE OF COLORADO, INC. WIGGINS TEL. ASSOC. MOUNTAIN BELL-COLORADO  CONNECTICUT SOUTHERN NEW ENGLAND TEL.  DELAWARE DIAMOND STATE TEL. CO.	5,266 2,213 2,173 712 0 412 3,413 229 1,334 2,651 1,693 2,221 8,163 3,501 2,533,891  4,597,819 4,597,819  347,000 347,000	6,995 2,365 2,395 733 0 446 3,462 273 1,177 2,890 1,873 2,996 6,855 3,575 2,624,101 5,298,813 5,298,813 375,003	6,328 2,821 2,295 749 0 441 3,907 250 1,142 2,794 2,851 2,736 7,386 3,721 2,808,713 5,856,140 427,640	3,140 2,840 2,256 757 49 417 3,785 219 761 3,169 2,903 3,291 8,080 3,518 3,122,330 6,029,763 6,029,763 525,886
462192 462193 462194 462195 462196 462199 462201 462202 462203 462204 462207 462208 462209 465102 TOTAL 135200 TOTAL 565010	2 2 2 2 2 2 2 2 2 2 2 2 2 2 2 2 1 1	HAXTUN TELEPHONE COMPANY BIG SANDY TELECOM INC. NUCLA-NATURITA TEL. CO. NUNN TEL. COMPANY SOUTH PARK TELEPHONE COMPANY PEETZ COOP. TEL. CO. PLAINS COOPERATIVE TEL. ASSOC. INC. RICO TEL. CO. ROGGEN TELEPHONE COOPERATIVE CO. THE RYE TELEPHONE CO. INC. COLUMBINE ACQ CORP DBA COLUMBINE TELECOM CO STRASBURG TEL. CO. CENTURY TELEPHONE OF COLORADO, INC. WIGGINS TEL. ASSOC. MOUNTAIN BELL-COLORADO  CONNECTICUT SOUTHERN NEW ENGLAND TEL.  DELAWARE DIAMOND STATE TEL. CO.	5,266 2,213 2,173 712 0 412 3,413 229 1,334 2,651 1,693 2,221 8,163 3,501 2,533,891  4,597,819  4,597,819  347,000  0	6,995 2,365 2,395 733 0 446 3,462 273 1,177 2,890 1,873 2,996 6,855 3,575 2,624,101 5,298,813 5,298,813 375,003	6,328 2,821 2,295 749 0 441 3,907 250 1,142 2,794 2,851 2,736 7,386 3,721 2,808,713 5,856,140 427,640 427,640	3,140 2,840 2,256 757 49 417 3,785 219 761 3,169 2,903 3,291 8,080 3,518 3,122,330 6,029,763 6,029,763 525,886
462192 462193 462194 462195 462196 462199 462201 462202 462203 462204 462207 462208 462209 465102 TOTAL 135200	2 2 2 2 2 2 2 2 2 2 2 2 2 2 2 2 2 2 2	HAXTUN TELEPHONE COMPANY BIG SANDY TELECOM INC. NUCLA-NATURITA TEL. CO. NUNN TEL. COMPANY SOUTH PARK TELEPHONE COMPANY PEETZ COOP. TEL. CO. PLAINS COOPERATIVE TEL. ASSOC. INC. RICO TEL. CO. ROGGEN TELEPHONE COOPERATIVE CO. THE RYE TELEPHONE CO. INC. COLUMBINE ACQ CORP DBA COLUMBINE TELECOM CO STRASBURG TEL. CO. CENTURY TELEPHONE OF COLORADO, INC. WIGGINS TEL. ASSOC. MOUNTAIN BELL-COLORADO  CONNECTICUT SOUTHERN NEW ENGLAND TEL.  DELAWARE DIAMOND STATE TEL. CO.	5,266 2,213 2,173 712 0 412 3,413 229 1,334 2,651 1,693 2,221 8,163 3,501 2,533,891  4,597,819 4,597,819  347,000 347,000	6,995 2,365 2,395 733 0 446 3,462 273 1,177 2,890 1,873 2,996 6,855 3,575 2,624,101 5,298,813 5,298,813 375,003	6,328 2,821 2,295 749 0 441 3,907 250 1,142 2,794 2,851 2,736 7,386 3,721 2,808,713 5,856,140 427,640	3,140 2,840 2,256 757 49 417 3,785 219 761 3,169 2,903 3,291 8,080 3,518 3,122,330 6,029,763 6,029,763 525,886
462192 462193 462194 462195 462196 462199 462201 462202 462203 462204 462207 462208 462209 465102  TOTAL 135200  TOTAL 565010  TOTAL 575020	2 2 2 2 2 2 2 2 2 2 2 2 2 2 2 2 1 1	HAXTUN TELEPHONE COMPANY BIG SANDY TELECOM INC. NUCLA-NATURITA TEL. CO. NUNN TEL. COMPANY SOUTH PARK TELEPHONE COMPANY PEETZ COOP. TEL. CO. PLAINS COOPERATIVE TEL. ASSOC. INC. RICO TEL. CO. ROGGEN TELEPHONE COOPERATIVE CO. THE RYE TELEPHONE CO. INC. COLUMBINE ACQ CORP DBA COLUMBINE TELECOM CO STRASBURG TEL. CO. CENTURY TELEPHONE OF COLORADO, INC. WIGGINS TEL. ASSOC. MOUNTAIN BELL-COLORADO  CONNECTICUT SOUTHERN NEW ENGLAND TEL.  DELAWARE DIAMOND STATE TEL. CO.  DISTRICT OF COLUMBIA C & P TELEPHONE COMPANY OF WA D.C.	5,266 2,213 2,173 712 0 412 3,413 229 1,334 2,651 1,693 2,221 8,163 3,501 2,533,891 4,597,819 4,597,819 347,000 347,000 0	6,995 2,365 2,395 733 0 446 3,462 273 1,177 2,890 1,873 2,996 6,855 3,575 2,624,101 5,298,813 5,298,813 375,003 0 0	6,328 2,821 2,295 749 0 441 3,907 250 1,142 2,794 2,851 2,736 7,386 3,721 2,808,713 5,856,140 427,640 427,640 0	3,140 2,840 2,256 757 49 417 3,785 219 761 3,169 2,903 3,291 8,080 3,518 3,122,330 6,029,763 6,029,763 525,886 525,886
462192 462193 462194 462195 462196 462199 462201 462202 462203 462204 462207 462208 462209 465102  TOTAL  TOTAL  565010  TOTAL  575020  TOTAL	2 2 2 2 2 2 2 2 2 2 2 2 2 2 2 1	HAXTUN TELEPHONE COMPANY BIG SANDY TELECOM INC. NUCLA-NATURITA TEL. CO. NUNN TEL. COMPANY SOUTH PARK TELEPHONE COMPANY PEETZ COOP. TEL. CO. PLAINS COOPERATIVE TEL. ASSOC. INC. RICO TEL. CO. ROGGEN TELEPHONE COOPERATIVE CO. THE RYE TELEPHONE CO. INC. COLUMBINE ACQ CORP DBA COLUMBINE TELECOM CO STRASBURG TEL. CO. CENTURY TELEPHONE OF COLORADO, INC. WIGGINS TEL. ASSOC. MOUNTAIN BELL-COLORADO  CONNECTICUT SOUTHERN NEW ENGLAND TEL.  DELAWARE DIAMOND STATE TEL. CO.  DISTRICT OF COLUMBIA C & P TELEPHONE COMPANY OF WA D.C.	5,266 2,213 2,173 712 0 412 3,413 229 1,334 2,651 1,693 2,221 8,163 3,501 2,533,891 4,597,819 4,597,819 347,000 347,000 0 16,043,849	6,995 2,365 2,395 733 0 446 3,462 273 1,177 2,890 1,873 2,996 6,855 3,575 2,624,101 5,298,813 5,298,813 375,003 375,003 0 0 15,959,005	6,328 2,821 2,295 749 0 441 3,907 250 1,142 2,794 2,851 2,736 7,386 3,721 2,808,713 5,856,140 5,856,140 427,640 427,640 0 0 17,538,181	3,140 2,840 2,256 757 49 417 3,785 219 761 3,169 2,903 3,291 8,080 3,518 3,122,330 6,029,763 6,029,763 525,886 525,886 0 0
462192 462193 462194 462195 462196 462199 462201 462202 462203 462204 462207 462208 462209 465102  TOTAL  TOTAL  565010  TOTAL  575020  TOTAL  210291	2 2 2 2 2 2 2 2 2 2 2 2 2 2 2 1	HAXTUN TELEPHONE COMPANY BIG SANDY TELECOM INC. NUCLA-NATURITA TEL. CO. NUNN TEL. COMPANY SOUTH PARK TELEPHONE COMPANY PEETZ COOP. TEL. CO. PLAINS COOPERATIVE TEL. ASSOC. INC. RICO TEL. CO. ROGGEN TELEPHONE COOPERATIVE CO. THE RYE TELEPHONE CO. INC. COLUMBINE ACQ CORP DBA COLUMBINE TELECOM CO STRASBURG TEL. CO. CENTURY TELEPHONE OF COLORADO, INC. WIGGINS TEL. ASSOC. MOUNTAIN BELL-COLORADO  CONNECTICUT SOUTHERN NEW ENGLAND TEL.  DELAWARE DIAMOND STATE TEL. CO.  DISTRICT OF COLUMBIA C & P TELEPHONE COMPANY OF WA D.C.  FLORIDA FLORALA TELEPHONE COMPANY-FLORIDA	5,266 2,213 2,173 712 0 412 3,413 229 1,334 2,651 1,693 2,221 8,163 3,501 2,533,891  4,597,819 4,597,819  347,000 347,000 0 16,043,849 4,212	6,995 2,365 2,395 733 0 446 3,462 273 1,177 2,890 1,873 2,996 6,855 3,575 2,624,101  5,298,813 375,003 375,003 0 0 15,959,005 9,595	6,328 2,821 2,295 749 0 441 3,907 250 1,142 2,794 2,851 2,736 7,386 3,721 2,808,713  5,856,140 427,640 427,640 0 0 17,538,181 10,019	3,140 2,840 2,256 757 49 417 3,785 219 761 3,169 2,903 3,291 8,080 3,518 3,122,330 6,029,763 6,029,763 525,886 525,886
462192 462193 462194 462195 462196 462199 462201 462202 462203 462204 462207 462208 462209 465102  TOTAL 565010  TOTAL 575020  TOTAL 210291 210318	2 2 2 2 2 2 2 2 2 2 2 2 2 2 1	HAXTUN TELEPHONE COMPANY BIG SANDY TELECOM INC. NUCLA-NATURITA TEL. CO. NUNN TEL. COMPANY SOUTH PARK TELEPHONE COMPANY PEETZ COOP. TEL. CO. PLAINS COOPERATIVE TEL. ASSOC. INC. RICO TEL. CO. ROGGEN TELEPHONE COOPERATIVE CO. THE RYE TELEPHONE CO. INC. COLUMBINE ACQ CORP DBA COLUMBINE TELECOM CO STRASBURG TEL. CO. CENTURY TELEPHONE OF COLORADO, INC. WIGGINS TEL. ASSOC. MOUNTAIN BELL-COLORADO  CONNECTICUT SOUTHERN NEW ENGLAND TEL.  DELAWARE DIAMOND STATE TEL. CO. DISTRICT OF COLUMBIA C & P TELEPHONE COMPANY OF WA D.C.  FLORIDA FLORALA TELEPHONE COMPANY-FLORIDA FRONTIER COMM. OF THE SOUTH-FL	5,266 2,213 2,173 712 0 412 3,413 229 1,334 2,651 1,693 2,221 8,163 3,501 2,533,891  4,597,819  4,597,819  347,000  0  16,043,849 4,212 2,191	6,995 2,365 2,395 733 0 446 3,462 273 1,177 2,890 1,873 2,996 6,855 3,575 2,624,101  5,298,813  375,003  375,003  0 0 15,959,005 9,595 2,355	6,328 2,821 2,295 749 0 441 3,907 250 1,142 2,736 7,386 3,721 2,808,713  5,856,140 427,640 427,640 0 0 17,538,181 10,019 3,959	3,140 2,840 2,256 757 49 417 3,785 219 761 3,169 2,903 3,291 8,080 3,518 3,122,330 6,029,763 6,029,763 525,886 525,886 0 0
462192 462193 462194 462195 462196 462199 462201 462202 462203 462204 462207 462208 462209 465102  TOTAL 135200  TOTAL 575020  TOTAL 210291 210318 210328	2 2 2 2 2 2 2 2 2 2 2 2 2 2 1	HAXTUN TELEPHONE COMPANY BIG SANDY TELECOM INC. NUCLA-NATURITA TEL. CO. NUNN TEL. COMPANY SOUTH PARK TELEPHONE COMPANY PEETZ COOP. TEL. CO. PLAINS COOPERATIVE TEL. ASSOC. INC. RICO TEL. CO. ROGGEN TELEPHONE COOPERATIVE CO. THE RYE TELEPHONE CO. INC. COLUMBINE ACQ CORP DBA COLUMBINE TELECOM CO STRASBURG TEL. CO. CENTURY TELEPHONE OF COLORADO, INC. WIGGINS TEL. ASSOC. MOUNTAIN BELL-COLORADO  CONNECTICUT SOUTHERN NEW ENGLAND TEL.  DELAWARE DIAMOND STATE TEL. CO. DISTRICT OF COLUMBIA C & P TELEPHONE COMPANY OF WA D.C.  FLORIDA FLORALA TELEPHONE COMPANY-FLORIDA FRONTIER COMM. OF THE SOUTH-FL GTE FLORIDA INCORPORATED	5,266 2,213 2,173 712 0 412 3,413 229 1,334 2,651 1,693 2,221 8,163 3,501 2,533,891  4,597,819  4,597,819  347,000  0  16,043,849 4,212 2,191 3,239,922	6,995 2,365 2,395 733 0 446 3,462 273 1,177 2,890 1,873 2,996 6,855 3,575 2,624,101  5,298,813  375,003  375,003  0 0 15,959,005 9,595 2,355 3,509,680	6,328 2,821 2,295 749 0 441 3,907 250 1,142 2,794 2,851 2,736 7,386 3,721 2,808,713  5,856,140  427,640 427,640 0 0 17,538,181 10,019 3,959 3,698,736	3,140 2,840 2,256 757 49 417 3,785 219 761 3,169 2,903 3,291 8,080 3,518 3,122,330 6,029,763 525,886 525,886 0 0
462192 462193 462194 462195 462196 462199 462201 462202 462203 462204 462207 462208 462209 465102  TOTAL 135200  TOTAL 575020  TOTAL 210291 210318 210328 210329	2 2 2 2 2 2 2 2 2 2 2 2 2 2 2 1	HAXTUN TELEPHONE COMPANY BIG SANDY TELECOM INC. NUCLA-NATURITA TEL. CO. NUNN TEL. COMPANY SOUTH PARK TELEPHONE COMPANY PEETZ COOP. TEL. CO. PLAINS COOPERATIVE TEL. ASSOC. INC. RICO TEL. CO. ROGGEN TELEPHONE COOPERATIVE CO. THE RYE TELEPHONE CO. INC. COLUMBINE ACQ CORP DBA COLUMBINE TELECOM CO STRASBURG TEL. CO. CENTURY TELEPHONE OF COLORADO, INC. WIGGINS TEL. ASSOC. MOUNTAIN BELL-COLORADO  CONNECTICUT SOUTHERN NEW ENGLAND TEL.  DELAWARE DIAMOND STATE TEL. CO.  DISTRICT OF COLUMBIA C & P TELEPHONE COMPANY OF WA D.C.  FLORIDA FLORALA TELEPHONE COMPANY-FLORIDA FRONTIER COMM. OF THE SOUTH-FL GTE FLORIDA INCORPORATED GTC, INC.(GULF)	5,266 2,213 2,173 712 0 412 3,413 229 1,334 2,651 1,693 2,221 8,163 3,501 2,533,891  4,597,819 4,597,819  4,597,819  16,043,849 4,212 2,191 3,239,922 24,998	6,995 2,365 2,395 733 0 446 3,462 273 1,177 2,890 1,873 2,996 6,855 3,575 2,624,101  5,298,813 5,298,813  375,003 0 0 15,959,005 9,595 2,355 3,509,680 24,191	6,328 2,821 2,295 749 0 441 3,907 250 1,142 2,794 2,851 2,736 7,386 3,721 2,808,713  5,856,140 427,640 427,640 0 0 17,538,181 10,019 3,959 3,698,736 24,503	3,140 2,840 2,256 757 49 417 3,785 219 761 3,169 2,903 3,291 8,080 3,518 3,122,330 6,029,763 6,029,763 525,886 525,886 0 0
462192 462193 462194 462195 462196 462199 462201 462202 462203 462204 462207 462208 462209 465102  TOTAL 135200  TOTAL 565010  TOTAL 210291 210318 210328 210329 210330	2 2 2 2 2 2 2 2 2 2 2 2 2 2 2 1	HAXTUN TELEPHONE COMPANY BIG SANDY TELECOM INC. NUCLA-NATURITA TEL. CO. NUNN TEL. COMPANY SOUTH PARK TELEPHONE COMPANY PEETZ COOP. TEL. CO. PLAINS COOPERATIVE TEL. ASSOC. INC. RICO TEL. CO. ROGGEN TELEPHONE COOPERATIVE CO. THE RYE TELEPHONE CO. INC. COLUMBINE ACQ CORP DBA COLUMBINE TELECOM CO STRASBURG TEL. CO. CENTURY TELEPHONE OF COLORADO, INC. WIGGINS TEL. ASSOC. MOUNTAIN BELL-COLORADO  CONNECTICUT SOUTHERN NEW ENGLAND TEL.  DELAWARE DIAMOND STATE TEL. CO.  DISTRICT OF COLUMBIA C & P TELEPHONE COMPANY OF WA D.C.  FLORIDA FRONTIER COMM. OF THE SOUTH-FL GTE FLORIDA INCORPORATED GTC, INC.(GULF) VISTA-UNITED TELECOMM. SYSTEMS	5,266 2,213 2,173 712 0 412 3,413 229 1,334 2,651 1,693 2,221 8,163 3,501 2,533,891  4,597,819 4,597,819  4,597,819  347,000 347,000 0 16,043,849 4,212 2,191 3,239,922 24,998 41,684	6,995 2,365 2,395 733 0 446 3,462 273 1,177 2,890 1,873 2,996 6,855 3,575 2,624,101 5,298,813 5,298,813 375,003 375,003 0 0 15,959,005 9,595 2,355 3,509,680 24,191 49,578	6,328 2,821 2,295 749 0 441 3,907 250 1,142 2,794 2,851 2,736 7,386 3,721 2,808,713  5,856,140 427,640 427,640 427,640 0 17,538,181 10,019 3,959 3,698,736 24,503 55,652	3,140 2,840 2,256 757 49 417 3,785 219 761 3,169 2,903 3,291 8,080 3,518 3,122,330 6,029,763 6,029,763 525,886 525,886 0 0
462192 462193 462194 462195 462196 462199 462201 462202 462203 462204 462207 462208 462209 465102  TOTAL  TOTAL  565010  TOTAL  210291 210318 210329 210330 210331	2 2 2 2 2 2 2 2 2 2 2 2 2 2 2 2 2 2 2	HAXTUN TELEPHONE COMPANY BIG SANDY TELECOM INC. NUCLA-NATURITA TEL. CO. NUNN TEL. COMPANY SOUTH PARK TELEPHONE COMPANY PEETZ COOP. TEL. CO. PLAINS COOPERATIVE TEL. ASSOC. INC. RICO TEL. CO. ROGGEN TELEPHONE COOPERATIVE CO. THE RYE TELEPHONE CO. INC. COLUMBINE ACQ CORP DBA COLUMBINE TELECOM CO STRASBURG TEL. CO. CENTURY TELEPHONE OF COLORADO, INC. WIGGINS TEL. ASSOC. MOUNTAIN BELL-COLORADO  CONNECTICUT SOUTHERN NEW ENGLAND TEL.  DELAWARE DIAMOND STATE TEL. CO.  DISTRICT OF COLUMBIA C & P TELEPHONE COMPANY OF WA D.C.  FLORIDA FLORALA TELEPHONE COMPANY-FLORIDA FRONTIER COMM. OF THE SOUTH-FL GTE FLORIDA INCORPORATED GTC, INC.(GULF) VISTA-UNITIED TELECOMM. SYSTEMS INDIANTOWN TEL. SYSTEM	5,266 2,213 2,173 712 0 412 3,413 229 1,334 2,651 1,693 2,221 8,163 3,501 2,533,891  4,597,819  4,597,819  347,000 347,000 0 16,043,849 4,212 2,191 3,239,922 24,998 41,684 12,200	6,995 2,365 2,395 733 0 446 3,462 273 1,177 2,890 1,873 2,996 6,855 3,575 2,624,101 5,298,813 375,003 375,003 0 0 15,959,005 9,595 2,355 3,509,680 24,191 49,578 12,096	6,328 2,821 2,295 749 0 441 3,907 250 1,142 2,794 2,851 2,736 7,386 3,721 2,808,713  5,856,140 427,640 427,640 427,640 0 17,538,181 10,019 3,959 3,698,736 24,503 55,652 12,566	3,140 2,840 2,256 757 49 417 3,785 219 761 3,169 2,903 3,291 8,080 3,518 3,122,330 6,029,763 6,029,763 525,886 525,886 0 0 19,630,662 9,271 4,442 3,883,947 25,906 59,359 10,877
462192 462193 462194 462195 462196 462199 462201 462202 462203 462204 462207 462208 462209 465102  TOTAL 135200  TOTAL 565010  TOTAL 210291 210318 210328 210329 210330	2 2 2 2 2 2 2 2 2 2 2 2 2 2 2 1	HAXTUN TELEPHONE COMPANY BIG SANDY TELECOM INC. NUCLA-NATURITA TEL. CO. NUNN TEL. COMPANY SOUTH PARK TELEPHONE COMPANY PEETZ COOP. TEL. CO. PLAINS COOPERATIVE TEL. ASSOC. INC. RICO TEL. CO. ROGGEN TELEPHONE COOPERATIVE CO. THE RYE TELEPHONE CO. INC. COLUMBINE ACQ CORP DBA COLUMBINE TELECOM CO STRASBURG TEL. CO. CENTURY TELEPHONE OF COLORADO, INC. WIGGINS TEL. ASSOC. MOUNTAIN BELL-COLORADO  CONNECTICUT SOUTHERN NEW ENGLAND TEL.  DELAWARE DIAMOND STATE TEL. CO.  DISTRICT OF COLUMBIA C & P TELEPHONE COMPANY OF WA D.C.  FLORIDA FRONTIER COMM. OF THE SOUTH-FL GTE FLORIDA INCORPORATED GTC, INC.(GULF) VISTA-UNITED TELECOMM. SYSTEMS	5,266 2,213 2,173 712 0 412 3,413 229 1,334 2,651 1,693 2,221 8,163 3,501 2,533,891  4,597,819 4,597,819  4,597,819  347,000 347,000 0 16,043,849 4,212 2,191 3,239,922 24,998 41,684	6,995 2,365 2,395 733 0 446 3,462 273 1,177 2,890 1,873 2,996 6,855 3,575 2,624,101 5,298,813 5,298,813 375,003 375,003 0 0 15,959,005 9,595 2,355 3,509,680 24,191 49,578	6,328 2,821 2,295 749 0 441 3,907 250 1,142 2,794 2,851 2,736 7,386 3,721 2,808,713  5,856,140 427,640 427,640 427,640 0 17,538,181 10,019 3,959 3,698,736 24,503 55,652	3,140 2,840 2,256 757 49 417 3,785 219 761 3,169 2,903 3,291 8,080 3,518 3,122,330 6,029,763 6,029,763 525,886 525,886 0 0

SACODE	TVDE	NAME  BY STUDY AREA (IN THOUSANDS)	1995	1996	1997	1998
SACODE	TIPE	NAME	1993	1990	1997	1998
210336	2	ALLTEL FLORIDA INC.	160,503	174,158	178,950	184,084
210338	2	QUINCY TEL. COFL DIV.	17,518	16,655	16,457	17,039
210339	2	GTC, INC.(ST. JOSEPH)	81,400	82,141	70,160	74,507
210341 215191	1 1	SPRINT-FLORIDA, INCORPORATED SOUTHERN BELL-FL	3,039,710 9,402,304	3,162,094 8,899,680	3,444,507 10,010,831	4,333,881 11,010,468
213171	1	SOUTHERN BELL-1 E	7,402,304	0,077,000	10,010,031	11,010,400
TOTAL		GEORGIA	6,114,273	5,845,597	6,637,681	7,753,429
220338	2	QUINCY TEL. COGA DIV.	1,518	1,456	1,490	1,529
220344	2	ALMA TEL. CO., INC.	19,123	19,089	15,956	16,249
220347 220348	2 2	BRANTLEY TEL. CO., INC. BULLOCH CNTY. RURAL TEL. COOP., INC.	16,501 23,782	17,955 27,521	18,661 28,042	21,479 25,558
220351	2	CAMDEN TEL & TEL CO INC - GEORGIA	28,549	31,359	33,674	32,930
220354	2	CHICKAMAUGA TEL. CORP.	10,571	11,322	7,842	5,350
220355	2	CITIZENS TEL. CO., INCGA	18,498	17,195	17,117	18,796
220356	2	COASTAL UTILITIES INC	95,682	88,715	94,072	93,158
220357 220358	2 2	ALLTEL GEORGIA INC. DARIEN TEL. CO., INC.	81,242 16,859	85,063 19,232	119,100 11,312	122,464 10,453
220360	2	ELLIJAY TEL. CO.	35,685	40,585	43,454	49,513
220362	2	FAIRMOUNT TELEPHONE CO. INC.	8,137	7,800	4,025	3,608
220368	2	HART TEL. CO.	0	0	34,298	37,982
220369	2	COMSOUTH TELECOMMUNICATIONS, INC.	21,475	23,829	26,493	27,355
220371 220376	2 2	INTERSTATE TEL. CO. PEMBROKE TEL. CO., INC.	25,036 0	27,111 0	29,480 5,278	38,412 10,275
220377	2	PINELAND TEL. COOP.	40.754	40,616	44,216	33,913
220378	2	PLANTERS RURAL TEL. COOP INC.	0	22,459	18,256	17,645
220379	2	PLANT TEL. CO.	31,232	27,108	79,533	108,163
220381	2	PUBLIC SERVICE TEL. CO.	37,167	41,509	35,909	34,114
220386 220392	2 2	STANDARD TEL. CO. WAVERLY HALL TEL. CO., INC.	181,754 4,447	225,239 4,249	359,230 2,049	449,288 2,516
220392	2	WILKES TEL & ELECTRIC CO.	28,953	31,845	32,860	38,040
223036	1	GEORGIA ALLTEL TELECOM	236,534	210,920	197,195	194,526
223037	1	ALLTEL GEORGIA COMMUNICATIONS CORP.	562,532	545,341	591,591	607,184
225192	1	SOUTHERN BELL-GA	4,588,242	4,278,082	4,786,547	5,752,929
TOTAL		GUAM	0	0	0	0
663800	2	GUAM TELEPHONE AUTHORITY	0	0	0	0
TOTAL	_	HAWAII	474,968	479,558	543,572	568,998
623021	2	SANDWICH ISLES COMMUNICATIONS, INC.	0	0	0	23
623021 623100	1	SANDWICH ISLES COMMUNICATIONS, INC. GTE HAWAIIAN TEL. CO. INC.	0 474,968	0 479,558	0 543,572	23 568,971
623021		SANDWICH ISLES COMMUNICATIONS, INC.	0	0	0	23
623021 623100 623205 TOTAL	1	SANDWICH ISLES COMMUNICATIONS, INC. GTE HAWAIIAN TEL. CO. INC. TELHAWAII, INC. IDAHO	0 474,968	0 479,558 0	0 543,572 0 950,142	23 568,971
623021 623100 623205 TOTAL 472213	2	SANDWICH ISLES COMMUNICATIONS, INC. GTE HAWAIIAN TEL. CO. INC. TELHAWAII, INC.  IDAHO ALBION TEL. CO. INC.	0 474,968 0 980,481 3,367	0 479,558 0 1,033,501 4,707	950,142 13,130	23 568,971 4 838,921 12,984
623021 623100 623205 TOTAL 472213 472215	1 2 2 2	SANDWICH ISLES COMMUNICATIONS, INC. GTE HAWAIIAN TEL. CO. INC. TELHAWAII, INC.  IDAHO ALBION TEL. CO. INC. CAMBRIDGE TEL. CO.,INCID	980,481 3,367 2,798	0 479,558 0 1,033,501 4,707 3,085	950,142 13,130 5,768	23 568,971 4 838,921 12,984 6,738
623021 623100 623205 TOTAL 472213 472215 472218	1 2 2 2 2 2	SANDWICH ISLES COMMUNICATIONS, INC. GTE HAWAIIAN TEL. CO. INC. TELHAWAII, INC.  IDAHO ALBION TEL. CO. INC. CAMBRIDGE TEL. CO.,INCID CUSTER TEL. COOPERATIVE INC.	980,481 3,367 2,798 4,014	0 479,558 0 1,033,501 4,707 3,085 3,566	950,142 13,130 5,768 3,994	23 568,971 4 838,921 12,984 6,738 4,093
623021 623100 623205 TOTAL 472213 472215	1 2 2 2	SANDWICH ISLES COMMUNICATIONS, INC. GTE HAWAIIAN TEL. CO. INC. TELHAWAII, INC.  IDAHO ALBION TEL. CO. INC. CAMBRIDGE TEL. CO.,INCID	980,481 3,367 2,798	0 479,558 0 1,033,501 4,707 3,085	950,142 13,130 5,768	23 568,971 4 838,921 12,984 6,738
623021 623100 623205 TOTAL 472213 472215 472218 472220 472222 472223	1 2 2 2 2 2 2 2 2 2	SANDWICH ISLES COMMUNICATIONS, INC. GTE HAWAIIAN TEL. CO. INC. TELHAWAII, INC.  IDAHO ALBION TEL. CO. INC. CAMBRIDGE TEL. CO.,INCID CUSTER TEL. COOPERATIVE INC. FILER MUTUAL TELEPHONE COMPANY - ID FREMONT TELCOM CO. CENTURYTEL OF THE GEM STATE - ID	980,481 3,367 2,798 4,014 8,491 0 3,726	0 479,558 0 1,033,501 4,707 3,085 3,566 9,064 320 4,025	950,142 13,130 5,768 3,994 6,619 9,533 5,079	23 568,971 4 838,921 12,984 6,738 4,093 1,812 7,193 4,556
623021 623100 623205 TOTAL 472213 472215 472218 472220 472222 472223 472223	1 2 2 2 2 2 2 2 2 2 2 2	SANDWICH ISLES COMMUNICATIONS, INC. GTE HAWAIIAN TEL. CO. INC. TELHAWAII, INC.  IDAHO ALBION TEL. CO. INC. CAMBRIDGE TEL. CO.,INCID CUSTER TEL. COOPERATIVE INC. FILER MUTUAL TELEPHONE COMPANY - ID FREMONT TELCOM CO. CENTURYTEL OF THE GEM STATE - ID CENTURY TELEPHONE OF IDAHO	980,481 3,367 2,798 4,014 8,491 0 3,726 6,575	0 479,558 0 1,033,501 4,707 3,085 3,566 9,064 320 4,025 5,824	0 543,572 0 950,142 13,130 5,768 3,994 6,619 9,533 5,079 5,777	23 568,971 4 838,921 12,984 6,738 4,093 1,812 7,193 4,556 6,351
623021 623100 623205 TOTAL 472213 472215 472218 472220 472222 472223 472225 472225	1 2 2 2 2 2 2 2 2 2 2 2 2 2 2 2 2 2 2 2	SANDWICH ISLES COMMUNICATIONS, INC. GTE HAWAIIAN TEL. CO. INC. TELHAWAII, INC.  IDAHO ALBION TEL. CO. INC. CAMBRIDGE TEL. CO.,INCID CUSTER TEL. COOPERATIVE INC. FILER MUTUAL TELEPHONE COMPANY - ID FREMONT TELCOM CO. CENTURYTEL OF THE GEM STATE - ID CENTURY TELEPHONE OF IDAHO MIDVALE TEL. EXCH. INC.	980,481 3,367 2,798 4,014 8,491 0 3,726 6,575 1,213	0 479,558 0 1,033,501 4,707 3,085 3,566 9,064 320 4,025 5,824 1,623	0 543,572 0 950,142 13,130 5,768 3,994 6,619 9,533 5,079 5,777 2,780	23 568,971 4 838,921 12,984 6,738 4,093 1,812 7,193 4,556 6,351 2,899
623021 623100 623205 TOTAL 472213 472215 472218 472220 472222 472222 472223 472225 472226 472230	2 2 2 2 2 2 2 2 2 2 2 2 2 2 2 2 2 2 2	SANDWICH ISLES COMMUNICATIONS, INC. GTE HAWAIIAN TEL. CO. INC. TELHAWAII, INC.  IDAHO ALBION TEL. CO. INC. CAMBRIDGE TEL. CO.,INCID CUSTER TEL. COOPERATIVE INC. FILER MUTUAL TELEPHONE COMPANY - ID FREMONT TELCOM CO. CENTURYTEL OF THE GEM STATE - ID CENTURY TELEPHONE OF IDAHO MIDVALE TEL. EXCH. INC. POTLATCH TELEPHONE COMPANY INC.	980,481 3,367 2,798 4,014 8,491 0 3,726 6,575 1,213 3,230	0 479,558 0 1,033,501 4,707 3,085 3,566 9,064 320 4,025 5,824 1,623 3,558	0 543,572 0 950,142 13,130 5,768 3,994 6,619 9,533 5,079 5,777 2,780 5,802	23 568,971 4 838,921 12,984 6,738 4,093 1,812 7,193 4,556 6,351 2,899 6,475
623021 623100 623205 TOTAL 472213 472215 472218 472220 472222 472223 472225 472225	1 2 2 2 2 2 2 2 2 2 2 2 2 2 2 2 2 2 2 2	SANDWICH ISLES COMMUNICATIONS, INC. GTE HAWAIIAN TEL. CO. INC. TELHAWAII, INC.  IDAHO ALBION TEL. CO. INC. CAMBRIDGE TEL. CO.,INCID CUSTER TEL. COOPERATIVE INC. FILER MUTUAL TELEPHONE COMPANY - ID FREMONT TELCOM CO. CENTURYTEL OF THE GEM STATE - ID CENTURY TELEPHONE OF IDAHO MIDVALE TEL. EXCH. INC.	980,481 3,367 2,798 4,014 8,491 0 3,726 6,575 1,213	0 479,558 0 1,033,501 4,707 3,085 3,566 9,064 320 4,025 5,824 1,623	0 543,572 0 950,142 13,130 5,768 3,994 6,619 9,533 5,079 5,777 2,780	23 568,971 4 838,921 12,984 6,738 4,093 1,812 7,193 4,556 6,351 2,899
623021 623100 623205 TOTAL 472213 472215 472218 472220 472222 472223 472225 472226 472230 472231 472232 472232	1 2 2 2 2 2 2 2 2 2 2 2 2 2 2 2 2 2 2 2	SANDWICH ISLES COMMUNICATIONS, INC. GTE HAWAIIAN TEL. CO. INC. TELHAWAII, INC.  IDAHO ALBION TEL. CO. INC. CAMBRIDGE TEL. CO.,INCID CUSTER TEL. COOPERATIVE INC. FILER MUTUAL TELEPHONE COMPANY - ID FREMONT TELCOM CO. CENTURYTEL OF THE GEM STATE - ID CENTURY TELEPHONE OF IDAHO MIDVALE TEL. EXCH. INC. POTLATCH TELEPHONE COMPANY INC. PROJECT MUTUAL TEL. COOP. ASSN. DIRECT COMMUNICATIONS ROCKLAND, INC. RURAL TELEPHONE COMPANY - ID	980,481 3,367 2,798 4,014 8,491 0 3,726 6,575 1,213 3,230 10,929 1,407 1,350	0 479,558 0 1,033,501 4,707 3,085 3,566 9,064 320 4,025 5,824 1,623 3,558 12,592 1,598 1,261	950,142 13,130 5,768 3,994 6,619 9,533 5,079 5,777 2,780 5,802 12,573 2,532 1,233	23 568,971 4 838,921 12,984 6,738 4,093 1,812 7,193 4,556 6,351 2,899 6,475 12,146 1,887 1,474
623021 623100 623205 TOTAL 472213 472215 472218 472220 472222 472223 472225 472226 472230 472231 472232 472233 472233	1 2 2 2 2 2 2 2 2 2 2 2 2 2 2 2 2 2 2 2	SANDWICH ISLES COMMUNICATIONS, INC. GTE HAWAIIAN TEL. CO. INC. TELHAWAII, INC.  IDAHO ALBION TEL. CO. INC. CAMBRIDGE TEL. CO.,INCID CUSTER TEL. COOPERATIVE INC. FILER MUTUAL TELEPHONE COMPANY - ID FREMONT TELCOM CO. CENTURYTEL OF THE GEM STATE - ID CENTURY TELEPHONE OF IDAHO MIDVALE TEL. EXCH. INC. POTLATCH TELEPHONE COMPANY INC. PROJECT MUTUAL TEL. COOP. ASSN. DIRECT COMMUNICATIONS ROCKLAND, INC. RURAL TELEPHONE COMPANY - ID TROY TELEPHONE COMPANY	980,481 3,367 2,798 4,014 8,491 0 3,726 6,575 1,213 3,230 10,929 1,407 1,350 2,921	0 479,558 0 1,033,501 4,707 3,085 3,566 9,064 320 4,025 5,824 1,623 3,558 12,592 1,598 1,261 3,225	950,142 13,130 5,768 3,994 6,619 9,533 5,079 5,777 2,780 5,802 12,573 2,532 1,233 2,741	23 568,971 4 838,921 12,984 6,738 4,093 1,812 7,193 4,556 6,351 2,899 6,475 12,146 1,887 1,474 3,024
623021 623100 623205 TOTAL 472213 472215 472218 472220 472222 472223 472225 472226 472230 472231 472231 472232 472233 472234 472234	1 2 2 2 2 2 2 2 2 2 2 2 2 2 2 2 2 2 2 2	SANDWICH ISLES COMMUNICATIONS, INC. GTE HAWAIIAN TEL. CO. INC. TELHAWAII, INC.  IDAHO  ALBION TEL. CO. INC. CAMBRIDGE TEL. CO., INCID CUSTER TEL. COOPERATIVE INC. FILER MUTUAL TELEPHONE COMPANY - ID FREMONT TELCOM CO. CENTURYTEL OF THE GEM STATE - ID CENTURY TELEPHONE OF IDAHO MIDVALE TEL. EXCH. INC. POTLATCH TELEPHONE COMPANY INC. PROJECT MUTUAL TEL. COOP. ASSN. DIRECT COMMUNICATIONS ROCKLAND, INC. RURAL TELEPHONE COMPANY - ID TROY TELEPHONE COMPANY SILVER STAR TEL. CO. INCID	980,481 3,367 2,798 4,014 8,491 0 3,726 6,575 1,213 3,230 10,929 1,407 1,350 2,921 1,123	0 479,558 0 1,033,501 4,707 3,085 3,566 9,064 320 4,025 5,824 1,623 3,558 12,592 1,598 1,261 3,225 1,142	0 543,572 0 950,142 13,130 5,768 3,994 6,619 9,533 5,079 5,777 2,780 5,802 12,573 2,532 1,233 2,741 4,358	23 568,971 4 838,921 12,984 6,738 4,093 1,812 7,193 4,556 6,351 2,899 6,475 12,146 1,887 1,474 3,024 5,781
623021 623100 623205 TOTAL 472213 472215 472218 472220 472222 472223 472223 472226 472230 472231 472232 472232 472232 472232 472232 472232 472232 472232 472233 472234 472295 472216	2 2 2 2 2 2 2 2 2 2 2 2 2 2 2 2 2 2 2	SANDWICH ISLES COMMUNICATIONS, INC. GTE HAWAIIAN TEL. CO. INC. TELHAWAII, INC.  IDAHO  ALBION TEL. CO. INC. CAMBRIDGE TEL. CO., INCID CUSTER TEL. COOPERATIVE INC. FILER MUTUAL TELEPHONE COMPANY - ID FREMONT TELCOM CO. CENTURYTEL OF THE GEM STATE - ID CENTURY TELEPHONE OF IDAHO MIDVALE TEL. EXCH. INC. POTLATCH TELEPHONE COMPANY INC. PROJECT MUTUAL TEL. COOP. ASSN. DIRECT COMMUNICATIONS ROCKLAND, INC. RURAL TELEPHONE COMPANY - ID TROY TELEPHONE COMPANY SILVER STAR TEL. CO. INCID GTE NORTHWEST INC IDAHO	980,481 3,367 2,798 4,014 8,491 0 3,726 6,575 1,213 3,230 10,929 1,407 1,350 2,921 1,123 133,227	0 479,558 0 1,033,501 4,707 3,085 3,566 9,064 320 4,025 5,824 1,623 3,558 12,592 1,598 1,261 3,225 1,142 169,500	950,142 13,130 5,768 3,994 6,619 9,533 5,079 5,777 2,780 5,802 12,573 2,532 1,233 2,741 4,358 199,600	23 568,971 4 838,921 12,984 6,738 4,093 1,812 7,193 4,556 6,351 2,899 6,475 12,146 1,887 1,474 3,024 5,781 210,629
623021 623100 623205 TOTAL 472213 472215 472218 472220 472222 472223 472225 472226 472230 472231 472231 472232 472233 472234 472234	1 2 2 2 2 2 2 2 2 2 2 2 2 2 2 2 2 2 2 2	SANDWICH ISLES COMMUNICATIONS, INC. GTE HAWAIIAN TEL. CO. INC. TELHAWAII, INC.  IDAHO  ALBION TEL. CO. INC. CAMBRIDGE TEL. CO., INCID CUSTER TEL. COOPERATIVE INC. FILER MUTUAL TELEPHONE COMPANY - ID FREMONT TELCOM CO. CENTURYTEL OF THE GEM STATE - ID CENTURY TELEPHONE OF IDAHO MIDVALE TEL. EXCH. INC. POTLATCH TELEPHONE COMPANY INC. PROJECT MUTUAL TEL. COOP. ASSN. DIRECT COMMUNICATIONS ROCKLAND, INC. RURAL TELEPHONE COMPANY - ID TROY TELEPHONE COMPANY SILVER STAR TEL. CO. INCID	980,481 3,367 2,798 4,014 8,491 0 3,726 6,575 1,213 3,230 10,929 1,407 1,350 2,921 1,123	0 479,558 0 1,033,501 4,707 3,085 3,566 9,064 320 4,025 5,824 1,623 3,558 12,592 1,598 1,261 3,225 1,142	0 543,572 0 950,142 13,130 5,768 3,994 6,619 9,533 5,079 5,777 2,780 5,802 12,573 2,532 1,233 2,741 4,358	23 568,971 4 838,921 12,984 6,738 4,093 1,812 7,193 4,556 6,351 2,899 6,475 12,146 1,887 1,474 3,024 5,781
623021 623100 623205 TOTAL 472213 472215 472218 472220 472222 472223 472225 472226 472230 472231 472232 472233 472234 472234 472295 472416 472423 472423 472423 472423 472423	1 2 2 2 2 2 2 2 2 2 2 2 2 2 2 2 2 2 2 2	SANDWICH ISLES COMMUNICATIONS, INC. GTE HAWAIIAN TEL. CO. INC. TELHAWAII, INC.  IDAHO ALBION TEL. CO. INC. CAMBRIDGE TEL. CO.,INCID CUSTER TEL. COOPERATIVE INC. FILER MUTUAL TELEPHONE COMPANY - ID FREMONT TELCOM CO. CENTURYTEL OF THE GEM STATE - ID CENTURY TELEPHONE OF IDAHO MIDVALE TEL. EXCH. INC. POTLATCH TELEPHONE COMPANY INC. PROJECT MUTUAL TEL. COOP. ASSN. DIRECT COMMUNICATIONS ROCKLAND, INC. RURAL TELEPHONE COMPANY - ID TROY TELEPHONE COMPANY SILVER STAR TEL. CO. INCID GTE NORTHWEST INC IDAHO INLAND TELEPHONE COMPANY - ID CTIZENS TELECOMMUNICATIONS COMPANY OF IDAHO MOUNTAIN BELL-IDAHO	980,481 3,367 2,798 4,014 8,491 0 3,726 6,575 1,213 3,230 10,929 1,407 1,350 2,921 1,123 133,227 873 49,802 683,363	0 479,558 0 1,033,501 4,707 3,085 3,566 9,064 320 4,025 5,824 1,623 3,558 12,592 1,598 1,261 3,225 1,142 169,500 1,075 31,770 711,354	950,142 13,130 5,768 3,994 6,619 9,533 5,079 5,777 2,780 5,802 12,573 2,532 1,233 2,741 4,358 199,600 975 43,000 561,863	23 568,971 4 838,921 12,984 6,738 4,093 1,812 7,193 4,556 6,351 2,899 6,475 12,146 1,887 1,474 3,024 5,781 210,629 855 46,968 436,778
623021 623100 623205 TOTAL 472213 472215 472218 472220 472222 472223 472225 472226 472230 472231 472232 472233 472234 47224 47224 47243 472424 4724 47	1 2 2 2 2 2 2 2 2 2 2 2 2 2 2 2 2 2 2 2	SANDWICH ISLES COMMUNICATIONS, INC. GTE HAWAIIAN TEL. CO. INC. TELHAWAII, INC.  IDAHO  ALBION TEL. CO. INC. CAMBRIDGE TEL. CO., INCID CUSTER TEL. COOPERATIVE INC. FILER MUTUAL TELEPHONE COMPANY - ID FREMONT TELCOM CO. CENTURYTEL OF THE GEM STATE - ID CENTURY TELEPHONE OF IDAHO MIDVALE TEL. EXCH. INC. POTLATCH TELEPHONE COMPANY INC. PROJECT MUTUAL TEL. COOP. ASSN. DIRECT COMMUNICATIONS ROCKLAND, INC. RURAL TELEPHONE COMPANY - ID TROY TELEPHONE COMPANY SILVER STAR TEL. CO. INCID GTE NORTHWEST INC IDAHO INLAND TELEPHONE COMPANY - ID CITIZENS TELECOMMUNICATIONS COMPANY OF IDAHO	980,481 3,367 2,798 4,014 8,491 0 3,726 6,575 1,213 3,230 10,929 1,407 1,350 2,921 1,123 133,227 873 49,802	0 479,558 0 1,033,501 4,707 3,085 3,566 9,064 320 4,025 5,824 1,623 3,558 12,592 1,598 1,261 3,225 1,142 169,500 1,075 31,770	950,142 13,130 5,768 3,994 6,619 9,533 5,079 5,777 2,780 5,802 12,573 2,532 1,233 2,741 4,358 199,600 975 43,000	23 568,971 4 838,921 12,984 6,738 4,093 1,812 7,193 4,556 6,351 2,899 6,475 12,146 1,887 1,474 3,024 5,781 210,629 855 46,968
623021 623100 623205 TOTAL 472213 472215 472218 472220 472222 472223 472225 472226 472230 472231 472232 472233 472234 472234 472295 472416 472423 472423 472423 472423 472423	1 2 2 2 2 2 2 2 2 2 2 2 2 2 2 2 2 2 2 2	SANDWICH ISLES COMMUNICATIONS, INC. GTE HAWAIIAN TEL. CO. INC. TELHAWAII, INC.  IDAHO ALBION TEL. CO. INC. CAMBRIDGE TEL. CO.,INCID CUSTER TEL. COOPERATIVE INC. FILER MUTUAL TELEPHONE COMPANY - ID FREMONT TELCOM CO. CENTURYTEL OF THE GEM STATE - ID CENTURY TELEPHONE OF IDAHO MIDVALE TEL. EXCH. INC. POTLATCH TELEPHONE COMPANY INC. PROJECT MUTUAL TEL. COOP. ASSN. DIRECT COMMUNICATIONS ROCKLAND, INC. RURAL TELEPHONE COMPANY - ID TROY TELEPHONE COMPANY SILVER STAR TEL. CO. INCID GTE NORTHWEST INC IDAHO INLAND TELEPHONE COMPANY - ID CTIZENS TELECOMMUNICATIONS COMPANY OF IDAHO MOUNTAIN BELL-IDAHO	980,481 3,367 2,798 4,014 8,491 0 3,726 6,575 1,213 3,230 10,929 1,407 1,350 2,921 1,123 133,227 873 49,802 683,363	0 479,558 0 1,033,501 4,707 3,085 3,566 9,064 320 4,025 5,824 1,623 3,558 12,592 1,598 1,261 3,225 1,142 169,500 1,075 31,770 711,354	950,142 13,130 5,768 3,994 6,619 9,533 5,079 5,777 2,780 5,802 12,573 2,532 1,233 2,741 4,358 199,600 975 43,000 561,863	23 568,971 4 838,921 12,984 6,738 4,093 1,812 7,193 4,556 6,351 2,899 6,475 12,146 1,887 1,474 3,024 5,781 210,629 855 46,968 436,778
623021 623100 623205 TOTAL 472213 472215 472218 472220 472222 472223 472225 472226 472230 472231 472232 472233 472234 472234 472295 472416 472423 472423 472423 472423 472423	1 2 2 2 2 2 2 2 2 2 2 2 2 2 2 2 2 2 2 2	SANDWICH ISLES COMMUNICATIONS, INC. GTE HAWAIIAN TEL. CO. INC. TELHAWAII, INC.  IDAHO ALBION TEL. CO. INC. CAMBRIDGE TEL. CO.,INCID CUSTER TEL. COOPERATIVE INC. FILER MUTUAL TELEPHONE COMPANY - ID FREMONT TELCOM CO. CENTURYTEL OF THE GEM STATE - ID CENTURY TELEPHONE OF IDAHO MIDVALE TEL. EXCH. INC. POTLATCH TELEPHONE COMPANY INC. PROJECT MUTUAL TEL. COOP. ASSN. DIRECT COMMUNICATIONS ROCKLAND, INC. RURAL TELEPHONE COMPANY - ID TROY TELEPHONE COMPANY SILVER STAR TEL. CO. INCID GTE NORTHWEST INC IDAHO INLAND TELEPHONE COMPANY - ID CTIZENS TELECOMMUNICATIONS COMPANY OF IDAHO MOUNTAIN BELL-IDAHO	980,481 3,367 2,798 4,014 8,491 0 3,726 6,575 1,213 3,230 10,929 1,407 1,350 2,921 1,123 133,227 873 49,802 683,363	0 479,558 0 1,033,501 4,707 3,085 3,566 9,064 320 4,025 5,824 1,623 3,558 12,592 1,598 1,261 3,225 1,142 169,500 1,075 31,770 711,354 64,212	950,142 13,130 5,768 3,994 6,619 9,533 5,079 5,777 2,780 5,802 12,573 2,532 1,233 2,741 4,358 199,600 975 43,000 561,863	23 568,971 4 838,921 12,984 6,738 4,093 1,812 7,193 4,556 6,351 2,899 6,475 12,146 1,887 1,474 3,024 5,781 210,629 855 46,968 436,778
623021 623100 623205 TOTAL 472213 472215 472218 472220 472222 472223 472225 472226 472230 472231 472232 472233 472234 472234 472234 472234 472234 472235 472131 472234 472235 472131 472236 472231 472433 472433 472433 472433 472433 472431 472433 472431 472431 472431 47243 475103 475103 475103 475103 475103 475103 475103 475103	1 2 2 2 2 2 2 2 2 2 2 2 2 2 2 2 2 2 2 2	SANDWICH ISLES COMMUNICATIONS, INC. GTE HAWAIIAN TEL. CO. INC. TELHAWAII, INC.  IDAHO ALBION TEL. CO. INC. CAMBRIDGE TEL. CO.,INCID CUSTER TEL. COOPERATIVE INC. FILER MUTUAL TELEPHONE COMPANY - ID FREMONT TELCOM CO. CENTURYTEL OF THE GEM STATE - ID CENTURY TELEPHONE OF IDAHO MIDVALE TEL. EXCH. INC. POTLATCH TELEPHONE COMPANY INC. PROJECT MUTUAL TEL. COOP. ASSN. DIRECT COMMUNICATIONS ROCKLAND, INC. RURAL TELEPHONE COMPANY - ID TROY TELEPHONE COMPANY SILVER STAR TEL. CO. INCID GTE NORTHWEST INC IDAHO INLAND TELEPHONE COMPANY - ID CITIZENS TELECOMMUNICATIONS COMPANY OF IDAHO MOUNTAIN BELL-IDAHO PACIFIC NORTHWEST BELL-IDAHO	980,481 3,367 2,798 4,014 8,491 0 3,726 6,575 1,213 3,230 10,929 1,407 1,350 2,921 1,123 133,227 873 49,802 683,363 62,071	0 479,558 0 1,033,501 4,707 3,085 3,566 9,064 320 4,025 5,824 1,623 3,558 12,592 1,598 1,261 3,225 1,142 169,500 1,075 31,770 711,354 64,212	950,142 13,130 5,768 3,994 6,619 9,533 5,079 5,777 2,780 5,802 12,573 2,532 1,233 2,741 4,358 199,600 975 43,000 561,863 62,785	23 568,971 4 838,921 12,984 6,738 4,093 1,812 7,193 4,556 6,351 2,899 6,475 12,146 1,887 1,474 3,024 5,781 210,629 855 46,968 436,778 66,276
623021 623100 623205 TOTAL 472213 472215 472218 472220 472222 472223 472225 472226 472230 472231 472232 472233 472234 472234 472295 472416 472423 472423 472426 472423 47254 47265 47267 47268	2 2 2 2 2 2 2 2 2 2 2 2 2 2 2 2 2 2 2	SANDWICH ISLES COMMUNICATIONS, INC. GTE HAWAIIAN TEL. CO. INC. TELHAWAII, INC.  IDAHO ALBION TEL. CO. INC. CAMBRIDGE TEL. CO.,INCID CUSTER TEL. COOPERATIVE INC. FILER MUTUAL TELEPHONE COMPANY - ID FREMONT TELCOM CO. CENTURYTEL OF THE GEM STATE - ID CENTURY TELEPHONE OF IDAHO MIDVALE TEL. EXCH. INC. POTLATCH TELEPHONE COMPANY INC. PROJECT MUTUAL TEL. COOP. ASSN. DIRECT COMMUNICATIONS ROCKLAND, INC. RURAL TELEPHONE COMPANY - ID TROY TELEPHONE COMPANY SILVER STAR TEL. CO. INCID GTE NORTHWEST INC IDAHO INLAND TELEPHONE COMPANY - ID CITIZENS TELECOMMUNICATIONS COMPANY OF IDAHO MOUNTAIN BELL-IDAHO PACIFIC NORTHWEST BELL-IDAHO  ILLINOIS ALHAMBRA-GRANTFORK TEL. CO.	980,481 3,367 2,798 4,014 8,491 0 3,726 6,575 1,213 3,230 10,929 1,407 1,350 2,921 1,123 133,227 873 49,802 683,363 62,071 9,674,200 7,471	1,033,501 4,707 3,085 3,566 9,064 320 4,025 5,824 1,623 3,558 12,592 1,598 1,261 3,225 1,142 169,500 1,075 31,770 711,354 64,212	950,142 13,130 5,768 3,994 6,619 9,533 5,079 5,777 2,780 5,802 12,573 2,532 1,233 2,741 4,358 199,600 975 43,000 561,863 62,785	23 568,971 4 838,921 12,984 6,738 4,093 1,812 7,193 4,556 6,351 2,899 6,475 12,146 1,887 1,474 3,024 5,781 210,629 855 46,968 436,778 66,276
623021 623100 623205 TOTAL 472213 472215 472218 472220 472222 472223 472225 472226 472230 472231 472232 472233 472234 472233 472234 472295 472416 472423 472416 472423 4725416 472423 47255 472616 472423 472616 472423 472616 472423 472616 472423 472416 472423 472416 472423 472416 472423 472416 472423 47242 47242 47242 47242 47242 47242 47242 47242 47242 47242 47242 47242 47242 47242 4724 4	2 2 2 2 2 2 2 2 2 2 2 2 2 2 2 2 2 2 2	SANDWICH ISLES COMMUNICATIONS, INC. GTE HAWAIIAN TEL. CO. INC. TELHAWAII, INC.  IDAHO  ALBION TEL. CO. INC. CAMBRIDGE TEL. CO.,INCID CUSTER TEL. COOPERATIVE INC. FILER MUTUAL TELEPHONE COMPANY - ID FREMONT TELCOM CO. CENTURYTEL OF THE GEM STATE - ID CENTURY TELEPHONE OF IDAHO MIDVALE TEL. EXCH. INC. POTLATCH TELEPHONE COMPANY INC. PROJECT MUTUAL TEL. COOP. ASSN. DIRECT COMMUNICATIONS ROCKLAND, INC. RURAL TELEPHONE COMPANY - ID TROY TELEPHONE COMPANY - ID GTE NORTHWEST INC IDAHO INLAND TELEPHONE COMPANY - ID CITIZENS TELECOMMUNICATIONS COMPANY OF IDAHO MOUNTAIN BELL-IDAHO PACIFIC NORTHWEST BELL-IDAHO  ILLINOIS ALHAMBRA-GRANTFORK TEL. CO. CASS COUNTY TEL. CO.	980,481 3,367 2,798 4,014 8,491 0 3,726 6,575 1,213 3,230 10,929 1,407 1,350 2,921 1,123 133,227 873 49,802 683,363 62,071	0 479,558 0 1,033,501 4,707 3,085 3,566 9,064 320 4,025 5,824 1,623 3,558 12,592 1,598 1,261 3,225 1,142 169,500 1,075 31,770 711,354 64,212	950,142 13,130 5,768 3,994 6,619 9,533 5,079 5,777 2,780 5,802 12,573 2,532 12,573 2,532 1,233 2,741 4,358 199,600 975 43,000 561,863 62,785  13,357,763 7,356 13,644	23 568,971 4 838,921 12,984 6,738 4,093 1,812 7,193 4,556 6,351 2,899 6,475 12,146 1,887 1,474 3,024 5,781 210,629 855 46,968 436,778 66,276
623021 623100 623205 TOTAL 472213 472215 472218 472220 472222 472223 472225 472226 472230 472231 472232 472232 472233 472234 472234 472295 472416 472423 475103 475162	2 2 2 2 2 2 2 2 2 2 2 2 2 2 2 2 2 2 2	SANDWICH ISLES COMMUNICATIONS, INC. GTE HAWAIIAN TEL. CO. INC. TELHAWAII, INC.  IDAHO  ALBION TEL. CO. INC. CAMBRIDGE TEL. CO., INCID CUSTER TEL. COOPERATIVE INC. FILER MUTUAL TELEPHONE COMPANY - ID FREMONT TELCOM CO. CENTURYTEL OF THE GEM STATE - ID CENTURY TELEPHONE OF IDAHO MIDVALE TEL. EXCH. INC. POTLATCH TELEPHONE COMPANY INC. PROJECT MUTUAL TEL. COOP. ASSN. DIRECT COMMUNICATIONS ROCKLAND, INC. RURAL TELEPHONE COMPANY - ID TROY TELEPHONE COMPANY SILVER STAR TEL. CO. INCID GTE NORTHWEST INC IDAHO INLAND TELEPHONE COMPANY - ID CITIZENS TELECOMMUNICATIONS COMPANY OF IDAHO MOUNTAIN BELL-IDAHO PACIFIC NORTHWEST BELL-IDAHO  ILLINOIS ALHAMBRA-GRANTFORK TEL. CO. CASS COUNTY TEL. CO. CENTRAL TEL. CO. OF IL	980,481 3,367 2,798 4,014 8,491 0 3,726 6,575 1,213 3,230 10,929 1,407 1,350 2,921 1,123 133,227 873 49,802 683,363 62,071 9,674,200 7,471 13,012 365,899	1,033,501 4,707 3,085 3,566 9,064 320 4,025 5,824 1,623 3,558 12,592 1,598 1,261 3,225 1,142 169,500 1,075 31,770 711,354 64,212 11,107,036 7,301 13,533 322,700	950,142 13,130 5,768 3,994 6,619 9,533 5,079 5,777 2,780 5,802 12,573 2,532 1,233 2,741 4,358 199,600 975 43,000 561,863 62,785  13,357,763 7,356 13,644 75,384	23 568,971 4 838,921 12,984 6,738 4,093 1,812 7,193 4,556 6,351 2,899 6,475 12,146 1,887 1,474 3,024 5,781 210,629 855 46,968 436,778 66,276
623021 623100 623205 TOTAL 472213 472215 472218 472220 472222 472223 472225 472226 472230 472231 472232 472233 472234 472233 472234 472295 472416 472423 472416 472423 4725416 472423 47255 472616 472423 472616 472423 472616 472423 472616 472423 472416 472423 472416 472423 472416 472423 472416 472423 47242 47242 47242 47242 47242 47242 47242 47242 47242 47242 47242 47242 47242 47242 4724 4	2 2 2 2 2 2 2 2 2 2 2 2 2 2 2 2 2 2 2	SANDWICH ISLES COMMUNICATIONS, INC. GTE HAWAIIAN TEL. CO. INC. TELHAWAII, INC.  IDAHO  ALBION TEL. CO. INC. CAMBRIDGE TEL. CO.,INCID CUSTER TEL. COOPERATIVE INC. FILER MUTUAL TELEPHONE COMPANY - ID FREMONT TELCOM CO. CENTURYTEL OF THE GEM STATE - ID CENTURY TELEPHONE OF IDAHO MIDVALE TEL. EXCH. INC. POTLATCH TELEPHONE COMPANY INC. PROJECT MUTUAL TEL. COOP. ASSN. DIRECT COMMUNICATIONS ROCKLAND, INC. RURAL TELEPHONE COMPANY - ID TROY TELEPHONE COMPANY - ID GTE NORTHWEST INC IDAHO INLAND TELEPHONE COMPANY - ID CITIZENS TELECOMMUNICATIONS COMPANY OF IDAHO MOUNTAIN BELL-IDAHO PACIFIC NORTHWEST BELL-IDAHO  ILLINOIS ALHAMBRA-GRANTFORK TEL. CO. CASS COUNTY TEL. CO.	980,481 3,367 2,798 4,014 8,491 0 3,726 6,575 1,213 3,230 10,929 1,407 1,350 2,921 1,123 133,227 873 49,802 683,363 62,071	0 479,558 0 1,033,501 4,707 3,085 3,566 9,064 320 4,025 5,824 1,623 3,558 12,592 1,598 1,261 3,225 1,142 169,500 1,075 31,770 711,354 64,212	950,142 13,130 5,768 3,994 6,619 9,533 5,079 5,777 2,780 5,802 12,573 2,532 12,573 2,532 1,233 2,741 4,358 199,600 975 43,000 561,863 62,785  13,357,763 7,356 13,644	23 568,971 4 838,921 12,984 6,738 4,093 1,812 7,193 4,556 6,351 2,899 6,475 12,146 1,887 1,474 3,024 5,781 210,629 855 46,968 436,778 66,276
623021 623100 623205 TOTAL 472213 472215 472218 472220 472222 472223 472225 472226 472230 472231 472232 472233 472234 472295 472416 472423 472423 472423 472426 472423 47242 47242 47242 47242 47242 47242 47242 47242 47242 47242 47242 47242 47242 47242 4724 4	1 2 2 2 2 2 2 2 2 2 2 2 2 2 2 2 2 2 2 2	SANDWICH ISLES COMMUNICATIONS, INC. GTE HAWAIIAN TEL. CO. INC. TELHAWAII, INC.  IDAHO  ALBION TEL. CO. INC. CAMBRIDGE TEL. CO.,INCID CUSTER TEL. COOPERATIVE INC. FILER MUTUAL TELEPHONE COMPANY - ID FREMONT TELCOM CO. CENTURYTEL OF THE GEM STATE - ID CENTURY TELEPHONE OF IDAHO MIDVALE TEL. EXCH. INC. POTLATCH TELEPHONE COMPANY INC. PROJECT MUTUAL TEL. COOP. ASSN. DIRECT COMMUNICATIONS ROCKLAND, INC. RURAL TELEPHONE COMPANY - ID TROY TELEPHONE COMPANY SILVER STAR TEL. CO. INCID GTE NORTHWEST INC IDAHO INLAND TELEPHONE COMPANY - ID CITIZENS TELECOMMUNICATIONS COMPANY OF IDAHO MOUNTAIN BELL-IDAHO PACIFIC NORTHWEST BELL-IDAHO  ILLINOIS  ALHAMBRA-GRANTFORK TEL. CO. CASS COUNTY TEL. CO. CENTRAL TEL. CO. OF IL EGYPTIAN TEL. COOP. ASSN. EL PASO TEL. CO. C-R TEL. CO.	980,481 3,367 2,798 4,014 8,491 0 3,726 6,575 1,213 3,230 10,929 1,407 1,350 2,921 1,123 133,227 873 49,802 683,363 62,071 9,674,200 7,471 13,012 365,899 15,379 9,528 4,849	1,033,501 4,707 3,085 3,566 9,064 320 4,025 5,824 1,623 3,558 12,592 1,598 1,261 3,225 1,142 169,500 1,075 31,770 711,354 64,212 11,107,036 7,301 13,533 322,700 16,388 10,086 4,926	950,142 13,130 5,768 3,994 6,619 9,533 5,079 5,777 2,780 5,802 12,573 2,532 1,233 2,741 4,358 199,600 975 43,000 561,863 62,785  13,357,763 7,356 13,644 75,384 19,908 10,868 4,926	23 568,971 4 838,921 12,984 6,738 4,093 1,812 7,193 4,556 6,351 2,899 6,475 12,146 1,887 1,474 3,024 5,781 210,629 855 46,968 436,778 66,276 14,521,952 7,558 14,274 0 19,908 10,223 4,926
623021 623100 623205 TOTAL 472213 472215 472218 472220 472222 472223 472225 472226 472230 472231 472232 472233 472234 472233 472234 472295 472416 472423 474427 475103 475162	1 2 2 2 2 2 2 2 2 2 2 2 2 2 2 2 2 2 2 2	SANDWICH ISLES COMMUNICATIONS, INC. GTE HAWAIIAN TEL. CO. INC. TELHAWAII, INC.  IDAHO  ALBION TEL. CO. INC. CAMBRIDGE TEL. CO.,INCID CUSTER TEL. COOPERATIVE INC. FILER MUTUAL TELEPHONE COMPANY - ID FREMONT TELCOM CO. CENTURYTEL OF THE GEM STATE - ID CENTURY TELEPHONE OF IDAHO MIDVALE TEL. EXCH. INC. POTLATCH TELEPHONE COMPANY INC. POTLATCH TELEPHONE COMPANY INC. PROJECT MUTUAL TEL. COOP. ASSN. DIRECT COMMUNICATIONS ROCKLAND, INC. RURAL TELEPHONE COMPANY - ID TROY TELEPHONE COMPANY SILVER STAR TEL. CO. INCID GTE NORTHWEST INC IDAHO INLAND TELEPHONE COMPANY - ID CITIZENS TELECOMMUNICATIONS COMPANY OF IDAHO MOUNTAIN BELL-IDAHO PACIFIC NORTHWEST BELL-IDAHO  ILLINOIS  ALHAMBRA-GRANTFORK TEL. CO. CASS COUNTY TEL. CO. CENTRAL TEL. CO. OF IL EGYPTIAN TEL. COOP. ASSN. EL PASO TEL. CO. C-R TEL. CO. FRONTIER COMM. OF LAKESIDE, INC.	980,481 3,367 2,798 4,014 8,491 0 3,726 6,575 1,213 3,230 10,929 1,407 1,350 2,921 1,123 133,227 873 49,802 683,363 62,071 9,674,200 7,471 13,012 365,899 15,379 9,528 4,849 3,077	1,033,501 4,707 3,085 3,566 9,064 320 4,025 5,824 1,623 3,558 12,592 1,598 1,261 3,225 1,142 169,500 1,075 31,770 711,354 64,212 11,107,036 7,301 13,533 322,700 16,388 10,086 4,926 3,135	950,142 13,130 5,768 3,994 6,619 9,533 5,079 5,777 2,780 5,802 12,573 2,532 1,233 2,741 4,358 199,600 975 43,000 561,863 62,785  13,357,763 7,356 13,644 75,384 19,908 10,868 4,926 3,534	23 568,971 4 838,921 12,984 6,738 4,093 1,812 7,193 4,556 6,351 2,899 6,475 12,146 1,887 1,474 3,024 5,781 210,629 855 46,968 436,778 66,276 14,521,952 7,558 14,274 0 19,908 10,223 4,926 3,804
623021 623100 623205 TOTAL 472213 472215 472218 472220 472222 472222 472223 472225 472230 472231 472232 472233 472234 472233 472234 472234 472235 47210 472	1 2 2 2 2 2 2 2 2 2 2 2 2 2 2 2 2 2 2 2	SANDWICH ISLES COMMUNICATIONS, INC. GTE HAWAIIAN TEL. CO. INC. TELHAWAII, INC.  IDAHO  ALBION TEL. CO. INC. CAMBRIDGE TEL. CO.,INCID CUSTER TEL. COOPERATIVE INC. FILER MUTUAL TELEPHONE COMPANY - ID FREMONT TELCOM CO. CENTURYTEL OF THE GEM STATE - ID CENTURY TELEPHONE OF IDAHO MIDVALE TEL. EXCH. INC. POTLATCH TELEPHONE COMPANY INC. PROJECT MUTUAL TEL. COOP. ASSN. DIRECT COMMUNICATIONS ROCKLAND, INC. RURAL TELEPHONE COMPANY - ID TROY TELEPHONE COMPANY SILVER STAR TEL. CO. INCID GTE NORTHWEST INC IDAHO INLAND TELEPHONE COMPANY - ID CITIZENS TELECOMMUNICATIONS COMPANY OF IDAHO MOUNTAIN BELL-IDAHO PACIFIC NORTHWEST BELL-IDAHO  ILLINOIS  ALHAMBRA-GRANTFORK TEL. CO. CENTRAL TEL. CO. OF IL EGYPTIAN TEL. CO. OF IL EGYPTIAN TEL. CO. CFR TEL. CO. CR TEL. CO. FRONTIER COMM. OF LAKESIDE, INC. FLAT ROCK MUTUAL TELEPHONE COMPANY	980,481 3,367 2,798 4,014 8,491 0 3,726 6,575 1,213 3,230 10,929 1,407 1,350 2,921 1,123 133,227 873 49,802 683,363 62,071 9,674,200 7,471 13,012 365,899 15,379 9,528 4,849 3,077 2,768	1,033,501 4,707 3,085 3,566 9,064 320 4,025 5,824 1,623 3,558 12,592 1,598 1,261 3,225 1,142 169,500 1,075 31,770 711,354 64,212 11,107,036 7,301 13,533 322,700 16,388 10,086 4,926 3,135 2,807	950,142 13,130 5,768 3,994 6,619 9,533 5,079 5,777 2,780 5,802 12,573 2,532 1,233 2,741 4,358 199,600 975 43,000 561,863 62,785  13,357,763 7,356 13,644 75,384 19,908 10,868 4,926 3,534 3,005	23 568,971 4 838,921 12,984 6,738 4,093 1,812 7,193 4,556 6,351 2,899 6,475 12,146 1,887 1,474 3,024 5,781 210,629 855 46,968 436,778 66,276 14,521,952 7,558 14,274 0 19,908 10,223 4,926 3,804 2,867
623021 623100 623205 TOTAL 472213 472215 472218 472220 472222 472223 472225 472226 472230 472231 472232 472233 472234 472234 472234 472234 472236 472231 472236 472231 472236 472231 472236 472231 472236 472231 472236 472231 472236 472231 472236 472231 47243 47427 475103 475162 47243 47497 475103 47698 476	2 2 2 2 2 2 2 2 2 2 2 2 2 2 2 2 2 2 2	SANDWICH ISLES COMMUNICATIONS, INC. GTE HAWAIIAN TEL. CO. INC. TELHAWAII, INC.  IDAHO  ALBION TEL. CO. INC. CAMBRIDGE TEL. CO.,INCID CUSTER TEL. COOPERATIVE INC. FILER MUTUAL TELEPHONE COMPANY - ID FREMONT TELCOM CO. CENTURYTEL OF THE GEM STATE - ID CENTURY TELEPHONE OF IDAHO MIDVALE TEL. EXCH. INC. POTLATCH TELEPHONE COMPANY INC. POTLATCH TELEPHONE COMPANY INC. PROJECT MUTUAL TEL. COOP. ASSN. DIRECT COMMUNICATIONS ROCKLAND, INC. RURAL TELEPHONE COMPANY - ID TROY TELEPHONE COMPANY SILVER STAR TEL. CO. INCID GTE NORTHWEST INC IDAHO INLAND TELEPHONE COMPANY - ID CITIZENS TELECOMMUNICATIONS COMPANY OF IDAHO MOUNTAIN BELL-IDAHO PACIFIC NORTHWEST BELL-IDAHO  ILLINOIS  ALHAMBRA-GRANTFORK TEL. CO. CASS COUNTY TEL. CO. CENTRAL TEL. CO. OF IL EGYPTIAN TEL. COOP. ASSN. EL PASO TEL. CO. C-R TEL. CO. FRONTIER COMM. OF LAKESIDE, INC.	980,481 3,367 2,798 4,014 8,491 0 3,726 6,575 1,213 3,230 10,929 1,407 1,350 2,921 1,123 133,227 873 49,802 683,363 62,071 9,674,200 7,471 13,012 365,899 15,379 9,528 4,849 3,077 2,768 2,212,327	1,033,501 4,707 3,085 3,566 9,064 320 4,025 5,824 1,623 3,558 12,592 1,598 1,261 3,225 1,142 169,500 1,075 31,770 711,354 64,212 11,107,036 7,301 13,533 322,700 16,388 10,086 4,926 3,135 2,807 2,466,589	0 543,572 0 950,142 13,130 5,768 3,994 6,619 9,533 5,079 5,777 2,780 5,802 12,573 2,532 1,233 2,741 4,358 199,600 975 43,000 561,863 62,785 13,357,763 7,356 13,644 75,384 19,908 10,868 4,926 3,534 3,005 2,566,693	23 568,971 4 838,921 12,984 6,738 4,093 1,812 7,193 4,556 6,351 2,899 6,475 12,146 1,887 1,474 3,024 5,781 210,629 855 46,968 436,778 66,276 14,521,952 7,558 14,274 0 19,908 10,223 4,926 3,804 2,867 2,685,774
623021 623100 623205 TOTAL 472213 472215 472218 472220 472222 472222 472223 472225 472230 472231 472232 472233 472234 472233 472234 472234 472235 47210 472	1 2 2 2 2 2 2 2 2 2 2 2 2 2 2 2 2 2 2 2	SANDWICH ISLES COMMUNICATIONS, INC. GTE HAWAIIAN TEL. CO. INC. TELHAWAII, INC.  IDAHO  ALBION TEL. CO. INC. CAMBRIDGE TEL. CO, INCID CUSTER TEL. COOPERATIVE INC. FILER MUTUAL TELEPHONE COMPANY - ID FREMONT TELCOM CO. CENTURYTEL OF THE GEM STATE - ID CENTURY TELEPHONE OF IDAHO MIDVALE TEL. EXCH. INC. POTLATCH TELEPHONE COMPANY INC. PROJECT MUTUAL TEL. COOP. ASSN. DIRECT COMMUNICATIONS ROCKLAND, INC. RURAL TELEPHONE COMPANY - ID TROY TELEPHONE COMPANY SILVER STAR TEL. CO. INCID GTE NORTHWEST INC IDAHO INLAND TELEPHONE COMPANY - ID CITIZENS TELECOMMUNICATIONS COMPANY OF IDAHO MOUNTAIN BELL-IDAHO PACIFIC NORTHWEST BELL-IDAHO  ILLINOIS  ALHAMBRA-GRANTFORK TEL. CO. CASS COUNTY TEL. CO. CENTRAL TEL. CO. OF IL EGYPTIAN TEL. COOP. ASSN. EL PASO TEL. CO. FRONTIER COMM. OF LAKESIDE, INC. FILAT ROCK MUTUAL TELEPHONE COMPANY GTE NORTH INC ILLINOIS	980,481 3,367 2,798 4,014 8,491 0 3,726 6,575 1,213 3,230 10,929 1,407 1,350 2,921 1,123 133,227 873 49,802 683,363 62,071 9,674,200 7,471 13,012 365,899 15,379 9,528 4,849 3,077 2,768	1,033,501 4,707 3,085 3,566 9,064 320 4,025 5,824 1,623 3,558 12,592 1,598 1,261 3,225 1,142 169,500 1,075 31,770 711,354 64,212 11,107,036 7,301 13,533 322,700 16,388 10,086 4,926 3,135 2,807	950,142 13,130 5,768 3,994 6,619 9,533 5,079 5,777 2,780 5,802 12,573 2,532 1,233 2,741 4,358 199,600 975 43,000 561,863 62,785  13,357,763 7,356 13,644 75,384 19,908 10,868 4,926 3,534 3,005	23 568,971 4 838,921 12,984 6,738 4,093 1,812 7,193 4,556 6,351 2,899 6,475 12,146 1,887 1,474 3,024 5,781 210,629 855 46,968 436,778 66,276 14,521,952 7,558 14,274 0 19,908 10,223 4,926 3,804 2,867

g + G0DE	TT I DE	BY STUDY AREA (IN THOUSANDS)		1006	1005	1000
SACODE	TYPE	NAME	1995	1996	1997	1998
241025	•	CILL WATER THE CO	15.11	15 150	17.022	16.556
341025	2	SHAWNEE TEL. CO.	15,141	15,173	17,833	16,576
341026	2	HARRISONVILLE TEL. CO.	0	59,983	58,588	62,011
341032	2	HOME TEL. COST. JACOB	6,747	7,221	7,479	7,253
341036	1	CONTEL OF IL, INC. DBA GTE IL	701,381	701,493	703,098	722,166
341037	2	ILLINOIS CONS. TEL. CO.	339,067	359,080	359,080	359,080
341038	2	FRONTIER COMM. OF ILLINOIS, INC.	27,280	30,336	31,701	32,007
341043	2	LA HARPE TEL. CO.	3,541	3,523	3,414	3,272
341045	2	LEAF RIVER TEL. CO.	3,028	3,174	3,351	3,454
341048	2	MCNABB TEL. CO.	2,742	2,927	2,825	2,864
341049	2	MADISON TEL. CO.	10,070	9,982	9,670	13,565
341055	2	FRONTIER COMMMIDLAND, INC.	28,335	29,512	32,311	31,423
341057	2	GALLATIN RIVER COMMUNICATIONS L.L.C.	0	0	0	0
341058	2	MONTROSE MUTUAL TEL. CO.	7,493	8,078	8,078	8,078
341060	2	MOULTRIE INDEPENDENT TEL. CO.	3,787	3,811	4,074	4,825
341061	2	FRONTIER COMM. OF MT. PULASKI, INC.	16,094	13,283	9,142	8,996
341065	2	ODIN TEL. EXCHANGE, INC.	7,130	7,555	7,648	8,114
341066	2	ONEIDA TEL. EXCHANGE	2,434	2,445	2,445	2,595
341067	2	FRONTIER COMM. OF ORION, INC.	4,699	5,221	4,952	5,124
341073	2	FRONTIER COMMPRAIRIE, INC.	4,229	4,669	4,836	4,942
341079	2	FRONTIER COMMSCHUYLER, INC.	10,688	10,503	10,248	10,282
341088	2	WABASH TEL. COOP., INC.	22,003	22,619	22,619	22,619
341091	2	WOODHULL COMMUNITY TEL. CO.	3,303	3,413	3,306	3,306
341093	2	YATES CITY TEL. CO.	0	3,015	2,936	3,047
343035	2	GTE SOUTH INC ILLINOIS	143,011	132,431	139,251	225
345070	1	ILLINOIS BELL TEL CO	5,665,939	6,808,236	9,191,434	10,424,753
313070	•	IEEE VOID BEEE TEE CO	3,003,737	0,000,250	),1)1,151	10,121,733
TOTAL		INDIANA	6,065,115	6,531,043	6,833,263	7,221,156
320742	2	BLOOMINGDALE HOME TEL. CO. INC.	1,470	1,661	1,867	1,779
320747				,	,	,
	2	CENTRAL INDIANA TEL. CO., INC.	7,567	8,687	9,335	9,286
320753	2	CLAY CTY RURAL TEL. COOP. INC.	45,356	53,347	55,700	77,989
320759	2	DAVIESS-MARTIN CTY RURAL TEL CORP	8,683	9,720	10,110	11,250
320772	1	GTE NORTH INC INDIANA	1,475,669	1,565,745	1,655,883	1,806,471
320776	2	COMM. CORP. OF INDIANA	30,223	33,964	39,043	41,719
320779	2	CONTEL OF INDIANA, INC.	376,224	367,167	348,816	369
320788	2	MERCHANTS & FARMERS TEL. CO.	1,996	2,177	2,359	2,710
320797	2	NEW PARIS TEL., INC.	5,507	5,719	6,368	6,572
320800	2	NORTHWESTERN INDIANA TEL. CO. INC.	47,758	49,444	50,390	39,317
320801	2	CENTURY TELEPHONE OF ODON, INC.	5,176	5,865	6,203	6,260
320819	2	SOUTHEASTERN IND. RURAL TEL. COOP INC.	15,666	16,327	17,199	17,570
320828	2	FRONTIER COMM. OF THORNTOWN, INC.	6,510	7,751	7,619	6,882
320832	1	UNITED TEL. CO. OF INDIANA, INC.	565,812	576,495	620,136	932,238
323034	1	CONTEL OF SOUTH, INC. DBA GTE SYSTEMS OF IN	19,708	20,401	23,866	24,637
325080	1	INDIANA BELL TEL CO	3,451,790	3,806,574	3,978,369	4,236,106
TOTAL		IOWA	3,008,861	3,135,189	3,315,729	3,085,811
351105	2	AYRSHIRE FMRS. MUT. TEL. CO.	1,698	2,012	2,356	2,532
351106	2	ALPINE COMMUNICATIONS, L.C.	0	0	12,919	17,524
351110	2	BERNARD TEL. CO., INC.	3,815	3,818	3,582	2,974
351127	2	CENTRAL TELEPHONE COMPANY - IOWA	152,755	153,118	156,671	159,658
351186	1	GTE NORTH INC IOWA	412,466	453,549	489,554	534,631
351207	1	CONTEL OF IA, INC., DBA GTE IA	247,521	270,805	338,560	393,578
351229	2	LOST NATION - ELWOOD TEL. CO.	2,718	3,032	3,232	2,532
351316	2	UNITED FARMERS TEL. CO.	3,046	3,070	3,399	4,007
351327	2	WEBB-DICKENS TEL. CORP.	2,471	2,522	3,004	3,611
351341	2	FRONTIER COMMSCHUYLER, INC.	3,334	4,082	4,157	4,175
351346	2	ACE TEL. ASSNIA	17,024	21,489	21,276	23,502
351790	2	CONTEL OF KANSAS DBA CONTEL SYSTEM OF IOWA	212,184	224,184	255,051	25,362
351888	2	GRAND RIVER MUT. TEL. CORPIA	20,412	25,697	34,173	48,725
355141	1	NORTHWESTERN BELL-IA	1,929,417	1,967,810	1,987,794	1,888,091
333141	1	NORTHWESTERN BELL-IA	1,929,417	1,907,610	1,967,794	1,000,091
TOTAL		77.4.370.4.0	2.072.264	2 2 4 2 17 6	2 200 272	2 522 521
TOTAL		KANSAS	3,072,364	3,242,176	3,390,372	3,533,731
411317	2	THE UTC OF IOWA DBA UTC OF EASTERN KANSAS	201,501	195,778	211,754	176,714
411746	2	BLUE VALLEY TELEPHONE COMPANY	10,872	13,017	18,094	23,411
411761	2	CUNNINGHAM TELEPHONE CO. INC.	5,839	5,945	6,006	6,979
411764	2	ELKHART TELEPHONE COMPANY INC.	2,731	2,544	2,614	2,987
411777	2	GOLDEN BELT TELEPHONE ASSN. INC.	16,507	17,072	22,379	39,475
411781	2	H & B COMMUNICATIONS INC.	4,609	5,444	5,407	5,662
411782	2	HOME TELEPHONE COMPANY INC.	11,752	10,309	11,427	11,482
411785	2	J. B. N. TELEPHONE COMPANY INC.	9,244	12,356	13,206	13,434
411788	2	KANOKLA TEL. ASSOC. INC KS	7,024	8,758	8,758	11,574
411801	2	MADISON TEL. CO. INC KS	2,486	2,628	2,774	3,051
411807	2	MOKAN DIAL, INC KS	13,112	14,184	15,932	17,377
411808	2	MOUNDRIDGE TEL. CO.	8,681	18,960	20,519	21,045
411809	2	MUTUAL TELEPHONE COMPANY	2,077	2,057	2,355	2,692
411814	2	PEOPLES MUTUAL TEL. COKS	4,295	4,689	5,549	6,157
411817	2	PIONEER TELEPHONE ASSOCIATION INC.	37,396	46,477	37,477	36,187
						,

		BY STUDY AREA (IN THOUSANDS)				
SACODE	TYPE	NAME	1995	1996	1997	1998
411818	2	CRAW-KAN TELEPHONE COOP INC- KS	45,846	47,502	53,176	63,392
411826	2	RURAL TEL. SERVICE CO.,INC.	26,830	31,021	29,555	47,146
411827	2	S & T TEL. COOP. ASSN.	7,061	7,060	11,503	11,654
411829	2	S & A TEL. CO.,INC.	4,382	4,654	5,197	5,448
411831	2	SOUTH CENTRAL TEL. ASSN. INCKS	5,532	5,513	4,935	4,998
411833	2	SOUTHERN KANSAS TEL. CO.,INC.	20,549	21,770	34,851	51,023
411835	2	SUNFLOWER TEL. CO.,INC.	12,040	13,980	26,964	19,711
411840	2	TWIN VALLEY TEL. INCKS	8,543	10,962	15,715	16,410
411841	2	UNITED TELEPHONE ASSN. INC.	20,040	21,000	27,638	22,372
411842	2	UNITED TELEPHONE CO OF KS	233,533	243,038	244,769	246,243
411847	2	WHEAT STATE TELEPHONE, INC.	12,492	12,492	12,492	14,971
	2	WILSON TELEPHONE COMPANY INC.				
411849			7,266	7,784	8,280	11,235
411852	2	ZENDA TELEPHONE COMPANY INC.	1,028	1,074	1,086	1,245
411957	2	THE UTC OF MO DBA UTC OF SE. KS	11,609	11,725	11,725	12,036
412030	2	TOTAH TELEPHONE CO. INC.	6,757	7,359	6,851	7,214
415214	1	SOUTHWESTERN BELL-KANSAS	2,310,730	2,435,026	2,511,383	2,620,406
TOTAL		KENTUCKY	2,986,634	3,246,288	3,360,887	3,401,816
260402	2	ALLTEL KENTUCKY, INC.	25,234	27,181	31,300	33,776
260407	1	GTE SOUTH INC KENTUCKY	762,589	847,774	898,039	943,124
260410	2	CONTEL KY, INC. DBA GTE KENTUCKY	165,467	204,043	255,921	289
260411	2	LESLIE COUNTY TEL. CO., INC.	19,412	20,654	23,369	27,034
265061	1	CINCINNATI BELL-KENTUCKY	171,832	148,820	145,094	233,382
265182	1	SOUTH CENTRAL BELL-KENTUCKY	1,842,100	1,997,816	2,007,164	2,164,211
203182	1	SOUTH CENTRAL BELL-RENTUCKT	1,842,100	1,997,810	2,007,104	2,104,211
TOTAL		LOUIGIANA	2 240 044	2 500 165	4.002.171	4.600.104
TOTAL		LOUISIANA GENTERALL LOUISIANA TELEPHONE GOMBANY	3,349,844	3,509,167	4,093,161	4,629,104
270423	2	CENTRAL LOUISIANA TELEPHONE COMPANY	96,596	108,276	111,968	124,599
270424	2	CENTURY TEL. OF SOUTHEAST LA, INC.	91,229	91,619	97,364	126,431
270425	2	CAMERON TEL. CO LA	58,677	63,287	63,826	40,475
270427	2	CENTURY TEL. OF CHATHAM, INC.	11,696	12,454	12,066	16,404
270429	2	EAST ASCENSION TEL. CO.	217,093	241,853	277,665	306,996
270430	2	ELIZABETH TEL. CO., INC.	14,038	16,165	19,250	16,223
270431	2	CADDOAN TELEPHONE COMPANY	41,126	44,115	49,729	54,379
270433	2	LAFOURCHE TEL. CO.	55,317	63,079	71,515	77,939
270434	2	CENTURY TEL. OF EVANGELINE, INC.	182,103	216,221	244,425	367,053
270434	2	NORTHEAST LOUISIANA TEL. CO., INC.	16,172	17,651	18,196	15,964
	2		50,662			
270436		CENTURY TEL. OF NORTH LOUISIANA, INC.		54,094	56,785	62,919
270438	2	RESERVE TEL. CO.	49,834	53,953	50,568	52,132
270439	2	CENTURY TELEPHONE OF RINGGOLD, INC.	0	0	11,137	14,408
270440	2	CENTURY TEL. CO. OF EAST LA	15,883	19,163	20,084	19,717
270441	2	STAR TEL. CO., INC.	0	41,266	39,744	48,410
270442	2	CENTURY TEL. OF SOUTHWEST LA, INC.	23,794	30,199	32,661	37,689
275183	1	SOUTH CENTRAL BELL-LA	2,425,623	2,435,771	2,916,177	3,247,368
TOTAL		MAINE	1,656,258	1,900,684	2,112,310	2,037,331
100002	2	BRYANT POND TEL. CO.	0	0	0	14,636
100003	2	LINCOLNVILLE TEL. CO.	27,261	29,828	32,202	39,685
100004	2	CHINA TEL. CO.	14,770	16,933	17,543	17,959
100007	2	ISLAND TEL. CO.	1,195	1,263	1,461	1,445
100010	2	HAMPDEN TEL. CO.	9,883	10,373	11,206	12,253
100011	2	HARTLAND & ST. ALBANS TEL. CO.	10,697	11,259	11,873	12,495
100011	2	SOMERSET TEL. CO.	27,131	27,311	37,078	42,878
100024						
	2	STANDISH TEL. CO. UNION BIVED TEL. CO.	82,532	89,302	70,462	79,613
100027	2	UNION RIVER TEL. CO.	2,158	2,664	2,644	2,860
100029	2	UNITY TEL. CO., INC.	15,745	12,150	14,236	14,510
100031	2	WARREN TEL. CO.	7,827	7,704	7,566	8,021
100034	2	WEST PENOBSCOT TEL. & TEL. CO.	8,104	8,442	8,557	8,552
		MAINE (CONT.)				
103313	2	NORTHLAND TEL. CO. OF MAINE	42,792	45,814	59,972	63,952
103315	2	MID MAINE TELECOM, INC.	13,849	14,827	19,409	18,474
105111	1	NEW ENGLAND TELMAINE	1,392,314	1,622,814	1,818,101	1,699,999
TOTAL		MARYLAND	3,986,000	4,488,168	4,978,476	5,531,352
185030	1	C & P TEL. CO. OF MD	3,986,000	4,488,168	4,978,476	5,531,352
				. , ,		. /
TOTAL		MASSACHUSETTS	12,481,245	14,121,512	16,710,095	11,368,546
110037	2	RICHMOND TEL. CO.	3,267	3,632	3,102	4,201
115112	1	NEW ENGLAND TELMA	12,477,978	14,117,880	16,706,993	11,364,345
113112	1	NEW ENGLAND TELWA	12,477,976	14,117,000	10,700,993	11,304,343
TOTAI		MICHICAN	17 520 227	10 542 461	20 922 947	24 041 705
TOTAL		MICHIGAN  GENTRUDY TELL MEDITECT, DVG	17,539,236	19,542,461	20,833,847	24,041,795
310671	2	CENTURY TEL. MIDWEST, INC.	157,883	181,194	184,020	197,816
310672	2	COMM. CORP. OF MICHIGAN	0	0	0	17,679
310677	2	ISLAND TEL. CO.	2,289	2,514	2,561	2,981
310679	2	BLOOMINGDALE TEL. CO.	11,276	12,350	14,318	15,879
310680	2	CHIPPEWA COUNTY TEL. CO.	5,814	6,740	7,982	7,133
310682	2	C, C & S TELCO, INC MICHIGAN	82,001	86,092	90,633	89,819
310683	2	CARR TEL. CO.	5,919	5,454	5,681	5,569
310063						

CACODE	TVDE		STUDI AREA (IN THOUSANDS)	1005	1006	1997	1009
SACODE	TYPE	NAME		1995	1996	1997	1998
210605	2	CHATHAMTEL CO MI		0.661	10.000	11.505	11 160
310685	2	CHATHAM TEL. COMI		9,661	10,889	11,525	11,160
310689	2	CENTURYTEL OF UPPER MICHIGAN		0	0	0	46,715
310691	2	DEERFIELD FARMERS TEL. CO.		13,017	14,420	15,634	15,983
310695	1	GTE NORTH INC MICHIGAN		2,366,791	2,624,267	2,827,775	2,999,968
310702	2	CENTURY TEL. OF MICHIGAN, INC.		244,557	269,563	286,664	315,266
310704	2	ACE TEL. CO. OF MI, INC.		37,647	40,923	43,024	45,538
310711	2	MIDWAY TEL. CO.		3,936	3,493	3,827	4,416
310713	2	HIAWATHA TEL. CO.		15,252	17,076	18,894	19,979
310714	2	OGDEN TEL. CO.		2,026	2,128	2,361	2,291
310717	2	ONTONAGON COUNTY TEL. CO.		12,965	12,258	11,672	11,850
310720	2	PENINSULA TEL. COMI		3,574	3,476	3,842	4,280
310721	2	PIGEON TEL. CO.		3,786	4,115	4,506	4,379
310726	2	SHIAWASSEE TEL. CO.		0	0	0	31,402
310728	2	SPRINGPORT TEL. CO.		2,355	2,587	2,371	3,858
310732	2	UPPER PENINSULA TEL. CO.		21,562	24,505	27,655	31,007
310734	2	WALDRON TEL. CO.		2,454	2,591	2,680	2,194
310737	2	WINN TEL. CO.		5,620	6,032	6,380	7,308
310738	2	WOLVERINE TEL. CO.		46,109	49,898	52,357	54,059
313033	1	CONTEL OF SOUTH, INC. DBA GTE SYS	TEMS OF MI	190,212	199,921	223,461	229,977
315090	1	MICHIGAN BELL TEL CO	TEMS OF WI	14,292,532	15,959,976	16,984,025	19,863,288
313070	1	MICHIGAN BEEF TEE CO		14,272,332	13,737,770	10,764,023	17,005,200
TOTAL		MINNESOTA		3,628,412	3,686,446	4,046,656	4,243,654
	2			, ,			
361140	2	CONTEL OF MINNESOTA, INC.		320,318	359,866	393,801	420,830
361186	1	GTE NORTH INC MINNESOTA		13,323	14,637	15,454	17,073
361346	2	ACE TEL. ASSNMN		50,311	54,988	59,522	65,184
361350	2	ARVIG TEL. CO.		24,372	26,551	34,055	33,526
361357	2	BLACKDUCK TEL. CO.		4,668	4,775	5,171	5,480
361367	2	CENTRAL TELEPHONE COMPANY - MN		198,059	182,426	191,236	200,014
361370	2	CLARA CITY TEL. EXCH. CO.		6,373	6,259	7,179	7,123
361374	2	ARROWHEAD COMM. CORP.		2,681	2,358	2,026	2,249
361385	2	EAST OTTER TAIL TEL. CO.		41,511	44,760	49,862	57,099
361387	2	EMILY COOP. TEL. CO.		3,232	3,588	5,830	6,034
361391	2	FELTON TEL. CO., INC.		1,960	2,184	2,316	2,582
361395	2	GARDEN VALLEY TEL. CO.		47,880	58,181	59,093	57,544
361399	2	GRANADA TEL. CO.		1,605	1,788	1,659	1,526
361410	2	JOHNSON TELEPHONE COMPANY		4,236	5,120	5,507	6,177
361414	2	LAKEDALE TELEPHONE COMPANY		52,129	57,199	68,380	61,618
361433	2	MID STATE TELEPHONE COMPANY		25,756	29,307	31,240	31,745
361442	2	NEW ULM TELECOM, INC.		32,459	37,386	39,733	37,313
361445	2	CENTURYTEL OF MINNESOTA, INC.		32,439	0	39,733	103,580
	2						
361451		PAUL BUNYAN RURAL TEL. COOP.		23,298	26,690	34,690	35,615
361453	2	PEOPLES TELEPHONE COMPANY - MN		0	0	5,725	5,536
361454	2	PINE ISLAND TELEPHONE COMPANY		7,778	9,341	8,068	7,690
361456	2	UNITED TELEPHONE CO OF MINN		290,430	314,478	346,208	395,478
361483	2	SLEEPY EYE TEL. CO.		21,245	22,849	22,790	22,498
361491	2	TWIN VALLEY-ULEN TEL CO INC.		9,288	9,953	10,473	11,316
365142	1	NORTHWESTERN BELL-MINNESOTA		2,445,497	2,411,765	2,646,640	2,648,824
TOTAL		MISSISSIPPI		1,808,834	1,973,143	1,895,431	1,955,270
280446	2	BAY SPRINGS TEL. CO., INC.		23,600	28,925	14,842	13,738
280452	2	DELTA TEL. CO., INC.		18,090	21,220	26,111	30,564
280453	2	ALLTEL MISSISSIPPI INC.		24,115	24,516	22,668	20,360
280454	2	FRANKLIN TEL. CO., INCMS		38,895	45,918	56,520	66,885
		MISSISSIPPI (CONT.)		,	<i>'</i>	**	,
280456	2	GEORGETOWN TELE. CO., INC.		1,898	2,777	3,120	1,706
280457	2	LAKESIDE TEL. CO., INC.		1,456	1,471	1,330	1,366
280458	2	CENTURY TEL. OF NORTH MISSISSIPPI	. INC.	13,675	21,593	24,228	26,657
280461	2	NOXAPATER TEL. CO.	,	3,821	4,340	4,755	5,240
280466	2	SLEDGE TEL. CO., INC.		803	793	810	793
283301	2	SOUTHEAST MISSISSIPPI TEL. CO.		10,151	11,264	11,916	15,836
285184	1	SOUTH CENTRAL BELL-MISSISSIPPI		1,672,329	1,810,326	1,729,130	1,772,125
203104	1	500 III CLIVIKAL BELL-MISSISSII II		1,072,327	1,010,520	1,727,130	1,772,123
TOTAL		MISSOURI		5,234,181	5 714 225	6 5 10 0 15	7 927 200
TOTAL 420462	2				5,714,225	6,542,845	7,837,300
420463	2	BPS TELEPHONE COMPANY		0	2,430	15,485	22,326
420472	2	CASS COUNTY TELEPHONE COMPANY		0	20,387	16,939	16,486
421186	1	GTE NORTH INC MISSOURI	- T 160	349,107	354,659	370,985	410,759
421789	2	THE KS STATE TEL CO DBA CONTEL OI	E. MO	22,876	17,482	14,349	15
421807	2	MOKAN DIAL, INC MO		1,109	1,386	1,034	891
421846	1	CONTEL SYSTEMS MO DBA GTE SYSTE	EMS OF MO	156,673	200,438	247,155	300,607
421864	2	CHARITON VALLEY TELEPHONE CO.		33,925	36,204	39,560	40,461
421865	2	CITIZENS TELEPHONE CO - MISSOURI		12,989	12,945	15,084	14,974
421866	2	OZARK TELEPHONE COMPANY		0	6,504	6,716	6,568
421882	2	FIDELITY TELEPHONE COMPANY		42,646	46,077	55,344	52,938
421885	2	ALLTEL MISSOURI INC.		166,261	174,948	186,186	198,804
421886	2	GOODMAN TEL. CO.		7,658	8,235	9,520	10,526
421888	2	GRAND RIVER MUTUAL TEL CORP - MO	)	42,229	53,080	68,684	79,090
421890	2	GREEN HILLS TELEPHONE CORP.		0	0	33,683	43,751
						,	,

		BY STUDY AREA (IN THOUSANDS)				
SACODE	TYPE	NAME	1995	1996	1997	1998
421901	2	KINGDOM TELEPHONE COMPANY	18,678	26,798	32,347	31,908
421908	2	LE-RU TELEPHONE COMPANY	3,798	4,395	5,775	7,650
421912	2	MCDONALD COUNTY TELEPHONE CO.	0	0	0	0
421914	2	MARK TWAIN RURAL TELEPHONE CO.	0	23,633	31,082	28,590
421917	2	MID-MISSOURI TELEPHONE CO.	0	0	19,525	21,065
421922	2	CONTEL OF MISSOURI, INC.	743,012	838,735	1,164,412	1,410,180
421928	2	NEW LONDON TEL. CO.	5,927	5,806	9,485	7,317
421929	2	HOLWAY TELEPHONE COMPANY	2,299	2,477	2,485	2,533
421931	2	NORTHEAST MISSOURI RURAL TEL. CO.	13,283	22,597	34,331	29,249
421934	2	ORCHARD FARM TELEPHONE COMPANY	830	812	744	788
421949	2	STEELVILLE TEL. EXCH. INC.	11,101	10,518	11,271	11,271
421951	2	STOUTLAND TELEPHONE COMPANY	8,847	9,524	12,116	13,720
421957	2	UNITED TELEPHONE CO. OF MISSOURI	582,810	619,832	619,832	1,106,432
425213	1	SOUTHWESTERN BELL-MISSOURI	3,008,121	3,214,324	3,518,715	3,968,400
TOTAL		MONTANA	1,100,538	1,127,724	1,171,131	1,140,790
482235	2	BLACKFOOT TEL. COOPERATIVE INC.	28,395	30,381	30,642	32,707
482241	2	HOT SPRINGS TEL. CO.	2,013	2,215	2,254	2,393
482242	2	INTERBEL TEL. COOPERATIVE INC.	3,106	3,221	3,331	2,691
482244	2	LINCOLN TEL. CO. INC.	2,494	2,804	2,771	2,701
482246	2	MID-RIVERS TEL. COOPERATIVE INC.	36,221	37,338	38,652	34,621
482247	2	NEMONT TELEPHONE COOP MONTANA	53,438	38,540	40,722	41,479
482248	2	NORTHERN TEL. COOP INC MT	6,429	7,067	8,049	6,351
482249	2	CENTURYTEL OF MONTANA, INC.	67,811	73,029	79,134	86,810
482250	2	PROJECT TEL. CO.	15,491	17,585	18,194	21,769
482251	2	RANGE TEL. COOP INCMT	14,043	17,012	13,497	15,521
482254	2	SOUTHERN MONTANA TEL. CO.	2,858	2,988	2,989	3,152
482255	2	3-RIVERS TEL. COOPERATIVE INC.	57,147	62,732	68,118	68,175
482257	2	TRIANGLE TEL. COOPERATIVE ASSN. INC.	34,798	37,894	34,038	32,576
483308	2	CLARK FORK TELECOMMUNICATIONS, INC.	20,905	20,168	20,834	22,732
483310	2	CENTRAL MONTANA COMMUNICATIONS, INC.	25,011	22,383	19,858	19,782
484322	2	CITIZENS TELECOMMUNICATIONS CO. OF MONTANA	13,396	7,773	10,487	8,234
485104	1	MOUNTAIN BELL-MONTANA	716,983	744,595	777,560	739,094
TOTAL		NIEDD A CV A	1,764,246	1 920 792	1.020.696	1,905,286
TOTAL 371186	1	NEBRASKA GTE NORTH INC NEBRASKA	169,006	1,830,783 179,051	1,929,686 179,489	181,489
371516	2	ARAPAHOE TELEPHONE COMPANY	3,409	3,470	7,002	10,240
371510	2	ARLINGTON TELEPHONE COMPANY	4,595	4,624	4,175	3,738
371517	2	ELSIE COMMUNICATIONS, INC.	4,393	0	1,229	1,145
371524	2	BLAIR TELEPHONE COMPANY	24,585	25,215	21,879	18,937
371524	2	THREE RIVER TELCO	4,169	4,029	4,429	5,061
371526	2	CAMBRIDGE TELEPHONE COMPANY - NE	4,069	4,048	3,990	4,101
371520	2	CLARKS TELEPHONE COMPANY	4,259	4,599	4,870	5,616
371531	2	COZAD TELEPHONE COMPANY	8,010	8,431	9,601	10,056
371534	2	CURTIS TELEPHONE COMPANY	2,886	3,053	2,959	2,904
371537	2	DALTON TEL. CO.,INC.	4,775	4,668	4,896	4,833
371540	2	DILLER TELEPHONE COMPANY	3,268	3,446	3,060	3,643
371542	2	EASTERN NEBRASKA TELEPHONE COMPANY	9,678	9,588	9,783	10,959
371553	2	GLENWOOD TELEPHONE MEMBERSHIP CORP.	8,659	8,909	9,360	9,360
		NEBRASKA (CONT.)	2,022	2,2 22	2,000	,,,,,,,,,,,,,,,,,,,,,,,,,,,,,,,,,,,,,,,
371557	2	HARTMAN TELEPHONE EXCHANGES INC.	1,153	1,165	1,238	1,299
371558	2	HEMINGFORD COOP. TELEPHONE COMPANY	1,646	1,578	2,047	2,189
371567	2	KEYSTONE-ARTHUR TELEPHONE COMPANY	2,092	1,666	1,705	1,781
371568	1	ALIANT COMMUNICATIONS CO.	595,768	627,319	687,121	674,778
371574	2	NEBRASKA CENTRAL TELEPHONE COMPANY	18,205	18,351	24,548	19,800
371577	2	GREAT PLAINS COMMUNICATIONS, INC.	92,068	93,898	102,603	126,020
371586	2	ROCK COUNTY TEL. CO.	3,174	2,939	3,145	3,708
371591	2	SOUTHEAST NEBRASKA TEL. CO.	8,709	10,359	9,860	6,301
371592	2	STANTON TEL. CO.,INC.	3,930	3,647	3,645	3,902
371595	2	UNITED TELEPHONE CO. OF THE WEST-NE	37,971	40,264	42,430	48,985
371597	2	WAUNETA TEL. CO.	2,043	2,069	2,239	2,395
372455	2	BENKELMAN TELEPHONE COMPANY INC.	2,533	2,615	3,307	3,365
375143	1	NORTHWESTERN BELL-NEBRASKA	743,588	761,781	779,077	738,680
		NAME OF THE PARTY	100.00=	121 220		200 400
TOTAL		NEVADA	608,037	656,759	765,157	889,289
552220	2	FILER MUTUAL TELEPHONE COMPANY - NV	2,796	404	392	430
552223 552223	2	CENTURYTEL OF THE GEM STATE-NV	690	912	791	885
552233	2	RURAL TELEPHONE COMPANY - NV	1,948	1,879	3,976	6,427
552284	2	BEEHIVE TELEPHONE COMPANY, INC., NV	279	293	174	10.421
552302 552348	1	CONTEL OF CALIFORNIA - NEVADA	40,421	40,421	40,421	40,421
552348 552340	1 2	CENTRAL TELEPHONE COMPANY - NEVADA CHURCHILL CO. TEL. & TEL. SYSTEM	176,110 23,005	186,013	205,898	196,065
552349 552351	2	LINCOLN COUNTY TELEPHONE SYSTEM INC.	6,089	25,957 6,127	29,212 6,757	32,023 6,903
552353	2	MOAPA VALLEY TELEPHONE COMPANY	7,337	7,534	6,757 7,710	6,815
552356 552356	2	RIO VIRGIN TELEPHONE COMPANY	7,337 8,768	7,534 8,820	10,142	8,654
553304	2	HUMBOLDT TELEPHONE COMPANY	2,099	2,329	2,489	2,441
554431	2	CITIZENS TELECOMMUNICATIONS OF NEVADA-NORTH	26,770	27,643	41,327	37,000
JJ77J1	-	OTTELL S TEELCOMMOTIONION OF THE TREATMONTH	20,770	21,043	71,341	37,000

		BY STUDY AREA (IN THOUSANDS)				
SACODE	TYPE	NAME	1995	1996	1997	1998
554432	2	CITIZENS TELECOMMUNICATIONS OF NEVADA-SOUTH	6,741	6,904	7,933	6,245
555173	1	NEVADA BELL	304,985	341,523	407,935	544,978
333173	•	NE VIIDIT DEED	501,705	311,525	107,755	311,270
TOTAL		NEW HAMPSHIRE	1,480,649	1,684,047	1,797,527	1,727,542
	2		, ,			
120038	2	BRETTON WOODS TEL. CO.	710	710	710	579
120039	2	GRANITE STATE TEL., INC.	25,712	27,417	29,360	27,711
120040	2	CHICHESTER TEL. CO.	5,208	5,648	5,895	6,032
120045	2	KEARSARGE TEL. CO.	24,808	26,463	27,313	30,458
120046	2	MERIDEN TEL. CO.	1,484	1,640	1,553	1,616
120047	2	MERRIMACK COUNTY TEL. CO.	22,636	22,681	24,650	31,378
120049	2	UNION TEL. CO.	19,050	21,935	22,632	21,124
120050	2	WILTON TEL. CO NH	7,357	9,559	8,462	8,361
123321	2	MCTA, INC.	10,891	11,920	13,425	34.953
			,			- ,
125113	1	NEW ENGLAND TELNH	1,362,794	1,556,075	1,663,528	1,565,331
mom. r		A TOWN AND A DAY	*******		******	21 211 202
TOTAL		NEW JERSEY	20,898,814	20,292,364	20,344,040	21,241,283
160135	2	WARWICK VALLEY TEL. CONJ	36,044	37,351	41,131	41,131
160138	1	UNITED TEL. CO. OF NJ, INC.	875,770	916,768	1,000,004	985,731
165120	1	NEW JERSEY BELL	19,987,000	19,338,245	19,302,905	20,214,421
TOTAL		NEW MEXICO	1,031,840	1,075,048	1,147,827	1,157,393
492066	2	DELL TELEPHONE CO-OP. INCNM	620	591	619	578
492080	1	GTE SOUTHWEST INC NEW MEXICO	59,695	63,899	109,265	95,787
		VALLEY TELEPHONE COOPERATIVE INC-NM	,	,		,
492176	2		2,820	3,401	3,207	3,664
492177	2	CONTEL OF THE WEST - NEW MEXICO	71,968	74,744	83,039	87
492259	2	BACA VALLEY TEL. CO.	1,670	1,965	2,154	1,976
492262	2	E.N.M.R. TEL COOP. INCNM	28,335	26,929	27,488	22,368
492263	2	LA JICARITA RURAL TEL. COOP. INC.	5,130	5,897	6,317	5,296
492264	2	LEACO RURAL TEL. COOPERATIVE INC.	3,938	3,801	5,387	4,894
492265	2	TULAROSA BASIN TELEPHONE COMPANY, INC.	0	2,932	7,562	7,623
492268	2	WESTERN NEW MEXICO TEL. CO., INC.	10,619	17,983	14,750	15,605
492270	2	PENASCO VALLEY TEL. COOPERATIVE INC.	8,870	9,347	8,002	7,979
492272	2	ROOSEVELT COUNTY RURAL TEL. COOP.,INC.	3,902	4,496	5,236	6,837
			,	,		
492274	2	CENTURY TELEPHONE OF SOUTHWEST, INCNM	16,701	18,589	17,292	12,598
494449	2	NAVAJO COMMUNICATIONS CO INC-NM	10,469	10,636	10,636	15,732
495105	1	MOUNTAIN BELL-NEW MEXICO	807,103	829,839	846,872	956,370
TOTAL		NEW YORK	13,416,526	15,729,295	21,212,852	20,888,752
TOTAL 150071	2	NEW YORK ARMSTRONG TEL. CONY	13,416,526 0	15,729,295 14,015	21,212,852 16,281	20,888,752 20,499
	2 2					
150071		ARMSTRONG TEL. CONY AU SABLE VALLEY TEL. CO. INC.	0 19,321	14,015 21,316	16,281 21,668	20,499 33,139
150071 150072 150073	2 2	ARMSTRONG TEL. CONY AU SABLE VALLEY TEL. CO. INC. BERKSHIRE TEL. CORP.	0 19,321 25,812	14,015 21,316 28,530	16,281 21,668 29,842	20,499 33,139 31,493
150071 150072 150073 150077	2 2 2	ARMSTRONG TEL. CONY AU SABLE VALLEY TEL. CO. INC. BERKSHIRE TEL. CORP. CHAMPLAIN TEL. CO.	0 19,321 25,812 17,482	14,015 21,316 28,530 16,686	16,281 21,668 29,842 20,387	20,499 33,139 31,493 24,603
150071 150072 150073 150077 150078	2 2 2 2	ARMSTRONG TEL. CONY AU SABLE VALLEY TEL. CO. INC. BERKSHIRE TEL. CORP. CHAMPLAIN TEL. CO. CHAUTAUQUA & ERIE TEL. CORP.	0 19,321 25,812 17,482 34,861	14,015 21,316 28,530 16,686 37,655	16,281 21,668 29,842 20,387 37,859	20,499 33,139 31,493 24,603 39,812
150071 150072 150073 150077 150078 150079	2 2 2 2 2	ARMSTRONG TEL. CONY AU SABLE VALLEY TEL. CO. INC. BERKSHIRE TEL. CORP. CHAMPLAIN TEL. CO. CHAUTAUQUA & ERIE TEL. CORP. CHAZY & WESTPORT TEL. CORP.	0 19,321 25,812 17,482 34,861 14,752	14,015 21,316 28,530 16,686 37,655 14,512	16,281 21,668 29,842 20,387 37,859 15,606	20,499 33,139 31,493 24,603 39,812 17,694
150071 150072 150073 150077 150078	2 2 2 2	ARMSTRONG TEL. CONY AU SABLE VALLEY TEL. CO. INC. BERKSHIRE TEL. CORP. CHAMPLAIN TEL. CO. CHAUTAUQUA & ERIE TEL. CORP. CHAZY & WESTPORT TEL. CORP. CITIZENS TEL. CO. OF HAMMOND, NY	0 19,321 25,812 17,482 34,861	14,015 21,316 28,530 16,686 37,655	16,281 21,668 29,842 20,387 37,859	20,499 33,139 31,493 24,603 39,812
150071 150072 150073 150077 150078 150079 150081	2 2 2 2 2 2 2	ARMSTRONG TEL. CONY AU SABLE VALLEY TEL. CO. INC. BERKSHIRE TEL. CORP. CHAMPLAIN TEL. CO. CHAUTAUQUA & ERIE TEL. CORP. CHAZY & WESTPORT TEL. CORP. CITIZENS TEL. CO. OF HAMMOND, NY NEW YORK (CONT.)	0 19,321 25,812 17,482 34,861 14,752 6,080	14,015 21,316 28,530 16,686 37,655 14,512 5,903	16,281 21,668 29,842 20,387 37,859 15,606 6,550	20,499 33,139 31,493 24,603 39,812 17,694 6,302
150071 150072 150073 150077 150078 150079 150081	2 2 2 2 2 2 2 2	ARMSTRONG TEL. CONY AU SABLE VALLEY TEL. CO. INC. BERKSHIRE TEL. CORP. CHAMPLAIN TEL. CO. CHAUTAUQUA & ERIE TEL. CORP. CHAZY & WESTPORT TEL. CORP. CITIZENS TEL. CO. OF HAMMOND, NY NEW YORK (CONT.) TACONIC TEL. CORP.	0 19,321 25,812 17,482 34,861 14,752 6,080	14,015 21,316 28,530 16,686 37,655 14,512 5,903	16,281 21,668 29,842 20,387 37,859 15,606 6,550	20,499 33,139 31,493 24,603 39,812 17,694 6,302
150071 150072 150073 150077 150078 150079 150081	2 2 2 2 2 2 2 2 2 2	ARMSTRONG TEL. CONY AU SABLE VALLEY TEL. CO. INC. BERKSHIRE TEL. CORP. CHAMPLAIN TEL. CO. CHAUTAUQUA & ERIE TEL. CORP. CHAZY & WESTPORT TEL. CORP. CITIZENS TEL. CO. OF HAMMOND, NY NEW YORK (CONT.) TACONIC TEL. CORP. CROWN POINT TEL. CORP.	0 19,321 25,812 17,482 34,861 14,752 6,080 108,617 3,262	14,015 21,316 28,530 16,686 37,655 14,512 5,903 93,968 3,337	16,281 21,668 29,842 20,387 37,859 15,606 6,550 83,055 3,449	20,499 33,139 31,493 24,603 39,812 17,694 6,302 81,645 3,606
150071 150072 150073 150077 150078 150079 150081 150084 150085 150089	2 2 2 2 2 2 2 2 2 2 2 2 2 2 2 2 2 2 2	ARMSTRONG TEL. CONY AU SABLE VALLEY TEL. CO. INC. BERKSHIRE TEL. CORP. CHAMPLAIN TEL. CO. CHAUTAUQUA & ERIE TEL. CORP. CHAZY & WESTPORT TEL. CORP. CITIZENS TEL. CO. OF HAMMOND, NY NEW YORK (CONT.) TACONIC TEL. CORP. CROWN POINT TEL. CORP. DEPOSIT TELEPHONE CO. INC.	19,321 25,812 17,482 34,861 14,752 6,080 108,617 3,262 32,792	14,015 21,316 28,530 16,686 37,655 14,512 5,903 93,968 3,337 28,758	16,281 21,668 29,842 20,387 37,859 15,606 6,550 83,055 3,449 34,632	20,499 33,139 31,493 24,603 39,812 17,694 6,302 81,645 3,606 35,913
150071 150072 150073 150077 150078 150079 150081	2 2 2 2 2 2 2 2 2 2	ARMSTRONG TEL. CONY AU SABLE VALLEY TEL. CO. INC. BERKSHIRE TEL. CORP. CHAMPLAIN TEL. CO. CHAUTAUQUA & ERIE TEL. CORP. CHAZY & WESTPORT TEL. CORP. CITIZENS TEL. CO. OF HAMMOND, NY NEW YORK (CONT.) TACONIC TEL. CORP. CROWN POINT TEL. CORP. DEPOSIT TELEPHONE CO. INC. DUNKIRK AND FREDONIA TEL. CO.	19,321 25,812 17,482 34,861 14,752 6,080 108,617 3,262 32,792 35,140	14,015 21,316 28,530 16,686 37,655 14,512 5,903 93,968 3,337 28,758 32,368	16,281 21,668 29,842 20,387 37,859 15,606 6,550 83,055 3,449 34,632 34,064	20,499 33,139 31,493 24,603 39,812 17,694 6,302 81,645 3,606 35,913 34,312
150071 150072 150073 150077 150078 150079 150081 150084 150085 150089 150091 150092	2 2 2 2 2 2 2 2 2 2 2 2 2 2 2 2 2 2 2	ARMSTRONG TEL. CONY AU SABLE VALLEY TEL. CO. INC. BERKSHIRE TEL. CORP. CHAMPLAIN TEL. CO. CHAUTAUQUA & ERIE TEL. CORP. CHAZY & WESTPORT TEL. CORP. CITIZENS TEL. CO. OF HAMMOND, NY NEW YORK (CONT.) TACONIC TEL. CORP. CROWN POINT TEL. CORP. DEPOSIT TELEPHONE CO. INC. DUNKIRK AND FREDONIA TEL. CO. EDWARDS TELEPHONE CO. INC.	19,321 25,812 17,482 34,861 14,752 6,080 108,617 3,262 32,792 35,140 10,282	14,015 21,316 28,530 16,686 37,655 14,512 5,903 93,968 3,337 28,758 32,368 12,475	16,281 21,668 29,842 20,387 37,859 15,606 6,550 83,055 3,449 34,632 34,064 14,091	20,499 33,139 31,493 24,603 39,812 17,694 6,302 81,645 3,606 35,913 34,312 19,809
150071 150072 150073 150077 150078 150079 150081 150084 150085 150089 150091	2 2 2 2 2 2 2 2 2 2 2 2 2 2 2 2 2 2 2	ARMSTRONG TEL. CONY AU SABLE VALLEY TEL. CO. INC. BERKSHIRE TEL. CORP. CHAMPLAIN TEL. CO. CHAUTAUQUA & ERIE TEL. CORP. CHAZY & WESTPORT TEL. CORP. CITIZENS TEL. CO. OF HAMMOND, NY NEW YORK (CONT.) TACONIC TEL. CORP. CROWN POINT TEL. CORP. DEPOSIT TELEPHONE CO. INC. DUNKIRK AND FREDONIA TEL. CO.	19,321 25,812 17,482 34,861 14,752 6,080 108,617 3,262 32,792 35,140	14,015 21,316 28,530 16,686 37,655 14,512 5,903 93,968 3,337 28,758 32,368	16,281 21,668 29,842 20,387 37,859 15,606 6,550 83,055 3,449 34,632 34,064	20,499 33,139 31,493 24,603 39,812 17,694 6,302 81,645 3,606 35,913 34,312
150071 150072 150073 150077 150078 150079 150081 150084 150085 150089 150091 150092	2 2 2 2 2 2 2 2 2 2 2 2 2 2 2 2 2 2 2	ARMSTRONG TEL. CONY AU SABLE VALLEY TEL. CO. INC. BERKSHIRE TEL. CORP. CHAMPLAIN TEL. CO. CHAUTAUQUA & ERIE TEL. CORP. CHAZY & WESTPORT TEL. CORP. CITIZENS TEL. CO. OF HAMMOND, NY NEW YORK (CONT.) TACONIC TEL. CORP. CROWN POINT TEL. CORP. DEPOSIT TELEPHONE CO. INC. DUNKIRK AND FREDONIA TEL. CO. EDWARDS TELEPHONE CO. INC.	19,321 25,812 17,482 34,861 14,752 6,080 108,617 3,262 32,792 35,140 10,282	14,015 21,316 28,530 16,686 37,655 14,512 5,903 93,968 3,337 28,758 32,368 12,475	16,281 21,668 29,842 20,387 37,859 15,606 6,550 83,055 3,449 34,632 34,064 14,091	20,499 33,139 31,493 24,603 39,812 17,694 6,302 81,645 3,606 35,913 34,312 19,809
150071 150072 150073 150077 150078 150079 150081 150084 150085 150089 150091 150092 150093	2 2 2 2 2 2 2 2 2 2 2 2 2 2 2 2 2 2 2	ARMSTRONG TEL. CONY AU SABLE VALLEY TEL. CO. INC. BERKSHIRE TEL. CORP. CHAMPLAIN TEL. CO. CHAUTAUQUA & ERIE TEL. CORP. CHAZY & WESTPORT TEL. CORP. CITIZENS TEL. CO. OF HAMMOND, NY NEW YORK (CONT.) TACONIC TEL. CORP. CROWN POINT TEL. CORP. DEPOSIT TELEPHONE CO. INC. DUNKIRK AND FREDONIA TEL. CO. EDWARDS TELEPHONE CO. INC. EMPIRE TELEPHONE CORP - NEW YORK	19,321 25,812 17,482 34,861 14,752 6,080 108,617 3,262 32,792 35,140 10,282 27,081	14,015 21,316 28,530 16,686 37,655 14,512 5,903 93,968 3,337 28,758 32,368 12,475 27,128	16,281 21,668 29,842 20,387 37,859 15,606 6,550 83,055 3,449 34,632 34,064 14,091 29,197	20,499 33,139 31,493 24,603 39,812 17,694 6,302 81,645 3,606 35,913 34,312 19,809 34,021
150071 150072 150073 150077 150078 150079 150081 150084 150085 150089 150091 150092 150093 150095	2 2 2 2 2 2 2 2 2 2 2 2 2 2 2 2 2 2 2	ARMSTRONG TEL. CONY AU SABLE VALLEY TEL. CO. INC. BERKSHIRE TEL. CORP. CHAMPLAIN TEL. CO. CHAUTAUQUA & ERIE TEL. CORP. CHAZY & WESTPORT TEL. CORP. CITIZENS TEL. CO. OF HAMMOND, NY NEW YORK (CONT.) TACONIC TEL. CORP. CROWN POINT TEL. CORP. DEPOSIT TELEPHONE CO. INC. DUNKIRK AND FREDONIA TEL. CO. EDWARDS TELEPHONE CO. INC. EMPIRE TELEPHONE CORP - NEW YORK THE FISHERS ISLAND TEL. CO.	19,321 25,812 17,482 34,861 14,752 6,080 108,617 3,262 32,792 35,140 10,282 27,081 890	14,015 21,316 28,530 16,686 37,655 14,512 5,903 93,968 3,337 28,758 32,368 12,475 27,128 924	16,281 21,668 29,842 20,387 37,859 15,606 6,550 83,055 3,449 34,632 34,064 14,091 29,197 908	20,499 33,139 31,493 24,603 39,812 17,694 6,302 81,645 3,606 35,913 34,312 19,809 34,021 1,042
150071 150072 150073 150077 150078 150079 150081 150084 150085 150089 150091 150092 150093 150095 150097	2 2 2 2 2 2 2 2 2 2 2 2 2 2 2 2 2 2 2	ARMSTRONG TEL. CONY AU SABLE VALLEY TEL. CO. INC. BERKSHIRE TEL. CORP. CHAMPLAIN TEL. CO. CHAUTAUQUA & ERIE TEL. CORP. CHAZY & WESTPORT TEL. CORP. CITIZENS TEL. CO. OF HAMMOND, NY NEW YORK (CONT.) TACONIC TEL. CORP. CROWN POINT TEL. CORP. DEPOSIT TELEPHONE CO. INC. DUNKIRK AND FREDONIA TEL. CO. EDWARDS TELEPHONE CO. INC. EMPIRE TELEPHONE CORP - NEW YORK THE FISHERS ISLAND TEL. CO. GERMANTOWN TEL. CO., INC.	19,321 25,812 17,482 34,861 14,752 6,080 108,617 3,262 32,792 35,140 10,282 27,081 890 10,378	14,015 21,316 28,530 16,686 37,655 14,512 5,903 93,968 3,337 28,758 32,368 12,475 27,128 924 10,899	16,281 21,668 29,842 20,387 37,859 15,606 6,550 83,055 3,449 34,632 34,064 14,091 29,197 908 10,792	20,499 33,139 31,493 24,603 39,812 17,694 6,302 81,645 3,606 35,913 34,312 19,809 34,021 1,042 12,023
150071 150072 150073 150077 150078 150079 150081 150084 150085 150089 150092 150093 150095 150097 150099 150100	2 2 2 2 2 2 2 2 2 2 2 2 2 2 2 2 2 2 2	ARMSTRONG TEL. CONY AU SABLE VALLEY TEL. CO. INC. BERKSHIRE TEL. CORP. CHAMPLAIN TEL. CO. CHAUTAUQUA & ERIE TEL. CORP. CHAZY & WESTPORT TEL. CORP. CITIZENS TEL. CO. OF HAMMOND, NY NEW YORK (CONT.) TACONIC TEL. CORP. CROWN POINT TEL. CORP. DEPOSIT TELEPHONE CO. INC. DUNKIRK AND FREDONIA TEL. CO. EDWARDS TELEPHONE CO. INC. EMPIRE TELEPHONE CORP - NEW YORK THE FISHERS ISLAND TEL. CO. GERMANTOWN TEL. CO., INC. HANCOCK TEL. CONY FRONTIER COMM. OF NY, INC.	19,321 25,812 17,482 34,861 14,752 6,080 108,617 3,262 32,792 35,140 10,282 27,081 890 10,378 6,314 465,995	14,015 21,316 28,530 16,686 37,655 14,512 5,903 93,968 3,337 28,758 32,368 12,475 27,128 924 10,899 5,999 516,801	16,281 21,668 29,842 20,387 37,859 15,606 6,550 83,055 3,449 34,632 34,064 14,091 29,197 908 10,792 6,207 542,088	20,499 33,139 31,493 24,603 39,812 17,694 6,302 81,645 3,606 35,913 34,312 19,809 34,021 1,042 12,023 6,672 548,721
150071 150072 150073 150077 150078 150079 150081 150084 150085 150089 150091 150092 150093 150095 150097 150099 150100 150104	2 2 2 2 2 2 2 2 2 2 2 2 2 2 2 2 2 2 2	ARMSTRONG TEL. CONY AU SABLE VALLEY TEL. CO. INC. BERKSHIRE TEL. CORP. CHAMPLAIN TEL. CO. CHAUTAUQUA & ERIE TEL. CORP. CHAZY & WESTPORT TEL. CORP. CITIZENS TEL. CO. OF HAMMOND, NY NEW YORK (CONT.) TACONIC TEL. CORP. CROWN POINT TEL. CORP. DEPOSIT TELEPHONE CO. INC. DUNKIRK AND FREDONIA TEL. CO. EDWARDS TELEPHONE CO. INC. EMPIRE TELEPHONE CORP - NEW YORK THE FISHERS ISLAND TEL. CO. GERMANTOWN TEL. CO., INC. HANCOCK TEL. CONY FRONTIER COMM. OF NY, INC. MARGARETVILLE TEL. CO. INC.	19,321 25,812 17,482 34,861 14,752 6,080 108,617 3,262 32,792 35,140 10,282 27,081 890 10,378 6,314 465,995 9,365	14,015 21,316 28,530 16,686 37,655 14,512 5,903 93,968 3,337 28,758 32,368 12,475 27,128 924 10,899 5,999 516,801 9,854	16,281 21,668 29,842 20,387 37,859 15,606 6,550 83,055 3,449 34,632 34,064 14,091 29,197 908 10,792 6,207 542,088 9,598	20,499 33,139 31,493 24,603 39,812 17,694 6,302 81,645 3,606 35,913 34,312 19,809 34,021 1,042 12,023 6,672 548,721 11,364
150071 150072 150073 150077 150078 150079 150081 150084 150085 150089 150091 150092 150093 150095 150097 150099 150100 150104 150105	2 2 2 2 2 2 2 2 2 2 2 2 2 2 2 2 2 2 2	ARMSTRONG TEL. CONY AU SABLE VALLEY TEL. CO. INC. BERKSHIRE TEL. CORP. CHAMPLAIN TEL. CO. CHAUTAUQUA & ERIE TEL. CORP. CHAZY & WESTPORT TEL. CORP. CITIZENS TEL. CO. OF HAMMOND, NY NEW YORK (CONT.) TACONIC TEL. CORP. CROWN POINT TEL. CORP. DEPOSIT TELEPHONE CO. INC. DUNKIRK AND FREDONIA TEL. CO. EDWARDS TELEPHONE CO. INC. EMPIRE TELEPHONE CORP - NEW YORK THE FISHERS ISLAND TEL. CO. GERMANTOWN TEL. CO., INC. HANCOCK TEL. CONY FRONTIER COMM. OF NY, INC. MARGARETVILLE TEL. CO. INC. MIDDLEBURGH TELEPHONE CO.	19,321 25,812 17,482 34,861 14,752 6,080 108,617 3,262 32,792 35,140 10,282 27,081 890 10,378 6,314 465,995 9,365 31,627	14,015 21,316 28,530 16,686 37,655 14,512 5,903 93,968 3,337 28,758 32,368 12,475 27,128 924 10,899 5,999 516,801 9,854 29,058	16,281 21,668 29,842 20,387 37,859 15,606 6,550 83,055 3,449 34,632 34,064 14,091 29,197 908 10,792 6,207 542,088 9,598 29,544	20,499 33,139 31,493 24,603 39,812 17,694 6,302 81,645 3,606 35,913 34,312 19,809 34,021 1,042 12,023 6,672 548,721 11,364 30,320
150071 150072 150073 150077 150078 150079 150081 150084 150085 150089 150091 150092 150093 150095 150097 150099 150100 150104 150105	2 2 2 2 2 2 2 2 2 2 2 2 2 2 2 2 2 2 2	ARMSTRONG TEL. CONY AU SABLE VALLEY TEL. CO. INC. BERKSHIRE TEL. CORP. CHAMPLAIN TEL. CO. CHAUTAUQUA & ERIE TEL. CORP. CHAZY & WESTPORT TEL. CORP. CITIZENS TEL. CO. OF HAMMOND, NY NEW YORK (CONT.) TACONIC TEL. CORP. CROWN POINT TEL. CORP. DEPOSIT TELEPHONE CO. INC. DUNKIRK AND FREDONIA TEL. CO. EDWARDS TELEPHONE CO. INC. EMPIRE TELEPHONE CORP - NEW YORK THE FISHERS ISLAND TEL. CO. GERMANTOWN TEL. CO., INC. HANCOCK TEL. CONY FRONTIER COMM. OF NY, INC. MARGARETVILLE TEL. CO. INC. MIDDLEBURGH TELEPHONE CO. ALLTEL NEW YORK INC FULTON	19,321 25,812 17,482 34,861 14,752 6,080 108,617 3,262 32,792 35,140 10,282 27,081 890 10,378 6,314 465,995 9,365 31,627 86,556	14,015 21,316 28,530 16,686 37,655 14,512 5,903 93,968 3,337 28,758 32,368 12,475 27,128 924 10,899 5,999 516,801 9,854 29,058 88,731	16,281 21,668 29,842 20,387 37,859 15,606 6,550 83,055 3,449 34,632 34,064 14,091 29,197 908 10,792 6,207 542,088 9,598 29,544 94,198	20,499 33,139 31,493 24,603 39,812 17,694 6,302 81,645 3,606 35,913 34,312 19,809 34,021 1,042 12,023 6,672 548,721 11,364 30,320 87,264
150071 150072 150073 150077 150078 150079 150081 150084 150085 150089 150091 150092 150093 150095 150097 150099 150100 150104 150105 150106	2 2 2 2 2 2 2 2 2 2 2 2 2 2 2 2 2 2 2	ARMSTRONG TEL. CONY AU SABLE VALLEY TEL. CO. INC. BERKSHIRE TEL. CORP. CHAMPLAIN TEL. CO. CHAUTAUQUA & ERIE TEL. CORP. CHAZY & WESTPORT TEL. CORP. CITIZENS TEL. CO. OF HAMMOND, NY NEW YORK (CONT.) TACONIC TEL. CORP. CROWN POINT TEL. CORP. DEPOSIT TELEPHONE CO. INC. DUNKIRK AND FREDONIA TEL. CO. EDWARDS TELEPHONE CO. INC. EMPIRE TELEPHONE CORP - NEW YORK THE FISHERS ISLAND TEL. CO. GERMANTOWN TEL. CO., INC. HANCOCK TEL. CONY FRONTIER COMM. OF NY, INC. MARGARETVILLE TEL. CO. INC. MIDDLEBURGH TELEPHONE CO. ALLTEL NEW YORK INC FULTON NEWPORT TEL. CO., INC.	19,321 25,812 17,482 34,861 14,752 6,080 108,617 3,262 32,792 35,140 10,282 27,081 890 10,378 6,314 465,995 9,365 31,627 86,556 9,886	14,015 21,316 28,530 16,686 37,655 14,512 5,903 93,968 3,337 28,758 32,368 12,475 27,128 924 10,899 5,999 516,801 9,854 29,058 88,731 10,379	16,281 21,668 29,842 20,387 37,859 15,606 6,550 83,055 3,449 34,632 34,064 14,091 29,197 908 10,792 6,207 542,088 9,598 29,544 94,198 10,722	20,499 33,139 31,493 24,603 39,812 17,694 6,302  81,645 3,606 35,913 34,312 19,809 34,021 1,042 12,023 6,672 548,721 11,364 30,320 87,264 13,240
150071 150072 150073 150077 150078 150079 150081 150084 150085 150089 150092 150093 150095 150097 150099 150100 150104 150105 150106 150107 150108	2 2 2 2 2 2 2 2 2 2 2 2 2 2 2 2 2 2 2	ARMSTRONG TEL. CONY AU SABLE VALLEY TEL. CO. INC. BERKSHIRE TEL. CORP. CHAMPLAIN TEL. CO. CHAUTAUQUA & ERIE TEL. CORP. CHAZY & WESTPORT TEL. CORP. CITIZENS TEL. CO. OF HAMMOND, NY NEW YORK (CONT.) TACONIC TEL. CORP. CROWN POINT TEL. CORP. DEPOSIT TELEPHONE CO. INC. DUNKIRK AND FREDONIA TEL. CO. EDWARDS TELEPHONE CO. INC. EMPIRE TELEPHONE CORP - NEW YORK THE FISHERS ISLAND TEL. CO. GERMANTOWN TEL. CO., INC. HANCOCK TEL. CONY FRONTIER COMM. OF NY, INC. MARGARETVILLE TEL. CO. INC. MIDDLEBURGH TELEPHONE CO. ALLTEL NEW YORK INC FULTON NEWPORT TEL. CO., INC. NICHOLVILLE TEL. CO. INC.	19,321 25,812 17,482 34,861 14,752 6,080 108,617 3,262 32,792 35,140 10,282 27,081 890 10,378 6,314 465,995 9,365 31,627 86,556 9,886 8,139	14,015 21,316 28,530 16,686 37,655 14,512 5,903 93,968 3,337 28,758 32,368 12,475 27,128 924 10,899 5,999 516,801 9,854 29,058 88,731 10,379 8,399	16,281 21,668 29,842 20,387 37,859 15,606 6,550 83,055 3,449 34,632 34,064 14,091 29,197 908 10,792 6,207 542,088 9,598 29,544 94,198 10,722 8,859	20,499 33,139 31,493 24,603 39,812 17,694 6,302 81,645 3,606 35,913 34,312 19,809 34,021 1,042 12,023 6,672 548,721 11,364 30,320 87,264 13,240 9,416
150071 150072 150073 150077 150078 150079 150081 150084 150085 150089 150092 150093 150095 150097 150099 150100 150104 150105 150106 150107 150108	2 2 2 2 2 2 2 2 2 2 2 2 2 2 2 2 2 2 2	ARMSTRONG TEL. CONY AU SABLE VALLEY TEL. CO. INC. BERKSHIRE TEL. CORP. CHAMPLAIN TEL. CO. CHAUTAUQUA & ERIE TEL. CORP. CHAZY & WESTPORT TEL. CORP. CITIZENS TEL. CO. OF HAMMOND, NY NEW YORK (CONT.) TACONIC TEL. CORP. CROWN POINT TEL. CORP. DEPOSIT TELEPHONE CO. INC. DUNKIRK AND FREDONIA TEL. CO. EDWARDS TELEPHONE CO. INC. EMPIRE TELEPHONE CORP - NEW YORK THE FISHERS ISLAND TEL. CO. GERMANTOWN TEL. CO., INC. HANCOCK TEL. CONY FRONTIER COMM. OF NY, INC. MARGARETVILLE TEL. CO. INC. MIDDLEBURGH TELEPHONE CO. ALLTEL NEW YORK INC FULTON NEWPORT TEL. CO., INC. NICHOLVILLE TEL. CO. INC. NICHOLVILLE TEL. CO. INC.	19,321 25,812 17,482 34,861 14,752 6,080 108,617 3,262 32,792 35,140 10,282 27,081 890 10,378 6,314 465,995 9,365 31,627 86,556 9,886 8,139 81,189	14,015 21,316 28,530 16,686 37,655 14,512 5,903 93,968 3,337 28,758 32,368 12,475 27,128 924 10,899 5,999 516,801 9,854 29,058 88,731 10,379 8,399 88,852	16,281 21,668 29,842 20,387 37,859 15,606 6,550 83,055 3,449 34,632 34,064 14,091 29,197 908 10,792 6,207 542,088 9,598 29,544 94,198 10,722 8,859 89,953	20,499 33,139 31,493 24,603 39,812 17,694 6,302 81,645 3,606 35,913 34,312 19,809 34,021 1,042 12,023 6,672 548,721 11,364 30,320 87,264 13,240 9,416 90,931
150071 150072 150073 150077 150078 150079 150081 150084 150085 150089 150091 150092 150093 150095 150097 150099 150100 150104 150105 150106 150107 150108 150109 150109	2 2 2 2 2 2 2 2 2 2 2 2 2 2 2 2 2 2 2	ARMSTRONG TEL. CONY AU SABLE VALLEY TEL. CO. INC. BERKSHIRE TEL. CORP. CHAMPLAIN TEL. CO. CHAUTAUQUA & ERIE TEL. CORP. CHAUTAUQUA & ERIE TEL. CORP. CITIZENS TEL. CO. OF HAMMOND, NY NEW YORK (CONT.) TACONIC TEL. CORP. CROWN POINT TEL. CORP. DEPOSIT TELEPHONE CO. INC. DUNKIRK AND FREDONIA TEL. CO. EDWARDS TELEPHONE CO. INC. EMPIRE TELEPHONE CORP - NEW YORK THE FISHERS ISLAND TEL. CO. GERMANTOWN TEL. CO., INC. HANCOCK TEL. CONY FRONTIER COMM. OF NY, INC. MARGARETVILLE TEL. CO. INC. MIDDLEBURGH TELEPHONE CO. ALLTEL NEW YORK INC FULTON NEWPORT TEL. CO., INC. NICHOLVILLE TEL. CO. INC. ALLTEL NEW YORK INC JAMESTOWN OGDEN TELEPHONE COMPANY - NY	19,321 25,812 17,482 34,861 14,752 6,080 108,617 3,262 32,792 35,140 10,282 27,081 890 10,378 6,314 465,995 9,365 31,627 86,556 9,886 8,139 81,189 51,153	14,015 21,316 28,530 16,686 37,655 14,512 5,903 93,968 3,337 28,758 32,368 12,475 27,128 924 10,899 5,999 516,801 9,854 29,058 88,731 10,379 8,399 88,852 52,052	16,281 21,668 29,842 20,387 37,859 15,606 6,550 83,055 3,449 34,632 34,064 14,091 29,197 908 10,792 6,207 542,088 9,598 29,544 94,198 10,722 8,859 89,953 52,052	20,499 33,139 31,493 24,603 39,812 17,694 6,302 81,645 3,606 35,913 34,312 19,809 34,021 1,042 12,023 6,672 548,721 11,364 30,320 87,264 13,240 9,416 90,931 52,052
150071 150072 150073 150077 150078 150079 150081 150085 150089 150091 150092 150099 150099 150100 150104 150105 150106 150107 150108 150109 150100 150101	2 2 2 2 2 2 2 2 2 2 2 2 2 2 2 2 2 2 2	ARMSTRONG TEL. CONY AU SABLE VALLEY TEL. CO. INC. BERKSHIRE TEL. CORP. CHAMPLAIN TEL. CO. CHAUTAUQUA & ERIE TEL. CORP. CHAZY & WESTPORT TEL. CORP. CITIZENS TEL. CO. OF HAMMOND, NY  NEW YORK (CONT.) TACONIC TEL. CORP. CROWN POINT TEL. CORP. DEPOSIT TELEPHONE CO. INC. DUNKIRK AND FREDONIA TEL. CO. EDWARDS TELEPHONE CO. INC. EMPIRE TELEPHONE CORP - NEW YORK THE FISHERS ISLAND TEL. CO. GERMANTOWN TEL. CO., INC. HANCOCK TEL. CONY FRONTIER COMM. OF NY, INC. MARGARETVILLE TEL. CO. INC. MIDDLEBURGH TELEPHONE CO. ALLTEL NEW YORK INC FULTON NEWPORT TEL. CO., INC. NICHOLVILLE TEL. CO. INC. ALLTEL NEW YORK INC JAMESTOWN OGDEN TELEPHONE COMPANY - NY ONEIDA COUNTY RURAL TEL. CO.	19,321 25,812 17,482 34,861 14,752 6,080 108,617 3,262 32,792 35,140 10,282 27,081 890 10,378 6,314 465,995 9,365 31,627 86,556 9,886 8,139 81,189 51,153 9,685	14,015 21,316 28,530 16,686 37,655 14,512 5,903 93,968 3,337 28,758 32,368 12,475 27,128 924 10,899 5,999 516,801 9,854 29,058 88,731 10,379 8,399 88,852 52,052 9,077	16,281 21,668 29,842 20,387 37,859 15,606 6,550 83,055 3,449 34,632 34,064 14,091 29,197 908 10,792 6,207 542,088 9,598 29,544 94,198 10,722 8,859 89,953 52,052 8,768	20,499 33,139 31,493 24,603 39,812 17,694 6,302  81,645 3,606 35,913 34,312 19,809 34,021 1,042 12,023 6,672 548,721 11,364 30,320 87,264 13,240 9,416 90,931 52,052 9,717
150071 150072 150073 150077 150078 150079 150081 150084 150085 150089 150091 150092 150093 150095 150097 150100 150104 150105 150107 150108 150109 150109 150109 150109 150109 150110	2 2 2 2 2 2 2 2 2 2 2 2 2 2 2 2 2 2 2	ARMSTRONG TEL. CONY AU SABLE VALLEY TEL. CO. INC. BERKSHIRE TEL. CORP. CHAMPLAIN TEL. CO. CHAUTAUQUA & ERIE TEL. CORP. CHAZY & WESTPORT TEL. CORP. CITIZENS TEL. CO. OF HAMMOND, NY NEW YORK (CONT.) TACONIC TEL. CORP. CROWN POINT TEL. CORP. DEPOSIT TELEPHONE CO. INC. DUNKIRK AND FREDONIA TEL. CO. EDWARDS TELEPHONE CO. INC. EMPIRE TELEPHONE CORP - NEW YORK THE FISHERS ISLAND TEL. CO. GERMANTOWN TEL. CO., INC. HANCOCK TEL. CONY FRONTIER COMM. OF NY, INC. MARGARETVILLE TEL. CO. INC. MIDDLEBURGH TELEPHONE CO. ALLTEL NEW YORK INC FULTON NEWPORT TEL. CO., INC. NICHOLVILLE TEL. CO. INC. ALLTEL NEW YORK INC JAMESTOWN OGDEN TELEPHONE COMPANY - NY ONEIDA COUNTY RURAL TEL. CO. ALLTEL NY INC RED JACKET	19,321 25,812 17,482 34,861 14,752 6,080 108,617 3,262 32,792 35,140 10,282 27,081 890 10,378 6,314 465,995 9,365 31,627 86,556 9,886 8,139 81,189 51,153 9,685 9,624	14,015 21,316 28,530 16,686 37,655 14,512 5,903 93,968 3,337 28,758 32,368 12,475 27,128 924 10,899 5,999 516,801 9,854 29,058 88,731 10,379 8,399 88,852 52,052 9,077 9,516	16,281 21,668 29,842 20,387 37,859 15,606 6,550 83,055 3,449 34,632 34,064 14,091 29,197 908 10,792 6,207 542,088 9,598 29,544 94,198 10,722 8,859 89,953 52,052 8,768 11,923	20,499 33,139 31,493 24,603 39,812 17,694 6,302  81,645 3,606 35,913 34,312 19,809 34,021 1,042 12,023 6,672 548,721 11,364 30,320 87,264 13,240 9,416 90,931 52,052 9,717 12,612
150071 150072 150073 150077 150078 150079 150081 150084 150085 150089 150092 150092 150093 150095 150097 150100 150104 150105 150106 150107 150108 150109 150100 150110 150110 150110 150111	2 2 2 2 2 2 2 2 2 2 2 2 2 2 2 2 2 2 2	ARMSTRONG TEL. CONY AU SABLE VALLEY TEL. CO. INC. BERKSHIRE TEL. CORP. CHAMPLAIN TEL. CO. CHAUTAUQUA & ERIE TEL. CORP. CHAZY & WESTPORT TEL. CORP. CITIZENS TEL. CO. OF HAMMOND, NY NEW YORK (CONT.) TACONIC TEL. CORP. CROWN POINT TEL. CORP. DEPOSIT TELEPHONE CO. INC. DUNKIRK AND FREDONIA TEL. CO. EDWARDS TELEPHONE CO. INC. EMPIRE TELEPHONE CORP - NEW YORK THE FISHERS ISLAND TEL. CO. GERMANTOWN TEL. CO., INC. HANCOCK TEL. CONY FRONTIER COMM. OF NY, INC. MARGARETVILLE TEL. CO. INC. MIDDLEBURGH TELEPHONE CO. ALLTEL NEW YORK INC JAMESTOWN OGDEN TELEPHONE COMPANY - NY ONEIDA COUNTY RURAL TEL. CO. ALLTEL NEW YORK INC JAMESTOWN OGDEN TELEPHONE COMPANY - NY ONEIDA COUNTY RURAL TEL. CO. ALLTEL NY INC RED JACKET ORISKANY FALLS TEL. CORP.	19,321 25,812 17,482 34,861 14,752 6,080 108,617 3,262 32,792 35,140 10,282 27,081 890 10,378 6,314 465,995 9,365 31,627 86,556 9,886 8,139 81,189 51,153 9,685 9,624 2,418	14,015 21,316 28,530 16,686 37,655 14,512 5,903 93,968 3,337 28,758 32,368 12,475 27,128 924 10,899 5,999 516,801 9,854 29,058 88,731 10,379 8,399 88,852 52,052 9,077 9,516 2,965	16,281 21,668 29,842 20,387 37,859 15,606 6,550 83,055 3,449 34,632 34,064 14,091 29,197 908 10,792 6,207 542,088 9,598 29,544 94,198 10,722 8,859 89,953 52,052 8,768 11,923 3,051	20,499 33,139 31,493 24,603 39,812 17,694 6,302  81,645 3,606 35,913 34,312 19,809 34,021 1,042 12,023 6,672 548,721 11,364 30,320 87,264 13,240 9,416 90,931 52,052 9,717 12,612 3,232
150071 150072 150073 150077 150078 150079 150081 150084 150085 150089 150091 150092 150093 150095 150097 150100 150104 150105 150107 150108 150109 150109 150109 150109 150109 150110	2 2 2 2 2 2 2 2 2 2 2 2 2 2 2 2 2 2 2	ARMSTRONG TEL. CONY AU SABLE VALLEY TEL. CO. INC. BERKSHIRE TEL. CORP. CHAMPLAIN TEL. CO. CHAUTAUQUA & ERIE TEL. CORP. CHAZY & WESTPORT TEL. CORP. CITIZENS TEL. CO. OF HAMMOND, NY NEW YORK (CONT.) TACONIC TEL. CORP. CROWN POINT TEL. CORP. DEPOSIT TELEPHONE CO. INC. DUNKIRK AND FREDONIA TEL. CO. EDWARDS TELEPHONE CO. INC. EMPIRE TELEPHONE CORP - NEW YORK THE FISHERS ISLAND TEL. CO. GERMANTOWN TEL. CO., INC. HANCOCK TEL. CONY FRONTIER COMM. OF NY, INC. MARGARETVILLE TEL. CO. INC. MIDDLEBURGH TELEPHONE CO. ALLTEL NEW YORK INC FULTON NEWPORT TEL. CO., INC. NICHOLVILLE TEL. CO. INC. ALLTEL NEW YORK INC JAMESTOWN OGDEN TELEPHONE COMPANY - NY ONEIDA COUNTY RURAL TEL. CO. ALLTEL NY INC RED JACKET	19,321 25,812 17,482 34,861 14,752 6,080 108,617 3,262 32,792 35,140 10,282 27,081 890 10,378 6,314 465,995 9,365 31,627 86,556 9,886 8,139 81,189 51,153 9,685 9,624	14,015 21,316 28,530 16,686 37,655 14,512 5,903 93,968 3,337 28,758 32,368 12,475 27,128 924 10,899 5,999 516,801 9,854 29,058 88,731 10,379 8,399 88,852 52,052 9,077 9,516	16,281 21,668 29,842 20,387 37,859 15,606 6,550 83,055 3,449 34,632 34,064 14,091 29,197 908 10,792 6,207 542,088 9,598 29,544 94,198 10,722 8,859 89,953 52,052 8,768 11,923	20,499 33,139 31,493 24,603 39,812 17,694 6,302  81,645 3,606 35,913 34,312 19,809 34,021 1,042 12,023 6,672 548,721 11,364 30,320 87,264 13,240 9,416 90,931 52,052 9,717 12,612
150071 150072 150073 150077 150078 150079 150081 150084 150085 150089 150092 150092 150093 150095 150097 150100 150104 150105 150106 150107 150108 150109 150100 150110 150110 150110 150111	2 2 2 2 2 2 2 2 2 2 2 2 2 2 2 2 2 2 2	ARMSTRONG TEL. CONY AU SABLE VALLEY TEL. CO. INC. BERKSHIRE TEL. CORP. CHAMPLAIN TEL. CO. CHAUTAUQUA & ERIE TEL. CORP. CHAZY & WESTPORT TEL. CORP. CITIZENS TEL. CO. OF HAMMOND, NY NEW YORK (CONT.) TACONIC TEL. CORP. CROWN POINT TEL. CORP. DEPOSIT TELEPHONE CO. INC. DUNKIRK AND FREDONIA TEL. CO. EDWARDS TELEPHONE CO. INC. EMPIRE TELEPHONE CORP - NEW YORK THE FISHERS ISLAND TEL. CO. GERMANTOWN TEL. CO., INC. HANCOCK TEL. CONY FRONTIER COMM. OF NY, INC. MARGARETVILLE TEL. CO. INC. MIDDLEBURGH TELEPHONE CO. ALLTEL NEW YORK INC JAMESTOWN OGDEN TELEPHONE COMPANY - NY ONEIDA COUNTY RURAL TEL. CO. ALLTEL NEW YORK INC JAMESTOWN OGDEN TELEPHONE COMPANY - NY ONEIDA COUNTY RURAL TEL. CO. ALLTEL NY INC RED JACKET ORISKANY FALLS TEL. CORP.	19,321 25,812 17,482 34,861 14,752 6,080 108,617 3,262 32,792 35,140 10,282 27,081 890 10,378 6,314 465,995 9,365 31,627 86,556 9,886 8,139 81,189 51,153 9,685 9,624 2,418	14,015 21,316 28,530 16,686 37,655 14,512 5,903 93,968 3,337 28,758 32,368 12,475 27,128 924 10,899 5,999 516,801 9,854 29,058 88,731 10,379 8,399 88,852 52,052 9,077 9,516 2,965	16,281 21,668 29,842 20,387 37,859 15,606 6,550 83,055 3,449 34,632 34,064 14,091 29,197 908 10,792 6,207 542,088 9,598 29,544 94,198 10,722 8,859 89,953 52,052 8,768 11,923 3,051	20,499 33,139 31,493 24,603 39,812 17,694 6,302  81,645 3,606 35,913 34,312 19,809 34,021 1,042 12,023 6,672 548,721 11,364 30,320 87,264 13,240 9,416 90,931 52,052 9,717 12,612 3,232
150071 150072 150073 150077 150078 150079 150081 150084 150085 150089 150092 150093 150095 150099 150100 150104 150105 150106 150107 150108 150109 150109 150110 150111 150111 150111 150111 150114 150116 150116	2 2 2 2 2 2 2 2 2 2 2 2 2 2 2 2 2 2 2	ARMSTRONG TEL. CONY AU SABLE VALLEY TEL. CO. INC. BERKSHIRE TEL. CORP. CHAMPLAIN TEL. CO. CHAUTAUQUA & ERIE TEL. CORP. CHAZY & WESTPORT TEL. CORP. CITIZENS TEL. CO. OF HAMMOND, NY NEW YORK (CONT.) TACONIC TEL. CORP. CROWN POINT TEL. CORP. DEPOSIT TELEPHONE CO. INC. DUNKIRK AND FREDONIA TEL. CO. EDWARDS TELEPHONE CO. INC. EMPIRE TELEPHONE CORP - NEW YORK THE FISHERS ISLAND TEL. CO. GERMANTOWN TEL. CO., INC. HANCOCK TEL. CONY FRONTIER COMM. OF NY, INC. MARGARETVILLE TEL. CO. INC. MIDDLEBURGH TELEPHONE CO. ALLTEL NEW YORK INC FULTON NEWPORT TEL. CO., INC. NICHOLVILLE TEL. CO. INC. ALLTEL NEW YORK INC JAMESTOWN OGDEN TELEPHONE COMPANY - NY ONEIDA COUNTY RURAL TEL. CO. ALLTEL NY INC RED JACKET ORISKANY FALLS TEL. COPP. PATTERSONVILLE TEL. CO. NEW YORK PORT BYRON TEL. CO.	19,321 25,812 17,482 34,861 14,752 6,080 108,617 3,262 32,792 35,140 10,282 27,081 890 10,378 6,314 465,995 9,365 31,627 86,556 9,886 8,139 81,189 51,153 9,685 9,685 9,685 9,684 2,418 4,979 12,542	14,015 21,316 28,530 16,686 37,655 14,512 5,903 93,968 3,337 28,758 32,368 12,475 27,128 924 10,899 5,999 516,801 9,854 29,058 88,731 10,379 8,399 88,852 52,052 9,077 9,516 2,965 5,531 14,128	16,281 21,668 29,842 20,387 37,859 15,606 6,550 83,055 3,449 34,632 34,064 14,091 29,197 908 10,792 6,207 542,088 9,598 29,544 94,198 10,722 8,859 89,953 52,052 8,768 11,923 3,051 6,321 15,018	20,499 33,139 31,493 24,603 39,812 17,694 6,302  81,645 3,606 35,913 34,312 19,809 34,021 1,042 12,023 6,672 548,721 11,364 30,320 87,264 13,240 9,416 90,931 52,052 9,717 12,612 3,232 6,505 17,648
150071 150072 150073 150077 150078 150079 150081 150084 150085 150089 150091 150092 150099 150099 150100 150104 150105 150106 150107 150108 150109 150101 150101 150111 150111 150113 150114 150116 150118	2 2 2 2 2 2 2 2 2 2 2 2 2 2 2 2 2 2 2	ARMSTRONG TEL. CONY AU SABLE VALLEY TEL. CO. INC. BERKSHIRE TEL. CORP. CHAMPLAIN TEL. CO. CHAUTAUQUA & ERIE TEL. CORP. CHAZY & WESTPORT TEL. CORP. CITIZENS TEL. CO. OF HAMMOND, NY  NEW YORK (CONT.)  TACONIC TEL. CORP. CROWN POINT TEL. CORP. DEPOSIT TELEPHONE CO. INC. DUNKIRK AND FREDONIA TEL. CO. EDWARDS TELEPHONE CO. INC. EMPIRE TELEPHONE CORP - NEW YORK THE FISHERS ISLAND TEL. CO. GERMANTOWN TEL. CO., INC. HANCOCK TEL. CONY FRONTIER COMM. OF NY, INC. MARGARETVILLE TEL. CO. INC. MIDDLEBURGH TELEPHONE CO. ALLTEL NEW YORK INC FULTON NEWPORT TEL. CO., INC. NICHOLVILLE TEL. CO. INC. ALLTEL NEW YORK INC JAMESTOWN OGDEN TELEPHONE COMPANY - NY ONEIDA COUNTY RURAL TEL. CO. ALLTEL NY INC RED JACKET ORISKANY FALLS TEL. CORP. PATTERSONVILLE TEL CO. FRONTIER CORP.	19,321 25,812 17,482 34,861 14,752 6,080 108,617 3,262 32,792 35,140 10,282 27,081 890 10,378 6,314 465,995 9,365 31,627 86,556 9,886 8,139 81,189 51,153 9,685 9,685 9,624 2,418 4,979 12,542 489,164	14,015 21,316 28,530 16,686 37,655 14,512 5,903 93,968 3,337 28,758 32,368 12,475 27,128 924 10,899 5,999 516,801 9,854 29,058 88,731 10,379 8,399 88,852 52,052 9,077 9,516 2,965 5,531 14,128 973,000	16,281 21,668 29,842 20,387 37,859 15,606 6,550  83,055 3,449 34,632 34,064 14,091 29,197 908 10,792 6,207 542,088 9,598 29,544 94,198 10,722 8,859 89,953 52,052 8,768 11,923 3,051 6,321 15,018 1,011,857	20,499 33,139 31,493 24,603 39,812 17,694 6,302  81,645 3,606 35,913 34,312 19,809 34,021 1,042 12,023 6,672 548,721 11,364 30,320 87,264 13,240 9,416 90,931 52,052 9,717 12,612 3,232 6,505 17,648 901,051
150071 150072 150073 150077 150078 150079 150081 150084 150085 150089 150092 150092 150093 150099 150100 150104 150105 150106 150107 150108 150109 150110 150111 150113 150114 150116 150118 150118	2 2 2 2 2 2 2 2 2 2 2 2 2 2 2 2 2 2 2	ARMSTRONG TEL. CONY AU SABLE VALLEY TEL. CO. INC. BERKSHIRE TEL. CORP. CHAMPLAIN TEL. CO. CHAUTAUQUA & ERIE TEL. CORP. CHAZY & WESTPORT TEL. CORP. CITIZENS TEL. CO. OF HAMMOND, NY NEW YORK (CONT.) TACONIC TEL. CORP. CROWN POINT TEL. CORP. DEPOSIT TELEPHONE CO. INC. DUNKIRK AND FREDONIA TEL. CO. EDWARDS TELEPHONE CO. INC. EMPIRE TELEPHONE CORP - NEW YORK THE FISHERS ISLAND TEL. CO. GERMANTOWN TEL. CO., INC. HANCOCK TEL. CONY FRONTIER COMM. OF NY, INC. MARGARETVILLE TEL. CO. INC. MIDDLEBURGH TELEPHONE CO. ALLTEL NEW YORK INC FULTON NEWPORT TEL. CO., INC. NICHOLVILLE TEL. CO. INC. ALLTEL NEW YORK INC JAMESTOWN OGDEN TELEPHONE COMPANY - NY ONEIDA COUNTY RURAL TEL. CO. ALLTEL NY INC RED JACKET ORISKANY FALLS TEL. CORP. PATTERSONVILLE TEL. CO. FRONTIER COMM. OF SENECA GORHAM, INC.	19,321 25,812 17,482 34,861 14,752 6,080 108,617 3,262 32,792 35,140 10,282 27,081 890 10,378 6,314 465,995 9,365 31,627 86,556 9,886 8,139 81,189 51,153 9,685 9,624 2,418 4,979 12,542 489,164 30,724	14,015 21,316 28,530 16,686 37,655 14,512 5,903 93,968 3,337 28,758 32,368 12,475 27,128 924 10,899 5,999 516,801 9,854 29,058 88,731 10,379 8,399 88,852 52,052 9,077 9,516 2,965 5,531 14,128 973,000 32,442	16,281 21,668 29,842 20,387 37,859 15,606 6,550 83,055 3,449 34,632 34,064 14,091 29,197 908 10,792 6,207 542,088 9,598 29,544 94,198 10,722 8,859 89,953 52,052 8,768 11,923 3,051 6,321 15,018 1,011,857 36,292	20,499 33,139 31,493 24,603 39,812 17,694 6,302  81,645 3,606 35,913 34,312 19,809 34,021 1,042 12,023 6,672 548,721 11,364 30,320 87,264 13,240 9,416 90,931 52,052 9,717 12,612 3,232 6,505 17,648 901,051 50,582
150071 150072 150073 150077 150078 150079 150081 150084 150085 150089 150091 150092 150093 150099 150100 150104 150105 150106 150107 150108 150109 150110 150111 150111 1501114 150116 150118 150118 150122 150122	2 2 2 2 2 2 2 2 2 2 2 2 2 2 2 2 2 2 2	ARMSTRONG TEL. CONY AU SABLE VALLEY TEL. CO. INC. BERKSHIRE TEL. CORP. CHAMPLAIN TEL. CO. CHAUTAUQUA & ERIE TEL. CORP. CHAZY & WESTPORT TEL. CORP. CITIZENS TEL. CO. OF HAMMOND, NY NEW YORK (CONT.) TACONIC TEL. CORP. CROWN POINT TEL. CORP. DEPOSIT TELEPHONE CO. INC. DUNKIRK AND FREDONIA TEL. CO. EDWARDS TELEPHONE CO. INC. EMPIRE TELEPHONE CORP - NEW YORK THE FISHERS ISLAND TEL. CO. GERMANTOWN TEL. CO., INC. HANCOCK TEL. CONY FRONTIER COMM. OF NY, INC. MARGARETVILLE TEL. CO. INC. MIDDLEBURGH TELEPHONE CO. ALLTEL NEW YORK INC FULTON NEWPORT TEL. CO., INC. NICHOLVILLE TEL. CO. INC. ALLTEL NEW YORK INC JAMESTOWN OGDEN TELEPHONE COMPANY - NY ONEIDA COUNTY RURAL TEL. CO. ALLTEL NY INC RED JACKET ORISKANY FALLS TEL. CORP. PATTERSONVILLE TEL. CO. FRONTIER CORP. FRONTIER COMM. OF SENECA GORHAM, INC. FRONTIER COMM. OF SYLVAN LAKE, INC.	19,321 25,812 17,482 34,861 14,752 6,080 108,617 3,262 32,792 35,140 10,282 27,081 890 10,378 6,314 465,995 9,365 31,627 86,556 9,886 8,139 81,189 51,153 9,685 9,624 2,418 4,979 12,542 489,164 30,724 63,954	14,015 21,316 28,530 16,686 37,655 14,512 5,903 93,968 3,337 28,758 32,368 12,475 27,128 924 10,899 5,999 516,801 9,854 29,058 88,731 10,379 8,399 88,852 52,052 9,077 9,516 2,965 5,531 14,128 973,000 32,442 66,375	16,281 21,668 29,842 20,387 37,859 15,606 6,550 83,055 3,449 34,632 34,064 14,091 29,197 908 10,792 6,207 542,088 9,598 29,544 94,198 10,722 8,859 89,953 52,052 8,768 11,923 3,051 6,321 15,018 1,011,857 36,292 69,790	20,499 33,139 31,493 24,603 39,812 17,694 6,302  81,645 3,606 35,913 34,312 19,809 34,021 1,042 12,023 6,672 548,721 11,364 30,320 87,264 13,240 9,416 90,931 52,052 9,717 12,612 3,232 6,505 17,648 901,051 50,582 72,244
150071 150072 150073 150077 150078 150079 150081 150084 150085 150089 150091 150092 150093 150099 150100 150104 150105 150106 150107 150108 150109 150110 150111 150113 150114 150116 150118 150118 150112 150122 150128 150129	2 2 2 2 2 2 2 2 2 2 2 2 2 2 2 2 2 2 2	ARMSTRONG TEL. CONY AU SABLE VALLEY TEL. CO. INC. BERKSHIRE TEL. CORP. CHAMPLAIN TEL. CO. CHAUTAUQUA & ERIE TEL. CORP. CHAZY & WESTPORT TEL. CORP. CITIZENS TEL. CO. OF HAMMOND, NY NEW YORK (CONT.) TACONIC TEL. CORP. CROWN POINT TEL. CORP. DEPOSIT TELEPHONE CO. INC. DUNKIRK AND FREDONIA TEL. CO. EDWARDS TELEPHONE CO. INC. EMPIRE TELEPHONE CORP - NEW YORK THE FISHERS ISLAND TEL. CO. GERMANTOWN TEL. CO., INC. HANCOCK TEL. CONY FRONTIER COMM. OF NY, INC. MARGARETVILLE TEL. CO. INC. MIDDLEBURGH TELEPHONE CO. ALLTEL NEW YORK INC JAMESTOWN OGDEN TELEPHONE COMPANY - NY ONEIDA COUNTY RURAL TEL. CO. ALLTEL NY INC RED JACKET ORISKANY FALLS TEL. CORP. PATTERSONVILLE TEL. CO. FRONTIER CORP. FRONTIER COMM. OF SYLVAN LAKE, INC. TOWNSHIP TEL. CO., INC.	19,321 25,812 17,482 34,861 14,752 6,080 108,617 3,262 32,792 35,140 10,282 27,081 890 10,378 6,314 465,995 9,365 31,627 86,556 9,886 8,139 81,189 51,153 9,685 9,624 2,418 4,979 12,542 489,164 30,724 63,954 16,395	14,015 21,316 28,530 16,686 37,655 14,512 5,903 93,968 3,337 28,758 32,368 12,475 27,128 924 10,899 5,999 516,801 9,854 29,058 88,731 10,379 8,399 88,852 52,052 9,077 9,516 2,965 5,531 14,128 973,000 32,442 66,375 14,619	16,281 21,668 29,842 20,387 37,859 15,606 6,550  83,055 3,449 34,632 34,064 14,091 29,197 908 10,792 6,207 542,088 9,598 29,544 94,198 10,722 8,859 89,953 52,052 8,768 11,923 3,051 6,321 15,018 1,011,857 36,292 69,790 20,965	20,499 33,139 31,493 24,603 39,812 17,694 6,302  81,645 3,606 35,913 34,312 19,809 34,021 1,042 12,023 6,672 548,721 11,364 30,320 87,264 13,240 9,416 90,931 52,052 9,717 12,612 3,232 6,505 17,648 901,051 50,582 72,244 22,943
150071 150072 150073 150077 150078 150079 150081 150084 150085 150089 150092 150093 150095 150099 150100 150104 150105 150106 150107 150108 150109 150110 150111 150113 150114 150116 150118 150116 150118 150121 150122 150128 150129 150131	2 2 2 2 2 2 2 2 2 2 2 2 2 2 2 2 2 2 2	ARMSTRONG TEL. CONY AU SABLE VALLEY TEL. CO. INC. BERKSHIRE TEL. CORP. CHAMPLAIN TEL. CO. CHAUTAUQUA & ERIE TEL. CORP. CHAZY & WESTPORT TEL. CORP. CITIZENS TEL. CO. OF HAMMOND, NY  NEW YORK (CONT.)  TACONIC TEL. CORP. CROWN POINT TEL. CORP. DEPOSIT TELEPHONE CO. INC. DUNKIRK AND FREDONIA TEL. CO. EDWARDS TELEPHONE CO. INC. EMPIRE TELEPHONE CORP - NEW YORK THE FISHERS ISLAND TEL. CO. GERMANTOWN TEL. CO., INC. HANCOCK TEL. CONY FRONTIER COMM. OF NY, INC. MARGARETVILLE TEL. CO. INC. MIDDLEBURGH TELEPHONE CO. ALLTEL NEW YORK INC FULTON NEWPORT TEL. CO., INC. NICHOLVILLE TEL. CO. INC. ALLTEL NEW YORK INC JAMESTOWN OGDEN TELEPHONE COMPANY - NY ONEIDA COUNTY RURAL TEL. CO. ALLTEL NY INC RED JACKET ORISKANY FALLS TEL. CORP. PATTERSONVILLE TEL. CO. FRONTIER COMM. OF SENECA GORHAM, INC. FRONTIER COMM. OF SYLVAN LAKE, INC. TOWNSHIP TEL. CO., INC. TRUMANSBURG HOME TEL. CO. TRUMANSBURG HOME TEL. CO.	19,321 25,812 17,482 34,861 14,752 6,080 108,617 3,262 32,792 35,140 10,282 27,081 890 10,378 6,314 465,995 9,365 31,627 86,556 9,886 8,139 81,189 51,153 9,685 9,624 2,418 4,979 12,542 489,164 30,724 63,954 16,395 22,985	14,015 21,316 28,530 16,686 37,655 14,512 5,903 93,968 3,337 28,758 32,368 12,475 27,128 924 10,899 5,999 516,801 9,854 29,058 88,731 10,379 8,399 88,852 52,052 9,077 9,516 2,965 5,531 14,128 973,000 32,442 66,375 14,619 24,273	16,281 21,668 29,842 20,387 37,859 15,606 6,550  83,055 3,449 34,632 34,064 14,091 29,197 908 10,792 6,207 542,088 9,598 29,544 94,198 10,722 8,859 89,953 52,052 8,768 11,923 3,051 6,321 15,018 1,011,857 36,292 69,790 20,965 23,829	20,499 33,139 31,493 24,603 39,812 17,694 6,302  81,645 3,606 35,913 34,312 19,809 34,021 1,042 12,023 6,672 548,721 11,364 30,320 87,264 13,240 9,416 90,931 52,052 9,717 12,612 3,232 6,505 17,648 901,051 50,582 72,244 22,943 26,271
150071 150072 150073 150077 150078 150079 150081 150084 150085 150089 150091 150092 150093 150095 150097 150100 150104 150105 150106 150107 150108 150109 150110 150111 150113 150114 150113 150114 150115	2 2 2 2 2 2 2 2 2 2 2 2 2 2 2 2 2 2 2	ARMSTRONG TEL. CONY AU SABLE VALLEY TEL. CO. INC. BERKSHIRE TEL. CORP. CHAMPLAIN TEL. CO. CHAUTAUQUA & ERIE TEL. CORP. CHAZY & WESTPORT TEL. CORP. CITIZENS TEL. CO. OF HAMMOND, NY NEW YORK (CONT.) TACONIC TEL. CORP. CROWN POINT TEL. CORP. DEPOSIT TELEPHONE CO. INC. DUNKIRK AND FREDONIA TEL. CO. EDWARDS TELEPHONE CO. INC. EMPIRE TELEPHONE CORP - NEW YORK THE FISHERS ISLAND TEL. CO. GERMANTOWN TEL. CO., INC. HANCOCK TEL. CONY FRONTIER COMM. OF NY, INC. MARGARETVILLE TEL. CO. INC. MIDDLEBURGH TELEPHONE CO. ALLTEL NEW YORK INC FULTON NEWPORT TEL. CO., INC. NICHOLVILLE TEL. CO. INC. ALLTEL NEW YORK INC JAMESTOWN OGDEN TELEPHONE COMPANY - NY ONEIDA COUNTY RURAL TEL. CO. ALLTEL NY INC RED JACKET ORISKANY FALLS TEL. CORP. PATTERSONVILLE TEL. CO. FRONTIER CORP. FRONTIER COMM. OF SENECA GORHAM, INC. FRONTIER COMM. OF SYLVAN LAKE, INC. TOWNSHIP TEL. CO., INC. TRUMANSBURG HOME TEL. CO. VERNON TEL. CO., INC.	19,321 25,812 17,482 34,861 14,752 6,080 108,617 3,262 32,792 35,140 10,282 27,081 890 10,378 6,314 465,995 9,365 31,627 86,556 9,886 8,139 81,189 51,153 9,685 9,624 2,418 4,979 12,542 489,164 30,724 63,954 16,395 22,985 8,661	14,015 21,316 28,530 16,686 37,655 14,512 5,903 93,968 3,337 28,758 32,368 12,475 27,128 924 10,899 5,999 516,801 9,854 29,058 88,731 10,379 8,399 88,852 52,052 9,077 9,516 2,965 5,531 14,128 973,000 32,442 66,375 14,619 24,273 8,760	16,281 21,668 29,842 20,387 37,859 15,606 6,550  83,055 3,449 34,632 34,064 14,091 29,197 908 10,792 6,207 542,088 9,598 29,544 94,198 10,722 8,859 89,953 52,052 8,768 11,923 3,051 6,321 15,018 1,011,857 36,292 69,790 20,965 23,829 13,481	20,499 33,139 31,493 24,603 39,812 17,694 6,302  81,645 3,606 35,913 34,312 19,809 34,021 1,042 12,023 6,672 548,721 11,364 30,320 87,264 13,240 9,416 90,931 52,052 9,717 12,612 3,232 6,505 17,648 901,051 50,582 72,244 22,943 26,271 15,637
150071 150072 150073 150077 150078 150079 150081 150084 150085 150089 150091 150092 150099 150100 150104 150105 150106 150107 150108 150109 150110 150111 150113 150114 150116 150118 150118 150122 150128 150129 150133 150135	2 2 2 2 2 2 2 2 2 2 2 2 2 2 2 2 2 2 2	ARMSTRONG TEL. CONY AU SABLE VALLEY TEL. CO. INC. BERKSHIRE TEL. CORP. CHAMPLAIN TEL. CO. CHAUTAUQUA & ERIE TEL. CORP. CHAZY & WESTPORT TEL. CORP. CITIZENS TEL. CO. OF HAMMOND, NY NEW YORK (CONT.) TACONIC TEL. CORP. CROWN POINT TEL. CORP. DEPOSIT TELEPHONE CO. INC. DUNKIRK AND FREDONIA TEL. CO. EDWARDS TELEPHONE CO. INC. EMPIRE TELEPHONE CO. INC. EMPIRE TELEPHONE CO., INC. HANCOCK TEL. CONY FRONTIER COMM. OF NY, INC. MARGARETVILLE TEL. CO. INC. MIDDLEBURGH TELEPHONE CO. ALLTEL NEW YORK INC FULTON NEWPORT TEL. CO., INC. NICHOLVILLE TEL. CO. INC. ALLTEL NEW YORK INC JAMESTOWN OGDEN TELEPHONE COMPANY - NY ONEIDA COUNTY RURAL TEL. CO. ALLTEL NY INC RED JACKET ORISKANY FALLS TEL. CO.P. PATTERSONVILLE TEL CO. FORD. PRONTIER COMM. OF SYLVAN LAKE, INC. TOWNSHIP TEL. CO, INC. FRONTIER COMM. OF SYLVAN LAKE, INC. TOWNSHIP TEL. CO., INC. WARWICK VALLEY TEL. CONY	19,321 25,812 17,482 34,861 14,752 6,080 108,617 3,262 32,792 35,140 10,282 27,081 890 10,378 6,314 465,995 9,365 31,627 86,556 9,886 8,139 81,189 51,153 9,685 9,624 2,418 4,979 12,542 489,164 30,724 63,954 16,395 22,985 8,661 59,239	14,015 21,316 28,530 16,686 37,655 14,512 5,903 93,968 3,337 28,758 32,368 12,475 27,128 924 10,899 5,999 516,801 9,854 29,058 88,731 10,379 8,399 88,852 52,052 9,077 9,516 2,965 5,531 14,128 973,000 32,442 66,375 14,619 24,273 8,760 64,942	16,281 21,668 29,842 20,387 37,859 15,606 6,550  83,055 3,449 34,632 34,064 14,091 29,197 908 10,792 6,207 542,088 9,598 29,544 94,198 10,722 8,859 89,953 52,052 8,768 11,923 3,051 6,321 15,018 1,011,857 36,292 69,790 20,965 23,829 13,481 71,869	20,499 33,139 31,493 24,603 39,812 17,694 6,302  81,645 3,606 35,913 34,312 19,809 34,021 1,042 12,023 6,672 548,721 11,364 30,320 87,264 13,240 9,416 90,931 52,052 9,717 12,612 3,232 6,505 17,648 901,051 50,582 72,244 22,943 26,271 15,637 71,869
150071 150072 150073 150077 150078 150079 150081 150084 150085 150089 150091 150092 150093 150095 150097 150100 150104 150105 150107 150108 150109 150110 150111 150111 150113 150114 150116 150118 150122 150128 150129 150123 15	2 2 2 2 2 2 2 2 2 2 2 2 2 2 2 2 2 2 2	ARMSTRONG TEL. CONY AU SABLE VALLEY TEL. CO. INC. BERKSHIRE TEL. CORP. CHAMPLAIN TEL. CO. CHAUTAUQUA & ERIE TEL. CORP. CHAZY & WESTPORT TEL. CORP. CITIZENS TEL. CO. OF HAMMOND, NY NEW YORK (CONT.)  TACONIC TEL. CORP. CROWN POINT TEL. CORP. DEPOSIT TELEPHONE CO. INC. DUNKIRK AND FREDONIA TEL. CO. EDWARDS TELEPHONE CORP. THE FISHERS ISLAND TEL. CO. GERMANTOWN TEL. CO., INC. HANCOCK TEL. CONY FRONTIER COMM. OF NY, INC. MARGARETVILLE TEL. CO. INC. MIDDLEBURGH TELEPHONE CO. ALLTEL NEW YORK INC FULTON NEWPORT TEL. CO., INC. ALLTEL NEW YORK INC JAMESTOWN OGDEN TELEPHONE COMPANY - NY ONEIDA COUNTY RURAL TEL. CO. ALLTEL NY INC RED JACKET ORISKANY FALLS TEL. CORP. PATTERSONVILLE TEL. CO. FRONTIER COMM. OF SYLVAN LAKE, INC. TOWNSHIP TEL. CO, INC. FRONTIER COMM. OF SYLVAN LAKE, INC. TOWNSHIP TEL. CO, INC. TRUMANSBURG HOME TEL. CONY CITIZENS TELECOMM. CO. OF NY-NY	19,321 25,812 17,482 34,861 14,752 6,080 108,617 3,262 32,792 35,140 10,282 27,081 890 10,378 6,314 465,995 9,365 31,627 86,556 9,886 8,139 81,189 51,153 9,685 9,624 2,418 4,979 12,542 489,164 30,724 63,954 16,395 22,985 8,661 59,239 809,261	14,015 21,316 28,530 16,686 37,655 14,512 5,903 93,968 3,337 28,758 32,368 12,475 27,128 924 10,899 5,999 516,801 9,854 29,058 88,731 10,379 8,399 88,852 52,052 9,077 9,516 2,965 5,531 14,128 973,000 32,442 66,375 14,619 24,273 8,760 64,942 813,216	16,281 21,668 29,842 20,387 37,859 15,606 6,550  83,055 3,449 34,632 34,064 14,091 29,197 908 10,792 6,207 542,088 9,598 29,544 94,198 10,722 8,859 89,953 52,052 8,768 11,923 3,051 6,321 15,018 1,011,857 36,292 69,790 20,965 23,829 13,481 71,869 1,368,920	20,499 33,139 31,493 24,603 39,812 17,694 6,302  81,645 3,606 35,913 34,312 19,809 34,021 1,042 12,023 6,672 548,721 11,364 30,320 87,264 13,240 9,416 90,931 52,052 9,717 12,612 3,232 6,505 17,648 901,051 50,582 72,244 22,943 26,271 15,637 71,869 978,676
150071 150072 150073 150077 150078 150079 150081 150084 150085 150089 150091 150092 150099 150100 150104 150105 150106 150107 150108 150109 150110 150111 150113 150114 150116 150118 150118 150122 150128 150129 150133 150135	2 2 2 2 2 2 2 2 2 2 2 2 2 2 2 2 2 2 2	ARMSTRONG TEL. CONY AU SABLE VALLEY TEL. CO. INC. BERKSHIRE TEL. CORP. CHAMPLAIN TEL. CO. CHAUTAUQUA & ERIE TEL. CORP. CHAZY & WESTPORT TEL. CORP. CITIZENS TEL. CO. OF HAMMOND, NY NEW YORK (CONT.) TACONIC TEL. CORP. CROWN POINT TEL. CORP. DEPOSIT TELEPHONE CO. INC. DUNKIRK AND FREDONIA TEL. CO. EDWARDS TELEPHONE CO. INC. EMPIRE TELEPHONE CO. INC. EMPIRE TELEPHONE CO., INC. HANCOCK TEL. CONY FRONTIER COMM. OF NY, INC. MARGARETVILLE TEL. CO. INC. MIDDLEBURGH TELEPHONE CO. ALLTEL NEW YORK INC FULTON NEWPORT TEL. CO., INC. NICHOLVILLE TEL. CO. INC. ALLTEL NEW YORK INC JAMESTOWN OGDEN TELEPHONE COMPANY - NY ONEIDA COUNTY RURAL TEL. CO. ALLTEL NY INC RED JACKET ORISKANY FALLS TEL. CO.P. PATTERSONVILLE TEL CO. FORD. PRONTIER COMM. OF SYLVAN LAKE, INC. TOWNSHIP TEL. CO, INC. FRONTIER COMM. OF SYLVAN LAKE, INC. TOWNSHIP TEL. CO., INC. WARWICK VALLEY TEL. CONY	19,321 25,812 17,482 34,861 14,752 6,080 108,617 3,262 32,792 35,140 10,282 27,081 890 10,378 6,314 465,995 9,365 31,627 86,556 9,886 8,139 81,189 51,153 9,685 9,624 2,418 4,979 12,542 489,164 30,724 63,954 16,395 22,985 8,661 59,239	14,015 21,316 28,530 16,686 37,655 14,512 5,903 93,968 3,337 28,758 32,368 12,475 27,128 924 10,899 5,999 516,801 9,854 29,058 88,731 10,379 8,399 88,852 52,052 9,077 9,516 2,965 5,531 14,128 973,000 32,442 66,375 14,619 24,273 8,760 64,942	16,281 21,668 29,842 20,387 37,859 15,606 6,550  83,055 3,449 34,632 34,064 14,091 29,197 908 10,792 6,207 542,088 9,598 29,544 94,198 10,722 8,859 89,953 52,052 8,768 11,923 3,051 6,321 15,018 1,011,857 36,292 69,790 20,965 23,829 13,481 71,869	20,499 33,139 31,493 24,603 39,812 17,694 6,302  81,645 3,606 35,913 34,312 19,809 34,021 1,042 12,023 6,672 548,721 11,364 30,320 87,264 13,240 9,416 90,931 52,052 9,717 12,612 3,232 6,505 17,648 901,051 50,582 72,244 22,943 26,271 15,637 71,869

SACODE	TYPE	NAME BY STUDY AREA (IN THOUSANDS)	1995	1996	1997	1998
154534 155130	1 1	CITIZENS TELECOMM. CO. OF NY-WEST. CNTY NEW YORK TEL.	65,359 10,657,226	59,931 12,416,719	95,665 17,162,268	82,623 17,303,932
TOTAL		NORTH CAROLINA	8,017,265	8,101,128	8,585,434	8,877,637
230468	2	ATLANTIC TEL. MEMB. CORP.	63,381	70,184	78,320	80,862
230469	2	BARNARDSVILLE TEL. CO.	1,660	1,732	1,784	1,460
230470	1	CAROLINA TEL. & TEL. CO.	2,149,265	2,239,422	2,499,597	2,462,062
230471	2	CENTRAL TEL. CO NORTH CAROLINA	620,175	670,519	744,678	766,804
230473	2	CITIZENS TEL. CONC	33,278	41,833	47,877	50,989
230474 230476	2 2	THE CONCORD TEL. CO. ALLTEL CAROLINA INC NORTH	156,669	161,070 256,697	170,527	182,631 256,674
230470	1	GTE SOUTH INC NORTH CAROLINA	281,576 312,148	327,020	250,330 339,392	339,018
230483	2	LEXCOM TELEPHONE COMPANY	0	0	105,152	124,171
230498	2	SALUDA MOUNTAIN TEL. CO.	2,363	2,545	3,179	2,854
230502	2	STAR TEL. MEMB. CORP.	75,647	79,866	84,117	88,164
230509	1	CONTEL OF NC, INC. DBA GTE NC	161,063	248,688	380,861	475,269
230510	2	WILKES TEL. MEMB. CORP.	16,307	15,505	15,198	13,215
235193	1	SOUTHERN BELL-NC	4,143,734	3,986,045	3,864,421	4,033,463
TOTAL		NORTH DAKOTA	694,945	716,764	706,300	639,557
381447	2	CONTEL OF ND, INC., DBA GTE ND	33,749	46,869	48,514	43,807
381604	2	BEK COMMUNICATIONS COOPERATIVE	11,949	17,786	19,911	19,452
381607	2	CONSOLIDATED TELEPHONE COOPERATIVE	10,001	19,816	20,111	19,309
381610	2 2	DAKOTA CENTRAL RURAL TEL COOP ASSN	6,977	15,686	15,690	13,748
381616 381617	2	INTER-COMMUNITY TELEPHONE COMPANY MIDSTATE TELEPHONE COMPANY	4,823 4,965	8,858 4,716	9,945 4,596	10,584 4,305
381630	2	POLAR COMMUNICATIONS MUTUAL AID CORP	21,871	20,808	22,057	25,309
381632	2	RESERVATION TELEPHONE COOPERATIVE	13,610	21,295	22,200	19,421
381634	2	SOURIS RIVER TELECOMMUNICATIONS COOPERATIVE	30,779	30,311	29,039	26,713
381637	2	WEST RIVER MUTUAL AID TELEPHONE CORP	25,682	32,643	39,555	42,255
385144	1	NORTHWESTERN BELL-NORTH DAKOTA	530,538	497,976	474,682	414,655
TOTAL		NORTHERN MARIANA ISLANDS	12,030	12,030	9,349	12,516
653700	1	MICRONESIAN TELECOMMUNICATIONS CORPORATION	12,030	12,030	9,349	12,516
TOTAL		OHIO	12,205,842	13,337,119	14,371,485	15,998,200
300597	2	CHILLICOTHE TEL. CO.	81,261	71,413	57,452	42,383
300598	2	MCCLURE TEL. CO.	3,015	3,293	3,711	3,764
300607	2	CONTINENTAL TEL. CO. OF OHIO	7,819	8,000	9,514	9,517
300612	2	THE FARMERS MUTUAL TEL CO - OKOLONA, OH	1,368	1,217	1,278	1,178
300613	2	LITTLE MIAMI COMM. CORP.	10,002	9,989	10,281	11,358
300615	1	OHIO (CONT.) GTE NORTH INC OHIO	2,186,005	2,254,508	2,296,670	2,332,171
300630	2	CENTRAL TELEPHONE COMPANY OF OHIO	191,321	214,759	231,697	241,804
300644	2	THE NOVA TEL. CO.	5,087	5,057	5,809	5,799
300658	2	SYCAMORE TEL. CO.	7,594	7,437	6,605	6,016
300661	1	UNITED TEL. CO. OF OHIO	1,630,574	1,642,864	1,787,764	2,803,093
300665	2	ALLTEL OHIO INC - WESTERN OHIO	210,964	222,208	244,911	236,855
300666	2	WESTERN RESERVE TEL. CO.	357,206	358,723	380,746	375,171
300682	2	C, C & S TELCO, INC OHIO	1,046	1,169	1,292	1,066
305062 305150	1 1	CINCINNATI BELL-OHIO OHIO BELL TEL CO	742,452 6,770,128	787,616 7,748,867	884,406 8,449,350	865,790 9,062,233
303130	1	OHO BELL TEL CO	0,770,128	7,740,007	6,449,330	9,002,233
TOTAL		OKLAHOMA	3,354,855	3,693,220	4,248,282	4,622,680
431788	2	KANOKLA TELEPHONE ASSN.INC OK	4,277	4,310	4,594	4,526
431831	2	SOUTH CENTRAL TEL. ASSN., INCOK	1,079	958	965	1,142
431965	2	ALLTEL OKLAHOMA, INC.	53,094	55,192	56,962	67,268
431966 431969	2 2	ATLAS TELEPHONE CO. BIXBY TELEPHONE CO.	8,047 7,279	7,427 7,759	8,951 8,714	8,904 12,475
431974	2	CANADIAN VALLEY TELEPHONE CO.	5,102	5,297	5,818	6,889
431976	2	CARNEGIE TELEPHONE CO.INC.	5,767	5,751	5,785	1,037
431977	2	CENTRAL OKLAHOMA TELEPHONE CO.	11,285	11,296	11,331	11,397
431979	2	CHEROKEE TELEPHONE CO.	14,300	14,717	14,753	16,116
431980	2	CHICKASAW TELEPHONE CO.	34,862	35,353	34,589	35,561
431981	2	CHOUTEAU TELEPHONE CO.	11,329	11,329	15,631	15,876
431984	2	OKLAHOMA COMMUNICATION SYSTEMS INC.	29,790	33,731	36,924	41,418
431985	2	CROSS TELEPHONE CO.	32,828	31,625	29,727	38,760
431988	2 2	DOBSON TELEPHONE CO.	11,462	14,565	18,202	23,994
431994 431995	2	GRAND TELEPHONE CO. INC. HINTON TELEPHONE CO.	11,145 12,537	15,852 12,147	16,267 10,312	15,396 11,206
432006	2	MCLOUD TELEPHONE CO.	40,422	27,641	32,784	35,578
432010	2	MID-AMERICA TEL.,INC.	8,630	9,816	8,384	10,632
432011	2	OKLAHOMA ALLTEL, INC.	50,407	52,653	59,819	71,117
432013	2	OKLAHOMA TELEPHONE & TELEGRAPH INC.	7,592	9,409	10,127	12,873
432014	2	OKLAHOMA WESTERN TELEPHONE CO.	11,988	11,737	11,227	10,382
432016	2	PANHANDLE TELEPHONE COOPERATIVE INC.	42,187	45,899	46,856	43,044
432017	2	PINE TELEPHONE CO INC- OK	12,194	15,081	17,073	33,567

		BY STUDY AREA (IN THOUSAND	S)			
SACODE	TYPE	NAME	1995	1996	1997	1998
432018	2	PIONEER TEL. COOP. INC.	216,123	229,322	258,376	288,278
432020	2	POTTAWATOMIE TELEPHONE CO.	8,901	7,867	8,431	8,083
432022	2	SALINA-SPAVINAW TEL. CO.,INC.	24,977	25,298	20,570	38,884
432025	2	SOUTHWEST OKLAHOMA TEL. CO.	3,763	4,281	4,100	4,457
432029	2	TERRAL TEL. CO.	548	835	1,054	1,054
432030	2	TOTAH TELEPHONE CO. INC.	10,367	10,467	10,734	12,461
432032 432034	2 2	VALLIANT TELEPHONE COMPANY WYANDOTTE TELEPHONE COMPANY	5,912	7,238	9,049	10,506
432034	1	GTE SOUTHWEST INC OKLAHOMA	2,291 208,935	2,734 198,275	2,638 219,609	3,618 229,579
435215	1	SOUTHWEST INC OKLAHOMA SOUTHWESTERN BELL-OKLAHOMA	2,445,435	2,767,357	3,247,925	3,496,603
433213	•	SOCIII WESTERIA DEEE OREI II OWIA	2,443,433	2,707,337	3,241,723	3,470,003
TOTAL		OREGON	3,069,913	3,162,229	3,234,219	3,451,162
532226	2	MIDVALE TEL. EXCH. INC OR	809	701	748	533
532359	2	BEAVER CREEK COOPERATIVE TEL. CO.	7,539	7,635	7,725	7,304
532361	2	CENTURYTEL OF EASTERN OREGON	148,962	186,605	183,877	198,212
532362	2	CANBY TELEPHONE ASSOCIATION	14,959	16,118	16,570	16,427
532363	2	CLEAR CREEK MUTUAL TELEPHONE CO.	4,248	4,374	4,279	4,317
532364	2	COLTON TELEPHONE COMPANY	6,605	6,989	6,641	6,502
532369	2	EAGLE TELEPHONE SYSTEM INC.	1,366	1,470	1,378	1,275
532371	2	CASCADE UTILITIES INC.	14,079	13,511	12,585	11,277
532375	2	ROOME TELECOMMUNICATIONS INC.	3,515	3,881	4,408	4,318
532376	2	HELIX TELEPHONE COMPANY	1,243	1,267	1,254	1,177
532377	2	HOME TELEPHONE COMPANY TRANS CASCADES TELEPHONE COMPANY	2,669	2,713	2,853	3,006
532378 532383	2 2	TRANS-CASCADES TELEPHONE COMPANY MOLALLA TELEPHONE COMPANY	702 25,914	734 26,973	820 27,860	550 24,685
532384	2	MONITOR COOPERATIVE TELEPHONE CO	3,709	3,816	3,853	3,974
532385	2	MONROE TELEPHONE COMPANY	4,254	4,075	2,984	2,914
532387	2	NEHALEM TELEPHONE AND TELEGRAPH	7,982	8,710	8,883	8,963
532388	2	NORTH STATE TELEPHONE COMPANY - OR	2,359	2,477	2,508	2,373
532389	2	OREGON TELEPHONE CORPORATION	8,124	8,220	8,143	6,475
532390	2	OREGON-IDAHO UTILITIES, INC.	1,494	1,514	1,630	1,684
532392	2	PINE TELEPHONE SYSTEM INC OR	2,029	1,967	1,951	1,816
532393	2	PIONEER TELEPHONE COOPERATIVE	38,609	38,011	38,565	38,539
532397	2	SCIO MUTUAL TEL. ASSOCIATION	7,850	8,075	6,473	6,135
532400	2	UNITED TELEPHONE CO OF THE NW - OR	173,034	173,034	202,551	318,166
532404	2	ASOTIN TELEPHONE COMPANY - OREGON	334	375	351	324
532416	1	GTE NORTHWEST INC OREGON	514,812	564,517	649,091	739,200
_						
522.45.6	2	OREGON (CONT.)	15.101	12.004	14.027	15 200
532456	2	OREGON (CONT.) MALHEUR HOME TELEPHONE COMPANY	15,101	13,904	14,927	15,399
533401	2	OREGON (CONT.)  MALHEUR HOME TELEPHONE COMPANY CITIZENS TELECOMMUNICATIONS COMPANY OF OREGON	35,572	36,814	47,714	37,231
		OREGON (CONT.) MALHEUR HOME TELEPHONE COMPANY				
533401 535163	2	OREGON (CONT.)  MALHEUR HOME TELEPHONE COMPANY CITIZENS TELECOMMUNICATIONS COMPANY OF OREGON PACIFIC NORTHWEST BELL-OREGON	35,572 2,022,038	36,814 2,023,749	47,714 1,973,598	37,231 1,988,385
533401	2	OREGON (CONT.)  MALHEUR HOME TELEPHONE COMPANY CITIZENS TELECOMMUNICATIONS COMPANY OF OREGON PACIFIC NORTHWEST BELL-OREGON  PENNSYLVANIA	35,572 2,022,038 15,683,717	36,814 2,023,749 17,042,992	47,714 1,973,598 18,296,644	37,231 1,988,385 20,242,011
533401 535163 TOTAL	2	OREGON (CONT.)  MALHEUR HOME TELEPHONE COMPANY CITIZENS TELECOMMUNICATIONS COMPANY OF OREGON PACIFIC NORTHWEST BELL-OREGON	35,572 2,022,038 15,683,717 12,138	36,814 2,023,749 17,042,992 9,339	47,714 1,973,598	37,231 1,988,385
533401 535163 TOTAL 170149	2 1 2	OREGON (CONT.)  MALHEUR HOME TELEPHONE COMPANY CITIZENS TELECOMMUNICATIONS COMPANY OF OREGON PACIFIC NORTHWEST BELL-OREGON  PENNSYLVANIA BREEZEWOOD TELEPHONE COMPANY	35,572 2,022,038 15,683,717	36,814 2,023,749 17,042,992	47,714 1,973,598 18,296,644 9,742	37,231 1,988,385 20,242,011 9,931
533401 535163 TOTAL 170149 170152	2 1 2 2	OREGON (CONT.)  MALHEUR HOME TELEPHONE COMPANY CITIZENS TELECOMMUNICATIONS COMPANY OF OREGON PACIFIC NORTHWEST BELL-OREGON  PENNSYLVANIA BREEZEWOOD TELEPHONE COMPANY CANTON TELEPHONE COMPANY	35,572 2,022,038 15,683,717 12,138 9,135	36,814 2,023,749 17,042,992 9,339 7,564	47,714 1,973,598 18,296,644 9,742 7,964	37,231 1,988,385 20,242,011 9,931 8,127
533401 535163 TOTAL 170149 170152 170168 170169 170170	2 1 2 2 2 1 1	OREGON (CONT.)  MALHEUR HOME TELEPHONE COMPANY CITIZENS TELECOMMUNICATIONS COMPANY OF OREGON PACIFIC NORTHWEST BELL-OREGON  PENNSYLVANIA BREEZEWOOD TELEPHONE COMPANY CANTON TELEPHONE COMPANY ENTERPRISE TELEPHONE COMPANY GTE NORTH INC PENNSYLVANIA CONTEL OF PA, INC. DBA GTE PA	35,572 2,022,038 15,683,717 12,138 9,135 65,823 1,041,180 162,849	36,814 2,023,749 17,042,992 9,339 7,564 64,383 1,076,155 163,168	47,714 1,973,598 18,296,644 9,742 7,964 67,663 1,178,458 184,525	37,231 1,988,385 20,242,011 9,931 8,127 68,524 1,233,730 197,212
533401 535163 TOTAL 170149 170152 170168 170169 170170 170176	2 1 2 2 2 2 1 1 2	OREGON (CONT.)  MALHEUR HOME TELEPHONE COMPANY CITIZENS TELECOMMUNICATIONS COMPANY OF OREGON PACIFIC NORTHWEST BELL-OREGON  PENNSYLVANIA BREEZEWOOD TELEPHONE COMPANY CANTON TELEPHONE COMPANY ENTERPRISE TELEPHONE COMPANY GTE NORTH INC PENNSYLVANIA CONTEL OF PA, INC. DBA GTE PA ALLTEL PENNSYLVANIA INC.	35,572 2,022,038 15,683,717 12,138 9,135 65,823 1,041,180 162,849 617,266	36,814 2,023,749 17,042,992 9,339 7,564 64,383 1,076,155 163,168 636,181	47,714 1,973,598 18,296,644 9,742 7,964 67,663 1,178,458 184,525 672,317	37,231 1,988,385 20,242,011 9,931 8,127 68,524 1,233,730 197,212 681,922
533401 535163 TOTAL 170149 170152 170168 170169 170170 170176 170177	2 1 2 2 2 2 1 1 2 2 2	OREGON (CONT.)  MALHEUR HOME TELEPHONE COMPANY CITIZENS TELECOMMUNICATIONS COMPANY OF OREGON PACIFIC NORTHWEST BELL-OREGON  PENNSYLVANIA  BREEZEWOOD TELEPHONE COMPANY CANTON TELEPHONE COMPANY ENTERPRISE TELEPHONE COMPANY GTE NORTH INC PENNSYLVANIA CONTEL OF PA, INC. DBA GTE PA ALLTEL PENNSYLVANIA INC. LACKAWAXEN TEL. CO.	35,572 2,022,038 15,683,717 12,138 9,135 65,823 1,041,180 162,849 617,266 6,636	36,814 2,023,749 17,042,992 9,339 7,564 64,383 1,076,155 163,168 636,181 8,122	47,714 1,973,598 18,296,644 9,742 7,964 67,663 1,178,458 184,525 672,317 7,301	37,231 1,988,385 20,242,011 9,931 8,127 68,524 1,233,730 197,212 681,922 8,122
533401 535163 TOTAL 170149 170152 170168 170169 170170 170176 170177 170178	2 1 2 2 2 2 1 1 2 2 2 2	OREGON (CONT.)  MALHEUR HOME TELEPHONE COMPANY CITIZENS TELECOMMUNICATIONS COMPANY OF OREGON PACIFIC NORTHWEST BELL-OREGON  PENNSYLVANIA BREEZEWOOD TELEPHONE COMPANY CANTON TELEPHONE COMPANY ENTERPRISE TELEPHONE COMPANY GTE NORTH INC PENNSYLVANIA CONTEL OF PA, INC. DBA GTE PA ALLTEL PENNSYLVANIA INC. LACKAWAXEN TEL. CO. FRONTIER COMMLAKEWOOD, INC.	35,572 2,022,038 15,683,717 12,138 9,135 65,823 1,041,180 162,849 617,266 6,636 5,592	36,814 2,023,749 17,042,992 9,339 7,564 64,383 1,076,155 163,168 636,181 8,122 5,739	47,714 1,973,598 18,296,644 9,742 7,964 67,663 1,178,458 184,525 672,317 7,301 6,172	37,231 1,988,385 20,242,011 9,931 8,127 68,524 1,233,730 197,212 681,922 8,122 6,078
533401 535163 TOTAL 170149 170152 170168 170169 170170 170177 170178 170183	2 1 2 2 2 2 1 1 2 2 2 2 2 2 2 2 2 2 2 2	OREGON (CONT.)  MALHEUR HOME TELEPHONE COMPANY CITIZENS TELECOMMUNICATIONS COMPANY OF OREGON PACIFIC NORTHWEST BELL-OREGON  PENNSYLVANIA BREEZEWOOD TELEPHONE COMPANY CANTON TELEPHONE COMPANY ENTERPRISE TELEPHONE COMPANY GTE NORTH INC PENNSYLVANIA CONTEL OF PA, INC. DBA GTE PA ALLTEL PENNSYLVANIA INC. LACKAWAXEN TEL. CO. FRONTIER COMMLAKEWOOD, INC. MAHANOY & MAHANTONGO TEL. CO.	35,572 2,022,038 15,683,717 12,138 9,135 65,823 1,041,180 162,849 617,266 6,636 5,592 14,436	36,814 2,023,749 17,042,992 9,339 7,564 64,383 1,076,155 163,168 636,181 8,122 5,739 14,509	47,714 1,973,598 18,296,644 9,742 7,964 67,663 1,178,458 184,525 672,317 7,301 6,172 15,374	37,231 1,988,385 20,242,011 9,931 8,127 68,524 1,233,730 197,212 681,922 8,122 6,078 15,862
533401 535163 TOTAL 170149 170152 170168 170169 170170 170176 170177 170178 170183 170189	2 1 2 2 2 1 1 2 2 2 2 2 2 2 2 2 2 2 2 2	OREGON (CONT.)  MALHEUR HOME TELEPHONE COMPANY CITIZENS TELECOMMUNICATIONS COMPANY OF OREGON PACIFIC NORTHWEST BELL-OREGON  PENNSYLVANIA BREEZEWOOD TELEPHONE COMPANY CANTON TELEPHONE COMPANY ENTERPRISE TELEPHONE COMPANY GTE NORTH INC PENNSYLVANIA CONTEL OF PA, INC. DBA GTE PA ALLTEL PENNSYLVANIA INC. LACKAWAXEN TEL. CO. FRONTIER COMMLAKEWOOD, INC. MAHANOY & MAHANTONGO TEL. CO. ARMSTRONG TEL. COPA	35,572 2,022,038 15,683,717 12,138 9,135 65,823 1,041,180 162,849 617,266 6,636 5,592 14,436 10,766	36,814 2,023,749 17,042,992 9,339 7,564 64,383 1,076,155 163,168 636,181 8,122 5,739 14,509 11,860	47,714 1,973,598 18,296,644 9,742 7,964 67,663 1,178,458 184,525 672,317 7,301 6,172 15,374 12,994	37,231 1,988,385 20,242,011 9,931 8,127 68,524 1,233,730 197,212 681,922 8,122 6,078 15,862 11,803
533401 535163 TOTAL 170149 170152 170168 170170 170176 170177 170178 170183 170189 170192	2 1 2 2 2 1 1 2 2 2 2 2 2 2 2 2 2 2 2 2	OREGON (CONT.)  MALHEUR HOME TELEPHONE COMPANY CITIZENS TELECOMMUNICATIONS COMPANY OF OREGON PACIFIC NORTHWEST BELL-OREGON  PENNSYLVANIA BREEZEWOOD TELEPHONE COMPANY CANTON TELEPHONE COMPANY ENTERPRISE TELEPHONE COMPANY GTE NORTH INC PENNSYLVANIA CONTEL OF PA, INC. DBA GTE PA ALLTEL PENNSYLVANIA INC. LACKAWAXEN TEL. CO. FRONTIER COMMLAKEWOOD, INC. MAHANOY & MAHANTONGO TEL. CO. ARMSTRONG TEL. COPA NORTH PENN TEL. CO.	35,572 2,022,038 15,683,717 12,138 9,135 65,823 1,041,180 162,849 617,266 6,636 5,592 14,436 10,766 14,762	36,814 2,023,749 17,042,992 9,339 7,564 64,383 1,076,155 163,168 636,181 8,122 5,739 14,509 11,860 13,681	47,714 1,973,598 18,296,644 9,742 7,964 67,663 1,178,458 184,525 672,317 7,301 6,172 15,374 12,994 14,001	37,231 1,988,385 20,242,011 9,931 8,127 68,524 1,233,730 197,212 681,922 8,122 6,078 15,862 11,803 13,470
533401 535163 TOTAL 170149 170152 170168 170170 170176 170177 170178 170183 170189 170192 170194	2 1 2 2 2 2 1 1 2 2 2 2 2 2 2 2 2 2 2 2	OREGON (CONT.)  MALHEUR HOME TELEPHONE COMPANY CITIZENS TELECOMMUNICATIONS COMPANY OF OREGON PACIFIC NORTHWEST BELL-OREGON  PENNSYLVANIA  BREEZEWOOD TELEPHONE COMPANY CANTON TELEPHONE COMPANY ENTERPRISE TELEPHONE COMPANY GTE NORTH INC PENNSYLVANIA CONTEL OF PA, INC. DBA GTE PA ALLTEL PENNSYLVANIA INC. LACKAWAXEN TEL. CO. FRONTIER COMMLAKEWOOD, INC. MAHANOY & MAHANTONGO TEL. CO. ARMSTRONG TEL. COPA NORTH PENN TEL. CO. FRONTIER COMMOSWAYO RIVER, INC.	35,572 2,022,038 15,683,717 12,138 9,135 65,823 1,041,180 162,849 617,266 6,636 5,592 14,436 10,766 14,762 4,655	36,814 2,023,749 17,042,992 9,339 7,564 64,383 1,076,155 163,168 636,181 8,122 5,739 14,509 11,860 13,681 5,205	47,714 1,973,598 18,296,644 9,742 7,964 67,663 1,178,458 184,525 672,317 7,301 6,172 15,374 12,994 14,001 4,174	37,231 1,988,385 20,242,011 9,931 8,127 68,524 1,233,730 197,212 681,922 8,122 6,078 15,862 11,803 13,470 4,765
533401 535163 TOTAL 170149 170152 170168 170169 170170 170176 170177 170178 170183 170189 170192 170194 170201	2 1 2 2 2 2 1 1 2 2 2 2 2 2 2 2 2 2 2 2	OREGON (CONT.)  MALHEUR HOME TELEPHONE COMPANY CITIZENS TELECOMMUNICATIONS COMPANY OF OREGON PACIFIC NORTHWEST BELL-OREGON  PENNSYLVANIA  BREEZEWOOD TELEPHONE COMPANY CANTON TELEPHONE COMPANY ENTERPRISE TELEPHONE COMPANY GTE NORTH INC PENNSYLVANIA CONTEL OF PA, INC. DBA GTE PA ALLTEL PENNSYLVANIA INC. LACKAWAXEN TEL. CO. FRONTIER COMMLAKEWOOD, INC. MAHANOY & MAHANTONGO TEL. CO. ARMSTRONG TEL. COPA NORTH PENN TEL. CO. FRONTIER COMMOSWAYO RIVER, INC. GTE NORTH, INC PA	35,572 2,022,038 15,683,717 12,138 9,135 65,823 1,041,180 162,849 617,266 6,636 5,592 14,436 10,766 14,762 4,655 81,903	36,814 2,023,749 17,042,992 9,339 7,564 64,383 1,076,155 163,168 636,181 8,122 5,739 14,509 11,860 13,681 5,205 91,172	47,714 1,973,598 18,296,644 9,742 7,964 67,663 1,178,458 184,525 672,317 7,301 6,172 15,374 12,994 14,001 4,174 97,303	37,231 1,988,385 20,242,011 9,931 8,127 68,524 1,233,730 197,212 681,922 8,122 6,078 15,862 11,803 13,470 4,765 105,326
533401 535163 TOTAL 170149 170152 170168 170169 170170 170177 170178 170183 170189 170192 170194 170201 170206	2 1 2 2 2 1 1 2 2 2 2 2 2 2 2 2 2 2 2 2	OREGON (CONT.)  MALHEUR HOME TELEPHONE COMPANY CITIZENS TELECOMMUNICATIONS COMPANY OF OREGON PACIFIC NORTHWEST BELL-OREGON  PENNSYLVANIA  BREEZEWOOD TELEPHONE COMPANY CANTON TELEPHONE COMPANY ENTERPRISE TELEPHONE COMPANY GTE NORTH INC PENNSYLVANIA CONTEL OF PA, INC. DBA GTE PA ALLTEL PENNSYLVANIA INC. LACKAWAXEN TEL. CO. FRONTIER COMMLAKEWOOD, INC. MAHANOY & MAHANTONGO TEL. CO. ARMSTRONG TEL. COPA NORTH PENN TEL. CO. FRONTIER COMMOSWAYO RIVER, INC.	35,572 2,022,038 15,683,717 12,138 9,135 65,823 1,041,180 162,849 617,266 6,636 5,592 14,436 10,766 14,762 4,655 81,903 4,430	36,814 2,023,749 17,042,992 9,339 7,564 64,383 1,076,155 163,168 636,181 8,122 5,739 14,509 11,860 13,681 5,205 91,172 4,920	47,714 1,973,598 18,296,644 9,742 7,964 67,663 1,178,458 184,525 672,317 7,301 6,172 15,374 12,994 14,001 4,174 97,303 5,436	37,231 1,988,385 20,242,011 9,931 8,127 68,524 1,233,730 197,212 681,922 8,122 6,078 15,862 11,803 13,470 4,765 105,326 5,001
533401 535163 TOTAL 170149 170152 170168 170169 170170 170176 170177 170178 170183 170189 170192 170194 170201	2 1 2 2 2 2 1 1 2 2 2 2 2 2 2 2 2 2 2 2	OREGON (CONT.)  MALHEUR HOME TELEPHONE COMPANY CITIZENS TELECOMMUNICATIONS COMPANY OF OREGON PACIFIC NORTHWEST BELL-OREGON  PENNSYLVANIA BREEZEWOOD TELEPHONE COMPANY CANTON TELEPHONE COMPANY ENTERPRISE TELEPHONE COMPANY GTE NORTH INC PENNSYLVANIA CONTEL OF PA, INC. DBA GTE PA ALLTEL PENNSYLVANIA INC. LACKAWAXEN TEL. CO. FRONTIER COMMLAKEWOOD, INC. MAHANOY & MAHANTONGO TEL. CO. ARMSTRONG TEL. COPA NORTH PENN TEL. CO. FRONTIER COMMOSWAYO RIVER, INC. GTE NORTH, INC PA SUGAR VALLEY TEL. CO. UNITED TEL. CO. OF PA	35,572 2,022,038 15,683,717 12,138 9,135 65,823 1,041,180 162,849 617,266 6,636 5,592 14,436 10,766 14,762 4,655 81,903 4,430 1,078,146	36,814 2,023,749 9,339 7,564 64,383 1,076,155 163,168 636,181 8,122 5,739 14,509 11,860 13,681 5,205 91,172 4,920 1,132,720	47,714 1,973,598 18,296,644 9,742 7,964 67,663 1,178,458 184,525 672,317 7,301 6,172 15,374 12,994 14,001 4,174 97,303 5,436 1,207,162	37,231 1,988,385 20,242,011 9,931 8,127 68,524 1,233,730 197,212 681,922 6,078 15,862 11,803 13,470 4,765 105,326 5,001 1,323,198
533401 535163 TOTAL 170149 170152 170168 170169 170170 170177 170178 170183 170189 170192 170194 170206 170209	2 1 2 2 2 1 1 2 2 2 2 2 2 2 2 2 1 2 1 2	OREGON (CONT.)  MALHEUR HOME TELEPHONE COMPANY CITIZENS TELECOMMUNICATIONS COMPANY OF OREGON PACIFIC NORTHWEST BELL-OREGON  PENNSYLVANIA  BREEZEWOOD TELEPHONE COMPANY CANTON TELEPHONE COMPANY ENTERPRISE TELEPHONE COMPANY GTE NORTH INC PENNSYLVANIA CONTEL OF PA, INC. DBA GTE PA ALLTEL PENNSYLVANIA INC. LACKAWAXEN TEL. CO. FRONTIER COMMLAKEWOOD, INC. MAHANOY & MAHANTONGO TEL. CO. ARMSTRONG TEL. COPA NORTH PENN TEL. CO. FRONTIER COMMOSWAYO RIVER, INC. GTE NORTH, INC PA SUGAR VALLEY TEL. CO.	35,572 2,022,038 15,683,717 12,138 9,135 65,823 1,041,180 162,849 617,266 6,636 5,592 14,436 10,766 14,762 4,655 81,903 4,430	36,814 2,023,749 17,042,992 9,339 7,564 64,383 1,076,155 163,168 636,181 8,122 5,739 14,509 11,860 13,681 5,205 91,172 4,920	47,714 1,973,598 18,296,644 9,742 7,964 67,663 1,178,458 184,525 672,317 7,301 6,172 15,374 12,994 14,001 4,174 97,303 5,436	37,231 1,988,385 20,242,011 9,931 8,127 68,524 1,233,730 197,212 681,922 8,122 6,078 15,862 11,803 13,470 4,765 105,326 5,001
533401 535163 TOTAL 170149 170152 170168 170169 170170 170177 170178 170183 170189 170192 170194 170206 170209	2 1 2 2 2 1 1 2 2 2 2 2 2 2 2 2 1 2 1 2	OREGON (CONT.)  MALHEUR HOME TELEPHONE COMPANY CITIZENS TELECOMMUNICATIONS COMPANY OF OREGON PACIFIC NORTHWEST BELL-OREGON  PENNSYLVANIA BREEZEWOOD TELEPHONE COMPANY CANTON TELEPHONE COMPANY ENTERPRISE TELEPHONE COMPANY GTE NORTH INC PENNSYLVANIA CONTEL OF PA, INC. DBA GTE PA ALLTEL PENNSYLVANIA INC. LACKAWAXEN TEL. CO. FRONTIER COMMLAKEWOOD, INC. MAHANOY & MAHANTONGO TEL. CO. ARMSTRONG TEL. COPA NORTH PENN TEL. CO. FRONTIER COMMOSWAYO RIVER, INC. GTE NORTH, INC PA SUGAR VALLEY TEL. CO. UNITED TEL. CO. OF PA	35,572 2,022,038 15,683,717 12,138 9,135 65,823 1,041,180 162,849 617,266 6,636 5,592 14,436 10,766 14,762 4,655 81,903 4,430 1,078,146	36,814 2,023,749 9,339 7,564 64,383 1,076,155 163,168 636,181 8,122 5,739 14,509 11,860 13,681 5,205 91,172 4,920 1,132,720	47,714 1,973,598 18,296,644 9,742 7,964 67,663 1,178,458 184,525 672,317 7,301 6,172 15,374 12,994 14,001 4,174 97,303 5,436 1,207,162	37,231 1,988,385 20,242,011 9,931 8,127 68,524 1,233,730 197,212 681,922 6,078 15,862 11,803 13,470 4,765 105,326 5,001 1,323,198
533401 535163 TOTAL 170149 170152 170168 170170 170176 170177 170178 170183 170189 170192 170194 170201 170206 170209 175000	2 1 2 2 2 1 1 2 2 2 2 2 2 2 2 2 1 2 1 2	OREGON (CONT.)  MALHEUR HOME TELEPHONE COMPANY CITIZENS TELECOMMUNICATIONS COMPANY OF OREGON PACIFIC NORTHWEST BELL-OREGON  PENNSYLVANIA  BREEZEWOOD TELEPHONE COMPANY CANTON TELEPHONE COMPANY ENTERPRISE TELEPHONE COMPANY GTE NORTH INC PENNSYLVANIA CONTEL OF PA, INC. DBA GTE PA ALLTEL PENNSYLVANIA INC. LACKAWAXEN TEL. CO. FRONTIER COMMLAKEWOOD, INC. MAHANOY & MAHANTONGO TEL. CO. ARMSTRONG TEL. COPA NORTH PENN TEL. CO. FRONTIER COMMOSWAYO RIVER, INC. GTE NORTH, INC PA SUGAR VALLEY TEL. CO. UNITED TEL. CO. OF PA BELL OF PENNSYLVANIA	35,572 2,022,038 15,683,717 12,138 9,135 65,823 1,041,180 162,849 617,266 6,636 5,592 14,436 10,766 14,762 4,655 81,903 4,430 1,078,146 12,554,000	36,814 2,023,749 9,339 7,564 64,383 1,076,155 163,168 636,181 8,122 5,739 14,509 11,860 13,681 5,205 91,172 4,920 1,132,720 13,798,274	47,714 1,973,598 18,296,644 9,742 7,964 67,663 1,178,458 184,525 672,317 7,301 6,172 15,374 12,994 14,001 4,174 97,303 5,436 1,207,162 14,806,058	37,231 1,988,385 20,242,011 9,931 8,127 68,524 1,233,730 197,212 681,922 6,078 15,862 11,803 13,470 4,765 105,326 5,001 1,323,198 16,548,941
533401 535163 TOTAL 170149 170152 170168 170169 170170 170176 170177 170178 170183 170189 170192 170194 170201 170206 170209 175000	2 1 2 2 2 2 1 1 2 2 2 2 2 2 2 2 1 2 2 1 2 1 2 1 1 2 1	OREGON (CONT.)  MALHEUR HOME TELEPHONE COMPANY CITIZENS TELECOMMUNICATIONS COMPANY OF OREGON PACIFIC NORTHWEST BELL-OREGON  PENNSYLVANIA  BREEZEWOOD TELEPHONE COMPANY CANTON TELEPHONE COMPANY ENTERPRISE TELEPHONE COMPANY GTE NORTH INC PENNSYLVANIA CONTEL OF PA, INC. DBA GTE PA ALLTEL PENNSYLVANIA INC. LACKAWAXEN TEL. CO. FRONTIER COMMLAKEWOOD, INC. MAHANOY & MAHANTONGO TEL. CO. ARMSTRONG TEL. COPA NORTH PENN TEL. CO. FRONTIER COMMOSWAYO RIVER, INC. GTE NORTH, INC PA SUGAR VALLEY TEL. CO. UNITED TEL. CO. OF PA BELL OF PENNSYLVANIA	35,572 2,022,038 15,683,717 12,138 9,135 65,823 1,041,180 162,849 617,266 6,636 5,592 14,436 10,766 14,762 4,655 81,903 4,430 1,078,146 12,554,000 3,927,905	36,814 2,023,749 17,042,992 9,339 7,564 64,383 1,076,155 163,168 636,181 8,122 5,739 14,509 11,860 13,681 5,205 91,172 4,920 1,132,720 13,798,274	47,714 1,973,598 18,296,644 9,742 7,964 67,663 1,178,458 184,525 672,317 7,301 6,172 15,374 12,994 14,001 4,174 97,303 5,436 1,207,162 14,806,058	37,231 1,988,385 20,242,011 9,931 8,127 68,524 1,233,730 197,212 681,922 8,122 6,078 15,862 11,803 13,470 4,765 105,326 5,001 1,323,198 16,548,941
533401 535163 TOTAL 170149 170152 170168 170169 170170 170177 170178 170183 170189 170192 170194 170206 170209 175000 TOTAL 633200 633201	2 1 2 2 2 2 1 1 2 2 2 2 2 2 2 1 1 2 1 2	OREGON (CONT.)  MALHEUR HOME TELEPHONE COMPANY CITIZENS TELECOMMUNICATIONS COMPANY OF OREGON PACIFIC NORTHWEST BELL-OREGON  PENNSYLVANIA BREEZEWOOD TELEPHONE COMPANY CANTON TELEPHONE COMPANY ENTERPRISE TELEPHONE COMPANY GTE NORTH INC PENNSYLVANIA CONTEL OF PA, INC. DBA GTE PA ALLTEL PENNSYLVANIA INC. LACKAWAXEN TEL. CO. FRONTIER COMMLAKEWOOD, INC. MAHANOY & MAHANTONGO TEL. CO. ARMSTRONG TEL. COPA NORTH PENN TEL. CO. FRONTIER COMMOSWAYO RIVER, INC. GTE NORTH, INC PA SUGAR VALLEY TEL. CO. UNITED TEL. CO. OF PA BELL OF PENNSYLVANIA  PUERTO RICO PUERTO RICO COMMUNICATION AUTHORITY PUERTO RICO TEL. CO.	35,572 2,022,038 15,683,717 12,138 9,135 65,823 1,041,180 162,849 617,266 6,636 5,592 14,436 10,766 14,762 4,655 81,903 4,430 1,078,146 12,554,000 3,927,905 596,855 3,331,050	36,814 2,023,749 17,042,992 9,339 7,564 64,383 1,076,155 163,168 636,181 8,122 5,739 14,509 11,860 13,681 5,205 91,172 4,920 1,132,720 13,798,274 6,809,808 1,136,143 5,673,665	47,714 1,973,598 18,296,644 9,742 7,964 67,663 1,178,458 184,525 672,317 7,301 6,172 15,374 12,994 14,001 4,174 97,303 5,436 1,207,162 14,806,058 7,306,117 1,220,346 6,085,771	37,231 1,988,385 20,242,011 9,931 8,127 68,524 1,233,730 197,212 681,922 6,078 15,862 11,803 13,470 4,765 105,326 5,001 1,323,198 16,548,941 6,759,224 1,109,959 5,649,265
533401 535163 TOTAL 170149 170152 170168 170169 170170 170177 170178 170183 170189 170192 170194 170206 170209 175000 TOTAL 633200 633201	2 1 2 2 2 2 1 1 2 2 2 2 2 2 2 1 1 2 1 2	OREGON (CONT.)  MALHEUR HOME TELEPHONE COMPANY CITIZENS TELECOMMUNICATIONS COMPANY OF OREGON PACIFIC NORTHWEST BELL-OREGON  PENNSYLVANIA BREEZEWOOD TELEPHONE COMPANY CANTON TELEPHONE COMPANY ENTERPRISE TELEPHONE COMPANY GTE NORTH INC PENNSYLVANIA CONTEL OF PA, INC. DBA GTE PA ALLTEL PENNSYLVANIA INC. LACKAWAXEN TEL. CO. FRONTIER COMMLAKEWOOD, INC. MAHANOY & MAHANTONGO TEL. CO. ARMSTRONG TEL. COPA NORTH PENN TEL. CO. FRONTIER COMMOSWAYO RIVER, INC. GTE NORTH, INC PA SUGAR VALLEY TEL. CO. UNITED TEL. CO. OF PA BELL OF PENNSYLVANIA  PUERTO RICO RHODE ISLAND	35,572 2,022,038 15,683,717 12,138 9,135 65,823 1,041,180 162,849 617,266 6,636 5,592 14,436 10,766 14,762 4,655 81,903 4,430 1,078,146 12,554,000 3,927,905 596,855 3,331,050 824,395	36,814 2,023,749 17,042,992 9,339 7,564 64,383 1,076,155 163,168 636,181 8,122 5,739 14,509 11,860 13,681 5,205 91,172 4,920 1,132,720 13,798,274 6,809,808 1,136,143 5,673,665	47,714 1,973,598 18,296,644 9,742 7,964 67,663 1,178,458 184,525 672,317 7,301 6,172 15,374 12,994 14,001 4,174 97,303 5,436 1,207,162 14,806,058 7,306,117 1,220,346 6,085,771 1,164,157	37,231 1,988,385 20,242,011 9,931 8,127 68,524 1,233,730 197,212 681,922 6,078 15,862 11,803 13,470 4,765 105,326 5,001 1,323,198 16,548,941 6,759,224 1,109,959 5,649,265
533401 535163 TOTAL 170149 170152 170168 170169 170170 170177 170178 170183 170189 170192 170194 170206 170209 175000 TOTAL 633200 633201	2 1 2 2 2 2 1 1 2 2 2 2 2 2 2 1 1 2 1 2	OREGON (CONT.)  MALHEUR HOME TELEPHONE COMPANY CITIZENS TELECOMMUNICATIONS COMPANY OF OREGON PACIFIC NORTHWEST BELL-OREGON  PENNSYLVANIA BREEZEWOOD TELEPHONE COMPANY CANTON TELEPHONE COMPANY ENTERPRISE TELEPHONE COMPANY GTE NORTH INC PENNSYLVANIA CONTEL OF PA, INC. DBA GTE PA ALLTEL PENNSYLVANIA INC. LACKAWAXEN TEL. CO. FRONTIER COMMLAKEWOOD, INC. MAHANOY & MAHANTONGO TEL. CO. ARMSTRONG TEL. COPA NORTH PENN TEL. CO. FRONTIER COMMOSWAYO RIVER, INC. GTE NORTH, INC PA SUGAR VALLEY TEL. CO. UNITED TEL. CO. OF PA BELL OF PENNSYLVANIA  PUERTO RICO PUERTO RICO COMMUNICATION AUTHORITY PUERTO RICO TEL. CO.	35,572 2,022,038 15,683,717 12,138 9,135 65,823 1,041,180 162,849 617,266 6,636 5,592 14,436 10,766 14,762 4,655 81,903 4,430 1,078,146 12,554,000 3,927,905 596,855 3,331,050	36,814 2,023,749 17,042,992 9,339 7,564 64,383 1,076,155 163,168 636,181 8,122 5,739 14,509 11,860 13,681 5,205 91,172 4,920 1,132,720 13,798,274 6,809,808 1,136,143 5,673,665	47,714 1,973,598 18,296,644 9,742 7,964 67,663 1,178,458 184,525 672,317 7,301 6,172 15,374 12,994 14,001 4,174 97,303 5,436 1,207,162 14,806,058 7,306,117 1,220,346 6,085,771	37,231 1,988,385 20,242,011 9,931 8,127 68,524 1,233,730 197,212 681,922 6,078 15,862 11,803 13,470 4,765 105,326 5,001 1,323,198 16,548,941 6,759,224 1,109,959 5,649,265
533401 535163 TOTAL 170149 170152 170168 170169 170170 170176 170177 170178 170183 170189 170192 170194 170201 170206 170209 175000 TOTAL 633200 633201 TOTAL 585114	2 1 2 2 2 1 1 2 2 2 2 2 2 2 2 1 1 1 2 1 1 1 1	OREGON (CONT.)  MALHEUR HOME TELEPHONE COMPANY CITIZENS TELECOMMUNICATIONS COMPANY OF OREGON PACIFIC NORTHWEST BELL-OREGON  PENNSYLVANIA  BREEZEWOOD TELEPHONE COMPANY CANTON TELEPHONE COMPANY ENTERPRISE TELEPHONE COMPANY GTE NORTH INC PENNSYLVANIA CONTEL OF PA, INC. DBA GTE PA ALLTEL PENNSYLVANIA INC. LACKAWAXEN TEL. CO. FRONTIER COMMLAKEWOOD, INC. MAHANOY & MAHANTONGO TEL. CO. ARMSTRONG TEL. COPA NORTH PENN TEL. CO. FRONTIER COMMOSWAYO RIVER, INC. GTE NORTH, INC PA SUGAR VALLEY TEL. CO. UNITED TEL. CO. OF PA BELL OF PENNSYLVANIA  PUERTO RICO PUERTO RICO  RHODE ISLAND NEW ENGLAND TELRI	35,572 2,022,038 15,683,717 12,138 9,135 65,823 1,041,180 162,849 617,266 6,636 5,592 14,436 10,766 14,762 4,655 81,903 4,430 1,078,146 12,554,000 3,927,905 596,855 3,331,050 824,395	36,814 2,023,749 17,042,992 9,339 7,564 64,383 1,076,155 163,168 636,181 8,122 5,739 14,509 11,860 13,681 5,205 91,172 4,920 1,132,720 13,798,274 6,809,808 1,136,143 5,673,665	47,714 1,973,598 18,296,644 9,742 7,964 67,663 1,178,458 184,525 672,317 7,301 6,172 15,374 12,994 14,001 4,174 97,303 5,436 1,207,162 14,806,058 7,306,117 1,220,346 6,085,771 1,164,157 1,164,157	37,231 1,988,385 20,242,011 9,931 8,127 68,524 1,233,730 197,212 681,922 8,122 6,078 15,862 11,803 13,470 4,765 105,326 5,001 1,323,198 16,548,941 6,759,224 1,109,959 5,649,265 1,162,345
533401 535163 TOTAL 170149 170152 170168 170169 170170 170177 170178 170183 170189 170192 170194 170206 170209 175000 TOTAL 633200 633201 TOTAL 585114	2 1 2 2 2 2 1 1 2 2 2 2 2 2 1 1 2 1 2 1	OREGON (CONT.)  MALHEUR HOME TELEPHONE COMPANY CITIZENS TELECOMMUNICATIONS COMPANY OF OREGON PACIFIC NORTHWEST BELL-OREGON  PENNSYLVANIA  BREEZEWOOD TELEPHONE COMPANY CANTON TELEPHONE COMPANY ENTERPRISE TELEPHONE COMPANY GTE NORTH INC PENNSYLVANIA CONTEL OF PA, INC. DBA GTE PA ALLTEL PENNSYLVANIA INC. LACKAWAXEN TEL. CO. FRONTIER COMMLAKEWOOD, INC. MAHANOY & MAHANTONGO TEL. CO. ARMSTRONG TEL. COPA NORTH PENN TEL. CO. FRONTIER COMMOSWAYO RIVER, INC. GTE NORTH, INC PA SUGAR VALLEY TEL. CO. UNITED TEL. CO. OF PA BELL OF PENNSYLVANIA  PUERTO RICO PUERTO RICO PUERTO RICO COMMUNICATION AUTHORITY PUERTO RICO TEL. CO.  RHODE ISLAND NEW ENGLAND TELRI	35,572 2,022,038 15,683,717 12,138 9,135 65,823 1,041,180 162,849 617,266 6,636 5,592 14,436 10,766 14,762 4,655 81,903 4,430 1,078,146 12,554,000 3,927,905 596,855 3,331,050 824,395 824,395	36,814 2,023,749 17,042,992 9,339 7,564 64,383 1,076,155 163,168 636,181 8,122 5,739 14,509 11,860 13,681 5,205 91,172 4,920 1,132,720 13,798,274 6,809,808 1,136,143 5,673,665	47,714 1,973,598  18,296,644  9,742 7,964 67,663 1,178,458 184,525 672,317 7,301 6,172 15,374 12,994 14,001 4,174 97,303 5,436 1,207,162 14,806,058  7,306,117 1,220,346 6,085,771  1,164,157 1,164,157 3,319,193	37,231 1,988,385 20,242,011 9,931 8,127 68,524 1,233,730 197,212 681,922 8,122 6,078 15,862 11,803 13,470 4,765 105,326 5,001 1,323,198 16,548,941 6,759,224 1,109,959 5,649,265 1,162,345 1,162,345 3,330,903
533401 535163 TOTAL 170149 170152 170168 170169 170170 170176 170177 170178 170183 170189 170192 170194 170206 170209 175000 TOTAL 633200 633201 TOTAL 585114	2 1 2 2 2 2 1 1 2 2 2 2 2 2 1 1 1 1 1 1	OREGON (CONT.)  MALHEUR HOME TELEPHONE COMPANY CITIZENS TELECOMMUNICATIONS COMPANY OF OREGON PACIFIC NORTHWEST BELL-OREGON  PENNSYLVANIA  BREEZEWOOD TELEPHONE COMPANY CANTON TELEPHONE COMPANY ENTERPRISE TELEPHONE COMPANY GTE NORTH INC PENNSYLVANIA CONTEL OF PA, INC. DBA GTE PA ALLTEL PENNSYLVANIA INC. LACKAWAXEN TEL. CO. FRONTIER COMMLAKEWOOD, INC. MAHANOY & MAHANTONGO TEL. CO. ARMSTRONG TEL. COPA NORTH PENN TEL. CO. FRONTIER COMMOSWAYO RIVER, INC. GTE NORTH, INC PA SUGAR VALLEY TEL. CO. UNITED TEL. CO. OF PA BELL OF PENNSYLVANIA  PUERTO RICO PUERTO RICO COMMUNICATION AUTHORITY PUERTO RICO TEL. CO.  RHODE ISLAND NEW ENGLAND TELRI  SOUTH CAROLINA GTE SOUTH INC SOUTH CAROLINA	35,572 2,022,038 15,683,717 12,138 9,135 65,823 1,041,180 162,849 617,266 6,636 5,592 14,436 10,766 14,762 4,655 81,903 4,430 1,078,146 12,554,000 3,927,905 596,855 3,331,050 824,395 824,395 2,962,023 374,124	36,814 2,023,749 17,042,992 9,339 7,564 64,383 1,076,155 163,168 636,181 8,122 5,739 14,509 11,860 13,681 5,205 91,172 4,920 1,132,720 13,798,274 6,809,808 1,136,143 5,673,665 944,507 944,507	47,714 1,973,598  18,296,644  9,742 7,964 67,663 1,178,458 184,525 672,317 7,301 6,172 15,374 12,994 14,001 4,174 97,303 5,436 1,207,162 14,806,058  7,306,117 1,220,346 6,085,771  1,164,157 1,164,157 3,319,193 483,580	37,231 1,988,385 20,242,011 9,931 8,127 68,524 1,233,730 197,212 681,922 8,122 6,078 15,862 11,803 13,470 4,765 105,326 5,001 1,323,198 16,548,941 6,759,224 1,109,959 5,649,265 1,162,345 1,162,345 1,162,345 3,330,903 519,309
533401 535163 TOTAL 170149 170152 170168 170169 170170 170176 170177 170178 170183 170189 170192 170194 170206 170209 175000 TOTAL 633200 633201 TOTAL 585114 TOTAL 240479 240506	2 1 2 2 2 2 1 1 2 2 2 2 2 2 1 1 1 1 1 1	OREGON (CONT.)  MALHEUR HOME TELEPHONE COMPANY CITIZENS TELECOMMUNICATIONS COMPANY OF OREGON PACIFIC NORTHWEST BELL-OREGON  PENNSYLVANIA BREEZEWOOD TELEPHONE COMPANY CANTON TELEPHONE COMPANY ENTERPRISE TELEPHONE COMPANY GTE NORTH INC PENNSYLVANIA CONTEL OF PA, INC. DBA GTE PA ALLTEL PENNSYLVANIA INC. LACKAWAXEN TEL. CO. FRONTIER COMMLAKEWOOD, INC. MAHANOY & MAHANTONGO TEL. CO. ARMSTRONG TEL. COPA NORTH PENN TEL. CO. FRONTIER COMMOSWAYO RIVER, INC. GTE NORTH, INC PA SUGAR VALLEY TEL. CO. UNITED TEL. CO. OF PA BELL OF PENNSYLVANIA  PUERTO RICO PUERTO RICO COMMUNICATION AUTHORITY PUERTO RICO TEL. CO.  RHODE ISLAND NEW ENGLAND TELRI  SOUTH CAROLINA GTE SOUTH INC SOUTH CAROLINA UNITED TEL. CO. OF THE CAROLINAS	35,572 2,022,038 15,683,717 12,138 9,135 65,823 1,041,180 162,849 617,266 6,636 5,592 14,436 10,766 14,762 4,655 81,903 4,430 1,078,146 12,554,000 3,927,905 596,855 3,331,050 824,395 824,395 2,962,023 374,124 182,697	36,814 2,023,749 17,042,992 9,339 7,564 64,383 1,076,155 163,168 636,181 8,122 5,739 14,509 11,860 13,681 5,205 91,172 4,920 1,132,720 13,798,274 6,809,808 1,136,143 5,673,665 944,507 944,507 944,507	47,714 1,973,598  18,296,644 9,742 7,964 67,663 1,178,458 184,525 672,317 7,301 6,172 15,374 12,994 14,001 4,174 97,303 5,436 1,207,162 14,806,058  7,306,117 1,220,346 6,085,771 1,164,157 1,164,157 3,319,193 483,580 205,986	37,231 1,988,385 20,242,011 9,931 8,127 68,524 1,233,730 197,212 681,922 8,122 6,078 15,862 11,803 13,470 4,765 105,326 5,001 1,323,198 16,548,941 6,759,224 1,109,959 5,649,265 1,162,345 1,162,345 1,162,345 1,162,345
533401 535163 TOTAL 170149 170152 170168 170169 170170 170176 170177 170178 170183 170189 170192 170194 170206 170209 175000 TOTAL 633200 633201 TOTAL 585114 TOTAL 240479 240506 240512	2 1 2 2 2 2 1 1 2 2 2 2 2 2 2 1 1 1 1 1	OREGON (CONT.)  MALHEUR HOME TELEPHONE COMPANY CITIZENS TELECOMMUNICATIONS COMPANY OF OREGON PACIFIC NORTHWEST BELL-OREGON  PENNSYLVANIA  BREEZEWOOD TELEPHONE COMPANY CANTON TELEPHONE COMPANY ENTERPRISE TELEPHONE COMPANY GTE NORTH INC PENNSYLVANIA CONTEL OF PA, INC. DBA GTE PA ALLTEL PENNSYLVANIA INC. LACKAWAXEN TEL. CO. FRONTIER COMMLAKEWOOD, INC. MAHANOY & MAHANTONGO TEL. CO. ARMSTRONG TEL. COPA NORTH PENN TEL. CO. FRONTIER COMMOSWAYO RIVER, INC. GTE NORTH, INC PA SUGAR VALLEY TEL. CO. UNITED TEL. CO. OF PA BELL OF PENNSYLVANIA  PUERTO RICO PUERTO RICO COMMUNICATION AUTHORITY PUERTO RICO TEL. CO.  RHODE ISLAND NEW ENGLAND TELRI  SOUTH CAROLINA GTE SOUTH INC SOUTH CAROLINA UNITED TEL. CO. OF THE CAROLINAS BLUFFTON TEL. CO., INC.	35,572 2,022,038 15,683,717 12,138 9,135 65,823 1,041,180 162,849 617,266 6,636 5,592 14,436 10,766 14,762 4,655 81,903 4,430 1,078,146 12,554,000 3,927,905 596,855 3,331,050 824,395 824,395 2,962,023 374,124 182,697 12,023	36,814 2,023,749 17,042,992 9,339 7,564 64,383 1,076,155 163,168 636,181 8,122 5,739 14,509 11,860 13,681 5,205 91,172 4,920 1,132,720 13,798,274 6,809,808 1,136,143 5,673,665 944,507 944,507 944,507 944,507 7,729	47,714 1,973,598  18,296,644 9,742 7,964 67,663 1,178,458 184,525 672,317 7,301 6,172 15,374 12,994 14,001 4,174 97,303 5,436 1,207,162 14,806,058  7,306,117 1,220,346 6,085,771  1,164,157 1,164,157 1,164,157 3,319,193 483,580 205,986 7,729	37,231 1,988,385 20,242,011 9,931 8,127 68,524 1,233,730 197,212 681,922 6,078 15,862 11,803 13,470 4,765 105,326 5,001 1,323,198 16,548,941 6,759,224 1,109,959 5,649,265 1,162,345 1,162,345 1,162,345 1,162,345 1,162,345 1,162,345 1,162,345 1,162,345 1,162,345 1,162,345 1,162,345 1,162,345 1,162,345
533401 535163 TOTAL 170149 170152 170168 170169 170170 170176 170177 170178 170183 170189 170192 170194 170201 170206 170209 175000 TOTAL 633200 633201 TOTAL 585114 TOTAL 240479 240506 240512 240517	2 1 2 2 2 2 1 1 2 2 2 2 2 2 1 1 1 2 1 1 1 1 1 1 1 1 1 1 1 1 1	OREGON (CONT.)  MALHEUR HOME TELEPHONE COMPANY CITIZENS TELECOMMUNICATIONS COMPANY OF OREGON PACIFIC NORTHWEST BELL-OREGON  PENNSYLVANIA  BREEZEWOOD TELEPHONE COMPANY CANTON TELEPHONE COMPANY ENTERPRISE TELEPHONE COMPANY GTE NORTH INC PENNSYLVANIA CONTEL OF PA, INC. DBA GTE PA ALLTEL PENNSYLVANIA INC. LACKAWAXEN TEL. CO. FRONTIER COMMLAKEWOOD, INC. MAHANOY & MAHANTONGO TEL. CO. ARMSTRONG TEL. COPA NORTH PENN TEL. CO. FRONTIER COMMOSWAYO RIVER, INC. GTE NORTH, INC PA SUGAR VALLEY TEL. CO. UNITED TEL. CO. OF PA BELL OF PENNSYLVANIA  PUERTO RICO PUERTO RICO COMMUNICATION AUTHORITY PUERTO RICO TEL. CO.  RHODE ISLAND  NEW ENGLAND TELRI  SOUTH CAROLINA GTE SOUTH INC SOUTH CAROLINA UNITED TEL. CO., INC. ALLTEL SOUTH CAROLINA INC.	35,572 2,022,038 15,683,717 12,138 9,135 65,823 1,041,180 162,849 617,266 6,636 5,592 14,436 10,766 14,762 4,655 81,903 4,430 1,078,146 12,554,000 3,927,905 596,855 3,331,050 824,395 824,395 824,395 824,395	36,814 2,023,749 17,042,992 9,339 7,564 64,383 1,076,155 163,168 636,181 8,122 5,739 14,509 11,860 13,681 5,205 91,172 4,920 1,132,720 13,798,274 6,809,808 1,136,143 5,673,665 944,507 944,507 944,507	47,714 1,973,598  18,296,644  9,742 7,964 67,663 1,178,458 184,525 672,317 7,301 6,172 15,374 12,994 14,001 4,174 97,303 5,436 1,207,162 14,806,058  7,306,117 1,220,346 6,085,771  1,164,157 1,164,157 1,164,157 1,164,157 3,319,193 483,580 205,986 7,729 62,979	37,231 1,988,385 20,242,011 9,931 8,127 68,524 1,233,730 197,212 681,922 8,122 6,078 15,862 11,803 13,470 4,765 105,326 5,001 1,323,198 16,548,941 6,759,224 1,109,959 5,649,265 1,162,345 1,162,345 1,162,345 1,162,345 1,162,345 1,162,345 1,162,345
533401 535163 TOTAL 170149 170152 170168 170169 170170 170176 170177 170178 170183 170189 170192 170194 170201 170206 170209 175000 TOTAL 633200 633201 TOTAL 585114 TOTAL 240479 240506 240512 240517 240520	2 1 2 2 2 2 1 1 2 2 2 2 2 2 1 1 1 2 1	OREGON (CONT.)  MALHEUR HOME TELEPHONE COMPANY CITIZENS TELECOMMUNICATIONS COMPANY OF OREGON PACIFIC NORTHWEST BELL-OREGON  PENNSYLVANIA  BREEZEWOOD TELEPHONE COMPANY CANTON TELEPHONE COMPANY GTENORTH INC PENNSYLVANIA CONTEL OF PA, INC. DBA GTE PA ALLTEL PENNSYLVANIA INC. LACKAWAXEN TEL. CO. FRONTIER COMMLAKEWOOD, INC. MAHANOY & MAHANTONGO TEL. CO. ARMSTRONG TEL. COPA NORTH PENN TEL. CO. FRONTIER COMMOSWAYO RIVER, INC. GTE NORTH, INC PA SUGAR VALLEY TEL. CO. UNITED TEL. CO. OF PA BELL OF PENNSYLVANIA  PUERTO RICO PUERTO RICO PUERTO RICO COMMUNICATION AUTHORITY PUERTO RICO TELRI  SOUTH CAROLINA GTE SOUTH INC SOUTH CAROLINA UNITED TEL. CO., INC. ALLTEL SOUTH CAROLINA SILUFFTON TEL. CO., INC. ALLTEL SOUTH CAROLINA INC. FARMERS TEL COOP INC - SC	35,572 2,022,038 15,683,717 12,138 9,135 65,823 1,041,180 162,849 617,266 6,636 5,592 14,436 10,766 14,762 4,655 81,903 4,430 1,078,146 12,554,000 3,927,905 596,855 3,331,050 824,395 824,395 2,962,023 374,124 182,697 12,023 65,441 126,260	36,814 2,023,749 17,042,992 9,339 7,564 64,383 1,076,155 163,168 636,181 8,122 5,739 14,509 11,860 13,681 5,205 91,172 4,920 1,132,720 13,798,274 6,809,808 1,136,143 5,673,665 944,507 944,507 944,507 7,729 63,142 150,543	47,714 1,973,598  18,296,644 9,742 7,964 67,663 1,178,458 184,525 672,317 7,301 6,172 15,374 12,994 14,001 4,174 97,303 5,436 1,207,162 14,806,058  7,306,117 1,220,346 6,085,771  1,164,157 1,164,157 3,319,193 483,580 205,986 7,729 62,979 148,395	37,231 1,988,385 20,242,011 9,931 8,127 68,524 1,233,730 197,212 681,922 8,122 6,078 15,862 11,803 13,470 4,765 105,326 5,001 1,323,198 16,548,941 6,759,224 1,109,959 5,649,265 1,162,345 1,162,345 1,162,345 3,330,903 519,309 184,551 7,729 60,601 167,090
533401 535163 TOTAL 170149 170152 170168 170169 170170 170176 170177 170178 170183 170189 170192 170194 170206 170209 175000 TOTAL 633200 633201 TOTAL 585114 TOTAL 240479 240506 240517 240520 240521	2 1 2 2 2 2 1 1 2 2 2 2 2 2 1 1 1 1 1 1	OREGON (CONT.)  MALHEUR HOME TELEPHONE COMPANY CITIZENS TELECOMMUNICATIONS COMPANY OF OREGON PACIFIC NORTHWEST BELL-OREGON  PENNSYLVANIA  BREEZEWOOD TELEPHONE COMPANY CANTON TELEPHONE COMPANY GTENORTH INC PENNSYLVANIA CONTEL OF PA, INC. DBA GTE PA ALLTEL PENNSYLVANIA INC. LACKAWAXEN TEL. CO. FRONTIER COMMLAKEWOOD, INC. MAHANOY & MAHANTONGO TEL. CO. ARMSTRONG TEL. COPA NORTH PENN TEL. CO. FRONTIER COMMOSWAYO RIVER, INC. GTE NORTH, INC PA SUGAR VALLEY TEL. CO. UNITED TEL. CO. OF PA BELL OF PENNSYLVANIA  PUERTO RICO PUERTO RICO PUERTO RICO COMMUNICATION AUTHORITY PUERTO RICO TEL. CO.  RHODE ISLAND NEW ENGLAND TELRI  SOUTH CAROLINA GTE SOUTH INC SOUTH CAROLINA UNITED TEL. CO., INC. ALLTEL SOUTH CAROLINA SILUFFTON TEL. CO., INC. ALLTEL SOUTH CAROLINA INC. FARMERS TEL COOP INC - SC FORT MILL TEL. CO.	35,572 2,022,038 15,683,717 12,138 9,135 65,823 1,041,180 162,849 617,266 6,636 5,592 14,436 10,766 14,762 4,655 81,903 4,430 1,078,146 12,554,000 3,927,905 596,855 3,331,050 824,395 824,395 2,962,023 374,124 182,697 12,023 65,441 126,260 0	36,814 2,023,749 17,042,992 9,339 7,564 64,383 1,076,155 163,168 636,181 8,122 5,739 14,509 11,860 13,681 5,205 91,172 4,920 1,132,720 13,798,274 6,809,808 1,136,143 5,673,665 944,507 944,507 944,507 3,117,860 442,837 194,207 7,729 63,142 150,543 0	47,714 1,973,598  18,296,644  9,742 7,964 67,663 1,178,458 184,525 672,317 7,301 6,172 15,374 12,994 14,001 4,174 97,303 5,436 1,207,162 14,806,058  7,306,117 1,220,346 6,085,771  1,164,157 1,164,157 3,319,193 483,580 205,986 7,729 62,979 148,395 13,160	37,231 1,988,385 20,242,011 9,931 8,127 68,524 1,233,730 197,212 681,922 8,122 6,078 15,862 11,803 13,470 4,765 105,326 5,001 1,323,198 16,548,941 6,759,224 1,109,959 5,649,265 1,162,345 1,162,345 1,162,345 1,162,345 1,162,345 1,162,345 1,162,345 1,162,345 1,162,345
533401 535163 TOTAL 170149 170152 170168 170169 170170 170176 170177 170178 170183 170189 170192 170194 170206 170209 175000 TOTAL 633200 633201 TOTAL 585114 TOTAL 240479 240506 240512 240521 240523	2 1 2 2 2 2 1 1 2 2 2 2 2 2 1 1 1 1 1 1	OREGON (CONT.)  MALHEUR HOME TELEPHONE COMPANY CITIZENS TELECOMMUNICATIONS COMPANY OF OREGON PACIFIC NORTHWEST BELL-OREGON  PENNSYLVANIA  BREEZEWOOD TELEPHONE COMPANY CANTON TELEPHONE COMPANY GTENORTH INC PENNSYLVANIA CONTEL OF PA, INC. DBA GTE PA ALLTEL PENNSYLVANIA INC. LACKAWAXEN TEL. CO. FRONTIER COMMLAKEWOOD, INC. MAHANOY & MAHANTONGO TEL. CO. ARMSTRONG TEL. COPA NORTH PENN TEL. CO. FRONTIER COMMOSWAYO RIVER, INC. GTENORTH, INC PA SUGAR VALLEY TEL. CO. UNITED TEL. CO. OF PA BELL OF PENNSYLVANIA  PUERTO RICO PUERTO RICO COMMUNICATION AUTHORITY PUERTO RICO TEL. CO.  RHODE ISLAND NEW ENGLAND TELRI  SOUTH CAROLINA GTE SOUTH INC SOUTH CAROLINA UNITED TEL. CO., INC. ALLTEL SOUTH CAROLINA INC. FARMERS TEL COOP INC - SC FORT MILL TEL. CO. HARGRAY TEL. CO. INC.	35,572 2,022,038 15,683,717 12,138 9,135 65,823 1,041,180 162,849 617,266 6,636 5,592 14,436 10,766 14,762 4,655 81,903 4,430 1,078,146 12,554,000 3,927,905 596,855 3,331,050 824,395 824,395 2,962,023 374,124 182,697 12,023 65,441 126,260 0 78,526	36,814 2,023,749 17,042,992 9,339 7,564 64,383 1,076,155 163,168 636,181 8,122 5,739 14,509 11,860 13,681 5,205 91,172 4,920 1,132,720 13,798,274 6,809,808 1,136,143 5,673,665 944,507 944,507 3,117,860 442,837 194,207 7,729 63,142 150,543 0 88,342	47,714 1,973,598  18,296,644  9,742 7,964 67,663 1,178,458 184,525 672,317 7,301 6,172 15,374 12,994 14,001 4,174 97,303 5,436 1,207,162 14,806,058  7,306,117 1,220,346 6,085,771  1,164,157 1,164,157 3,319,193 483,580 205,986 7,729 62,979 148,395 13,160 88,342	37,231 1,988,385  20,242,011 9,931 8,127 68,524 1,233,730 197,212 681,922 8,122 6,078 15,862 11,803 13,470 4,765 105,326 5,001 1,323,198 16,548,941  6,759,224 1,109,959 5,649,265  1,162,345 1,162,
533401 535163 TOTAL 170149 170152 170168 170169 170170 170176 170177 170178 170183 170189 170192 170194 170206 170209 175000 TOTAL 633200 633201 TOTAL 585114 TOTAL 240479 240506 240517 240520 240521	2 1 2 2 2 2 1 1 2 2 2 2 2 2 1 1 1 1 1 1	OREGON (CONT.)  MALHEUR HOME TELEPHONE COMPANY CITIZENS TELECOMMUNICATIONS COMPANY OF OREGON PACIFIC NORTHWEST BELL-OREGON  PENNSYLVANIA  BREEZEWOOD TELEPHONE COMPANY CANTON TELEPHONE COMPANY GTENORTH INC PENNSYLVANIA CONTEL OF PA, INC. DBA GTE PA ALLTEL PENNSYLVANIA INC. LACKAWAXEN TEL. CO. FRONTIER COMMLAKEWOOD, INC. MAHANOY & MAHANTONGO TEL. CO. ARMSTRONG TEL. COPA NORTH PENN TEL. CO. FRONTIER COMMOSWAYO RIVER, INC. GTE NORTH, INC PA SUGAR VALLEY TEL. CO. UNITED TEL. CO. OF PA BELL OF PENNSYLVANIA  PUERTO RICO PUERTO RICO PUERTO RICO COMMUNICATION AUTHORITY PUERTO RICO TEL. CO.  RHODE ISLAND NEW ENGLAND TELRI  SOUTH CAROLINA GTE SOUTH INC SOUTH CAROLINA UNITED TEL. CO., INC. ALLTEL SOUTH CAROLINA SILUFFTON TEL. CO., INC. ALLTEL SOUTH CAROLINA INC. FARMERS TEL COOP INC - SC FORT MILL TEL. CO.	35,572 2,022,038 15,683,717 12,138 9,135 65,823 1,041,180 162,849 617,266 6,636 5,592 14,436 10,766 14,762 4,655 81,903 4,430 1,078,146 12,554,000 3,927,905 596,855 3,331,050 824,395 824,395 2,962,023 374,124 182,697 12,023 65,441 126,260 0	36,814 2,023,749 17,042,992 9,339 7,564 64,383 1,076,155 163,168 636,181 8,122 5,739 14,509 11,860 13,681 5,205 91,172 4,920 1,132,720 13,798,274 6,809,808 1,136,143 5,673,665 944,507 944,507 944,507 3,117,860 442,837 194,207 7,729 63,142 150,543 0	47,714 1,973,598  18,296,644  9,742 7,964 67,663 1,178,458 184,525 672,317 7,301 6,172 15,374 12,994 14,001 4,174 97,303 5,436 1,207,162 14,806,058  7,306,117 1,220,346 6,085,771  1,164,157 1,164,157 3,319,193 483,580 205,986 7,729 62,979 148,395 13,160	37,231 1,988,385 20,242,011 9,931 8,127 68,524 1,233,730 197,212 681,922 8,122 6,078 15,862 11,803 13,470 4,765 105,326 5,001 1,323,198 16,548,941 6,759,224 1,109,959 5,649,265 1,162,345 1,162,345 1,162,345 1,162,345 1,162,345 1,162,345 1,162,345 1,162,345 1,162,345

		BY STUDY AREA (IN THOUSANDS)				
SACODE	TYPE	NAME	1995	1996	1997	1998
DITCODE			1,,,,	1,,,0	1,,,,	1,,,0
240528	2	HORRY TEL. COOP. INC.	58,123	46,656	48,867	64,468
240531	2	LANCASTER TEL. CO.	0	0	29,359	35,759
240533	2	MCCLELLANVILLE TEL. CO. INC.	4,422	5,239	5,602	6,053
240539	2	PBT TELECOM, INC.	36,470	31,293	34,999	32,395
240542	2	· · · · · · · · · · · · · · · · · · ·	0	31,293	63,227	62,918
		ROCK HILL TEL. CO.				
240551	2	WILLISTON TEL. CO.	11,823	13,195	12,547	12,242
245194	1	SOUTHERN BELL-SC	1,979,064	2,038,157	2,004,986	1,941,112
		COLUMN D. LYOM.	101150		100.051	110.000
TOTAL		SOUTH DAKOTA	634,459	649,166	609,971	619,238
391647	2	CHEYENNE RIVER SIOUX TRIBAL TEL AUTH	5,110	5,326	6,689	6,426
391652	2	DAKOTA COOP TELECOMMUNICATIONS CO INC	15,257	16,046	15,668	20,298
391659	2	GOLDEN WEST TELECOMM. COOP, INC.	38,768	34,464	35,504	38,389
391666	2	JEFFERSON TELEPHONE COMPANY - SD	1,101	1,124	1,159	1,205
391667	2	KADOKA TELEPHONE COMPANY	1,412	1,263	1,263	1,221
391668	2	KENNEBEC TELEPHONE COMPANY	1,095	1,117	2,653	2,806
391676	2	SANBORN TEL. COOP.	7,604	13,939	11,632	10,966
391679	2	STOCKHOLM-STRANDBURG TEL. CO.	556	947	1,914	1,555
391680	2	SULLY BUTTES TELEPHONE COOP. INC.	13,413	34,676	36,134	33,461
391685	2	VALLEY TELECOMM. COOP. ASSN.,INC.	4,520	8,246	9,617	12,306
391689	2	WEST RIVER COOPERATIVE TEL. CO.	4,239	9,502	9,160	7,740
395145	1	NORTHWESTERN BELL-SOUTH DAKOTA	541,383	522,517	478,579	482,866
TOTAL		TENNESSEE	4,340,795	4.646.043	4,698,771	5,157,856
290280	2	ARDMORE TEL. CO., INC.	0	0	9,966	10,719
290552	2	ADAMSVILLE TELEPHONE COMPANY INC.	12,994	14.761	15,238	15,417
290557	2	CENTURY TEL. OF CLAIBORNE, INC.	12,021	12,633	13,985	15,487
290562	2	DEKALB TEL. COOP, INC.	36,561	35,189	38,124	52,446
290567	1	UNITED INTER-MOUNTAIN TEL. COTN	554,453	617,168	675,182	906,272
290571	2	MILLINGTON TEL. CO., INC.	15,906	17,406	17,699	21,555
290573	2	NORTH CENTRAL TEL COOP, INC.	31,514	34,018	35,853	42,555
290575	2	TENNESSEE TEL. CO.	97,901	108,104	125,917	126,986
290578	2	TELLICO TEL. CO., INC.	97,901	0	123,917	23,358
290579	2	TWIN LAKES TEL. COOP. CORP.	71,299	72,506	95,486	83,662
200500	2	TENNESSEE (CONT.)	10.600	27.246	17.000	20.100
290580	2	CITIZENS TELECOM OF THE VOLUNTEER STATE, LLC	18,609	27,346	15,992	28,188
294336	1	CITIZENS UTILITIES DBA CITIZENS OF TENN	142,354	144,855	225,612	216,850
295185	1	SOUTH CENTRAL BELL-TENNESSEE	3,347,185	3,562,057	3,429,717	3,614,360
275105	1	SOOTH CENTRAL BEEF TENNESSEE	3,347,103	2,202,027	5,122,717	-,,
TOTAL		TEXAS	22,229,278	23,523,868	24,225,943	25,334,177
TOTAL 440425	2	TEXAS CAMERON TELEPHONE COMPANY - TEXAS	22,229,278 6,200	23,523,868 5,354	24,225,943 4,938	25,334,177 3,822
TOTAL 440425 442039	2 2	TEXAS  CAMERON TELEPHONE COMPANY - TEXAS BIG BEND TELEPHONE COMPANY INC.	22,229,278 6,200 16,266	23,523,868 5,354 15,658	24,225,943 4,938 15,316	25,334,177 3,822 16,391
TOTAL 440425 442039 442040	2 2 2 2	TEXAS  CAMERON TELEPHONE COMPANY - TEXAS BIG BEND TELEPHONE COMPANY INC. BRAZORIA TEL. CO.	22,229,278 6,200 16,266 20,437	23,523,868 5,354 15,658 20,015	24,225,943 4,938 15,316 36,084	25,334,177 3,822 16,391 21,697
TOTAL 440425 442039 442040 442041	2 2 2 2 2	TEXAS  CAMERON TELEPHONE COMPANY - TEXAS BIG BEND TELEPHONE COMPANY INC. BRAZORIA TEL. CO. BRAZOS TELEPHONE COOPERATIVE INC.	22,229,278 6,200 16,266 20,437 7,021	23,523,868 5,354 15,658 20,015 18,702	24,225,943 4,938 15,316 36,084 19,997	25,334,177 3,822 16,391 21,697 20,963
TOTAL 440425 442039 442040 442041 442046	2 2 2 2 2 2	TEXAS CAMERON TELEPHONE COMPANY - TEXAS BIG BEND TELEPHONE COMPANY INC. BRAZORIA TEL. CO. BRAZOS TELEPHONE COOPERATIVE INC. CAP ROCK TELEPHONE COMPANY INC.	22,229,278 6,200 16,266 20,437 7,021 11,807	23,523,868 5,354 15,658 20,015 18,702 15,924	24,225,943 4,938 15,316 36,084 19,997 18,070	25,334,177 3,822 16,391 21,697 20,963 18,924
TOTAL 440425 442039 442040 442041 442046 442052	2 2 2 2 2 2 2	TEXAS  CAMERON TELEPHONE COMPANY - TEXAS BIG BEND TELEPHONE COMPANY INC. BRAZORIA TEL. CO. BRAZOS TELEPHONE COOPERATIVE INC. CAP ROCK TELEPHONE COMPANY INC. CENTRAL TEXAS TELEPHONE CO-OP. INC.	22,229,278 6,200 16,266 20,437 7,021 11,807 18,227	23,523,868 5,354 15,658 20,015 18,702 15,924 21,681	24,225,943 4,938 15,316 36,084 19,997 18,070 26,061	25,334,177 3,822 16,391 21,697 20,963 18,924 27,434
TOTAL 440425 442039 442040 442041 442046 442052 442057	2 2 2 2 2 2 2 2 2	TEXAS  CAMERON TELEPHONE COMPANY - TEXAS BIG BEND TELEPHONE COMPANY INC. BRAZORIA TEL. CO. BRAZOS TELEPHONE COOPERATIVE INC. CAP ROCK TELEPHONE COMPANY INC. CENTRAL TEXAS TELEPHONE CO-OP. INC. COLEMAN COUNTY TELEPHONE CO-OP. INC.	22,229,278 6,200 16,266 20,437 7,021 11,807 18,227 8,052	23,523,868 5,354 15,658 20,015 18,702 15,924 21,681 8,483	24,225,943 4,938 15,316 36,084 19,997 18,070 26,061 8,090	25,334,177 3,822 16,391 21,697 20,963 18,924 27,434 7,744
TOTAL 440425 442039 442040 442041 442046 442052 442057 442059	2 2 2 2 2 2 2 2 2 2 2 2 2 2 2 2 2 2 2	TEXAS  CAMERON TELEPHONE COMPANY - TEXAS BIG BEND TELEPHONE COMPANY INC. BRAZORIA TEL. CO. BRAZOS TELEPHONE COOPERATIVE INC. CAP ROCK TELEPHONE COMPANY INC. CENTRAL TEXAS TELEPHONE CO-OP. INC. COLEMAN COUNTY TELEPHONE CO-OP. INC. COLORADO VALLEY TELEPHONE CO-OP. INC.	22,229,278 6,200 16,266 20,437 7,021 11,807 18,227 8,052 25,538	23,523,868 5,354 15,658 20,015 18,702 15,924 21,681 8,483 26,971	24,225,943 4,938 15,316 36,084 19,997 18,070 26,061 8,090 25,531	25,334,177 3,822 16,391 21,697 20,963 18,924 27,434 7,744 23,088
TOTAL  440425  442039  442040  442041  442046  442052  442057  442059  442060	2 2 2 2 2 2 2 2 2 2 2 2 2 2 2 2 2 2 2	TEXAS  CAMERON TELEPHONE COMPANY - TEXAS BIG BEND TELEPHONE COMPANY INC. BRAZORIA TEL. CO. BRAZOS TELEPHONE COOPERATIVE INC. CAP ROCK TELEPHONE COMPANY INC. CENTRAL TEXAS TELEPHONE CO-OP. INC. COLEMAN COUNTY TELEPHONE CO-OP. INC. COLORADO VALLEY TELEPHONE CO-OP. INC. COMANCHE COUNTY TEL COMPANY INC.	22,229,278 6,200 16,266 20,437 7,021 11,807 18,227 8,052 25,538 24,408	23,523,868 5,354 15,658 20,015 18,702 15,924 21,681 8,483 26,971 27,992	24,225,943 4,938 15,316 36,084 19,997 18,070 26,061 8,090 25,531 26,233	25,334,177 3,822 16,391 21,697 20,963 18,924 27,434 7,744 23,088 20,563
TOTAL 440425 442039 442040 442041 442046 442052 442057 442059 442060 442061	2 2 2 2 2 2 2 2 2 2 2 2 2 2 2 2 2 2 2	TEXAS  CAMERON TELEPHONE COMPANY - TEXAS BIG BEND TELEPHONE COMPANY INC. BRAZORIA TEL. CO. BRAZOS TELEPHONE COOPERATIVE INC. CAP ROCK TELEPHONE COMPANY INC. CENTRAL TEXAS TELEPHONE CO-OP. INC. COLEMAN COUNTY TELEPHONE CO-OP. INC. COLORADO VALLEY TELEPHONE CO-OP. INC. COMANCHE COUNTY TEL COMPANY INC. COMMUNITY TELEPHONE COMPANY, INC.	22,229,278 6,200 16,266 20,437 7,021 11,807 18,227 8,052 25,538 24,408 6,546	23,523,868 5,354 15,658 20,015 18,702 15,924 21,681 8,483 26,971 27,992 6,946	24,225,943 4,938 15,316 36,084 19,997 18,070 26,061 8,090 25,531 26,233 6,943	25,334,177 3,822 16,391 21,697 20,963 18,924 27,434 7,744 23,088 20,563 6,905
TOTAL  440425  442039  442040  442041  442046  442052  442057  442059  442060  442061  442065	2 2 2 2 2 2 2 2 2 2 2 2 2 2 2 2 2 2 2	TEXAS  CAMERON TELEPHONE COMPANY - TEXAS BIG BEND TELEPHONE COMPANY INC. BRAZORIA TEL. CO. BRAZOS TELEPHONE COOPERATIVE INC. CAP ROCK TELEPHONE COMPANY INC. CENTRAL TEXAS TELEPHONE CO-OP. INC. COLEMAN COUNTY TELEPHONE CO-OP. INC. COLORADO VALLEY TELEPHONE CO-OP. INC. COMANCHE COUNTY TEL COMPANY INC. COMMUNITY TELEPHONE CO-OP. INC. COMMUNITY TELEPHONE COMPANY, INC. CUMBY TELEPHONE COOPERATIVE INC.	22,229,278 6,200 16,266 20,437 7,021 11,807 18,227 8,052 25,538 24,408 6,546 4,324	23,523,868 5,354 15,658 20,015 18,702 15,924 21,681 8,483 26,971 27,992 6,946 4,919	24,225,943 4,938 15,316 36,084 19,997 18,070 26,061 8,090 25,531 26,233 6,943 5,366	25,334,177 3,822 16,391 21,697 20,963 18,924 27,434 7,744 23,088 20,563 6,905 5,946
TOTAL  440425  442039  442040  442041  442046  442052  442057  442059  442060  442061  442065  442066	2 2 2 2 2 2 2 2 2 2 2 2 2 2 2 2 2 2 2	TEXAS  CAMERON TELEPHONE COMPANY - TEXAS BIG BEND TELEPHONE COMPANY INC. BRAZORIA TEL. CO. BRAZOS TELEPHONE COOPERATIVE INC. CAP ROCK TELEPHONE COMPANY INC. CENTRAL TEXAS TELEPHONE CO-OP. INC. COLEMAN COUNTY TELEPHONE CO-OP. INC. COLORADO VALLEY TELEPHONE CO-OP. INC. COMANCHE COUNTY TEL COMPANY INC. COMMUNITY TELEPHONE COMPANY INC. COMMUNITY TELEPHONE COMPANY, INC. CUMBY TELEPHONE COOPERATIVE INC. DELL TELEPHONE CO-OP. INC TX	22,229,278 6,200 16,266 20,437 7,021 11,807 18,227 8,052 25,538 24,408 6,546 4,324 1,908	23,523,868 5,354 15,658 20,015 18,702 15,924 21,681 8,483 26,971 27,992 6,946 4,919 1,773	24,225,943 4,938 15,316 36,084 19,997 18,070 26,061 8,090 25,531 26,233 6,943 5,366 1,949	25,334,177 3,822 16,391 21,697 20,963 18,924 27,434 7,744 23,088 20,563 6,905 5,946 1,816
TOTAL  440425  442039  442040  442041  442046  442052  442057  442059  442060  442061  442065  442066  442068	2 2 2 2 2 2 2 2 2 2 2 2 2 2 2 2 2 2 2	TEXAS  CAMERON TELEPHONE COMPANY - TEXAS BIG BEND TELEPHONE COMPANY INC. BRAZORIA TEL. CO. BRAZOS TELEPHONE COOPERATIVE INC. CAP ROCK TELEPHONE COMPANY INC. CENTRAL TEXAS TELEPHONE CO-OP. INC. COLEMAN COUNTY TELEPHONE CO-OP. INC. COLORADO VALLEY TELEPHONE CO-OP. INC. COMANCHE COUNTY TEL COMPANY INC. COMMUNITY TELEPHONE COMPANY, INC. CUMBY TELEPHONE COOPERATIVE INC. DELL TELEPHONE CO-OP. INC TX EASTEX TELEPHONE COOPERATIVE INC.	22,229,278 6,200 16,266 20,437 7,021 11,807 18,227 8,052 25,538 24,408 6,546 4,324 1,908 115,234	23,523,868 5,354 15,658 20,015 18,702 15,924 21,681 8,483 26,971 27,992 6,946 4,919 1,773 120,150	24,225,943 4,938 15,316 36,084 19,997 18,070 26,061 8,090 25,531 26,233 6,943 5,366 1,949 96,592	25,334,177 3,822 16,391 21,697 20,963 18,924 27,434 7,744 23,088 20,563 6,905 5,946 1,816 84,842
TOTAL  440425  442039  442040  442041  442046  442052  442057  442059  442060  442061  442065  442068  442068	2 2 2 2 2 2 2 2 2 2 2 2 2 2 2 2 2 2 2	TEXAS  CAMERON TELEPHONE COMPANY - TEXAS BIG BEND TELEPHONE COMPANY INC. BRAZORIA TEL. CO. BRAZOS TELEPHONE COOPERATIVE INC. CAP ROCK TELEPHONE COMPANY INC. CENTRAL TEXAS TELEPHONE CO-OP. INC. COLEMAN COUNTY TELEPHONE CO-OP. INC. COLORADO VALLEY TELEPHONE CO-OP. INC. COMANCHE COUNTY TEL COMPANY INC. COMMUNITY TELEPHONE COMPANY, INC. CUMBY TELEPHONE COOPERATIVE INC. DELL TELEPHONE CO-OP. INC TX EASTEX TELEPHONE COOPERATIVE INC. ELECTRA TELEPHONE COMPANY, INC.	22,229,278 6,200 16,266 20,437 7,021 11,807 18,227 8,052 25,538 24,408 6,546 4,324 1,908 115,234 6,328	23,523,868 5,354 15,658 20,015 18,702 15,924 21,681 8,483 26,971 27,992 6,946 4,919 1,773 120,150 7,136	24,225,943 4,938 15,316 36,084 19,997 18,070 26,061 8,090 25,531 26,233 6,943 5,366 1,949 96,592 5,883	25,334,177 3,822 16,391 21,697 20,963 18,924 27,434 7,744 23,088 20,563 6,905 5,946 1,816 84,842 4,630
TOTAL  440425  442039  442040  442041  442046  442052  442057  442059  442060  442061  442065  442066  442068  442069  442070	2 2 2 2 2 2 2 2 2 2 2 2 2 2 2 2 2 2 2	TEXAS  CAMERON TELEPHONE COMPANY - TEXAS BIG BEND TELEPHONE COMPANY INC. BRAZORIA TEL. CO. BRAZOS TELEPHONE COOPERATIVE INC. CAP ROCK TELEPHONE COMPANY INC. CENTRAL TEXAS TELEPHONE CO-OP. INC. COLEMAN COUNTY TELEPHONE CO-OP. INC. COLORADO VALLEY TELEPHONE CO-OP. INC. COMANCHE COUNTY TEL COMPANY INC. COMMUNITY TELEPHONE COMPANY, INC. CUMBY TELEPHONE COOPERATIVE INC. DELL TELEPHONE COOPERATIVE INC. DELL TELEPHONE COOPERATIVE INC. ELECTRA TELEPHONE COMPANY, INC. ETEX TELEPHONE COOPERATIVE INC.	22,229,278 6,200 16,266 20,437 7,021 11,807 18,227 8,052 25,538 24,408 6,546 4,324 1,908 115,234 6,328 50,410	23,523,868 5,354 15,658 20,015 18,702 15,924 21,681 8,483 26,971 27,992 6,946 4,919 1,773 120,150 7,136 53,646	24,225,943 4,938 15,316 36,084 19,997 18,070 26,061 8,090 25,531 26,233 6,943 5,366 1,949 96,592 5,883 53,152	25,334,177 3,822 16,391 21,697 20,963 18,924 27,434 7,744 23,088 20,563 6,905 5,946 1,816 84,842 4,630 36,952
TOTAL  440425  442039  442040  442041  442046  442052  442059  442060  442061  442065  442066  442068  442069  442070  442071	2 2 2 2 2 2 2 2 2 2 2 2 2 2 2 2 2 2 2	TEXAS  CAMERON TELEPHONE COMPANY - TEXAS BIG BEND TELEPHONE COMPANY INC. BRAZORIA TEL. CO. BRAZOS TELEPHONE COOPERATIVE INC. CAP ROCK TELEPHONE COMPANY INC. CENTRAL TEXAS TELEPHONE CO-OP. INC. COLEMAN COUNTY TELEPHONE CO-OP. INC. COLORADO VALLEY TELEPHONE CO-OP. INC. COMMANCHE COUNTY TEL COMPANY INC. COMMUNITY TELEPHONE COMPANY, INC. CUMBY TELEPHONE COMPANY, INC. CUMBY TELEPHONE COOPERATIVE INC. DELL TELEPHONE CO-OP. INC TX EASTEX TELEPHONE COMPANY, INC. ETEX TELEPHONE COMPANY, INC. ETEX TELEPHONE COMPANY, INC. ETEX TELEPHONE COMPANY, INC. ETEX TELEPHONE COOPERATIVE INC. FIVE AREA TELEPHONE CO-OP. INC.	22,229,278 6,200 16,266 20,437 7,021 11,807 18,227 8,052 25,538 24,408 6,546 4,324 1,908 115,234 6,328 50,410 8,485	23,523,868 5,354 15,658 20,015 18,702 15,924 21,681 8,483 26,971 27,992 6,946 4,919 1,773 120,150 7,136 53,646 21,020	24,225,943 4,938 15,316 36,084 19,997 18,070 26,061 8,090 25,531 26,233 6,943 5,366 1,949 96,592 5,883 53,152 22,688	25,334,177 3,822 16,391 21,697 20,963 18,924 27,434 7,744 23,088 20,563 6,905 5,946 1,816 84,842 4,630 36,952 20,383
TOTAL  440425  442039  442040  442041  442046  442052  442057  442059  442060  442061  442065  442066  442068  442069  442070  442071  442072	2 2 2 2 2 2 2 2 2 2 2 2 2 2 2 2 2 2 2	TEXAS  CAMERON TELEPHONE COMPANY - TEXAS BIG BEND TELEPHONE COMPANY INC. BRAZORIA TEL. CO. BRAZOS TELEPHONE COOPERATIVE INC. CAP ROCK TELEPHONE COMPANY INC. CENTRAL TEXAS TELEPHONE CO-OP. INC. COLEMAN COUNTY TELEPHONE CO-OP. INC. COLORADO VALLEY TELEPHONE CO-OP. INC. COMANCHE COUNTY TEL COMPANY INC. COMMUNITY TELEPHONE COMPANY, INC. CUMBY TELEPHONE COOPERATIVE INC. DELL TELEPHONE CO-OP. INC TX EASTEX TELEPHONE COOPERATIVE INC. ELECTRA TELEPHONE COOPERATIVE INC. ETEX TELEPHONE COOPERATIVE INC. FORT BEND TELEPHONE CO-OP. INC.	22,229,278 6,200 16,266 20,437 7,021 11,807 18,227 8,052 25,538 24,408 6,546 4,324 1,908 115,234 6,328 50,410 8,485 100,582	23,523,868 5,354 15,658 20,015 18,702 15,924 21,681 8,483 26,971 27,992 6,946 4,919 1,773 120,150 7,136 53,646 21,020 83,775	24,225,943 4,938 15,316 36,084 19,997 18,070 26,061 8,090 25,531 26,233 6,943 5,366 1,949 96,592 5,883 53,152 22,688 76,753	25,334,177 3,822 16,391 21,697 20,963 18,924 27,434 7,744 23,088 20,563 6,905 5,946 1,816 84,842 4,630 36,952 20,383 83,947
TOTAL  440425  442039  442040  442041  442046  442052  442059  442060  442061  442065  442066  442068  442069  442070  442071	2 2 2 2 2 2 2 2 2 2 2 2 2 2 2 2 2 2 2	TEXAS  CAMERON TELEPHONE COMPANY - TEXAS BIG BEND TELEPHONE COMPANY INC. BRAZORIA TEL. CO. BRAZOS TELEPHONE COOPERATIVE INC. CAP ROCK TELEPHONE COMPANY INC. CENTRAL TEXAS TELEPHONE CO-OP. INC. COLEMAN COUNTY TELEPHONE CO-OP. INC. COLORADO VALLEY TELEPHONE CO-OP. INC. COMMANCHE COUNTY TEL COMPANY INC. COMMUNITY TELEPHONE COMPANY, INC. CUMBY TELEPHONE COMPANY, INC. CUMBY TELEPHONE COOPERATIVE INC. DELL TELEPHONE CO-OP. INC TX EASTEX TELEPHONE COMPANY, INC. ETEX TELEPHONE COMPANY, INC. ETEX TELEPHONE COMPANY, INC. ETEX TELEPHONE COMPANY, INC. ETEX TELEPHONE COOPERATIVE INC. FIVE AREA TELEPHONE CO-OP. INC.	22,229,278 6,200 16,266 20,437 7,021 11,807 18,227 8,052 25,538 24,408 6,546 4,324 1,908 115,234 6,328 50,410 8,485	23,523,868 5,354 15,658 20,015 18,702 15,924 21,681 8,483 26,971 27,992 6,946 4,919 1,773 120,150 7,136 53,646 21,020	24,225,943 4,938 15,316 36,084 19,997 18,070 26,061 8,090 25,531 26,233 6,943 5,366 1,949 96,592 5,883 53,152 22,688 76,753 262	25,334,177 3,822 16,391 21,697 20,963 18,924 27,434 7,744 23,088 20,563 6,905 5,946 1,816 84,842 4,630 36,952 20,383
TOTAL  440425  442039  442040  442041  442046  442052  442057  442059  442060  442061  442065  442066  442068  442069  442070  442071  442072	2 2 2 2 2 2 2 2 2 2 2 2 2 2 2 2 2 2 2	TEXAS  CAMERON TELEPHONE COMPANY - TEXAS BIG BEND TELEPHONE COMPANY INC. BRAZORIA TEL. CO. BRAZOS TELEPHONE COOPERATIVE INC. CAP ROCK TELEPHONE COMPANY INC. CENTRAL TEXAS TELEPHONE CO-OP. INC. COLEMAN COUNTY TELEPHONE CO-OP. INC. COLORADO VALLEY TELEPHONE CO-OP. INC. COMANCHE COUNTY TEL COMPANY INC. COMMUNITY TELEPHONE COMPANY, INC. CUMBY TELEPHONE COOPERATIVE INC. DELL TELEPHONE CO-OP. INC TX EASTEX TELEPHONE COOPERATIVE INC. ELECTRA TELEPHONE COOPERATIVE INC. ETEX TELEPHONE COOPERATIVE INC. FORT BEND TELEPHONE CO-OP. INC.	22,229,278 6,200 16,266 20,437 7,021 11,807 18,227 8,052 25,538 24,408 6,546 4,324 1,908 115,234 6,328 50,410 8,485 100,582	23,523,868 5,354 15,658 20,015 18,702 15,924 21,681 8,483 26,971 27,992 6,946 4,919 1,773 120,150 7,136 53,646 21,020 83,775	24,225,943 4,938 15,316 36,084 19,997 18,070 26,061 8,090 25,531 26,233 6,943 5,366 1,949 96,592 5,883 53,152 22,688 76,753 262 7,898	25,334,177 3,822 16,391 21,697 20,963 18,924 27,434 7,744 23,088 20,563 6,905 5,946 1,816 84,842 4,630 36,952 20,383 83,947
TOTAL  440425  442039  442040  442041  442046  442052  442057  442059  442060  442061  442065  442068  442069  442070  442071  442072  442073	2 2 2 2 2 2 2 2 2 2 2 2 2 2 2 2 2 2 2	TEXAS  CAMERON TELEPHONE COMPANY - TEXAS BIG BEND TELEPHONE COMPANY INC. BRAZORIA TEL. CO. BRAZOS TELEPHONE COOPERATIVE INC. CAP ROCK TELEPHONE COMPANY INC. CENTRAL TEXAS TELEPHONE CO-OP. INC. COLEMAN COUNTY TELEPHONE CO-OP. INC. COLORADO VALLEY TELEPHONE CO-OP. INC. COMANCHE COUNTY TEL COMPANY INC. COMMUNITY TELEPHONE COMPANY, INC. CUMBY TELEPHONE COMPANY, INC. CUMBY TELEPHONE COOPERATIVE INC. DELL TELEPHONE CO-OP. INC TX EASTEX TELEPHONE COMPANY, INC. ETEX TELEPHONE COOPERATIVE INC. FIVE AREA TELEPHONE CO-OP. INC. FORT BEND TELEPHONE CO-OP. INC. FORT BEND TELEPHONE COMPANY BORDER TO BORDER COMMUNICATIONS	22,229,278 6,200 16,266 20,437 7,021 11,807 18,227 8,052 25,538 24,408 6,546 4,324 1,908 115,234 6,328 50,410 8,485 100,582 54	23,523,868 5,354 15,658 20,015 18,702 15,924 21,681 8,483 26,971 27,992 6,946 4,919 1,773 120,150 7,136 53,646 21,020 83,775 220	24,225,943 4,938 15,316 36,084 19,997 18,070 26,061 8,090 25,531 26,233 6,943 5,366 1,949 96,592 5,883 53,152 22,688 76,753 262	25,334,177 3,822 16,391 21,697 20,963 18,924 27,434 7,744 23,088 20,563 6,905 5,946 1,816 84,842 4,630 36,952 20,383 83,947 274
TOTAL  440425  442039  442040  442041  442046  442052  442057  442059  442060  442061  442068  442068  442069  442070  442071  442072  442073  442076	2 2 2 2 2 2 2 2 2 2 2 2 2 2 2 2 2 2 2	TEXAS  CAMERON TELEPHONE COMPANY - TEXAS BIG BEND TELEPHONE COMPANY INC. BRAZORIA TEL. CO. BRAZOS TELEPHONE COOPERATIVE INC. CAP ROCK TELEPHONE COMPANY INC. CENTRAL TEXAS TELEPHONE CO-OP. INC. COLEMAN COUNTY TELEPHONE CO-OP. INC. COLORADO VALLEY TELEPHONE CO-OP. INC. COMANCHE COUNTY TEL COMPANY INC. COMMUNITY TELEPHONE COMPANY, INC. CUMBY TELEPHONE COMPANY, INC. CUMBY TELEPHONE COOPERATIVE INC. DELL TELEPHONE CO-OP. INC TX EASTEX TELEPHONE COMPANY, INC. ETEX TELEPHONE COOPERATIVE INC. FIVE AREA TELEPHONE CO-OP. INC. FORT BEND TELEPHONE COMPANY BORDER TO BORDER COMMUNICATIONS GANADO TELEPHONE COMPANY INC.	22,229,278 6,200 16,266 20,437 7,021 11,807 18,227 8,052 25,538 24,408 6,546 4,324 1,908 115,234 6,328 50,410 8,485 100,582 54 4,800	23,523,868 5,354 15,658 20,015 18,702 15,924 21,681 8,483 26,971 27,992 6,946 4,919 1,773 120,150 7,136 53,646 21,020 83,775 220 6,811	24,225,943 4,938 15,316 36,084 19,997 18,070 26,061 8,090 25,531 26,233 6,943 5,366 1,949 96,592 5,883 53,152 22,688 76,753 262 7,898	25,334,177 3,822 16,391 21,697 20,963 18,924 27,434 7,744 23,088 20,563 6,905 5,946 1,816 84,842 4,630 36,952 20,383 83,947 274 8,946
TOTAL  440425  442039  442040  442041  442046  442052  442057  442059  442060  442061  442065  442066  442068  442069  442071  442070  442071  442072  442073  442076  442080	2 2 2 2 2 2 2 2 2 2 2 2 2 2 2 2 2 2 2	TEXAS  CAMERON TELEPHONE COMPANY - TEXAS BIG BEND TELEPHONE COMPANY INC. BRAZORIA TEL. CO. BRAZOS TELEPHONE COOPERATIVE INC. CAP ROCK TELEPHONE COMPANY INC. CENTRAL TEXAS TELEPHONE CO-OP. INC. COLEMAN COUNTY TELEPHONE CO-OP. INC. COLEMAN COUNTY TELEPHONE CO-OP. INC. COLORADO VALLEY TELEPHONE CO-OP. INC. COMMUNITY TELEPHONE COMPANY INC. COMMUNITY TELEPHONE COMPANY, INC. CUMBY TELEPHONE COOPERATIVE INC. DELL TELEPHONE COOPERATIVE INC. DELL TELEPHONE COOPERATIVE INC. ELECTRA TELEPHONE COMPANY, INC. ETEX TELEPHONE COOPERATIVE INC. FIVE AREA TELEPHONE CO-OP. INC. FORT BEND TELEPHONE CO-OP. INC. FORT BEND TELEPHONE COMPANY BORDER TO BORDER COMMUNICATIONS GANADO TELEPHONE COMPANY INC. GTE SOUTHWEST INC TEXAS	22,229,278 6,200 16,266 20,437 7,021 11,807 18,227 8,052 25,538 24,408 6,546 4,324 1,908 115,234 6,328 50,410 8,485 100,582 54 4,800 3,325,670	23,523,868 5,354 15,658 20,015 18,702 15,924 21,681 8,483 26,971 27,992 6,946 4,919 1,773 120,150 7,136 53,646 21,020 83,775 220 6,811 3,563,914	24,225,943 4,938 15,316 36,084 19,997 18,070 26,061 8,090 25,531 26,233 6,943 5,366 1,949 96,592 5,883 53,152 22,688 76,753 262 7,898 3,999,254	25,334,177 3,822 16,391 21,697 20,963 18,924 27,434 7,744 23,088 20,563 6,905 5,946 1,816 84,842 4,630 36,952 20,383 83,947 274 8,946 4,405,149
TOTAL  440425  442039  442040  442041  442046  442052  442057  442060  442061  442065  442066  442066  442068  442070  442071  442072  442073  442073  442076  442080  442080	2 2 2 2 2 2 2 2 2 2 2 2 2 2 2 2 2 2 2	TEXAS  CAMERON TELEPHONE COMPANY - TEXAS BIG BEND TELEPHONE COMPANY INC. BRAZORIA TEL. CO. BRAZOS TELEPHONE COOPERATIVE INC. CAP ROCK TELEPHONE COMPANY INC. CENTRAL TEXAS TELEPHONE CO-OP. INC. COLEMAN COUNTY TELEPHONE CO-OP. INC. COLORADO VALLEY TELEPHONE CO-OP. INC. COMMUNITY TELEPHONE COMPANY INC. COMMUNITY TELEPHONE COMPANY, INC. CUMBY TELEPHONE COOPERATIVE INC. DELL TELEPHONE COOPERATIVE INC. DELL TELEPHONE COOPERATIVE INC. ELECTRA TELEPHONE COMPANY, INC. ETEX TELEPHONE COMPANY, INC. ETEX TELEPHONE COMPANY, INC. ETEX TELEPHONE COMPANY, INC. ETEX TELEPHONE COMPANY, INC. GTE SOUTHWEST INC. TEXAS GUADALUPE VALLEY TEL CO-OP. INC.	22,229,278 6,200 16,266 20,437 7,021 11,807 18,227 8,052 25,538 24,408 6,546 4,324 1,908 115,234 6,328 50,410 8,485 100,582 54 4,800 3,325,670 112,425	23,523,868 5,354 15,658 20,015 18,702 15,924 21,681 8,483 26,971 27,992 6,946 4,919 1,773 120,150 7,136 53,646 21,020 83,775 220 6,811 3,563,914 124,870	24,225,943 4,938 15,316 36,084 19,997 18,070 26,061 8,090 25,531 26,233 6,943 5,366 1,949 96,592 5,883 53,152 22,688 76,753 262 7,898 3,999,254 137,099	25,334,177 3,822 16,391 21,697 20,963 18,924 27,434 7,744 23,088 20,563 6,905 5,946 1,816 84,842 4,630 36,952 20,383 83,947 274 8,946 4,405,149 149,283
TOTAL  440425  442039  442040  442041  442046  442052  442059  442060  442061  442065  442066  442066  442069  442070  442071  442072  442073  442076  442083  442084	2 2 2 2 2 2 2 2 2 2 2 2 2 2 2 2 2 2 2	TEXAS  CAMERON TELEPHONE COMPANY - TEXAS BIG BEND TELEPHONE COMPANY INC. BRAZORIA TEL. CO. BRAZOS TELEPHONE COOPERATIVE INC. CAP ROCK TELEPHONE COMPANY INC. CENTRAL TEXAS TELEPHONE CO-OP. INC. COLEMAN COUNTY TELEPHONE CO-OP. INC. COLEMAN COUNTY TELEPHONE CO-OP. INC. COLORADO VALLEY TELEPHONE CO-OP. INC. COMANCHE COUNTY TEL COMPANY INC. COMMUNITY TELEPHONE COMPANY, INC. CUMBY TELEPHONE COOPERATIVE INC. DELL TELEPHONE CO-OP. INC TX EASTEX TELEPHONE COOPERATIVE INC. ELECTRA TELEPHONE COMPANY, INC. ETEX TELEPHONE COOPERATIVE INC. FIVE AREA TELEPHONE CO-OP. INC. FORT BEND TELEPHONE COMPANY BORDER TO BORDER COMMUNICATIONS GANADO TELEPHONE COMPANY INC. GTE SOUTHWEST INC TEXAS GUADALUPE VALLEY TEL CO-OP. INC. UNITED TELEPHONE CO. OF TEXAS INC.	22,229,278 6,200 16,266 20,437 7,021 11,807 18,227 8,052 25,538 24,408 6,546 4,324 1,908 115,234 6,328 50,410 8,485 100,582 54 4,800 3,325,670 112,425 491,727	23,523,868 5,354 15,658 20,015 18,702 15,924 21,681 8,483 26,971 27,992 6,946 4,919 1,773 120,150 7,136 53,646 21,020 83,775 220 6,811 3,563,914 124,870 526,447	24,225,943 4,938 15,316 36,084 19,997 18,070 26,061 8,090 25,531 26,233 6,943 5,366 1,949 96,592 5,883 53,152 22,688 76,753 262 7,898 3,999,254 137,099 581,461	25,334,177 3,822 16,391 21,697 20,963 18,924 27,434 7,744 23,088 20,563 6,905 5,946 1,816 84,842 4,630 36,952 20,383 83,947 274 8,946 4,405,149 149,283 354,906
TOTAL  440425  442049  442040  442041  442046  442052  442057  442059  442060  442061  442065  442068  442068  442070  442071  442072  442073  442076  442080  442083  442084  442084	2 2 2 2 2 2 2 2 2 2 2 2 2 2 2 2 2 2 2	TEXAS  CAMERON TELEPHONE COMPANY - TEXAS  BIG BEND TELEPHONE COMPANY INC.  BRAZORIA TEL. CO.  BRAZOS TELEPHONE COOPERATIVE INC.  CAP ROCK TELEPHONE COMPANY INC.  CENTRAL TEXAS TELEPHONE CO-OP. INC.  COLEMAN COUNTY TELEPHONE CO-OP. INC.  COLORADO VALLEY TELEPHONE CO-OP. INC.  COMMUNITY TELEPHONE COMPANY INC.  COMMUNITY TELEPHONE COMPANY, INC.  CUMBY TELEPHONE COOPERATIVE INC.  DELL TELEPHONE CO-OP. INC TX  EASTEX TELEPHONE COOPERATIVE INC.  ELECTRA TELEPHONE COOPERATIVE INC.  FIVE AREA TELEPHONE COOPERATIVE INC.  FORT BEND TELEPHONE CO-OP. INC.  FORT BEND TELEPHONE CO-OP. INC.  GANADO TELEPHONE COMPANY  BORDER TO BORDER COMMUNICATIONS  GANADO TELEPHONE COMPANY INC.  GTE SOUTHWEST INC TEXAS  GUADALUPE VALLEY TEL CO-OP. INC.  HILL COUNTRY TELEPHONE CO-OP. INC.	22,229,278 6,200 16,266 20,437 7,021 11,807 18,227 8,052 25,538 24,408 6,546 4,324 1,908 115,234 6,328 50,410 8,485 100,582 54 4,800 3,325,670 112,425 491,727 44,383	23,523,868 5,354 15,658 20,015 18,702 15,924 21,681 8,483 26,971 27,992 6,946 4,919 1,773 120,150 7,136 53,646 21,020 83,775 220 6,811 3,563,914 124,870 526,447 43,596	24,225,943 4,938 15,316 36,084 19,997 18,070 26,061 8,090 25,531 26,233 6,943 5,366 1,949 96,592 5,883 53,152 22,688 76,753 262 7,898 3,999,254 137,099 581,461 45,992	25,334,177 3,822 16,391 21,697 20,963 18,924 27,434 7,744 23,088 20,563 6,905 5,946 1,816 84,842 4,630 36,952 20,383 83,947 274 8,946 4,405,149 149,283 354,906 50,543
TOTAL  440425  442039  442040  442041  442046  442052  442057  442059  442060  442061  442065  442068  442068  442070  442071  442072  442073  442076  442083  442086  442086  442086  442086  442086  442086  442086	2 2 2 2 2 2 2 2 2 2 2 2 2 2 2 2 2 2 2	TEXAS  CAMERON TELEPHONE COMPANY - TEXAS BIG BEND TELEPHONE COMPANY INC. BRAZORIA TEL. CO. BRAZOS TELEPHONE COOPERATIVE INC. CAP ROCK TELEPHONE COMPANY INC. CENTRAL TEXAS TELEPHONE CO-OP. INC. COLEMAN COUNTY TELEPHONE CO-OP. INC. COLORADO VALLEY TELEPHONE CO-OP. INC. COMMUNITY TELEPHONE COMPANY INC. COMMUNITY TELEPHONE COMPANY, INC. CUMBY TELEPHONE COMPANY, INC. CUMBY TELEPHONE COOPERATIVE INC. DELL TELEPHONE COOPERATIVE INC. ELECTRA TELEPHONE COMPANY, INC. ETEX TELEPHONE COOPERATIVE INC. FIVE AREA TELEPHONE CO-OP. INC. FORT BEND TELEPHONE CO-OP. INC. FORT BEND TELEPHONE COMPANY BORDER TO BORDER COMMUNICATIONS GANADO TELEPHONE COMPANY INC. GTE SOUTHWEST INC TEXAS GUADALUPE VALLEY TEL CO-OP. INC. UNITED TELEPHONE CO. OF TEXAS INC. HILL COUNTRY TELEPHONE CO-OP. INC.	22,229,278 6,200 16,266 20,437 7,021 11,807 18,227 8,052 25,538 24,408 6,546 4,324 1,908 115,234 6,328 50,410 8,485 100,582 54 4,800 3,325,670 112,425 491,727 44,383 5,979	23,523,868 5,354 15,658 20,015 18,702 15,924 21,681 8,483 26,971 27,992 6,946 4,919 1,773 120,150 7,136 53,646 21,020 83,775 220 6,811 3,563,914 124,870 526,447 43,596 8,220	24,225,943 4,938 15,316 36,084 19,997 18,070 26,061 8,090 25,531 26,233 6,943 5,366 1,949 96,592 5,883 53,152 22,688 76,753 262 7,898 3,999,254 137,099 581,461 45,992 9,212	25,334,177 3,822 16,391 21,697 20,963 18,924 27,434 7,744 23,088 20,563 6,905 5,946 1,816 84,842 4,630 36,952 20,383 83,947 274 8,946 4,405,149 149,283 354,906 50,543 8,107
TOTAL  440425  442039  442040  442041  442046  442052  442057  442059  442060  442061  442065  442066  442068  442070  442071  442072  442072  442073  442076  442080  442083  442084  442086  442080  442090  442091	2 2 2 2 2 2 2 2 2 2 2 2 2 2 2 2 2 2 2	TEXAS  CAMERON TELEPHONE COMPANY - TEXAS BIG BEND TELEPHONE COMPANY INC. BRAZORIA TEL. CO. BRAZOS TELEPHONE COOPERATIVE INC. CAP ROCK TELEPHONE COMPANY INC. CENTRAL TEXAS TELEPHONE CO-OP. INC. COLEMAN COUNTY TELEPHONE CO-OP. INC. COLEMAN COUNTY TELEPHONE CO-OP. INC. COLORADO VALLEY TELEPHONE CO-OP. INC. COMMUNITY TELEPHONE COMPANY INC. COMMUNITY TELEPHONE COMPANY, INC. CUMBY TELEPHONE COOPERATIVE INC. DELL TELEPHONE COOPERATIVE INC. DELL TELEPHONE COOPERATIVE INC. ELECTRA TELEPHONE COMPANY, INC. ETEX TELEPHONE COOPERATIVE INC. FIVE AREA TELEPHONE CO-OP. INC. FORT BEND TELEPHONE COMPANY BORDER TO BORDER COMMUNICATIONS GANADO TELEPHONE COMPANY INC. GTE SOUTHWEST INC TEXAS GUADALUPE VALLEY TEL CO-OP. INC. UNITED TELEPHONE CO. OF TEXAS INC. HILL COUNTRY TELEPHONE CO-OP. INC. ALENCO COMMUNICATIONS, INC. ETS TELEPHONE COMPANY, INC.	22,229,278 6,200 16,266 20,437 7,021 11,807 18,227 8,052 25,538 24,408 6,546 4,324 1,908 115,234 6,328 50,410 8,485 100,582 54 4,800 3,325,670 112,425 491,727 44,383 5,979 0	23,523,868 5,354 15,658 20,015 18,702 15,924 21,681 8,483 26,971 27,992 6,946 4,919 1,773 120,150 7,136 53,646 21,020 83,775 220 6,811 3,563,914 124,870 526,447 43,596 8,220 16	24,225,943 4,938 15,316 36,084 19,997 18,070 26,061 8,090 25,531 26,233 6,943 5,366 1,949 96,592 5,883 53,152 22,688 76,753 262 7,898 3,999,254 137,099 581,461 45,992 9,212 285	25,334,177 3,822 16,391 21,697 20,963 18,924 27,434 7,744 23,088 20,563 6,905 5,946 1,816 84,842 4,630 36,952 20,383 83,947 274 8,946 4,405,149 149,283 354,906 50,543 8,107 2,710
TOTAL  440425  442039  442040  442041  442046  442052  442057  442060  442061  442065  442066  442068  442070  442071  442072  442073  442073  442084  442084  442086  442084  442089  442089  442091  442091	2 2 2 2 2 2 2 2 2 2 2 2 2 2 2 2 2 2 2	TEXAS  CAMERON TELEPHONE COMPANY - TEXAS BIG BEND TELEPHONE COMPANY INC. BRAZORIA TEL. CO. BRAZOS TELEPHONE COOPERATIVE INC. CAP ROCK TELEPHONE COMPANY INC. CENTRAL TEXAS TELEPHONE CO-OP. INC. COLEMAN COUNTY TELEPHONE CO-OP. INC. COLORADO VALLEY TELEPHONE CO-OP. INC. COMMUNITY TELEPHONE COMPANY INC. COMMUNITY TELEPHONE COMPANY, INC. CUMBY TELEPHONE COOPERATIVE INC. DELL TELEPHONE COOPERATIVE INC. DELL TELEPHONE COOPERATIVE INC. ELECTRA TELEPHONE COMPANY, INC. ETEX TELEPHONE COOPERATIVE INC. FIVE AREA TELEPHONE COMPANY, INC. FORT BEND TELEPHONE CO-OP. INC. FORT BEND TELEPHONE COMPANY BORDER TO BORDER COMMUNICATIONS GANADO TELEPHONE COMPANY INC. GTE SOUTHWEST INC TEXAS GUADALUPE VALLEY TEL CO-OP. INC. UNITED TELEPHONE CO. OF TEXAS INC. HILL COUNTRY TELEPHONE CO-OP. INC. ALENCO COMMUNICATIONS, INC. ETS TELEPHONE COMPANY, INC. INDUSTRY TELEPHONE COMPANY	22,229,278 6,200 16,266 20,437 7,021 11,807 18,227 8,052 25,538 24,408 6,546 4,324 1,908 115,234 6,328 50,410 8,485 100,582 54 4,800 3,325,670 112,425 491,727 44,383 5,979 0 7,517	23,523,868 5,354 15,658 20,015 18,702 15,924 21,681 8,483 26,971 27,992 6,946 4,919 1,773 120,150 7,136 53,646 21,020 83,775 220 6,811 3,563,914 124,870 526,447 43,596 8,220 16 7,387	24,225,943 4,938 15,316 36,084 19,997 18,070 26,061 8,090 25,531 26,233 6,943 5,366 1,949 96,592 5,883 53,152 22,688 76,753 262 7,898 3,999,254 137,099 581,461 45,992 9,212 285 7,206	25,334,177 3,822 16,391 21,697 20,963 18,924 27,434 7,744 23,088 20,563 6,905 5,946 1,816 84,842 4,630 36,952 20,383 83,947 274 8,946 4,405,149 149,283 354,906 50,543 8,107 2,710 6,514
TOTAL  440425  442039  442040  442041  442046  442052  442057  442059  442060  442061  442065  442066  442068  442069  442070  442071  442072  442073  442076  442080  442080  442080  442080  442080  442080  442090  442091  442097  442101	2 2 2 2 2 2 2 2 2 2 2 2 2 2 2 2 2 2 2	TEXAS  CAMERON TELEPHONE COMPANY - TEXAS  BIG BEND TELEPHONE COMPANY INC.  BRAZORIA TEL. CO.  BRAZOS TELEPHONE COOPERATIVE INC.  CAP ROCK TELEPHONE COMPANY INC.  CENTRAL TEXAS TELEPHONE CO-OP. INC.  COLEMAN COUNTY TELEPHONE CO-OP. INC.  COLORADO VALLEY TELEPHONE CO-OP. INC.  COMMUNITY TELEPHONE COMPANY INC.  COMMUNITY TELEPHONE COMPANY, INC.  CUMBY TELEPHONE COOPERATIVE INC.  DELL TELEPHONE CO-OP. INC TX  EASTEX TELEPHONE COOPERATIVE INC.  ELECTRA TELEPHONE COMPANY, INC.  ETEX TELEPHONE COOPERATIVE INC.  FIVE AREA TELEPHONE COOPERATIVE INC.  FORT BEND TELEPHONE CO-OP. INC.  FORT BEND TELEPHONE COMPANY  BORDER TO BORDER COMMUNICATIONS  GANADO TELEPHONE COMPANY INC.  GTE SOUTHWEST INC TEXAS  GUADALUPE VALLEY TEL CO-OP. INC.  UNITED TELEPHONE CO. OF TEXAS INC.  HILL COUNTRY TELEPHONE CO-OP. INC.  ALENCO COMMUNICATIONS, INC.  ETS TELEPHONE COMPANY  KERRYILLE TELEPHONE COMPANY  KERRYILLE TELEPHONE COMPANY  KERRYILLE TELEPHONE COMPANY  CENTURY TELEPHONE OF LAKE DALLAS, INC.	22,229,278 6,200 16,266 20,437 7,021 11,807 18,227 8,052 25,538 24,408 6,546 4,324 1,908 115,234 6,328 50,410 8,485 100,582 54 4,800 3,325,670 112,425 491,727 44,383 5,979 0 7,517 60,171 20,489	23,523,868 5,354 15,658 20,015 18,702 15,924 21,681 8,483 26,971 27,992 6,946 4,919 1,773 120,150 7,136 53,646 21,020 83,775 220 6,811 3,563,914 124,870 526,447 43,596 8,220 16 7,387 76,910 20,220	24,225,943 4,938 15,316 36,084 19,997 18,070 26,061 8,090 25,531 26,233 6,943 5,366 1,949 96,592 5,883 53,152 22,688 76,753 262 7,898 3,999,254 137,099 581,461 45,992 9,212 285 7,206 78,655 21,603	25,334,177 3,822 16,391 21,697 20,963 18,924 27,434 7,744 23,088 20,563 6,905 5,946 1,816 84,842 4,630 36,952 20,383 83,947 274 8,946 4,405,149 149,283 354,906 50,543 8,107 2,710 6,514 70,997 23,308
TOTAL  440425  442039  442040  442041  442046  442052  442057  442059  442060  442061  442065  442066  442068  442069  442070  442071  442072  442073  442076  442080  442083  442084  442080  442081  442080  442081  442081  442081  442081  442081  442081  442081  442091  442091  442091  442091  442091  442091  442091	2 2 2 2 2 2 2 2 2 2 2 2 2 2 2 2 2 2 2	TEXAS  CAMERON TELEPHONE COMPANY - TEXAS  BIG BEND TELEPHONE COMPANY INC.  BRAZORIA TEL. CO.  BRAZOS TELEPHONE COOPERATIVE INC.  CAP ROCK TELEPHONE COMPANY INC.  CENTRAL TEXAS TELEPHONE CO-OP. INC.  COLEMAN COUNTY TELEPHONE CO-OP. INC.  COLORADO VALLEY TELEPHONE CO-OP. INC.  COMANCHE COUNTY TEL COMPANY INC.  COMMUNITY TELEPHONE COMPANY, INC.  CUMBY TELEPHONE COOPERATIVE INC.  DELL TELEPHONE CO-OP. INC TX  EASTEX TELEPHONE COOPERATIVE INC.  ELECTRA TELEPHONE COOPERATIVE INC.  FIVE AREA TELEPHONE COOPERATIVE INC.  FORT BEND TELEPHONE CO-OP. INC.  FORT BEND TELEPHONE COMPANY  BORDER TO BORDER COMMUNICATIONS  GANADO TELEPHONE COMPANY INC.  GTE SOUTHWEST INC TEXAS  GUADALUPE VALLEY TEL CO-OP. INC.  UNITED TELEPHONE CO. OF TEXAS INC.  HILL COUNTRY TELEPHONE CO-OP. INC.  ALENCO COMMUNICATIONS, INC.  ETS TELEPHONE COMPANY  KERRYILLE TELEPHONE COMPANY  KERRYILLE TELEPHONE COMPANY  KERRYILLE TELEPHONE OF LAKE DALLAS, INC.  LA WARD TELEPHONE EXCHANGE INC.	22,229,278 6,200 16,266 20,437 7,021 11,807 18,227 8,052 25,538 24,408 6,546 4,324 1,908 115,234 6,328 50,410 8,485 100,582 54 4,800 3,325,670 112,425 491,727 44,383 5,979 0 7,517 60,171 20,489 4,918	23,523,868 5,354 15,658 20,015 18,702 15,924 21,681 8,483 26,971 27,992 6,946 4,919 1,773 120,150 7,136 53,646 21,020 83,775 220 6,811 3,563,914 124,870 526,447 43,596 8,220 16 7,387 76,910 20,220 5,691	24,225,943 4,938 15,316 36,084 19,997 18,070 26,061 8,090 25,531 26,233 6,943 5,366 1,949 96,592 5,883 53,152 22,688 76,753 262 7,898 3,999,254 137,099 581,461 45,992 9,212 285 7,206 78,655 21,603 3,524	25,334,177 3,822 16,391 21,697 20,963 18,924 27,434 7,744 23,088 20,563 6,905 5,946 1,816 84,842 4,630 36,952 20,383 83,947 274 8,946 4,405,149 149,283 354,906 50,543 8,107 2,710 6,514 70,997 23,308 3,903
TOTAL  440425  442039  442040  442041  442046  442052  442057  442060  442061  442065  442066  442068  442069  442071  442071  442072  442073  442076  442083  442084  442080  442083  442080  442090  442091  442093  442091  442101  442103  442104	2 2 2 2 2 2 2 2 2 2 2 2 2 2 2 2 2 2 2	TEXAS  CAMERON TELEPHONE COMPANY - TEXAS BIG BEND TELEPHONE COMPANY INC. BRAZORIA TEL. CO. BRAZOS TELEPHONE COOPERATIVE INC. CAP ROCK TELEPHONE COMPANY INC. CENTRAL TEXAS TELEPHONE CO-OP. INC. COLEMAN COUNTY TELEPHONE CO-OP. INC. COLEMAN COUNTY TELEPHONE CO-OP. INC. COLORADO VALLEY TELEPHONE CO-OP. INC. COMMUNITY TELEPHONE COMPANY INC. COMMUNITY TELEPHONE COMPANY, INC. CUMBY TELEPHONE COOPERATIVE INC. DELL TELEPHONE COOPERATIVE INC. DELL TELEPHONE COOPERATIVE INC. ELECTRA TELEPHONE COMPANY, INC. ETEX TELEPHONE COOPERATIVE INC. FIVE AREA TELEPHONE CO-OP. INC. FORT BEND TELEPHONE COMPANY BORDER TO BORDER COMMUNICATIONS GANADO TELEPHONE COMPANY INC. GTE SOUTHWEST INC TEXAS GUADALUPE VALLEY TEL CO-OP. INC. UNITED TELEPHONE CO. OF TEXAS INC. HILL COUNTRY TELEPHONE CO-OP. INC. ALENCO COMMUNICATIONS, INC. ETS TELEPHONE COMPANY, INC. INDUSTRY TELEPHONE COMPANY KERRVILLE TELEPHONE COMPANY KERRVILLE TELEPHONE COMPANY KERRVILLE TELEPHONE OF LAKE DALLAS, INC. LAWARD TELEPHONE EXCHANGE INC. LAKE LIVINGSTON TEL. CO.	22,229,278 6,200 16,266 20,437 7,021 11,807 18,227 8,052 25,538 24,408 6,546 4,324 1,908 115,234 6,328 50,410 8,485 100,582 54 4,800 3,325,670 112,425 491,727 44,383 5,979 0 7,517 60,171 20,489 4,918 3,829	23,523,868 5,354 15,658 20,015 18,702 15,924 21,681 8,483 26,971 27,992 6,946 4,919 1,773 120,150 7,136 53,646 21,020 83,775 220 6,811 3,563,914 124,870 526,447 43,596 8,220 16 7,387 76,910 20,220 5,691 3,981	24,225,943 4,938 15,316 36,084 19,997 18,070 26,061 8,090 25,531 26,233 6,943 5,366 1,949 96,592 5,883 53,152 22,688 76,753 262 7,898 3,999,254 137,099 581,461 45,992 9,212 285 7,206 78,655 21,603 3,524 3,986	25,334,177 3,822 16,391 21,697 20,963 18,924 27,434 7,744 23,088 20,563 6,905 5,946 1,816 84,842 4,630 36,952 20,383 83,947 274 8,946 4,405,149 149,283 354,906 50,543 8,107 2,710 6,514 70,997 23,308 3,903 3,903 3,903 3,795
TOTAL  440425  442039  442040  442041  442046  442052  442057  442059  442061  442065  442066  442068  442070  442071  442072  442072  442073  442074  442084  442084  442086  442089  442089  442089  442081  442097  442091  442091  442101  442103	2 2 2 2 2 2 2 2 2 2 2 2 2 2 2 2 2 2 2	TEXAS  CAMERON TELEPHONE COMPANY - TEXAS BIG BEND TELEPHONE COMPANY INC. BRAZORIA TEL. CO. BRAZOS TELEPHONE COOPERATIVE INC. CAP ROCK TELEPHONE COMPANY INC. CENTRAL TEXAS TELEPHONE CO-OP. INC. COLEMAN COUNTY TELEPHONE CO-OP. INC. COLORADO VALLEY TELEPHONE CO-OP. INC. COMMUNITY TELEPHONE COMPANY INC. COMMUNITY TELEPHONE COMPANY, INC. CUMBY TELEPHONE COOPERATIVE INC. DELL TELEPHONE COOPERATIVE INC. DELL TELEPHONE COOPERATIVE INC. ELECTRA TELEPHONE COMPANY, INC. ETEX TELEPHONE COOPERATIVE INC. FIVE AREA TELEPHONE COOPERATIVE INC. FORT BEND TELEPHONE CO-OP. INC. FORT BEND TELEPHONE COMPANY BORDER TO BORDER COMMUNICATIONS GANADO TELEPHONE COMPANY INC. GTE SOUTHWEST INC TEXAS GUADALUPE VALLEY TEL CO-OP. INC. UNITED TELEPHONE CO. OF TEXAS INC. HILL COUNTRY TELEPHONE CO-OP. INC. ALENCO COMMUNICATIONS, INC. ETS TELEPHONE COMPANY, INC. INDUSTRY TELEPHONE COMPANY KERRVILLE TELEPHONE COMPANY KERRVILLE TELEPHONE COMPANY KERRVILLE TELEPHONE COMPANY CENTURY TELEPHONE OF LAKE DALLAS, INC. LA WARD TELEPHONE EXCHANGE INC. LAKE LIVINGSTON TEL. CO. LIPAN TELEPHONE COMPANY	22,229,278 6,200 16,266 20,437 7,021 11,807 18,227 8,052 25,538 24,408 6,546 4,324 1,908 115,234 6,328 50,410 8,485 100,582 54 4,800 3,325,670 112,425 491,727 44,383 5,979 0 7,517 60,171 20,489 4,918 3,829 5,428	23,523,868 5,354 15,658 20,015 18,702 15,924 21,681 8,483 26,971 27,992 6,946 4,919 1,773 120,150 7,136 53,646 21,020 83,775 220 6,811 3,563,914 124,870 526,447 43,596 8,220 16 7,387 76,910 20,220 5,691 3,981 6,314	24,225,943 4,938 15,316 36,084 19,997 18,070 26,061 8,090 25,531 26,233 6,943 5,366 1,949 96,592 5,883 53,152 22,688 76,753 262 7,898 3,999,254 137,099 581,461 45,992 9,212 285 7,206 78,655 21,603 3,524 3,986 6,668	25,334,177 3,822 16,391 21,697 20,963 18,924 27,434 7,744 23,088 20,563 6,905 5,946 1,816 84,842 4,630 36,952 20,383 83,947 274 8,946 4,405,149 149,283 354,906 50,543 8,107 2,710 6,514 70,997 23,308 3,903 3,795 6,149
TOTAL  440425 442039 442040 442041 442046 442052 442057 442059 442060 442061 442065 442066 442068 442070 442071 442072 442073 442073 442073 442084 442086 442086 442089 442090 442091 442091 442101 442103 442104 442105 442109	2 2 2 2 2 2 2 2 2 2 2 2 2 2 2 2 2 2 2	TEXAS  CAMERON TELEPHONE COMPANY - TEXAS BIG BEND TELEPHONE COMPANY INC. BRAZORIA TEL. CO. BRAZOS TELEPHONE COOPERATIVE INC. CAP ROCK TELEPHONE COMPANY INC. CENTRAL TEXAS TELEPHONE CO-OP. INC. COLEMAN COUNTY TELEPHONE CO-OP. INC. COLEMAN COUNTY TELEPHONE CO-OP. INC. COLORADO VALLEY TELEPHONE CO-OP. INC. COMMUNITY TELEPHONE COMPANY, INC. COMMUNITY TELEPHONE COMPANY, INC. CUMBY TELEPHONE COOPERATIVE INC. DELL TELEPHONE CO-OP. INC TX EASTEX TELEPHONE COMPANY, INC. ETEX TELEPHONE COMPANY, INC. ETEX TELEPHONE COMPANY, INC. FIVE AREA TELEPHONE COMPANY, INC. FORT BEND TELEPHONE COMPANY BORDER TO BORDER COMMUNICATIONS GANADO TELEPHONE COMPANY INC. GTE SOUTHWEST INC TEXAS GUADALUPE VALLEY TEL CO-OP. INC. UNITED TELEPHONE CO. OF TEXAS INC. HILL COUNTRY TELEPHONE CO-OP. INC. ALENCO COMMUNICATIONS, INC. ETS TELEPHONE COMPANY, INC. INDUSTRY TELEPHONE CO-OP. INC. ALENCO COMMUNICATIONS, INC. ETS TELEPHONE COMPANY, INC. INDUSTRY TELEPHONE COMPANY KERRVILLE TELEPHONE COMPANY KERRVILLE TELEPHONE COMPANY KERRVILLE TELEPHONE COMPANY CENTURY TELEPHONE COMPANY CENTURY TELEPHONE COMPANY CENTURY TELEPHONE COMPANY CENTURY TELEPHONE COMPANY LUFKIN-CONROE TELEPHONE EXCHANGE, INC.	22,229,278 6,200 16,266 20,437 7,021 11,807 18,227 8,052 25,538 24,408 6,546 4,324 1,908 115,234 6,328 50,410 8,485 100,582 54 4,800 3,325,670 112,425 491,727 44,383 5,979 0 7,517 60,171 20,489 4,918 3,829 5,428 276,645	23,523,868 5,354 15,658 20,015 18,702 15,924 21,681 8,483 26,971 27,992 6,946 4,919 1,773 120,150 7,136 53,646 21,020 83,775 220 6,811 3,563,914 124,870 526,447 43,596 8,220 16 7,387 76,910 20,220 5,691 3,981 6,314 256,346	24,225,943 4,938 15,316 36,084 19,997 18,070 26,061 8,090 25,531 26,233 6,943 5,366 1,949 96,592 5,883 53,152 22,688 76,753 262 7,898 3,999,254 137,099 581,461 45,992 9,212 285 7,206 78,655 21,603 3,524 3,986 6,668 270,945	25,334,177 3,822 16,391 21,697 20,963 18,924 27,434 7,744 23,088 20,563 6,905 5,946 1,816 84,842 4,630 36,952 20,383 83,947 274 8,946 4,405,149 149,283 354,906 50,543 8,107 2,710 6,514 70,997 23,308 3,903 3,795 6,149 298,579
TOTAL  440425  442039  442040  442041  442046  442052  442059  442060  442061  442065  442066  442066  442068  442070  442071  442072  442073  442073  442084  442086  442080  442090  442091  442091  442103  442103  442105  442109  442105	2 2 2 2 2 2 2 2 2 2 2 2 2 2 2 2 2 2 2	TEXAS  CAMERON TELEPHONE COMPANY - TEXAS  BIG BEND TELEPHONE COMPANY INC.  BRAZORIA TEL. CO.  BRAZOS TELEPHONE COOPERATIVE INC.  CAP ROCK TELEPHONE COMPANY INC.  CENTRAL TEXAS TELEPHONE CO-OP. INC.  COLEMAN COUNTY TELEPHONE CO-OP. INC.  COLORADO VALLEY TELEPHONE CO-OP. INC.  COMANCHE COUNTY TEL COMPANY INC.  COMMUNITY TELEPHONE COMPANY, INC.  CUMBY TELEPHONE COOPERATIVE INC.  DELL TELEPHONE COOPERATIVE INC.  ELECTRA TELEPHONE COOPERATIVE INC.  ELECTRA TELEPHONE COMPANY, INC.  ETEX TELEPHONE COOPERATIVE INC.  FIVE AREA TELEPHONE COMPANY  BORDER TO BORDER COMMUNICATIONS  GANADO TELEPHONE COMPANY INC.  GTE SOUTHWEST INC TEXAS  GUADALUPE VALLEY TEL CO-OP. INC.  UNITED TELEPHONE CO. OF TEXAS INC.  HILL COUNTRY TELEPHONE CO-OP. INC.  ALENCO COMMUNICATIONS, INC.  ETS TELEPHONE COMPANY  KERRYULLE TELEPHONE CO-OP. INC.  ALENCO COMMUNICATIONS, INC.  ETS TELEPHONE COMPANY  CENTURY TELEPHONE EXCHANGE INC.  LAWARD TELEPHONE EXCHANGE, INC.  MID-PLAINS RURAL TEL. CO-OP. INC.	22,229,278 6,200 16,266 20,437 7,021 11,807 18,227 8,052 25,538 24,408 6,546 4,324 1,908 115,234 6,328 50,410 8,485 100,582 54 4,800 3,325,670 112,425 491,727 44,383 5,979 0 7,517 60,171 20,489 4,918 3,829 5,428 276,645 13,835	23,523,868 5,354 15,658 20,015 18,702 15,924 21,681 8,483 26,971 27,992 6,946 4,919 1,773 120,150 7,136 53,646 21,020 83,775 220 6,811 3,563,914 124,870 526,447 43,596 8,220 16 7,387 76,910 20,220 5,691 3,981 6,314 256,346 8,445	24,225,943 4,938 15,316 36,084 19,997 18,070 26,061 8,090 25,531 26,233 6,943 5,366 1,949 96,592 5,883 53,152 22,688 76,753 262 7,898 3,999,254 137,099 581,461 45,992 9,212 285 7,206 78,655 21,603 3,524 3,986 6,668 270,945 8,339	25,334,177  3,822 16,391 21,697 20,963 18,924 27,434 7,744 23,088 20,563 6,905 5,946 1,816 84,842 4,630 36,952 20,383 83,947 274 8,946 4,405,149 149,283 354,906 50,543 8,107 2,710 6,514 70,997 23,308 3,903 3,795 6,149 298,579 8,228
TOTAL  440425  442039  442040  442041  442046  442052  442059  442060  442065  442066  442068  442069  442070  442071  442072  442073  442076  442080  442090  442091  442103  442101  442103  442104  442105  442109	2 2 2 2 2 2 2 2 2 2 2 2 2 2 2 2 2 2 2	TEXAS  CAMERON TELEPHONE COMPANY - TEXAS BIG BEND TELEPHONE COMPANY INC. BRAZORIA TEL. CO. BRAZOS TELEPHONE COOPERATIVE INC. CAP ROCK TELEPHONE COMPANY INC. CENTRAL TEXAS TELEPHONE CO-OP. INC. COLEMAN COUNTY TELEPHONE CO-OP. INC. COLORADO VALLEY TELEPHONE CO-OP. INC. COMANCHE COUNTY TEL COMPANY INC. COMMUNITY TELEPHONE COMPANY, INC. CUMBY TELEPHONE COOPERATIVE INC. DELL TELEPHONE CO-OP. INC TX EASTEX TELEPHONE COOPERATIVE INC. ELECTRA TELEPHONE COOPERATIVE INC. ELECTRA TELEPHONE COOPERATIVE INC. FIVE AREA TELEPHONE COMPANY, INC. FORT BEND TELEPHONE COMPANY BORDER TO BORDER COMMUNICATIONS GANADO TELEPHONE COMPANY INC. GTE SOUTHWEST INC TEXAS GUADALUPE VALLEY TEL CO-OP. INC. UNITED TELEPHONE CO. OF TEXAS INC. HILL COUNTRY TELEPHONE CO-OP. INC. ALENCO COMMUNICATIONS, INC. ETS TELEPHONE COMPANY, INC. INDUSTRY TELEPHONE CO-OP. INC. ALENCO COMMUNICATIONS, INC. ETS TELEPHONE COMPANY VERRVILLE TELEPHONE COMPANY VERRVILLE TELEPHONE COMPANY CENTURY TELEPHONE COMPANY CENTURY TELEPHONE COMPANY CENTURY TELEPHONE EXCHANGE INC. LA WARD TELEPHONE EXCHANGE INC. LAWARD TELEPHONE COMPANY LUFKIN-CONROE TELEPHONE EXCHANGE, INC. MID-PLAINS RURAL TEL. CO-OP. INC. CENTRAL TELEPHONE COMPANY OF TEXAS	22,229,278 6,200 16,266 20,437 7,021 11,807 18,227 8,052 25,538 24,408 6,546 4,324 1,908 115,234 6,328 50,410 8,485 100,582 54 4,800 3,325,670 112,425 491,727 44,383 5,979 0 7,517 60,171 20,489 4,918 3,829 5,428 276,645 13,835 398,096	23,523,868 5,354 15,658 20,015 18,702 15,924 21,681 8,483 26,971 27,992 6,946 4,919 1,773 120,150 7,136 53,646 21,020 83,775 220 6,811 3,563,914 124,870 526,447 43,596 8,220 16 7,387 76,910 20,220 5,691 3,981 6,314 256,346 8,445 407,471	24,225,943 4,938 15,316 36,084 19,997 18,070 26,061 8,090 25,531 26,233 6,943 5,366 1,949 96,592 5,883 53,152 22,688 76,753 262 7,898 3,999,254 137,099 581,461 45,992 9,212 285 7,206 78,655 21,603 3,524 3,986 6,668 270,945 8,339 445,378	25,334,177  3,822 16,391 21,697 20,963 18,924 27,434 7,744 23,088 20,563 6,905 5,946 1,816 84,842 4,630 36,952 20,383 83,947 274 8,946 4,405,149 149,283 354,906 50,543 8,107 2,710 6,514 70,997 23,308 3,903 3,795 6,149 298,579 8,228 601,178
TOTAL  440425  442039  442040  442041  442046  442052  442057  442065  442066  442065  442066  442068  442070  442071  442072  442072  442073  442076  442080  442083  442084  442080  442083  442084  442083  442090  442091  442093  442091  442105  442105  442105  442105  442105  442114  442116	2 2 2 2 2 2 2 2 2 2 2 2 2 2 2 2 2 2 2	TEXAS  CAMERON TELEPHONE COMPANY - TEXAS BIG BEND TELEPHONE COMPANY INC. BRAZORIA TEL. CO. BRAZOS TELEPHONE COOPERATIVE INC. CAP ROCK TELEPHONE COMPANY INC. CENTRAL TEXAS TELEPHONE CO-OP. INC. COLEMAN COUNTY TELEPHONE CO-OP. INC. COLORADO VALLEY TELEPHONE CO-OP. INC. COMANCHE COUNTY TEL COMPANY INC. COMMUNITY TELEPHONE COMPANY, INC. COMMUNITY TELEPHONE COMPANY, INC. COMMUNITY TELEPHONE COMPANY, INC. CUMBY TELEPHONE COOPERATIVE INC. DELL TELEPHONE CO-OP. INC TX EASTEX TELEPHONE COOPERATIVE INC. ELECTRA TELEPHONE COMPANY, INC. ETEX TELEPHONE COOPERATIVE INC. FIVE AREA TELEPHONE COMPANY BORDER TO BORDER COMMUNICATIONS GANADO TELEPHONE COMPANY INC. GTE SOUTHWEST INC TEXAS GUADALUPE VALLEY TEL CO-OP. INC. UNITED TELEPHONE CO. OF TEXAS INC. HILL COUNTRY TELEPHONE CO-OP. INC. ALENCO COMMUNICATIONS, INC. ETS TELEPHONE COMPANY, INC. INDUSTRY TELEPHONE COMPANY KERRVILLE TELEPHONE COMPANY CENTURY TELEPHONE EXCHANGE INC. LAWARD TELEPHONE EXCHANGE INC. LAWARD TELEPHONE COMPANY UFKIN-CONROE TELEPHONE EXCHANGE, INC. MID-PLAINS RURAL TEL. CO-OP. INC. CENTRAL TELEPHONE COMPANY OF TEXAS MUENSTER TELEPHONE CORP. OF TEXAS	22,229,278 6,200 16,266 20,437 7,021 11,807 18,227 8,052 25,538 24,408 6,546 4,324 1,908 115,234 6,328 50,410 8,485 100,582 54 4,800 3,325,670 112,425 491,727 44,383 5,979 0 7,517 60,171 20,489 4,918 3,829 5,428 276,645 13,835 398,096 16,960	23,523,868 5,354 15,658 20,015 18,702 15,924 21,681 8,483 26,971 27,992 6,946 4,919 1,773 120,150 7,136 53,646 21,020 83,775 220 6,811 3,563,914 124,870 526,447 43,596 8,220 16 7,387 76,910 20,220 5,691 3,981 6,314 256,346 8,445 407,471 17,042	24,225,943 4,938 15,316 36,084 19,997 18,070 26,061 8,090 25,531 26,233 6,943 5,366 1,949 96,592 5,883 53,152 22,688 76,753 262 7,898 3,999,254 137,099 581,461 45,992 9,212 285 7,206 78,655 21,603 3,524 3,986 6,668 270,945 8,339 445,378 14,825	25,334,177  3,822 16,391 21,697 20,963 18,924 27,434 7,744 23,088 20,563 6,905 5,946 1,816 84,842 4,630 36,952 20,383 83,947 274 8,946 4,405,149 149,283 354,906 50,543 8,107 2,710 6,514 70,997 23,308 3,903 3,795 6,149 298,579 8,228 601,178 12,474
TOTAL  440425  442039  442040  442041  442046  442052  442057  442059  442061  442065  442068  442069  442070  442071  442072  442072  442073  442074  442084  442084  442084  442084  442089  442097  442091  442097  442101  442105  442105  442105  442105  442112  442116  442117	2 2 2 2 2 2 2 2 2 2 2 2 2 2 2 2 2 2 2	TEXAS  CAMERON TELEPHONE COMPANY - TEXAS BIG BEND TELEPHONE COMPANY INC. BRAZORIA TEL. CO. BRAZOS TELEPHONE COOPERATIVE INC. CAP ROCK TELEPHONE COOPERATIVE INC. COLORADO VALLEY TELEPHONE CO-OP. INC. COLORADO VALLEY TELEPHONE CO-OP. INC. COLORADO VALLEY TELEPHONE CO-OP. INC. COMMUNITY TELEPHONE COMPANY INC. COMMUNITY TELEPHONE COMPANY, INC. CUMBY TELEPHONE COOPERATIVE INC. DELL TELEPHONE COOPERATIVE INC. DELL TELEPHONE COOPERATIVE INC. ELECTRA TELEPHONE COOPERATIVE INC. ELECTRA TELEPHONE COOPERATIVE INC. FIVE AREA TELEPHONE COOPERATIVE INC. FIVE AREA TELEPHONE COOPERATIVE INC. FORT BEND TELEPHONE COOPERATIVE INC. GOMANDO TELEPHONE COOPERATIVE INC. GOMANDO TELEPHONE COOPERATIVE INC. GOMANDO TELEPHONE COOPERATIVE INC. GOMANDO TELEPHONE COMPANY INC. GOMANDO TELEPHONE COMPANY INC. GOMANDO TELEPHONE COMPANY INC. GOMANDO TELEPHONE COMPANY INC. GOMANDO TELEPHONE COOP. INC. COMMUNICATIONS, INC. ETS TELEPHONE COMPANY, INC. INDUSTRY TELEPHONE COMPANY CENTURY TELEPHONE COMPANY CENTURY TELEPHONE COMPANY CENTURY TELEPHONE EXCHANGE INC. LAWAND TELEPHONE EXCHANGE INC. LAKE LIVINGSTON TEL. CO. LIPAN TELEPHONE COMPANY LUFKIN-CONROE TELEPHONE EXCHANGE, INC. MID-PLAINS RURAL TEL. CO-OP. INC. CENTRAL TELEPHONE COMPANY OF TEXAS CENTURY TELEPHONE OF PORT ARANSAS, INC.	22,229,278 6,200 16,266 20,437 7,021 11,807 18,227 8,052 25,538 24,408 6,546 4,324 1,908 115,234 6,328 50,410 8,485 100,582 54 4,800 3,325,670 112,425 491,727 44,383 5,979 0 7,517 60,171 20,489 4,918 3,829 5,428 276,645 13,835 398,096 16,960 10,634	23,523,868 5,354 15,658 20,015 18,702 15,924 21,681 8,483 26,971 27,992 6,946 4,919 1,773 120,150 7,136 53,646 21,020 83,775 220 6,811 3,563,914 124,870 526,447 43,596 8,220 16 7,387 76,910 20,220 5,691 3,981 6,314 256,346 8,445 407,471 17,042 12,896	24,225,943 4,938 15,316 36,084 19,997 18,070 26,061 8,090 25,531 26,233 6,943 5,366 1,949 96,592 5,883 53,152 22,688 76,753 262 7,898 3,999,254 137,099 581,461 45,992 9,212 285 7,206 78,655 21,603 3,524 3,986 6,668 270,945 8,339 445,378 14,825 14,265	25,334,177 3,822 16,391 21,697 20,963 18,924 27,434 7,744 23,088 20,563 6,905 5,946 1,816 84,842 4,630 36,952 20,383 83,947 274 8,946 4,405,149 149,283 354,906 50,543 8,107 2,710 6,514 70,997 23,308 3,903 3,795 6,149 298,579 8,228 601,178 12,474 13,224
TOTAL  440425 442039 442040 442041 442046 442052 442057 442059 442060 442061 442065 442066 442068 442070 442071 442072 442072 442073 442073 442084 442086 442086 442089 442091 442091 442091 442101 442103 442104 442105 442109 442112 442114 442116 442117 442130	2 2 2 2 2 2 2 2 2 2 2 2 2 2 2 2 2 2 2	TEXAS  CAMERON TELEPHONE COMPANY - TEXAS BIG BEND TELEPHONE COMPANY INC.  BRAZORIA TEL. CO.  BRAZOS TELEPHONE COOPERATIVE INC. CAP ROCK TELEPHONE COMPANY INC. CENTRAL TEXAS TELEPHONE CO-OP. INC. COLEMAN COUNTY TELEPHONE CO-OP. INC. COLORADO VALLEY TELEPHONE CO-OP. INC. COMANCHE COUNTY TEL COMPANY INC. COMMUNITY TELEPHONE COMPANY, INC. CUMBY TELEPHONE COMPANY, INC. CUMBY TELEPHONE COOPERATIVE INC. DELL TELEPHONE COOPERATIVE INC. DELL TELEPHONE COOPERATIVE INC. ELECTRA TELEPHONE COOPERATIVE INC. FIVE AREA TELEPHONE COOPERATIVE INC. FIVE AREA TELEPHONE COOPERATIVE INC. FORT BEND TELEPHONE COMPANY INC. GTE SOUTHWEST INC TEXAS GUADALUPE VALLEY TEL CO-OP. INC. UNITED TELEPHONE COMPANY INC. GTE SOUTHWEST INC TEXAS GUADALUPE VALLEY TEL CO-OP. INC. UNITED TELEPHONE CO. OF TEXAS INC. HILL COUNTRY TELEPHONE CO-OP. INC. ALENCO COMMUNICATIONS, INC. ETS TELEPHONE COMPANY, INC. INDUSTRY TELEPHONE COMPANY ERRVILLE TELEPHONE COMPANY ERRVILLE TELEPHONE COMPANY CENTURY TELEPHONE COMPANY CENTURY TELEPHONE COMPANY CENTURY TELEPHONE COMPANY CENTURY TELEPHONE COMPANY UNITED TELEPHONE COMPANY UNITED TELEPHONE COMPANY UNITED TELEPHONE COMPANY CENTURY TELEPHONE COMPANY UNITED TELEPHONE COMPANY CENTURY TELEPHONE COMPANY CENTURY TELEPHONE EXCHANGE INC. LAWARD TELEPHONE COMPANY UNIFICATIONS OF TEXAS UNIFICATIONS OF TEXAS CENTURY TELEPHONE COMPANY UNIFICATIONS OF TEXAS CENTURY TELEPHONE OF PORT ARANSAS, INC. PEOPLES TELEPHONE COOPERATIVE - TX	22,229,278 6,200 16,266 20,437 7,021 11,807 18,227 8,052 25,538 24,408 6,546 4,324 1,908 115,234 6,328 50,410 8,485 100,582 54 4,800 3,325,670 112,425 491,727 44,383 5,979 0 7,517 60,171 20,489 4,918 3,829 5,428 276,645 13,835 398,096 16,960 10,634 29,527	23,523,868 5,354 15,658 20,015 18,702 15,924 21,681 8,483 26,971 27,992 6,946 4,919 1,773 120,150 7,136 53,646 21,020 83,775 220 6,811 3,563,914 124,870 526,447 43,596 8,220 16 7,387 76,910 20,220 5,691 3,981 6,314 256,346 8,445 407,471 17,042 12,896 39,085	24,225,943 4,938 15,316 36,084 19,997 18,070 26,061 8,090 25,531 26,233 6,943 5,366 1,949 96,592 5,883 53,152 22,688 76,753 262 7,898 3,999,254 137,099 581,461 45,992 9,212 285 7,206 78,655 21,603 3,524 3,986 6,668 270,945 8,339 445,378 14,825 14,265 38,125	25,334,177  3,822 16,391 21,697 20,963 18,924 27,434 7,744 23,088 20,563 6,905 5,946 1,816 84,842 4,630 36,952 20,383 83,947 274 8,946 4,405,149 149,283 354,906 50,543 8,107 2,710 6,514 70,997 23,308 3,903 3,795 6,149 298,579 8,228 601,178 12,474 13,224 39,751
TOTAL  440425  442039  442040  442041  442046  442052  442057  442060  442061  442065  442068  442069  442070  442071  442072  442072  442073  442074  442084  442084  442084  442084  442089  442097  442091  442097  442101  442105  442105  442104  442116  442116	2 2 2 2 2 2 2 2 2 2 2 2 2 2 2 2 2 2 2	TEXAS  CAMERON TELEPHONE COMPANY - TEXAS BIG BEND TELEPHONE COMPANY INC. BRAZORIA TEL. CO. BRAZOS TELEPHONE COOPERATIVE INC. CAP ROCK TELEPHONE COOPERATIVE INC. COLORADO VALLEY TELEPHONE CO-OP. INC. COLORADO VALLEY TELEPHONE CO-OP. INC. COLORADO VALLEY TELEPHONE CO-OP. INC. COMMUNITY TELEPHONE COMPANY INC. COMMUNITY TELEPHONE COMPANY, INC. CUMBY TELEPHONE COOPERATIVE INC. DELL TELEPHONE COOPERATIVE INC. DELL TELEPHONE COOPERATIVE INC. ELECTRA TELEPHONE COOPERATIVE INC. ELECTRA TELEPHONE COOPERATIVE INC. FIVE AREA TELEPHONE COOPERATIVE INC. FIVE AREA TELEPHONE COOPERATIVE INC. FORT BEND TELEPHONE COOPERATIVE INC. GOMANDO TELEPHONE COOPERATIVE INC. GOMANDO TELEPHONE COOPERATIVE INC. GOMANDO TELEPHONE COOPERATIVE INC. GOMANDO TELEPHONE COMPANY INC. GOMANDO TELEPHONE COMPANY INC. GOMANDO TELEPHONE COMPANY INC. GOMANDO TELEPHONE COMPANY INC. GOMANDO TELEPHONE COOP. INC. COMMUNICATIONS, INC. ETS TELEPHONE COMPANY, INC. INDUSTRY TELEPHONE COMPANY CENTURY TELEPHONE COMPANY CENTURY TELEPHONE COMPANY CENTURY TELEPHONE EXCHANGE INC. LAWAND TELEPHONE EXCHANGE INC. LAKE LIVINGSTON TEL. CO. LIPAN TELEPHONE COMPANY LUFKIN-CONROE TELEPHONE EXCHANGE, INC. MID-PLAINS RURAL TEL. CO-OP. INC. CENTRAL TELEPHONE COMPANY OF TEXAS CENTURY TELEPHONE OF PORT ARANSAS, INC.	22,229,278 6,200 16,266 20,437 7,021 11,807 18,227 8,052 25,538 24,408 6,546 4,324 1,908 115,234 6,328 50,410 8,485 100,582 54 4,800 3,325,670 112,425 491,727 44,383 5,979 0 7,517 60,171 20,489 4,918 3,829 5,428 276,645 13,835 398,096 16,960 10,634	23,523,868 5,354 15,658 20,015 18,702 15,924 21,681 8,483 26,971 27,992 6,946 4,919 1,773 120,150 7,136 53,646 21,020 83,775 220 6,811 3,563,914 124,870 526,447 43,596 8,220 16 7,387 76,910 20,220 5,691 3,981 6,314 256,346 8,445 407,471 17,042 12,896	24,225,943 4,938 15,316 36,084 19,997 18,070 26,061 8,090 25,531 26,233 6,943 5,366 1,949 96,592 5,883 53,152 22,688 76,753 262 7,898 3,999,254 137,099 581,461 45,992 9,212 285 7,206 78,655 21,603 3,524 3,986 6,668 270,945 8,339 445,378 14,825 14,265	25,334,177 3,822 16,391 21,697 20,963 18,924 27,434 7,744 23,088 20,563 6,905 5,946 1,816 84,842 4,630 36,952 20,383 83,947 274 8,946 4,405,149 149,283 354,906 50,543 8,107 2,710 6,514 70,997 23,308 3,903 3,795 6,149 298,579 8,228 601,178 12,474 13,224

		BY STUDY AREA (IN THOUSANDS)				
SACODE	TYPE	NAME	1995	1996	1997	1998
442134	2	RIVIERA TELEPHONE COMPANY INC.	4,038	5,098	5,245	4,933
442135	2	SOUTHWEST TEXAS TELEPHONE COMPANY	12,997	14,924	13,156	14,863
442140	2	CENTURY TELEPHONE OF SAN MARCOS, INC.	114,177	123,908	125,272	138,629
442141	2	SANTA ROSA TEL. COOP.,INC.	5,868	7,016	7,113	7,018
442143	2	SOUTH PLAINS TEL. COOP.,INC.	14,761	16,177	18,051	19,036
442147	2	SUGAR LAND TEL. CO.	100,051	101,159	113,003	126,116
442150	2	TATUM TEL. CO.	5,277	6,388	5,526	3,192
442151	2	TAYLOR TEL. CO-OP.,INC.	24,063	19,786	16,256	15,940
442153	2	TEXAS-ALLTEL, INC.	89,144	90,737	79,959	77,698
442154	1	CONTEL OF TEXAS, INC.	830,808	906,555	937,178	993,842
442159	2	VALLEY TELEPHONE CO-OP. INC TX	26,707	26,935	7,294	29,570
442166	2	WEST TEXAS RURAL TEL. CO-OP. INC.	4,850	8,145	8,170	7,803
442168	2	WES-TEX TELEPHONE CO-OP.	15,370	16,816	17,250	10,519
442170	2	XIT RURAL TELEPHONE CO-OP. INC.	2,634	2,345	3,207	3,376
442262	2	E.N.M.R. TEL. COOP.,INCTX	936	1,350	2,111	1,815
445216	1	SOUTHWESTERN BELL-TEXAS	15,701,661	16,568,968	16,706,014	17,386,739
TOTAL		UTAH	1,540,860	1,633,132	1,772,379	1,897,183
502277	2	CENTRAL UTAH TEL. INC.	4,904	5,577	5,037	6,037
502278	2	EMERY COUNTY FARMERS UNION TEL ASSN	14,723	14,265	13,748	14,462
502284	2	BEEHIVE TELEPHONE CO., INC., UT	1,841	2,144	1,123	2,094
502286	2	SOUTH CENTRAL UTAH TEL. ASSN. INC.	15,646	22,154	35,159	35,159
502287	2	UINTAH BASIN TEL. ASSN. INC.	17,774	19,484	22,033	24,629
502288	2	ALL WEST COMMUNICATIONS-UT	10,625	12,347	11,730	13,940
503032	2	BEAR LAKE COMMUNICATIONS	1,930	2,322	2,008	1,958
504429	2	CITIZENS TELECOMMUNICATIONS COMPANY OF UTAH	45,188	23,229	56,450	49,748
504449	2	NAVAJO COMMUNICATIONS CO INC-UT	573	609	609	636
505107	1	MOUNTAIN BELL-UTAH	1,427,656	1,531,001	1,624,482	1,748,520
TOTAL		VERMONT	610,269	619,944	667,614	658,997
140058	2	LUDLOW TEL. CO.	5,870	6,672	6,473	7,356
140061	2	NORTHFIELD TEL. CO.	10,753	6,569	4,922	4,462
140062	2	PERKINSVILLE TEL. CO.	3,074	1,592	980	965
140068	2	TOPSHAM TEL. CO., INC.	3,285	2,276	2,167	2,854
140069	2	WAITSFIELD/FAYSTON TEL. CO.	41,630	50,296	54,877	60,804
143331	2	NORTHLAND TELEPHONE COMPANY OF VERMONT	5,980	8,915	9,764	8,299
145115	1	NEW ENGLAND TELVT	523,359	519,301	563,632	549,989
147332	2	VERMONT TELEPHONE COMPANY, INC.	16,317	24,324	24,800	24,268
1.7552	-					
-		<u> </u>				
TOTAL		VIRGIN ISLANDS	0	0	0	0
-	2	<u> </u>	0	0	0	0
TOTAL 643300		VIRGIN ISLANDS VIRGIN ISLANDS TELEPHONE CORPORATION	0	0	0	0
TOTAL 643300 TOTAL	2	VIRGIN ISLANDS VIRGIN ISLANDS TELEPHONE CORPORATION VIRGINIA	5,971,058	6,384,224	6,704,091	7,563,751
TOTAL 643300 TOTAL 190217	2	VIRGIN ISLANDS VIRGIN ISLANDS TELEPHONE CORPORATION VIRGINIA AMELIA TEL. CORP.	5,971,058 11,768	6,384,224 12,055	6,704,091 12,047	7,563,751 12,302
TOTAL 643300 TOTAL 190217 190233	2 1	VIRGIN ISLANDS VIRGIN ISLANDS TELEPHONE CORPORATION  VIRGINIA AMELIA TEL. CORP. CONTEL OF VA, INC. DBA GTE VA	5,971,058 11,768 884,354	6,384,224 12,055 1,158,125	6,704,091 12,047 1,425,595	7,563,751 12,302 1,551,763
TOTAL 643300  TOTAL 190217 190233 190249	2 1 2	VIRGIN ISLANDS VIRGIN ISLANDS TELEPHONE CORPORATION  VIRGINIA  AMELIA TEL. CORP. CONTEL OF VA, INC. DBA GTE VA ROANOKE & BOTETOURT TEL. CO.	5,971,058 11,768 884,354 27,859	0 6,384,224 12,055 1,158,125 25,111	0 6,704,091 12,047 1,425,595 27,078	7,563,751 12,302 1,551,763 28,165
TOTAL 643300 TOTAL 190217 190233 190249 190254	2 1 2 2 2	VIRGIN ISLANDS VIRGIN ISLANDS TELEPHONE CORPORATION  VIRGINIA  AMELIA TEL. CORP. CONTEL OF VA, INC. DBA GTE VA ROANOKE & BOTETOURT TEL. CO. CENTRAL TEL. CO. OF VA	5,971,058 11,768 884,354 27,859 633,604	0 6,384,224 12,055 1,158,125 25,111 710,045	0 6,704,091 12,047 1,425,595 27,078 778,209	7,563,751 12,302 1,551,763 28,165 1,099,956
TOTAL 643300 TOTAL 190217 190233 190249 190254 190479	2 1 2 2 2 1	VIRGIN ISLANDS VIRGIN ISLANDS TELEPHONE CORPORATION  VIRGINIA  AMELIA TEL. CORP. CONTEL OF VA, INC. DBA GTE VA ROANOKE & BOTETOURT TEL. CO. CENTRAL TEL. CO. OF VA GTE SOUTH INC VIRGINIA	5,971,058 11,768 884,354 27,859 633,604 74,910	0 6,384,224 12,055 1,158,125 25,111 710,045 104,063	0 6,704,091 12,047 1,425,595 27,078 778,209 103,500	7,563,751 12,302 1,551,763 28,165 1,099,956 110,237
TOTAL 643300 TOTAL 190217 190233 190249 190254 190479 190567	2 1 2 2 2 1 1	VIRGIN ISLANDS VIRGIN ISLANDS TELEPHONE CORPORATION  VIRGINIA  AMELIA TEL. CORP.  CONTEL OF VA, INC. DBA GTE VA ROANOKE & BOTETOURT TEL. CO.  CENTRAL TEL. CO. OF VA GTE SOUTH INC VIRGINIA UNITED INTER-MOUNTAIN TEL. COVA	5,971,058 11,768 884,354 27,859 633,604 74,910 194,626	0 6,384,224 12,055 1,158,125 25,111 710,045 104,063 196,021	0 6,704,091 12,047 1,425,595 27,078 778,209 103,500 215,898	7,563,751 12,302 1,551,763 28,165 1,099,956 110,237 336,816
TOTAL 643300  TOTAL 190217 190233 190249 190254 190479 190567 193029	2 1 2 2 2 1 1 2	VIRGIN ISLANDS VIRGINIA AMELIA TEL. CORP. CONTEL OF VA, INC. DBA GTE VA ROANOKE & BOTETOURT TEL. CO. CENTRAL TEL. CO. OF VA GTE SOUTH INC VIRGINIA UNITED INTER-MOUNTAIN TEL. COVA NEW CASTLE TEL. CO.	5,971,058 11,768 884,354 27,859 633,604 74,910 194,626 5,938	0 6,384,224 12,055 1,158,125 25,111 710,045 104,063 196,021 6,199	0 6,704,091 12,047 1,425,595 27,078 778,209 103,500 215,898 6,854	7,563,751 12,302 1,551,763 28,165 1,099,956 110,237 336,816 7,577
TOTAL 643300 TOTAL 190217 190233 190249 190254 190479 190567	2 1 2 2 2 1 1	VIRGIN ISLANDS VIRGIN ISLANDS TELEPHONE CORPORATION  VIRGINIA  AMELIA TEL. CORP.  CONTEL OF VA, INC. DBA GTE VA ROANOKE & BOTETOURT TEL. CO.  CENTRAL TEL. CO. OF VA GTE SOUTH INC VIRGINIA UNITED INTER-MOUNTAIN TEL. COVA	5,971,058 11,768 884,354 27,859 633,604 74,910 194,626	0 6,384,224 12,055 1,158,125 25,111 710,045 104,063 196,021	0 6,704,091 12,047 1,425,595 27,078 778,209 103,500 215,898	7,563,751 12,302 1,551,763 28,165 1,099,956 110,237 336,816
TOTAL 643300  TOTAL 190217 190233 190249 190254 190479 190567 193029	2 1 2 2 2 1 1 2	VIRGIN ISLANDS VIRGINIA  VIRGINIA  AMELIA TEL. CORP. CONTEL OF VA, INC. DBA GTE VA ROANOKE & BOTETOURT TEL. CO. CENTRAL TEL. CO. OF VA GTE SOUTH INC VIRGINIA UNITED INTER-MOUNTAIN TEL. COVA NEW CASTLE TEL. CO. C & P TEL. CO. OF VA	5,971,058 11,768 884,354 27,859 633,604 74,910 194,626 5,938	0 6,384,224 12,055 1,158,125 25,111 710,045 104,063 196,021 6,199 4,172,605	0 6,704,091 12,047 1,425,595 27,078 778,209 103,500 215,898 6,854	7,563,751 12,302 1,551,763 28,165 1,099,956 110,237 336,816 7,577
TOTAL 643300  TOTAL 190217 190233 190249 190254 190479 190567 193029 195040  TOTAL	2 1 2 2 1 1 1 2 1	VIRGIN ISLANDS VIRGINIA AMELIA TEL. CORP. CONTEL OF VA, INC. DBA GTE VA ROANOKE & BOTETOURT TEL. CO. CENTRAL TEL. CO. OF VA GTE SOUTH INC VIRGINIA UNITED INTER-MOUNTAIN TEL. COVA NEW CASTLE TEL. CO.	5,971,058 11,768 884,354 27,859 633,604 74,910 194,626 5,938 4,138,000	0 6,384,224 12,055 1,158,125 25,111 710,045 104,063 196,021 6,199	0 6,704,091 12,047 1,425,595 27,078 778,209 103,500 215,898 6,854 4,134,910 7,911,324	7,563,751 12,302 1,551,763 28,165 1,099,956 110,237 336,816 7,577 4,416,935
TOTAL 643300  TOTAL 190217 190233 190249 190254 190479 190567 193029 195040  TOTAL 522400	2 1 2 2 2 1 1 2	VIRGIN ISLANDS VIRGINIA  VIRGINIA  AMELIA TEL. CORP. CONTEL OF VA, INC. DBA GTE VA ROANOKE & BOTETOURT TEL. CO. CENTRAL TEL. CO. OF VA GTE SOUTH INC VIRGINIA UNITED INTER-MOUNTAIN TEL. COVA NEW CASTLE TEL. CO. C & P TEL. CO. OF VA WASHINGTON	5,971,058 11,768 884,354 27,859 633,604 74,910 194,626 5,938 4,138,000 6,614,358 216,184	0 6,384,224 12,055 1,158,125 25,111 710,045 104,063 196,021 6,199 4,172,605 7,158,891 245,092	0 6,704,091 12,047 1,425,595 27,078 778,209 103,500 215,898 6,854 4,134,910 7,911,324 264,122	7,563,751 12,302 1,551,763 28,165 1,099,956 110,237 336,816 7,577 4,416,935 8,321,814 332,090
TOTAL 643300  TOTAL 190217 190233 190249 190254 190479 190567 193029 195040  TOTAL 522400 522404	2 1 2 2 2 1 1 2 1 2 1	VIRGIN ISLANDS VIRGINIA  AMELIA TEL. CORP. CONTEL OF VA, INC. DBA GTE VA ROANOKE & BOTETOURT TEL. CO. CENTRAL TEL. CO. OF VA GTE SOUTH INC VIRGINIA UNITED INTER-MOUNTAIN TEL. COVA NEW CASTLE TEL. CO. C & P TEL. CO. OF VA  WASHINGTON  UNITED TELEPHONE CO OF THE NW - WA ASOTIN TELEPHONE COMPANY - WA	5,971,058 11,768 884,354 27,859 633,604 74,910 194,626 5,938 4,138,000 6,614,358 216,184 1,905	0 6,384,224 12,055 1,158,125 25,111 710,045 104,063 196,021 6,199 4,172,605 7,158,891 245,092 2,036	0 6,704,091 12,047 1,425,595 27,078 778,209 103,500 215,898 6,854 4,134,910 7,911,324 264,122 2,101	7,563,751 12,302 1,551,763 28,165 1,099,956 110,237 336,816 7,577 4,416,935 8,321,814 332,090 1,848
TOTAL 643300  TOTAL 190217 190233 190249 190254 190479 190567 193029 195040  TOTAL 522400 522404 522408	2 1 2 2 2 1 1 2 1	VIRGIN ISLANDS VIRGINIA  VIRGINIA  AMELIA TEL. CORP. CONTEL OF VA, INC. DBA GTE VA ROANOKE & BOTETOURT TEL. CO. CENTRAL TEL. CO. OF VA GTE SOUTH INC VIRGINIA UNITED INTER-MOUNTAIN TEL. COVA NEW CASTLE TEL. CO. C & P TEL. CO. OF VA  WASHINGTON  UNITED TELEPHONE CO OF THE NW - WA	5,971,058 11,768 884,354 27,859 633,604 74,910 194,626 5,938 4,138,000 6,614,358 216,184 1,905 387,843	0 6,384,224 12,055 1,158,125 25,111 710,045 104,063 196,021 6,199 4,172,605 7,158,891 245,092 2,036 450,504	0 6,704,091 12,047 1,425,595 27,078 778,209 103,500 215,898 6,854 4,134,910 7,911,324 264,122 2,101 481,751	7,563,751 12,302 1,551,763 28,165 1,099,956 110,237 336,816 7,577 4,416,935 8,321,814 332,090 1,848 489,005
TOTAL 643300  TOTAL 190217 190233 190249 190254 190479 190567 193029 195040  TOTAL 522400 522404 522408 522410	2 1 2 2 1 1 2 2 1 1 2 2 1	VIRGIN ISLANDS VIRGINIA  AMELIA TEL. CORP. CONTEL OF VA, INC. DBA GTE VA ROANOKE & BOTETOURT TEL. CO. CENTRAL TEL. CO. OF VA GTE SOUTH INC VIRGINIA UNITED INTER-MOUNTAIN TEL. COVA NEW CASTLE TEL. CO. C & P TEL. CO. OF VA  WASHINGTON UNITED TELEPHONE CO OF THE NW - WA ASOTIN TELEPHONE COMPANY - WA CENTURYTEL OF WASHINGTON, INC. CENTURYTEL OF COWICHE, INC.	5,971,058 11,768 884,354 27,859 633,604 74,910 194,626 5,938 4,138,000 6,614,358 216,184 1,905 387,843 4,136	0 6,384,224 12,055 1,158,125 25,111 710,045 104,063 196,021 6,199 4,172,605 7,158,891 245,092 2,036 450,504 4,186	0 6,704,091 12,047 1,425,595 27,078 778,209 103,500 215,898 6,854 4,134,910 7,911,324 264,122 2,101 481,751 4,102	7,563,751 12,302 1,551,763 28,165 1,099,956 110,237 336,816 7,577 4,416,935 8,321,814 332,090 1,848 489,005 3,651
TOTAL 643300  TOTAL 190217 190233 190249 190254 190479 190567 193029 195040  TOTAL 522400 522404 522408	2 1 2 2 1 1 2 1 2 1 2 1 2 2 2 2 2 2 2 2	VIRGIN ISLANDS VIRGINIA AMELIA TEL. CORP. CONTEL OF VA, INC. DBA GTE VA ROANOKE & BOTETOURT TEL. CO. CENTRAL TEL. CO. OF VA GTE SOUTH INC VIRGINIA UNITED INTER-MOUNTAIN TEL. COVA NEW CASTLE TEL. CO. C & P TEL. CO. OF VA  WASHINGTON UNITED TELEPHONE CO OF THE NW - WA ASOTIN TELEPHONE COMPANY - WA CENTURYTEL OF WASHINGTON, INC.	0 5,971,058 11,768 884,354 27,859 633,604 74,910 194,626 5,938 4,138,000 6,614,358 216,184 1,905 387,843 4,136 61,214	0 6,384,224 12,055 1,158,125 25,111 710,045 104,063 196,021 6,199 4,172,605 7,158,891 245,092 2,036 450,504 4,186 58,703	0 6,704,091 12,047 1,425,595 27,078 778,209 103,500 215,898 6,854 4,134,910 7,911,324 264,122 2,101 481,751 4,102 59,666	7,563,751 12,302 1,551,763 28,165 1,099,956 110,237 336,816 7,577 4,416,935 8,321,814 332,090 1,848 489,005 3,651 57,142
TOTAL 643300  TOTAL 190217 190233 190249 190254 190479 190567 193029 195040  TOTAL 522400 522404 522408 522410 522412 522416	2 1 2 2 1 1 2 1 2 1 2 2 1 2 2 1 2 2 1 2 2 1	VIRGIN ISLANDS VIRGINIA  AMELIA TEL. CORP. CONTEL OF VA, INC. DBA GTE VA ROANOKE & BOTETOURT TEL. CO. CENTRAL TEL. CO. OF VA GTE SOUTH INC VIRGINIA UNITED INTER-MOUNTAIN TEL. COVA NEW CASTLE TEL. CO. C & P TEL. CO. OF VA  WASHINGTON UNITED TELEPHONE CO OF THE NW - WA ASOTIN TELEPHONE COMPANY - WA CENTURYTEL OF WASHINGTON, INC. CENTURYTEL OF COWICHE, INC. ELLENSBURG TELEPHONE COMPANY GTE NORTHWEST INC WASHINGTON	5,971,058 11,768 884,354 27,859 633,604 74,910 194,626 5,938 4,138,000 6,614,358 216,184 1,905 387,843 4,136	0 6,384,224 12,055 1,158,125 25,111 710,045 104,063 196,021 6,199 4,172,605 7,158,891 245,092 2,036 450,504 4,186	0 6,704,091 12,047 1,425,595 27,078 778,209 103,500 215,898 6,854 4,134,910 7,911,324 264,122 2,101 481,751 4,102	7,563,751 12,302 1,551,763 28,165 1,099,956 110,237 336,816 7,577 4,416,935 8,321,814 332,090 1,848 489,005 3,651
TOTAL 643300  TOTAL 190217 190233 190249 190254 190479 190567 193029 195040  TOTAL 522400 522404 522408 522410 522412 522416 522417	2 1 2 2 1 1 2 1 2 1 2 2 1 2 2 1 2 2 1 2 2 2 1 2	VIRGIN ISLANDS VIRGINIA  AMELIA TEL. CORP. CONTEL OF VA, INC. DBA GTE VA ROANOKE & BOTETOURT TEL. CO. CENTRAL TEL. CO. OF VA GTE SOUTH INC VIRGINIA UNITED INTER-MOUNTAIN TEL. COVA NEW CASTLE TEL. CO. C & P TEL. CO. OF VA  WASHINGTON  UNITED TELEPHONE CO OF THE NW - WA ASOTIN TELEPHONE COMPANY - WA CENTURYTEL OF WASHINGTON, INC. CELLENSBURG TELEPHONE COMPANY GTE NORTHWEST INC WASHINGTON HAT ISLAND TELEPHONE COMPANY	5,971,058 11,768 884,354 27,859 633,604 74,910 194,626 5,938 4,138,000 6,614,358 216,184 1,905 387,843 4,136 61,214 1,446,527 0	0 6,384,224 12,055 1,158,125 25,111 710,045 104,063 196,021 6,199 4,172,605 7,158,891 245,092 2,036 450,504 4,186 58,703 1,698,566 0	0 6,704,091 12,047 1,425,595 27,078 778,209 103,500 215,898 6,854 4,134,910 7,911,324 264,122 2,101 481,751 4,102 59,666 2,036,693 0	7,563,751 12,302 1,551,763 28,165 1,099,956 110,237 336,816 7,577 4,416,935 8,321,814 332,090 1,848 489,005 3,651 57,142 2,181,876
TOTAL  190217 190233 190249 190254 190479 190567 193029 195040  TOTAL  522400 522404 522408 522410 522412 522416 522417 522418	2 1 2 2 1 1 2 1 2 1 2 2 1 2 2 1 2 2 1 2 2 1	VIRGIN ISLANDS  VIRGINIA  AMELIA TEL. CORP.  CONTEL OF VA, INC. DBA GTE VA  ROANOKE & BOTETOURT TEL. CO.  CENTRAL TEL. CO. OF VA  GTE SOUTH INC VIRGINIA  UNITED INTER-MOUNTAIN TEL. COVA  NEW CASTLE TEL. CO.  C & P TEL. CO. OF VA  WASHINGTON  UNITED TELEPHONE CO OF THE NW - WA  ASOTIN TELEPHONE COMPANY - WA  CENTURYTEL OF WASHINGTON, INC.  CENTURYTEL OF COWICHE, INC.  ELLENSBURG TELEPHONE COMPANY  GTE NORTHWEST INC WASHINGTON  HAT ISLAND TELEPHONE COMPANY  PEND OREILLE TELEPHONE COMPANY	5,971,058 11,768 884,354 27,859 633,604 74,910 194,626 5,938 4,138,000 6,614,358 216,184 1,905 387,843 4,136 61,214 1,446,527 0	0 6,384,224 12,055 1,158,125 25,111 710,045 104,063 196,021 6,199 4,172,605 7,158,891 245,092 2,036 450,504 4,186 58,703 1,698,566	0 6,704,091 12,047 1,425,595 27,078 778,209 103,500 215,898 6,854 4,134,910 7,911,324 264,122 2,101 481,751 4,102 59,666 2,036,693 0 3,724	7,563,751 12,302 1,551,763 28,165 1,099,956 110,237 336,816 7,577 4,416,935 8,321,814 332,090 1,848 489,005 3,651 57,142 2,181,876 0 5,579
TOTAL  190217 190233 190249 190254 190479 190567 193029 195040  TOTAL  522400 522404 522408 522410 522412 522416 522417 522418 522419	2 1 2 2 1 1 1 2 1 2 1 2 2 1 2 2 1 2 2 1 2	VIRGIN ISLANDS VIRGINIA  AMELIA TEL. CORP. CONTEL OF VA, INC. DBA GTE VA ROANOKE & BOTETOURT TEL. CO. CENTRAL TEL. CO. OF VA GTE SOUTH INC VIRGINIA UNITED INTER-MOUNTAIN TEL. COVA NEW CASTLE TEL. CO. C & P TEL. CO. OF VA  WASHINGTON  UNITED TELEPHONE CO OF THE NW - WA ASOTIN TELEPHONE COMPANY - WA CENTURYTEL OF WASHINGTON, INC. CENTURYTEL OF COWICHE, INC. ELLENSBURG TELEPHONE COMPANY GTE NORTHWEST INC WASHINGTON HAT ISLAND TELEPHONE COMPANY PEND OREILLE TELEPHONE COMPANY HOOD CANAL TELEPHONE COMPANY	5,971,058 11,768 884,354 27,859 633,604 74,910 194,626 5,938 4,138,000 6,614,358 216,184 1,905 387,843 4,136 61,214 1,446,527 0 0 2,856	0 6,384,224 12,055 1,158,125 25,111 710,045 104,063 196,021 6,199 4,172,605 7,158,891 245,092 2,036 450,504 4,186 58,703 1,698,566 0 0 2,643	0 6,704,091 12,047 1,425,595 27,078 778,209 103,500 215,898 6,854 4,134,910 7,911,324 264,122 2,101 481,751 4,102 59,666 2,036,693 0 3,724 3,187	7,563,751 12,302 1,551,763 28,165 1,099,956 110,237 336,816 7,577 4,416,935  8,321,814 332,090 1,848 489,005 3,651 57,142 2,181,876 0 5,579 3,087
TOTAL 643300  TOTAL 190217 190233 190249 190254 190479 190567 193029 195040  TOTAL 522400 522404 522408 522410 522412 522416 522417 522418 522419 522423	2 1 2 2 1 1 2 1 2 1 2 2 1 1 2 2 2 1 1 2	VIRGIN ISLANDS VIRGINIA  AMELIA TEL. CORP. CONTEL OF VA, INC. DBA GTE VA ROANOKE & BOTETOURT TEL. CO. CENTRAL TEL. CO. OF VA GTE SOUTH INC VIRGINIA UNITED INTER-MOUNTAIN TEL. COVA NEW CASTLE TEL. CO. C & P TEL. CO. OF VA  WASHINGTON UNITED TELEPHONE CO OF THE NW - WA ASOTIN TELEPHONE COMPANY - WA CENTURYTEL OF WASHINGTON, INC. CENTURYTEL OF COWICHE, INC. ELLENSBURG TELEPHONE COMPANY GTE NORTHWEST INC WASHINGTON HAT ISLAND TELEPHONE COMPANY PEND OREILLE TELEPHONE COMPANY HOOD CANAL TELEPHONE COMPANY INLAND TELEPHONE COMPANY - WA	0 5,971,058 11,768 884,354 27,859 633,604 74,910 194,626 5,938 4,138,000 6,614,358 216,184 1,905 387,843 4,136 61,214 1,446,527 0 0 2,856 7,914	0 6,384,224 12,055 1,158,125 25,111 710,045 104,063 196,021 6,199 4,172,605 7,158,891 245,092 2,036 450,504 4,186 58,703 1,698,566 0 0 2,643 8,299	0 6,704,091 12,047 1,425,595 27,078 778,209 103,500 215,898 6,854 4,134,910 7,911,324 264,122 2,101 481,751 4,102 59,666 2,036,693 0 3,724 3,187 10,195	7,563,751 12,302 1,551,763 28,165 1,099,956 110,237 336,816 7,577 4,416,935  8,321,814 332,090 1,848 489,005 3,651 57,142 2,181,876 0 5,579 3,087 11,479
TOTAL 643300  TOTAL 190217 190233 190249 190254 190479 190567 193029 195040  TOTAL 522400 522410 522412 522416 522417 522418 522419 522423 522423	2 1 2 2 1 1 2 1 2 1 2 2 1 2 2 1 2 2 1 1 2	VIRGIN ISLANDS VIRGINIA  AMELIA TEL. CORP. CONTEL OF VA, INC. DBA GTE VA ROANOKE & BOTETOURT TEL. CO. CENTRAL TEL. CO. OF VA GTE SOUTH INC VIRGINIA UNITED INTER-MOUNTAIN TEL. COVA NEW CASTLE TEL. CO. C & P TEL. CO. OF VA  WASHINGTON UNITED TELEPHONE CO OF THE NW - WA ASOTIN TELEPHONE COMPANY - WA CENTURYTEL OF WASHINGTON, INC. CENTURYTEL OF COWICHE, INC. ELLENSBURG TELEPHONE COMPANY GTE NORTHWEST INC WASHINGTON HAT ISLAND TELEPHONE COMPANY PEND OREILLE TELEPHONE COMPANY HOOD CANAL TELEPHONE COMPANY INLAND TELEPHONE COMPANY	5,971,058 11,768 884,354 27,859 633,604 74,910 194,626 5,938 4,138,000 6,614,358 216,184 1,905 387,843 4,136 61,214 1,446,527 0 0 2,856 7,914 4,891	0 6,384,224 12,055 1,158,125 25,111 710,045 104,063 196,021 6,199 4,172,605 7,158,891 245,092 2,036 450,504 4,186 58,703 1,698,566 0 0 2,643 8,299 5,049	0 6,704,091 12,047 1,425,595 27,078 778,209 103,500 215,898 6,854 4,134,910 7,911,324 264,122 2,101 481,751 4,102 59,666 2,036,693 0 3,724 3,187 10,195 6,300	7,563,751 12,302 1,551,763 28,165 1,099,956 110,237 336,816 7,577 4,416,935  8,321,814 332,090 1,848 489,005 3,651 57,142 2,181,876 0 5,579 3,087 11,479 6,624
TOTAL 643300  TOTAL 190217 190233 190249 190254 190479 190567 193029 195040  TOTAL 522400 522404 522408 522410 522412 522416 522417 522418 522419 522423 522426 522427	2 1 2 2 1 1 2 1 2 1 2 2 2 2 2 2 2 2 2 1 1 2	VIRGIN ISLANDS VIRGINIA  AMELIA TEL. CORP. CONTEL OF VA, INC. DBA GTE VA ROANOKE & BOTETOURT TEL. CO. CENTRAL TEL. CO. OF VA GTE SOUTH INC VIRGINIA UNITED INTER-MOUNTAIN TEL. COVA NEW CASTLE TEL. CO. C & P TEL. CO. OF VA  WASHINGTON UNITED TELEPHONE CO OF THE NW - WA ASOTIN TELEPHONE COMPANY - WA CENTURYTEL OF WASHINGTON, INC. CENTURYTEL OF COWICHE, INC. ELLENSBURG TELEPHONE COMPANY GTE NORTHWEST INC WASHINGTON HAT ISLAND TELEPHONE COMPANY PEND OREILLE TELEPHONE COMPANY HOOD CANAL TELEPHONE COMPANY INLAND TELEPHONE COMPANY INLAND TELEPHONE COMPANY INLAND TELEPHONE COMPANY LEWIS RIVER TELEPHONE COMPANY INC.	5,971,058 11,768 884,354 27,859 633,604 74,910 194,626 5,938 4,138,000  6,614,358 216,184 1,905 387,843 4,136 61,214 1,446,527 0 2,856 7,914 4,891 6,445	0 6,384,224 12,055 1,158,125 25,111 710,045 104,063 196,021 6,199 4,172,605 7,158,891 245,092 2,036 450,504 4,186 58,703 1,698,566 0 0 2,643 8,299 5,049 7,200	0 6,704,091 12,047 1,425,595 27,078 778,209 103,500 215,898 6,854 4,134,910 7,911,324 264,122 2,101 481,751 4,102 59,666 2,036,693 0 3,724 3,187 10,195 6,300 9,033	7,563,751 12,302 1,551,763 28,165 1,099,956 110,237 336,816 7,577 4,416,935  8,321,814 332,090 1,848 489,005 3,651 57,142 2,181,876 0 5,579 3,087 11,479 6,624 9,015
TOTAL  190217 190233 190249 190254 190479 190567 193029 195040  TOTAL  522400 522404 522408 522410 522412 522416 522417 522418 522419 522423 522423 522427 522431	2 1 2 2 1 1 2 1 2 1 2 2 1 2 2 1 2 2 1 1 2	VIRGIN ISLANDS VIRGINIA  AMELIA TEL. CORP.  CONTEL OF VA, INC. DBA GTE VA ROANOKE & BOTETOURT TEL. CO. CENTRAL TEL. CO. OF VA GTE SOUTH INC VIRGINIA UNITED INTER-MOUNTAIN TEL. COVA NEW CASTLE TEL. CO. C & P TEL. CO. OF VA  WASHINGTON  UNITED TELEPHONE CO OF THE NW - WA ASOTIN TELEPHONE COMPANY - WA CENTURYTEL OF WASHINGTON, INC. CENTURYTEL OF COWICHE, INC. ELLENSBURG TELEPHONE COMPANY GTE NORTHWEST INC WASHINGTON HAT ISLAND TELEPHONE COMPANY PEND OREILLE TELEPHONE COMPANY HOOD CANAL TELEPHONE COMPANY INLAND TELEPHONE COMPANY INLAND TELEPHONE COMPANY HOOD CANAL TELEPHONE COMPANY INLAND TELEPHONE COMPANY INLAND TELEPHONE COMPANY LEWIS RIVER TELEPHONE COMPANY INLAND TELEPHONE COMPANY LEWIS RIVER TELEPHONE COMPANY LEWIS RIVER TELEPHONE COMPANY LEWIS RIVER TELEPHONE COMPANY INC. MASHELL TELECOM INC.	5,971,058 11,768 884,354 27,859 633,604 74,910 194,626 5,938 4,138,000 6,614,358 216,184 1,905 387,843 4,136 61,214 1,446,527 0 0 2,856 7,914 4,891 6,445 1,952	0 6,384,224 12,055 1,158,125 25,111 710,045 104,063 196,021 6,199 4,172,605 7,158,891 245,092 2,036 450,504 4,186 58,703 1,698,566 0 0 2,643 8,299 5,049 7,200 2,126	0 6,704,091 12,047 1,425,595 27,078 778,209 103,500 215,898 6,854 4,134,910 7,911,324 264,122 2,101 481,751 4,102 59,666 2,036,693 0 3,724 3,187 10,195 6,300 9,033 2,234	7,563,751 12,302 1,551,763 28,165 1,099,956 110,237 336,816 7,577 4,416,935  8,321,814 332,090 1,848 489,005 3,651 57,142 2,181,876 0 5,579 3,087 11,479 6,624 9,015 2,048
TOTAL  190217 190233 190249 190254 190479 190567 193029 195040  TOTAL  522400 522404 522408 522410 522412 522416 522417 522418 522419 522423 522426 522427 522431 522437	2 1 2 2 1 1 2 2 1 2 2 2 2 2 2 2 2 2 2 2	VIRGIN ISLANDS VIRGIN ISLANDS TELEPHONE CORPORATION  VIRGINIA  AMELIA TEL. CORP.  CONTEL OF VA, INC. DBA GTE VA  ROANOKE & BOTETOURT TEL. CO.  CENTRAL TEL. CO. OF VA  GTE SOUTH INC VIRGINIA  UNITED INTER-MOUNTAIN TEL. COVA  NEW CASTLE TEL. CO.  C & P TEL. CO. OF VA  WASHINGTON  UNITED TELEPHONE CO OF THE NW - WA  ASOTIN TELEPHONE COMPANY - WA  CENTURYTEL OF WASHINGTON, INC.  CENTURYTEL OF COWICHE, INC.  ELLENSBURG TELEPHONE COMPANY  GTE NORTHWEST INC WASHINGTON  HAT ISLAND TELEPHONE COMPANY  PEND OREILLE TELEPHONE COMPANY  HOOD CANAL TELEPHONE COMPANY  HOOD CANAL TELEPHONE COMPANY  INLAND TELEPHONE COMPANY - WA  KALAMA TELEPHONE COMPANY - WA  KALAMA TELEPHONE COMPANY INC.  MASHELL TELECOM INC.  PIONEER TELEPHONE COMPANY	5,971,058 11,768 884,354 27,859 633,604 74,910 194,626 5,938 4,138,000 6,614,358 216,184 1,905 387,843 4,136 61,214 1,446,527 0 2,856 7,914 4,891 6,445 1,952 3,342	0 6,384,224 12,055 1,158,125 25,111 710,045 104,063 196,021 6,199 4,172,605 7,158,891 245,092 2,036 450,504 4,186 58,703 1,698,566 0 0 2,643 8,299 5,049 7,200 2,126 3,582	0 6,704,091 12,047 1,425,595 27,078 778,209 103,500 215,898 6,854 4,134,910 7,911,324 264,122 2,101 481,751 4,102 59,666 2,036,693 0 3,724 3,187 10,195 6,300 9,033 2,234 3,422	7,563,751 12,302 1,551,763 28,165 1,099,956 110,237 336,816 7,577 4,416,935  8,321,814 332,090 1,848 489,005 3,651 57,142 2,181,876 0 5,579 3,087 11,479 6,624 9,015 2,048 3,488
TOTAL 643300  TOTAL 190217 190233 190249 190254 190479 190567 193029 195040  TOTAL 522400 522404 522408 522410 522412 522416 522417 522418 522419 522423 522426 522427 522431 522437 522442	2 1 2 2 1 1 2 1 2 1 2 2 2 2 2 2 2 2 2 2	VIRGIN ISLANDS VIRGINIA  AMELIA TEL. CORP.  CONTEL OF VA, INC. DBA GTE VA ROANOKE & BOTETOURT TEL. CO. CENTRAL TEL. CO. OF VA GTE SOUTH INC VIRGINIA UNITED INTER-MOUNTAIN TEL. COVA NEW CASTLE TEL. CO. C & P TEL. CO. OF VA  WASHINGTON  UNITED TELEPHONE CO OF THE NW - WA ASOTIN TELEPHONE COMPANY - WA CENTURYTEL OF WASHINGTON, INC. CENTURYTEL OF COWICHE, INC. ELLENSBURG TELEPHONE COMPANY GTE NORTHWEST INC WASHINGTON HAT ISLAND TELEPHONE COMPANY PEND OREILLE TELEPHONE COMPANY HOOD CANAL TELEPHONE COMPANY INLAND TELEPHONE COMPANY INLAND TELEPHONE COMPANY LEWIS RIVER TELEPHONE COMPANY LEWIS RIVER TELEPHONE COMPANY LEWIS RIVER TELEPHONE COMPANY ST. JOHN TELEPHONE COMPANY ST. JOHN TELEPHONE COMPANY ST. JOHN TELEPHONE COMPANY	0 5,971,058 11,768 884,354 27,859 633,604 74,910 194,626 5,938 4,138,000 6,614,358 216,184 1,905 387,843 4,136 61,214 1,446,527 0 0 2,856 7,914 4,891 6,445 1,952 3,342 2,349	0 6,384,224 12,055 1,158,125 25,111 710,045 104,063 196,021 6,199 4,172,605 7,158,891 245,092 2,036 450,504 4,186 58,703 1,698,566 0 2,643 8,299 5,049 7,200 2,126 3,582 2,411	0 6,704,091 12,047 1,425,595 27,078 778,209 103,500 215,898 6,854 4,134,910 7,911,324 264,122 2,101 481,751 4,102 59,666 2,036,693 0 3,724 3,187 10,195 6,300 9,033 2,234 3,422 2,784	7,563,751 12,302 1,551,763 28,165 1,099,956 110,237 336,816 7,577 4,416,935  8,321,814 332,090 1,848 489,005 3,651 57,142 2,181,876 0 5,579 3,087 11,479 6,624 9,015 2,048 3,488 2,850
TOTAL 643300  TOTAL 190217 190233 190249 190254 190479 190567 193029 195040  TOTAL 522400 522404 522408 522410 522412 522416 522417 522418 522419 522423 522426 522427 522431 522437 522442 522446	2 1 2 2 1 1 2 1 2 2 2 2 2 2 2 2 2 2 2 2	VIRGIN ISLANDS VIRGINIA  AMELIA TEL. CORP. CONTEL OF VA, INC. DBA GTE VA ROANOKE & BOTETOURT TEL. CO. CENTRAL TEL. CO. OF VA GTE SOUTH INC VIRGINIA UNITED INTER-MOUNTAIN TEL. COVA NEW CASTLE TEL. CO. C & P TEL. CO. OF VA  WASHINGTON  UNITED TELEPHONE CO OF THE NW - WA ASOTIN TELEPHONE COMPANY - WA CENTURYTEL OF WASHINGTON, INC. CENTURYTEL OF COWICHE, INC. ELLENSBURG TELEPHONE COMPANY GTE NORTHWEST INC WASHINGTON HAT ISLAND TELEPHONE COMPANY PEND OREILLE TELEPHONE COMPANY INLAND TELEPHONE COMPANY INLAND TELEPHONE COMPANY INLAND TELEPHONE COMPANY INLAND TELEPHONE COMPANY LEWIS RIVER TELEPHONE COMPANY LEWIS RIVER TELEPHONE COMPANY ST. JOHN TELEPHONE CO. TENINO TEL. CO.	0 5,971,058 11,768 884,354 27,859 633,604 74,910 194,626 5,938 4,138,000 6,614,358 216,184 1,905 387,843 4,136 61,214 1,446,527 0 0 2,856 7,914 4,891 6,445 1,952 3,342 2,349 10,413	0 6,384,224 12,055 1,158,125 25,111 710,045 104,063 196,021 6,199 4,172,605 7,158,891 245,092 2,036 450,504 4,186 58,703 1,698,566 0 0 2,643 8,299 5,049 7,200 2,126 3,582 2,411 9,516	0 6,704,091 12,047 1,425,595 27,078 778,209 103,500 215,898 6,854 4,134,910 7,911,324 264,122 2,101 481,751 4,102 59,666 2,036,693 0 3,724 3,187 10,195 6,300 9,033 2,234 3,422 2,784 12,620	7,563,751 12,302 1,551,763 28,165 1,099,956 110,237 336,816 7,577 4,416,935  8,321,814 332,090 1,848 489,005 3,651 57,142 2,181,876 0 5,579 3,087 11,479 6,624 9,015 2,048 3,488 2,850 14,575
TOTAL 643300  TOTAL 190217 190233 190249 190254 190479 190567 193029 195040  TOTAL 522400 522404 522418 522416 522417 522418 522418 522419 522423 522426 522427 522431 522447	2 1 2 2 1 1 2 2 1 2 2 2 2 2 2 2 2 2 2 2	VIRGIN ISLANDS VIRGINIA  AMELIA TEL. CORP. CONTEL OF VA, INC. DBA GTE VA ROANOKE & BOTETOURT TEL. CO. CENTRAL TEL. CO. OF VA GTE SOUTH INC VIRGINIA UNITED INTER-MOUNTAIN TEL. COVA NEW CASTLE TEL. CO. C & P TEL. CO. OF VA  WASHINGTON UNITED TELEPHONE CO OF THE NW - WA ASOTIN TELEPHONE COMPANY - WA CENTURYTEL OF WASHINGTON, INC. CENTURYTEL OF COWICHE, INC. ELLENSBURG TELEPHONE COMPANY GTE NORTHWEST INC WASHINGTON HAT ISLAND TELEPHONE COMPANY PEND OREILLE TELEPHONE COMPANY INLAND TELEPHONE COMPANY INLAND TELEPHONE COMPANY INLAND TELEPHONE COMPANY LEWIS RIVER TELEPHONE COMPANY LEWIS RIVER TELEPHONE COMPANY LEWIS RIVER TELEPHONE COMPANY INLOND TELEPHONE COMPANY LEWIS RIVER TELEPHONE COMPANY LODE COMPANY LEWIS RIVER TELEPHONE COMPANY LEWIS RIVER TELEPHONE COMPANY TI, JOHN TELEPHONE CO. TENINO TEL. CO. TOLEDO TELEPHONE COMPANY INC.	0 5,971,058 11,768 884,354 27,859 633,604 74,910 194,626 5,938 4,138,000 6,614,358 216,184 1,905 387,843 4,136 61,214 1,446,527 0 0 2,856 7,914 4,891 6,445 1,952 3,342 2,349 10,413 7,022	0 6,384,224 12,055 1,158,125 25,111 710,045 104,063 196,021 6,199 4,172,605 7,158,891 245,092 2,036 450,504 4,186 58,703 1,698,566 0 0 2,643 8,299 5,049 7,200 2,126 3,582 2,411 9,516 6,549	0 6,704,091 12,047 1,425,595 27,078 778,209 103,500 215,898 6,854 4,134,910 7,911,324 264,122 2,101 481,751 4,102 59,666 2,036,693 0 3,724 3,187 10,195 6,300 9,033 2,234 3,422 2,784 12,620 6,274	7,563,751 12,302 1,551,763 28,165 1,099,956 110,237 336,816 7,577 4,416,935  8,321,814 332,090 1,848 489,005 3,651 57,142 2,181,876 0 5,579 3,087 11,479 6,624 9,015 2,048 3,488 2,850 14,575 6,527
TOTAL 190217 190233 190249 190254 190479 190567 193029 195040  TOTAL 522400 522404 522408 522410 522412 522416 522417 522418 522419 522423 522423 522424 522431 522447 522444 522447 522449	2 1 2 2 1 1 2 2 2 2 2 2 2 2 2 2 2 2 2 2	VIRGIN ISLANDS  VIRGINIA  AMELIA TEL. CORP.  CONTEL OF VA, INC. DBA GTE VA ROANOKE & BOTETOURT TEL. CO.  CENTRAL TEL. CO. OF VA GTE SOUTH INC VIRGINIA  UNITED INTER-MOUNTAIN TEL. COVA  NEW CASTLE TEL. CO.  C & P TEL. CO. OF VA  WASHINGTON  UNITED TELEPHONE CO OF THE NW - WA ASOTIN TELEPHONE COMPANY - WA CENTURYTEL OF WASHINGTON, INC. CENTURYTEL OF COWICHE, INC.  ELLENSBURG TELEPHONE COMPANY GTE NORTHWEST INC WASHINGTON HAT ISLAND TELEPHONE COMPANY PEND OREILLE TELEPHONE COMPANY HOOD CANAL TELEPHONE COMPANY INLAND TELEPHONE COMPANY LEWIS RIVER TELEPHONE COMPANY LEWIS RIVER TELEPHONE COMPANY LEWIS RIVER TELEPHONE COMPANY LEWIS RIVER TELEPHONE COMPANY ST. JOHN TELEPHONE COMPANY ST. JOHN TELEPHONE CO. TENINO TEL. CO. TOLEDO TELEPHONE COMPANY INC. CONTEL NORTHWEST INC. DBA GTE SYSTEMS NW-WA	0 5,971,058 11,768 884,354 27,859 633,604 74,910 194,626 5,938 4,138,000 6,614,358 216,184 1,905 387,843 4,136 61,214 1,446,527 0 0 2,856 7,914 4,891 6,445 1,952 3,342 2,349 10,413	0 6,384,224 12,055 1,158,125 25,111 710,045 104,063 196,021 6,199 4,172,605 7,158,891 245,092 2,036 450,504 4,186 58,703 1,698,566 0 0 2,643 8,299 5,049 7,200 2,126 3,582 2,411 9,516 6,549 313,691	0 6,704,091 12,047 1,425,595 27,078 778,209 103,500 215,898 6,854 4,134,910 7,911,324 264,122 2,101 481,751 4,102 59,666 2,036,693 0 3,724 3,187 10,195 6,300 9,033 2,234 3,422 2,784 12,620 6,274 402,108	7,563,751 12,302 1,551,763 28,165 1,099,956 110,237 336,816 7,577 4,416,935  8,321,814 332,090 1,848 489,005 3,651 57,142 2,181,876 0 5,579 3,087 11,479 6,624 9,015 2,048 3,488 2,850 14,575 6,527 463,303
TOTAL 190217 190233 190249 190254 190479 190567 193029 195040  TOTAL 522400 522404 522408 522410 522412 522416 522417 522418 522419 522423 522426 522427 522431 522442 522446 522447 522449 522449 522451	2 1 2 2 1 1 2 2 1 2 2 2 2 2 2 2 2 2 2 2	VIRGIN ISLANDS VIRGINIA  AMELIA TEL. CORP.  CONTEL OF VA, INC. DBA GTE VA ROANOKE & BOTETOURT TEL. CO.  CENTRAL TEL. CO. OF VA GTE SOUTH INC VIRGINIA  UNITED INTER-MOUNTAIN TEL. COVA  NEW CASTLE TEL. CO.  C & P TEL. CO. OF VA  WASHINGTON  UNITED TELEPHONE CO OF THE NW - WA ASOTIN TELEPHONE COMPANY - WA CENTURYTEL OF WASHINGTON, INC.  CENTURYTEL OF COWICHE, INC. ELLENSBURG TELEPHONE COMPANY GTE NORTHWEST INC WASHINGTON HAT ISLAND TELEPHONE COMPANY PEND OREILLE TELEPHONE COMPANY HOOD CANAL TELEPHONE COMPANY HOOD CANAL TELEPHONE COMPANY INLAND TELEPHONE COMPANY LEWIS RIVER TELEPHONE COMPANY INLAND TELEPHONE COMPANY ST. JOHN TELEPHONE COMPANY ST. JOHN TELEPHONE COMPANY ST. JOHN TELEPHONE CO. TENINO TEL. CO. TOLEDO TELEPHONE COMPANY INC. CONTEL NORTHWEST INC. DBA GTE SYSTEMS NW-WA WESTERN WAHKIAKUM COUNTY TEL COMPANY	5,971,058 11,768 884,354 27,859 633,604 74,910 194,626 5,938 4,138,000  6,614,358 216,184 1,905 387,843 4,136 61,214 1,446,527 0 2,856 7,914 4,891 6,445 1,952 3,342 2,349 10,413 7,022 207,620	0 6,384,224 12,055 1,158,125 25,111 710,045 104,063 196,021 6,199 4,172,605 7,158,891 245,092 2,036 450,504 4,186 58,703 1,698,566 0 0 2,643 8,299 5,049 7,200 2,126 3,582 2,411 9,516 6,549	0 6,704,091 12,047 1,425,595 27,078 778,209 103,500 215,898 6,854 4,134,910 7,911,324 264,122 2,101 481,751 4,102 59,666 2,036,693 0 3,724 3,187 10,195 6,300 9,033 2,234 3,422 2,784 12,620 6,274	7,563,751 12,302 1,551,763 28,165 1,099,956 110,237 336,816 7,577 4,416,935  8,321,814 332,090 1,848 489,005 3,651 57,142 2,181,876 0 5,579 3,087 11,479 6,624 9,015 2,048 3,488 2,850 14,575 6,527
TOTAL 190217 190233 190249 190254 190479 190567 193029 195040  TOTAL 522400 522404 522408 522410 522412 522416 522417 522418 522419 522423 522423 522424 522431 522447 522444 522447 522449	2 1 2 1 1 2 1 1 2 2 2 2 2 2 2 2 2 2 2 2	VIRGIN ISLANDS  VIRGINIA  AMELIA TEL. CORP.  CONTEL OF VA, INC. DBA GTE VA ROANOKE & BOTETOURT TEL. CO.  CENTRAL TEL. CO. OF VA GTE SOUTH INC VIRGINIA  UNITED INTER-MOUNTAIN TEL. COVA  NEW CASTLE TEL. CO.  C & P TEL. CO. OF VA  WASHINGTON  UNITED TELEPHONE CO OF THE NW - WA ASOTIN TELEPHONE COMPANY - WA CENTURYTEL OF WASHINGTON, INC. CENTURYTEL OF COWICHE, INC.  ELLENSBURG TELEPHONE COMPANY GTE NORTHWEST INC WASHINGTON HAT ISLAND TELEPHONE COMPANY PEND OREILLE TELEPHONE COMPANY HOOD CANAL TELEPHONE COMPANY INLAND TELEPHONE COMPANY LEWIS RIVER TELEPHONE COMPANY LEWIS RIVER TELEPHONE COMPANY LEWIS RIVER TELEPHONE COMPANY LEWIS RIVER TELEPHONE COMPANY ST. JOHN TELEPHONE COMPANY ST. JOHN TELEPHONE CO. TENINO TEL. CO. TOLEDO TELEPHONE COMPANY INC. CONTEL NORTHWEST INC. DBA GTE SYSTEMS NW-WA	0 5,971,058 11,768 884,354 27,859 633,604 74,910 194,626 5,938 4,138,000 6,614,358 216,184 1,905 387,843 4,136 61,214 1,446,527 0 0 2,856 7,914 4,891 6,445 1,952 3,342 2,349 10,413 7,022 207,620 0	0 6,384,224 12,055 1,158,125 25,111 710,045 104,063 196,021 6,199 4,172,605 7,158,891 245,092 2,036 450,504 4,186 58,703 1,698,566 0 0 2,643 8,299 5,049 7,200 2,126 3,582 2,411 9,516 6,549 313,691 0	0 6,704,091 12,047 1,425,595 27,078 778,209 103,500 215,898 6,854 4,134,910 7,911,324 264,122 2,101 481,751 4,102 59,666 2,036,693 0 3,724 3,187 10,195 6,300 9,033 2,234 3,422 2,784 12,620 6,274 402,108 0 0	7,563,751 12,302 1,551,763 28,165 1,099,956 110,237 336,816 7,577 4,416,935  8,321,814 332,090 1,848 489,005 3,651 57,142 2,181,876 0 5,579 3,087 11,479 6,624 9,015 2,048 3,488 2,850 14,575 6,527 463,303 0
TOTAL  190217 190233 190249 190254 190479 190567 193029 195040  TOTAL  522400 522404 522408 522410 522412 522416 522417 522418 522419 522423 522426 522427 522431 522437 522442 522446 522447 522449 522447 522449 522451	2 1 2 1 1 2 1 1 2 2 2 2 2 2 2 2 2 2 2 2	VIRGIN ISLANDS  VIRGINIA  AMELIA TEL. CORP.  CONTEL OF VA, INC. DBA GTE VA  ROANOKE & BOTETOURT TEL. CO.  CENTRAL TEL. CO. OF VA  GTE SOUTH INC VIRGINIA  UNITED INTER-MOUNTAIN TEL. COVA  NEW CASTLE TEL. CO.  C & P TEL. CO. OF VA  WASHINGTON  UNITED TELEPHONE CO OF THE NW - WA  ASOTIN TELEPHONE COMPANY - WA  CENTURYTEL OF WASHINGTON, INC.  CELLENSBURG TELEPHONE COMPANY  GTE NORTHWEST INC WASHINGTON  HAT ISLAND TELEPHONE COMPANY  PEND OREILLE TELEPHONE COMPANY  INLAND TELEPHONE COMPANY  INLAND TELEPHONE COMPANY  INLAND TELEPHONE COMPANY  INLAND TELEPHONE COMPANY  LEWIS RIVER TELEPHONE COMPANY  ST. JOHN TELEPHONE COMPANY  ST. JOHN TELEPHONE CO.  TENINO TEL. CO.  TOLEDO TELEPHONE COMPANY INC.  CONTEL NORTHWEST INC. DBA GTE SYSTEMS NW-WA  WESTERN WAHKIAKUM COUNTY TEL COMPANY  WHIDBEY TEL. CO.	0 5,971,058 11,768 884,354 27,859 633,604 74,910 194,626 5,938 4,138,000 6,614,358 216,184 1,905 387,843 4,136 61,214 1,446,527 0 0 2,856 7,914 4,891 6,445 1,952 3,342 2,349 10,413 7,022 207,620 0	0 6,384,224 12,055 1,158,125 25,111 710,045 104,063 196,021 6,199 4,172,605 7,158,891 245,092 2,036 450,504 4,186 58,703 1,698,566 0 2,643 8,299 5,049 7,200 2,126 3,582 2,411 9,516 6,549 313,691 0 0	0 6,704,091 12,047 1,425,595 27,078 778,209 103,500 215,898 6,854 4,134,910 7,911,324 264,122 2,101 481,751 4,102 59,666 2,036,693 0 3,724 3,187 10,195 6,300 9,033 2,234 3,422 2,784 12,620 6,274 402,108	7,563,751 12,302 1,551,763 28,165 1,099,956 110,237 336,816 7,577 4,416,935  8,321,814 332,090 1,848 489,005 3,651 57,142 2,181,876 0 5,579 3,087 11,479 6,624 9,015 2,048 3,488 2,850 14,575 6,527 463,303 0
TOTAL 643300  TOTAL 190217 190233 190249 190254 190479 190567 193029 195040  TOTAL 522400 522404 522408 522410 522412 522416 522417 522418 522419 522423 522426 522427 522431 522437 522442 522446 522447 522449 522451	2 1 2 2 1 1 2 2 1 2 2 2 2 2 2 2 2 2 2 2	VIRGIN ISLANDS  VIRGIN ISLANDS TELEPHONE CORPORATION  VIRGINIA  AMELIA TEL. CORP.  CONTEL OF VA, INC. DBA GTE VA  ROANOKE & BOTETOURT TEL. CO.  CENTRAL TEL. CO. OF VA  GTE SOUTH INC VIRGINIA  UNITED INTER-MOUNTAIN TEL. COVA  NEW CASTLE TEL. CO.  C & P TEL. CO. OF VA  WASHINGTON  UNITED TELEPHONE CO OF THE NW - WA  ASOTIN TELEPHONE COMPANY - WA  CENTURYTEL OF WASHINGTON, INC.  CENTURYTEL OF COWICHE, INC.  ELLENSBURG TELEPHONE COMPANY  GTE NORTHWEST INC WASHINGTON  HAT ISLAND TELEPHONE COMPANY  PEND OREILLE TELEPHONE COMPANY  HOOD CANAL TELEPHONE COMPANY  INLAND TELEPHONE COMPANY  INLAND TELEPHONE COMPANY  LEWIS RIVER TELEPHONE COMPANY  LEWIS RIVER TELEPHONE COMPANY  LEWIS RIVER TELEPHONE COMPANY  ST. JOHN TELEPHONE CO.  TENINO TEL. CO.  TOLEDO TELEPHONE COMPANY INC.  CONTEL NORTHWEST INC. DBA GTE SYSTEMS NW-WA  WESTERN WAHKIAKUM COUNTY TEL COMPANY  WHIDBEY TEL. CO.  YCOM NETWORKS, INC.	0 5,971,058 11,768 884,354 27,859 633,604 74,910 194,626 5,938 4,138,000 6,614,358 216,184 1,905 387,843 4,136 61,214 1,446,527 0 0 2,856 7,914 4,891 6,445 1,952 3,342 2,349 10,413 7,022 207,620 0 0 22,623	0 6,384,224 12,055 1,158,125 25,111 710,045 104,063 196,021 6,199 4,172,605 7,158,891 245,092 2,036 450,504 4,186 58,703 1,698,566 0 0 2,643 8,299 5,049 7,200 2,126 3,582 2,411 9,516 6,549 313,691 0 0	0 6,704,091 12,047 1,425,595 27,078 778,209 103,500 215,898 6,854 4,134,910 7,911,324 264,122 2,101 481,751 4,102 59,666 2,036,693 0 3,724 3,187 10,195 6,300 9,033 2,234 3,422 2,784 12,620 6,274 402,108 0 0 19,887	0 7,563,751 12,302 1,551,763 28,165 1,099,956 110,237 336,816 7,577 4,416,935  8,321,814 332,090 1,848 489,005 3,651 57,142 2,181,876 0 5,579 3,087 11,479 6,624 9,015 2,048 3,488 2,850 14,575 6,527 463,303 0 0 18,697
TOTAL 643300  TOTAL 190217 190233 190249 190254 190479 190567 193029 195040  TOTAL 522400 522404 522408 522410 522412 522416 522417 522418 522419 522423 522426 522427 522431 522437 522442 522446 522447 522449 522451	2 1 2 2 1 1 2 2 1 2 2 2 2 2 2 2 2 2 2 2	VIRGIN ISLANDS  VIRGIN ISLANDS TELEPHONE CORPORATION  VIRGINIA  AMELIA TEL. CORP.  CONTEL OF VA, INC. DBA GTE VA  ROANOKE & BOTETOURT TEL. CO.  CENTRAL TEL. CO. OF VA  GTE SOUTH INC VIRGINIA  UNITED INTER-MOUNTAIN TEL. COVA  NEW CASTLE TEL. CO.  C & P TEL. CO. OF VA  WASHINGTON  UNITED TELEPHONE CO OF THE NW - WA  ASOTIN TELEPHONE COMPANY - WA  CENTURYTEL OF WASHINGTON, INC.  CENTURYTEL OF COWICHE, INC.  ELLENSBURG TELEPHONE COMPANY  GTE NORTHWEST INC WASHINGTON  HAT ISLAND TELEPHONE COMPANY  PEND OREILLE TELEPHONE COMPANY  HOOD CANAL TELEPHONE COMPANY  INLAND TELEPHONE COMPANY  INLAND TELEPHONE COMPANY  LEWIS RIVER TELEPHONE COMPANY  LEWIS RIVER TELEPHONE COMPANY  LEWIS RIVER TELEPHONE COMPANY  ST. JOHN TELEPHONE CO.  TENINO TEL. CO.  TOLEDO TELEPHONE COMPANY INC.  CONTEL NORTHWEST INC. DBA GTE SYSTEMS NW-WA  WESTERN WAHKIAKUM COUNTY TEL COMPANY  WHIDBEY TEL. CO.  YCOM NETWORKS, INC.	0 5,971,058 11,768 884,354 27,859 633,604 74,910 194,626 5,938 4,138,000 6,614,358 216,184 1,905 387,843 4,136 61,214 1,446,527 0 0 2,856 7,914 4,891 6,445 1,952 3,342 2,349 10,413 7,022 207,620 0 0 22,623	0 6,384,224 12,055 1,158,125 25,111 710,045 104,063 196,021 6,199 4,172,605 7,158,891 245,092 2,036 450,504 4,186 58,703 1,698,566 0 0 2,643 8,299 5,049 7,200 2,126 3,582 2,411 9,516 6,549 313,691 0 0	0 6,704,091 12,047 1,425,595 27,078 778,209 103,500 215,898 6,854 4,134,910 7,911,324 264,122 2,101 481,751 4,102 59,666 2,036,693 0 3,724 3,187 10,195 6,300 9,033 2,234 3,422 2,784 12,620 6,274 402,108 0 0 19,887	0 7,563,751 12,302 1,551,763 28,165 1,099,956 110,237 336,816 7,577 4,416,935  8,321,814 332,090 1,848 489,005 3,651 57,142 2,181,876 0 5,579 3,087 11,479 6,624 9,015 2,048 3,488 2,850 14,575 6,527 463,303 0 0 18,697

		BY STUDY AREA (IN THOUSANDS)	)			
SACODE	TYPE	NAME	1995	1996	1997	1998
200259	2	HARDY TEL. CO.	2,117	2,457	3,007	3,054
200267	2	ARMSTRONG TEL. CO.	6,144	7,126	7,706	8,366
200271	2	CITIZENS MOUNTAIN STATE TEL. CO.	40,677	44,405	50,737	24,066
204338	2	CITIZENS UTILITIES CO. DBA CITIZENS OF W VA	75,934	43,784	77,869	58,175
204339	2	CITIZENS UTILITIES CO. DBA CITIZENS OF W VA	102,656	61,544	60,141	83,080
205050	1	C & P TEL. CO. OF W VA	872,000	969,884	1,006,547	1,155,639
TOTAL		WISCONSIN	6,158,539	6,817,449	7,028,929	7,349,914
330841	2	CENCOM OF WISCONSIN INC DBA PTI COMMUNICATION	61,818	64,423	68,278	72,367
330844	2	BADGER TELECOM, INC.	0	0	0	22,001
330855	2	BRUCE TEL. CO., INC.	6,792	5,649	5,727	6,842
330857	2	CASCO TEL. CO.	3,082	3,417	3,847	3,748
330859 330860	2 2	CENTRAL STATE TEL. CO. CHEQUAMEGON TEL. COOP., INC.	24,112 15,529	27,809	28,569 18,107	30,203 19,106
330870	2	CRANDON TEL. CO.	7,956	16,489 8,559	9,411	9,411
330870	2	CENTURY TEL. OF FAIRWATER-BRANDON-ALTO, INC.	4,146	4,573	3,538	3,493
330877	2	CENTURY TELEPHONE OF FORESTVILLE, INC.	4,700	4,733	5,130	4,862
330886	1	GTE NORTH INC WISCONSIN	1,184,786	1,434,130	1,376,633	1,372,298
330891	2	HEADWATERS TEL. CO.	9,526	10,582	9,671	9,671
330895	2	CENTURY TEL. OF WISCONSIN, INC.	104,408	95,854	123,943	124,106
330898	2	CENTURY TEL. OF LARSEN-READFIELD, INC.	4,911	6,121	6,238	6,187
330908	2	MARQUETTE-ADAMS TEL. COOP. INC.	7,794	8,462	13,649	12,872
330909	2	MIDWAY TEL. CO.	22,959	26,123	27,463	26,800
330910	2	MILLTOWN MUTUAL TEL. CO.	2,810	2,883	2,828	2,965
330912	2	FRONTIER COMM. OF MONDOVI, INC.	5,257	5,098	5,187	5,437
		WISCONSIN (CONT.)				
330913	2	CENTURY TEL. OF MONROE COUNTY, INC.	23,971	29,471	30,693	30,501
330916	2	MOUNT HOREB TEL. CO.	9,142	9,369	9,831	11,140
330917	2	MOUNT VERNON TEL. CO.	18,537	23,115	23,243	25,240
330920	2	NIAGARA TEL. CO.	7,210	7,383	7,528	9,049
330922	2	CENTURYTEL OF THE MIDWEST-WI/NORTHWEST	177,568	198,475	212,888	224,118
330924	2	CENTURYTEL OF THE MIDWEST-KENDALL, INC.	0	0	0	0
330931	2	CENTURY TEL. OF SOUTHERN WISCONSIN, INC.	18,613	18,982	19,430	21,234
330934	2	CENTURYTEL OF THE MIDWEST-WI/PLATTEVILLE	17,231	17,536	18,107	19,966
330936	2	INDIANHEAD TEL. CO.	3,538	3,900	4,085	4,707
330937	2 2	PRICE COUNTY TEL. CO.	8,322	8,430	8,430	11,125
330940 330941	2	RHINELANDER TEL. CO. RIB LAKE TEL. CO.	31,366 2,871	33,046 3,051	32,546 3,006	32,546 3,006
330941	2	CENTURY TEL. OF NORTHWEST WISCONSIN, INC.	25,480	26,817	27,490	28,311
330952	2	SOUTHEAST TEL. CO. OF WIS., INC.	30,852	32,844	34,819	36,369
330956	2	CENTURY TEL. OF NORTHERN WISCONSIN, INC.	30,818	34,070	34,669	36,445
330958	2	TENNEY TEL. CO.	2,661	2,796	2,853	3,098
330959	2	CENTURYTEL OF MIDWEST-WI/THORP	6,902	7,193	7,474	7,223
330963	2	UTELCO, INC	31,787	33,676	34,221	37,619
330964	2	FRONTIER COMM. OF WISCONSIN, INC.	60,358	57,785	61,813	64,991
330973	2	WITTENBERG TEL. CO.	6,370	9,309	10,849	8,939
330974	2	WOOD COUNTY TEL. CO.	63,571	65,983	67,641	70,044
335220	1	WISCONSIN BELL	4,110,788	4,469,312	4,669,098	4,931,874
_						
TOTAL		WYOMING	425,905	423,194	453,312	536,572
511595	2	UNITED TELEPHONE CO. OF THE WEST-WY	8,927	9,307	9,807	10,719
512251	2	RANGE TEL. COOPERATIVE INCWY	38,918	34,650	33,469	37,289
512289	2	CHUGWATER TELEPHONE COMPANY	801	807	928	1,018
512290	2	ALL WEST COMMUNICATIONS-WY	532	652	627	627
512291	2	DUBOIS TELEPHONE EXCHANGE INC.	4,305	3,878	4,075	3,882
512295	2	SILVER STAR TEL. CO WY	3,062	2,015	2,216	2,468
512296 512297	2 2	TRI-COUNTY TEL. ASSN. INCWY UNION TELEPHONE CO.	13,385 15,612	15,005 14,302	16,033 16,476	15,966 16,897
512297	2	CENTURYTEL OF WYOMING, INC.	8,691	8,884	9,998	11,529
515108	1	MOUNTAIN BELL-WYOMING	331,673	333,696	359,683	436,176
313106	1	MOUNTAIN BELL-W TOMING	331,073	333,090	339,063	430,170
		TOTAL TIER 1 COST COMPANIES	311,903,640	336,918,188	367,190,565	379,605,995
		TOTAL TIER 2 COST COMPANIES	25,527,691	27,351,284	30,244,130	32,012,349
		TOTAL COST COMPANIES	337,431,332	364,269,472	397,434,695	411,618,344
		TOTAL AVERAGE SCHEDULE COMPANIES	8,912,072	8,976,490	9,629,559	10,035,419
		TOTAL INDUSTRY	346,343,404	373,245,962	407,064,254	421,653,763

SACODE TYPE NAME 1995 1996 1997 1998 TOTAL ALABAMA 5 894 209 6,377,162 6,957,290 7 350 549 250281 CONTEL OF THE SOUTH, INC. - AL 234,380 304,917 207,475 290,843 250282 2 BLOUNTSVILLE TEL. CO., INC. 3.589 3 899 5 324 9.216 250284 BUTLER TEL. CO., INC. 2 14,589 17,163 18,139 19,792 FARMERS TEL COOP INC - ALABAMA 250290 2 53,644 250293 GTE SOUTH INC. - ALABAMA 400,216 442,099 470,978 497,618 250296 2 GOSHEN TEL. CO. 1,664 1,657 1,946 2,210 250297 2 GROVE HILL TEL. CORP. 4.592 6.051 5.732 6,448 2 2 GULF TEL. CO.-AL 212,797 250298 151,892 167,314 193,309 250299 HAYNEVILLE TEL. CO., INC. 7,056 7.979 8,918 2 250300 HOPPER TEL. CO., INC. 7,670 9,549 8,494 6,819 250302 2 ALLTEL ALABAMA 38,051 38.051 48,193 54,874 2 250304 MILLRY TEL. CO., INC. 15,305 17,166 18,596 17,147 2 250305 MON-CRE TEL. COOP. INC. 16,754 9 194 8,822 15.751 250306 FRONTIER COMM. OF AL, INC. 33,418 36,028 36,436 36,870 250314 2 PEOPLES TEL. CO. 31,795 32,930 37,659 46,041 5,195 250315 2 PINE BELT TEL. CO. 5,886 6,418 7,094 RAGLAND TEL. CO. 250316 2,060 1,371 1,829 2,128 FRONTIER COMM. OF THE SOUTH, INC. 250318 2 34.649 39,477 40.544 39.883 SOUTH CENTRAL BELL-AL 1 5,301,663 255181 4,924,983 5,757,481 6,013,488 1,195,222 1,293,423 1,868,848 TOTAL ALASKA 1,689,053 613000 ALASKA COMMUNICATIONS SYSTEMS, INC. D/B/A ATU 503 034 538 500 885 269 1 014 936 2 ARCTIC SLOPE TEL. ASSOCIATION COOP.INC. 22,051 613001 17,703 15,591 18,522 613002 2 BETTLES TELEPHONE CO. INC. 188 81 292 0 613003 BRISTOL BAY TELEPHONE COOP. INC. 6,398 7,479 7,420 8,693 613004 2 BUSH-TELL INC. 1,421 1,827 2,338 3,301 2 COPPER VALLEY TEL. COOP. INC. 613006 15.889 18.488 20.173 19.912 2 CORDOVA TELEPHONE COOPERATIVE, INC. 6,345 613007 6.924 7.405 7.333 FAIRBANKS MUNICIPAL UTILITIES SYSTEM 613008 98,790 101,830 109,795 107,477 613009 2 GTE ALASKA INCORPORATED 43,884 43,884 38,367 38,367 613010 2 GLACIER STATE TELEPHONE COMPANY 140,948 148,395 157,322 169,906 613011 2 INTERIOR TELEPHONE COMPANY INC. 24,913 29,487 32,692 34,483 2 JUNEAU & DOUGLAS TELEPHONE COMPANY 613012 73.991 92.818 78.931 84.416 2 KETCHIKAN PUBLIC UTILITIES 613013 46,170 50.303 60,027 62,013 2 613015 MATANUSKA TELEPHONE ASSOC., INC. 124,127 145,406 156,389 163,071 613016 2 MUKLUK TEL. COMPANY, INC. 1,696 2,257 3,078 5,712 2 NUSHAGAK TELEPHONE COOPERATIVE, INC. 613018 5,209 6,324 6,653 6,774 2 OTZ TELEPHONE COOPERATIVE, INC. 613019 7.236 9.643 11.013 14.438 2 SITKA TELEPHONE COMPANY 613020 40.069 42.783 45 046 49 134 2 613022 TELEPHONE UTILITIES OF ALASKA 32,446 35,382 32,953 36,304 613023 2 UNITED UTILITIES INC. 5,583 6,027 7,880 9,241 YUKON TELEPHONE COMPANY, INC. 613025 1,030 1,220 1,773 2,113 613028 SUMMIT TEL & TEL CO OF ALASKA 450 438 479 10,074,587 TOTAL ARIZONA 9,220,563 11,009,783 12,167,758 452169 SAN CARLOS APACHE TELECOMM. UTILITY, INC. 1,972 2,616 2 2 ARIZONA TEL. CO. 6,622 7,525 7,895 452171 7.339 CITIZENS UTILITIES RURAL COMPANY INC. 2 372,950 452172 359,546 323.896 605,884 2 452173 PAPAGO TRIBAL UTILITY AUTHORITY 3,625 4.139 5.030 5,388 452174 2 SOUTHWESTERN TEL. CO. 12,760 14,019 16,504 17,438 2 CENTURY TELEPHONE OF SOUTHWEST, INC.-AZ 452175 4,315 4,827 4,191 4,494 2 VALLEY TELEPHONE COOPERATIVE INC-AZ 452176 7,741 11,353 24,323 27,135 GILA RIVER TELECOMMUNICATIONS, INC. 2 7,799 452179 5,604 5,937 10.332 2 ACCIPITER COMMUNICATIONS, INC. 452191 0 66 342 2 FORT MOJAVE TELECOMMUNICATIONS, INC. 2,200 2,737 3,246 452200 3,680 452226 2 MIDVALE TELEPHONE EXCHANGE, INC.-ARIZONA 1,246 761 1,664 1,607 CONTEL OF CALIFORNIA - ARIZONA 28,946 28,573 452302 1 29,957 30,443 453334 TABLE TOP TELEPHONE COMPANY, INC. 12,515 18,527 2 17,269 19 385 2 CITIZENS UTILITIES CO. DBA CITIZENS-ARIZONA 454426 259,943 67,862 91.377 240,219 NAVAJO COMMUNICATIONS CO INC-AZ 454449 1 47,310 47,618 42.267 57,373 455101 MOUNTAIN BELL-ARIZONA 8,660,756 9,465,017 10,282,782 11,113,803 1 TOTAL ARKANSAS 3,596,759 3,917,532 4,139,612 4,434,911 ALLTEL ARKANSAS, INC 401691 232,183 246,934 240,205 243,048 401692 ARKANSAS TELEPHONE COMPANY 18.277 20,770 20,097 21.107 401697 2 CENTRAL ARKANSAS TEL. COOP INC. 6,072 7,300 7,331 8,017 2 401698 CLEVELAND CTY TEL. CO. 3 119 4.060 4.595 4.842 2 DECATUR TELEPHONE CO INC- ARKANSAS 3,664 401699 3.542 4.503 4.123 2 401702 SOUTH ARKANSAS TEL. CO.,INC. 8,038 8,626 10,423 12,572 401705 2 CENTURY TELEPHONE OF ARKANSAS, INC. 50,861 53,818 56,007 57,472 401709 2 MADISON COUNTY TEL. CO. INC. 9,180 7,611 9,509 7,030 CENTURY TELEPHONE OF MOUNTAIN HOME, INC. 401711 78,431 80,218 77,344 80,666 ARKANSAS (CONT.) NORTHERN ARKANSAS TEL. CO.,INC. 29,244 36,328 401713 21,871 24,659 401720 2 CENTURY TELEPHONE OF REDFIELD, INC. 4,372 5,215 4,181 4,733 401724 2 SOUTHWEST ARKANSAS TEL. COOP. INC. 16,287 18,175 20,070 16,178

		BY STUDY AREA (IN THOUSAND	OS)			
SACODE	TYPE	NAME	1995	1996	1997	1998
401726	2	TRI-COUNTY TEL. CO. INCAR	14,058	14.961	15,977	16,453
401727	2	CENTURY TELEPHONE OF SOUTH ARKANSAS, INC.	3,584	4,388	4,640	4,854
401729	2	WALNUT HILL TELEPHONE COMPANY	14,071	16,584	17,081	14,923
401730	2	CONTEL OF AR, INC. DBA GTE ARKANSAS	230,228	249,007	281,631	300,178
401733	2	YELCOT TEL. CO.,INC.	9,798	10,460	10,460	6,930
401734	2	YELL COUNTY TELEPHONE COMPANY	10,448	24,643	25,405	18,386
401790	2	CONTEL KS DBA GTE SYSTEMS OF ARKANSAS	40,447	39,187	42,351	47,419
402080	1	GTE SOUTHWEST INC ARKANSAS	177,443	201,243	231,152	253,291
403031	2	SCOTT COUNTY TELEPHONE COMPANY	352	201,243 446	251,152 457	570
405211	1		2,644,206		3,029,225	3,272,359
403211	1	SOUTHWESTERN BELL-ARKANSAS	2,044,200	2,876,611	3,029,223	3,272,339
TOTAL		CALIFORNIA	40 172 002	42.740.217	40 241 022	46.014.550
TOTAL	2	CALIFORNIA  GALLANER AG TELEPHONE GOLGANY	40,172,092	42,740,317	49,341,032	46,914,552
542301	2	CALAVERAS TELEPHONE COMPANY	3,385	3,840	4,755	4,813
542302	1	CONTEL OF CALIFORNIA - CALIFORNIA	748,397	749,346	749,286	749,002
542308	2	CITIZENS UTILITIES CO. OF CALIF.	211,123	288,208	423,954	401,619
542311	2	CAL-ORE TELEPHONE CO.	7,682	7,982	8,086	9,344
542313	2	DUCOR TELEPHONE COMPANY	1,523	1,743	1,403	1,314
542315	2	EVANS TELEPHONE COMPANY	19,720	20,008	20,897	24,545
542318	2	FORESTHILL TELEPHONE COMPANY	5,007	5,852	6,234	6,251
542319	1	GENERAL TEL CO OF CALIFORNIA	6,304,348	6,533,291	6,938,706	7,245,069
542321	2	HAPPY VALLEY TELEPHONE COMPANY	5,568	5,958	8,206	7,323
542322	2	HORNITOS TELEPHONE COMPANY	985	1,098	1,335	1,251
542323	2	WINTERHAVEN TELEPHONE COMPANY	8,984	9,106	9,980	8,683
542324	2	KERMAN TELEPHONE COMPANY	1,554	7,426	9,098	11,819
542332	2	THE PONDEROSA TELEPHONE COMPANY	12,533	13,397	14,176	15,531
542334	2	ROSEVILLE TELEPHONE COMPANY	210,427	239,810	343,830	517,957
542338	2	SIERRA TELEPHONE COMPANY, INC.	28,327	31,680	35,960	33,393
542339	2	THE SISKIYOU TELEPHONE CO.	8,821	9,570	11,122	10,684
542343	2	THE VOLCANO TELEPHONE COMPANY	13,125	12,872	11,883	12,748
542344	1	WEST COAST TEL. CO. OF CALIFORNIA	37,249	40,255	40,294	39,667
542346	2	PINNACLES TELEPHONE COMPANY	478	569	589	556
543402	2	CITIZENS TELECOMMUNICATIONS OF GOLDEN STATE	26,244	24,831	31,929	53,081
544342	2	CITIZENS TELECOMMUNICATIONS CO. OF TUOLUMNE	6,284	5,930	10,621	12,312
			,	,		,
545170	1	PACIFIC BELL	32,510,329	34,727,545	40,658,690	37,747,589
TOTAL		COLORADO	9,202,284	9,900,349	10,970,447	11,786,985
TOTAL	2					
461835	2	SUNFLOWER TELEPHONE CO.,INC CO	1,115	1,236	1,491	1,648
462181	2	BIJOU TEL COOPERATIVE ASSOC. INC	3,515	3,541	4,059	4,059
462182	2	BLANCA TELEPHONE CO.	2,190	2,750	3,021	3,019
462184	2	DELTA COUNTY TELE-COMM INC.	25,416	26,326	27,519	28,643
462185	2	CENTURYTEL OF EAGLE, INC.	191,471	233,728	229,859	237,179
462186	2	EASTERN SLOPE RURAL TEL ASSN INC	13,424	14,644	16,082	17,032
462187	2	EL PASO COUNTY MUTUAL TEL CO	8,392	9,884	11,740	13,973
462188	2	FARMERS TEL CO, INC COLORADO	1,315	1,514	1,642	2,057
462190	2	HAXTUN TELEPHONE COMPANY	6,180	7,228	8,240	4,002
462192	2	BIG SANDY TELECOM INC.	2,008	2,184	2,486	2,644
462193	2	NUCLA-NATURITA TEL. CO.	3,809	4,859	4,857	4,820
462194	2	NUNN TEL. COMPANY	1,343	1,412	1,607	1,739
462195	2	SOUTH PARK TELEPHONE COMPANY	0	99	0	99
462196	2	PEETZ COOP. TEL. CO.	870	865	988	971
462199	2	PLAINS COOPERATIVE TEL. ASSOC. INC.	3,407	3,622	4,170	4,005
462201	2	RICO TEL. CO.	738	748	767	663
462202	2	ROGGEN TELEPHONE COOPERATIVE CO.	988	935	1,040	880
462203	2	THE RYE TELEPHONE CO. INC.	5,721	6,836	7,337	8,262
462204	2	COLUMBINE ACO CORP DBA COLUMBINE TELECOM CO	3,835	4,522	4,918	5,015
462207	2	STRASBURG TEL. CO.	2,915	3,293	3,457	3,883
462208	2	CENTURY TELEPHONE OF COLORADO, INC.	31,907	29,671	36,443	39,150
462209	2	WIGGINS TEL. ASSOC.	3,915	3,504	3,678	3,901
465102	1	MOUNTAIN BELL-COLORADO	8,887,807	9,536,949	10,595,045	11,399,338
103102	•	WOOTHING BEEE COLORIDO	0,007,007	7,550,717	10,575,015	11,577,550
TOTAL		CONNECTICUT	7,879,836	8,523,961	9,089,531	9,389,859
	1					
135200	1	SOUTHERN NEW ENGLAND TEL.	7,879,836	8,523,961	9,089,531	9,389,859
TOTAL		DELAWADE	2.042.000	2 226 422	2 427 261	2 570 702
TOTAL		DELAWARE	2,043,000	2,326,433	2,427,261	2,570,703
565010	1	DIAMOND STATE TEL. CO.	2,043,000	2,326,433	2,427,261	2,570,703
mom: x		DISTRICT OF COLUMNIA		2 1 2 2 : - :	2012 :	2 000
TOTAL		DISTRICT OF COLUMBIA	3,022,000	3,152,101	3,043,659	3,098,019
575020	1	C & P TELEPHONE COMPANY OF WA D.C.	3,022,000	3,152,101	3,043,659	3,098,019
TOTAL		FLORIDA	29,062,180	30,861,483	33,141,125	35,281,165
210291	2	FLORALA TELEPHONE COMPANY- FLORIDA	5,579	11,854	11,867	11,257
210318	2	FRONTIER COMM. OF THE SOUTH-FL	8,308	9,305	11,743	12,759
210318	1	GTE FLORIDA INCORPORATED	5,550,440	5,908,793	6,412,006	6,835,403
210329	2	GTC, INC.(GULF)	18,347	18,481	18,999	22,324
210329	2	VISTA-UNITED TELECOMM. SYSTEMS	128,304	156,029	154,306	164,876
210330	2	INDIANTOWN TEL. SYSTEM	8,600	10,138	10,532	104,870
210331	2	NORTHEAST FLORIDA TEL. CO., INC.	13,266	14,349	16,418	24,490
410333	4	TORTHEADT PEORIDA TEL. CO., INC.	15,200	14,349	10,410	24,490

CACODE	TVDE	BY STUDY AREA (IN THOUSANDS)	1005	1006	1007	1000
SACODE	TYPE	NAME	1995	1996	1997	1998
210336	2	ALLTEL FLORIDA INC.	153,569	171,110	179,992	179,116
210338	2	QUINCY TEL. COFL DIV.	24,941	26,871	32,146	36,824
210339	2	GTC, INC.(ST. JOSEPH)	64,841	70,994	69,767	72,575
210341	1	SPRINT-FLORIDA, INCORPORATED	4,729,399	5,103,908	5,300,421	5,668,013
215191	1	SOUTHERN BELL-FL	18,356,586	19,359,650	20,922,929	22,242,748
TOTAL		GEORGIA	13,642,589	14,830,448	16,618,934	17,564,958
220338	2	QUINCY TEL. COGA DIV.	2,763	3,010	3,307	3,769
220344	2	ALMA TEL. CO., INC.	10,746	12,549	15,265	15,577
220347	2	BRANTLEY TEL. CO., INC.	9,023	9,800	10,388	11,496
220348	2	BULLOCH CNTY. RURAL TEL. COOP., INC.	15,123	19,070	22,393	22,380
220351 220354	2 2	CAMDEN TEL & TEL CO INC - GEORGIA CHICKAMAUGA TEL. CORP.	105,617 8,126	116,930 8,447	125,418 7,478	130,024 7,169
220355	2	CITIZENS TEL. CO., INCGA	9,078	10,353	11,694	11,604
220356	2	COASTAL UTILITIES INC	171,022	178,568	183,562	185,151
220357	2	ALLTEL GEORGIA INC.	75,989	88,010	123,386	141,243
220358	2	DARIEN TEL. CO., INC.	12,607	13,347	12,976	14,594
220360	2	ELLIJAY TEL. CO.	17,368	21,130	25,099	29,952
220362 220368	2 2	FAIRMOUNT TELEPHONE CO. INC. HART TEL. CO.	3,322 0	3,832 0	4,337 31,889	4,976 17,017
220369	2	COMSOUTH TELECOMMUNICATIONS, INC.	10,932	11,740	12,385	17,658
220371	2	INTERSTATE TEL. CO.	27,962	39,065	47,296	61,531
220376	2	PEMBROKE TEL. CO., INC.	0	0	4,173	9,973
220377	2	PINELAND TEL. COOP.	17,662	20,311	27,962	30,355
220378	2	PLANTERS RURAL TEL. COOP INC.	0	13,751	16,491	17,522
220379 220381	2 2	PLANT TEL. CO. PUBLIC SERVICE TEL. CO.	18,236 15,774	19,686 17,965	19,342 20,479	29,549 27,169
220386	2	STANDARD TEL. CO.	152,658	17,963	218,302	27,169
220392	2	WAVERLY HALL TEL. CO., INC.	3,091	3,302	4,012	4,399
220394	2	WILKES TEL & ELECTRIC CO.	21,957	24,455	28,594	30,563
223036	1	GEORGIA ALLTEL TELECOM	197,594	206,883	200,293	195,300
223037	1	ALLTEL GEORGIA COMMUNICATIONS CORP.	521,876	572,689	694,017	725,660
225192	1	SOUTHERN BELL-GA	12,214,063	13,241,288	14,748,396	15,528,239
TOTAL		GUAM	0	0	200,026	201,018
663800	2	GUAM TELEPHONE AUTHORITY	0	0	200,026	201,018
mom . I		WANYAW	1 122 000	1 450 000	1 441 755	1.524.541
TOTAL		HAWAII	1,433,880	1,458,888	1,661,755	1,724,741
623021 623100	2 1	SANDWICH ISLES COMMUNICATIONS, INC. GTE HAWAIIAN TEL. CO. INC.	0 1,433,880	0 1,458,888	0 1,661,755	80 1,724,650
623205	2	TELHAWAII, INC.	1,433,880	1,436,666	1,001,733	1,724,030
TOTAL		IDAHO	2,233,693	2,440,427	2,627,533	2,813,802
472213	2	ALBION TEL. CO. INC.	4,354	7,780	26,945	28,913
472215 472218	2		2,819	4,326		11,682
	2	CAMBRIDGE TEL. CO.,INCID	,	9 535	10,277	
472220	2 2	CUSTER TEL. COOPERATIVE INC.	7,623	8,535 7,210	8,184	8,324
472220 472222	2 2 2		,	8,535 7,210 715		
472222 472223	2 2 2	CUSTER TEL. COOPERATIVE INC. FILER MUTUAL TELEPHONE COMPANY - ID FREMONT TELCOM CO. CENTURYTEL OF THE GEM STATE - ID	7,623 7,937 0 3,946	7,210 715 4,739	8,184 7,630 18,079 5,109	8,324 7,258 20,327 4,734
472222 472223 472225	2 2 2 2	CUSTER TEL. COOPERATIVE INC. FILER MUTUAL TELEPHONE COMPANY - ID FREMONT TELCOM CO. CENTURYTEL OF THE GEM STATE - ID CENTURY TELEPHONE OF IDAHO	7,623 7,937 0 3,946 18,590	7,210 715 4,739 18,056	8,184 7,630 18,079 5,109 17,611	8,324 7,258 20,327 4,734 17,482
472222 472223 472225 472226	2 2 2 2 2	CUSTER TEL. COOPERATIVE INC. FILER MUTUAL TELEPHONE COMPANY - ID FREMONT TELCOM CO. CENTURYTEL OF THE GEM STATE - ID CENTURY TELEPHONE OF IDAHO MIDVALE TEL. EXCH. INC.	7,623 7,937 0 3,946 18,590 1,331	7,210 715 4,739 18,056 2,002	8,184 7,630 18,079 5,109 17,611 4,345	8,324 7,258 20,327 4,734 17,482 4,125
472222 472223 472225 472226 472230	2 2 2 2 2 2	CUSTER TEL. COOPERATIVE INC. FILER MUTUAL TELEPHONE COMPANY - ID FREMONT TELCOM CO. CENTURYTEL OF THE GEM STATE - ID CENTURY TELEPHONE OF IDAHO MIDVALE TEL. EXCH. INC. POTLATCH TELEPHONE COMPANY INC.	7,623 7,937 0 3,946 18,590 1,331 3,908	7,210 715 4,739 18,056 2,002 4,590	8,184 7,630 18,079 5,109 17,611 4,345 8,365	8,324 7,258 20,327 4,734 17,482 4,125 8,043
472222 472223 472225 472226	2 2 2 2 2	CUSTER TEL. COOPERATIVE INC. FILER MUTUAL TELEPHONE COMPANY - ID FREMONT TELCOM CO. CENTURYTEL OF THE GEM STATE - ID CENTURY TELEPHONE OF IDAHO MIDVALE TEL. EXCH. INC.	7,623 7,937 0 3,946 18,590 1,331	7,210 715 4,739 18,056 2,002	8,184 7,630 18,079 5,109 17,611 4,345 8,365 24,325	8,324 7,258 20,327 4,734 17,482 4,125
472222 472223 472225 472226 472230 472231 472232 472233	2 2 2 2 2 2 2 2 2 2 2 2 2	CUSTER TEL. COOPERATIVE INC. FILER MUTUAL TELEPHONE COMPANY - ID FREMONT TELCOM CO. CENTURYTEL OF THE GEM STATE - ID CENTURY TELEPHONE OF IDAHO MIDVALE TEL. EXCH. INC. POTLATCH TELEPHONE COMPANY INC. PROJECT MUTUAL TEL. COOP. ASSN. DIRECT COMMUNICATIONS ROCKLAND, INC. RURAL TELEPHONE COMPANY - ID	7,623 7,937 0 3,946 18,590 1,331 3,908 17,575 1,355 931	7,210 715 4,739 18,056 2,002 4,590 20,312 2,819 1,204	8,184 7,630 18,079 5,109 17,611 4,345 8,365 24,325 6,832 1,295	8,324 7,258 20,327 4,734 17,482 4,125 8,043 23,377 6,638 1,644
472222 472223 472225 472226 472230 472231 472232 472233 472234	2 2 2 2 2 2 2 2 2 2 2 2 2 2 2 2 2 2 2	CUSTER TEL. COOPERATIVE INC. FILER MUTUAL TELEPHONE COMPANY - ID FREMONT TELCOM CO. CENTURYTEL OF THE GEM STATE - ID CENTURY TELEPHONE OF IDAHO MIDVALE TEL. EXCH. INC. POTLATCH TELEPHONE COMPANY INC. PROJECT MUTUAL TEL. COOP. ASSN. DIRECT COMMUNICATIONS ROCKLAND, INC. RURAL TELEPHONE COMPANY - ID TROY TELEPHONE COMPANY	7,623 7,937 0 3,946 18,590 1,331 3,908 17,575 1,355 931 3,441	7,210 715 4,739 18,056 2,002 4,590 20,312 2,819 1,204 3,901	8,184 7,630 18,079 5,109 17,611 4,345 8,365 24,325 6,832 1,295 4,247	8,324 7,258 20,327 4,734 17,482 4,125 8,043 23,377 6,638 1,644 4,172
472222 472223 472225 472226 472230 472231 472232 472233 472234 472295	2 2 2 2 2 2 2 2 2 2 2 2 2 2 2 2 2 2 2	CUSTER TEL. COOPERATIVE INC. FILER MUTUAL TELEPHONE COMPANY - ID FREMONT TELCOM CO. CENTURYTEL OF THE GEM STATE - ID CENTURY TELEPHONE OF IDAHO MIDVALE TEL. EXCH. INC. POTLATCH TELEPHONE COMPANY INC. PROJECT MUTUAL TEL. COOP. ASSN. DIRECT COMMUNICATIONS ROCKLAND, INC. RURAL TELEPHONE COMPANY - ID TROY TELEPHONE COMPANY SILVER STAR TEL. CO. INCID	7,623 7,937 0 3,946 18,590 1,331 3,908 17,575 1,355 931 3,441 1,554	7,210 715 4,739 18,056 2,002 4,590 20,312 2,819 1,204 3,901 1,863	8,184 7,630 18,079 5,109 17,611 4,345 8,365 24,325 6,832 1,295 4,247 14,074	8,324 7,258 20,327 4,734 17,482 4,125 8,043 23,377 6,638 1,644 4,172 22,887
472222 472223 472225 472226 472230 472231 472232 472233 472234 472295 472416	2 2 2 2 2 2 2 2 2 2 2 2 2 2 2 2 2 2 2	CUSTER TEL. COOPERATIVE INC. FILER MUTUAL TELEPHONE COMPANY - ID FREMONT TELCOM CO. CENTURYTEL OF THE GEM STATE - ID CENTURY TELEPHONE OF IDAHO MIDVALE TEL. EXCH. INC. POTLATCH TELEPHONE COMPANY INC. PROJECT MUTUAL TEL. COOP. ASSN. DIRECT COMMUNICATIONS ROCKLAND, INC. RURAL TELEPHONE COMPANY - ID TROY TELEPHONE COMPANY SILVER STAR TEL. CO. INCID GTE NORTHWEST INC IDAHO	7,623 7,937 0 3,946 18,590 1,331 3,908 17,575 1,355 931 3,441 1,554 343,494	7,210 715 4,739 18,056 2,002 4,590 20,312 2,819 1,204 3,901 1,863 411,989	8,184 7,630 18,079 5,109 17,611 4,345 8,365 24,325 6,832 1,295 4,247 14,074 478,266	8,324 7,258 20,327 4,734 17,482 4,125 8,043 23,377 6,638 1,644 4,172 22,887 505,415
472222 472223 472225 472226 472230 472231 472232 472233 472233 472295 472416 472423	2 2 2 2 2 2 2 2 2 2 2 2 2 2 2 2 2 2 2	CUSTER TEL. COOPERATIVE INC. FILER MUTUAL TELEPHONE COMPANY - ID FREMONT TELCOM CO. CENTURYTEL OF THE GEM STATE - ID CENTURY TELEPHONE OF IDAHO MIDVALE TEL. EXCH. INC. POTLATCH TELEPHONE COMPANY INC. PROJECT MUTUAL TEL. COOP. ASSN. DIRECT COMMUNICATIONS ROCKLAND, INC. RURAL TELEPHONE COMPANY - ID TROY TELEPHONE COMPANY SILVER STAR TEL. CO. INCID GTE NORTHWEST INC IDAHO INLAND TELEPHONE COMPANY - ID	7,623 7,937 0 3,946 18,590 1,331 3,908 17,575 1,355 931 3,441 1,554 343,494 1,541	7,210 715 4,739 18,056 2,002 4,590 20,312 2,819 1,204 3,901 1,863 411,989 1,712	8,184 7,630 18,079 5,109 17,611 4,345 8,365 24,325 6,832 1,295 4,247 14,074 478,266 1,547	8,324 7,258 20,327 4,734 17,482 4,125 8,043 23,377 6,638 1,644 4,172 22,887 505,415 1,046
472222 472223 472225 472226 472230 472231 472232 472233 472234 472295 472416	2 2 2 2 2 2 2 2 2 2 2 2 2 2 2 2 2 2 2	CUSTER TEL. COOPERATIVE INC. FILER MUTUAL TELEPHONE COMPANY - ID FREMONT TELCOM CO. CENTURYTEL OF THE GEM STATE - ID CENTURY TELEPHONE OF IDAHO MIDVALE TEL. EXCH. INC. POTLATCH TELEPHONE COMPANY INC. PROJECT MUTUAL TEL. COOP. ASSN. DIRECT COMMUNICATIONS ROCKLAND, INC. RURAL TELEPHONE COMPANY - ID TROY TELEPHONE COMPANY SILVER STAR TEL. CO. INCID GTE NORTHWEST INC IDAHO	7,623 7,937 0 3,946 18,590 1,331 3,908 17,575 1,355 931 3,441 1,554 343,494	7,210 715 4,739 18,056 2,002 4,590 20,312 2,819 1,204 3,901 1,863 411,989	8,184 7,630 18,079 5,109 17,611 4,345 8,365 24,325 6,832 1,295 4,247 14,074 478,266	8,324 7,258 20,327 4,734 17,482 4,125 8,043 23,377 6,638 1,644 4,172 22,887 505,415
472222 472223 472225 472226 472230 472231 472232 472233 472234 472295 472416 472423 474427	2 2 2 2 2 2 2 2 2 2 2 2 2 2 2 2 2 2 2	CUSTER TEL. COOPERATIVE INC. FILER MUTUAL TELEPHONE COMPANY - ID FREMONT TELCOM CO. CENTURYTEL OF THE GEM STATE - ID CENTURY TELEPHONE OF IDAHO MIDVALE TEL. EXCH. INC. POTLATCH TELEPHONE COMPANY INC. PROJECT MUTUAL TEL. COOP. ASSN. DIRECT COMMUNICATIONS ROCKLAND, INC. RURAL TELEPHONE COMPANY - ID TROY TELEPHONE COMPANY SILVER STAR TEL. CO. INCID GTE NORTHWEST INC IDAHO INLAND TELEPHONE COMPANY - ID CITIZENS TELECOMMUNICATIONS COMPANY OF IDAHO	7,623 7,937 0 3,946 18,590 1,331 3,908 17,575 1,355 931 3,441 1,554 343,494 1,541 34,256	7,210 715 4,739 18,056 2,002 4,590 20,312 2,819 1,204 3,901 1,863 411,989 1,712 47,771	8,184 7,630 18,079 5,109 17,611 4,345 8,365 24,325 6,832 1,295 4,247 14,074 478,266 1,547 45,569	8,324 7,258 20,327 4,734 17,482 4,125 8,043 23,377 6,638 1,644 4,172 22,887 505,415 1,046 62,045
472222 472223 472225 472226 472230 472231 472232 472233 472234 472295 472416 472423 474427 475103	2 2 2 2 2 2 2 2 2 2 2 2 2 2 2 2 2 2 2	CUSTER TEL. COOPERATIVE INC. FILER MUTUAL TELEPHONE COMPANY - ID FREMONT TELCOM CO. CENTURYTEL OF THE GEM STATE - ID CENTURY TELEPHONE OF IDAHO MIDVALE TEL. EXCH. INC. POTLATCH TELEPHONE COMPANY INC. PROJECT MUTUAL TEL. COOP. ASSN. DIRECT COMMUNICATIONS ROCKLAND, INC. RURAL TELEPHONE COMPANY - ID TROY TELEPHONE COMPANY SILVER STAR TEL. CO. INCID GTE NORTHWEST INC IDAHO INLAND TELEPHONE COMPANY - ID CITIZENS TELECOMMUNICATIONS COMPANY OF IDAHO MOUNTAIN BELL-IDAHO	7,623 7,937 0 3,946 18,590 1,331 3,908 17,575 1,355 931 3,441 1,554 343,494 1,541 34,256 1,656,554	7,210 715 4,739 18,056 2,002 4,590 20,312 2,819 1,204 3,901 1,863 411,989 1,712 47,771 1,759,908	8,184 7,630 18,079 5,109 17,611 4,345 8,365 24,325 6,832 1,295 4,247 14,074 478,266 1,547 45,569 1,806,657	8,324 7,258 20,327 4,734 17,482 4,125 8,043 23,377 6,638 1,644 4,172 22,887 505,415 1,046 62,045 1,935,753
472222 472223 472225 472226 472230 472231 472232 472233 472234 472295 472416 472423 474427 475103	2 2 2 2 2 2 2 2 2 2 2 2 2 2 2 2 2 2 2	CUSTER TEL. COOPERATIVE INC. FILER MUTUAL TELEPHONE COMPANY - ID FREMONT TELCOM CO. CENTURYTEL OF THE GEM STATE - ID CENTURY TELEPHONE OF IDAHO MIDVALE TEL. EXCH. INC. POTLATCH TELEPHONE COMPANY INC. PROJECT MUTUAL TEL. COOP. ASSN. DIRECT COMMUNICATIONS ROCKLAND, INC. RURAL TELEPHONE COMPANY - ID TROY TELEPHONE COMPANY SILVER STAR TEL. CO. INCID GTE NORTHWEST INC IDAHO INLAND TELEPHONE COMPANY - ID CITIZENS TELECOMMUNICATIONS COMPANY OF IDAHO MOUNTAIN BELL-IDAHO	7,623 7,937 0 3,946 18,590 1,331 3,908 17,575 1,355 931 3,441 1,554 343,494 1,541 34,256 1,656,554	7,210 715 4,739 18,056 2,002 4,590 20,312 2,819 1,204 3,901 1,863 411,989 1,712 47,771 1,759,908	8,184 7,630 18,079 5,109 17,611 4,345 8,365 24,325 6,832 1,295 4,247 14,074 478,266 1,547 45,569 1,806,657	8,324 7,258 20,327 4,734 17,482 4,125 8,043 23,377 6,638 1,644 4,172 22,887 505,415 1,046 62,045 1,935,753
472222 472223 472225 472226 472230 472231 472232 472233 472234 472234 472234 472423 474427 475103 475162	2 2 2 2 2 2 2 2 2 2 2 2 2 2 2 2 2 2 2	CUSTER TEL. COOPERATIVE INC. FILER MUTUAL TELEPHONE COMPANY - ID FREMONT TELCOM CO. CENTURYTEL OF THE GEM STATE - ID CENTURY TELEPHONE OF IDAHO MIDVALE TEL. EXCH. INC. POTLATCH TELEPHONE COMPANY INC. PROJECT MUTUAL TEL. COOP. ASSN. DIRECT COMMUNICATIONS ROCKLAND, INC. RURAL TELEPHONE COMPANY - ID TROY TELEPHONE COMPANY SILVER STAR TEL. CO. INCID GTE NORTHWEST INC IDAHO INLAND TELEPHONE COMPANY - ID CITIZENS TELECOMMUNICATIONS COMPANY OF IDAHO MOUNTAIN BELL-IDAHO PACIFIC NORTHWEST BELL-IDAHO	7,623 7,937 0 3,946 18,590 1,331 3,908 17,575 1,355 931 3,441 1,554 343,494 1,541 34,256 1,656,554 122,483	7,210 715 4,739 18,056 2,002 4,590 20,312 2,819 1,204 3,901 1,863 411,989 1,712 47,771 1,759,908 130,997	8,184 7,630 18,079 5,109 17,611 4,345 8,365 24,325 6,832 1,295 4,247 14,074 478,266 1,547 45,569 1,806,657 138,174	8,324 7,258 20,327 4,734 17,482 4,125 8,043 23,377 6,638 1,644 4,172 22,887 505,415 1,046 62,045 1,935,753 139,935
472222 472223 472225 472226 472230 472231 472232 472233 472234 472235 472416 472423 474427 475103 475162	2 2 2 2 2 2 2 2 2 2 2 2 2 2 2 2 1 1 1	CUSTER TEL. COOPERATIVE INC. FILER MUTUAL TELEPHONE COMPANY - ID FREMONT TELCOM CO. CENTURYTEL OF THE GEM STATE - ID CENTURY TELEPHONE OF IDAHO MIDVALE TEL. EXCH. INC. POTLATCH TELEPHONE COMPANY INC. PROJECT MUTUAL TEL. COOP. ASSN. DIRECT COMMUNICATIONS ROCKLAND, INC. RURAL TELEPHONE COMPANY - ID TROY TELEPHONE COMPANY SILVER STAR TEL. CO. INCID GTE NORTHWEST INC IDAHO INLAND TELEPHONE COMPANY - ID CITIZENS TELECOMMUNICATIONS COMPANY OF IDAHO MOUNTAIN BELL-IDAHO PACIFIC NORTHWEST BELL-IDAHO  ILLINOIS  ALHAMBRA-GRANTFORK TEL. CO.	7,623 7,937 0 3,946 18,590 1,331 3,908 17,575 1,355 931 3,441 1,554 343,494 1,541 34,256 1,656,554 122,483	7,210 715 4,739 18,056 2,002 4,590 20,312 2,819 1,204 3,901 1,863 411,989 1,712 47,771 1,759,908 130,997	8,184 7,630 18,079 5,109 17,611 4,345 8,365 24,325 6,832 1,295 4,247 14,074 478,266 1,547 45,569 1,806,657 138,174	8,324 7,258 20,327 4,734 17,482 4,125 8,043 23,377 6,638 1,644 4,172 22,887 505,415 1,046 62,045 1,935,753 139,935
472222 472223 472225 472226 472230 472231 472232 472233 472234 472295 472416 472423 474427 475103 475162	2 2 2 2 2 2 2 2 2 2 2 2 2 2 1 2 2 2 1 1 1 1 1 1	CUSTER TEL. COOPERATIVE INC. FILER MUTUAL TELEPHONE COMPANY - ID FREMONT TELCOM CO. CENTURYTEL OF THE GEM STATE - ID CENTURY TELEPHONE OF IDAHO MIDVALE TEL. EXCH. INC. POTLATCH TELEPHONE COMPANY INC. PROJECT MUTUAL TEL. COOP. ASSN. DIRECT COMMUNICATIONS ROCKLAND, INC. RURAL TELEPHONE COMPANY - ID TROY TELEPHONE COMPANY SILVER STAR TEL. CO. INCID GTE NORTHWEST INC IDAHO INLAND TELEPHONE COMPANY - ID CITIZENS TELECOMMUNICATIONS COMPANY OF IDAHO MOUNTAIN BELL-IDAHO PACIFIC NORTHWEST BELL-IDAHO  ILLINOIS  ALHAMBRA-GRANTFORK TEL. CO. CASS COUNTY TEL. CO.	7,623 7,937 0 3,946 18,590 1,331 3,908 17,575 1,355 931 3,441 1,554 343,494 1,541 34,256 1,656,554 122,483	7,210 715 4,739 18,056 2,002 4,590 20,312 2,819 1,204 3,901 1,863 411,989 1,712 47,771 1,759,908 130,997	8,184 7,630 18,079 5,109 17,611 4,345 8,365 24,325 6,832 1,295 4,247 14,074 478,266 1,547 45,569 1,806,657 138,174	8,324 7,258 20,327 4,734 17,482 4,125 8,043 23,377 6,638 1,644 4,172 22,887 505,415 1,046 62,045 1,935,753 139,935
472222 472223 472223 472226 472230 472231 472232 472233 472234 472295 472416 472423 474427 475103 475162 TOTAL  340978 340984 340985	2 2 2 2 2 2 2 2 2 2 2 2 2 2 2 1 2 2 2 2	CUSTER TEL. COOPERATIVE INC. FILER MUTUAL TELEPHONE COMPANY - ID FREMONT TELCOM CO. CENTURYTEL OF THE GEM STATE - ID CENTURY TELEPHONE OF IDAHO MIDVALE TEL. EXCH. INC. POTLATCH TELEPHONE COMPANY INC. PROJECT MUTUAL TEL. COOP. ASSN. DIRECT COMMUNICATIONS ROCKLAND, INC. RURAL TELEPHONE COMPANY - ID TROY TELEPHONE COMPANY SILVER STAR TEL. CO. INCID GTE NORTHWEST INC IDAHO INLAND TELEPHONE COMPANY - ID CITIZENS TELECOMMUNICATIONS COMPANY OF IDAHO MOUNTAIN BELL-IDAHO PACIFIC NORTHWEST BELL-IDAHO  ILLINOIS ALHAMBRA-GRANTFORK TEL. CO. CASS COUNTY TEL. CO. CENTRAL TEL. CO. OF IL	7,623 7,937 0 3,946 18,590 1,331 3,908 17,575 1,355 931 3,441 1,554 343,494 1,541 34,256 1,656,554 122,483	7,210 715 4,739 18,056 2,002 4,590 20,312 2,819 1,204 3,901 1,863 411,989 1,712 47,771 1,759,908 130,997	8,184 7,630 18,079 5,109 17,611 4,345 8,365 24,325 6,832 1,295 4,247 14,074 478,266 1,547 45,569 1,806,657 138,174	8,324 7,258 20,327 4,734 17,482 4,125 8,043 23,377 6,638 1,644 4,172 22,887 505,415 1,046 62,045 1,935,753 139,935
472222 472223 472225 472226 472230 472231 472232 472233 472234 472295 472416 472423 474427 475103 475162	2 2 2 2 2 2 2 2 2 2 2 2 2 2 1 2 2 2 1 1 1 1 1 1	CUSTER TEL. COOPERATIVE INC. FILER MUTUAL TELEPHONE COMPANY - ID FREMONT TELCOM CO. CENTURYTEL OF THE GEM STATE - ID CENTURY TELEPHONE OF IDAHO MIDVALE TEL. EXCH. INC. POTLATCH TELEPHONE COMPANY INC. PROJECT MUTUAL TEL. COOP. ASSN. DIRECT COMMUNICATIONS ROCKLAND, INC. RURAL TELEPHONE COMPANY - ID TROY TELEPHONE COMPANY SILVER STAR TEL. CO. INCID GTE NORTHWEST INC IDAHO INLAND TELEPHONE COMPANY - ID CITIZENS TELECOMMUNICATIONS COMPANY OF IDAHO MOUNTAIN BELL-IDAHO PACIFIC NORTHWEST BELL-IDAHO  ILLINOIS  ALHAMBRA-GRANTFORK TEL. CO. CASS COUNTY TEL. CO.	7,623 7,937 0 3,946 18,590 1,331 3,908 17,575 1,355 931 3,441 1,554 343,494 1,541 34,256 1,656,554 122,483	7,210 715 4,739 18,056 2,002 4,590 20,312 2,819 1,204 3,901 1,863 411,989 1,712 47,771 1,759,908 130,997	8,184 7,630 18,079 5,109 17,611 4,345 8,365 24,325 6,832 1,295 4,247 14,074 478,266 1,547 45,569 1,806,657 138,174	8,324 7,258 20,327 4,734 17,482 4,125 8,043 23,377 6,638 1,644 4,172 22,887 505,415 1,046 62,045 1,935,753 139,935
472222 472223 472223 472226 472230 472231 472232 472233 472234 472235 472416 472423 474427 475103 475162 TOTAL  340978 340984 340985 341003 341004 341009	2 2 2 2 2 2 2 2 2 2 2 2 1 1 2 2 2 2 2 2	CUSTER TEL. COOPERATIVE INC. FILER MUTUAL TELEPHONE COMPANY - ID FREMONT TELCOM CO. CENTURYTEL OF THE GEM STATE - ID CENTURY TELEPHONE OF IDAHO MIDVALE TEL. EXCH. INC. POTLATCH TELEPHONE COMPANY INC. PROJECT MUTUAL TEL. COOP. ASSN. DIRECT COMMUNICATIONS ROCKLAND, INC. RURAL TELEPHONE COMPANY - ID TROY TELEPHONE COMPANY - ID TROY TELEPHONE COMPANY - ID GTE NORTHWEST INC IDAHO INLAND TELEPHONE COMPANY - ID CITIZENS TELECOMMUNICATIONS COMPANY OF IDAHO MOUNTAIN BELL-IDAHO PACIFIC NORTHWEST BELL-IDAHO  ILLINOIS  ALHAMBRA-GRANTFORK TEL. CO. CASS COUNTY TEL. CO. CENTRAL TEL. CO. OF IL EGYPTIAN TEL. COOP. ASSN. EL PASO TEL. CO. C-R TEL. CO.	7,623 7,937 0 3,946 18,590 1,331 3,908 17,575 1,355 931 3,441 1,554 343,494 1,541 34,256 1,656,554 122,483 19,113,134 2,349 6,025 592,501 7,537 4,924 2,233	7,210 715 4,739 18,056 2,002 4,590 20,312 2,819 1,204 3,901 1,863 411,989 1,712 47,771 1,759,908 130,997 20,851,405 2,819 7,239 522,519 7,965 5,520 2,442	8,184 7,630 18,079 5,109 17,611 4,345 8,365 24,325 6,832 1,295 4,247 14,074 478,266 1,547 45,569 1,806,657 138,174  22,686,035 3,346 7,875 122,060 7,403 7,168 2,442	8,324 7,258 20,327 4,734 17,482 4,125 8,043 23,377 6,638 1,644 4,172 22,887 505,415 1,046 62,045 1,935,753 139,935 24,172,607 3,540 8,405 0 7,403 7,981 2,442
472222 472223 472223 472225 472226 472230 472231 472232 472233 472234 472295 472416 472423 474427 475103 475162 TOTAL  340978 340984 340985 341003 341004 341009 341011	2 2 2 2 2 2 2 2 2 2 2 2 1 2 2 2 2 2 2 2	CUSTER TEL. COOPERATIVE INC. FILER MUTUAL TELEPHONE COMPANY - ID FREMONT TELCOM CO. CENTURYTEL OF THE GEM STATE - ID CENTURY TELEPHONE OF IDAHO MIDVALE TEL. EXCH. INC. POTLATCH TELEPHONE COMPANY INC. PROJECT MUTUAL TEL. COOP. ASSN. DIRECT COMMUNICATIONS ROCKLAND, INC. RURAL TELEPHONE COMPANY - ID TROY TELEPHONE COMPANY SILVER STAR TEL. CO. INCID GTE NORTHWEST INC IDAHO INLAND TELEPHONE COMPANY - ID CITIZENS TELECOMMUNICATIONS COMPANY OF IDAHO MOUNTAIN BELL-IDAHO PACIFIC NORTHWEST BELL-IDAHO  ILLINOIS  ALHAMBRA-GRANTFORK TEL. CO. CASS COUNTY TEL. CO. CENTRAL TEL. CO. OF IL EGYPTIAN TEL. COOP. ASSN. EL PASO TEL. CO. C-R TEL. CO. FRONTIER COMM. OF LAKESIDE, INC.	7,623 7,937 0 3,946 18,590 1,331 3,908 17,575 1,355 931 3,441 1,554 343,494 1,541 34,256 1,656,554 122,483 19,113,134 2,349 6,025 592,501 7,537 4,924 2,233 2,471	7,210 715 4,739 18,056 2,002 4,590 20,312 2,819 1,204 3,901 1,863 411,989 1,712 47,771 1,759,908 130,997 20,851,405 2,819 7,239 522,519 7,965 5,520 2,442 2,668	8,184 7,630 18,079 5,109 17,611 4,345 8,365 24,325 6,832 1,295 4,247 14,074 478,266 1,547 45,569 1,806,657 138,174  22,686,035 3,346 7,875 122,060 7,403 7,168 2,442 2,461	8,324 7,258 20,327 4,734 17,482 4,125 8,043 23,377 6,638 1,644 4,172 22,887 505,415 1,046 62,045 1,935,753 139,935 24,172,607 3,540 8,405 0 7,403 7,981 2,442 2,051
472222 472223 472223 472226 472230 472231 472232 472233 472233 472295 472416 472423 474427 475103 475162 TOTAL  340978 340984 340985 341003 341004 341009 3441011 341012	2 2 2 2 2 2 2 2 2 2 2 1 2 2 2 2 2 2 2 2	CUSTER TEL. COOPERATIVE INC. FILER MUTUAL TELEPHONE COMPANY - ID FREMONT TELCOM CO. CENTURYTEL OF THE GEM STATE - ID CENTURY TELEPHONE OF IDAHO MIDVALE TEL. EXCH. INC. POTLATCH TELEPHONE COMPANY INC. POTLATCH TELEPHONE COMPANY INC. PROJECT MUTUAL TEL. COOP. ASSN. DIRECT COMMUNICATIONS ROCKLAND, INC. RURAL TELEPHONE COMPANY - ID TROY TELEPHONE COMPANY - ID GTE NORTHWEST INC IDAHO INLAND TELEPHONE COMPANY - ID CITIZENS TELECOMMUNICATIONS COMPANY OF IDAHO MOUNTAIN BELL-IDAHO PACIFIC NORTHWEST BELL-IDAHO  ILLINOIS ALHAMBRA-GRANTFORK TEL. CO. CASS COUNTY TEL. CO. CENTRAL TEL. CO. OF IL EGYPTIAN TEL. COOP. ASSN. EL PASO TEL. CO. FRONTIER COMM. OF LAKESIDE, INC. FLAT ROCK MUTUAL TELEPHONE COMPANY	7,623 7,937 0 3,946 18,590 1,331 3,908 17,575 1,355 931 3,441 1,554 343,494 1,541 34,256 1,656,554 122,483 19,113,134 2,349 6,025 592,501 7,537 4,924 2,233 2,471 1,152	7,210 715 4,739 18,056 2,002 4,590 20,312 2,819 1,204 3,901 1,863 411,989 1,712 47,771 1,759,908 130,997 20,851,405 2,819 7,239 522,519 7,965 5,520 2,442 2,668 1,304	8,184 7,630 18,079 5,109 17,611 4,345 8,365 24,325 6,832 1,295 4,247 14,074 478,266 1,547 45,569 1,806,657 138,174  22,686,035 3,346 7,875 122,060 7,403 7,168 2,442 2,461 1,549	8,324 7,258 20,327 4,734 17,482 4,125 8,043 23,377 6,638 1,644 4,172 22,887 505,415 1,046 62,045 1,935,753 139,935 24,172,607 3,540 8,405 0 7,403 7,981 2,442 2,051 1,738
472222 472223 472225 472226 472230 472231 472232 472233 472234 472295 472416 472423 474427 475103 475162 TOTAL  340978 340984 340985 341003 341004 341009 341011 341012 341015	2 2 2 2 2 2 2 2 2 2 2 1 1 1 1	CUSTER TEL. COOPERATIVE INC. FILER MUTUAL TELEPHONE COMPANY - ID FREMONT TELCOM CO. CENTURYTEL OF THE GEM STATE - ID CENTURY TELEPHONE OF IDAHO MIDVALE TEL. EXCH. INC. POTLATCH TELEPHONE COMPANY INC. POTLATCH TELEPHONE COMPANY INC. PROJECT MUTUAL TEL. COOP. ASSN. DIRECT COMMUNICATIONS ROCKLAND, INC. RURAL TELEPHONE COMPANY - ID TROY TELEPHONE COMPANY SILVER STAR TEL. CO. INCID GTE NORTHWEST INC IDAHO INLAND TELEPHONE COMPANY - ID CITIZENS TELECOMMUNICATIONS COMPANY OF IDAHO MOUNTAIN BELL-IDAHO PACIFIC NORTHWEST BELL-IDAHO  ILLINOIS ALHAMBRA-GRANTFORK TEL. CO. CASS COUNTY TEL. CO. CENTRAL TEL. CO. OF IL EGYPTIAN TEL. COOP. ASSN. EL PASO TEL. CO. C-R TEL. CO. FRONTIER COMM. OF LAKESIDE, INC. FILAT ROCK MUTUAL TELEPHONE COMPANY GTE NORTH INC ILLINOIS	7,623 7,937 0 3,946 18,590 1,331 3,908 17,575 1,355 931 3,441 1,554 343,494 1,541 34,256 1,656,554 122,483 19,113,134 2,349 6,025 592,501 7,537 4,924 2,233 2,471 1,152 1,091,052	7,210 715 4,739 18,056 2,002 4,590 20,312 2,819 1,204 3,901 1,863 411,989 1,712 47,771 1,759,908 130,997 20,851,405 2,819 7,239 522,519 7,965 5,520 2,442 2,668 1,304 1,255,309	8,184 7,630 18,079 5,109 17,611 4,345 8,365 24,325 6,832 1,295 4,247 14,074 478,266 1,547 45,569 1,806,657 138,174  22,686,035  3,346 7,875 122,060 7,403 7,168 2,442 2,461 1,549 1,315,644	8,324 7,258 20,327 4,734 17,482 4,125 8,043 23,377 6,638 1,644 4,172 22,887 505,415 1,046 62,045 1,935,753 139,935 24,172,607 3,540 8,405 0 7,403 7,981 2,442 2,051 1,738 1,364,446
472222 472223 472223 472226 472230 472231 472232 472233 472233 472295 472416 472423 474427 475103 475162 TOTAL  340978 340984 340985 341003 341004 341009 3441011 341012	2 2 2 2 2 2 2 2 2 2 2 1 2 2 2 2 2 2 2 2	CUSTER TEL. COOPERATIVE INC. FILER MUTUAL TELEPHONE COMPANY - ID FREMONT TELCOM CO. CENTURYTEL OF THE GEM STATE - ID CENTURY TELEPHONE OF IDAHO MIDVALE TEL. EXCH. INC. POTLATCH TELEPHONE COMPANY INC. POTLATCH TELEPHONE COMPANY INC. PROJECT MUTUAL TEL. COOP. ASSN. DIRECT COMMUNICATIONS ROCKLAND, INC. RURAL TELEPHONE COMPANY - ID TROY TELEPHONE COMPANY - ID GTE NORTHWEST INC IDAHO INLAND TELEPHONE COMPANY - ID CITIZENS TELECOMMUNICATIONS COMPANY OF IDAHO MOUNTAIN BELL-IDAHO PACIFIC NORTHWEST BELL-IDAHO  ILLINOIS ALHAMBRA-GRANTFORK TEL. CO. CASS COUNTY TEL. CO. CENTRAL TEL. CO. OF IL EGYPTIAN TEL. COOP. ASSN. EL PASO TEL. CO. FRONTIER COMM. OF LAKESIDE, INC. FLAT ROCK MUTUAL TELEPHONE COMPANY	7,623 7,937 0 3,946 18,590 1,331 3,908 17,575 1,355 931 3,441 1,554 343,494 1,541 34,256 1,656,554 122,483 19,113,134 2,349 6,025 592,501 7,537 4,924 2,233 2,471 1,152	7,210 715 4,739 18,056 2,002 4,590 20,312 2,819 1,204 3,901 1,863 411,989 1,712 47,771 1,759,908 130,997 20,851,405 2,819 7,239 522,519 7,965 5,520 2,442 2,668 1,304	8,184 7,630 18,079 5,109 17,611 4,345 8,365 24,325 6,832 1,295 4,247 14,074 478,266 1,547 45,569 1,806,657 138,174  22,686,035 3,346 7,875 122,060 7,403 7,168 2,442 2,461 1,549	8,324 7,258 20,327 4,734 17,482 4,125 8,043 23,377 6,638 1,644 4,172 22,887 505,415 1,046 62,045 1,935,753 139,935 24,172,607 3,540 8,405 0 7,403 7,981 2,442 2,051 1,738

		BY STUDY AREA (IN THOUSANDS)				
SACODE	TYPE	NAME	1995	1996	1997	1998
341025	2	SHAWNEE TEL. CO.	9,165	9,727	12,931	20,569
341026	2	HARRISONVILLE TEL. CO.	0,103	59,180	68,405	74,271
341020	2		2,228		3,243	
341032		HOME TEL. COST. JACOB		2,672		3,478
	1	CONTEL OF IL, INC. DBA GTE IL	363,066	365,286	366,677	363,412
341037	2	ILLINOIS CONS. TEL. CO.	235,411	251,093	251,093	251,093
341038	2	FRONTIER COMM. OF ILLINOIS, INC.	9,763	12,393	13,823	14,157
341043	2	LA HARPE TEL. CO.	2,445	2,730	2,928	3,139
341045	2	LEAF RIVER TEL. CO.	1,871	2,063	2,224	2,314
341048	2	MCNABB TEL. CO.	960	1,260	1,337	1,450
341049	2	MADISON TEL. CO.	3,542	3,630	3,942	5,520
341055	2	FRONTIER COMMMIDLAND, INC.	15,928	18,103	26,039	18,612
341057	2	GALLATIN RIVER COMMUNICATIONS L.L.C.	0	0	0	0
341058	2	MONTROSE MUTUAL TEL. CO.	2,802	3,180	3,180	3,180
341060	2	MOULTRIE INDEPENDENT TEL. CO.	1,369	1,698	2,559	3,728
341061	2	FRONTIER COMM. OF MT. PULASKI, INC.	27,957	15,881	4,579	4,357
341065	2	ODIN TEL. EXCHANGE, INC.	2,580	2,680	3,352	3,119
341066	2	ONEIDA TEL. EXCHANGE	1,211	1,453	1,453	1,536
341067	2	FRONTIER COMM. OF ORION, INC.	5,021	5,678	5,846	6,074
341073	2	FRONTIER COMMPRAIRIE, INC.	2,114	2,396	2,769	2,999
341079	2	FRONTIER COMMSCHUYLER, INC.	10,189	10,902	12,286	12,209
341088	2	WABASH TEL. COOP., INC.	8,359	10,586	10,586	10,586
341091	2	WOODHULL COMMUNITY TEL. CO.	1,888	2,002	2,288	2,288
341093	2	YATES CITY TEL. CO.	0	1,228	1,375	1,374
343035	2	GTE SOUTH INC ILLINOIS	85,822	82,779	89,248	158
	1					21,957,491
345070	1	ILLINOIS BELL TEL CO	16,603,999	18,168,840	20,316,906	41,937,491
TOTAL		INIDI A NI A	0.017.024	0 5 4 2 0 6 4	0 171 740	0.662.660
TOTAL		INDIANA	8,017,824	8,543,064	9,171,540	9,662,660
320742	2	BLOOMINGDALE HOME TEL. CO. INC.	1,348	1,419	1,255	1,447
320747	2	CENTRAL INDIANA TEL. CO., INC.	6,554	6,784	7,213	7,959
320753	2	CLAY CTY RURAL TEL. COOP. INC.	26,691	31,273	34,923	50,100
320759	2	DAVIESS-MARTIN CTY RURAL TEL CORP	4,330	4,139	4,325	4,380
320772	1	GTE NORTH INC INDIANA	1,638,372	1,729,516	1,808,754	1,884,807
320776	2	COMM. CORP. OF INDIANA	27,302	30,765	36,585	45,187
320779	2	CONTEL OF INDIANA, INC.	431,685	422,466	383,904	404
320788	2		1,390	1,309	1,366	1,510
		MERCHANTS & FARMERS TEL. CO.				
320797	2	NEW PARIS TEL., INC.	5,971	6,132	6,309	6,479
320800	2	NORTHWESTERN INDIANA TEL. CO. INC.	38,219	42,696	46,460	40,058
320801	2	CENTURY TELEPHONE OF ODON, INC.	3,267	3,272	3,449	3,327
		CENTERT TEEENTONE OF OBOTI, INC.		3,272	- , -	,
320819	2	SOUTHEASTERN IND. RURAL TEL. COOP INC.	13,435	14,032	14,886	15,189
320819 320828	2	SOUTHEASTERN IND. RURAL TEL. COOP INC. FRONTIER COMM. OF THORNTOWN, INC.	13,435 5,445	14,032 5,771	14,886 5,927	15,189 6,087
320819 320828 320832	2 2 1	SOUTHEASTERN IND. RURAL TEL. COOP INC. FRONTIER COMM. OF THORNTOWN, INC. UNITED TEL. CO. OF INDIANA, INC.	13,435 5,445 475,856	14,032 5,771 485,176	14,886 5,927 521,903	15,189 6,087 873,378
320819 320828 320832 323034	2 2 1 1	SOUTHEASTERN IND. RURAL TEL. COOP INC. FRONTIER COMM. OF THORNTOWN, INC. UNITED TEL. CO. OF INDIANA, INC. CONTEL OF SOUTH, INC. DBA GTE SYSTEMS OF IN	13,435 5,445 475,856 12,895	14,032 5,771 485,176 13,259	14,886 5,927 521,903 15,083	15,189 6,087 873,378 15,543
320819 320828 320832	2 2 1	SOUTHEASTERN IND. RURAL TEL. COOP INC. FRONTIER COMM. OF THORNTOWN, INC. UNITED TEL. CO. OF INDIANA, INC.	13,435 5,445 475,856	14,032 5,771 485,176	14,886 5,927 521,903	15,189 6,087 873,378
320819 320828 320832 323034 325080	2 2 1 1	SOUTHEASTERN IND. RURAL TEL. COOP INC. FRONTIER COMM. OF THORNTOWN, INC. UNITED TEL. CO. OF INDIANA, INC. CONTEL OF SOUTH, INC. DBA GTE SYSTEMS OF IN INDIANA BELL TEL CO	13,435 5,445 475,856 12,895 5,325,064	14,032 5,771 485,176 13,259 5,745,054	14,886 5,927 521,903 15,083 6,279,197	15,189 6,087 873,378 15,543 6,706,804
320819 320828 320832 323034 325080	2 2 1 1 1	SOUTHEASTERN IND. RURAL TEL. COOP INC. FRONTIER COMM. OF THORNTOWN, INC. UNITED TEL. CO. OF INDIANA, INC. CONTEL OF SOUTH, INC. DBA GTE SYSTEMS OF IN INDIANA BELL TEL CO  IOWA	13,435 5,445 475,856 12,895 5,325,064 4,008,375	14,032 5,771 485,176 13,259 5,745,054 4,337,153	14,886 5,927 521,903 15,083 6,279,197 4,556,151	15,189 6,087 873,378 15,543 6,706,804 4,596,532
320819 320828 320832 323034 325080 TOTAL 351105	2 2 1 1 1 2	SOUTHEASTERN IND. RURAL TEL. COOP INC. FRONTIER COMM. OF THORNTOWN, INC. UNITED TEL. CO. OF INDIANA, INC. CONTEL OF SOUTH, INC. DBA GTE SYSTEMS OF IN INDIANA BELL TEL CO  IOWA  AYRSHIRE FMRS. MUT. TEL. CO.	13,435 5,445 475,856 12,895 5,325,064 4,008,375 548	14,032 5,771 485,176 13,259 5,745,054 4,337,153 648	14,886 5,927 521,903 15,083 6,279,197 4,556,151 757	15,189 6,087 873,378 15,543 6,706,804 4,596,532 794
320819 320828 320832 323034 325080 TOTAL 351105 351106	2 2 1 1 1 2 2	SOUTHEASTERN IND. RURAL TEL. COOP INC. FRONTIER COMM. OF THORNTOWN, INC. UNITED TEL. CO. OF INDIANA, INC. CONTEL OF SOUTH, INC. DBA GTE SYSTEMS OF IN INDIANA BELL TEL CO  IOWA  AYRSHIRE FMRS. MUT. TEL. CO. ALPINE COMMUNICATIONS, L.C.	13,435 5,445 475,856 12,895 5,325,064 4,008,375 548 0	14,032 5,771 485,176 13,259 5,745,054 4,337,153 648 0	14,886 5,927 521,903 15,083 6,279,197 4,556,151 757 13,499	15,189 6,087 873,378 15,543 6,706,804 4,596,532 794 14,858
320819 320828 320832 323034 325080 TOTAL 351105 351106 351110	2 2 1 1 1 2 2 2	SOUTHEASTERN IND. RURAL TEL. COOP INC. FRONTIER COMM. OF THORNTOWN, INC. UNITED TEL. CO. OF INDIANA, INC. CONTEL OF SOUTH, INC. DBA GTE SYSTEMS OF IN INDIANA BELL TEL CO  IOWA  AYRSHIRE FMRS. MUT. TEL. CO. ALPINE COMMUNICATIONS, L.C. BERNARD TEL. CO., INC.	13,435 5,445 475,856 12,895 5,325,064 4,008,375 548 0 13,567	14,032 5,771 485,176 13,259 5,745,054 4,337,153 648 0 16,630	14,886 5,927 521,903 15,083 6,279,197 4,556,151 757 13,499 2,441	15,189 6,087 873,378 15,543 6,706,804 4,596,532 794 14,858 3,965
320819 320828 320832 323034 325080 TOTAL 351105 351106 351110 351127	2 2 1 1 1 2 2 2 2	SOUTHEASTERN IND. RURAL TEL. COOP INC. FRONTIER COMM. OF THORNTOWN, INC. UNITED TEL. CO. OF INDIANA, INC. CONTEL OF SOUTH, INC. DBA GTE SYSTEMS OF IN INDIANA BELL TEL CO  IOWA  AYRSHIRE FMRS. MUT. TEL. CO. ALPINE COMMUNICATIONS, L.C. BERNARD TEL. CO., INC. CENTRAL TELEPHONE COMPANY - IOWA	13,435 5,445 475,856 12,895 5,325,064 4,008,375 548 0 13,567 140,719	14,032 5,771 485,176 13,259 5,745,054 4,337,153 648 0 16,630 157,829	14,886 5,927 521,903 15,083 6,279,197 4,556,151 757 13,499 2,441 164,961	15,189 6,087 873,378 15,543 6,706,804 4,596,532 794 14,858 3,965 167,743
320819 320828 320832 323034 325080 TOTAL 351105 351106 351110	2 2 1 1 1 2 2 2	SOUTHEASTERN IND. RURAL TEL. COOP INC. FRONTIER COMM. OF THORNTOWN, INC. UNITED TEL. CO. OF INDIANA, INC. CONTEL OF SOUTH, INC. DBA GTE SYSTEMS OF IN INDIANA BELL TEL CO  IOWA  AYRSHIRE FMRS. MUT. TEL. CO. ALPINE COMMUNICATIONS, L.C. BERNARD TEL. CO., INC.	13,435 5,445 475,856 12,895 5,325,064 4,008,375 548 0 13,567	14,032 5,771 485,176 13,259 5,745,054 4,337,153 648 0 16,630	14,886 5,927 521,903 15,083 6,279,197 4,556,151 757 13,499 2,441	15,189 6,087 873,378 15,543 6,706,804 4,596,532 794 14,858 3,965
320819 320828 320832 323034 325080 TOTAL 351105 351106 351110 351127	2 2 1 1 1 2 2 2 2	SOUTHEASTERN IND. RURAL TEL. COOP INC. FRONTIER COMM. OF THORNTOWN, INC. UNITED TEL. CO. OF INDIANA, INC. CONTEL OF SOUTH, INC. DBA GTE SYSTEMS OF IN INDIANA BELL TEL CO  IOWA  AYRSHIRE FMRS. MUT. TEL. CO. ALPINE COMMUNICATIONS, L.C. BERNARD TEL. CO., INC. CENTRAL TELEPHONE COMPANY - IOWA	13,435 5,445 475,856 12,895 5,325,064 4,008,375 548 0 13,567 140,719	14,032 5,771 485,176 13,259 5,745,054 4,337,153 648 0 16,630 157,829	14,886 5,927 521,903 15,083 6,279,197 4,556,151 757 13,499 2,441 164,961	15,189 6,087 873,378 15,543 6,706,804 4,596,532 794 14,858 3,965 167,743
320819 320828 320832 323034 325080 TOTAL 351105 351106 351110 351127 351186	2 2 1 1 1 1 2 2 2 2 2 1	SOUTHEASTERN IND. RURAL TEL. COOP INC. FRONTIER COMM. OF THORNTOWN, INC. UNITED TEL. CO. OF INDIANA, INC. CONTEL OF SOUTH, INC. DBA GTE SYSTEMS OF IN INDIANA BELL TEL CO  IOWA  AYRSHIRE FMRS. MUT. TEL. CO. ALPINE COMMUNICATIONS, L.C. BERNARD TEL. CO., INC. CENTRAL TELEPHONE COMPANY - IOWA GTE NORTH INC IOWA	13,435 5,445 475,856 12,895 5,325,064 4,008,375 548 0 13,567 140,719 208,234	14,032 5,771 485,176 13,259 5,745,054 4,337,153 648 0 16,630 157,829 221,963	14,886 5,927 521,903 15,083 6,279,197 4,556,151 757 13,499 2,441 164,961 241,223	15,189 6,087 873,378 15,543 6,706,804 4,596,532 794 14,858 3,965 167,743 254,370
320819 320828 320832 323034 325080 TOTAL 351105 351106 351110 351127 351186 351207	2 2 1 1 1 2 2 2 2 2 1 1	SOUTHEASTERN IND. RURAL TEL. COOP INC. FRONTIER COMM. OF THORNTOWN, INC. UNITED TEL. CO. OF INDIANA, INC. CONTEL OF SOUTH, INC. DBA GTE SYSTEMS OF IN INDIANA BELL TEL CO  IOWA  AYRSHIRE FMRS. MUT. TEL. CO. ALPINE COMMUNICATIONS, L.C. BERNARD TEL. CO., INC. CENTRAL TELEPHONE COMPANY - IOWA GTE NORTH INC IOWA CONTEL OF IA, INC., DBA GTE IA	13,435 5,445 475,856 12,895 5,325,064 4,008,375 548 0 13,567 140,719 208,234 162,766	14,032 5,771 485,176 13,259 5,745,054 4,337,153 648 0 16,630 157,829 221,963 173,169	14,886 5,927 521,903 15,083 6,279,197 4,556,151 757 13,499 2,441 164,961 241,223 187,595	15,189 6,087 873,378 15,543 6,706,804 4,596,532 794 14,858 3,965 167,743 254,370 194,735
320819 320828 320832 323034 325080 TOTAL 351105 351106 351110 351127 351186 351207 351229	2 2 1 1 1 1 2 2 2 2 2 2 1 1 1 2	SOUTHEASTERN IND. RURAL TEL. COOP INC. FRONTIER COMM. OF THORNTOWN, INC. UNITED TEL. CO. OF INDIANA, INC. CONTEL OF SOUTH, INC. DBA GTE SYSTEMS OF IN INDIANA BELL TEL CO  IOWA  AYRSHIRE FMRS. MUT. TEL. CO. ALPINE COMMUNICATIONS, L.C. BERNARD TEL. CO., INC. CENTRAL TELEPHONE COMPANY - IOWA GTE NORTH INC IOWA CONTEL OF IA, INC., DBA GTE IA LOST NATION - ELWOOD TEL. CO.	13,435 5,445 475,856 12,895 5,325,064 4,008,375 548 0 13,567 140,719 208,234 162,766 9,179	14,032 5,771 485,176 13,259 5,745,054 4,337,153 648 0 16,630 157,829 221,963 173,169 11,999	14,886 5,927 521,903 15,083 6,279,197 4,556,151 757 13,499 2,441 164,961 241,223 187,595 8,632	15,189 6,087 873,378 15,543 6,706,804 4,596,532 794 14,858 3,965 167,743 254,370 194,735 7,057
320819 320828 320832 323034 325080 TOTAL 351105 351106 351110 351127 351186 351207 351229 351316	2 2 1 1 1 1 2 2 2 2 2 2 1 1 1 2 2 2 2 2	SOUTHEASTERN IND. RURAL TEL. COOP INC. FRONTIER COMM. OF THORNTOWN, INC. UNITED TEL. CO. OF INDIANA, INC. CONTEL OF SOUTH, INC. DBA GTE SYSTEMS OF IN INDIANA BELL TEL CO  IOWA  AYRSHIRE FMRS. MUT. TEL. CO. ALPINE COMMUNICATIONS, L.C. BERNARD TEL. CO., INC. CENTRAL TELEPHONE COMPANY - IOWA GTE NORTH INC IOWA CONTEL OF IA, INC., DBA GTE IA LOST NATION - ELWOOD TEL. CO. UNITED FARMERS TEL. CO.	13,435 5,445 475,856 12,895 5,325,064 4,008,375 548 0 13,567 140,719 208,234 162,766 9,179 7,162	14,032 5,771 485,176 13,259 5,745,054 4,337,153 648 0 16,630 157,829 221,963 173,169 11,999 7,741	14,886 5,927 521,903 15,083 6,279,197 4,556,151 757 13,499 2,441 164,961 241,223 187,595 8,632 8,799	15,189 6,087 873,378 15,543 6,706,804 4,596,532 794 14,858 3,965 167,743 254,370 194,735 7,057 8,443
320819 320828 320832 323034 325080 TOTAL 351105 351110 351127 351186 351207 351229 351316 351327 351341	2 2 1 1 1 1 2 2 2 2 2 1 1 1 2 2 2 2 2 2	SOUTHEASTERN IND. RURAL TEL. COOP INC. FRONTIER COMM. OF THORNTOWN, INC. UNITED TEL. CO. OF INDIANA, INC. CONTEL OF SOUTH, INC. DBA GTE SYSTEMS OF IN INDIANA BELL TEL CO  IOWA  AYRSHIRE FMRS. MUT. TEL. CO. ALPINE COMMUNICATIONS, L.C. BERNARD TEL. CO., INC. CENTRAL TELEPHONE COMPANY - IOWA GTE NORTH INC IOWA CONTEL OF IA, INC., DBA GTE IA LOST NATION - ELWOOD TEL. CO. UNITED FARMERS TEL. CO. WEBB-DICKENS TEL. CORP. FRONTIER COMMSCHUYLER, INC.	13,435 5,445 475,856 12,895 5,325,064 4,008,375 548 0 13,567 140,719 208,234 162,766 9,179 7,162 1,057 2,135	14,032 5,771 485,176 13,259 5,745,054 4,337,153 648 0 16,630 157,829 221,963 173,169 11,999 7,741 1,132 1,939	14,886 5,927 521,903 15,083 6,279,197 4,556,151 757 13,499 2,441 164,961 241,223 187,595 8,632 8,799 1,267 1,845	15,189 6,087 873,378 15,543 6,706,804 4,596,532 794 14,858 3,965 167,743 254,370 194,735 7,057 8,443 1,502 1,940
320819 320828 320832 323034 325080 TOTAL 351105 351106 351127 351127 351129 351316 351327 351324 351327	2 2 1 1 1 2 2 2 2 2 1 1 1 2 2 2 2 2 2 2	SOUTHEASTERN IND. RURAL TEL. COOP INC. FRONTIER COMM. OF THORNTOWN, INC. UNITED TEL. CO. OF INDIANA, INC. CONTEL OF SOUTH, INC. DBA GTE SYSTEMS OF IN INDIANA BELL TEL CO  IOWA  AYRSHIRE FMRS. MUT. TEL. CO. ALPINE COMMUNICATIONS, L.C. BERNARD TEL. CO., INC. CENTRAL TELEPHONE COMPANY - IOWA GTE NORTH INC IOWA CONTEL OF IA, INC., DBA GTE IA LOST NATION - ELWOOD TEL. CO. UNITED FARMERS TEL. CO. WEBB-DICKENS TEL. CORP. FRONTIER COMMSCHUYLER, INC. ACE TEL. ASSNIA	13,435 5,445 475,856 12,895 5,325,064 4,008,375 548 0 13,567 140,719 208,234 162,766 9,179 7,162 1,057 2,135 13,010	14,032 5,771 485,176 13,259 5,745,054 4,337,153 648 0 16,630 157,829 221,963 173,169 11,999 7,741 1,132 1,939 14,042	14,886 5,927 521,903 15,083 6,279,197 4,556,151 757 13,499 2,441 164,961 241,223 187,595 8,632 8,799 1,267 1,845 12,939	15,189 6,087 873,378 15,543 6,706,804 4,596,532 794 14,858 3,965 167,743 254,370 194,735 7,057 8,443 1,502 1,940 13,391
320819 320828 320832 323034 325080 TOTAL 351105 351106 351127 351186 351207 351229 351316 351327 351341 351346 351790	2 2 1 1 1 2 2 2 2 1 1 1 2 2 2 2 2 2 2 2	SOUTHEASTERN IND. RURAL TEL. COOP INC. FRONTIER COMM. OF THORNTOWN, INC. UNITED TEL. CO. OF INDIANA, INC. CONTEL OF SOUTH, INC. DBA GTE SYSTEMS OF IN INDIANA BELL TEL CO  IOWA  AYRSHIRE FMRS. MUT. TEL. CO. ALPINE COMMUNICATIONS, L.C. BERNARD TEL. CO., INC. CENTRAL TELEPHONE COMPANY - IOWA GTE NORTH INC IOWA CONTEL OF IA, INC., DBA GTE IA LOST NATION - ELWOOD TEL. CO. UNITED FARMERS TEL. CO. WEBB-DICKENS TEL. CORP. FRONTIER COMMSCHUYLER, INC. ACE TEL. ASSNIA CONTEL OF KANSAS DBA CONTEL SYSTEM OF IOWA	13,435 5,445 475,856 12,895 5,325,064 4,008,375 548 0 13,567 140,719 208,234 162,766 9,179 7,162 1,057 2,135 13,010 165,519	14,032 5,771 485,176 13,259 5,745,054 4,337,153 648 0 16,630 157,829 221,963 173,169 11,999 7,741 1,132 1,939 14,042 178,422	14,886 5,927 521,903 15,083 6,279,197 4,556,151 757 13,499 2,441 164,961 241,223 187,595 8,632 8,799 1,267 1,845 12,939 201,850	15,189 6,087 873,378 15,543 6,706,804 4,596,532 794 14,858 3,965 167,743 254,370 194,735 7,057 8,443 1,502 1,940 13,391 212
320819 320828 320832 323034 325080 TOTAL 351105 351106 351110 351127 351186 351207 351229 351316 351327 351341 351346 351790 351888	2 2 1 1 1 2 2 2 2 2 1 1 1 2 2 2 2 2 2 2	SOUTHEASTERN IND. RURAL TEL. COOP INC. FRONTIER COMM. OF THORNTOWN, INC. UNITED TEL. CO. OF INDIANA, INC. CONTEL OF SOUTH, INC. DBA GTE SYSTEMS OF IN INDIANA BELL TEL CO  IOWA  AYRSHIRE FMRS. MUT. TEL. CO. ALPINE COMMUNICATIONS, L.C. BERNARD TEL. CO., INC. CENTRAL TELEPHONE COMPANY - IOWA GTE NORTH INC IOWA CONTEL OF IA, INC., DBA GTE IA LOST NATION - ELWOOD TEL. CO. UNITED FARMERS TEL. CO. WEBB-DICKENS TEL. CORP. FRONTIER COMMSCHUYLER, INC. ACE TEL. ASSNIA CONTEL OF KANSAS DBA CONTEL SYSTEM OF IOWA GRAND RIVER MUT. TEL. CORPIA	13,435 5,445 475,856 12,895 5,325,064 4,008,375 548 0 13,567 140,719 208,234 162,766 9,179 7,162 1,057 2,135 13,010 165,519 14,639	14,032 5,771 485,176 13,259 5,745,054 4,337,153 648 0 16,630 157,829 221,963 173,169 11,999 7,741 1,132 1,939 14,042 178,422 15,205	14,886 5,927 521,903 15,083 6,279,197 4,556,151 757 13,499 2,441 164,961 241,223 187,595 8,632 8,799 1,267 1,845 12,939 201,850 20,666	15,189 6,087 873,378 15,543 6,706,804 4,596,532 794 14,858 3,965 167,743 254,370 194,735 7,057 8,443 1,502 1,940 13,391 212 25,396
320819 320828 320832 323034 325080 TOTAL 351105 351106 351127 351186 351207 351229 351316 351327 351341 351346 351790	2 2 1 1 1 2 2 2 2 1 1 1 2 2 2 2 2 2 2 2	SOUTHEASTERN IND. RURAL TEL. COOP INC. FRONTIER COMM. OF THORNTOWN, INC. UNITED TEL. CO. OF INDIANA, INC. CONTEL OF SOUTH, INC. DBA GTE SYSTEMS OF IN INDIANA BELL TEL CO  IOWA  AYRSHIRE FMRS. MUT. TEL. CO. ALPINE COMMUNICATIONS, L.C. BERNARD TEL. CO., INC. CENTRAL TELEPHONE COMPANY - IOWA GTE NORTH INC IOWA CONTEL OF IA, INC., DBA GTE IA LOST NATION - ELWOOD TEL. CO. UNITED FARMERS TEL. CO. WEBB-DICKENS TEL. CORP. FRONTIER COMMSCHUYLER, INC. ACE TEL. ASSNIA CONTEL OF KANSAS DBA CONTEL SYSTEM OF IOWA	13,435 5,445 475,856 12,895 5,325,064 4,008,375 548 0 13,567 140,719 208,234 162,766 9,179 7,162 1,057 2,135 13,010 165,519	14,032 5,771 485,176 13,259 5,745,054 4,337,153 648 0 16,630 157,829 221,963 173,169 11,999 7,741 1,132 1,939 14,042 178,422	14,886 5,927 521,903 15,083 6,279,197 4,556,151 757 13,499 2,441 164,961 241,223 187,595 8,632 8,799 1,267 1,845 12,939 201,850	15,189 6,087 873,378 15,543 6,706,804 4,596,532 794 14,858 3,965 167,743 254,370 194,735 7,057 8,443 1,502 1,940 13,391 212
320819 320828 320832 323034 325080 TOTAL 351105 351106 351110 351127 351186 351207 351229 351316 351327 351341 351346 351790 351888	2 2 1 1 1 2 2 2 2 2 1 1 1 2 2 2 2 2 2 2	SOUTHEASTERN IND. RURAL TEL. COOP INC. FRONTIER COMM. OF THORNTOWN, INC. UNITED TEL. CO. OF INDIANA, INC. CONTEL OF SOUTH, INC. DBA GTE SYSTEMS OF IN INDIANA BELL TEL CO  IOWA  AYRSHIRE FMRS. MUT. TEL. CO. ALPINE COMMUNICATIONS, L.C. BERNARD TEL. CO., INC. CENTRAL TELEPHONE COMPANY - IOWA GTE NORTH INC IOWA CONTEL OF IA, INC., DBA GTE IA LOST NATION - ELWOOD TEL. CO. UNITED FARMERS TEL. CO. WEBB-DICKENS TEL. CORP. FRONTIER COMMSCHUYLER, INC. ACE TEL. ASSNIA CONTEL OF KANSAS DBA CONTEL SYSTEM OF IOWA GRAND RIVER MUT. TEL. CORPIA	13,435 5,445 475,856 12,895 5,325,064 4,008,375 548 0 13,567 140,719 208,234 162,766 9,179 7,162 1,057 2,135 13,010 165,519 14,639	14,032 5,771 485,176 13,259 5,745,054 4,337,153 648 0 16,630 157,829 221,963 173,169 11,999 7,741 1,132 1,939 14,042 178,422 15,205	14,886 5,927 521,903 15,083 6,279,197 4,556,151 757 13,499 2,441 164,961 241,223 187,595 8,632 8,799 1,267 1,845 12,939 201,850 20,666	15,189 6,087 873,378 15,543 6,706,804 4,596,532 794 14,858 3,965 167,743 254,370 194,735 7,057 8,443 1,502 1,940 13,391 212 25,396
320819 320828 320832 323034 325080 TOTAL 351105 351106 351127 351127 351129 351316 351327 351341 351346 351790 351888 355141	2 2 1 1 1 2 2 2 2 2 1 1 1 2 2 2 2 2 2 2	SOUTHEASTERN IND. RURAL TEL. COOP INC. FRONTIER COMM. OF THORNTOWN, INC. UNITED TEL. CO. OF INDIANA, INC. CONTEL OF SOUTH, INC. DBA GTE SYSTEMS OF IN INDIANA BELL TEL CO  IOWA  AYRSHIRE FMRS. MUT. TEL. CO. ALPINE COMMUNICATIONS, L.C. BERNARD TEL. CO., INC. CENTRAL TELEPHONE COMPANY - IOWA GTE NORTH INC IOWA CONTEL OF IA, INC., DBA GTE IA LOST NATION - ELWOOD TEL. CO. UNITED FARMERS TEL. CO. WEBB-DICKENS TEL. CORP. FRONTIER COMMSCHUYLER, INC. ACE TEL. ASSNIA CONTEL OF KANSAS DBA CONTEL SYSTEM OF IOWA GRAND RIVER MUT. TEL. CORPIA NORTHWESTERN BELL-IA	13,435 5,445 475,856 12,895 5,325,064 4,008,375 548 0 13,567 140,719 208,234 162,766 9,179 7,162 1,057 2,135 13,010 165,519 14,639 3,269,840	14,032 5,771 485,176 13,259 5,745,054 4,337,153 648 0 16,630 157,829 221,963 173,169 11,999 7,741 1,132 1,939 14,042 178,422 15,205 3,536,434	14,886 5,927 521,903 15,083 6,279,197 4,556,151 757 13,499 2,441 164,961 241,223 187,595 8,632 8,799 1,267 1,845 12,939 201,850 20,666 3,689,677	15,189 6,087 873,378 15,543 6,706,804 4,596,532 794 14,858 3,965 167,743 254,370 194,735 7,057 8,443 1,502 1,940 13,391 212 25,396 3,902,126
320819 320828 320832 323034 325080 TOTAL 351105 351106 351127 351127 351129 351316 351327 351329 351346 351790 351888 355141	2 1 1 1 2 2 2 2 2 2 2 2 2 2 2 2 2 2 2 2	SOUTHEASTERN IND. RURAL TEL. COOP INC. FRONTIER COMM. OF THORNTOWN, INC. UNITED TEL. CO. OF INDIANA, INC. CONTEL OF SOUTH, INC. DBA GTE SYSTEMS OF IN INDIANA BELL TEL CO  IOWA  AYRSHIRE FMRS. MUT. TEL. CO. ALPINE COMMUNICATIONS, L.C. BERNARD TEL. CO., INC. CENTRAL TELEPHONE COMPANY - IOWA GTE NORTH INC IOWA CONTEL OF IA, INC., DBA GTE IA LOST NATION - ELWOOD TEL. CO. UNITED FARMERS TEL. CO. WEBB-DICKENS TEL. CORP. FRONTIER COMMSCHUYLER, INC. ACE TEL. ASSNIA CONTEL OF KANSAS DBA CONTEL SYSTEM OF IOWA GRAND RIVER MUT. TEL. CORPIA NORTHWESTERN BELL-IA	13,435 5,445 475,856 12,895 5,325,064 4,008,375 548 0 13,567 140,719 208,234 162,766 9,179 7,162 1,057 2,135 13,010 165,519 14,639 3,269,840	14,032 5,771 485,176 13,259 5,745,054 4,337,153 648 0 16,630 157,829 221,963 173,169 11,999 7,741 1,132 1,939 14,042 178,422 15,205 3,536,434	14,886 5,927 521,903 15,083 6,279,197 4,556,151 757 13,499 2,441 164,961 241,223 187,595 8,632 8,799 1,267 1,845 12,939 201,850 20,666 3,689,677	15,189 6,087 873,378 15,543 6,706,804 4,596,532 794 14,858 3,965 167,743 254,370 194,735 7,057 8,443 1,502 1,940 13,391 212 25,396 3,902,126
320819 320828 320832 323034 325080 TOTAL 351105 351106 351127 351186 351207 351229 351316 351327 351341 351346 351790 351888 355141	2 2 1 1 1 2 2 2 2 2 1 1 2 2 2 2 2 2 2 2	SOUTHEASTERN IND. RURAL TEL. COOP INC. FRONTIER COMM. OF THORNTOWN, INC. UNITED TEL. CO. OF INDIANA, INC. CONTEL OF SOUTH, INC. DBA GTE SYSTEMS OF IN INDIANA BELL TEL CO  IOWA  AYRSHIRE FMRS. MUT. TEL. CO. ALPINE COMMUNICATIONS, L.C. BERNARD TEL. CO., INC. CENTRAL TELEPHONE COMPANY - IOWA GTE NORTH INC IOWA CONTEL OF IA, INC., DBA GTE IA LOST NATION - ELWOOD TEL. CO. UNITED FARMERS TEL. CO. WEBB-DICKENS TEL. CORP. FRONTIER COMMSCHUYLER, INC. ACE TEL. ASSNIA CONTEL OF KANSAS DBA CONTEL SYSTEM OF IOWA GRAND RIVER MUT. TEL. CORPIA NORTHWESTERN BELL-IA	13,435 5,445 475,856 12,895 5,325,064 4,008,375 548 0 13,567 140,719 208,234 162,766 9,179 7,162 1,057 2,135 13,010 165,519 14,639 3,269,840 4,378,891 108,936	14,032 5,771 485,176 13,259 5,745,054 4,337,153 648 0 16,630 157,829 221,963 173,169 11,999 7,741 1,132 1,939 14,042 178,422 15,205 3,536,434 4,684,366 112,084	14,886 5,927 521,903 15,083 6,279,197 4,556,151 757 13,499 2,441 164,961 241,223 187,595 8,632 8,799 1,267 1,845 12,939 201,850 20,666 3,689,677	15,189 6,087 873,378 15,543 6,706,804 4,596,532 794 14,858 3,965 167,743 254,370 194,735 7,057 8,443 1,502 1,940 13,391 212 25,396 3,902,126
320819 320828 320832 323034 325080 TOTAL 351105 351106 351127 351127 351129 351316 351327 351329 351346 351790 351888 355141	2 1 1 1 2 2 2 2 2 2 2 2 2 2 2 2 2 2 2 2	SOUTHEASTERN IND. RURAL TEL. COOP INC. FRONTIER COMM. OF THORNTOWN, INC. UNITED TEL. CO. OF INDIANA, INC. CONTEL OF SOUTH, INC. DBA GTE SYSTEMS OF IN INDIANA BELL TEL CO  IOWA  AYRSHIRE FMRS. MUT. TEL. CO. ALPINE COMMUNICATIONS, L.C. BERNARD TEL. CO., INC. CENTRAL TELEPHONE COMPANY - IOWA GTE NORTH INC IOWA CONTEL OF IA, INC., DBA GTE IA LOST NATION - ELWOOD TEL. CO. UNITED FARMERS TEL. CO. WEBB-DICKENS TEL. CORP. FRONTIER COMMSCHUYLER, INC. ACE TEL. ASSNIA CONTEL OF KANSAS DBA CONTEL SYSTEM OF IOWA GRAND RIVER MUT. TEL. CORPIA NORTHWESTERN BELL-IA  KANSAS THE UTC OF IOWA DBA UTC OF EASTERN KANSAS BLUE VALLEY TELEPHONE COMPANY	13,435 5,445 475,856 12,895 5,325,064 4,008,375 548 0 13,567 140,719 208,234 162,766 9,179 7,162 1,057 2,135 13,010 165,519 14,639 3,269,840	14,032 5,771 485,176 13,259 5,745,054 4,337,153 648 0 16,630 157,829 221,963 173,169 11,999 7,741 1,132 1,939 14,042 178,422 15,205 3,536,434	14,886 5,927 521,903 15,083 6,279,197 4,556,151 757 13,499 2,441 164,961 241,223 187,595 8,632 8,799 1,267 1,845 12,939 201,850 20,666 3,689,677	15,189 6,087 873,378 15,543 6,706,804 4,596,532 794 14,858 3,965 167,743 254,370 194,735 7,057 8,443 1,502 1,940 13,391 212 25,396 3,902,126
320819 320828 320832 323034 325080 TOTAL 351105 351106 351127 351186 351207 351229 351316 351327 351341 351346 351790 351888 355141	2 2 1 1 1 2 2 2 2 2 1 1 2 2 2 2 2 2 2 2	SOUTHEASTERN IND. RURAL TEL. COOP INC. FRONTIER COMM. OF THORNTOWN, INC. UNITED TEL. CO. OF INDIANA, INC. CONTEL OF SOUTH, INC. DBA GTE SYSTEMS OF IN INDIANA BELL TEL CO  IOWA  AYRSHIRE FMRS. MUT. TEL. CO. ALPINE COMMUNICATIONS, L.C. BERNARD TEL. CO., INC. CENTRAL TELEPHONE COMPANY - IOWA GTE NORTH INC IOWA CONTEL OF IA, INC., DBA GTE IA LOST NATION - ELWOOD TEL. CO. UNITED FARMERS TEL. CO. WEBB-DICKENS TEL. CORP. FRONTIER COMMSCHUYLER, INC. ACE TEL. ASSNIA CONTEL OF KANSAS DBA CONTEL SYSTEM OF IOWA GRAND RIVER MUT. TEL. CORPIA NORTHWESTERN BELL-IA	13,435 5,445 475,856 12,895 5,325,064 4,008,375 548 0 13,567 140,719 208,234 162,766 9,179 7,162 1,057 2,135 13,010 165,519 14,639 3,269,840 4,378,891 108,936	14,032 5,771 485,176 13,259 5,745,054 4,337,153 648 0 16,630 157,829 221,963 173,169 11,999 7,741 1,132 1,939 14,042 178,422 15,205 3,536,434 4,684,366 112,084	14,886 5,927 521,903 15,083 6,279,197 4,556,151 757 13,499 2,441 164,961 241,223 187,595 8,632 8,799 1,267 1,845 12,939 201,850 20,666 3,689,677	15,189 6,087 873,378 15,543 6,706,804 4,596,532 794 14,858 3,965 167,743 254,370 194,735 7,057 8,443 1,502 1,940 13,391 212 25,396 3,902,126
320819 320828 320832 323034 325080 TOTAL 351105 3511106 3511127 351186 351207 351229 351316 351327 351341 351327 351346 351790 351888 355141	2 2 1 1 1 2 2 2 2 2 2 2 2 2 2 2 2 2 2 2	SOUTHEASTERN IND. RURAL TEL. COOP INC. FRONTIER COMM. OF THORNTOWN, INC. UNITED TEL. CO. OF INDIANA, INC. CONTEL OF SOUTH, INC. DBA GTE SYSTEMS OF IN INDIANA BELL TEL CO  IOWA  AYRSHIRE FMRS. MUT. TEL. CO. ALPINE COMMUNICATIONS, L.C. BERNARD TEL. CO., INC. CENTRAL TELEPHONE COMPANY - IOWA GTE NORTH INC IOWA CONTEL OF IA, INC., DBA GTE IA LOST NATION - ELWOOD TEL. CO. UNITED FARMERS TEL. CO. WEBB-DICKENS TEL. CORP. FRONTIER COMMSCHUYLER, INC. ACE TEL. ASSNIA CONTEL OF KANSAS DBA CONTEL SYSTEM OF IOWA GRAND RIVER MUT. TEL. CORPIA NORTHWESTERN BELL-IA  KANSAS THE UTC OF IOWA DBA UTC OF EASTERN KANSAS BLUE VALLEY TELEPHONE COMPANY	13,435 5,445 475,856 12,895 5,325,064 4,008,375 548 0 13,567 140,719 208,234 162,766 9,179 7,162 1,057 2,135 13,010 165,519 14,639 3,269,840 4,378,891 108,936 9,151	14,032 5,771 485,176 13,259 5,745,054 4,337,153 648 0 16,630 157,829 221,963 173,169 11,999 7,741 1,132 1,939 14,042 178,422 15,205 3,536,434 4,684,366 112,084 9,483	14,886 5,927 521,903 15,083 6,279,197 4,556,151 757 13,499 2,441 164,961 241,223 187,595 8,632 8,799 1,267 1,845 12,939 201,850 20,666 3,689,677 5,032,322 121,230 11,828	15,189 6,087 873,378 15,543 6,706,804 4,596,532 794 14,858 3,965 167,743 254,370 194,735 7,057 8,443 1,502 1,940 13,391 212 25,396 3,902,126 5,392,286 110,335 11,025
320819 320828 320832 323034 325080 TOTAL 351105 351106 351110 351127 351207 351229 351316 351327 351341 351346 351790 351888 355141 TOTAL 411317 411746 411761 411764	2 1 1 1 1 2 2 2 2 2 2 2 2 2 2 2 2 2 2 2	SOUTHEASTERN IND. RURAL TEL. COOP INC. FRONTIER COMM. OF THORNTOWN, INC. UNITED TEL. CO. OF INDIANA, INC. CONTEL OF SOUTH, INC. DBA GTE SYSTEMS OF IN INDIANA BELL TEL CO  IOWA  AYRSHIRE FMRS. MUT. TEL. CO. ALPINE COMMUNICATIONS, L.C. BERNARD TEL. CO., INC. CENTRAL TELEPHONE COMPANY - IOWA GTE NORTH INC IOWA CONTEL OF IA, INC., DBA GTE IA LOST NATION - ELWOOD TEL. CO. UNITED FARMERS TEL. CO. WEBB-DICKENS TEL. CORP. FRONTIER COMMSCHUYLER, INC. ACE TEL. ASSNIA CONTEL OF KANSAS DBA CONTEL SYSTEM OF IOWA GRAND RIVER MUT. TEL. CORPIA NORTHWESTERN BELL-IA  KANSAS  THE UTC OF IOWA DBA UTC OF EASTERN KANSAS BLUE VALLEY TELEPHONE COMPANY CUNNINGHAM TELEPHONE CO. INC.	13,435 5,445 475,856 12,895 5,325,064 4,008,375 548 0 13,567 140,719 208,234 162,766 9,179 7,162 1,057 2,135 13,010 165,519 14,639 3,269,840 4,378,891 108,936 9,151 3,086 6,412	14,032 5,771 485,176 13,259 5,745,054 4,337,153 648 0 16,630 157,829 221,963 173,169 11,999 7,741 1,132 1,939 14,042 178,422 15,205 3,536,434 4,684,366 112,084 9,483 3,513 6,808	14,886 5,927 521,903 15,083 6,279,197 4,556,151 757 13,499 2,441 164,961 241,223 187,595 8,632 8,799 1,267 1,845 12,939 201,850 20,666 3,689,677 5,032,322 121,230 11,828 3,154 6,950	15,189 6,087 873,378 15,543 6,706,804 4,596,532 794 14,858 3,965 167,743 254,370 194,735 7,057 8,443 1,502 1,940 13,391 212 25,396 3,902,126 5,392,286 110,335 11,025 3,856 7,123
320819 320828 320832 323034 325080 TOTAL 351105 351106 351127 351127 351129 351316 351327 351341 351346 351327 351341 351346 351790 351888 355141 TOTAL 411317 411746 411761 411764 411777	2 1 1 1 2 2 2 2 2 2 2 2 2 2 2 2 1 1 2	SOUTHEASTERN IND. RURAL TEL. COOP INC. FRONTIER COMM. OF THORNTOWN, INC. UNITED TEL. CO. OF INDIANA, INC. CONTEL OF SOUTH, INC. DBA GTE SYSTEMS OF IN INDIANA BELL TEL CO  IOWA  AYRSHIRE FMRS. MUT. TEL. CO. ALPINE COMMUNICATIONS, L.C. BERNARD TEL. CO., INC. CENTRAL TELEPHONE COMPANY - IOWA GTE NORTH INC IOWA CONTEL OF IA, INC., DBA GTE IA LOST NATION - ELWOOD TEL. CO. UNITED FARMERS TEL. CO. WEBB-DICKENS TEL. CORP. FRONTIER COMMSCHUYLER, INC. ACE TEL. ASSNIA CONTEL OF KANSAS DBA CONTEL SYSTEM OF IOWA GRAND RIVER MUT. TEL. CORPIA NORTHWESTERN BELL-IA  KANSAS  THE UTC OF IOWA DBA UTC OF EASTERN KANSAS BLUE VALLEY TELEPHONE COMPANY CUNNINGHAM TELEPHONE CO. INC. ELKHART TELEPHONE COMPANY INC. GOLDEN BELT TELEPHONE ASSN. INC.	13,435 5,445 475,856 12,895 5,325,064 4,008,375 548 0 13,567 140,719 208,234 162,766 9,179 7,162 1,057 2,135 13,010 165,519 14,639 3,269,840 4,378,891 108,936 9,151 3,086 6,412 7,230	14,032 5,771 485,176 13,259 5,745,054 4,337,153 648 0 16,630 157,829 221,963 173,169 11,999 7,741 1,132 1,939 14,042 178,422 15,205 3,536,434 4,684,366 112,084 9,483 3,513 6,808 7,913	14,886 5,927 521,903 15,083 6,279,197 4,556,151 757 13,499 2,441 164,961 241,223 187,595 8,632 8,799 1,267 1,845 12,939 201,850 20,666 3,689,677 5,032,322 121,230 11,828 3,154 6,950 12,149	15,189 6,087 873,378 15,543 6,706,804 4,596,532 794 14,858 3,965 167,743 254,370 194,735 7,057 8,443 1,502 1,940 13,391 212 25,396 3,902,126 5,392,286 110,335 11,025 3,856 7,123 20,557
320819 320828 320832 323034 325080 TOTAL 351105 351106 351127 351186 351207 351329 351316 351327 351341 351346 351790 351888 355141 TOTAL 411317 411746 411777 411781	2 2 1 1 1 2 2 2 2 2 2 2 2 2 2 2 2 2 2 2	SOUTHEASTERN IND. RURAL TEL. COOP INC. FRONTIER COMM. OF THORNTOWN, INC. UNITED TEL. CO. OF INDIANA, INC. CONTEL OF SOUTH, INC. DBA GTE SYSTEMS OF IN INDIANA BELL TEL CO  IOWA  AYRSHIRE FMRS. MUT. TEL. CO. ALPINE COMMUNICATIONS, L.C. BERNARD TEL. CO., INC. CENTRAL TELEPHONE COMPANY - IOWA GTE NORTH INC IOWA CONTEL OF IA, INC., DBA GTE IA LOST NATION - ELWOOD TEL. CO. UNITED FARMERS TEL. CO. WEBB-DICKENS TEL. CORP. FRONTIER COMMSCHUYLER, INC. ACE TEL. ASSNIA CONTEL OF KANSAS DBA CONTEL SYSTEM OF IOWA GRAND RIVER MUT. TEL. CORPIA NORTHWESTERN BELL-IA  KANSAS  THE UTC OF IOWA DBA UTC OF EASTERN KANSAS BLUE VALLEY TELEPHONE COMPANY CUNNINGHAM TELEPHONE CO. INC. ELKHART TELEPHONE COMPANY INC. GOLDEN BELT TELEPHONE ASSN. INC. H & B COMMUNICATIONS INC.	13,435 5,445 475,856 12,895 5,325,064 4,008,375 548 0 13,567 140,719 208,234 162,766 9,179 7,162 1,057 2,135 13,010 165,519 14,639 3,269,840 4,378,891 108,936 9,151 3,086 6,412 7,230 1,796	14,032 5,771 485,176 13,259 5,745,054 4,337,153 648 0 16,630 157,829 221,963 173,169 11,999 7,741 1,132 1,939 14,042 178,422 15,205 3,536,434 4,684,366 112,084 9,483 3,513 6,808 7,913 2,580	14,886 5,927 521,903 15,083 6,279,197 4,556,151 757 13,499 2,441 164,961 241,223 187,595 8,632 8,799 1,267 1,845 12,939 201,850 20,666 3,689,677 5,032,322 121,230 11,828 3,154 6,950 12,149 3,518	15,189 6,087 873,378 15,543 6,706,804 4,596,532 794 14,858 3,965 167,743 254,370 194,735 7,057 8,443 1,502 1,940 13,391 212 25,396 3,902,126 5,392,286 110,335 11,025 3,856 7,123 20,557 6,841
320819 320828 320832 323034 325080 TOTAL 351105 351106 351127 351186 351207 351229 351316 351327 351341 351327 351341 351346 351790 351888 355141 TOTAL 411317 411746 411761 411774 411777 4117781 4117781	2 2 1 1 1 2 2 2 2 2 2 2 2 2 2 2 2 2 2 2	SOUTHEASTERN IND. RURAL TEL. COOP INC. FRONTIER COMM. OF THORNTOWN, INC. UNITED TEL. CO. OF INDIANA, INC. CONTEL OF SOUTH, INC. DBA GTE SYSTEMS OF IN INDIANA BELL TEL CO  IOWA  AYRSHIRE FMRS. MUT. TEL. CO. ALPINE COMMUNICATIONS, L.C. BERNARD TEL. CO., INC. CENTRAL TELEPHONE COMPANY - IOWA GTE NORTH INC IOWA CONTEL OF IA, INC., DBA GTE IA LOST NATION - ELWOOD TEL. CO. UNITED FARMERS TEL. CO. WEBB-DICKENS TEL. CORP. FRONTIER COMMSCHUYLER, INC. ACE TEL. ASSNIA CONTEL OF KANSAS DBA CONTEL SYSTEM OF IOWA GRAND RIVER MUT. TEL. CORPIA NORTHWESTERN BELL-IA  KANSAS  THE UTC OF IOWA DBA UTC OF EASTERN KANSAS BLUE VALLEY TELEPHONE COMPANY CUNNINGHAM TELEPHONE CO. INC. ELKHART TELEPHONE COMPANY INC. GOLDEN BELT TELEPHONE ASSN. INC. H & B COMMUNICATIONS INC.	13,435 5,445 475,856 12,895 5,325,064 4,008,375 548 0 13,567 140,719 208,234 162,766 9,179 7,162 1,057 2,135 13,010 165,519 14,639 3,269,840 4,378,891 108,936 9,151 3,086 6,412 7,230 1,796 4,774	14,032 5,771 485,176 13,259 5,745,054 4,337,153 648 0 16,630 157,829 221,963 173,169 11,999 7,741 1,132 1,939 14,042 178,422 15,205 3,536,434 4,684,366 112,084 9,483 3,513 6,808 7,913 2,580 5,834	14,886 5,927 521,903 15,083 6,279,197 4,556,151 757 13,499 2,441 164,961 241,223 187,595 8,632 8,799 1,267 1,845 12,939 201,850 20,666 3,689,677 5,032,322 121,230 11,828 3,154 6,950 12,149 3,518 6,206	15,189 6,087 873,378 15,543 6,706,804 4,596,532 794 14,858 3,965 167,743 254,370 194,735 7,057 8,443 1,502 1,940 13,391 212 25,396 3,902,126 5,392,286 7,123 20,557 6,841 6,777
320819 320828 320832 323034 325080 TOTAL 351105 351106 351110 351127 351186 351207 351229 351316 351327 351341 351346 351790 351888 355141 TOTAL 411746 411761 411764 411777 411781 411782 411785	2 2 1 1 1 2 2 2 2 2 2 2 2 2 2 2 2 2 2 2	SOUTHEASTERN IND. RURAL TEL. COOP INC. FRONTIER COMM. OF THORNTOWN, INC. UNITED TEL. CO. OF INDIANA, INC. CONTEL OF SOUTH, INC. DBA GTE SYSTEMS OF IN INDIANA BELL TEL CO  IOWA  AYRSHIRE FMRS. MUT. TEL. CO. ALPINE COMMUNICATIONS, L.C. BERNARD TEL. CO., INC. CENTRAL TELEPHONE COMPANY - IOWA GTE NORTH INC IOWA CONTEL OF IA, INC., DBA GTE IA LOST NATION - ELWOOD TEL. CO. UNITED FARMERS TEL. CO. WEBB-DICKENS TEL. CORP. FRONTIER COMMSCHUYLER, INC. ACE TEL. ASSNIA CONTEL OF KANSAS DBA CONTEL SYSTEM OF IOWA GRAND RIVER MUT. TEL. CORPIA NORTHWESTERN BELL-IA  KANSAS  THE UTC OF IOWA DBA UTC OF EASTERN KANSAS BLUE VALLEY TELEPHONE COMPANY CUNNINGHAM TELEPHONE COMPANY INC. GOLDEN BELT TELEPHONE COMPANY INC. H & B COMMUNICATIONS INC. HOME TELEPHONE COMPANY INC. J. B. N. TELEPHONE COMPANY INC.	13,435 5,445 475,856 12,895 5,325,064 4,008,375 548 0 13,567 140,719 208,234 162,766 9,179 7,162 1,057 2,135 13,010 165,519 14,639 3,269,840 4,378,891 108,936 9,151 3,086 6,412 7,230 1,796 4,774 4,200	14,032 5,771 485,176 13,259 5,745,054 4,337,153 648 0 16,630 157,829 221,963 173,169 11,999 7,741 1,132 1,939 14,042 178,422 15,205 3,536,434 4,684,366 112,084 9,483 3,513 6,808 7,913 2,580 5,834 5,927	14,886 5,927 521,903 15,083 6,279,197 4,556,151 757 13,499 2,441 164,961 241,223 187,595 8,632 8,799 1,267 1,845 12,939 201,850 20,666 3,689,677 5,032,322 121,230 11,828 3,154 6,950 12,149 3,518 6,206 5,962	15,189 6,087 873,378 15,543 6,706,804 4,596,532 794 14,858 3,965 167,743 254,370 194,735 7,057 8,443 1,502 1,940 13,391 212 25,396 3,902,126 5,392,286 110,335 11,025 3,856 7,123 20,557 6,841 6,777 5,824
320819 320828 320832 323034 325080 TOTAL 351105 351106 351110 351127 351207 351229 351316 351327 351341 351346 351790 351888 355141 TOTAL 411317 411746 411777 411781 411785 411785	2 2 1 1 1 2 2 2 2 2 2 2 2 2 2 2 2 2 2 2	SOUTHEASTERN IND. RURAL TEL. COOP INC. FRONTIER COMM. OF THORNTOWN, INC. UNITED TEL. CO. OF INDIANA, INC. CONTEL OF SOUTH, INC. DBA GTE SYSTEMS OF IN INDIANA BELL TEL CO  IOWA  AYRSHIRE FMRS. MUT. TEL. CO. ALPINE COMMUNICATIONS, L.C. BERNARD TEL. CO., INC. CENTRAL TELEPHONE COMPANY - IOWA GTE NORTH INC IOWA CONTEL OF IA, INC., DBA GTE IA LOST NATION - ELWOOD TEL. CO. UNITED FARMERS TEL. CO. WEBB-DICKENS TEL. CORP. FRONTIER COMMSCHUYLER, INC. ACE TEL. ASSNIA CONTEL OF KANSAS DBA CONTEL SYSTEM OF IOWA GRAND RIVER MUT. TEL. CORPIA NORTHWESTERN BELL-IA  KANSAS  THE UTC OF IOWA DBA UTC OF EASTERN KANSAS BLUE VALLEY TELEPHONE COMPANY CUNNINGHAM TELEPHONE CO. INC. ELKHART TELEPHONE COMPANY INC. GOLDEN BELT TELEPHONE ASSN. INC. H & B COMMUNICATIONS INC. HOME TELEPHONE COMPANY INC. J. B. N. TELEPHONE COMPANY INC. KANOKLA TEL. ASSOC. INC KS	13,435 5,445 475,856 12,895 5,325,064 4,008,375 548 0 13,567 140,719 208,234 162,766 9,179 7,162 1,057 2,135 13,010 165,519 14,639 3,269,840 4,378,891 108,936 9,151 3,086 6,412 7,230 1,796 4,774 4,200 5,262	14,032 5,771 485,176 13,259 5,745,054 4,337,153 648 0 16,630 157,829 221,963 173,169 11,999 7,741 1,132 1,939 14,042 178,422 15,205 3,536,434 4,684,366 112,084 9,483 3,513 6,808 7,913 2,580 5,834 5,927 6,108	14,886 5,927 521,903 15,083 6,279,197 4,556,151 757 13,499 2,441 164,961 241,223 187,595 8,632 8,799 1,267 1,845 12,939 201,850 20,666 3,689,677 5,032,322 121,230 11,828 3,154 6,950 12,149 3,518 6,206 5,962 6,108	15,189 6,087 873,378 15,543 6,706,804 4,596,532 794 14,858 3,965 167,743 254,370 194,735 7,057 8,443 1,502 1,940 13,391 212 25,396 3,902,126 5,392,286 110,335 11,025 3,856 7,123 20,557 6,841 6,777 5,824 6,402
320819 320828 320832 323034 325080 TOTAL 351105 351106 351110 351127 351129 351316 351327 351341 351346 351327 351341 351346 351790 351888 355141 TOTAL 411317 411746 411761 411777 411781 411778 411782 411788 411788 411788	2 2 1 1 1 2 2 2 2 2 2 2 2 2 2 2 1 1 2	SOUTHEASTERN IND. RURAL TEL. COOP INC. FRONTIER COMM. OF THORNTOWN, INC. UNITED TEL. CO. OF INDIANA, INC. CONTEL OF SOUTH, INC. DBA GTE SYSTEMS OF IN INDIANA BELL TEL CO  IOWA  AYRSHIRE FMRS. MUT. TEL. CO. ALPINE COMMUNICATIONS, L.C. BERNARD TEL. CO., INC. CENTRAL TELEPHONE COMPANY - IOWA GTE NORTH INC IOWA CONTEL OF IA, INC., DBA GTE IA LOST NATION - ELWOOD TEL. CO. UNITED FARMERS TEL. CO. WEBB-DICKENS TEL. CORP. FRONTIER COMMSCHUYLER, INC. ACE TEL. ASSNIA CONTEL OF KANSAS DBA CONTEL SYSTEM OF IOWA GRAND RIVER MUT. TEL. CORPIA NORTHWESTERN BELL-IA  KANSAS  THE UTC OF IOWA DBA UTC OF EASTERN KANSAS BLUE VALLEY TELEPHONE COMPANY CUNNINGHAM TELEPHONE CO. INC. ELKHART TELEPHONE COMPANY INC. GOLDEN BELT TELEPHONE ASSN. INC. H & B COMMUNICATIONS INC. HOME TELEPHONE COMPANY INC. J. B. N. TELEPHONE COMPANY INC. KANOKLA TEL. ASSOC. INC KS MADISON TEL. CO. INC KS	13,435 5,445 475,856 12,895 5,325,064 4,008,375 548 0 13,567 140,719 208,234 162,766 9,179 7,162 1,057 2,135 13,010 165,519 14,639 3,269,840 4,378,891 108,936 9,151 3,086 6,412 7,230 1,796 4,774 4,200 5,262 1,299	14,032 5,771 485,176 13,259 5,745,054 4,337,153 648 0 16,630 157,829 221,963 173,169 11,999 7,741 1,132 1,939 14,042 178,422 15,205 3,536,434 4,684,366 112,084 9,483 3,513 6,808 7,913 2,580 5,834 5,927 6,108 1,437	14,886 5,927 521,903 15,083 6,279,197  4,556,151  757 13,499 2,441 164,961 241,223 187,595 8,632 8,799 1,267 1,845 12,939 201,850 20,666 3,689,677  5,032,322  121,230 11,828 3,154 6,950 12,149 3,518 6,206 5,962 6,108 1,596	15,189 6,087 873,378 15,543 6,706,804 4,596,532 794 14,858 3,965 167,743 254,370 194,735 7,057 8,443 1,502 1,940 13,391 212 25,396 3,902,126 5,392,286 110,335 11,025 3,856 7,123 20,557 6,841 6,777 5,824 6,402 1,784
320819 320828 320832 323034 325080 TOTAL  351105 351106 351110 351127 351186 351207 351329 351316 351327 351341 351346 351790 351888 355141  TOTAL  411317 411746 411771 411781 411782 411785 411788 411788	2 2 1 1 1 2 2 2 2 2 2 2 2 2 2 2 2 2 2 2	SOUTHEASTERN IND. RURAL TEL. COOP INC. FRONTIER COMM. OF THORNTOWN, INC. UNITED TEL. CO. OF INDIANA, INC. CONTEL OF SOUTH, INC. DBA GTE SYSTEMS OF IN INDIANA BELL TEL CO  IOWA  AYRSHIRE FMRS. MUT. TEL. CO. ALPINE COMMUNICATIONS, L.C. BERNARD TEL. CO., INC. CENTRAL TELEPHONE COMPANY - IOWA GTE NORTH INC IOWA CONTEL OF IA, INC., DBA GTE IA LOST NATION - ELWOOD TEL. CO. UNITED FARMERS TEL. CO. WEBB-DICKENS TEL. CORP. FRONTIER COMMSCHUYLER, INC. ACE TEL. ASSNIA CONTEL OF KANSAS DBA CONTEL SYSTEM OF IOWA GRAND RIVER MUT. TEL. CORPIA NORTHWESTERN BELL-IA  KANSAS  THE UTC OF IOWA DBA UTC OF EASTERN KANSAS BLUE VALLEY TELEPHONE COMPANY CUNNINGHAM TELEPHONE CO. INC. ELKHART TELEPHONE COMPANY INC. GOLDEN BELT TELEPHONE ASSN. INC. H & B COMMUNICATIONS INC. HOME TELEPHONE COMPANY INC. SANDALL COMPANY INC. KANOKLA TEL. ASSOC. INC KS MOKAN DIAL, INC KS MOKAN DIAL, INC KS	13,435 5,445 475,856 12,895 5,325,064 4,008,375 548 0 13,567 140,719 208,234 162,766 9,179 7,162 1,057 2,135 13,010 165,519 14,639 3,269,840 4,378,891 108,936 9,151 3,086 6,412 7,230 1,796 4,774 4,200 5,262 1,299 8,270	14,032 5,771 485,176 13,259 5,745,054 4,337,153 648 0 16,630 157,829 221,963 173,169 11,999 7,741 1,132 1,939 14,042 178,422 15,205 3,536,434 4,684,366 112,084 9,483 3,513 6,808 7,913 2,580 5,834 5,927 6,108 1,437 9,434	14,886 5,927 521,903 15,083 6,279,197  4,556,151  757 13,499 2,441 164,961 241,223 187,595 8,632 8,799 1,267 1,845 12,939 201,850 20,666 3,689,677  5,032,322  121,230 11,828 3,154 6,950 12,149 3,518 6,206 5,962 6,108 1,596 9,100	15,189 6,087 873,378 15,543 6,706,804 4,596,532 794 14,858 3,965 167,743 254,370 194,735 7,057 8,443 1,502 1,940 13,391 212 25,396 3,902,126 5,392,286 110,335 11,025 3,856 7,123 20,557 6,841 6,777 5,824 6,402 1,784 10,581
320819 320828 320832 323034 325080 TOTAL 351105 351106 351110 351127 351186 351207 351329 351316 351327 351341 351346 351790 351888 355141 TOTAL 411746 411746 411771 411782 411785 411788 411801 411807 411808	2 2 1 1 1 2 2 2 2 2 2 2 2 2 2 2 2 2 2 2	SOUTHEASTERN IND. RURAL TEL. COOP INC. FRONTIER COMM. OF THORNTOWN, INC. UNITED TEL. CO. OF INDIANA, INC. CONTEL OF SOUTH, INC. DBA GTE SYSTEMS OF IN INDIANA BELL TEL CO  IOWA  AYRSHIRE FMRS. MUT. TEL. CO. ALPINE COMMUNICATIONS, L.C. BERNARD TEL. CO., INC. CENTRAL TELEPHONE COMPANY - IOWA GTE NORTH INC IOWA CONTEL OF IA, INC., DBA GTE IA LOST NATION - ELWOOD TEL. CO. UNITED FARMERS TEL. CO. WEBB-DICKENS TEL. CORP. FRONTIER COMMSCHUYLER, INC. ACE TEL. ASSNIA CONTEL OF KANSAS DBA CONTEL SYSTEM OF IOWA GRAND RIVER MUT. TEL. CORPIA NORTHWESTERN BELL-IA  KANSAS THE UTC OF IOWA DBA UTC OF EASTERN KANSAS BLUE VALLEY TELEPHONE COMPANY CUNNINGHAM TELEPHONE CO. INC. ELKHART TELEPHONE COMPANY INC. GOLDEN BELT TELEPHONE ASSN. INC. H & B COMMUNICATIONS INC. HOME TELEPHONE COMPANY INC. J. B. N. TELEPHONE COMPANY INC. KANOKLA TEL. ASSOC. INC KS MADISON TEL. CO. INC KS MOUNDRIDGE TEL. CO.	13,435 5,445 475,856 12,895 5,325,064 4,008,375 548 0 13,567 140,719 208,234 162,766 9,179 7,162 1,057 2,135 13,010 165,519 14,639 3,269,840 4,378,891 108,936 9,151 3,086 6,412 7,230 1,796 4,774 4,200 5,262 1,299 8,270 8,737	14,032 5,771 485,176 13,259 5,745,054 4,337,153 648 0 16,630 157,829 221,963 173,169 11,999 7,741 1,132 1,939 14,042 178,422 15,205 3,536,434 4,684,366 112,084 9,483 3,513 6,808 7,913 2,580 5,834 5,927 6,108 1,437 9,434 15,390	14,886 5,927 521,903 15,083 6,279,197  4,556,151  757 13,499 2,441 164,961 241,223 187,595 8,632 8,799 1,267 1,845 12,939 201,850 20,666 3,689,677  5,032,322  121,230 11,828 3,154 6,950 12,149 3,518 6,206 5,962 6,108 1,596 9,100 15,829	15,189 6,087 873,378 15,543 6,706,804 4,596,532 794 14,858 3,965 167,743 254,370 194,735 7,057 8,443 1,502 1,940 13,391 212 25,396 3,902,126 5,392,286 7,123 20,557 6,841 6,777 5,824 6,402 1,784 10,581 16,699
320819 320828 320832 323034 325080 TOTAL 351105 351106 351110 351127 351186 351207 351329 351316 351327 351341 351346 351790 351888 355141 TOTAL 411761 411764 411774 411778 411785 411788 411788 411807 411808 411809	2 2 1 1 1 2 2 2 2 2 2 2 2 2 2 2 2 2 2 2	SOUTHEASTERN IND. RURAL TEL. COOP INC. FRONTIER COMM. OF THORNTOWN, INC. UNITED TEL. CO. OF INDIANA, INC. CONTEL OF SOUTH, INC. DBA GTE SYSTEMS OF IN INDIANA BELL TEL CO  IOWA  AYRSHIRE FMRS. MUT. TEL. CO. ALPINE COMMUNICATIONS, L.C. BERNARD TEL. CO., INC. CENTRAL TELEPHONE COMPANY - IOWA GTE NORTH INC IOWA CONTEL OF IA, INC., DBA GTE IA LOST NATION - ELWOOD TEL. CO. UNITED FARMERS TEL. CO. WEBB-DICKENS TEL. CORP. FRONTIER COMMSCHUYLER, INC. ACE TEL. ASSNIA CONTEL OF KANSAS DBA CONTEL SYSTEM OF IOWA GRAND RIVER MUT. TEL. CORPIA NORTHWESTERN BELL-IA  KANSAS THE UTC OF IOWA DBA UTC OF EASTERN KANSAS BLUE VALLEY TELEPHONE COMPANY CUNNINGHAM TELEPHONE CO. INC. ELKHART TELEPHONE COMPANY INC. GOLDEN BELT TELEPHONE ASSN. INC. H & B COMMUNICATIONS INC. HOME TELEPHONE COMPANY INC. J. B. N. TELEPHONE COMPANY INC. KANOKLA TEL. ASSOC. INC KS MOUNDRIDGE TEL. CO. MUTUAL TELEPHONE COMPANY	13,435 5,445 475,856 12,895 5,325,064 4,008,375 548 0 13,567 140,719 208,234 162,766 9,179 7,162 1,057 2,135 13,010 165,519 14,639 3,269,840 4,378,891 108,936 9,151 3,086 6,412 7,230 1,796 4,774 4,200 5,262 1,299 8,270 8,737 1,118	14,032 5,771 485,176 13,259 5,745,054 4,337,153 648 0 16,630 157,829 221,963 173,169 11,999 7,741 1,132 1,939 14,042 178,422 15,205 3,536,434 4,684,366 112,084 9,483 3,513 6,808 7,913 2,580 5,834 5,927 6,108 1,437 9,434 15,390 1,181	14,886 5,927 521,903 15,083 6,279,197 4,556,151 757 13,499 2,441 164,961 241,223 187,595 8,632 8,799 1,267 1,845 12,939 201,850 20,666 3,689,677  5,032,322 121,230 11,828 3,154 6,950 12,149 3,518 6,206 5,962 6,108 1,596 9,100 15,829 1,265	15,189 6,087 873,378 15,543 6,706,804  4,596,532 794 14,858 3,965 167,743 254,370 194,735 7,057 8,443 1,502 1,940 13,391 212 25,396 3,902,126  5,392,286 7,123 20,557 6,841 6,777 5,824 6,402 1,784 10,581 16,699 1,352
320819 320828 320832 323034 325080 TOTAL 351105 351106 351110 351127 351186 351207 351329 351316 351327 351341 351346 351790 351888 355141 TOTAL 411746 411746 411771 411782 411785 411788 411801 411807 411808	2 2 1 1 1 2 2 2 2 2 2 2 2 2 2 2 2 2 2 2	SOUTHEASTERN IND. RURAL TEL. COOP INC. FRONTIER COMM. OF THORNTOWN, INC. UNITED TEL. CO. OF INDIANA, INC. CONTEL OF SOUTH, INC. DBA GTE SYSTEMS OF IN INDIANA BELL TEL CO  IOWA  AYRSHIRE FMRS. MUT. TEL. CO. ALPINE COMMUNICATIONS, L.C. BERNARD TEL. CO., INC. CENTRAL TELEPHONE COMPANY - IOWA GTE NORTH INC IOWA CONTEL OF IA, INC., DBA GTE IA LOST NATION - ELWOOD TEL. CO. UNITED FARMERS TEL. CO. WEBB-DICKENS TEL. CORP. FRONTIER COMMSCHUYLER, INC. ACE TEL. ASSNIA CONTEL OF KANSAS DBA CONTEL SYSTEM OF IOWA GRAND RIVER MUT. TEL. CORPIA NORTHWESTERN BELL-IA  KANSAS THE UTC OF IOWA DBA UTC OF EASTERN KANSAS BLUE VALLEY TELEPHONE COMPANY CUNNINGHAM TELEPHONE CO. INC. ELKHART TELEPHONE COMPANY INC. GOLDEN BELT TELEPHONE ASSN. INC. H & B COMMUNICATIONS INC. HOME TELEPHONE COMPANY INC. J. B. N. TELEPHONE COMPANY INC. KANOKLA TEL. ASSOC. INC KS MADISON TEL. CO. INC KS MOUNDRIDGE TEL. CO.	13,435 5,445 475,856 12,895 5,325,064 4,008,375 548 0 13,567 140,719 208,234 162,766 9,179 7,162 1,057 2,135 13,010 165,519 14,639 3,269,840 4,378,891 108,936 9,151 3,086 6,412 7,230 1,796 4,774 4,200 5,262 1,299 8,270 8,737	14,032 5,771 485,176 13,259 5,745,054 4,337,153 648 0 16,630 157,829 221,963 173,169 11,999 7,741 1,132 1,939 14,042 178,422 15,205 3,536,434 4,684,366 112,084 9,483 3,513 6,808 7,913 2,580 5,834 5,927 6,108 1,437 9,434 15,390	14,886 5,927 521,903 15,083 6,279,197  4,556,151  757 13,499 2,441 164,961 241,223 187,595 8,632 8,799 1,267 1,845 12,939 201,850 20,666 3,689,677  5,032,322  121,230 11,828 3,154 6,950 12,149 3,518 6,206 5,962 6,108 1,596 9,100 15,829	15,189 6,087 873,378 15,543 6,706,804 4,596,532 794 14,858 3,965 167,743 254,370 194,735 7,057 8,443 1,502 1,940 13,391 212 25,396 3,902,126 5,392,286 7,123 20,557 6,841 6,777 5,824 6,402 1,784 10,581 16,699
320819 320828 320832 323034 325080 TOTAL 351105 351106 351110 351127 351186 351207 351229 351316 351327 351341 351346 351790 351888 355141 TOTAL 411761 411764 411774 411778 411785 411788 411788 411807 411808 411809	2 2 1 1 1 2 2 2 2 2 2 2 2 2 2 2 2 2 2 2	SOUTHEASTERN IND. RURAL TEL. COOP INC. FRONTIER COMM. OF THORNTOWN, INC. UNITED TEL. CO. OF INDIANA, INC. CONTEL OF SOUTH, INC. DBA GTE SYSTEMS OF IN INDIANA BELL TEL CO  IOWA  AYRSHIRE FMRS. MUT. TEL. CO. ALPINE COMMUNICATIONS, L.C. BERNARD TEL. CO., INC. CENTRAL TELEPHONE COMPANY - IOWA GTE NORTH INC IOWA CONTEL OF IA, INC., DBA GTE IA LOST NATION - ELWOOD TEL. CO. UNITED FARMERS TEL. CO. WEBB-DICKENS TEL. CORP. FRONTIER COMMSCHUYLER, INC. ACE TEL. ASSNIA CONTEL OF KANSAS DBA CONTEL SYSTEM OF IOWA GRAND RIVER MUT. TEL. CORPIA NORTHWESTERN BELL-IA  KANSAS THE UTC OF IOWA DBA UTC OF EASTERN KANSAS BLUE VALLEY TELEPHONE COMPANY CUNNINGHAM TELEPHONE CO. INC. ELKHART TELEPHONE COMPANY INC. GOLDEN BELT TELEPHONE ASSN. INC. H & B COMMUNICATIONS INC. HOME TELEPHONE COMPANY INC. J. B. N. TELEPHONE COMPANY INC. KANOKLA TEL. ASSOC. INC KS MOUNDRIDGE TEL. CO. MUTUAL TELEPHONE COMPANY	13,435 5,445 475,856 12,895 5,325,064 4,008,375 548 0 13,567 140,719 208,234 162,766 9,179 7,162 1,057 2,135 13,010 165,519 14,639 3,269,840 4,378,891 108,936 9,151 3,086 6,412 7,230 1,796 4,774 4,200 5,262 1,299 8,270 8,737 1,118	14,032 5,771 485,176 13,259 5,745,054 4,337,153 648 0 16,630 157,829 221,963 173,169 11,999 7,741 1,132 1,939 14,042 178,422 15,205 3,536,434 4,684,366 112,084 9,483 3,513 6,808 7,913 2,580 5,834 5,927 6,108 1,437 9,434 15,390 1,181	14,886 5,927 521,903 15,083 6,279,197 4,556,151 757 13,499 2,441 164,961 241,223 187,595 8,632 8,799 1,267 1,845 12,939 201,850 20,666 3,689,677  5,032,322 121,230 11,828 3,154 6,950 12,149 3,518 6,206 5,962 6,108 1,596 9,100 15,829 1,265	15,189 6,087 873,378 15,543 6,706,804  4,596,532 794 14,858 3,965 167,743 254,370 194,735 7,057 8,443 1,502 1,940 13,391 212 25,396 3,902,126  5,392,286 7,123 20,557 6,841 6,777 5,824 6,402 1,784 10,581 16,699 1,352

		BY STUDY AREA (IN THOUSANDS)				
SACODE	TYPE	NAME	1995	1996	1997	1998
5.10022			1,,,,	1,,,0		1,,,0
411818	2	CRAW-KAN TELEPHONE COOP INC- KS	43,191	46.466	54,872	41,811
411826	2	RURAL TEL. SERVICE CO., INC.	18,568	19,118	19,118	30,737
411827	2	S & T TEL. COOP. ASSN.	4,277	4,898	7,802	7,786
411829	2	S & A TEL. CO.,INC.	1,722	1,939	1,628	1,783
411831	2		4,918	5,692	5,656	5,908
		SOUTH CENTRAL TEL. ASSN. INCKS				
411833	2	SOUTHERN KANSAS TEL. CO.,INC.	14,173	13,263	17,867	16,151
411835	2	SUNFLOWER TEL. CO.,INC.	11,949	12,178	13,761	15,744
411840	2	TWIN VALLEY TEL. INCKS	4,453	5,352	8,531	12,489
411841	2	UNITED TELEPHONE ASSN. INC.	17,076	17,728	24,583	18,650
411842	2	UNITED TELEPHONE CO OF KS	224,998	233,064	234,725	246,583
411847	2	WHEAT STATE TELEPHONE, INC.	4,228	4,228	4,228	5,616
411849	2	WILSON TELEPHONE COMPANY INC.	4,012	4,089	3,824	4,399
411852	2	ZENDA TELEPHONE COMPANY INC.	451	499	505	505
411957	2	THE UTC OF MO DBA UTC OF SE. KS	24,978	26,839	26,839	27,622
412030	2	TOTAH TELEPHONE CO. INC.	3,744	5,133	5,865	9,149
415214	1	SOUTHWESTERN BELL-KANSAS	3,776,902	4,045,601	4,342,054	4,680,114
TOTAL		KENTUCKY	4,664,040	5,130,486	5,562,045	5,717,355
260402	2	ALLTEL KENTUCKY, INC.	34,186	36,145	42,526	46,643
260407	1	GTE SOUTH INC KENTUCKY	912,331	961,339	1,000,950	1,047,519
260410	2	CONTEL KY, INC. DBA GTE KENTUCKY	166,487	214,053	255,033	281
260411	2	LESLIE COUNTY TEL. CO., INC.	13,997	14,152	16,468	17,144
265061	1	CINCINNATI BELL-KENTUCKY	477,630	607,520	628,076	738,995
265182	1	SOUTH CENTRAL BELL-KENTUCKY	3,059,409	3,297,277	3,618,992	3,866,774
203102	1	SOUTH CENTRAL BEEL-REINTOCKT	3,037,407	3,271,211	3,010,772	3,000,774
TOTAL		LOUISIANA	6,262,637	6,825,318	6,958,842	7,409,972
	2	CENTRAL LOUISIANA TELEPHONE COMPANY		41.924		41,046
270423	2		38,245	,-	46,255	,
270424	2	CENTURY TEL. OF SOUTHEAST LA, INC.	20,178	20,913	21,307	24,186
270425	2	CAMERON TEL. CO LA	34,831	35,331	42,133	24,994
270427	2	CENTURY TEL. OF CHATHAM, INC.	3,142	3,749	3,920	4,051
270429	2	EAST ASCENSION TEL. CO.	56,865	62,408	82,789	96,671
270430	2	ELIZABETH TEL. CO., INC.	7,184	8,255	8,642	8,971
270431	2	CADDOAN TELEPHONE COMPANY	28,270	33,532	33,642	32,995
270433	2	LAFOURCHE TEL. CO.	24,000	26,942	28,695	32,985
270434	2	CENTURY TEL. OF EVANGELINE, INC.	66,280	68,632	71,716	74,392
270435	2	NORTHEAST LOUISIANA TEL. CO., INC.	2,160	2,326	2,359	3,296
270436	2	CENTURY TEL. OF NORTH LOUISIANA, INC.	22,198	22,276	23,292	23,952
270438	2	RESERVE TEL. CO.	8,327	12,972	13,491	13,815
270439	2	CENTURY TELEPHONE OF RINGGOLD, INC.	0	0	4,479	4,782
270440	2	CENTURY TEL. CO. OF EAST LA	7,716	9,351	10,133	7,237
270441	2	STAR TEL. CO., INC.	0	8,394	10,146	13,122
270442	2	CENTURY TEL. OF SOUTHWEST LA, INC.	12,193	12,871	13,840	15,012
275183	1	SOUTH CENTRAL BELL-LA	5,931,046	6,455,441	6,542,004	6,988,464
275105	•	SOCIAL CENTRAL BELLE EN	3,731,010	0,133,111	0,5 12,00 1	0,700,101
TOTAL		MAINE	2,064,216	2,104,961	2,210,742	2,498,353
100002	2	BRYANT POND TEL. CO.	0	0	0	21,262
		LINCOLNVILLE TEL. CO.				,
100003	2		30,253	32,624	29,310	34,389
100004	2	CHINA TEL. CO.	6,230	8,330	9,324	11,131
100007	2	ISLAND TEL. CO.	1,035	1,350	1,346	1,469
100010	2	HAMPDEN TEL. CO.	8,939	9,661	9,828	10,504
100011	2	HARTLAND & ST. ALBANS TEL. CO.	7,094	8,152	8,222	9,300
100024	2	SOMERSET TEL. CO.	24,969	26,416	38,495	37,515
100025	2	STANDISH TEL. CO.	64,593	69,743	52,688	60,119
100027	2	UNION RIVER TEL. CO.	2,150	2,354	2,337	2,397
100029	2	UNITY TEL. CO., INC.	9,900	11,962	15,258	12,257
100031	2	WARREN TEL. CO.	4,400	4,446	3,693	3,896
100034	2	WEST PENOBSCOT TEL. & TEL. CO.	4,426	5,115	4,851	5,154
		MAINE (CONT.)				
103313	2	NORTHLAND TEL. CO. OF MAINE	48,229	52,188	54,372	64,474
103315	2	MID MAINE TELECOM, INC.	10,013	10,835	11,288	11,881
105111	1	NEW ENGLAND TELMAINE	1,841,983	1,861,785	1,969,732	2,212,606
TOTAL		MARYLAND	10,727,000	11,787,166	11,875,009	12,446,865
185030	1	C & P TEL. CO. OF MD	10,727,000	11,787,166	11,875,009	12,446,865
105050	•	Called Co. of MD	10,727,000	11,707,100	11,075,007	12,110,005
TOTAL		MASSACHUSETTS	13,038,353	13,593,421	14,639,069	15,212,987
	2					
110037	2	RICHMOND TEL. CO.	5,845	6,547	3,782	4,770
115112	1	NEW ENGLAND TELMA	13,032,508	13,586,874	14,635,287	15,208,217
TOTAL		MOTION	11 414 550	10.701.712	12 661 117	14.261.017
TOTAL		MICHIGAN	11,414,559	12,704,542	13,661,115	14,361,811
310671	2	CENTURY TEL. MIDWEST, INC.	49,412	48,125	49,910	53,880
310672	2	COMM. CORP. OF MICHIGAN	0	0	0	10,945
310677	2	ISLAND TEL. CO.	1,573	1,747	1,776	2,028
310679	2	BLOOMINGDALE TEL. CO.	3,317	3,525	3,784	4,521
310680	2	CHIPPEWA COUNTY TEL. CO.	2,506	2,437	2,773	3,087
310682	2	C, C & S TELCO, INC MICHIGAN	44,519	51,192	56,889	57,448
310683	2	CARR TEL. CO.	1,557	1,774	1,900	2,095
			*	*	,	,

		BY STUDY AREA (IN THOUSANDS)				
SACODE	TYPE	NAME	1995	1996	1997	1998
310685	2	CHATHAM TEL. COMI	5,079	5,588	4.996	5,679
310689	2	CENTURYTEL OF UPPER MICHIGAN	0	0	0	26,602
310691	2	DEERFIELD FARMERS TEL. CO.	7,405	8,089	8,326	9,395
310695	1	GTE NORTH INC MICHIGAN	926,276	1,009,616	1,069,816	1,108,862
310702	2	CENTURY TEL. OF MICHIGAN, INC.	101,011	102,580	93,714	98,839
310704	2	ACE TEL. CO. OF MI, INC.	17,930	20,803	22,042	23,800
310711	2	MIDWAY TEL. CO.	1,697	1,790	2,006	2,102
310713	2	HIAWATHA TEL. CO.	10,682	10,733	10,550	11,112
310714	2	OGDEN TEL. CO.	1,327	1,384	1,351	1,318
310717	2	ONTONAGON COUNTY TEL. CO.	11,514	11,298	10,865	10,340
310720	2	PENINSULA TEL. COMI	2,445	3,139	3,380	3,791
310721	2	PIGEON TEL. CO.	1,275	1,608	1,540	1,813
310726	2	SHIAWASSEE TEL. CO.	0	0	0	10,868
310728	2	SPRINGPORT TEL. CO.	890	895	991	656
310732	2	UPPER PENINSULA TEL. CO.	11,455	12,787	13,064	13,058
310734 310737	2 2	WALDRON TEL. CO. WINN TEL. CO.	1,798 2,113	1,928	2,056 2,283	1,797
310737	2	WOLVERINE TEL. CO.	14,679	2,158 13,795	13,845	2,304 14,753
313033	1	CONTEL OF SOUTH, INC. DBA GTE SYSTEMS OF MI	93,841	97,517	105,373	106,568
315090	1	MICHIGAN BELL TEL CO	10,100,257	11,290,033	12,177,884	12,774,150
212070	-	Memoria, Basa raa ee	10,100,207	11,270,000	12,177,00	12,771,100
TOTAL		MINNESOTA	6,844,387	7,479,921	8,088,127	8,733,257
361140	2	CONTEL OF MINNESOTA, INC.	179,757	193,604	207,620	217,740
361186	1	GTE NORTH INC MINNESOTA	6,326	6,914	6,904	7,460
361346	2	ACE TEL. ASSNMN	61,001	64,041	70,151	78,288
361350	2	ARVIG TEL. CO.	22,656	24,941	24,665	22,944
361357	2	BLACKDUCK TEL. CO.	3,176	3,711	3,719	3,758
361367	2	CENTRAL TELEPHONE COMPANY - MN	285,045	329,322	355,803	376,905
361370	2	CLARA CITY TEL. EXCH. CO.	3,425	2,803	3,065	2,907
361374	2	ARROWHEAD COMM. CORP.	1,188	1,050	1,238	1,469
361385	2	EAST OTTER TAIL TEL. CO.	33,218	35,768	35,417	35,420
361387	2	EMILY COOP. TEL. CO.	2,282 1,464	2,474	2,517	2,317 2,111
361391 361395	2 2	FELTON TEL. CO., INC. GARDEN VALLEY TEL. CO.	32,415	1,641 31,524	1,964 33,794	32,196
361399	2	GRANADA TEL. CO.	358	403	524	52,190 517
361410	2	JOHNSON TELEPHONE COMPANY	3,048	2,961	2,759	3,227
361414	2	LAKEDALE TELEPHONE COMPANY	19,408	20,115	20,612	25,748
361433	2	MID STATE TELEPHONE COMPANY	13,468	15,426	16,175	17,770
361442	2	NEW ULM TELECOM, INC.	26,945	28,570	27,755	26,422
361445	2	CENTURYTEL OF MINNESOTA, INC.	0	0	0	68,791
361451	2	PAUL BUNYAN RURAL TEL. COOP.	23,375	23,435	20,506	22,913
361453	2	PEOPLES TELEPHONE COMPANY - MN	0	0	3,750	4,260
361454	2	PINE ISLAND TELEPHONE COMPANY	4,792	5,452	5,294	6,049
361456	2	UNITED TELEPHONE CO OF MINN	264,004	285,864	314,708	415,700
361483	2	SLEEPY EYE TEL. CO.	10,303	11,719	12,298	12,832
361491	2	TWIN VALLEY-ULEN TEL CO INC.	9,501	8,057	7,993	7,287
365142	1	NORTHWESTERN BELL-MINNESOTA	5,837,233	6,380,125	6,908,894	7,338,228
TOTAL		MISSISSIPPI	3,682,121	3,916,676	4,231,412	4,514,292
280446	2	BAY SPRINGS TEL. CO., INC.	16.116	17.282	32,052	0
280452	2	DELTA TEL. CO., INC.	7,975	9,046	11,113	9,900
280453	2	ALLTEL MISSISSIPPI INC.	22,418	22,018	27,195	29,654
280454	2	FRANKLIN TEL. CO., INCMS	17,291	18,577	22,129	22,763
		MISSISSIPPI (CONT.)	.,,		,	,
280456	2	GEORGETOWN TELE. CO., INC.	1,057	1,320	1,401	791
280457	2	LAKESIDE TEL. CO., INC.	1,012	1,050	1,136	1,309
280458	2	CENTURY TEL. OF NORTH MISSISSIPPI, INC.	55,376	60,157	71,902	81,855
280461	2	NOXAPATER TEL. CO.	1,688	1,981	2,263	2,228
280466	2	SLEDGE TEL. CO., INC.	1,480	1,552	1,687	1,809
283301	2	SOUTHEAST MISSISSIPPI TEL. CO.	10,987	12,779	12,288	14,589
285184	1	SOUTH CENTRAL BELL-MISSISSIPPI	3,546,722	3,770,915	4,048,245	4,349,394
TOTAL		MISSOURI	8,334,253	8,968,683	9,797,275	10,900,495
420463	2	BPS TELEPHONE COMPANY	0,334,233	2,389	11,316	11,094
420403	2	CASS COUNTY TELEPHONE COMPANY	0	35,511	22,506	28,620
421186	1	GTE NORTH INC MISSOURI	260,415	266,486	259,243	266,882
421789	2	THE KS STATE TEL CO DBA CONTEL OF E. MO	15,788	6,947	4,171	4
421807	2	MOKAN DIAL, INC MO	1,243	1,232	1,239	1,263
421846	1	CONTEL SYSTEMS MO DBA GTE SYSTEMS OF MO	116,059	126,421	141,867	151,826
421864	2	CHARITON VALLEY TELEPHONE CO.	12,397	12,913	14,124	16,581
421865	2	CITIZENS TELEPHONE CO - MISSOURI	8,166	9,214	9,326	10,556
421866	2	OZARK TELEPHONE COMPANY	0	10,092	9,248	9,298
421882	2	FIDELITY TELEPHONE COMPANY	24,604	26,731	35,585	37,429
421885	2	ALLTEL MISSOURI INC.	115,937	121,663	124,209	124,682
421886	2	GOODMAN TEL. CO.	5,016	5,261	5,523	5,903
421888 421890	2 2	GRAND RIVER MUTUAL TEL CORP - MO GREEN HILLS TELEPHONE CORP.	32,238 0	36,767 0	37,946 8,613	54,291 6,949
421070	∠	GREEN THEES TELETHONE CORT.	U	U	0,013	0,749

		BY STUDY AREA (IN THOUSANDS)				
SACODE	TYPE	NAME	1995	1996	1997	1998
5.10022			1,,,,	1,,,0	1,,,,	1,,,0
421901	2	KINGDOM TELEPHONE COMPANY	8,640	10,135	12,113	14,636
421908	2	LE-RU TELEPHONE COMPANY	4,350	5,166	4,854	4,386
421912	2	MCDONALD COUNTY TELEPHONE CO.	0	0	0	0
421912	2	MARK TWAIN RURAL TELEPHONE CO.	0	9,569	11,813	14,665
421914	2	MID-MISSOURI TELEPHONE CO.	0	9,309	7,709	9,418
			490.894			
421922	2	CONTEL OF MISSOURI, INC.	,	456,572	631,050	778,434
421928	2	NEW LONDON TEL. CO.	1,714	1,445	1,897	2,010
421929	2	HOLWAY TELEPHONE COMPANY	877	1,354	1,285	1,255
421931	2	NORTHEAST MISSOURI RURAL TEL. CO.	10,985	16,213	24,061	24,848
421934	2	ORCHARD FARM TELEPHONE COMPANY	867	892	938	1,124
421949	2	STEELVILLE TEL. EXCH. INC.	6,287	6,518	7,656	7,656
421951	2	STOUTLAND TELEPHONE COMPANY	2,353	2,399	3,004	2,861
421957	2	UNITED TELEPHONE CO. OF MISSOURI	597,966	668,321	668,321	1,041,743
425213	1	SOUTHWESTERN BELL-MISSOURI	6,617,456	7,128,474	7,737,660	8,272,080
TOTAL		MONTANA	1,719,237	1,847,291	2,002,335	2,255,494
482235	2	BLACKFOOT TEL. COOPERATIVE INC.	24,850	27,173	30,085	29,889
482241	2	HOT SPRINGS TEL. CO.	2,175	2,554	2,419	2,427
482242	2	INTERBEL TEL. COOPERATIVE INC.	6,126	7,035	7,982	10,142
482244	2	LINCOLN TEL. CO. INC.	2,591	3,398	3,246	3,452
482246	2	MID-RIVERS TEL. COOPERATIVE INC.	31,601	32,576	33,725	37,698
482247	2	NEMONT TELEPHONE COOP MONTANA	48,526	45,281	47,263	45,068
482248	2	NORTHERN TEL. COOP INC MT	6,157	6,458	6,931	5,102
482249	2	CENTURYTEL OF MONTANA, INC.	167,949	183,104	189,779	203.949
						,
482250	2	PROJECT TEL. CO.	9,766	18,590	19,445	21,272
482251	2	RANGE TEL. COOP INCMT	14,316	19,824	16,537	16,233
482254	2	SOUTHERN MONTANA TEL. CO.	2,438	2,627	3,045	3,408
482255	2	3-RIVERS TEL. COOPERATIVE INC.	48,815	51,924	49,041	54,736
482257	2	TRIANGLE TEL. COOPERATIVE ASSN. INC.	23,623	28,245	33,913	36,375
483308	2	CLARK FORK TELECOMMUNICATIONS, INC.	31,563	32,179	34,410	35,605
483310	2	CENTRAL MONTANA COMMUNICATIONS, INC.	22,622	25,636	28,505	31,050
484322	2	CITIZENS TELECOMMUNICATIONS CO. OF MONTANA	18,895	22,992	24,042	25,500
485104	1	MOUNTAIN BELL-MONTANA	1,257,221	1,337,694	1,471,965	1,693,586
						, ,
TOTAL		NEBRASKA	2,850,186	3,080,928	3,374,325	3,715,262
371186	1	GTE NORTH INC NEBRASKA	84,857	99,746	131,932	140,979
371516	2	ARAPAHOE TELEPHONE COMPANY	2,766	2,886	6,354	7,816
371517	2	ARLINGTON TELEPHONE COMPANY	2,219	2,306	2,169	2,053
371517 371518	2 2	ARLINGTON TELEPHONE COMPANY ELSIE COMMUNICATIONS, INC.	2,219 0	2,306 0	2,169 886	2,053 942
371517 371518 371524	2 2 2	ARLINGTON TELEPHONE COMPANY ELSIE COMMUNICATIONS, INC. BLAIR TELEPHONE COMPANY	2,219 0 24,820	2,306 0 30,722	2,169 886 29,360	2,053 942 28,227
371517 371518 371524 371525	2 2 2 2	ARLINGTON TELEPHONE COMPANY ELSIE COMMUNICATIONS, INC. BLAIR TELEPHONE COMPANY THREE RIVER TELCO	2,219 0 24,820 2,948	2,306 0 30,722 3,380	2,169 886 29,360 3,567	2,053 942 28,227 2,935
371517 371518 371524 371525 371526	2 2 2 2 2	ARLINGTON TELEPHONE COMPANY ELSIE COMMUNICATIONS, INC. BLAIR TELEPHONE COMPANY THREE RIVER TELCO CAMBRIDGE TELEPHONE COMPANY - NE	2,219 0 24,820 2,948 3,235	2,306 0 30,722 3,380 3,518	2,169 886 29,360 3,567 3,668	2,053 942 28,227 2,935 3,675
371517 371518 371524 371525 371526 371531	2 2 2 2 2 2 2	ARLINGTON TELEPHONE COMPANY ELSIE COMMUNICATIONS, INC. BLAIR TELEPHONE COMPANY THREE RIVER TELCO CAMBRIDGE TELEPHONE COMPANY - NE CLARKS TELEPHONE COMPANY	2,219 0 24,820 2,948 3,235 1,708	2,306 0 30,722 3,380 3,518 1,876	2,169 886 29,360 3,567 3,668 1,956	2,053 942 28,227 2,935 3,675 2,252
371517 371518 371524 371525 371526 371531 371534	2 2 2 2 2 2 2 2 2	ARLINGTON TELEPHONE COMPANY ELSIE COMMUNICATIONS, INC. BLAIR TELEPHONE COMPANY THREE RIVER TELCO CAMBRIDGE TELEPHONE COMPANY - NE CLARKS TELEPHONE COMPANY COZAD TELEPHONE COMPANY	2,219 0 24,820 2,948 3,235 1,708 7,682	2,306 0 30,722 3,380 3,518 1,876 8,450	2,169 886 29,360 3,567 3,668 1,956 7,997	2,053 942 28,227 2,935 3,675 2,252 7,938
371517 371518 371524 371525 371526 371531 371534 371536	2 2 2 2 2 2 2 2 2 2	ARLINGTON TELEPHONE COMPANY ELSIE COMMUNICATIONS, INC. BLAIR TELEPHONE COMPANY THREE RIVER TELCO CAMBRIDGE TELEPHONE COMPANY - NE CLARKS TELEPHONE COMPANY COZAD TELEPHONE COMPANY CURTIS TELEPHONE COMPANY	2,219 0 24,820 2,948 3,235 1,708 7,682 1,849	2,306 0 30,722 3,380 3,518 1,876 8,450 2,143	2,169 886 29,360 3,567 3,668 1,956 7,997 2,452	2,053 942 28,227 2,935 3,675 2,252 7,938 2,438
371517 371518 371524 371525 371526 371531 371534 371534 371537	2 2 2 2 2 2 2 2 2 2 2 2 2 2 2 2 2 2 2	ARLINGTON TELEPHONE COMPANY ELSIE COMMUNICATIONS, INC. BLAIR TELEPHONE COMPANY THREE RIVER TELCO CAMBRIDGE TELEPHONE COMPANY - NE CLARKS TELEPHONE COMPANY COZAD TELEPHONE COMPANY CURTIS TELEPHONE COMPANY DALTON TEL. CO.,INC.	2,219 0 24,820 2,948 3,235 1,708 7,682 1,849 3,822	2,306 0 30,722 3,380 3,518 1,876 8,450 2,143 4,294	2,169 886 29,360 3,567 3,668 1,956 7,997 2,452 4,561	2,053 942 28,227 2,935 3,675 2,252 7,938 2,438 4,642
371517 371518 371524 371525 371526 371531 371534 371536 371537 371540	2 2 2 2 2 2 2 2 2 2 2 2 2 2 2 2 2 2 2	ARLINGTON TELEPHONE COMPANY ELSIE COMMUNICATIONS, INC. BLAIR TELEPHONE COMPANY THREE RIVER TELCO CAMBRIDGE TELEPHONE COMPANY - NE CLARKS TELEPHONE COMPANY COZAD TELEPHONE COMPANY CURTIS TELEPHONE COMPANY DALTON TEL. CO.,INC. DILLER TELEPHONE COMPANY	2,219 0 24,820 2,948 3,235 1,708 7,682 1,849 3,822 2,008	2,306 0 30,722 3,380 3,518 1,876 8,450 2,143 4,294 2,163	2,169 886 29,360 3,567 3,668 1,956 7,997 2,452 4,561 2,807	2,053 942 28,227 2,935 3,675 2,252 7,938 2,438 4,642 2,298
371517 371518 371524 371525 371526 371531 371534 371536 371537 371540 371542	2 2 2 2 2 2 2 2 2 2 2 2 2 2 2 2 2 2 2	ARLINGTON TELEPHONE COMPANY ELSIE COMMUNICATIONS, INC. BLAIR TELEPHONE COMPANY THREE RIVER TELCO CAMBRIDGE TELEPHONE COMPANY - NE CLARKS TELEPHONE COMPANY COZAD TELEPHONE COMPANY CURTIS TELEPHONE COMPANY DALTON TEL. CO.,INC. DILLER TELEPHONE COMPANY EASTERN NEBRASKA TELEPHONE COMPANY	2,219 0 24,820 2,948 3,235 1,708 7,682 1,849 3,822 2,008 7,588	2,306 0 30,722 3,380 3,518 1,876 8,450 2,143 4,294 2,163 8,668	2,169 886 29,360 3,567 3,668 1,956 7,997 2,452 4,561 2,807 8,507	2,053 942 28,227 2,935 3,675 2,252 7,938 2,438 4,642 2,298 8,986
371517 371518 371524 371525 371526 371531 371534 371536 371537 371540	2 2 2 2 2 2 2 2 2 2 2 2 2 2 2 2 2 2 2	ARLINGTON TELEPHONE COMPANY ELSIE COMMUNICATIONS, INC. BLAIR TELEPHONE COMPANY THREE RIVER TELCO CAMBRIDGE TELEPHONE COMPANY - NE CLARKS TELEPHONE COMPANY COZAD TELEPHONE COMPANY CURTIS TELEPHONE COMPANY DALTON TEL. CO.,INC. DILLER TELEPHONE COMPANY EASTERN NEBRASKA TELEPHONE COMPANY GLENWOOD TELEPHONE MEMBERSHIP CORP.	2,219 0 24,820 2,948 3,235 1,708 7,682 1,849 3,822 2,008	2,306 0 30,722 3,380 3,518 1,876 8,450 2,143 4,294 2,163	2,169 886 29,360 3,567 3,668 1,956 7,997 2,452 4,561 2,807	2,053 942 28,227 2,935 3,675 2,252 7,938 2,438 4,642 2,298
371517 371518 371524 371525 371526 371531 371534 371536 371537 371540 371542 371553	2 2 2 2 2 2 2 2 2 2 2 2 2 2 2 2 2 2 2	ARLINGTON TELEPHONE COMPANY ELSIE COMMUNICATIONS, INC. BLAIR TELEPHONE COMPANY THREE RIVER TELCO CAMBRIDGE TELEPHONE COMPANY - NE CLARKS TELEPHONE COMPANY COZAD TELEPHONE COMPANY CURTIS TELEPHONE COMPANY DALTON TEL. CO.,INC. DILLER TELEPHONE COMPANY EASTERN NEBRASKA TELEPHONE COMPANY GLENWOOD TELEPHONE MEMBERSHIP CORP. NEBRASKA (CONT.)	2,219 0 24,820 2,948 3,235 1,708 7,682 1,849 3,822 2,008 7,588 5,289	2,306 0 30,722 3,380 3,518 1,876 8,450 2,143 4,294 2,163 8,668 5,794	2,169 886 29,360 3,567 3,668 1,956 7,997 2,452 4,561 2,807 8,507 5,845	2,053 942 28,227 2,935 3,675 2,252 7,938 2,438 4,642 2,298 8,986 5,845
371517 371518 371524 371525 371526 371531 371534 371536 371537 371540 371553	2 2 2 2 2 2 2 2 2 2 2 2 2 2 2 2 2 2 2	ARLINGTON TELEPHONE COMPANY ELSIE COMMUNICATIONS, INC. BLAIR TELEPHONE COMPANY THREE RIVER TELCO CAMBRIDGE TELEPHONE COMPANY - NE CLARKS TELEPHONE COMPANY COZAD TELEPHONE COMPANY CURTIS TELEPHONE COMPANY DALTON TEL. CO.,INC. DILLER TELEPHONE COMPANY EASTERN NEBRASKA TELEPHONE COMPANY GLENWOOD TELEPHONE MEMBERSHIP CORP. NEBRASKA (CONT.) HARTMAN TELEPHONE EXCHANGES INC.	2,219 0 24,820 2,948 3,235 1,708 7,682 1,849 3,822 2,008 7,588 5,289	2,306 0 30,722 3,380 3,518 1,876 8,450 2,143 4,294 2,163 8,668 5,794	2,169 886 29,360 3,567 3,668 1,956 7,997 2,452 4,561 2,807 8,507 5,845	2,053 942 28,227 2,935 3,675 2,252 7,938 2,438 4,642 2,298 8,986 5,845
371517 371518 371524 371525 371526 371531 371534 371536 371537 371540 371553 371553	2 2 2 2 2 2 2 2 2 2 2 2 2 2 2 2 2 2 2	ARLINGTON TELEPHONE COMPANY ELSIE COMMUNICATIONS, INC. BLAIR TELEPHONE COMPANY THREE RIVER TELCO CAMBRIDGE TELEPHONE COMPANY - NE CLARKS TELEPHONE COMPANY COZAD TELEPHONE COMPANY CURTIS TELEPHONE COMPANY DALTON TEL. CO.,INC. DILLER TELEPHONE COMPANY EASTERN NEBRASKA TELEPHONE COMPANY GLENWOOD TELEPHONE MEMBERSHIP CORP. NEBRASKA (CONT.)	2,219 0 24,820 2,948 3,235 1,708 7,682 1,849 3,822 2,008 7,588 5,289	2,306 0 30,722 3,380 3,518 1,876 8,450 2,143 4,294 2,163 8,668 5,794 1,687 2,432	2,169 886 29,360 3,567 3,668 1,956 7,997 2,452 4,561 2,807 8,507 5,845	2,053 942 28,227 2,935 3,675 2,252 7,938 2,438 4,642 2,298 8,986 5,845
371517 371518 371524 371525 371526 371531 371534 371537 371540 371542 371553 371557 371558 371557	2 2 2 2 2 2 2 2 2 2 2 2 2 2 2 2 2 2 2	ARLINGTON TELEPHONE COMPANY ELSIE COMMUNICATIONS, INC. BLAIR TELEPHONE COMPANY THREE RIVER TELCO CAMBRIDGE TELEPHONE COMPANY - NE CLARKS TELEPHONE COMPANY COZAD TELEPHONE COMPANY CURTIS TELEPHONE COMPANY DALTON TEL. CO.,INC. DILLER TELEPHONE COMPANY EASTERN NEBRASKA TELEPHONE COMPANY GLENWOOD TELEPHONE MEMBERSHIP CORP. NEBRASKA (CONT.) HARTMAN TELEPHONE EXCHANGES INC. HEMINGFORD COOP. TELEPHONE COMPANY KEYSTONE-ARTHUR TELEPHONE COMPANY	2,219 0 24,820 2,948 3,235 1,708 7,682 1,849 3,822 2,008 7,588 5,289	2,306 0 30,722 3,380 3,518 1,876 8,450 2,143 4,294 2,163 8,668 5,794	2,169 886 29,360 3,567 3,668 1,956 7,997 2,452 4,561 2,807 8,507 5,845	2,053 942 28,227 2,935 3,675 2,252 7,938 2,438 4,642 2,298 8,986 5,845
371517 371518 371524 371525 371526 371531 371534 371536 371537 371540 371553 371553	2 2 2 2 2 2 2 2 2 2 2 2 2 2 2 2 2 2 2	ARLINGTON TELEPHONE COMPANY ELSIE COMMUNICATIONS, INC. BLAIR TELEPHONE COMPANY THREE RIVER TELCO CAMBRIDGE TELEPHONE COMPANY - NE CLARKS TELEPHONE COMPANY COZAD TELEPHONE COMPANY CURTIS TELEPHONE COMPANY DALTON TEL. CO.,INC. DILLER TELEPHONE COMPANY EASTERN NEBRASKA TELEPHONE COMPANY GLENWOOD TELEPHONE MEMBERSHIP CORP. NEBRASKA (CONT.) HARTMAN TELEPHONE EXCHANGES INC. HEMINGFORD COOP. TELEPHONE COMPANY	2,219 0 24,820 2,948 3,235 1,708 7,682 1,849 3,822 2,008 7,588 5,289	2,306 0 30,722 3,380 3,518 1,876 8,450 2,143 4,294 2,163 8,668 5,794 1,687 2,432	2,169 886 29,360 3,567 3,668 1,956 7,997 2,452 4,561 2,807 8,507 5,845	2,053 942 28,227 2,935 3,675 2,252 7,938 2,438 4,642 2,298 8,986 5,845
371517 371518 371524 371525 371526 371531 371534 371537 371540 371542 371553 371557 371558 371567 371568 371574	2 2 2 2 2 2 2 2 2 2 2 2 2 2 2 2 2 2 2	ARLINGTON TELEPHONE COMPANY ELSIE COMMUNICATIONS, INC. BLAIR TELEPHONE COMPANY THREE RIVER TELCO CAMBRIDGE TELEPHONE COMPANY - NE CLARKS TELEPHONE COMPANY COZAD TELEPHONE COMPANY CURTIS TELEPHONE COMPANY DALTON TEL. CO.,INC. DILLER TELEPHONE COMPANY EASTERN NEBRASKA TELEPHONE COMPANY GLENWOOD TELEPHONE MEMBERSHIP CORP. NEBRASKA (CONT.) HARTMAN TELEPHONE EXCHANGES INC. HEMINGFORD COOP. TELEPHONE COMPANY KEYSTONE-ARTHUR TELEPHONE COMPANY	2,219 0 24,820 2,948 3,235 1,708 7,682 1,849 3,822 2,008 7,588 5,289	2,306 0 30,722 3,380 3,518 1,876 8,450 2,143 4,294 2,163 8,668 5,794	2,169 886 29,360 3,567 3,668 1,956 7,997 2,452 4,561 2,807 8,507 5,845	2,053 942 28,227 2,935 3,675 2,252 7,938 2,438 4,642 2,298 8,986 5,845
371517 371518 371524 371525 371526 371531 371534 371536 371537 371540 371542 371553 371557 371558 371567 371568	2 2 2 2 2 2 2 2 2 2 2 2 2 2 2 2 2 2 2	ARLINGTON TELEPHONE COMPANY ELSIE COMMUNICATIONS, INC. BLAIR TELEPHONE COMPANY THREE RIVER TELCO CAMBRIDGE TELEPHONE COMPANY - NE CLARKS TELEPHONE COMPANY COZAD TELEPHONE COMPANY CURTIS TELEPHONE COMPANY DALTON TEL. CO.,INC. DILLER TELEPHONE COMPANY EASTERN NEBRASKA TELEPHONE COMPANY GLENWOOD TELEPHONE MEMBERSHIP CORP. NEBRASKA (CONT.) HARTMAN TELEPHONE EXCHANGES INC. HEMINGFORD COOP. TELEPHONE COMPANY KEYSTONE-ARTHUR TELEPHONE COMPANY ALIANT COMMUNICATIONS CO.	2,219 0 24,820 2,948 3,235 1,708 7,682 1,849 3,822 2,008 7,588 5,289 1,559 2,312 1,892 678,875	2,306 0 30,722 3,380 3,518 1,876 8,450 2,143 4,294 2,163 8,668 5,794 1,687 2,432 1,790 741,092	2,169 886 29,360 3,567 3,668 1,956 7,997 2,452 4,561 2,807 8,507 5,845 1,735 2,746 1,768 773,999	2,053 942 28,227 2,935 3,675 2,252 7,938 2,438 4,642 2,298 8,986 5,845 1,746 2,659 1,957 884,293
371517 371518 371524 371525 371526 371531 371534 371537 371540 371542 371553 371557 371558 371567 371568 371574	2 2 2 2 2 2 2 2 2 2 2 2 2 2 2 2 2 2 2	ARLINGTON TELEPHONE COMPANY ELSIE COMMUNICATIONS, INC. BLAIR TELEPHONE COMPANY THREE RIVER TELCO CAMBRIDGE TELEPHONE COMPANY - NE CLARKS TELEPHONE COMPANY COZAD TELEPHONE COMPANY CURTIS TELEPHONE COMPANY DALTON TEL. CO.,INC. DILLER TELEPHONE COMPANY EASTERN NEBRASKA TELEPHONE COMPANY GLENWOOD TELEPHONE MEMBERSHIP CORP. NEBRASKA (CONT.) HARTMAN TELEPHONE EXCHANGES INC. HEMINGFORD COOP. TELEPHONE COMPANY KEYSTONE-ARTHUR TELEPHONE COMPANY ALIANT COMMUNICATIONS CO. NEBRASKA CENTRAL TELEPHONE COMPANY	2,219 0 24,820 2,948 3,235 1,708 7,682 1,849 3,822 2,008 7,588 5,289 1,559 2,312 1,892 678,875 12,987	2,306 0 30,722 3,380 3,518 1,876 8,450 2,143 4,294 2,163 8,668 5,794 1,687 2,432 1,790 741,092 15,483	2,169 886 29,360 3,567 3,668 1,956 7,997 2,452 4,561 2,807 8,507 5,845 1,735 2,746 1,768 773,999 21,590	2,053 942 28,227 2,935 3,675 2,252 7,938 2,438 4,642 2,298 8,986 5,845 1,746 2,659 1,957 884,293 17,946
371517 371518 371524 371525 371526 371531 371534 371536 371537 371540 371553 371557 371558 371567 371568 371577 371578	2 2 2 2 2 2 2 2 2 2 2 2 2 2 2 2 2 2 2	ARLINGTON TELEPHONE COMPANY ELSIE COMMUNICATIONS, INC. BLAIR TELEPHONE COMPANY THREE RIVER TELCO CAMBRIDGE TELEPHONE COMPANY - NE CLARKS TELEPHONE COMPANY COZAD TELEPHONE COMPANY CURTIS TELEPHONE COMPANY DALTON TEL. CO.,INC. DILLER TELEPHONE COMPANY EASTERN NEBRASKA TELEPHONE COMPANY GLENWOOD TELEPHONE MEMBERSHIP CORP.  NEBRASKA (CONT.) HARTMAN TELEPHONE EXCHANGES INC. HEMINGFORD COOP. TELEPHONE COMPANY KEYSTONE-ARTHUR TELEPHONE COMPANY ALIANT COMMUNICATIONS CO. NEBRASKA CENTRAL TELEPHONE COMPANY GREAT PLAINS COMMUNICATIONS, INC. ROCK COUNTY TEL. CO.	2,219 0 24,820 2,948 3,235 1,708 7,682 1,849 3,822 2,008 7,588 5,289 1,559 2,312 1,892 678,875 12,987 68,198 2,029	2,306 0 30,722 3,380 3,518 1,876 8,450 2,143 4,294 2,163 8,668 5,794 1,687 2,432 1,790 741,092 15,483 71,870 2,455	2,169 886 29,360 3,567 3,668 1,956 7,997 2,452 4,561 2,807 8,507 5,845 1,735 2,746 1,768 773,999 21,590 78,828 2,494	2,053 942 28,227 2,935 3,675 2,252 7,938 2,438 4,642 2,298 8,986 5,845 1,746 2,659 1,957 884,293 17,946 94,601 2,616
371517 371518 371524 371525 371526 371531 371534 371537 371540 371542 371553 371557 371558 371567 371568 371577 371586 371577	2 2 2 2 2 2 2 2 2 2 2 2 2 2 2 2 2 2 2	ARLINGTON TELEPHONE COMPANY ELSIE COMMUNICATIONS, INC. BLAIR TELEPHONE COMPANY THREE RIVER TELCO CAMBRIDGE TELEPHONE COMPANY - NE CLARKS TELEPHONE COMPANY COZAD TELEPHONE COMPANY CURTIS TELEPHONE COMPANY DALTON TEL. CO.,INC. DILLER TELEPHONE COMPANY EASTERN NEBRASKA TELEPHONE COMPANY GLENWOOD TELEPHONE MEMBERSHIP CORP. NEBRASKA (CONT.) HARTMAN TELEPHONE EXCHANGES INC. HEMINGFORD COOP. TELEPHONE COMPANY KEYSTONE-ARTHUR TELEPHONE COMPANY ALIANT COMMUNICATIONS CO. NEBRASKA (ENTRAL TELEPHONE COMPANY GREAT PLAINS COMMUNICATIONS, INC. ROCK COUNTY TEL. CO. SOUTHEAST NEBRASKA TEL. CO.	2,219 0 24,820 2,948 3,235 1,708 7,682 1,849 3,822 2,008 7,588 5,289 1,559 2,312 1,892 678,875 12,987 68,198 2,029 59,808	2,306 0 30,722 3,380 3,518 1,876 8,450 2,143 4,294 2,163 8,668 5,794 1,687 2,432 1,790 741,092 15,483 71,870 2,455 76,386	2,169 886 29,360 3,567 3,668 1,956 7,997 2,452 4,561 2,807 8,507 5,845 1,735 2,746 1,768 773,999 21,590 78,828 2,494 74,667	2,053 942 28,227 2,935 3,675 2,252 7,938 2,438 4,642 2,298 8,986 5,845 1,746 2,659 1,957 884,293 17,946 94,601 2,616 13,981
371517 371518 371524 371525 371526 371531 371534 371537 371540 371542 371553 371557 371558 371567 371568 371577 371568 371577 371568 371577	2 2 2 2 2 2 2 2 2 2 2 2 2 2 2 2 2 2 2	ARLINGTON TELEPHONE COMPANY ELSIE COMMUNICATIONS, INC. BLAIR TELEPHONE COMPANY THREE RIVER TELCO CAMBRIDGE TELEPHONE COMPANY - NE CLARKS TELEPHONE COMPANY COZAD TELEPHONE COMPANY CURTIS TELEPHONE COMPANY DALTON TEL. CO.,INC. DILLER TELEPHONE COMPANY EASTERN NEBRASKA TELEPHONE COMPANY GLENWOOD TELEPHONE MEMBERSHIP CORP. NEBRASKA (CONT.) HARTMAN TELEPHONE EXCHANGES INC. HEMINGFORD COOP. TELEPHONE COMPANY KEYSTONE-ARTHUR TELEPHONE COMPANY ALIANT COMMUNICATIONS CO. NEBRASKA CENTRAL TELEPHONE COMPANY GREAT PLAINS COMMUNICATIONS, INC. ROCK COUNTY TEL. CO. SOUTHEAST NEBRASKA TEL. CO. STANTON TEL. CO.,INC.	2,219 0 24,820 2,948 3,235 1,708 7,682 1,849 3,822 2,008 7,588 5,289 1,559 2,312 1,892 678,875 12,987 68,198 2,029 59,808 6,934	2,306 0 30,722 3,380 3,518 1,876 8,450 2,143 4,294 2,163 8,668 5,794 1,687 2,432 1,790 741,092 15,483 71,870 2,455 76,386 8,566	2,169 886 29,360 3,567 3,668 1,956 7,997 2,452 4,561 2,807 8,507 5,845 1,735 2,746 1,768 773,999 21,590 78,828 2,494 74,667 9,502	2,053 942 28,227 2,935 3,675 2,252 7,938 2,438 4,642 2,298 8,986 5,845 1,746 2,659 1,957 884,293 17,946 94,601 2,616 13,981 8,917
371517 371518 371524 371525 371526 371531 371534 371536 371537 371540 371542 371553 371557 371558 371567 371568 371574 371577 371586 371579 371591	2 2 2 2 2 2 2 2 2 2 2 2 2 2 2 2 2 2 2	ARLINGTON TELEPHONE COMPANY ELSIE COMMUNICATIONS, INC. BLAIR TELEPHONE COMPANY THREE RIVER TELCO CAMBRIDGE TELEPHONE COMPANY - NE CLARKS TELEPHONE COMPANY COZAD TELEPHONE COMPANY CURTIS TELEPHONE COMPANY DALTON TEL. CO.,INC. DILLER TELEPHONE COMPANY EASTERN NEBRASKA TELEPHONE COMPANY GLENWOOD TELEPHONE MEMBERSHIP CORP. NEBRASKA (CONT.) HARTMAN TELEPHONE EXCHANGES INC. HEMINGFORD COOP. TELEPHONE COMPANY KEYSTONE-ARTHUR TELEPHONE COMPANY ALIANT COMMUNICATIONS CO. NEBRASKA CENTRAL TELEPHONE COMPANY GREAT PLAINS COMMUNICATIONS, INC. ROCK COUNTY TEL. CO. SOUTHEAST NEBRASKA TEL. CO. STANTON TEL. CO.,INC. UNITED TELEPHONE CO. OF THE WEST-NE	2,219 0 24,820 2,948 3,235 1,708 7,682 1,849 3,822 2,008 7,588 5,289 1,559 2,312 1,892 678,875 12,987 68,198 2,029 59,808 6,934 83,384	2,306 0 30,722 3,380 3,518 1,876 8,450 2,143 4,294 2,163 8,668 5,794 1,687 2,432 1,790 741,092 15,483 71,870 2,455 76,386 8,566 86,811	2,169 886 29,360 3,567 3,668 1,956 7,997 2,452 4,561 2,807 8,507 5,845 1,735 2,746 1,768 773,999 21,590 78,828 2,494 74,667 9,502 91,480	2,053 942 28,227 2,935 3,675 2,252 7,938 2,438 4,642 2,298 8,986 5,845 1,746 2,659 1,957 884,293 17,946 94,601 2,616 13,981 8,917 113,553
371517 371518 371524 371525 371526 371531 371534 371537 371540 371542 371553 371557 371558 371567 371568 371577 371586 371577 371586 371577	2 2 2 2 2 2 2 2 2 2 2 2 2 2 2 2 2 2 2	ARLINGTON TELEPHONE COMPANY ELSIE COMMUNICATIONS, INC. BLAIR TELEPHONE COMPANY THREE RIVER TELCO CAMBRIDGE TELEPHONE COMPANY - NE CLARKS TELEPHONE COMPANY COZAD TELEPHONE COMPANY CURTIS TELEPHONE COMPANY DALTON TEL. CO.,INC. DILLER TELEPHONE COMPANY EASTERN NEBRASKA TELEPHONE COMPANY GLENWOOD TELEPHONE MEMBERSHIP CORP. NEBRASKA (CONT.) HARTMAN TELEPHONE EXCHANGES INC. HEMINGFORD COOP. TELEPHONE COMPANY KEYSTONE-ARTHUR TELEPHONE COMPANY ALIANT COMMUNICATIONS CO. NEBRASKA CENTRAL TELEPHONE COMPANY GREAT PLAINS COMMUNICATIONS, INC. ROCK COUNTY TEL. CO. SOUTHEAST NEBRASKA TEL. CO. STANTON TEL. CO.,INC. UNITED TELEPHONE CO. OF THE WEST-NE WAUNETA TEL. CO.	2,219 0 24,820 2,948 3,235 1,708 7,682 1,849 3,822 2,008 7,588 5,289 1,559 2,312 1,892 678,875 12,987 68,198 2,029 59,808 6,934 83,384 1,607	2,306 0 30,722 3,380 3,518 1,876 8,450 2,143 4,294 2,163 8,668 5,794 1,687 2,432 1,790 741,092 15,483 71,870 2,455 76,386 8,566 8,566 86,811 1,602	2,169 886 29,360 3,567 3,668 1,956 7,997 2,452 4,561 2,807 8,507 5,845 1,735 2,746 1,768 773,999 21,590 78,828 2,494 74,667 9,502 91,480 1,651	2,053 942 28,227 2,935 3,675 2,252 7,938 2,438 4,642 2,298 8,986 5,845 1,746 2,659 1,957 884,293 17,946 94,601 2,616 13,981 8,917 113,553 1,693
371517 371518 371524 371525 371526 371531 371534 371536 371537 371540 371542 371553 371557 371558 371567 371568 371577 371586 371571 371592 371592 371595 371597	2 2 2 2 2 2 2 2 2 2 2 2 2 2 2 2 2 2 2	ARLINGTON TELEPHONE COMPANY ELSIE COMMUNICATIONS, INC. BLAIR TELEPHONE COMPANY THREE RIVER TELCO CAMBRIDGE TELEPHONE COMPANY - NE CLARKS TELEPHONE COMPANY COZAD TELEPHONE COMPANY CURTIS TELEPHONE COMPANY DALTON TEL. CO.,INC. DILLER TELEPHONE COMPANY EASTERN NEBRASKA TELEPHONE COMPANY GLENWOOD TELEPHONE MEMBERSHIP CORP. NEBRASKA (CONT.) HARTMAN TELEPHONE EXCHANGES INC. HEMINGFORD COOP. TELEPHONE COMPANY KEYSTONE-ARTHUR TELEPHONE COMPANY ALIANT COMMUNICATIONS CO. NEBRASKA CENTRAL TELEPHONE COMPANY GREAT PLAINS COMMUNICATIONS, INC. ROCK COUNTY TEL. CO. SOUTHEAST NEBRASKA TEL. CO. STANTON TEL. CO.,INC. UNITED TELEPHONE CO. OF THE WEST-NE WAUNETA TEL. CO. BENKELMAN TELEPHONE COMPANY INC.	2,219 0 24,820 2,948 3,235 1,708 7,682 1,849 3,822 2,008 7,588 5,289 1,559 2,312 1,892 678,875 12,987 68,198 2,029 59,808 6,934 83,384 1,607 3,911	2,306 0 30,722 3,380 3,518 1,876 8,450 2,143 4,294 2,163 8,668 5,794 1,687 2,432 1,790 741,092 15,483 71,870 2,455 76,386 8,566 86,811 1,602 3,792	2,169 886 29,360 3,567 3,668 1,956 7,997 2,452 4,561 2,807 8,507 5,845 1,735 2,746 1,768 773,999 21,590 78,828 2,494 74,667 9,502 91,480 1,651 3,616	2,053 942 28,227 2,935 3,675 2,252 7,938 2,438 4,642 2,298 8,986 5,845 1,746 2,659 1,957 884,293 17,946 94,601 2,616 13,981 8,917 113,553 1,693 3,539
371517 371518 371524 371525 371526 371531 371534 371537 371540 371542 371553 371557 371558 371567 371568 371577 371586 371577 371586 371577	2 2 2 2 2 2 2 2 2 2 2 2 2 2 2 2 2 2 2	ARLINGTON TELEPHONE COMPANY ELSIE COMMUNICATIONS, INC. BLAIR TELEPHONE COMPANY THREE RIVER TELCO CAMBRIDGE TELEPHONE COMPANY - NE CLARKS TELEPHONE COMPANY COZAD TELEPHONE COMPANY CURTIS TELEPHONE COMPANY DALTON TEL. CO.,INC. DILLER TELEPHONE COMPANY EASTERN NEBRASKA TELEPHONE COMPANY GLENWOOD TELEPHONE MEMBERSHIP CORP. NEBRASKA (CONT.) HARTMAN TELEPHONE EXCHANGES INC. HEMINGFORD COOP. TELEPHONE COMPANY KEYSTONE-ARTHUR TELEPHONE COMPANY ALIANT COMMUNICATIONS CO. NEBRASKA CENTRAL TELEPHONE COMPANY GREAT PLAINS COMMUNICATIONS, INC. ROCK COUNTY TEL. CO. SOUTHEAST NEBRASKA TEL. CO. STANTON TEL. CO.,INC. UNITED TELEPHONE CO. OF THE WEST-NE WAUNETA TEL. CO.	2,219 0 24,820 2,948 3,235 1,708 7,682 1,849 3,822 2,008 7,588 5,289 1,559 2,312 1,892 678,875 12,987 68,198 2,029 59,808 6,934 83,384 1,607	2,306 0 30,722 3,380 3,518 1,876 8,450 2,143 4,294 2,163 8,668 5,794 1,687 2,432 1,790 741,092 15,483 71,870 2,455 76,386 8,566 8,566 86,811 1,602	2,169 886 29,360 3,567 3,668 1,956 7,997 2,452 4,561 2,807 8,507 5,845 1,735 2,746 1,768 773,999 21,590 78,828 2,494 74,667 9,502 91,480 1,651	2,053 942 28,227 2,935 3,675 2,252 7,938 2,438 4,642 2,298 8,986 5,845 1,746 2,659 1,957 884,293 17,946 94,601 2,616 13,981 8,917 113,553 1,693
371517 371518 371524 371525 371526 371531 371534 371537 371540 371542 371553 371557 371558 371567 371568 371577 371586 371577 371586 371577 371592 371592 371595 371597 372455 375143	2 2 2 2 2 2 2 2 2 2 2 2 2 2 2 2 2 2 2	ARLINGTON TELEPHONE COMPANY ELSIE COMMUNICATIONS, INC. BLAIR TELEPHONE COMPANY THREE RIVER TELCO CAMBRIDGE TELEPHONE COMPANY - NE CLARKS TELEPHONE COMPANY COZAD TELEPHONE COMPANY CURTIS TELEPHONE COMPANY DALTON TEL. CO.,INC. DILLER TELEPHONE COMPANY EASTERN NEBRASKA TELEPHONE COMPANY GLENWOOD TELEPHONE MEMBERSHIP CORP. NEBRASKA (CONT.) HARTMAN TELEPHONE EXCHANGES INC. HEMINGFORD COOP. TELEPHONE COMPANY KEYSTONE-ARTHUR TELEPHONE COMPANY KEYSTONE-ARTHUR TELEPHONE COMPANY ALIANT COMMUNICATIONS CO. NEBRASKA CENTRAL TELEPHONE COMPANY GREAT PLAINS COMMUNICATIONS, INC. ROCK COUNTY TEL. CO. SOUTHEAST NEBRASKA TEL. CO. STANTON TEL. CO.,INC. UNITED TELEPHONE CO. OF THE WEST-NE WAUNETA TELEPHONE COMPANY INC. NORTHWESTERN BELL-NEBRASKA	2,219 0 24,820 2,948 3,235 1,708 7,682 1,849 3,822 2,008 7,588 5,289 1,559 2,312 1,892 678,875 12,987 68,198 2,029 59,808 6,934 83,384 1,607 3,911 1,775,899	2,306 0 30,722 3,380 3,518 1,876 8,450 2,143 4,294 2,163 8,668 5,794 1,687 2,432 1,790 741,092 15,483 71,870 2,455 76,386 8,566 86,811 1,602 3,792 1,891,016	2,169 886 29,360 3,567 3,668 1,956 7,997 2,452 4,561 2,807 8,507 5,845 1,735 2,746 1,768 773,999 21,590 78,828 2,494 74,667 9,502 91,480 1,651 3,616 2,098,187	2,053 942 28,227 2,935 3,675 2,252 7,938 2,438 4,642 2,298 8,986 5,845 1,746 2,659 1,957 884,293 17,946 94,601 2,616 13,981 8,917 113,553 1,693 3,539 2,346,737
371517 371518 371524 371525 371526 371531 371534 371536 371537 371540 371542 371553 371557 371558 371567 371568 371574 371577 371586 371577 371586 371577 371592 371595 371597 372455 375143	2 2 2 2 2 2 2 2 2 2 2 2 2 2 2 2 2 2 2	ARLINGTON TELEPHONE COMPANY ELSIE COMMUNICATIONS, INC. BLAIR TELEPHONE COMPANY THREE RIVER TELCO CAMBRIDGE TELEPHONE COMPANY - NE CLARKS TELEPHONE COMPANY COZAD TELEPHONE COMPANY CURTIS TELEPHONE COMPANY DALTON TEL. CO.,INC. DILLER TELEPHONE COMPANY EASTERN NEBRASKA TELEPHONE COMPANY GLENWOOD TELEPHONE MEMBERSHIP CORP. NEBRASKA (CONT.) HARTMAN TELEPHONE EXCHANGES INC. HEMINGFORD COOP. TELEPHONE COMPANY KEYSTONE-ARTHUR TELEPHONE COMPANY ALIANT COMMUNICATIONS CO. NEBRASKA CENTRAL TELEPHONE COMPANY GREAT PLAINS COMMUNICATIONS, INC. ROCK COUNTY TEL. CO. SUTHEAST NEBRASKA TEL. CO. STANTON TEL. CO.,INC. UNITED TELEPHONE CO. OF THE WEST-NE WAUNETA TEL., CO. BENKELMAN TELEPHONE COMPANY INC. NORTHWESTERN BELL-NEBRASKA	2,219 0 24,820 2,948 3,235 1,708 7,682 1,849 3,822 2,008 7,588 5,289 1,559 2,312 1,892 678,875 12,987 68,198 2,029 59,808 6,934 83,384 1,607 3,911 1,775,899	2,306 0 30,722 3,380 3,518 1,876 8,450 2,143 4,294 2,163 8,668 5,794 1,687 2,432 1,790 741,092 15,483 71,870 2,455 76,386 8,566 86,811 1,602 3,792 1,891,016 4,371,514	2,169 886 29,360 3,567 3,668 1,956 7,997 2,452 4,561 2,807 8,507 5,845 1,735 2,746 1,768 773,999 21,590 78,828 2,494 74,667 9,502 91,480 1,651 3,616 2,098,187	2,053 942 28,227 2,935 3,675 2,252 7,938 2,438 4,642 2,298 8,986 5,845 1,746 2,659 1,957 884,293 17,946 94,601 2,616 13,981 8,917 113,553 1,693 3,539 2,346,737
371517 371518 371524 371525 371526 371531 371534 371536 371537 371540 371542 371553 371557 371558 371567 371568 371574 371577 371586 371574 371591 371592 371595 371597 372455 375143	2 2 2 2 2 2 2 2 2 2 2 2 2 2 2 2 2 2 2	ARLINGTON TELEPHONE COMPANY ELSIE COMMUNICATIONS, INC. BLAIR TELEPHONE COMPANY THREE RIVER TELCO CAMBRIDGE TELEPHONE COMPANY - NE CLARKS TELEPHONE COMPANY COZAD TELEPHONE COMPANY CURTIS TELEPHONE COMPANY DALTON TEL. CO.,INC. DILLER TELEPHONE COMPANY EASTERN NEBRASKA TELEPHONE COMPANY GLENWOOD TELEPHONE MEMBERSHIP CORP. NEBRASKA (CONT.) HARTMAN TELEPHONE EXCHANGES INC. HEMINGFORD COOP. TELEPHONE COMPANY KEYSTONE-ARTHUR TELEPHONE COMPANY ALIANT COMMUNICATIONS CO. NEBRASKA CENTRAL TELEPHONE COMPANY GREAT PLAINS COMMUNICATIONS, INC. ROCK COUNTY TEL. CO. SOUTHEAST NEBRASKA TEL. CO. STANTON TEL. CO.,INC. UNITED TELEPHONE CO. OF THE WEST-NE WAUNETA TEL. CO. BENKELMAN TELEPHONE COMPANY INC. NORTHWESTERN BELL-NEBRASKA  NEVADA FILER MUTUAL TELEPHONE COMPANY - NV	2,219 0 24,820 2,948 3,235 1,708 7,682 1,849 3,822 2,008 7,588 5,289 1,559 2,312 1,892 678,875 12,987 68,198 2,029 59,808 6,934 83,384 1,607 3,911 1,775,899 4,276,722 2,613	2,306 0 30,722 3,380 3,518 1,876 8,450 2,143 4,294 2,163 8,668 5,794 1,687 2,432 1,790 741,092 15,483 71,870 2,455 76,386 8,566 86,811 1,602 3,792 1,891,016 4,371,514 4,677	2,169 886 29,360 3,567 3,668 1,956 7,997 2,452 4,561 2,807 8,507 5,845 1,735 2,746 1,768 773,999 21,590 78,828 2,494 74,667 9,502 91,480 1,651 3,616 2,098,187 4,772,339 4,103	2,053 942 28,227 2,935 3,675 2,252 7,938 2,438 4,642 2,298 8,986 5,845 1,746 2,659 1,957 884,293 17,946 94,601 2,616 13,981 8,917 113,553 1,693 3,539 2,346,737 5,262,056 4,099
371517 371518 371524 371525 371526 371531 371534 371536 371537 371540 371542 371553 371557 371558 371557 371568 371574 371577 371586 371577 371586 371577 371592 371595 371597 372455 375143	2 2 2 2 2 2 2 2 2 2 2 2 2 2 2 2 2 2 2	ARLINGTON TELEPHONE COMPANY ELSIE COMMUNICATIONS, INC. BLAIR TELEPHONE COMPANY THREE RIVER TELCO CAMBRIDGE TELEPHONE COMPANY - NE CLARKS TELEPHONE COMPANY COZAD TELEPHONE COMPANY CURTIS TELEPHONE COMPANY DALTON TEL. CO.,INC. DILLER TELEPHONE COMPANY EASTERN NEBRASKA TELEPHONE COMPANY GLENWOOD TELEPHONE MEMBERSHIP CORP. NEBRASKA (CONT.) HARTMAN TELEPHONE EXCHANGES INC. HEMINGFORD COOP. TELEPHONE COMPANY KEYSTONE-ARTHUR TELEPHONE COMPANY ALIANT COMMUNICATIONS CO. NEBRASKA CENTRAL TELEPHONE COMPANY GREAT PLAINS COMMUNICATIONS, INC. ROCK COUNTY TEL. CO. SOUTHEAST NEBRASKA TEL. CO. STANTON TEL. CO.,INC. UNITED TELEPHONE CO. OF THE WEST-NE WAUNETA TEL. CO. BENKELMAN TELEPHONE COMPANY INC. NORTHWESTERN BELL-NEBRASKA  NEVADA FILER MUTUAL TELEPHONE COMPANY - NV CENTURYTEL OF THE GEM STATE-NV	2,219 0 24,820 2,948 3,235 1,708 7,682 1,849 3,822 2,008 7,588 5,289 1,559 2,312 1,892 678,875 12,987 68,198 2,029 59,808 6,934 83,384 1,607 3,911 1,775,899 4,276,722 2,613 2,235	2,306 0 30,722 3,380 3,518 1,876 8,450 2,143 4,294 2,163 8,668 5,794 1,687 2,432 1,790 741,092 15,483 71,870 2,455 76,386 8,566 86,811 1,602 3,792 1,891,016 4,371,514 4,677 2,751	2,169 886 29,360 3,567 3,668 1,956 7,997 2,452 4,561 2,807 8,507 5,845 1,735 2,746 1,768 773,999 21,590 78,828 2,494 74,667 9,502 91,480 1,651 3,616 2,098,187 4,772,339 4,103 2,000	2,053 942 28,227 2,935 3,675 2,252 7,938 2,438 4,642 2,298 8,986 5,845 1,746 2,659 1,957 884,293 17,946 94,601 2,616 13,981 8,917 113,553 1,693 3,539 2,346,737 5,262,056 4,099 2,027
371517 371518 371524 371525 371526 371531 371534 371536 371537 371540 371542 371553 371557 371558 371567 371568 371577 371586 371577 371586 371571 371592 371595 371597 372455 375143 TOTAL 552220 552223 552233	2 2 2 2 2 2 2 2 2 2 2 2 2 2 2 2 2 2 2	ARLINGTON TELEPHONE COMPANY ELSIE COMMUNICATIONS, INC. BLAIR TELEPHONE COMPANY THREE RIVER TELCO CAMBRIDGE TELEPHONE COMPANY - NE CLARKS TELEPHONE COMPANY COZAD TELEPHONE COMPANY CURTIS TELEPHONE COMPANY DALTON TEL. CO.,INC. DILLER TELEPHONE COMPANY EASTERN NEBRASKA TELEPHONE COMPANY GLENWOOD TELEPHONE MEMBERSHIP CORP. NEBRASKA (CONT.) HARTMAN TELEPHONE EXCHANGES INC. HEMINGFORD COOP. TELEPHONE COMPANY KEYSTONE-ARTHUR TELEPHONE COMPANY ALIANT COMMUNICATIONS CO. NEBRASKA CENTRAL TELEPHONE COMPANY GREAT PLAINS COMMUNICATIONS, INC. ROCK COUNTY TEL. CO. SOUTHEAST NEBRASKA TEL. CO. STANTON TEL. CO.,INC. UNITED TELEPHONE CO. OF THE WEST-NE WAUNETA TEL. CO. BENKELMAN TELEPHONE COMPANY INC. NORTHWESTERN BELL-NEBRASKA  NEVADA FILER MUTUAL TELEPHONE COMPANY - NV CENTURYTEL OF THE GEM STATE-NV RURAL TELEPHONE COMPANY - NV	2,219 0 24,820 2,948 3,235 1,708 7,682 1,849 3,822 2,008 7,588 5,289 1,559 2,312 1,892 678,875 12,987 68,198 2,029 59,808 6,934 83,384 1,607 3,911 1,775,899 4,276,722 2,613 2,235 3,423	2,306 0 30,722 3,380 3,518 1,876 8,450 2,143 4,294 2,163 8,668 5,794 1,687 2,432 1,790 741,092 15,483 71,870 2,455 76,386 8,566 86,811 1,602 3,792 1,891,016 4,371,514 4,677 2,751 3,983	2,169 886 29,360 3,567 3,668 1,956 7,997 2,452 4,561 2,807 8,507 5,845 1,735 2,746 1,768 773,999 21,590 78,828 2,494 74,667 9,502 91,480 1,651 3,616 2,098,187 4,772,339 4,103 2,000 4,660	2,053 942 28,227 2,935 3,675 2,252 7,938 2,438 4,642 2,298 8,986 5,845 1,746 2,659 1,957 884,293 17,946 94,601 2,616 13,981 8,917 113,553 1,693 3,539 2,346,737 5,262,056 4,099 2,027 2,848
371517 371518 371524 371525 371526 371531 371534 371533 371537 371540 371542 371553 371557 371558 371567 371568 371577 371586 371577 371586 371579 371592 371592 371595 371597 372455 375143 TOTAL	2 2 2 2 2 2 2 2 2 2 2 2 2 2 2 2 2 2 2	ARLINGTON TELEPHONE COMPANY ELSIE COMMUNICATIONS, INC. BLAIR TELEPHONE COMPANY THREE RIVER TELCO CAMBRIDGE TELEPHONE COMPANY - NE CLARKS TELEPHONE COMPANY COZAD TELEPHONE COMPANY CURTIS TELEPHONE COMPANY CURTIS TELEPHONE COMPANY DALTON TEL. CO.,INC. DILLER TELEPHONE COMPANY EASTERN NEBRASKA TELEPHONE COMPANY GLENWOOD TELEPHONE MEMBERSHIP CORP. NEBRASKA (CONT.) HARTMAN TELEPHONE EXCHANGES INC. HEMINGFORD COOP. TELEPHONE COMPANY KEYSTONE-ARTHUR TELEPHONE COMPANY KEYSTONE-ARTHUR TELEPHONE COMPANY ALIANT COMMUNICATIONS CO. NEBRASKA CENTRAL TELEPHONE COMPANY GREAT PLAINS COMMUNICATIONS, INC. ROCK COUNTY TEL. CO. SOUTHEAST NEBRASKA TEL. CO. STANTON TEL. CO.,INC. UNITED TELEPHONE CO. OF THE WEST-NE WAUNETA TEL. CO. BENKELMAN TELEPHONE COMPANY INC. NORTHWESTERN BELL-NEBRASKA  NEVADA FILER MUTUAL TELEPHONE COMPANY - NV CENTURYTEL OF THE GEM STATE-NV RURAL TELEPHONE COMPANY, INC., NV	2,219 0 24,820 2,948 3,235 1,708 7,682 1,849 3,822 2,008 7,588 5,289 1,559 2,312 1,892 678,875 12,987 68,198 2,029 59,808 6,934 83,384 1,607 3,911 1,775,899 4,276,722 2,613 2,235 3,423 664	2,306 0 30,722 3,380 3,518 1,876 8,450 2,143 4,294 2,163 8,668 5,794 1,687 2,432 1,790 741,092 15,483 71,870 2,455 76,386 8,566 86,811 1,602 3,792 1,891,016 4,371,514 4,677 2,751 3,983 278	2,169 886 29,360 3,567 3,668 1,956 7,997 2,452 4,561 2,807 8,507 5,845 1,735 2,746 1,768 773,999 21,590 78,828 2,494 74,667 9,502 91,480 1,651 3,616 2,098,187 4,772,339 4,103 2,000 4,660 221	2,053 942 28,227 2,935 3,675 2,252 7,938 2,438 4,642 2,298 8,986 5,845 1,746 2,659 1,957 884,293 17,946 94,601 2,616 13,981 8,917 113,553 1,693 3,539 2,346,737 5,262,056 4,099 2,027 2,848 2,845
371517 371518 371524 371525 371526 371531 371534 371533 371537 371540 371542 371553 371557 371558 371567 371568 371577 371568 371577 371586 371577 371592 371592 371595 371595 371591 371592 371595 37159 3	2 2 2 2 2 2 2 2 2 2 2 2 2 2 2 2 2 2 2	ARLINGTON TELEPHONE COMPANY ELSIE COMMUNICATIONS, INC. BLAIR TELEPHONE COMPANY THREE RIVER TELCO CAMBRIDGE TELEPHONE COMPANY - NE CLARKS TELEPHONE COMPANY COZAD TELEPHONE COMPANY CURTIS TELEPHONE COMPANY DALTON TEL. CO.,INC. DILLER TELEPHONE COMPANY EASTERN NEBRASKA TELEPHONE COMPANY GLENWOOD TELEPHONE MEMBERSHIP CORP. NEBRASKA (CONT.) HARTMAN TELEPHONE EXCHANGES INC. HEMINGFORD COOP. TELEPHONE COMPANY KEYSTONE-ARTHUR TELEPHONE COMPANY ALIANT COMMUNICATIONS CO. NEBRASKA CENTRAL TELEPHONE COMPANY GREAT PLAINS COMMUNICATIONS, INC. ROCK COUNTY TEL. CO. SOUTHEAST NEBRASKA TEL. CO. STANTON TEL. CO.,INC. UNITED TELEPHONE CO. OF THE WEST-NE WAUNETA TEL. CO. BENKELMAN TELEPHONE COMPANY INC. NORTHWESTERN BELL-NEBRASKA  NEVADA FILER MUTUAL TELEPHONE COMPANY - NV CENTURYTEL OF THE GEM STATE-NV RURAL TELEPHONE COMPANY, INC., NV CONTEL OF CALIFORNIA - NEVADA	2,219 0 24,820 2,948 3,235 1,708 7,682 1,849 3,822 2,008 7,588 5,289 1,559 2,312 1,892 678,875 12,987 68,198 2,029 59,808 6,934 83,384 1,607 3,911 1,775,899 4,276,722 2,613 2,235 3,423 664 163,066	2,306 0 30,722 3,380 3,518 1,876 8,450 2,143 4,294 2,163 8,668 5,794 1,687 2,432 1,790 741,092 15,483 71,870 2,455 76,386 8,566 86,811 1,602 3,792 1,891,016 4,371,514 4,677 2,751 3,983 278 163,066	2,169 886 29,360 3,567 3,668 1,956 7,997 2,452 4,561 2,807 8,507 5,845 1,735 2,746 1,768 773,999 21,590 78,828 2,494 74,667 9,502 91,480 1,651 3,616 2,098,187 4,772,339 4,103 2,000 4,660 221 163,066	2,053 942 28,227 2,935 3,675 2,252 7,938 2,438 4,642 2,298 8,986 5,845 1,746 2,659 1,957 884,293 17,946 94,601 2,616 13,981 8,917 113,553 1,693 3,539 2,346,737 5,262,056 4,099 2,027 2,848 2,845 163,066
371517 371518 371524 371525 371526 371531 371534 371536 371537 371540 371542 371553 371557 371558 371567 371568 371574 371577 371586 371579 371595 371597 372455 375143 TOTAL 552220 552223 552234 552302 552348	2 2 2 2 2 2 2 2 2 2 2 2 2 2 2 2 2 2 2	ARLINGTON TELEPHONE COMPANY ELSIE COMMUNICATIONS, INC. BLAIR TELEPHONE COMPANY THREE RIVER TELCO CAMBRIDGE TELEPHONE COMPANY - NE CLARKS TELEPHONE COMPANY COZAD TELEPHONE COMPANY CURTIS TELEPHONE COMPANY DALTON TEL. CO.,INC.  DILLER TELEPHONE COMPANY EASTERN NEBRASKA TELEPHONE COMPANY GLENWOOD TELEPHONE MEMBERSHIP CORP.  NEBRASKA (CONT.) HARTMAN TELEPHONE EXCHANGES INC. HEMINGFORD COOP. TELEPHONE COMPANY KEYSTONE-ARTHUR TELEPHONE COMPANY ALIANT COMMUNICATIONS CO.  NEBRASKA CENTRAL TELEPHONE COMPANY GREAT PLAINS COMMUNICATIONS, INC. ROCK COUNTY TEL. CO. SOUTHEAST NEBRASKA TEL. CO. STANTON TEL. CO.,INC. UNITED TELEPHONE CO. OF THE WEST-NE WAUNETA TEL. CO. BENKELMAN TELEPHONE COMPANY INC. NORTHWESTERN BELL-NEBRASKA  NEVADA  FILER MUTUAL TELEPHONE COMPANY - NV CENTURYTEL OF THE GEM STATE-NV RURAL TELEPHONE COMPANY, INC., NV CONTEL OF CALIFORNIA - NEVADA CENTRAL TELEPHONE COMPANY - NV BEEHIVE TELEPHONE COMPANY, INC., NV	2,219 0 24,820 2,948 3,235 1,708 7,682 1,849 3,822 2,008 7,588 5,289 1,559 2,312 1,892 678,875 12,987 68,198 2,029 59,808 6,934 83,384 1,607 3,911 1,775,899 4,276,722 2,613 2,235 3,423 664 163,066 2,728,000	2,306 0 30,722 3,380 3,518 1,876 8,450 2,143 4,294 2,163 8,668 5,794 1,687 2,432 1,790 741,092 15,483 71,870 2,455 76,386 8,566 86,811 1,602 3,792 1,891,016 4,371,514 4,677 2,751 3,983 278 163,066 2,709,247	2,169 886 29,360 3,567 3,668 1,956 7,997 2,452 4,561 2,807 8,507 5,845 1,735 2,746 1,768 773,999 21,590 78,828 2,494 74,667 9,502 91,480 1,651 3,616 2,098,187 4,772,339 4,103 2,000 4,660 221 163,066 2,998,866	2,053 942 28,227 2,935 3,675 2,252 7,938 2,438 4,642 2,298 8,986 5,845 1,746 2,659 1,957 884,293 17,946 94,601 2,616 13,981 8,917 113,553 1,693 3,539 2,346,737 5,262,056 4,099 2,027 2,848 2,848 2,845 163,066 3,806,068
371517 371518 371524 371525 371526 371531 371534 371537 371540 371542 371553 371557 371558 371557 371568 371574 371577 371586 371577 371586 371579 371597 371595 371597 372455 375143 TOTAL 552220 552233 552234 552349	2 2 2 2 2 2 2 2 2 2 2 2 2 2 2 2 2 2 2	ARLINGTON TELEPHONE COMPANY ELSIE COMMUNICATIONS, INC. BLAIR TELEPHONE COMPANY THREE RIVER TELCO CAMBRIDGE TELEPHONE COMPANY - NE CLARKS TELEPHONE COMPANY COZAD TELEPHONE COMPANY COZAD TELEPHONE COMPANY CURTIS TELEPHONE COMPANY CURTIS TELEPHONE COMPANY DALTON TEL. CO.,INC. DILLER TELEPHONE COMPANY EASTERN NEBRASKA TELEPHONE COMPANY GLENWOOD TELEPHONE MEMBERSHIP CORP.  NEBRASKA (CONT.) HARTMAN TELEPHONE EXCHANGES INC. HEMINGFORD COOP. TELEPHONE COMPANY KEYSTONE-ARTHUR TELEPHONE COMPANY KEYSTONE-ARTHUR TELEPHONE COMPANY GREAT PLAINS COMMUNICATIONS, INC. ROCK COUNTY TEL. CO. SOUTHEAST NEBRASKA TEL. CO. STANTON TEL. CO.,INC. UNITED TELEPHONE CO. OF THE WEST-NE WAUNETA TEL. CO. BENKELMAN TELEPHONE COMPANY INC. NORTHWESTERN BELL-NEBRASKA  NEVADA FILER MUTUAL TELEPHONE COMPANY - NV CENTURYTEL OF THE GEM STATE-NV RURAL TELEPHONE COMPANY, INC., NV CONTEL OF CALIFORNIA - NEVADA CENTRAL TELEPHONE COMPANY, INC., NV CONTEL OF CALIFORNIA - NEVADA CENTRAL TELEPHONE COMPANY - NV BEEHIVE TELEPHONE COMPANY, INC., NV CONTEL OF CALIFORNIA - NEVADA CENTRAL TELEPHONE COMPANY - NEVADA CHURCHILL CO. TEL. & TEL. SYSTEM	2,219 0 24,820 2,948 3,235 1,708 7,682 1,849 3,822 2,008 7,588 5,289 1,559 2,312 1,892 678,875 12,987 68,198 2,029 59,808 6,934 83,384 1,607 3,911 1,775,899 4,276,722 2,613 2,235 3,423 664 163,066 2,728,000 62,071	2,306 0 30,722 3,380 3,518 1,876 8,450 2,143 4,294 2,163 8,668 5,794 1,687 2,432 1,790 741,092 15,483 71,870 2,455 76,386 8,566 86,811 1,602 3,792 1,891,016 4,371,514 4,677 2,751 3,983 278 163,066 2,709,247 70,402	2,169 886 29,360 3,567 3,668 1,956 7,997 2,452 4,561 2,807 8,507 5,845 1,735 2,746 1,768 773,999 21,590 78,828 2,494 74,667 9,502 91,480 1,651 3,616 2,098,187 4,772,339 4,103 2,000 4,660 221 163,066 2,998,866 77,105	2,053 942 28,227 2,935 3,675 2,252 7,938 2,438 4,642 2,298 8,986 5,845 1,746 2,659 1,957 884,293 17,946 94,601 2,616 13,981 8,917 113,553 1,693 3,539 2,346,737 5,262,056 4,099 2,027 2,848 2,845 163,066 3,806,068 77,979
371517 371518 371524 371525 371526 371531 371534 371536 371537 371540 371542 371553 371557 371558 371557 371568 371577 371586 371577 371586 371577 371586 371577 371586 371577 371586 371577 371586 371577 371586 371577 371586 371577 371586 371577 371586 371577 371586 371577 371586 371577 371586 371577 371586 371591 371592 371597 372455 375143 TOTAL 552220 552233 552234 552349 552351	2 2 2 2 2 2 2 2 2 2 2 2 2 2 2 2 2 2 2	ARLINGTON TELEPHONE COMPANY ELSIE COMMUNICATIONS, INC. BLAIR TELEPHONE COMPANY THREE RIVER TELCO CAMBRIDGE TELEPHONE COMPANY - NE CLARKS TELEPHONE COMPANY COZAD TELEPHONE COMPANY COZAD TELEPHONE COMPANY CURTIS TELEPHONE COMPANY DALTON TEL. CO.,INC. DILLER TELEPHONE COMPANY EASTERN NEBRASKA TELEPHONE COMPANY GLENWOOD TELEPHONE MEMBERSHIP CORP. NEBRASKA (CONT.) HARTMAN TELEPHONE EXCHANGES INC. HEMINGFORD COOP. TELEPHONE COMPANY KEYSTONE-ARTHUR TELEPHONE COMPANY ALIANT COMMUNICATIONS CO. NEBRASKA CENTRAL TELEPHONE COMPANY GREAT PLAINS COMMUNICATIONS, INC. ROCK COUNTY TEL. CO. SOUTHEAST NEBRASKA TEL. CO. STANTON TEL. CO.,INC. UNITED TELEPHONE CO. OF THE WEST-NE WAUNETA TEL. CO. BENKELMAN TELEPHONE COMPANY INC. NORTHWESTERN BELL-NEBRASKA  NEVADA FILER MUTUAL TELEPHONE COMPANY - NV CENTURYTEL OF THE GEM STATE-NV RURAL TELEPHONE COMPANY - NV BEEHIVE TELEPHONE COMPANY - NV BEEHIVE TELEPHONE COMPANY , INC., NV CONTEL OF CALIFORNIA - NEVADA CENTRAL TELEPHONE COMPANY - NEVADA CHURCHILL CO. TEL. & TEL. SYSTEM LINCOLN COUNTY TELEPHONE SYSTEM INC.	2,219 0 24,820 2,948 3,235 1,708 7,682 1,849 3,822 2,008 7,588 5,289 1,559 2,312 1,892 678,875 12,987 68,198 2,029 59,808 6,934 83,384 1,607 3,911 1,775,899 4,276,722 2,613 2,235 3,423 664 163,066 2,728,000 62,071 6,449	2,306 0 30,722 3,380 3,518 1,876 8,450 2,143 4,294 2,163 8,668 5,794 1,687 2,432 1,790 741,092 15,483 71,870 2,455 76,386 8,566 86,811 1,602 3,792 1,891,016 4,371,514 4,677 2,751 3,983 278 163,066 2,709,247 70,402 6,916	2,169 886 29,360 3,567 3,668 1,956 7,997 2,452 4,561 2,807 8,507 5,845 1,735 2,746 1,768 773,999 21,590 78,828 2,494 74,667 9,502 91,480 1,651 3,616 2,098,187 4,772,339 4,103 2,000 4,660 221 163,066 2,998,866 77,105 8,854	2,053 942 28,227 2,935 3,675 2,252 7,938 2,438 4,642 2,298 8,986 5,845 1,746 2,659 1,957 884,293 17,946 94,601 2,616 13,981 8,917 113,553 1,693 3,539 2,346,737 5,262,056 4,099 2,027 2,848 2,845 163,066 3,806,068 77,979 8,472
371517 371518 371524 371525 371526 371531 371534 371536 371537 371540 371542 371553 371557 371558 371567 371568 371577 371586 371577 371586 371577 371592 371592 371595 371597 372455 37591 371597 372455 37591 37592 37	2 2 2 2 2 2 2 2 2 2 2 2 2 2 2 2 2 2 2	ARLINGTON TELEPHONE COMPANY ELSIE COMMUNICATIONS, INC. BLAIR TELEPHONE COMPANY THREE RIVER TELCO CAMBRIDGE TELEPHONE COMPANY - NE CLARKS TELEPHONE COMPANY COZAD TELEPHONE COMPANY COZAD TELEPHONE COMPANY CURTIS TELEPHONE COMPANY DALTON TEL. CO.,INC. DILLER TELEPHONE COMPANY EASTERN NEBRASKA TELEPHONE COMPANY GLENWOOD TELEPHONE MEMBERSHIP CORP. NEBRASKA (CONT.) HARTMAN TELEPHONE EXCHANGES INC. HEMINGFORD COOP. TELEPHONE COMPANY KEYSTONE-ARTHUR TELEPHONE COMPANY ALIANT COMMUNICATIONS CO. NEBRASKA CENTRAL TELEPHONE COMPANY GREAT PLAINS COMMUNICATIONS, INC. ROCK COUNTY TEL. CO. SOUTHEAST NEBRASKA TEL. CO. STANTON TEL. CO.,INC. UNITED TELEPHONE CO. OF THE WEST-NE WAUNETA TEL. CO. BENKELMAN TELEPHONE COMPANY INC. NORTHWESTERN BELL-NEBRASKA  NEVADA FILER MUTUAL TELEPHONE COMPANY - NV CENTURYTEL OF THE GEM STATE-NV RURAL TELEPHONE COMPANY - NV BEEHIVE TELEPHONE COMPANY, INC., NV CONTEL OF CALIFORNIA - NEVADA CENTRAL TELEPHONE COMPANY - NEVADA CHURCHILL CO. TEL. & TEL. SYSTEM LINCOLN COUNTY TELEPHONE SYSTEM INC. MOAPA VALLEY TELEPHONE COMPANY	2,219 0 24,820 2,948 3,235 1,708 7,682 1,849 3,822 2,008 7,588 5,289 1,559 2,312 1,892 678,875 12,987 68,198 2,029 59,808 6,934 83,384 1,607 3,911 1,775,899 4,276,722 2,613 2,235 3,423 664 163,066 2,728,000 62,071 6,449 10,159	2,306 0 30,722 3,380 3,518 1,876 8,450 2,143 4,294 2,163 8,668 5,794 1,687 2,432 1,790 741,092 15,483 71,870 2,455 76,386 8,566 86,811 1,602 3,792 1,891,016 4,371,514 4,677 2,751 3,983 278 163,066 2,709,247 70,402 6,916 11,918	2,169 886 29,360 3,567 3,668 1,956 7,997 2,452 4,561 2,807 8,507 5,845 1,735 2,746 1,768 773,999 21,590 78,828 2,494 74,667 9,502 91,480 1,651 3,616 2,098,187 4,772,339 4,103 2,000 4,660 2,298,866 77,105 8,854 13,636	2,053 942 28,227 2,935 3,675 2,252 7,938 2,438 4,642 2,298 8,986 5,845 1,746 2,659 1,957 884,293 17,946 94,601 2,616 13,981 8,917 113,553 1,693 3,539 2,346,737 5,262,056 4,099 2,027 2,848 2,845 163,066 3,806,068 77,979 8,472 14,788
371517 371518 371524 371525 371526 371531 371534 371536 371537 371540 371542 371553 371557 371558 371557 371568 371577 371586 371577 371586 371577 371586 371577 371586 371577 371586 371577 371586 371577 371586 371577 371586 371577 371586 371577 371586 371577 371586 371577 371586 371577 371586 371577 371586 371591 371592 371597 372455 375143 TOTAL 552220 552233 552234 552349 552351	2 2 2 2 2 2 2 2 2 2 2 2 2 2 2 2 2 2 2	ARLINGTON TELEPHONE COMPANY ELSIE COMMUNICATIONS, INC. BLAIR TELEPHONE COMPANY THREE RIVER TELCO CAMBRIDGE TELEPHONE COMPANY - NE CLARKS TELEPHONE COMPANY COZAD TELEPHONE COMPANY COZAD TELEPHONE COMPANY CURTIS TELEPHONE COMPANY DALTON TEL. CO.,INC. DILLER TELEPHONE COMPANY EASTERN NEBRASKA TELEPHONE COMPANY GLENWOOD TELEPHONE MEMBERSHIP CORP. NEBRASKA (CONT.) HARTMAN TELEPHONE EXCHANGES INC. HEMINGFORD COOP. TELEPHONE COMPANY KEYSTONE-ARTHUR TELEPHONE COMPANY ALIANT COMMUNICATIONS CO. NEBRASKA CENTRAL TELEPHONE COMPANY GREAT PLAINS COMMUNICATIONS, INC. ROCK COUNTY TEL. CO. SOUTHEAST NEBRASKA TEL. CO. STANTON TEL. CO.,INC. UNITED TELEPHONE CO. OF THE WEST-NE WAUNETA TEL. CO. BENKELMAN TELEPHONE COMPANY INC. NORTHWESTERN BELL-NEBRASKA  NEVADA FILER MUTUAL TELEPHONE COMPANY - NV CENTURYTEL OF THE GEM STATE-NV RURAL TELEPHONE COMPANY - NV BEEHIVE TELEPHONE COMPANY - NV BEEHIVE TELEPHONE COMPANY , INC., NV CONTEL OF CALIFORNIA - NEVADA CENTRAL TELEPHONE COMPANY - NEVADA CHURCHILL CO. TEL. & TEL. SYSTEM LINCOLN COUNTY TELEPHONE SYSTEM INC.	2,219 0 24,820 2,948 3,235 1,708 7,682 1,849 3,822 2,008 7,588 5,289 1,559 2,312 1,892 678,875 12,987 68,198 2,029 59,808 6,934 83,384 1,607 3,911 1,775,899 4,276,722 2,613 2,235 3,423 664 163,066 2,728,000 62,071 6,449	2,306 0 30,722 3,380 3,518 1,876 8,450 2,143 4,294 2,163 8,668 5,794 1,687 2,432 1,790 741,092 15,483 71,870 2,455 76,386 8,566 86,811 1,602 3,792 1,891,016 4,371,514 4,677 2,751 3,983 278 163,066 2,709,247 70,402 6,916	2,169 886 29,360 3,567 3,668 1,956 7,997 2,452 4,561 2,807 8,507 5,845 1,735 2,746 1,768 773,999 21,590 78,828 2,494 74,667 9,502 91,480 1,651 3,616 2,098,187 4,772,339 4,103 2,000 4,660 221 163,066 2,998,866 77,105 8,854	2,053 942 28,227 2,935 3,675 2,252 7,938 2,438 4,642 2,298 8,986 5,845 1,746 2,659 1,957 884,293 17,946 94,601 2,616 13,981 8,917 113,553 1,693 3,539 2,346,737 5,262,056 4,099 2,027 2,848 2,845 163,066 3,806,068 77,979 8,472
371517 371518 371524 371525 371526 371531 371534 371536 371537 371540 371542 371553 371557 371558 371567 371568 371577 371586 371577 371586 371577 371592 371592 371595 371597 372455 37591 371597 372455 37591 37592 37	2 2 2 2 2 2 2 2 2 2 2 2 2 2 2 2 2 2 2	ARLINGTON TELEPHONE COMPANY ELSIE COMMUNICATIONS, INC. BLAIR TELEPHONE COMPANY THREE RIVER TELCO CAMBRIDGE TELEPHONE COMPANY - NE CLARKS TELEPHONE COMPANY COZAD TELEPHONE COMPANY COZAD TELEPHONE COMPANY CURTIS TELEPHONE COMPANY DALTON TEL. CO.,INC. DILLER TELEPHONE COMPANY EASTERN NEBRASKA TELEPHONE COMPANY GLENWOOD TELEPHONE MEMBERSHIP CORP. NEBRASKA (CONT.) HARTMAN TELEPHONE EXCHANGES INC. HEMINGFORD COOP. TELEPHONE COMPANY KEYSTONE-ARTHUR TELEPHONE COMPANY ALIANT COMMUNICATIONS CO. NEBRASKA CENTRAL TELEPHONE COMPANY GREAT PLAINS COMMUNICATIONS, INC. ROCK COUNTY TEL. CO. SOUTHEAST NEBRASKA TEL. CO. STANTON TEL. CO.,INC. UNITED TELEPHONE CO. OF THE WEST-NE WAUNETA TEL. CO. BENKELMAN TELEPHONE COMPANY INC. NORTHWESTERN BELL-NEBRASKA  NEVADA FILER MUTUAL TELEPHONE COMPANY - NV CENTURYTEL OF THE GEM STATE-NV RURAL TELEPHONE COMPANY - NV BEEHIVE TELEPHONE COMPANY, INC., NV CONTEL OF CALIFORNIA - NEVADA CENTRAL TELEPHONE COMPANY - NEVADA CHURCHILL CO. TEL. & TEL. SYSTEM LINCOLN COUNTY TELEPHONE SYSTEM INC. MOAPA VALLEY TELEPHONE COMPANY	2,219 0 24,820 2,948 3,235 1,708 7,682 1,849 3,822 2,008 7,588 5,289 1,559 2,312 1,892 678,875 12,987 68,198 2,029 59,808 6,934 83,384 1,607 3,911 1,775,899 4,276,722 2,613 2,235 3,423 664 163,066 2,728,000 62,071 6,449 10,159	2,306 0 30,722 3,380 3,518 1,876 8,450 2,143 4,294 2,163 8,668 5,794 1,687 2,432 1,790 741,092 15,483 71,870 2,455 76,386 8,566 86,811 1,602 3,792 1,891,016 4,371,514 4,677 2,751 3,983 278 163,066 2,709,247 70,402 6,916 11,918	2,169 886 29,360 3,567 3,668 1,956 7,997 2,452 4,561 2,807 8,507 5,845 1,735 2,746 1,768 773,999 21,590 78,828 2,494 74,667 9,502 91,480 1,651 3,616 2,098,187 4,772,339 4,103 2,000 4,660 2,298,866 77,105 8,854 13,636	2,053 942 28,227 2,935 3,675 2,252 7,938 2,438 4,642 2,298 8,986 5,845 1,746 2,659 1,957 884,293 17,946 94,601 2,616 13,981 8,917 113,553 1,693 3,539 2,346,737 5,262,056 4,099 2,027 2,848 2,845 163,066 3,806,068 77,979 8,472 14,788
371517 371518 371524 371525 371526 371531 371534 371537 371537 371540 371553 371557 371558 371557 371558 371577 371558 371577 371586 371577 371586 371577 371592 371592 371595 371591 371592 371595 371591 371592 371595 371591 371592 371595 371597 372455 375143 TOTAL 552220 552234 552334 552349 552351 552353 552356	2 2 2 2 2 2 2 2 2 2 2 2 2 2 2 2 2 2 2	ARLINGTON TELEPHONE COMPANY ELSIE COMMUNICATIONS, INC. BLAIR TELEPHONE COMPANY THREE RIVER TELCO CAMBRIDGE TELEPHONE COMPANY - NE CLARKS TELEPHONE COMPANY COZAD TELEPHONE COMPANY CURTIS TELEPHONE COMPANY DALTON TEL. CO.,INC. DILLER TELEPHONE COMPANY EASTERN NEBRASKA TELEPHONE COMPANY GLENWOOD TELEPHONE MEMBERSHIP CORP.  NEBRASKA (CONT.) HARTMAN TELEPHONE EXCHANGES INC. HEMINGFORD COOP. TELEPHONE COMPANY KEYSTONE-ARTHUR TELEPHONE COMPANY ALIANT COMMUNICATIONS CO. NEBRASKA CENTRAL TELEPHONE COMPANY GREAT PLAINS COMMUNICATIONS, INC. ROCK COUNTY TEL. CO. SOUTHEAST NEBRASKA TEL. CO. STANTON TEL. CO.,INC. UNITED TELEPHONE CO. OF THE WEST-NE WAUNETA TEL. CO. BENKELMAN TELEPHONE COMPANY INC. NORTHWESTERN BELL-NEBRASKA  NEVADA FILER MUTUAL TELEPHONE COMPANY - NV CENTURYTEL OF THE GEM STATE-NV RURAL TELEPHONE COMPANY - NV DEBEHIVE TELEPHONE COMPANY INC., NV CONTEL OF CALIFORNIA - NEVADA CENTRAL TELEPHONE COMPANY - NEBEHIVE TELEPHONE COMPANY - NEBEHIVE TELEPHONE COMPANY - NV DEBEHIVE TELEPHONE COMPANY - NV DEBEHIVE TELEPHONE COMPANY - NV DEBEHIVE TELEPHONE COMPANY - NV DECNTRAL TELEPHONE COMPANY - NEVADA CENTRAL TELEPHONE COMPANY - NEVADA CHURCHILL CO. TEL. & TEL. SYSTEM LINCOLN COUNTY TELEPHONE SYSTEM INC. MOAPA VALLEY TELEPHONE COMPANY RIO VIRGIN TELEPHONE COMPANY	2,219 0 24,820 2,948 3,235 1,708 7,682 1,849 3,822 2,008 7,588 5,289 1,559 2,312 1,892 678,875 12,987 68,198 2,029 59,808 6,934 83,384 1,607 3,911 1,775,899 4,276,722 2,613 2,235 3,423 664 163,066 2,728,000 62,071 6,449 10,159 22,766	2,306 0 30,722 3,380 3,518 1,876 8,450 2,143 4,294 2,163 8,668 5,794 1,687 2,432 1,790 741,092 15,483 71,870 2,455 76,386 8,566 86,811 1,602 3,792 1,891,016 4,371,514 4,677 2,751 3,983 278 163,066 2,709,247 70,402 6,916 11,918 22,670	2,169 886 29,360 3,567 3,668 1,956 7,997 2,452 4,561 2,807 8,507 5,845 1,735 2,746 1,768 773,999 21,590 78,828 2,494 74,667 9,502 91,480 1,651 3,616 2,098,187 4,772,339 4,103 2,000 4,660 221 163,066 2,998,866 77,105 8,854 13,636 27,180	2,053 942 28,227 2,935 3,675 2,252 7,938 2,438 4,642 2,298 8,986 5,845 1,746 2,659 1,957 884,293 17,946 94,601 2,616 13,981 8,917 113,553 1,693 3,539 2,346,737 5,262,056 4,099 2,027 2,848 2,845 163,066 3,806,068 77,979 8,472 14,788 29,817

		BY STUDY AREA (IN THOUSANDS	)			
SACODE	TYPE	NAME	1995	1996	1997	1998
DITCODE			1,,,,	1,,,0	1,,,,	1,,,0
554432	2	CITIZENS TELECOMMUNICATIONS OF NEVADA-SOUTH	9,453	9.290	6,850	9.578
555173	1	NEVADA BELL	1,176,318	. ,	,	- ,
333173	1	NEVADA DELL	1,170,316	1,264,637	1,323,727	1,008,361
TOTAL		NEW HAMPSHIRE	3,192,844	3,423,222	3,708,180	4,089,959
			, ,			
120038	2	BRETTON WOODS TEL. CO.	1,411	1,441	1,441	1,571
120039	2	GRANITE STATE TEL., INC.	33,828	35,878	37,703	41,392
120040	2	CHICHESTER TEL. CO.	4,460	4,921	6,152	7,944
120045	2	KEARSARGE TEL. CO.	27,381	29,997	32,351	33,047
120046	2	MERIDEN TEL. CO.	3,324	3,525	3,405	3,832
120047	2	MERRIMACK COUNTY TEL. CO.	23,244	24,111	26,427	33,231
120049	2	UNION TEL. CO.	16,731	20,312	23,438	23,038
120050	2	WILTON TEL. CO NH	13,023	13,172	14,355	16,400
123321	2	MCTA, INC.	23,710	28,128	31,241	54,332
125113	1	NEW ENGLAND TELNH	3,045,730	3,261,738	3,531,667	3,875,171
mom . r		NEW IEDGEV	21.010.120	22.252.050	22 022 221	21 202 000
TOTAL		NEW JERSEY	21,818,120	23,352,859	23,822,221	24,392,099
160135	2	WARWICK VALLEY TEL. CONJ	25,260	27,378	28,022	28,022
160138	1	UNITED TEL. CO. OF NJ, INC.	616,860	647,317	701,147	1,067,802
165120	1	NEW JERSEY BELL	21,176,000	22,678,164	23,093,052	23,296,275
TOTAL		NEW MEXICO	3,143,088	3,397,273	3,704,558	3,759,285
492066	2	DELL TELEPHONE CO-OP. INCNM	898	963	1,185	1,238
492080	1	GTE SOUTHWEST INC NEW MEXICO	131,100	139,024	307,202	285,642
492176	2	VALLEY TELEPHONE COOPERATIVE INC-NM	5,628	6,762	6,191	7,243
492177	2	CONTEL OF THE WEST - NEW MEXICO	72,312	76,303	88,181	92
492259	2	BACA VALLEY TEL. CO.	2,576	2,748	2,890	3,373
492262	2	E.N.M.R. TEL COOP. INCNM	48,591	44,908	48,883	51,834
492263	2	LA JICARITA RURAL TEL. COOP. INC.	4,666	4,963	5,602	7,227
492264	2	LEACO RURAL TEL. COOPERATIVE INC.	3,499	4,604	7,645	7,938
492265	2	TULAROSA BASIN TELEPHONE COMPANY, INC.	0	6,023	16,327	16,519
492268	2	WESTERN NEW MEXICO TEL. CO., INC.	21,052	32,350	27,020	27,826
492270	2	PENASCO VALLEY TEL. COOPERATIVE INC.	11,197	13,099	10,851	10,883
492272	2	ROOSEVELT COUNTY RURAL TEL. COOP.,INC.	6,214	6,612	8,340	12,432
492274	2	CENTURY TELEPHONE OF SOUTHWEST, INCNM	17,777	17,791	18,121	18,106
494449	2	NAVAJO COMMUNICATIONS CO INC-NM	17,060	18,357	18,357	22,073
495105	1	MOUNTAIN BELL-NEW MEXICO	2,800,518	3,022,766	3,137,761	3,286,857
TOTAL		NEW YORK	35,765,470	38,702,236	39,685,739	39,373,779
150071	2	ARMSTRONG TEL. CONY	0	7,972	7,555	6,308
	2 2	ARMSTRONG TEL. CONY AU SABLE VALLEY TEL. CO. INC.	0 13,237	7,972 12,683	7,555 12,133	6,308 15,955
150071						
150071 150072 150073	2 2	AU SABLE VALLEY TEL. CO. INC. BERKSHIRE TEL. CORP.	13,237 15,661	12,683 17,233	12,133 18,023	15,955 19,021
150071 150072 150073 150077	2 2 2	AU SABLE VALLEY TEL. CO. INC. BERKSHIRE TEL. CORP. CHAMPLAIN TEL. CO.	13,237 15,661 17,937	12,683 17,233 19,089	12,133 18,023 21,532	15,955 19,021 21,900
150071 150072 150073 150077 150078	2 2 2 2	AU SABLE VALLEY TEL. CO. INC. BERKSHIRE TEL. CORP. CHAMPLAIN TEL. CO. CHAUTAUQUA & ERIE TEL. CORP.	13,237 15,661 17,937 29,990	12,683 17,233 19,089 31,170	12,133 18,023 21,532 31,213	15,955 19,021 21,900 32,836
150071 150072 150073 150077 150078 150079	2 2 2 2 2	AU SABLE VALLEY TEL. CO. INC. BERKSHIRE TEL. CORP. CHAMPLAIN TEL. CO. CHAUTAUQUA & ERIE TEL. CORP. CHAZY & WESTPORT TEL. CORP.	13,237 15,661 17,937 29,990 9,833	12,683 17,233 19,089 31,170 9,536	12,133 18,023 21,532 31,213 9,269	15,955 19,021 21,900 32,836 9,663
150071 150072 150073 150077 150078	2 2 2 2	AU SABLE VALLEY TEL. CO. INC. BERKSHIRE TEL. CORP. CHAMPLAIN TEL. CO. CHAUTAUQUA & ERIE TEL. CORP. CHAZY & WESTPORT TEL. CORP. CITIZENS TEL. CO. OF HAMMOND, NY	13,237 15,661 17,937 29,990	12,683 17,233 19,089 31,170	12,133 18,023 21,532 31,213	15,955 19,021 21,900 32,836
150071 150072 150073 150077 150078 150079 150081	2 2 2 2 2 2 2	AU SABLE VALLEY TEL. CO. INC. BERKSHIRE TEL. CORP. CHAMPLAIN TEL. CO. CHAUTAUQUA & ERIE TEL. CORP. CHAZY & WESTPORT TEL. CORP. CITIZENS TEL. CO. OF HAMMOND, NY NEW YORK (CONT.)	13,237 15,661 17,937 29,990 9,833 2,767	12,683 17,233 19,089 31,170 9,536 2,447	12,133 18,023 21,532 31,213 9,269 2,642	15,955 19,021 21,900 32,836 9,663 3,346
150071 150072 150073 150077 150078 150079 150081	2 2 2 2 2 2 2 2	AU SABLE VALLEY TEL. CO. INC. BERKSHIRE TEL. CORP. CHAMPLAIN TEL. CO. CHAUTAUQUA & ERIE TEL. CORP. CHAZY & WESTPORT TEL. CORP. CITIZENS TEL. CO. OF HAMMOND, NY NEW YORK (CONT.) TACONIC TEL. CORP.	13,237 15,661 17,937 29,990 9,833 2,767	12,683 17,233 19,089 31,170 9,536 2,447	12,133 18,023 21,532 31,213 9,269 2,642	15,955 19,021 21,900 32,836 9,663 3,346
150071 150072 150073 150077 150078 150079 150081	2 2 2 2 2 2 2 2 2	AU SABLE VALLEY TEL. CO. INC. BERKSHIRE TEL. CORP. CHAMPLAIN TEL. CO. CHAUTAUQUA & ERIE TEL. CORP. CHAZY & WESTPORT TEL. CORP. CITIZENS TEL. CO. OF HAMMOND, NY NEW YORK (CONT.) TACONIC TEL. CORP. CROWN POINT TEL. CORP.	13,237 15,661 17,937 29,990 9,833 2,767	12,683 17,233 19,089 31,170 9,536 2,447 87,686 1,932	12,133 18,023 21,532 31,213 9,269 2,642 72,678 1,996	15,955 19,021 21,900 32,836 9,663 3,346 80,345 2,087
150071 150072 150073 150077 150078 150079 150081 150084 150085 150089	2 2 2 2 2 2 2 2 2 2 2 2 2 2 2 2 2 2 2	AU SABLE VALLEY TEL. CO. INC. BERKSHIRE TEL. CORP. CHAMPLAIN TEL. CO. CHAUTAUQUA & ERIE TEL. CORP. CHAZY & WESTPORT TEL. CORP. CITIZENS TEL. CO. OF HAMMOND, NY NEW YORK (CONT.) TACONIC TEL. CORP. CROWN POINT TEL. CORP. DEPOSIT TELEPHONE CO. INC.	13,237 15,661 17,937 29,990 9,833 2,767 96,983 1,875 18,919	12,683 17,233 19,089 31,170 9,536 2,447 87,686 1,932 19,318	12,133 18,023 21,532 31,213 9,269 2,642 72,678 1,996 19,902	15,955 19,021 21,900 32,836 9,663 3,346 80,345 2,087 20,593
150071 150072 150073 150077 150078 150079 150081 150084 150085 150089 150091	2 2 2 2 2 2 2 2 2 2 2 2 2 2 2 2 2 2 2	AU SABLE VALLEY TEL. CO. INC. BERKSHIRE TEL. CORP. CHAMPLAIN TEL. CO. CHAUTAUQUA & ERIE TEL. CORP. CHAZY & WESTPORT TEL. CORP. CITIZENS TEL. CO. OF HAMMOND, NY NEW YORK (CONT.) TACONIC TEL. CORP. CROWN POINT TEL. CORP. DEPOSIT TELEPHONE CO. INC. DUNKIRK AND FREDONIA TEL. CO.	13,237 15,661 17,937 29,990 9,833 2,767 96,983 1,875 18,919 22,357	12,683 17,233 19,089 31,170 9,536 2,447 87,686 1,932 19,318 24,486	12,133 18,023 21,532 31,213 9,269 2,642 72,678 1,996 19,902 26,144	15,955 19,021 21,900 32,836 9,663 3,346 80,345 2,087 20,593 26,804
150071 150072 150073 150077 150078 150079 150081 150084 150085 150089 150091 150092	2 2 2 2 2 2 2 2 2 2 2 2 2 2 2 2 2 2 2	AU SABLE VALLEY TEL. CO. INC. BERKSHIRE TEL. CORP. CHAMPLAIN TEL. CO. CHAUTAUQUA & ERIE TEL. CORP. CHAZY & WESTPORT TEL. CORP. CITIZENS TEL. CO. OF HAMMOND, NY NEW YORK (CONT.) TACONIC TEL. CORP. CROWN POINT TEL. CORP. DEPOSIT TELEPHONE CO. INC. DUNKIRK AND FREDONIA TEL. CO. EDWARDS TELEPHONE CO. INC.	13,237 15,661 17,937 29,990 9,833 2,767 96,983 1,875 18,919 22,357 2,777	12,683 17,233 19,089 31,170 9,536 2,447 87,686 1,932 19,318 24,486 3,307	12,133 18,023 21,532 31,213 9,269 2,642 72,678 1,996 19,902 26,144 3,510	15,955 19,021 21,900 32,836 9,663 3,346 80,345 2,087 20,593 26,804 3,976
150071 150072 150073 150077 150078 150079 150081 150084 150085 150089 150091 150092 150093	2 2 2 2 2 2 2 2 2 2 2 2 2 2 2 2 2 2 2	AU SABLE VALLEY TEL. CO. INC. BERKSHIRE TEL. CORP. CHAMPLAIN TEL. CO. CHAUTAUQUA & ERIE TEL. CORP. CHAZY & WESTPORT TEL. CORP. CITIZENS TEL. CO. OF HAMMOND, NY  NEW YORK (CONT.) TACONIC TEL. CORP. CROWN POINT TEL. CORP. DEPOSIT TELEPHONE CO. INC. DUNKIRK AND FREDONIA TEL. CO. EDWARDS TELEPHONE CO. INC. EMPIRE TELEPHONE CORP - NEW YORK	13,237 15,661 17,937 29,990 9,833 2,767 96,983 1,875 18,919 22,357 2,777 15,814	12,683 17,233 19,089 31,170 9,536 2,447 87,686 1,932 19,318 24,486 3,307 17,490	12,133 18,023 21,532 31,213 9,269 2,642 72,678 1,996 19,902 26,144 3,510 19,057	15,955 19,021 21,900 32,836 9,663 3,346 80,345 20,887 20,593 26,804 3,976 20,641
150071 150072 150073 150077 150078 150079 150081 150084 150085 150089 150091 150092 150093 150095	2 2 2 2 2 2 2 2 2 2 2 2 2 2 2 2 2 2 2	AU SABLE VALLEY TEL. CO. INC. BERKSHIRE TEL. CORP. CHAMPLAIN TEL. CO. CHAUTAUQUA & ERIE TEL. CORP. CHAZY & WESTPORT TEL. CORP. CITIZENS TEL. CO. OF HAMMOND, NY  NEW YORK (CONT.)  TACONIC TEL. CORP. CROWN POINT TEL. CORP. DEPOSIT TELEPHONE CO. INC. DUNKIRK AND FREDONIA TEL. CO. EDWARDS TELEPHONE CO. INC. EMPIRE TELEPHONE CORP - NEW YORK THE FISHERS ISLAND TEL. CO.	13,237 15,661 17,937 29,990 9,833 2,767 96,983 1,875 18,919 22,357 2,777 15,814 3,083	12,683 17,233 19,089 31,170 9,536 2,447 87,686 1,932 19,318 24,486 3,307 17,490 2,883	12,133 18,023 21,532 31,213 9,269 2,642 72,678 1,996 19,902 26,144 3,510 19,057 2,842	15,955 19,021 21,900 32,836 9,663 3,346 80,345 2,087 20,593 26,804 3,976 20,641 3,211
150071 150072 150073 150077 150078 150079 150081 150084 150085 150089 150091 150092 150093	2 2 2 2 2 2 2 2 2 2 2 2 2 2 2 2 2 2 2	AU SABLE VALLEY TEL. CO. INC. BERKSHIRE TEL. CORP. CHAMPLAIN TEL. CO. CHAUTAUQUA & ERIE TEL. CORP. CHAZY & WESTPORT TEL. CORP. CITIZENS TEL. CO. OF HAMMOND, NY  NEW YORK (CONT.) TACONIC TEL. CORP. CROWN POINT TEL. CORP. DEPOSIT TELEPHONE CO. INC. DUNKIRK AND FREDONIA TEL. CO. EDWARDS TELEPHONE CO. INC. EMPIRE TELEPHONE CORP - NEW YORK	13,237 15,661 17,937 29,990 9,833 2,767 96,983 1,875 18,919 22,357 2,777 15,814	12,683 17,233 19,089 31,170 9,536 2,447 87,686 1,932 19,318 24,486 3,307 17,490	12,133 18,023 21,532 31,213 9,269 2,642 72,678 1,996 19,902 26,144 3,510 19,057	15,955 19,021 21,900 32,836 9,663 3,346 80,345 20,887 20,593 26,804 3,976 20,641
150071 150072 150073 150077 150078 150079 150081 150084 150085 150089 150091 150092 150093 150095	2 2 2 2 2 2 2 2 2 2 2 2 2 2 2 2 2 2 2	AU SABLE VALLEY TEL. CO. INC. BERKSHIRE TEL. CORP. CHAMPLAIN TEL. CO. CHAUTAUQUA & ERIE TEL. CORP. CHAZY & WESTPORT TEL. CORP. CITIZENS TEL. CO. OF HAMMOND, NY  NEW YORK (CONT.)  TACONIC TEL. CORP. CROWN POINT TEL. CORP. DEPOSIT TELEPHONE CO. INC. DUNKIRK AND FREDONIA TEL. CO. EDWARDS TELEPHONE CO. INC. EMPIRE TELEPHONE CORP - NEW YORK THE FISHERS ISLAND TEL. CO.	13,237 15,661 17,937 29,990 9,833 2,767 96,983 1,875 18,919 22,357 2,777 15,814 3,083	12,683 17,233 19,089 31,170 9,536 2,447 87,686 1,932 19,318 24,486 3,307 17,490 2,883	12,133 18,023 21,532 31,213 9,269 2,642 72,678 1,996 19,902 26,144 3,510 19,057 2,842	15,955 19,021 21,900 32,836 9,663 3,346 80,345 2,087 20,593 26,804 3,976 20,641 3,211
150071 150072 150073 150077 150078 150079 150081 150084 150085 150089 150091 150092 150093 150095 150097	2 2 2 2 2 2 2 2 2 2 2 2 2 2 2 2 2 2 2	AU SABLE VALLEY TEL. CO. INC. BERKSHIRE TEL. CORP. CHAMPLAIN TEL. CO. CHAUTAUQUA & ERIE TEL. CORP. CHAZY & WESTPORT TEL. CORP. CITIZENS TEL. CO. OF HAMMOND, NY NEW YORK (CONT.) TACONIC TEL. CORP. CROWN POINT TEL. CORP. DEPOSIT TELEPHONE CO. INC. DUNKIRK AND FREDONIA TEL. CO. EDWARDS TELEPHONE CO. INC. EMPIRE TELEPHONE CORP - NEW YORK THE FISHERS ISLAND TEL. CO. GERMANTOWN TEL. CO., INC.	13,237 15,661 17,937 29,990 9,833 2,767 96,983 1,875 18,919 22,357 2,777 15,814 3,083 6,534	12,683 17,233 19,089 31,170 9,536 2,447 87,686 1,932 19,318 24,486 3,307 17,490 2,883 7,168	12,133 18,023 21,532 31,213 9,269 2,642 72,678 1,996 19,902 26,144 3,510 19,057 2,842 7,072	15,955 19,021 21,900 32,836 9,663 3,346 80,345 20,897 20,593 26,804 3,976 20,641 3,211 7,048
150071 150072 150073 150077 150078 150079 150081 150084 150085 150089 150091 150092 150093 150095 150097 150099	2 2 2 2 2 2 2 2 2 2 2 2 2 2 2 2 2 2 2	AU SABLE VALLEY TEL. CO. INC. BERKSHIRE TEL. CORP. CHAMPLAIN TEL. CO. CHAUTAUQUA & ERIE TEL. CORP. CHAZY & WESTPORT TEL. CORP. CITIZENS TEL. CO. OF HAMMOND, NY NEW YORK (CONT.)  TACONIC TEL. CORP. CROWN POINT TEL. CORP. DEPOSIT TELEPHONE CO. INC. DUNKIRK AND FREDONIA TEL. CO. EDWARDS TELEPHONE CO. INC. EMPIRE TELEPHONE CORP - NEW YORK THE FISHERS ISLAND TEL. CO. GERMANTOWN TEL. CO., INC. HANCOCK TEL. CONY	13,237 15,661 17,937 29,990 9,833 2,767 96,983 1,875 18,919 22,357 2,777 15,814 3,083 6,534 4,958	12,683 17,233 19,089 31,170 9,536 2,447 87,686 1,932 19,318 24,486 3,307 17,490 2,883 7,168 4,019	12,133 18,023 21,532 31,213 9,269 2,642 72,678 1,996 19,902 26,144 3,510 19,057 2,842 7,072 4,425	15,955 19,021 21,900 32,836 9,663 3,346 80,345 20,593 26,804 3,976 20,641 3,211 7,048 4,731
150071 150072 150073 150077 150078 150079 150081 150084 150085 150089 150091 150092 150093 150095 150097 150099 150100 150104	2 2 2 2 2 2 2 2 2 2 2 2 2 2 2 2 2 2 2	AU SABLE VALLEY TEL. CO. INC. BERKSHIRE TEL. CORP. CHAMPLAIN TEL. CO. CHAUTAUQUA & ERIE TEL. CORP. CHAZY & WESTPORT TEL. CORP. CITIZENS TEL. CO. OF HAMMOND, NY  NEW YORK (CONT.)  TACONIC TEL. CORP. CROWN POINT TEL. CORP. DEPOSIT TELEPHONE CO. INC. DUNKIRK AND FREDONIA TEL. CO. EDWARDS TELEPHONE CO. INC. EMPIRE TELEPHONE CORP - NEW YORK THE FISHERS ISLAND TEL. CO. GERMANTOWN TEL. CO., INC. HANCOCK TEL. CONY FRONTIER COMM. OF NY, INC. MARGARETVILLE TEL. CO. INC.	13,237 15,661 17,937 29,990 9,833 2,767 96,983 1,875 18,919 22,357 2,777 15,814 3,083 6,534 4,958 381,749 6,084	12,683 17,233 19,089 31,170 9,536 2,447 87,686 1,932 19,318 24,486 3,307 17,490 2,883 7,168 4,019 411,662 7,017	12,133 18,023 21,532 31,213 9,269 2,642 72,678 1,996 19,902 26,144 3,510 19,057 2,842 7,072 4,425 413,492 7,564	15,955 19,021 21,900 32,836 9,663 3,346 80,345 20,887 20,593 26,804 3,976 20,641 3,211 7,048 4,731 250,018 9,564
150071 150072 150073 150077 150078 150079 150081 150084 150085 150089 150091 150092 150093 150095 150097 150099 150100 150104 150105	2 2 2 2 2 2 2 2 2 2 2 2 2 2 2 2 2 2 2	AU SABLE VALLEY TEL. CO. INC. BERKSHIRE TEL. CORP. CHAMPLAIN TEL. CO. CHAUTAUQUA & ERIE TEL. CORP. CHAZY & WESTPORT TEL. CORP. CITIZENS TEL. CO. OF HAMMOND, NY  NEW YORK (CONT.)  TACONIC TEL. CORP. CROWN POINT TEL. CORP. DEPOSIT TELEPHONE CO. INC. DUNKIRK AND FREDONIA TEL. CO. EDWARDS TELEPHONE CO. INC. EMPIRE TELEPHONE CORP - NEW YORK THE FISHERS ISLAND TEL. CO. GERMANTOWN TEL. CO., INC. HANCOCK TEL. CONY FRONTIER COMM. OF NY, INC. MARGARETVILLE TEL. CO. INC. MIDDLEBURGH TELEPHONE CO.	13,237 15,661 17,937 29,990 9,833 2,767 96,983 1,875 18,919 22,357 2,777 15,814 3,083 6,534 4,958 381,749 6,084 11,122	12,683 17,233 19,089 31,170 9,536 2,447 87,686 1,932 19,318 24,486 3,307 17,490 2,883 7,168 4,019 411,662 7,017 10,890	12,133 18,023 21,532 31,213 9,269 2,642 72,678 1,996 19,902 26,144 3,510 19,057 2,842 7,072 4,425 413,492 7,564 13,057	15,955 19,021 21,900 32,836 9,663 3,346 80,345 20,887 20,593 26,804 3,976 20,641 3,211 7,048 4,731 250,018 9,564 13,371
150071 150072 150073 150077 150078 150079 150084 150085 150089 150099 150092 150093 150095 150097 150090 150100 150104 150105 150106	2 2 2 2 2 2 2 2 2 2 2 2 2 2 2 2 2 2 2	AU SABLE VALLEY TEL. CO. INC. BERKSHIRE TEL. CORP. CHAMPLAIN TEL. CO. CHAUTAUQUA & ERIE TEL. CORP. CHAZY & WESTPORT TEL. CORP. CITIZENS TEL. CO. OF HAMMOND, NY  NEW YORK (CONT.)  TACONIC TEL. CORP. CROWN POINT TEL. CORP. DEPOSIT TELEPHONE CO. INC. DUNKIRK AND FREDONIA TEL. CO. EDWARDS TELEPHONE CO. INC. EMPIRE TELEPHONE CORP - NEW YORK THE FISHERS ISLAND TEL. CO. GERMANTOWN TEL. CO., INC. HANCOCK TEL. CONY FRONTIER COMM. OF NY, INC. MARGARETVILLE TEL. CO. INC. MIDDLEBURGH TELEPHONE CO. ALLTEL NEW YORK INC FULTON	13,237 15,661 17,937 29,990 9,833 2,767 96,983 1,875 18,919 22,357 2,777 15,814 3,083 6,534 4,958 381,749 6,084 11,122 89,006	12,683 17,233 19,089 31,170 9,536 2,447 87,686 1,932 19,318 24,486 3,307 17,490 2,883 7,168 4,019 411,662 7,017 10,890 98,098	12,133 18,023 21,532 31,213 9,269 2,642 72,678 1,996 19,902 26,144 3,510 19,057 2,842 7,072 4,425 413,492 7,564 13,057 104,118	15,955 19,021 21,900 32,836 9,663 3,346 80,345 20,87 20,593 26,804 3,976 20,641 3,211 7,048 4,731 250,018 9,564 13,371 104,200
150071 150072 150073 150077 150078 150079 150081 150084 150085 150089 150091 150092 150093 150095 150097 150099 150100 150104 150105 150106	2 2 2 2 2 2 2 2 2 2 2 2 2 2 2 2 2 2 2	AU SABLE VALLEY TEL. CO. INC. BERKSHIRE TEL. CORP. CHAMPLAIN TEL. CO. CHAUTAUQUA & ERIE TEL. CORP. CHAZY & WESTPORT TEL. CORP. CTIZENS TEL. CO. OF HAMMOND, NY  NEW YORK (CONT.)  TACONIC TEL. CORP. CROWN POINT TEL. CORP. DEPOSIT TELEPHONE CO. INC. DUNKIRK AND FREDONIA TEL. CO. EDWARDS TELEPHONE CO. INC. EMPIRE TELEPHONE CORP - NEW YORK THE FISHERS ISLAND TEL. CO. GERMANTOWN TEL. CO., INC. HANCOCK TEL. CONY FRONTIER COMM. OF NY, INC. MARGARETVILLE TEL. CO. INC. MIDDLEBURGH TELEPHONE CO. ALLTEL NEW YORK INC FULTON NEWPORT TEL. CO., INC.	13,237 15,661 17,937 29,990 9,833 2,767 96,983 1,875 18,919 22,357 2,777 15,814 3,083 6,534 4,958 381,749 6,084 11,122 89,006 4,265	12,683 17,233 19,089 31,170 9,536 2,447 87,686 1,932 19,318 24,486 3,307 17,490 2,883 7,168 4,019 411,662 7,017 10,890 98,098 4,499	12,133 18,023 21,532 31,213 9,269 2,642 72,678 1,996 19,902 26,144 3,510 19,057 2,842 7,072 4,425 413,492 7,564 13,057 104,118 4,645	15,955 19,021 21,900 32,836 9,663 3,346 80,345 20,593 26,804 3,976 20,641 3,211 7,048 4,731 250,018 9,564 13,371 104,200 6,091
150071 150072 150073 150077 150078 150079 150081 150084 150085 150089 150091 150092 150093 150095 150097 150099 150100 150104 150105 150106 150107 150108	2 2 2 2 2 2 2 2 2 2 2 2 2 2 2 2 2 2 2	AU SABLE VALLEY TEL. CO. INC. BERKSHIRE TEL. CORP. CHAMPLAIN TEL. CO. CHAUTAUQUA & ERIE TEL. CORP. CHAZY & WESTPORT TEL. CORP. CITIZENS TEL. CO. OF HAMMOND, NY  NEW YORK (CONT.)  TACONIC TEL. CORP. CROWN POINT TEL. CORP. DEPOSIT TELEPHONE CO. INC. DUNKIRK AND FREDONIA TEL. CO. EDWARDS TELEPHONE CO. INC. EMPIRE TELEPHONE CORP - NEW YORK THE FISHERS ISLAND TEL. CO. GERMANTOWN TEL. CO., INC. HANCOCK TEL. CO., INC. HANCOCK TEL. CO. INC. MIDDLEBURGH TELEPHONE CO. ALLTEL NEW YORK INC. FULTON NEWPORT TEL. CO., INC. NICHOLVILLE TEL. CO. INC.	13,237 15,661 17,937 29,990 9,833 2,767 96,983 1,875 18,919 22,357 2,777 15,814 3,083 6,534 4,958 381,749 6,084 11,122 89,006 4,265 4,627	12,683 17,233 19,089 31,170 9,536 2,447 87,686 1,932 19,318 24,486 3,307 17,490 2,883 7,168 4,019 411,662 7,017 10,890 98,098 4,499 4,772	12,133 18,023 21,532 31,213 9,269 2,642 72,678 1,996 19,902 26,144 3,510 19,057 2,842 7,072 4,425 413,492 7,564 13,057 104,118 4,645 5,035	15,955 19,021 21,900 32,836 9,663 3,346 80,345 20,593 26,804 3,976 20,641 3,211 7,048 4,731 250,018 9,564 13,371 104,200 6,091 5,334
150071 150072 150073 150077 150078 150079 150081 150084 150085 150089 150091 150092 150093 150097 150099 150100 150104 150105 150106 150107 150108 150108	2 2 2 2 2 2 2 2 2 2 2 2 2 2 2 2 2 2 2	AU SABLE VALLEY TEL. CO. INC. BERKSHIRE TEL. CORP. CHAMPLAIN TEL. CO. CHAUTAUQUA & ERIE TEL. CORP. CHAZY & WESTPORT TEL. CORP. CITIZENS TEL. CO. OF HAMMOND, NY  NEW YORK (CONT.)  TACONIC TEL. CORP. CROWN POINT TEL. CORP. DEPOSIT TELEPHONE CO. INC. DUNKIRK AND FREDONIA TEL. CO. EDWARDS TELEPHONE CO. INC. EMPIRE TELEPHONE CORP - NEW YORK THE FISHERS ISLAND TEL. CO. GERMANTOWN TEL. CO., INC. HANCOCK TEL. CO., NY FRONTIER COMM. OF NY, INC. MARGARETVILLE TEL. CO. INC. MIDDLEBURGH TELEPHONE CO. ALLTEL NEW YORK INC FULTON NEWPORT TEL. CO., INC. NICHOLVILLE TEL. CO. INC. ALLTEL NEW YORK INC JAMESTOWN	13,237 15,661 17,937 29,990 9,833 2,767 96,983 1,875 18,919 22,357 2,777 15,814 3,083 6,534 4,958 381,749 6,084 11,122 89,006 4,265 4,627 116,723	12,683 17,233 19,089 31,170 9,536 2,447 87,686 1,932 19,318 24,486 3,307 17,490 2,883 7,168 4,019 411,662 7,017 10,890 98,098 4,499 4,772 126,513	12,133 18,023 21,532 31,213 9,269 2,642 72,678 1,996 19,902 26,144 3,510 19,057 2,842 7,072 4,425 413,492 7,564 13,057 104,118 4,645 5,035 131,038	15,955 19,021 21,900 32,836 9,663 3,346 80,345 20,593 26,804 3,976 20,641 3,211 7,048 4,731 250,018 9,564 13,371 104,200 6,091 5,334 138,017
150071 150072 150073 150077 150078 150079 150081 150084 150085 150089 150092 150093 150095 150097 150100 150104 150105 150106 150107 150108 150109 150109	2 2 2 2 2 2 2 2 2 2 2 2 2 2 2 2 2 2 2	AU SABLE VALLEY TEL. CO. INC. BERKSHIRE TEL. CORP. CHAMPLAIN TEL. CO. CHAUTAUQUA & ERIE TEL. CORP. CHAZY & WESTPORT TEL. CORP. CITIZENS TEL. CO. OF HAMMOND, NY  NEW YORK (CONT.)  TACONIC TEL. CORP. CROWN POINT TEL. CORP. DEPOSIT TELEPHONE CO. INC. DUNKIRK AND FREDONIA TEL. CO. EDWARDS TELEPHONE CO. INC. EMPIRE TELEPHONE CORP - NEW YORK THE FISHERS ISLAND TEL. CO. GERMANTOWN TEL. CO., INC. HANCOCK TEL. CONY FRONTIER COMM. OF NY, INC. MARGARETVILLE TEL. CO. INC. MIDDLEBURGH TELEPHONE CO. ALLTEL NEW YORK INC FULTON NEWPORT TEL. CO., INC. NICHOLVILLE TEL. CO. INC. ALLTEL NEW YORK INC JAMESTOWN OGDEN TELEPHONE COMPANY - NY	13,237 15,661 17,937 29,990 9,833 2,767 96,983 1,875 18,919 22,357 2,777 15,814 3,083 6,534 4,958 381,749 6,084 11,122 89,006 4,265 4,627 116,723 54,371	12,683 17,233 19,089 31,170 9,536 2,447 87,686 1,932 19,318 24,486 3,307 17,490 2,883 7,168 4,019 411,662 7,017 10,890 98,098 4,499 4,772 126,513 61,670	12,133 18,023 21,532 31,213 9,269 2,642 72,678 1,996 19,902 26,144 3,510 19,057 2,842 7,072 4,425 413,492 7,564 13,057 104,118 4,645 5,035 131,038 61,670	15,955 19,021 21,900 32,836 9,663 3,346 80,345 20,887 20,593 26,804 3,976 20,641 3,211 7,048 4,731 250,018 9,564 13,371 104,200 6,091 5,334 138,017 61,670
150071 150072 150073 150077 150078 150079 150081 150084 150085 150089 150091 150092 150093 150095 150097 150100 150104 150105 150106 150107 150108 150109 150109	2 2 2 2 2 2 2 2 2 2 2 2 2 2 2 2 2 2 2	AU SABLE VALLEY TEL. CO. INC. BERKSHIRE TEL. CORP. CHAMPLAIN TEL. CO. CHAUTAUQUA & ERIE TEL. CORP. CHAZY & WESTPORT TEL. CORP. CITIZENS TEL. CO. OF HAMMOND, NY  NEW YORK (CONT.)  TACONIC TEL. CORP. CROWN POINT TEL. CORP. DEPOSIT TELEPHONE CO. INC. DUNKIRK AND FREDONIA TEL. CO. EDWARDS TELEPHONE CO. INC. EMPIRE TELEPHONE CORP - NEW YORK THE FISHERS ISLAND TEL. CO. GERMANTOWN TEL. CO., INC. HANCOCK TEL. CONY FRONTIER COMM. OF NY, INC. MARGARETVILLE TEL. CO. INC. MIDDLEBURGH TELEPHONE CO. ALLTEL NEW YORK INC FULTON NEWPORT TEL. CO., INC. NICHOLVILLE TEL. CO. INC. ALLTEL NEW YORK INC JAMESTOWN OGDEN TELEPHONE COMPANY - NY ONEIDA COUNTY RURAL TEL. CO.	13,237 15,661 17,937 29,990 9,833 2,767 96,983 1,875 18,919 22,357 2,777 15,814 3,083 6,534 4,958 381,749 6,084 11,122 89,006 4,265 4,627 116,723 54,371 5,975	12,683 17,233 19,089 31,170 9,536 2,447 87,686 1,932 19,318 24,486 3,307 17,490 2,883 7,168 4,019 411,662 7,017 10,890 98,098 4,499 4,772 126,513 61,670 6,777	12,133 18,023 21,532 31,213 9,269 2,642 72,678 1,996 19,902 26,144 3,510 19,057 2,842 7,072 4,425 413,492 7,564 13,057 104,118 4,645 5,035 131,038 61,670 7,245	15,955 19,021 21,900 32,836 9,663 3,346 80,345 20,887 20,593 26,804 3,976 20,641 3,211 7,048 4,731 250,018 9,564 13,371 104,200 6,091 5,334 138,017 61,670 7,991
150071 150072 150073 150077 150078 150079 150081 150084 150085 150089 150091 150092 150093 150097 150099 150100 150104 150105 150106 150107 150108 150109 150109 150101 150101 150111	2 2 2 2 2 2 2 2 2 2 2 2 2 2 2 2 2 2 2	AU SABLE VALLEY TEL. CO. INC. BERKSHIRE TEL. CORP. CHAMPLAIN TEL. CO. CHAUTAUQUA & ERIE TEL. CORP. CHAZY & WESTPORT TEL. CORP. CITIZENS TEL. CO. OF HAMMOND, NY  NEW YORK (CONT.)  TACONIC TEL. CORP. CROWN POINT TEL. CORP. DEPOSIT TELEPHONE CO. INC. DUNKIRK AND FREDONIA TEL. CO. EDWARDS TELEPHONE CO. INC. EMPIRE TELEPHONE CORP - NEW YORK THE FISHERS ISLAND TEL. CO. GERMANTOWN TEL. CO., INC. HANCOCK TEL. CONY FRONTIER COMM. OF NY, INC. MARGARETVILLE TEL. CO. INC. MIDDLEBURGH TELEPHONE CO. ALLTEL NEW YORK INC FULTON NEWPORT TEL. CO., INC. ALLTEL NEW YORK INC JAMESTOWN OGDEN TELEPHONE COMPANY - NY ONEIDA COUNTY RURAL TEL. CO. ALLTEL NY INC RED JACKET	13,237 15,661 17,937 29,990 9,833 2,767 96,983 1,875 18,919 22,357 2,777 15,814 3,083 6,534 4,958 381,749 6,084 11,122 89,006 4,265 4,627 116,723 54,371 5,975 6,943	12,683 17,233 19,089 31,170 9,536 2,447 87,686 1,932 19,318 24,486 3,307 17,490 2,883 7,168 4,019 411,662 7,017 10,890 98,098 4,499 4,772 126,513 61,670 6,777 7,051	12,133 18,023 21,532 31,213 9,269 2,642 72,678 1,996 19,902 26,144 3,510 19,057 2,842 7,072 4,425 413,492 7,564 13,057 104,118 4,645 5,035 131,038 61,670 7,245 8,037	15,955 19,021 21,900 32,836 9,663 3,346 80,345 20,593 26,804 3,976 20,641 3,211 7,048 4,731 250,018 9,564 13,371 104,200 6,091 5,334 138,017 61,670 7,991 7,347
150071 150072 150073 150077 150078 150079 150081 150084 150085 150089 150091 150092 150093 150095 150097 150100 150104 150105 150106 150107 150108 150109 150109 150100 150110 150110 150110	2 2 2 2 2 2 2 2 2 2 2 2 2 2 2 2 2 2 2	AU SABLE VALLEY TEL. CO. INC. BERKSHIRE TEL. CORP. CHAMPLAIN TEL. CO. CHAUTAUQUA & ERIE TEL. CORP. CHAZY & WESTPORT TEL. CORP. CITIZENS TEL. CO. OF HAMMOND, NY  NEW YORK (CONT.)  TACONIC TEL. CORP. CROWN POINT TEL. CORP. DEPOSIT TELEPHONE CO. INC. DUNKIRK AND FREDONIA TEL. CO. EDWARDS TELEPHONE CO. INC. EMPIRE TELEPHONE CORP - NEW YORK THE FISHERS ISLAND TEL. CO. GERMANTOWN TEL. CO., INC. HANCOCK TEL. CO., INC. HANCOCK TEL. CO.NY FRONTIER COMM. OF NY, INC. MARGARETVILLE TEL. CO. INC. MIDDLEBURGH TELEPHONE CO. ALLTEL NEW YORK INC FULTON NEWPORT TEL. CO., INC. NICHOLVILLE TEL. CO. INC. ALLTEL NEW YORK INC JAMESTOWN OGDEN TELEPHONE COMPANY - NY ONEIDA COUNTY RURAL TEL. CO. ALLTEL NY INC RED JACKET ORISKANY FALLS TEL. CORP.	13,237 15,661 17,937 29,990 9,833 2,767 96,983 1,875 18,919 22,357 2,777 15,814 3,083 6,534 4,958 381,749 6,084 11,122 89,006 4,265 4,627 116,723 54,371 5,975 6,943 1,242	12,683 17,233 19,089 31,170 9,536 2,447 87,686 1,932 19,318 24,486 3,307 17,490 2,883 7,168 4,019 411,662 7,017 10,890 98,098 4,499 4,772 126,513 61,670 6,777 7,051 1,408	12,133 18,023 21,532 31,213 9,269 2,642 72,678 1,996 19,902 26,144 3,510 19,057 2,842 7,072 4,425 413,492 7,564 13,057 104,118 4,645 5,035 131,038 61,670 7,245 8,037 1,377	15,955 19,021 21,900 32,836 9,663 3,346 80,345 20,593 26,804 3,976 20,641 3,211 7,048 4,731 250,018 9,564 13,371 104,200 6,091 5,334 138,017 61,670 7,991 7,347 1,333
150071 150072 150073 150077 150078 150079 150081 150084 150085 150089 150091 150092 150093 150095 150097 150100 150104 150105 150106 150107 150108 150109 150110 150110 150111 150113 150114 150116	2 2 2 2 2 2 2 2 2 2 2 2 2 2 2 2 2 2 2	AU SABLE VALLEY TEL. CO. INC. BERKSHIRE TEL. CORP. CHAMPLAIN TEL. CO. CHAUTAUQUA & ERIE TEL. CORP. CHAZY & WESTPORT TEL. CORP. CITIZENS TEL. CO. OF HAMMOND, NY  NEW YORK (CONT.)  TACONIC TEL. CORP. CROWN POINT TEL. CORP. DEPOSIT TELEPHONE CO. INC. DUNKIRK AND FREDONIA TEL. CO. EDWARDS TELEPHONE CO. INC. EMPIRE TELEPHONE CORP - NEW YORK THE FISHERS ISLAND TEL. CO. GERMANTOWN TEL. CO., INC. HANCOCK TEL. CO., NY FRONTIER COMM. OF NY, INC. MARGARETVILLE TEL. CO. INC. MIDDLEBURGH TELEPHONE CO. ALLTEL NEW YORK INC FULTON NEWPORT TEL. CO., INC. NICHOLVILLE TEL. CO. INC. ALLTEL NEW YORK INC JAMESTOWN OGDEN TELEPHONE COMPANY - NY ONEIDA COUNTY RURAL TEL. CO. ALLTEL NY INC RED JACKET ORISKANY FALLS TEL. CORP. PATTERSONVILLE TEL. CO. NEW YORK	13,237 15,661 17,937 29,990 9,833 2,767 96,983 1,875 18,919 22,357 2,777 15,814 3,083 6,534 4,958 381,749 6,084 11,122 89,006 4,265 4,627 116,723 54,371 5,975 6,943 1,242 4,385	12,683 17,233 19,089 31,170 9,536 2,447 87,686 1,932 19,318 24,486 3,307 17,490 2,883 7,168 4,019 411,662 7,017 10,890 98,098 4,499 4,772 126,513 61,670 6,777 7,051 1,408 4,890	12,133 18,023 21,532 31,213 9,269 2,642 72,678 1,996 19,902 26,144 3,510 19,057 2,842 7,072 4,425 413,492 7,564 13,057 104,118 4,645 5,035 131,038 61,670 7,245 8,037 1,377 5,159	15,955 19,021 21,900 32,836 9,663 3,346 80,345 20,593 26,804 3,976 20,641 3,211 7,048 4,731 250,018 9,564 13,371 104,200 6,091 5,334 138,017 61,670 7,991 7,347 1,333 5,797
150071 150072 150073 150077 150078 150079 150081 150084 150085 150089 150091 150092 150093 150095 150097 150100 150104 150105 150106 150107 150108 150109 150110 150111 1501113 150114 150116 150116	2 2 2 2 2 2 2 2 2 2 2 2 2 2 2 2 2 2 2	AU SABLE VALLEY TEL. CO. INC. BERKSHIRE TEL. CORP. CHAMPLAIN TEL. CO. CHAUTAUQUA & ERIE TEL. CORP. CHAZY & WESTPORT TEL. CORP. CITIZENS TEL. CO. OF HAMMOND, NY  NEW YORK (CONT.)  TACONIC TEL. CORP. CROWN POINT TEL. CORP. DEPOSIT TELEPHONE CO. INC. DUNKIRK AND FREDONIA TEL. CO. EDWARDS TELEPHONE CO. INC. EMPIRE TELEPHONE CORP - NEW YORK THE FISHERS ISLAND TEL. CO. GERMANTOWN TEL. CO., INC. HANCOCK TEL. CO., INC. HANCOCK TEL. CO.NY FRONTIER COMM. OF NY, INC. MARGARETVILLE TEL. CO. INC. MIDDLEBURGH TELEPHONE CO. ALLTEL NEW YORK INC FULTON NEWPORT TEL. CO., INC. NICHOLVILLE TEL. CO. INC. ALLTEL NEW YORK INC JAMESTOWN OGDEN TELEPHONE COMPANY - NY ONEIDA COUNTY RURAL TEL. CO. ALLTEL NY INC RED JACKET ORISKANY FALLS TEL. CORP.	13,237 15,661 17,937 29,990 9,833 2,767 96,983 1,875 18,919 22,357 2,777 15,814 3,083 6,534 4,958 381,749 6,084 11,122 89,006 4,265 4,627 116,723 54,371 5,975 6,943 1,242 4,385 5,301	12,683 17,233 19,089 31,170 9,536 2,447 87,686 1,932 19,318 24,486 3,307 17,490 2,883 7,168 4,019 411,662 7,017 10,890 98,098 4,499 4,772 126,513 61,670 6,777 7,051 1,408 4,890 5,923	12,133 18,023 21,532 31,213 9,269 2,642 72,678 1,996 19,902 26,144 3,510 19,057 2,842 7,072 4,425 413,492 7,564 13,057 104,118 4,645 5,035 131,038 61,670 7,245 8,037 1,377 5,159 6,452	15,955 19,021 21,900 32,836 9,663 3,346 80,345 20,593 26,804 3,976 20,641 3,211 7,048 4,731 250,018 9,564 13,371 104,200 6,091 5,334 138,017 61,670 7,991 7,347 1,333
150071 150072 150073 150077 150078 150079 150081 150084 150085 150089 150091 150092 150093 150095 150097 150100 150104 150105 150106 150107 150108 150109 150110 150110 150111 150113 150114 150116	2 2 2 2 2 2 2 2 2 2 2 2 2 2 2 2 2 2 2	AU SABLE VALLEY TEL. CO. INC. BERKSHIRE TEL. CORP. CHAMPLAIN TEL. CO. CHAUTAUQUA & ERIE TEL. CORP. CHAZY & WESTPORT TEL. CORP. CITIZENS TEL. CO. OF HAMMOND, NY  NEW YORK (CONT.)  TACONIC TEL. CORP. CROWN POINT TEL. CORP. DEPOSIT TELEPHONE CO. INC. DUNKIRK AND FREDONIA TEL. CO. EDWARDS TELEPHONE CO. INC. EMPIRE TELEPHONE CORP - NEW YORK THE FISHERS ISLAND TEL. CO. GERMANTOWN TEL. CO., INC. HANCOCK TEL. CO., NY FRONTIER COMM. OF NY, INC. MARGARETVILLE TEL. CO. INC. MIDDLEBURGH TELEPHONE CO. ALLTEL NEW YORK INC FULTON NEWPORT TEL. CO., INC. NICHOLVILLE TEL. CO. INC. ALLTEL NEW YORK INC JAMESTOWN OGDEN TELEPHONE COMPANY - NY ONEIDA COUNTY RURAL TEL. CO. ALLTEL NY INC RED JACKET ORISKANY FALLS TEL. CORP. PATTERSONVILLE TEL. CO. NEW YORK	13,237 15,661 17,937 29,990 9,833 2,767 96,983 1,875 18,919 22,357 2,777 15,814 3,083 6,534 4,958 381,749 6,084 11,122 89,006 4,265 4,627 116,723 54,371 5,975 6,943 1,242 4,385	12,683 17,233 19,089 31,170 9,536 2,447 87,686 1,932 19,318 24,486 3,307 17,490 2,883 7,168 4,019 411,662 7,017 10,890 98,098 4,499 4,772 126,513 61,670 6,777 7,051 1,408 4,890	12,133 18,023 21,532 31,213 9,269 2,642 72,678 1,996 19,902 26,144 3,510 19,057 2,842 7,072 4,425 413,492 7,564 13,057 104,118 4,645 5,035 131,038 61,670 7,245 8,037 1,377 5,159	15,955 19,021 21,900 32,836 9,663 3,346 80,345 20,593 26,804 3,976 20,641 3,211 7,048 4,731 250,018 9,564 13,371 104,200 6,091 5,334 138,017 61,670 7,991 7,347 1,333 5,797
150071 150072 150073 150077 150078 150079 150081 150084 150085 150089 150091 150092 150093 150095 150097 150100 150104 150105 150106 150107 150108 150109 150110 150111 1501113 150114 150116 150116	2 2 2 2 2 2 2 2 2 2 2 2 2 2 2 2 2 2 2	AU SABLE VALLEY TEL. CO. INC. BERKSHIRE TEL. CORP. CHAMPLAIN TEL. CO. CHAUTAUQUA & ERIE TEL. CORP. CHAZY & WESTPORT TEL. CORP. CITIZENS TEL. CO. OF HAMMOND, NY  NEW YORK (CONT.)  TACONIC TEL. CORP. CROWN POINT TEL. CORP. DEPOSIT TELEPHONE CO. INC. DUNKIRK AND FREDONIA TEL. CO. EDWARDS TELEPHONE CO. INC. EMPIRE TELEPHONE CORP - NEW YORK THE FISHERS ISLAND TEL. CO. GERMANTOWN TEL. CO., INC. HANCOCK TEL. CO.NY FRONTIER COMM. OF NY, INC. MARGARETVILLE TEL. CO. INC. MIDDLEBURGH TELEPHONE CO. ALLTEL NEW YORK INC FULTON NEWPORT TEL. CO., INC. ALLTEL NEW YORK INC JAMESTOWN OGDEN TELEPHONE COMPANY - NY ONEIDA COUNTY RURAL TEL. CO. ALLTEL NY INC RED JACKET ORISKANY FALLS TEL. COP. PATTERSONVILLE TEL. CO. NEW YORK PORT BYRON TEL. CO.	13,237 15,661 17,937 29,990 9,833 2,767 96,983 1,875 18,919 22,357 2,777 15,814 3,083 6,534 4,958 381,749 6,084 11,122 89,006 4,265 4,627 116,723 54,371 5,975 6,943 1,242 4,385 5,301	12,683 17,233 19,089 31,170 9,536 2,447 87,686 1,932 19,318 24,486 3,307 17,490 2,883 7,168 4,019 411,662 7,017 10,890 98,098 4,499 4,772 126,513 61,670 6,777 7,051 1,408 4,890 5,923	12,133 18,023 21,532 31,213 9,269 2,642 72,678 1,996 19,902 26,144 3,510 19,057 2,842 7,072 4,425 413,492 7,564 13,057 104,118 4,645 5,035 131,038 61,670 7,245 8,037 1,377 5,159 6,452	15,955 19,021 21,900 32,836 9,663 3,346 80,345 20,887 20,593 26,804 3,976 20,641 3,211 7,048 4,731 250,018 9,564 13,371 104,200 6,091 5,334 138,017 61,670 7,991 7,347 1,333 5,797 6,624
150071 150072 150073 150077 150078 150079 150081 150084 150085 150089 150092 150093 150095 150097 150100 150104 150105 150106 150107 150108 150109 150110 150111 150113 150114 150113	2 2 2 2 2 2 2 2 2 2 2 2 2 2 2 2 2 2 2	AU SABLE VALLEY TEL. CO. INC. BERKSHIRE TEL. CORP. CHAMPLAIN TEL. CO. CHAUTAUQUA & ERIE TEL. CORP. CHAZY & WESTPORT TEL. CORP. CITIZENS TEL. CO. OF HAMMOND, NY  NEW YORK (CONT.)  TACONIC TEL. CORP. CROWN POINT TEL. CORP. DEPOSIT TELEPHONE CO. INC. DUNKIRK AND FREDONIA TEL. CO. EDWARDS TELEPHONE CO. INC. EMPIRE TELEPHONE CORP - NEW YORK THE FISHERS ISLAND TEL. CO. GERMANTOWN TEL. CO., INC. HANCOCK TEL. CONY FRONTIER COMM. OF NY, INC. MARGARETVILLE TEL. CO. INC. MIDDLEBURGH TELEPHONE CO. ALLTEL NEW YORK INC FULTON NEWPORT TEL. CO., INC. ALLTEL NEW YORK INC JAMESTOWN OGDEN TELEPHONE COMPANY - NY ONEIDA COUNTY RURAL TEL. CO. ALLTEL NY INC RED JACKET ORISKANY FALLS TEL. CORP. PATTERSONVILLE TEL. CO. FRONTIER CORP.	13,237 15,661 17,937 29,990 9,833 2,767 96,983 1,875 18,919 22,357 2,777 15,814 3,083 6,534 4,958 381,749 6,084 11,122 89,006 4,265 4,627 116,723 54,371 5,975 6,943 1,242 4,385 5,301 1,673,711	12,683 17,233 19,089 31,170 9,536 2,447 87,686 1,932 19,318 24,486 3,307 17,490 2,883 7,168 4,019 411,662 7,017 10,890 98,098 4,499 4,772 126,513 61,670 6,777 7,051 1,408 4,890 5,923 1,834,000	12,133 18,023 21,532 31,213 9,269 2,642 72,678 1,996 19,902 26,144 3,510 19,057 2,842 7,072 4,425 413,492 7,564 13,057 104,118 4,645 5,035 131,038 61,670 7,245 8,037 1,377 5,159 6,452 1,892,959	15,955 19,021 21,900 32,836 9,663 3,346 80,345 20,887 20,593 26,804 3,976 20,641 3,211 7,048 4,731 250,018 9,564 13,371 104,200 6,091 5,334 138,017 61,670 7,991 7,347 1,333 5,797 6,624 1,377,784
150071 150072 150073 150077 150078 150079 150081 150084 150085 150089 150091 150092 150093 150099 150100 150104 150105 150106 150107 150108 150109 150110 150110 150111 150111 1501113 150114 150116 150118 150122 150122	2 2 2 2 2 2 2 2 2 2 2 2 2 2 2 2 2 2 2	AU SABLE VALLEY TEL. CO. INC. BERKSHIRE TEL. CORP. CHAMPLAIN TEL. CO. CHAUTAUQUA & ERIE TEL. CORP. CHAZY & WESTPORT TEL. CORP. CITIZENS TEL. CO. OF HAMMOND, NY  NEW YORK (CONT.)  TACONIC TEL. CORP. CROWN POINT TEL. CORP. DEPOSIT TELEPHONE CO. INC. DUNKIRK AND FREDONIA TEL. CO. EDWARDS TELEPHONE CO. INC. EMPIRE TELEPHONE COPP - NEW YORK THE FISHERS ISLAND TEL. CO. GERMANTOWN TEL. CO., INC. HANCOCK TEL. CONY FRONTIER COMM. OF NY, INC. MARGARETVILLE TEL. CO. INC. MIDDLEBURGH TELEPHONE CO. ALLTEL NEW YORK INC FULTON NEWPORT TEL. CO.,INC. NICHOLVILLE TEL. CO. INC. ALLTEL NEW YORK INC JAMESTOWN OGDEN TELEPHONE COMPANY - NY ONEIDA COUNTY RURAL TEL. CO. ALLTEL NY INC RED JACKET ORISKANY FALLS TEL. CORP. PATTERSONVILLE TEL CO. FORCH FOONTIER COMM. OF SENECA GORHAM, INC. FRONTIER COMM. OF SENECA GORHAM, INC. FRONTIER COMM. OF SYLVAN LAKE, INC.	13,237 15,661 17,937 29,990 9,833 2,767 96,983 1,875 18,919 22,357 2,777 15,814 3,083 6,534 4,958 381,749 6,084 11,122 89,006 4,265 4,627 116,723 54,371 5,975 6,943 1,242 4,385 5,301 1,673,711 16,973 52,454	12,683 17,233 19,089 31,170 9,536 2,447 87,686 1,932 19,318 24,486 3,307 17,490 2,883 7,168 4,019 411,662 7,017 10,890 98,098 4,499 4,772 126,513 61,670 6,777 7,051 1,408 4,890 5,923 1,834,000 18,123 52,061	12,133 18,023 21,532 31,213 9,269 2,642 72,678 1,996 19,902 26,144 3,510 19,057 2,842 7,072 4,425 413,492 7,564 13,057 104,118 4,645 5,035 131,038 61,670 7,245 8,037 1,377 5,159 6,452 1,892,959 19,267 57,292	15,955 19,021 21,900 32,836 9,663 3,346 80,345 20,593 26,804 3,976 20,641 3,211 7,048 4,731 250,018 9,564 13,371 104,200 6,091 5,334 138,017 61,670 7,991 7,347 1,333 5,797 6,624 1,377,784 21,589 61,464
150071 150072 150073 150077 150078 150079 150081 150084 150085 150089 150091 150092 150093 150095 150097 150100 150104 150105 150106 150107 150108 150109 150110 150111 150111 150113 150114 150116 150118 150118 150118 150112 150122 150128 150129	2 2 2 2 2 2 2 2 2 2 2 2 2 2 2 2 2 2 2	AU SABLE VALLEY TEL. CO. INC. BERKSHIRE TEL. CORP. CHAMPLAIN TEL. CO. CHAUTAUQUA & ERIE TEL. CORP. CHAZY & WESTPORT TEL. CORP. CITIZENS TEL. CO. OF HAMMOND, NY  NEW YORK (CONT.)  TACONIC TEL. CORP. CROWN POINT TEL. CORP. DEPOSIT TELEPHONE CO. INC. DUNKIRK AND FREDONIA TEL. CO. EDWARDS TELEPHONE CO. INC. EMPIRE TELEPHONE CORP - NEW YORK THE FISHERS ISLAND TEL. CO. GERMANTOWN TEL. CO., INC. HANCOCK TEL. CO.NY FRONTIER COMM. OF NY, INC. MARGARETVILLE TEL. CO. INC. MIDDLEBURGH TELEPHONE CO. ALLTEL NEW YORK INC FULTON NEWPORT TEL. CO., INC. NICHOLVILLE TEL. CO. INC. ALLTEL NEW YORK INC JAMESTOWN OGDEN TELEPHONE COMPANY - NY ONEIDA COUNTY RURAL TEL. CO. ALLTEL NY INC RED JACKET ORISKANY FALLS TEL. CORP. PATTERSONVILLE TEL CO. FRONTIER CORP. PATTERSONVILLE TEL. CO. FRONTIER COMM. OF SYLVAN LAKE, INC. TOWNSHIP TEL. CO., INC.	13,237 15,661 17,937 29,990 9,833 2,767 96,983 1,875 18,919 22,357 2,777 15,814 3,083 6,534 4,958 381,749 6,084 11,122 89,006 4,265 4,627 116,723 54,371 5,975 6,943 1,242 4,385 5,301 1,673,711 16,973 52,454 8,362	12,683 17,233 19,089 31,170 9,536 2,447 87,686 1,932 19,318 24,486 3,307 17,490 2,883 7,168 4,019 411,662 7,017 10,890 98,098 4,499 4,772 126,513 61,670 6,777 7,051 1,408 4,890 5,923 1,834,000 18,123 52,061 8,396	12,133 18,023 21,532 31,213 9,269 2,642 72,678 1,996 19,902 26,144 3,510 19,057 2,842 7,072 4,425 413,492 7,564 13,057 104,118 4,645 5,035 131,038 61,670 7,245 8,037 1,377 5,159 6,452 1,892,959 19,267 57,292 8,060	15,955 19,021 21,900 32,836 9,663 3,346 80,345 20,593 26,804 3,976 20,641 3,211 7,048 4,731 250,018 9,564 13,371 104,200 6,091 5,334 138,017 61,670 7,991 7,347 1,333 5,797 6,624 1,377,784 21,589 61,464 8,681
150071 150072 150073 150077 150078 150079 150081 150084 150085 150089 150091 150092 150093 150095 150097 150100 150104 150105 150106 150107 150108 150109 150110 150111 150111 150111 150111 150111 150111 150118 150121 150122 150128 150129 150129	2 2 2 2 2 2 2 2 2 2 2 2 2 2 2 2 2 2 2	AU SABLE VALLEY TEL. CO. INC. BERKSHIRE TEL. CORP. CHAMPLAIN TEL. CO. CHAUTAUQUA & ERIE TEL. CORP. CHAZY & WESTPORT TEL. CORP. CITIZENS TEL. CO. OF HAMMOND, NY  NEW YORK (CONT.)  TACONIC TEL. CORP. CROWN POINT TEL. CORP. CROWN POINT TEL. CORP. DEPOSIT TELEPHONE CO. INC. DUNKIRK AND FREDONIA TEL. CO. EDWARDS TELEPHONE CO. INC. EMPIRE TELEPHONE CORP - NEW YORK THE FISHERS ISLAND TEL. CO. GERMANTOWN TEL. CO., INC. HANCOCK TEL. CONY FRONTIER COMM. OF NY, INC. MARGARETVILLE TEL. CO. INC. MIDDLEBURGH TELEPHONE CO. ALLTEL NEW YORK INC FULTON NEWPORT TEL. CO., INC. NICHOLVILLE TEL. CO. INC. ALLTEL NEW YORK INC JAMESTOWN OGDEN TELEPHONE COMPANY - NY ONEIDA COUNTY RURAL TEL. CO. ALLTEL NY INC RED JACKET ORISKANY FALLS TEL. CORP. PATTERSONVILLE TEL CO. NEW YORK PORT BYRON TEL. CO. FRONTIER COMM. OF SENECA GORHAM, INC. FRONTIER COMM. OF SYLVAN LAKE, INC. TOWNSHIP TEL. CO., INC. TRUMANSBURG HOME TEL. CO.	13,237 15,661 17,937 29,990 9,833 2,767 96,983 1,875 18,919 22,357 2,777 15,814 3,083 6,534 4,958 381,749 6,084 11,122 89,006 4,265 4,627 116,723 54,371 5,975 6,943 1,242 4,385 5,301 1,673,711 16,973 52,454 8,362 12,500	12,683 17,233 19,089 31,170 9,536 2,447 87,686 1,932 19,318 24,486 3,307 17,490 2,883 7,168 4,019 411,662 7,017 10,890 98,098 4,499 4,772 126,513 61,670 6,777 7,051 1,408 4,890 5,923 1,834,000 18,123 52,061 8,396 14,032	12,133 18,023 21,532 31,213 9,269 2,642 72,678 1,996 19,902 26,144 3,510 19,057 2,842 7,072 4,425 413,492 7,564 13,057 104,118 4,645 5,035 131,038 61,670 7,245 8,037 1,377 5,159 6,452 1,892,959 19,267 57,292 8,060 15,251	15,955 19,021 21,900 32,836 9,663 3,346 80,345 20,887 20,593 26,804 3,976 20,641 3,211 7,048 4,731 250,018 9,564 13,371 104,200 6,091 5,334 138,017 61,670 7,991 7,347 1,333 5,797 6,624 1,377,784 21,589 61,464 8,681 17,405
150071 150072 150073 150077 150078 150079 150081 150084 150085 150089 150091 150092 150093 150095 150097 150100 150104 150105 150106 150107 150108 150109 150110 150111 150113 150114 150116 150118 150118 150121 150122 150128 150129 150131 150133	2 2 2 2 2 2 2 2 2 2 2 2 2 2 2 2 2 2 2	AU SABLE VALLEY TEL. CO. INC. BERKSHIRE TEL. CORP. CHAMPLAIN TEL. CO. CHAUTAUQUA & ERIE TEL. CORP. CHAUTAUQUA & ERIE TEL. CORP. CITIZENS TEL. CO. OF HAMMOND, NY NEW YORK (CONT.)  TACONIC TEL. CORP. CROWN POINT TEL. CORP. DEPOSIT TELEPHONE CO. INC. DUNKIRK AND FREDONIA TEL. CO. EDWARDS TELEPHONE CO. INC. EMPIRE TELEPHONE CORP - NEW YORK THE FISHERS ISLAND TEL. CO. GERMANTOWN TEL. CO., INC. HANCOCK TEL. CO.NY FRONTIER COMM. OF NY, INC. MARGARETVILLE TEL. CO. INC. MIDDLEBURGH TELEPHONE CO. ALLTEL NEW YORK INC FULTON NEWPORT TEL. CO., INC. NICHOLVILLE TEL. CO. INC. ALLTEL NEW YORK INC JAMESTOWN OGDEN TELEPHONE COMPANY - NY ONEIDA COUNTY RURAL TEL. CO. ALLTEL NY INC RED JACKET ORISKANY FALLS TEL. CORP. PATTERSONVILLE TEL CO. FRONTIER COMP. FRONTIER COMP. FRONTIER COMM. OF SENECA GORHAM, INC. FRONTIER COMM. OF SYLVAN LAKE, INC. TOWNSHIP TEL. CO., INC. TRUMANSBURG HOME TEL. CO. VERNON TEL. CO., INC.	13,237 15,661 17,937 29,990 9,833 2,767 96,983 1,875 18,919 22,357 2,777 15,814 3,083 6,534 4,958 381,749 6,084 11,122 89,006 4,265 4,627 116,723 54,371 5,975 6,943 1,242 4,385 5,301 1,673,711 16,973 52,454 8,362 12,500 6,755	12,683 17,233 19,089 31,170 9,536 2,447 87,686 1,932 19,318 24,486 3,307 17,490 2,883 7,168 4,019 411,662 7,017 10,890 98,098 4,499 4,772 126,513 61,670 6,777 7,051 1,408 4,890 5,923 1,834,000 18,123 52,061 8,396 14,032 6,837	12,133 18,023 21,532 31,213 9,269 2,642 72,678 1,996 19,902 26,144 3,510 19,057 2,842 7,072 4,425 413,492 7,564 13,057 104,118 4,645 5,035 131,038 61,670 7,245 8,037 1,377 5,159 6,452 1,892,959 19,267 57,292 8,060 15,251 7,987	15,955 19,021 21,900 32,836 9,663 3,346 80,345 20,887 20,593 26,804 3,976 20,641 3,211 7,048 4,731 250,018 9,564 13,371 104,200 6,091 5,334 138,017 61,670 7,991 7,347 1,333 5,797 6,624 1,377,784 21,589 61,464 8,681 17,405 7,925
150071 150072 150073 150077 150078 150079 150081 150084 150085 150089 150091 150092 150093 150097 150099 150100 150104 150105 150106 150107 150108 150109 150110 150111 150111 150111 150111 150111 150111 150111 150112 150122 150128 150129 150133 150135	2 2 2 2 2 2 2 2 2 2 2 2 2 2 2 2 2 2 2	AU SABLE VALLEY TEL. CO. INC. BERKSHIRE TEL. CORP. CHAMPLAIN TEL. CO. CHAUTAUQUA & ERIE TEL. CORP. CHAUTAUQUA & ERIE TEL. CORP. CHAZY & WESTPORT TEL. CORP. CITIZENS TEL. CO. OF HAMMOND, NY  NEW YORK (CONT.)  TACONIC TEL. CORP. CROWN POINT TEL. CORP. DEPOSIT TELEPHONE CO. INC. DUNKIRK AND FREDONIA TEL. CO. EDWARDS TELEPHONE CO. INC. EMPIRE TELEPHONE CORP - NEW YORK THE FISHERS ISLAND TEL. CO. GERMANTOWN TEL. CO., INC. HANCOCK TEL. CONY FRONTIER COMM. OF NY, INC. MARGARETVILLE TEL. CO. INC. MIDDLEBURGH TELEPHONE CO. ALLTEL NEW YORK INC FULTON NEWPORT TEL. CO., INC. NICHOLVILLE TEL. CO. INC. ALLTEL NEW YORK INC JAMESTOWN OGDEN TELEPHONE COMPANY - NY ONEIDA COUNTY RURAL TEL. CO. ALLTEL NY INC RED JACKET ORISKANY FALLS TEL. CORP. PATTERSONVILLE TEL CO. FRONTIER COMM. OF SYLVAN LAKE, INC. TOWNSHIP TEL. CO., INC. TRUMANSBURG HOME TEL. CO. VERNON TEL. CO., INC.	13,237 15,661 17,937 29,990 9,833 2,767 96,983 1,875 18,919 22,357 2,777 15,814 3,083 6,534 4,958 381,749 6,084 11,122 89,006 4,265 4,627 116,723 54,371 5,975 6,943 1,242 4,385 5,301 1,673,711 16,973 52,454 8,362 12,500 6,755 55,192	12,683 17,233 19,089 31,170 9,536 2,447 87,686 1,932 19,318 24,486 3,307 17,490 2,883 7,168 4,019 411,662 7,017 10,890 98,098 4,499 4,772 126,513 61,670 6,777 7,051 1,408 4,890 5,923 1,834,000 18,123 52,061 8,396 14,032 6,837 63,357	12,133 18,023 21,532 31,213 9,269 2,642 72,678 1,996 19,902 26,144 3,510 19,057 2,842 7,072 4,425 413,492 7,564 13,057 104,118 4,645 5,035 131,038 61,670 7,245 8,037 1,377 5,159 6,452 1,892,959 19,267 57,292 8,060 15,251 7,987 68,902	15,955 19,021 21,900 32,836 9,663 3,346 80,345 20,593 26,804 3,976 20,641 3,211 7,048 4,731 250,018 9,564 13,371 104,200 6,091 5,334 138,017 61,670 7,991 7,347 1,333 5,797 6,624 1,377,784 21,589 61,464 8,681 17,405 7,925 68,902
150071 150072 150073 150077 150078 150079 150081 150084 150085 150089 150091 150092 150093 150095 150097 150100 150104 150105 150106 150107 150108 150109 150110 150111 150113 150114 150116 150118 150118 150122 150128 150129 150123 15	2 2 2 2 2 2 2 2 2 2 2 2 2 2 2 2 2 2 2	AU SABLE VALLEY TEL. CO. INC. BERKSHIRE TEL. CORP. CHAMPLAIN TEL. CO. CHAUTAUQUA & ERIE TEL. CORP. CHAZY & WESTPORT TEL. CORP. CITIZENS TEL. CO. OF HAMMOND, NY NEW YORK (CONT.)  TACONIC TEL. CORP. CROWN POINT TEL. CORP. DEPOSIT TELEPHONE CO. INC. DUNKIRK AND FREDONIA TEL. CO. EDWARDS TELEPHONE CO. INC. EMPIRE TELEPHONE CO. INC. HANCOCK TEL. CO., INC. HANCOCK TEL. CO., INC. HANCOCK TEL. CO., INC. MARGARETVILLE TEL. CO. INC. MIDDLEBURGH TELEPHONE CO. ALLTEL NEW YORK INC FULTON NEWPORT TEL. CO., INC. ALLTEL NEW YORK INC JAMESTOWN OGDEN TELEPHONE COMPANY - NY ONEIDA COUNTY RURAL TEL. CO. ALLTEL NY INC RED JACKET ORISKANY FALLS TEL. CO.P. PATTERSONVILLE TEL. CO. P. PATTERSONVILLE TEL. CO. FRONTIER COMM. OF SYLVAN LAKE, INC. TOWNSHIP TEL. CO., INC. TRUMANSBURG HOME TEL. CO. VERNON TEL. CO., INC. WARWICK VALLEY TEL. CONY CITIZENS TELECOMM. CO. OF NY-NY	13,237 15,661 17,937 29,990 9,833 2,767 96,983 1,875 18,919 22,357 2,777 15,814 3,083 6,534 4,958 381,749 6,084 11,122 89,006 4,265 4,627 116,723 54,371 5,975 6,943 1,242 4,385 5,301 1,673,711 16,973 52,454 8,362 12,500 6,755 55,192 460,000	12,683 17,233 19,089 31,170 9,536 2,447 87,686 1,932 19,318 24,486 3,307 17,490 2,883 7,168 4,019 411,662 7,017 10,890 98,098 4,499 4,772 126,513 61,670 6,777 7,051 1,408 4,890 5,923 1,834,000 18,123 52,061 8,396 14,032 6,837 63,357 530,948	12,133 18,023 21,532 31,213 9,269 2,642  72,678 1,996 19,902 26,144 3,510 19,057 2,842 7,072 4,425 413,492 7,564 13,057 104,118 4,645 5,035 131,038 61,670 7,245 8,037 1,377 5,159 6,452 1,892,959 19,267 57,292 8,060 15,251 7,987 68,902 1,161,660	15,955 19,021 21,900 32,836 9,663 3,346 80,345 20,593 26,804 3,976 20,641 3,211 7,048 4,731 250,018 9,564 13,371 104,200 6,091 5,334 138,017 61,670 7,991 7,347 1,333 5,797 6,624 1,377,784 21,589 61,464 8,681 17,405 7,925 68,902 747,223
150071 150072 150073 150077 150078 150079 150081 150084 150085 150089 150091 150092 150093 150097 150099 150100 150104 150105 150106 150107 150108 150109 150110 150111 150111 150111 150111 150111 150111 150111 150112 150122 150128 150129 150133 150135	2 2 2 2 2 2 2 2 2 2 2 2 2 2 2 2 2 2 2	AU SABLE VALLEY TEL. CO. INC. BERKSHIRE TEL. CORP. CHAMPLAIN TEL. CO. CHAUTAUQUA & ERIE TEL. CORP. CHAUTAUQUA & ERIE TEL. CORP. CHAZY & WESTPORT TEL. CORP. CITIZENS TEL. CO. OF HAMMOND, NY  NEW YORK (CONT.)  TACONIC TEL. CORP. CROWN POINT TEL. CORP. DEPOSIT TELEPHONE CO. INC. DUNKIRK AND FREDONIA TEL. CO. EDWARDS TELEPHONE CO. INC. EMPIRE TELEPHONE CORP - NEW YORK THE FISHERS ISLAND TEL. CO. GERMANTOWN TEL. CO., INC. HANCOCK TEL. CONY FRONTIER COMM. OF NY, INC. MARGARETVILLE TEL. CO. INC. MIDDLEBURGH TELEPHONE CO. ALLTEL NEW YORK INC FULTON NEWPORT TEL. CO., INC. NICHOLVILLE TEL. CO. INC. ALLTEL NEW YORK INC JAMESTOWN OGDEN TELEPHONE COMPANY - NY ONEIDA COUNTY RURAL TEL. CO. ALLTEL NY INC RED JACKET ORISKANY FALLS TEL. CORP. PATTERSONVILLE TEL CO. FRONTIER COMM. OF SYLVAN LAKE, INC. TOWNSHIP TEL. CO., INC. TRUMANSBURG HOME TEL. CO. VERNON TEL. CO., INC.	13,237 15,661 17,937 29,990 9,833 2,767 96,983 1,875 18,919 22,357 2,777 15,814 3,083 6,534 4,958 381,749 6,084 11,122 89,006 4,265 4,627 116,723 54,371 5,975 6,943 1,242 4,385 5,301 1,673,711 16,973 52,454 8,362 12,500 6,755 55,192	12,683 17,233 19,089 31,170 9,536 2,447 87,686 1,932 19,318 24,486 3,307 17,490 2,883 7,168 4,019 411,662 7,017 10,890 98,098 4,499 4,772 126,513 61,670 6,777 7,051 1,408 4,890 5,923 1,834,000 18,123 52,061 8,396 14,032 6,837 63,357	12,133 18,023 21,532 31,213 9,269 2,642 72,678 1,996 19,902 26,144 3,510 19,057 2,842 7,072 4,425 413,492 7,564 13,057 104,118 4,645 5,035 131,038 61,670 7,245 8,037 1,377 5,159 6,452 1,892,959 19,267 57,292 8,060 15,251 7,987 68,902	15,955 19,021 21,900 32,836 9,663 3,346 80,345 20,593 26,804 3,976 20,641 3,211 7,048 4,731 250,018 9,564 13,371 104,200 6,091 5,334 138,017 61,670 7,991 7,347 1,333 5,797 6,624 1,377,784 21,589 61,464 8,681 17,405 7,925 68,902

		BY STUDY AREA (IN THOUSANDS)				
SACODE	TYPE	NAME	1995	1996	1997	1998
154534	1	CITIZENS TELECOMM, CO. OF NY-WEST, CNTY	44,000	44.118	86,796	66.009
155130	1	NEW YORK TEL.	32,437,541	35,067,011	35,254,514	36,042,951
			- , ,-	, , .	, - ,-	/ - /
TOTAL		NORTH CAROLINA	11,210,739	12,006,837	13,177,019	16,087,960
230468	2	ATLANTIC TEL. MEMB. CORP.	69.070	79,152	86,337	100,687
230469	2	BARNARDSVILLE TEL. CO.	2,763	3,057	3,519	3,620
230470	1	CAROLINA TEL. & TEL. CO.	2,665,730	2,609,599	2,903,215	4,469,260
230470	2		520,906	462,540		
		CENTRAL TEL. CO NORTH CAROLINA			513,697	1,204,527
230473	2	CITIZENS TEL. CONC	49,476	54,285	60,710	65,279
230474	2	THE CONCORD TEL. CO.	219,486	227,729	241,691	259,595
230476	2	ALLTEL CAROLINA INC NORTH	457,879	476,543	531,609	584,023
230479	1	GTE SOUTH INC NORTH CAROLINA	506,395	585,350	618,688	618,459
230483	2	LEXCOM TELEPHONE COMPANY	0	0	67,536	81,778
230498	2	SALUDA MOUNTAIN TEL. CO.	4,327	4,836	6,414	8,124
230502	2	STAR TEL. MEMB. CORP.	67,550	71,304	75,078	78,677
230509	1	CONTEL OF NC, INC. DBA GTE NC	240,732	303,220	317,477	343,954
230510	2	WILKES TEL. MEMB. CORP.	12,243	14,237	16,563	19,995
235193	1	SOUTHERN BELL-NC	6,394,182	7,114,985	7,734,485	8,249,982
			-,,	, , , ,	,,,,,,,,,,,,,,,,,,,,,,,,,,,,,,,,,,,,,,,	-, -,
TOTAL		NORTH DAKOTA	1,175,380	1,300,849	1,293,734	1,308,166
381447	2	CONTEL OF ND, INC., DBA GTE ND	24,389	63,065	66,019	67,393
381604	2	BEK COMMUNICATIONS COOPERATIVE	9,222	21,184	22,509	21,950
381607	2	CONSOLIDATED TELEPHONE COOPERATIVE	10,907	26,663	30,517	31,081
381610	2	DAKOTA CENTRAL RURAL TEL COOP ASSN	5,747	15,845	16,683	16,740
381616	2	INTER-COMMUNITY TELEPHONE COMPANY	3,405	8,127	9,080	8,880
381617	2	MIDSTATE TELEPHONE COMPANY	6,498	7,139	7,586	7,714
381630	2	POLAR COMMUNICATIONS MUTUAL AID CORP	24,797	27,901	29,516	29,514
381632	2	RESERVATION TELEPHONE COOPERATIVE	12,601	20,334	22,096	22,260
381634	2	SOURIS RIVER TELECOMMUNICATIONS COOPERATIVE	59,322	57,383	54,929	50,446
381637	2	WEST RIVER MUTUAL AID TELEPHONE CORP	29,717	44,711	54,318	61,932
385144	1	NORTHWESTERN BELL-NORTH DAKOTA	988,774	1,008,495	980,480	990,256
TOTAL		NORTHERN MARIANA ISLANDS	60,152	60,152	67,134	69,301
653700	1	MICRONESIAN TELECOMMUNICATIONS CORPORATION	60,152	60,152	67,134	69,301
	_		,	,	0.,	0.,000
TOTAL		OHIO	14,325,771	15,737,573	16,846,218	18,278,930
300597	2	CHILLICOTHE TEL. CO.	42,408	92,766	91,125	93,052
300598	2	MCCLURE TEL. CO.	1,522	1,741	1,899	2,321
300607	2	CONTINENTAL TEL. CO. OF OHIO	3,828	3,977	4,053	4,550
	2					
300612		THE FARMERS MUTUAL TEL CO - OKOLONA, OH	550	750 5.500	859	1,131
300613	2	LITTLE MIAMI COMM. CORP.	4,901	5,500	5,915	6,181
200615		OHIO (CONT.)	1 200 020	1 220 021	1 22 6 002	1 220 700
300615	1	GTE NORTH INC OHIO	1,290,030	1,330,921	1,336,993	1,338,799
300630	2	CENTRAL TELEPHONE COMPANY OF OHIO	184,526	209,591	252,237	273,542
300644	2	THE NOVA TEL. CO.	2,125	2,709	2,850	4,089
300658	2	SYCAMORE TEL. CO.	2,944	3,226	4,276	5,423
300661	1	UNITED TEL. CO. OF OHIO	1,268,151	1,299,103	1,413,684	2,011,688
300665	2	ALLTEL OHIO INC - WESTERN OHIO	213,022	228,114	254,687	272,207
300666	2	WESTERN RESERVE TEL. CO.	407,163	419,977	447,217	459,949
300682	2	C, C & S TELCO, INC OHIO	1,682	1,744	1,933	2,298
305062	1	CINCINNATI BELL-OHIO	2,093,739	2,278,268	2,382,660	2,541,272
305150	1	OHIO BELL TEL CO	8,809,178	9,859,184	10,645,830	11,262,426
				. , -	. ,	. ,
TOTAL		OKLAHOMA	5,027,288	5,367,436	6,122,123	6,229,591
431788	2	KANOKLA TELEPHONE ASSN.INC OK	3,460	4,178	4,848	4,888
431831	2	SOUTH CENTRAL TEL. ASSN., INCOK	890	1,038	948	1,358
431965	2	ALLTEL OKLAHOMA, INC.	34,982	35,503	38,589	33,375
431966	2	ATLAS TELEPHONE CO.	4,993	5,051	6,542	6,588
431969	2	BIXBY TELEPHONE CO.	16,803	18,161	20,553	29,595
						,
431974	2	CANADIAN VALLEY TELEPHONE CO.	2,743	2,674	2,910	2,772
431976	2	CARNEGIE TELEPHONE CO.INC.	3,324	4,126	4,731	4,257
431977	2	CENTRAL OKLAHOMA TELEPHONE CO.	3,820	3,809	3,774	3,809
431979	2	CHEROKEE TELEPHONE CO.	14,185	14,687	14,671	15,528
431980	2	CHICKASAW TELEPHONE CO.	35,829	42,197	47,705	46,965
431981	2	CHOUTEAU TELEPHONE CO.	7,110	7,110	8,023	7,748
431984	2	OKLAHOMA COMMUNICATION SYSTEMS INC.	32,297	36,035	39,339	43,967
431985	2	CROSS TELEPHONE CO.	19,833	19,207	15,662	21,621
431988	2	DOBSON TELEPHONE CO.	9,979	14,092	12,827	13,633
431994	2	GRAND TELEPHONE CO. INC.	10,034	11,211	11,502	10,867
431995	2	HINTON TELEPHONE CO.	5,814	6,495	8,162	7,883
432006	2	MCLOUD TELEPHONE CO.	11,561	12,810	13,827	16,539
432010	2	MID-AMERICA TEL.,INC.	4,635	4,253	4,122	4,040
432011	2	OKLAHOMA ALLTEL, INC.	53,309	54,630	55,061	52,837
432013	2	OKLAHOMA TELEPHONE & TELEGRAPH INC.	3,191	5,475	5,543	5,180
432014	2	OKLAHOMA WESTERN TELEPHONE CO.	6,161	6,945	7,478	7,789
432014	2	PANHANDLE TELEPHONE COOPERATIVE INC.	71,556	87,368	88,255	91,535
432017	2	PINE TELEPHONE CO INC- OK	11,980	17,478	29,262	38,460
732017	-	THE IEEE HOLE COME OR	11,700	17,770	27,202	50,400

		BY STUDY AREA (IN THOUSANDS)				
SACODE	TYPE	NAME	1995	1996	1997	1998
SHOODE			1,,,,	1,,,0	1,,,,	1,,,0
432018	2	PIONEER TEL. COOP. INC.	109,435	124,847	140,920	154,186
432020	2	POTTAWATOMIE TELEPHONE CO.	3,651	4,334	4,558	4,790
432020	2		17,759		14,399	
		SALINA-SPAVINAW TEL. CO.,INC.		17,413		22,821
432025	2	SOUTHWEST OKLAHOMA TEL. CO.	2,376	2,399	2,664	2,906
432029	2	TERRAL TEL. CO.	1,034	1,156	1,177	1,177
432030	2	TOTAH TELEPHONE CO. INC.	4,055	5,486	5,874	8,789
432032	2	VALLIANT TELEPHONE COMPANY	5,957	5,896	6,083	7,162
432034	2	WYANDOTTE TELEPHONE COMPANY	3,334	2,801	2,988	3,213
432080	1	GTE SOUTHWEST INC OKLAHOMA	237,696	295,862	328,876	380,427
435215	1	SOUTHWESTERN BELL-OKLAHOMA	4,273,503	4,492,709	5,170,251	5,172,884
TOTAL		OREGON	5,766,692	6,306,033	6,905,147	7,425,784
532226	2	MIDVALE TEL. EXCH. INC OR	749	865	998	1,144
						,
532359	2	BEAVER CREEK COOPERATIVE TEL. CO.	10,248	11,080	11,709	12,311
532361	2	CENTURYTEL OF EASTERN OREGON	148,349	199,710	201,412	207,251
532362	2	CANBY TELEPHONE ASSOCIATION	23,384	26,847	28,387	29,413
532363	2	CLEAR CREEK MUTUAL TELEPHONE CO.	8,659	9,538	10,413	10,772
532364	2	COLTON TELEPHONE COMPANY	3,319	3,442	3,512	3,725
532369	2	EAGLE TELEPHONE SYSTEM INC.	1,108	1,306	1,300	1,293
532371	2	CASCADE UTILITIES INC.	20,914	22,364	23,817	21,312
532375	2	ROOME TELECOMMUNICATIONS INC.	4,388	3,976	3,669	3,809
532376	2	HELIX TELEPHONE COMPANY	700	789	781	913
532377	2	HOME TELEPHONE COMPANY	1,519	1,719	1,915	1,899
532378	2	TRANS-CASCADES TELEPHONE COMPANY	368	404	497	379
532383	2	MOLALLA TELEPHONE COMPANY	13,268	14,640	15,075	16,678
532384	2	MONITOR COOPERATIVE TELEPHONE CO	1,429	1,693	1,934	2,002
532385	2	MONROE TELEPHONE COMPANY	2,477	2,751	2,929	3,134
532387	2	NEHALEM TELEPHONE AND TELEGRAPH	5,692	5,815	6,082	6,363
532388	2	NORTH STATE TELEPHONE COMPANY - OR	1,648	1,783	1,924	2,345
532389	2	OREGON TELEPHONE CORPORATION	5,276	5,926	6,281	6,980
532390	2	OREGON-IDAHO UTILITIES, INC.	3,448	3,767	4,255	4,233
532392	2	PINE TELEPHONE SYSTEM INC OR	2,659	2,761	2,841	3,071
532393	2	PIONEER TELEPHONE COOPERATIVE	35,999	39,383	42,819	42,420
532397	2	SCIO MUTUAL TEL. ASSOCIATION	4,734	5,138	5,232	5,588
532400	2	UNITED TELEPHONE CO OF THE NW - OR	173,796	173,796	211,033	355,744
532404	2	ASOTIN TELEPHONE COMPANY - OREGON	451	531	502	474
532416	1	GTE NORTHWEST INC OREGON	908,873	1,110,745	1,285,723	1,353,934
332410	1	OREGON (CONT.)	700,073	1,110,743	1,203,723	1,333,734
522456	2		57 200	62.504	61 654	62.015
532456	2	MALHEUR HOME TELEPHONE COMPANY	57,298	62,594	61,654	62,015
533401	2	MALHEUR HOME TELEPHONE COMPANY CITIZENS TELECOMMUNICATIONS COMPANY OF OREGON	39,714	40,949	44,001	53,804
		MALHEUR HOME TELEPHONE COMPANY				
533401 535163	2	MALHEUR HOMÉ TELEPHONE COMPANY CITIZENS TELECOMMUNICATIONS COMPANY OF OREGON PACIFIC NORTHWEST BELL-OREGON	39,714 4,286,224	40,949 4,551,721	44,001 4,924,452	53,804 5,212,777
533401 535163 TOTAL	2	MALHEUR HOMÉ TELEPHONE COMPANY CITIZENS TELECOMMUNICATIONS COMPANY OF OREGON PACIFIC NORTHWEST BELL-OREGON PENNSYLVANIA	39,714 4,286,224 19,263,356	40,949 4,551,721 20,827,102	44,001 4,924,452 20,975,038	53,804 5,212,777 22,052,208
533401 535163	2	MALHEUR HOMÉ TELEPHONE COMPANY CITIZENS TELECOMMUNICATIONS COMPANY OF OREGON PACIFIC NORTHWEST BELL-OREGON PENNSYLVANIA BREEZEWOOD TELEPHONE COMPANY	39,714 4,286,224 19,263,356 13,872	40,949 4,551,721	44,001 4,924,452 20,975,038 15,732	53,804 5,212,777
533401 535163 TOTAL	2	MALHEUR HOMÉ TELEPHONE COMPANY CITIZENS TELECOMMUNICATIONS COMPANY OF OREGON PACIFIC NORTHWEST BELL-OREGON PENNSYLVANIA	39,714 4,286,224 19,263,356 13,872 8,170	40,949 4,551,721 20,827,102	44,001 4,924,452 20,975,038	53,804 5,212,777 22,052,208
533401 535163 TOTAL 170149	2 1 2	MALHEUR HOMÉ TELEPHONE COMPANY CITIZENS TELECOMMUNICATIONS COMPANY OF OREGON PACIFIC NORTHWEST BELL-OREGON PENNSYLVANIA BREEZEWOOD TELEPHONE COMPANY	39,714 4,286,224 19,263,356 13,872	40,949 4,551,721 20,827,102 15,320	44,001 4,924,452 20,975,038 15,732	53,804 5,212,777 22,052,208 16,439
533401 535163 TOTAL 170149 170152	2 1 2 2	MALHEUR HOMÉ TELEPHONE COMPANY CITIZENS TELECOMMUNICATIONS COMPANY OF OREGON PACIFIC NORTHWEST BELL-OREGON PENNSYLVANIA BREEZEWOOD TELEPHONE COMPANY CANTON TELEPHONE COMPANY	39,714 4,286,224 19,263,356 13,872 8,170	40,949 4,551,721 20,827,102 15,320 8,608	44,001 4,924,452 20,975,038 15,732 8,872	53,804 5,212,777 22,052,208 16,439 9,362
533401 535163 TOTAL 170149 170152 170168 170169	2 1 2 2 2 2 1	MALHEUR HOMÉ TELEPHONE COMPANY CITIZENS TELECOMMUNICATIONS COMPANY OF OREGON PACIFIC NORTHWEST BELL-OREGON  PENNSYLVANIA BREEZEWOOD TELEPHONE COMPANY CANTON TELEPHONE COMPANY ENTERPRISE TELEPHONE COMPANY GTE NORTH INC PENNSYLVANIA	39,714 4,286,224 19,263,356 13,872 8,170 80,142 937,533	40,949 4,551,721 20,827,102 15,320 8,608 64,701 1,005,971	44,001 4,924,452 20,975,038 15,732 8,872 69,673 1,159,492	53,804 5,212,777 22,052,208 16,439 9,362 72,689 1,226,668
533401 535163 TOTAL 170149 170152 170168 170169 170170	2 1 2 2 2 1 1	MALHEUR HOMÉ TELEPHONE COMPANY CITIZENS TELECOMMUNICATIONS COMPANY OF OREGON PACIFIC NORTHWEST BELL-OREGON  PENNSYLVANIA BREEZEWOOD TELEPHONE COMPANY CANTON TELEPHONE COMPANY ENTERPRISE TELEPHONE COMPANY GTE NORTH INC PENNSYLVANIA CONTEL OF PA, INC. DBA GTE PA	39,714 4,286,224 19,263,356 13,872 8,170 80,142 937,533 101,486	40,949 4,551,721 20,827,102 15,320 8,608 64,701 1,005,971 101,602	44,001 4,924,452 20,975,038 15,732 8,872 69,673 1,159,492 113,725	53,804 5,212,777 22,052,208 16,439 9,362 72,689 1,226,668 120,827
533401 535163 TOTAL 170149 170152 170168 170169 170170 170176	2 1 2 2 2 2 1 1 2	MALHEUR HOMÉ TELEPHONE COMPANY CITIZENS TELECOMMUNICATIONS COMPANY OF OREGON PACIFIC NORTHWEST BELL-OREGON  PENNSYLVANIA BREEZEWOOD TELEPHONE COMPANY CANTON TELEPHONE COMPANY ENTERPRISE TELEPHONE COMPANY GTE NORTH INC PENNSYLVANIA CONTEL OF PA, INC. DBA GTE PA ALLTEL PENNSYLVANIA INC.	39,714 4,286,224 19,263,356 13,872 8,170 80,142 937,533 101,486 443,841	40,949 4,551,721 20,827,102 15,320 8,608 64,701 1,005,971 101,602 471,576	44,001 4,924,452 20,975,038 15,732 8,872 69,673 1,159,492 113,725 471,135	53,804 5,212,777 22,052,208 16,439 9,362 72,689 1,226,668 120,827 484,995
533401 535163 TOTAL 170149 170152 170168 170169 170170 170176 170177	2 1 2 2 2 2 1 1 2 2 2	MALHEUR HOMÉ TELEPHONE COMPANY CITIZENS TELECOMMUNICATIONS COMPANY OF OREGON PACIFIC NORTHWEST BELL-OREGON  PENNSYLVANIA BREEZEWOOD TELEPHONE COMPANY CANTON TELEPHONE COMPANY ENTERPRISE TELEPHONE COMPANY GTE NORTH INC PENNSYLVANIA CONTEL OF PA, INC. DBA GTE PA ALLTEL PENNSYLVANIA INC. LACKAWAXEN TEL. CO.	39,714 4,286,224 19,263,356 13,872 8,170 80,142 937,533 101,486 443,841 9,945	40,949 4,551,721 20,827,102 15,320 8,608 64,701 1,005,971 101,602 471,576 12,948	44,001 4,924,452 20,975,038 15,732 8,872 69,673 1,159,492 113,725 471,135 11,938	53,804 5,212,777 22,052,208 16,439 9,362 72,689 1,226,668 120,827 484,995 12,948
533401 535163 TOTAL 170149 170152 170168 170169 170170 170176 170177 170178	2 1 2 2 2 2 1 1 2 2 2 2	MALHEUR HOMÉ TELEPHONE COMPANY CITIZENS TELECOMMUNICATIONS COMPANY OF OREGON PACIFIC NORTHWEST BELL-OREGON  PENNSYLVANIA BREEZEWOOD TELEPHONE COMPANY CANTON TELEPHONE COMPANY ENTERPRISE TELEPHONE COMPANY GTE NORTH INC PENNSYLVANIA CONTEL OF PA, INC. DBA GTE PA ALLTEL PENNSYLVANIA INC. LACKAWAXEN TEL. CO. FRONTIER COMMLAKEWOOD, INC.	39,714 4,286,224 19,263,356 13,872 8,170 80,142 937,533 101,486 443,841 9,945 2,728	40,949 4,551,721 20,827,102 15,320 8,608 64,701 1,005,971 101,602 471,576 12,948 2,865	44,001 4,924,452 20,975,038 15,732 8,872 69,673 1,159,492 113,725 471,135 11,938 3,109	53,804 5,212,777 22,052,208 16,439 9,362 72,689 1,226,668 120,827 484,995 12,948 3,383
533401 535163 TOTAL 170149 170152 170168 170169 170170 170177 170177 170178 170183	2 1 2 2 2 2 1 1 2 2 2 2 2 2 2 2 2 2 2 2	MALHEUR HOMÉ TELEPHONE COMPANY CITIZENS TELECOMMUNICATIONS COMPANY OF OREGON PACIFIC NORTHWEST BELL-OREGON  PENNSYLVANIA BREEZEWOOD TELEPHONE COMPANY CANTON TELEPHONE COMPANY ENTERPRISE TELEPHONE COMPANY GTE NORTH INC PENNSYLVANIA CONTEL OF PA, INC. DBA GTE PA ALLTEL PENNSYLVANIA INC. LACKAWAXEN TEL. CO. FRONTIER COMMLAKEWOOD, INC. MAHANOY & MAHANTONGO TEL. CO.	39,714 4,286,224 19,263,356 13,872 8,170 80,142 937,533 101,486 443,841 9,945 2,728 5,991	40,949 4,551,721 20,827,102 15,320 8,608 64,701 1,005,971 101,602 471,576 12,948 2,865 6,342	44,001 4,924,452 20,975,038 15,732 8,872 69,673 1,159,492 113,725 471,135 11,938 3,109 6,589	53,804 5,212,777 22,052,208 16,439 9,362 72,689 1,226,668 120,827 484,995 12,948 3,383 6,642
533401 535163 TOTAL 170149 170152 170168 170170 170176 170177 170178 170183 170189	2 1 2 2 2 1 1 1 2 2 2 2 2 2 2 2 2 2 2 2	MALHEUR HOMÉ TELEPHONE COMPANY CITIZENS TELECOMMUNICATIONS COMPANY OF OREGON PACIFIC NORTHWEST BELL-OREGON  PENNSYLVANIA  BREEZEWOOD TELEPHONE COMPANY CANTON TELEPHONE COMPANY ENTERPRISE TELEPHONE COMPANY GTE NORTH INC PENNSYLVANIA CONTEL OF PA, INC. DBA GTE PA ALLTEL PENNSYLVANIA INC. LACKAWAXEN TEL. CO. FRONTIER COMMLAKEWOOD, INC. MAHANOY & MAHANTONGO TEL. CO. ARMSTRONG TEL. COPA	39,714 4,286,224 19,263,356 13,872 8,170 80,142 937,533 101,486 443,841 9,945 2,728 5,991 4,897	40,949 4,551,721 20,827,102 15,320 8,608 64,701 1,005,971 101,602 471,576 12,948 2,865 6,342 4,895	44,001 4,924,452 20,975,038 15,732 8,872 69,673 1,159,492 113,725 471,135 11,938 3,109 6,589 4,813	53,804 5,212,777 22,052,208 16,439 9,362 72,689 1,226,668 120,827 484,995 12,948 3,383 6,642 4,472
533401 535163 TOTAL 170149 170152 170168 170170 170176 170177 170178 170183 170189 170192	2 1 2 2 2 1 1 2 2 2 2 2 2 2 2 2 2 2 2 2	MALHEUR HOMÉ TELEPHONE COMPANY CITIZENS TELECOMMUNICATIONS COMPANY OF OREGON PACIFIC NORTHWEST BELL-OREGON  PENNSYLVANIA  BREEZEWOOD TELEPHONE COMPANY CANTON TELEPHONE COMPANY ENTERPRISE TELEPHONE COMPANY GTE NORTH INC PENNSYLVANIA CONTEL OF PA, INC. DBA GTE PA ALLTEL PENNSYLVANIA INC. LACKAWAXEN TEL. CO. FRONTIER COMMLAKEWOOD, INC. MAHANOY & MAHANTONGO TEL. CO. ARMSTRONG TEL. COPA NORTH PENN TEL. CO.	39,714 4,286,224 19,263,356 13,872 8,170 80,142 937,533 101,486 443,841 9,945 2,728 5,991 4,897 15,700	40,949 4,551,721 20,827,102 15,320 8,608 64,701 1,005,971 101,602 471,576 12,948 2,865 6,342 4,895 19,335	44,001 4,924,452 20,975,038 15,732 8,872 69,673 1,159,492 113,725 471,135 11,938 3,109 6,589 4,813 20,090	53,804 5,212,777 22,052,208 16,439 9,362 72,689 1,226,668 120,827 484,995 12,948 3,383 6,642 4,472 21,527
533401 535163 TOTAL 170149 170152 170168 170170 170176 170177 170178 170183 170189 170192 170194	2 1 2 2 2 2 1 1 2 2 2 2 2 2 2 2 2 2 2 2	MALHEUR HOMÉ TELEPHONE COMPANY CITIZENS TELECOMMUNICATIONS COMPANY OF OREGON PACIFIC NORTHWEST BELL-OREGON  PENNSYLVANIA BREEZEWOOD TELEPHONE COMPANY CANTON TELEPHONE COMPANY ENTERPRISE TELEPHONE COMPANY GTE NORTH INC PENNSYLVANIA CONTEL OF PA, INC. DBA GTE PA ALLTEL PENNSYLVANIA INC. LACKAWAXEN TEL. CO. FRONTIER COMMLAKEWOOD, INC. MAHANOY & MAHANTONGO TEL. CO. ARMSTRONG TEL. COPA NORTH PENN TEL. CO. FRONTIER COMMOSWAYO RIVER, INC.	39,714 4,286,224 19,263,356 13,872 8,170 80,142 937,533 101,486 443,841 9,945 2,728 5,991 4,897 15,700 7,940	40,949 4,551,721 20,827,102 15,320 8,608 64,701 1,005,971 101,602 471,576 12,948 2,865 6,342 4,895 19,335 5,871	44,001 4,924,452 20,975,038 15,732 8,872 69,673 1,159,492 113,725 471,135 11,938 3,109 6,589 4,813 20,090 6,580	53,804 5,212,777 22,052,208 16,439 9,362 72,689 1,226,668 120,827 484,995 12,948 3,383 6,642 4,472 21,527 6,933
533401 535163 TOTAL 170149 170152 170168 170169 170170 170176 170177 170178 170183 170189 170192 170194 170201	2 1 2 2 2 2 1 1 2 2 2 2 2 2 2 2 2 2 2 2	MALHEUR HOMÉ TELEPHONE COMPANY CITIZENS TELECOMMUNICATIONS COMPANY OF OREGON PACIFIC NORTHWEST BELL-OREGON  PENNSYLVANIA BREEZEWOOD TELEPHONE COMPANY CANTON TELEPHONE COMPANY ENTERPRISE TELEPHONE COMPANY GTE NORTH INC PENNSYLVANIA CONTEL OF PA, INC. DBA GTE PA ALLTEL PENNSYLVANIA INC. LACKAWAXEN TEL. CO. FRONTIER COMMLAKEWOOD, INC. MAHANOY & MAHANTONGO TEL. CO. ARMSTRONG TEL. COPA NORTH PENN TEL. CO. FRONTIER COMMOSWAYO RIVER, INC. GTE NORTH, INC PA	39,714 4,286,224 19,263,356 13,872 8,170 80,142 937,533 101,486 443,841 9,945 2,728 5,991 4,897 15,700 7,940 86,236	40,949 4,551,721 20,827,102 15,320 8,608 64,701 1,005,971 101,602 471,576 12,948 2,865 6,342 4,895 19,335 5,871 90,981	44,001 4,924,452 20,975,038 15,732 8,872 69,673 1,159,492 113,725 471,135 11,938 3,109 6,589 4,813 20,090 6,580 96,149	53,804 5,212,777 22,052,208 16,439 9,362 72,689 1,226,668 120,827 484,995 12,948 3,383 6,642 4,472 21,527 6,933 100,586
533401 535163 TOTAL 170149 170152 170168 170169 170170 170177 170178 170183 170183 170189 170192 170194 170201 170206	2 1 2 2 2 2 1 1 2 2 2 2 2 2 2 2 2 2 2 2	MALHEUR HOMÉ TELEPHONE COMPANY CITIZENS TELECOMMUNICATIONS COMPANY OF OREGON PACIFIC NORTHWEST BELL-OREGON  PENNSYLVANIA BREEZEWOOD TELEPHONE COMPANY CANTON TELEPHONE COMPANY ENTERPRISE TELEPHONE COMPANY GTE NORTH INC PENNSYLVANIA CONTEL OF PA, INC. DBA GTE PA ALLTEL PENNSYLVANIA INC. LACKAWAXEN TEL. CO. FRONTIER COMMLAKEWOOD, INC. MAHANOY & MAHANTONGO TEL. CO. ARMSTRONG TEL. COPA NORTH PENN TEL. CO. FRONTIER COMMOSWAYO RIVER, INC. GTE NORTH, INC PA SUGAR VALLEY TEL. CO.	39,714 4,286,224 19,263,356 13,872 8,170 80,142 937,533 101,486 443,841 9,945 2,728 5,991 4,897 15,700 7,940 86,236 2,191	40,949 4,551,721 20,827,102 15,320 8,608 64,701 1,005,971 101,602 471,576 12,948 2,865 6,342 4,895 19,335 5,871 90,981 2,321	44,001 4,924,452 15,732 8,872 69,673 1,159,492 113,725 471,135 11,938 3,109 6,589 4,813 20,090 6,580 96,149 2,448	53,804 5,212,777 22,052,208 16,439 9,362 72,689 1,226,668 120,827 484,995 12,948 3,383 6,642 4,472 21,527 6,933 100,586 2,433
533401 535163 TOTAL 170149 170152 170168 170169 170170 170177 170178 170183 170189 170192 170194 170206 170209	2 1 2 2 2 1 1 2 2 2 2 2 2 2 2 2 1 1 2 2 2 1 2 1 2 1 2 1 2 1 1 1 2 1	MALHEUR HOMÉ TELEPHONE COMPANY CITIZENS TELECOMMUNICATIONS COMPANY OF OREGON PACIFIC NORTHWEST BELL-OREGON  PENNSYLVANIA BREEZEWOOD TELEPHONE COMPANY CANTON TELEPHONE COMPANY ENTERPRISE TELEPHONE COMPANY GTE NORTH INC PENNSYLVANIA CONTEL OF PA, INC. DBA GTE PA ALLTEL PENNSYLVANIA INC. LACKAWAXEN TEL. CO. FRONTIER COMMLAKEWOOD, INC. MAHANOY & MAHANTONGO TEL. CO. ARMSTRONG TEL. COPA NORTH PENN TEL. CO. FRONTIER COMMOSWAYO RIVER, INC. GTE NORTH, INC PA SUGAR VALLEY TEL. CO. UNITED TEL. CO. OF PA	39,714 4,286,224 19,263,356 13,872 8,170 80,142 937,533 101,486 443,841 9,945 2,728 5,991 4,897 15,700 7,940 86,236 2,191 786,681	40,949 4,551,721 20,827,102 15,320 8,608 64,701 1,005,971 101,602 471,576 12,948 2,865 6,342 4,895 19,335 5,871 90,981 2,321 814,989	44,001 4,924,452 15,732 8,872 69,673 1,159,492 113,725 471,135 11,938 3,109 6,589 4,813 20,090 6,580 96,149 2,448 860,129	53,804 5,212,777 22,052,208 16,439 9,362 72,689 1,226,668 120,827 484,995 12,948 3,383 6,642 4,472 21,527 6,933 100,586 2,433 1,394,796
533401 535163 TOTAL 170149 170152 170168 170169 170170 170177 170178 170183 170183 170189 170192 170194 170201 170206	2 1 2 2 2 2 1 1 2 2 2 2 2 2 2 2 2 2 2 2	MALHEUR HOMÉ TELEPHONE COMPANY CITIZENS TELECOMMUNICATIONS COMPANY OF OREGON PACIFIC NORTHWEST BELL-OREGON  PENNSYLVANIA BREEZEWOOD TELEPHONE COMPANY CANTON TELEPHONE COMPANY ENTERPRISE TELEPHONE COMPANY GTE NORTH INC PENNSYLVANIA CONTEL OF PA, INC. DBA GTE PA ALLTEL PENNSYLVANIA INC. LACKAWAXEN TEL. CO. FRONTIER COMMLAKEWOOD, INC. MAHANOY & MAHANTONGO TEL. CO. ARMSTRONG TEL. COPA NORTH PENN TEL. CO. FRONTIER COMMOSWAYO RIVER, INC. GTE NORTH, INC PA SUGAR VALLEY TEL. CO.	39,714 4,286,224 19,263,356 13,872 8,170 80,142 937,533 101,486 443,841 9,945 2,728 5,991 4,897 15,700 7,940 86,236 2,191	40,949 4,551,721 20,827,102 15,320 8,608 64,701 1,005,971 101,602 471,576 12,948 2,865 6,342 4,895 19,335 5,871 90,981 2,321	44,001 4,924,452 15,732 8,872 69,673 1,159,492 113,725 471,135 11,938 3,109 6,589 4,813 20,090 6,580 96,149 2,448	53,804 5,212,777 22,052,208 16,439 9,362 72,689 1,226,668 120,827 484,995 12,948 3,383 6,642 4,472 21,527 6,933 100,586 2,433
533401 535163 TOTAL 170149 170152 170168 170169 170170 170177 170178 170183 170189 170192 170194 170206 170209	2 1 2 2 2 1 1 2 2 2 2 2 2 2 2 2 1 1 2 2 2 1 2 1 2 1 2 1 2 1 1 1 2 1	MALHEUR HOMÉ TELEPHONE COMPANY CITIZENS TELECOMMUNICATIONS COMPANY OF OREGON PACIFIC NORTHWEST BELL-OREGON  PENNSYLVANIA BREEZEWOOD TELEPHONE COMPANY CANTON TELEPHONE COMPANY ENTERPRISE TELEPHONE COMPANY GTE NORTH INC PENNSYLVANIA CONTEL OF PA, INC. DBA GTE PA ALLTEL PENNSYLVANIA INC. LACKAWAXEN TEL. CO. FRONTIER COMMLAKEWOOD, INC. MAHANOY & MAHANTONGO TEL. CO. ARMSTRONG TEL. COPA NORTH PENN TEL. CO. FRONTIER COMMOSWAYO RIVER, INC. GTE NORTH, INC PA SUGAR VALLEY TEL. CO. UNITED TEL. CO. OF PA	39,714 4,286,224 19,263,356 13,872 8,170 80,142 937,533 101,486 443,841 9,945 2,728 5,991 4,897 15,700 7,940 86,236 2,191 786,681	40,949 4,551,721 20,827,102 15,320 8,608 64,701 1,005,971 101,602 471,576 12,948 2,865 6,342 4,895 19,335 5,871 90,981 2,321 814,989	44,001 4,924,452 15,732 8,872 69,673 1,159,492 113,725 471,135 11,938 3,109 6,589 4,813 20,090 6,580 96,149 2,448 860,129	53,804 5,212,777 22,052,208 16,439 9,362 72,689 1,226,668 120,827 484,995 12,948 3,383 6,642 4,472 21,527 6,933 100,586 2,433 1,394,796
533401 535163 TOTAL 170149 170152 170168 170169 170170 170177 170178 170183 170189 170192 170194 170206 170209	2 1 2 2 2 1 1 2 2 2 2 2 2 2 2 2 1 1 2 2 2 1 2 1 2 1 2 1 2 1 1 1 2 1	MALHEUR HOMÉ TELEPHONE COMPANY CITIZENS TELECOMMUNICATIONS COMPANY OF OREGON PACIFIC NORTHWEST BELL-OREGON  PENNSYLVANIA BREEZEWOOD TELEPHONE COMPANY CANTON TELEPHONE COMPANY ENTERPRISE TELEPHONE COMPANY GTE NORTH INC PENNSYLVANIA CONTEL OF PA, INC. DBA GTE PA ALLTEL PENNSYLVANIA INC. LACKAWAXEN TEL. CO. FRONTIER COMMLAKEWOOD, INC. MAHANOY & MAHANTONGO TEL. CO. ARMSTRONG TEL. COPA NORTH PENN TEL. CO. FRONTIER COMMOSWAYO RIVER, INC. GTE NORTH, INC PA SUGAR VALLEY TEL. CO. UNITED TEL. CO. OF PA	39,714 4,286,224 19,263,356 13,872 8,170 80,142 937,533 101,486 443,841 9,945 2,728 5,991 4,897 15,700 7,940 86,236 2,191 786,681	40,949 4,551,721 20,827,102 15,320 8,608 64,701 1,005,971 101,602 471,576 12,948 2,865 6,342 4,895 19,335 5,871 90,981 2,321 814,989	44,001 4,924,452 15,732 8,872 69,673 1,159,492 113,725 471,135 11,938 3,109 6,589 4,813 20,090 6,580 96,149 2,448 860,129	53,804 5,212,777 22,052,208 16,439 9,362 72,689 1,226,668 120,827 484,995 12,948 3,383 6,642 4,472 21,527 6,933 100,586 2,433 1,394,796
533401 535163 TOTAL 170149 170152 170168 170169 170170 170177 170178 170183 170189 170192 170194 170201 170206 170209 175000	2 1 2 2 2 2 1 1 2 2 2 2 2 2 2 2 1 2 2 1 2 1 2 1 1 2 1	MALHEUR HOMÉ TELEPHONE COMPANY CITIZENS TELECOMMUNICATIONS COMPANY OF OREGON PACIFIC NORTHWEST BELL-OREGON  PENNSYLVANIA BREEZEWOOD TELEPHONE COMPANY CANTON TELEPHONE COMPANY ENTERPRISE TELEPHONE COMPANY GTE NORTH INC PENNSYLVANIA CONTEL OF PA, INC. DBA GTE PA ALLTEL PENNSYLVANIA INC. LACKAWAXEN TEL. CO. FRONTIER COMMLAKEWOOD, INC. MAHANOY & MAHANTONGO TEL. CO. ARMSTRONG TEL. COPA NORTH PENN TEL. CO. FRONTIER COMMOSWAYO RIVER, INC. GTE NORTH, INC PA SUGAR VALLEY TEL. CO. UNITED TEL. CO. OF PA BELL OF PENNSYLVANIA	39,714 4,286,224 19,263,356 13,872 8,170 80,142 937,533 101,486 443,841 9,945 2,728 5,991 4,897 15,700 7,940 86,236 2,191 786,681 16,756,000	40,949 4,551,721 20,827,102 15,320 8,608 64,701 1,005,971 101,602 471,576 12,948 2,865 6,342 4,895 19,335 5,871 90,981 2,321 814,989 18,198,777 2,976,662	44,001 4,924,452 20,975,038 15,732 8,872 69,673 1,159,492 113,725 471,135 11,938 3,109 6,589 4,813 20,090 6,580 96,149 2,448 860,129 18,124,564	53,804 5,212,777 22,052,208 16,439 9,362 72,689 1,226,668 120,827 484,995 12,948 3,383 6,642 4,472 21,527 6,933 100,586 2,433 1,394,796 18,567,507
533401 535163 TOTAL 170149 170152 170168 170169 170170 170176 170177 170178 170183 170189 170192 170194 170206 170209 175000 TOTAL 633200	2 1 2 2 2 2 1 1 2 2 2 2 2 2 2 1 1 2 1 2	MALHEUR HOMÉ TELEPHONE COMPANY CITIZENS TELECOMMUNICATIONS COMPANY OF OREGON PACIFIC NORTHWEST BELL-OREGON  PENNSYLVANIA BREEZEWOOD TELEPHONE COMPANY CANTON TELEPHONE COMPANY ENTERPRISE TELEPHONE COMPANY GTE NORTH INC PENNSYLVANIA CONTEL OF PA, INC. DBA GTE PA ALLTEL PENNSYLVANIA INC. LACKAWAXEN TEL. CO. FRONTIER COMMLAKEWOOD, INC. MAHANOY & MAHANTONGO TEL. CO. ARMSTRONG TEL. COPA NORTH PENN TEL. CO. FRONTIER COMMOSWAYO RIVER, INC. GTE NORTH, INC PA SUGAR VALLEY TEL. CO. UNITED TEL. CO. OF PA BELL OF PENNSYLVANIA  PUERTO RICO PUERTO RICO  PUERTO RICO COMMUNICATION AUTHORITY	39,714 4,286,224 19,263,356 13,872 8,170 80,142 937,533 101,486 443,841 9,945 2,728 5,991 4,897 15,700 7,940 86,236 2,191 786,681 16,756,000 3,060,027 343,379	40,949 4,551,721 20,827,102 15,320 8,608 64,701 1,005,971 101,602 471,576 12,948 2,865 6,342 4,895 19,335 5,871 90,981 2,321 814,989 18,198,777 2,976,662 358,816	44,001 4,924,452 20,975,038 15,732 8,872 69,673 1,159,492 113,725 471,135 11,938 3,109 6,589 4,813 20,090 6,580 96,149 2,448 860,129 18,124,564 3,234,292 420,490	53,804 5,212,777 22,052,208 16,439 9,362 72,689 1,226,668 120,827 484,995 12,948 3,383 6,642 4,472 21,527 6,933 100,586 2,433 1,394,796 18,567,507 3,644,792 481,281
533401 535163 TOTAL 170149 170152 170168 170169 170170 170177 170178 170183 170189 170192 170194 170201 170206 170209 175000	2 1 2 2 2 2 1 1 2 2 2 2 2 2 2 2 1 2 2 1 2 1 2 1 1 2 1	MALHEUR HOMÉ TELEPHONE COMPANY CITIZENS TELECOMMUNICATIONS COMPANY OF OREGON PACIFIC NORTHWEST BELL-OREGON  PENNSYLVANIA BREEZEWOOD TELEPHONE COMPANY CANTON TELEPHONE COMPANY ENTERPRISE TELEPHONE COMPANY GTE NORTH INC PENNSYLVANIA CONTEL OF PA, INC. DBA GTE PA ALLTEL PENNSYLVANIA INC. LACKAWAXEN TEL. CO. FRONTIER COMMLAKEWOOD, INC. MAHANOY & MAHANTONGO TEL. CO. ARMSTRONG TEL. COPA NORTH PENN TEL. CO. FRONTIER COMMOSWAYO RIVER, INC. GTE NORTH, INC PA SUGAR VALLEY TEL. CO. UNITED TEL. CO. OF PA BELL OF PENNSYLVANIA	39,714 4,286,224 19,263,356 13,872 8,170 80,142 937,533 101,486 443,841 9,945 2,728 5,991 4,897 15,700 7,940 86,236 2,191 786,681 16,756,000	40,949 4,551,721 20,827,102 15,320 8,608 64,701 1,005,971 101,602 471,576 12,948 2,865 6,342 4,895 19,335 5,871 90,981 2,321 814,989 18,198,777 2,976,662	44,001 4,924,452 20,975,038 15,732 8,872 69,673 1,159,492 113,725 471,135 11,938 3,109 6,589 4,813 20,090 6,580 96,149 2,448 860,129 18,124,564	53,804 5,212,777 22,052,208 16,439 9,362 72,689 1,226,668 120,827 484,995 12,948 3,383 6,642 4,472 21,527 6,933 100,586 2,433 1,394,796 18,567,507
533401 535163 TOTAL 170149 170152 170168 170169 170170 170177 170178 170183 170189 170192 170194 170206 170209 175000 TOTAL 633200 633201	2 1 2 2 2 2 1 1 2 2 2 2 2 2 2 1 1 2 1 2	MALHEUR HOMÉ TELEPHONE COMPANY CITIZENS TELECOMMUNICATIONS COMPANY OF OREGON PACIFIC NORTHWEST BELL-OREGON  PENNSYLVANIA  BREEZEWOOD TELEPHONE COMPANY CANTON TELEPHONE COMPANY ENTERPRISE TELEPHONE COMPANY GTE NORTH INC PENNSYLVANIA CONTEL OF PA, INC. DBA GTE PA ALLTEL PENNSYLVANIA INC. LACKAWAXEN TEL. CO. FRONTIER COMMLAKEWOOD, INC. MAHANOY & MAHANTONGO TEL. CO. ARMSTRONG TEL. COPA NORTH PENN TEL. CO. FRONTIER COMMOSWAYO RIVER, INC. GTE NORTH, INC PA SUGAR VALLEY TEL. CO. UNITED TEL. CO. OF PA BELL OF PENNSYLVANIA  PUERTO RICO PUERTO RICO COMMUNICATION AUTHORITY PUERTO RICO TEL. CO.	39,714 4,286,224  19,263,356 13,872 8,170 80,142 937,533 101,486 443,841 9,945 2,728 5,991 4,897 15,700 7,940 86,236 2,191 786,681 16,756,000  3,060,027 343,379 2,716,648	40,949 4,551,721 20,827,102 15,320 8,608 64,701 1,005,971 101,602 471,576 12,948 2,865 6,342 4,895 19,335 5,871 90,981 2,321 814,989 18,198,777 2,976,662 358,816 2,617,846	44,001 4,924,452 15,732 8,872 69,673 1,159,492 113,725 471,135 11,938 3,109 6,589 4,813 20,090 6,580 96,149 2,448 860,129 18,124,564 3,234,292 420,490 2,813,802	53,804 5,212,777 22,052,208 16,439 9,362 72,689 1,226,668 120,827 484,995 12,948 3,383 6,642 4,472 21,527 6,933 100,586 2,433 1,394,796 18,567,507 3,644,792 481,281 3,163,511
533401 535163 TOTAL 170149 170152 170168 170169 170170 170177 170178 170183 170189 170192 170194 170206 170209 175000 TOTAL 633200 633201	2 1 2 2 2 2 1 1 2 2 2 2 2 2 2 1 1 1 2 1 1 1 1 1 1 1 1 1 1 1 1	MALHEUR HOMÉ TELEPHONE COMPANY CITIZENS TELECOMMUNICATIONS COMPANY OF OREGON PACIFIC NORTHWEST BELL-OREGON  PENNSYLVANIA  BREEZEWOOD TELEPHONE COMPANY CANTON TELEPHONE COMPANY ENTERPRISE TELEPHONE COMPANY GTE NORTH INC PENNSYLVANIA CONTEL OF PA, INC. DBA GTE PA ALLTEL PENNSYLVANIA INC. LACKAWAXEN TEL. CO. FRONTIER COMMLAKEWOOD, INC. MAHANOY & MAHANTONGO TEL. CO. ARMSTRONG TEL. COPA NORTH PENN TEL. CO. FRONTIER COMMOSWAYO RIVER, INC. GTE NORTH, INC PA SUGAR VALLEY TEL. CO. UNITED TEL. CO. OF PA BELL OF PENNSYLVANIA  PUERTO RICO PUERTO RICO COMMUNICATION AUTHORITY PUERTO RICO TEL. CO. RHODE ISLAND	39,714 4,286,224 19,263,356 13,872 8,170 80,142 937,533 101,486 443,841 9,945 2,728 5,991 4,897 15,700 7,940 86,236 2,191 786,681 16,756,000 3,060,027 343,379 2,716,648	40,949 4,551,721 20,827,102 15,320 8,608 64,701 1,005,971 101,602 471,576 12,948 2,865 6,342 4,895 19,335 5,871 90,981 2,321 814,989 18,198,777 2,976,662 358,816 2,617,846	44,001 4,924,452 20,975,038 15,732 8,872 69,673 1,159,492 113,725 471,135 11,938 3,109 6,589 4,813 20,090 6,580 96,149 2,448 860,129 18,124,564 3,234,292 420,490 2,813,802 2,486,255	53,804 5,212,777 22,052,208 16,439 9,362 72,689 1,226,668 120,827 484,995 12,948 3,383 6,642 4,472 21,527 6,933 100,586 2,433 1,394,796 18,567,507 3,644,792 481,281 3,163,511 2,617,401
533401 535163 TOTAL 170149 170152 170168 170169 170170 170177 170178 170183 170189 170192 170194 170206 170209 175000 TOTAL 633200 633201	2 1 2 2 2 2 1 1 2 2 2 2 2 2 2 1 1 2 1 2	MALHEUR HOMÉ TELEPHONE COMPANY CITIZENS TELECOMMUNICATIONS COMPANY OF OREGON PACIFIC NORTHWEST BELL-OREGON  PENNSYLVANIA  BREEZEWOOD TELEPHONE COMPANY CANTON TELEPHONE COMPANY ENTERPRISE TELEPHONE COMPANY GTE NORTH INC PENNSYLVANIA CONTEL OF PA, INC. DBA GTE PA ALLTEL PENNSYLVANIA INC. LACKAWAXEN TEL. CO. FRONTIER COMMLAKEWOOD, INC. MAHANOY & MAHANTONGO TEL. CO. ARMSTRONG TEL. COPA NORTH PENN TEL. CO. FRONTIER COMMOSWAYO RIVER, INC. GTE NORTH, INC PA SUGAR VALLEY TEL. CO. UNITED TEL. CO. OF PA BELL OF PENNSYLVANIA  PUERTO RICO PUERTO RICO COMMUNICATION AUTHORITY PUERTO RICO TEL. CO.	39,714 4,286,224  19,263,356 13,872 8,170 80,142 937,533 101,486 443,841 9,945 2,728 5,991 4,897 15,700 7,940 86,236 2,191 786,681 16,756,000  3,060,027 343,379 2,716,648	40,949 4,551,721 20,827,102 15,320 8,608 64,701 1,005,971 101,602 471,576 12,948 2,865 6,342 4,895 19,335 5,871 90,981 2,321 814,989 18,198,777 2,976,662 358,816 2,617,846	44,001 4,924,452 15,732 8,872 69,673 1,159,492 113,725 471,135 11,938 3,109 6,589 4,813 20,090 6,580 96,149 2,448 860,129 18,124,564 3,234,292 420,490 2,813,802	53,804 5,212,777 22,052,208 16,439 9,362 72,689 1,226,668 120,827 484,995 12,948 3,383 6,642 4,472 21,527 6,933 100,586 2,433 1,394,796 18,567,507 3,644,792 481,281 3,163,511
533401 535163 TOTAL 170149 170152 170168 170169 170170 170176 170177 170178 170183 170189 170192 170194 170206 170209 175000 TOTAL 633200 633201 TOTAL 585114	2 1 2 2 2 2 1 1 2 2 2 2 2 2 2 1 1 1 2 1 1 1 1 1 1 1 1 1 1 1 1	MALHEUR HOMÉ TELEPHONE COMPANY CITIZENS TELECOMMUNICATIONS COMPANY OF OREGON PACIFIC NORTHWEST BELL-OREGON  PENNSYLVANIA BREEZEWOOD TELEPHONE COMPANY CANTON TELEPHONE COMPANY ENTERPRISE TELEPHONE COMPANY GTE NORTH INC PENNSYLVANIA CONTEL OF PA, INC. DBA GTE PA ALLTEL PENNSYLVANIA INC. LACKAWAXEN TEL. CO. FRONTIER COMMLAKEWOOD, INC. MAHANOY & MAHANTONGO TEL. CO. ARMSTRONG TEL. COPA NORTH PENN TEL. CO. FRONTIER COMMOSWAYO RIVER, INC. GTE NORTH, INC PA SUGAR VALLEY TEL. CO. UNITED TEL. CO. OF PA BELL OF PENNSYLVANIA  PUERTO RICO PUERTO RICO PUERTO RICO COMMUNICATION AUTHORITY PUERTO RICO TEL. CO.  RHODE ISLAND NEW ENGLAND TELRI	39,714 4,286,224  19,263,356 13,872 8,170 80,142 937,533 101,486 443,841 9,945 2,728 5,991 4,897 15,700 7,940 86,236 2,191 786,681 16,756,000  3,060,027 343,379 2,716,648  2,176,329	40,949 4,551,721 20,827,102 15,320 8,608 64,701 1,005,971 101,602 471,576 12,948 2,865 6,342 4,895 19,335 5,871 90,981 2,321 814,989 18,198,777 2,976,662 358,816 2,617,846 2,297,924 2,297,924	44,001 4,924,452 20,975,038 15,732 8,872 69,673 1,159,492 113,725 471,135 11,938 3,109 6,589 4,813 20,090 6,580 96,149 2,448 860,129 18,124,564 3,234,292 420,490 2,813,802 2,486,255 2,486,255	53,804 5,212,777 22,052,208 16,439 9,362 72,689 1,226,668 120,827 484,995 12,948 3,383 6,642 4,472 21,527 6,933 100,586 2,433 1,394,796 18,567,507 3,644,792 481,281 3,163,511 2,617,401 2,617,401
533401 535163 TOTAL 170149 170152 170168 170169 170170 170176 170177 170178 170183 170189 170192 170194 170206 170209 175000 TOTAL 633200 633201 TOTAL 585114	2 1 2 2 2 2 1 1 2 2 2 2 2 2 2 1 1 1 2 1 1 1 1 1 1 1 1 1 1 1 1	MALHEUR HOMÉ TELEPHONE COMPANY CITIZENS TELECOMMUNICATIONS COMPANY OF OREGON PACIFIC NORTHWEST BELL-OREGON  PENNSYLVANIA  BREEZEWOOD TELEPHONE COMPANY CANTON TELEPHONE COMPANY ENTERPRISE TELEPHONE COMPANY GTE NORTH INC PENNSYLVANIA CONTEL OF PA, INC. DBA GTE PA ALLTEL PENNSYLVANIA INC. LACKAWAXEN TEL. CO. FRONTIER COMMLAKEWOOD, INC. MAHANOY & MAHANTONGO TEL. CO. ARMSTRONG TEL. COPA NORTH PENN TEL. CO. FRONTIER COMMOSWAYO RIVER, INC. GTE NORTH, INC PA SUGAR VALLEY TEL. CO. UNITED TEL. CO. OF PA BELL OF PENNSYLVANIA  PUERTO RICO PUERTO RICO PUERTO RICO COMMUNICATION AUTHORITY PUERTO RICO TELRI SOUTH CAROLINA	39,714 4,286,224  19,263,356 13,872 8,170 80,142 937,533 101,486 443,841 9,945 2,728 5,991 4,897 15,700 7,940 86,236 2,191 786,681 16,756,000  3,060,027 343,379 2,716,648  2,176,329 5,760,853	40,949 4,551,721 20,827,102 15,320 8,608 64,701 1,005,971 101,602 471,576 12,948 2,865 6,342 4,895 19,335 5,871 90,981 2,321 814,989 18,198,777 2,976,662 358,816 2,617,846 2,297,924 6,320,400	44,001 4,924,452 20,975,038 15,732 8,872 69,673 1,159,492 113,725 471,135 11,938 3,109 6,589 4,813 20,090 6,580 96,149 2,448 860,129 18,124,564 3,234,292 420,490 2,813,802 2,486,255 7,152,411	53,804 5,212,777 22,052,208 16,439 9,362 72,689 1,226,668 120,827 484,995 12,948 3,383 6,642 4,472 21,527 6,933 100,586 2,433 1,394,796 18,567,507 3,644,792 481,281 3,163,511 2,617,401 2,617,401 7,802,819
533401 535163 TOTAL 170149 170152 170168 170169 170170 170176 170177 170178 170183 170189 170192 170194 170206 170209 175000 TOTAL 633200 633201 TOTAL 585114	2 1 2 2 2 2 1 1 2 2 2 2 2 2 2 1 1 1 2 1 1 1 1 1 1 1	MALHEUR HOMÉ TELEPHONE COMPANY CITIZENS TELECOMMUNICATIONS COMPANY OF OREGON PACIFIC NORTHWEST BELL-OREGON  PENNSYLVANIA BREEZEWOOD TELEPHONE COMPANY CANTON TELEPHONE COMPANY ENTERPRISE TELEPHONE COMPANY GTE NORTH INC PENNSYLVANIA CONTEL OF PA, INC. DBA GTE PA ALLTEL PENNSYLVANIA INC. LACKAWAXEN TEL. CO. FRONTIER COMMLAKEWOOD, INC. MAHANOY & MAHANTONGO TEL. CO. ARMSTRONG TEL. COPA NORTH PENN TEL. CO. FRONTIER COMMOSWAYO RIVER, INC. GTE NORTH, INC PA SUGAR VALLEY TEL. CO. UNITED TEL. CO. OF PA BELL OF PENNSYLVANIA  PUERTO RICO PUERTO RICO PUERTO RICO COMMUNICATION AUTHORITY PUERTO RICO TEL. CO.  RHODE ISLAND NEW ENGLAND TELRI	39,714 4,286,224  19,263,356 13,872 8,170 80,142 937,533 101,486 443,841 9,945 2,728 5,991 4,897 15,700 7,940 86,236 2,191 786,681 16,756,000  3,060,027 343,379 2,716,648  2,176,329	40,949 4,551,721 20,827,102 15,320 8,608 64,701 1,005,971 101,602 471,576 12,948 2,865 6,342 4,895 19,335 5,871 90,981 2,321 814,989 18,198,777 2,976,662 358,816 2,617,846 2,297,924 2,297,924	44,001 4,924,452 20,975,038 15,732 8,872 69,673 1,159,492 113,725 471,135 11,938 3,109 6,589 4,813 20,090 6,580 96,149 2,448 860,129 18,124,564 3,234,292 420,490 2,813,802 2,486,255 2,486,255	53,804 5,212,777 22,052,208 16,439 9,362 72,689 1,226,668 120,827 484,995 12,948 3,383 6,642 4,472 21,527 6,933 100,586 2,433 1,394,796 18,567,507 3,644,792 481,281 3,163,511 2,617,401 2,617,401
533401 535163 TOTAL 170149 170152 170168 170169 170170 170176 170177 170178 170183 170189 170192 170194 170206 170209 175000 TOTAL 633200 633201 TOTAL 585114	2 1 2 2 2 2 1 1 2 2 2 2 2 2 1 1 2 1 2 1	MALHEUR HOMÉ TELEPHONE COMPANY CITIZENS TELECOMMUNICATIONS COMPANY OF OREGON PACIFIC NORTHWEST BELL-OREGON  PENNSYLVANIA  BREEZEWOOD TELEPHONE COMPANY CANTON TELEPHONE COMPANY ENTERPRISE TELEPHONE COMPANY GTE NORTH INC PENNSYLVANIA CONTEL OF PA, INC. DBA GTE PA ALLTEL PENNSYLVANIA INC. LACKAWAXEN TEL. CO. FRONTIER COMMLAKEWOOD, INC. MAHANOY & MAHANTONGO TEL. CO. ARMSTRONG TEL. COPA NORTH PENN TEL. CO. FRONTIER COMMOSWAYO RIVER, INC. GTE NORTH, INC PA SUGAR VALLEY TEL. CO. UNITED TEL. CO. OF PA BELL OF PENNSYLVANIA  PUERTO RICO PUERTO RICO PUERTO RICO COMMUNICATION AUTHORITY PUERTO RICO TELRI SOUTH CAROLINA	39,714 4,286,224  19,263,356 13,872 8,170 80,142 937,533 101,486 443,841 9,945 2,728 5,991 4,897 15,700 7,940 86,236 2,191 786,681 16,756,000  3,060,027 343,379 2,716,648  2,176,329 5,760,853	40,949 4,551,721 20,827,102 15,320 8,608 64,701 1,005,971 101,602 471,576 12,948 2,865 6,342 4,895 19,335 5,871 90,981 2,321 814,989 18,198,777 2,976,662 358,816 2,617,846 2,297,924 6,320,400	44,001 4,924,452 20,975,038 15,732 8,872 69,673 1,159,492 113,725 471,135 11,938 3,109 6,589 4,813 20,090 6,580 96,149 2,448 860,129 18,124,564 3,234,292 420,490 2,813,802 2,486,255 7,152,411	53,804 5,212,777 22,052,208 16,439 9,362 72,689 1,226,668 120,827 484,995 12,948 3,383 6,642 4,472 21,527 6,933 100,586 2,433 1,394,796 18,567,507 3,644,792 481,281 3,163,511 2,617,401 2,617,401 7,802,819
533401 535163 TOTAL 170149 170152 170168 170169 170170 170177 170178 170183 170183 170189 170192 170194 170206 170209 175000 TOTAL 633200 633201 TOTAL 585114 TOTAL 240479	2 1 2 2 2 2 1 1 2 2 2 2 2 2 1 1 1 1 1 1	MALHEUR HOMÉ TELEPHONE COMPANY CITIZENS TELECOMMUNICATIONS COMPANY OF OREGON PACIFIC NORTHWEST BELL-OREGON  PENNSYLVANIA BREEZEWOOD TELEPHONE COMPANY CANTON TELEPHONE COMPANY ENTERPRISE TELEPHONE COMPANY GTE NORTH INC PENNSYLVANIA CONTEL OF PA, INC. DBA GTE PA ALLTEL PENNSYLVANIA INC. LACKAWAXEN TEL. CO. FRONTIER COMMLAKEWOOD, INC. MAHANOY & MAHANTONGO TEL. CO. ARMSTRONG TEL. COPA NORTH PENN TEL. CO. FRONTIER COMMOSWAYO RIVER, INC. GTE NORTH, INC PA SUGAR VALLEY TEL. CO. UNITED TEL. CO. OF PA BELL OF PENNSYLVANIA  PUERTO RICO PUERTO RICO PUERTO RICO COMMUNICATION AUTHORITY PUERTO RICO TEL. CO.  RHODE ISLAND NEW ENGLAND TELRI  SOUTH CAROLINA GTE SOUTH INC SOUTH CAROLINA	39,714 4,286,224  19,263,356 13,872 8,170 80,142 937,533 101,486 443,841 9,945 2,728 5,991 4,897 15,700 7,940 86,236 2,191 786,681 16,756,000 3,060,027 343,379 2,716,648  2,176,329 5,760,853 517,835	40,949 4,551,721 20,827,102 15,320 8,608 64,701 1,005,971 101,602 471,576 12,948 2,865 6,342 4,895 19,335 5,871 90,981 2,321 814,989 18,198,777 2,976,662 358,816 2,617,846 2,297,924 2,297,924 6,320,400 620,029	44,001 4,924,452 20,975,038 15,732 8,872 69,673 1,159,492 113,725 471,135 11,938 3,109 6,589 4,813 20,090 6,580 96,149 2,448 860,129 18,124,564 3,234,292 420,490 2,813,802 2,486,255 2,486,255 7,152,411 649,978	53,804 5,212,777 22,052,208 16,439 9,362 72,689 1,226,668 120,827 484,995 12,948 3,383 6,642 4,472 21,527 6,933 100,586 2,433 1,394,796 18,567,507 3,644,792 481,281 3,163,511 2,617,401 7,802,819 696,751
533401 535163 TOTAL 170149 170152 170168 170169 170170 170177 170178 170183 170189 170192 170194 170206 170209 175000 TOTAL 633200 633201 TOTAL 585114 TOTAL 240479 240506	2 1 2 2 2 2 1 1 2 2 2 2 2 2 1 1 1 1 1 1	MALHEUR HOMÉ TELEPHONE COMPANY CITIZENS TELECOMMUNICATIONS COMPANY OF OREGON PACIFIC NORTHWEST BELL-OREGON  PENNSYLVANIA  BREEZEWOOD TELEPHONE COMPANY CANTON TELEPHONE COMPANY ENTERPRISE TELEPHONE COMPANY GTE NORTH INC PENNSYLVANIA CONTEL OF PA, INC. DBA GTE PA ALLTEL PENNSYLVANIA INC. LACKAWAXEN TEL. CO. FRONTIER COMMLAKEWOOD, INC. MAHANOY & MAHANTONGO TEL. CO. ARMSTRONG TEL. COPA NORTH PENN TEL. CO. FRONTIER COMMOSWAYO RIVER, INC. GTE NORTH, INC PA SUGAR VALLEY TEL. CO. UNITED TEL. CO. OF PA BELL OF PENNSYLVANIA  PUERTO RICO PUERTO RICO PUERTO RICO COMMUNICATION AUTHORITY PUERTO RICO TEL. CO.  RHODE ISLAND NEW ENGLAND TELRI SOUTH CAROLINA GTE SOUTH INC SOUTH CAROLINA UNITED TEL. CO. OF THE CAROLINAS	39,714 4,286,224  19,263,356 13,872 8,170 80,142 937,533 101,486 443,841 9,945 2,728 5,991 4,897 15,700 7,940 86,236 2,191 786,681 16,756,000  3,060,027 343,379 2,716,648 2,176,329 2,176,329 5,760,853 517,835 285,464 22,989	40,949 4,551,721 20,827,102 15,320 8,608 64,701 1,005,971 101,602 471,576 12,948 2,865 6,342 4,895 19,335 5,871 90,981 2,321 814,989 18,198,777 2,976,662 358,816 2,617,846 2,297,924 2,297,924 2,297,924 6,320,400 620,029 317,150 23,254	44,001 4,924,452 20,975,038 15,732 8,872 69,673 1,159,492 113,725 471,135 11,938 3,109 6,589 4,813 20,090 6,580 96,149 2,448 860,129 18,124,564 3,234,292 420,490 2,813,802 2,486,255 2,486,255 7,152,411 649,978 336,385 23,254	53,804 5,212,777 22,052,208 16,439 9,362 72,689 1,226,668 120,827 484,995 12,948 3,383 6,642 4,472 21,527 6,933 100,586 2,433 1,394,796 18,567,507 3,644,792 481,281 3,163,511 2,617,401 2,617,401 7,802,819 696,751 422,434
533401 535163 TOTAL 170149 170152 170168 170169 170170 170176 170177 170178 170183 170189 170192 170194 170201 170206 170209 175000 TOTAL 633200 633201 TOTAL 585114 TOTAL 240479 240506 240512 240517	2 1 2 2 2 2 1 1 2 2 2 2 2 2 1 1 1 1 1 1	MALHEUR HOMÉ TELEPHONE COMPANY CITIZENS TELECOMMUNICATIONS COMPANY OF OREGON PACIFIC NORTHWEST BELL-OREGON  PENNSYLVANIA  BREEZEWOOD TELEPHONE COMPANY CANTON TELEPHONE COMPANY ENTERPRISE TELEPHONE COMPANY GTE NORTH INC PENNSYLVANIA CONTEL OF PA, INC. DBA GTE PA ALLTEL PENNSYLVANIA INC. LACKAWAXEN TEL. CO. FRONTIER COMMLAKEWOOD, INC. MAHANOY & MAHANTONGO TEL. CO. ARMSTRONG TEL. CO. FRONTIER COMMOSWAYO RIVER, INC. GTE NORTH, INC PA SUGAR VALLEY TEL. CO. UNITED TEL. CO. OF PA BELL OF PENNSYLVANIA  PUERTO RICO PUERTO RICO COMMUNICATION AUTHORITY PUERTO RICO TEL. CO.  RHODE ISLAND  NEW ENGLAND TELRI  SOUTH CAROLINA GTE SOUTH INC SOUTH CAROLINA UNITED TEL. CO., INC. ALLTEL SOUTH CAROLINA INC.	39,714 4,286,224  19,263,356  13,872 8,170 80,142 937,533 101,486 443,841 9,945 2,728 5,991 4,897 15,700 7,940 86,236 2,191 786,681 16,756,000  3,060,027 343,379 2,716,648  2,176,329 2,176,329 5,760,853 517,835 285,464 22,989 111,282	40,949 4,551,721  20,827,102  15,320 8,608 64,701 1,005,971 101,602 471,576 12,948 2,865 6,342 4,895 19,335 5,871 90,981 2,321 814,989 18,198,777  2,976,662 358,816 2,617,846  2,297,924 2,297,924 6,320,400 620,029 317,150 23,254 117,797	44,001 4,924,452 20,975,038 15,732 8,872 69,673 1,159,492 113,725 471,135 11,938 3,109 6,589 4,813 20,090 6,580 96,149 2,448 860,129 18,124,564 3,234,292 420,490 2,813,802 2,486,255 2,486,255 7,152,411 649,978 336,385 23,254 128,357	53,804 5,212,777  22,052,208  16,439 9,362 72,689 1,226,668 120,827 484,995 12,948 3,383 6,642 4,472 21,527 6,933 100,586 2,433 1,394,796 18,567,507  3,644,792 481,281 3,163,511 2,617,401 7,802,819 696,751 422,434 23,254 129,408
533401 535163 TOTAL 170149 170152 170168 170169 170170 170176 170177 170178 170183 170189 170192 170194 170201 170206 170209 175000 TOTAL 633200 633201 TOTAL 585114 TOTAL 240479 240506 240512 240517 240520	2 1 2 2 2 2 1 1 2 2 2 2 2 2 1 1 1 1 1 1	MALHEUR HOMÉ TELEPHONE COMPANY CITIZENS TELECOMMUNICATIONS COMPANY OF OREGON PACIFIC NORTHWEST BELL-OREGON  PENNSYLVANIA  BREEZEWOOD TELEPHONE COMPANY CANTON TELEPHONE COMPANY ENTERPRISE TELEPHONE COMPANY GTE NORTH INC PENNSYLVANIA CONTEL OF PA, INC. DBA GTE PA ALLTEL PENNSYLVANIA INC. LACKAWAXEN TEL. CO. FRONTIER COMMLAKEWOOD, INC. MAHANOY & MAHANTONGO TEL. CO. ARMSTRONG TEL. COPA NORTH PENN TEL. CO. FRONTIER COMMOSWAYO RIVER, INC. GTE NORTH, INC PA SUGAR VALLEY TEL. CO. UNITED TEL. CO. OF PA BELL OF PENNSYLVANIA  PUERTO RICO PUERTO RICO COMMUNICATION AUTHORITY PUERTO RICO TEL. CO.  RHODE ISLAND NEW ENGLAND TELRI  SOUTH CAROLINA GTE SOUTH INC SOUTH CAROLINA UNITED TEL. CO., INC. ALITEL SOUTH CAROLINA INC. FARMERS TEL COOP INC - SC	39,714 4,286,224  19,263,356 13,872 8,170 80,142 937,533 101,486 443,841 9,945 2,728 5,991 4,897 15,700 7,940 86,236 2,191 786,681 16,756,000  3,060,027 343,379 2,716,648  2,176,329 5,760,853 517,835 285,464 22,989 111,282 149,979	40,949 4,551,721  20,827,102  15,320 8,608 64,701 1,005,971 101,602 471,576 12,948 2,865 6,342 4,895 19,335 5,871 90,981 2,321 814,989 18,198,777  2,976,662 358,816 2,617,846  2,297,924 6,320,400 620,029 317,150 23,254 117,797 168,275	44,001 4,924,452 20,975,038 15,732 8,872 69,673 1,159,492 113,725 471,135 11,938 3,109 6,589 4,813 20,090 6,580 96,149 2,448 860,129 18,124,564 3,234,292 420,490 2,813,802 2,486,255 7,152,411 649,978 336,385 23,254 128,357 171,831	53,804 5,212,777  22,052,208 16,439 9,362 72,689 1,226,668 120,827 484,995 12,948 3,383 6,642 4,472 21,527 6,933 100,586 2,433 1,394,796 18,567,507  3,644,792 481,281 3,163,511 2,617,401 7,802,819 696,751 422,434 23,254 129,408 178,278
533401 535163 TOTAL 170149 170152 170168 170169 170170 170176 170177 170178 170183 170189 170192 170194 170206 170209 175000 TOTAL 633200 633201 TOTAL 585114 TOTAL 240479 240506 240517 240520 240521	2 1 2 2 2 2 1 1 2 2 2 2 2 2 1 1 1 1 1 1	MALHEUR HOME TELEPHONE COMPANY CITIZENS TELECOMMUNICATIONS COMPANY OF OREGON PACIFIC NORTHWEST BELL-OREGON  PENNSYLVANIA  BREEZEWOOD TELEPHONE COMPANY CANTON TELEPHONE COMPANY ENTERPRISE TELEPHONE COMPANY GTE NORTH INC PENNSYLVANIA CONTEL OF PA, INC. DBA GTE PA ALLTEL PENNSYLVANIA INC. LACKAWAXEN TEL. CO. FRONTIER COMMLAKEWOOD, INC. MAHANOY & MAHANTONGO TEL. CO. ARMSTRONG TEL. COPA NORTH PENN TEL. CO. FRONTIER COMMOSWAYO RIVER, INC. GTE NORTH, INC PA SUGAR VALLEY TEL. CO. UNITED TEL. CO. OF PA BELL OF PENNSYLVANIA  PUERTO RICO PUERTO RICO COMMUNICATION AUTHORITY PUERTO RICO TEL. CO.  RHODE ISLAND NEW ENGLAND TELRI SOUTH CAROLINA GTE SOUTH INC SOUTH CAROLINA UNITED TEL. CO., INC. ALLTEL SOUTH CAROLINA SELUFTON TEL. CO., INC. ALLTEL SOUTH CAROLINA INC. FARMERS TEL. COOP INC - SC FORT MILL TEL. CO.	39,714 4,286,224  19,263,356 13,872 8,170 80,142 937,533 101,486 443,841 9,945 2,728 5,991 4,897 15,700 7,940 86,236 2,191 786,681 16,756,000 3,060,027 343,379 2,716,648  2,176,329 2,176,329 5,760,853 517,835 285,464 22,989 111,282 149,979 0	40,949 4,551,721  20,827,102  15,320 8,608 64,701 1,005,971 101,602 471,576 12,948 2,865 6,342 4,895 19,335 5,871 90,981 2,321 814,989 18,198,777  2,976,662 358,816 2,617,846  2,297,924 2,297,924 6,320,400 620,029 317,150 23,254 117,797 168,275	44,001 4,924,452 20,975,038 15,732 8,872 69,673 1,159,492 113,725 471,135 11,938 3,109 6,589 4,813 20,090 6,580 96,149 2,448 860,129 18,124,564 3,234,292 420,490 2,813,802 2,486,255 2,486,255 7,152,411 649,978 336,385 23,254 128,357 171,831 64,113	53,804 5,212,777  22,052,208 16,439 9,362 72,689 1,226,668 120,827 484,995 12,948 3,383 6,642 4,472 21,527 6,933 100,586 2,433 1,394,796 18,567,507  3,644,792 481,281 3,163,511  2,617,401 2,617,401 7,802,819 696,751 422,434 23,254 129,408 178,278 67,636
533401 535163 TOTAL 170149 170152 170168 170169 170170 170177 170178 170183 170189 170192 170194 170206 170209 175000 TOTAL 633200 633201 TOTAL 585114 TOTAL 240479 240506 240512 240521 240523	2 1 2 2 2 2 1 1 2 2 2 2 2 2 1 1 1 1 1 1	MALHEUR HOME TELEPHONE COMPANY CITIZENS TELECOMMUNICATIONS COMPANY OF OREGON PACIFIC NORTHWEST BELL-OREGON  PENNSYLVANIA BREEZEWOOD TELEPHONE COMPANY CANTON TELEPHONE COMPANY ENTERPRISE TELEPHONE COMPANY GTE NORTH INC PENNSYLVANIA CONTEL OF PA, INC. DBA GTE PA ALLTEL PENNSYLVANIA INC. LACKAWAXEN TEL. CO. FRONTIER COMMLAKEWOOD, INC. MAHANOY & MAHANTONGO TEL. CO. ARMSTRONG TEL. COPA NORTH PENN TEL. CO. FRONTIER COMMOSWAYO RIVER, INC. GTE NORTH, INC PA SUGAR VALLEY TEL. CO. UNITED TEL. CO. OF PA BELL OF PENNSYLVANIA  PUERTO RICO PUERTO RICO COMMUNICATION AUTHORITY PUERTO RICO TEL. CO.  RHODE ISLAND NEW ENGLAND TELRI  SOUTH CAROLINA OTTE SOUTH INC SOUTH CAROLINA UNITED TEL. CO., INC. ALLTEL SOUTH CAROLINA INC. FARMERS TEL COOP INC - SC FORT MILL TEL. CO. HARGRAY TEL. CO. INC.	39,714 4,286,224  19,263,356 13,872 8,170 80,142 937,533 101,486 443,841 9,945 2,728 5,991 4,897 15,700 7,940 86,236 2,191 786,681 16,756,000 3,060,027 343,379 2,716,648 2,176,329 2,176,329 5,760,853 517,835 285,464 22,989 111,282 149,979 0 287,498	40,949 4,551,721  20,827,102 15,320 8,608 64,701 1,005,971 101,602 471,576 12,948 2,865 6,342 4,895 19,335 5,871 90,981 2,321 814,989 18,198,777  2,976,662 358,816 2,617,846  2,297,924 2,297,924 6,320,400 620,029 317,150 23,254 117,797 168,275 0 323,440	44,001 4,924,452 20,975,038 15,732 8,872 69,673 1,159,492 113,725 471,135 11,938 3,109 6,589 4,813 20,090 6,580 96,149 2,448 860,129 18,124,564 3,234,292 420,490 2,813,802 2,486,255 7,152,411 649,978 336,385 23,254 128,357 171,831 64,113 323,440	53,804 5,212,777  22,052,208 16,439 9,362 72,689 1,226,668 120,827 484,995 12,948 3,383 6,642 4,472 21,527 6,933 100,586 2,433 1,394,796 18,567,507  3,644,792 481,281 3,163,511  2,617,401 2,617,401 7,802,819 696,751 422,434 23,254 129,408 178,278 67,636 342,449
533401 535163  TOTAL  170149 170152 170168 170169 170170 170176 170177 170178 170183 170189 170192 170194 170206 170209 175000  TOTAL  633200 633201  TOTAL  585114  TOTAL  240479 240506 240512 240517 240520 240521 240523 240526	2 1 2 2 2 2 2 2 2 2 2 2 2 2 1 1 1 1 1 1	MALHEUR HOME TELEPHONE COMPANY CITIZENS TELECOMMUNICATIONS COMPANY OF OREGON PACIFIC NORTHWEST BELL-OREGON  PENNSYLVANIA BREEZEWOOD TELEPHONE COMPANY CANTON TELEPHONE COMPANY ENTERPRISE TELEPHONE COMPANY GTE NORTH INC PENNSYLVANIA CONTEL OF PA, INC. DBA GTE PA ALLTEL PENNSYLVANIA INC. LACKAWAXEN TEL. CO. FRONTIER COMMLAKEWOOD, INC. MAHANOY & MAHANTONGO TEL. CO. ARMSTRONG TEL. COPA NORTH PENN TEL. CO. FRONTIER COMMOSWAYO RIVER, INC. GTE NORTH, INC PA SUGAR VALLEY TEL. CO. UNITED TEL. CO. OF PA BELL OF PENNSYLVANIA  PUERTO RICO PUERTO RICO COMMUNICATION AUTHORITY PUERTO RICO TEL. CO.  RHODE ISLAND NEW ENGLAND TELRI  SOUTH CAROLINA GTE SOUTH INC SOUTH CAROLINA UNITED TEL. CO., INC. ALLTEL SOUTH CAROLINA INC. FARMERS TEL. CO., INC. HARGRAY TEL. CO. INC. CONTEL OF SC, INC. DBA GTE SC	39,714 4,286,224  19,263,356 13,872 8,170 80,142 937,533 101,486 443,841 9,945 2,728 5,991 4,897 15,700 7,940 86,236 2,191 786,681 16,756,000  3,060,027 343,379 2,716,648  2,176,329 2,176,329 5,760,853 517,835 285,464 22,989 111,282 149,979 0 287,498 68,480	40,949 4,551,721 20,827,102 15,320 8,608 64,701 1,005,971 101,602 471,576 12,948 2,865 6,342 4,895 19,335 5,871 90,981 2,321 814,989 18,198,777 2,976,662 358,816 2,617,846 2,297,924 2,297,924 2,297,924 2,297,924 117,797 168,275 0 323,440 71,322	44,001 4,924,452 20,975,038 15,732 8,872 69,673 1,159,492 113,725 471,135 11,938 3,109 6,589 4,813 20,090 6,580 96,149 2,448 860,129 18,124,564 3,234,292 420,490 2,813,802 2,486,255 7,152,411 649,978 336,385 23,254 128,357 171,831 64,113 323,440 109,683	53,804 5,212,777  22,052,208 16,439 9,362 72,689 1,226,668 120,827 484,995 12,948 3,383 6,642 4,472 21,527 6,933 100,586 2,433 1,394,796 18,567,507  3,644,792 481,281 3,163,511  2,617,401 2,617,401 7,802,819 696,751 422,434 23,254 129,408 178,278 67,636 342,449 147,156
533401 535163 TOTAL 170149 170152 170168 170169 170170 170177 170178 170183 170189 170192 170194 170206 170209 175000 TOTAL 633200 633201 TOTAL 585114 TOTAL 240479 240506 240512 240521 240523	2 1 2 2 2 2 1 1 2 2 2 2 2 2 1 1 1 1 1 1	MALHEUR HOME TELEPHONE COMPANY CITIZENS TELECOMMUNICATIONS COMPANY OF OREGON PACIFIC NORTHWEST BELL-OREGON  PENNSYLVANIA BREEZEWOOD TELEPHONE COMPANY CANTON TELEPHONE COMPANY ENTERPRISE TELEPHONE COMPANY GTE NORTH INC PENNSYLVANIA CONTEL OF PA, INC. DBA GTE PA ALLTEL PENNSYLVANIA INC. LACKAWAXEN TEL. CO. FRONTIER COMMLAKEWOOD, INC. MAHANOY & MAHANTONGO TEL. CO. ARMSTRONG TEL. COPA NORTH PENN TEL. CO. FRONTIER COMMOSWAYO RIVER, INC. GTE NORTH, INC PA SUGAR VALLEY TEL. CO. UNITED TEL. CO. OF PA BELL OF PENNSYLVANIA  PUERTO RICO PUERTO RICO COMMUNICATION AUTHORITY PUERTO RICO TEL. CO.  RHODE ISLAND NEW ENGLAND TELRI  SOUTH CAROLINA OTTE SOUTH INC SOUTH CAROLINA UNITED TEL. CO., INC. ALLTEL SOUTH CAROLINA INC. FARMERS TEL COOP INC - SC FORT MILL TEL. CO. HARGRAY TEL. CO. INC.	39,714 4,286,224  19,263,356 13,872 8,170 80,142 937,533 101,486 443,841 9,945 2,728 5,991 4,897 15,700 7,940 86,236 2,191 786,681 16,756,000 3,060,027 343,379 2,716,648 2,176,329 2,176,329 5,760,853 517,835 285,464 22,989 111,282 149,979 0 287,498	40,949 4,551,721  20,827,102 15,320 8,608 64,701 1,005,971 101,602 471,576 12,948 2,865 6,342 4,895 19,335 5,871 90,981 2,321 814,989 18,198,777  2,976,662 358,816 2,617,846  2,297,924 2,297,924 6,320,400 620,029 317,150 23,254 117,797 168,275 0 323,440	44,001 4,924,452 20,975,038 15,732 8,872 69,673 1,159,492 113,725 471,135 11,938 3,109 6,589 4,813 20,090 6,580 96,149 2,448 860,129 18,124,564 3,234,292 420,490 2,813,802 2,486,255 7,152,411 649,978 336,385 23,254 128,357 171,831 64,113 323,440	53,804 5,212,777  22,052,208 16,439 9,362 72,689 1,226,668 120,827 484,995 12,948 3,383 6,642 4,472 21,527 6,933 100,586 2,433 1,394,796 18,567,507  3,644,792 481,281 3,163,511  2,617,401 2,617,401 7,802,819 696,751 422,434 23,254 129,408 178,278 67,636 342,449

		BY STUDY AREA (IN THOUSANDS)				
SACODE	TYPE	NAME	1995	1996	1997	1998
DITCODE			1,,,0	1,,,0		1,,,0
240528	2	HORRY TEL. COOP. INC.	197.055	211.686	225,214	302,120
240531	2	LANCASTER TEL. CO.	0	0	49,916	60,672
240533	2	MCCLELLANVILLE TEL. CO. INC.	4,432	5,256	5,413	5,806
240533	2	PBT TELECOM, INC.	22,002	24,367	27,265	34,232
240539	2	· · · · · · · · · · · · · · · · · · ·	22,002	24,307	,	
		ROCK HILL TEL. CO.			166,142	172,604
240551	2	WILLISTON TEL. CO.	11,041	12,743	13,642	14,112
245194	1	SOUTHERN BELL-SC	4,082,796	4,425,080	4,807,579	5,150,523
TOTAL		COLUMIA DALVOTA	1.051.060	1 222 700	1 220 270	1.510.762
TOTAL		SOUTH DAKOTA	1,251,960	1,332,508	1,328,270	1,510,762
391647	2	CHEYENNE RIVER SIOUX TRIBAL TEL AUTH	7,639	8,794	9,522	12,950
391652	2	DAKOTA COOP TELECOMMUNICATIONS CO INC	15,245	17,859	18,696	16,755
391659	2	GOLDEN WEST TELECOMM. COOP, INC.	38,634	47,884	43,161	44,808
391666	2	JEFFERSON TELEPHONE COMPANY - SD	3,320	3,670	3,415	2,879
391667	2	KADOKA TELEPHONE COMPANY	1,718	1,967	1,887	1,803
391668	2	KENNEBEC TELEPHONE COMPANY	1,003	1,350	2,718	2,541
391676	2	SANBORN TEL. COOP.	6,730	15,555	15,421	16,460
391679	2	STOCKHOLM-STRANDBURG TEL. CO.	558	1,592	2,616	2,495
391680	2	SULLY BUTTES TELEPHONE COOP. INC.	11,720	32,583	30,915	29,975
391685	2	VALLEY TELECOMM. COOP. ASSN.,INC.	5,859	10,093	10,309	10,173
391689	2	WEST RIVER COOPERATIVE TEL. CO.	4,743	15,052	16,515	16,794
395145	1	NORTHWESTERN BELL-SOUTH DAKOTA	1,154,790	1,176,109	1,173,095	1,353,130
	_		-,,	-,,	-,,	-,,
TOTAL		TENNESSEE	8,491,492	9.171.445	10,093,578	10,963,707
290280	2	ARDMORE TEL. CO., INC.	0	0	24.057	26,162
290552	2	ADAMSVILLE TELEPHONE COMPANY INC.	21,043	22,450	23,186	22,755
290557	2	CENTURY TEL. OF CLAIBORNE, INC.	18,198	21,201	21,051	22,733
290562	2					
		DEKALB TEL. COOP, INC.	33,242	35,625	38,620	56,081
290567	1	UNITED INTER-MOUNTAIN TEL. COTN	635,864	700,677	766,541	1,280,802
290571	2	MILLINGTON TEL. CO., INC.	85,946	99,282	100,966	102,789
290573	2	NORTH CENTRAL TEL COOP, INC.	28,002	33,365	37,668	41,408
290575	2	TENNESSEE TEL. CO.	147,682	165,371	211,439	235,911
290578	2	TELLICO TEL. CO., INC.	0	0	0	19,599
290579	2	TWIN LAKES TEL. COOP. CORP.	96,068	115,781	143,548	111,610
		TENNESSEE (CONT.)				
290580	2	CITIZENS TELECOM OF THE VOLUNTEER STATE, LLC	33,042	48,402	29,910	20,393
294336	1	CITIZENS UTILITIES DBA CITIZENS OF TENN	136,101	132,924	301,413	251,579
295185	1	SOUTH CENTRAL BELL-TENNESSEE	7,256,302	7,796,366	8,395,179	8,771,631
TOTAL		TEXAS	24,724,311	27,307,354	30,469,539	32,033,123
TOTAL 440425	2	TEXAS CAMERON TELEPHONE COMPANY - TEXAS	24,724,311 2,482	27,307,354 2,654	30,469,539 2,881	32,033,123 2,770
	2 2			2,654	2,881	
440425 442039	2	CAMERON TELEPHONE COMPANY - TEXAS BIG BEND TELEPHONE COMPANY INC.	2,482 12,550	2,654 11,805	2,881 10,600	2,770 11,461
440425 442039 442040	2 2	CAMERON TELEPHONE COMPANY - TEXAS BIG BEND TELEPHONE COMPANY INC. BRAZORIA TEL. CO.	2,482 12,550 12,425	2,654 11,805 12,675	2,881 10,600 23,129	2,770 11,461 13,968
440425 442039 442040 442041	2 2 2	CAMERON TELEPHONE COMPANY - TEXAS BIG BEND TELEPHONE COMPANY INC. BRAZORIA TEL. CO. BRAZOS TELEPHONE COOPERATIVE INC.	2,482 12,550 12,425 3,317	2,654 11,805 12,675 11,163	2,881 10,600 23,129 10,503	2,770 11,461 13,968 8,851
440425 442039 442040 442041 442046	2 2 2 2	CAMERON TELEPHONE COMPANY - TEXAS BIG BEND TELEPHONE COMPANY INC. BRAZORIA TEL. CO. BRAZOS TELEPHONE COOPERATIVE INC. CAP ROCK TELEPHONE COMPANY INC.	2,482 12,550 12,425 3,317 5,917	2,654 11,805 12,675 11,163 9,238	2,881 10,600 23,129 10,503 11,587	2,770 11,461 13,968 8,851 12,561
440425 442039 442040 442041 442046 442052	2 2 2 2 2	CAMERON TELEPHONE COMPANY - TEXAS BIG BEND TELEPHONE COMPANY INC. BRAZORIA TEL. CO. BRAZOS TELEPHONE COOPERATIVE INC. CAP ROCK TELEPHONE COMPANY INC. CENTRAL TEXAS TELEPHONE CO-OP. INC.	2,482 12,550 12,425 3,317 5,917 6,845	2,654 11,805 12,675 11,163 9,238 8,848	2,881 10,600 23,129 10,503 11,587 10,661	2,770 11,461 13,968 8,851 12,561 9,848
440425 442039 442040 442041 442046 442052 442057	2 2 2 2 2 2 2	CAMERON TELEPHONE COMPANY - TEXAS BIG BEND TELEPHONE COMPANY INC. BRAZORIA TEL. CO. BRAZOS TELEPHONE COOPERATIVE INC. CAP ROCK TELEPHONE COMPANY INC. CENTRAL TEXAS TELEPHONE CO-OP. INC. COLEMAN COUNTY TELEPHONE CO-OP. INC.	2,482 12,550 12,425 3,317 5,917 6,845 1,634	2,654 11,805 12,675 11,163 9,238 8,848 2,380	2,881 10,600 23,129 10,503 11,587 10,661 2,953	2,770 11,461 13,968 8,851 12,561 9,848 3,642
440425 442039 442040 442041 442046 442052 442057 442059	2 2 2 2 2 2 2 2	CAMERON TELEPHONE COMPANY - TEXAS BIG BEND TELEPHONE COMPANY INC. BRAZORIA TEL. CO. BRAZOS TELEPHONE COOPERATIVE INC. CAP ROCK TELEPHONE COMPANY INC. CENTRAL TEXAS TELEPHONE CO-OP. INC. COLEMAN COUNTY TELEPHONE CO-OP. INC. COLORADO VALLEY TELEPHONE CO-OP. INC.	2,482 12,550 12,425 3,317 5,917 6,845 1,634 7,628	2,654 11,805 12,675 11,163 9,238 8,848 2,380 9,257	2,881 10,600 23,129 10,503 11,587 10,661 2,953 12,481	2,770 11,461 13,968 8,851 12,561 9,848 3,642 14,824
440425 442039 442040 442041 442046 442052 442057 442059 442060	2 2 2 2 2 2 2 2 2 2	CAMERON TELEPHONE COMPANY - TEXAS BIG BEND TELEPHONE COMPANY INC. BRAZORIA TEL. CO. BRAZOS TELEPHONE COOPERATIVE INC. CAP ROCK TELEPHONE COMPANY INC. CENTRAL TEXAS TELEPHONE CO-OP. INC. COLEMAN COUNTY TELEPHONE CO-OP. INC. COLORADO VALLEY TELEPHONE CO-OP. INC. COMANCHE COUNTY TEL COMPANY INC.	2,482 12,550 12,425 3,317 5,917 6,845 1,634 7,628 14,602	2,654 11,805 12,675 11,163 9,238 8,848 2,380 9,257 18,093	2,881 10,600 23,129 10,503 11,587 10,661 2,953 12,481 20,175	2,770 11,461 13,968 8,851 12,561 9,848 3,642 14,824 20,322
440425 442039 442040 442041 442046 442052 442057 442059 442060 442061	2 2 2 2 2 2 2 2 2 2 2 2 2 2 2 2 2 2 2	CAMERON TELEPHONE COMPANY - TEXAS BIG BEND TELEPHONE COMPANY INC. BRAZORIA TEL. CO. BRAZOS TELEPHONE COOPERATIVE INC. CAP ROCK TELEPHONE COMPANY INC. CENTRAL TEXAS TELEPHONE CO-OP. INC. COLEMAN COUNTY TELEPHONE CO-OP. INC. COLORADO VALLEY TELEPHONE CO-OP. INC. COMANCHE COUNTY TEL COMPANY INC. COMMUNITY TELEPHONE COMPANY, INC.	2,482 12,550 12,425 3,317 5,917 6,845 1,634 7,628 14,602 2,703	2,654 11,805 12,675 11,163 9,238 8,848 2,380 9,257 18,093 3,456	2,881 10,600 23,129 10,503 11,587 10,661 2,953 12,481 20,175 2,900	2,770 11,461 13,968 8,851 12,561 9,848 3,642 14,824 20,322 3,026
440425 442039 442040 442041 442046 442052 442057 442059 442060 442061 442065	2 2 2 2 2 2 2 2 2 2 2 2 2 2 2 2 2 2 2	CAMERON TELEPHONE COMPANY - TEXAS BIG BEND TELEPHONE COMPANY INC. BRAZORIA TEL. CO. BRAZOS TELEPHONE COOPERATIVE INC. CAP ROCK TELEPHONE COMPANY INC. CENTRAL TEXAS TELEPHONE CO-OP. INC. COLEMAN COUNTY TELEPHONE CO-OP. INC. COLORADO VALLEY TELEPHONE CO-OP. INC. COMANCHE COUNTY TEL COMPANY INC. COMMUNITY TELEPHONE COMPANY, INC. CUMBY TELEPHONE COOPERATIVE INC.	2,482 12,550 12,425 3,317 5,917 6,845 1,634 7,628 14,602 2,703 2,719	2,654 11,805 12,675 11,163 9,238 8,848 2,380 9,257 18,093 3,456 2,869	2,881 10,600 23,129 10,503 11,587 10,661 2,953 12,481 20,175 2,900 3,258	2,770 11,461 13,968 8,851 12,561 9,848 3,642 14,824 20,322 3,026 3,123
440425 442039 442040 442041 442046 442052 442057 442059 442060 442061 442065 442066	2 2 2 2 2 2 2 2 2 2 2 2 2 2 2 2 2 2 2	CAMERON TELEPHONE COMPANY - TEXAS BIG BEND TELEPHONE COMPANY INC. BRAZORIA TEL. CO. BRAZOS TELEPHONE COOPERATIVE INC. CAP ROCK TELEPHONE COMPANY INC. CENTRAL TEXAS TELEPHONE CO-OP. INC. COLEMAN COUNTY TELEPHONE CO-OP. INC. COLORADO VALLEY TELEPHONE CO-OP. INC. COMANCHE COUNTY TEL COMPANY INC. COMMUNITY TELEPHONE COMPANY, INC. CUMBY TELEPHONE COOPERATIVE INC. DELL TELEPHONE CO-OP. INC TX	2,482 12,550 12,425 3,317 5,917 6,845 1,634 7,628 14,602 2,703 2,719 1,908	2,654 11,805 12,675 11,163 9,238 8,848 2,380 9,257 18,093 3,456 2,869 2,167	2,881 10,600 23,129 10,503 11,587 10,661 2,953 12,481 20,175 2,900 3,258 2,278	2,770 11,461 13,968 8,851 12,561 9,848 3,642 14,824 20,322 3,026 3,123 2,414
440425 442039 442040 442041 442046 442052 442057 442059 442060 442061 442065 442066 442068	2 2 2 2 2 2 2 2 2 2 2 2 2 2 2 2 2 2 2	CAMERON TELEPHONE COMPANY - TEXAS BIG BEND TELEPHONE COMPANY INC. BRAZORIA TEL. CO. BRAZOS TELEPHONE COOPERATIVE INC. CAP ROCK TELEPHONE COMPANY INC. CENTRAL TEXAS TELEPHONE CO-OP. INC. COLEMAN COUNTY TELEPHONE CO-OP. INC. COLORADO VALLEY TELEPHONE CO-OP. INC. COMANCHE COUNTY TEL COMPANY INC. COMMUNITY TELEPHONE COMPANY, INC. CUMBY TELEPHONE COOPERATIVE INC. DELL TELEPHONE CO-OP. INC TX EASTEX TELEPHONE COOPERATIVE INC.	2,482 12,550 12,425 3,317 5,917 6,845 1,634 7,628 14,602 2,703 2,719 1,908 63,170	2,654 11,805 12,675 11,163 9,238 8,848 2,380 9,257 18,093 3,456 2,869 2,167 73,621	2,881 10,600 23,129 10,503 11,587 10,661 2,953 12,481 20,175 2,900 3,258 2,278 51,775	2,770 11,461 13,968 8,851 12,561 9,848 3,642 14,824 20,322 3,026 3,123 2,414 60,161
440425 442039 442040 442041 442046 442052 442057 442059 442060 442061 442065 442066 442068 442068	2 2 2 2 2 2 2 2 2 2 2 2 2 2 2 2 2 2 2	CAMERON TELEPHONE COMPANY - TEXAS BIG BEND TELEPHONE COMPANY INC. BRAZORIA TEL. CO. BRAZOS TELEPHONE COOPERATIVE INC. CAP ROCK TELEPHONE COMPANY INC. CENTRAL TEXAS TELEPHONE CO-OP. INC. COLEMAN COUNTY TELEPHONE CO-OP. INC. COLORADO VALLEY TELEPHONE CO-OP. INC. COMANCHE COUNTY TEL COMPANY INC. COMMUNITY TELEPHONE COMPANY, INC. CUMBY TELEPHONE COOPERATIVE INC. DELL TELEPHONE CO-OP. INC TX EASTEX TELEPHONE COOPERATIVE INC. ELECTRA TELEPHONE COMPANY, INC.	2,482 12,550 12,425 3,317 5,917 6,845 1,634 7,628 14,602 2,703 2,719 1,908 63,170 2,572	2,654 11,805 12,675 11,163 9,238 8,848 2,380 9,257 18,093 3,456 2,869 2,167 73,621 3,126	2,881 10,600 23,129 10,503 11,587 10,661 2,953 12,481 20,175 2,900 3,258 2,278 51,775 3,329	2,770 11,461 13,968 8,851 12,561 9,848 3,642 14,824 20,322 3,026 3,123 2,414 60,161 3,744
440425 442039 442040 442041 442046 442052 442057 442059 442060 442061 442065 442066 442068 442069 442070	2 2 2 2 2 2 2 2 2 2 2 2 2 2 2 2 2 2 2	CAMERON TELEPHONE COMPANY - TEXAS BIG BEND TELEPHONE COMPANY INC. BRAZORIA TEL. CO. BRAZOS TELEPHONE COOPERATIVE INC. CAP ROCK TELEPHONE COMPANY INC. CENTRAL TEXAS TELEPHONE CO-OP. INC. COLEMAN COUNTY TELEPHONE CO-OP. INC. COLORADO VALLEY TELEPHONE CO-OP. INC. COMANCHE COUNTY TEL COMPANY INC. COMMUNITY TELEPHONE COMPANY, INC. CUMBY TELEPHONE COOPERATIVE INC. DELL TELEPHONE COOPERATIVE INC. ELECTRA TELEPHONE COMPANY, INC. ELECTRA TELEPHONE COMPANY, INC.	2,482 12,550 12,425 3,317 5,917 6,845 1,634 7,628 14,602 2,703 2,719 1,908 63,170 2,572 19,454	2,654 11,805 12,675 11,163 9,238 8,848 2,380 9,257 18,093 3,456 2,869 2,167 73,621 3,126 22,446	2,881 10,600 23,129 10,503 11,587 10,661 2,953 12,481 20,175 2,900 3,258 2,278 51,775 3,329 24,143	2,770 11,461 13,968 8,851 12,561 9,848 3,642 14,824 20,322 3,026 3,123 2,414 60,161 3,744 26,818
440425 442039 442040 442041 442046 442052 442057 442059 442060 442061 442065 442066 442068 442069 442070 442071	2 2 2 2 2 2 2 2 2 2 2 2 2 2 2 2 2 2 2	CAMERON TELEPHONE COMPANY - TEXAS BIG BEND TELEPHONE COMPANY INC. BRAZORIA TEL. CO. BRAZOS TELEPHONE COOPERATIVE INC. CAP ROCK TELEPHONE COMPANY INC. CENTRAL TEXAS TELEPHONE CO-OP. INC. COLEMAN COUNTY TELEPHONE CO-OP. INC. COLORADO VALLEY TELEPHONE CO-OP. INC. COMANCHE COUNTY TEL COMPANY INC. COMMUNITY TELEPHONE COMPANY, INC. CUMBY TELEPHONE COOPERATIVE INC. DELL TELEPHONE COOPERATIVE INC. DELL TELEPHONE COOPERATIVE INC. ELECTRA TELEPHONE COMPANY, INC. ETEX TELEPHONE COOPERATIVE INC. ETEX TELEPHONE COOPERATIVE INC. ETEX TELEPHONE COOPERATIVE INC.	2,482 12,550 12,425 3,317 5,917 6,845 1,634 7,628 14,602 2,703 2,719 1,908 63,170 2,572 19,454 5,638	2,654 11,805 12,675 11,163 9,238 8,848 2,380 9,257 18,093 3,456 2,869 2,167 73,621 3,126 22,446 16,979	2,881 10,600 23,129 10,503 11,587 10,661 2,953 12,481 20,175 2,900 3,258 2,278 51,775 3,329 24,143 18,986	2,770 11,461 13,968 8,851 12,561 9,848 3,642 14,824 20,322 3,026 3,123 2,414 60,161 3,744 26,818 17,142
440425 442039 442040 442041 442046 442052 442057 442059 442060 442061 442065 442068 442068 442069 442070 442071	2 2 2 2 2 2 2 2 2 2 2 2 2 2 2 2 2 2 2	CAMERON TELEPHONE COMPANY - TEXAS BIG BEND TELEPHONE COMPANY INC. BRAZORIA TEL. CO. BRAZOS TELEPHONE COOPERATIVE INC. CAP ROCK TELEPHONE COMPANY INC. CENTRAL TEXAS TELEPHONE CO-OP. INC. COLEMAN COUNTY TELEPHONE CO-OP. INC. COLORADO VALLEY TELEPHONE CO-OP. INC. COMANCHE COUNTY TEL COMPANY INC. COMMUNITY TELEPHONE COMPANY, INC. CUMBY TELEPHONE COMPANY, INC. DELL TELEPHONE COOPERATIVE INC. DELL TELEPHONE COOPERATIVE INC. ELECTRA TELEPHONE COMPANY, INC. ETEX TELEPHONE COOPERATIVE INC. FIVE AREA TELEPHONE CO-OP. INC. FORT BEND TELEPHONE CO-OP. INC.	2,482 12,550 12,425 3,317 5,917 6,845 1,634 7,628 14,602 2,703 2,719 1,908 63,170 2,572 19,454 5,638 89,698	2,654 11,805 12,675 11,163 9,238 8,848 2,380 9,257 18,093 3,456 2,869 2,167 73,621 3,126 22,446 16,979 88,134	2,881 10,600 23,129 10,503 11,587 10,661 2,953 12,481 20,175 2,900 3,258 2,278 51,775 3,329 24,143 18,986 85,280	2,770 11,461 13,968 8,851 12,561 9,848 3,642 14,824 20,322 3,026 3,123 2,414 60,161 3,744 26,818 17,142 92,394
440425 442039 442040 442041 442046 442052 442057 442059 442060 442061 442065 442068 442069 442070 442071 442072 442073	2 2 2 2 2 2 2 2 2 2 2 2 2 2 2 2 2 2 2	CAMERON TELEPHONE COMPANY - TEXAS BIG BEND TELEPHONE COMPANY INC. BRAZORIA TEL. CO. BRAZOS TELEPHONE COOPERATIVE INC. CAP ROCK TELEPHONE COMPANY INC. CENTRAL TEXAS TELEPHONE CO-OP. INC. COLEMAN COUNTY TELEPHONE CO-OP. INC. COLORADO VALLEY TELEPHONE CO-OP. INC. COMMUNITY TELEPHONE COMPANY INC. COMMUNITY TELEPHONE COMPANY, INC. CUMBY TELEPHONE COMPANY, INC. DELL TELEPHONE CO-OP. INC TX EASTEX TELEPHONE COOPERATIVE INC. ELECTRA TELEPHONE COMPANY, INC. ETEX TELEPHONE COOPERATIVE INC. FORT BEND TELEPHONE CO-OP. INC. FORT BEND TELEPHONE CO-OP. INC.	2,482 12,550 12,425 3,317 5,917 6,845 1,634 7,628 14,602 2,703 2,719 1,908 63,170 2,572 19,454 5,638 89,698 52	2,654 11,805 12,675 11,163 9,238 8,848 2,380 9,257 18,093 3,456 2,869 2,167 73,621 3,126 22,446 16,979 88,134 201	2,881 10,600 23,129 10,503 11,587 10,661 2,953 12,481 20,175 2,900 3,258 2,278 51,775 3,329 24,143 18,986 85,280 147	2,770 11,461 13,968 8,851 12,561 9,848 3,642 14,824 20,322 3,026 3,123 2,414 60,161 3,744 26,818 17,142 92,394 134
440425 442039 442040 442041 442046 442052 442057 442059 442060 442061 442065 442068 442069 442070 442071 442072 442073 442073	2 2 2 2 2 2 2 2 2 2 2 2 2 2 2 2 2 2 2	CAMERON TELEPHONE COMPANY - TEXAS BIG BEND TELEPHONE COMPANY INC. BRAZORIA TEL. CO. BRAZOS TELEPHONE COOPERATIVE INC. CAP ROCK TELEPHONE COMPANY INC. CENTRAL TEXAS TELEPHONE CO-OP. INC. COLEMAN COUNTY TELEPHONE CO-OP. INC. COLORADO VALLEY TELEPHONE CO-OP. INC. COMANCHE COUNTY TEL COMPANY INC. COMMUNITY TELEPHONE COMPANY, INC. CUMBY TELEPHONE COOPERATIVE INC. DELL TELEPHONE CO-OP. INC TX EASTEX TELEPHONE COOPERATIVE INC. ELECTRA TELEPHONE COMPANY, INC. ETEX TELEPHONE COOPERATIVE INC. FIVE AREA TELEPHONE CO-OP. INC. FORT BEND TELEPHONE CO-OP. INC. GORDER TO BORDER COMMUNICATIONS GANADO TELEPHONE COMPANY INC.	2,482 12,550 12,425 3,317 5,917 6,845 1,634 7,628 14,602 2,703 2,719 1,908 63,170 2,572 19,454 5,638 89,698 52 1,278	2,654 11,805 12,675 11,163 9,238 8,848 2,380 9,257 18,093 3,456 2,869 2,167 73,621 3,126 22,446 16,979 88,134 201 2,555	2,881 10,600 23,129 10,503 11,587 10,661 2,953 12,481 20,175 2,900 3,258 2,278 51,775 3,329 24,143 18,986 85,280 147 3,830	2,770 11,461 13,968 8,851 12,561 9,848 3,642 14,824 20,322 3,026 3,123 2,414 60,161 3,744 26,818 17,142 92,394 134 5,982
440425 442039 442040 442041 442046 442052 442057 442059 442060 442061 442065 442066 442068 442069 442070 442071 442071 442072 442073 442076 442076 442080	2 2 2 2 2 2 2 2 2 2 2 2 2 2 2 2 2 2 2	CAMERON TELEPHONE COMPANY - TEXAS BIG BEND TELEPHONE COMPANY INC. BRAZORIA TEL. CO. BRAZOS TELEPHONE COOPERATIVE INC. CAP ROCK TELEPHONE COMPANY INC. CENTRAL TEXAS TELEPHONE CO-OP. INC. COLEMAN COUNTY TELEPHONE CO-OP. INC. COLORADO VALLEY TELEPHONE CO-OP. INC. COMANCHE COUNTY TEL COMPANY INC. COMMUNITY TELEPHONE COMPANY, INC. CUMBY TELEPHONE COOPERATIVE INC. DELL TELEPHONE CO-OP. INC TX EASTEX TELEPHONE COOPERATIVE INC. ELECTRA TELEPHONE COOPERATIVE INC. FIVE AREA TELEPHONE CO-OP. INC. FIVE AREA TELEPHONE CO-OP. INC. FORT BEND TELEPHONE CO-MPANY BORDER TO BORDER COMMUNICATIONS GANADO TELEPHONE COMPANY INC. GTE SOUTHWEST INC TEXAS	2,482 12,550 12,425 3,317 5,917 6,845 1,634 7,628 14,602 2,703 2,719 1,908 63,170 2,572 19,454 5,638 89,698 52 1,278 2,831,278	2,654 11,805 12,675 11,163 9,238 8,848 2,380 9,257 18,093 3,456 2,869 2,167 73,621 3,126 22,446 16,979 88,134 201 2,555 3,016,034	2,881 10,600 23,129 10,503 11,587 10,661 2,953 12,481 20,175 2,900 3,258 2,278 51,775 3,329 24,143 18,986 85,280 147 3,830 3,379,450	2,770 11,461 13,968 8,851 12,561 9,848 3,642 14,824 20,322 3,026 3,123 2,414 60,161 3,744 26,818 17,142 92,394 134 5,982 3,563,853
440425 442039 442040 442041 442046 442052 442057 442059 442060 442061 442065 442066 442068 442069 442070 442071 442072 442073 442073 442076 442080 442080	2 2 2 2 2 2 2 2 2 2 2 2 2 2 2 2 2 2 2	CAMERON TELEPHONE COMPANY - TEXAS BIG BEND TELEPHONE COMPANY INC. BRAZORIA TEL. CO. BRAZOS TELEPHONE COOPERATIVE INC. CAP ROCK TELEPHONE COMPANY INC. CENTRAL TEXAS TELEPHONE CO-OP. INC. COLEMAN COUNTY TELEPHONE CO-OP. INC. COLORADO VALLEY TELEPHONE CO-OP. INC. COMANCHE COUNTY TEL COMPANY INC. COMMUNITY TELEPHONE COMPANY, INC. CUMBY TELEPHONE COOPERATIVE INC. DELL TELEPHONE COOPERATIVE INC. DELL TELEPHONE COOPERATIVE INC. ELECTRA TELEPHONE COMPANY, INC. ETEX TELEPHONE COOPERATIVE INC. FIVE AREA TELEPHONE COOPERATIVE INC. FORT BEND TELEPHONE CO-OP. INC. FORT BEND TELEPHONE CO-OP. INC. GTE SOUTHWEST INC TEXAS GUADALUPE VALLEY TEL CO-OP. INC.	2,482 12,550 12,425 3,317 5,917 6,845 1,634 7,628 14,602 2,703 2,719 1,908 63,170 2,572 19,454 5,638 89,698 52 1,278 2,831,278 71,991	2,654 11,805 12,675 11,163 9,238 8,848 2,380 9,257 18,093 3,456 2,869 2,167 73,621 3,126 22,446 16,979 88,134 201 2,555 3,016,034 79,920	2,881 10,600 23,129 10,503 11,587 10,661 2,953 12,481 20,175 2,900 3,258 2,278 51,775 3,329 24,143 18,986 85,280 147 3,830 3,379,450 87,945	2,770 11,461 13,968 8,851 12,561 9,848 3,642 14,824 20,322 3,026 3,123 2,414 60,161 3,744 26,818 17,142 92,394 134 5,982 3,563,853 96,183
440425 442039 442040 442041 442046 442057 442059 442060 442061 442068 442068 442069 442070 442071 442072 442073 442076 442080 442088	2 2 2 2 2 2 2 2 2 2 2 2 2 2 2 2 2 2 2	CAMERON TELEPHONE COMPANY - TEXAS BIG BEND TELEPHONE COMPANY INC. BRAZORIA TEL. CO. BRAZOS TELEPHONE COOPERATIVE INC. CAP ROCK TELEPHONE COOPERATIVE INC. CENTRAL TEXAS TELEPHONE CO-OP. INC. COLEMAN COUNTY TELEPHONE CO-OP. INC. COLORADO VALLEY TELEPHONE CO-OP. INC. COMANCHE COUNTY TEL COMPANY, INC. COMMUNITY TELEPHONE COMPANY, INC. COMMUNITY TELEPHONE COMPANY, INC. CUMBY TELEPHONE COOPERATIVE INC. DELL TELEPHONE CO-OP. INC TX EASTEX TELEPHONE COOPERATIVE INC. ELECTRA TELEPHONE COMPANY, INC. CTEX TELEPHONE COOPERATIVE INC. FIVE AREA TELEPHONE CO-OP. INC. FORT BEND TELEPHONE CO-OP. INC. FORT BEND TELEPHONE COMPANY BORDER TO BORDER COMMUNICATIONS GANADO TELEPHONE COMPANY INC. GTE SOUTHWEST INC TEXAS GUADALUPE VALLEY TEL CO-OP. INC. UNITED TELEPHONE CO. OF TEXAS INC.	2,482 12,550 12,425 3,317 5,917 6,845 1,634 7,628 14,602 2,703 2,719 1,908 63,170 2,572 19,454 5,638 89,698 52 1,278 2,831,278 71,991 211,534	2,654 11,805 12,675 11,163 9,238 8,848 2,380 9,257 18,093 3,456 2,869 2,167 73,621 3,126 22,446 16,979 88,134 201 2,555 3,016,034 79,920 234,935	2,881 10,600 23,129 10,503 11,587 10,661 2,953 12,481 20,175 2,900 3,258 2,278 51,775 3,329 24,143 18,986 85,280 147 3,830 3,379,450 87,945 259,486	2,770 11,461 13,968 8,851 12,561 9,848 3,642 14,824 20,322 3,026 3,123 2,414 60,161 3,744 26,818 17,142 92,394 134 5,982 3,563,853 96,183 229,698
440425 442039 442040 442041 442046 442057 442059 442060 442061 442065 442068 442068 442069 442070 442071 442072 442073 442076 442080 442084 442084	2 2 2 2 2 2 2 2 2 2 2 2 2 2 2 2 2 2 2	CAMERON TELEPHONE COMPANY - TEXAS BIG BEND TELEPHONE COMPANY INC. BRAZORIA TEL. CO. BRAZOS TELEPHONE COOPERATIVE INC. CAP ROCK TELEPHONE COMPANY INC. CENTRAL TEXAS TELEPHONE CO-OP. INC. COLEMAN COUNTY TELEPHONE CO-OP. INC. COLORADO VALLEY TELEPHONE CO-OP. INC. COMMUNITY TELEPHONE COMPANY INC. COMMUNITY TELEPHONE COMPANY, INC. COMMUNITY TELEPHONE COMPANY, INC. CUMBY TELEPHONE COOPERATIVE INC. DELL TELEPHONE CO-OP. INC TX EASTEX TELEPHONE COOPERATIVE INC. ELECTRA TELEPHONE COMPANY, INC. ETEX TELEPHONE COOPERATIVE INC. FIVE AREA TELEPHONE CO-OP. INC. FORT BEND TELEPHONE CO-OP. INC. GTE SOUTHWEST INC TEXAS GUADALUPE VALLEY TEL CO-OP. INC. UNITED TELEPHONE CO. OF TEXAS INC. HILL COUNTRY TELEPHONE CO-OP. INC.	2,482 12,550 12,425 3,317 5,917 6,845 1,634 7,628 14,602 2,703 2,719 1,908 63,170 2,572 19,454 5,638 89,698 52 1,278 2,831,278 71,991 211,534 22,354	2,654 11,805 12,675 11,163 9,238 8,848 2,380 9,257 18,093 3,456 2,869 2,167 73,621 3,126 22,446 16,979 88,134 201 2,555 3,016,034 79,920 234,935 28,484	2,881 10,600 23,129 10,503 11,587 10,661 2,953 12,481 20,175 2,900 3,258 2,278 51,775 3,329 24,143 18,986 85,280 147 3,830 3,379,450 87,945 259,486 33,117	2,770 11,461 13,968 8,851 12,561 9,848 3,642 14,824 20,322 3,026 3,123 2,414 60,161 3,744 26,818 17,142 92,394 134 5,982 3,563,853 96,183 229,698 32,988
440425 442039 442040 442041 442046 442052 442057 442059 442060 442061 442065 442068 442069 442070 442071 442072 442073 442076 442080 442080 442084 442086 442086 442086 442086 442086 442086	2 2 2 2 2 2 2 2 2 2 2 2 2 2 2 2 2 2 2	CAMERON TELEPHONE COMPANY - TEXAS BIG BEND TELEPHONE COMPANY INC. BRAZORIA TEL. CO. BRAZOS TELEPHONE COOPERATIVE INC. CAP ROCK TELEPHONE COMPANY INC. CENTRAL TEXAS TELEPHONE CO-OP. INC. COLEMAN COUNTY TELEPHONE CO-OP. INC. COLORADO VALLEY TELEPHONE CO-OP. INC. COMMUNITY TELEPHONE CO-OP. INC. COMMUNITY TELEPHONE COMPANY INC. COMMUNITY TELEPHONE COMPANY, INC. CUMBY TELEPHONE COOPERATIVE INC. DELL TELEPHONE CO-OP. INC TX EASTEX TELEPHONE COOPERATIVE INC. ELECTRA TELEPHONE COMPANY, INC. ETEX TELEPHONE COOPERATIVE INC. FIVE AREA TELEPHONE CO-OP. INC. FORT BEND TELEPHONE COMPANY BORDER TO BORDER COMMUNICATIONS GANADO TELEPHONE COMPANY INC. GTE SOUTHWEST INC TEXAS GUADALUPE VALLEY TEL CO-OP. INC. UNITED TELEPHONE CO. OF TEXAS INC. HILL COUNTRY TELEPHONE CO-OP. INC.	2,482 12,550 12,425 3,317 5,917 6,845 1,634 7,628 14,602 2,703 2,719 1,908 63,170 2,572 19,454 5,638 89,698 52 1,278 2,831,278 71,991 211,534 22,354 1,976	2,654 11,805 12,675 11,163 9,238 8,848 2,380 9,257 18,093 3,456 2,869 2,167 73,621 3,126 22,446 16,979 88,134 201 2,555 3,016,034 79,920 234,935 234,935 28,484 2,890	2,881 10,600 23,129 10,503 11,587 10,661 2,953 12,481 20,175 2,900 3,258 2,278 51,775 3,329 24,143 18,986 85,280 147 3,830 3,379,450 87,945 259,486 33,117 3,417	2,770 11,461 13,968 8,851 12,561 9,848 3,642 14,824 20,322 3,026 3,123 2,414 60,161 3,744 26,818 17,142 92,394 134 5,982 3,563,853 96,183 229,698 32,988 3,730
440425 442039 442040 442041 442046 442052 442057 442060 442061 442065 442066 442068 442070 442071 442072 442073 442076 442083 442083 442084 442080 442084 442080 442090 442091	2 2 2 2 2 2 2 2 2 2 2 2 2 2 2 2 2 2 2	CAMERON TELEPHONE COMPANY - TEXAS BIG BEND TELEPHONE COMPANY INC. BRAZORIA TEL. CO. BRAZOS TELEPHONE COOPERATIVE INC. CAP ROCK TELEPHONE COMPANY INC. CENTRAL TEXAS TELEPHONE CO-OP. INC. COLEMAN COUNTY TELEPHONE CO-OP. INC. COLEMAN COUNTY TELEPHONE CO-OP. INC. COLORADO VALLEY TELEPHONE CO-OP. INC. COMMUNITY TELEPHONE COMPANY INC. COMMUNITY TELEPHONE COMPANY, INC. CUMBY TELEPHONE COOPERATIVE INC. DELL TELEPHONE CO-OP. INC TX EASTEX TELEPHONE COOPERATIVE INC. ELECTRA TELEPHONE COOPERATIVE INC. FIVE AREA TELEPHONE CO-OP. INC. FIVE AREA TELEPHONE CO-OP. INC. GOMINICATIONS GANADO TELEPHONE COMPANY INC. GTE SOUTHWEST INC TEXAS GUADALUPE VALLEY TEL CO-OP. INC. UNITED TELEPHONE CO. OF TEXAS INC. HILL COUNTRY TELEPHONE CO-OP. INC. ALENCO COMMUNICATIONS, INC.	2,482 12,550 12,425 3,317 5,917 6,845 1,634 7,628 14,602 2,703 2,719 1,908 63,170 2,572 19,454 5,638 89,698 52 1,278 2,831,278 71,991 211,534 22,354 1,976 0	2,654 11,805 12,675 11,163 9,238 8,848 2,380 9,257 18,093 3,456 2,869 2,167 73,621 3,126 22,446 16,979 88,134 201 2,555 3,016,034 79,920 234,935 28,484 2,890 40	2,881 10,600 23,129 10,503 11,587 10,661 2,953 12,481 20,175 2,900 3,258 2,278 51,775 3,329 24,143 18,986 85,280 147 3,830 3,379,450 87,945 259,486 33,117 3,417 402	2,770 11,461 13,968 8,851 12,561 9,848 3,642 14,824 20,322 3,026 3,123 2,414 60,161 3,744 26,818 17,142 92,394 134 5,982 3,563,853 96,183 229,698 32,988 3,730 1,322
440425 442039 442040 442041 442046 442052 442057 442059 442060 442061 442065 442066 442068 442069 442070 442071 442072 442073 442076 442080 442083 442084 442084 442084 442084 442089 442090 442091 442091	2 2 2 2 2 2 2 2 2 2 2 2 2 2 2 2 2 2 2	CAMERON TELEPHONE COMPANY - TEXAS BIG BEND TELEPHONE COMPANY INC. BRAZORIA TEL. CO. BRAZOS TELEPHONE COOPERATIVE INC. CAP ROCK TELEPHONE COMPANY INC. CENTRAL TEXAS TELEPHONE CO-OP. INC. COLEMAN COUNTY TELEPHONE CO-OP. INC. COLEMAN COUNTY TELEPHONE CO-OP. INC. COLORADO VALLEY TELEPHONE CO-OP. INC. COMANCHE COUNTY TEL COMPANY INC. COMMUNITY TELEPHONE COMPANY, INC. CUMBY TELEPHONE COOPERATIVE INC. DELL TELEPHONE CO-OP. INC TX EASTEX TELEPHONE COOPERATIVE INC. ELECTRA TELEPHONE COOPERATIVE INC. FIVE AREA TELEPHONE CO-OP. INC. FORT BEND TELEPHONE CO-OP. INC. FORT BEND TELEPHONE COMPANY BORDER TO BORDER COMMUNICATIONS GANADO TELEPHONE COMPANY INC. GTE SOUTHWEST INC TEXAS GUADALUPE VALLEY TEL CO-OP. INC. UNITED TELEPHONE CO. OF TEXAS INC. HILL COUNTRY TELEPHONE CO-OP. INC. ALENCO COMMUNICATIONS, INC. ETS TELEPHONE COMPANY, INC. INDUSTRY TELEPHONE COMPANY	2,482 12,550 12,425 3,317 5,917 6,845 1,634 7,628 14,602 2,703 2,719 1,908 63,170 2,572 19,454 5,638 89,698 52 1,278 2,831,278 71,991 211,534 22,354 1,976 0 3,232	2,654 11,805 12,675 11,163 9,238 8,848 2,380 9,257 18,093 3,456 2,869 2,167 73,621 3,126 22,446 16,979 88,134 201 2,555 3,016,034 79,920 234,935 28,484 2,890 40 3,342	2,881 10,600 23,129 10,503 11,587 10,661 2,953 12,481 20,175 2,900 3,258 2,278 51,775 3,329 24,143 18,986 85,280 147 3,830 3,379,450 87,945 259,486 33,117 3,417 402 4,201	2,770 11,461 13,968 8,851 12,561 9,848 3,642 14,824 20,322 3,026 3,123 2,414 60,161 3,744 26,818 17,142 92,394 134 5,982 3,563,853 96,183 229,698 32,988 3,730 1,322 4,774
440425 442039 442040 442041 442046 442057 442059 442060 442061 442068 442068 442068 442070 442071 442072 442073 442076 442080 442080 442084 442086 442086 442080 442081 442084 442086 442091 442093 442097	2 2 2 2 2 2 2 2 2 2 2 2 2 2 2 2 2 2 2	CAMERON TELEPHONE COMPANY - TEXAS BIG BEND TELEPHONE COMPANY INC. BRAZORIA TEL. CO. BRAZOS TELEPHONE COOPERATIVE INC. CAP ROCK TELEPHONE COMPANY INC. CENTRAL TEXAS TELEPHONE CO-OP. INC. COLEMAN COUNTY TELEPHONE CO-OP. INC. COLEMAN COUNTY TELEPHONE CO-OP. INC. COLORADO VALLEY TELEPHONE CO-OP. INC. COMMUNITY TELEPHONE COMPANY INC. COMMUNITY TELEPHONE COMPANY, INC. CUMBY TELEPHONE COOPERATIVE INC. DELL TELEPHONE CO-OP. INC TX EASTEX TELEPHONE COOPERATIVE INC. ELECTRA TELEPHONE COOPERATIVE INC. FIVE AREA TELEPHONE CO-OP. INC. FIVE AREA TELEPHONE CO-OP. INC. GOMINICATIONS GANADO TELEPHONE COMPANY INC. GTE SOUTHWEST INC TEXAS GUADALUPE VALLEY TEL CO-OP. INC. UNITED TELEPHONE CO. OF TEXAS INC. HILL COUNTRY TELEPHONE CO-OP. INC. ALENCO COMMUNICATIONS, INC.	2,482 12,550 12,425 3,317 5,917 6,845 1,634 7,628 14,602 2,703 2,719 1,908 63,170 2,572 19,454 5,638 89,698 52 1,278 2,831,278 71,991 211,534 22,354 1,976 0 3,232 55,272	2,654 11,805 12,675 11,163 9,238 8,848 2,380 9,257 18,093 3,456 2,869 2,167 73,621 3,126 22,446 16,979 88,134 201 2,555 3,016,034 79,920 234,935 28,484 2,890 40	2,881 10,600 23,129 10,503 11,587 10,661 2,953 12,481 20,175 2,900 3,258 2,278 51,775 3,329 24,143 18,986 85,280 147 3,830 3,379,450 87,945 259,486 33,117 3,417 402 4,201 62,600	2,770 11,461 13,968 8,851 12,561 9,848 3,642 14,824 20,322 3,026 3,123 2,414 60,161 3,744 26,818 17,142 92,394 134 5,982 3,563,853 96,183 229,698 32,988 3,730 1,322
440425 442039 442040 442041 442046 442052 442057 442059 442060 442061 442065 442066 442068 442069 442070 442071 442072 442073 442076 442080 442083 442084 442084 442084 442084 442089 442090 442091 442091	2 2 2 2 2 2 2 2 2 2 2 2 2 2 2 2 2 2 2	CAMERON TELEPHONE COMPANY - TEXAS BIG BEND TELEPHONE COMPANY INC. BRAZORIA TEL. CO. BRAZOS TELEPHONE COOPERATIVE INC. CAP ROCK TELEPHONE COMPANY INC. CENTRAL TEXAS TELEPHONE CO-OP. INC. COLEMAN COUNTY TELEPHONE CO-OP. INC. COLEMAN COUNTY TELEPHONE CO-OP. INC. COLORADO VALLEY TELEPHONE CO-OP. INC. COMANCHE COUNTY TEL COMPANY INC. COMMUNITY TELEPHONE COMPANY, INC. CUMBY TELEPHONE COOPERATIVE INC. DELL TELEPHONE CO-OP. INC TX EASTEX TELEPHONE COOPERATIVE INC. ELECTRA TELEPHONE COOPERATIVE INC. FIVE AREA TELEPHONE CO-OP. INC. FORT BEND TELEPHONE CO-OP. INC. FORT BEND TELEPHONE COMPANY BORDER TO BORDER COMMUNICATIONS GANADO TELEPHONE COMPANY INC. GTE SOUTHWEST INC TEXAS GUADALUPE VALLEY TEL CO-OP. INC. UNITED TELEPHONE CO. OF TEXAS INC. HILL COUNTRY TELEPHONE CO-OP. INC. ALENCO COMMUNICATIONS, INC. ETS TELEPHONE COMPANY, INC. INDUSTRY TELEPHONE COMPANY	2,482 12,550 12,425 3,317 5,917 6,845 1,634 7,628 14,602 2,703 2,719 1,908 63,170 2,572 19,454 5,638 89,698 52 1,278 2,831,278 71,991 211,534 22,354 1,976 0 3,232	2,654 11,805 12,675 11,163 9,238 8,848 2,380 9,257 18,093 3,456 2,869 2,167 73,621 3,126 22,446 16,979 88,134 201 2,555 3,016,034 79,920 234,935 28,484 2,890 40 3,342	2,881 10,600 23,129 10,503 11,587 10,661 2,953 12,481 20,175 2,900 3,258 2,278 51,775 3,329 24,143 18,986 85,280 147 3,830 3,379,450 87,945 259,486 33,117 402 4,201 62,600 26,960	2,770 11,461 13,968 8,851 12,561 9,848 3,642 14,824 20,322 3,026 3,123 2,414 60,161 3,744 26,818 17,142 92,394 134 5,982 3,563,853 96,183 229,698 32,988 3,730 1,322 4,774
440425 442039 442040 442041 442046 442057 442059 442060 442061 442068 442068 442068 442070 442071 442072 442073 442076 442080 442080 442084 442086 442086 442080 442081 442084 442086 442091 442093 442097	2 2 2 2 2 2 2 2 2 2 2 2 2 2 2 2 2 2 2	CAMERON TELEPHONE COMPANY - TEXAS BIG BEND TELEPHONE COMPANY INC. BRAZORIA TEL. CO. BRAZOS TELEPHONE COOPERATIVE INC. CAP ROCK TELEPHONE COMPANY INC. CENTRAL TEXAS TELEPHONE CO-OP. INC. COLEMAN COUNTY TELEPHONE CO-OP. INC. COLEMAN COUNTY TELEPHONE CO-OP. INC. COLORADO VALLEY TELEPHONE CO-OP. INC. COMMUNITY TELEPHONE COMPANY, INC. COMMUNITY TELEPHONE COMPANY, INC. CUMBY TELEPHONE COOPERATIVE INC. DELL TELEPHONE CO-OP. INC TX EASTEX TELEPHONE COOPERATIVE INC. ELECTRA TELEPHONE COMPANY, INC. ETEX TELEPHONE COOPERATIVE INC. FIVE AREA TELEPHONE CO-OP. INC. FORT BEND TELEPHONE COMPANY BORDER TO BORDER COMMUNICATIONS GANADO TELEPHONE COMPANY INC. GTE SOUTHWEST INC TEXAS GUADALUPE VALLEY TEL CO-OP. INC. UNITED TELEPHONE CO. OF TEXAS INC. HILL COUNTRY TELEPHONE CO-OP. INC. ALENCO COMMUNICATIONS, INC. ETS TELEPHONE COMPANY, INC. INDUSTRY TELEPHONE COMPANY KERRVILLE TELEPHONE COMPANY	2,482 12,550 12,425 3,317 5,917 6,845 1,634 7,628 14,602 2,703 2,719 1,908 63,170 2,572 19,454 5,638 89,698 52 1,278 2,831,278 71,991 211,534 22,354 1,976 0 3,232 55,272	2,654 11,805 12,675 11,163 9,238 8,848 2,380 9,257 18,093 3,456 2,869 2,167 73,621 3,126 22,446 16,979 88,134 201 2,555 3,016,034 79,920 234,935 28,484 2,890 40 3,342 65,105	2,881 10,600 23,129 10,503 11,587 10,661 2,953 12,481 20,175 2,900 3,258 2,278 51,775 3,329 24,143 18,986 85,280 147 3,830 3,379,450 87,945 259,486 33,117 3,417 402 4,201 62,600	2,770 11,461 13,968 8,851 12,561 9,848 3,642 14,824 20,322 3,026 3,123 2,414 60,161 3,744 26,818 17,142 92,394 134 5,982 3,563,853 96,183 229,698 32,988 3,730 1,322 4,774 63,909
440425 442039 442040 442041 442046 442057 442059 442060 442066 442068 442068 442069 442070 442071 442072 442073 442076 442080 442088 442080 442080 442080 442080 442090 442091 442097 442097 442097 442097	2 2 2 2 2 2 2 2 2 2 2 2 2 2 2 2 2 2 2	CAMERON TELEPHONE COMPANY - TEXAS BIG BEND TELEPHONE COMPANY INC. BRAZORIA TEL. CO. BRAZOS TELEPHONE COOPERATIVE INC. CAP ROCK TELEPHONE COMPANY INC. CENTRAL TEXAS TELEPHONE CO-OP. INC. COLEMAN COUNTY TELEPHONE CO-OP. INC. COLORADO VALLEY TELEPHONE CO-OP. INC. COMMUNITY TELEPHONE COMPANY INC. COMMUNITY TELEPHONE COMPANY, INC. COMMUNITY TELEPHONE COMPANY, INC. CUMBY TELEPHONE COOPERATIVE INC. DELL TELEPHONE CO-OP. INC TX EASTEX TELEPHONE COOPERATIVE INC. ELECTRA TELEPHONE COMPANY, INC. ETEX TELEPHONE COOPERATIVE INC. FIVE AREA TELEPHONE CO-OP. INC. FORT BEND TELEPHONE COMPANY BORDER TO BORDER COMMUNICATIONS GANADO TELEPHONE COMPANY INC. GTE SOUTHWEST INC TEXAS GUADALUPE VALLEY TEL CO-OP. INC. UNITED TELEPHONE CO. OF TEXAS INC. HILL COUNTRY TELEPHONE CO-OP. INC. ALENCO COMMUNICATIONS, INC. ETS TELEPHONE COMPANY KERRYILLE TELEPHONE COMPANY KERRYILLE TELEPHONE COMPANY KERRYILLE TELEPHONE COMPANY CENTURY TELEPHONE OF LAKE DALLAS, INC.	2,482 12,550 12,425 3,317 5,917 6,845 1,634 7,628 14,602 2,703 2,719 1,908 63,170 2,572 19,454 5,638 89,698 52 1,278 2,831,278 71,991 211,534 22,354 1,976 0 3,232 55,272 20,918	2,654 11,805 12,675 11,163 9,238 8,848 2,380 9,257 18,093 3,456 2,869 2,167 73,621 3,126 22,446 16,979 88,134 201 2,555 3,016,034 79,920 234,935 28,484 2,890 40 3,342 65,105 22,350	2,881 10,600 23,129 10,503 11,587 10,661 2,953 12,481 20,175 2,900 3,258 2,278 51,775 3,329 24,143 18,986 85,280 147 3,830 3,379,450 87,945 259,486 33,117 402 4,201 62,600 26,960 2,158	2,770 11,461 13,968 8,851 12,561 9,848 3,642 14,824 20,322 3,026 3,123 2,414 60,161 3,744 26,818 17,142 92,394 134 5,982 3,563,853 96,183 229,698 32,988 3,730 1,322 4,774 63,909 32,676
440425 442039 442040 442041 442046 442057 442059 442060 442061 442065 442068 442069 442070 442071 442072 442073 442076 442080 442080 442080 442080 442080 442081 442081 442081 442081 442091	2 2 2 2 2 2 2 2 2 2 2 2 2 2 2 2 2 2 2	CAMERON TELEPHONE COMPANY - TEXAS BIG BEND TELEPHONE COMPANY INC. BRAZORIA TEL. CO. BRAZOS TELEPHONE COOPERATIVE INC. CAP ROCK TELEPHONE COMPANY INC. CENTRAL TEXAS TELEPHONE CO-OP. INC. COLEMAN COUNTY TELEPHONE CO-OP. INC. COLEMAN COUNTY TELEPHONE CO-OP. INC. COLORADO VALLEY TELEPHONE CO-OP. INC. COMMUNITY TELEPHONE COMPANY INC. COMMUNITY TELEPHONE COMPANY, INC. COMMUNITY TELEPHONE COMPANY, INC. CUMBY TELEPHONE COOPERATIVE INC. DELL TELEPHONE COOPERATIVE INC. ELECTRA TELEPHONE COMPANY, INC. ETEX TELEPHONE COOPERATIVE INC. FIVE AREA TELEPHONE CO-OP. INC. FORT BEND TELEPHONE CO-OP. INC. FORT BEND TELEPHONE COMPANY BORDER TO BORDER COMMUNICATIONS GANADO TELEPHONE COMPANY INC. GTE SOUTHWEST INC TEXAS GUADALUPE VALLEY TEL CO-OP. INC. UNITED TELEPHONE CO. OF TEXAS INC. HILL COUNTRY TELEPHONE CO-OP. INC. ALENCO COMMUNICATIONS, INC. ETS TELEPHONE COMPANY, INC. INDUSTRY TELEPHONE COMPANY KERRVILLE TELEPHONE COMPANY KERRVILLE TELEPHONE OMPANY CENTURY TELEPHONE OF LAKE DALLAS, INC. LA WARD TELEPHONE EXCHANGE INC.	2,482 12,550 12,425 3,317 5,917 6,845 1,634 7,628 14,602 2,703 2,719 1,908 63,170 2,572 19,454 5,638 89,698 52 1,278 2,831,278 71,991 211,534 22,354 1,976 0 3,232 55,272 20,918 1,773	2,654 11,805 12,675 11,163 9,238 8,848 2,380 9,257 18,093 3,456 2,869 2,167 73,621 3,126 22,446 16,979 88,134 201 2,555 3,016,034 79,920 234,935 28,484 2,890 40 3,342 65,105 22,350 2,375	2,881 10,600 23,129 10,503 11,587 10,661 2,953 12,481 20,175 2,900 3,258 2,278 51,775 3,329 24,143 18,986 85,280 147 3,830 3,379,450 87,945 259,486 33,117 402 4,201 62,600 26,960	2,770 11,461 13,968 8,851 12,561 9,848 3,642 14,824 20,322 3,026 3,123 2,414 60,161 3,744 26,818 17,142 92,394 134 5,982 3,563,853 96,183 229,698 32,988 3,730 1,322 4,774 63,909 32,676 2,514
440425 442039 442040 442041 442046 442057 442059 442060 442061 442065 442066 442068 442070 442071 442073 442073 442076 442080 442080 442080 442080 442080 442080 442081 44	2 2 2 2 2 2 2 2 2 2 2 2 2 2 2 2 2 2 2	CAMERON TELEPHONE COMPANY - TEXAS BIG BEND TELEPHONE COMPANY INC. BRAZORIA TEL. CO. BRAZOS TELEPHONE COOPERATIVE INC. CAP ROCK TELEPHONE COMPANY INC. CENTRAL TEXAS TELEPHONE CO-OP. INC. COLEMAN COUNTY TELEPHONE CO-OP. INC. COLEMAN COUNTY TELEPHONE CO-OP. INC. COLORADO VALLEY TELEPHONE CO-OP. INC. COMMUNITY TELEPHONE COMPANY INC. COMMUNITY TELEPHONE COMPANY, INC. COMMUNITY TELEPHONE COMPANY, INC. CUMBY TELEPHONE COOPERATIVE INC. DELL TELEPHONE CO-OP. INC TX EASTEX TELEPHONE COOPERATIVE INC. ELECTRA TELEPHONE COMPANY, INC. ETEX TELEPHONE COOPERATIVE INC. FIVE AREA TELEPHONE CO-OP. INC. FORT BEND TELEPHONE COMPANY BORDER TO BORDER COMMUNICATIONS GANADO TELEPHONE COMPANY INC. GTE SOUTHWEST INC TEXAS GUADALUPE VALLEY TEL CO-OP. INC. UNITED TELEPHONE CO. OF TEXAS INC. HILL COUNTRY TELEPHONE CO-OP. INC. ALENCO COMMUNICATIONS, INC. ETS TELEPHONE COMPANY, INC. INDUSTRY TELEPHONE COMPANY KERRVILLE TELEPHONE COMPANY KERRVILLE TELEPHONE COMPANY CENTURY TELEPHONE OF LAKE DALLAS, INC. LA WARD TELEPHONE EXCHANGE INC. LAKE LIVINGSTON TEL. CO.	2,482 12,550 12,425 3,317 5,917 6,845 1,634 7,628 14,602 2,703 2,719 1,908 63,170 2,572 19,454 5,638 89,698 52 1,278 2,831,278 71,991 211,534 22,354 1,976 0 3,232 55,272 20,918 1,773 2,400	2,654 11,805 12,675 11,163 9,238 8,848 2,380 9,257 18,093 3,456 2,869 2,167 73,621 3,126 22,446 16,979 88,134 201 2,555 3,016,034 79,920 234,935 28,484 2,890 40 3,342 65,105 22,350 2,375 2,362	2,881 10,600 23,129 10,503 11,587 10,661 2,953 12,481 20,175 2,900 3,258 2,278 51,775 3,329 24,143 18,986 85,280 147 3,830 3,379,450 87,945 259,486 33,117 3,417 402 4,201 62,600 26,960 2,158 2,531 2,897	2,770 11,461 13,968 8,851 12,561 9,848 3,642 14,824 20,322 3,026 3,123 2,414 60,161 3,744 26,818 17,142 92,394 134 5,982 3,563,853 96,183 229,698 32,988 32,988 3,730 1,322 4,774 63,909 32,676 2,514 2,490
440425 442039 442040 442041 442046 442057 442059 442060 442061 442068 442068 442068 442070 442071 442072 442073 442076 442080 442080 442084 442086 442089 442080 442080 442080 442080 442080 442080 442080 442080 442080 442081 442080 442080 442080 442080 442080 442080 442080 442081 442080 442081 442081 442091 442101 442101 442105 442105 442109	2 2 2 2 2 2 2 2 2 2 2 2 2 2 2 2 2 2 2	CAMERON TELEPHONE COMPANY - TEXAS BIG BEND TELEPHONE COMPANY INC. BRAZORIA TEL. CO. BRAZOS TELEPHONE COOPERATIVE INC. CAP ROCK TELEPHONE COOPERATIVE INC. CENTRAL TEXAS TELEPHONE CO-OP. INC. COLEMAN COUNTY TELEPHONE CO-OP. INC. COLEMAN COUNTY TELEPHONE CO-OP. INC. COLORADO VALLEY TELEPHONE CO-OP. INC. COMMUNITY TELEPHONE COMPANY, INC. COMMUNITY TELEPHONE COMPANY, INC. CUMBY TELEPHONE COOPERATIVE INC. DELL TELEPHONE CO-OP. INC TX EASTEX TELEPHONE COOPERATIVE INC. ETEX TELEPHONE COOPERATIVE INC. FIVE AREA TELEPHONE COOPERATIVE INC. FORT BEND TELEPHONE CO-OP. INC. FORT BEND TELEPHONE COMPANY BORDER TO BORDER COMMUNICATIONS GANADO TELEPHONE COMPANY INC. GTE SOUTHWEST INC TEXAS GUADALUPE VALLEY TEL CO-OP. INC. UNITED TELEPHONE CO. OF TEXAS INC. HILL COUNTRY TELEPHONE CO-OP. INC. ALENCO COMMUNICATIONS, INC. ETS TELEPHONE COMPANY, INC. INDUSTRY TELEPHONE CO-OPANY KERRVILLE TELEPHONE COMPANY KERRVILLE TELEPHONE COMPANY KERRVILLE TELEPHONE COMPANY CENTURY TELEPHONE COMPANY CENTURY TELEPHONE EXCHANGE INC. LAKE LIVINGSTON TEL. CO. LIPAN TELEPHONE COMPANY LUFKIN-CONROE TELEPHONE EXCHANGE, INC.	2,482 12,550 12,425 3,317 5,917 6,845 1,634 7,628 14,602 2,703 2,719 1,908 63,170 2,572 19,454 5,638 89,698 52 1,278 2,831,278 71,991 211,534 22,354 1,976 0 3,232 55,272 20,918 1,773 2,400 2,296 197,985	2,654 11,805 12,675 11,163 9,238 8,848 2,380 9,257 18,093 3,456 2,869 2,167 73,621 3,126 22,446 16,979 88,134 201 2,555 3,016,034 79,920 234,935 28,484 2,890 40 3,342 65,105 22,350 2,375 2,362 2,805 227,457	2,881 10,600 23,129 10,503 11,587 10,661 2,953 12,481 20,175 2,900 3,258 2,278 51,775 3,329 24,143 18,986 85,280 147 3,830 3,379,450 87,945 259,486 33,117 3,417 402 4,201 62,600 26,960 2,158 2,531 2,897 253,756	2,770 11,461 13,968 8,851 12,561 9,848 3,642 14,824 20,322 3,026 3,123 2,414 60,161 3,744 26,818 17,142 92,394 134 5,982 3,563,853 96,183 229,698 32,988 3,730 1,322 4,774 63,909 32,676 2,514 2,490 2,285 288,662
440425 442039 442040 442041 442046 442057 442059 442060 442065 442066 442068 442068 442070 442071 442072 442073 442076 442080 442088 442080 442080 442080 442080 442090 442091 442097 442101 442103 442105 442109	2 2 2 2 2 2 2 2 2 2 2 2 2 2 2 2 2 2 2	CAMERON TELEPHONE COMPANY - TEXAS BIG BEND TELEPHONE COMPANY INC. BRAZORIA TEL. CO. BRAZOS TELEPHONE COOPERATIVE INC. CAP ROCK TELEPHONE COMPANY INC. CENTRAL TEXAS TELEPHONE CO-OP. INC. COLEMAN COUNTY TELEPHONE CO-OP. INC. COLORADO VALLEY TELEPHONE CO-OP. INC. COMMUNITY TELEPHONE CO-OP. INC. COMMUNITY TELEPHONE COMPANY, INC. COMMUNITY TELEPHONE COMPANY, INC. CUMBY TELEPHONE COOPERATIVE INC. DELL TELEPHONE CO-OP. INC TX EASTEX TELEPHONE COOPERATIVE INC. ELECTRA TELEPHONE COMPANY, INC. ETEX TELEPHONE COOPERATIVE INC. FIVE AREA TELEPHONE CO-OP. INC. FORT BEND TELEPHONE COMPANY BORDER TO BORDER COMMUNICATIONS GANADO TELEPHONE COMPANY INC. GTE SOUTHWEST INC TEXAS GUADALUPE VALLEY TEL CO-OP. INC. UNITED TELEPHONE CO. OF TEXAS INC. HILL COUNTRY TELEPHONE CO-OP. INC. ALENCO COMMUNICATIONS, INC. ETS TELEPHONE COMPANY KERRYILLE TELEPHONE COMPANY KERRYILLE TELEPHONE COMPANY CENTURY TELEPHONE EXCHANGE INC. LAWAD TELEPHONE EXCHANGE INC. LAWAD TELEPHONE COMPANY CUIPAN TELEPHONE COMPANY CENTURY TELEPHONE EXCHANGE, INC. MID-PLAINS RURAL TEL. CO-OP. INC.	2,482 12,550 12,425 3,317 5,917 6,845 1,634 7,628 14,602 2,703 2,719 1,908 63,170 2,572 19,454 5,638 89,698 52 1,278 2,831,278 71,991 211,534 22,354 1,976 0 3,232 55,272 20,918 1,773 2,400 2,296 197,985 8,615	2,654 11,805 12,675 11,163 9,238 8,848 2,380 9,257 18,093 3,456 2,869 2,167 73,621 3,126 22,446 16,979 88,134 201 2,555 3,016,034 79,920 234,935 28,484 2,890 40 3,342 65,105 22,350 2,375 2,362 2,805 227,457 9,481	2,881 10,600 23,129 10,503 11,587 10,661 2,953 12,481 20,175 2,900 3,258 2,278 51,775 3,329 24,143 18,986 85,280 147 3,830 3,379,450 87,945 259,486 33,117 3,417 402 4,201 62,600 26,960 2,158 2,531 2,897 253,756 11,033	2,770 11,461 13,968 8,851 12,561 9,848 3,642 14,824 20,322 3,026 3,123 2,414 60,161 3,744 26,818 17,142 92,394 134 5,982 3,563,853 96,183 229,698 32,988 3,730 1,322 4,774 63,909 32,676 2,514 2,490 2,285 288,662 13,038
440425 442039 442040 442041 442046 442057 442059 442060 442066 442068 442068 442069 442070 442071 442072 442073 442076 442080 442084 442080 442081 442080 442081 442091 442091 442091 442091 442101 442103 442104 442105 442109	2 2 2 2 2 2 2 2 2 2 2 2 2 2 2 2 2 2 2	CAMERON TELEPHONE COMPANY - TEXAS BIG BEND TELEPHONE COMPANY INC. BRAZORIA TEL. CO. BRAZOS TELEPHONE COOPERATIVE INC. CAP ROCK TELEPHONE COMPANY INC. CENTRAL TEXAS TELEPHONE CO-OP. INC. COLEMAN COUNTY TELEPHONE CO-OP. INC. COLEMAN COUNTY TELEPHONE CO-OP. INC. COLORADO VALLEY TELEPHONE CO-OP. INC. COMMUNITY TELEPHONE COMPANY INC. COMMUNITY TELEPHONE COMPANY, INC. COMMUNITY TELEPHONE COMPANY, INC. CUMBY TELEPHONE COOPERATIVE INC. DELL TELEPHONE CO-OP. INC TX EASTEX TELEPHONE COOPERATIVE INC. ELECTRA TELEPHONE COOPERATIVE INC. ETEX TELEPHONE COOPERATIVE INC. FORT BEND TELEPHONE CO-OP. INC. FORT BEND TELEPHONE CO-OP. INC. GTE SOUTHWEST INC TEXAS GUADALUPE VALLEY TEL CO-OP. INC. UNITED TELEPHONE CO. OF TEXAS INC. HILL COUNTRY TELEPHONE CO-OP. INC. ALENCO COMMUNICATIONS, INC. ETS TELEPHONE COMPANY, INC. INDUSTRY TELEPHONE CO-OP. INC. ALENCO COMMUNICATIONS, INC. ETS TELEPHONE COMPANY KERRVILLE TELEPHONE COMPANY CENTURY TELEPHONE COMPANY CENTURY TELEPHONE COMPANY CENTURY TELEPHONE COMPANY CENTURY TELEPHONE EXCHANGE INC. LA WARD TELEPHONE EXCHANGE INC. LAKE LIVINGSTON TEL. CO. LIPAN TELEPHONE COMPANY UIFKIN-CONROE TELEPHONE EXCHANGE, INC. MID-PLAINS RURAL TEL. CO-OP. INC. CENTRAL TELEPHONE COMPANY OF TEXAS	2,482 12,550 12,425 3,317 5,917 6,845 1,634 7,628 14,602 2,703 2,719 1,908 63,170 2,572 19,454 5,638 89,698 52 1,278 2,831,278 71,991 211,534 22,354 1,976 0 3,232 55,272 20,918 1,773 2,400 2,296 197,985 8,615 547,727	2,654 11,805 12,675 11,163 9,238 8,848 2,380 9,257 18,093 3,456 2,869 2,167 73,621 3,126 22,446 16,979 88,134 201 2,555 3,016,034 79,920 234,935 28,484 2,890 40 3,342 65,105 22,350 2,375 2,362 2,805 227,457 9,481 597,022	2,881 10,600 23,129 10,503 11,587 10,661 2,953 12,481 20,175 2,900 3,258 2,278 51,775 3,329 24,143 18,986 85,280 147 3,830 3,379,450 87,945 259,486 33,117 402 4,201 62,600 26,960 2,158 2,531 2,897 253,756 11,033 652,563	2,770 11,461 13,968 8,851 12,561 9,848 3,642 14,824 20,322 3,026 3,123 2,414 60,161 3,744 26,818 17,142 92,394 134 5,982 3,563,853 96,183 229,698 32,988 3,730 1,322 4,774 63,909 32,676 2,514 2,490 2,285 288,662 13,038 887,000
440425 442039 442040 442041 442046 442057 442059 442060 442061 442065 442068 442069 442070 442071 442072 442073 442076 442080 442080 442080 442080 442080 442081 442080 442090 442091 442091 442093 442104 442105 442109 442104 442109 442114 442116	2 2 2 2 2 2 2 2 2 2 2 2 2 2 2 2 2 2 2	CAMERON TELEPHONE COMPANY - TEXAS BIG BEND TELEPHONE COMPANY INC. BRAZORIA TEL. CO. BRAZOS TELEPHONE COOPERATIVE INC. CAP ROCK TELEPHONE COMPANY INC. CENTRAL TEXAS TELEPHONE CO-OP. INC. COLEMAN COUNTY TELEPHONE CO-OP. INC. COLEMAN COUNTY TELEPHONE CO-OP. INC. COLORADO VALLEY TELEPHONE CO-OP. INC. COMMUNITY TELEPHONE CO-OP. INC. COMMUNITY TELEPHONE COMPANY, INC. CUMBY TELEPHONE COOPERATIVE INC. DELL TELEPHONE CO-OP. INC TX EASTEX TELEPHONE COOPERATIVE INC. ELECTRA TELEPHONE COOPERATIVE INC. FIVE AREA TELEPHONE CO-OP. INC. FORT BEND TELEPHONE CO-OP. INC. FORT BEND TELEPHONE COMPANY BORDER TO BORDER COMMUNICATIONS GANADO TELEPHONE COMPANY INC. GTE SOUTHWEST INC TEXAS GUADALUPE VALLEY TEL CO-OP. INC. UNITED TELEPHONE CO. OF TEXAS INC. HILL COUNTRY TELEPHONE CO-OP. INC. ALENCO COMMUNICATIONS, INC. ETS TELEPHONE COMPANY, INC. INDUSTRY TELEPHONE COMPANY KERRVILLE TELEPHONE COMPANY KERRVILLE TELEPHONE COMPANY KERRVILLE TELEPHONE COMPANY CENTURY TELEPHONE COMPANY CENTURY TELEPHONE COMPANY CENTURY TELEPHONE EXCHANGE INC. LAKE LIVINGSTON TEL. CO. LIPAN TELEPHONE COMPANY LUFKIN-CONROE TELEPHONE EXCHANGE, INC. MID-PLAINS RURAL TEL. CO-OP. INC. CENTRAL TELEPHONE COMPANY OF TEXAS MUENSTER TELEPHONE CORP. OF TEXAS	2,482 12,550 12,425 3,317 5,917 6,845 1,634 7,628 14,602 2,703 2,719 1,908 63,170 2,572 19,454 5,638 89,698 52 1,278 2,831,278 71,991 211,534 22,354 1,976 0 3,232 55,272 20,918 1,773 2,400 2,296 197,985 8,615 547,727 7,275	2,654 11,805 12,675 11,163 9,238 8,848 2,380 9,257 18,093 3,456 2,869 2,167 73,621 3,126 22,446 16,979 88,134 201 2,555 3,016,034 79,920 234,935 224,484 2,890 40 3,342 65,105 22,350 2,375 2,362 2,805 227,457 9,481 597,022 8,724	2,881 10,600 23,129 10,503 11,587 10,661 2,953 12,481 20,175 2,900 3,258 2,278 51,775 3,329 24,143 18,986 85,280 147 3,830 3,379,450 87,945 259,486 33,117 402 4,201 62,600 26,960 2,158 2,531 2,897 253,756 11,033 652,563 9,540	2,770 11,461 13,968 8,851 12,561 9,848 3,642 14,824 20,322 3,026 3,123 2,414 60,161 3,744 26,818 17,142 92,394 134 5,982 3,563,853 96,183 229,698 32,988 3,730 1,322 4,774 63,909 32,676 2,514 2,490 2,285 288,662 13,038 887,000 7,806
440425 442039 442040 442041 442046 442057 442059 442061 442065 442066 442068 442069 442070 442071 442072 442073 442073 442076 442080 442083 442084 442080 442090 442091 442091 442105 442105 442105 442104 442116 442116	2 2 2 2 2 2 2 2 2 2 2 2 2 2 2 2 2 2 2	CAMERON TELEPHONE COMPANY - TEXAS BIG BEND TELEPHONE COMPANY INC. BRAZORIA TEL. CO. BRAZOS TELEPHONE COOPERATIVE INC. CAP ROCK TELEPHONE COMPANY INC. CENTRAL TEXAS TELEPHONE CO-OP. INC. COLEMAN COUNTY TELEPHONE CO-OP. INC. COLEMAN COUNTY TELEPHONE CO-OP. INC. COLORADO VALLEY TELEPHONE CO-OP. INC. COMMINITY TELEPHONE COMPANY INC. COMMUNITY TELEPHONE COMPANY, INC. CUMBY TELEPHONE COOPERATIVE INC. DELL TELEPHONE CO-OP. INC TX EASTEX TELEPHONE COOPERATIVE INC. ELECTRA TELEPHONE COOPERATIVE INC. FIVE AREA TELEPHONE CO-OP. INC. FORT BEND TELEPHONE CO-OP. INC. FORT BEND TELEPHONE COMPANY BORDER TO BORDER COMMUNICATIONS GANADO TELEPHONE COMPANY INC. GTE SOUTHWEST INC TEXAS GUADALUPE VALLEY TEL CO-OP. INC. UNITED TELEPHONE CO. OF TEXAS INC. HILL COUNTRY TELEPHONE CO-OP. INC. ALENCO COMMUNICATIONS, INC. ETS TELEPHONE COMPANY, INC. INDUSTRY TELEPHONE COMPANY KERRVILLE TELEPHONE COMPANY KERRVILLE TELEPHONE COMPANY KERRVILLE TELEPHONE COMPANY CENTURY TELEPHONE COMPANY CENTURY TELEPHONE COMPANY CENTURY TELEPHONE COMPANY UFKIN-CONROE TELEPHONE EXCHANGE, INC. LAWARD TELEPHONE COMPANY LUFKIN-CONROE TELEPHONE EXCHANGE, INC. MID-PLAINS RURAL TEL. CO-OP. INC. CENTRAL TELEPHONE COMPANY OF TEXAS CENTURY TELEPHONE CORP. OF TEXAS CENTURY TELEPHONE CORP. OF TEXAS CENTURY TELEPHONE CORP. OF TEXAS	2,482 12,550 12,425 3,317 5,917 6,845 1,634 7,628 14,602 2,703 2,719 1,908 63,170 2,572 19,454 5,638 89,698 52 1,278 2,831,278 71,991 211,534 22,354 1,976 0 3,232 55,272 20,918 1,773 2,400 2,296 197,985 8,615 547,727 7,275 14,317	2,654 11,805 12,675 11,163 9,238 8,848 2,380 9,257 18,093 3,456 2,869 2,167 73,621 3,126 22,446 16,979 88,134 201 2,555 3,016,034 79,920 234,935 28,484 2,890 40 3,342 65,105 22,350 22,375 2,362 2,805 227,457 9,481 597,022 8,724 10,483	2,881 10,600 23,129 10,503 11,587 10,661 2,953 12,481 20,175 2,900 3,258 2,278 51,775 3,329 24,143 18,986 85,280 147 3,830 3,379,450 87,945 259,486 33,117 3,417 402 4,201 62,600 26,960 2,158 2,531 2,897 253,756 11,033 652,563 9,540 10,379	2,770 11,461 13,968 8,851 12,561 9,848 3,642 14,824 20,322 3,026 3,123 2,414 60,161 3,744 26,818 17,142 92,394 134 5,982 3,563,853 96,183 229,698 32,988 32,988 32,988 32,988 31,330 1,322 4,774 63,909 32,676 2,514 2,490 2,285 288,662 13,038 887,000 7,806 11,832
440425 442039 442040 442041 442046 442057 442059 442060 442061 442068 442068 442069 442070 442071 442072 442073 442073 442086 442080 442084 442086 442090 442091 442093 442097 442101 442105 442109 442112 442114 442116 442116 442117 442130	2 2 2 2 2 2 2 2 2 2 2 2 2 2 2 2 2 2 2	CAMERON TELEPHONE COMPANY - TEXAS BIG BEND TELEPHONE COMPANY INC. BRAZORIA TEL. CO. BRAZOS TELEPHONE COOPERATIVE INC. CAP ROCK TELEPHONE COMPANY INC. CENTRAL TEXAS TELEPHONE CO-OP. INC. COLEMAN COUNTY TELEPHONE CO-OP. INC. COLEMAN COUNTY TELEPHONE CO-OP. INC. COLORADO VALLEY TELEPHONE CO-OP. INC. COMMUNITY TELEPHONE COMPANY INC. COMMUNITY TELEPHONE COMPANY, INC. CUMBY TELEPHONE COOPERATIVE INC. DELL TELEPHONE COOPERATIVE INC. DELL TELEPHONE COOPERATIVE INC. ELECTRA TELEPHONE COOPERATIVE INC. FIVE AREA TELEPHONE COMPANY, INC. FIVE AREA TELEPHONE COMPANY INC. FORT BEND TELEPHONE COMPANY BORDER TO BORDER COMMUNICATIONS GANADO TELEPHONE COMPANY INC. GTE SOUTHWEST INC TEXAS GUADALUPE VALLEY TEL CO-OP. INC. UNITED TELEPHONE CO. OF TEXAS INC. HILL COUNTRY TELEPHONE CO-OP. INC. ALENCO COMMUNICATIONS, INC. ETS TELEPHONE COMPANY, INC. INDUSTRY TELEPHONE CO-OPANY CENTURY TELEPHONE COMPANY CENTURY TELEPHONE EXCHANGE INC. LAWARD TELEPHONE EXCHANGE, INC. LIPAN TELEPHONE COMPANY LUFKIN-CONROE TELEPHONE EXCHANGE, INC. MID-PLAINS RURAL TEL. CO-OP. INC. CENTRAL TELEPHONE COMPANY OF TEXAS MUENSTER TELEPHONE COPP. OF TEXAS CENTURY TELEPHONE COPP. OF TEXAS	2,482 12,550 12,425 3,317 5,917 6,845 1,634 7,628 14,602 2,703 2,719 1,908 63,170 2,572 19,454 5,638 89,698 52 1,278 2,831,278 71,991 211,534 22,354 1,976 0 3,232 55,272 20,918 1,773 2,400 2,296 197,985 8,615 547,727 7,275 14,317 20,367	2,654 11,805 12,675 11,163 9,238 8,848 2,380 9,257 18,093 3,456 2,869 2,167 73,621 3,126 22,446 16,979 88,134 201 2,555 3,016,034 79,920 234,935 28,484 2,890 40 3,342 65,105 22,350 2,375 2,362 2,805 227,457 9,481 597,022 8,724 10,483 25,495	2,881 10,600 23,129 10,503 11,587 10,661 2,953 12,481 20,175 2,900 3,258 2,278 51,775 3,329 24,143 18,986 85,280 147 3,830 3,379,450 87,945 259,486 33,117 3,417 402 4,201 62,600 26,960 2,158 2,531 2,897 253,756 11,033 652,563 9,540 10,379 25,434	2,770 11,461 13,968 8,851 12,561 9,848 3,642 14,824 20,322 3,026 3,123 2,414 60,161 3,744 26,818 17,142 92,394 134 5,982 3,563,853 96,183 229,698 32,988 3,730 1,322 4,774 63,909 32,676 2,514 2,490 2,285 288,662 13,038 887,000 7,806 11,832 29,131
440425 442039 442040 442041 442046 442057 442059 442061 442065 442066 442068 442069 442070 442071 442072 442073 442073 442076 442080 442083 442084 442080 442090 442091 442091 442105 442105 442105 442104 442116 442116	2 2 2 2 2 2 2 2 2 2 2 2 2 2 2 2 2 2 2	CAMERON TELEPHONE COMPANY - TEXAS BIG BEND TELEPHONE COMPANY INC. BRAZORIA TEL. CO. BRAZOS TELEPHONE COOPERATIVE INC. CAP ROCK TELEPHONE COMPANY INC. CENTRAL TEXAS TELEPHONE CO-OP. INC. COLEMAN COUNTY TELEPHONE CO-OP. INC. COLEMAN COUNTY TELEPHONE CO-OP. INC. COLORADO VALLEY TELEPHONE CO-OP. INC. COMMINITY TELEPHONE COMPANY INC. COMMUNITY TELEPHONE COMPANY, INC. CUMBY TELEPHONE COOPERATIVE INC. DELL TELEPHONE CO-OP. INC TX EASTEX TELEPHONE COOPERATIVE INC. ELECTRA TELEPHONE COOPERATIVE INC. FIVE AREA TELEPHONE CO-OP. INC. FORT BEND TELEPHONE CO-OP. INC. FORT BEND TELEPHONE COMPANY BORDER TO BORDER COMMUNICATIONS GANADO TELEPHONE COMPANY INC. GTE SOUTHWEST INC TEXAS GUADALUPE VALLEY TEL CO-OP. INC. UNITED TELEPHONE CO. OF TEXAS INC. HILL COUNTRY TELEPHONE CO-OP. INC. ALENCO COMMUNICATIONS, INC. ETS TELEPHONE COMPANY, INC. INDUSTRY TELEPHONE COMPANY KERRVILLE TELEPHONE COMPANY KERRVILLE TELEPHONE COMPANY KERRVILLE TELEPHONE COMPANY CENTURY TELEPHONE COMPANY CENTURY TELEPHONE COMPANY CENTURY TELEPHONE COMPANY UFKIN-CONROE TELEPHONE EXCHANGE, INC. LAWARD TELEPHONE COMPANY LUFKIN-CONROE TELEPHONE EXCHANGE, INC. MID-PLAINS RURAL TEL. CO-OP. INC. CENTRAL TELEPHONE COMPANY OF TEXAS CENTURY TELEPHONE CORP. OF TEXAS CENTURY TELEPHONE CORP. OF TEXAS CENTURY TELEPHONE CORP. OF TEXAS	2,482 12,550 12,425 3,317 5,917 6,845 1,634 7,628 14,602 2,703 2,719 1,908 63,170 2,572 19,454 5,638 89,698 52 1,278 2,831,278 71,991 211,534 22,354 1,976 0 3,232 55,272 20,918 1,773 2,400 2,296 197,985 8,615 547,727 7,275 14,317	2,654 11,805 12,675 11,163 9,238 8,848 2,380 9,257 18,093 3,456 2,869 2,167 73,621 3,126 22,446 16,979 88,134 201 2,555 3,016,034 79,920 234,935 28,484 2,890 40 3,342 65,105 22,350 22,375 2,362 2,805 227,457 9,481 597,022 8,724 10,483	2,881 10,600 23,129 10,503 11,587 10,661 2,953 12,481 20,175 2,900 3,258 2,278 51,775 3,329 24,143 18,986 85,280 147 3,830 3,379,450 87,945 259,486 33,117 3,417 402 4,201 62,600 26,960 2,158 2,531 2,897 253,756 11,033 652,563 9,540 10,379	2,770 11,461 13,968 8,851 12,561 9,848 3,642 14,824 20,322 3,026 3,123 2,414 60,161 3,744 26,818 17,142 92,394 134 5,982 3,563,853 96,183 229,698 32,988 32,988 32,988 32,988 31,330 1,322 4,774 63,909 32,676 2,514 2,490 2,285 288,662 13,038 887,000 7,806 11,832

		BY STUDY AREA (IN THOUSANDS)				
SACODE	TYPE	NAME	1995	1996	1997	1998
442134	2	RIVIERA TELEPHONE COMPANY INC.	2,596	2,749	3,344	4,100
442135	2	SOUTHWEST TEXAS TELEPHONE COMPANY	4,985	7,937	8,076	8,975
442140	2	CENTURY TELEPHONE OF SAN MARCOS, INC.	69,275	70,556	85,595	95,001
442141	2	SANTA ROSA TEL. COOP.,INC.	3,005	4,300	4,904	4,475
442143	2	SOUTH PLAINS TEL. COOP.,INC.	8,574	10,191	9,442	10,786
442147	2	SUGAR LAND TEL. CO.	169,803	181,356	204,798	243,692
442150	2	TATUM TEL. CO.	1,555	2,002	2,312	1,991
442151	2	TAYLOR TEL. CO-OP.,INC.	14,965	10,969	11,292	12,739
442153	2	TEXAS-ALLTEL, INC.	45,845	51,852	60,738	58,922
442154	1	CONTEL OF TEXAS, INC.	283,908	324,467	355,342	386,463
442159	2	VALLEY TELEPHONE CO-OP. INC TX				7,149
			6,628	6,789	1,765	,
442166	2	WEST TEXAS RURAL TEL. CO-OP. INC.	4,344	5,651	5,806	6,201
442168	2	WES-TEX TELEPHONE CO-OP.	8,016	8,687	8,607	5,466
442170	2	XIT RURAL TELEPHONE CO-OP. INC.	3,955	4,187	6,374	7,519
442262	2	E.N.M.R. TEL. COOP.,INCTX	2,165	2,464	2,854	2,718
445216	1	SOUTHWESTERN BELL-TEXAS	19,809,320	21,965,009	24,560,066	25,580,427
TOTAL		UTAH	3,409,571	3,799,596	4,188,123	4,401,281
502277	2	CENTRAL UTAH TEL. INC.	2,757	3,365	4,189	5,589
502278	2	EMERY COUNTY FARMERS UNION TEL ASSN	12,303	14,642	17,354	19,354
502284	2	BEEHIVE TELEPHONE CO., INC., UT	26,588	31,954	24,674	31,565
502286	2	SOUTH CENTRAL UTAH TEL. ASSN. INC.	24,471	37,838	57,179	57,178
502287	2	UINTAH BASIN TEL. ASSN. INC.	10,516	11,723	13,457	14,688
502288	2	ALL WEST COMMUNICATIONS-UT	6,970	8,496	9,036	10,795
503032	2	BEAR LAKE COMMUNICATIONS	1,285	1,217	1,803	2,015
504429	2	CITIZENS TELECOMMUNICATIONS COMPANY OF UTAH	49,155	64,174	81,998	60,430
504449	2	NAVAJO COMMUNICATIONS CO INC-UT	2,302	2,247	2,247	2,342
505107	1	MOUNTAIN BELL-UTAH	3,273,224	3,623,939	3,976,187	4,197,325
303107	1	MOONTAIN BELL-UTAIT	3,213,224	3,023,939	3,970,107	4,177,323
TOTAL		VERMONT	1,402,028	1,514,130	1,591,004	1,771,931
	2					
140058	2	LUDLOW TEL. CO.	14,861	20,741	21,586	23,678
140061	2	NORTHFIELD TEL. CO.	15,933	16,386	15,740	16,115
140062	2	PERKINSVILLE TEL. CO.	4,045	4,086	3,695	4,004
140068	2	TOPSHAM TEL. CO., INC.	6,146	5,089	5,710	7,683
140069	2	WAITSFIELD/FAYSTON TEL. CO.	76,741	82,696	84,131	88,722
143331	2	NORTHLAND TELEPHONE COMPANY OF VERMONT	11,679	19,900	19,351	21,007
145115	1	NEW ENGLAND TELVT	1,219,178	1,274,165	1,347,908	1,521,142
147332	2	VERMONT TELEPHONE COMPANY, INC.	53,445	91,068	92,883	89,580
		,	· ·	· · · · · · · · · · · · · · · · · · ·	,	
TOTAL		VIRGIN ISLANDS	269,030	299,447	321,849	335,446
643300	2	VIRGIN ISLANDS TELEPHONE CORPORATION	269,030	299,447	321,849	335,446
0.0000	_		20,,000	=>>,	521,0.5	555,
TOTAL		VIRGINIA	13,604,945	15,065,473	15,979,553	17,686,445
190217	2	AMELIA TEL. CORP.	8,837	10,334	10,294	10,595
190217	1	CONTEL OF VA, INC. DBA GTE VA	1.403.339	1.790.107	2,036,999	2.241.264
			, ,	, ,		, , .
190249	2	ROANOKE & BOTETOURT TEL. CO.	21,377	33,084	36,038	37,588
190254	2	CENTRAL TEL. CO. OF VA	768,218	731,820	802,075	1,341,387
190479	1	GTE SOUTH INC VIRGINIA	73,939	93,725	95,489	103,382
190567	1	UNITED INTER-MOUNTAIN TEL. COVA	245,031	269,440	296,761	442,187
193029	2	NEW CASTLE TEL. CO.	3,204	3,350	3,586	3,734
195040	1	C & P TEL. CO. OF VA	11,081,000	12,133,612	12,698,311	13,506,309
TOTAL		WASHINGTON	9,834,328	10,624,060	11,524,070	12,243,460
522400	2	UNITED TELEPHONE CO OF THE NW - WA	182,046	205,412	217,950	307,447
522404	2	ASOTIN TELEPHONE COMPANY - WA	3,400	3,789	3,963	3,575
522408	2	CENTURYTEL OF WASHINGTON, INC.	353,568	433,751	435,502	465,438
522410	2	CENTURYTEL OF COWICHE, INC.	3,209	3,677	4,295	4,853
522412	2	ELLENSBURG TELEPHONE COMPANY	51,301	58,508	63,042	66,568
522416	1	GTE NORTHWEST INC WASHINGTON	1,356,287	1,484,679	1,715,443	1,812,168
522417	2	HAT ISLAND TELEPHONE COMPANY	0	0	0	1,812,108
522417	2	PEND OREILLE TELEPHONE COMPANY	0	0	4,651	7,242
522418	2	HOOD CANAL TELEPHONE COMPANY	2,421	2,541	3,073	3,165
						,
522423	2	INLAND TELEPHONE COMPANY - WA	5,675	6,623	7,871	8,492
522426	2	KALAMA TELEPHONE COMPANY	10,279	12,040	12,471	11,384
522427	2	LEWIS RIVER TELEPHONE COMPANY INC.	14,705	16,941	18,564	19,219
522431	2	MASHELL TELECOM INC.	1,471	1,516	1,789	1,764
522437	2	PIONEER TELEPHONE COMPANY	2,482	2,611	2,932	2,763
522442	2	ST. JOHN TELEPHONE CO.	1,519	1,750	1,568	1,546
522446	2	TENINO TEL. CO.	8,051	11,860	10,230	12,686
522447	2	TOLEDO TELEPHONE COMPANY INC.	8,736	6,285	6,553	5,634
522449	1	CONTEL NORTHWEST INC. DBA GTE SYSTEMS NW-WA	148,120	162,479	186,035	199,370
		WESTERN WAHKIAKUM COUNTY TEL COMPANY	3,564	3,937	4,222	3,992
522451	2			- /		,
	2	WHIDBEY TEL. CO.		40.571	40.858	44.361
522452	2	WHIDBEY TEL. CO. YCOM NETWORKS, INC.	39,571	40,571 27,190	40,858 30,009	44,361 31,494
522452 522453		YCOM NETWORKS, INC.	39,571 24,970	27,190	30,009	31,494
522452	2 2		39,571			
522452 522453	2 2	YCOM NETWORKS, INC.	39,571 24,970	27,190	30,009	31,494

		BY STUDY AREA (IN THOUSANDS)				
SACODE	TYPE	NAME	1995	1996	1997	1998
200259	2	HARDY TEL. CO.	8,529	10,049	10,638	12,260
200267	2	ARMSTRONG TEL. CO.	10,778	11,724	12,020	13,033
200271	2	CITIZENS MOUNTAIN STATE TEL. CO.	58,682	98,465	110,801	64,696
204338	2	CITIZENS UTILITIES CO. DBA CITIZENS OF W VA	65,732	91,406	220,457	110,134
204339	2	CITIZENS UTILITIES CO. DBA CITIZENS OF W VA	228,073	249,571	193,579	242,599
205050	1	C & P TEL. CO. OF W VA	2,413,000	2,626,207	2,559,425	2,651,187
TOTAL		WISCONSIN	6,465,319	6,970,428	7,399,001	7,726,191
330841	2	CENCOM OF WISCONSIN INC DBA PTI COMMUNICATION	48,597	53,759	53,790	59,404
330844	2	BADGER TELECOM, INC.	0	0	0	13,738
330855	2	BRUCE TEL. CO., INC.	3,414	3,032	3,439	4,061
330857	2	CASCO TEL. CO.	1,258	1,397	1,731	1,970
330859	2	CENTRAL STATE TEL. CO.	15,790	17,257	17,002	17,841
330860	2	CHEQUAMEGON TEL. COOP., INC.	20,001	21,776	22,589	24,742
330870	2	CRANDON TEL. CO.	4,493	4,863	4,731	4,731
330877	2	CENTURY TEL. OF FAIRWATER-BRANDON-ALTO, INC.	1,696	1,943	2,777	2,558
330884	2	CENTURY TELEPHONE OF FORESTVILLE, INC.	2,959	3,286	2,957	3,228
330886	1	GTE NORTH INC WISCONSIN	673,518	740,003	748,278	756,720
330891	2	HEADWATERS TEL. CO.	6,660	8,082	9,406	9,406
330895	2	CENTURY TEL. OF WISCONSIN, INC.	167,935	169,552	176,794	186,360
330898	2	CENTURY TEL. OF LARSEN-READFIELD, INC.	3,316	3,654	4,741	5,027
330908	2	MARQUETTE-ADAMS TEL. COOP. INC.	6,508	6,303	7,461	7,197
330909 330910	2 2	MIDWAY TEL. CO. MILLTOWN MUTUAL TEL. CO.	15,279	16,146	16,538	16,814 5,989
330910	2	FRONTIER COMM. OF MONDOVI, INC.	5,288 4,916	5,259 5,597	5,342 6,007	5,989 6,179
330912		WISCONSIN (CONT.)	4,910	3,371	0,007	0,179
330913	2	CENTURY TEL. OF MONROE COUNTY, INC.	24,800	28,452	29,689	31,862
330916	2	MOUNT HOREB TEL. CO.	11,398	11,668	12,179	13,795
330917	2	MOUNT VERNON TEL. CO.	18,837	24,006	23,674	27,894
330920	2	NIAGARA TEL. CO.	14,318	14,429	15,076	20,439
330922	2	CENTURYTEL OF THE MIDWEST-WI/NORTHWEST	155,896	172,641	181,993	202,430
330924	2	CENTURYTEL OF THE MIDWEST-KENDALL, INC.	0	0	0	0
330931	2	CENTURY TEL. OF SOUTHERN WISCONSIN, INC.	11,653	12,311	17,534	16,358
330934	2	CENTURYTEL OF THE MIDWEST-WI/PLATTEVILLE	22,268	23,420	24,389	24,193
330936	2	INDIANHEAD TEL. CO.	4,399	4,389	4,447	4,996
330937 330940	2 2	PRICE COUNTY TEL. CO. RHINELANDER TEL. CO.	11,875 27,360	12,408	12,408	9,868 34,967
330940	$\frac{2}{2}$	RIB LAKE TEL. CO.	2,050	31,757 2,155	34,967 2,350	2,350
330950	2	CENTURY TEL. OF NORTHWEST WISCONSIN, INC.	45,847	52,822	56,514	61,385
330952	2	SOUTHEAST TEL. CO. OF WIS., INC.	17,613	21,798	24,947	28,074
330956	2	CENTURY TEL. OF NORTHERN WISCONSIN, INC.	26,442	28,361	27,728	32,190
330958	2	TENNEY TEL. CO.	2,239	2,837	2,734	3,058
330959	2	CENTURYTEL OF MIDWEST-WI/THORP	3,381	3,870	4,025	4,963
330963	2	UTELCO, INC	29,555	34,595	37,009	41,510
330964	2	FRONTIER COMM. OF WISCONSIN, INC.	38,153	42,982	45,288	47,463
330973	2	WITTENBERG TEL. CO.	4,290	3,687	4,404	3,935
330974	2	WOOD COUNTY TEL. CO.	58,353	60,698	62,476	64,783
335220	1	WISCONSIN BELL	4,952,961	5,319,233	5,691,588	5,923,715
TOTAL		WYOMING	1,214,269	1,286,812	1,419,682	1,589,998
511595	2	UNITED TELEPHONE CO. OF THE WEST-WY	26,741	28,960	30,517	33,237
512251	2	RANGE TEL. COOPERATIVE INCWY	70,509	75,325	76,659	75,621
512289	2	CHUGWATER TELEPHONE COMPANY	962	998	1,043	1,006
512290	2	ALL WEST COMMUNICATIONS-WY	1,740	2,048	2,008	2,008
512291	2	DUBOIS TELEPHONE EXCHANGE INC.	9,150	8,992	9,431	10,183
512295	2	SILVER STAR TEL. CO WY	8,380	9,402	10,317	10,946
512296	2	TRI-COUNTY TEL. ASSN. INCWY	20,164	21,776	26,765	28,098
512297	2	UNION TELEPHONE CO.	29,209	30,955	30,501	36,285
512299	2	CENTURYTEL OF WYOMING, INC.	17,307	18,962	18,329	18,563
515108	1	MOUNTAIN BELL-WYOMING	1,030,106	1,089,394	1,214,111	1,374,052
		TOTAL TIER 1 COST COMPANIES	420,337,878	453,316,678	487,775,011	511,036,929
		TOTAL TIER 2 COST COMPANIES	24,854,519	27,342,560	30,362,367	33,471,550
		TOTAL COST COMPANIES	445,192,397	480,659,238	518,137,378	544,508,479
		TOTAL AVERAGE SCHEDULE COMPANIES	8,677,059	8,973,627	9,667,205	10,492,858
		TOTAL INDUSTRY	453,869,456	489,632,865	527,804,583	555,001,337

1995 SACODE TYPE NAME 1996 1997 1998 63,228,888 50,939,121 55,935,857 71,330,453 TOTAL CONTEL OF THE SOUTH, INC. - AL 1,662,553 2,339,756 250281 1,783,846 2,104,968 BLOUNTSVILLE TEL. CO., INC. 250282 41,911 43,157 79.273 56.153 2 2 BUTLER TEL. CO., INC. FARMERS TEL COOP INC - ALABAMA 250284 129,103 109,807 123,305 125,683 250290 0 0 0 543,240 GTE SOUTH INC. - ALABAMA GOSHEN TEL. CO. GROVE HILL TEL. CORP. 2,877,341 2,623,392 3,171,295 250293 3,568,682 250296 15,279 51,909 14,093 15,754 13.331 250297 41.029 48 058 53 931 GULF TEL. CO.-AL HAYNEVILLE TEL. CO., INC. 250298 569,507 620,805 686,045 722,769 250299 2 2 2 61,354 63,847 67,243 HOPPER TEL. CO., INC. ALLTEL ALABAMA 250300 57,680 55,696 64,529 70,860 250302 290,126 290,126 375,393 460,660 MILLRY TEL. CO., INC. MON-CRE TEL. COOP. INC. FRONTIER COMM. OF AL, INC. 121,957 250304 111,054 117,081 124,753 250305 82,017 77,151 89,214 91,107 250306 212,072 219,897 243,519 230,825 221,036 PEOPLES TEL. CO. 250314 261,745 233,543 297,933 PINE BELT TEL. CO.
RAGLAND TEL. CO.
FRONTIER COMM. OF THE SOUTH, INC. 45,292 49.010 45,672 250315 49,434 2 2 250316 22.589 24,699 22,998 29,405 177,426 179,850 181.079 250318 167,473 255181 SOUTH CENTRAL BELL-AL 44,644,405 49,081,874 55,562,904 62,321,815 TOTAL 6,353,171 6,786,313 7,728,360 8.397.245 ALASKA COMMUNICATIONS SYSTEMS, INC. D/B/A ATU ARCTIC SLOPE TEL. ASSOCIATION COOP.INC. BETTLES TELEPHONE CO. INC. 4,051,008 613000 2222222222222222222 2,982,404 3,084,893 3,597,472 613001 42,200 44,050 46,710 53,863 613002 0 477 260 932 22,284 613003 BRISTOL BAY TELEPHONE COOP. INC. 24,900 25,883 27,049 613004 BUSH-TELL INC. 10,891 11,694 13,071 14,606 COPPER VALLEY TEL. COOP. INC. 613006 62,372 69,120 71,188 70,460 CORDOVA TELEPHONE COOPERATIVE, INC. 613007 21,622 22,223 22,413 22,445 613008 FAIRBANKS MUNICIPAL UTILITIES SYSTEM 614,480 728,201 901,536 895,178 GTE ALASKA INCORPORATED 613009 216,453 216,453 249,968 249,968 GLACIER STATE TELEPHONE COMPANY INTERIOR TELEPHONE COMPANY INC. 613010 705,110 774,951 792,940 820,007 613011 60,914 66,640 71,609 73,490 JUNEAU & DOUGLAS TELEPHONE COMPANY 613012 347,434 369,841 387,669 409,893 613013 KETCHIKAN PUBLIC UTILITIES 161,082 172,905 183,054 180,301 MATANUSKA TELEPHONE ASSOC., INC. 613015 710,480 775,712 919,143 1,047,676 MUKLUK TEL. COMPANY, INC. NUSHAGAK TELEPHONE COOPERATIVE, INC. 613016 10,537 12,317 13,836 16,931 613018 26,763 30,046 31,243 31,538 OTZ TELEPHONE COOPERATIVE, INC. 613019 36,516 41,191 44,898 50,762 SITKA TELEPHONE COMPANY TELEPHONE UTILITIES OF ALASKA 613020 156,701 164,568 166,518 176,139 613022 95,235 100,496 104,129 110,184 UNITED UTILITIES INC. YUKON TELEPHONE COMPANY, INC. 613023 64,737 70,100 78,149 87,545 613025 4,015 4,559 5,316 5,800 613028 SUMMIT TEL & TEL CO OF ALASKA 943 976 1,356 1,470 50,338,279 58,545,214 TOTAL 45,868,741 64,188,053 SAN CARLOS APACHE TELECOMM. UTILITY, INC. 12,412 13,271 452169 2 2 2 2 2 2 2 ARIZONA TEL. CO. 452171 18,898 20,200 22,048 22,864 CITIZENS UTILITIES RURAL COMPANY INC. 452172 990,365 1,221,662 1,176,743 928,355 452173 PAPAGO TRIBAL UTILITY AUTHORITY 26,729 30,038 36,150 38,720 452174 SOUTHWESTERN TEL. CO. 24,393 28,037 31,353 33,840 452175 CENTURY TELEPHONE OF SOUTHWEST, INC.-AZ 16,126 16,766 16,520 17,446 VALLEY TELEPHONE COOPERATIVE INC-AZ 452176 21,611 30,824 96,423 109,642 452179 GILA RIVER TELECOMMUNICATIONS, INC. 40,081 36,381 44,226 52,187 452191 ACCIPITER COMMUNICATIONS, INC. 575 1,087 452200 FORT MOJAVE TELECOMMUNICATIONS, INC. 5,009 5,607 7,016 9,111 452226 MIDVALE TELEPHONE EXCHANGE, INC.-ARIZONA 3,086 4,742 6.072 7,420 CONTEL OF CALIFORNIA - ARIZONA
TABLE TOP TELEPHONE COMPANY, INC. 452302 89,373 89,169 100,488 116,371 453334 38,385 48,273 50,398 59,647 454426 CITIZENS UTILITIES CO. DBA CITIZENS-ARIZONA 333,190 308,097 541,167 774,582 454449 NAVAJO COMMUNICATIONS CO INC-AZ 136,720 135,978 126,881 129,736 48,590,102 455101 MOUNTAIN BELL-ARIZONA 44,190,485 56,231,824 61,625,388 TOTAL 22,790,875 24,726,747 26,723,493 29,683,750 1,365,281 ALLTEL ARKANSAS, INC. 1,466,312 1,565,918 1,646,476 401691 2 ARKANSAS TELEPHONE COMPANY 88,954 101.924 102,212 401692 105,082 CENTRAL ARKANSAS TEL. COOP INC. 401697 48,691 46,530 50,300 49,351 CLEVELAND CTY TEL. CO. 401698 43,954 46,845 55,273 57,960 401699 DECATUR TELEPHONE CO INC- ARKANSAS 15,069 21,235 21,613 22,063 SOUTH ARKANSAS TEL. CO.,INC. CENTURY TELEPHONE OF ARKANSAS, INC. 401702 58,163 243,745 58.475 58.375 60,652 401705 228.815 263,658 275,969 MADISON COUNTY TEL. CO. INC.
CENTURY TELEPHONE OF MOUNTAIN HOME, INC. 401709 50,354 53,976 59,938 60.945 291.396 321,703 401711 332,842 346,999 ARKANSAS (CONT.)
NORTHERN ARKANSAS TEL. CO.,INC. 401713 80,088 96,084 119,364 156,422 CENTURY TELEPHONE OF REDFIELD, INC. 31,850 135,706 401720 27,608 29,733 38,084 401724 SOUTHWEST ARKANSAS TEL. COOP. INC. 111,406 106,308 139,384 TRI-COUNTY TEL. CO. INC.-AR CENTURY TELEPHONE OF SOUTH ARKANSAS, INC. 92,901 102,767 108,585 115,080 401726 17,076 19,807 22,088 401727 22,041 WALNUT HILL TELEPHONE COMPANY 85,303 1,762,448 2 401729 73,612 80,206 83,631  $\frac{7}{2}$ CONTEL OF AR, INC. DBA GTE ARKANSAS 401730 1,313,079 1,548,237 1,857,708 YELCOT TEL. CO., INC. 51,343 401733 48.098 51.343 57.401

		BY STUDY AREA (IN THOUSA	ANDS)			
SACODE	TYPE	NAME	1995	1996	1997	1998
401734	2	YELL COUNTY TELEPHONE COMPANY	64,459	117,404	119,775	93,332
401790	2	CONTEL KS DBA GTE SYSTEMS OF ARKANSAS	272,112	279,763	264,372	267,485
402080	1	GTE SOUTHWEST INC ARKANSAS	1,229,675	1,382,979	1,599,885	1,794,067
403031	2	SCOTT COUNTY TELEPHONE COMPANY SOUTHWESTERN BELL-ARKANSAS	1,133 17,268,640	1,349	1,420	1,442
405211	1	SOUTHWESTERN BELL-ARKANSAS	17,208,040	18,550,335	19,907,346	22,436,053
TOTAL		CALIFORNIA	354,699,753	378,920,684	412,329,040	428,683,725
542301	2	CALAVERAS TELEPHONE COMPANY	30,075	37,658	45,823	46,751
542302	1	CONTEL OF CALIFORNIA - CALIFORNIA	5,550,861	5,540,557	5,550,045	5,570,397
542308	2	CITIZENS UTILITIES CO. OF CALIF.	1,411,405	1,345,669	1,704,026	2,451,631
542311	2	CAL-ORE TELEPHONE CO.	26,936	29,570	32,421	33,971
542313	2	DUCOR TELEPHONE COMPANY	11,840	12,420	13,187	14,663
542315	2	EVANS TELEPHONE COMPANY	172,632	168,473	176,401	186,821
542318	2	FORESTHILL TELEPHONE COMPANY	32,650	36,821	37,013	39,420
542319	1	GENERAL TEL CO OF CALIFORNIA	60,443,153	62,493,543	67,538,957	73,171,799
542321 542322	2 2	HAPPY VALLEY TELEPHONE COMPANY HORNITOS TELEPHONE COMPANY	48,024 5,444	51,685 5,542	60,612 6,936	61,098 7,495
542323	$\frac{2}{2}$	WINTERHAVEN TELEPHONE COMPANY	14,768	15,681	17,513	18,895
542324	2	KERMAN TELEPHONE COMPANY	23,133	103,796	111,156	118,880
542332	2 2	THE PONDEROSA TELEPHONE COMPANY	97,732	104,276	108,169	116,430
542334	2	ROSEVILLE TELEPHONE COMPANY	1,798,774	2,033,998	2,512,484	2,867,013
542338	2	SIERRA TELEPHONE COMPANY, INC.	230,489	253,873	281,277	291,005
542339	2	THE SISKIYOU TELEPHONE CO.	54,943	59,969	63,987	64,407
542343	2	THE VOLCANO TELEPHONE COMPANY	90,796	90,173	92,413	98,199
542344	1	WEST COAST TEL. CO. OF CALIFORNIA	172,025	196,142	199,881	204,298
542346 543402	2 2	PINNACLES TELEPHONE COMPANY CITIZENS TELECOMMUNICATIONS OF GOLDEN STATE	2,550 176,319	2,481 182,579	2,863 187,957	2,812 296,008
544342	$\frac{2}{2}$	CITIZENS TELECOMMUNICATIONS OF GOLDEN STATE CITIZENS TELECOMMUNICATIONS CO. OF TUOLUMNE	67,894	67,894	71,155	95,383
545170	1	PACIFIC BELL	284,237,311	306,087,885	333,514,763	342,926,350
TOTAL		COLORADO	46,000,899	49,781,752	57,310,409	64,673,371
461835 462181	2 2	SUNFLOWER TELEPHONE CO.,INC CO BIJOU TEL COOPERATIVE ASSOC. INC	4,999 15,713	5,339 15,955	5,475 18,021	5,511 18,021
462182	$\frac{2}{2}$	BLANCA TELEPHONE CO.	7,778	9,924	11,015	12,066
462184	$\frac{2}{2}$	DELTA COUNTY TELE-COMM INC.	117,515	122,510	131,179	140,269
462185	$\bar{2}$	CENTURYTEL OF EAGLE, INC.	776,851	968,372	1,033,755	1,069,589
462186	2	EASTERN SLOPE RURAL TEL ASSN INC	60,973	61,916	67,138	71,739
462187	2	EL PASO COUNTY MUTUAL TEL CO	48,126	56,237	69,472	85,331
462188	2	FARMERS TEL CO, INC COLORADO	5,024	5,756	6,325	7,252
462190 462192	2 2	HAXTUN TELEPHONE COMPANY	20,659 12,962	24,982 13,745	25,972 17,149	23,856 18,503
462192	$\overset{2}{2}$	BIG SANDY TELECOM INC. NUCLA-NATURITA TEL. CO.	18,685	21,486	22,664	24,614
462194	2	NUNN TEL. COMPANY	5,142	5,890	6,519	7,304
462195	2	SOUTH PARK TELEPHONE COMPANY	0	99	0	364
462196	2	PEETZ COOP. TEL. CO.	3,090	3,178	3,820	3,553
462199	2	PLAINS COOPERATIVE TEL. ASSOC. INC.	20,988	23,658	26,312	30,717
462201	2	RICO TEL. CO.	1,417	1,489	1,571	1,759
462202	2	ROGGEN TELEPHONE COOPERATIVE CO.	3,562	3,439	3,680	4,429
462203 462204	2	THE RYE TELEPHONE CO. INC. COLUMBINE ACQ CORP DBA COLUMBINE TELECOM CO	25,666 12,007	31,628 16,500	30,637 17,709	36,024 20,348
462207	2 2	STRASBURG TEL. CO.	14,113	14,063	15,054	16,976
462208	2	CENTURY TELEPHONE OF COLORADO, INC.	81,085	89,290	103,235	112,840
462209	$\frac{1}{2}$	WIGGINS TEL. ASSOC.	21,571	19,563	23,616	28,766
465102	1	MOUNTAIN BELL-COLORADO	44,722,974	48,266,730	55,670,091	62,933,538
TOTAL		CONNECTICUT	20 177 665	42,519,934	16 501 255	19 160 262
135200	1	SOUTHERN NEW ENGLAND TEL.	39,177,665 39,177,665	42,519,934	46,584,255 46,584,255	48,460,363 48,460,363
133200	1	SOUTHERN NEW ENGLAND TEL.	39,177,003	42,319,934	40,364,233	40,400,303
TOTAL		DELAWARE	9,338,000	10,132,881	11,180,039	11,743,505
565010	1	DIAMOND STATE TEL. CO.	9,338,000	10,132,881	11,180,039	11,743,505
TOTAL		DISTRICT OF COLUMBIA	14 007 000	15 460 640	15 070 245	15 (54 202
TOTAL 575020	1	DISTRICT OF COLUMBIA C & P TELEPHONE COMPANY OF WA D.C.	14,907,000 14,907,000	15,469,640 15,469,640	15,869,345 15,869,345	15,654,282 15,654,282
373020	1	C&P TELEPHONE COMPANT OF WAD.C.	14,907,000	13,469,640	13,809,343	13,034,282
TOTAL		FLORIDA	165,965,223	178,240,935	219,820,861	263,241,229
210291	2	FLORALA TELEPHONE COMPANY- FLORIDA	36,329	73,236	78,421	86,520
210318	2	FRONTIER COMM. OF THE SOUTH-FL	85,443	89,984	114,009	124,357
210328	1	GTE FLORIDA INCORPORATED	33,607,826	36,740,627	41,290,991	46,154,177
210329	2	GTC, INC.(GULF)	157,979	167,400	175,441	194,866
210330 210331	2 2	VISTA-UNITED TELECOMM. SYSTEMS INDIANTOWN TEL. SYSTEM	449,984 39,781	577,216 42,004	616,527 43,348	689,162 42,742
210331	$\frac{2}{2}$	NORTHEAST FLORIDA TEL. CO., INC.	135,930	144,837	172,968	206,540
210336	2	ALLTEL FLORIDA INC.	1,097,982	1,183,783	1,262,528	1,278,109
210338	2	QUINCY TEL. COFL DIV.	317,795	350,314	360,080	115,646
210339	2	GTC, INC.(ST. JOSEPH)	407,029	444,526	469,773	516,459
210341	1	SPRINT-FLORIDA, INCORPORATED	12,242,602	12,888,617	28,159,275	39,687,053
215191	1	SOUTHERN BELL-FL	117,386,543	125,538,392	147,077,500	174,145,598
TOTAL		GEORGIA	95,611,230	108,122,799	127,541,686	147,353,663
220338	2	QUINCY TEL. COGA DIV.	17,531	18,086	19,736	20,790
220344	2	ALMA TEL. CO., INC.	115,376	123,427	152,046	156,828
220347	2	BRANTLEY TEL. CO., INC.	75,285	81,866	85,682	100,057

		BY STUDY AREA (IN THOUSA	NDS)			
SACODE	TYPE	NAME	1995	1996	1997	1998
220348	2	BULLOCH CNTY. RURAL TEL. COOP., INC.	118,722	167,231	176,477	178,247
220351	2	CAMDEN TEL & TEL CO INC - GEORGIA	356,456	395,202	425,029	452,188
220354	2	CHICKAMAUGA TEL. CORP.	120,502	120,570	123,999	122,297
220355	2	CITIZENS TEL. CO., INCGA	87,147	92,763	96,146	101,490
220356	2	COASTAL UTILITIES INC	571,550	597,615	625,072	647,088
220357	2	ALLTEL GEORGIA INC.	640,766	768,388	1,137,743	1,233,195
220358	2	DARIEN TEL. CO., INC.	78,597	86,739	92,559	91,691
220360	2	ELLIJAY TEL. CO.	164,278	186,002	206,639	237,952
220362	2	FAIRMOUNT TELEPHONE CO. INC.	18,310	18,853	53,547	52,708
220368	2	HART TEL. CO.	0	0	207,835	147,012
220369	2	COMSOUTH TELECOMMUNICATIONS, INC.	87,325	92,074	97,280	109,723
220371	2 2	INTERSTATE TEL. CO.	249,377	277,258	275,517	353,051
220376		PEMBROKE TEL. CO., INC. PINELAND TEL. COOP.	197 201	102.252	72,570	118,742
220377 220378	2 2	PLANTERS RURAL TEL. COOP INC.	187,391 0	193,252 147,082	216,017 141,140	193,457 154,337
220378	$\frac{2}{2}$	PLANT TEL. CO.	143,270	154,780	175,306	212,216
220379	2	PUBLIC SERVICE TEL. CO.	198,083	219,402	226,879	262,826
220386	2	STANDARD TEL. CO.	888,321	1,011,543	1,261,522	1,474,811
220392	$\frac{2}{2}$	WAVERLY HALL TEL. CO., INC.	19,967	22,590	26,828	28,545
220392	2	WILKES TEL & ELECTRIC CO.	198,330	207,631	215,425	229,571
223036	1	GEORGIA ALLTEL TELECOM	1,311,452	1,321,466	1,450,824	1,460,480
223037	î	ALLTEL GEORGIA COMMUNICATIONS CORP.	4,142,440	4,395,220	5,383,600	5,798,218
225192	î	SOUTHERN BELL-GA	85,820,754	97,423,760	114,596,269	133,416,142
220172	•	oo maa baaa oo	00,020,70.	>1,125,700	11.,070,207	100,110,112
TOTAL		GUAM	0	0	1,843,415	1,845,122
663800	2	GUAM TELEPHONE AUTHORITY	0	0	1,843,415	1,845,122
			10.044.04	10.000.00=		
TOTAL	2	HAWAII	10,841,966	10,999,090	12,371,440	12,976,568
623021		SANDWICH ISLES COMMUNICATIONS, INC.	10.841.066	0 10.999.090	0	637
623100 623205	1 2	GTE HAWAIIAN TEL. CO. INC. TELHAWAII, INC.	10,841,966 0	10,999,090	12,371,440 0	12,975,915 16
023203	2	TELHAWAII, INC.	U	U	U	10
TOTAL		IDAHO	9,948,876	11,041,794	12,758,125	14,234,829
472213	2	ALBION TEL. CO. INC.	15,316	24,525	79,649	90,465
472215	$\frac{2}{2}$	CAMBRIDGE TEL. CO.,INCID	9,907	13,138	27,906	34,389
472218	2	CUSTER TEL. COOPERATIVE INC.	24,239	25,582	26,230	26,801
472220	$\frac{2}{2}$	FILER MUTUAL TELEPHONE COMPANY - ID	24,229	26,537	35,835	44,092
472222	$\frac{2}{2}$	FREMONT TELCOM CO.	0	2,221	59,253	59,056
472223	2	CENTURYTEL OF THE GEM STATE - ID	13,853	15,922	16,753	16,234
472225	2	CENTURY TELEPHONE OF IDAHO	53,440	53,851	54,159	55,246
472226	2	MIDVALE TEL. EXCH. INC.	4,477	6,265	13,570	14,215
472230	2	POTLATCH TELEPHONE COMPANY INC.	12,344	13,541	23,463	24,194
472231	2	PROJECT MUTUAL TEL. COOP. ASSN.	121,543	148,180	175,735	203,057
472232	2	DIRECT COMMUNICATIONS ROCKLAND, INC.	4,997	8,523	20,306	31,248
472233	2	RURAL TELEPHONE COMPANY - ID	3,036	3,332	3,295	4,243
472234	2	TROY TELEPHONE COMPANY	9,315	10,443	10,486	10,806
472295	2	SILVER STAR TEL. CO. INCID	4,315	4,763	30,071	66,124
472416	1	GTE NORTHWEST INC IDAHO	1,256,542	1,463,863	1,792,661	2,013,305
472423	2	INLAND TELEPHONE COMPANY - ID	5,168	5,982	5,985	6,840
474427	2	CITIZENS TELECOMMUNICATIONS COMPANY OF IDAHO	168,677	164,271	177,535	237,014
475103	1	MOUNTAIN BELL-IDAHO	7,634,177	8,391,905	9,433,316	10,397,818
475162	1	PACIFIC NORTHWEST BELL-IDAHO	583,300	658,953	771,916	899,681
TOTAL		ILLINOIS	132,363,915	139,567,896	144,715,843	152,061,573
340978	2	ALHAMBRA-GRANTFORK TEL. CO.	14,696	14,959	17,296	15,254
340984	2	CASS COUNTY TEL. CO.	38,333	39,844	41,953	46,706
340985	2	CENTRAL TEL. CO. OF IL	3,221,979	2,841,552	663,787	0
341003	2	EGYPTIAN TEL. COOP. ASSN.	33,745	36,241	42,856	42,856
341004	2	EL PASO TEL. CO.	26,605	30,094	38,366	28,252
341009	2	C-R TEL. CO.	13,299	14,544	14,544	14,544
341011	2	FRONTIER COMM. OF LAKESIDE, INC.	11,099	11,632	12,901	13,560
341012	2	FLAT ROCK MUTUAL TELEPHONE COMPANY	5,943	5,995	7,676	6,575
341015	1	GTE NORTH INC ILLINOIS	8,463,150	9,145,602	9,712,122	10,528,307
341020	2	GRAFTON TEL. CO.	10,169	10,918	13,922	11,905
341023	2	GRIDLEY TEL. CO.	16,401	19,625	22,463	22,381
341025	2	SHAWNEE TEL. CO.	59,842	58,051	68,065	91,974
341026	2	HARRISONVILLE TEL. CO.	0	268,163	298,605	347,516
341032	2	HOME TEL. COST. JACOB	12,072	13,788	16,871	16,927
341036	1	CONTEL OF IL, INC. DBA GTE IL	2,248,311	2,248,069	2,251,536	2,278,332
341037	2 2	ILLINOIS CONS. TEL. CO.	1,336,657	1,434,168	1,434,168	1,434,168
341038 341043	2	FRONTIER COMM. OF ILLINOIS, INC. LA HARPE TEL. CO.	55,812 12,643	61,829	64,280	76,265
341043 341045	2	LA HARPE TEL. CO. LEAF RIVER TEL. CO.	7,096	14,206 7,625	15,334 7,732	15,308 7.832
341043	$\frac{2}{2}$	MCNABB TEL. CO.	7,096 5,491	6,027	7,732	6,249
341048	$\frac{2}{2}$	MADISON TEL. CO.	18,672	18,672	18,672	27,832
341049	2	FRONTIER COMMMIDLAND, INC.	65,694	69,352	80,660	77,016
341057	2	GALLATIN RIVER COMMUNICATIONS L.L.C.	05,094	09,332	0,000	77,010
341058	2	MONTROSE MUTUAL TEL. CO.	19,374	20,781	20,781	20,781
341060	2	MOULTRIE INDEPENDENT TEL. CO.	9,428	10,588	12,070	13,259
341061	$\frac{2}{2}$	FRONTIER COMM. OF MT. PULASKI, INC.	54,825	42,356	28,698	29,858
			,	,	,	7

		BY STUDY AREA (IN THOUSA	NDS)			
SACODE	TYPE	NAME	1995	1996	1997	1998
341065	2	ODIN TEL. EXCHANGE, INC.	15,752	16,261	17,129	17,535
341066	2	ONEIDA TEL. EXCHANGE	6,868	7,802	7,802	8,023
341067	2	FRONTIER COMM. OF ORION, INC.	25,846	29,774	30,985	32,516
341073	2	FRONTIER COMMPRAIRIE, INC.	12,260	13,859	16,617	17,690
341079	2	FRONTIER COMMSCHUYLER, INC.	42,762	49,772	52,374	52,298
341088	2	WABASH TEL. COOP., INC.	62,611	69,834	69,834	69,834
341091	2	WOODHULL COMMUNITY TEL. CO.	9,802	10.328	11,376	11,376
341093	2	YATES CITY TEL. CO.	0	7,187	7,479	7,931
343035	2	GTE SOUTH INC ILLINOIS	540,447	520,643	549,161	921
345070	1	ILLINOIS BELL TEL CO	115,886,229	122,397,756	129,040,353	136,669,791
			- , ,	,,	.,,	, ,
TOTAL		INDIANA	56,703,332	60,501,315	65,643,933	69,639,444
320742	2	BLOOMINGDALE HOME TEL. CO. INC.	8,213	8,215	8,408	8,684
320747	2	CENTRAL INDIANA TEL. CO., INC.	46,817	52,490	54,463	56,654
320753	2	CLAY CTY RURAL TEL. COOP. INC.	112,738	131,965	139,628	223,211
320759	2	DAVIESS-MARTIN CTY RURAL TEL CORP	44,187	48,538	52,962	53,049
320772	1	GTE NORTH INC INDIANA	11,279,628	11,733,794	12,393,570	13,715,310
320776	2	COMM. CORP. OF INDIANA	204,602	230,030	271,134	296,619
320779	2	CONTEL OF INDIANA, INC.	2,468,578	2,426,084	2,326,251	2,407
320788	2	MERCHANTS & FARMERS TEL. CO.	6,802	7,820	8,753	13,050
320797	2	NEW PARIS TEL., INC.	28,844	29,979	31,567	32,848
320800	2	NORTHWESTERN INDIANA TEL. CO. INC.	177,362	187,054	199,805	195,650
320801	2	CENTURY TELEPHONE OF ODON, INC.	25,161	25,923	26,786	27,038
320819	2	SOUTHEASTERN IND. RURAL TEL. COOP INC.	77,815	81,319	85,972	87,903
320828	2	FRONTIER COMM. OF THORNTOWN, INC.	37,403	39,849	40,145	37,929
320832	1	UNITED TEL. CO. OF INDIANA, INC.	2,824,070	2,877,727	3,095,571	4,077,766
323034	1	CONTEL OF SOUTH, INC. DBA GTE SYSTEMS OF IN	88,645	90,566	100,170	169,828
325080	1	INDIANA BELL TEL CO	39,272,466	42,529,963	46,808,747	50,641,498
TOTAL		IOWA	22,371,770	23,462,974	26,671,969	28,744,429
351105	2	AYRSHIRE FMRS. MUT. TEL. CO.	3,400	3,776	4,286	4,437
351106	2	ALPINE COMMUNICATIONS, L.C.	0	0	74,207	92,603
351110	2	BERNARD TEL. CO., INC.	24,832	28,173	9,527	10,878
351127	2	CENTRAL TELEPHONE COMPANY - IOWA	718,897	768,524	893,893	1,017,006
351186	1	GTE NORTH INC IOWA	1,411,863	1,475,500	1,617,005	1,881,735
351207	1	CONTEL OF IA, INC., DBA GTE IA	1,013,639	1,059,586	1,189,514	1,314,095
351229	2	LOST NATION - ELWOOD TEL. CO.	14,335	18,187	14,189	12,023
351316	2	UNITED FARMERS TEL. CO.	12,800	13,215	14,644	14,611
351327	2	WEBB-DICKENS TEL. CORP.	4,837	4,940	5,565	6,291
351341	2	FRONTIER COMMSCHUYLER, INC.	13,540	15,388	14,971	16,155
351346	2	ACE TEL. ASSNIA	55,723	61,799	61,335	65,217
331340						
351790	2	CONTEL OF KANSAS DBA CONTEL SYSTEM OF IOWA	897,118	940,514	1,122,222	1,261
	2 2					
351790	2	CONTEL OF KANSAS DBA CONTEL SYSTEM OF IOWA	897,118	940,514	1,122,222	1,261
351790 351888	2 2	CONTEL OF KANSAS DBA CONTEL SYSTEM OF IOWA GRAND RIVER MUT. TEL. CORPIA	897,118 84,294	940,514 93,315	1,122,222 133,170	1,261 149,171
351790 351888 355141	2 2	CONTEL OF KANSAS DBA CONTEL SYSTEM OF IOWA GRAND RIVER MUT. TEL. CORPIA NORTHWESTERN BELL-IA	897,118 84,294 18,116,493	940,514 93,315 18,980,056	1,122,222 133,170 21,517,440	1,261 149,171 24,158,945
351790 351888 355141 TOTAL	2 2 1	CONTEL OF KANSAS DBA CONTEL SYSTEM OF IOWA GRAND RIVER MUT. TEL. CORPIA NORTHWESTERN BELL-IA KANSAS	897,118 84,294 18,116,493 24,888,608	940,514 93,315 18,980,056 27,260,177	1,122,222 133,170 21,517,440 30,924,495	1,261 149,171 24,158,945 34,078,800
351790 351888 355141 TOTAL 411317	2 2 1	CONTEL OF KANSAS DBA CONTEL SYSTEM OF IOWA GRAND RIVER MUT. TEL. CORPIA NORTHWESTERN BELL-IA  KANSAS THE UTC OF IOWA DBA UTC OF EASTERN KANSAS	897,118 84,294 18,116,493 24,888,608 634,518	940,514 93,315 18,980,056 27,260,177 656,752	1,122,222 133,170 21,517,440 30,924,495 710,343	1,261 149,171 24,158,945 34,078,800 623,499
351790 351888 355141 TOTAL 411317 411746	2 2 1	CONTEL OF KANSAS DBA CONTEL SYSTEM OF IOWA GRAND RIVER MUT. TEL. CORPIA NORTHWESTERN BELL-IA  KANSAS THE UTC OF IOWA DBA UTC OF EASTERN KANSAS BLUE VALLEY TELEPHONE COMPANY	897,118 84,294 18,116,493 24,888,608 634,518 33,725	940,514 93,315 18,980,056 27,260,177 656,752 34,988	1,122,222 133,170 21,517,440 30,924,495 710,343 41,665	1,261 149,171 24,158,945 34,078,800 623,499 46,050
351790 351888 355141 TOTAL 411317 411746 411761	2 2 1 2 2 2 2	CONTEL OF KANSAS DBA CONTEL SYSTEM OF IOWA GRAND RIVER MUT. TEL. CORPIA NORTHWESTERN BELL-IA  KANSAS THE UTC OF IOWA DBA UTC OF EASTERN KANSAS BLUE VALLEY TELEPHONE COMPANY CUNNINGHAM TELEPHONE CO. INC.	897,118 84,294 18,116,493 24,888,608 634,518 33,725 16,577	940,514 93,315 18,980,056 27,260,177 656,752 34,988 16,278	1,122,222 133,170 21,517,440 30,924,495 710,343 41,665 17,376	1,261 149,171 24,158,945 34,078,800 623,499 46,050 17,837
351790 351888 355141 TOTAL 411317 411746 411761 411764	2 2 1 2 2 2 2 2	CONTEL OF KANSAS DBA CONTEL SYSTEM OF IOWA GRAND RIVER MUT. TEL. CORPIA NORTHWESTERN BELL-IA  KANSAS THE UTC OF IOWA DBA UTC OF EASTERN KANSAS BLUE VALLEY TELEPHONE COMPANY CUNNINGHAM TELEPHONE CO. INC. ELKHART TELEPHONE COMPANY INC.	897,118 84,294 18,116,493 24,888,608 634,518 33,725 16,577 19,449	940,514 93,315 18,980,056 27,260,177 656,752 34,988 16,278 22,523	1,122,222 133,170 21,517,440 30,924,495 710,343 41,665 17,376 24,584	1,261 149,171 24,158,945 34,078,800 623,499 46,050 17,837 25,795
351790 351888 355141 TOTAL 411317 411746 411761 411764 411777	2 2 1 2 2 2 2 2 2	CONTEL OF KANSAS DBA CONTEL SYSTEM OF IOWA GRAND RIVER MUT. TEL. CORPIA NORTHWESTERN BELL-IA  KANSAS THE UTC OF IOWA DBA UTC OF EASTERN KANSAS BLUE VALLEY TELEPHONE COMPANY CUNNINGHAM TELEPHONE CO. INC. ELKHART TELEPHONE COMPANY INC. GOLDEN BELT TELEPHONE ASSN. INC.	897,118 84,294 18,116,493 24,888,608 634,518 33,725 16,577 19,449 38,892	940,514 93,315 18,980,056 27,260,177 656,752 34,988 16,278 22,523 39,845	1,122,222 133,170 21,517,440 30,924,495 710,343 41,665 17,376 24,584 56,035	1,261 149,171 24,158,945 34,078,800 623,499 46,050 17,837 25,795 88,558
351790 351888 355141 TOTAL 411317 411746 411761 411764 411777 411781	2 2 1 2 2 2 2 2 2 2	CONTEL OF KANSAS DBA CONTEL SYSTEM OF IOWA GRAND RIVER MUT. TEL. CORPIA NORTHWESTERN BELL-IA  KANSAS  THE UTC OF IOWA DBA UTC OF EASTERN KANSAS BLUE VALLEY TELEPHONE COMPANY CUNNINGHAM TELEPHONE CO. INC. ELKHART TELEPHONE COMPANY INC. GOLDEN BELT TELEPHONE ASSN. INC. H & B COMMUNICATIONS INC.	897,118 84,294 18,116,493 24,888,608 634,518 33,725 16,577 19,449 38,892 12,940	940,514 93,315 18,980,056 27,260,177 656,752 34,988 16,278 22,523 39,845 13,805	1,122,222 133,170 21,517,440 30,924,495 710,343 41,665 17,376 24,584 56,035 14,842	1,261 149,171 24,158,945 34,078,800 623,499 46,050 17,837 25,795 88,558 16,774
351790 351888 355141 TOTAL 411317 411746 411761 411764 411777 411781 411782	2 2 1 2 2 2 2 2 2 2 2 2 2	CONTEL OF KANSAS DBA CONTEL SYSTEM OF IOWA GRAND RIVER MUT. TEL. CORPIA NORTHWESTERN BELL-IA  KANSAS  THE UTC OF IOWA DBA UTC OF EASTERN KANSAS BLUE VALLEY TELEPHONE COMPANY CUNNINGHAM TELEPHONE CO. INC. ELKHART TELEPHONE COMPANY INC. GOLDEN BELT TELEPHONE ASSN. INC. H & B COMMUNICATIONS INC. HOME TELEPHONE COMPANY INC.	897,118 84,294 18,116,493 24,888,608 634,518 33,725 16,577 19,449 38,892 12,940 19,936	940,514 93,315 18,980,056 27,260,177 656,752 34,988 16,278 22,523 39,845 13,805 23,486	1,122,222 133,170 21,517,440 30,924,495 710,343 41,665 17,376 24,584 56,035 14,842 25,664	1,261 149,171 24,158,945 34,078,800 623,499 46,050 17,837 25,795 88,558 16,774 27,637
351790 351888 355141 TOTAL 411317 411746 411761 411764 411777 411781 411782 411785	2 2 1 2 2 2 2 2 2 2 2 2 2 2 2 2 2 2 2	CONTEL OF KANSAS DBA CONTEL SYSTEM OF IOWA GRAND RIVER MUT. TEL. CORPIA NORTHWESTERN BELL-IA  KANSAS THE UTC OF IOWA DBA UTC OF EASTERN KANSAS BLUE VALLEY TELEPHONE COMPANY CUNNINGHAM TELEPHONE COMPANY INC. ELKHART TELEPHONE COMPANY INC. GOLDEN BELT TELEPHONE ASSN. INC. H & B COMMUNICATIONS INC. HOME TELEPHONE COMPANY INC. J. B. N. TELEPHONE COMPANY INC.	897,118 84,294 18,116,493 24,888,608 634,518 33,725 16,577 19,449 38,892 12,940 19,936 25,592	940,514 93,315 18,980,056 27,260,177 656,752 34,988 16,278 22,523 39,845 13,805 23,486 30,272	1,122,222 133,170 21,517,440 30,924,495 710,343 41,665 17,376 24,584 56,035 14,842 25,664 30,609	1,261 149,171 24,158,945 34,078,800 623,499 46,050 17,837 25,795 88,558 16,774 27,637 40,049
351790 351888 355141 TOTAL 411317 411746 411761 411764 411777 411781 411782 411785 411788	2 2 1 2 2 2 2 2 2 2 2 2 2 2 2 2 2 2 2 2	CONTEL OF KANSAS DBA CONTEL SYSTEM OF IOWA GRAND RIVER MUT. TEL. CORPIA NORTHWESTERN BELL-IA  KANSAS THE UTC OF IOWA DBA UTC OF EASTERN KANSAS BLUE VALLEY TELEPHONE COMPANY CUNNINGHAM TELEPHONE CO. INC. ELKHART TELEPHONE COMPANY INC. GOLDEN BELT TELEPHONE ASSN. INC. H & B COMMUNICATIONS INC. HOME TELEPHONE COMPANY INC. J. B. N. TELEPHONE COMPANY INC. KANOKLA TEL. ASSOC. INC KS	897,118 84,294 18,116,493 24,888,608 634,518 33,725 16,577 19,449 38,892 12,940 19,936 25,592 23,727	940,514 93,315 18,980,056 27,260,177 656,752 34,988 16,278 22,523 39,845 13,805 23,486 30,272 27,112	1,122,222 133,170 21,517,440 30,924,495 710,343 41,665 17,376 24,584 56,035 14,842 25,664 30,609 27,112	1,261 149,171 24,158,945 34,078,800 623,499 46,050 17,837 25,795 88,558 16,774 27,637 40,049 31,325
351790 351888 355141 TOTAL 411317 411746 411761 411777 411781 411782 411782 411788 411788 411788	2 2 1 2 2 2 2 2 2 2 2 2 2 2 2 2 2 2 2 2	CONTEL OF KANSAS DBA CONTEL SYSTEM OF IOWA GRAND RIVER MUT. TEL. CORPIA NORTHWESTERN BELL-IA  KANSAS THE UTC OF IOWA DBA UTC OF EASTERN KANSAS BLUE VALLEY TELEPHONE COMPANY CUNNINGHAM TELEPHONE CO. INC. ELKHART TELEPHONE COMPANY INC. GOLDEN BELT TELEPHONE ASSN. INC. H & B COMMUNICATIONS INC. HOME TELEPHONE COMPANY INC. J. B. N. TELEPHONE COMPANY INC. KANOKLA TEL. ASSOC. INC KS MADISON TEL. CO. INC KS	897,118 84,294 18,116,493 24,888,608 634,518 33,725 16,577 19,449 38,892 12,940 19,936 25,592 23,727 7,840	940,514 93,315 18,980,056 27,260,177 656,752 34,988 16,278 22,523 39,845 13,805 23,486 30,272 27,112 8,972	1,122,222 133,170 21,517,440 30,924,495 710,343 41,665 17,376 24,584 56,035 14,842 25,664 30,609 27,112 9,211	1,261 149,171 24,158,945 34,078,800 623,499 46,050 17,837 25,795 88,558 16,774 27,637 40,049 31,325 10,811
351790 351888 355141 TOTAL 411317 411746 411761 411777 411781 411782 411785 411788 411801 411807	2 1 2 2 2 2 2 2 2 2 2 2 2 2 2 2 2 2 2 2	CONTEL OF KANSAS DBA CONTEL SYSTEM OF IOWA GRAND RIVER MUT. TEL. CORPIA NORTHWESTERN BELL-IA  KANSAS  THE UTC OF IOWA DBA UTC OF EASTERN KANSAS BLUE VALLEY TELEPHONE COMPANY CUNNINGHAM TELEPHONE CO. INC. ELKHART TELEPHONE COMPANY INC. GOLDEN BELT TELEPHONE ASSN. INC. H & B COMMUNICATIONS INC. HOME TELEPHONE COMPANY INC. J. B. N. TELEPHONE COMPANY INC. KANOKLA TEL. ASSOC. INC KS MADISON TEL. CO. INC KS MOKAN DIAL, INC KS	897,118 84,294 18,116,493 24,888,608 634,518 33,725 16,577 19,449 38,892 12,940 19,936 25,592 23,727 7,840 32,914	940,514 93,315 18,980,056 27,260,177 656,752 34,988 16,278 22,523 39,845 13,805 23,486 30,272 27,112 8,972 35,343	1,122,222 133,170 21,517,440 30,924,495 710,343 41,665 17,376 24,584 56,035 14,842 25,664 30,609 27,112 9,211 43,235	1,261 149,171 24,158,945 34,078,800 623,499 46,050 17,837 25,795 88,558 16,774 27,637 40,049 31,325 10,811 54,048
351790 351888 355141 TOTAL 411317 411746 411761 411764 411777 411781 411782 411785 411788 411807 411807	2 2 1 2 2 2 2 2 2 2 2 2 2 2 2 2 2 2 2 2	CONTEL OF KANSAS DBA CONTEL SYSTEM OF IOWA GRAND RIVER MUT. TEL. CORPIA NORTHWESTERN BELL-IA  KANSAS  THE UTC OF IOWA DBA UTC OF EASTERN KANSAS BLUE VALLEY TELEPHONE COMPANY CUNNINGHAM TELEPHONE CO. INC. ELKHART TELEPHONE COMPANY INC. GOLDEN BELT TELEPHONE ASSN. INC. H & B COMMUNICATIONS INC. HOME TELEPHONE COMPANY INC. J. B. N. TELEPHONE COMPANY INC. KANOKLA TEL. ASSOC. INC KS MADISON TEL. CO. INC KS MOKAN DIAL, INC KS MOUNDRIDGE TEL. CO.	897,118 84,294 18,116,493 24,888,608 634,518 33,725 16,577 19,449 38,892 12,940 19,936 25,592 23,727 7,840 32,914 32,167	940,514 93,315 18,980,056 27,260,177 656,752 34,988 16,278 22,523 39,845 13,805 23,486 30,272 27,112 8,972 35,343 52,162	1,122,222 133,170 21,517,440 30,924,495 710,343 41,665 17,376 24,584 56,035 14,842 25,664 30,609 27,112 9,211 43,235 56,377	1,261 149,171 24,158,945 34,078,800 623,499 46,050 17,837 25,795 88,558 16,774 27,637 40,049 31,325 10,811 54,048 56,769
351790 351888 355141 TOTAL 411317 411746 411761 411777 411781 411782 411785 411788 411801 411807 411808 411809	2 1 2 2 2 2 2 2 2 2 2 2 2 2 2 2 2 2 2 2	CONTEL OF KANSAS DBA CONTEL SYSTEM OF IOWA GRAND RIVER MUT. TEL. CORPIA NORTHWESTERN BELL-IA  KANSAS  THE UTC OF IOWA DBA UTC OF EASTERN KANSAS BLUE VALLEY TELEPHONE COMPANY CUNNINGHAM TELEPHONE COMPANY INC. GOLDEN BELT TELEPHONE ASSN. INC. H & B COMMUNICATIONS INC. HOME TELEPHONE COMPANY INC. J. B. N. TELEPHONE COMPANY INC. KANOKLA TEL. ASSOC. INC KS MADISON TEL. CO. INC KS MOKAN DIAL, INC KS MOUNDRIDGE TEL. CO. MUTUAL TELEPHONE COMPANY	897,118 84,294 18,116,493 24,888,608 634,518 33,725 16,577 19,449 38,892 12,940 19,936 25,592 23,727 7,840 32,914 32,167 5,003	940,514 93,315 18,980,056 27,260,177 656,752 34,988 16,278 22,523 39,845 13,805 23,486 30,272 27,112 8,972 35,343 52,162 5,188	1,122,222 133,170 21,517,440 30,924,495 710,343 41,665 17,376 24,584 56,035 14,842 25,664 30,609 27,112 9,211 43,235 56,377 5,902	1,261 149,171 24,158,945 34,078,800 623,499 46,050 17,837 25,795 88,558 16,774 27,637 40,049 31,325 10,811 54,048 56,769 6,917
351790 351888 355141 TOTAL 411317 411746 411761 411777 411781 411782 411785 411788 411801 411807 411809 411814	2 1 2 2 2 2 2 2 2 2 2 2 2 2 2 2 2 2 2 2	CONTEL OF KANSAS DBA CONTEL SYSTEM OF IOWA GRAND RIVER MUT. TEL. CORPIA NORTHWESTERN BELL-IA  KANSAS THE UTC OF IOWA DBA UTC OF EASTERN KANSAS BLUE VALLEY TELEPHONE COMPANY CUNNINGHAM TELEPHONE CO, INC. ELKHART TELEPHONE COMPANY INC. GOLDEN BELT TELEPHONE ASSN. INC. H & B COMMUNICATIONS INC. HOME TELEPHONE COMPANY INC. J. B. N. TELEPHONE COMPANY INC. KANOKLA TEL. ASSOC. INC KS MADISON TEL. CO. INC KS MOKAN DIAL, INC KS MOUNDRIDGE TEL. CO. MUTUAL TELEPHONE COMPANY PEOPLES MUTUAL TEL. COKS	897,118 84,294 18,116,493 24,888,608 634,518 33,725 16,577 19,449 38,892 12,940 19,936 25,592 23,727 7,840 32,914 32,167 5,003 15,013	940,514 93,315 18,980,056 27,260,177 656,752 34,988 16,278 22,523 39,845 13,805 23,486 30,272 27,112 8,972 35,343 52,162 5,188 16,788	1,122,222 133,170 21,517,440 30,924,495 710,343 41,665 17,376 24,584 56,035 14,842 25,664 30,609 27,112 9,211 43,235 56,377 5,902 17,726	1,261 149,171 24,158,945 34,078,800 623,499 46,050 17,837 25,795 88,558 16,774 27,637 40,049 31,325 10,811 54,048 56,769 6,917 21,778
351790 351888 355141 TOTAL 411317 411746 411761 411777 411781 411782 411785 411788 411801 411807 411808 411809 411814 411817	2 1 2 2 2 2 2 2 2 2 2 2 2 2 2 2 2 2 2 2	CONTEL OF KANSAS DBA CONTEL SYSTEM OF IOWA GRAND RIVER MUT. TEL. CORPIA NORTHWESTERN BELL-IA  KANSAS  THE UTC OF IOWA DBA UTC OF EASTERN KANSAS BLUE VALLEY TELEPHONE COMPANY CUNNINGHAM TELEPHONE CO. INC. ELKHART TELEPHONE COMPANY INC. GOLDEN BELT TELEPHONE ASSN. INC. H & B COMMUNICATIONS INC. HOME TELEPHONE COMPANY INC. J. B. N. TELEPHONE COMPANY INC. KANOKLA TEL. ASSOC. INC KS MADISON TEL. CO. INC KS MOKAN DIAL, INC KS MOUNDRIDGE TEL. CO. MUTUAL TELEPHONE COMPANY PEOPLES MUTUAL TEL. COKS PIONEER TELEPHONE ASSOCIATION INC.	897,118 84,294 18,116,493 24,888,608 634,518 33,725 16,577 19,449 38,892 12,940 19,936 25,592 23,727 7,840 32,914 32,167 5,003 15,013 194,937	940,514 93,315 18,980,056 27,260,177 656,752 34,988 16,278 22,523 39,845 13,805 23,486 30,272 27,112 8,972 35,343 52,162 5,188 16,788 215,066	1,122,222 133,170 21,517,440 30,924,495 710,343 41,665 17,376 24,584 56,035 14,842 25,664 30,609 27,112 9,211 43,235 56,377 5,902 17,726 241,898	1,261 149,171 24,158,945 34,078,800 623,499 46,050 17,837 25,795 88,558 16,774 27,637 40,049 31,325 10,811 54,048 56,769 6,917 21,778 210,285
351790 351888 355141 TOTAL 411317 411746 411761 411764 411777 411781 411785 411785 411788 411807 411808 411809 411814 411817 411818	2 1 2 2 2 2 2 2 2 2 2 2 2 2 2 2 2 2 2 2	CONTEL OF KANSAS DBA CONTEL SYSTEM OF IOWA GRAND RIVER MUT. TEL. CORPIA NORTHWESTERN BELL-IA  KANSAS  THE UTC OF IOWA DBA UTC OF EASTERN KANSAS BLUE VALLEY TELEPHONE COMPANY CUNNINGHAM TELEPHONE CO. INC. ELKHART TELEPHONE COMPANY INC. GOLDEN BELT TELEPHONE ASSN. INC. H & B COMMUNICATIONS INC. HOME TELEPHONE COMPANY INC. J. B. N. TELEPHONE COMPANY INC. KANOKLA TEL. ASSOC. INC KS MADISON TEL. CO. INC KS MOUNDRIDGE TEL. CO. MUTUAL TELEPHONE COMPANY PEOPLES MUTUAL TEL. COKS PIONEER TELEPHONE ASSOCIATION INC. CRAW-KAN TELEPHONE COOP INC- KS	897,118 84,294 18,116,493 24,888,608 634,518 33,725 16,577 19,449 38,892 12,940 19,936 25,592 23,727 7,840 32,914 32,167 5,003 15,013 194,937 163,874	940,514 93,315 18,980,056 27,260,177 656,752 34,988 16,278 22,523 39,845 13,805 23,486 30,272 27,112 8,972 35,343 52,162 5,188 16,788 215,066 170,336	1,122,222 133,170 21,517,440 30,924,495 710,343 41,665 17,376 24,584 56,035 14,842 25,664 30,609 27,112 9,211 43,235 56,377 5,902 17,726 241,898 186,197	1,261 149,171 24,158,945 34,078,800 623,499 46,050 17,837 25,795 88,558 16,774 27,637 40,049 31,325 10,811 54,048 56,769 6,917 21,778 210,285 197,035
351790 351888 355141 TOTAL 411317 411746 411761 411764 411777 411781 411785 411788 411801 411807 411808 411809 411814 411818 411818	2 2 2 2 2 2 2 2 2 2 2 2 2 2 2 2 2 2 2	CONTEL OF KANSAS DBA CONTEL SYSTEM OF IOWA GRAND RIVER MUT. TEL. CORPIA NORTHWESTERN BELL-IA  KANSAS  THE UTC OF IOWA DBA UTC OF EASTERN KANSAS BLUE VALLEY TELEPHONE COMPANY CUNNINGHAM TELEPHONE CO. INC. ELKHART TELEPHONE COMPANY INC. GOLDEN BELT TELEPHONE ASSN. INC. H & B COMMUNICATIONS INC. HOME TELEPHONE COMPANY INC. J. B. N. TELEPHONE COMPANY INC. KANOKLA TEL. ASSOC. INC KS MADISON TEL. CO. INC KS MOKAN DIAL, INC KS MOUNDRIDGE TEL. CO. MUTUAL TELEPHONE COMPANY PEOPLES MUTUAL TEL. COKS PIONEER TELEPHONE ASSOCIATION INC. CRAW-KAN TELEPHONE COOP INC- KS RURAL TEL. SERVICE CO.,INC.	897,118 84,294 18,116,493 24,888,608 634,518 33,725 16,577 19,449 38,892 12,940 19,936 25,592 23,727 7,840 32,914 32,167 5,003 15,013 194,937 163,874 77,216	940,514 93,315 18,980,056 27,260,177 656,752 34,988 16,278 22,523 39,845 13,805 23,486 30,272 27,112 8,972 35,343 52,162 5,188 16,788 215,066 170,336 84,298	1,122,222 133,170 21,517,440 30,924,495 710,343 41,665 17,376 24,584 56,035 14,842 25,664 30,609 27,112 9,211 43,235 56,377 5,902 17,726 241,898 186,197 82,831	1,261 149,171 24,158,945 34,078,800 623,499 46,050 17,837 25,795 88,558 16,774 27,637 40,049 31,325 10,811 54,048 56,769 6,917 21,778 210,285 197,035 133,066
351790 351888 355141 TOTAL 411317 411746 411761 411777 411781 411782 411785 411788 411801 411807 411808 411809 411814 411817 411818 411826 411826 411827	2 2 2 2 2 2 2 2 2 2 2 2 2 2 2 2 2 2 2	CONTEL OF KANSAS DBA CONTEL SYSTEM OF IOWA GRAND RIVER MUT. TEL. CORPIA NORTHWESTERN BELL-IA  KANSAS  THE UTC OF IOWA DBA UTC OF EASTERN KANSAS BLUE VALLEY TELEPHONE COMPANY CUNNINGHAM TELEPHONE CO. INC. ELKHART TELEPHONE COMPANY INC. GOLDEN BELT TELEPHONE ASSN. INC. H & B COMMUNICATIONS INC. HOME TELEPHONE COMPANY INC. J. B. N. TELEPHONE COMPANY INC. KANOKLA TEL. ASSOC. INC KS MADISON TEL. CO. INC KS MOKAN DIAL, INC KS MOUNDRIDGE TEL. CO. MUTUAL TELEPHONE COMPANY PEOPLES MUTUAL TEL. COKS PIONER TELEPHONE ASSOCIATION INC. CRAW-KAN TELEPHONE COOP INC- KS RURAL TEL. SERVICE CO.,INC. S & T TEL. COOP. ASSN.	897,118 84,294 18,116,493 24,888,608 634,518 33,725 16,577 19,449 38,892 12,940 19,936 25,592 23,727 7,840 32,914 32,167 5,003 15,013 194,937 163,874 77,216 18,337	940,514 93,315 18,980,056 27,260,177 656,752 34,988 16,278 22,523 39,845 13,805 23,486 30,272 27,112 8,972 35,343 52,162 5,188 16,788 215,066 170,336 84,298 19,155	1,122,222 133,170 21,517,440 30,924,495 710,343 41,665 17,376 24,584 56,035 14,842 25,664 30,609 27,112 9,211 43,235 56,377 5,902 17,726 241,898 186,197 82,831 31,769	1,261 149,171 24,158,945 34,078,800 623,499 46,050 17,837 25,795 88,558 16,774 27,637 40,049 31,325 10,811 54,048 56,769 6,917 21,778 210,285 197,035 133,066 31,267
351790 351888 355141 TOTAL 411317 411746 411761 411777 411781 411782 411785 411788 411801 411807 411808 411809 411814 411817 411818 411827 411829	2 2 2 2 2 2 2 2 2 2 2 2 2 2 2 2 2 2 2	CONTEL OF KANSAS DBA CONTEL SYSTEM OF IOWA GRAND RIVER MUT. TEL. CORPIA NORTHWESTERN BELL-IA  KANSAS THE UTC OF IOWA DBA UTC OF EASTERN KANSAS BLUE VALLEY TELEPHONE COMPANY CUNNINGHAM TELEPHONE CO. INC. ELKHART TELEPHONE COMPANY INC. GOLDEN BELT TELEPHONE ASSN. INC. H & B COMMUNICATIONS INC. HOME TELEPHONE COMPANY INC. J. B. N. TELEPHONE COMPANY INC. KANOKLA TEL. ASSOC. INC KS MADISON TEL. CO. INC KS MOKAN DIAL, INC KS MOWNDRIDGE TEL. CO. MUTUAL TELEPHONE COMPANY PEOPLES MUTUAL TEL. COKS PIONEER TELEPHONE ASSOCIATION INC. CRAW-KAN TELEPHONE COOP INC- KS RURAL TEL. SERVICE CO.,INC. S & T TEL. COOP. ASSN. S & A TEL. CO.,INC.	897,118 84,294 18,116,493 24,888,608 634,518 33,725 16,577 19,449 38,892 12,940 19,936 25,592 23,727 7,840 32,914 32,167 5,003 15,013 194,937 163,874 77,216 18,337 9,892	940,514 93,315 18,980,056 27,260,177 656,752 34,988 16,278 22,523 39,845 13,805 23,486 30,272 27,112 8,972 35,343 52,162 5,188 16,788 215,066 170,336 84,298 19,155 10,350	1,122,222 133,170 21,517,440 30,924,495 710,343 41,665 17,376 24,584 56,035 14,842 25,664 30,609 27,112 9,211 43,235 56,377 5,902 17,726 241,898 186,197 82,831 31,769 11,041	1,261 149,171 24,158,945 34,078,800 623,499 46,050 17,837 25,795 88,558 16,774 27,637 40,049 31,325 10,811 54,048 56,769 6,917 21,778 210,285 197,035 133,066 31,267 14,178
351790 351888 355141 TOTAL 411317 411746 411761 411764 411777 411781 411785 411785 411788 411807 411808 411809 411814 411817 411818 411826 411827 411829 411831	2 2 2 2 2 2 2 2 2 2 2 2 2 2 2 2 2 2 2	CONTEL OF KANSAS DBA CONTEL SYSTEM OF IOWA GRAND RIVER MUT. TEL. CORPIA NORTHWESTERN BELL-IA  KANSAS  THE UTC OF IOWA DBA UTC OF EASTERN KANSAS BLUE VALLEY TELEPHONE COMPANY CUNNINGHAM TELEPHONE CO. INC. ELKHART TELEPHONE COMPANY INC. GOLDEN BELT TELEPHONE ASSN. INC. H & B COMMUNICATIONS INC. HOME TELEPHONE COMPANY INC. J. B. N. TELEPHONE COMPANY INC. KANOKLA TEL. ASSOC. INC KS MADISON TEL. CO. INC KS MOUNDRIDGE TEL. CO. MUTUAL TELEPHONE COMPANY PEOPLES MUTUAL TEL. COKS PIONEER TELEPHONE ASSOCIATION INC. CRAW-KAN TELEPHONE COOP INC- KS RURAL TEL. SERVICE CO.,INC. S & T TEL. COOP. ASSN. S & A TEL. COOP. ASSN. S & A TEL. CO.,INC. SOUTH CENTRAL TEL. ASSN. INCKS	897,118 84,294 18,116,493 24,888,608 634,518 33,725 16,577 19,449 38,892 12,940 19,936 25,592 23,727 7,840 32,914 32,167 5,003 15,013 194,937 163,874 77,216 18,337 9,892 18,106	940,514 93,315 18,980,056 27,260,177 656,752 34,988 16,278 22,523 39,845 13,805 23,486 30,272 27,112 8,972 35,343 52,162 5,188 16,788 215,066 170,336 84,298 19,155 10,350 20,710	1,122,222 133,170 21,517,440 30,924,495 710,343 41,665 17,376 24,584 56,035 14,842 25,664 30,609 27,112 9,211 43,235 56,377 5,902 17,726 241,898 186,197 82,831 31,769 11,041 19,966	1,261 149,171 24,158,945 34,078,800 623,499 46,050 17,837 25,795 88,558 16,774 27,637 40,049 31,325 10,811 54,048 56,769 6,917 21,778 210,285 197,035 133,066 31,267 14,178 25,010
351790 351888 355141 TOTAL 411317 411746 411761 411764 411777 411781 411785 411788 411809 411809 411814 411807 411808 411809 411814 411817 411818 411826 411827 411829 411831 411833	2 2 2 2 2 2 2 2 2 2 2 2 2 2 2 2 2 2 2	CONTEL OF KANSAS DBA CONTEL SYSTEM OF IOWA GRAND RIVER MUT. TEL. CORPIA NORTHWESTERN BELL-IA  KANSAS  THE UTC OF IOWA DBA UTC OF EASTERN KANSAS BLUE VALLEY TELEPHONE COMPANY CUNNINGHAM TELEPHONE COMPANY INC. GOLDEN BELT TELEPHONE ASSN. INC. H & B COMMUNICATIONS INC. H & B COMMUNICATIONS INC. HOME TELEPHONE COMPANY INC. J. B. N. TELEPHONE COMPANY INC. KANOKLA TEL. ASSOC. INC KS MADISON TEL. CO. INC KS MOUNDRIDGE TEL. CO. MUTUAL TELEPHONE COMPANY PEOPLES MUTUAL TEL. COKS PIONEER TELEPHONE ASSOCIATION INC. CRAW-KAN TELEPHONE COOP INC- KS RURAL TEL. SERVICE CO.,INC. S & T TEL. COOP. ASSN. S & A TEL. CO.,INC. SOUTH CENTRAL TEL. ASSN. INCKS SOUTHERN KANSAS TEL. CO.,INC.	897,118 84,294 18,116,493 24,888,608 634,518 33,725 16,577 19,449 38,892 12,940 19,936 25,592 23,727 7,840 32,914 32,167 5,003 15,013 194,937 163,874 77,216 18,337 9,892 18,106 55,821	940,514 93,315 18,980,056 27,260,177 656,752 34,988 16,278 22,523 39,845 13,805 23,486 30,272 27,112 8,972 35,343 52,162 5,188 16,788 215,066 170,336 84,298 19,155 10,350 20,710 56,794	1,122,222 133,170 21,517,440 30,924,495 710,343 41,665 17,376 24,584 56,035 14,842 25,664 30,609 27,112 9,211 43,235 56,377 5,902 17,726 241,898 186,197 82,831 31,769 11,041 19,966 72,136	1,261 149,171 24,158,945 34,078,800 623,499 46,050 17,837 25,795 88,558 16,774 27,637 40,049 31,325 10,811 54,048 56,769 6,917 21,778 210,285 197,035 133,066 31,267 14,178 25,010 88,037
351790 351888 355141 TOTAL 411317 411746 411761 411777 411781 411785 411788 411801 411807 411808 411809 411814 411817 411818 411826 411827 411829 411831 411833 411833	2 2 2 2 2 2 2 2 2 2 2 2 2 2 2 2 2 2 2	CONTEL OF KANSAS DBA CONTEL SYSTEM OF IOWA GRAND RIVER MUT. TEL. CORPIA NORTHWESTERN BELL-IA  KANSAS  THE UTC OF IOWA DBA UTC OF EASTERN KANSAS BLUE VALLEY TELEPHONE COMPANY CUNNINGHAM TELEPHONE COMPANY INC. GOLDEN BELT TELEPHONE ASSN. INC. H & B COMMUNICATIONS INC. H & B COMMUNICATIONS INC. HOME TELEPHONE COMPANY INC. J. B. N. TELEPHONE COMPANY INC. KANOKLA TEL. ASSOC. INC KS MADISON TEL. CO. INC KS MOKAN DIAL, INC KS MOUNDRIDGE TEL. CO. MUTUAL TELEPHONE COMPANY PEOPLES MUTUAL TEL. COKS PIONEER TELEPHONE ASSOCIATION INC. CRAW-KAN TELEPHONE COOP INC- KS RURAL TEL. SERVICE CO.,INC. S & T TEL. COOP. ASSN. S & A TEL. CO.,INC. SOUTH CENTRAL TEL. ASSN. INCKS SOUTHERN KANSAS TEL. CO.,INC. SUNFLOWER TEL. CO.,INC.	897,118 84,294 18,116,493 24,888,608 634,518 33,725 16,577 19,449 38,892 12,940 19,936 25,592 23,727 7,840 32,914 32,167 5,003 15,013 194,937 163,874 77,216 18,337 9,892 18,106 55,821 51,275	940,514 93,315 18,980,056 27,260,177 656,752 34,988 16,278 22,523 39,845 13,805 23,486 30,272 27,112 8,972 35,343 52,162 5,188 16,788 215,066 170,336 84,298 19,155 10,350 20,710 56,794 52,393	1,122,222 133,170 21,517,440 30,924,495 710,343 41,665 17,376 24,584 56,035 14,842 25,664 30,609 27,112 9,211 43,235 56,377 5,902 17,726 241,898 186,197 82,831 31,769 11,041 19,966 72,136 71,325	1,261 149,171 24,158,945 34,078,800 623,499 46,050 17,837 25,795 88,558 16,774 27,637 40,049 31,325 10,811 54,048 56,769 6,917 21,778 210,228 197,035 133,066 31,267 14,178 25,010 88,037 65,352
351790 351888 355141 TOTAL 411317 411746 411761 411764 411777 411781 411782 411785 411788 411801 411807 411808 411809 411814 411817 411818 411826 411827 411829 411831 411833 411833 411835 411840	2 2 2 2 2 2 2 2 2 2 2 2 2 2 2 2 2 2 2	CONTEL OF KANSAS DBA CONTEL SYSTEM OF IOWA GRAND RIVER MUT. TEL. CORPIA NORTHWESTERN BELL-IA  KANSAS  THE UTC OF IOWA DBA UTC OF EASTERN KANSAS BLUE VALLEY TELEPHONE COMPANY CUNNINGHAM TELEPHONE COMPANY INC. GOLDEN BELT TELEPHONE ASSN. INC. H & B COMMUNICATIONS INC. HOME TELEPHONE COMPANY INC. J. B. N. TELEPHONE COMPANY INC. KANOKLA TEL. ASSOC. INC KS MADISON TEL. CO. INC KS MOKAN DIAL, INC KS MOUNDRIDGE TEL. CO. MUTUAL TELEPHONE COMPANY PEOPLES MUTUAL TEL. COKS PIONEER TELEPHONE ASSOCIATION INC. CRAW-KAN TELEPHONE COOP INC- KS RURAL TEL. SERVICE CO.,INC. S & T TEL. COOP. ASSN. S & A TEL. CO.,INC. SOUTH CENTRAL TEL. ASSN. INCKS SOUTHERN KANSAS TEL. CO.,INC. SUNFLOWER TEL. CO.,INC. TWIN VALLEY TEL. INCKS	897,118 84,294 18,116,493 24,888,608 634,518 33,725 16,577 19,449 38,892 12,940 19,936 25,592 23,727 7,840 32,914 32,167 5,003 15,013 194,937 163,874 77,216 18,337 9,892 18,106 55,821 51,275 21,929	940,514 93,315 18,980,056 27,260,177 656,752 34,988 16,278 22,523 39,845 13,805 23,486 30,272 27,112 8,972 35,343 52,162 5,188 16,788 215,066 170,336 84,298 19,155 10,350 20,710 56,794 52,393 25,233	1,122,222 133,170 21,517,440 30,924,495 710,343 41,665 17,376 24,584 56,035 14,842 25,664 30,609 27,112 9,211 43,235 56,377 5,902 17,726 241,898 186,197 82,831 31,769 11,041 19,966 72,136 71,325 33,358	1,261 149,171 24,158,945 34,078,800 623,499 46,050 17,837 25,795 88,558 16,774 27,637 40,049 31,325 10,811 54,048 56,769 6,917 21,778 210,285 197,035 133,066 31,267 14,178 25,010 88,037 65,352 37,440
351790 351888 355141 TOTAL 411317 411746 411761 411764 411777 411781 411785 411785 411788 411807 411808 411809 411814 411817 411818 411826 411827 411829 411831 411833 411835 411840 411841	2 2 2 2 2 2 2 2 2 2 2 2 2 2 2 2 2 2 2	CONTEL OF KANSAS DBA CONTEL SYSTEM OF IOWA GRAND RIVER MUT. TEL. CORPIA NORTHWESTERN BELL-IA  KANSAS  THE UTC OF IOWA DBA UTC OF EASTERN KANSAS BLUE VALLEY TELEPHONE COMPANY CUNNINGHAM TELEPHONE CO. INC. ELKHART TELEPHONE COMPANY INC. GOLDEN BELT TELEPHONE ASSN. INC. H & B COMMUNICATIONS INC. HOME TELEPHONE COMPANY INC. J. B. N. TELEPHONE COMPANY INC. J. B. N. TELEPHONE COMPANY INC. KANOKLA TEL. ASSOC. INC KS MADISON TEL. CO. INC KS MOUNDRIDGE TEL. CO. MUTUAL TELEPHONE COMPANY PEOPLES MUTUAL TEL. COKS PIONEER TELEPHONE ASSOCIATION INC. CRAW-KAN TELEPHONE COOP INC- KS RURAL TEL. SERVICE CO.,INC. S & T TEL. COOP. ASSN. S & A TEL. CO.,INC. SOUTH CENTRAL TEL. ASSN. INCKS SOUTHERN KANSAS TEL. CO.,INC. SUNFLOWER TEL. CO.,INC. TWIN VALLEY TEL. INCKS UNITED TELEPHONE ASSN. INC.	897,118 84,294 18,116,493 24,888,608 634,518 33,725 16,577 19,449 38,892 12,940 19,936 25,592 23,727 7,840 32,914 32,167 5,003 15,013 194,937 163,874 77,216 18,337 9,892 18,106 55,821 51,275 21,929 63,848	940,514 93,315 18,980,056 27,260,177 656,752 34,988 16,278 22,523 39,845 13,805 23,486 30,272 27,112 8,972 35,343 52,162 5,188 16,788 215,066 170,336 84,298 19,155 10,350 20,710 56,794 52,393 25,233 65,704	1,122,222 133,170 21,517,440 30,924,495 710,343 41,665 17,376 24,584 56,035 14,842 25,664 30,609 27,112 9,211 43,235 56,377 5,902 17,726 241,898 186,197 82,831 31,769 11,041 19,966 72,136 71,325 33,358 78,771	1,261 149,171 24,158,945 34,078,800 623,499 46,050 17,837 25,795 88,558 16,774 27,637 40,049 31,325 10,811 54,048 56,769 6,917 21,778 210,285 197,035 133,066 31,267 14,178 25,010 88,037 65,352 37,440 66,166
351790 351888 355141 TOTAL 411317 411746 411761 411764 411777 411781 411785 411788 411808 411809 411814 411817 411818 411826 411827 411828 411826 411827 411831 411833 411835 411840 411841 411841	2 2 2 2 2 2 2 2 2 2 2 2 2 2 2 2 2 2 2	CONTEL OF KANSAS DBA CONTEL SYSTEM OF IOWA GRAND RIVER MUT. TEL. CORPIA NORTHWESTERN BELL-IA  KANSAS  THE UTC OF IOWA DBA UTC OF EASTERN KANSAS BLUE VALLEY TELEPHONE COMPANY CUNNINGHAM TELEPHONE CO. INC. ELKHART TELEPHONE COMPANY INC. GOLDEN BELT TELEPHONE ASSN. INC. H & B COMMUNICATIONS INC. HOME TELEPHONE COMPANY INC. J. B. N. TELEPHONE COMPANY INC. KANOKLA TEL. ASSOC. INC KS MADISON TEL. CO. INC KS MOUNDRIDGE TEL. CO. MUTUAL TELEPHONE COMPANY PEOPLES MUTUAL TEL. COKS PIONEER TELEPHONE ASSOCIATION INC. CRAW-KAN TELEPHONE COOP INC- KS RURAL TEL. SERVICE CO.,INC. S & T TEL. COOP. ASSN. S & A TEL. CO.,INC. SOUTH CENTRAL TEL. ASSN. INCKS SOUTHERN KANSAS TEL. CO.,INC. SUNFLOWER TEL. CO.,INC. TWIN VALLEY TEL. INCKS UNITED TELEPHONE ASSN. INC. UNITED TELEPHONE ASSN. INC.	897,118 84,294 18,116,493 24,888,608 634,518 33,725 16,577 19,449 38,892 12,940 19,936 25,592 23,727 7,840 32,914 32,167 5,003 15,013 194,937 163,874 77,216 18,337 9,892 18,106 55,821 51,275 21,929 63,848 1,015,411	940,514 93,315 18,980,056 27,260,177 656,752 34,988 16,278 22,523 39,845 13,805 23,486 30,272 27,112 8,972 35,343 52,162 5,188 16,788 215,066 170,336 84,298 19,155 10,350 20,710 56,794 52,393 25,233 65,704 1,030,142	1,122,222 133,170 21,517,440 30,924,495 710,343 41,665 17,376 24,584 56,035 14,842 25,664 30,609 27,112 9,211 43,235 56,377 5,902 17,726 241,898 186,197 82,831 31,769 11,041 19,966 72,136 71,325 33,358 78,771 1,037,480	1,261 149,171 24,158,945 34,078,800 623,499 46,050 17,837 25,795 88,558 16,774 27,637 40,049 31,325 10,811 54,048 56,769 6,917 21,778 210,285 197,035 133,066 31,267 14,178 25,010 88,037 65,352 37,440 66,166 1,343,474
351790 351888 355141 TOTAL 411317 411746 411761 411764 411777 411781 411785 411788 411801 411807 411808 411809 411814 411817 411818 411826 411827 411829 411831 411833 411835 411840 411841 411842 411847	2 2 2 2 2 2 2 2 2 2 2 2 2 2 2 2 2 2 2	CONTEL OF KANSAS DBA CONTEL SYSTEM OF IOWA GRAND RIVER MUT. TEL. CORPIA NORTHWESTERN BELL-IA  KANSAS  THE UTC OF IOWA DBA UTC OF EASTERN KANSAS BLUE VALLEY TELEPHONE COMPANY CUNNINGHAM TELEPHONE CO. INC. ELKHART TELEPHONE COMPANY INC. GOLDEN BELT TELEPHONE ASSN. INC. H & B COMMUNICATIONS INC. HOME TELEPHONE COMPANY INC. J. B. N. TELEPHONE COMPANY INC. J. B. N. TELEPHONE COMPANY INC. KANOKLA TEL. ASSOC. INC KS MADISON TEL. CO. INC KS MOUNDRIDGE TEL. CO. MUTUAL TELEPHONE COMPANY PEOPLES MUTUAL TEL. COKS PIONEER TELEPHONE ASSOCIATION INC. CRAW-KAN TELEPHONE COOP INC- KS RURAL TEL. SERVICE CO.,INC. S & T TEL. COOP. ASSN. S & A TEL. CO.,INC. SOUTH CENTRAL TEL. ASSN. INCKS SOUTHERN KANSAS TEL. CO.,INC. SUNFLOWER TEL. CO.,INC. TWIN VALLEY TEL. INCKS UNITED TELEPHONE ASSN. INC. UNITED TELEPHONE ASSN. INC. UNITED TELEPHONE ASSN. INC. UNITED TELEPHONE CO OF KS WHEAT STATE TELEPHONE, INC.	897,118 84,294 18,116,493 24,888,608 634,518 33,725 16,577 19,449 38,892 12,940 19,936 25,592 23,727 7,840 32,914 32,167 5,003 15,013 194,937 163,874 77,216 18,337 9,892 18,106 55,821 51,275 21,929 63,848 1,015,411 28,441	940,514 93,315 18,980,056 27,260,177 656,752 34,988 16,278 22,523 39,845 13,805 23,486 30,272 27,112 8,972 35,343 52,162 5,188 16,788 215,066 170,336 84,298 19,155 10,350 20,710 56,794 52,393 25,233 65,704 1,030,142 28,441	1,122,222 133,170 21,517,440 30,924,495 710,343 41,665 17,376 24,584 56,035 14,842 25,664 30,609 27,112 9,211 43,235 56,377 5,902 17,726 241,898 186,197 82,831 31,769 11,041 19,966 72,136 71,325 33,358 78,771 1,037,480 28,441	1,261 149,171 24,158,945 34,078,800 623,499 46,050 17,837 25,795 88,558 16,774 27,637 40,049 31,325 10,811 54,048 56,769 6,917 21,778 210,285 197,035 133,066 31,267 14,178 25,010 88,037 65,352 37,440 66,166 1,343,474 35,172
351790 351888 355141 TOTAL 411317 411746 411761 411764 411777 411781 411785 411788 411801 411807 411808 411809 411814 411817 411818 411826 411827 411829 411831 411833 411835 411840 411841 411841 411841 411841 411842 411847 411849	2 2 2 2 2 2 2 2 2 2 2 2 2 2 2 2 2 2 2	CONTEL OF KANSAS DBA CONTEL SYSTEM OF IOWA GRAND RIVER MUT. TEL. CORPIA NORTHWESTERN BELL-IA  KANSAS  THE UTC OF IOWA DBA UTC OF EASTERN KANSAS BLUE VALLEY TELEPHONE COMPANY CUNNINGHAM TELEPHONE COMPANY INC. GOLDEN BELT TELEPHONE ASSN. INC. H & B COMMUNICATIONS INC. HOME TELEPHONE COMPANY INC. J. B. N. TELEPHONE COMPANY INC. KANOKLA TEL. ASSOC. INC KS MADISON TEL. CO. INC KS MOKAN DIAL, INC KS MOUNDRIDGE TEL. CO. MUTUAL TELEPHONE COMPANY PEOPLES MUTUAL TEL. COKS PIONEER TELEPHONE ASSOCIATION INC. CRAW-KAN TELEPHONE COOP INC- KS RURAL TEL. SERVICE CO.,INC. S & T TEL. COOP. ASSN. S & A TEL. CO.,INC. SOUTH CENTRAL TEL. ASSN. INCKS SOUTHERN KANSAS TEL. CO.,INC. SUNFLOWER TEL. CO.,INC. TWIN VALLEY TEL. INCKS UNITED TELEPHONE ASSN. INC. UNITED TELEPHONE CO OF KS WHEAT STATE TELEPHONE, INC. WILSON TELEPHONE COMPANY INC.	897,118 84,294 18,116,493  24,888,608 634,518 33,725 16,577 19,449 38,892 12,940 19,936 25,592 23,727 7,840 32,914 32,167 5,003 15,013 194,937 163,874 77,216 18,337 9,892 18,106 55,821 51,275 21,929 63,848 1,015,411 28,441	940,514 93,315 18,980,056 27,260,177 656,752 34,988 16,278 22,523 39,845 13,805 23,486 30,272 27,112 8,972 35,343 52,162 5,188 16,788 215,066 170,336 84,298 19,155 10,350 20,710 56,794 10,30,142 28,441 19,761	1,122,222 133,170 21,517,440 30,924,495 710,343 41,665 17,376 24,584 56,035 14,842 25,664 30,609 27,112 9,211 43,235 56,377 5,902 17,726 241,898 186,197 82,831 31,769 11,041 19,966 72,136 71,325 33,358 78,771 1,037,480 28,441 20,020	1,261 149,171 24,158,945 34,078,800 623,499 46,050 17,837 25,795 88,558 16,774 27,637 40,049 31,325 10,811 54,048 56,769 6,917 21,778 210,285 197,035 133,066 31,267 14,178 25,010 88,037 65,352 37,440 66,166 1,343,474 35,172 21,921
351790 351888 355141 TOTAL 411317 411746 411761 411764 411777 411781 411785 411788 411807 411808 411809 411814 411817 411818 411826 411827 411829 411831 411833 411835 411840 411841 411842 411842 411842 411844 411842 411842 411842 411842 411842 411842 411842 411842 411842 411842 411842 411842 411842 411842 411842 411842 411842 411842 411842 411847 411849 411852	2 2 2 2 2 2 2 2 2 2 2 2 2 2 2 2 2 2 2	CONTEL OF KANSAS DBA CONTEL SYSTEM OF IOWA GRAND RIVER MUT. TEL. CORPIA NORTHWESTERN BELL-IA  KANSAS  THE UTC OF IOWA DBA UTC OF EASTERN KANSAS BLUE VALLEY TELEPHONE COMPANY CUNNINGHAM TELEPHONE CO. INC. ELKHART TELEPHONE COMPANY INC. GOLDEN BELT TELEPHONE ASSN. INC. H & B COMMUNICATIONS INC. HOME TELEPHONE COMPANY INC. J. B. N. TELEPHONE COMPANY INC. KANOKLA TEL. ASSOC. INC KS MOLISON TEL. CO. INC KS MOUNDRIDGE TEL. CO. MUTUAL TELEPHONE COMPANY PEOPLES MUTUAL TEL. COKS PIONEER TELEPHONE ASSOCIATION INC. CRAW-KAN TELEPHONE COOP INC- KS RURAL TEL. SERVICE CO.,INC. S & T TEL. COOP. ASSN. S & A TEL. CO.,INC. SOUTH CENTRAL TEL. ASSN. INCKS SOUTHERN KANSAS TEL. CO.,INC. SUNFLOWER TELEPHONE ASSN. INC. TWIN VALLEY TEL. INCKS UNITED TELEPHONE COOP KS WHEAT STATE TELEPHONE, INC. WILSON TELEPHONE COMPANY INC. ZENDA TELEPHONE COMPANY INC.	897,118 84,294 18,116,493  24,888,608 634,518 33,725 16,577 19,449 38,892 12,940 19,936 25,592 23,727 7,840 32,914 32,167 5,003 15,013 194,937 163,874 77,216 18,337 9,892 18,106 55,821 51,275 21,929 63,848 1,015,411 28,441 19,970 2,995	940,514 93,315 18,980,056 27,260,177 656,752 34,988 16,278 22,523 39,845 13,805 23,486 30,272 27,112 8,972 35,343 52,162 5,188 16,788 215,066 170,336 84,298 19,155 10,350 20,710 56,794 52,393 25,233 65,704 1,030,142 28,441 19,761 3,134	1,122,222 133,170 21,517,440 30,924,495 710,343 41,665 17,376 24,584 56,035 14,842 25,664 30,609 27,112 9,211 43,235 56,377 5,902 17,726 241,898 186,197 82,831 31,769 11,041 19,966 72,136 71,325 33,358 78,771 1,037,480 28,441 20,020 3,259	1,261 149,171 24,158,945 34,078,800 623,499 46,050 17,837 25,795 88,558 16,774 27,637 40,049 31,325 10,811 54,048 56,769 6,917 21,778 210,285 197,035 133,066 31,267 14,178 25,010 88,037 65,352 37,440 66,166 1,343,474 35,172 21,921 3,643
351790 351888 355141 TOTAL 411317 411746 411761 411764 411777 411785 411785 411788 411807 411808 411809 411814 411817 411818 411826 411827 411833 411835 411840 411841 411840 411841 411842 411847 411849 411852 411852 411852 411852 411852 411852 411852 411852	2 2 2 2 2 2 2 2 2 2 2 2 2 2 2 2 2 2 2 2	CONTEL OF KANSAS DBA CONTEL SYSTEM OF IOWA GRAND RIVER MUT. TEL. CORPIA NORTHWESTERN BELL-IA  KANSAS  THE UTC OF IOWA DBA UTC OF EASTERN KANSAS BLUE VALLEY TELEPHONE COMPANY CUNNINGHAM TELEPHONE COMPANY INC. GOLDEN BELT TELEPHONE ASSN. INC. H & B COMMUNICATIONS INC. HOME TELEPHONE COMPANY INC. J. B. N. TELEPHONE COMPANY INC. KANOKLA TEL. ASSOC. INC KS MADISON TEL. CO. INC KS MOUNDRIDGE TEL. CO. MUTUAL TELEPHONE COMPANY PEOPLES MUTUAL TEL. COKS PIONEER TELEPHONE ASSOCIATION INC. CRAW-KAN TELEPHONE COOP INC- KS RURAL TEL. SERVICE CO.,INC. S & T TEL. COOP. ASSN. S & A TEL. CO.,INC. SOUTH CENTRAL TEL. ASSN. INCKS SOUTHERN KANSAS TEL. CO.,INC. SUNFLOWER TELEPHONE ASSN. INC. UNITED TELEPHONE ASSN. INC. UNITED TELEPHONE ASSN. INC. UNITED TELEPHONE COOP KS WHEAT STATE TELEPHONE, INC. VILSON TELEPHONE COMPANY INC. ZENDA TELEPHONE COMPANY INC.	897,118 84,294 18,116,493  24,888,608 634,518 33,725 16,577 19,449 38,892 12,940 19,936 25,592 23,727 7,840 32,914 32,167 5,003 15,013 194,937 163,874 77,216 18,337 9,892 18,106 55,821 51,275 21,929 63,848 1,015,411 28,441 19,970 2,995 84,384	940,514 93,315 18,980,056 27,260,177 656,752 34,988 16,278 22,523 39,845 13,805 23,486 30,272 27,112 8,972 35,343 52,162 5,188 16,788 215,066 170,336 84,298 19,155 10,350 20,710 56,794 52,393 25,233 65,704 1,030,142 28,441 19,761 3,134 88,223	1,122,222 133,170 21,517,440 30,924,495 710,343 41,665 17,376 24,584 56,035 14,842 25,664 30,609 27,112 9,211 43,235 56,377 5,902 17,726 241,898 186,197 82,831 31,769 11,041 19,966 72,136 71,325 33,358 78,771 1,037,480 28,441 20,020 3,259 88,223	1,261 149,171 24,158,945 34,078,800 623,499 46,050 17,837 25,795 88,558 16,774 27,637 40,049 31,325 10,811 54,048 56,769 6,917 21,778 210,285 197,035 133,066 31,267 14,178 25,010 88,037 65,352 37,440 66,166 1,343,474 35,172 21,921 3,643 89,531
351790 351888 355141 TOTAL 411317 411746 411761 411764 411777 411781 411785 411788 411801 411809 411814 411818 411826 411827 411818 411826 411827 411831 411833 411835 411840 411841 411842 411847 411849 411849 411849 411849 411849 411849 411849 411849 411849 411849 411849 411849 411849 411849 411849 411849 411849 411849 411849 411852 411957 412030	2 2 2 2 2 2 2 2 2 2 2 2 2 2 2 2 2 2 2 2	CONTEL OF KANSAS DBA CONTEL SYSTEM OF IOWA GRAND RIVER MUT. TEL. CORPIA NORTHWESTERN BELL-IA  KANSAS  THE UTC OF IOWA DBA UTC OF EASTERN KANSAS BLUE VALLEY TELEPHONE COMPANY CUNNINGHAM TELEPHONE COMPANY INC. GOLDEN BELT TELEPHONE ASSN. INC. H & B COMMUNICATIONS INC. HOME TELEPHONE COMPANY INC. J. B. N. TELEPHONE COMPANY INC. KANOKLA TEL. ASSOC. INC KS MADISON TEL. CO. INC KS MOUNDRIDGE TEL. CO. MUTUAL TELEPHONE COMPANY PEOPLES MUTUAL TEL. COKS PIONEER TELEPHONE ASSOCIATION INC. CRAW-KAN TELEPHONE COOP INC- KS RURAL TEL. SERVICE CO.,INC. S & T TEL. COOP. ASSN. S & A TEL. CO.,INC. SOUTH CENTRAL TEL. ASSN. INCKS SOUTHERN KANSAS TEL. CO.,INC. SUNFLOWER TEL. CO.,INC. TWIN VALLEY TEL. INCKS UNITED TELEPHONE ASSN. INC. UNITED TELEPHONE COMPANY INC. WILSON TELEPHONE COMPANY INC. THE UTC OF MO DBA UTC OF SE. KS TOTAH TELEPHONE CO. INC.	897,118 84,294 18,116,493  24,888,608 634,518 33,725 16,577 19,449 38,892 12,940 19,936 25,592 23,727 7,840 32,914 32,167 5,003 15,013 194,937 163,874 77,216 18,337 9,892 18,106 55,821 51,275 21,929 63,848 1,015,411 28,441 19,970 2,995 84,384 14,569	940,514 93,315 18,980,056 27,260,177 656,752 34,988 16,278 22,523 39,845 13,805 23,486 30,272 27,112 8,972 35,343 52,162 5,188 16,788 215,066 170,336 84,298 19,155 10,350 20,710 56,794 52,393 25,233 65,704 1,030,142 28,441 19,761 3,134 88,223 17,060	1,122,222 133,170 21,517,440 30,924,495 710,343 41,665 17,376 24,584 56,035 14,842 25,664 30,609 27,112 9,211 43,235 56,377 5,902 17,726 241,898 186,197 82,831 31,769 11,041 19,966 72,136 71,325 33,358 78,771 1,037,480 28,441 20,020 3,259 88,223 20,363	1,261 149,171 24,158,945 34,078,800 623,499 46,050 17,837 25,795 88,558 16,774 27,637 40,049 31,325 10,811 54,048 56,769 6,917 21,778 210,285 197,035 133,066 31,267 14,178 25,010 88,037 65,352 37,440 66,166 1,343,474 35,172 21,921 3,643 89,531 24,154
351790 351888 355141 TOTAL 411317 411746 411761 411764 411777 411785 411785 411788 411807 411808 411809 411814 411817 411818 411826 411827 411833 411835 411840 411841 411840 411841 411842 411847 411849 411852 411852 411852 411852 411852 411852 411852 411852	2 2 2 2 2 2 2 2 2 2 2 2 2 2 2 2 2 2 2 2	CONTEL OF KANSAS DBA CONTEL SYSTEM OF IOWA GRAND RIVER MUT. TEL. CORPIA NORTHWESTERN BELL-IA  KANSAS  THE UTC OF IOWA DBA UTC OF EASTERN KANSAS BLUE VALLEY TELEPHONE COMPANY CUNNINGHAM TELEPHONE COMPANY INC. GOLDEN BELT TELEPHONE ASSN. INC. H & B COMMUNICATIONS INC. HOME TELEPHONE COMPANY INC. J. B. N. TELEPHONE COMPANY INC. KANOKLA TEL. ASSOC. INC KS MADISON TEL. CO. INC KS MOUNDRIDGE TEL. CO. MUTUAL TELEPHONE COMPANY PEOPLES MUTUAL TEL. COKS PIONEER TELEPHONE ASSOCIATION INC. CRAW-KAN TELEPHONE COOP INC- KS RURAL TEL. SERVICE CO.,INC. S & T TEL. COOP. ASSN. S & A TEL. CO.,INC. SOUTH CENTRAL TEL. ASSN. INCKS SOUTHERN KANSAS TEL. CO.,INC. SUNFLOWER TELEPHONE ASSN. INC. UNITED TELEPHONE ASSN. INC. UNITED TELEPHONE ASSN. INC. UNITED TELEPHONE COOP KS WHEAT STATE TELEPHONE, INC. VILSON TELEPHONE COMPANY INC. ZENDA TELEPHONE COMPANY INC.	897,118 84,294 18,116,493  24,888,608 634,518 33,725 16,577 19,449 38,892 12,940 19,936 25,592 23,727 7,840 32,914 32,167 5,003 15,013 194,937 163,874 77,216 18,337 9,892 18,106 55,821 51,275 21,929 63,848 1,015,411 28,441 19,970 2,995 84,384	940,514 93,315 18,980,056 27,260,177 656,752 34,988 16,278 22,523 39,845 13,805 23,486 30,272 27,112 8,972 35,343 52,162 5,188 16,788 215,066 170,336 84,298 19,155 10,350 20,710 56,794 52,393 25,233 65,704 1,030,142 28,441 19,761 3,134 88,223	1,122,222 133,170 21,517,440 30,924,495 710,343 41,665 17,376 24,584 56,035 14,842 25,664 30,609 27,112 9,211 43,235 56,377 5,902 17,726 241,898 186,197 82,831 31,769 11,041 19,966 72,136 71,325 33,358 78,771 1,037,480 28,441 20,020 3,259 88,223	1,261 149,171 24,158,945 34,078,800 623,499 46,050 17,837 25,795 88,558 16,774 27,637 40,049 31,325 10,811 54,048 56,769 6,917 21,778 210,285 197,035 133,066 31,267 14,178 25,010 88,037 65,352 37,440 66,166 1,343,474 35,172 21,921 3,643 89,531
351790 351888 355141 TOTAL 411317 411746 411761 411764 411777 411781 411785 411788 411801 411809 411814 411818 411826 411827 411818 411826 411827 411831 411833 411835 411840 411841 411842 411847 411849 411849 411849 411849 411849 411849 411849 411849 411849 411849 411849 411849 411849 411849 411849 411849 411849 411849 411849 411852 411957 412030	2 2 2 2 2 2 2 2 2 2 2 2 2 2 2 2 2 2 2 2	CONTEL OF KANSAS DBA CONTEL SYSTEM OF IOWA GRAND RIVER MUT. TEL. CORPIA NORTHWESTERN BELL-IA  KANSAS  THE UTC OF IOWA DBA UTC OF EASTERN KANSAS BLUE VALLEY TELEPHONE COMPANY CUNNINGHAM TELEPHONE COMPANY INC. GOLDEN BELT TELEPHONE ASSN. INC. H & B COMMUNICATIONS INC. HOME TELEPHONE COMPANY INC. J. B. N. TELEPHONE COMPANY INC. KANOKLA TEL. ASSOC. INC KS MADISON TEL. CO. INC KS MOUNDRIDGE TEL. CO. MUTUAL TELEPHONE COMPANY PEOPLES MUTUAL TEL. COKS PIONEER TELEPHONE ASSOCIATION INC. CRAW-KAN TELEPHONE COOP INC- KS RURAL TEL. SERVICE CO.,INC. S & T TEL. COOP. ASSN. S & A TEL. CO.,INC. SOUTH CENTRAL TEL. ASSN. INCKS SOUTHERN KANSAS TEL. CO.,INC. SUNFLOWER TEL. CO.,INC. TWIN VALLEY TEL. INCKS UNITED TELEPHONE ASSN. INC. UNITED TELEPHONE COMPANY INC. WILSON TELEPHONE COMPANY INC. THE UTC OF MO DBA UTC OF SE. KS TOTAH TELEPHONE CO. INC.	897,118 84,294 18,116,493  24,888,608 634,518 33,725 16,577 19,449 38,892 12,940 19,936 25,592 23,727 7,840 32,914 32,167 5,003 15,013 194,937 163,874 77,216 18,337 9,892 18,106 55,821 51,275 21,929 63,848 1,015,411 28,441 19,970 2,995 84,384 14,569	940,514 93,315 18,980,056 27,260,177 656,752 34,988 16,278 22,523 39,845 13,805 23,486 30,272 27,112 8,972 35,343 52,162 5,188 16,788 215,066 170,336 84,298 19,155 10,350 20,710 56,794 52,393 25,233 65,704 1,030,142 28,441 19,761 3,134 88,223 17,060	1,122,222 133,170 21,517,440 30,924,495 710,343 41,665 17,376 24,584 56,035 14,842 25,664 30,609 27,112 9,211 43,235 56,377 5,902 17,726 241,898 186,197 82,831 31,769 11,041 19,966 72,136 71,325 33,358 78,771 1,037,480 28,441 20,020 3,259 88,223 20,363	1,261 149,171 24,158,945 34,078,800 623,499 46,050 17,837 25,795 88,558 16,774 27,637 40,049 31,325 10,811 54,048 56,769 6,917 21,778 210,285 197,035 133,066 31,267 14,178 25,010 88,037 65,352 37,440 66,166 1,343,474 35,172 21,921 3,643 89,531 24,154
351790 351888 355141 TOTAL 411317 411746 411761 411764 411777 411781 411785 411785 411788 411807 411808 411809 411814 411817 411818 411826 411827 411829 411831 411833 411835 411840 411841 411842 411847 411842 411847 411849 411842 411847 411849 411852 411852 411857 411849 411852 411857 412030 415214	2 2 2 2 2 2 2 2 2 2 2 2 2 2 2 2 2 2 2	CONTEL OF KANSAS DBA CONTEL SYSTEM OF IOWA GRAND RIVER MUT. TEL. CORPIA NORTHWESTERN BELL-IA  KANSAS  THE UTC OF IOWA DBA UTC OF EASTERN KANSAS BLUE VALLEY TELEPHONE COMPANY CUNNINGHAM TELEPHONE CO. INC. ELKHART TELEPHONE COMPANY INC. GOLDEN BELT TELEPHONE ASSN. INC. H & B COMMUNICATIONS INC. HOME TELEPHONE COMPANY INC. J. B. N. TELEPHONE COMPANY INC. KANOKLA TEL. ASSOC. INC KS MADISON TEL. CO. INC KS MOUNDRIDGE TEL. CO. MUTUAL TELEPHONE COMPANY PEOPLES MUTUAL TEL. COKS PIONEER TELEPHONE ASSOCIATION INC. CRAW-KAN TELEPHONE COOP INC- KS RURAL TEL. SERVICE CO.,INC. S & T TEL. COOP. ASSN. S & A TEL. CO.,INC. SOUTH CENTRAL TEL. ASSN. INCKS SOUTHERN KANSAS TEL. CO.,INC. SUNFLOWER TELEPHONE ASSN. INC. UNITED TELEPHONE ASSN. INC. UNITED TELEPHONE CO OF KS WHEAT STATE TELEPHONE, INC. WILSON TELEPHONE COMPANY INC. ZENDA TELEPHONE COMPANY INC. ZENDA TELEPHONE COMPANY INC. THE UTC OF MO DBA UTC OF SE. KS TOTAH TELEPHONE CO. INC. SOUTHWESTERN BELL-KANSAS	897,118 84,294 18,116,493  24,888,608 634,518 33,725 16,577 19,449 38,892 12,940 19,936 25,592 23,727 7,840 32,914 32,167 5,003 15,013 194,937 163,874 77,216 18,337 9,892 18,106 55,821 51,275 21,929 63,848 1,015,411 28,441 19,970 2,995 84,384 14,569 22,129,309 38,613,777	940,514 93,315 18,980,056 27,260,177 656,752 34,988 16,278 22,523 39,845 13,805 23,486 30,272 27,112 8,972 35,343 52,162 5,188 16,788 215,066 170,336 84,298 19,155 10,350 20,710 56,794 52,393 25,233 65,704 1,030,142 28,441 19,761 3,134 88,223 17,060 24,369,862	1,122,222 133,170 21,517,440 30,924,495 710,343 41,665 17,376 24,584 56,035 14,842 25,664 30,609 27,112 9,211 43,235 56,377 5,902 17,726 241,898 186,197 82,831 31,769 11,041 19,966 72,136 71,325 33,358 78,771 1,037,480 28,441 20,020 3,259 88,223 20,363 27,816,734	1,261 149,171 24,158,945 34,078,800 623,499 46,050 17,837 25,795 88,558 16,774 27,637 40,049 31,325 10,811 54,048 56,769 6,917 21,778 210,285 197,035 133,066 31,267 14,178 25,010 88,037 65,352 37,440 66,166 1,343,474 35,172 21,921 3,643 89,531 24,154 30,625,221
351790 351888 355141 TOTAL 411317 411746 411761 411764 411777 411781 411785 411788 411807 411808 411809 411814 411817 411818 411826 411827 411829 411831 411833 411835 411840 411841 411842 411843 411843 411843 411844 411844 411844 411845 411847 411849 411852 411957 412030 415214	2 2 2 2 2 2 2 2 2 2 2 2 2 2 2 2 2 2 2 2	CONTEL OF KANSAS DBA CONTEL SYSTEM OF IOWA GRAND RIVER MUT. TEL. CORPIA NORTHWESTERN BELL-IA  KANSAS  THE UTC OF IOWA DBA UTC OF EASTERN KANSAS BLUE VALLEY TELEPHONE COMPANY CUNNINGHAM TELEPHONE COMPANY INC. GOLDEN BELT TELEPHONE ASSN. INC. H & B COMMUNICATIONS INC. HOME TELEPHONE COMPANY INC. J. B. N. TELEPHONE COMPANY INC. J. B. N. TELEPHONE COMPANY INC. KANOKLA TEL. ASSOC. INC KS MOLISON TEL. CO. INC KS MOUNDRIDGE TEL. CO. MUTUAL TELEPHONE COMPANY PEOPLES MUTUAL TEL. COKS PIONEER TELEPHONE ASSOCIATION INC. CRAW-KAN TELEPHONE COOP INC- KS RURAL TEL. SERVICE CO.,INC. S & T TEL. COOP. ASSN. S & A TEL. CO.,INC. SOUTH CENTRAL TEL. ASSN. INCKS SOUTHERN KANSAS TEL. CO.,INC. SUNFLOWER TELEPHONE ASSN. INC. UNITED TELEPHONE CO OF KS WHEAT STATE TELEPHONE, INC. WILSON TELEPHONE COMPANY INC. ZENDA TELEPHONE COMPANY INC. THE UTC OF MO DBA UTC OF SE. KS TOTAH TELEPHONE CO. INC. SOUTHWESTERN BELL-KANSAS	897,118 84,294 18,116,493  24,888,608 634,518 33,725 16,577 19,449 38,892 12,940 19,936 25,592 23,727 7,840 32,914 32,167 5,003 15,013 194,937 163,874 77,216 18,337 9,892 18,106 55,821 51,275 21,929 63,848 1,015,411 28,441 19,970 2,995 84,384 14,569 22,129,309	940,514 93,315 18,980,056 27,260,177 656,752 34,988 16,278 22,523 39,845 13,805 23,486 30,272 27,112 8,972 35,343 52,162 5,188 16,788 215,066 170,336 84,298 19,155 10,350 20,710 56,794 52,393 25,233 65,704 1,030,142 28,441 19,761 3,134 88,223 17,060 24,369,862	1,122,222 133,170 21,517,440 30,924,495 710,343 41,665 17,376 24,584 56,035 14,842 25,664 30,609 27,112 9,211 43,235 56,377 5,902 17,726 241,898 186,197 82,831 31,769 11,041 19,966 72,136 71,325 33,358 78,771 1,037,480 28,441 20,020 3,259 88,223 20,363 27,816,734	1,261 149,171 24,158,945 34,078,800 623,499 46,050 17,837 25,795 88,558 16,774 27,637 40,049 31,325 10,811 54,048 56,769 6,917 21,778 210,285 197,035 133,066 31,267 14,178 25,010 88,037 65,352 37,440 66,166 1,343,474 35,172 21,921 3,643 89,531 24,154 30,625,221

SACODE	TYPE	BY STUDY AREA (IN THOUSAN NAME	IDS) 1995	1996	1997	1998
260410	2	CONTEL KY, INC. DBA GTE KENTUCKY	1,270,416	1,661,196	2,041,446	2,214
260411	2	LESLIE COUNTY TEL. CO., INC.	194,757	201,501	189,931	200,369
265061 265182	1 1	CINCINNATI BELL-KENTUCKY	3,816,837 25,439,933	4,220,016	4,553,696 32,064,266	6,190,733 36,251,950
203182	1	SOUTH CENTRAL BELL-KENTUCKY	23,439,933	28,544,107	32,004,200	30,231,930
TOTAL		LOUISIANA	53,850,845	57,236,992	62,996,944	72,958,317
270423 270424	2 2	CENTRAL LOUISIANA TELEPHONE COMPANY CENTURY TEL. OF SOUTHEAST LA, INC.	345,382 259,033	371,298 257,081	384,803 268,905	396,925 306,643
270425	2	CAMERON TEL. CO LA	152,306	158,709	175,464	171,462
270427	2	CENTURY TEL. OF CHATHAM, INC.	24,270	24,863	25,004	29,642
270429 270430	2 2	EAST ASCENSION TEL. CO. ELIZABETH TEL. CO., INC.	627,843 53,576	682,143 59,043	741,352 65,716	830,226 69,775
270431	2 2 2	CADDOAN TELEPHONE COMPANY	154,095	178,475	186,459	192,924
270433 270434	2 2	LAFOURCHE TEL. CO. CENTURY TEL. OF EVANGELINE, INC.	197,815 650,256	216,632 734,254	251,484 779,563	299,408 919,978
270435	2 2	NORTHEAST LOUISIANA TEL. CO., INC.	25,200	26,870	27,688	29,561
270436	2	CENTURY TEL. OF NORTH LOUISIANA, INC.	141,607	145,081	150,449	158,219
270438 270439	2 2	RESERVE TEL. CO. CENTURY TELEPHONE OF RINGGOLD, INC.	106,662 0	108,977 0	116,382 35,708	119,546 39,079
270440	2 2	CENTURY TEL. CO. OF EAST LA	53,168	63,034	65,725	62,065
270441 270442	2 2	STAR TEL. CO., INC. CENTURY TEL. OF SOUTHWEST LA, INC.	0 82,029	106,228 91,136	116,600 95,705	132,944 102,815
275183	1	SOUTH CENTRAL BELL-LA	50,977,602	54,013,170	59,509,937	69,097,106
TOTAL		MAINE	9.891.698	10,979,835	12,565,998	14,492,276
100002	2	BRYANT POND TEL. CO.	0	0	0	74,449
100003	2 2	LINCOLNVILLE TEL. CO.	111,825	122,891	122,751	146,399
100004 100007	2	CHINA TEL. CO. ISLAND TEL. CO.	35,671 4,535	40,709 4,825	43,295 4,885	46,878 5,062
100010	2	HAMPDEN TEL. CO.	44,240	47,988	50,383	53,785
100011 100024	2 2	HARTLAND & ST. ALBANS TEL. CO. SOMERSET TEL. CO.	34,734 112,070	42,455 127,427	43,911 182,412	48,518 194,295
100024	$\frac{2}{2}$	STANDISH TEL. CO.	242,552	264,027	206,215	231,715
100027	2 2	UNION RIVER TEL. CO.	9,868	10,188	10,311	10,904
100029 100031	2 2	UNITY TEL. CO., INC. WARREN TEL. CO.	46,563 23,011	52,128 24,057	65,776 24,521	67,444 30,114
100031	$\frac{2}{2}$	WEST PENOBSCOT TEL. & TEL. CO.	22,645	26,830	28,344	39,860
103313	2	MAINE (CONT.) NORTHLAND TEL. CO. OF MAINE	233,029	256,549	297,049	378,326
103315	2	MID MAINE TELECOM, INC.	59,643	65,610	76,731	84,976
105111	1	NEW ENGLAND TELMAINE	8,911,312	9,894,151	11,409,413	13,079,550
TOTAL		MARYLAND	74,981,367	77,973,043	80,239,715	86,488,735
	1					
TOTAL 185030 TOTAL	1	MARYLAND C & P TEL. CO. OF MD MASSACHUSETTS	74,981,367 74,981,367 75,413,994	77,973,043 77,973,043 77,798,381	80,239,715 80,239,715 85,712,969	86,488,735 86,488,735 93,214,590
TOTAL 185030 TOTAL 110037	1 2	MARYLAND C & P TEL. CO. OF MD  MASSACHUSETTS RICHMOND TEL. CO.	74,981,367 74,981,367 75,413,994 15,731	77,973,043 77,973,043 77,798,381 17,577	80,239,715 80,239,715 85,712,969 13,727	86,488,735 86,488,735 93,214,590 21,388
TOTAL 185030 TOTAL 110037 115112	1	MARYLAND C & P TEL. CO. OF MD  MASSACHUSETTS RICHMOND TEL. CO. NEW ENGLAND TELMA	74,981,367 74,981,367 75,413,994 15,731 75,398,263	77,973,043 77,973,043 77,798,381 17,577 77,780,804	80,239,715 80,239,715 85,712,969 13,727 85,699,242	86,488,735 86,488,735 93,214,590 21,388 93,193,202
TOTAL 185030 TOTAL 110037 115112 TOTAL	2	MARYLAND C & P TEL. CO. OF MD  MASSACHUSETTS RICHMOND TEL. CO. NEW ENGLAND TELMA  MICHIGAN	74,981,367 74,981,367 75,413,994 15,731 75,398,263 103,993,776	77,973,043 77,973,043 77,798,381 17,577 77,780,804 111,402,229	80,239,715 80,239,715 85,712,969 13,727 85,699,242 117,193,819	86,488,735 86,488,735 93,214,590 21,388 93,193,202 123,069,683
TOTAL 185030 TOTAL 110037 115112	1 2 1 2 2 2	MARYLAND C & P TEL. CO. OF MD  MASSACHUSETTS RICHMOND TEL. CO. NEW ENGLAND TELMA	74,981,367 74,981,367 75,413,994 15,731 75,398,263	77,973,043 77,973,043 77,798,381 17,577 77,780,804	80,239,715 80,239,715 85,712,969 13,727 85,699,242 117,193,819 407,883 0	86,488,735 86,488,735 93,214,590 21,388 93,193,202 123,069,683 432,308 99,642
TOTAL 185030  TOTAL 110037 115112  TOTAL 310671 310672 310677	1 2 1 2 2 2 2 2	MARYLAND C & P TEL. CO. OF MD  MASSACHUSETTS RICHMOND TEL. CO. NEW ENGLAND TELMA  MICHIGAN CENTURY TEL. MIDWEST, INC. COMM. CORP. OF MICHIGAN ISLAND TEL. CO.	74,981,367 74,981,367 75,413,994 15,731 75,398,263 103,993,776 359,037 0 6,829	77,973,043 77,973,043 77,798,381 17,577 77,780,804 111,402,229 395,565 0 7,261	80,239,715 80,239,715 85,712,969 13,727 85,699,242 117,193,819 407,883 0 7,893	86,488,735 86,488,735 93,214,590 21,388 93,193,202 123,069,683 432,308 99,642 9,595
TOTAL 185030  TOTAL 110037 115112  TOTAL 310671 310672 310677 310679	1 2 1 2 2 2 2 2 2	MARYLAND C & P TEL. CO. OF MD  MASSACHUSETTS RICHMOND TEL. CO. NEW ENGLAND TELMA  MICHIGAN CENTURY TEL. MIDWEST, INC. COMM. CORP. OF MICHIGAN ISLAND TEL. CO. BLOOMINGDALE TEL. CO.	74,981,367 74,981,367 75,413,994 15,731 75,398,263 103,993,776 359,037 0 6,829 21,063	77,973,043 77,973,043 77,798,381 17,577 77,780,804 111,402,229 395,565 0 7,261 22,403	80,239,715 80,239,715 85,712,969 13,727 85,699,242 117,193,819 407,883 0 7,893 24,876	86,488,735 86,488,735 93,214,590 21,388 93,193,202 123,069,683 432,308 99,642 9,595 26,396
TOTAL 185030  TOTAL 110037 115112  TOTAL 310671 310672 310677 310680 310680 310682	1 2 1 2 2 2 2 2 2 2 2	MARYLAND C & P TEL. CO. OF MD  MASSACHUSETTS RICHMOND TEL. CO. NEW ENGLAND TELMA  MICHIGAN CENTURY TEL. MIDWEST, INC. COMM. CORP. OF MICHIGAN ISLAND TEL. CO. BLOOMINGDALE TEL. CO. CHIPPEWA COUNTY TEL. CO. C, C & S TELCO, INC MICHIGAN	74,981,367 74,981,367 75,413,994 15,731 75,398,263 103,993,776 359,037 0 6,829 21,063 12,798 286,099	77,973,043 77,973,043 77,798,381 17,577 77,780,804 111,402,229 395,565 0 7,261 22,403 14,730 311,243	80,239,715 80,239,715 85,712,969 13,727 85,699,242 117,193,819 407,883 0 7,893 24,876 18,723 354,499	86,488,735 86,488,735 93,214,590 21,388 93,193,202 123,069,683 432,308 99,642 9,595 26,396 17,494 426,525
TOTAL 185030  TOTAL 110037 115112  TOTAL 310671 310672 310677 310679 310680 310682 310683	1 2 1 2 2 2 2 2 2 2 2 2 2 2 2 2 2 2 2	MARYLAND C & P TEL. CO. OF MD  MASSACHUSETTS RICHMOND TEL. CO. NEW ENGLAND TELMA  MICHIGAN CENTURY TEL. MIDWEST, INC. COMM. CORP. OF MICHIGAN ISLAND TEL. CO. BLOOMINGDALE TEL. CO. CHIPPEWA COUNTY TEL. CO. C, C & S TELCO, INC MICHIGAN CARR TEL. CO.	74,981,367 74,981,367 75,413,994 15,731 75,398,263 103,993,776 359,037 0 6,829 21,063 12,798 286,099 11,210	77,973,043 77,973,043 77,798,381 17,577 77,780,804 111,402,229 395,565 0 7,261 22,403 14,730 311,243 11,031	80,239,715 80,239,715 85,712,969 13,727 85,699,242 117,193,819 407,883 0 7,893 24,876 18,723 354,499 11,497	86,488,735 86,488,735 93,214,590 21,388 93,193,202 123,069,683 432,308 99,642 9,595 26,396 17,494 426,525 10,801
TOTAL 185030  TOTAL 110037 115112  TOTAL 310671 310672 310677 310680 310680 310682 310683 310685 310685	1 2 1 2 2 2 2 2 2 2 2 2 2 2 2 2 2 2 2 2	MARYLAND C & P TEL. CO. OF MD  MASSACHUSETTS RICHMOND TEL. CO. NEW ENGLAND TELMA  MICHIGAN CENTURY TEL. MIDWEST, INC. COMM. CORP. OF MICHIGAN ISLAND TEL. CO. BLOOMINGDALE TEL. CO. CHIPPEWA COUNTY TEL. CO. C, C & S TELCO, INC MICHIGAN CARR TEL. CO. CHATHAM TEL. COMI CENTURYTEL OF UPPER MICHIGAN	74,981,367 74,981,367 75,413,994 15,731 75,398,263 103,993,776 359,037 0 6,829 21,063 12,798 286,099 11,210 33,029 0	77,973,043 77,973,043 77,798,381 17,577 77,780,804 111,402,229 395,565 0 7,261 22,403 14,730 311,243 11,031 34,282 0	80,239,715 80,239,715 85,712,969 13,727 85,699,242 117,193,819 407,883 0 7,893 24,876 18,723 354,499 11,497 34,305 0	86,488,735 86,488,735 93,214,590 21,388 93,193,202 123,069,683 432,308 99,642 9,595 26,396 17,494 426,525 10,801 34,127 208,956
TOTAL 185030  TOTAL 110037 115112  TOTAL 310671 310672 310677 310680 310682 310683 310685 310689 310689	1 2 1 2 2 2 2 2 2 2 2 2 2 2 2 2 2 2 2 2	MARYLAND C & P TEL. CO. OF MD  MASSACHUSETTS RICHMOND TEL. CO. NEW ENGLAND TELMA  MICHIGAN CENTURY TEL. MIDWEST, INC. COMM. CORP. OF MICHIGAN ISLAND TEL. CO. BLOOMINGDALE TEL. CO. CHIPPEWA COUNTY TEL. CO. C, C & S TELCO, INC MICHIGAN CARR TEL. CO. CHATHAM TEL. COMI CENTURYTEL OF UPPER MICHIGAN DEERFIELD FARMERS TEL. CO.	74,981,367 74,981,367 74,981,367 75,413,994 15,731 75,398,263 103,993,776 359,037 0 6,829 21,063 12,798 286,099 11,210 33,029 0 35,935	77,973,043 77,973,043 77,798,381 17,577 77,780,804 111,402,229 395,565 0 7,261 22,403 14,730 311,243 11,031 34,282 0 39,274	80,239,715 80,239,715 85,712,969 13,727 85,699,242 117,193,819 407,883 0 7,893 24,876 18,723 354,499 11,497 34,305 0 41,738	86,488,735 86,488,735 93,214,590 21,388 93,193,202 123,069,683 432,308 99,642 9,595 26,396 17,494 426,525 10,801 34,127 208,956 44,388
TOTAL 185030  TOTAL 110037 115112  TOTAL 310671 310672 310677 310680 310682 310683 310685 310689 310689 310691 310695	1 2 1 2 2 2 2 2 2 2 2 2 2 2 2 2 2 2 2 2	MARYLAND C & P TEL. CO. OF MD  MASSACHUSETTS RICHMOND TEL. CO. NEW ENGLAND TELMA  MICHIGAN CENTURY TEL. MIDWEST, INC. COMM. CORP. OF MICHIGAN ISLAND TEL. CO. BLOOMINGDALE TEL. CO. CHIPPEWA COUNTY TEL. CO. C, C & S TELCO, INC MICHIGAN CARR TEL. CO. CHATHAM TEL. COMI CENTURYTEL OF UPPER MICHIGAN DEERFIELD FARMERS TEL. CO. GTE NORTH INC MICHIGAN	74,981,367 74,981,367 74,981,367 75,413,994 15,731 75,398,263 103,993,776 359,037 0 6,829 21,063 12,798 286,099 11,210 33,029 0 35,935 8,694,376	77,973,043 77,973,043 77,798,381 17,577 77,780,804 111,402,229 395,565 0 7,261 22,403 14,730 311,243 11,031 34,282 0	80,239,715 80,239,715 85,712,969 13,727 85,699,242 117,193,819 407,883 0 7,893 24,876 18,723 354,499 11,497 34,305 0 41,738 9,938,116	86,488,735 86,488,735 93,214,590 21,388 93,193,202 123,069,683 432,308 99,642 9,595 26,396 17,494 426,525 10,801 34,127 208,956
TOTAL 185030  TOTAL 110037 115112  TOTAL 310671 310672 310677 310680 310682 310683 310685 310689 310691 310695 310702 310704	1 2 1 2 2 2 2 2 2 2 2 2 2 2 2 2 2 2 2 2	MARYLAND C & P TEL. CO. OF MD  MASSACHUSETTS RICHMOND TEL. CO. NEW ENGLAND TELMA  MICHIGAN CENTURY TEL. MIDWEST, INC. COMM. CORP. OF MICHIGAN ISLAND TEL. CO. BLOOMINGDALE TEL. CO. CHIPPEWA COUNTY TEL. CO. C, C & S TELCO, INC MICHIGAN CARR TEL. CO. CHATHAM TEL. COMI CENTURYTEL OF UPPER MICHIGAN DEERFIELD FARMERS TEL. CO. GTE NORTH INC MICHIGAN CENTURY TEL. OF MICHIGAN CENTURY TEL. OF MICHIGAN CENTURY TEL. OF MICHIGAN CENTURY TEL. OF MICHIGAN ACE TEL. CO. OF MI, INC.	74,981,367 74,981,367 74,981,367 75,413,994 15,731 75,398,263 103,993,776 359,037 0 6,829 21,063 12,798 286,099 11,210 33,029 0 35,935 8,694,376 643,660 69,733	77,973,043 77,973,043 77,798,381 17,577 77,780,804 111,402,229 395,565 0 7,261 22,403 14,730 311,243 11,031 34,282 0 39,274 9,201,994 701,359 76,416	80,239,715 80,239,715 85,712,969 13,727 85,699,242 117,193,819 407,883 0 7,893 24,876 18,723 354,499 11,497 34,305 0 41,738 9,938,116 728,227 79,620	86,488,735 86,488,735 93,214,590 21,388 93,193,202 123,069,683 432,308 99,642 9,595 26,396 17,494 426,525 10,801 34,127 208,956 44,388 10,745,926 779,422 85,521
TOTAL 185030  TOTAL 110037 115112  TOTAL 310671 310672 310677 310680 310682 310683 310685 310685 310691 310695 310704 310711	1 2 1 2 2 2 2 2 2 2 2 2 2 2 2 2 2 2 2 2	MARYLAND C & P TEL. CO. OF MD  MASSACHUSETTS RICHMOND TEL. CO. NEW ENGLAND TELMA  MICHIGAN CENTURY TEL. MIDWEST, INC. COMM. CORP. OF MICHIGAN ISLAND TEL. CO. BLOOMINGDALE TEL. CO. CHIPPEWA COUNTY TEL. CO. C, C & S TELCO, INC MICHIGAN CARR TEL. CO. CHATHAM TEL. COMI CENTURYTEL OF UPPER MICHIGAN DEERFIELD FARMERS TEL. CO. GTE NORTH INC MICHIGAN CENTURY TEL. OF MICHIGAN CENTURY TEL. OF MICHIGAN CENTURY TEL. OF MICHIGAN CENTURY TEL. CO. OF MI, INC. ACE TEL. CO. OF MI, INC. MIDWAY TEL. CO.	74,981,367 74,981,367 74,981,367 75,413,994 15,731 75,398,263 103,993,776 359,037 0 6,829 21,063 12,798 286,099 11,210 33,029 0 35,935 8,694,376 643,660 69,733 10,313	77,973,043 77,973,043 77,798,381 17,577 77,780,804 111,402,229 395,565 0 7,261 22,403 14,730 311,243 11,031 34,282 0 39,274 9,201,994 701,359 76,416 9,072	80,239,715 80,239,715 85,712,969 13,727 85,699,242 117,193,819 407,883 0 7,893 24,876 18,723 354,499 11,497 34,305 0 41,738 9,938,116 728,227 79,620 9,503	86,488,735 86,488,735 93,214,590 21,388 93,193,202 123,069,683 432,308 99,642 9,595 26,396 17,494 426,525 10,801 34,127 208,956 44,388 10,745,926 779,422 85,521 10,382
TOTAL 185030  TOTAL 110037 115112  TOTAL 310671 310672 310677 310680 310682 310683 310685 310685 310691 310695 310702 310704 310711 310713	1 2 1 2 2 2 2 2 2 2 2 2 2 2 2 2 2 2 2 2	MARYLAND C & P TEL. CO. OF MD  MASSACHUSETTS RICHMOND TEL. CO. NEW ENGLAND TELMA  MICHIGAN CENTURY TEL. MIDWEST, INC. COMM. CORP. OF MICHIGAN ISLAND TEL. CO. BLOOMINGDALE TEL. CO. CHIPPEWA COUNTY TEL. CO. C, C & S TELCO, INC MICHIGAN CARR TEL. CO. CHATHAM TEL. COMI CENTURYTEL OF UPPER MICHIGAN DEERFIELD FARMERS TEL. CO. GTE NORTH INC MICHIGAN CENTURY TEL. OF MICHIGAN CENTURY TEL. OF MICHIGAN, INC. ACE TEL. CO. OF MI, INC. MIDWAY TEL. CO. HIAWATHA TEL. CO. OGDEN TEL. CO.	74,981,367 74,981,367 74,981,367 75,413,994 15,731 75,398,263 103,993,776 0 6,829 21,063 12,798 286,099 11,210 33,029 0 35,935 8,694,376 643,660 69,733 10,313 57,345 7,242	77,973,043 77,973,043 77,798,381 17,577 77,780,804 111,402,229 395,565 0 7,261 22,403 14,730 311,243 11,031 34,282 0 39,274 9,201,994 701,359 76,416 9,072 58,682 7,602	80,239,715 80,239,715 85,712,969 13,727 85,699,242 117,193,819 407,883 0 7,893 24,876 18,723 354,499 11,497 34,305 0 41,738 9,938,116 728,227 79,620 9,503 61,786 8,105	86,488,735 86,488,735 93,214,590 21,388 93,193,202 123,069,683 432,308 99,642 9,595 26,396 17,494 426,525 10,801 34,127 208,956 44,388 10,745,926 779,422 85,521 10,382 63,952 7,899
TOTAL 185030  TOTAL 110037 115112  TOTAL 310671 310672 310677 310680 310682 310683 310685 310689 310691 310691 310704 310711 310711 310713 310714	1 2 1 2 2 2 2 2 2 2 2 2 2 2 2 2 2 2 2 2	MARYLAND C & P TEL. CO. OF MD  MASSACHUSETTS RICHMOND TEL. CO. NEW ENGLAND TELMA  MICHIGAN CENTURY TEL. MIDWEST, INC. COMM. CORP. OF MICHIGAN ISLAND TEL. CO. BLOOMINGDALE TEL. CO. CHIPPEWA COUNTY TEL. CO. C, C & S TELCO, INC MICHIGAN CARR TEL. CO. CHATHAM TEL. COMI CENTURYTEL OF UPPER MICHIGAN DEERFIELD FARMERS TEL. CO. GTE NORTH INC MICHIGAN CENTURY TEL. OF MICHIGAN CENTURY TEL. OF MICHIGAN CENTURY TEL. OF MICHIGAN CENTURY TEL. OF MICHIGAN CONTURY TEL. CO. HIAWATHA TEL. CO. OGDEN TEL. CO. ONTONAGON COUNTY TEL. CO.	74,981,367 74,981,367 74,981,367 75,413,994 15,731 75,398,263 103,993,776 359,037 0 6,829 21,063 12,798 286,099 11,210 33,029 0 35,935 8,694,376 643,660 69,733 10,313 57,345 7,242 58,440	77,973,043 77,973,043 77,973,043 77,798,381 17,577 77,780,804 111,402,229 395,565 0 7,261 22,403 14,730 311,243 11,031 34,282 0 39,274 9,201,994 701,359 76,416 9,072 58,682 7,602 50,142	80,239,715 80,239,715 85,712,969 13,727 85,699,242 117,193,819 407,883 0 7,893 24,876 18,723 354,499 11,497 34,305 0 41,738 9,938,116 728,227 79,620 9,503 61,786 8,105 47,970	86,488,735 86,488,735 93,214,590 21,388 93,193,202 123,069,683 432,308 99,642 9,595 26,396 17,494 426,525 10,801 34,127 208,956 44,388 10,745,926 778,521 10,382 63,952 7,899 47,234
TOTAL 185030  TOTAL 110037 115112  TOTAL 310671 310672 310677 310680 310682 310683 310685 310689 310691 310695 310702 310704 310711 310713 310714 310717 310720 310720	1 2 1 2 2 2 2 2 2 2 2 2 2 2 2 2 2 2 2 2	MARYLAND C & P TEL. CO. OF MD  MASSACHUSETTS RICHMOND TEL. CO. NEW ENGLAND TELMA  MICHIGAN CENTURY TEL. MIDWEST, INC. COMM. CORP. OF MICHIGAN ISLAND TEL. CO. BLOOMINGDALE TEL. CO. C, C & S TELCO, INC MICHIGAN CARR TEL. CO. CHATHAM TEL. COMI CENTURYTEL OF UPPER MICHIGAN DEERFIELD FARMERS TEL. CO. GTE NORTH INC MICHIGAN CENTURY TEL. OF MICHIGAN CENTURY TEL. OF MICHIGAN CENTURY TEL. CO. HIAWATHA TEL. CO. HIAWATHA TEL. CO. OGDEN TEL. CO. ONTONAGON COUNTY TEL. CO. PENINSULA TEL. COMI PIGEON TEL. CO.	74,981,367 74,981,367 74,981,367 75,413,994 15,731 75,398,263 103,993,776 0 6,829 21,063 12,798 286,099 11,210 33,029 0 35,935 8,694,376 643,660 69,733 10,313 57,345 7,242	77,973,043 77,973,043 77,798,381 17,577 77,780,804 111,402,229 395,565 0 7,261 22,403 14,730 311,243 11,031 34,282 0 39,274 9,201,994 701,359 76,416 9,072 58,682 7,602	80,239,715 80,239,715 85,712,969 13,727 85,699,242 117,193,819 407,883 0 7,893 24,876 18,723 354,499 11,497 34,305 0 41,738 9,938,116 728,227 79,620 9,503 61,786 8,105	86,488,735 86,488,735 93,214,590 21,388 93,193,202 123,069,683 432,308 99,642 9,595 26,396 17,494 426,525 10,801 34,127 208,956 44,388 10,745,926 779,422 85,521 10,382 63,952 7,899
TOTAL 185030  TOTAL 110037 115112  TOTAL 310671 310672 310677 310689 310682 310683 310685 310689 310691 310695 310702 310704 310711 310713 310714 310717 310720 310721 310726	1 2 1 2 2 2 2 2 2 2 2 2 2 2 2 2 2 2 2 2	MARYLAND C & P TEL. CO. OF MD  MASSACHUSETTS RICHMOND TEL. CO. NEW ENGLAND TELMA  MICHIGAN CENTURY TEL. MIDWEST, INC. COMM. CORP. OF MICHIGAN ISLAND TEL. CO. BLOOMINGDALE TEL. CO. CHIPPEWA COUNTY TEL. CO. C, C & S TELCO, INC MICHIGAN CARR TEL. CO. CHATHAM TEL. COMI CENTURYTEL OF UPPER MICHIGAN DEERFIELD FARMERS TEL. CO. GTE NORTH INC MICHIGAN CENTURY TEL. OF MICHIGAN CENTURY TEL. OF MICHIGAN, INC. ACE TEL. CO. OF MI, INC. MIDWAY TEL. CO. HIAWATHA TEL. CO. OGDEN TEL. CO. ONTONAGON COUNTY TEL. CO. PENINSULA TEL. COMI PIGEON TEL. CO. SHIAWASSEE TEL. CO.	74,981,367 74,981,367 74,981,367 75,413,994 15,731 75,398,263 103,993,776 6,829 21,063 12,798 286,099 11,210 33,029 0 35,935 8,694,376 643,660 69,733 10,313 57,345 7,242 58,440 14,777 8,851 0	77,973,043 77,973,043 77,973,043 77,798,381 17,577 77,780,804 111,402,229 395,565 0 7,261 22,403 14,730 311,243 11,031 34,282 0 39,274 9,201,994 701,359 76,416 9,072 58,682 7,602 50,142 16,621 10,038 0	80,239,715 80,239,715 85,712,969 13,727 85,699,242 117,193,819 407,883 0 7,893 24,876 18,723 354,499 11,497 34,305 0 41,738 9,938,116 728,227 79,620 9,503 61,786 8,105 47,970 17,454 10,864	86,488,735 86,488,735 93,214,590 21,388 93,193,202 123,069,683 432,308 99,642 9,595 26,396 17,494 426,525 10,801 34,127 208,956 44,388 10,745,926 779,422 85,521 10,382 63,952 7,899 47,234 18,772 11,679 109,417
TOTAL 185030  TOTAL 110037 115112  TOTAL 310671 310672 310677 310680 310682 310683 310685 310689 310691 310695 310704 310711 310711 310713 310714 310717 310720 310721 310726 310728	1 2 1 2 2 2 2 2 2 2 2 2 2 2 2 2 2 2 2 2	MARYLAND C & P TEL. CO. OF MD  MASSACHUSETTS RICHMOND TEL. CO. NEW ENGLAND TELMA  MICHIGAN CENTURY TEL. MIDWEST, INC. COMM. CORP. OF MICHIGAN ISLAND TEL. CO. BLOOMINGDALE TEL. CO. CHIPPEWA COUNTY TEL. CO. C, C & S TELCO, INC MICHIGAN CARR TEL. CO. CHATHAM TEL. COMI CENTURYTEL OF UPPER MICHIGAN DEERFIELD FARMERS TEL. CO. GTE NORTH INC MICHIGAN CENTURY TEL. OF MICHIGAN CENTURY TEL. OF MICHIGAN CENTURY TEL. CO. MIDWAY TEL. CO. HIAWATHA TEL. CO. OGDEN TEL. CO. ONTONAGON COUNTY TEL. CO. PENINSULA TEL. COMI PIGEON TEL. CO. SHIAWASSEE TEL. CO. SPRINGPORT TEL. CO.	74,981,367 74,981,367 74,981,367 75,413,994 15,731 75,398,263 103,993,776 359,037 0 6,829 21,063 12,798 286,099 11,210 33,029 0 35,935 8,694,376 643,660 69,733 10,313 57,345 7,242 58,440 14,777 8,851 0 5,288	77,973,043 77,973,043 77,973,043 77,798,381 17,577 77,780,804 111,402,229 395,565 0 7,261 22,403 14,730 311,243 11,031 34,282 0 39,274 9,201,994 701,359 76,416 9,072 58,682 7,602 50,142 16,621 10,038 0 5,496	80,239,715 80,239,715 85,712,969 13,727 85,699,242 117,193,819 407,883 0 7,893 24,876 18,723 354,499 11,497 34,305 0 41,738 9,938,116 728,227 79,620 9,503 61,786 8,105 47,970 17,454 10,864	86,488,735 86,488,735 93,214,590 21,388 93,193,202 123,069,683 432,308 99,642 9,595 26,396 17,494 426,525 10,801 34,127 208,956 44,388 10,745,926 779,422 85,521 10,382 63,952 7,899 47,234 18,772 11,679 109,417 6,746
TOTAL 185030  TOTAL 110037 115112  TOTAL 310671 310672 310677 310689 310682 310683 310685 310689 310691 310695 310704 310711 310714 310714 310714 310714 310714 310714 310714 310714 310714 310714 310720 310720 310721 310726 310728 310732	1 2 1 2 2 2 2 2 2 2 2 2 2 2 2 2 2 2 2 2	MARYLAND C & P TEL. CO. OF MD  MASSACHUSETTS RICHMOND TEL. CO. NEW ENGLAND TELMA  MICHIGAN  CENTURY TEL. MIDWEST, INC. COMM. CORP. OF MICHIGAN ISLAND TEL. CO. BLOOMINGDALE TEL. CO. CHIPPEWA COUNTY TEL. CO. C, C & S TELCO, INC MICHIGAN CARR TEL. CO. CHATHAM TEL. COMI CENTURYTEL OF UPPER MICHIGAN DEERFIELD FARMERS TEL. CO. GTE NORTH INC MICHIGAN CENTURY TEL. OF MICHIGAN CENTURY TEL. OF MICHIGAN CENTURY TEL. CO. MIDWAY TEL. CO. HIAWATHA TEL. CO. OGDEN TEL. CO. OTONAGON COUNTY TEL. CO. PENINSULA TEL. CO. SPRINGPORT TEL. CO. SPRINGPORT TEL. CO. UPPER PENINSULA TEL. CO. WALDRON TEL. CO. WALDRON TEL. CO.	74,981,367 74,981,367 74,981,367 75,413,994 15,731 75,398,263 103,993,776 359,037 0 6,829 21,063 12,798 286,099 11,210 33,029 0 35,935 8,694,376 643,660 69,733 10,313 57,345 7,242 58,440 14,777 8,851 0 5,288 53,300 7,852	77,973,043 77,973,043 77,973,043 77,798,381 17,577 77,780,804 111,402,229 395,565 0 7,261 22,403 14,730 311,243 11,031 34,282 0 39,274 9,201,994 701,359 76,416 9,072 58,682 7,602 50,142 16,621 10,038 0 5,496 58,389 8,246	80,239,715 80,239,715 85,712,969 13,727 85,699,242 117,193,819 407,883 0 7,893 24,876 18,723 354,499 11,497 34,305 0 41,738 9,938,116 728,227 79,620 9,503 61,786 8,105 47,970 17,454 10,864 0 5,914 61,253 8,561	86,488,735 86,488,735 93,214,590 21,388 93,193,202 123,069,683 432,308 99,642 9,595 26,396 17,494 426,525 10,801 34,127 208,956 44,388 10,745,926 779,422 85,521 10,382 63,952 7,899 47,234 18,772 11,679 109,417 6,746 68,484 9,416
TOTAL 185030  TOTAL 110037 115112  TOTAL 310671 310672 310677 310680 310682 310683 310685 310689 310691 310695 310702 310714 310717 310713 310714 310717 310720 310724 310728 310728 310728 310728 310728 310734 310737	1 2 1 2 2 2 2 2 2 2 2 2 2 2 2 2 2 2 2 2	MARYLAND C & P TEL. CO. OF MD  MASSACHUSETTS RICHMOND TEL. CO. NEW ENGLAND TELMA  MICHIGAN CENTURY TEL. MIDWEST, INC. COMM. CORP. OF MICHIGAN ISLAND TEL. CO. BLOOMINGDALE TEL. CO. C, C & S TELCO, INC MICHIGAN CARR TEL. CO. CHATHAM TEL. COMI CENTURYTEL OF UPPER MICHIGAN DEERFIELD FARMERS TEL. CO. GTE NORTH INC MICHIGAN CENTURY TEL. OF MICHIGAN CENTURY TEL. OF MICHIGAN CENTURY TEL. CO. HIAWATHA TEL. CO. HIAWATHA TEL. CO. OGDEN TEL. CO. SHIAWASSEE TEL. CO. SPRINGPORT TEL. CO. SPRINGPORT TEL. CO. UPPER PENINSULA TEL. CO. WALDRON TEL. CO. WINN TEL. CO. WINN TEL. CO. WINN TEL. CO. WINN TEL. CO.	74,981,367 74,981,367 74,981,367 75,413,994 15,731 75,398,263 103,993,776 359,037 0 6,829 21,063 12,798 286,099 11,210 33,029 0 35,935 8,694,376 643,660 69,733 10,313 57,345 7,242 58,440 14,777 8,851 0 5,288 53,300 7,852 9,515	77,973,043 77,973,043 77,973,043 77,798,381 17,577 77,780,804 111,402,229 395,565 0 7,261 22,403 14,730 311,243 11,031 34,282 0 39,274 9,201,994 701,359 76,416 9,072 58,682 7,602 50,142 16,621 10,038 0 5,496 58,389 8,246 9,984	80,239,715 80,239,715 80,239,715 85,712,969 13,727 85,699,242 117,193,819 407,883 0 7,893 24,876 18,723 354,499 11,497 34,305 0 41,738 9,938,116 728,227 79,620 9,503 61,786 8,105 47,970 17,454 10,864 0 5,914 61,253 8,561 10,528	86,488,735 86,488,735 93,214,590 21,388 93,193,202 123,069,683 432,308 99,642 9,595 26,396 17,494 426,525 10,801 34,127 208,956 44,388 10,745,926 779,422 85,521 10,382 63,952 7,899 47,234 18,772 11,679 109,417 6,746 68,484 9,416 11,491
TOTAL 185030  TOTAL 110037 115112  TOTAL 310671 310672 310677 310689 310682 310683 310685 310689 310691 310695 310704 310711 310714 310714 310714 310714 310714 310714 310714 310714 310714 310714 310720 310720 310721 310726 310728 310732	1 2 1 2 2 2 2 2 2 2 2 2 2 2 2 2 2 2 2 2	MARYLAND C & P TEL. CO. OF MD  MASSACHUSETTS RICHMOND TEL. CO. NEW ENGLAND TELMA  MICHIGAN  CENTURY TEL. MIDWEST, INC. COMM. CORP. OF MICHIGAN ISLAND TEL. CO. BLOOMINGDALE TEL. CO. CHIPPEWA COUNTY TEL. CO. C, C & S TELCO, INC MICHIGAN CARR TEL. CO. CHATHAM TEL. COMI CENTURYTEL OF UPPER MICHIGAN DEERFIELD FARMERS TEL. CO. GTE NORTH INC MICHIGAN CENTURY TEL. OF MICHIGAN CENTURY TEL. OF MICHIGAN CENTURY TEL. CO. MIDWAY TEL. CO. HIAWATHA TEL. CO. OGDEN TEL. CO. OTONAGON COUNTY TEL. CO. PENINSULA TEL. CO. SPRINGPORT TEL. CO. SPRINGPORT TEL. CO. UPPER PENINSULA TEL. CO. WALDRON TEL. CO. WALDRON TEL. CO.	74,981,367 74,981,367 74,981,367 75,413,994 15,731 75,398,263 103,993,776 359,037 0 6,829 21,063 12,798 286,099 11,210 33,029 0 35,935 8,694,376 643,660 69,733 10,313 57,345 7,242 58,440 14,777 8,851 0 5,288 53,300 7,852	77,973,043 77,973,043 77,973,043 77,798,381 17,577 77,780,804 111,402,229 395,565 0 7,261 22,403 14,730 311,243 11,031 34,282 0 39,274 9,201,994 701,359 76,416 9,072 58,682 7,602 50,142 16,621 10,038 0 5,496 58,389 8,246	80,239,715 80,239,715 85,712,969 13,727 85,699,242 117,193,819 407,883 0 7,893 24,876 18,723 354,499 11,497 34,305 0 41,738 9,938,116 728,227 79,620 9,503 61,786 8,105 47,970 17,454 10,864 0 5,914 61,253 8,561	86,488,735 86,488,735 93,214,590 21,388 93,193,202 123,069,683 432,308 99,642 9,595 26,396 17,494 426,525 10,801 34,127 208,956 44,388 10,745,926 779,422 85,521 10,382 63,952 7,899 47,234 18,772 11,679 109,417 6,746 68,484 9,416
TOTAL 185030  TOTAL 110037 115112  TOTAL 310671 310672 310677 310680 310682 310688 310685 310689 310691 310695 310702 310704 310711 310713 310714 310717 310720 310721 310720 310721 310728 310732 310734 310737 310738	1 2 2 2 2 2 2 2 2 2 2 2 2 2 2 2 2 2 2 2	MARYLAND C & P TEL. CO. OF MD  MASSACHUSETTS RICHMOND TEL. CO. NEW ENGLAND TELMA  MICHIGAN CENTURY TEL. MIDWEST, INC. COMM. CORP. OF MICHIGAN ISLAND TEL. CO. BLOOMINGDALE TEL. CO. CHIPPEWA COUNTY TEL. CO. C, C & S TELCO, INC MICHIGAN CARR TEL. CO. CHATHAM TEL. COMI CENTURYTEL OF UPPER MICHIGAN DEERFIELD FARMERS TEL. CO. GTE NORTH INC MICHIGAN CENTURY TEL. OF MICHIGAN CENTURY TEL. OF MICHIGAN CONTURY TEL. CO. GTE NORTH INC MICHIGAN CONTURY TEL. CO. GTENORTH INC MICHIGAN CONTURY TEL. CO. SPENINSULA TEL. CO. ONTONAGON COUNTY TEL. CO. PENINSULA TEL. CO. SPRINGPORT TEL. CO. SPRINGPORT TEL. CO. UPPER PENINSULA TEL. CO. WALDRON TEL. CO. WINN TEL. CO. WOLVERINE TEL. CO.	74,981,367 74,981,367 74,981,367 75,413,994 15,731 75,398,263 103,993,776 359,037 0 6,829 21,063 12,798 286,099 11,210 33,029 0 35,935 8,694,376 643,660 69,733 10,313 57,345 7,242 58,440 14,777 8,851 0 5,288 53,300 7,852 9,515 132,431	77,973,043 77,973,043 77,973,043 77,798,381 17,577 77,780,804 111,402,229 395,565 0 7,261 22,403 14,730 311,243 11,031 34,282 0 39,274 9,201,994 701,359 76,416 9,072 58,682 7,602 50,142 16,621 10,038 0 5,496 58,389 8,246 9,984 136,513	80,239,715 80,239,715 85,712,969 13,727 85,699,242 117,193,819 407,883 0 7,893 24,876 18,723 354,499 11,497 34,305 0 41,738 9,938,116 728,227 79,620 9,503 61,786 8,105 47,970 17,454 10,864 10,864 10,528 8,561 10,528 141,578	86,488,735 86,488,735 93,214,590 21,388 93,193,202 123,069,683 432,308 99,642 9,595 26,396 17,494 426,525 10,801 34,127 208,956 44,388 10,745,926 779,422 85,521 10,382 63,952 7,899 47,234 18,772 11,679 109,417 6,746 68,484 9,416 11,491 145,045
TOTAL 185030  TOTAL 110037 115112  TOTAL 310671 310672 310677 310680 310682 310683 310685 310689 310691 310695 310702 310711 310711 310712 310720 310721 310720 310721 310722 310734 310734 310737 310738 310738	1 2 1 2 2 2 2 2 2 2 2 2 2 2 2 2 2 2 2 2	MARYLAND C & P TEL. CO. OF MD  MASSACHUSETTS RICHMOND TEL. CO. NEW ENGLAND TELMA  MICHIGAN  CENTURY TEL. MIDWEST, INC. COMM. CORP. OF MICHIGAN ISLAND TEL. CO. BLOOMINGDALE TEL. CO. CHIPPEWA COUNTY TEL. CO. C, C & S TELCO, INC MICHIGAN CARR TEL. CO. CHATHAM TEL. COMI CENTURYTEL OF UPPER MICHIGAN DEERFIELD FARMERS TEL. CO. GTE NORTH INC MICHIGAN CENTURY TEL. OF MICHIGAN CENTURY TEL. OF MICHIGAN OCHATURY TEL. OF MICHIGAN OCHATURY TEL. OO. OGDEN TEL. CO. OGDEN TEL. CO. ONTONAGON COUNTY TEL. CO. PENINSULA TEL. COMI PIGEON TEL. CO. SHIAWASSEE TEL. CO. SPRINGPORT TEL. CO. UPPER PENINSULA TEL. CO. WALDRON TEL. CO. WINN TEL. CO. WOLVERINE TEL. CO. CONTEL OF SOUTH, INC. DBA GTE SYSTEMS OF MI	74,981,367 74,981,367 74,981,367 75,413,994 15,731 75,398,263 103,993,776 359,037 0 6,829 21,063 12,798 286,099 11,210 33,029 0 35,935 8,694,376 643,660 69,733 10,313 57,345 7,242 58,440 14,777 8,851 0 5,288 53,300 7,852 9,515 132,431 673,480	77,973,043 77,973,043 77,973,043 77,798,381 17,577 77,780,804 111,402,229 395,565 0 7,261 22,403 14,730 311,243 11,031 34,282 0 39,274 9,201,994 701,359 76,416 9,072 58,682 7,602 50,142 16,621 10,038 0 5,496 58,389 8,246 9,984 136,513 686,836	80,239,715 80,239,715 85,712,969 13,727 85,699,242 117,193,819 407,883 0 7,893 24,876 18,723 354,499 11,497 34,305 0 41,738 9,938,116 728,227 79,620 9,503 61,786 8,105 47,970 17,454 10,864 10,528 8,561 10,528 141,578 766,294	86,488,735 86,488,735 93,214,590 21,388 93,193,202 123,069,683 432,308 99,642 9,595 26,396 17,494 426,525 10,801 34,127 208,956 44,388 10,745,926 779,422 85,521 10,382 63,952 7,899 47,234 18,772 11,679 109,417 67,46 68,484 9,416 11,491 145,045 813,884
TOTAL 185030  TOTAL 110037 115112  TOTAL 310671 310672 310677 310680 310682 310688 310685 310689 310691 310691 310704 310711 310713 310714 310717 310720 310721 310726 310732 310732 310734 310738 313033 315090  TOTAL 361140	1 2 1 2 2 2 2 2 2 2 2 2 2 2 2 2 2 2 2 2	MARYLAND C & P TEL. CO. OF MD  MASSACHUSETTS RICHMOND TEL. CO. NEW ENGLAND TELMA  MICHIGAN  CENTURY TEL. MIDWEST, INC. COMM. CORP. OF MICHIGAN ISLAND TEL. CO. BLOOMINGDALE TEL. CO. CHIPPEWA COUNTY TEL. CO. C, C & S TELCO, INC MICHIGAN CARR TEL. CO. CHATHAM TEL. COMI CENTURYTEL OF UPPER MICHIGAN DEERFIELD FARMERS TEL. CO. GTE NORTH INC MICHIGAN CENTURY TEL. OF MICHIGAN CENTURY TEL. OF MICHIGAN CONTURY TEL. OF MICHIGAN CONTURY TEL. CO. MIAWATHA TEL. CO. OGDEN TEL. CO. ONTONAGON COUNTY TEL. CO. PENINSULA TEL. COMI PIGEON TEL. CO. SPRINGPORT TEL. CO. SPRINGPORT TEL. CO. UPPER PENINSULA TEL. CO. WALDRON TEL. CO. WINN TEL. CO. WOLVERINE TEL. CO. CONTEL OF SOUTH, INC. DBA GTE SYSTEMS OF MI MICHIGAN BELL TEL CO MINNESOTA CONTEL OF MINNESOTA, INC.	74,981,367 74,981,367 74,981,367 75,413,994 15,731 75,398,263 103,993,776 359,037 0 6,829 21,063 12,798 286,099 11,210 33,029 0 35,935 8,694,376 643,660 69,733 10,313 57,345 7,242 58,440 14,777 8,851 0 5,288 53,300 7,852 9,515 132,431 673,480 92,781,174 46,523,525 1,327,364	77,973,043 77,973,043 77,973,043 77,798,381 17,577 77,780,804 111,402,229 395,565 0 7,261 22,403 14,730 311,243 11,031 34,282 0 39,274 9,201,994 701,359 76,416 9,072 58,682 7,602 50,142 16,621 10,038 8,246 10,038 8,246 9,984 136,513 686,836 99,529,050 49,578,391 1,508,032	80,239,715 80,239,715 80,239,715 85,712,969 13,727 85,699,242 117,193,819 407,883 0 7,893 24,876 18,723 354,499 11,497 34,305 0 41,738 9,938,116 728,227 79,620 9,503 61,786 8,105 47,970 17,454 10,864 10,528 141,578 766,294 104,396,632 55,301,441 1,701,087	86,488,735 86,488,735 93,214,590 21,388 93,193,202 123,069,683 432,308 99,642 9,595 26,396 17,494 426,525 10,801 34,127 208,956 44,388 10,745,926 79,521 10,382 63,952 7,899 47,234 18,772 11,679 109,417 6,746 68,484 9,416 11,491 145,045 813,884 108,824,183 59,425,152 1,853,875
TOTAL  185030  TOTAL  110037 115112  TOTAL  310671 310672 310677 310680 310682 310683 310685 310689 310691 310695 310702 310714 310717 310713 310714 310717 310720 310724 310728 310728 310728 310738 310738 313033 315090  TOTAL	1 2 2 2 2 2 2 2 2 2 2 2 2 2 2 2 2 2 2 2	MARYLAND C & P TEL. CO. OF MD  MASSACHUSETTS RICHMOND TEL. CO. NEW ENGLAND TELMA  MICHIGAN CENTURY TEL. MIDWEST, INC. COMM. CORP. OF MICHIGAN ISLAND TEL. CO. BLOOMINGDALE TEL. CO. CHIPPEWA COUNTY TEL. CO. C, C & S TELCO, INC MICHIGAN CARR TEL. CO. CHATHAM TEL. COMI CENTURYTEL OF UPPER MICHIGAN DEERFIELD FARMERS TEL. CO. GTE NORTH INC MICHIGAN CENTURY TEL. OF MICHIGAN CENTURY TEL. OF MICHIGAN CONTURY TEL. CO. HIAWATHA TEL. CO. OGDEN TEL. CO. HIAWATHA TEL. CO. ONTONAGON COUNTY TEL. CO. PENINSULA TEL. CO. SPRINGPORT TEL. CO. SPRINGPORT TEL. CO. WALDRON TEL. CO. WALDRON TEL. CO. WOLVERINE TEL. CO. WOLVERINE TEL. CO. WOLVERINE TEL. CO. MINN TEL. CO. MINN TEL. CO. MINNESOTA	74,981,367 74,981,367 74,981,367 75,413,994 15,731 75,398,263 103,993,776 359,037 0 6,829 21,063 12,798 286,099 11,210 33,029 0 35,935 8,694,376 643,660 69,733 10,313 57,345 7,242 58,440 14,777 8,851 0 5,288 53,300 7,852 9,515 132,431 673,480 92,781,174	77,973,043 77,973,043 77,973,043 77,798,381 17,577 77,780,804 111,402,229 395,565 0 7,261 22,403 14,730 311,243 11,031 34,282 0 39,274 9,201,994 701,359 76,416 9,072 58,682 7,602 50,142 16,621 10,038 0 5,496 58,389 8,246 9,984 136,513 686,836 99,529,050	80,239,715 80,239,715 80,239,715 85,712,969 13,727 85,699,242 117,193,819 407,883 0 7,893 24,876 18,723 354,499 11,497 34,305 0 41,738 9,938,116 728,227 79,620 9,503 61,786 8,105 47,970 17,454 10,864 0 5,914 61,253 8,561 10,528 141,578 766,294 104,396,632 55,301,441	86,488,735 86,488,735 93,214,590 21,388 93,193,202 123,069,683 432,308 99,642 9,595 26,396 17,494 426,525 10,801 34,127 208,956 44,388 10,745,926 779,422 85,521 10,382 63,952 7,899 47,234 18,772 11,679 109,417 6,746 68,484 9,416 11,491 145,045 813,884 108,824,183 59,425,152

SACODE	TYPE	NAME	BY STUDY AREA (IN THOUSANDS)	1995	1996	1997	1998
Bricobe	1112	TV HVIE		1773	1770	1,7,7,1	1770
361350	2	ARVIG TEL. CO.		100,960	108,761	118,742	117,113
361357	2	BLACKDUCK TEL. CO.		16,833	18,168	18,809	19,218
361367	2	CENTRAL TELEPHONE COMPA	NY - MN	1,837,598	1,962,832	2,208,603	2,438,411
361370 361374	2 2	CLARA CITY TEL. EXCH. CO. ARROWHEAD COMM. CORP.		21,307 6,123	20,535 6,915	21,832 7,075	21,594 8,042
361385	2	EAST OTTER TAIL TEL. CO.		182,335	191,357	205,684	220,983
361387	$\frac{2}{2}$	EMILY COOP. TEL. CO.		10,095	10,858	12,931	12,957
361391	2	FELTON TEL. CO., INC.		9,869	10,065	12,217	12,403
361395	2	GARDEN VALLEY TEL. CO.		173,100	186,547	188,207	183,695
361399	2	GRANADA TEL. CO.		2,793	3,073	3,496	3,128
361410 361414	2 2	JOHNSON TELEPHONE COMPA LAKEDALE TELEPHONE COMP	NY	15,126 124,583	16,199 135,228	17,221 149,497	18,298 149,422
361433	$\frac{2}{2}$	MID STATE TELEPHONE COMP		98,308	108,388	114,834	132,903
361442	2	NEW ULM TELECOM, INC.	21111	144,312	169,413	177,176	182,481
361445	$\overline{2}$	CENTURYTEL OF MINNESOTA	INC.	0	0	0	459,337
361451	2	PAUL BUNYAN RURAL TEL. CO		132,583	140,252	144,950	152,696
361453	2	PEOPLES TELEPHONE COMPAN		0	0	18,755	20,969
361454	2 2	PINE ISLAND TELEPHONE CO.		38,282	44,376	46,399	49,774
361456 361483	2	UNITED TELEPHONE CO OF MI SLEEPY EYE TEL. CO.	ININ	2,023,399 64,482	2,143,636 70,372	2,359,928 71,705	2,825,678 77,323
361491	2	TWIN VALLEY-ULEN TEL CO II	NC.	43,763	41,084	41,430	42,409
365142	$\bar{1}$	NORTHWESTERN BELL-MINNE		9,935,246	42,452,511	47,414,106	50,150,468
TOTAL		MISSISSIPPI	26	6,664,176	28,574,404	31,154,250	35,283,706
280446	2 2	BAY SPRINGS TEL. CO., INC. DELTA TEL. CO., INC.		223,648	255,437	242,911	225,264
280452 280453	$\frac{2}{2}$	ALLTEL MISSISSIPPI INC.		70,658 184,593	78,174 184,593	85,698 218,262	92,015 240,885
280454	2	FRANKLIN TEL. CO., INCMS		137,126	156,429	174,649	191,976
		MISSISSIPPI (CONT.)			•		
280456	2	GEORGETOWN TELE. CO., INC.		6,703	5,977	6,419	6,259
280457 280458	2 2	LAKESIDE TEL. CO., INC. CENTURY TEL. OF NORTH MIS	SISSIDDI INC	6,162 328,488	6,224 388,671	6,496 432,816	6,954 476,608
280458	2	NOXAPATER TEL. CO.	SISSIPPI, INC.	22,215	23,568	24,775	26,022
280466	2	SLEDGE TEL. CO., INC.		13,989	13,328	14,353	15,140
283301	$\frac{1}{2}$	SOUTHEAST MISSISSIPPI TEL.	CO.	57,708	62,858	63,048	86,859
285184	1	SOUTH CENTRAL BELL-MISSIS	SIPPI 25	5,612,886	27,399,146	29,884,823	33,915,724
TOTAL		MISSOURI	50	8,314,676	62,901,841	68,580,821	76,150,364
420463	2	BPS TELEPHONE COMPANY	36	0	10,328	51,186	57,954
420472	2	CASS COUNTY TELEPHONE CO	MPANY	Ō	94,521	76,561	83,866
421186	1	GTE NORTH INC MISSOURI	1	1,735,304	1,748,571	2,001,630	2,398,880
421789	2	THE KS STATE TEL CO DBA CO	NTEL OF E. MO	87,864	53,429	31,775	36
421807	2	THE KS STATE TEL CO DBA CO MOKAN DIAL, INC MO		87,864 13,385	53,429 13,613	31,775 14,469	36 16,275
421807 421846	2 1	THE KS STATE TEL CO DBA CO MOKAN DIAL, INC MO CONTEL SYSTEMS MO DBA GT	E SYSTEMS OF MO	87,864 13,385 680,530	53,429 13,613 806,427	31,775 14,469 933,473	36 16,275 1,113,276
421807 421846 421864	2 1 2	THE KS STATE TEL CO DBA CO MOKAN DIAL, INC MO CONTEL SYSTEMS MO DBA GT CHARITON VALLEY TELEPHOI	E SYSTEMS OF MO NE CO.	87,864 13,385 680,530 92,197	53,429 13,613 806,427 91,040	31,775 14,469 933,473 99,753	36 16,275 1,113,276 99,086
421807 421846	2 1 2 2 2	THE KS STATE TEL CO DBA CO MOKAN DIAL, INC MO CONTEL SYSTEMS MO DBA GT CHARITON VALLEY TELEPHOI CITIZENS TELEPHONE CO - MIS OZARK TELEPHONE COMPANY	E SYSTEMS OF MO NE CO. SSOURI	87,864 13,385 680,530	53,429 13,613 806,427	31,775 14,469 933,473	36 16,275 1,113,276
421807 421846 421864 421865 421866 421882	2 1 2 2 2 2 2	THE KS STATE TEL CO DBA CO MOKAN DIAL, INC MO CONTEL SYSTEMS MO DBA GT CHARITON VALLEY TELEPHOI CITIZENS TELEPHONE CO - MIS OZARK TELEPHONE COMPANY FIDELITY TELEPHONE COMPA	E SYSTEMS OF MO NE CO. SSOURI	87,864 13,385 680,530 92,197 49,002 0 173,404	53,429 13,613 806,427 91,040 51,369 20,118 185,179	31,775 14,469 933,473 99,753 55,782 20,481 230,597	36 16,275 1,113,276 99,086 53,744 21,725 233,191
421807 421846 421864 421865 421866 421882 421885	2 1 2 2 2 2 2 2	THE KS STATE TEL CO DBA CO MOKAN DIAL, INC MO CONTEL SYSTEMS MO DBA GT CHARITON VALLEY TELEPHONE CO-MISOZARK TELEPHONE COMPANY FIDELITY TELEPHONE COMPA ALLTEL MISSOURI INC.	E SYSTEMS OF MO NE CO. SSOURI	87,864 13,385 680,530 92,197 49,002 0 173,404 684,772	53,429 13,613 806,427 91,040 51,369 20,118 185,179 716,602	31,775 14,469 933,473 99,753 55,782 20,481 230,597 750,102	36 16,275 1,113,276 99,086 53,744 21,725 233,191 783,180
421807 421846 421864 421865 421866 421882 421885 421886	2 1 2 2 2 2 2 2 2 2 2	THE KS STATE TEL CO DBA CO MOKAN DIAL, INC MO CONTEL SYSTEMS MO DBA GT CHARITON VALLEY TELEPHOI CITIZENS TELEPHONE CO - MI: OZARK TELEPHONE COMPANY FIDELITY TELEPHONE COMPA ALLTEL MISSOURI INC. GOODMAN TEL. CO.	E SYSTEMS OF MO NE CO. SSOURI ' NY	87,864 13,385 680,530 92,197 49,002 0 173,404 684,772 19,322	53,429 13,613 806,427 91,040 51,369 20,118 185,179 716,602 19,698	31,775 14,469 933,473 99,753 55,782 20,481 230,597 750,102 20,721	36 16,275 1,113,276 99,086 53,744 21,725 233,191 783,180 22,872
421807 421846 421864 421865 421886 421882 421885 421888	2 1 2 2 2 2 2 2 2 2 2 2 2 2 2 2 2 2 2 2	THE KS STATE TEL CO DBA CO MOKAN DIAL, INC MO CONTEL SYSTEMS MO DBA GT CHARITON VALLEY TELEPHOI CITIZENS TELEPHONE CO- MI OZARK TELEPHONE COMPANY FIDELITY TELEPHONE COMPA ALLTEL MISSOURI INC. GOODMAN TEL. CO. GRAND RIVER MUTUAL TEL CO	E SYSTEMS OF MO NE CO. SSOURI   NY  ORP - MO	87,864 13,385 680,530 92,197 49,002 0 173,404 684,772 19,322 184,020	53,429 13,613 806,427 91,040 51,369 20,118 185,179 716,602 19,698 211,537	31,775 14,469 933,473 99,753 55,782 20,481 230,597 750,102 20,721 215,740	36 16,275 1,113,276 99,086 53,744 21,725 233,191 783,180 22,872 264,227
421807 421846 421864 421865 421866 421882 421885 421886	2 1 2 2 2 2 2 2 2 2 2	THE KS STATE TEL CO DBA CO MOKAN DIAL, INC MO CONTEL SYSTEMS MO DBA GT CHARITON VALLEY TELEPHO! CITIZENS TELEPHONE CO - MI! OZARK TELEPHONE COMPANY FIDELITY TELEPHONE COMPA ALLTEL MISSOURI INC. GOODMAN TEL. CO. GRAND RIVER MUTUAL TEL CO. GREEN HILLS TELEPHONE COI	E SYSTEMS OF MO NE CO. SSOURI Y NY  ORP - MO RP.	87,864 13,385 680,530 92,197 49,002 0 173,404 684,772 19,322	53,429 13,613 806,427 91,040 51,369 20,118 185,179 716,602 19,698	31,775 14,469 933,473 99,753 55,782 20,481 230,597 750,102 20,721	36 16,275 1,113,276 99,086 53,744 21,725 233,191 783,180 22,872
421807 421846 421864 421865 421886 421882 421885 421886 421888 421890 421901 421908	2 1 2 2 2 2 2 2 2 2 2 2 2 2 2 2 2 2 2 2	THE KS STATE TEL CO DBA COMOKAN DIAL, INC MO CONTEL SYSTEMS MO DBA GT CHARITON VALLEY TELEPHOI CITIZENS TELEPHONE CO- MI: OZARK TELEPHONE COMPANY FIDELITY TELEPHONE COMPA ALLTEL MISSOURI INC. GOODMAN TEL. CO. GRAND RIVER MUTUAL TEL C GREEN HILLS TELEPHONE COMPA LIEDEN TELEPHONE COMPANY LE-RU TELEPHONE COMPANY	E SYSTEMS OF MO NE CO. SSOURI ONY NY  ORP - MO RP. LINY	87,864 13,385 680,530 92,197 49,002 0 173,404 684,772 19,322 184,020 0	53,429 13,613 806,427 91,040 51,369 20,118 185,179 716,602 19,698 211,537	31,775 14,469 933,473 99,753 55,782 20,481 230,597 750,102 20,721 215,740 58,768 74,825 16,276	36 16,275 1,113,276 99,086 53,744 21,725 233,191 783,180 22,872 264,227 68,557 79,991 18,466
421807 421846 421864 421865 421886 421882 421886 421888 421890 421901 421908 421912	2 1 2 2 2 2 2 2 2 2 2 2 2 2 2 2 2 2 2 2	THE KS STATE TEL CO DBA COMOKAN DIAL, INC MO CONTEL SYSTEMS MO DBA GT CHARITON VALLEY TELEPHOI CITIZENS TELEPHONE CO - MIS OZARK TELEPHONE COMPANY FIDELITY TELEPHONE COMPA ALLTEL MISSOURI INC. GOODMAN TEL. CO. GRAND RIVER MUTUAL TEL CO GREEN HILLS TELEPHONE COMPA LI-RU TELEPHONE COMPA LE-RU TELEPHONE COMPANY MCDONALD COUNTY TELEPHO	E SYSTEMS OF MO NE CO. SSOURI  (NY  ORP - MO RP. ANY  ONE CO.	87,864 13,385 680,530 92,197 49,002 0 173,404 684,772 19,322 184,020 0 51,013 13,605 0	53,429 13,613 806,427 91,040 51,369 20,118 185,179 716,602 19,698 211,537 0 65,107 15,737	31,775 14,469 933,473 99,753 55,782 20,481 230,597 750,102 20,721 215,740 58,768 74,825 16,276 0	36 16,275 1,113,276 99,086 53,744 21,725 233,191 783,180 22,872 264,227 68,557 79,991 18,466 0
421807 421846 421864 421865 421882 421885 421888 421888 421890 421901 421908 421912 421914	2 1 2 2 2 2 2 2 2 2 2 2 2 2 2 2 2 2 2 2	THE KS STATE TEL CO DBA CO MOKAN DIAL, INC MO CONTEL SYSTEMS MO DBA GT CHARITON VALLEY TELEPHO! CITIZENS TELEPHONE CO- MI! OZARK TELEPHONE COMPANY FIDELITY TELEPHONE COMPANALLTEL MISSOURI INC. GOODMAN TEL. CO. GRAND RIVER MUTUAL TEL CO. GREEN HILLS TELEPHONE COMPANY LE-RU TELEPHONE COMPANY MCDONALD COUNTY TELEPHONAK TWAIN RURAL TELEPHONE KINGROWN TELEPHONE COMPANY MCDONALD COUNTY TELEPHONAK TWAIN RURAL TWAIN RURAL TELEPHONAK TWAIN	RE SYSTEMS OF MO NE CO. SSOURI  Y NY  ORP - MO RP. UNY  ONE CO. ONE CO.	87,864 13,385 680,530 92,197 49,002 0 173,404 684,772 19,322 184,020 0 51,013 13,605 0	53,429 13,613 806,427 91,040 51,369 20,118 185,179 716,602 19,698 211,537 0 65,107 15,737 0 52,566	31,775 14,469 933,473 99,753 55,782 20,481 230,597 750,102 20,721 215,740 58,768 74,825 16,276 0 64,135	36 16,275 1,113,276 99,086 53,744 21,725 233,191 783,180 22,872 264,227 68,557 79,991 18,466 0 63,424
421807 421846 421864 421865 421882 421885 421886 421888 421890 421901 421908 421912 421914 421917	2 1 2 2 2 2 2 2 2 2 2 2 2 2 2 2 2 2 2 2	THE KS STATE TEL CO DBA CO MOKAN DIAL, INC MO CONTEL SYSTEMS MO DBA GT CHARITON VALLEY TELEPHO! CITIZENS TELEPHONE CO - MI! OZARK TELEPHONE COMPANY FIDELITY TELEPHONE COMPANALLTEL MISSOURI INC. GOODMAN TEL. CO. GRAND RIVER MUTUAL TEL CO GREEN HILLS TELEPHONE COMPANY MCDONALD COUNTY TELEPH MID-MISSOURI TELEPHONE CO	E SYSTEMS OF MO NE CO. SSOURI Y NY  ORP - MO RP. ANY  ONE CO. ONE CO. ONE CO.	87,864 13,385 680,530 92,197 49,002 0 173,404 684,772 19,322 184,020 0 51,013 13,605 0 0	53,429 13,613 806,427 91,040 51,369 20,118 185,179 716,602 19,698 211,537 0 65,107 15,737 0 52,566	31,775 14,469 933,473 99,753 55,782 20,481 230,597 750,102 20,721 215,740 58,768 74,825 16,276 0 64,135 42,319	36 16,275 1,113,276 99,086 53,744 21,725 233,191 783,180 22,872 264,227 68,557 79,991 18,466 0 63,424 45,910
421807 421846 421864 421865 421882 421885 421888 421888 421890 421901 421908 421912 421914	2 1 2 2 2 2 2 2 2 2 2 2 2 2 2 2 2 2 2 2	THE KS STATE TEL CO DBA COMOKAN DIAL, INC MO CONTEL SYSTEMS MO DBA GT CHARITON VALLEY TELEPHOI CITIZENS TELEPHONE CO- MI: OZARK TELEPHONE COMPANY FIDELITY TELEPHONE COMPA ALLTEL MISSOURI INC. GOODMAN TEL. CO. GRAND RIVER MUTUAL TEL CO GREEN HILLS TELEPHONE COMPA LE-RU TELEPHONE COMPANY MCDONALD COUNTY TELEPH MARK TWAIN RURAL TELEPH MID-MISSOURI TELEPHONE CO CONTEL OF MISSOURI, INC.	E SYSTEMS OF MO NE CO. SSOURI Y NY  ORP - MO RP. ANY  ONE CO. ONE CO. ONE CO.	87,864 13,385 680,530 92,197 49,002 0 173,404 684,772 19,322 184,020 0 51,013 13,605 0 0 2,513,822	53,429 13,613 806,427 91,040 51,369 20,118 185,179 716,602 19,698 211,537 0 65,107 15,737 0 52,566 0 2,678,116	31,775 14,469 933,473 99,753 55,782 20,481 230,597 750,102 20,721 215,740 58,768 74,825 16,276 0 64,135 42,319 3,745,360	36 16,275 1,113,276 99,086 53,744 21,725 233,191 783,180 22,872 264,227 68,557 79,991 18,466 0 63,424 45,910 4,745,815
421807 421846 421864 421865 421885 421885 421888 421888 421890 421901 421908 421912 421914 421917 421922 421928 421929	2 1 2 2 2 2 2 2 2 2 2 2 2 2 2 2 2 2 2 2	THE KS STATE TEL CO DBA COMOKAN DIAL, INC MO CONTEL SYSTEMS MO DBA GT CHARITON VALLEY TELEPHOI CITIZENS TELEPHONE CO- MISOURANTIDELITY TELEPHONE COMPANY FIDELITY TELEPHONE COMPANY FIDELITY TELEPHONE COMPANY FIDELITY TELEPHONE COMPANY ALLTEL MISSOURI INC. GREN HILLS TELEPHONE COI KINGDOM TELEPHONE COMPANY MCDONALD COUNTY TELEPH MARK TWAIN RURAL TELEPHOME MID-MISSOURI TELEPHONE CO CONTEL OF MISSOURI, INC. NEW LONDON TEL. CO. HOLWAY TELEPHONE COMPANY	RE SYSTEMS OF MO NE CO. SSOURI Y NY  ORP - MO RP. UNY  ONE CO. ONE CO. ONE CO. ONE CO. ONE CO.	87,864 13,385 680,530 92,197 49,002 0 173,404 684,772 19,322 184,020 0 51,013 13,605 0 0 2,513,822 11,574 6,896	53,429 13,613 806,427 91,040 51,369 20,118 185,179 716,602 19,698 211,537 0 65,107 15,737 0 2,678,116 10,528 6,661	31,775 14,469 933,473 99,753 55,782 20,481 230,597 750,102 20,721 215,740 58,768 74,825 16,276 0 64,135 42,319 3,745,360 14,853 6,884	36 16,275 1,113,276 99,086 53,744 21,725 233,191 783,180 22,872 264,227 68,557 79,991 18,466 0 63,424 45,910 4,745,815 15,511 6,735
421807 421846 421864 421865 421885 421885 421888 421888 421890 421901 421912 421914 421917 421922 421928 421929 421929	2 1 2 2 2 2 2 2 2 2 2 2 2 2 2 2 2 2 2 2	THE KS STATE TEL CO DBA CO MOKAN DIAL, INC MO CONTEL SYSTEMS MO DBA GT CHARITON VALLEY TELEPHO! CITIZENS TELEPHONE CO- MI: OZARK TELEPHONE COMPANY FIDELITY TELEPHONE COMPANALLTEL MISSOURI INC. GOODMAN TEL. CO. GRAND RIVER MUTUAL TEL CO. GREEN HILLS TELEPHONE COMPANY MCDONALD COUNTY TELEPHOME COMPANY TELEPHONALD COUNTY TELEPHOMID-MISSOURI TELEPHONE CONTEL OF MISSOURI, INC. NEW LONDON TEL. CO. HOLWAY TELEPHONE COMPANORTHEAST MISSOURI RURAI	TE SYSTEMS OF MO NE CO. SSOURI Y NY  ORP - MO RP. NY  ONE CO. DNE CO. DNE CO. X  NY  TEL. CO.	87,864 13,385 680,530 92,197 49,002 0 173,404 684,772 19,322 184,020 0 51,013 13,605 0 0 2,513,822 11,574 6,896 46,032	53,429 13,613 806,427 91,040 51,369 20,118 185,179 716,602 19,698 211,537 0 65,107 15,737 0 52,566 0 2,678,116 10,528 6,661 71,612	31,775 14,469 933,473 99,753 55,782 20,481 230,597 750,102 20,721 215,740 58,768 74,825 16,276 0 64,135 42,319 3,745,360 14,853 6,884 109,522	36 16,275 1,113,276 99,086 53,744 21,725 233,191 783,180 22,872 264,227 68,557 79,991 18,466 0 63,424 45,910 4,745,815 15,511 6,735 105,066
421807 421846 421864 421865 421882 421885 421888 421888 421890 421901 421908 421917 421912 421914 421917 421922 421928 421929 421931 421934	2 1 2 2 2 2 2 2 2 2 2 2 2 2 2 2 2 2 2 2	THE KS STATE TEL CO DBA COMOKAN DIAL, INC MO CONTEL SYSTEMS MO DBA GT CHARITON VALLEY TELEPHOI CITIZENS TELEPHONE CO - MI: OZARK TELEPHONE COMPAN FIDELITY TELEPHONE COMPA ALLTEL MISSOURI INC. GOODMAN TEL. CO. GRAND RIVER MUTUAL TEL CO GREEN HILLS TELEPHONE COMPA LE-RU TELEPHONE COMPANY MCDONALD COUNTY TELEPH MARK TWAIN RURAL TELEPH MID-MISSOURI TELEPHONE CO CONTEL OF MISSOURI, INC. NEW LONDON TEL. CO. HOLWAY TELEPHONE COMPA NORTHEAST MISSOURI RURAI ORCHARD FARM TELEPHONE	TE SYSTEMS OF MO NE CO. SSOURI Y NY  ORP - MO RP. NY  ONE CO. DNE CO. DNE CO. X  NY  TEL. CO.	87,864 13,385 680,530 92,197 49,002 0 173,404 684,772 19,322 184,020 0 51,013 13,605 0 0 2,513,822 11,574 6,896 46,032 9,148	53,429 13,613 806,427 91,040 51,369 20,118 185,179 716,602 19,698 211,537 0 65,107 15,737 0 52,566 0 2,678,116 10,528 6,661 71,612 9,880	31,775 14,469 933,473 99,753 55,782 20,481 230,597 750,102 20,721 215,740 58,768 74,825 16,276 0 64,135 42,319 3,745,360 14,853 6,884 109,522 10,653	36 16,275 1,113,276 99,086 53,744 21,725 233,191 783,180 22,872 264,227 68,557 79,991 18,466 0 63,424 45,910 4,745,815 15,511 6,735 105,066 11,005
421807 421846 421864 421865 421886 421888 421888 421888 421890 421901 421908 421912 421914 421917 421922 421928 421929 421931 421934 421949	2 1 2 2 2 2 2 2 2 2 2 2 2 2 2 2 2 2 2 2	THE KS STATE TEL CO DBA COMOKAN DIAL, INC MO CONTEL SYSTEMS MO DBA GT CHARITON VALLEY TELEPHON CITIZENS TELEPHONE CO - MI: OZARK TELEPHONE COMPAN FIDELITY TELEPHONE COMPAN ALLTEL MISSOURI INC. GOODMAN TEL. CO. GRAND RIVER MUTUAL TEL C GREEN HILLS TELEPHONE COMPA LE-RU TELEPHONE COMPAN MCDONALD COUNTY TELEPH MARK TWAIN RURAL TELEPH MID-MISSOURI TELEPHONE CO CONTEL OF MISSOURI, INC. NEW LONDON TEL. CO. HOLWAY TELEPHONE COMPA NORTHEAST MISSOURI RURAL ORCHARD FARM TELEPHONE STEELVILLE TEL. EXCH. INC.	E SYSTEMS OF MO NE CO. SSOURI ( NY  ORP - MO RP. ANY  ONE CO. ONE CO. ONE CO. ONE CO. ONE CO. COMPANY	87,864 13,385 680,530 92,197 49,002 0 173,404 684,772 19,322 184,020 0 51,013 13,605 0 0 2,513,822 11,574 6,896 46,032 9,148 51,081	53,429 13,613 806,427 91,040 51,369 20,118 185,179 716,602 19,698 211,537 0 65,107 15,737 0 52,566 0 2,678,116 10,528 6,661 71,612 9,880 53,597	31,775 14,469 933,473 99,753 55,782 20,481 230,597 750,102 20,721 215,740 58,768 74,825 16,276 0 64,135 42,319 3,745,360 14,853 6,884 109,522 10,653 62,779	36 16,275 1,113,276 99,086 53,744 21,725 233,191 783,180 22,872 264,227 68,557 79,991 18,466 0 63,424 45,910 4,745,815 15,511 6,735 105,066 11,005 62,779
421807 421846 421864 421865 421882 421885 421888 421890 421901 421908 421912 421914 421917 421922 421928 421929 421931 421934 421949 421949	2 1 2 2 2 2 2 2 2 2 2 2 2 2 2 2 2 2 2 2	THE KS STATE TEL CO DBA COMOKAN DIAL, INC MO CONTEL SYSTEMS MO DBA GT CHARITON VALLEY TELEPHOI CITIZENS TELEPHONE CO - MI OZARK TELEPHONE COMPANY FIDELITY TELEPHONE COMPANALLEL MISSOURI INC. GOODMAN TEL. CO. GRAND RIVER MUTUAL TEL CO GREEN HILLS TELEPHONE COMPANY MCDONALD COUNTY TELEPH MARK TWAIN RURAL TELEPH MID-MISSOURI TELEPHONE CO CONTEL OF MISSOURI, INC. NEW LONDON TEL. CO. HOLWAY TELEPHONE COMPANORTHEAST MISSOURI RURAI ORCHARD FARM TELEPHONE STEELVILLE TEL. EXCH. INC. STOUTLAND TELEPHONE COMPA	PE SYSTEMS OF MO NE CO. SSOURI ORP - MO RP. NY ONE CO. DNE CO. DNE CO. ONE CO.	87,864 13,385 680,530 92,197 49,002 0 173,404 684,772 19,322 184,020 0 51,013 13,605 0 0 2,513,822 11,574 6,896 46,032 9,148 51,081 18,170	53,429 13,613 806,427 91,040 51,369 20,118 185,179 716,602 19,698 211,537 0 65,107 15,737 0 2,678,116 10,528 6,661 71,612 9,880 53,597 19,373	31,775 14,469 933,473 99,753 55,782 20,481 230,597 750,102 20,721 215,740 58,768 74,825 16,276 0 64,135 42,319 3,745,360 14,853 6,884 109,522 10,653 62,779 22,671	36 16,275 1,113,276 99,086 53,744 21,725 233,191 783,180 22,872 264,227 68,557 79,991 18,466 0 63,424 45,910 4,745,815 15,511 6,735 105,066 11,005 62,779 24,526
421807 421846 421864 421865 421886 421888 421888 421888 421890 421901 421908 421912 421914 421917 421922 421928 421929 421931 421934 421949	2 1 2 2 2 2 2 2 2 2 2 2 2 2 2 2 2 2 2 2	THE KS STATE TEL CO DBA COMOKAN DIAL, INC MO CONTEL SYSTEMS MO DBA GT CHARITON VALLEY TELEPHOI CITIZENS TELEPHONE CO - MI OZARK TELEPHONE COMPANY FIDELITY TELEPHONE COMPANY FIDELITY TELEPHONE COMPANY FIDELITY TELEPHONE COMPANY EL CO. GRAND RIVER MUTUAL TEL CO GREEN HILLS TELEPHONE COMPANY MCDONALD COUNTY TELEPHOME MID-MISSOURI TELEPHONE CO CONTEL OF MISSOURI, INC. NEW LONDON TEL. CO. HOLWAY TELEPHONE COMPANY NORTHEAST MISSOURI RURAL ORCHARD FARM TELEPHONE STEELVILLE TEL. EXCH. INC. STOUTLAND TELEPHONE COM UNITED TELEPHONE COM UNITED TELEPHONE COM UNITED TELEPHONE COM UNITED TELEPHONE COM	E SYSTEMS OF MO NE CO. SSOURI Y NY  ORP - MO RP. NY  ONE CO. DNE CO. DNE CO. Y TEL. CO. COMPANY  IPANY ISSOURI	87,864 13,385 680,530 92,197 49,002 0 173,404 684,772 19,322 184,020 0 51,013 13,605 0 0 2,513,822 11,574 6,896 46,032 9,148 51,081 18,170 3,343,922	53,429 13,613 806,427 91,040 51,369 20,118 185,179 716,602 19,698 211,537 0 65,107 15,737 0 52,566 0 2,678,116 10,528 6,661 71,612 9,880 53,597 19,373 3,588,708	31,775 14,469 933,473 99,753 55,782 20,481 230,597 750,102 20,721 215,740 58,768 74,825 16,276 0 64,135 42,319 3,745,360 14,853 6,884 109,522 10,653 62,779 22,671 3,588,708	36 16,275 1,113,276 99,086 53,744 21,725 233,191 783,180 22,872 264,227 68,557 79,991 18,466 0 63,424 45,910 4,745,815 15,511 6,735 105,066 11,005 62,779 24,526 4,873,611
421807 421846 421864 421865 421886 421888 421888 421888 421890 421901 421908 421912 421914 421917 421922 421928 421929 421931 421934 421949 421951 421951	2 1 2 2 2 2 2 2 2 2 2 2 2 2 2 2 2 2 2 2	THE KS STATE TEL CO DBA COMOKAN DIAL, INC MO CONTEL SYSTEMS MO DBA GT CHARITON VALLEY TELEPHON CITIZENS TELEPHONE CO - MI: OZARK TELEPHONE COMPAN FIDELITY TELEPHONE COMPAN FIDELITY TELEPHONE COMPA ALLTEL MISSOURI INC. GOODMAN TEL. CO. GRAND RIVER MUTUAL TEL C GREEN HILLS TELEPHONE COMPA LE-RU TELEPHONE COMPA LE-RU TELEPHONE COMPAN MCDONALD COUNTY TELEPH MARK TWAIN RURAL TELEPH MID-MISSOURI TELEPHONE CO CONTEL OF MISSOURI, INC. NEW LONDON TEL. CO. HOLWAY TELEPHONE COMPA NORTHEAST MISSOURI RURAL ORCHARD FARM TELEPHONE STEELVILLE TEL. EXCH. INC. STOUTLAND TELEPHONE COM UNITED TELEPHONE CO. OF M SOUTHWESTERN BELL-MISSOU	E SYSTEMS OF MO NE CO. SSOURI  (NY  ORP - MO RP. ANY  ONE CO. ONE CO. ONE CO.  Y  TEL. CO. COMPANY  IPANY ISSOURI  JRI  48	87,864 13,385 680,530 92,197 49,002 0 173,404 684,772 19,322 184,020 0 51,013 13,605 0 0 2,513,822 11,574 6,896 46,032 9,148 51,081 18,170 3,343,922 8,529,614	53,429 13,613 806,427 91,040 51,369 20,118 185,179 716,602 19,698 211,537 0 65,107 15,737 0 52,566 0 2,678,116 10,528 6,661 71,612 9,880 53,597 19,373 3,588,708 52,307,526	31,775 14,469 933,473 99,753 55,782 20,481 230,597 750,102 20,721 215,740 58,768 74,825 16,276 0 64,135 42,319 3,745,360 14,853 6,884 109,522 10,653 62,779 22,671 3,588,708 56,260,799	36 16,275 1,113,276 99,086 53,744 21,725 233,191 783,180 22,872 264,227 68,557 79,991 18,466 0 63,424 45,910 4,745,815 15,511 6,735 105,066 11,005 62,779 24,526 4,873,611 60,880,658
421807 421846 421864 421865 421882 421888 421888 421890 421901 421908 421912 421914 421917 421922 421928 421929 421931 421934 421949 421951 421957 425213	2 1 2 2 2 2 2 2 2 2 2 2 2 2 2 2 2 2 2 2	THE KS STATE TEL CO DBA COMOKAN DIAL, INC MO CONTEL SYSTEMS MO DBA GT CHARITON VALLEY TELEPHOI CITIZENS TELEPHONE CO - MISOZARK TELEPHONE COMPANY FIDELITY TELEPHONE COMPANALITEL MISSOURI INC. GOODMAN TEL. CO. GRAND RIVER MUTUAL TEL CO GREEN HILLS TELEPHONE COMPANY MCDONALD COUNTY TELEPHONE COMPANY MCDONALD COUNTY TELEPHONE COMPANY MCDONALD COUNTY TELEPHONE CONTEL OF MISSOURI, INC. NEW LONDON TEL. CO. HOLWAY TELEPHONE COMPANORTHEAST MISSOURI RURAI ORCHARD FARM TELEPHONE STEELVILLE TEL. EXCH. INC. STOUTLAND TELEPHONE COM UNITED TELEPHONE COM SOUTHWESTERN BELL-MISSOUM MONTANA	PE SYSTEMS OF MO NE CO. SSOURI  ORP - MO RP. NY  ONE CO. DNE CO. DNE CO. ONE CO. ONE CO. ONE OMPANY IPANY ISSOURI  JRI  48	87,864 13,385 680,530 92,197 49,002 0 173,404 684,772 19,322 184,020 0 51,013 13,605 0 0 2,513,822 11,574 6,896 46,032 9,148 51,081 18,170 3,343,922 8,529,614	53,429 13,613 806,427 91,040 51,369 20,118 185,179 716,602 19,698 211,537 0 65,107 15,737 0 52,566 0 2,678,116 10,528 6,661 71,612 9,880 53,597 19,373 3,588,708 52,307,526	31,775 14,469 933,473 99,753 55,782 20,481 230,597 750,102 20,721 215,740 58,768 74,825 16,276 0 64,135 42,319 3,745,360 14,853 6,884 109,522 10,653 62,779 22,671 3,588,708 56,260,799	36 16,275 1,113,276 99,086 53,744 21,725 233,191 783,180 22,872 264,227 68,557 79,991 18,466 0 63,424 45,910 4,745,815 15,511 6,735 105,066 11,005 62,779 24,526 4,873,611 60,880,658
421807 421846 421864 421865 421882 421888 421888 421890 421901 421908 421912 421914 421917 421922 421928 421929 421931 421949 421951 421957 425213 TOTAL	2 1 2 2 2 2 2 2 2 2 2 2 2 2 2 2 2 2 2 2	THE KS STATE TEL CO DBA COMOKAN DIAL, INC MO CONTEL SYSTEMS MO DBA GT CHARITON VALLEY TELEPHOI CITIZENS TELEPHONE CO - MI OZARK TELEPHONE COMPAN FIDELITY TELEPHONE COMPAN FIDELITY TELEPHONE COMPA ALLTEL MISSOURI INC. GOODMAN TEL. CO. GRAND RIVER MUTUAL TEL CO GREEN HILLS TELEPHONE COM KINGDOM TELEPHONE COMPAN MCDONALD COUNTY TELEPH MARK TWAIN RURAL TELEPH MID-MISSOURI TELEPHONE CO CONTEL OF MISSOURI, INC. NEW LONDON TEL. CO. HOLWAY TELEPHONE COMPA NORTHEAST MISSOURI RURAI ORCHARD FARM TELEPHONE STEELVILLE TEL. EXCH. INC. STOUTLAND TELEPHONE COM UNITED TELEPHONE CO. OF M SOUTHWESTERN BELL-MISSO MONTANA BLACKFOOT TEL. COOPERATI	PE SYSTEMS OF MO NE CO. SSOURI  ORP - MO RP. NY  ONE CO. DNE CO. DNE CO. ONE CO. ONE CO. ONE OMPANY IPANY ISSOURI  JRI  48	87,864 13,385 680,530 92,197 49,002 0 173,404 684,772 19,322 184,020 0 51,013 13,605 0 0 2,513,822 11,574 6,896 46,032 9,148 51,081 18,170 3,343,922 8,529,614 7,566,206 84,597	53,429 13,613 806,427 91,040 51,369 20,118 185,179 716,602 19,698 211,537 0 65,107 15,737 0 2,678,116 10,528 6,661 71,612 9,880 53,597 19,373 3,588,708 52,307,526	31,775 14,469 933,473 99,753 55,782 20,481 230,597 750,102 20,721 215,740 58,768 74,825 16,276 0 64,135 42,319 3,745,360 14,853 6,884 109,522 10,653 62,779 22,671 3,588,708 56,260,799 9,235,591 93,731	36 16,275 1,113,276 99,086 53,744 21,725 233,191 783,180 22,872 264,227 68,557 79,991 18,466 0 63,424 45,910 4,745,815 15,511 6,735 105,066 11,005 62,779 24,526 4,873,611 60,880,658
421807 421846 421864 421865 421882 421888 421888 421890 421901 421908 421912 421914 421917 421922 421928 421929 421931 421934 421949 421951 421957 425213	2 1 2 2 2 2 2 2 2 2 2 2 2 2 2 2 2 2 2 2	THE KS STATE TEL CO DBA COMOKAN DIAL, INC MO CONTEL SYSTEMS MO DBA GT CHARITON VALLEY TELEPHOI CITIZENS TELEPHONE CO - MISOZARK TELEPHONE COMPANY FIDELITY TELEPHONE COMPANALITEL MISSOURI INC. GOODMAN TEL. CO. GRAND RIVER MUTUAL TEL CO GREEN HILLS TELEPHONE COMPANY MCDONALD COUNTY TELEPHONE COMPANY MCDONALD COUNTY TELEPHONE COMPANY MCDONALD COUNTY TELEPHONE CONTEL OF MISSOURI, INC. NEW LONDON TEL. CO. HOLWAY TELEPHONE COMPANORTHEAST MISSOURI RURAI ORCHARD FARM TELEPHONE STEELVILLE TEL. EXCH. INC. STOUTLAND TELEPHONE COM UNITED TELEPHONE COM SOUTHWESTERN BELL-MISSOUM MONTANA	NE SYSTEMS OF MO NE CO. SSOURI  Y NY  ORP - MO RP. LINY  ONE CO. DNE CO. DNE CO. DNE CO. COMPANY  IPANY ISSOURI JRI  48	87,864 13,385 680,530 92,197 49,002 0 173,404 684,772 19,322 184,020 0 51,013 13,605 0 0 2,513,822 11,574 6,896 46,032 9,148 51,081 18,170 3,343,922 8,529,614	53,429 13,613 806,427 91,040 51,369 20,118 185,179 716,602 19,698 211,537 0 65,107 15,737 0 52,566 0 2,678,116 10,528 6,661 71,612 9,880 53,597 19,373 3,588,708 52,307,526	31,775 14,469 933,473 99,753 55,782 20,481 230,597 750,102 20,721 215,740 58,768 74,825 16,276 0 64,135 42,319 3,745,360 14,853 6,884 109,522 10,653 62,779 22,671 3,588,708 56,260,799	36 16,275 1,113,276 99,086 53,744 21,725 233,191 783,180 22,872 264,227 68,557 79,991 18,466 0 63,424 45,910 4,745,815 15,511 6,735 105,066 11,005 62,779 24,526 4,873,611 60,880,658
421807 421846 421846 421866 421882 421888 421888 421890 421901 421908 421912 421914 421917 421922 421928 421929 421931 421931 421949 421951 421957 425213  TOTAL  482235 482241 482242	2 1 2 2 2 2 2 2 2 2 2 2 2 2 2 2 2 2 2 2	THE KS STATE TEL CO DBA COMOKAN DIAL, INC MO CONTEL SYSTEMS MO DBA GT CHARITON VALLEY TELEPHON CITIZENS TELEPHONE CO - MI: OZARK TELEPHONE COMPAN FIDELITY TELEPHONE COMPAN FIDELITY TELEPHONE COMPA ALLTEL MISSOURI INC. GOODMAN TEL. CO. GRAND RIVER MUTUAL TEL C GREEN HILLS TELEPHONE COMPA LE-RU TELEPHONE COMPAN MCDONALD COUNTY TELEPH MARK TWAIN RURAL TELEPH MID-MISSOURI TELEPHONE CO CONTEL OF MISSOURI, INC. NEW LONDON TEL. CO. HOLWAY TELEPHONE COMPA NORTHEAST MISSOURI RURAL ORCHARD FARM TELEPHONE STEELVILLE TEL. EXCH. INC. STOUTLAND TELEPHONE CO. MONTANA BLACKFOOT TEL. COOPERATT HOT SPRINGS TEL. CO. INTERBEL TEL. COOPERATIVE LINCOLN TEL. CO. INC.	DE SYSTEMS OF MO NE CO. SSOURI  (NY  ORP - MO RP. NY  ONE CO. ONE CO. ONE CO. ONE CO. ONE CO. OMPANY IPANY ISSOURI JRI  48  VE INC.	87,864 13,385 680,530 92,197 49,002 0 173,404 684,772 19,322 184,020 0 51,013 13,605 0 0 2,513,822 11,574 6,896 46,032 9,148 51,081 18,170 3,343,922 8,529,614 7,566,206 84,597 7,486 19,665 8,227	53,429 13,613 806,427 91,040 51,369 20,118 185,179 716,602 19,698 211,537 0 65,107 15,737 0 52,566 0 2,678,116 10,528 6,661 71,612 9,880 53,597 19,373 3,588,708 52,307,526 8,136,211 88,972 8,526 211,374 9,756	31,775 14,469 933,473 99,753 55,782 20,481 230,597 750,102 20,721 215,740 58,768 74,825 16,276 0 64,135 42,319 3,745,360 14,853 6,884 109,522 10,653 62,779 22,671 3,588,708 56,260,799 9,235,591 93,731 9,862 23,017 9,453	36 16,275 1,113,276 99,086 53,744 21,725 233,191 783,180 22,872 264,227 68,557 79,991 18,466 0 63,424 45,910 4,745,815 15,511 6,735 105,066 11,005 62,779 24,526 4,873,611 60,880,658 10,218,189 97,248 10,329 25,553 9,661
421807 421846 421846 421866 421882 421888 421888 421890 421901 421908 421912 421914 421917 421922 421928 421929 421931 421934 421949 421957 425213  TOTAL  482235 482241 482242 482244	2 1 2 2 2 2 2 2 2 2 2 2 2 2 2 2 2 2 2 2	THE KS STATE TEL CO DBA COMOKAN DIAL, INC MO CONTEL SYSTEMS MO DBA GT CHARITON VALLEY TELEPHON CITIZENS TELEPHONE CO - MISOZARK TELEPHONE COMPANY FIDELITY TELEPHONE COMPANY FIDELITY TELEPHONE COMPANALLTEL MISSOURI INC. GOODMAN TEL. CO. GRAND RIVER MUTUAL TEL CO GREEN HILLS TELEPHONE COMPANY MCDONALD COUNTY TELEPHONE COMPANY MCDONALD COUNTY TELEPHONE COMPANY MCDONALD COUNTY TELEPHONE COMPANY MCDONALD COUNTY TELEPHONE CONTEL OF MISSOURI, INC. NEW LONDON TEL. CO. HOLWAY TELEPHONE COMPANORTHEAST MISSOURI RURAI ORCHARD FARM TELEPHONE STEELVILLE TEL. EXCH. INC. STOUTLAND TELEPHONE COM UNITED TELEPHONE CO. OF M SOUTHWESTERN BELL-MISSO MONTANA BLACKFOOT TEL. COOPERATIVE LINCOLN TEL. CO. INC. MID-RIVERS TEL. COOPERATIVE LINCOLN TEL. CO. INC.	PE SYSTEMS OF MO NE CO. SSOURI  ORP - MO RP. NY  ONE CO. DNE CO. DNE CO. DNE CO. COMPANY ISSOURI JRI  VE INC. INC.	87,864 13,385 680,530 92,197 49,002 0 173,404 684,772 19,322 184,020 0 51,013 13,605 0 0 2,513,822 11,574 6,896 46,032 9,148 51,081 18,170 3,343,922 8,529,614 7,566,206 84,597 7,486 19,665 8,227 131,444	53,429 13,613 806,427 91,040 51,369 20,118 185,179 716,602 19,698 211,537 0 65,107 15,737 0 2,678,116 10,528 6,661 71,612 9,880 53,597 19,373 3,588,708 52,307,526 8,136,211 88,972 8,526 21,374 9,756 135,432	31,775 14,469 933,473 99,753 55,782 20,481 230,597 750,102 20,721 215,740 58,768 74,825 16,276 0 64,135 42,319 3,745,360 14,853 6,884 109,522 10,653 62,779 22,671 3,588,708 56,260,799 9,235,591 93,731 9,862 23,017 9,453 137,754	36 16,275 1,113,276 99,086 53,744 21,725 233,191 783,180 22,872 264,227 68,557 79,991 18,466 0 63,424 45,910 4,745,815 15,511 6,735 105,066 11,005 62,779 24,526 4,873,611 60,880,658 10,218,189 97,248 10,329 25,553 9,661 140,916
421807 421846 421846 421865 421886 421885 421888 421890 421901 421908 421917 421922 421914 421917 421922 421928 421931 421934 421949 421957 425213  TOTAL  482235 482241 482244 482246 482247	2 1 2 2 2 2 2 2 2 2 2 2 2 2 2 2 2 2 2 2	THE KS STATE TEL CO DBA COMOKAN DIAL, INC MO CONTEL SYSTEMS MO DBA GT CHARITON VALLEY TELEPHOI CITIZENS TELEPHONE CO - MI OZARK TELEPHONE COMPAN FIDELITY TELEPHONE COMPAN ALLTEL MISSOURI INC. GOODMAN TEL. CO. GRAND RIVER MUTUAL TEL CO GREEN HILLS TELEPHONE COMPAN MICHOLOGICAL TELEPHONE COMPAN MCDONALD COUNTY TELEPH MARK TWAIN RURAL TELEPHOME MID-MISSOURI TELEPHONE CO CONTEL OF MISSOURI, INC. NEW LONDON TEL. CO. HOLWAY TELEPHONE COMPAN ORTHEAST MISSOURI RURAI ORCHARD FARM TELEPHONE STEELVILLE TEL. EXCH. INC. STOUTLAND TELEPHONE COM UNITED TELEPHONE CO. OF M SOUTHWESTERN BELL-MISSO MONTANA BLACKFOOT TEL. COOPERATI HOT SPRINGS TEL. CO. INTERBEL TEL. COOPERATIVE LINCOLN TEL. CO. INC. MID-RIVERS TEL. COOPERATIVE LINCOLN TELL. COOPERATIVE LINCO	E SYSTEMS OF MO NE CO. SSOURI  Y NY  ORP - MO RP. UNY  ONE CO. DNE CO. DNE CO. DNE CO. COMPANY  IPANY ISSOURI JRI  WE INC. INC.  YE INC. MONTANA	87,864 13,385 680,530 92,197 49,002 0 173,404 684,772 19,322 184,020 0 51,013 13,605 0 0 2,513,822 11,574 6,896 46,032 9,148 51,081 18,170 3,343,922 8,529,614 7,566,206 84,597 7,486 19,665 8227 131,444 205,315	53,429 13,613 806,427 91,040 51,369 20,118 185,179 716,602 19,698 211,537 0 65,107 15,737 0 2,678,116 10,528 6,661 71,612 9,880 53,597 19,373 3,588,708 52,307,526 8,136,211 88,972 8,526 21,374 9,756 135,432 163,530	31,775 14,469 933,473 99,753 55,782 20,481 230,597 750,102 20,721 215,740 58,768 74,825 16,276 0 64,135 42,319 3,745,360 14,853 6,884 109,522 10,653 62,779 22,671 3,588,708 56,260,799 9,235,591 93,731 9,862 23,017 9,453 137,754 166,518	36 16,275 1,113,276 99,086 53,744 21,725 233,191 783,180 22,872 264,227 68,557 79,991 18,466 0 63,424 45,910 4,745,815 15,511 6,735 105,066 11,005 62,779 24,526 4,873,611 60,880,658 10,218,189 97,248 10,329 25,553 9,661 140,916 164,041
421807 421846 421846 421866 421882 421885 421888 421888 421890 421901 421908 421912 421914 421917 421922 421928 421929 421931 421934 421949 421951 421957 425213  TOTAL  482235 482241 482244 482246 482246 482247 482248	2 1 2 2 2 2 2 2 2 2 2 2 2 2 2 2 2 2 2 2	THE KS STATE TEL CO DBA COMOKAN DIAL, INC MO CONTEL SYSTEMS MO DBA GT CHARITON VALLEY TELEPHONE CHARITON VALLEY TELEPHONE CO- MISOZARK TELEPHONE COMPANY FIDELITY TELEPHONE COMPANY FIDELITY TELEPHONE COMPANY FIDELITY TELEPHONE COMPANY MISOZOMAN TEL. CO. GRAND RIVER MUTUAL TEL CO GREEN HILLS TELEPHONE COMPANY MCDONALD COUNTY TELEPHONE LE-RU TELEPHONE COMPANY MCDONALD COUNTY TELEPHOME MID-MISSOURI TELEPHONE CO CONTEL OF MISSOURI, INC. NEW LONDON TEL. CO. HOLWAY TELEPHONE COMPA NORTHEAST MISSOURI RURAI ORCHARD FARM TELEPHONE STEELVILLE TEL. EXCH. INC. STOUTLAND TELEPHONE CO. OF MONTANA BLACKFOOT TEL. COOPERATI HOT SPRINGS TEL. CO. INTERBEL TEL. COOPERATI NEMONT TELEPHONE COOP I NORTHERN TEL. COOPERATI NEMONT TELEPHONE COOP MORTHERN TEL. COOPINC MID-RIVERS TEL. COOPERATI NEMONT TELEPHONE COOP MORTHERN TEL. COOPINC MID-RIVERS TEL. C	E SYSTEMS OF MO NE CO. SSOURI  (NY  ORP - MO RP. ANY  ONE CO. DNE CO. DNE CO. COMPANY  IPANY ISSOURI JRI  VE INC. INC. //E INC. MONTANA T	87,864 13,385 680,530 92,197 49,002 0 173,404 684,772 19,322 184,020 0 51,013 13,605 0 0 2,513,822 11,574 6,896 46,032 9,148 51,081 18,170 3,343,922 8,529,614 7,566,206 84,597 7,486 19,665 8,227 131,444 205,315 20,409	53,429 13,613 806,427 91,040 51,369 20,118 185,179 716,602 19,698 211,537 0 52,566 0 2,678,116 10,528 6,661 71,612 9,880 53,597 19,373 3,588,708 52,307,526  8,136,211 88,972 8,526 21,374 9,756 135,432 163,530 21,494	31,775 14,469 933,473 99,753 55,782 20,481 230,597 750,102 20,721 215,740 58,768 74,825 16,276 0 64,135 42,319 3,745,360 14,853 6,884 109,522 10,653 62,779 22,671 3,588,708 56,260,799 9,235,591 9,862 23,017 9,453 137,754 166,518 22,359	36 16,275 1,113,276 ,99,086 53,744 21,725 233,191 783,180 22,872 264,227 68,557 79,991 18,466 0 63,424 45,910 4,745,815 15,511 6,735 105,066 11,005 62,779 24,526 4,873,611 60,880,658 10,218,189 97,248 10,329 25,553 9,661 140,916 164,041 18,781
421807 421846 421846 421866 421882 421888 421888 421880 421901 421908 421912 421914 421917 421922 421928 421929 421931 421931 421949 421951 421957 425213  TOTAL  482235 482241 482246 482247 482248	2 1 2 2 2 2 2 2 2 2 2 2 2 2 2 2 2 2 2 2	THE KS STATE TEL CO DBA COMOKAN DIAL, INC MO CONTEL SYSTEMS MO DBA GT CHARITON VALLEY TELEPHONE CHARITON VALLEY TELEPHONE COMPAN FIDELITY TELEPHONE COMPAN FIDELITY TELEPHONE COMPAN FIDELITY TELEPHONE COMPAN GOODMAN TEL. CO. GRAND RIVER MUTUAL TEL CO GREEN HILLS TELEPHONE COMPAN MICHORITOR COMPAN MORTHEAST MISSOURI RURAL ORCHARD FARM TELEPHONE STEELVILLE TEL. EXCH. INC. STOUTLAND TELEPHONE COM MITTED TELEPHONE COM MONTANA BLACKFOOT TEL. COOPERATT HOT SPRINGS TEL. CO. INTERBEL TEL. COOPERATT NEMONT TELEPHONE COMP INORTHERN TEL. COOPINC MID-RIVERS TEL. COOPINC MICHORITOR COMP INORTHERN TEL. COOPINC MICHORITOR COMP INDRING TEL. MICHORITOR COMP INDRING TE	E SYSTEMS OF MO NE CO. SSOURI  (NY  ORP - MO RP. ANY  ONE CO. DNE CO. DNE CO. COMPANY  IPANY ISSOURI JRI  VE INC. INC. //E INC. MONTANA T	87,864 13,385 680,530 92,197 49,002 0 173,404 684,772 19,322 184,020 0 51,013 13,605 0 0 2,513,822 11,574 6,896 46,032 9,148 51,081 18,170 3,343,922 8,529,614 7,566,206 84,597 7,486 19,665 8,227 131,444 205,315 20,409 798,101	53,429 13,613 806,427 91,040 51,369 20,118 185,179 716,602 19,698 211,537 0 65,107 15,737 0 52,566 0 2,678,116 10,528 6,661 71,612 9,880 53,597 19,373 3,588,708 52,307,526  8,136,211  88,972 8,526 21,374 9,756 135,432 163,530 21,494 874,491	31,775 14,469 933,473 99,753 55,782 20,481 230,597 750,102 20,721 215,740 58,768 74,825 16,276 0 64,135 42,319 3,745,360 14,853 6,884 109,522 10,653 62,779 22,671 3,588,708 56,260,799 9,235,591 93,731 9,862 23,017 9,453 137,754 166,518 22,359 878,089	36 16,275 1,113,276 99,086 53,744 21,725 233,191 783,180 22,872 264,227 68,557 79,991 18,466 0 63,424 45,910 4,745,815 15,511 6,735 105,066 11,005 62,779 24,526 4,873,611 60,880,658 10,218,189 97,248 10,329 25,553 9,661 140,916 164,041 18,781 924,761
421807 421846 421846 421866 421882 421885 421888 421888 421890 421901 421908 421912 421914 421917 421922 421928 421929 421931 421934 421949 421951 421957 425213  TOTAL  482235 482241 482244 482246 482246 482247 482248	2 1 2 2 2 2 2 2 2 2 2 2 2 2 2 2 2 2 2 2	THE KS STATE TEL CO DBA COMOKAN DIAL, INC MO CONTEL SYSTEMS MO DBA GT CHARITON VALLEY TELEPHONE CHARITON VALLEY TELEPHONE CO- MISOZARK TELEPHONE COMPANY FIDELITY TELEPHONE COMPANY FIDELITY TELEPHONE COMPANY FIDELITY TELEPHONE COMPANY MISOZOMAN TEL. CO. GRAND RIVER MUTUAL TEL CO GREEN HILLS TELEPHONE COMPANY MCDONALD COUNTY TELEPHONE LE-RU TELEPHONE COMPANY MCDONALD COUNTY TELEPHOME MID-MISSOURI TELEPHONE CO CONTEL OF MISSOURI, INC. NEW LONDON TEL. CO. HOLWAY TELEPHONE COMPA NORTHEAST MISSOURI RURAI ORCHARD FARM TELEPHONE STEELVILLE TEL. EXCH. INC. STOUTLAND TELEPHONE CO. OF MONTANA BLACKFOOT TEL. COOPERATI HOT SPRINGS TEL. CO. INTERBEL TEL. COOPERATI NEMONT TELEPHONE COOP I NORTHERN TEL. COOPERATI NEMONT TELEPHONE COOP MORTHERN TEL. COOPINC MID-RIVERS TEL. COOPERATI NEMONT TELEPHONE COOP MORTHERN TEL. COOPINC MID-RIVERS TEL. C	RE SYSTEMS OF MO NE CO. SSOURI  (NY  ORP - MO RP. ANY  ONE CO. DNE CO. DNE CO. COMPANY  IPANY ISSOURI JRI  VE INC. INC. //E INC. MONTANA T	87,864 13,385 680,530 92,197 49,002 0 173,404 684,772 19,322 184,020 0 51,013 13,605 0 0 2,513,822 11,574 6,896 46,032 9,148 51,081 18,170 3,343,922 8,529,614 7,566,206 84,597 7,486 19,665 8,227 131,444 205,315 20,409	53,429 13,613 806,427 91,040 51,369 20,118 185,179 716,602 19,698 211,537 0 52,566 0 2,678,116 10,528 6,661 71,612 9,880 53,597 19,373 3,588,708 52,307,526  8,136,211 88,972 8,526 21,374 9,756 135,432 163,530 21,494	31,775 14,469 933,473 99,753 55,782 20,481 230,597 750,102 20,721 215,740 58,768 74,825 16,276 0 64,135 42,319 3,745,360 14,853 6,884 109,522 10,653 62,779 22,671 3,588,708 56,260,799 9,235,591 9,862 23,017 9,453 137,754 166,518 22,359	36 16,275 1,113,276 ,99,086 53,744 21,725 233,191 783,180 22,872 264,227 68,557 79,991 18,466 0 63,424 45,910 4,745,815 15,511 6,735 105,066 11,005 62,779 24,526 4,873,611 60,880,658 10,218,189 97,248 10,329 25,553 9,661 140,916 164,041 18,781
421807 421846 421846 421866 421882 421885 421888 421890 421901 421908 421917 421922 421914 421917 421922 421928 421929 421931 421934 421949 421957 425213  TOTAL  482235 482241 482242 482244 482248 482249 482250 482251 482251	2 1 2 2 2 2 2 2 2 2 2 2 2 2 2 2 2 2 2 2	THE KS STATE TEL CO DBA COMOKAN DIAL, INC MO CONTEL SYSTEMS MO DBA GT CHARITON VALLEY TELEPHONE CHARITON VALLEY TELEPHONE CO- MISOZARK TELEPHONE COMPANY FIDELITY TELEPHONE COMPANY FIDELITY TELEPHONE COMPANY FIDELITY TELEPHONE COMPANY MISOZOMAN TEL. CO. GRAND RIVER MUTUAL TEL CO GREEN HILLS TELEPHONE COMPANY MCDONALD COUNTY TELEPHONE LE-RU TELEPHONE COMPANY MCDONALD COUNTY TELEPHOME MID-MISSOURI TELEPHONE CO CONTEL OF MISSOURI, INC. NEW LONDON TEL. CO. HOLWAY TELEPHONE COMPANY MORTHEAST MISSOURI RURAI ORCHARD FARM TELEPHONE STEELVILLE TEL. EXCH. INC. STOUTLAND TELEPHONE CO. OF M SOUTHWESTERN BELL-MISSO  MONTANA BLACKFOOT TEL. COOPERATIV HOT SPRINGS TEL. CO. INTERBEL TEL. COOPERATIVE LINCOLN TEL. CO. INC. MID-RIVERS TEL. COOPERATIVE NEMONT TELEPHONE COOP I NORTHERN TEL. COOP INC M CENTURYTEL OF MONTANA, I PROJECT TEL. COO	NE SYSTEMS OF MO NE CO. SSOURI Y NY  ORP - MO RP. LINY  ONE CO. DNE CO. DNE CO. DNE CO. COMPANY  IPANY ISSOURI JRI  VE INC. INC. MONTANA T NC.	87,864 13,385 680,530 92,197 49,002 0 173,404 684,772 19,322 184,020 0 51,013 13,605 0 0 2,513,822 11,574 6,896 46,032 9,148 51,081 18,170 3,343,922 8,529,614 7,566,206 84,597 7,486 19,665 82,27 131,444 205,315 20,409 798,101 52,655 54,853 7,835	53,429 13,613 806,427 91,040 51,369 20,118 185,179 716,602 19,698 211,537 0 52,566 0 2,678,116 10,528 6,661 71,612 9,880 53,597 19,373 3,588,708 52,307,526  8,136,211 88,972 8,526 21,374 9,756 135,432 163,530 21,494 874,491 63,582 66,685 8,362	31,775 14,469 933,473 99,753 55,782 20,481 230,597 750,102 20,721 215,740 58,768 74,825 16,276 0 64,135 42,319 3,745,360 14,853 6,884 109,522 10,653 62,779 22,671 3,588,708 56,260,799 9,235,591 9,453 137,754 166,518 22,359 878,089 70,043 60,913 8,778	36 16,275 1,113,276 99,086 53,744 21,725 233,191 783,180 22,872 264,227 68,557 79,991 18,466 0 63,424 45,910 4,745,815 15,511 6,735 105,066 11,005 62,779 24,526 4,873,611 60,880,658 10,218,189 97,248 10,329 25,553 9,661 140,916 164,041 18,781 924,761 77,833 62,788 9,390
421807 421846 421846 421866 421882 421888 421886 421888 421890 421901 421908 421912 421914 421917 421922 421928 421929 421931 421949 421951 421951 421951 421951 421949 421951 421951 421951 482242 482244 482246 482247 482248 482249 482250 482251 482251 482251 482251	2 1 2 2 2 2 2 2 2 2 2 2 2 2 2 2 2 2 2 2	THE KS STATE TEL CO DBA COMOKAN DIAL, INC MO CONTEL SYSTEMS MO DBA GT CHARITON VALLEY TELEPHONE CHARITON VALLEY TELEPHONE CO- MISOZARK TELEPHONE COMPANY FIDELITY TELEPHONE COMPANY MCDOMAN TEL. CO. GRAND RIVER MUTUAL TEL CO GREEN HILLS TELEPHONE COMPANY MCDOMALD COUNTY TELEPHONE LE-RU TELEPHONE COMPANY MCDOMALD COUNTY TELEPHONE MID-MISSOURI TELEPHONE CO CONTEL OF MISSOURI, INC. NEW LONDON TEL. CO. HOLWAY TELEPHONE COMPANY NORTHEAST MISSOURI RURAI ORCHARD FARM TELEPHONE STEELVILLE TEL. EXCH. INC. STOUTLAND TELEPHONE CO. OF M SOUTHWESTERN BELL-MISSO  MONTANA BLACKFOOT TEL. COOPERATI HOT SPRINGS TEL. CO. INTERBEL TEL. COOPERATI NEMONT TELEPHONE COOP INORTHERN TEL. COOPINC M CENTURYTEL OF MONTANA, I PROJECT TEL. CO. RANGE TEL. COOPINC MT SOUTHERN MONTANA TEL. CO 3-RIVERS TEL. COOPERATIVE I SOUTHERN MONTANA TEL. CO	PE SYSTEMS OF MO NE CO. SSOURI  NY  ORP - MO RP. ANY  ONE CO. DNE CO. DNE CO. DNE CO. TELL. CO. COMPANY  IPANY ISSOURI JIRI  VE INC. INC.  MONTANA T NC.  O. NC.	87,864 13,385 680,530 92,197 49,002 0 173,404 684,772 19,322 184,020 0 51,013 13,605 0 0 2,513,822 11,574 6,896 46,032 9,148 51,081 18,170 3,343,922 8,529,614 7,566,206 84,597 7,486 19,665 8,227 131,444 205,315 20,409 798,101 52,655 54,853 7,835 199,375	53,429 13,613 806,427 91,040 51,369 20,118 185,179 716,602 19,698 211,537 0 65,107 15,737 0 52,566 0 2,678,116 10,528 6,661 71,612 9,880 53,597 19,373 3,588,708 52,307,526  8,136,211 88,972 8,526 21,374 9,756 135,432 163,530 21,494 874,491 63,582 66,685 8,362 218,898	31,775 14,469 933,473 99,753 55,782 20,481 230,597 750,102 20,721 215,740 58,768 74,825 16,276 0 64,135 42,319 3,745,360 14,853 6,884 109,522 10,653 62,779 22,671 3,588,708 56,260,799 9,235,591 93,731 9,862 23,017 9,453 137,754 166,518 22,359 878,089 70,043 60,913 8,778 204,253	36 16,275 1,113,276 99,086 53,744 21,725 233,191 783,180 22,872 264,227 68,557 79,991 18,466 0 63,424 45,910 4,745,815 15,511 6,735 105,066 11,005 62,779 24,526 4,873,611 60,880,658 10,218,189 97,248 10,329 25,553 9,661 140,916 164,041 18,781 924,761 77,833 62,788 9,390 211,327
421807 421846 421846 421866 421882 421885 421888 421890 421901 421908 421917 421922 421914 421917 421922 421928 421929 421931 421934 421949 421957 425213  TOTAL  482235 482241 482242 482244 482248 482249 482250 482251 482251	2 1 2 2 2 2 2 2 2 2 2 2 2 2 2 2 2 2 2 2	THE KS STATE TEL CO DBA COMOKAN DIAL, INC MO CONTEL SYSTEMS MO DBA GT CHARITON VALLEY TELEPHONE CHARITON VALLEY TELEPHONE CO- MISOZARK TELEPHONE COMPANY FIDELITY TELEPHONE COMPANY FIDELITY TELEPHONE COMPANY FIDELITY TELEPHONE COMPANY MISOZOMAN TEL. CO. GRAND RIVER MUTUAL TEL CO GREEN HILLS TELEPHONE COMPANY MCDONALD COUNTY TELEPHONE LE-RU TELEPHONE COMPANY MCDONALD COUNTY TELEPHOME MID-MISSOURI TELEPHONE CO CONTEL OF MISSOURI, INC. NEW LONDON TEL. CO. HOLWAY TELEPHONE COMPANY MORTHEAST MISSOURI RURAI ORCHARD FARM TELEPHONE STEELVILLE TEL. EXCH. INC. STOUTLAND TELEPHONE CO. OF M SOUTHWESTERN BELL-MISSO  MONTANA BLACKFOOT TEL. COOPERATIV HOT SPRINGS TEL. CO. INTERBEL TEL. COOPERATIVE LINCOLN TEL. CO. INC. MID-RIVERS TEL. COOPERATIVE NEMONT TELEPHONE COOP I NORTHERN TEL. COOP INC M CENTURYTEL OF MONTANA, I PROJECT TEL. COO	PE SYSTEMS OF MO NE CO. SSOURI  NY  ORP - MO RP. NY  ONE CO. DNE CO. DNE CO. DNE CO. DNE CO. TELL. CO. COMPANY ISSOURI JRI  VE INC. INC. JE INC. MONTANA T NC. OR NY NC. JE ASSN. INC.	87,864 13,385 680,530 92,197 49,002 0 173,404 684,772 19,322 184,020 0 51,013 13,605 0 0 2,513,822 11,574 6,896 46,032 9,148 51,081 18,170 3,343,922 8,529,614 7,566,206 84,597 7,486 19,665 82,27 131,444 205,315 20,409 798,101 52,655 54,853 7,835	53,429 13,613 806,427 91,040 51,369 20,118 185,179 716,602 19,698 211,537 0 52,566 0 2,678,116 10,528 6,661 71,612 9,880 53,597 19,373 3,588,708 52,307,526  8,136,211 88,972 8,526 21,374 9,756 135,432 163,530 21,494 874,491 63,582 66,685 8,362	31,775 14,469 933,473 99,753 55,782 20,481 230,597 750,102 20,721 215,740 58,768 74,825 16,276 0 64,135 42,319 3,745,360 14,853 6,884 109,522 10,653 62,779 22,671 3,588,708 56,260,799 9,235,591 9,453 137,754 166,518 22,359 878,089 70,043 60,913 8,778	36 16,275 1,113,276 99,086 53,744 21,725 233,191 783,180 22,872 264,227 68,557 79,991 18,466 0 63,424 45,910 4,745,815 15,511 6,735 105,066 11,005 62,779 24,526 4,873,611 60,880,658 10,218,189 97,248 10,329 25,553 9,661 140,916 164,041 18,781 924,761 77,833 62,788 9,390

SACODE	TVDE	BY STUDY AREA (IN THOUSA		1006	1007	1009
SACODE	TYPE	NAME	1995	1996	1997	1998
483310	2	CENTRAL MONTANA COMMUNICATIONS, INC.	85,621	93,106	95,358	100,435
484322	2	CITIZENS TELECOMMUNICATIONS CO. OF MONTANA	99,666	95,022	101,998	101,823
485104	1	MOUNTAIN BELL-MONTANA	5,584,300	6,039,350	7,124,906	8,030,692
TOTAL		NEBRASKA	15.971.169	17,066,678	19,309,393	20,906,603
371186	1	GTE NORTH INC NEBRASKA	674,319	734,714	875,102	951,308
371516	2	ARAPAHOE TELEPHONE COMPANY	13,047	13,616	28,853	39,461
371517	$\frac{1}{2}$	ARLINGTON TELEPHONE COMPANY	12,124	13,236	7,477	7,233
371518	2	ELSIE COMMUNICATIONS, INC.	0	0	3,248	3,530
371524	2	BLAIR TELEPHONE COMPANY	94,445	117,551	135,303	159,159
371525	2	THREE RIVER TELCO	14,341	14,567	15,565	15,565
371526	2	CAMBRIDGE TELEPHONE COMPANY - NE	16,065	18,682	19,426	21,375
371531 371534	2 2	CLARKS TELEPHONE COMPANY COZAD TELEPHONE COMPANY	10,932 32,339	11,710 35,223	12,321 37,443	13,613 38,831
371534	$\frac{2}{2}$	CURTIS TELEPHONE COMPANY	10,138	11,050	11,393	11,403
371537	$\frac{2}{2}$	DALTON TEL. CO.,INC.	13,809	14,002	14,757	14,311
371540	2	DILLER TELEPHONE COMPANY	9,066	9,538	10,356	10,801
371542	2	EASTERN NEBRASKA TELEPHONE COMPANY	34,021	35,294	36,932	43,009
371553	2	GLENWOOD TELEPHONE MEMBERSHIP CORP.	31,738	34,013	35,108	35,108
371557	2	NEBRASKA (CONT.) HARTMAN TELEPHONE EXCHANGES INC.	4,650	4,755	4,890	4,963
371558	$\frac{2}{2}$	HEMINGFORD COOP. TELEPHONE COMPANY	13,928	13,943	14,775	14,873
371567	$\frac{2}{2}$	KEYSTONE-ARTHUR TELEPHONE COMPANY	5,130	4,607	4,881	5,727
371568	1	ALIANT COMMUNICATIONS CO.	3,992,181	4,302,781	4,732,840	5,181,839
371574	2	NEBRASKA CENTRAL TELEPHONE COMPANY	77,054	79,378	110,142	90,355
371577	2	GREAT PLAINS COMMUNICATIONS, INC.	311,490	315,086	361,570	451,610
371586	2	ROCK COUNTY TEL. CO.	11,741	13,138	13,848	15,250
371591 371592	2 2	SOUTHEAST NEBRASKA TEL. CO. STANTON TEL. CO.,INC.	105,579 17,222	124,144 19,170	122,830 21,857	57,535 23,203
371595	$\frac{2}{2}$	UNITED TELEPHONE CO. OF THE WEST-NE	410,584	428,192	451,220	507.369
371597	$\frac{2}{2}$	WAUNETA TEL. CO.	7,444	7,621	7,740	7,608
372455	2	BENKELMAN TELEPHONE COMPANY INC.	15,223	15,765	16,432	15,195
375143	1	NORTHWESTERN BELL-NEBRASKA	10,032,558	10,674,903	12,203,082	13,166,371
TOTAL		NEVADA	18,237,239	19,489,801	22,203,349	28,587,529
552220	2	FILER MUTUAL TELEPHONE COMPANY - NV	7,977	6,875	7,787	9,808
552223	2	CENTURYTEL OF THE GEM STATE-NV	6,120	6,904	6,463	6,748
552233	$\frac{1}{2}$	RURAL TELEPHONE COMPANY - NV	7,167	8,292	10,503	11,041
552284	2	BEEHIVE TELEPHONE COMPANY, INC., NV	1,718	1,412	1,274	4,984
552302	1	CONTEL OF CALIFORNIA - NEVADA	402,084	402,084	402,084	402,084
552348	1	CENTRAL TELEPHONE COMPANY - NEVADA	12,252,000	12,768,790	14,133,774	20,032,585
552349 552351	2 2	CHURCHILL CO. TEL. & TEL. SYSTEM LINCOLN COUNTY TELEPHONE SYSTEM INC.	180,483 21,283	198,483 22,537	221,529 25,266	231,685 25,618
552353	2	MOAPA VALLEY TELEPHONE COMPANY	37,294	42,914	47,545	49,793
552356	$\frac{1}{2}$	RIO VIRGIN TELEPHONE COMPANY	50,432	60,001	71,355	105,845
553304	2	HUMBOLDT TELEPHONE COMPANY	4,666	8,125	8,904	9,442
554431	2	CITIZENS TELECOMMUNICATIONS OF NEVADA-NORTH	276,197	335,038	502,467	415,000
554432	2	CITIZENS TELECOMMUNICATIONS OF NEVADA-SOUTH	27,045	27,045	26,176	34,717
555173	1	NEVADA BELL	4,962,772	5,601,301	6,738,221	7,248,177
TOTAL		NEW HAMPSHIRE	11,156,519	12,608,127	14,892,608	17,394,393
120038	2	BRETTON WOODS TEL. CO.	2,682	2,704	2,704	2,704
120039	2	GRANITE STATE TEL., INC.	108,522	128,267	135,995	147,874
120040	2	CHICHESTER TEL. CO.	17,345	19,224		23,690
120045	2	KEARSARGE TEL. CO.	82,889	97,505	105,068	122,981
120046 120047	2 2	MERIDEN TEL. CO. MERRIMACK COUNTY TEL. CO.	6,465 76,539	7,854 84,025	8,112 74,360	8,896 124,066
120047	$\frac{2}{2}$	UNION TEL. CO.	59,255	68,123	74,360	124,863
120050	2	WILTON TEL. CO NH	37,799	40,851	55,352	59,419
123321	2	MCTA, INC.	61,986	69,619	100,296	169,996
125113	1	NEW ENGLAND TELNH	10,703,036	12,089,954	14,315,396	16,609,904
TOTAL		NEW JERSEY	98,783,544	108,164,198	119,329,460	130,217,060
160135	2	WARWICK VALLEY TEL. CONJ	105,498	111,391	119,005	119.005
160138	1	UNITED TEL. CO. OF NJ. INC.	2,631,046	2,755,793	3,001,058	4.335.490
165120	1	NEW JERSEY BELL	96,047,000	105,297,014	116,209,397	125,762,565
TOTAL		NEW MEVICO	15 400 113	17 700 710	19 002 202	10 225 500
TOTAL	2	NEW MEXICO	15,400,113	16,608,719	18,902,282	19,335,508
492066 492080	2 1	DELL TELEPHONE CO-OP. INCNM GTE SOUTHWEST INC NEW MEXICO	2,993 717,711	3,396 734,298	3,696 1,254,656	3,741 1,207,099
492176	2	VALLEY TELEPHONE COOPERATIVE INC-NM	15,915	18,837	17,611	19,582
492177	2	CONTEL OF THE WEST - NEW MEXICO	387,423	404,640	494,464	535
492259	2	BACA VALLEY TEL. CO.	7,419	8,105	8,679	10,124
492262	2	E.N.M.R. TEL COOP. INCNM	145,040	153,782	160,616	167,167
492263	2	LA JICARITA RURAL TEL. COOP. INC.	27,405	30,728	33,408	35,982
492264 492265	2 2	LEACO RURAL TEL. COOPERATIVE INC. TULAROSA BASIN TELEPHONE COMPANY, INC.	11,173 0	12,628 27,501	20,969 71,337	21,773 77,496
492268	$\frac{2}{2}$	WESTERN NEW MEXICO TEL. CO., INC.	63,965	89,941	88,289	95,148
492270	$\frac{2}{2}$	PENASCO VALLEY TEL. COOPERATIVE INC.	35,308	38,007	32,002	31,994
492272	2	ROOSEVELT COUNTY RURAL TEL. COOP.,INC.	24,288	27,334	42,351	61,299
492274	2	CENTURY TELEPHONE OF SOUTHWEST, INCNM	51,193	58,854	59,149	56,149
494449	2	NAVAJO COMMUNICATIONS CO INC-NM	41,495	43,250	43,250	50,732

SACODE TYPE NAME 1995 1996 1997 1998 495105 MOUNTAIN BELL-NEW MEXICO 13,868,787 14.957.418 16,571,805 17,496,687 TOTAL NEW YORK 221,742,886 235,819,794 264,002,047 264,957,093 ARMSTRONG TEL. CO.-NY AU SABLE VALLEY TEL. CO. INC. 44,170 150071 45.678 47,191 2 63,358 102,378 81,656 150072 61.960 63,349 2 2 BERKSHIRE TEL. CORP. 150073 95,674 106,885 112.803 CHAMPLAIN TEL. CO. 150077 63,329 75.329 89,623 94,458 CHAUTAUQUA & ERIE TEL. CORP. 149,528 150078 153,670 153,766 161,781 CHAZY & WESTPORT TEL. CORP. 150079 58.720 57,896 59.247 65,294 150081 CITIZENS TEL. CO. OF HAMMOND, NY 15.185 14.005 16.939 17,453 NEW YORK (CONT.) 370,442 150084 292,772 304.536 TACONIC TEL. CORP. 374,872 CROWN POINT TEL. CORP.
DEPOSIT TELEPHONE CO. INC. 2 2 12,804 150085 12,480 13,233 13.834 150089 131.941 130,116 139,123 144,055 DUNKIRK AND FREDONIA TEL. CO. EDWARDS TELEPHONE CO. INC. 150091 159,498 177,154 182,793 166,713 150092 24,756 29,565 32.218 42,658 EMPIRE TELEPHONE CORP - NEW YORK 103,445 150093 94,598 95,713 117,928 150095 THE FISHERS ISLAND TEL. CO. 5.584 5,474 5,618 5,631 GERMANTOWN TEL. CO., INC. 150097 33,653 36,678 64,573 66,920 HANCOCK TEL. CO.-NY FRONTIER COMM. OF NY, INC. MARGARETVILLE TEL. CO. INC. 16,308 150099 17,271 22 572 15,617 1,701,625 150100 1.534.061 1,773,845 1,698,562 35,636 150104 30.940 34,075 40.956 MIDDLEBURGH TELEPHONE CO. 150105 75,608 75,353 76,405 72.126832,310 ALLTEL NEW YORK INC.- FULTON 150106 787,157 914,951 905.221 ALL'IEL NEW YORK INC. FOLION NEWPORT TEL. CO.,INC. NICHOLVILLE TEL. CO. INC. ALL'IEL NEW YORK INC. - JAMESTOWN OGDEN TELEPHONE COMPANY - NY 87,390 51,885 53,594 150107 49.392 2 2 2 41,037 150108 35.384 36,487 38,499 834,386 925,412 150109 814,773 885,666 150110 380,168 380,168 380,168 419,771 ONEIDA COUNTY RURAL TEL. CO. ALLTEL NY INC. - RED JACKET 2 2 150111 54,761 62,855 64,874 69,516 150113 37,695 37,695 43,105 43,105 ORISKANY FALLS TEL. CORP.
PATTERSONVILLE TEL CO- NEW YORK 2 2 150114 11,495 13,221 13,246 14,259 27,440 26,495 150116 25,185 27,771 2 PORT BYRON TEL. CO. 150118 55 954 62,146 11,812,000 62.221 68 479 11,938,387 13,036,865 11,328,380 150121 FRONTIER CORP FRONTIER COMM. OF SENECA GORHAM, INC. 150122 2 2 2 95,830 102,482 112,610 427,508 58,809 135,616 FRONTIER COMM. OF SYLVAN LAKE, INC. TOWNSHIP TEL. CO., INC. TRUMANSBURG HOME TEL. CO. 150128 374,163 397,876 447,267 57,190 150129 55,310 66,652 79,346 84.492 150131 87,876 120,300 VERNON TEL. CO., INC.
WARWICK VALLEY TEL. CO.-NY
CITIZENS TELECOMM. CO. OF NY-NY
CITIZENS TELECOMM. CO. OF NY-RED HOOK 47,999 150133 47,436 62,626 66,224 266,218 266,218 8,311,701 150135 216,548 242,612 3,436,000 154532 3,563,237 3,939,442 217,973 154533 220.499 392,500 304,729 CITIZENS TELECOMM. CO. OF NY-WEST. CNTY 248,000 239,415 381,007 154534 643,420 155130 NEW YORK TEL. 200,402,967 213,539,917 235,951,676 240,335,496 TOTAL NORTH CAROLINA 79,170,660 87,154,401 99,238,951 119,457,176 ATLANTIC TEL. MEMB. CORP. 230468 377,876 438,117 476,879 519,238 2 230469 BARNARDSVILLE TEL. CO. 25,195 26,137 27,953 29,018 19,309,655 230470 CAROLINA TEL. & TEL. CO 19,951,701 22,260,112 25,641,411 230471 2 2 2 2 CENTRAL TEL. CO. - NORTH CAROLINA 4,342,756 4,594,636 5,102,803 6,046,194 230473 CITIZENS TEL. CO.-NC 247,355 282,084 294.412 312,885 230474 THE CONCORD TEL. CO. 1,552,450 1,629,067 1,723,071 1,845,079 230476 3,114,699 ALLTEL CAROLINA INC.- NORTH 2,882,977 3,887,251 4,205,775 GTE SOUTH INC. - NORTH CAROLINA LEXCOM TELEPHONE COMPANY 230479 3,371,762 4,220,001 4,913,212 5,236,510 2 2 2 230483 0 655,714 783,093 19,723 230498 SALUDA MOUNTAIN TEL. CO. 21,119 27,943 37,057 421,513 400,126 230502 STAR TEL. MEMB. CORP. 378,921 441,495 CONTEL OF NC, INC. DBA GTE NC WILKES TEL. MEMB. CORP. 230509 1 1,510,979 1,831,922 2,100,057 2,352,653 230510 2 194,405 208,522 223,169 253,451 235193 SOUTHERN BELL-NC 44,956,606 50,436,269 57,124,861 71,753,317 5,742,792 6,357,473 7,180,617 TOTAL NORTH DAKOTA 6,861,626 381447 CONTEL OF ND, INC., DBA GTE ND 158,065 259,565 270,120 263,689 2 BEK COMMUNICATIONS COOPERATIVE 109,173 112,975 381604 69,203 116,047 2 2 2 2 CONSOLIDATED TELEPHONE COOPERATIVE 105,719 118,039 117,602 381607 56,580 DAKOTA CENTRAL RURAL TEL COOP ASSN 32,315 68,598 381610 70,385 65,884 36,036 INTER-COMMUNITY TELEPHONE COMPANY 15,295 32,496 36,540 381616 381617 MIDSTATE TELEPHONE COMPANY 20,903 21,413 22,118 23,263 381630 POLAR COMMUNICATIONS MUTUAL AID CORP 116,689 120,899 125,994 133,039 RESERVATION TELEPHONE COOPERATIVE 381632 68,783 102,560 110,925 103,567 381634 SOURIS RIVER TELECOMMUNICATIONS COOPERATIVE 192,282 213,457 214,318 186,771 2 WEST RIVER MUTUAL AID TELEPHONE CORP 205,378 255,692 270,377 381637 140,805 NORTHWESTERN BELL-NORTH DAKOTA 5,118,215 385144 4,871,872 5,521,954 5,866,910 TOTAL NORTHERN MARIANA ISLANDS 149,605 149,605 491,718 517,092 653700 MICRONESIAN TELECOMMUNICATIONS CORPORATION 149,605 149,605 491,718 517,092 TOTAL OHIO 123,278,106 131,766,101 139,823,918 148,314,115 CHILLICOTHE TEL. CO. 300597 577,655 687,883 723,608 764,053 2 300598 MCCLURE TEL. CO. 7,679 8,342 9,205 9,601 2 2 CONTINENTAL TEL. CO. OF OHIO 300607 32.581 34,431 37,637 38,976 300612 THE FARMERS MUTUAL TEL CO - OKOLONA, OH 4,349 4,669 4.895 6.632

SACODE TYPE NAME 1995 1996 1997 1998 51,866 300613 LITTLE MIAMI COMM, CORP. 37.958 42,867 48.094 OHIO (CONT.) 300615 GTE NORTH INC. - OHIO 11,436,641 11,507,513 11,986,756 11,755,129 300630 CENTRAL TELEPHONE COMPANY OF OHIO 1,411,231 1,554,545 1,651,887 1,721,445 300644 THE NOVA TEL. CO. 13,801 15,359 18,441 20,416 SYCAMORE TEL. CO. UNITED TEL. CO. OF OHIO 300658 22,911 25,289 26,923 28,208 300661 8,685,967 8,772,827 9,546,591 12,492,386 ALLTEL OHIO INC - WESTERN OHIO 1,897,748 1,972,919 300665 1.856,259 2,019,313 WESTERN RESERVE TEL. CO. 2,739,974 2,902,977 300666 2,702,332 2,975,461 C, C & S TELCO, INC.- OHIO 6,157 300682 5,901 6.037 8.166 CINCINNATI BELL-OHIO 18,059,892 19,713,724 20,007,444 21,766,806 305062 305150 OHIO BELL TEL CO 78,422,949 91,112,011 84,754,892 94,424,030 TOTAL 44,518,407 32.288.679 35,551,681 40,675,982 KANOKLA TELEPHONE ASSN.INC. - OK SOUTH CENTRAL TEL. ASSN., INC.-OK 15,230 431788 14,249 2 13.893 14,917 3,439 3,601 431831 3.502 7.339 ALLTEL OKLAHOMA, INC. 176,002 179,474 196,745 431965 189,747 ATLAS TELEPHONE CO. 431966 22,220 23,093 23,641 23,641 BIXBY TELEPHONE CO. 144,777 199,516 241,209 431969 160,919 CANADIAN VALLEY TELEPHONE CO. CARNEGIE TELEPHONE CO.INC. 431974 11.503 12,499 12.106 13,467 431976 20.986 22.904 19,473 15,394 CENTRAL OKLAHOMA TELEPHONE CO. CHEROKEE TELEPHONE CO. CHICKASAW TELEPHONE CO. 431977 29,059 29 059 29,059 29,159 431979 64,384 151,053 64,407 64,007 66,625 177,343 431980 139,982 170.754 CHOUTEAU TELEPHONE CO. 431981 49,443 42.214 42,214 54.338 OKLAHOMA COMMUNICATION SYSTEMS INC. 2 2 2 2 2 2 2 2 431984 295.483 325.286 343,974 361,272 CROSS TELEPHONE CO. 107,187 431985 109,955 82,908 114,621 DOBSON TELEPHONE CO. 62,791 55,527 431988 52,159 60,563 66,915 GRAND TELEPHONE CO. INC. HINTON TELEPHONE CO. 431994 42,786 54,101 50.299 431995 45,435 98,542 46,419 44.583 43,631 MCLOUD TELEPHONE CO. MID-AMERICA TEL.,INC. 432006 91,914 108,145 117,601 432010 22,486 23.922 22.221 24,368 OKLAHOMA ALLTEL, INC. OKLAHOMA TELEPHONE & TELEGRAPH INC. 432011 256,025 269,588 285,961 242,888 432013 31,291 22.818 25,377 28,961 OKLAHOMA WESTERN TELEPHONE CO. PANHANDLE TELEPHONE COOPERATIVE INC. 2 2 2 2 2 2 2 2 2 2 432014 36,448 36,697 36,957 36,423 432016 219,868 239,415 240,663 239.578 432017 144,387 PINE TELEPHONE CO INC- OK 87,285 81.232 123,363 432018 PIONEER TEL. COOP. INC. POTTAWATOMIE TELEPHONE CO. 786,994 693.212 727,367 849,280 30,405 432020 25.542 28.259 32,766 SALINA-SPAVINAW TEL. CO.,INC. SOUTHWEST OKLAHOMA TEL. CO. 432022 90,211 88.501 114,179 81,074 432025 10.995 12,466 10,414 14.271 3,895 432029 TERRAL TEL, CO. 3.824 3.824 3.303 TOTAH TELEPHONE CO. INC. 22,574 432030 20,392 24,304 29,195 VALLIANT TELEPHONE COMPANY 432032 34,406 35.894 36,747 45,166 WYANDOTTE TELEPHONE COMPANY 432034 8,215 7.892 8,021 9,543 1.922,667 2.291,637 2.797 225 432080 GTE SOUTHWEST INC. - OKLAHOMA 1.630.130 SOUTHWESTERN BELL-OKLAHOMA 30,644,008 35,200,946 435215 27,842,446 38,263,644 TOTAL OREGON 31,147,395 34,610,415 39,708,614 44.597.894 MIDVALE TEL. EXCH. INC. - OR BEAVER CREEK COOPERATIVE TEL. CO. 2,751 72,714 532226 2,485 3,127 66,600 74,058 532359 70,075 532361 CENTURYTEL OF EASTERN OREGON 695,771 877,002 966,828 1,078,119 CANBY TELEPHONE ASSOCIATION 160,638 171,500 532362 145,675 176,370 532363 CLEAR CREEK MUTUAL TELEPHONE CO. 62,216 65,670 66,685 67,492 532364 COLTON TELEPHONE COMPANY 19.513 20,639 20,265 20,424 532369 EAGLE TELEPHONE SYSTEM INC 3,935 4,602 4,413 4,332 CASCADE UTILITIES INC. 532371 157,042 161,472 170,984 146,058 ROOME TELECOMMUNICATIONS INC. 532375 10,262 10,999 11,936 14,538 532376 HELIX TELEPHONE COMPANY 2,653 2,488 2,500 2.554 532377 HOME TELEPHONE COMPANY 7,332 7,577 8,556 8,816 532378 TRANS-CASCADES TELEPHONE COMPANY 1,700 1,768 1,922 2,082 532383 MOLALLA TELEPHONE COMPANY 81,694 90,673 93,819 100,161 MONITOR COOPERATIVE TELEPHONE CO 532384 8,817 9,263 9,655 10,087 532385 MONROE TELEPHONE COMPANY 10,349 11,210 13,523 13,989 NEHALEM TELEPHONE AND TELEGRAPH 532387 22,557 23,686 24,004 24,416 532388 NORTH STATE TELEPHONE COMPANY - OR 5,872 5,897 6,086 7,301 532389 OREGON TELEPHONE CORPORATION 19,885 20,680 22,408 25,037 532390 OREGON-IDAHO UTILITIES, INC. 8,683 9,078 9,585 9,792 532392 PINE TELEPHONE SYSTEM INC. - OR 8,686 9,514 9,698 10,002 532393 PIONEER TELEPHONE COOPERATIVE 163,674 184,513 209,934 216,492 532397 SCIO MUTUAL TEL. ASSOCIATION 24,781 27,548 30,445 31,131 UNITED TELEPHONE CO OF THE NW - OR 532400 840,744 840,744 991,750 1,623,990 532404 ASOTIN TELEPHONE COMPANY - OREGON 932 1,197 1,165 1,105 GTE NORTHWEST INC. - OREGON OREGON (CONT.) 8,966,031 532416 5,698,552 6,534,496 7,849,305 MALHEUR HOMÉ TELEPHONE COMPANY 228,430 263,832 532456 211,532 247,758 533401 CITIZENS TELECOMMUNICATIONS COMPANY OF OREGON 164,169 169,983 188,546 241,331 535163 PACIFIC NORTHWEST BELL-OREGON 22,701,236 25,058,087 28,499,880 31,455,228 TOTAL 138,884,439 PENNSYLVANIA 129,232,055 148,868,579 158,166,586 BREEZEWOOD TELEPHONE COMPANY 170149 60,347 59,751 61,203 63,206 51,003 2 CANTON TELEPHONE COMPANY 170152 49,980 52.313 54,491

		BY STUDY AREA (IN THOUS	SANDS)			
SACODE	TYPE		1995	1996	1997	1998
450430		ENTER DEVICE THE EDITION OF CONTRACT	24.54	2 - 2 - 4 - 0 - 2	250 511	204.44.5
170168 170169	2 1	ENTERPRISE TELEPHONE COMPANY GTE NORTH INC PENNSYLVANIA	364,762 7,952,045	362,103 8,227,851	378,711 8,847,117	394,416 9,291,231
170109	1	CONTEL OF PA, INC. DBA GTE PA	7,932,043	729,263	871,511	928,305
170176	2	ALLTEL PENNSYLVANIA INC.	3,225,204	3,432,472	3,698,912	3,923,208
170177	2	LACKAWAXEN TEL. CO.	24,864	29,500	27,819	29,500
170178	2 2 2	FRONTIER COMMLAKEWOOD, INC.	23,204	23,889	24,495	25,557
170183 170189	2	MAHANOY & MAHANTONGO TEL. CO. ARMSTRONG TEL. COPA	51,651 25,791	50,656 27,272	53,303 28,861	55,050 27,542
170192	2	NORTH PENN TEL. CO.	56,410	61,362	63,767	65,462
170194	$\frac{2}{2}$	FRONTIER COMMOSWAYO RIVER, INC.	26,953	25,893	25,416	26,932
170201	1	GTE NORTH, INC PA	456,268	489,234	521,304	560,602
170206	2	SUGAR VALLEY TEL. CO.	12,524	13,822	14,574	18,551
170209 175000	1 1	UNITED TEL. CO. OF PA BELL OF PENNSYLVANIA	5,285,129 110,891,000	5,541,140 119,759,228	5,896,881 128,302,395	7,859,166 134,843,369
173000	1	BELL OF FENINS I LVAINIA	110,891,000	119,739,226	120,302,393	134,643,309
TOTAL		PUERTO RICO	20,344,737	21,420,667	22,661,447	24,348,937
633200	1	PUERTO RICO COMMUNICATION AUTHORITY	2,670,423	2,632,069	2,920,953	3,318,617
633201	1	PUERTO RICO TEL. CO.	17,674,314	18,788,598	19,740,494	21,030,320
TOTAL		DIJODE ICI AND	10 727 262	11 202 140	12 920 666	14 507 202
TOTAL 585114	1	RHODE ISLAND NEW ENGLAND TELRI	10,737,263 10,737,263	11,392,140 11,392,140	12,830,666 12,830,666	14,507,202 14,507,202
363114	1	NEW ENGLAND TELKI	10,737,203	11,392,140	12,830,000	14,307,202
TOTAL		SOUTH CAROLINA	38,393,648	42,028,694	48,799,490	55,751,608
240479	1	GTE SOUTH INC SOUTH CAROLINA	3,110,687	3,544,586	3,776,335	4,008,334
240506	2	UNITED TEL. CO. OF THE CAROLINAS	1,746,637	1,870,378	1,983,816	2,409,530
240512	2 2	BLUFFTON TEL. CO., INC.	56,234	65,961	65,961	65,961
240517 240520	$\frac{2}{2}$	ALLTEL SOUTH CAROLINA INC. FARMERS TEL COOP INC - SC	776,512 1,149,728	793,888 1,267,268	859,854 1,276,477	894,430 1,378,125
240521	$\frac{2}{2}$	FORT MILL TEL. CO.	1,149,728	1,207,208	258,896	273,439
240523	$\frac{2}{2}$	HARGRAY TEL. CO. INC.	673,664	757,884	757,884	802,406
240526	1	CONTEL OF SC, INC. DBA GTE SC	366,764	368,204	547,430	735,039
240527	2	HOME TEL. CO., INCSC	0	0	368,759	448,447
240528	2	HORRY TEL. COOP. INC.	887,532	1,000,135 0	1,006,169	1,315,382
240531 240533	2	LANCASTER TEL. CO. MCCLELLANVILLE TEL. CO. INC.	0 30,064	32,057	462,433 35,062	501,407 39,204
240539	2 2 2 2 2	PBT TELECOM, INC.	250,100	270,072	294,648	318,767
240542	2 2	ROCK HILL TEL. CO.	0	0	1,067,390	1,125,451
240551	2	WILLISTON TEL. CO.	101,375	126,588	142,980	147,858
245194	1	SOUTHERN BELL-SC	29,244,351	31,931,673	35,895,396	41,287,827
			* *			
TOTAL		SOUTH DAKOTA			5.897.772	6.130.433
TOTAL 391647	2	SOUTH DAKOTA CHEYENNE RIVER SIOUX TRIBAL TEL AUTH	5,363,161	5,533,643 48,439	5,897,772 53,524	6,130,433 56,472
391647 391652	2 2	CHEYENNE RIVER SIOUX TRIBAL TEL AUTH DAKOTA COOP TELECOMMUNICATIONS CO INC	5,363,161 45,318 82,087	5,533,643 48,439 89,339	53,524 90,219	56,472 96,001
391647 391652 391659		CHEYENNE RIVER SIOUX TRIBAL TEL AUTH DAKOTA COOP TELECOMMUNICATIONS CO INC GOLDEN WEST TELECOMM. COOP, INC.	5,363,161 45,318 82,087 206,158	5,533,643 48,439 89,339 225,725	53,524 90,219 229,510	56,472 96,001 243,526
391647 391652 391659 391666	2 2 2	CHEYENNE RIVER SIOUX TRIBAL TEL AUTH DAKOTA COOP TELECOMMUNICATIONS CO INC GOLDEN WEST TELECOMM. COOP, INC. JEFFERSON TELEPHONE COMPANY - SD	5,363,161 45,318 82,087 206,158 6,274	5,533,643 48,439 89,339 225,725 6,777	53,524 90,219 229,510 6,481	56,472 96,001 243,526 6,036
391647 391652 391659 391666 391667	2 2 2	CHEYENNE RIVER SIOUX TRIBAL TEL AUTH DAKOTA COOP TELECOMMUNICATIONS CO INC GOLDEN WEST TELECOMM. COOP, INC. JEFFERSON TELEPHONE COMPANY - SD KADOKA TELEPHONE COMPANY	5,363,161 45,318 82,087 206,158 6,274 5,996	5,533,643 48,439 89,339 225,725 6,777 6,237	53,524 90,219 229,510 6,481 6,687	56,472 96,001 243,526 6,036 6,411
391647 391652 391659 391666 391667 391668	2 2 2	CHEYENNE RIVER SIOUX TRIBAL TEL AUTH DAKOTA COOP TELECOMMUNICATIONS CO INC GOLDEN WEST TELECOMM. COOP, INC. JEFFERSON TELEPHONE COMPANY - SD KADOKA TELEPHONE COMPANY KENNEBEC TELEPHONE COMPANY	5,363,161 45,318 82,087 206,158 6,274 5,996 3,556	5,533,643 48,439 89,339 225,725 6,777 6,237 4,377	53,524 90,219 229,510 6,481 6,687 10,450	56,472 96,001 243,526 6,036 6,411 9,385
391647 391652 391659 391666 391667	2 2 2 2 2 2 2	CHEYENNE RIVER SIOUX TRIBAL TEL AUTH DAKOTA COOP TELECOMMUNICATIONS CO INC GOLDEN WEST TELECOMM. COOP, INC. JEFFERSON TELEPHONE COMPANY - SD KADOKA TELEPHONE COMPANY	5,363,161 45,318 82,087 206,158 6,274 5,996	5,533,643 48,439 89,339 225,725 6,777 6,237	53,524 90,219 229,510 6,481 6,687 10,450 72,465 8,904	56,472 96,001 243,526 6,036 6,411
391647 391652 391659 391666 391667 391668 391676 391679 391680	2 2 2 2 2 2 2	CHEYENNE RIVER SIOUX TRIBAL TEL AUTH DAKOTA COOP TELECOMMUNICATIONS CO INC GOLDEN WEST TELECOMM. COOP, INC. JEFFERSON TELEPHONE COMPANY - SD KADOKA TELEPHONE COMPANY KENNEBEC TELEPHONE COMPANY SANBORN TEL. COOP. STOCKHOLM-STRANDBURG TEL. CO. SULLY BUTTES TELEPHONE COOP. INC.	5,363,161 45,318 82,087 206,158 6,274 5,996 3,556 32,562 2,604 60,801	5,533,643 48,439 89,339 225,725 6,777 6,237 4,377 63,175 5,111 137,880	53,524 90,219 229,510 6,481 6,687 10,450 72,465 8,904 160,106	56,472 96,001 243,526 6,036 6,411 9,385 74,132 9,511 165,111
391647 391652 391652 391666 391667 391668 391676 391679 391680 391685	2 2 2 2 2 2 2 2 2 2 2 2 2 2 2 2 2 2 2	CHEYENNE RIVER SIOUX TRIBAL TEL AUTH DAKOTA COOP TELECOMMUNICATIONS CO INC GOLDEN WEST TELECOMM. COOP, INC. JEFFERSON TELEPHONE COMPANY - SD KADOKA TELEPHONE COMPANY KENNEBEC TELEPHONE COMPANY SANBORN TEL. COOP. STOCKHOLM-STRANDBURG TEL. CO. SULLY BUTTES TELEPHONE COOP. INC. VALLEY TELECOMM. COOP. ASSN.,INC.	5,363,161 45,318 82,087 206,158 6,274 5,996 3,556 32,562 2,604 60,801 28,542	5,533,643 48,439 89,339 225,725 6,777 6,237 4,377 63,175 5,111 137,880 50,946	53,524 90,219 229,510 6,481 6,687 10,450 72,465 8,904 160,106 51,208	56,472 96,001 243,526 6,036 6,411 9,385 74,132 9,511 165,111 54,253
391647 391652 391652 391666 391667 391668 391676 391679 391680 391685 391689	2 2 2 2 2 2 2 2 2 2 2 2 2 2 2 2 2 2 2	CHEYENNE RIVER SIOUX TRIBAL TEL AUTH DAKOTA COOP TELECOMMUNICATIONS CO INC GOLDEN WEST TELECOMM. COOP, INC. JEFFERSON TELEPHONE COMPANY - SD KADOKA TELEPHONE COMPANY KENNEBEC TELEPHONE COMPANY SANBORN TEL. COOP. STOCKHOLM-STRANDBURG TEL. CO. SULLY BUTTES TELEPHONE COOP. INC. VALLEY TELECOMM. COOP. ASSN.,INC. WEST RIVER COOPERATIVE TEL. CO.	5,363,161 45,318 82,087 206,158 6,274 5,996 3,556 32,562 2,604 60,801 28,542 20,781	5,533,643 48,439 89,339 225,725 6,777 6,237 4,377 63,175 5,111 137,880 50,946 50,611	53,524 90,219 229,510 6,481 6,687 10,450 72,465 8,904 160,106 51,208 52,907	56,472 96,001 243,526 6,036 6,411 9,385 74,132 9,511 165,111 54,253 50,557
391647 391652 391652 391666 391667 391668 391676 391679 391680 391685	2 2 2 2 2 2 2 2 2 2 2 2 2 2 2 2 2 2 2	CHEYENNE RIVER SIOUX TRIBAL TEL AUTH DAKOTA COOP TELECOMMUNICATIONS CO INC GOLDEN WEST TELECOMM. COOP, INC. JEFFERSON TELEPHONE COMPANY - SD KADOKA TELEPHONE COMPANY KENNEBEC TELEPHONE COMPANY SANBORN TEL. COOP. STOCKHOLM-STRANDBURG TEL. CO. SULLY BUTTES TELEPHONE COOP. INC. VALLEY TELECOMM. COOP. ASSN.,INC.	5,363,161 45,318 82,087 206,158 6,274 5,996 3,556 32,562 2,604 60,801 28,542	5,533,643 48,439 89,339 225,725 6,777 6,237 4,377 63,175 5,111 137,880 50,946	53,524 90,219 229,510 6,481 6,687 10,450 72,465 8,904 160,106 51,208	56,472 96,001 243,526 6,036 6,411 9,385 74,132 9,511 165,111 54,253
391647 391652 391652 391666 391667 391668 391676 391679 391680 391685 391689	2 2 2 2 2 2 2 2 2 2 2 2 2 2 2 2 2 2 2	CHEYENNE RIVER SIOUX TRIBAL TEL AUTH DAKOTA COOP TELECOMMUNICATIONS CO INC GOLDEN WEST TELECOMM. COOP, INC. JEFFERSON TELEPHONE COMPANY - SD KADOKA TELEPHONE COMPANY KENNEBEC TELEPHONE COMPANY SANBORN TEL. COOP. STOCKHOLM-STRANDBURG TEL. CO. SULLY BUTTES TELEPHONE COOP. INC. VALLEY TELECOMM. COOP. ASSN.,INC. WEST RIVER COOPERATIVE TEL. CO.	5,363,161 45,318 82,087 206,158 6,274 5,996 3,556 32,562 2,604 60,801 28,542 20,781	5,533,643 48,439 89,339 225,725 6,777 6,237 4,377 63,175 5,111 137,880 50,946 50,611	53,524 90,219 229,510 6,481 6,687 10,450 72,465 8,904 160,106 51,208 52,907	56,472 96,001 243,526 6,036 6,411 9,385 74,132 9,511 165,111 54,253 50,557
391647 391652 391652 391666 391667 391668 391676 391679 391680 391685 391689 395145 TOTAL 290280	2 2 2 2 2 2 2 2 2 2 2 1	CHEYENNE RIVER SIOUX TRIBAL TEL AUTH DAKOTA COOP TELECOMMUNICATIONS CO INC GOLDEN WEST TELECOMM. COOP, INC. JEFFERSON TELEPHONE COMPANY - SD KADOKA TELEPHONE COMPANY KENNEBEC TELEPHONE COMPANY SANBORN TEL. COOP. STOCKHOLM-STRANDBURG TEL. CO. SULLY BUTTES TELEPHONE COOP. INC. VALLEY TELECOMM. COOP. ASSN.,INC. WEST RIVER COOPERATIVE TEL. CO. NORTHWESTERN BELL-SOUTH DAKOTA  TENNESSEE  ARDMORE TEL. CO., INC.	5,363,161 45,318 82,087 206,158 6,274 5,996 3,556 32,562 2,604 60,801 28,542 20,781 4,868,482 66,893,895	5,533,643 48,439 89,339 225,725 6,777 6,237 4,377 63,175 5,111 137,880 50,946 50,611 4,845,026 74,264,661	53,524 90,219 229,510 6,481 6,687 10,450 72,465 8,904 160,106 51,208 52,907 5,155,310 83,729,794 211,430	56,472 96,001 243,526 6,036 6,411 9,385 74,132 9,511 165,111 54,253 50,557 5,359,038 99,021,741 222,810
391647 391652 391652 391666 391666 391667 391668 391679 391680 391685 391689 395145 TOTAL 290280 290552	2 2 2 2 2 2 2 2 2 2 2 1	CHEYENNE RIVER SIOUX TRIBAL TEL AUTH DAKOTA COOP TELECOMMUNICATIONS CO INC GOLDEN WEST TELECOMM. COOP, INC. JEFFERSON TELEPHONE COMPANY - SD KADOKA TELEPHONE COMPANY KENNEBEC TELEPHONE COMPANY SANBORN TEL. COOP. STOCKHOLM-STRANDBURG TEL. CO. SULLY BUTTES TELEPHONE COOP. INC. VALLEY TELECOMM. COOP. ASSN.,INC. WEST RIVER COOPERATIVE TEL. CO. NORTHWESTERN BELL-SOUTH DAKOTA  TENNESSEE  ARDMORE TEL. CO., INC. ADAMSVILLE TELEPHONE COMPANY INC.	5,363,161 45,318 82,087 206,158 6,274 5,996 3,556 32,562 2,604 60,801 28,542 20,781 4,868,482 66,893,895 0 134,269	5,533,643 48,439 89,339 225,725 6,777 6,237 4,377 63,175 5,111 137,880 50,946 50,611 4,845,026 74,264,661 0 145,371	53,524 90,219 229,510 6,481 6,687 10,450 72,465 8,904 160,106 51,208 52,907 5,155,310 83,729,794 211,430 150,293	56,472 96,001 243,526 6,036 6,411 9,385 74,132 9,511 165,111 54,253 50,557 5,359,038 99,021,741 222,810 152,354
391647 391652 391659 391666 391667 391668 391676 391679 391680 391685 391689 395145 TOTAL 290280 290552 290557	2 2 2 2 2 2 2 2 2 2 2 1	CHEYENNE RIVER SIOUX TRIBAL TEL AUTH DAKOTA COOP TELECOMMUNICATIONS CO INC GOLDEN WEST TELECOMM. COOP, INC. JEFFERSON TELEPHONE COMPANY - SD KADOKA TELEPHONE COMPANY KENNEBEC TELEPHONE COMPANY SANBORN TEL. COOP. STOCKHOLM-STRANDBURG TEL. CO. SULLY BUTTES TELEPHONE COOP. INC. VALLEY TELECOMM. COOP. ASSN.,INC. WEST RIVER COOPERATIVE TEL. CO. NORTHWESTERN BELL-SOUTH DAKOTA  TENNESSEE ARDMORE TEL. CO., INC. ADAMSVILLE TELEPHONE COMPANY INC. CENTURY TEL. OF CLAIBORNE, INC.	5,363,161 45,318 82,087 206,158 6,274 5,996 3,556 32,562 2,604 60,801 28,542 20,781 4,868,482 66,893,895 0 134,269 169,422	5,533,643 48,439 89,339 225,725 6,777 6,237 4,377 63,175 5,111 137,880 50,946 50,611 4,845,026 74,264,661 0 145,371 184,462	53,524 90,219 229,510 6,481 6,687 10,450 72,465 8,904 160,106 51,208 52,907 5,155,310 83,729,794 211,430 150,293 192,267	56,472 96,001 243,526 6,036 6,411 9,385 74,132 9,511 165,111 54,253 50,557 5,359,038 99,021,741 222,810 152,354 203,088
391647 391652 391659 391666 391667 391668 391679 391680 391685 391689 395145 TOTAL 290280 290552 290557 290562	2 2 2 2 2 2 2 2 2 2 2 1	CHEYENNE RIVER SIOUX TRIBAL TEL AUTH DAKOTA COOP TELECOMMUNICATIONS CO INC GOLDEN WEST TELECOMM. COOP, INC. JEFFERSON TELEPHONE COMPANY - SD KADOKA TELEPHONE COMPANY KENNEBEC TELEPHONE COMPANY SANBORN TEL. COOP. STOCKHOLM-STRANDBURG TEL. CO. SULLY BUTTES TELEPHONE COOP. INC. VALLEY TELECOMM. COOP. ASSN.,INC. WEST RIVER COOPERATIVE TEL. CO. NORTHWESTERN BELL-SOUTH DAKOTA  TENNESSEE  ARDMORE TEL. CO., INC. ADAMSVILLE TELEPHONE COMPANY INC. CENTURY TEL. OF CLAIBORNE, INC. DEKALB TEL. COOP, INC.	5,363,161 45,318 82,087 206,158 6,274 5,996 3,556 22,662 2,604 60,801 28,542 20,781 4,868,482 66,893,895 0 134,269 169,422 333,623	5,533,643 48,439 89,339 225,725 6,777 6,237 4,377 63,175 5,111 137,880 50,946 50,611 4,845,026 74,264,661 0 145,371 184,462 338,456	53,524 90,219 229,510 6,481 6,687 10,450 72,465 8,904 160,106 51,208 52,907 5,155,310 83,729,794 211,430 150,293 192,267 315,432	56,472 96,001 243,526 6,036 6,411 9,385 74,132 9,511 165,111 54,253 50,557 5,359,038 99,021,741 222,810 152,354 203,088 518,309
391647 391652 391652 391666 391667 391668 391676 391680 391685 391689 395145 TOTAL 290280 290552 290557 290562 290567	2 2 2 2 2 2 2 2 2 2 1	CHEYENNE RIVER SIOUX TRIBAL TEL AUTH DAKOTA COOP TELECOMMUNICATIONS CO INC GOLDEN WEST TELECOMM. COOP, INC. JEFFERSON TELEPHONE COMPANY - SD KADOKA TELEPHONE COMPANY KENNEBEC TELEPHONE COMPANY SANBORN TEL. COOP. STOCKHOLM-STRANDBURG TEL. CO. SULLY BUTTES TELEPHONE COOP. INC. VALLEY TELECOMM. COOP. ASSN.,INC. WEST RIVER COOPERATIVE TEL. CO. NORTHWESTERN BELL-SOUTH DAKOTA  TENNESSEE ARDMORE TEL. CO., INC. ADAMSVILLE TELEPHONE COMPANY INC. CENTURY TEL. OF CLAIBORNE, INC.	5,363,161 45,318 82,087 206,158 6,274 5,996 3,556 32,562 2,604 60,801 28,542 20,781 4,868,482 66,893,895 0 134,269 169,422 333,623 4,533,018	5,533,643 48,439 89,339 225,725 6,777 6,237 4,377 63,175 5,111 137,880 50,946 50,611 4,845,026 74,264,661 0 145,371 184,462	53,524 90,219 229,510 6,481 6,687 10,450 72,465 8,904 160,106 51,208 52,907 5,155,310 83,729,794 211,430 150,293 192,267 315,432 5,512,275	56,472 96,001 243,526 6,036 6,411 9,385 74,132 9,511 165,111 54,253 50,557 5,359,038 99,021,741 222,810 152,354 203,088 518,309 6,696,438
391647 391652 391652 391666 391666 391667 391668 391676 391680 391685 391689 395145 TOTAL 290280 290552 290557 290562 290567 290571 290573	2 2 2 2 2 2 2 2 2 2 1	CHEYENNE RIVER SIOUX TRIBAL TEL AUTH DAKOTA COOP TELECOMMUNICATIONS CO INC GOLDEN WEST TELECOMM. COOP, INC. JEFFERSON TELEPHONE COMPANY - SD KADOKA TELEPHONE COMPANY KENNEBEC TELEPHONE COMPANY SANBORN TEL. COOP. STOCKHOLM-STRANDBURG TEL. CO. SULLY BUTTES TELEPHONE COOP. INC. VALLEY TELECOMM. COOP. ASSN.,INC. WEST RIVER COOPERATIVE TEL. CO. NORTHWESTERN BELL-SOUTH DAKOTA  TENNESSEE  ARDMORE TEL. CO., INC. ADAMSVILLE TELEPHONE COMPANY INC. CENTURY TEL. OF CLAIBORNE, INC. DEKALB TEL. COOP, INC. UNITED INTER-MOUNTAIN TEL. COTN	5,363,161 45,318 82,087 206,158 6,274 5,996 3,556 22,662 2,604 60,801 28,542 20,781 4,868,482 66,893,895 0 134,269 169,422 333,623	5,533,643 48,439 89,339 225,725 6,777 6,237 4,377 63,175 5,111 137,880 50,946 50,611 4,845,026 74,264,661 0 145,371 184,462 338,456 5,038,642	53,524 90,219 229,510 6,481 6,687 10,450 72,465 8,904 160,106 51,208 52,907 5,155,310 83,729,794 211,430 150,293 192,267 315,432	56,472 96,001 243,526 6,036 6,411 9,385 74,132 9,511 165,111 54,253 50,557 5,359,038 99,021,741 222,810 152,354 203,088 518,309
391647 391652 391659 391666 391667 391668 391676 391680 391689 395145 TOTAL 290280 290552 290557 290562 290567 290571 290573 290573	2 2 2 2 2 2 2 2 2 2 1 2 2 2 2 2 2 2 2 2	CHEYENNE RIVER SIOUX TRIBAL TEL AUTH DAKOTA COOP TELECOMMUNICATIONS CO INC GOLDEN WEST TELECOMM. COOP, INC. JEFFERSON TELEPHONE COMPANY - SD KADOKA TELEPHONE COMPANY KENNEBEC TELEPHONE COMPANY SANBORN TEL. COOP. STOCKHOLM-STRANDBURG TEL. CO. SULLY BUTTES TELEPHONE COOP. INC. VALLEY TELECOMM. COOP. ASSN.,INC. WEST RIVER COOPERATIVE TEL. CO. NORTHWESTERN BELL-SOUTH DAKOTA  TENNESSEE  ARDMORE TEL. CO., INC. ADAMSVILLE TELEPHONE COMPANY INC. CENTURY TEL. OF CLAIBORNE, INC. DEKALB TEL. COOP, INC. UNITED INTER-MOUNTAIN TEL. COTN MILLINGTON TEL. CO., INC. NORTH CENTRAL TEL COOP, INC. TENNESSEE TEL. CO.	5,363,161 45,318 82,087 206,158 6,274 5,996 3,556 32,562 2,604 60,801 28,542 20,781 4,868,482 66,893,895 0 134,269 169,422 333,623 4,533,018 628,323 315,643 1,104,280	5,533,643 48,439 89,339 225,725 6,777 6,237 4,377 63,175 5,111 137,880 50,946 50,611 4,845,026 74,264,661 0 145,371 184,462 338,456 5,038,642 675,473 342,353 1,190,399	53,524 90,219 229,510 6,481 6,687 10,450 72,465 8,904 160,106 51,208 52,907 5,155,310 83,729,794 211,430 150,293 192,267 315,432 5,512,275 697,153 349,180 1,331,549	56,472 96,001 243,526 6,036 6,411 9,385 74,132 9,511 165,111 54,253 50,557 5,359,038 99,021,741 222,810 152,354 203,088 518,309 6,696,438 737,799 366,610 1,505,654
391647 391652 391659 391666 391667 391668 391676 391680 391685 391689 395145 TOTAL 290280 290552 290557 290562 290567 290571 290573 290573 290578	2 2 2 2 2 2 2 2 2 2 2 2 2 2 2 2 2 2 2	CHEYENNE RIVER SIOUX TRIBAL TEL AUTH DAKOTA COOP TELECOMMUNICATIONS CO INC GOLDEN WEST TELECOMM. COOP, INC. JEFFERSON TELEPHONE COMPANY - SD KADOKA TELEPHONE COMPANY KENNEBEC TELEPHONE COMPANY SANBORN TEL. COOP. STOCKHOLM-STRANDBURG TEL. CO. SULLY BUTTES TELEPHONE COOP. INC. VALLEY TELECOMM. COOP. ASSN.,INC. WEST RIVER COOPERATIVE TEL. CO. NORTHWESTERN BELL-SOUTH DAKOTA  TENNESSEE  ARDMORE TEL. CO., INC. ADAMSVILLE TELEPHONE COMPANY INC. CENTURY TEL. OF CLAIBORNE, INC. DEKALB TEL. COOP, INC. UNITED INTER-MOUNTAIN TEL. COTN MILLINGTON TEL. CO., INC. NORTH CENTRAL TEL COOP, INC. TENNESSEE TEL. CO. TELLICO TEL. CO., INC.	5,363,161 45,318 82,087 206,158 6,274 5,996 3,556 32,562 2,604 60,801 28,542 20,781 4,868,482 66,893,895 0 134,269 169,422 333,623 4,533,018 628,323 315,643 1,104,280 0	5,533,643 48,439 89,339 225,725 6,777 6,237 4,377 63,175 5,111 137,880 50,946 50,611 4,845,026 74,264,661 0 145,371 184,462 338,456 5,038,642 675,473 342,353 1,190,399 0	53,524 90,219 229,510 6,481 6,687 10,450 72,465 8,904 160,106 51,208 52,907 5,155,310 83,729,794 211,430 150,293 192,267 315,432 5,512,275 697,153 349,180 1,331,549	56,472 96,001 243,526 6,036 6,411 9,385 74,132 9,511 165,111 54,253 50,557 5,359,038 99,021,741 222,810 152,354 203,088 518,309 6,696,438 737,799 366,610 1,505,654 163,139
391647 391652 391659 391666 391667 391668 391676 391680 391689 395145 TOTAL 290280 290552 290557 290562 290567 290571 290573 290573	2 2 2 2 2 2 2 2 2 2 1 2 2 2 2 2 2 2 2 2	CHEYENNE RIVER SIOUX TRIBAL TEL AUTH DAKOTA COOP TELECOMMUNICATIONS CO INC GOLDEN WEST TELECOMM. COOP, INC. JEFFERSON TELEPHONE COMPANY - SD KADOKA TELEPHONE COMPANY KENNEBEC TELEPHONE COMPANY SANBORN TEL. COOP. STOCKHOLM-STRANDBURG TEL. CO. SULLY BUTTES TELEPHONE COOP. INC. VALLEY TELECOMM. COOP. ASSN.,INC. WEST RIVER COOPERATIVE TEL. CO. NORTHWESTERN BELL-SOUTH DAKOTA  TENNESSEE  ARDMORE TEL. CO., INC. ADAMSVILLE TELEPHONE COMPANY INC. CENTURY TEL. OF CLAIBORNE, INC. DEKALB TEL. COOP, INC. UNITED INTER-MOUNTAIN TEL. COTN MILLINGTON TEL. CO., INC. NORTH CENTRAL TEL COOP, INC. TENNESSEE TEL. CO. TELLICO TEL. CO., INC. TURNESSEE TEL. CO. TELLICO TEL. CO., INC.	5,363,161 45,318 82,087 206,158 6,274 5,996 3,556 32,562 2,604 60,801 28,542 20,781 4,868,482 66,893,895 0 134,269 169,422 333,623 4,533,018 628,323 315,643 1,104,280	5,533,643 48,439 89,339 225,725 6,777 6,237 4,377 63,175 5,111 137,880 50,946 50,611 4,845,026 74,264,661 0 145,371 184,462 338,456 5,038,642 675,473 342,353 1,190,399	53,524 90,219 229,510 6,481 6,687 10,450 72,465 8,904 160,106 51,208 52,907 5,155,310 83,729,794 211,430 150,293 192,267 315,432 5,512,275 697,153 349,180 1,331,549	56,472 96,001 243,526 6,036 6,411 9,385 74,132 9,511 165,111 54,253 50,557 5,359,038 99,021,741 222,810 152,354 203,088 518,309 6,696,438 737,799 366,610 1,505,654
391647 391652 391659 391666 391667 391668 391676 391680 391685 391689 395145 TOTAL 290280 290552 290557 290562 290567 290571 290573 290573 290578	2 2 2 2 2 2 2 2 2 2 2 2 2 2 2 2 2 2 2	CHEYENNE RIVER SIOUX TRIBAL TEL AUTH DAKOTA COOP TELECOMMUNICATIONS CO INC GOLDEN WEST TELECOMM. COOP, INC. JEFFERSON TELEPHONE COMPANY - SD KADOKA TELEPHONE COMPANY KENNEBEC TELEPHONE COMPANY SANBORN TEL. COOP. STOCKHOLM-STRANDBURG TEL. CO. SULLY BUTTES TELEPHONE COOP. INC. VALLEY TELECOMM. COOP. ASSN.,INC. WEST RIVER COOPERATIVE TEL. CO. NORTHWESTERN BELL-SOUTH DAKOTA  TENNESSEE  ARDMORE TEL. CO., INC. ADAMSVILLE TELEPHONE COMPANY INC. CENTURY TEL. OF CLAIBORNE, INC. DEKALB TEL. COOP, INC. UNITED INTER-MOUNTAIN TEL. COTN MILLINGTON TEL. CO., INC. NORTH CENTRAL TEL COOP, INC. TENNESSEE TEL. CO. TELLICO TEL. CO., INC.	5,363,161 45,318 82,087 206,158 6,274 5,996 3,556 32,562 2,604 60,801 28,542 20,781 4,868,482 66,893,895 0 134,269 169,422 333,623 4,533,018 628,323 315,643 1,104,280 0	5,533,643 48,439 89,339 225,725 6,777 6,237 4,377 63,175 5,111 137,880 50,946 50,611 4,845,026 74,264,661 0 145,371 184,462 338,456 5,038,642 675,473 342,353 1,190,399 0	53,524 90,219 229,510 6,481 6,687 10,450 72,465 8,904 160,106 51,208 52,907 5,155,310 83,729,794 211,430 150,293 192,267 315,432 5,512,275 697,153 349,180 1,331,549	56,472 96,001 243,526 6,036 6,411 9,385 74,132 9,511 165,111 54,253 50,557 5,359,038 99,021,741 222,810 152,354 203,088 518,309 6,696,438 737,799 366,610 1,505,654 163,139
391647 391652 391659 391666 391667 391668 391676 391680 391685 391689 395145 TOTAL 290280 290557 290562 290557 290567 290571 290578 290578 290579	2 2 2 2 2 2 2 2 2 2 1 2 2 2 2 2 2 2 2 2	CHEYENNE RIVER SIOUX TRIBAL TEL AUTH DAKOTA COOP TELECOMMUNICATIONS CO INC GOLDEN WEST TELECOMM. COOP, INC. JEFFERSON TELEPHONE COMPANY - SD KADOKA TELEPHONE COMPANY KENNEBEC TELEPHONE COMPANY SANBORN TEL. COOP. STOCKHOLM-STRANDBURG TEL. CO. SULLY BUTTES TELEPHONE COOP. INC. VALLEY TELECOMM. COOP. ASSN.,INC. WEST RIVER COOPERATIVE TEL. CO. NORTHWESTERN BELL-SOUTH DAKOTA  TENNESSEE  ARDMORE TEL. CO., INC. ADAMSVILLE TELEPHONE COMPANY INC. CENTURY TEL. OF CLAIBORNE, INC. DEKALB TEL. COOP, INC. UNITED INTER-MOUNTAIN TEL. COTN MILLINGTON TEL. CO., INC. NORTH CENTRAL TEL COOP, INC. TENNESSEE TEL. CO. TELLICO TEL. CO., INC. TWIN LAKES TEL. COOP. CORP. TENNESSEE (CONT.) CITIZENS TELECOM OF THE VOLUNTEER STATE, LLC CITIZENS UTILITIES DBA CITIZENS OF TENN	5,363,161 45,318 82,087 206,158 6,274 5,996 3,556 32,562 2,604 60,801 28,542 20,781 4,868,482 66,893,895 0 134,269 169,422 333,623 4,533,018 628,323 315,643 1,104,280 0 634,891	5,533,643 48,439 89,339 225,725 6,777 6,237 4,377 63,175 5,111 137,880 50,946 50,611 4,845,026 74,264,661 0 145,371 184,462 338,456 5,038,642 675,473 342,353 1,190,399 0 726,986	53,524 90,219 229,510 6,481 6,687 10,450 72,465 8,904 160,106 51,208 52,907 5,155,310 83,729,794 211,430 150,293 192,267 315,432 5,512,275 697,153 349,180 1,331,549 0 833,259	56,472 96,001 243,526 6,036 6,411 9,385 74,132 9,511 165,111 54,253 50,557 5,359,038 99,021,741 222,810 152,354 203,088 518,309 6,696,438 737,799 366,610 1,505,654 163,139 813,863
391647 391652 391659 391666 391667 391668 391676 391680 391689 395145 TOTAL 290280 290552 290557 290562 290557 290571 290578 290578 290579	2 2 2 2 2 2 2 2 2 1 2 2 2 2 2 2 2 2 2 2	CHEYENNE RIVER SIOUX TRIBAL TEL AUTH DAKOTA COOP TELECOMMUNICATIONS CO INC GOLDEN WEST TELECOMM. COOP, INC. JEFFERSON TELEPHONE COMPANY - SD KADOKA TELEPHONE COMPANY KENNEBEC TELEPHONE COMPANY SANBORN TEL. COOP. STOCKHOLM-STRANDBURG TEL. CO. SULLY BUTTES TELEPHONE COOP. INC. VALLEY TELECOMM. COOP. ASSN.,INC. WEST RIVER COOPERATIVE TEL. CO. NORTHWESTERN BELL-SOUTH DAKOTA  TENNESSEE  ARDMORE TEL. CO., INC. ADAMSVILLE TELEPHONE COMPANY INC. CENTURY TEL. OF CLAIBORNE, INC. DEKALB TEL. COOP, INC. UNITED INTER-MOUNTAIN TEL. COTN MILLINGTON TEL. CO., INC. NORTH CENTRAL TEL COOP, INC. TENNESSEE TEL. CO. TELLICO TEL. CO., INC. TWIN LAKES TEL. COOP. CORP. TENNESSEE (CONT.) CITIZENS TELECOM OF THE VOLUNTEER STATE, LLC	5,363,161 45,318 82,087 206,158 6,274 5,996 3,556 32,562 2,604 60,801 28,542 20,781 4,868,482 66,893,895 0 134,269 169,422 333,623 4,533,018 628,323 315,643 1,104,280 0 634,891	5,533,643 48,439 89,339 225,725 6,777 6,237 4,377 63,175 5,111 137,880 50,946 50,611 4,845,026 74,264,661 0 145,371 184,462 338,456 5,038,642 675,473 342,353 1,190,399 0 726,986	53,524 90,219 229,510 6,481 6,687 10,450 72,465 8,904 160,106 51,208 52,907 5,155,310 83,729,794 211,430 150,293 192,267 315,432 5,512,275 697,153 349,180 1,331,549 0 833,259	56,472 96,001 243,526 6,036 6,411 9,385 74,132 9,511 165,111 54,253 50,557 5,359,038 99,021,741 222,810 152,354 203,088 518,309 6,696,438 737,799 366,610 1,505,654 163,139 813,863
391647 391652 391652 391652 391666 391667 391668 391676 391680 391689 391689 395145 TOTAL 290280 290552 290557 290562 290567 290571 290573 290578 290578 290579	2 2 2 2 2 2 2 2 2 2 2 2 2 2 2 2 2 2 2	CHEYENNE RIVER SIOUX TRIBAL TEL AUTH DAKOTA COOP TELECOMMUNICATIONS CO INC GOLDEN WEST TELECOMM. COOP, INC. JEFFERSON TELEPHONE COMPANY - SD KADOKA TELEPHONE COMPANY KENNEBEC TELEPHONE COMPANY SANBORN TEL. COOP. STOCKHOLM-STRANDBURG TEL. CO. SULLY BUTTES TELEPHONE COOP. INC. VALLEY TELECOMM. COOP. ASSN.,INC. WEST RIVER COOPERATIVE TEL. CO. NORTHWESTERN BELL-SOUTH DAKOTA  TENNESSEE  ARDMORE TEL. CO., INC. ADAMSVILLE TELEPHONE COMPANY INC. CENTURY TEL. OF CLAIBORNE, INC. DEKALB TEL. COOP, INC. UNITED INTER-MOUNTAIN TEL. COTN MILLINGTON TEL. CO., INC. NORTH CENTRAL TEL COOP, INC. TENNESSEE TEL. CO. TELLICO TEL. CO., INC. TUIN LAKES TEL. COOP. COOP. TENNESSEE (CONT.) CITIZENS TELECOM OF THE VOLUNTEER STATE, LLC CITIZENS UTILITIES DBA CITIZENS OF TENN	5,363,161 45,318 82,087 206,158 6,274 5,996 3,556 32,562 2,604 60,801 28,542 20,781 4,868,482 66,893,895 0 134,269 169,422 333,623 4,533,018 628,323 315,643 1,104,280 0 634,891 353,615 1,059,536 57,627,276	5,533,643 48,439 89,339 225,725 6,777 6,237 4,377 63,175 5,111 137,880 50,946 50,611 4,845,026 74,264,661 0 145,371 184,462 338,456 5,038,642 675,473 342,353 1,190,399 0 726,986	53,524 90,219 229,510 6,481 6,687 10,450 72,465 8,904 160,106 51,208 52,907 5,155,310 83,729,794 211,430 150,293 192,267 315,432 5,512,275 697,153 349,180 1,331,549 0 833,259	56,472 96,001 243,526 6,036 6,411 9,385 74,132 9,511 165,111 54,253 50,557 5,359,038 99,021,741 222,810 152,354 203,088 518,309 6,696,438 737,799 366,610 1,505,654 163,139 813,863
391647 391652 391659 391666 391667 391668 391676 391680 391685 391689 395145 TOTAL 290280 290552 290557 290562 290567 290571 290573 290578 290579 290580 294336 295185	2 2 2 2 2 2 2 2 2 2 1 2 2 2 2 2 2 2 2 2	CHEYENNE RIVER SIOUX TRIBAL TEL AUTH DAKOTA COOP TELECOMMUNICATIONS CO INC GOLDEN WEST TELECOMM. COOP, INC. JEFFERSON TELEPHONE COMPANY - SD KADOKA TELEPHONE COMPANY - SD KADOKA TELEPHONE COMPANY SANBORN TEL. COOP. SULLY BUTTES TELEPHONE COOP. INC. SULLY BUTTES TELEPHONE COOP. INC. VALLEY TELECOMM. COOP. ASSN.,INC. WEST RIVER COOPERATIVE TEL. CO. NORTHWESTERN BELL-SOUTH DAKOTA  TENNESSEE  ARDMORE TEL. CO., INC. ADAMSVILLE TELEPHONE COMPANY INC. CENTURY TEL. OF CLAIBORNE, INC. DEKALB TEL. COOP, INC. UNITED INTER-MOUNTAIN TEL. COTN MILLINGTON TEL. CO., INC. NORTH CENTRAL TEL COOP, INC. TENNESSEE TEL. CO. TELLICO TEL. CO., INC. TENNESSEE TEL. CO. TELLICO TEL. CO., INC. TWIN LAKES TEL. COOP. CORP. TENNESSEE (CONT.)  CITIZENS TELECOM OF THE VOLUNTEER STATE, LLC CITIZENS UTILITIES DBA CITIZENS OF TENN SOUTH CENTRAL BELL-TENNESSEE	5,363,161 45,318 82,087 206,158 6,274 5,996 3,556 32,562 2,604 60,801 28,542 20,781 4,868,482 66,893,895 0 134,269 169,422 333,623 4,533,018 628,323 315,643 1,104,280 0 634,891 353,615 1,059,536 57,627,276	5,533,643 48,439 89,339 225,725 6,777 6,237 4,377 63,175 5,111 137,880 50,946 50,611 4,845,026 74,264,661 0 145,371 184,462 338,456 5,038,642 675,473 342,353 1,190,399 0 726,986 513,434 1,064,153 64,044,931	53,524 90,219 229,510 6,481 6,687 10,450 72,465 8,904 160,106 51,208 52,907 5,155,310 83,729,794 211,430 150,293 192,267 315,432 5,512,275 697,153 349,180 1,331,549 0 833,259 270,466 1,652,422 72,214,070	56,472 96,001 243,526 6,036 6,411 9,385 74,132 9,511 165,111 54,253 50,557 5,359,038 99,021,741 222,810 152,354 203,088 518,309 6,696,438 737,799 366,610 1,505,654 163,139 813,863 204,194 1,840,175 85,597,308
391647 391652 391652 391652 391666 391667 391668 391676 391680 391689 391689 395145 TOTAL 290280 290552 290557 290562 290567 290571 290573 290578 290578 290579	2 2 2 2 2 2 2 2 2 2 2 2 2 2 2 2 2 2 2	CHEYENNE RIVER SIOUX TRIBAL TEL AUTH DAKOTA COOP TELECOMMUNICATIONS CO INC GOLDEN WEST TELECOMM. COOP, INC. JEFFERSON TELEPHONE COMPANY - SD KADOKA TELEPHONE COMPANY KENNEBEC TELEPHONE COMPANY SANBORN TEL. COOP. STOCKHOLM-STRANDBURG TEL. CO. SULLY BUTTES TELEPHONE COOP. INC. VALLEY TELECOMM. COOP. ASSN.,INC. WEST RIVER COOPERATIVE TEL. CO. NORTHWESTERN BELL-SOUTH DAKOTA  TENNESSEE  ARDMORE TEL. CO., INC. ADAMSVILLE TELEPHONE COMPANY INC. CENTURY TEL. OF CLAIBORNE, INC. DEKALB TEL. COOP, INC. UNITED INTER-MOUNTAIN TEL. COTN MILLINGTON TEL. CO., INC. NORTH CENTRAL TEL COOP, INC. TENNESSEE TEL. CO. TELLICO TEL. CO., INC. TUIN LAKES TEL. COOP. COOP. TENNESSEE (CONT.) CITIZENS TELECOM OF THE VOLUNTEER STATE, LLC CITIZENS UTILITIES DBA CITIZENS OF TENN	5,363,161 45,318 82,087 206,158 6,274 5,996 3,556 32,562 2,604 60,801 28,542 20,781 4,868,482 66,893,895 0 134,269 169,422 333,623 4,533,018 628,323 315,643 1,104,280 0 634,891 353,615 1,059,536 57,627,276 212,936,613 14,292	5,533,643 48,439 89,339 225,725 6,777 6,237 4,377 63,175 5,111 137,880 50,946 50,611 4,845,026 74,264,661 0 145,371 184,462 338,456 5,038,642 675,473 342,353 1,190,399 0 726,986 513,434 1,064,153 64,044,931 235,613,816 15,034	53,524 90,219 229,510 6,481 6,687 10,450 72,465 8,904 160,106 51,208 52,907 5,155,310 83,729,794 211,430 150,293 192,267 315,432 5,512,275 697,153 349,180 1,331,549 0 833,259 270,466 1,652,422 72,214,070 264,124,877	56,472 96,001 243,526 6,036 6,411 9,385 74,132 9,511 165,111 54,253 50,557 5,359,038  99,021,741 222,810 152,354 203,088 518,309 6,696,438 737,799 366,610 1,505,654 163,139 813,863  204,194 1,840,175 85,597,308
391647 391652 391659 391666 391667 391668 391676 391680 391685 391689 395145 TOTAL 290280 290552 290557 290562 290567 290571 290573 290575 290578 290578 290578 290579	2 2 2 2 2 2 2 2 2 1 2 2 2 2 2 2 2 2 2 2	CHEYENNE RIVER SIOUX TRIBAL TEL AUTH DAKOTA COOP TELECOMMUNICATIONS CO INC GOLDEN WEST TELECOMM. COOP, INC. JEFFERSON TELEPHONE COMPANY - SD KADOKA TELEPHONE COMPANY KENNEBEC TELEPHONE COMPANY SANBORN TEL. COOP. STOCKHOLM-STRANDBURG TEL. CO. SULLY BUTTES TELEPHONE COOP. INC. VALLEY TELECOMM. COOP. ASSN.,INC. WEST RIVER COOPERATIVE TEL. CO. NORTHWESTERN BELL-SOUTH DAKOTA  TENNESSEE  ARDMORE TEL. CO., INC. ADAMSVILLE TELEPHONE COMPANY INC. CENTURY TEL. OF CLAIBORNE, INC. DEKALB TEL. COOP, INC. UNITED INTER-MOUNTAIN TEL. COTN MILLINGTON TEL. CO., INC. NORTH CENTRAL TEL COOP, INC. TENNESSEE TEL. CO. TELLICO TEL. CO., INC. TWIN LAKES TEL. COOP. CORP. TENNESSEE (CONT.) CITIZENS TELECOM OF THE VOLUNTEER STATE, LLC CITIZENS UTILITIES DBA CITIZENS OF TENN SOUTH CENTRAL BELL-TENNESSEE  TEXAS  CAMERON TELEPHONE COMPANY - TEXAS BIG BEND TELEPHONE COMPANY INC. BRAZORIA TEL. CO.	5,363,161 45,318 82,087 206,158 6,274 5,996 3,556 32,562 2,604 60,801 28,542 20,781 4,868,482 66,893,895 0 134,269 169,422 333,623 4,533,018 628,323 315,643 1,104,280 0 634,891 353,615 1,059,536 57,627,276 212,936,613 14,292 48,035 122,866	5,533,643 48,439 89,339 225,725 6,777 6,237 4,377 63,175 5,111 137,880 50,946 50,611 4,845,026 74,264,661 0 145,371 184,462 2338,456 5,038,642 675,473 342,353 1,190,399 0726,986 513,434 1,064,153 64,044,931 235,613,816 15,034 47,438 140,959	53,524 90,219 229,510 6,481 6,687 10,450 72,465 8,904 160,106 51,208 52,907 5,155,310 83,729,794 211,430 150,293 192,267 315,432 5,512,275 697,153 349,180 1,331,549 0 833,259 270,466 1,652,422 72,214,070 264,124,877 15,685 50,861 252,116	56,472 96,001 243,526 6,036 6,411 9,385 74,132 9,511 165,111 54,253 50,557 5,359,038  99,021,741  222,810 152,354 203,088 518,309 6,696,438 737,799 366,610 1,505,654 163,139 813,863  204,194 1,840,175 85,597,308  291,498,111 16,760 45,899 154,099
391647 391652 391659 391666 391667 391668 391676 391680 391685 391685 391685 391685 391685 290557 290552 290557 290562 290557 290578 290577 290578 290578 290578 290578 290578 290578 290579  290580 294336 295185  TOTAL  440425 442040 442041	2 2 2 2 2 2 2 2 2 1 2 2 2 2 2 2 2 2 2 2	CHEYENNE RIVER SIOUX TRIBAL TEL AUTH DAKOTA COOP TELECOMMUNICATIONS CO INC GOLDEN WEST TELECOMM. COOP, INC. JEFFERSON TELEPHONE COMPANY - SD KADOKA TELEPHONE COMPANY KENNEBEC TELEPHONE COMPANY SANBORN TEL. COOP. STOCKHOLM-STRANDBURG TEL. CO. SULLY BUTTES TELEPHONE COOP. INC. VALLEY TELECOMM. COOP. ASSN.,INC. WEST RIVER COOPERATIVE TEL. CO. NORTHWESTERN BELL-SOUTH DAKOTA  TENNESSEE  ARDMORE TEL. CO., INC. ADAMSVILLE TELEPHONE COMPANY INC. CENTURY TEL. OF CLAIBORNE, INC. DEKALB TEL. COOP, INC. UNITED INTER-MOUNTAIN TEL. COTN MILLINGTON TEL. CO., INC. NORTH CENTRAL TEL COOP, INC. TENNESSEE TEL. CO. TELLICO TEL. CO., INC. TWIN LAKES TEL. COOP. CORP. TENNESSEE (CONT.) CITIZENS UTILITIES DBA CITIZENS OF TENN SOUTH CENTRAL BELL-TENNESSEE  TEXAS CAMERON TELEPHONE COMPANY INC. BRAZORIA TEL. CO. BRAZORIA TEL. CO. BRAZORIA TEL. CO. BRAZORI TELEPHONE COOPERATIVE INC.	5,363,161  45,318 82,087 206,158 6,274 5,996 3,556 32,562 2,604 60,801 28,542 20,781 4,868,482  66,893,895  0 134,269 169,422 333,623 4,533,018 628,323 315,643 1,104,280 0 634,891  353,615 1,059,536 57,627,276 212,936,613 14,292 48,035 122,866 12,287	5,533,643 48,439 89,339 225,725 6,777 6,237 4,377 63,175 5,111 137,880 50,946 50,611 4,845,026 74,264,661 0 145,371 184,462 338,456 5,038,642 675,473 342,353 1,190,399 0 726,986 513,434 1,064,153 64,044,931 235,613,816 15,034 47,438 140,959 60,869	53,524 90,219 229,510 6,481 6,687 10,450 72,465 8,904 160,106 51,208 52,907 5,155,310 83,729,794 211,430 150,293 192,267 315,432 5,512,275 697,153 349,180 1,331,549 0 833,259 270,466 1,652,422 72,214,070 264,124,877 15,685 50,861 252,116 76,385	56,472 96,001 243,526 6,036 6,411 9,385 74,132 9,511 165,111 54,253 50,557 5,359,038 99,021,741 222,810 152,354 203,088 518,309 6,696,438 737,799 366,610 1,505,654 163,139 813,863 204,194 1,840,175 85,597,308 291,498,111 16,760 45,899 154,099 82,436
391647 391652 391659 391666 391667 391668 391676 391680 391689 395145 TOTAL 290280 290552 290557 290562 290567 290571 290573 290578 290579 290578 290579 290580 294336 295185 TOTAL 440425 442039 442040 442040 442041 442046	2 2 2 2 2 2 2 2 2 2 1 2 2 2 2 2 2 2 2 2	CHEYENNE RIVER SIOUX TRIBAL TEL AUTH DAKOTA COOP TELECOMMUNICATIONS CO INC GOLDEN WEST TELECOMM. COOP, INC. JEFFERSON TELEPHONE COMPANY - SD KADOKA TELEPHONE COMPANY KENNEBEC TELEPHONE COMPANY SANBORN TEL. COOP. STOCKHOLM-STRANDBURG TEL. CO. SULLY BUTTES TELEPHONE COOP. INC. VALLEY TELECOMM. COOP. ASSN.,INC. WEST RIVER COOPERATIVE TEL. CO. NORTHWESTERN BELL-SOUTH DAKOTA  TENNESSEE  ARDMORE TEL. CO., INC. ADAMSVILLE TELEPHONE COMPANY INC. CENTURY TEL. OF CLAIBORNE, INC. DEKALB TEL. COOP, INC. UNITED INTER-MOUNTAIN TEL. COTN MILLINGTON TEL. CO., INC. NORTH CENTRAL TEL COOP, INC. TENNESSEE TEL. CO. TELLICO TEL. CO., INC. TWIN LAKES TEL. COOP. CORP. TENNESSEE (CONT.) CITIZENS TELECOM OF THE VOLUNTEER STATE, LLC CITIZENS UTILITIES DBA CITIZENS OF TENN SOUTH CENTRAL BELL-TENNESSEE  TEXAS  CAMERON TELEPHONE COMPANY - TEXAS BIG BEND TELEPHONE COMPANY INC. BRAZORIA TEL. CO. BRAZORIA TEL. CO. BRAZORIA TELEPHONE COMPANY INC.	5,363,161  45,318 82,087 206,158 6,274 5,996 3,556 32,562 2,604 60,801 28,542 20,781 4,868,482  66,893,895  0 134,269 169,422 333,623 4,533,018 628,323 315,643 1,104,280 0 634,891  353,615 1,059,536 57,627,276  212,936,613 14,292 48,035 122,866 12,287 33,745	5,533,643 48,439 89,339 225,725 6,777 6,237 4,377 63,175 5,111 137,880 50,946 50,611 4,845,026 74,264,661 0 145,371 184,462 338,456 5,038,642 675,473 342,353 1,190,399 0 726,986 513,434 1,064,153 64,044,931 235,613,816 15,034 47,438 140,959 60,869 53,677	53,524 90,219 229,510 6,481 6,687 10,450 72,465 8,904 160,106 51,208 52,907 5,155,310 83,729,794 211,430 150,293 192,267 315,432 5,512,275 697,153 349,180 1,331,549 0 833,259 270,466 1,652,422 72,214,070 264,124,877 15,685 50,861 252,116 76,385 56,256	56,472 96,001 243,526 6,036 6,411 9,385 74,132 9,511 165,111 54,253 50,557 5,359,038  99,021,741 222,810 152,354 203,088 518,309 6,696,438 737,799 366,610 1,505,654 163,139 813,863  204,194 1,840,175 85,597,308  291,498,111 16,760 45,899 154,099 82,436 60,785
391647 391652 391659 391666 391667 391668 391676 391680 391685 391689 395145  TOTAL  290280 290557 290562 290567 290571 290573 290578 290578 290578 290578 290578 290578 442040 442041 442046 442052	2 2 2 2 2 2 2 2 2 2 2 2 2 2 2 2 2 2 2	CHEYENNE RIVER SIOUX TRIBAL TEL AUTH DAKOTA COOP TELECOMMUNICATIONS CO INC GOLDEN WEST TELECOMM. COOP, INC. JEFFERSON TELEPHONE COMPANY - SD KADOKA TELEPHONE COMPANY KENNEBEC TELEPHONE COMPANY SANBORN TEL. COOP. STOCKHOLM-STRANDBURG TEL. CO. SULLY BUTTES TELEPHONE COOP. INC. VALLEY TELECOMM. COOP. ASSN.,INC. WEST RIVER COOPERATIVE TEL. CO. NORTHWESTERN BELL-SOUTH DAKOTA  TENNESSEE  ARDMORE TEL. CO., INC. ADAMSVILLE TELEPHONE COMPANY INC. CENTURY TEL. OF CLAIBORNE, INC. DEKALB TEL. COOP, INC. UNITED INTER-MOUNTAIN TEL. COTN MILLINGTON TEL. CO., INC. NORTH CENTRAL TEL COOP, INC. TENNESSEE TEL. CO. TELLICO TEL. CO., INC. TWIN LAKES TEL. COOP. CORP. TENNESSEE (CONT.) CITIZENS TELECOM OF THE VOLUNTEER STATE, LLC CITIZENS UTILITIES DBA CITIZENS OF TENN SOUTH CENTRAL BELL-TENNESSEE  TEXAS CAMERON TELEPHONE COMPANY - TEXAS BIG BEND TELEPHONE COMPANY INC. CAP ROCK TELEPHONE COMPANY INC. CAP ROCK TELEPHONE COMPANY INC. CENTRAL TEXAS TELEPHONE CO-OP. INC.	5,363,161  45,318 82,087 206,158 6,274 5,996 3,556 32,562 2,604 60,801 28,542 20,781 4,868,482  66,893,895  0 134,269 169,422 333,623 4,533,018 628,323 315,643 1,104,280 0 634,891  353,615 1,059,536 57,627,276  212,936,613 14,292 48,035 122,866 12,287 33,745 47,393	5,533,643 48,439 89,339 225,725 6,777 6,237 4,377 63,175 5,111 137,880 50,946 50,611 4,845,026 74,264,661 0 145,371 184,462 2338,456 5,038,642 675,473 342,353 1,190,399 0 726,986 513,434 1,064,153 64,044,931 235,613,816 15,034 47,438 140,959 60,869 53,677 64,340	53,524 90,219 229,510 6,481 6,687 10,450 72,465 8,904 160,106 51,208 52,907 5,155,310 83,729,794 211,430 150,293 192,267 315,432 5,512,275 697,153 349,180 1,331,549 0 833,259 270,466 1,652,422 72,214,070 264,124,877 15,685 50,861 252,116 76,385 56,256 78,995	56,472 96,001 243,526 6,036 6,411 9,385 74,132 9,511 165,111 54,253 50,557 5,359,038  99,021,741 222,810 152,354 203,088 518,309 6,696,438 737,799 366,610 1,505,654 163,139 813,863  204,194 1,840,175 85,597,308  291,498,111 16,760 45,899 154,099 82,436 60,785 81,570
391647 391652 391659 391666 391667 391668 391676 391680 391689 395145 TOTAL 290280 290552 290557 290562 290567 290571 290573 290578 290579 290578 290579 290580 294336 295185 TOTAL 440425 442039 442040 442040 442041 442046	2 2 2 2 2 2 2 2 2 2 2 2 2 2 2 2 2 2 2	CHEYENNE RIVER SIOUX TRIBAL TEL AUTH DAKOTA COOP TELECOMMUNICATIONS CO INC GOLDEN WEST TELECOMM. COOP, INC. JEFFERSON TELEPHONE COMPANY - SD KADOKA TELEPHONE COMPANY KENNEBEC TELEPHONE COMPANY SANBORN TEL. COOP. STOCKHOLM-STRANDBURG TEL. CO. SULLY BUTTES TELEPHONE COOP. INC. VALLEY TELECOMM. COOP. ASSN.,INC. WEST RIVER COOPERATIVE TEL. CO. NORTHWESTERN BELL-SOUTH DAKOTA  TENNESSEE  ARDMORE TEL. CO., INC. ADAMSVILLE TELEPHONE COMPANY INC. CENTURY TEL. OF CLAIBORNE, INC. DEKALB TEL. COOP, INC. UNITED INTER-MOUNTAIN TEL. COTN MILLINGTON TEL. CO., INC. NORTH CENTRAL TEL COOP, INC. TENNESSEE TEL. CO. TELLICO TEL. CO., INC. TENNESSEE (CONT.) CITIZENS TELECOM OF THE VOLUNTEER STATE, LLC CITIZENS UTILITIES DBA CITIZENS OF TENN SOUTH CENTRAL BELL-TENNESSEE  TEXAS  CAMERON TELEPHONE COMPANY INC. BRAZORIA TEL. CO. BRAZORIA TEL. CO. BRAZORIA TEL. CO. BRAZORIA TEL. CO. COLEMAN COUNTY TELEPHONE CO-OP. INC.	5,363,161  45,318 82,087 206,158 6,274 5,996 3,556 32,562 2,604 60,801 28,542 20,781 4,868,482  66,893,895  0 134,269 169,422 333,623 4,533,018 628,323 315,643 1,104,280 0 634,891  353,615 1,059,536 57,627,276  212,936,613 14,292 48,035 122,866 12,287 33,745 47,393 20,258	5,533,643 48,439 89,339 225,725 6,777 6,237 4,377 63,175 5,111 137,880 50,946 50,611 4,845,026 74,264,661 0 145,371 184,462 338,456 5,038,642 675,473 342,353 1,190,399 0 726,986 513,434 1,064,153 64,044,931 235,613,816 15,034 47,438 140,959 60,869 53,677 64,340 21,146	53,524 90,219 229,510 6,481 6,687 10,450 72,465 8,904 160,106 51,208 52,907 5,155,310 83,729,794 211,430 150,293 192,267 315,432 5,512,275 697,153 349,180 1,331,549 0 833,259 270,466 1,652,422 72,214,070 264,124,877 15,685 50,861 252,116 76,385 56,256	56,472 96,001 243,526 6,036 6,411 9,385 74,132 9,511 165,111 54,253 50,557 5,359,038  99,021,741  222,810 152,354 203,088 518,309 6,696,438 737,799 366,610 1,505,654 163,139 813,863  204,194 1,840,175 85,597,308  291,498,111 16,760 45,899 154,099 82,436 60,785 81,570 22,055
391647 391652 391659 391666 391667 391668 391676 391680 391685 391689 395145  TOTAL  290280 290552 290557 290562 290567 290571 290573 290575 290578 290579  290580 294336 295185  TOTAL  440425 442040 442041 442040 442046 442052 442057	2 2 2 2 2 2 2 2 2 2 2 2 2 2 2 2 2 2 2	CHEYENNE RIVER SIOUX TRIBAL TEL AUTH DAKOTA COOP TELECOMMUNICATIONS CO INC GOLDEN WEST TELECOMM. COOP, INC. JEFFERSON TELEPHONE COMPANY - SD KADOKA TELEPHONE COMPANY KENNEBEC TELEPHONE COMPANY SANBORN TEL. COOP. STOCKHOLM-STRANDBURG TEL. CO. SULLY BUTTES TELEPHONE COOP. INC. VALLEY TELECOMM. COOP. ASSN.,INC. WEST RIVER COOPERATIVE TEL. CO. NORTHWESTERN BELL-SOUTH DAKOTA  TENNESSEE  ARDMORE TEL. CO., INC. ADAMSVILLE TELEPHONE COMPANY INC. CENTURY TEL. OF CLAIBORNE, INC. DEKALB TEL. COOP, INC. UNITED INTER-MOUNTAIN TEL. COTN MILLINGTON TEL. CO., INC. NORTH CENTRAL TEL COOP, INC. TENNESSEE TEL. CO. TELLICO TEL. CO., INC. TWIN LAKES TEL. COOP. CORP. TENNESSEE (CONT.) CITIZENS TELECOM OF THE VOLUNTEER STATE, LLC CITIZENS UTILITIES DBA CITIZENS OF TENN SOUTH CENTRAL BELL-TENNESSEE  TEXAS CAMERON TELEPHONE COMPANY - TEXAS BIG BEND TELEPHONE COMPANY INC. CAP ROCK TELEPHONE COMPANY INC. CAP ROCK TELEPHONE COMPANY INC. CENTRAL TEXAS TELEPHONE CO-OP. INC.	5,363,161  45,318 82,087 206,158 6,274 5,996 3,556 32,562 2,604 60,801 28,542 20,781 4,868,482  66,893,895  0 134,269 169,422 333,623 4,533,018 628,323 315,643 1,104,280 0 634,891  353,615 1,059,536 57,627,276  212,936,613 14,292 48,035 122,866 12,287 33,745 47,393	5,533,643 48,439 89,339 225,725 6,777 6,237 4,377 63,175 5,111 137,880 50,946 50,611 4,845,026 74,264,661 0 145,371 184,462 2338,456 5,038,642 675,473 342,353 1,190,399 0 726,986 513,434 1,064,153 64,044,931 235,613,816 15,034 47,438 140,959 60,869 53,677 64,340	53,524 90,219 229,510 6,481 6,687 10,450 72,465 8,904 160,106 51,208 52,907 5,155,310 83,729,794 211,430 150,293 192,267 315,432 5,512,275 697,153 349,180 1,331,549 0 833,259 270,466 1,652,422 72,214,070 264,124,877 15,685 50,861 252,116 76,385 56,256 78,995 21,687	56,472 96,001 243,526 6,036 6,411 9,385 74,132 9,511 165,111 54,253 50,557 5,359,038  99,021,741 222,810 152,354 203,088 518,309 6,696,438 737,799 366,610 1,505,654 163,139 813,863  204,194 1,840,175 85,597,308  291,498,111 16,760 45,899 154,099 82,436 60,785 81,570
391647 391652 391659 391666 391667 391668 391677 391680 391685 391689 395145  TOTAL  290280 290557 290562 290567 290571 290578 290578 290578 290578 290578 290578 290579  TOTAL  440425 442039 442040 442041 442046 442052 442057 442059 442060 442061	2 2 2 2 2 2 2 2 2 2 2 2 2 2 2 2 2 2 2	CHEYENNE RIVER SIOUX TRIBAL TEL AUTH DAKOTA COOP TELECOMMUNICATIONS CO INC GOLDEN WEST TELECOMM. COOP, INC. JEFFERSON TELEPHONE COMPANY - SD KADOKA TELEPHONE COMPANY KENNEBEC TELEPHONE COMPANY SANBORN TEL. COOP. STOCKHOLM-STRANDBURG TEL. CO. SULLY BUTTES TELEPHONE COOP. INC. VALLEY TELECOMM. COOP. ASSN.,INC. WEST RIVER COOPERATIVE TEL. CO. NORTHWESTERN BELL-SOUTH DAKOTA  TENNESSEE  ARDMORE TEL. CO., INC. ADAMSVILLE TELEPHONE COMPANY INC. CENTURY TEL. OF CLAIBORNE, INC. DEKALB TEL. COOP, INC. UNITED INTER-MOUNTAIN TEL. COTN MILLINGTON TEL. CO., INC. NORTH CENTRAL TEL COOP, INC. TENNESSEE TEL. CO. TELLICO TEL. CO., INC. TWIN LAKES TEL. COOP. CORP. TENNESSEE (CONT.) CITIZENS TELECOM OF THE VOLUNTEER STATE, LLC CITIZENS UTILITIES DBA CITIZENS OF TENN SOUTH CENTRAL BELL-TENNESSEE  TEXAS CAMERON TELEPHONE COMPANY - TEXAS BIG BEND TELEPHONE COMPANY INC. BRAZOST TELEPHONE COMPANY INC. CAP ROCK TELEPHONE COMPANY INC. CENTRAL TEXAS TELEPHONE CO-OP. INC. COLEMAN COUNTY TELEPHONE CO-OP. INC. COLEMAN COUNTY TELEPHONE CO-OP. INC. COLORADO VALLEY TELEPHONE CO-OP. INC. COMMUNITY TELEPHONE COMPANY INC.	5,363,161  45,318 82,087 206,158 6,274 5,996 3,556 32,562 2,604 60,801 28,542 20,781 4,868,482  66,893,895  0 134,269 169,422 333,623 4,533,018 628,323 315,643 1,104,280 0 634,891  353,615 1,059,536 57,627,276  212,936,613  14,292 48,035 122,866 12,287 33,745 47,393 20,258 66,291 82,452 24,650	5,533,643 48,439 89,339 225,725 6,777 6,237 4,377 63,175 5,111 137,880 50,946 50,611 4,845,026 74,264,661 0 145,371 184,462 2338,456 5,038,642 675,473 342,353 1,190,399 0 726,986 513,434 1,064,153 64,044,931 235,613,816 15,034 47,438 140,959 60,869 53,677 64,340 21,146 70,716 92,921 27,282	53,524 90,219 229,510 6,481 6,687 10,450 72,465 8,904 160,106 51,208 52,907 5,155,310 83,729,794 211,430 150,293 192,267 315,432 5,512,275 697,153 349,180 1,331,549 0 833,259 270,466 1,652,422 72,214,070 264,124,877 15,685 50,861 252,116 76,385 56,256 78,995 21,687 77,639 91,109 23,733	56,472 96,001 243,526 6,036 6,411 9,385 74,132 9,511 165,111 54,253 50,557 5,359,038  99,021,741  222,810 152,354 203,088 518,309 6,696,438 737,799 366,610 1,505,654 163,139 813,863  204,194 1,840,175 85,597,308  291,498,111 16,760 45,899 154,099 82,436 60,785 81,570 22,055 85,999 84,133 24,176
391647 391652 391659 391666 391667 391668 391676 391680 391689 395145  TOTAL  290280 290552 290557 290562 290557 290571 290573 290578 290578 290578 290578 290579  TOTAL  440425 442039 442040 442041 442046 442052 442057 442059 442060	2 2 2 2 2 2 2 2 2 2 2 2 2 2 2 2 2 2 2	CHEYENNE RIVER SIOUX TRIBAL TEL AUTH DAKOTA COOP TELECOMMUNICATIONS CO INC GOLDEN WEST TELECOMM. COOP, INC. JEFFERSON TELEPHONE COMPANY - SD KADOKA TELEPHONE COMPANY KENNEBEC TELEPHONE COMPANY SANBORN TEL. COOP. STOCKHOLM-STRANDBURG TEL. CO. SULLY BUTTES TELEPHONE COOP. INC. VALLEY TELECOMM. COOP. ASSN.,INC. WEST RIVER COOPERATIVE TEL. CO. NORTHWESTERN BELL-SOUTH DAKOTA  TENNESSEE  ARDMORE TEL. CO., INC. ADAMSVILLE TELEPHONE COMPANY INC. CENTURY TEL. OF CLAIBORNE, INC. DEKALB TEL. COOP, INC. UNITED INTER-MOUNTAIN TEL. COTN MILLINGTON TEL. CO., INC. NORTH CENTRAL TEL COOP, INC. TENNESSEE TEL. CO. TELLICO TEL. CO., INC. TWIN LAKES TEL. COOP. CORP. TENNESSEE (CONT.) CITIZENS TELECOM OF THE VOLUNTEER STATE, LLC CITIZENS UTILITIES DBA CITIZENS OF TENN SOUTH CENTRAL BELL-TENNESSEE  TEXAS  CAMERON TELEPHONE COMPANY - TEXAS BIG BEND TELEPHONE COMPANY INC. BRAZORIA TEL. CO. BRAZORIA TEL. CO. BRAZORS TELEPHONE COMPANY INC. CENTRAL TEXAS TELEPHONE CO-OP. INC. COLEMAN COUNTY TELEPHONE CO-OP. INC. COLEMAN COUNTY TELEPHONE CO-OP. INC. COLORADO VALLEY TELEPHONE CO-OP. INC. COLORADO VALLEY TELEPHONE CO-OP. INC.	5,363,161  45,318 82,087 206,158 6,274 5,996 3,556 32,562 2,604 60,801 28,542 20,781 4,868,482  66,893,895  0 134,269 169,422 333,623 4,533,018 628,323 315,643 1,104,280 0 634,891  353,615 1,059,536 57,627,276  212,936,613 14,292 48,035 122,866 12,287 33,745 47,393 20,258 66,291 82,452	5,533,643 48,439 89,339 225,725 6,777 6,237 4,377 63,175 5,111 137,880 50,946 50,611 4,845,026 74,264,661 0 145,371 184,462 338,456 5,038,642 675,473 342,353 1,190,399 0 726,986 513,434 1,064,153 64,044,931 235,613,816 15,034 47,438 140,959 60,869 53,677 64,340 21,146 70,716 92,921	53,524 90,219 229,510 6,481 6,687 10,450 72,465 8,904 160,106 51,208 52,907 5,155,310 83,729,794 211,430 150,293 192,267 315,432 5,512,275 697,153 349,180 1,331,549 0 833,259 270,466 1,652,422 72,214,070 264,124,877 15,685 50,861 252,116 76,385 56,256 78,995 21,687 77,639 91,109	56,472 96,001 243,526 6,036 6,411 9,385 74,132 9,511 165,111 54,253 50,557 5,359,038  99,021,741 222,810 152,354 203,088 518,309 6,696,438 737,799 366,610 1,505,654 163,139 813,863  204,194 1,840,175 85,597,308  291,498,111 16,760 45,899 154,099 82,436 60,785 81,570 22,055 85,999 84,133

a. aann			BY STUDY AREA (IN THOUSA		4004	400=	4000
SACODE	TYPE	NAME		1995	1996	1997	1998
	_	DELL TELEPHONE CO-OP. INC. EASTEX TELEPHONE CO-OPER/ELECTRA TELEPHONE COOPER/ELECTRA TELEPHONE CO-OPER/ELECTRA TELEPHONE CO-OPER/ELECTRA TELEPHONE CO-OPER/ELECTRA TELEPHONE CO-OPER/ELECTRA TELEPHONE CO-OPER/ELECTRA TELEPHONE COMPAINT TELEPHONE CO-OPER/ELECTRA TELEPHONE CO-OPER/		- 440		=	= 400
442066	2	DELL TELEPHONE CO-OP. INC.	- TX	6,413	6,837	7,282	7,480
442068	2	EASTEX TELEPHONE COOPERA	ATIVE INC.	452,118	506,436	448,857	462,440
442069	2	ELECTRA TELEPHONE COMPA	NY, INC.	21,957	23,086	27,441	40,519
442070	2	ETEX TELEPHONE COOPERATI	VE INC.	177,565	181,657	184,741	197,489
442071	2	FIVE AREA TELEPHONE CO-OP	. INC.	33,050	86,967	93,889	90,334
442072	2	FORT BEND TELEPHONE COMI	PANY	583,434	616,768	660,968	725,753
442073	2	BORDER TO BORDER COMMUN	NICATIONS	112	457	450	478
442076	2	GANADO TELEPHONE COMPAI	NY INC.	15,508	26,894	34,620	50,810
442080	1	GTE SOUTHWEST INC TEXAS		23,359,293	25,036,233	28,774,816	32,190,571
442083	2	GUADALUPE VALLEY TEL CO-	OP. INC.	314,129	349,197	384,037	419,725
442084	2	UNITED TELEPHONE CO. OF TE	EXAS INC.	1,809,139	1,945,347	2,148,635	1.605.624
442086	2	HILL COUNTRY TELEPHONE C	O-OP. INC.	140,704	149,457	174,667	189,770
442090	2	ALENCO COMMUNICATIONS, I	NC.	9,885	13,475	17,965	17,593
442091	2	ETS TELEPHONE COMPANY, IN	IC.	0	627	2,476	12,205
442093	2	INDUSTRY TELEPHONE COMP.	ANY	17,596	17,925	18,866	18,654
442097	2	KERRVILLE TELEPHONE COME	PANY	272,643	336,732	335,972	391,669
442101	2	CENTURY TELEPHONE OF LAK	E DALLAS INC.	109,648	129,344	140,842	163,393
442103	$\frac{1}{2}$	LA WARD TELEPHONE EXCHA	NGE INC	11,014	12,340	14,927	19,226
442104	$\frac{2}{2}$	LAKE LIVINGSTON TEL. CO	red ire.	10,532	9,798	11,574	11,627
442105	$\frac{2}{2}$	LIPAN TELEPHONE COMPANY		14,996	16,768	17,330	14,943
442109	$\frac{2}{2}$	LUFKIN-CONROE TELEPHONE	EXCHANGE INC	1,651,668	1,855,236	2,269,279	2,948,865
442112	$\frac{2}{2}$	MID-PLAINS RURAL TEL CO-O	P INC	36,579	36,029	39,569	42,263
442114	$\frac{2}{2}$	CENTRAL TELEPHONE COMPA	NY OF TEXAS	3,498,589	3,830,405	4,186,748	5,453,613
442116	2	MIJENSTER TELEPHONE CORP	OF TEXAS	43,068	46,280	47,230	49,476
442117	2	CENTURY TELEPHONE OF POR	TARANSAS INC	36,087	41,641	47,132	48,919
442130	2	DEODI ES TEI EDHONE COODED	ATIVE TY	114,850	126,501	145,454	165,861
442131	$\frac{2}{2}$	DOVA I AMDDO TEI EDUONE CO	ATIVE - IA	41,713		57,191	67,175
	2	DIVIED A TELEDITONE COMPAN	JUPERATIVE, INC.	41,/13	43,381		
442134	2	LUFKIN-CONROE TELEPHONE MID-PLAINS RURAL TEL. CO-O CENTRAL TELEPHONE COMPA MUENSTER TELEPHONE OF POR PEOPLES TELEPHONE COPER POKA-LAMBRO TELEPHONE CO RIVIERA TELEPHONE COMPAN SOUTHWEST TEXAS TELEPHO CENTURY TELEPHONE OF SAN SANTA ROSA TEL. COOP.,INC. SOUTH PLAINS TEL. COOP. SUGAR LAND TEL. CO. TATUM TEL. CO. TAYLOR TEL. DIO.	OF COMPANY	12,376	14,138	15,383 42,508	16,259
442135	2 2	CENTUDY TO EDUCATION OF CAN	NE CUMPAIN I	37,468 464,093	43,838		46,300 564,605
442140	2	CENTURY TELEPHONE OF SAN	MARCOS, INC.	404,093	490,128	519,783	
442141	2	SANTA ROSA TEL. COOP., INC.	1	20,064	25,743	26,290	30,311
442143	2	SOUTH PLAINS TEL. COOP.,INC		67,658	75,897	79,903	85,410
442147	2	SUGAR LAND TEL. CO.		1,207,289	1,425,634	1,635,463	1,923,715
442150	2	TATUM TEL. CO.		12,648	14,904	16,017	29,594
442151	2	TAYLOR TEL. CO-OP.,INC.		92,441	94,154	103,642	105,688
442153	2	TEAAS-ALLTEL, INC.		325,838	362,679	392,769	425,175
442154	1	CONTEL OF TEXAS, INC.		2,743,067	3,231,974	3,688,222	4,225,210
442159	2	VALLEY TELEPHONE CO-OP. IN	NC TX	70,549	72,048	19,284	78,106
442166	2	WEST TEXAS RURAL TEL. CO-0	OP. INC.	25,457	29,865	31,361	28,415
442168	2	WES-TEX TELEPHONE CO-OP.		50,327	51,699	53,960	50,562
442170	2	XIT RURAL TELEPHONE CO-OF	P. INC.	14,290	14,307	17,237	17,821
	2 2	XIT RURAL TELEPHONE CO-OF E.N.M.R. TEL. COOP.,INCTX	P. INC.	14,290 13,924	17,705	16,973	15,828
442170	2		P. INC.	14,290 13,924 174,514,323			
442170 442262 445216	2 2	E.N.M.R. TEL. COOP.,INCTX SOUTHWESTERN BELL-TEXAS			17,705 193,597,825	16,973 216,416,542	15,828 237,777,878
442170 442262	2 2	E.N.M.R. TEL. COOP.,INCTX SOUTHWESTERN BELL-TEXAS UTAH	P. INC.	14,290 13,924 174,514,323 19,622,223	17,705 193,597,825 21,737,247	16,973	15,828
442170 442262 445216	2 2	E.N.M.R. TEL. COOP.,INCTX SOUTHWESTERN BELL-TEXAS		19,622,223	17,705 193,597,825	16,973 216,416,542	15,828 237,777,878 26,910,618 30,846
442170 442262 445216 TOTAL	2 2 1	E.N.M.R. TEL. COOP.,INCTX SOUTHWESTERN BELL-TEXAS UTAH		19,622,223	17,705 193,597,825 21,737,247	16,973 216,416,542 24,809,298 24,516 91,197	15,828 237,777,878 26,910,618
442170 442262 445216 TOTAL 502277 502278 502284	2 2 1 2 2 2 2	E.N.M.R. TEL. COOP.,INCTX SOUTHWESTERN BELL-TEXAS UTAH CENTRAL UTAH TEL. INC. EMERY COUNTY FARMERS UN BEEHIVE TELEPHONE CO., INC		19,622,223	17,705 193,597,825 21,737,247 25,364 82,930 43,289	16,973 216,416,542 24,809,298 24,516 91,197 45,194	15,828 237,777,878 26,910,618 30,846 96,400 57,057
442170 442262 445216 TOTAL 502277 502278 502284 502286	2 2 1 2 2 2 2 2	E.N.M.R. TEL. COOP.,INCTX SOUTHWESTERN BELL-TEXAS UTAH CENTRAL UTAH TEL. INC. EMERY COUNTY FARMERS UN		19,622,223	17,705 193,597,825 21,737,247 25,364 82,930 43,289 114,535	16,973 216,416,542 24,809,298 24,516 91,197 45,194 176,998	15,828 237,777,878 26,910,618 30,846 96,400 57,057 176,997
442170 442262 445216 TOTAL 502277 502278 502284	2 2 1 2 2 2 2 2 2	E.N.M.R. TEL. COOP.,INCTX SOUTHWESTERN BELL-TEXAS UTAH CENTRAL UTAH TEL. INC. EMERY COUNTY FARMERS UN BEEHIVE TELEPHONE CO., INC		19,622,223	17,705 193,597,825 21,737,247 25,364 82,930 43,289	16,973 216,416,542 24,809,298 24,516 91,197 45,194	15,828 237,777,878 26,910,618 30,846 96,400 57,057
442170 442262 445216 TOTAL 502277 502278 502284 502286	2 2 1 2 2 2 2 2 2 2	E.N.M.R. TEL. COOP.,INCTX SOUTHWESTERN BELL-TEXAS UTAH CENTRAL UTAH TEL. INC. EMERY COUNTY FARMERS UN BEEHIVE TELEPHONE CO., INC SOUTH CENTRAL UTAH TEL. A		19,622,223	17,705 193,597,825 21,737,247 25,364 82,930 43,289 114,535	16,973 216,416,542 24,809,298 24,516 91,197 45,194 176,998	15,828 237,777,878 26,910,618 30,846 96,400 57,057 176,997 66,746 48,849
442170 442262 445216 TOTAL 502277 502278 502284 502286 502287	2 2 1 2 2 2 2 2 2 2	E.N.M.R. TEL. COOP.,INCTX SOUTHWESTERN BELL-TEXAS UTAH CENTRAL UTAH TEL. INC. EMERY COUNTY FARMERS UN BEEHIVE TELEPHONE CO., INC SOUTH CENTRAL UTAH TEL. A UINTAH BASIN TEL. ASSN. INC ALL WEST COMMUNICATIONS BEAR LAKE COMMUNICATION	ION TEL ASSN ., UT .SSN. INC. -UT S	19,622,223 20,426 77,069 37,509 81,444 44,895 33,339 5,664	17,705 193,597,825 21,737,247 25,364 82,930 43,289 114,535 51,565	16,973 216,416,542 24,809,298 24,516 91,197 45,194 176,998 61,880	15,828 237,777,878 26,910,618 30,846 96,400 57,057 176,997 66,746
442170 442262 445216 TOTAL 502277 502278 502284 502286 502287 502288	2 2 1 2 2 2 2 2 2 2	E.N.M.R. TEL. COOP.,INCTX SOUTHWESTERN BELL-TEXAS UTAH CENTRAL UTAH TEL. INC. EMERY COUNTY FARMERS UN BEEHIVE TELEPHONE CO., INC SOUTH CENTRAL UTAH TEL. A UINTAH BASIN TEL. ASSN. INC ALL WEST COMMUNICATIONS BEAR LAKE COMMUNICATION	ION TEL ASSN ., UT .SSN. INC. -UT S	19,622,223 20,426 77,069 37,509 81,444 44,895 33,339 5,664	17,705 193,597,825 21,737,247 25,364 82,930 43,289 114,535 51,565 39,352	16,973 216,416,542 24,809,298 24,516 91,197 45,194 176,998 61,880 45,467	15,828 237,777,878 26,910,618 30,846 96,400 57,057 176,997 66,746 48,849
442170 442262 445216 TOTAL 502277 502278 502284 502286 502287 502288 503032	2 2 1 2 2 2 2 2 2	E.N.M.R. TEL. COOP.,INCTX SOUTHWESTERN BELL-TEXAS UTAH CENTRAL UTAH TEL. INC. EMERY COUNTY FARMERS UN BEEHIVE TELEPHONE CO., INC SOUTH CENTRAL UTAH TEL. A UINTAH BASIN TEL. ASSN. INC ALL WEST COMMUNICATIONS	ION TEL ASSN ., UT .SSN. INC.  UT IS ONS COMPANY OF UTAH	19,622,223 20,426 77,069 37,509 81,444 44,895 33,339 5,664	17,705 193,597,825 21,737,247 25,364 82,930 43,289 114,535 51,565 39,352 6,006	16,973 216,416,542 24,809,298 24,516 91,197 45,194 176,998 61,880 45,467 6,623	15,828 237,777,878 26,910,618 30,846 96,400 57,057 176,997 66,746 48,849 7,343
442170 442262 445216 TOTAL 502277 502278 502284 502286 502287 502288 503032 504429	2 2 1 2 2 2 2 2 2 2 2 2 2 2 2 2 2 2 2 2	E.N.M.R. TEL. COOP.,INCTX SOUTHWESTERN BELL-TEXAS UTAH CENTRAL UTAH TEL. INC. EMERY COUNTY FARMERS UN BEEHIVE TELEPHONE CO., INC SOUTH CENTRAL UTAH TEL. A UINTAH BASIN TEL. ASSN. INC ALL WEST COMMUNICATIONS BEAR LAKE COMMUNICATION CITIZENS TELECOMMUNICATI	ION TEL ASSN ., UT .SSN. INC.  UT IS ONS COMPANY OF UTAH	19,622,223 20,426 77,069 37,509 81,444 44,895 33,339 5,664 243,414	17,705 193,597,825 21,737,247 25,364 82,930 43,289 114,535 51,565 39,352 6,006 212,976	16,973 216,416,542 24,809,298 24,516 91,197 45,194 176,998 61,880 45,467 6,623 270,299	15,828 237,777,878 26,910,618 30,846 96,400 57,057 176,997 66,746 48,849 7,343 277,511
442170 442262 445216 TOTAL 502277 502278 502284 502287 502287 502288 503032 504429 505107	2 2 1 2 2 2 2 2 2 2 2 2 2 2 2 2 2 2 2 2	E.N.M.R. TEL. COOP.,INCTX SOUTHWESTERN BELL-TEXAS UTAH  CENTRAL UTAH TEL. INC. EMERY COUNTY FARMERS UN BEEHIVE TELEPHONE CO., INC SOUTH CENTRAL UTAH TEL. A UINTAH BASIN TEL. ASSN. INC ALL WEST COMMUNICATIONS BEAR LAKE COMMUNICATION CITIZENS TELECOMMUNICATI NAVAJO COMMUNICATIONS C MOUNTAIN BELL-UTAH	ION TEL ASSN ., UT .SSN. INC.  UT IS ONS COMPANY OF UTAH	19,622,223 20,426 77,069 37,509 81,444 44,895 33,339 5,664 243,414 3,737 19,074,727	17,705 193,597,825 21,737,247 25,364 82,930 43,289 114,535 51,565 39,352 6,006 212,976 3,712 21,157,518	16,973 216,416,542 24,809,298 24,516 91,197 45,194 176,998 61,880 45,467 6,623 270,299 3,712 24,083,413	15,828 237,777,878 26,910,618 30,846 96,400 57,057 176,997 66,746 48,849 7,343 277,511 3,934 26,144,936
442170 442262 445216 TOTAL 502277 502278 502284 502286 502287 502288 503032 504429 505107	2 2 1 2 2 2 2 2 2 2 2 2 2 1	E.N.M.R. TEL. COOP.,INCTX SOUTHWESTERN BELL-TEXAS UTAH  CENTRAL UTAH TEL. INC. EMERY COUNTY FARMERS UN BEEHIVE TELEPHONE CO., INC SOUTH CENTRAL UTAH TEL. A UINTAH BASIN TEL. ASSN. INC ALL WEST COMMUNICATIONS BEAR LAKE COMMUNICATION CITIZENS TELECOMMUNICATI NAVAJO COMMUNICATIONS C MOUNTAIN BELL-UTAH	ION TEL ASSN ., UT .SSN. INC.  UT IS ONS COMPANY OF UTAH	19,622,223 20,426 77,069 37,509 81,444 44,895 33,339 5,664 243,414 3,737 19,074,727 5,321,924	17,705 193,597,825 21,737,247 25,364 82,930 43,289 114,535 51,565 39,352 6,006 212,976 3,712 21,157,518	24,809,298 24,809,298 24,516 91,197 45,194 176,998 61,880 45,467 6,623 270,299 3,712 24,083,413	15,828 237,777,878 26,910,618 30,846 96,400 57,057 176,997 66,746 48,849 7,343 277,511 3,934 26,144,936
442170 442262 445216 TOTAL 502277 502278 502284 502286 502287 502288 503032 504429 504449 505107 TOTAL 140058	2 2 1 2 2 2 2 2 2 2 2 2 1	E.N.M.R. TEL. COOP.,INCTX SOUTHWESTERN BELL-TEXAS  UTAH  CENTRAL UTAH TEL. INC. EMERY COUNTY FARMERS UN BEEHIVE TELEPHONE CO., INC SOUTH CENTRAL UTAH TEL. A UINTAH BASIN TEL. ASSN. INC ALL WEST COMMUNICATIONS BEAR LAKE COMMUNICATION CITIZENS TELECOMMUNICATI NAVAJO COMMUNICATIONS C MOUNTAIN BELL-UTAH  VERMONT LUDLOW TEL. CO.	ION TEL ASSN ., UT .SSN. INC.  UT IS ONS COMPANY OF UTAH	19,622,223 20,426 77,069 37,509 81,444 44,895 33,339 5,664 243,414 3,737 19,074,727 5,321,924 35,892	17,705 193,597,825 21,737,247 25,364 82,930 43,289 114,535 51,565 39,352 6,006 212,976 3,712 21,157,518 6,171,894 48,097	16,973 216,416,542 24,809,298 24,516 91,197 45,194 176,998 61,880 45,467 6,623 270,299 3,712 24,083,413 6,991,485 51,752	15,828 237,777,878 26,910,618 30,846 96,400 57,057 176,997 66,746 48,849 7,343 277,511 3,934 26,144,936 7,850,530 56,518
442170 442262 445216 TOTAL 502277 502278 502286 502287 502288 503032 504429 505107 TOTAL 140058 140061	2 2 2 2 2 2 2 2 2 2 2 2 1	E.N.M.R. TEL. COOP.,INCTX SOUTHWESTERN BELL-TEXAS  UTAH  CENTRAL UTAH TEL. INC. EMERY COUNTY FARMERS UN BEEHIVE TELEPHONE CO., INC SOUTH CENTRAL UTAH TEL. A UINTAH BASIN TEL. ASSN. INC ALL WEST COMMUNICATIONS BEAR LAKE COMMUNICATION CITIZENS TELECOMMUNICATI NAVAJO COMMUNICATIONS C MOUNTAIN BELL-UTAH  VERMONT LUDLOW TEL. CO. NORTHFIELD TEL. CO.	ION TEL ASSN ., UT .SSN. INC.  UT IS ONS COMPANY OF UTAH	19,622,223 20,426 77,069 37,509 81,444 44,895 33,339 5,664 243,414 3,737 19,074,727 5,321,924 35,892 47,058	17,705 193,597,825 21,737,247 25,364 82,930 43,289 114,535 51,565 39,352 6,006 212,976 3,712 21,157,518 6,171,894 48,097 53,511	16,973 216,416,542 24,809,298 24,516 91,197 45,194 176,998 61,880 45,467 6,623 270,299 3,712 24,083,413 6,991,485 51,752 56,760	15,828 237,777,878 26,910,618 30,846 96,400 57,057 176,997 66,746 48,849 7,343 277,511 3,934 26,144,936 7,850,530 56,518 56,459
442170 442262 445216 TOTAL 502277 502278 502284 502286 502287 502288 503032 504429 504449 505107 TOTAL 140058 140061 140062	2 2 2 2 2 2 2 2 2 2 2 2 2 2 2 2 2 2 2	E.N.M.R. TEL. COOP.,INCTX SOUTHWESTERN BELL-TEXAS  UTAH  CENTRAL UTAH TEL. INC. EMERY COUNTY FARMERS UN BEEHIVE TELEPHONE CO., INC SOUTH CENTRAL UTAH TEL. A UINTAH BASIN TEL. ASSN. INC ALL WEST COMMUNICATIONS BEAR LAKE COMMUNICATION CITIZENS TELECOMMUNICATI NAVAJO COMMUNICATIONS C MOUNTAIN BELL-UTAH  VERMONT  LUDLOW TEL. CO. PERKINSVILLE TEL. CO.	ION TEL ASSN ., UT .SSN. INC.  UT IS ONS COMPANY OF UTAH	19,622,223 20,426 77,069 37,509 81,444 44,895 33,339 5,664 243,414 3,737 19,074,727 5,321,924 35,892 47,058 8,938	17,705 193,597,825 21,737,247 25,364 82,930 43,289 114,535 51,565 39,352 6,006 212,976 3,712 21,157,518 6,171,894 48,097 53,511 9,276	16,973 216,416,542 24,809,298 24,516 91,197 45,194 176,998 61,880 45,467 6,623 270,299 3,712 24,083,413 6,991,485 51,752 56,760 8,800	15,828 237,777,878 26,910,618 30,846 96,400 57,057 176,997 66,746 48,849 7,343 277,511 3,934 26,144,936 7,850,530 56,518 56,459 9,405
442170 442262 445216 TOTAL 502277 502278 502284 502287 502288 503032 504429 504449 505107 TOTAL 140058 140061 140062 140068	2 2 2 2 2 2 2 2 2 2 2 2 2 2 2 2 2 2 2	E.N.M.R. TEL. COOP.,INCTX SOUTHWESTERN BELL-TEXAS  UTAH  CENTRAL UTAH TEL. INC. EMERY COUNTY FARMERS UN BEEHIVE TELEPHONE CO., INC SOUTH CENTRAL UTAH TEL. A UINTAH BASIN TEL. ASSN. INC ALL WEST COMMUNICATIONS BEAR LAKE COMMUNICATION CITIZENS TELECOMMUNICATI NAVAJO COMMUNICATIONS C MOUNTAIN BELL-UTAH  VERMONT  LUDLOW TEL. CO. NORTHFIELD TEL. CO. TOPSHAM TEL. CO., INC.	ION TEL ASSN ., UT SSN. INCUT S ONS COMPANY OF UTAH O INC-UT	19,622,223 20,426 77,069 37,509 81,444 44,895 33,339 5,664 243,414 3,737 19,074,727 5,321,924 35,892 47,058 8,938 19,184	17,705 193,597,825 21,737,247 25,364 82,930 43,289 114,535 51,565 39,352 6,006 212,976 3,712 21,157,518 6,171,894 48,097 53,511 9,276 17,552	16,973 216,416,542 24,809,298 24,516 91,197 45,194 176,998 61,880 45,467 6,623 270,299 3,712 24,083,413 6,991,485 51,752 56,760	15,828 237,777,878 26,910,618 30,846 96,400 57,057 176,997 66,746 48,849 7,343 277,511 3,934 26,144,936 7,850,530 56,518 56,459 9,405 23,916
442170 442262 445216 TOTAL 502277 502278 502284 502286 502287 502288 503032 504429 504449 505107 TOTAL 140058 140061 140062	2 2 2 2 2 2 2 2 2 2 2 2 2 2 2 2 2 2 2	E.N.M.R. TEL. COOP.,INCTX SOUTHWESTERN BELL-TEXAS  UTAH  CENTRAL UTAH TEL. INC. EMERY COUNTY FARMERS UN BEEHIVE TELEPHONE CO., INC SOUTH CENTRAL UTAH TEL. A UINTAH BASIN TEL. ASSN. INC ALL WEST COMMUNICATIONS BEAR LAKE COMMUNICATIONS CITIZENS TELECOMMUNICATIONS C MOUNTAIN BELL-UTAH  VERMONT  LUDLOW TEL. CO. NORTHFIELD TEL. CO. PERKINSVILLE TEL. CO. TOPSHAM TEL. CO., INC. WAITSFIELD/FAYSTON TEL. CO.	ION TEL ASSN ., UT .SSN. INCUT 'S' ONS COMPANY OF UTAH O INC-UT	19,622,223 20,426 77,069 37,509 81,444 44,895 33,339 5,664 243,414 3,737 19,074,727 5,321,924 35,892 47,058 8,938	17,705 193,597,825 21,737,247 25,364 82,930 43,289 114,535 51,565 39,352 6,006 212,976 3,712 21,157,518 6,171,894 48,097 53,511 9,276	16,973 216,416,542 24,809,298 24,516 91,197 45,194 176,998 61,880 45,467 6,623 270,299 3,712 24,083,413 6,991,485 51,752 56,760 8,800	15,828 237,777,878 26,910,618 30,846 96,400 57,057 176,997 66,746 48,849 7,343 277,511 3,934 26,144,936 7,850,530 56,518 56,459 9,405
442170 442262 445216 TOTAL 502277 502278 502284 502287 502288 503032 504429 504449 505107 TOTAL 140058 140061 140062 140068	2 2 2 2 2 2 2 2 2 2 2 2 2 2 2 2 2 2 2	E.N.M.R. TEL. COOP.,INCTX SOUTHWESTERN BELL-TEXAS  UTAH  CENTRAL UTAH TEL. INC. EMERY COUNTY FARMERS UN BEEHIVE TELEPHONE CO., INC SOUTH CENTRAL UTAH TEL. A UINTAH BASIN TEL. ASSN. INC ALL WEST COMMUNICATIONS BEAR LAKE COMMUNICATION CITIZENS TELECOMMUNICATI NAVAJO COMMUNICATIONS C MOUNTAIN BELL-UTAH  VERMONT  LUDLOW TEL. CO. NORTHFIELD TEL. CO. TOPSHAM TEL. CO., INC.	ION TEL ASSN ., UT .SSN. INCUT 'S' ONS COMPANY OF UTAH O INC-UT	19,622,223 20,426 77,069 37,509 81,444 44,895 33,339 5,664 243,414 3,737 19,074,727 5,321,924 35,892 47,058 8,938 19,184	17,705 193,597,825 21,737,247 25,364 82,930 43,289 114,535 51,565 39,352 6,006 212,976 3,712 21,157,518 6,171,894 48,097 53,511 9,276 17,552	16,973 216,416,542 24,809,298 24,516 91,197 45,194 176,998 61,880 45,467 6,623 270,299 3,712 24,083,413 6,991,485 51,752 56,760 8,800 18,437	15,828 237,777,878 26,910,618 30,846 96,400 57,057 176,997 66,746 48,849 7,343 277,511 3,934 26,144,936 7,850,530 56,518 56,459 9,405 23,916
442170 442262 445216 TOTAL 502277 502278 502284 502286 502287 502288 503032 504429 504449 505107 TOTAL 140058 140061 140062 140068 140069	2 2 2 2 2 2 2 2 2 2 2 2 2 2 2 2 2 2 2	E.N.M.R. TEL. COOP.,INCTX SOUTHWESTERN BELL-TEXAS  UTAH  CENTRAL UTAH TEL. INC. EMERY COUNTY FARMERS UN BEEHIVE TELEPHONE CO., INC SOUTH CENTRAL UTAH TEL. A UINTAH BASIN TEL. ASSN. INC ALL WEST COMMUNICATIONS BEAR LAKE COMMUNICATIONS CITIZENS TELECOMMUNICATIONS C MOUNTAIN BELL-UTAH  VERMONT  LUDLOW TEL. CO. NORTHFIELD TEL. CO. PERKINSVILLE TEL. CO. TOPSHAM TEL. CO., INC. WAITSFIELD/FAYSTON TEL. CO.	ION TEL ASSN ., UT .SSN. INCUT 'S' ONS COMPANY OF UTAH O INC-UT	19,622,223 20,426 77,069 37,509 81,444 44,895 33,339 5,664 243,414 3,737 19,074,727 5,321,924 35,892 47,058 8,938 19,184 209,232	17,705 193,597,825 21,737,247 25,364 82,930 43,289 114,535 51,565 39,352 6,006 212,976 3,712 21,157,518 6,171,894 48,097 53,511 9,276 17,552 285,641	24,809,298 24,516 91,197 45,194 176,998 61,880 45,467 6,623 270,299 3,712 24,083,413 6,991,485 51,752 56,760 8,800 18,437 312,166	15,828 237,777,878 26,910,618 30,846 96,400 57,057 176,997 66,746 48,849 7,343 277,511 3,934 26,144,936 7,850,530 56,518 56,459 9,405 23,916 331,497
442170 442262 445216 TOTAL 502277 502278 502286 502287 502288 503032 504429 505107 TOTAL 140058 140061 140062 140068 140069 143331	2 2 2 2 2 2 2 2 2 2 2 2 2 2 2 2 2 2 2	E.N.M.R. TEL. COOP.,INCTX SOUTHWESTERN BELL-TEXAS  UTAH  CENTRAL UTAH TEL. INC. EMERY COUNTY FARMERS UN BEEHIVE TELEPHONE CO., INC SOUTH CENTRAL UTAH TEL. A UINTAH BASIN TEL. ASSN. INC ALL WEST COMMUNICATIONS BEAR LAKE COMMUNICATION CITIZENS TELECOMMUNICATION CITIZENS TELECOMMUNICATIONS C MOUNTAIN BELL-UTAH  VERMONT  LUDLOW TEL. CO. NORTHFIELD TEL. CO. PERKINSVILLE TEL. CO. TOPSHAM TEL. CO., INC. WAITSFIELD/FAYSTON TEL. CO. NORTHLAND TELEPHONE COM	ION TEL ASSN ., UT SSN. INCUT S ONS COMPANY OF UTAH O INC-UT	19,622,223 20,426 77,069 37,509 81,444 44,895 33,339 5,664 243,414 3,737 19,074,727 5,321,924 35,892 47,058 8,938 19,184 209,232 34,437	17,705 193,597,825 21,737,247 25,364 82,930 43,289 114,535 51,565 39,352 6,006 212,976 3,712 21,157,518 6,171,894 48,097 53,511 9,276 17,552 285,641 63,294	16,973 216,416,542 24,809,298 24,516 91,197 45,194 176,998 61,880 45,467 6,623 270,299 3,712 24,083,413 6,991,485 51,752 56,760 8,800 18,437 312,166 68,264	15,828 237,777,878 26,910,618 30,846 96,400 57,057 176,997 66,746 48,849 7,343 277,511 3,934 26,144,936 7,850,530 56,518 56,459 9,405 23,916 331,497 79,548
442170 442262 445216 TOTAL 502277 502278 502286 502287 502288 503032 504429 504429 504449 505107 TOTAL 140058 140061 140062 140068 140069 143331 145115 147332	2 2 2 2 2 2 2 2 2 2 2 2 2 2 2 2 2 2 2	E.N.M.R. TEL. COOP.,INCTX SOUTHWESTERN BELL-TEXAS  UTAH  CENTRAL UTAH TEL. INC. EMERY COUNTY FARMERS UN BEEHIVE TELEPHONE CO., INC SOUTH CENTRAL UTAH TEL. A UINTAH BASIN TEL. ASSN. INC ALL WEST COMMUNICATIONS BEAR LAKE COMMUNICATIONS CITIZENS TELECOMMUNICATIONS CITIZENS TELECOMMUNICATIONS C MOUNTAIN BELL-UTAH  VERMONT  LUDLOW TEL. CO. NORTHFIELD TEL. CO. TOPSHAM TEL. CO., INC. WAITSFIELD/FAYSTON TEL. CO. NORTHLAND TELEPHONE COM NEW ENGLAND TELVT VERMONT TELEPHONE COMPA	ION TEL ASSN ., UT SSN. INCUT S ONS COMPANY OF UTAH O INC-UT	19,622,223 20,426 77,069 37,509 81,444 44,895 33,339 5,664 243,414 3,737 19,074,727 5,321,924 35,892 47,058 8,938 19,184 209,232 34,437 4,825,300 141,882	17,705 193,597,825 21,737,247 25,364 82,930 43,289 114,535 51,565 39,352 6,006 212,976 3,712 21,157,518 6,171,894 48,097 53,511 9,276 17,552 285,641 63,294 5,430,924 263,601	24,809,298 24,516 91,197 45,194 176,998 61,880 45,467 6,623 270,299 3,712 24,083,413 6,991,485 51,752 56,760 8,800 18,437 312,166 68,264 6,184,373 290,933	15,828 237,777,878 26,910,618 30,846 96,400 57,057 176,997 66,746 48,849 7,343 277,511 3,934 26,144,936 7,850,530 56,518 56,459 9,405 23,916 331,497 79,548 7,033,114 260,074
442170 442262 445216 TOTAL 502277 502278 502284 502286 502287 502288 503032 504429 505107 TOTAL 140058 140061 140062 140068 140069 143331 145115	2 2 2 2 2 2 2 2 2 2 2 2 2 2 2 2 2 2 2	E.N.M.R. TEL. COOP.,INCTX SOUTHWESTERN BELL-TEXAS  UTAH  CENTRAL UTAH TEL. INC. EMERY COUNTY FARMERS UN BEEHIVE TELEPHONE CO., INC SOUTH CENTRAL UTAH TEL. A UINTAH BASIN TEL. ASSN. INC ALL WEST COMMUNICATIONS BEAR LAKE COMMUNICATIONS CITIZENS TELECOMMUNICATIONS CITIZENS TELECOMMUNICATIONS COMMUNICATIONS C MOUNTAIN BELL-UTAH  VERMONT  LUDLOW TEL. CO. NORTHFIELD TEL. CO. PERKINSVILLE TEL. CO. TOPSHAM TEL. CO., INC. WAITSFIELD/FAYSTON TEL. CO NORTHLAND TELEPHONE CON NEW ENGLAND TELVT	ION TEL ASSN ., UT SSN. INCUT S ONS COMPANY OF UTAH O INC-UT	19,622,223 20,426 77,069 37,509 81,444 44,895 33,339 5,664 243,414 3,737 19,074,727 5,321,924 35,892 47,058 8,938 19,184 209,232 34,437 4,825,300	17,705 193,597,825 21,737,247 25,364 82,930 43,289 114,535 51,565 39,352 6,006 212,976 3,712 21,157,518 6,171,894 48,097 53,511 9,276 17,552 285,641 63,294 5,430,924	24,809,298 24,516 91,197 45,194 176,998 61,880 45,467 6,623 270,299 3,712 24,083,413 6,991,485 51,752 56,760 8,800 18,437 312,166 68,264 6,184,373	15,828 237,777,878 26,910,618 30,846 96,400 57,057 176,997 66,746 48,849 7,343 277,511 3,934 26,144,936 7,850,530 56,518 56,459 9,405 23,916 331,497 79,548 7,033,114
442170 442262 445216 TOTAL 502277 502278 502284 502287 502288 503032 504429 504429 504449 505107 TOTAL 140058 140061 140062 140068 140069 143331 145115 147332	2 2 2 2 2 2 2 2 2 2 2 2 2 2 2 2 2 2 2	E.N.M.R. TEL. COOP.,INCTX SOUTHWESTERN BELL-TEXAS  UTAH  CENTRAL UTAH TEL. INC. EMERY COUNTY FARMERS UN BEEHIVE TELEPHONE CO., INC SOUTH CENTRAL UTAH TEL. A UINTAH BASIN TEL. ASSN. INC ALL WEST COMMUNICATIONS BEAR LAKE COMMUNICATIONS CITIZENS TELECOMMUNICATIONS CITIZENS TELECOMMUNICATIONS C MOUNTAIN BELL-UTAH  VERMONT  LUDLOW TEL. CO. NORTHFIELD TEL. CO. TOPSHAM TEL. CO., INC. WAITSFIELD/FAYSTON TEL. CO. NORTHLAND TELEPHONE COM NEW ENGLAND TELVT VERMONT TELEPHONE COMPA	ION TEL ASSN ., UT .SSN. INCUT SS ONS COMPANY OF UTAH O INC-UT  O. MPANY OF VERMONT  ANY, INC.	19,622,223 20,426 77,069 37,509 81,444 44,895 33,339 5,664 243,414 3,737 19,074,727 5,321,924 35,892 47,058 8,938 19,184 209,232 34,437 4,825,300 141,882	17,705 193,597,825 21,737,247 25,364 82,930 43,289 114,535 51,565 39,352 6,006 212,976 3,712 21,157,518 6,171,894 48,097 53,511 9,276 17,552 285,641 63,294 5,430,924 263,601	24,809,298 24,516 91,197 45,194 176,998 61,880 45,467 6,623 270,299 3,712 24,083,413 6,991,485 51,752 56,760 8,800 18,437 312,166 68,264 6,184,373 290,933	15,828 237,777,878 26,910,618 30,846 96,400 57,057 176,997 66,746 48,849 7,343 277,511 3,934 26,144,936 7,850,530 56,518 56,459 9,405 23,916 331,497 79,548 7,033,114 260,074
442170 442262 445216 TOTAL 502277 502278 502284 502286 502287 502288 503032 504429 504449 505107 TOTAL 140058 140062 140068 140069 143331 145115 147332 TOTAL 643300	2 2 2 2 2 2 2 2 2 2 2 2 2 2 2 2 2 2 2	E.N.M.R. TEL. COOP.,INCTX SOUTHWESTERN BELL-TEXAS  UTAH  CENTRAL UTAH TEL. INC. EMERY COUNTY FARMERS UN BEEHIVE TELEPHONE CO., INC SOUTH CENTRAL UTAH TEL. A UINTAH BASIN TEL. ASSN. INC ALL WEST COMMUNICATIONS BEAR LAKE COMMUNICATION CITIZENS TELECOMMUNICATI NAVAJO COMMUNICATIONS C MOUNTAIN BELL-UTAH  VERMONT  LUDLOW TEL. CO. NORTHFIELD TEL. CO. PERKINSVILLE TEL. CO. TOPSHAM TEL. CO., INC. WAITSFIELD/FAYSTON TEL. CO NORTHLAND TELEPHONE COM NEW ENGLAND TEL-VT VERMONT TELEPHONE COMPA	ION TEL ASSN ., UT .SSN. INCUT SS ONS COMPANY OF UTAH O INC-UT  O. MPANY OF VERMONT  ANY, INC.	19,622,223 20,426 77,069 37,509 81,444 44,895 33,339 5,664 243,414 3,737 19,074,727 5,321,924 35,892 47,058 8,938 19,184 209,232 34,437 4,825,300 141,882 1,608,684 1,608,684	17,705 193,597,825 21,737,247 25,364 82,930 43,289 114,535 51,565 39,352 6,006 212,976 3,712 21,157,518 6,171,894 48,097 53,511 9,276 17,552 285,641 17,552 285,641 1,790,568	24,809,298 24,516 91,197 45,194 176,998 61,880 45,467 6,623 270,299 24,083,413 6,991,485 51,752 56,760 8,800 18,437 312,166 68,264 6,184,373 290,933 1,924,518	15,828 237,777,878 26,910,618 30,846 96,400 57,057 176,997 66,746 48,849 7,343 277,511 3,934 26,144,936 7,850,530 56,518 56,459 9,405 23,916 331,497 79,548 7,033,114 260,074
442170 442262 445216 TOTAL 502277 502278 502286 502287 502288 503032 504429 504449 505107 TOTAL 140058 140061 140062 140068 140069 143331 145115 147332	2 2 2 2 2 2 2 2 2 2 2 2 2 2 2 2 2 2 2	E.N.M.R. TEL. COOP.,INCTX SOUTHWESTERN BELL-TEXAS  UTAH  CENTRAL UTAH TEL. INC. EMERY COUNTY FARMERS UN BEEHIVE TELEPHONE CO., INC SOUTH CENTRAL UTAH TEL. A UINTAH BASIN TEL. ASSN. INC ALL WEST COMMUNICATIONS BEAR LAKE COMMUNICATION CITIZENS TELECOMMUNICATIONS C MOUNTAIN BELL-UTAH  VERMONT  LUDLOW TEL. CO. NORTHFIELD TEL. CO. PERKINSVILLE TEL. CO. TOPSHAM TEL. CO., INC. WAITSFIELD/FAYSTON TEL. CO NORTHLAND TELEPHONE COM NEW ENGLAND TELVT VERMONT TELEPHONE COMPA	ION TEL ASSN ., UT .SSN. INCUT SS ONS COMPANY OF UTAH O INC-UT  O. MPANY OF VERMONT  ANY, INC.	19,622,223 20,426 77,069 37,509 81,444 44,895 33,339 5,664 243,414 3,737 19,074,727 5,321,924 35,892 47,058 8,938 19,184 209,232 34,437 4,825,300 141,882 1,608,684	17,705 193,597,825 21,737,247 25,364 82,930 43,289 114,535 51,565 39,352 6,006 212,976 3,712 21,157,518 6,171,894 48,097 53,511 9,276 17,552 285,641 63,294 5,430,924 263,601 1,790,568	16,973 216,416,542 24,809,298 24,516 91,197 45,194 176,998 61,880 45,467 6,623 270,299 3,712 24,083,413 6,991,485 51,752 56,760 8,800 18,437 312,166 68,264 6,184,373 290,933	15,828 237,777,878 26,910,618 30,846 96,400 57,057 176,997 66,746 48,849 7,343 277,511 3,934 26,144,936 7,850,530 56,518 56,459 9,405 23,916 331,497 79,548 7,033,114 260,074
442170 442262 445216 TOTAL 502277 502278 502284 502286 502287 502288 503032 504429 504449 505107 TOTAL 140058 140062 140068 140069 143331 145115 147332 TOTAL 643300	2 2 2 2 2 2 2 2 2 2 2 2 2 2 2 2 2 2 2	E.N.M.R. TEL. COOP.,INCTX SOUTHWESTERN BELL-TEXAS  UTAH  CENTRAL UTAH TEL. INC. EMERY COUNTY FARMERS UN BEEHIVE TELEPHONE CO., INC SOUTH CENTRAL UTAH TEL. A UINTAH BASIN TEL. ASSN. INC ALL WEST COMMUNICATIONS BEAR LAKE COMMUNICATION CITIZENS TELECOMMUNICATI NAVAJO COMMUNICATIONS C MOUNTAIN BELL-UTAH  VERMONT  LUDLOW TEL. CO. NORTHFIELD TEL. CO. PERKINSVILLE TEL. CO. TOPSHAM TEL. CO., INC. WAITSFIELD/FAYSTON TEL. CO NORTHLAND TELEPHONE COM NEW ENGLAND TEL-VT VERMONT TELEPHONE COMPA	ION TEL ASSN ., UT .SSN. INCUT SS ONS COMPANY OF UTAH O INC-UT  O. MPANY OF VERMONT  ANY, INC.	19,622,223 20,426 77,069 37,509 81,444 44,895 33,339 5,664 243,414 3,737 19,074,727 5,321,924 35,892 47,058 8,938 19,184 209,232 34,437 4,825,300 141,882 1,608,684 1,608,684	17,705 193,597,825 21,737,247 25,364 82,930 43,289 114,535 51,565 39,352 6,006 212,976 3,712 21,157,518 6,171,894 48,097 53,511 9,276 17,552 285,641 17,552 285,641 1,790,568	24,809,298 24,516 91,197 45,194 176,998 61,880 45,467 6,623 270,299 24,083,413 6,991,485 51,752 56,760 8,800 18,437 312,166 68,264 6,184,373 290,933 1,924,518	15,828 237,777,878 26,910,618 30,846 96,400 57,057 176,997 66,746 48,849 7,343 277,511 3,934 26,144,936 7,850,530 56,518 56,459 9,405 23,916 331,497 79,548 7,033,114 260,074
442170 442262 445216  TOTAL 502277 502278 502288 503032 504429 505107  TOTAL 140058 140061 140062 140068 140069 143331 145115 147332  TOTAL 643300  TOTAL 190217 190233	2 2 2 2 2 2 2 2 2 2 2 2 2 2 2 2 2 2 2	E.N.M.R. TEL. COOP.,INCTX SOUTHWESTERN BELL-TEXAS  UTAH  CENTRAL UTAH TEL. INC. EMERY COUNTY FARMERS UN BEEHIVE TELEPHONE CO., INC SOUTH CENTRAL UTAH TEL. A UINTAH BASIN TEL. ASSN. INC ALL WEST COMMUNICATIONS BEAR LAKE COMMUNICATION CITIZENS TELECOMMUNICATION CITIZENS TELECOMMUNICATION CITIZENS TELECOMMUNICATIONS MOUNTAIN BELL-UTAH  VERMONT  LUDLOW TEL. CO. NORTHFIELD TEL. CO. TOPSHAM TEL. CO., INC. WAITSFIELD/FAYSTON TEL. CO NORTHLAND TELEPHONE COM NEW ENGLAND TELVT VERMONT TELEPHONE COMPA	ION TEL ASSN ., UT .SSN. INCUT 'SS ONS COMPANY OF UTAH O INC-UT  O. MPANY OF VERMONT  ANY, INC.  CORPORATION	19,622,223 20,426 77,069 37,509 81,444 44,895 33,339 5,664 243,414 3,737 19,074,727 5,321,924 35,892 47,058 8,938 19,184 209,232 34,437 4,825,300 141,882 1,608,684 1,608,684 78,333,544	17,705 193,597,825 21,737,247 25,364 82,930 43,289 114,535 51,565 39,352 6,006 212,976 3,712 21,157,518 6,171,894 48,097 53,511 9,276 17,552 285,641 63,294 5,430,924 263,601 1,790,568 88,163,881	16,973 216,416,542 24,809,298 24,516 91,197 45,194 176,998 61,880 45,467 6,623 270,299 3,712 24,083,413 6,991,485 51,752 56,760 8,800 18,437 312,166 68,264 6,184,373 290,933 1,924,518 1,924,518	15,828 237,777,878 26,910,618 30,846 96,400 57,057 176,997 66,746 48,849 7,343 277,511 3,934 26,144,936 7,850,530 56,518 56,459 9,405 23,916 331,497 79,548 7,033,114 260,074 2,005,821 2,005,821 109,028,079 110,407 13,952,338
442170 442262 445216  TOTAL 502277 502278 502284 502287 502288 503032 504429 504449 505107  TOTAL 140058 140061 140062 140068 140069 143331 145115 147332  TOTAL 643300  TOTAL 190217	2 2 2 2 2 2 2 2 2 2 2 2 2 2 2 2 2 2 2	E.N.M.R. TEL. COOP.,INCTX SOUTHWESTERN BELL-TEXAS  UTAH  CENTRAL UTAH TEL. INC. EMERY COUNTY FARMERS UN BEEHIVE TELEPHONE CO., INC SOUTH CENTRAL UTAH TEL. A UINTAH BASIN TEL. ASSN. INC ALL WEST COMMUNICATIONS BEAR LAKE COMMUNICATIONS CITIZENS TELECOMMUNICATIONS CITIZENS TELECOMMUNICATIONS MOUNTAIN BELL-UTAH  VERMONT  LUDLOW TEL. CO. NORTHFIELD TEL. CO. TOPSHAM TEL. CO., INC. WAITSFIELD/FAYSTON TEL. CO. NORTHLAND TELEPHONE COM NEW ENGLAND TELVT VERMONT TELEPHONE COMPA  VIRGIN ISLANDS  VIRGINIA  AMELIA TEL. CORP.	ION TEL ASSN ., UT .SSN. INCUT SS ONS COMPANY OF UTAH O INC-UT  O. MPANY OF VERMONT ANY, INC.  CORPORATION	19,622,223 20,426 77,069 37,509 81,444 44,895 33,339 5,664 243,414 3,737 19,074,727 5,321,924 35,892 47,058 8,938 19,184 209,232 34,437 4,825,300 141,882 1,608,684 1,608,684 78,333,544 83,542	17,705 193,597,825 21,737,247 25,364 82,930 43,289 114,535 51,565 39,352 6,006 212,976 3,712 21,157,518 6,171,894 48,097 53,511 9,276 17,552 285,641 63,294 263,601 1,790,568 1,790,568 1,790,568 88,163,881 100,698	16,973 216,416,542 24,809,298 24,516 91,197 45,194 176,998 61,880 45,467 6,623 270,299 3,712 24,083,413 6,991,485 51,752 56,760 8,800 18,437 312,166 68,264 6,184,373 290,933 1,924,518 1,924,518 98,401,371 107,853	15,828 237,777,878 26,910,618 30,846 96,400 57,057 176,997 66,746 48,849 7,343 277,511 3,934 26,144,936 7,850,530 56,518 56,459 9,405 23,916 331,497 79,548 7,033,114 260,074 2,005,821 2,005,821 109,028,079 110,407
442170 442262 445216  TOTAL 502277 502278 502288 503032 504429 505107  TOTAL 140058 140061 140062 140068 140069 143331 145115 147332  TOTAL 643300  TOTAL 190217 190233	2 2 2 2 2 2 2 2 2 2 2 2 2 2 2 2 2 2 2	E.N.M.R. TEL. COOP.,INCTX SOUTHWESTERN BELL-TEXAS  UTAH  CENTRAL UTAH TEL. INC. EMERY COUNTY FARMERS UN BEEHIVE TELEPHONE CO., INC SOUTH CENTRAL UTAH TEL. A UINTAH BASIN TEL. ASSN. INC ALL WEST COMMUNICATIONS BEAR LAKE COMMUNICATION CITIZENS TELECOMMUNICATIONS C MOUNTAIN BELL-UTAH  VERMONT  LUDLOW TEL. CO. NORTHFIELD TEL. CO. PERKINSVILLE TEL. CO. TOPSHAM TEL. CO., INC. WAITSFIELD/FAYSTON TEL. CO. NORTHLAND TELEPHONE COM NEW ENGLAND TELVT VERMONT TELEPHONE COMPAURION ISLANDS  VIRGIN ISLANDS  VIRGINIA  AMELIA TEL. CORP. CONTEL OF VA, INC. DBA GTE	ION TEL ASSN ., UT .SSN. INCUT SS ONS COMPANY OF UTAH O INC-UT  O. MPANY OF VERMONT ANY, INC.  CORPORATION	19,622,223 20,426 77,069 37,509 81,444 44,895 33,339 5,664 243,414 3,737 19,074,727 5,321,924 35,892 47,058 8,938 19,184 209,232 34,437 4,825,300 141,882 1,608,684 1,608,684 78,333,544 83,542 7,409,293	17,705 193,597,825 21,737,247 25,364 82,930 43,289 114,535 51,565 39,352 6,006 212,976 3,712 21,157,518 6,171,894 48,097 53,511 9,276 17,552 285,641 63,294 5,430,924 263,601 1,790,568 1,790,568 88,163,881 100,698 9,501,861	16,973 216,416,542 24,809,298 24,516 91,197 45,194 176,998 61,880 45,467 6,623 270,299 3,712 24,083,413 6,991,485 51,752 56,760 8,800 18,437 312,166 68,264 6,184,373 290,933 1,924,518 1,924,518 1924,518	15,828 237,777,878 26,910,618 30,846 96,400 57,057 176,997 66,746 48,849 7,343 277,511 3,934 26,144,936 7,850,530 56,518 56,459 9,405 23,916 331,497 79,548 7,033,114 260,074 2,005,821 2,005,821 109,028,079 110,407 13,952,338
442170 442262 445216  TOTAL 502277 502278 502284 502286 502287 502288 503032 504429 505107  TOTAL 140058 140061 140062 140068 140069 143331 145115 147332  TOTAL 643300  TOTAL 190217 190233 190249	2 2 2 2 2 2 2 2 2 2 2 2 2 2 2 2 2 2 2	E.N.M.R. TEL. COOP.,INCTX SOUTHWESTERN BELL-TEXAS  UTAH  CENTRAL UTAH TEL. INC. EMERY COUNTY FARMERS UN BEEHIVE TELEPHONE CO., INC SOUTH CENTRAL UTAH TEL. A UINTAH BASIN TEL. ASSN. INC ALL WEST COMMUNICATIONS BEAR LAKE COMMUNICATIONS BEAR LAKE COMMUNICATIONS CITIZENS TELECOMMUNICATIONS COMMUNICATIONS C MOUNTAIN BELL-UTAH  VERMONT  LUDLOW TEL. CO. NORTHFIELD TEL. CO. PERKINSVILLE TEL. CO. TOPSHAM TEL. CO., INC. WAITSFIELD/FAYSTON TEL. CO NORTHLAND TELEPHONE CON NEW ENGLAND TELVT VERMONT TELEPHONE COMPA  VIRGIN ISLANDS  VIRGINIA  AMELIA TEL. CORP. CONTEL OF VA, INC. DBA GTE ROANOKE & BOTETOURT TEL. CENTRAL TEL. CO. OF VA GTE SOUTH INC VIRGINIA	ION TEL ASSN ., UT .SSN. INCUT 'S ONS COMPANY OF UTAH O INC-UT  O. MPANY OF VERMONT ANY, INC.  CORPORATION  VA CO.	19,622,223 20,426 77,069 37,509 81,444 44,895 33,339 5,664 243,414 3,737 19,074,727 5,321,924 35,892 47,058 8,938 19,184 209,232 34,437 4,825,300 141,882 1,608,684 1,608,684 78,333,544 83,542 7,409,293 156,656	17,705 193,597,825 21,737,247 25,364 82,930 43,289 114,535 51,565 39,352 6,006 212,976 3,712 21,157,518 6,171,894 48,097 53,511 9,276 17,552 285,641 63,294 5,430,924 263,601 1,790,568 1,790,568 88,163,881 100,698 9,501,861 232,804	16,973 216,416,542 24,809,298 24,516 91,197 45,194 176,998 61,880 45,467 6,623 270,299 3,712 24,083,413 6,991,485 51,752 56,760 8,800 18,437 312,166 68,264 6,184,373 290,933 1,924,518 1,924,518 1,924,518 1,924,518 1,924,518 1,924,518	15,828 237,777,878 26,910,618 30,846 96,400 57,057 176,997 66,746 48,849 7,343 277,511 3,934 26,144,936 7,850,530 56,518 56,459 9,405 23,916 331,497 79,548 7,033,114 260,074 2,005,821 2,005,821 109,028,079 110,407 13,952,338 264,411
442170 442262 445216  TOTAL 502277 502278 502284 502286 502287 502288 503032 504429 504449 505107  TOTAL 140058 140061 140062 140068 140069 143331 145115 147332  TOTAL 643300  TOTAL 190217 190233 190249 190254	2 2 2 2 2 2 2 2 2 2 2 2 2 2 2 2 2 2 2	E.N.M.R. TEL. COOP.,INCTX SOUTHWESTERN BELL-TEXAS  UTAH  CENTRAL UTAH TEL. INC. EMERY COUNTY FARMERS UN BEEHIVE TELEPHONE CO., INC SOUTH CENTRAL UTAH TEL. A UINTAH BASIN TEL. ASSN. INC ALL WEST COMMUNICATIONS BEAR LAKE COMMUNICATION CITIZENS TELECOMMUNICATION CITIZENS TELECOMMUNICATIONS MOUNTAIN BELL-UTAH  VERMONT  LUDLOW TEL. CO. NORTHFIELD TEL. CO. PERKINSVILLE TEL. CO. TOPSHAM TEL. CO., INC. WAITSFIELD/FAYSTON TEL. CO. NORTHLAND TELEPHONE CON NEW ENGLAND TELVT VERMONT TELEPHONE COMPA  VIRGIN ISLANDS  VIRGIN ISLANDS  VIRGINIA  AMELIA TEL. CORP. CONTEL OF VA, INC. DBA GTE ROANOKE & BOTETOURT TEL. CENTRAL TEL. CO. OF VA	ION TEL ASSN ., UT .SSN. INCUT 'S ONS COMPANY OF UTAH O INC-UT  O. MPANY OF VERMONT ANY, INC.  CORPORATION  VA CO.	19,622,223 20,426 77,069 37,509 81,444 44,895 33,339 5,664 243,414 3,737 19,074,727 5,321,924 35,892 47,058 8,938 19,184 209,232 34,437 4,825,300 141,882 1,608,684 78,333,544 83,542 7,409,293 156,656 4,556,973	17,705 193,597,825 21,737,247 25,364 82,930 43,289 114,535 51,565 39,352 6,006 212,976 21,157,518 6,171,894 48,097 53,511 9,276 17,552 285,641 63,294 5,430,924 263,601 1,790,568 88,163,881 100,698 9,501,861 232,804 4,977,669	16,973 216,416,542 24,809,298 24,516 91,197 45,194 176,998 61,880 45,467 6,623 270,299 3,712 24,083,413 6,991,485 51,752 56,760 8,800 18,437 312,166 68,264 6,184,373 290,933 1,924,518 1,924,518 1,924,518 1,924,518 1,678,570 2,53,505 5,455,525	15,828 237,777,878 26,910,618 30,846 96,400 57,057 176,997 66,746 48,849 7,343 277,511 3,934 26,144,936 7,850,530 56,518 56,459 9,405 23,916 331,497 79,548 7,033,114 260,074 2,005,821 2,005,821 109,028,079 110,407 13,952,338 264,411 7,146,066
442170 442262 445216  TOTAL 502277 502278 502284 502287 502288 503032 504429 504449 505107  TOTAL 140058 140061 140062 140068 140069 143331 145115 147332  TOTAL 643300  TOTAL 190217 190233 190249 190254 190479	2 2 2 2 2 2 2 2 2 2 2 2 2 2 2 2 2 2 2	E.N.M.R. TEL. COOP.,INCTX SOUTHWESTERN BELL-TEXAS  UTAH  CENTRAL UTAH TEL. INC. EMERY COUNTY FARMERS UN BEEHIVE TELEPHONE CO., INC SOUTH CENTRAL UTAH TEL. A UINTAH BASIN TEL. ASSN. INC ALL WEST COMMUNICATIONS BEAR LAKE COMMUNICATIONS BEAR LAKE COMMUNICATIONS CITIZENS TELECOMMUNICATIONS COMMUNICATIONS C MOUNTAIN BELL-UTAH  VERMONT  LUDLOW TEL. CO. NORTHFIELD TEL. CO. PERKINSVILLE TEL. CO. TOPSHAM TEL. CO., INC. WAITSFIELD/FAYSTON TEL. CO NORTHLAND TELEPHONE CON NEW ENGLAND TELVT VERMONT TELEPHONE COMPA  VIRGIN ISLANDS  VIRGINIA  AMELIA TEL. CORP. CONTEL OF VA, INC. DBA GTE ROANOKE & BOTETOURT TEL. CENTRAL TEL. CO. OF VA GTE SOUTH INC VIRGINIA	ION TEL ASSN ., UT .SSN. INCUT 'S ONS COMPANY OF UTAH O INC-UT  O. MPANY OF VERMONT ANY, INC.  CORPORATION  VA CO.	19,622,223 20,426 77,069 37,509 81,444 44,895 33,339 5,664 243,414 3,737 19,074,727 5,321,924 35,892 47,058 8,938 19,184 209,232 34,437 4,825,300 141,882 1,608,684 1,608,684 78,333,544 83,542 7,409,293 156,656 4,556,973 659,137	17,705 193,597,825 21,737,247 25,364 82,930 43,289 114,535 51,565 39,352 6,006 212,976 3,712 21,157,518 6,171,894 48,097 53,511 9,276 17,552 285,641 63,294 5,430,924 263,601 1,790,568 1,790,568 88,163,881 100,698 9,501,861 232,804 4,977,669 798,566	16,973 216,416,542 24,809,298 24,516 91,197 45,194 176,998 61,880 45,467 6,623 270,299 3,712 24,083,413 6,991,485 51,752 56,760 8,800 18,437 312,166 68,264 6,184,373 290,933 1,924,518 1,924,518 1,924,518 1,924,518 1,924,518 1,924,518 1,924,518 1,924,518 1,924,518 1,924,518	15,828 237,777,878 26,910,618 30,846 96,400 57,057 176,997 66,746 48,849 7,343 277,511 3,934 26,144,936 7,850,530 56,518 56,459 9,405 23,916 331,497 79,548 7,033,114 260,074 2,005,821 109,028,079 110,407 13,952,338 264,411 7,146,066 1,003,241
442170 442262 445216  TOTAL 502277 502278 502288 503032 504429 504449 505107  TOTAL 140058 140061 140062 140069 143331 145115 147332  TOTAL 643300  TOTAL 190217 190233 190249 190254 190479 190567	2 2 2 2 2 2 2 2 2 2 2 2 2 2 2 2 2 2 2	E.N.M.R. TEL. COOP.,INCTX SOUTHWESTERN BELL-TEXAS  UTAH  CENTRAL UTAH TEL. INC. EMERY COUNTY FARMERS UN BEEHIVE TELEPHONE CO., INC SOUTH CENTRAL UTAH TEL. A UINTAH BASIN TEL. ASSN. INC ALL WEST COMMUNICATIONS BEAR LAKE COMMUNICATIONS CITIZENS TELECOMMUNICATIONS C MOUNTAIN BELL-UTAH  VERMONT  LUDLOW TEL. CO. NORTHFIELD TEL. CO. TOPSHAM TEL. CO., INC. WAITSFIELD/FAYSTON TEL. CO NORTHLAND TELEPHONE CON NEW ENGLAND TELVT VERMONT TELEPHONE COMPA  VIRGIN ISLANDS  VIRGIN ISLANDS  VIRGINIA  AMELIA TEL. CORP. CONTEL OF VA, INC. DBA GTE ROANOKE & BOTETOURT TEL. CENTRAL TEL. CO. OF VA GTE SOUTH INC VIRGINIA UNITED INTER-MOUNTAIN TEI	ION TEL ASSN ., UT .SSN. INCUT 'S ONS COMPANY OF UTAH O INC-UT  O. MPANY OF VERMONT ANY, INC.  CORPORATION  VA CO.	19,622,223 20,426 77,069 37,509 81,444 44,895 33,339 5,664 243,414 3,737 19,074,727  5,321,924 35,892 47,058 8,938 19,184 209,232 34,437 4,825,300 141,882 1,608,684 1,608,684 78,333,544 83,542 7,409,293 156,656 4,556,973 659,137 1,699,270	17,705 193,597,825 21,737,247 25,364 82,930 43,289 114,535 51,565 39,352 6,006 212,976 3,712 21,157,518 6,171,894 48,097 53,511 9,276 17,552 285,641 63,294 5,430,924 263,601 1,790,568 1,790,568 1,790,568 100,698 9,501,861 232,804 4,977,669 798,566 1,734,106	16,973 216,416,542 24,809,298 24,516 91,197 45,194 176,998 61,880 45,467 6,623 270,299 3,712 24,083,413 6,991,485 51,752 56,760 8,800 18,437 312,166 68,264 6,184,373 290,933 1,924,518 1,924,518 1924,518 197,853 11,678,570 253,505 5,455,525 900,295 1,909,944	15,828 237,777,878 26,910,618 30,846 96,400 57,057 176,997 66,746 48,849 7,343 277,511 3,934 26,144,936 7,850,530 56,518 56,459 9,405 23,916 331,497 79,548 7,033,114 260,074 2,005,821 2,005,821 109,028,079 110,407 13,952,338 264,411 7,146,066 1,003,241 2,405,719
442170 442262 445216  TOTAL 502277 502278 502284 502287 502288 503032 504429 504449 505107  TOTAL 140058 140061 140062 140068 140069 143331 145115 147332  TOTAL 643300  TOTAL 190217 190233 190249 190254 190479 190567 193029 195040	2 2 2 2 2 2 2 2 2 2 2 2 2 2 2 2 2 2 2	E.N.M.R. TEL. COOP.,INCTX SOUTHWESTERN BELL-TEXAS  UTAH  CENTRAL UTAH TEL. INC. EMERY COUNTY FARMERS UN BEEHIVE TELEPHONE CO., INC SOUTH CENTRAL UTAH TEL. A UINTAH BASIN TEL. ASSN. INC ALL WEST COMMUNICATIONS BEAR LAKE COMMUNICATIONS OF THE STATE OF	ION TEL ASSN ., UT .SSN. INCUT 'S ONS COMPANY OF UTAH O INC-UT  O. MPANY OF VERMONT ANY, INC.  CORPORATION  VA CO.	19,622,223 20,426 77,069 37,509 81,444 44,895 33,339 5,664 243,414 3,737 19,074,727 5,321,924 35,892 47,058 8,938 19,184 209,232 34,437 4,825,300 141,882 1,608,684 1,608,684 78,333,544 83,542 7,409,293 156,656 4,556,973 659,137 1,699,270 26,674 63,742,000	17,705 193,597,825 21,737,247 25,364 82,930 43,289 114,535 51,565 39,352 6,006 212,976 3,712 21,157,518 6,171,894 48,097 53,511 9,276 17,552 285,641 63,294 5,430,924 263,601 1,790,568 88,163,881 100,698 9,501,861 232,804 4,977,669 798,566 1,734,106 27,946 70,790,231	16,973 216,416,542  24,809,298 24,516 91,197 45,194 176,998 61,880 45,467 6,623 270,299 3,712 24,083,413  6,991,485 51,752 56,760 8,800 18,437 312,166 68,264 6,184,373 290,933  1,924,518 1,924,518 197,853 11,678,570 253,505 5,455,525 900,295 1,909,944 29,685 78,065,994	15,828 237,777,878 26,910,618 30,846 96,400 57,057 176,997 66,746 48,849 7,343 277,511 3,934 26,144,936 7,850,530 56,518 56,459 9,405 23,916 331,497 79,548 7,033,114 260,074 2,005,821 2,005,821 109,028,079 110,407 13,952,338 264,411 7,146,066 1,003,241 2,405,719 35,306 84,110,591
442170 442262 445216  TOTAL 502277 502278 502288 503032 504429 504449 505107  TOTAL 140058 140061 140062 143331 145115 147332  TOTAL 643300  TOTAL 190217 190233 190249 190254 190479 190567 193029 195040  TOTAL	2 2 2 2 2 2 2 2 2 2 2 2 2 2 2 2 2 2 2	E.N.M.R. TEL. COOP.,INCTX SOUTHWESTERN BELL-TEXAS  UTAH  CENTRAL UTAH TEL. INC. EMERY COUNTY FARMERS UN BEEHIVE TELEPHONE CO., INC SOUTH CENTRAL UTAH TEL. A UINTAH BASIN TEL. ASSN. INC ALL WEST COMMUNICATIONS BEAR LAKE COMMUNICATIONS CITIZENS TELECOMMUNICATIONS C MOUNTAIN BELL-UTAH  VERMONT  LUDLOW TEL. CO. NORTHFIELD TEL. CO. PERKINSVILLE TEL. CO. TOPSHAM TEL. CO., INC. WAITSFIELD/FAYSTON TEL. CO NORTHLAND TELEPHONE COM NEW ENGLAND TELVT VERMONT TELEPHONE COMPA  VIRGIN ISLANDS  VIRGIN ISLANDS  VIRGINIA  AMELIA TEL. CORP. CONTEL OF VA, INC. DBA GTE ROANOKE & BOTETOURT TEL. CENTRAL TEL. CO. OF VA GTE SOUTH INC VIRGINIA UNITED INTER-MOUNTAIN TEI NEW CASTLE TEL. CO.	ION TEL ASSN ., UT .SSN. INCUT 'S ONS COMPANY OF UTAH O INC-UT  O. MPANY OF VERMONT ANY, INC.  CORPORATION  VA CO.	19,622,223 20,426 77,069 37,509 81,444 44,895 33,339 5,664 243,414 3,737 19,074,727 5,321,924 35,892 47,058 8,938 19,184 209,232 34,437 4,825,300 141,882 1,608,684 1,608,684 78,333,544 83,542 7,409,293 156,656 4,556,973 659,137 1,699,270 26,674	17,705 193,597,825 21,737,247 25,364 82,930 43,289 114,535 51,565 39,352 6,006 212,976 3,712 21,157,518 6,171,894 48,097 53,511 9,276 17,552 285,641 63,294 5,430,924 263,601 1,790,568 1,790,568 88,163,881 100,698 9,501,861 232,804 4,977,669 798,566 1,734,106 27,946	16,973 216,416,542 24,809,298 24,516 91,197 45,194 176,998 61,880 45,467 6,623 270,299 3,712 24,083,413 6,991,485 51,752 56,760 8,800 18,437 312,166 68,264 6,184,373 290,933 1,924,518 1,924,518 1,924,518 1,924,518 98,401,371 107,853 11,678,570 253,505 5,455,525 900,295 1,909,944 29,685	15,828 237,777,878 26,910,618 30,846 96,400 57,057 176,997 66,746 48,849 7,343 277,511 3,934 26,144,936 7,850,530 56,518 56,459 9,405 23,916 331,497 79,548 7,033,114 260,074 2,005,821 2,005,821 109,028,079 110,407 13,952,338 264,411 7,146,066 1,003,241 2,405,719 35,306
442170 442262 445216  TOTAL 502277 502278 502284 502287 502288 503032 504429 504449 505107  TOTAL 140058 140061 140062 140068 140069 143331 145115 147332  TOTAL 643300  TOTAL 190217 190233 190249 190254 190479 190567 193029 195040	2 2 2 2 2 2 2 2 2 2 2 2 2 2 2 2 2 2 2	E.N.M.R. TEL. COOP.,INCTX SOUTHWESTERN BELL-TEXAS  UTAH  CENTRAL UTAH TEL. INC. EMERY COUNTY FARMERS UN BEEHIVE TELEPHONE CO., INC SOUTH CENTRAL UTAH TEL. A UINTAH BASIN TEL. ASSN. INC ALL WEST COMMUNICATIONS BEAR LAKE COMMUNICATIONS OF THE STATE OF	ION TEL ASSN ., UT .SSN. INCUT SS ONS COMPANY OF UTAH O INC-UT  O. MPANY OF VERMONT ANY, INC.  CORPORATION  VA CO. L. COVA	19,622,223 20,426 77,069 37,509 81,444 44,895 33,339 5,664 243,414 3,737 19,074,727 5,321,924 35,892 47,058 8,938 19,184 209,232 34,437 4,825,300 141,882 1,608,684 1,608,684 78,333,544 83,542 7,409,293 156,656 4,556,973 659,137 1,699,270 26,674 63,742,000	17,705 193,597,825 21,737,247 25,364 82,930 43,289 114,535 51,565 39,352 6,006 212,976 3,712 21,157,518 6,171,894 48,097 53,511 9,276 17,552 285,641 63,294 5,430,924 263,601 1,790,568 88,163,881 100,698 9,501,861 232,804 4,977,669 798,566 1,734,106 27,946 70,790,231	16,973 216,416,542  24,809,298 24,516 91,197 45,194 176,998 61,880 45,467 6,623 270,299 3,712 24,083,413  6,991,485 51,752 56,760 8,800 18,437 312,166 68,264 6,184,373 290,933  1,924,518 1,924,518 197,853 11,678,570 253,505 5,455,525 900,295 1,909,944 29,685 78,065,994	15,828 237,777,878 26,910,618 30,846 96,400 57,057 176,997 66,746 48,849 7,343 277,511 3,934 26,144,936 7,850,530 56,518 56,459 9,405 23,916 331,497 79,548 7,033,114 260,074 2,005,821 2,005,821 109,028,079 110,407 13,952,338 264,411 7,146,066 1,003,241 2,405,719 35,306 84,110,591
442170 442262 445216  TOTAL 502277 502278 502288 503032 504429 504449 505107  TOTAL 140058 140061 140062 143331 145115 147332  TOTAL 643300  TOTAL 190217 190233 190249 190254 190479 190567 193029 195040  TOTAL	2 2 2 2 2 2 2 2 2 2 2 2 2 2 2 2 2 2 2	E.N.M.R. TEL. COOP.,INCTX SOUTHWESTERN BELL-TEXAS  UTAH  CENTRAL UTAH TEL. INC. EMERY COUNTY FARMERS UN BEEHIVE TELEPHONE CO., INC SOUTH CENTRAL UTAH TEL. A UINTAH BASIN TEL. ASSN. INC ALL WEST COMMUNICATIONS BEAR LAKE COMMUNICATIONS CITIZENS TELECOMMUNICATIONS C MOUNTAIN BELL-UTAH  VERMONT  LUDLOW TEL. CO. NORTHFIELD TEL. CO. PERKINSVILLE TEL. CO. TOPSHAM TEL. CO., INC. WAITSFIELD/FAYSTON TEL. CO NORTHLAND TELEPHONE COM NEW ENGLAND TELVT VERMONT TELEPHONE COMPA  VIRGIN ISLANDS  VIRGIN ISLANDS  VIRGIN ISLANDS  VIRGINIA  AMELIA TEL. CORP. CONTEL OF VA, INC. DBA GTE ROANOKE & BOTETOURT TEL. CENTRAL TEL. CO. OF VA GTE SOUTH INC VIRGINIA UNITED INTER-MOUNTAIN TEI NEW CASTLE TEL. CO. C & P TEL. CO. OF VA	ION TEL ASSN ., UT .SSN. INCUT SSN. SONS COMPANY OF UTAH O INC-UT  O. MPANY OF VERMONT ANY, INC.  CORPORATION  VA CO. L. COVA	19,622,223 20,426 77,069 37,509 81,444 44,895 33,339 5,664 243,414 3,737 19,074,727 5,321,924 35,892 47,058 8,938 19,184 209,232 34,437 4,825,300 141,882 1,608,684 1,608,684 78,333,544 83,542 7,409,293 156,656 4,556,973 1,699,270 26,674 63,742,000 58,048,890	17,705 193,597,825 21,737,247 25,364 82,930 43,289 114,535 51,565 39,352 6,006 212,976 3,712 21,157,518 6,171,894 48,097 53,511 9,276 17,552 285,641 63,294 5,430,924 263,601 1,790,568	16,973 216,416,542  24,809,298 24,516 91,197 45,194 176,998 61,880 45,467 6,623 270,299 3,712 24,083,413  6,991,485 51,752 56,760 8,800 18,437 312,166 68,264 6,184,373 290,933  1,924,518	15,828 237,777,878 26,910,618 30,846 96,400 57,057 176,997 66,746 48,849 7,343 277,511 3,934 26,144,936 7,850,530 56,518 56,459 9,405 23,916 331,497 79,548 7,033,114 260,074 2,005,821 2,005,821 109,028,079 110,407 13,952,338 264,411 7,146,066 1,003,241 2,405,719 35,306 84,110,591

		BY STUDY AREA (IN THOUSA	NDS)			
SACODE	TYPE	NAME	1995	1996	1997	1998
522408	2	CENTURYTEL OF WASHINGTON, INC.	1,873,020	2,307,539	2,462,127	2,678,979
522410	$\frac{2}{2}$	CENTURYTEL OF COWICHE, INC.	26,887	30,198	31,434	32,602
522412	$\bar{2}$	ELLENSBURG TELEPHONE COMPANY	230,176	265,778	302,851	368,147
522416	1	GTE NORTHWEST INC WASHINGTON	9,431,991	10,604,452	12,995,166	14,794,922
522417	2	HAT ISLAND TELEPHONE COMPANY	0	0	0	185
522418	$\frac{2}{2}$	PEND OREILLE TELEPHONE COMPANY	ő	ő	16,944	34,706
522419	2	HOOD CANAL TELEPHONE COMPANY	9,035	9,216	12,038	12,174
522423	2	INLAND TELEPHONE COMPANY - WA	25,293	27,522	29,263	32,160
522426	2	KALAMA TELEPHONE COMPANY	36,330	40,277	44,319	42,933
	$\frac{2}{2}$	LEWIS DIVER TELEPHONE COMPANY INC	70.681		44,319	
522427		LEWIS RIVER TELEPHONE COMPANY INC.		79,055	90,913	139,806
522431	2	MASHELL TELECOM INC. PIONEER TELEPHONE COMPANY	10,063	11,283	12,492	12,287
522437	2		10,288	11,143	13,995	15,929
522442	2	ST. JOHN TELEPHONE CO.	7,141	7,798	7,663	8,975
522446	2	TENINO TEL. CO.	31,938	36,109	38,487	43,349
522447	2	TOLEDO TELEPHONE COMPANY INC.	28,019	27,717	31,115	33,635
522449	1	CONTEL NORTHWEST INC. DBA GTE SYSTEMS NW-WA	871,356	1,256,678	1,725,783	2,184,538
522451	2	WESTERN WAHKIAKUM COUNTY TEL COMPANY	3,564	3,937	4,222	3,992
522452	2	WHIDBEY TEL. CO.	39,571	40,571	40,858	44,361
522453	2	YCOM NETWORKS, INC.	146,905	170,233	183,304	196,777
525161	1	PACIFIC NORTHWEST BELL-WASHINGTON	44,157,774	48,459,135	56,321,115	63,420,216
TOTAL		WEST VIRGINIA	18,825,804	20,185,771	21,917,601	22,410,688
200259	2	HARDY TEL. CO.	30,913	41,407	46,093	50,278
200267	2	ARMSTRONG TEL. CO.	72,828	79,835	79,979	83,535
200271	2	CITIZENS MOUNTAIN STATE TEL. CO.	358,014	510,256	635,533	248,497
204338	2	CITIZENS UTILITIES CO. DBA CITIZENS OF W VA	514,882	487,350	828,510	418,504
204339	2	CITIZENS UTILITIES CO. DBA CITIZENS OF W VA	1,237,165	1,226,647	1,220,230	1,163,217
205050	1	C & P TEL. CO. OF W VA	16,606,000	17,840,276	19,107,257	20,446,657
	-		,,	,,	,,,	,
TOTAL		WISCONSIN	46,387,517	50,346,677	53,793,142	57,258,379
330841	2	CENCOM OF WISCONSIN INC DBA PTI COMMUNICATION	297,870	315,852	325,126	339,192
330844	2	BADGER TELECOM, INC.	0	0	0	103,782
330855	2	BRUCE TEL. CO., INC.	21,812	19,709	19,810	26,798
330857	2	CASCO TEL. CO.	17,564	19,009	20,240	20,663
	2	CENTRAL STATE TEL. CO.	115,048	140,643	149,940	159,595
330859	2					
330860	2	CHEQUAMEGON TEL. COOP., INC.	78,741	75,281	83,853	87,696
330870	2	CRANDON TEL. CO.	38,344	41,344	43,560	43,560
330877	2	CENTURY TEL. OF FAIRWATER-BRANDON-ALTO, INC.	16,238	19,803	26,735	26,651
330884	2	CENTURY TELEPHONE OF FORESTVILLE, INC.	27,232	27,206	27,681	28,051
330886	1	GTE NORTH INC WISCONSIN	5,012,641	5,493,823	5,489,482	5,593,665
330891	2	HEADWATERS TEL. CO.	40,589	47,098	48,142	48,142
330895	2	CENTURY TEL. OF WISCONSIN, INC.	948,945	983,381	1,051,305	1,090,346
330898	2	CENTURY TEL. OF LARSEN-READFIELD, INC.	30,317	32,558	34,628	35,887
330908	2	MARQUETTE-ADAMS TEL. COOP. INC.	27,367	27,150	45,430	46,115
330909	2	MIDWAY TEL. CO.	108,283	115,174	119,733	122,764
330910	2	MILLTOWN MUTUAL TEL. CO.	21,701	25,800	24,009	32,924
330912	2	FRONTIER COMM. OF MONDOVI, INC.	39,280	41,385	47,449	40,191
		WISCONSIN (CONT.)				
330913	2	CENTURY TEL. OF MONROE COUNTY, INC.	129,686	149,281	156,462	164,712
330916	2	MOUNT HOREB TEL. CO.	60,241	61,788	64,799	73,438
330917	2	MOUNT VERNON TEL. CO.	118,987	188,516	143,797	155,142
330920	2	NIAGARA TEL. CO.	47,801	51,008	50,458	50,475
330922	2	CENTURYTEL OF THE MIDWEST-WI/NORTHWEST	1,163,359	1,095,025	1,139,999	1,205,290
330924	2	CENTURYTEL OF THE MIDWEST-KENDALL, INC.	0	0	0	0
330931	$\frac{2}{2}$	CENTURY TEL. OF SOUTHERN WISCONSIN, INC.	82,004	84,444	117,122	120,350
330934	$\frac{2}{2}$	CENTURYTEL OF THE MIDWEST-WI/PLATTEVILLE	136,932	141,705	146,477	152,245
330936	$\frac{2}{2}$	INDIANHEAD TEL. CO.	19,090	21,081	22,720	27.734
330937	$\frac{2}{2}$	PRICE COUNTY TEL. CO.	51.400	55,767	55,767	63,424
330940	$\frac{2}{2}$	RHINELANDER TEL. CO.	156,657	173,759	181,103	181,103
330941	2	RIB LAKE TEL. CO.	12,823	14.076	15,050	15,050
330950	2	CENTURY TEL. OF NORTHWEST WISCONSIN, INC.	175,571	206,967	216,588	227,904
330952	2	SOUTHEAST TEL. CO. OF WIS., INC.	120,848	134,485	143,098	153,027
330956	$\frac{2}{2}$	CENTURY TEL. OF NORTHERN WISCONSIN, INC.	139,082	149,526	152,032	160,902
330958	$\frac{2}{2}$	TENNEY TEL. CO.	12,168	13,353	12,895	15,649
330959	$\frac{2}{2}$	CENTURYTEL OF MIDWEST-WI/THORP	27,204	28,813	30,388	31,566
330963	$\frac{2}{2}$	UTELCO, INC	201,610	223,765	235,678	264,848
330964	$\frac{2}{2}$	FRONTIER COMM. OF WISCONSIN, INC.	292,985		309,249	335,193
330964	$\frac{2}{2}$			295,361		
		WITTENBERG TEL. CO.	29,864 382,342	31,940 396,466	39,201 408,064	43,367
330974	2				408.064	423,038
	2	WOOD COUNTY TEL. CO.				15 517 000
335220	2 1	WISCONSIN BELL	36,184,891	39,404,336	42,595,072	45,547,900
		WISCONSIN BELL	36,184,891	39,404,336	42,595,072	
TOTAL	1	WISCONSIN BELL WYOMING	36,184,891 4,432,916	39,404,336 4,689,569	42,595,072 5,300,075	5,864,099
TOTAL 511595	2	WISCONSIN BELL  WYOMING UNITED TELEPHONE CO. OF THE WEST-WY	36,184,891 4,432,916 92,671	39,404,336 4,689,569 96,980	42,595,072 5,300,075 102,195	5,864,099 105,551
TOTAL 511595 512251	2 2	WISCONSIN BELL  WYOMING UNITED TELEPHONE CO. OF THE WEST-WY RANGE TEL. COOPERATIVE INCWY	36,184,891 4,432,916 92,671 225,351	39,404,336 4,689,569 96,980 242,690	42,595,072 5,300,075 102,195 266,603	5,864,099 105,551 286,321
TOTAL 511595 512251 512289	1 2 2 2 2	WISCONSIN BELL  WYOMING UNITED TELEPHONE CO. OF THE WEST-WY RANGE TEL. COOPERATIVE INCWY CHUGWATER TELEPHONE COMPANY	36,184,891 4,432,916 92,671 225,351 2,902	39,404,336 4,689,569 96,980 242,690 3,011	5,300,075 102,195 266,603 3,219	5,864,099 105,551 286,321 3,341
TOTAL 511595 512251 512289 512290	1 2 2 2 2 2	WYOMING UNITED TELEPHONE CO. OF THE WEST-WY RANGE TEL. COOPERATIVE INCWY CHUGWATER TELEPHONE COMPANY ALL WEST COMMUNICATIONS-WY	36,184,891 4,432,916 92,671 225,351 2,902 4,345	39,404,336 4,689,569 96,980 242,690 3,011 5,184	42,595,072 5,300,075 102,195 266,603 3,219 5,136	5,864,099 105,551 286,321 3,341 5,136
TOTAL 511595 512251 512289 512290 512291	1 2 2 2 2 2 2	WYOMING UNITED TELEPHONE CO. OF THE WEST-WY RANGE TEL. COOPERATIVE INCWY CHUGWATER TELEPHONE COMPANY ALL WEST COMMUNICATIONS-WY DUBOIS TELEPHONE EXCHANGE INC.	36,184,891 4,432,916 92,671 225,351 2,902 4,345 24,099	39,404,336 4,689,569 96,980 242,690 3,011 5,184 24,416	42,595,072 5,300,075 102,195 266,603 3,219 5,136 25,277	5,864,099 105,551 286,321 3,341 5,136 29,254
TOTAL 511595 512251 512289 512290 512291 512295	2 2 2 2 2 2 2 2	WISCONSIN BELL  WYOMING UNITED TELEPHONE CO. OF THE WEST-WY RANGE TEL. COOPERATIVE INCWY CHUGWATER TELEPHONE COMPANY ALL WEST COMMUNICATIONS-WY DUBOIS TELEPHONE EXCHANGE INC. SILVER STAR TEL. CO WY	36,184,891 4,432,916 92,671 225,351 2,902 4,345 24,099 21,521	39,404,336 4,689,569 96,980 242,690 3,011 5,184 24,416 28,097	42,595,072 5,300,075 102,195 266,603 3,219 5,136 25,277 34,370	5,864,099 105,551 286,321 3,341 5,136 29,254 39,058
TOTAL 511595 512251 512289 512290 512291 512295 512296	2 2 2 2 2 2 2 2 2 2	WISCONSIN BELL  WYOMING UNITED TELEPHONE CO. OF THE WEST-WY RANGE TEL. COOPERATIVE INCWY CHUGWATER TELEPHONE COMPANY ALL WEST COMMUNICATIONS-WY DUBOIS TELEPHONE EXCHANGE INC. SILVER STAR TEL. CO WY TRI-COUNTY TEL. ASSN. INCWY	36,184,891 4,432,916 92,671 225,351 2,902 4,345 24,099 21,521 74,465	39,404,336 4,689,569 96,980 242,690 3,011 5,184 24,416 28,097 80,493	5,300,075 102,195 266,603 3,219 5,136 25,277 34,370 96,437	5,864,099 105,551 286,321 3,341 5,136 29,254 39,058 99,353
TOTAL 511595 512251 512289 512290 512291 512295 512296 512297	2 2 2 2 2 2 2 2 2 2 2 2	WISCONSIN BELL  WYOMING  UNITED TELEPHONE CO. OF THE WEST-WY RANGE TEL. COOPERATIVE INCWY CHUGWATER TELEPHONE COMPANY ALL WEST COMMUNICATIONS-WY DUBOIS TELEPHONE EXCHANGE INC. SILVER STAR TEL. CO WY TRI-COUNTY TEL. ASSN. INCWY UNION TELEPHONE CO.	36,184,891 4,432,916 92,671 225,351 2,902 4,345 24,099 21,521 74,465 91,278	39,404,336 4,689,569 96,980 242,690 3,011 5,184 24,416 28,097 80,493 92,063	42,595,072 5,300,075 102,195 266,603 3,219 5,136 25,277 34,370 96,437 98,495	5,864,099 105,551 286,321 3,341 5,136 29,254 39,058 99,353 109,450
TOTAL 511595 512251 512289 512290 512291 512295 512295 512297 512299	1 2 2 2 2 2 2 2 2 2 2 2 2 2 2 2 2 2 2 2	WYOMING  UNITED TELEPHONE CO. OF THE WEST-WY RANGE TEL. COOPERATIVE INCWY CHUGWATER TELEPHONE COMPANY ALL WEST COMMUNICATIONS-WY DUBOIS TELEPHONE EXCHANGE INC. SILVER STAR TEL. CO WY TRI-COUNTY TEL. ASSN. INCWY UNION TELEPHONE CO. CENTURYTEL OF WYOMING, INC.	36,184,891 4,432,916 92,671 225,351 2,902 4,345 24,099 21,521 74,465 91,278 48,318	39,404,336 4,689,569 96,980 242,690 3,011 5,184 24,416 28,097 80,493 92,063 51,222	42,595,072 5,300,075 102,195 266,603 3,219 5,136 25,277 34,370 96,437 98,495 53,805	5,864,099 105,551 286,321 3,341 5,136 29,254 39,058 99,353 109,450 56,806
TOTAL 511595 512251 512289 512290 512291 512295 512296 512297	2 2 2 2 2 2 2 2 2 2 2 2	WISCONSIN BELL  WYOMING  UNITED TELEPHONE CO. OF THE WEST-WY RANGE TEL. COOPERATIVE INCWY CHUGWATER TELEPHONE COMPANY ALL WEST COMMUNICATIONS-WY DUBOIS TELEPHONE EXCHANGE INC. SILVER STAR TEL. CO WY TRI-COUNTY TEL. ASSN. INCWY UNION TELEPHONE CO.	36,184,891 4,432,916 92,671 225,351 2,902 4,345 24,099 21,521 74,465 91,278	39,404,336 4,689,569 96,980 242,690 3,011 5,184 24,416 28,097 80,493 92,063	42,595,072 5,300,075 102,195 266,603 3,219 5,136 25,277 34,370 96,437 98,495	5,864,099 105,551 286,321 3,341 5,136 29,254 39,058 99,353 109,450

SACODE TYPE NAME 1995 1996 1997 1998

 TOTAL TIER 1 COST COMPANIES
 2,829,516,715
 3,055,845,787
 3,396,804,526
 3,713,430,441

 TOTAL TIER 2 COST COMPANIES
 144,619,049
 157,639,290
 176,656,546
 189,398,330

 TOTAL COST COMPANIES
 2,974,135,763
 3,213,485,077
 3,573,461,072
 3,902,828,771

 TOTAL AVERAGE SCHEDULE COMPANIES
 50,488,523
 51,736,056
 56,246,441
 59,373,701

 TOTAL INDUSTRY
 3,024,624,286
 3,265,221,133
 3,629,707,513
 3,962,202,472

SACODE	TYPE	NAME	1995	1996	1997	1998
AVERAGE		ALABAMA	0.1157	0.1140	0.1100	0.1030
250281	2	CONTEL OF THE SOUTH, INC AL	0.1248	0.1314	0.1382	0.1303
250282	2	BLOUNTSVILLE TEL. CO., INC.	0.0930	0.0832	0.0672	0.1641
250284	2	BUTLER TEL. CO., INC.	0.1329	0.1392	0.1443	0.1533
250290	2	FARMERS TEL COOP INC - ALABAMA	0.0000	0.0000	0.0000	0.0987
250293	1	GTE SOUTH INC ALABAMA	0.1526	0.1536	0.1485	0.1394
250296	2	GOSHEN TEL. CO.	0.1249	0.1176	0.1274	0.1403
250297	2	GROVE HILL TEL. CORP.	0.1119	0.1259	0.1104	0.1196
250298	2	GULF TEL. COAL	0.2667	0.2695	0.2818	0.2944
250299	2	HAYNEVILLE TEL. CO., INC.	0.0000	0.1150	0.1250	0.1326
250300	2	HOPPER TEL. CO., INC.	0.1330	0.1348	0.1525	0.1057
250302	2	ALLTEL ALABAMA	0.1312	0.1312	0.1284	0.1191
250304	2	MILLRY TEL. CO., INC.	0.1378	0.1465	0.1408	0.1491
250305	2	MON-CRE TEL. COOP. INC.	0.1878	0.1729	0.1076	0.1192
250306	2	FRONTIER COMM. OF AL, INC.	0.1576	0.1638	0.1648	0.1597
250314	2	PEOPLES TEL. CO.	0.1361	0.1352	0.1439	0.1545
250315	2	PINE BELT TEL. CO.	0.1051	0.1201	0.1417	0.1553
250316	2	RAGLAND TEL. CO.	0.0912	0.0596	0.0740	0.0724
250318	2	FRONTIER COMM. OF THE SOUTH, INC.	0.2069	0.2225	0.2254	0.2203
255181	1	SOUTH CENTRAL BELL-AL	0.1103	0.1080	0.1036	0.0965
AVERAGE		ALASKA	0.1881	0.1906	0.2186	0.2226
613000	2	ALASKA COMMUNICATIONS SYSTEMS, INC. D/B/A ATU	0.1687	0.1746	0.2461	0.2505
613001	2	ARCTIC SLOPE TEL. ASSOCIATION COOP.INC.	0.3694	0.4019	0.3965	0.4094
613001	2	BETTLES TELEPHONE CO. INC.	0.0000	0.3939	0.3963	0.4094
613002	2	BRISTOL BAY TELEPHONE COOP. INC.	0.2871	0.3939	0.3130	0.3130
613004	2	BUSH-TELL INC.	0.1305	0.1563	0.1788	0.2260
613004	2	COPPER VALLEY TEL. COOP. INC.	0.2548	0.1505	0.2834	0.2826
613007	2	CORDOVA TELEPHONE COOPERATIVE, INC.	0.2935	0.3116	0.3304	0.3267
613008	2	FAIRBANKS MUNICIPAL UTILITIES SYSTEM	0.1608	0.1398	0.1218	0.1201
613009	2	GTE ALASKA INCORPORATED	0.2027	0.2027	0.1535	0.1535
613010	2	GLACIER STATE TELEPHONE COMPANY	0.1999	0.1915	0.1984	0.2072
613011	2	INTERIOR TELEPHONE COMPANY INC.	0.4090	0.4425	0.4565	0.4692
613012	2	JUNEAU & DOUGLAS TELEPHONE COMPANY	0.2130	0.2134	0.2178	0.2264
613013	2	KETCHIKAN PUBLIC UTILITIES	0.2866	0.2909	0.3279	0.3439
613015	2	MATANUSKA TELEPHONE ASSOC., INC.	0.1747	0.1874	0.1701	0.1557
613016	2	MUKLUK TEL. COMPANY, INC.	0.1609	0.1832	0.2224	0.3374
613018	2	NUSHAGAK TELEPHONE COOPERATIVE, INC.	0.1947	0.2105	0.2130	0.2148
613019	2	OTZ TELEPHONE COOPERATIVE, INC.	0.1982	0.2341	0.2453	0.2844
613020	2	SITKA TELEPHONE COMPANY	0.2557	0.2600	0.2705	0.2789
613022	2	TELEPHONE UTILITIES OF ALASKA	0.3407	0.3521	0.3165	0.3295
613023	2	UNITED UTILITIES INC.	0.0862	0.0860	0.1008	0.1056
613025	2	YUKON TELEPHONE COMPANY, INC.	0.2566	0.2677	0.3335	0.3643
613028	2	SUMMIT TEL & TEL CO OF ALASKA	0.4770	0.4490	0.3266	0.3261
		A PATROLLIA	0.0010	0.0001	0.4004	0.1001
AVERAGE		ARIZONA	0.2010	0.2001	0.1881	0.1896
452169	2	SAN CARLOS APACHE TELECOMM. UTILITY, INC.	0.0000	0.0000	0.1589	0.1971
452171	2	ARIZONA TEL. CO.	0.3504	0.3725	0.3329	0.3453
452172	2	CITIZENS UTILITIES RURAL COMPANY INC.	0.3873	0.3766	0.2651	0.5149
452173	2	PAPAGO TRIBAL UTILITY AUTHORITY	0.1356	0.1378	0.1391	0.1391
452174	2	SOUTHWESTERN TEL. CO.	0.5231	0.5000	0.5264	0.5153
452175	2	CENTURY TELEPHONE OF SOUTHWEST, INCAZ	0.2676	0.2879	0.2537	0.2576
452176 452179	2 2	VALLEY TELEPHONE COOPERATIVE INC-AZ GILA RIVER TELECOMMUNICATIONS, INC.	0.3582	0.3683 0.1481	0.2523 0.1763	0.2475
452179 452191	2	ACCIPITER COMMUNICATIONS, INC.	0.1541 0.0000	0.1481	0.1763	0.1980 0.3151
452200	$\frac{2}{2}$	FORT MOJAVE TELECOMMUNICATIONS, INC.	0.4391	0.4881	0.4627	0.4039
452226	2	MIDVALE TELEPHONE EXCHANGE, INCARIZONA	0.2465	0.2628	0.2741	0.2166
452302	1	CONTEL OF CALIFORNIA - ARIZONA	0.3239	0.3204	0.2981	0.2616
453334	2	TABLE TOP TELEPHONE COMPANY, INC.	0.3260	0.3577	0.3676	0.3250
454426	2	CITIZENS UTILITIES CO. DBA CITIZENS-ARIZONA	0.2037	0.2966	0.4439	0.3356
454449	1	NAVAJO COMMUNICATIONS CO INC-AZ	0.3460	0.3502	0.3331	0.4422
455101	1	MOUNTAIN BELL-ARIZONA	0.1960	0.1948	0.1829	0.1803
AVERAGE		ARKANSAS	0.1578	0.1584	0.1549	0.1494
401691	2	ALLTEL ARKANSAS, INC.	0.1701	0.1684	0.1534	0.1476
401692	2	ARKANSAS TELEPHONE COMPANY	0.2055	0.2038	0.1912	0.2065
401697	2	CENTRAL ARKANSAS TEL. COOP INC.	0.1247	0.1569	0.1457	0.1624
401698	2	CLEVELAND CTY TEL. CO.	0.0710	0.0867	0.0831	0.0835
401699	2	DECATUR TELEPHONE CO INC- ARKANSAS	0.2351	0.2120	0.1908	0.1661
401702	2	SOUTH ARKANSAS TEL. CO.,INC.	0.1375	0.1483	0.1785	0.2073
401705	2	CENTURY TELEPHONE OF ARKANSAS, INC.	0.2223	0.2208	0.2124	0.2083
401709	2	MADISON COUNTY TEL. CO. INC.	0.1823	0.1410	0.1560	0.1173
401711	2	CENTURY TELEPHONE OF MOUNTAIN HOME, INC.	0.2692	0.2494	0.2324	0.2325
		ARKANSAS (CONT.)				
401713	2	NORTHERN ARKANSAS TEL. CO.,INC.	0.2731	0.2566	0.2450	0.2322
401720	2	CENTURY TELEPHONE OF REDFIELD, INC.	0.1584	0.1754	0.1313	0.1243
401724	2	SOUTHWEST ARKANSAS TEL. COOP. INC.	0.1452	0.1532	0.1339	0.1440

		BY STUDY AREA				
SACODE	TYPE	NAME	1995	1996	1997	1998
DITEODE			1,,,0	1,,,0		1,,,0
401726	2	TRI-COUNTY TEL. CO. INCAR	0.1513	0.1456	0.1471	0.1430
401727	2	CENTURY TELEPHONE OF SOUTH ARKANSAS, INC.	0.2099	0.2216	0.2100	0.2202
401729	2	WALNUT HILL TELEPHONE COMPANY	0.1911	0.2068	0.2002	0.1784
401730	2	CONTEL OF AR. INC. DBA GTE ARKANSAS	0.1753	0.1608	0.1598	0.1616
401733	2	YELCOT TEL. CO.,INC.	0.2037	0.2037	0.2037	0.1207
401734	2	YELL COUNTY TELEPHONE COMPANY	0.1621	0.2099	0.2121	0.1970
401790	2	CONTEL KS DBA GTE SYSTEMS OF ARKANSAS	0.1486	0.1401	0.1602	0.1773
402080	1	GTE SOUTHWEST INC ARKANSAS	0.1443	0.1455	0.1445	0.1412
403031	2	SCOTT COUNTY TELEPHONE COMPANY	0.3105	0.3304	0.3220	0.3952
405211	1	SOUTHWESTERN BELL-ARKANSAS	0.1531	0.1551	0.1522	0.1459
403211	1	SOCITIVESTERIA BEEE MIRATIANS	0.1551	0.1331	0.1322	0.1437
AVERAGE		CALIFORNIA	0.1133	0.1128	0.1197	0.1094
542301	2	CALAVERAS TELEPHONE COMPANY	0.1125	0.1128	0.1038	0.1029
542302	1	CONTEL OF CALIFORNIA - CALIFORNIA	0.1123	0.1020	0.1350	0.1029
542308	2	CITIZENS UTILITIES CO. OF CALIF.	0.1348	0.1332	0.1330	0.1638
542311	2	CAL-ORE TELEPHONE CO.	0.2852	0.2700	0.2494	0.1038
542313	2	DUCOR TELEPHONE COMPANY	0.1287	0.1403	0.1064	0.2730
542315	2	EVANS TELEPHONE COMPANY	0.1142	0.1188	0.1185	0.1314
542318	2	FORESTHILL TELEPHONE COMPANY	0.1534	0.1589	0.1183	0.1514
542319	1	GENERAL TEL CO OF CALIFORNIA	0.1043	0.1045	0.1034	0.1380
542321	2	HAPPY VALLEY TELEPHONE COMPANY	0.1159	0.1153	0.1354	0.1199
542322	2	HORNITOS TELEPHONE COMPANY	0.1139	0.1133	0.1924	0.1669
542323	2	WINTERHAVEN TELEPHONE COMPANY	0.6084	0.5807	0.5699	0.4596
542324	2	KERMAN TELEPHONE COMPANY	0.0672	0.0715	0.0818	0.4390
542324	2	THE PONDEROSA TELEPHONE COMPANY	0.1282	0.0713	0.1311	0.1334
542334	2	ROSEVILLE TELEPHONE COMPANY	0.1282	0.1283	0.1368	0.1334
542338	2		0.1170	0.1179	0.1278	0.1148
542338 542339	2	SIERRA TELEPHONE COMPANY, INC. THE SISKIYOU TELEPHONE CO.	0.1229	0.1248	0.1278	0.1148
542343	2	THE VOLCANO TELEPHONE COMPANY				0.1039
542343 542344	1	WEST COAST TEL. CO. OF CALIFORNIA	0.1446 0.2165	0.1428 0.2052	0.1286 0.2016	0.1298
	2	PINNACLES TELEPHONE COMPANY				
542346			0.1873	0.2292	0.2056	0.1979
543402	2	CITIZENS TELECOMMUNICATIONS OF GOLDEN STATE	0.1488	0.1360	0.1699	0.1793
544342	2	CITIZENS TELECOMMUNICATIONS CO. OF TUOLUMNE	0.0926	0.0873	0.1493	0.1291
545170	1	PACIFIC BELL	0.1144	0.1135	0.1219	0.1101
A LIED A GE		GOL OB LD O	0.2000	0.1000	0.101.4	0.1022
AVERAGE		COLORADO	0.2000	0.1989	0.1914	0.1823
461835	2	SUNFLOWER TELEPHONE CO.,INC CO	0.2231	0.2314	0.2723	0.2990
462181	2	BIJOU TEL COOPERATIVE ASSOC. INC	0.2237	0.2220	0.2252	0.2252
462182	2	BLANCA TELEPHONE CO.	0.2815	0.2771	0.2743	0.2502
462184	2	DELTA COUNTY TELE-COMM INC.	0.2163	0.2149	0.2098	0.2042
462185	2	CENTURYTEL OF EAGLE, INC.	0.2465	0.2414	0.2224	0.2217
462186	2	EASTERN SLOPE RURAL TEL ASSN INC	0.2202	0.2365	0.2395	0.2374
462187	2	EL PASO COUNTY MUTUAL TEL CO	0.1744	0.1758	0.1690	0.1638
462188	2	FARMERS TEL CO, INC COLORADO	0.2618	0.2630	0.2596	0.2837
462190	2	HAXTUN TELEPHONE COMPANY	0.2992	0.2893	0.3173	0.1678
462192	2	BIG SANDY TELECOM INC.	0.1549	0.1589	0.1450	0.1429
462193	2	NUCLA-NATURITA TEL. CO.	0.2038	0.2261	0.2143	0.1958
462194	2	NUNN TEL. COMPANY	0.2612	0.2398	0.2465	0.2382
462195	2	SOUTH PARK TELEPHONE COMPANY	0.0000	0.0000	0.0000	0.2712
462196	2	PEETZ COOP. TEL. CO.	0.2816	0.2723	0.2587	0.2734
462199	2	PLAINS COOPERATIVE TEL. ASSOC. INC.	0.1623	0.1531	0.1585	0.1304
462201	2	RICO TEL. CO.	0.5210	0.5020	0.4884	0.3766
462202	2	ROGGEN TELEPHONE COOPERATIVE CO.	0.2775	0.2718	0.2825	0.1988
462203	2	THE RYE TELEPHONE CO. INC.	0.2229	0.2161	0.2395	0.2293
462204	2	COLUMBINE ACQ CORP DBA COLUMBINE TELECOM CO	0.3194	0.2741	0.2777	0.2465
462207	2	STRASBURG TEL. CO.	0.2066	0.2342	0.2297	0.2287
462208	2	CENTURY TELEPHONE OF COLORADO, INC.	0.3935	0.3323	0.3530	0.3470
462209	2	WIGGINS TEL. ASSOC.	0.1815	0.1791	0.1557	0.1356
465102	1	MOUNTAIN BELL-COLORADO	0.1987	0.1976	0.1903	0.1811
ATTENTO		CONDICCTICUTE	0.2011	0.2007	0.1051	0.1022
AVERAGE		CONNECTICUT	0.2011	0.2005	0.1951	0.1938
135200	1	SOUTHERN NEW ENGLAND TEL.	0.2011	0.2005	0.1951	0.1938
AVERAGE		DELAWARE	0.2188	0.2296	0.2171	0.2189
565010	1	DIAMOND STATE TEL. CO.	0.2188	0.2296	0.2171	0.2189
AVERAGE		DISTRICT OF COLUMBIA	0.2027	0.2038	0.1918	0.1979
575020	1	C & P TELEPHONE COMPANY OF WA D.C.	0.2027	0.2038	0.1918	0.1979
AVERAGE		FLORIDA	0.1751	0.1731	0.1508	0.1340
210291	2	FLORALA TELEPHONE COMPANY- FLORIDA	0.1536	0.1619	0.1513	0.1301
210318	2	FRONTIER COMM. OF THE SOUTH-FL	0.0972	0.1034	0.1030	0.1026
210328	1	GTE FLORIDA INCORPORATED	0.1652	0.1608	0.1553	0.1481
210329	2	GTC, INC.(GULF)	0.1161	0.1104	0.1083	0.1146
210330	2	VISTA-UNITED TELECOMM. SYSTEMS	0.2851	0.2703	0.2503	0.2392
210331	2	INDIANTOWN TEL. SYSTEM	0.2162	0.2414	0.2430	0.2522
210335	2	NORTHEAST FLORIDA TEL. CO., INC.	0.0976	0.0991	0.0949	0.1186
		·				

		BY STUDY AREA				
CACODE	TVDE		1995	1996	1997	1998
SACODE	LIPE	NAME	1993	1990	1997	1998
210336	2	ALLTEL FLORIDA INC.	0.1399	0.1445	0.1426	0.1401
210338	2	OUINCY TEL. COFL DIV.	0.0785	0.0767	0.0893	0.3184
210339	2		0.1593		0.1485	0.1405
		GTC, INC.(ST. JOSEPH)		0.1597		
210341	1	SPRINT-FLORIDA, INCORPORATED	0.1826	0.1882	0.1882	0.1428
215191	1	SOUTHERN BELL-FL	0.1564	0.1542	0.1423	0.1277
AVERAGE		GEORGIA	0.1427	0.1372	0.1303	0.1192
220338	2	QUINCY TEL. COGA DIV.	0.1576	0.1664	0.1676	0.1813
220344	2	ALMA TEL. CO., INC.	0.0931	0.1017	0.1004	0.0993
220347	2	BRANTLEY TEL. CO., INC.	0.1199	0.1197	0.1212	0.1149
220348	2	BULLOCH CNTY. RURAL TEL. COOP., INC.	0.1274	0.1140	0.1269	0.1256
220351	2	CAMDEN TEL & TEL CO INC - GEORGIA	0.2963	0.2959	0.2951	0.2875
220354	2	CHICKAMAUGA TEL. CORP.	0.0674	0.0701	0.0603	0.0586
220355	2					0.1143
		CITIZENS TEL. CO., INCGA	0.1042	0.1116	0.1216	
220356	2	COASTAL UTILITIES INC	0.2992	0.2988	0.2937	0.2861
220357	2	ALLTEL GEORGIA INC.	0.1186	0.1145	0.1084	0.1145
220358	2	DARIEN TEL. CO., INC.	0.1604	0.1539	0.1402	0.1592
220360	2	ELLIJAY TEL. CO.	0.1057	0.1136	0.1215	0.1259
220362	2	FAIRMOUNT TELEPHONE CO. INC.	0.1814	0.2033	0.0810	0.0944
220368	2	HART TEL. CO.	0.0000	0.0000	0.1534	0.1158
220369	2	COMSOUTH TELECOMMUNICATIONS, INC.	0.1252	0.1275	0.1273	0.1609
220371	2	INTERSTATE TEL. CO.	0.1121	0.1409	0.1717	0.1743
220376	2	PEMBROKE TEL. CO., INC.	0.0000	0.0000	0.0575	0.0840
220377	2	PINELAND TEL. COOP.	0.0943	0.1051	0.1294	0.1569
220378	2	PLANTERS RURAL TEL. COOP INC.	0.0000	0.0935	0.1168	0.1135
220378	2	PLANT TEL. CO.	0.1273	0.1272	0.1103	0.1193
220381	2	PUBLIC SERVICE TEL. CO.	0.0796	0.0819	0.0903	0.1034
220386	2	STANDARD TEL. CO.	0.1719	0.1723	0.1730	0.1981
220392	2	WAVERLY HALL TEL. CO., INC.	0.1548	0.1462	0.1495	0.1541
220394	2	WILKES TEL & ELECTRIC CO.	0.1107	0.1178	0.1327	0.1331
223036	1	GEORGIA ALLTEL TELECOM	0.1507	0.1566	0.1381	0.1337
223037	1	ALLTEL GEORGIA COMMUNICATIONS CORP.	0.1260	0.1303	0.1289	0.1252
225192	1	SOUTHERN BELL-GA	0.1423	0.1359	0.1287	0.1164
AVERAGE		GUAM	0.0000	0.0000	0.1085	0.1089
663800	2	GUAM TELEPHONE AUTHORITY	0.0000	0.0000	0.1085	0.1089
005000	_		0.0000	0.0000	0.1000	0.1007
AMEDAGE		TTAXXIATI	0.1222	0.1227	0.1242	0.1220
AVERAGE		HAWAII	0.1323	0.1326	0.1343	0.1329
623021	2	SANDWICH ISLES COMMUNICATIONS, INC.	0.0000	0.0000	0.0000	0.1252
623100	1	GTE HAWAIIAN TEL. CO. INC.	0.1323	0.1326	0.1343	0.1329
623205	2	TELHAWAII, INC.	0.0000	0.0000	0.0000	0.7242
		,				
AVEDACE		IDAHO	0.2245	0.2210	0.2059	0.1977
AVERAGE				0.2210		
472213	2	ALBION TEL. CO. INC.	0.2843	0.3172	0.3383	0.3196
472215	2	CAMBRIDGE TEL. CO.,INCID	0.2845	0.3292	0.3683	0.3397
472218	2	CUSTER TEL. COOPERATIVE INC.	0.3145	0.3336	0.3120	0.3106
472220	2	FILER MUTUAL TELEPHONE COMPANY - ID	0.3276	0.2717	0.2129	0.1646
472222	2	FREMONT TELCOM CO.	0.0000	0.3217	0.3051	0.3442
472223	2	CENTURYTEL OF THE GEM STATE - ID	0.2849	0.2977	0.3050	0.2916
472225	2					
		CENTURY TELEPHONE OF IDAHO	0.3479	0.3353	0.3252	0.3164
472226	2	MIDVALE TEL. EXCH. INC.	0.2974	0.3196	0.3202	0.2902
472230	2	POTLATCH TELEPHONE COMPANY INC.	0.3166	0.3390	0.3565	0.3325
472231	2	PROJECT MUTUAL TEL. COOP. ASSN.	0.1446	0.1371	0.1384	0.1151
472232	2	DIRECT COMMUNICATIONS ROCKLAND, INC.	0.2711	0.3307	0.3364	0.2124
472233	2	RURAL TELEPHONE COMPANY - ID	0.3068	0.3612	0.3932	0.3875
472234	2	TROY TELEPHONE COMPANY	0.3694	0.3736	0.4050	0.3861
	2	SILVER STAR TEL. CO. INCID				
472295			0.3600	0.3911	0.4680	0.3461
472416	1	GTE NORTHWEST INC IDAHO	0.2734	0.2814	0.2668	0.2510
472423	2	INLAND TELEPHONE COMPANY - ID	0.2982	0.2863	0.2585	0.1529
474427	2	CITIZENS TELECOMMUNICATIONS COMPANY OF IDAHO	0.2031	0.2908	0.2567	0.2618
475103	1	MOUNTAIN BELL-IDAHO	0.2170	0.2097	0.1915	0.1862
475162	1	PACIFIC NORTHWEST BELL-IDAHO	0.2100	0.1988	0.1790	0.1555
.,,,,	•	THE TO THE THE PART BEEN ID THE	0.2100	0.1700	0.1770	0.1222
AMERICE		H I DIOIG	0.1111	0.1404	0.1550	0.1500
AVERAGE		ILLINOIS	0.1444	0.1494	0.1568	0.1590
340978	2	ALHAMBRA-GRANTFORK TEL. CO.	0.1598	0.1884	0.1935	0.2321
340984	2	CASS COUNTY TEL. CO.	0.1572	0.1817	0.1877	0.1799
340985	2	CENTRAL TEL. CO. OF IL	0.1839	0.1839	0.1839	0.0000
341003	2	EGYPTIAN TEL. COOP. ASSN.	0.2233	0.2198	0.1727	0.1727
341004	2	EL PASO TEL. CO.	0.1851	0.1834	0.1727	0.2825
341009	2	C-R TEL. CO.	0.1679	0.1679	0.1679	0.1679
341011	2	FRONTIER COMM. OF LAKESIDE, INC.	0.2226	0.2293	0.1907	0.1512
341012	2	FLAT ROCK MUTUAL TELEPHONE COMPANY	0.1938	0.2175	0.2018	0.2643
341015	1	GTE NORTH INC ILLINOIS	0.1289	0.1373	0.1355	0.1296
341020	2	GRAFTON TEL. CO.	0.2004	0.2080	0.1936	0.2564
341023	2	GRIDLEY TEL. CO.	0.1928	0.1992	0.1924	0.1982
341023	2	OKIDLE I TEL. CO.	0.1920	0.1774	0.1724	0.1704

SACODE	TYPE	NAME	BY STUDY AREA	1995	1996	1997	1998
341025	2	SHAWNEE TEL. CO.		0.1532	0.1676	0.1900	0.2236
341026 341032	2 2	HARRISONVILLE TEL. CO. HOME TEL. COST. JACOB		0.0000 0.1846	0.2207 0.1938	0.2291 0.1922	0.2137 0.2055
341032	1	CONTEL OF IL, INC. DBA GTE IL		0.1615	0.1625	0.1922	0.2033
341037	2	ILLINOIS CONS. TEL. CO.		0.1761	0.1751	0.1751	0.1751
341038	2	FRONTIER COMM. OF ILLINOIS, INC.		0.1749	0.2004	0.2150	0.1856
341043	2	LA HARPE TEL. CO.		0.1934	0.1921	0.1909	0.2051
341045	2	LEAF RIVER TEL. CO.		0.2636	0.2706	0.2876	0.2954
341048	2	MCNABB TEL. CO.		0.1749	0.2090	0.1812	0.2320
341049	2	MADISON TEL. CO.		0.1897	0.1944	0.2111	0.1983
341055 341057	2 2	FRONTIER COMMMIDLAND, INC. GALLATIN RIVER COMMUNICATIONS L.L.C	1	0.2425 0.0000	0.2610 0.0000	0.3228 0.0000	0.2417 0.0000
341057	2	MONTROSE MUTUAL TEL. CO.	•	0.1446	0.1530	0.1530	0.1530
341060	2	MOULTRIE INDEPENDENT TEL. CO.		0.1452	0.1603	0.2120	0.2811
341061	2	FRONTIER COMM. OF MT. PULASKI, INC.		0.5099	0.3749	0.1596	0.1459
341065	2	ODIN TEL. EXCHANGE, INC.		0.1638	0.1648	0.1957	0.1779
341066	2	ONEIDA TEL. EXCHANGE		0.1764	0.1862	0.1862	0.1914
341067	2	FRONTIER COMM. OF ORION, INC.		0.1943	0.1907	0.1887	0.1868
341073 341079	2 2	FRONTIER COMMPRAIRIE, INC. FRONTIER COMMSCHUYLER, INC.		0.1725 0.2383	0.1729 0.2190	0.1666 0.2346	0.1695 0.2334
341079	2	WABASH TEL. COOP., INC.		0.2363	0.1516	0.2546	0.2534
341091	2	WOODHULL COMMUNITY TEL. CO.		0.1926	0.1938	0.2011	0.2011
341093	2	YATES CITY TEL. CO.		0.0000	0.1709	0.1838	0.1733
343035	2	GTE SOUTH INC ILLINOIS		0.1588	0.1590	0.1625	0.1719
345070	1	ILLINOIS BELL TEL CO		0.1433	0.1484	0.1574	0.1607
AVERAGE		INDIANA		0.1414	0.1412	0.1397	0.1388
320742	2	BLOOMINGDALE HOME TEL. CO. INC.		0.1414	0.1727	0.1397	0.1666
320742	2	CENTRAL INDIANA TEL. CO., INC.		0.1400	0.1292	0.1324	0.1405
320753	2	CLAY CTY RURAL TEL. COOP. INC.		0.2368	0.2370	0.2501	0.2245
320759	2	DAVIESS-MARTIN CTY RURAL TEL CORP		0.0980	0.0853	0.0817	0.0826
320772	1	GTE NORTH INC INDIANA		0.1453	0.1474	0.1459	0.1374
320776	2	COMM. CORP. OF INDIANA		0.1334	0.1337	0.1349	0.1523
320779	2 2	CONTEL OF INDIANA, INC.		0.1749	0.1741	0.1650	0.1679
320788 320797	2	MERCHANTS & FARMERS TEL. CO. NEW PARIS TEL., INC.		0.2044 0.2070	0.1674 0.2045	0.1561 0.1999	0.1157 0.1972
320800	2	NORTHWESTERN INDIANA TEL. CO. INC.		0.2155	0.2283	0.2325	0.2047
320801	2	CENTURY TELEPHONE OF ODON, INC.		0.1298	0.1262	0.1288	0.1231
320819	2	SOUTHEASTERN IND. RURAL TEL. COOP IN	C.	0.1726	0.1726	0.1731	0.1728
320828	2	FRONTIER COMM. OF THORNTOWN, INC.		0.1456	0.1448	0.1476	0.1605
320832	1	UNITED TEL. CO. OF INDIANA, INC.		0.1685	0.1686	0.1686	0.2142
323034 325080	1 1	CONTEL OF SOUTH, INC. DBA GTE SYSTEM INDIANA BELL TEL CO	S OF IN	0.1455 0.1356	0.1464 0.1351	0.1506 0.1341	0.0915 0.1324
323080	1	INDIANA BELL TEL CO		0.1330	0.1331	0.1341	0.1324
AVERAGE		IOWA		0.1792	0.1849	0.1708	0.1599
351105	2	AYRSHIRE FMRS. MUT. TEL. CO.		0.1613	0.1716	0.1767	0.1789
351106	2	ALPINE COMMUNICATIONS, L.C.		0.0000	0.0000	0.1819	0.1604
351110	2 2	BERNARD TEL. CO., INC. CENTRAL TELEPHONE COMPANY - IOWA		0.5464	0.5903	0.2562	0.3645
351127 351186	1	GTE NORTH INC IOWA		0.1957 0.1475	0.2054 0.1504	0.1845 0.1492	0.1649 0.1352
351207	1	CONTEL OF IA, INC., DBA GTE IA		0.1606	0.1634	0.1577	0.1482
351229	2	LOST NATION - ELWOOD TEL. CO.		0.6403	0.6598	0.6084	0.5870
351316	2	UNITED FARMERS TEL. CO.		0.5595	0.5857	0.6009	0.5778
351327	2	WEBB-DICKENS TEL. CORP.		0.2186	0.2292	0.2276	0.2388
351341	2	FRONTIER COMMSCHUYLER, INC.		0.1577	0.1260	0.1232	0.1201
351346 351790	2 2	ACE TEL. ASSNIA CONTEL OF KANSAS DBA CONTEL SYSTEM	OF IOWA	0.2335 0.1845	0.2272 0.1897	0.2110 0.1799	0.2053 0.1684
351888	2	GRAND RIVER MUT. TEL. CORPIA	OFIOWA	0.1737	0.1629	0.1799	0.1702
355141	1	NORTHWESTERN BELL-IA		0.1805	0.1863	0.1715	0.1615
ALIED A CE		TANGAG		0.1750	0.1710	0.1627	0.1502
AVERAGE 411317	2	KANSAS THE UTC OF IOWA DBA UTC OF EASTERN K	ΔΝςΔς	0.1759 0.1717	0.1718 0.1707	0.1627 0.1707	0.1582 0.1770
411746	2	BLUE VALLEY TELEPHONE COMPANY	a a 1074 MJ	0.2714	0.2710	0.2839	0.2394
411761	2	CUNNINGHAM TELEPHONE CO. INC.		0.1862	0.2158	0.1815	0.2162
411764	2	ELKHART TELEPHONE COMPANY INC.		0.3297	0.3023	0.2827	0.2762
411777	2	GOLDEN BELT TELEPHONE ASSN. INC.		0.1859	0.1986	0.2168	0.2321
411781	2	H & B COMMUNICATIONS INC.		0.1388	0.1869	0.2370	0.4078
411782 411785	2 2	HOME TELEPHONE COMPANY INC. J. B. N. TELEPHONE COMPANY INC.		0.2394	0.2484 0.1958	0.2418 0.1948	0.2452
411788	2	KANOKLA TEL. ASSOC. INC KS		0.1641 0.2218	0.1958	0.1948	0.1454 0.2044
411801	2	MADISON TEL. CO. INC KS		0.1657	0.1601	0.1732	0.1650
411807	2	MOKAN DIAL, INC KS		0.2513	0.2669	0.2105	0.1958
411808	2	MOUNDRIDGE TEL. CO.		0.2716	0.2950	0.2808	0.2942
411809	2	MUTUAL TELEPHONE COMPANY		0.2235	0.2277	0.2144	0.1954
411814	2	PEOPLES MUTUAL TEL. COKS		0.2586	0.2531	0.2338	0.1906
411817	2	PIONEER TELEPHONE ASSOCIATION INC.		0.2313	0.2154	0.2126	0.2565

		В	Y STUDY AREA				
SACODE	TYPE	NAME		1995	1996	1997	1998
Bricobb		THINE		1775	1,,,0	1///	1770
411818	2	CRAW-KAN TELEPHONE COOP INC- KS		0.2636	0.2728	0.2947	0.2122
	2						
411826		RURAL TEL. SERVICE CO.,INC.		0.2405	0.2268	0.2308	0.2310
411827	2	S & T TEL. COOP. ASSN.		0.2333	0.2557	0.2456	0.2490
411829	2	S & A TEL. CO.,INC.		0.1741	0.1874	0.1474	0.1257
411831	2	SOUTH CENTRAL TEL. ASSN. INCKS		0.2716	0.2748	0.2833	0.2362
411833	2	SOUTHERN KANSAS TEL. CO.,INC.		0.2539	0.2335	0.2477	0.1835
411835	2	SUNFLOWER TEL. CO.,INC.		0.2330	0.2324	0.1929	0.2409
411840	2	TWIN VALLEY TEL. INCKS		0.2031	0.2121	0.2557	0.3336
411841	2	UNITED TELEPHONE ASSN. INC.		0.2674	0.2698	0.3121	0.2819
411842	2	UNITED TELEPHONE CO OF KS		0.2216	0.2262	0.2262	0.1835
411847	2	WHEAT STATE TELEPHONE, INC.		0.1486	0.1486	0.1486	0.1597
411849	2	WILSON TELEPHONE COMPANY INC.		0.2009	0.2069	0.1910	0.2007
411852	2	ZENDA TELEPHONE COMPANY INC.		0.1505	0.1592	0.1548	0.1385
411957	2	THE UTC OF MO DBA UTC OF SE. KS		0.2960	0.3042	0.3042	0.3085
412030	2	TOTAH TELEPHONE CO. INC.		0.2570	0.3009	0.2880	0.3788
415214	1	SOUTHWESTERN BELL-KANSAS		0.1707	0.1660	0.1561	0.1528
AVERAGE		KENTUCKY		0.1208	0.1194	0.1169	0.1102
260402	2	ALLTEL KENTUCKY, INC.		0.0919	0.0947	0.1004	0.1022
260407	1	GTE SOUTH INC KENTUCKY		0.1213	0.1209	0.1206	0.1022
260410	2	CONTEL KY, INC. DBA GTE KENTUCKY		0.1213	0.1209	0.1249	0.1160
	2						
260411		LESLIE COUNTY TEL. CO., INC.		0.0719	0.0702	0.0867	0.0856
265061	1	CINCINNATI BELL-KENTUCKY		0.1251	0.1440	0.1379	0.1194
265182	1	SOUTH CENTRAL BELL-KENTUCKY		0.1203	0.1155	0.1129	0.1067
A 1 (FIRST - COT		LOURGIANA		0.1152	0.1103	0.1107	0.1016
AVERAGE		LOUISIANA		0.1163	0.1192	0.1105	0.1016
270423	2	CENTRAL LOUISIANA TELEPHONE COMPANY		0.1107	0.1129	0.1202	0.1034
270424	2	CENTURY TEL. OF SOUTHEAST LA, INC.		0.0779	0.0813	0.0792	0.0789
270425	2	CAMERON TEL. CO LA		0.2287	0.2226	0.2401	0.1458
270427	2	CENTURY TEL. OF CHATHAM, INC.		0.1295	0.1508	0.1568	0.1367
270429	2	EAST ASCENSION TEL. CO.		0.0906	0.0915	0.1117	0.1164
270430	2	ELIZABETH TEL. CO., INC.		0.1341	0.1398	0.1315	0.1286
270431	2	CADDOAN TELEPHONE COMPANY		0.1835	0.1879	0.1804	0.1710
270433	2	LAFOURCHE TEL. CO.		0.1213	0.1244	0.1141	0.1102
270434	2	CENTURY TEL. OF EVANGELINE, INC.		0.1019	0.0935	0.0920	0.0809
270435	2	NORTHEAST LOUISIANA TEL. CO., INC.		0.0857	0.0866	0.0852	0.1115
270436	2	CENTURY TEL. OF NORTH LOUISIANA, INC.		0.1568	0.1535	0.1548	0.1514
270438	2	RESERVE TEL. CO.		0.0781	0.1190	0.1159	0.1156
270439	2	CENTURY TELEPHONE OF RINGGOLD, INC.		0.0000	0.0000	0.1254	0.1224
270440	2	CENTURY TEL. CO. OF EAST LA		0.1451	0.1483	0.1542	0.1166
270441	2	STAR TEL. CO., INC.		0.0000	0.0790	0.0870	0.0987
270441	2	CENTURY TEL. OF SOUTHWEST LA, INC.		0.1486	0.1412	0.1446	0.1460
275183	1	SOUTH CENTRAL BELL-LA		0.1163	0.1195	0.1099	0.1011
273163	1	SOUTH CENTRAL BELL-LA		0.1103	0.1193	0.1099	0.1011
AVERAGE		MAINE		0.2087	0.1917	0.1759	0.1724
100002	2	BRYANT POND TEL. CO.			0.0000		
	2			0.0000		0.0000	0.2856
100003	2	LINCOLNVILLE TEL. CO.		0.2705	0.2655	0.2388	0.2349
100004	2	CHINA TEL. CO.		0.1747	0.2046	0.2154	0.2375
100007	2	ISLAND TEL. CO.		0.2282	0.2797	0.2754	0.2903
100010	2	HAMPDEN TEL. CO.		0.2021	0.2013	0.1951	0.1953
100011	2	HARTLAND & ST. ALBANS TEL. CO.		0.2042	0.1920	0.1872	0.1917
100024	2	SOMERSET TEL. CO.		0.2228	0.2073	0.2110	0.1931
100025	2	STANDISH TEL. CO.		0.2663	0.2642	0.2555	0.2595
100027	2	UNION RIVER TEL. CO.		0.2179	0.2311	0.2266	0.2198
100029	2	UNITY TEL. CO., INC.		0.2126	0.2295	0.2320	0.1817
100031	2	WARREN TEL. CO.		0.1912	0.1848	0.1506	0.1294
100034	2	WEST PENOBSCOT TEL. & TEL. CO.		0.1954	0.1907	0.1711	0.1293
		MAINE (CONT.)					
103313	2	NORTHLAND TEL. CO. OF MAINE		0.2070	0.2034	0.1830	0.1704
103315	2	MID MAINE TELECOM, INC.		0.1679	0.1651	0.1471	0.1398
105111	1	NEW ENGLAND TELMAINE		0.2067	0.1882	0.1726	0.1692
AVERAGE		MARYLAND		0.1431	0.1512	0.1480	0.1439
185030	1	C & P TEL. CO. OF MD		0.1431	0.1512	0.1480	0.1439
100000	•	C W I IZZI COI OI INZ		0.1.01	0.1012	0.1.00	0.1.07
AVERAGE		MASSACHUSETTS		0.1729	0.1747	0.1708	0.1632
110037	2	RICHMOND TEL. CO.		0.1729	0.3725	0.1708	0.1032
115112	1	NEW ENGLAND TELMA		0.3710	0.3723	0.2733	0.1632
115112	1	TIET ENGLAND TEL-WA		0.1720	0.1/4/	0.1700	0.1052
AVEDACE		MICHICAN		0.1009	0.1140	0.1166	0.1167
AVERAGE		MICHIGAN  OF ATTURN TELL MIDWEST, INC.		0.1098	0.1140	0.1166	0.1167
310671	2	CENTURY TEL. MIDWEST, INC.		0.1376	0.1217	0.1224	0.1246
310672	2	COMM. CORP. OF MICHIGAN		0.0000	0.0000	0.0000	0.1098
310677	2	ISLAND TEL. CO.		0.2303	0.2406	0.2250	0.2114
310679	2	BLOOMINGDALE TEL. CO.		0.1575	0.1573	0.1521	0.1713
310680	2	CHIPPEWA COUNTY TEL. CO.		0.1958	0.1654	0.1481	0.1765
310682	2	C, C & S TELCO, INC MICHIGAN		0.1556	0.1645	0.1605	0.1347
310683	2	CARR TEL. CO.		0.1389	0.1608	0.1653	0.1939

		H	BY STUDY AREA				
SACODE	TVPF	NAME		1995	1996	1997	1998
SACODE	IIIL	IVAIVIL		1773	1770	1))//	1770
310685	2	CHATHAM TEL. COMI		0.1538	0.1630	0.1456	0.1664
310689	2	CENTURYTEL OF UPPER MICHIGAN		0.0000	0.0000	0.0000	0.1273
310691	2			0.2061	0.2060	0.1995	0.2116
	_	DEERFIELD FARMERS TEL. CO.					
310695	1	GTE NORTH INC MICHIGAN		0.1065	0.1097	0.1076	0.1032
310702	2	CENTURY TEL. OF MICHIGAN, INC.		0.1569	0.1463	0.1287	0.1268
310704	2	ACE TEL. CO. OF MI. INC.		0.2571	0.2722	0.2768	0.2783
310711	2	,		0.1646	0.1973	0.2111	0.2024
		MIDWAY TEL. CO.					
310713	2	HIAWATHA TEL. CO.		0.1863	0.1829	0.1708	0.1738
310714	2	OGDEN TEL. CO.		0.1833	0.1820	0.1667	0.1669
310717	2	ONTONAGON COUNTY TEL. CO.		0.1970	0.2253	0.2265	0.2189
310720	2	PENINSULA TEL. COMI		0.1654	0.1889	0.1937	0.2020
310721	2	PIGEON TEL. CO.		0.1441	0.1602	0.1418	0.1552
310726	2	SHIAWASSEE TEL. CO.		0.0000	0.0000	0.0000	0.0993
310728	2	SPRINGPORT TEL. CO.		0.1683	0.1628	0.1675	0.0972
310732	2	UPPER PENINSULA TEL. CO.		0.2149	0.2190	0.2133	0.1907
310734	2	WALDRON TEL. CO.		0.2290	0.2338	0.2401	0.1908
310737	2	WINN TEL. CO.		0.2221	0.2162	0.2168	0.2005
310738	2	WOLVERINE TEL. CO.		0.1108	0.1011	0.0978	0.1017
313033	1	CONTEL OF SOUTH, INC. DBA GTE SYSTEMS	OF MI	0.1393	0.1420	0.1375	0.1309
315090	1	MICHIGAN BELL TEL CO		0.1089	0.1134	0.1167	0.1174
313090	1	MICHIGAN BELL TEL CO		0.1009	0.1134	0.1107	0.11/4
AVERAGE		MINNESOTA		0.1471	0.1509	0.1463	0.1470
361140	2	CONTEL OF MINNESOTA, INC.		0.1354	0.1284	0.1221	0.1175
361186		GTE NORTH INC MINNESOTA		0.1495	0.1517	0.1500	0.1401
	1						
361346	2	ACE TEL. ASSNMN		0.3531	0.3477	0.3495	0.3579
361350	2	ARVIG TEL. CO.		0.2244	0.2293	0.2077	0.1959
361357	2	BLACKDUCK TEL. CO.		0.1887	0.2042	0.1977	0.1955
361367	2	CENTRAL TELEPHONE COMPANY - MN		0.1551	0.1678	0.1611	0.1546
361370	2	CLARA CITY TEL. EXCH. CO.		0.1607	0.1365	0.1404	0.1346
361374	2	ARROWHEAD COMM. CORP.		0.1940	0.1519	0.1750	0.1827
361385	2	EAST OTTER TAIL TEL. CO.		0.1822	0.1869	0.1722	0.1603
361387	2	EMILY COOP. TEL. CO.		0.2260	0.2279	0.1947	0.1788
361391	2	FELTON TEL. CO., INC.		0.1484	0.1631	0.1608	0.1702
361395	2	GARDEN VALLEY TEL. CO.		0.1873	0.1690	0.1796	0.1753
361399	2	GRANADA TEL. CO.		0.1282	0.1310	0.1499	0.1652
361410	2	JOHNSON TELEPHONE COMPANY		0.2015	0.1828	0.1602	0.1763
361414	2	LAKEDALE TELEPHONE COMPANY		0.1558	0.1488	0.1379	0.1723
361433	2	MID STATE TELEPHONE COMPANY		0.1370	0.1423	0.1409	0.1337
361442	2	NEW ULM TELECOM, INC.		0.1867	0.1686	0.1566	0.1448
361445	2	CENTURYTEL OF MINNESOTA, INC.		0.0000	0.0000	0.0000	0.1498
	2						
361451		PAUL BUNYAN RURAL TEL. COOP.		0.1481	0.1406	0.1415	0.1501
361453	2	PEOPLES TELEPHONE COMPANY - MN		0.0000	0.0000	0.2000	0.2032
361454	2	PINE ISLAND TELEPHONE COMPANY		0.1252	0.1229	0.1141	0.1215
361456	2	UNITED TELEPHONE CO OF MINN		0.1305	0.1334	0.1334	0.1471
361483	2	SLEEPY EYE TEL. CO.		0.1598	0.1665	0.1715	0.1660
361491	2	TWIN VALLEY-ULEN TEL CO INC.		0.2171	0.1961	0.1929	0.1718
365142	1	NORTHWESTERN BELL-MINNESOTA		0.1462	0.1503	0.1457	0.1463
AVERAGE		MISSISSIPPI		Λ 1201	0.1271	0.1250	0.1270
				0.1381	0.1371	0.1358	0.1279
280446	2	BAY SPRINGS TEL. CO., INC.		0.0721	0.0677	0.1319	0.0000
280452	2	DELTA TEL. CO., INC.		0.1129	0.1157	0.1297	0.1076
280453	2	ALLTEL MISSISSIPPI INC.		0.1214	0.1193	0.1246	0.1231
280454		FRANKLIN TEL. CO., INCMS			0.1188		
200434	2			0.1261	U.1100	0.1267	0.1186
		MISSISSIPPI (CONT.)			0.6	0.6:	
280456	2	GEORGETOWN TELE. CO., INC.		0.1577	0.2209	0.2183	0.1263
280457	2	LAKESIDE TEL. CO., INC.		0.1642	0.1687	0.1748	0.1882
280458	2	CENTURY TEL. OF NORTH MISSISSIPPI, INC.		0.1686	0.1548	0.1661	0.1717
280461	2	NOXAPATER TEL. CO.		0.0760	0.0840	0.0913	0.0856
280466	2	SLEDGE TEL. CO., INC.		0.1058	0.1165	0.1176	0.1195
283301	2	SOUTHEAST MISSISSIPPI TEL. CO.		0.1904	0.2033	0.1949	0.1680
285184	1	SOUTH CENTRAL BELL-MISSISSIPPI		0.1385	0.1376	0.1355	0.1282
20010.	•			0.1202	0.1270	0.1222	0.1202
AVERACE		MICCOLIDI		0.1420	0.1427	0.1420	0.1421
AVERAGE		MISSOURI		0.1429	0.1426	0.1429	0.1431
420463	2	BPS TELEPHONE COMPANY		0.0000	0.2313	0.2211	0.1914
420472	2	CASS COUNTY TELEPHONE COMPANY		0.0000	0.3757	0.2940	0.3413
421186	1	GTE NORTH INC MISSOURI		0.1501	0.1524	0.1295	0.1113
			2				
421789	2	THE KS STATE TEL CO DBA CONTEL OF E. MC	J	0.1797	0.1300	0.1313	0.1114
421807	2	MOKAN DIAL, INC MO		0.0929	0.0905	0.0856	0.0776
421846	1	CONTEL SYSTEMS MO DBA GTE SYSTEMS OF	F MO	0.1705	0.1568	0.1520	0.1364
421864	2	CHARITON VALLEY TELEPHONE CO.	=	0.1765	0.1418	0.1416	0.1673
421865	2	CITIZENS TELEPHONE CO - MISSOURI		0.1667	0.1794	0.1672	0.1964
421866	2	OZARK TELEPHONE COMPANY		0.0000	0.5017	0.4515	0.4280
421882	2	FIDELITY TELEPHONE COMPANY		0.1419	0.1444	0.1543	0.1605
421885	2	ALLTEL MISSOURI INC.		0.1693	0.1698	0.1656	0.1592
421886	2	GOODMAN TEL. CO.		0.2596	0.2671	0.2665	0.2581
421888	2	GRAND RIVER MUTUAL TEL CORP - MO		0.1752	0.1738	0.1759	0.2055
421890	2	GREEN HILLS TELEPHONE CORP.		0.0000	0.0000	0.1466	0.1014
	-						

		BY STUDY AF	REA			
SACODE	TVDE	NAME	1995	1996	1997	1998
SACODE	LIPE	NAME	1993	1990	1997	1998
421901	2	KINGDOM TELEPHONE COMPANY	0.1694	0.1557	0.1619	0.1830
421908	2	LE-RU TELEPHONE COMPANY	0.3197	0.3283	0.2982	0.2375
421912	2	MCDONALD COUNTY TELEPHONE CO.	0.0000	0.0000	0.0000	0.0000
421914	2	MARK TWAIN RURAL TELEPHONE CO.	0.0000	0.1820	0.1842	0.2312
421917	2	MID-MISSOURI TELEPHONE CO.	0.0000	0.0000	0.1822	0.2051
421922	2	CONTEL OF MISSOURI, INC.	0.1953	0.1705	0.1685	0.1640
421928	2	NEW LONDON TEL. CO.	0.1481	0.1373	0.1277	0.1296
421929	2	HOLWAY TELEPHONE COMPANY	0.1272	0.2033	0.1866	0.1863
421931	2	NORTHEAST MISSOURI RURAL TEL. CO.	0.2386	0.2264	0.2197	0.2365
421931	2		0.2380	0.0903	0.0880	0.2303
		ORCHARD FARM TELEPHONE COMPANY				
421949	2	STEELVILLE TEL. EXCH. INC.	0.1231	0.1216	0.1220	0.1220
421951	2	STOUTLAND TELEPHONE COMPANY	0.1295	0.1238	0.1325	0.1167
421957	2	UNITED TELEPHONE CO. OF MISSOURI	0.1788	0.1862	0.1862	0.2138
425213	1	SOUTHWESTERN BELL-MISSOURI	0.1364	0.1363	0.1375	0.1359
AVERAGE		MONTANA	0.2272	0.2270	0.2168	0.2207
482235	2	BLACKFOOT TEL. COOPERATIVE INC.	0.2937	0.3054	0.3210	0.3073
482241	2	HOT SPRINGS TEL. CO.	0.2906	0.2996	0.2452	0.2350
482242	2	INTERBEL TEL. COOPERATIVE INC.	0.3115	0.3292	0.3468	0.3969
482244	2	LINCOLN TEL. CO. INC.	0.3149	0.3483	0.3434	0.3574
482246			0.2404			
	2	MID-RIVERS TEL. COOPERATIVE INC.		0.2405	0.2448	0.2675
482247	2	NEMONT TELEPHONE COOP MONTANA	0.2364	0.2769	0.2838	0.2747
482248	2	NORTHERN TEL. COOP INC MT	0.3017	0.3004	0.3100	0.2717
482249	2	CENTURYTEL OF MONTANA, INC.	0.2104	0.2094	0.2161	0.2205
482250	2	PROJECT TEL. CO.	0.1855	0.2924	0.2776	0.2733
482251	2	RANGE TEL. COOP INCMT	0.2610	0.2973	0.2715	0.2585
482254	2	SOUTHERN MONTANA TEL. CO.	0.3111	0.3142	0.3469	0.3630
482255	2	3-RIVERS TEL. COOPERATIVE INC.	0.2448	0.2372	0.2401	0.2590
482257	2	TRIANGLE TEL. COOPERATIVE ASSN. INC.	0.2020	0.2065	0.2577	0.2787
483308	2	CLARK FORK TELECOMMUNICATIONS, INC.	0.3518	0.3542	0.3550	0.3488
	2	CENTRAL MONTANA COMMUNICATIONS, INC.				
483310			0.2642	0.2753	0.2989	0.3092
484322	2	CITIZENS TELECOMMUNICATIONS CO. OF MONTANA	0.1896	0.2420	0.2357	0.2504
485104	1	MOUNTAIN BELL-MONTANA	0.2251	0.2215	0.2066	0.2109
AVERAGE		NEBRASKA	0.1785	0.1805	0.1748	0.1777
371186	1	GTE NORTH INC NEBRASKA	0.1258	0.1358	0.1508	0.1482
371516	2	ARAPAHOE TELEPHONE COMPANY	0.2120	0.2120	0.2202	0.1981
371517	2	ARLINGTON TELEPHONE COMPANY	0.1830	0.1742	0.1442	0.1167
371518	2	ELSIE COMMUNICATIONS, INC.	0.0000	0.0000	0.2729	0.3333
371524	2	BLAIR TELEPHONE COMPANY	0.2628	0.2613	0.2170	0.1773
371525	2	THREE RIVER TELCO	0.2056	0.2320	0.2292	0.1773
371526	2	CAMBRIDGE TELEPHONE COMPANY - NE	0.2014	0.1883	0.1888	0.1719
371531	2	CLARKS TELEPHONE COMPANY	0.1562	0.1602	0.1588	0.1654
371534	2	COZAD TELEPHONE COMPANY	0.2375	0.2399	0.2136	0.2044
371536	2	CURTIS TELEPHONE COMPANY	0.1824	0.1939	0.2152	0.2138
371537	2	DALTON TEL. CO.,INC.	0.2768	0.3067	0.3090	0.3244
371540	2	DILLER TELEPHONE COMPANY	0.2215	0.2268	0.2711	0.2127
371542	2	EASTERN NEBRASKA TELEPHONE COMPANY	0.2230	0.2456	0.2304	0.2089
371553	2	GLENWOOD TELEPHONE MEMBERSHIP CORP.	0.1667	0.1704	0.1665	0.1665
		NEBRASKA (CONT.)				
371557	2	HARTMAN TELEPHONE EXCHANGES INC.	0.3352	0.3547	0.3548	0.3518
371558	2	HEMINGFORD COOP. TELEPHONE COMPANY	0.1660	0.1745	0.1859	0.1788
371567	2	KEYSTONE-ARTHUR TELEPHONE COMPANY	0.3688	0.3884	0.3622	0.3417
371568	1	ALIANT COMMUNICATIONS CO.	0.1701	0.1722	0.1635	0.1707
371574	2	NEBRASKA CENTRAL TELEPHONE COMPANY	0.1685	0.1722	0.1960	0.1707
371577	2	GREAT PLAINS COMMUNICATIONS, INC.	0.1083	0.1931	0.1900	0.2095
371586	2	ROCK COUNTY TEL. CO.	0.2173	0.2260	0.2180	0.2093
371591	2	SOUTHEAST NEBRASKA TEL. CO.	0.5665	0.6153	0.6079	0.2430
371592	2	STANTON TEL. CO.,INC.	0.4026	0.4468	0.4347	0.3843
371595	2	UNITED TELEPHONE CO. OF THE WEST-NE	0.2031	0.2027	0.2027	0.2238
371597	2	WAUNETA TEL. CO.	0.2159	0.2102	0.2134	0.2226
372455	2	BENKELMAN TELEPHONE COMPANY INC.	0.2569	0.2405	0.2200	0.2329
375143	1	NORTHWESTERN BELL-NEBRASKA	0.1770	0.1771	0.1719	0.1782
AVERAGE		NEVADA	0.2345	0.2243	0.2149	0.1841
552220	2	FILER MUTUAL TELEPHONE COMPANY - NV	0.3276	0.6803	0.5269	0.4179
552223	2	CENTURYTEL OF THE GEM STATE-NV	0.3652	0.3985	0.3095	0.3004
552233	2	RURAL TELEPHONE COMPANY - NV	0.3632	0.3983	0.3093	0.3004
552284	2	BEEHIVE TELEPHONE COMPANY, INC., NV	0.3865	0.1971	0.1737	0.5708
552302	1	CONTEL OF CALIFORNIA - NEVADA	0.4056	0.4056	0.4056	0.4056
552348	1	CENTRAL TELEPHONE COMPANY - NEVADA	0.2227	0.2122	0.2122	0.1900
552349	2	CHURCHILL CO. TEL. & TEL. SYSTEM	0.3439	0.3547	0.3481	0.3366
552351	2	LINCOLN COUNTY TELEPHONE SYSTEM INC.	0.3030	0.3069	0.3504	0.3307
552353	2	MOAPA VALLEY TELEPHONE COMPANY	0.2724	0.2777	0.2868	0.2970
552356	2	RIO VIRGIN TELEPHONE COMPANY	0.4514	0.3778	0.3809	0.2817
553304	2	HUMBOLDT TELEPHONE COMPANY	0.5207	0.3985	0.4020	0.4091
554431	2	CITIZENS TELECOMMUNICATIONS OF NEVADA-NORTH	0.3153	0.2938	0.2756	0.3090

		BY STUDY AREA				
SACODE	TVDE	NAME	1995	1996	1997	1998
SACODE	TITE	NAME	1993	1990	1997	1990
	_					
554432	2	CITIZENS TELECOMMUNICATIONS OF NEVADA-SOUTH	0.3495	0.3435	0.2617	0.2759
555173	1	NEVADA BELL	0.2370	0.2258	0.1965	0.1391
AVERAGE		NEW HAMPSHIRE	0.2862	0.2715	0.2490	0.2351
120038	2	BRETTON WOODS TEL. CO.	0.5261	0.5327	0.5327	0.5809
120039	2	GRANITE STATE TEL., INC.	0.3117	0.2797	0.2772	0.2799
120040	2	CHICHESTER TEL. CO.	0.2572	0.2560	0.2908	0.3353
120045	2	KEARSARGE TEL. CO.	0.3303	0.3076	0.3079	0.2687
120046	2	MERIDEN TEL. CO.	0.5141	0.4489	0.4198	0.4308
120047	2	MERRIMACK COUNTY TEL. CO.	0.3037	0.2870	0.3554	0.2679
120049	2	UNION TEL. CO.	0.2824	0.2982	0.3160	0.1845
120050	2	WILTON TEL. CO NH	0.3445	0.3224	0.2593	0.2760
123321	2	MCTA, INC.	0.3825	0.4040	0.3115	0.3196
125113	1	NEW ENGLAND TELNH	0.2846	0.2698	0.2467	0.2333
123113	1	NEW ENGLAND TELNO	0.2640	0.2098	0.2407	0.2333
A LIED A CE		NEW JEDGEY	0.2200	0.2150	0.1006	0.1050
AVERAGE		NEW JERSEY	0.2209	0.2159	0.1996	0.1873
160135	2	WARWICK VALLEY TEL. CONJ	0.2394	0.2458	0.2355	0.2355
160138	1	UNITED TEL. CO. OF NJ, INC.	0.2345	0.2349	0.2336	0.2463
165120	1	NEW JERSEY BELL	0.2205	0.2154	0.1987	0.1852
AVERAGE		NEW MEXICO	0.2041	0.2045	0.1960	0.1944
	2	DELL TELEPHONE CO-OP. INCNM	0.3000	0.2837	0.3207	0.3310
492066						
492080	1	GTE SOUTHWEST INC NEW MEXICO	0.1827	0.1893	0.2449	0.2366
492176	2	VALLEY TELEPHONE COOPERATIVE INC-NM	0.3537	0.3590	0.3515	0.3699
492177	2	CONTEL OF THE WEST - NEW MEXICO	0.1866	0.1886	0.1783	0.1713
492259	2	BACA VALLEY TEL. CO.	0.3472	0.3391	0.3330	0.3332
492262	2	E.N.M.R. TEL COOP. INCNM	0.3350	0.2920	0.3043	0.3101
492263	2	LA JICARITA RURAL TEL. COOP. INC.	0.1703	0.1615	0.1677	0.2009
492264	2	LEACO RURAL TEL. COOPERATIVE INC.	0.3132	0.3646	0.3646	0.3646
492265			0.0000	0.2190	0.2289	0.2132
	2	TULAROSA BASIN TELEPHONE COMPANY, INC.				
492268	2	WESTERN NEW MEXICO TEL. CO., INC.	0.3291	0.3597	0.3060	0.2925
492270	2	PENASCO VALLEY TEL. COOPERATIVE INC.	0.3171	0.3446	0.3391	0.3402
492272	2	ROOSEVELT COUNTY RURAL TEL. COOP.,INC.	0.2558	0.2419	0.1969	0.2028
492274	2	CENTURY TELEPHONE OF SOUTHWEST, INCNM	0.3473	0.3023	0.3064	0.3225
494449	2	NAVAJO COMMUNICATIONS CO INC-NM	0.4111	0.4244	0.4244	0.4351
495105	1	MOUNTAIN BELL-NEW MEXICO	0.2019	0.2021	0.1893	0.1879
.,,,,,,,,,,,,,,,,,,,,,,,,,,,,,,,,,,,,,,	•	NO CIVILLY BEEF NEW INERIES	0.2017	0.2021	0.10,0	0.1077
AVEDACE		NEW YORK	0.1613	0.1641	0.1503	0.1486
AVERAGE						
150071	2	ARMSTRONG TEL. CONY	0.0000	0.1805	0.1654	0.1337
150072	2	AU SABLE VALLEY TEL. CO. INC.	0.2136	0.2002	0.1915	0.1954
150073	2	BERKSHIRE TEL. CORP.	0.1637	0.1683	0.1686	0.1686
150077	2	CHAMPLAIN TEL. CO.	0.2832	0.2534	0.2403	0.2318
150078	2	CHAUTAUQUA & ERIE TEL. CORP.	0.2006	0.2028	0.2030	0.2030
150079	2	CHAZY & WESTPORT TEL. CORP.	0.1675	0.1647	0.1564	0.1480
150081	2	CITIZENS TEL. CO. OF HAMMOND, NY	0.1822	0.1747	0.1560	0.1917
130001		NEW YORK (CONT.)	0.1022	0.1747	0.1300	0.1717
150084	2	TACONIC TEL. CORP.	0.2587	0.2367	0.2482	0.2638
150085	2	CROWN POINT TEL. CORP.	0.1502	0.1509	0.1509	0.1509
150089	2	DEPOSIT TELEPHONE CO. INC.	0.1434	0.1485	0.1431	0.1430
150091	2	DUNKIRK AND FREDONIA TEL. CO.	0.1402	0.1469	0.1476	0.1466
150092	2	EDWARDS TELEPHONE CO. INC.	0.1122	0.1118	0.1089	0.0932
150093	2	EMPIRE TELEPHONE CORP - NEW YORK	0.1672	0.1827	0.1842	0.1750
150095	2	THE FISHERS ISLAND TEL. CO.	0.5522	0.5131	0.5192	0.5704
150097	2	GERMANTOWN TEL. CO., INC.	0.1941	0.1954	0.1095	0.1053
150099	2	HANCOCK TEL. CONY	0.2196	0.2574	0.2713	0.2739
150100	2	FRONTIER COMM. OF NY, INC.	0.2488	0.2424	0.2331	0.1469
150100	2	MARGARETVILLE TEL. CO. INC.	0.1966	0.2059	0.2122	0.2335
150105	2	MIDDLEBURGH TELEPHONE CO.	0.1471	0.1510	0.1733	0.1750
150106	2	ALLTEL NEW YORK INC FULTON	0.1131	0.1179	0.1138	0.1151
150107	2	NEWPORT TEL. CO.,INC.	0.0863	0.0867	0.0867	0.0697
150108	2	NICHOLVILLE TEL. CO. INC.	0.1308	0.1308	0.1308	0.1300
150109	2	ALLTEL NEW YORK INC JAMESTOWN	0.1433	0.1516	0.1480	0.1491
150110	2	OGDEN TELEPHONE COMPANY - NY	0.1295	0.1622	0.1622	0.1622
150111	2	ONEIDA COUNTY RURAL TEL. CO.	0.1091	0.1078	0.1117	0.1150
150111	2	ALLTEL NY INC RED JACKET	0.1842	0.1871	0.1864	0.1704
150113	2		0.1080		0.1040	
		ORISKANY FALLS TEL. CORP.		0.1065		0.0935
150116	2	PATTERSONVILLE TEL CO- NEW YORK	0.1741	0.1846	0.1858	0.2113
150118	2	PORT BYRON TEL. CO.	0.0947	0.0953	0.1037	0.0967
150121	1	FRONTIER CORP.	0.1477	0.1553	0.1586	0.1057
150122	2	FRONTIER COMM. OF SENECA GORHAM, INC.	0.1771	0.1768	0.1711	0.1592
150128	2	FRONTIER COMM. OF SYLVAN LAKE, INC.	0.1402	0.1308	0.1340	0.1374
150129	2	TOWNSHIP TEL. CO., INC.	0.1462	0.1518	0.1371	0.1302
150131	2	TRUMANSBURG HOME TEL. CO.	0.1575	0.1661	0.1735	0.1447
150131	2	VERNON TEL. CO., INC.	0.1424	0.1424	0.1735	0.1197
150135	2	WARWICK VALLEY TEL. CONY	0.2549		0.1273	0.2588
				0.2611		
154532	1	CITIZENS TELECOMM. CO. OF NY-NY	0.1339	0.1490	0.1398	0.1897
1 = 1 = 2 = 2						
154533	1	CITIZENS TELECOMM. CO. OF NY-RED HOOK	0.1971	0.2008	0.2144	0.1904

		BY STUDY AREA				
SACODE	TVPF	NAME	1995	1996	1997	1998
SACODE	IIIL	NAME	1775	1770	1))/	1770
154534	1	CITIZENS TELECOMM, CO. OF NY-WEST, CNTY	0.1774	0.1843	0.1349	0.1732
155130	1	NEW YORK TEL.	0.1619	0.1642	0.1494	0.1500
		NORTH GURANT	0.1.11	0.12=0	0.1000	
AVERAGE		NORTH CAROLINA	0.1416	0.1378	0.1328	0.1347
230468	2	ATLANTIC TEL. MEMB. CORP.	0.1828	0.1807	0.1810	0.1939
230469	2	BARNARDSVILLE TEL. CO.	0.1096	0.1170	0.1259	0.1248
230470	1	CAROLINA TEL. & TEL. CO.	0.1381	0.1308	0.1304	0.1743
230471	2	CENTRAL TEL. CO NORTH CAROLINA	0.1199	0.1007	0.1007	0.1992
230473	2	CITIZENS TEL. CONC	0.2000	0.1924	0.2062	0.2086
230474	2	THE CONCORD TEL. CO.	0.1414	0.1398	0.1403	0.1407
230474	2	ALLTEL CAROLINA INC NORTH	0.1588	0.1530	0.1368	0.1389
230479	1	GTE SOUTH INC NORTH CAROLINA	0.1502	0.1387	0.1259	0.1181
230483	2	LEXCOM TELEPHONE COMPANY	0.0000	0.0000	0.1030	0.1044
230498	2	SALUDA MOUNTAIN TEL. CO.	0.2194	0.2290	0.2296	0.2192
230502	2	STAR TEL. MEMB. CORP.	0.1783	0.1782	0.1781	0.1782
230509	1	CONTEL OF NC, INC. DBA GTE NC	0.1593	0.1655	0.1512	0.1462
230510	2	WILKES TEL. MEMB. CORP.	0.0630	0.0683	0.0742	0.0789
235193	1	SOUTHERN BELL-NC	0.1422	0.1411	0.1354	0.1150
AVERAGE		NORTH DAKOTA	0.2047	0.2046	0.1885	0.1822
381447	2	CONTEL OF ND, INC., DBA GTE ND	0.1543	0.2430	0.2444	0.2556
381604	2	BEK COMMUNICATIONS COOPERATIVE	0.1343	0.2430	0.1940	0.2336
381607	2	CONSOLIDATED TELEPHONE COOPERATIVE	0.1928	0.2522	0.2585	0.2643
381610	2	DAKOTA CENTRAL RURAL TEL COOP ASSN	0.1778	0.2310	0.2370	0.2541
381616	2	INTER-COMMUNITY TELEPHONE COMPANY	0.2227	0.2501	0.2520	0.2430
381617	2	MIDSTATE TELEPHONE COMPANY	0.3109	0.3334	0.3430	0.3316
381630	2	POLAR COMMUNICATIONS MUTUAL AID CORP	0.2125	0.2308	0.2343	0.2218
381632	2	RESERVATION TELEPHONE COOPERATIVE	0.1832	0.1983	0.1992	0.2149
381634	2	SOURIS RIVER TELECOMMUNICATIONS COOPERATIVE	0.3085	0.2688	0.2563	0.2701
381637	2	WEST RIVER MUTUAL AID TELEPHONE CORP	0.2111	0.2177	0.2124	0.2291
385144	1	NORTHWESTERN BELL-NORTH DAKOTA	0.2030	0.1970	0.1776	0.1688
363144	1	NORTHWESTERN BELL-NORTH DAROTA	0.2030	0.1970	0.1770	0.1000
AMEDACE		MODELLEDNI MADIANIA ICI ANDC	0.4021	0.4021	0.1265	0.1240
AVERAGE	-	NORTHERN MARIANA ISLANDS	0.4021	0.4021	0.1365	0.1340
653700	1	MICRONESIAN TELECOMMUNICATIONS CORPORATION	0.4021	0.4021	0.1365	0.1340
		0.777.0	0.11.15	0.1101	0.100#	0.4222
AVERAGE		OHIO	0.1162	0.1194	0.1205	0.1232
300597	2	CHILLICOTHE TEL. CO.	0.0734	0.1349	0.1259	0.1218
300598	2	MCCLURE TEL. CO.	0.1983	0.2087	0.2063	0.2417
300607	2	CONTINENTAL TEL. CO. OF OHIO	0.1175	0.1155	0.1077	0.1167
300612	2	THE FARMERS MUTUAL TEL CO - OKOLONA, OH	0.1266	0.1607	0.1755	0.1706
300613	2	LITTLE MIAMI COMM. CORP.	0.1291	0.1283	0.1230	0.1192
		OHIO (CONT.)				
300615	1	GTE NORTH INC OHIO	0.1128	0.1157	0.1137	0.1117
300630	2	CENTRAL TELEPHONE COMPANY OF OHIO	0.1308	0.1348	0.1527	0.1589
300644	2	THE NOVA TEL. CO.	0.1540	0.1764	0.1545	0.2003
300658	2	SYCAMORE TEL. CO.	0.1285	0.1276	0.1588	0.1923
300661	1	UNITED TEL. CO. OF OHIO	0.1460	0.1481	0.1481	0.1610
300665	2	ALLTEL OHIO INC - WESTERN OHIO	0.1148	0.1202	0.1291	0.1348
300666	2	WESTERN RESERVE TEL. CO.	0.1507	0.1533	0.1541	0.1546
300682	2	C, C & S TELCO, INC OHIO	0.2851	0.2888	0.3139	0.2815
305062	1	CINCINNATI BELL-OHIO	0.1159	0.1156	0.1191	0.1168
305150	1	OHIO BELL TEL CO	0.1123	0.1163	0.1168	0.1193
AVERAGE		OKLAHOMA	0.1557	0.1510	0.1505	0.1399
431788	2	KANOKLA TELEPHONE ASSN.INC OK	0.2490	0.2932	0.3183	0.3277
431831	2	SOUTH CENTRAL TEL. ASSN., INCOK	0.2540	0.2883	0.2758	0.1850
431965	2	ALLTEL OKLAHOMA, INC.	0.1988	0.1978	0.2034	0.1696
431966	2	ATLAS TELEPHONE CO.	0.2162	0.2273	0.2767	0.2787
431969	2	BIXBY TELEPHONE CO.	0.1161	0.1129	0.1030	0.1227
431974	2	CANADIAN VALLEY TELEPHONE CO.	0.2266	0.2325	0.2328	0.2059
431976	2	CARNEGIE TELEPHONE CO.INC.	0.1707	0.2323	0.2066	0.2766
431976	2	CENTRAL OKLAHOMA TELEPHONE CO.	0.1707	0.1966	0.1299	0.2766
431979	2	CHEROKEE TELEPHONE CO.	0.2216	0.2281	0.2278	0.2331
431980	2	CHICKASAW TELEPHONE CO.	0.2560	0.2794	0.2794	0.2648
431981	2	CHOUTEAU TELEPHONE CO.	0.1684	0.1684	0.1623	0.1426
431984	2	OKLAHOMA COMMUNICATION SYSTEMS INC.	0.1093	0.1108	0.1144	0.1217
431985	2	CROSS TELEPHONE CO.	0.1804	0.1792	0.1889	0.1886
431988	2	DOBSON TELEPHONE CO.	0.1913	0.2327	0.2043	0.2037
431994	2	GRAND TELEPHONE CO. INC.	0.2345	0.2072	0.2071	0.2160
431995	2	HINTON TELEPHONE CO.	0.1304	0.1430	0.1871	0.1698
432006	2	MCLOUD TELEPHONE CO.	0.1258	0.1300	0.1279	0.1406
432010	2	MID-AMERICA TEL.,INC.	0.2061	0.1778	0.1855	0.1658
432011	2	OKLAHOMA ALLTEL, INC.	0.2195	0.2134	0.2042	0.1848
432011	2	OKLAHOMA TELEPHONE & TELEGRAPH INC.	0.1398	0.2157	0.1914	0.1655
432013	2	OKLAHOMA VESTERN TELEPHONE CO.	0.1690	0.2137	0.1914	0.1033
432016	2	PANHANDLE TELEPHONE COOPERATIVE INC.	0.3254	0.3649	0.3667	0.3821
432017	2	PINE TELEPHONE CO INC- OK	0.1475	0.2002	0.2372	0.2664

		BY STUDY AREA				
SACODE	TYPE	NAME	1995	1996	1997	1998
Bricobe	1111	TV UVIL	1775	1770	1))//	1770
422010	2	NOVEED THE GOOD ING	0.1570	0.1716	0.1701	0.1015
432018	2	PIONEER TEL. COOP. INC.	0.1579	0.1716	0.1791	0.1815
432020	2	POTTAWATOMIE TELEPHONE CO.	0.1429	0.1534	0.1499	0.1462
432022	2	SALINA-SPAVINAW TEL. CO.,INC.	0.1969	0.1968	0.1776	0.1999
432025	2	SOUTHWEST OKLAHOMA TEL. CO.	0.2282	0.2182	0.2137	0.2036
432029	2	TERRAL TEL. CO.	0.3130	0.2967	0.3078	0.3078
432030	2	TOTAH TELEPHONE CO. INC.	0.1988	0.2430	0.2417	0.3010
432032	2	VALLIANT TELEPHONE COMPANY	0.1731	0.1643	0.1655	0.1586
432034	2	WYANDOTTE TELEPHONE COMPANY	0.4224	0.3493	0.3638	0.3367
432080	1	GTE SOUTHWEST INC OKLAHOMA	0.1458	0.1539	0.1435	0.1360
435215	1	SOUTHWESTERN BELL-OKLAHOMA	0.1535	0.1466	0.1469	0.1352
AVERAGE		OREGON	0.1851	0.1822	0.1739	0.1665
532226	2	MIDVALE TEL. EXCH. INC OR	0.2959	0.3483	0.3627	0.3659
532359	2	BEAVER CREEK COOPERATIVE TEL. CO.	0.1539	0.1581	0.1610	0.1662
532361	2	CENTURYTEL OF EASTERN OREGON	0.2132	0.2277	0.2083	0.1922
532362	2	CANBY TELEPHONE ASSOCIATION	0.1605	0.1671	0.1655	0.1668
532363	2	CLEAR CREEK MUTUAL TELEPHONE CO.	0.1392	0.1452	0.1562	0.1596
532364	2	COLTON TELEPHONE COMPANY	0.1701	0.1668	0.1733	0.1824
532369	2	EAGLE TELEPHONE SYSTEM INC.	0.2815	0.2837	0.2946	0.2985
532371	2	CASCADE UTILITIES INC.	0.1332	0.1385	0.1393	0.1459
532375	2	ROOME TELECOMMUNICATIONS INC.	0.4276	0.3615	0.3074	0.2620
532376	2	HELIX TELEPHONE COMPANY	0.2638	0.3171	0.3124	0.3574
532377	2	HOME TELEPHONE COMPANY	0.2072	0.2269	0.2238	0.2154
532378	2	TRANS-CASCADES TELEPHONE COMPANY	0.2163	0.2284	0.2585	0.1819
532383	2	MOLALLA TELEPHONE COMPANY	0.1624	0.1615	0.1607	0.1665
532384	2	MONITOR COOPERATIVE TELEPHONE CO	0.1621	0.1828	0.2003	0.1985
532385	2	MONROE TELEPHONE COMPANY	0.2393	0.2454	0.2166	0.2241
532387	2	NEHALEM TELEPHONE AND TELEGRAPH	0.2523	0.2455	0.2534	0.2606
532388	2	NORTH STATE TELEPHONE COMPANY - OR	0.2806	0.3024	0.3161	0.3212
532389	2	OREGON TELEPHONE CORPORATION	0.2653	0.2866	0.2803	0.2788
532390	2	OREGON-IDAHO UTILITIES, INC.	0.3971	0.4149	0.4439	0.4323
532392	2	PINE TELEPHONE SYSTEM INC OR	0.3061	0.2902	0.2929	0.3071
532393	2	PIONEER TELEPHONE COOPERATIVE	0.2199	0.2134	0.2040	0.1959
532397	2	SCIO MUTUAL TEL. ASSOCIATION	0.1911	0.1865	0.1718	0.1795
532400	2	UNITED TELEPHONE CO OF THE NW - OR	0.2067	0.2067	0.2128	0.2191
532404	2	ASOTIN TELEPHONE COMPANY - OREGON	0.4843	0.4433	0.4311	0.4285
532416	1	GTE NORTHWEST INC OREGON	0.1595	0.1700	0.1638	0.1510
332410	1		0.1393	0.1700	0.1036	0.1310
500456		OREGON (CONT.)	0.0500	0.2540	0.2400	0.0051
532456	2	MALHEUR HOME TELEPHONE COMPANY	0.2709	0.2740	0.2488	0.2351
533401	2	CITIZENS TELECOMMUNICATIONS COMPANY OF OREGON	0.2419	0.2409	0.2334	0.2229
535163	1	PACIFIC NORTHWEST BELL-OREGON	0.1888	0.1816	0.1728	0.1657
AVERAGE		PENNSYLVANIA	0.1491	0.1500	0.1409	0.1394
170149	2	BREEZEWOOD TELEPHONE COMPANY	0.2299	0.2564	0.2570	0.2601
170152	2	CANTON TELEPHONE COMPANY	0.1635	0.1688	0.1696	0.1718
170168	2	ENTERPRISE TELEPHONE COMPANY	0.2197	0.1787	0.1840	0.1843
170169	1	GTE NORTH INC PENNSYLVANIA	0.1179	0.1223	0.1311	0.1320
170170	1	CONTEL OF PA, INC. DBA GTE PA	0.1398	0.1393	0.1305	0.1302
170176	2	ALLTEL PENNSYLVANIA INC.	0.1376	0.1856	0.1274	0.1236
170177	2	LACKAWAXEN TEL. CO.	0.4000	0.4389	0.4291	0.4389
170178	2	FRONTIER COMMLAKEWOOD, INC.	0.1176	0.1199	0.1269	0.1324
170178	2	MAHANOY & MAHANTONGO TEL. CO.	0.1170	0.1252	0.1236	0.1324
170189	2	ARMSTRONG TEL. COPA	0.1899	0.1795	0.1668	0.1624
170192	2	NORTH PENN TEL. CO.	0.2783	0.3151	0.3151	0.3288
170194	2	FRONTIER COMMOSWAYO RIVER, INC.	0.2946	0.2267	0.2589	0.2574
170201	1	GTE NORTH, INC PA	0.1890	0.1860	0.1844	0.1794
170206	2	SUGAR VALLEY TEL. CO.	0.1750	0.1679	0.1680	0.1312
170209	1	UNITED TEL. CO. OF PA	0.1488	0.1471	0.1459	0.1775
175000	1	BELL OF PENNSYLVANIA	0.1511	0.1520	0.1413	0.1377
173000	1	BEEE OF TENNOTE VIIINI	0.1311	0.1320	0.1415	0.1377
AMEDACE		DIJEDTO DICO	0.1504	0.1200	0.1427	0.1407
AVERAGE		PUERTO RICO	0.1504	0.1390	0.1427	0.1497
633200	1	PUERTO RICO COMMUNICATION AUTHORITY	0.1286	0.1363	0.1440	0.1450
633201	1	PUERTO RICO TEL. CO.	0.1537	0.1393	0.1425	0.1504
AVERAGE		RHODE ISLAND	0.2027	0.2017	0.1938	0.1804
	1					
585114	1	NEW ENGLAND TELRI	0.2027	0.2017	0.1938	0.1804
AVERAGE		SOUTH CAROLINA	0.1500	0.1504	0.1466	0.1400
240479	1	GTE SOUTH INC SOUTH CAROLINA	0.1665	0.1749	0.1721	0.1738
240506	2	UNITED TEL. CO. OF THE CAROLINAS	0.1634	0.1696	0.1696	0.1753
240512	2	BLUFFTON TEL. CO., INC.	0.4088	0.3525	0.3525	0.3525
240512	2	ALLTEL SOUTH CAROLINA INC.	0.1433	0.3323	0.3323	0.3323
240517	2					
	.,	FARMERS TEL COOP INC - SC	0.1304	0.1328	0.1346	0.1294
					0 - 1 -	
240521	2	FORT MILL TEL. CO.	0.0000	0.0000	0.2476	0.2474
240521 240523		FORT MILL TEL. CO. HARGRAY TEL. CO. INC.	0.0000 0.4268	0.0000 0.4268	0.2476 0.4268	0.2474 0.4268
240521	2					
240521 240523	2 2	HARGRAY TEL. CO. INC.	0.4268	0.4268	0.4268	0.4268

		BY STUDY AREA				
SACODE	TYPE	NAME	1995	1996	1997	1998
DITCODE			1,,,,	1,,,0	1,,,,	1,,,0
240528	2	HORRY TEL. COOP. INC.	0.2220	0.2117	0.2238	0.2297
240531	2	LANCASTER TEL. CO.	0.0000	0.0000	0.1079	0.1210
240533	2	MCCLELLANVILLE TEL. CO. INC.	0.1474	0.1640	0.1544	0.1481
240539	2	PBT TELECOM, INC.	0.0880	0.0902	0.0925	0.1074
240542	2	ROCK HILL TEL. CO.	0.0000	0.0000	0.1557	0.1534
240551	2	WILLISTON TEL. CO.	0.1089	0.1007	0.0954	0.0954
240331	1		0.1396	0.1386	0.0934	0.0934
243194	1	SOUTHERN BELL-SC	0.1390	0.1380	0.1559	0.1247
AVEDACE		COLUMN DA VOTA	0.0004	0.2400	0.2252	0.2464
AVERAGE		SOUTH DAKOTA	0.2334	0.2408	0.2252	0.2464
391647	2	CHEYENNE RIVER SIOUX TRIBAL TEL AUTH	0.1686	0.1815	0.1779	0.2293
391652	2	DAKOTA COOP TELECOMMUNICATIONS CO INC	0.1857	0.1999	0.2072	0.1745
391659	2	GOLDEN WEST TELECOMM. COOP, INC.	0.1874	0.2121	0.1881	0.1840
391666	2	JEFFERSON TELEPHONE COMPANY - SD	0.5292	0.5414	0.5270	0.4770
391667	2	KADOKA TELEPHONE COMPANY	0.2865	0.3154	0.2821	0.2812
391668	2	KENNEBEC TELEPHONE COMPANY	0.2822	0.3084	0.2601	0.2707
391676	2	SANBORN TEL. COOP.	0.2067	0.2462	0.2128	0.2220
391679	2	STOCKHOLM-STRANDBURG TEL. CO.	0.2143	0.3115	0.2938	0.2623
391680	2	SULLY BUTTES TELEPHONE COOP. INC.	0.1928	0.2363	0.1931	0.1815
391685	2	VALLEY TELECOMM. COOP. ASSN.,INC.	0.2053	0.1981	0.2013	0.1875
391689	2	WEST RIVER COOPERATIVE TEL. CO.	0.2283	0.2974	0.3121	0.3322
395145	1	NORTHWESTERN BELL-SOUTH DAKOTA	0.2372	0.2427	0.2276	0.2525
AVERAGE		TENNESSEE	0.1269	0.1235	0.1205	0.1107
290280	2	ARDMORE TEL. CO., INC.	0.0000	0.0000	0.1138	0.1174
290552	2	ADAMSVILLE TELEPHONE COMPANY INC.	0.1567	0.1544	0.1543	0.1494
290557	2	CENTURY TEL. OF CLAIBORNE, INC.	0.1074	0.1149	0.1095	0.1132
290562	2	DEKALB TEL. COOP, INC.	0.0996	0.1053	0.1224	0.1082
290567	1	UNITED INTER-MOUNTAIN TEL. COTN	0.1403	0.1391	0.1391	0.1913
290571	2	MILLINGTON TEL. CO., INC.	0.1368	0.1470	0.1448	0.1393
290573	2	NORTH CENTRAL TEL COOP, INC.	0.0887	0.0975	0.1079	0.1129
290575	2	TENNESSEE TEL. CO.	0.1337	0.1389	0.1588	0.1567
290578	2	TELLICO TEL. CO., INC.	0.0000	0.0000	0.0000	0.1201
290579	2	TWIN LAKES TEL. COOP. CORP.	0.1513	0.1593	0.1723	0.1371
		TENNESSEE (CONT.)				
290580	2	CITIZENS TELECOM OF THE VOLUNTEER STATE, LLC	0.0934	0.0943	0.1106	0.0999
294336	1	CITIZENS UTILITIES DBA CITIZENS OF TENN	0.1285	0.1249	0.1824	0.1367
295185	1	SOUTH CENTRAL BELL-TENNESSEE	0.1259	0.1217	0.1163	0.1025
AVERAGE		TEXAS	0.1161	0.1159	0.1154	0.1099
440425	2	CAMERON TELEPHONE COMPANY - TEXAS	0.1737	0.1765	0.1837	0.1653
442039	2	BIG BEND TELEPHONE COMPANY INC.	0.2613	0.2488	0.2084	0.2497
442040	2	BRAZORIA TEL. CO.	0.1011	0.0899	0.0917	0.0906
442041	2	BRAZOS TELEPHONE COOPERATIVE INC.	0.2700	0.1834	0.1375	0.1074
442046	2	CAP ROCK TELEPHONE COMPANY INC.	0.1754	0.1721	0.2060	0.2066
442052	2	CENTRAL TEXAS TELEPHONE CO-OP. INC.	0.1444	0.1375	0.1350	0.1207
442057	2	COLEMAN COUNTY TELEPHONE CO-OP. INC.	0.0807	0.1126	0.1362	0.1651
442059	2	COLORADO VALLEY TELEPHONE CO-OP. INC.	0.1151	0.1309	0.1608	0.1724
442060	2	COMANCHE COUNTY TEL COMPANY INC.	0.1771	0.1947	0.2214	0.2415
442061	2	COMMUNITY TELEPHONE COMPANY, INC.	0.1096	0.1267	0.1222	0.1252
442065	2	CUMBY TELEPHONE COOPERATIVE INC.	0.2655	0.2591	0.2689	0.2432
442066	2	DELL TELEPHONE CO-OP. INC TX	0.2975	0.3170	0.3129	0.3228
442068	2	EASTEX TELEPHONE COOPERATIVE INC.	0.1397	0.1454	0.1153	0.1301
442069	2	ELECTRA TELEPHONE COMPANY, INC.	0.1171	0.1354	0.1213	0.0924
442070	2	ETEX TELEPHONE COOPERATIVE INC.	0.1096	0.1236	0.1307	0.1358
442071	2	FIVE AREA TELEPHONE CO-OP. INC.	0.1706	0.1952	0.2022	0.1898
442072	2	FORT BEND TELEPHONE COMPANY	0.1537	0.1429	0.1290	0.1273
442073	2	BORDER TO BORDER COMMUNICATIONS	0.4622	0.4409	0.3267	0.2802
442076	2	GANADO TELEPHONE COMPANY INC.	0.0824	0.0950	0.1106	0.1177
442080	1	GTE SOUTHWEST INC TEXAS	0.1212	0.1205	0.1174	0.1107
442083	2	GUADALUPE VALLEY TEL CO-OP. INC.	0.2292	0.2289	0.2290	0.2292
442084	2	UNITED TELEPHONE CO. OF TEXAS INC.	0.1169	0.1208	0.1208	0.1431
442086	2	HILL COUNTRY TELEPHONE CO-OP. INC.	0.1589	0.1906	0.1896	0.1738
442090	2	ALENCO COMMUNICATIONS, INC.	0.1999	0.2145	0.1902	0.2120
442091	2	ETS TELEPHONE COMPANY, INC.	0.0000	0.0646	0.1623	0.1083
442093	2	INDUSTRY TELEPHONE COMPANY	0.1837	0.1864	0.2227	0.2559
442097	2	KERRVILLE TELEPHONE COMPANY	0.2027	0.1933	0.1863	0.1632
442101	2	CENTURY TELEPHONE OF LAKE DALLAS, INC.	0.1908	0.1728	0.1914	0.2000
442103	2	LA WARD TELEPHONE EXCHANGE INC.	0.1609	0.1725	0.1446	0.1308
442104	2	LAKE LIVINGSTON TEL. CO.	0.2279	0.2411	0.2187	0.2141
442105	2	LIPAN TELEPHONE COMPANY	0.1531	0.1673	0.1672	0.1529
442109	2	LUFKIN-CONROE TELEPHONE EXCHANGE, INC.	0.1199	0.1226	0.1118	0.0979
442112	2	MID-PLAINS RURAL TEL. CO-OP. INC.	0.2355	0.2631	0.2788	0.3085
442114	2	CENTRAL TELEPHONE COMPANY OF TEXAS	0.1566	0.1559	0.1559	0.1626
442116	2	MUENSTER TELEPHONE CORP. OF TEXAS	0.1689	0.1885	0.2020	0.1578
442117	2	CENTURY TELEPHONE OF PORT ARANSAS, INC.	0.3967	0.2517	0.2202	0.2419
442130	2	PEOPLES TELEPHONE COOPERATIVE - TX	0.1773	0.2015	0.1749	0.1756
442131	2	POKA-LAMBRO TELEPHONE COOPERATIVE, INC.	0.1773	0.1663	0.1654	0.1403
774131	_	TOTAL DIMIDIO IDDDITIONE COOLEMITIVE, INC.	0.1771	0.1003	J.10JT	0.1703

		BY STUDY AREA				
SACODE	TYPE	NAME	1995	1996	1997	1998
442134	2	RIVIERA TELEPHONE COMPANY INC.	0.2098	0.1944	0.2174	0.2522
442135	2	SOUTHWEST TEXAS TELEPHONE COMPANY	0.1330	0.1811	0.1900	0.1938
442140	2	CENTURY TELEPHONE OF SAN MARCOS, INC.	0.1493	0.1440	0.1647	0.1683
442141	2	SANTA ROSA TEL. COOP.,INC.	0.1498	0.1670	0.1865	0.1476
442143	2	SOUTH PLAINS TEL. COOP.,INC.	0.1267	0.1343	0.1182	0.1263
442147	2	SUGAR LAND TEL. CO.	0.1406	0.1272	0.1252	0.1267
442150	2	TATUM TEL. CO.	0.1229	0.1343	0.1443	0.0673
442151	2	TAYLOR TEL. CO-OP.,INC.	0.1619	0.1165	0.1090	0.1205
442153	2	TEXAS-ALLTEL, INC.	0.1407	0.1430	0.1546	0.1203
442154	1	CONTEL OF TEXAS, INC.	0.1035	0.1004	0.0963	0.0915
442159	2	VALLEY TELEPHONE CO-OP. INC TX	0.0940	0.0942	0.0915	0.0915
442166	2	WEST TEXAS RURAL TEL. CO-OP. INC.	0.1707	0.1892	0.1851	0.2182
442168	2	WES-TEX TELEPHONE CO-OP.	0.1593	0.1680	0.1595	0.1081
442170	2	XIT RURAL TELEPHONE CO-OP. INC.	0.1393	0.1080	0.1393	0.4219
442262	2	E.N.M.R. TEL. COOP.,INCTX	0.1555	0.1392	0.1682	0.4219
445216	1	SOUTHWESTERN BELL-TEXAS	0.1335	0.1392	0.1082	0.1076
443210	1	SOUTHWESTERN BELL-TEAAS	0.1155	0.1133	0.1133	0.1070
AVEDACE		UTAH	0.1729	0.1749	0.1600	0.1626
AVERAGE	2		0.1738	0.1748	0.1688	0.1636
502277	2	CENTRAL UTAH TEL. INC.	0.1350	0.1327	0.1708	0.1812
502278	2	EMERY COUNTY FARMERS UNION TEL ASSN	0.1596	0.1766	0.1903	0.2008
502284	2	BEEHIVE TELEPHONE CO., INC., UT	0.7088	0.7382	0.5460	0.5532
502286	2	SOUTH CENTRAL UTAH TEL. ASSN. INC.	0.3005	0.3304	0.3230	0.3230
502287	2	UINTAH BASIN TEL. ASSN. INC.	0.2342	0.2273	0.2175	0.2201
502288	2	ALL WEST COMMUNICATIONS-UT	0.2091	0.2159	0.1987	0.2210
503032	2	BEAR LAKE COMMUNICATIONS	0.2269	0.2026	0.2722	0.2745
504429	2	CITIZENS TELECOMMUNICATIONS COMPANY OF UTAH	0.2019	0.3013	0.3034	0.2178
504449	2	NAVAJO COMMUNICATIONS CO INC-UT	0.6159	0.6053	0.6053	0.5955
505107	1	MOUNTAIN BELL-UTAH	0.1716	0.1713	0.1651	0.1605
		VIIII (O) III				
AVERAGE		VERMONT	0.2634	0.2453	0.2276	0.2257
140058	2	LUDLOW TEL. CO.	0.4141	0.4312	0.4171	0.4189
140061	2	NORTHFIELD TEL. CO.	0.3386	0.3062	0.2773	0.2854
140062	2	PERKINSVILLE TEL. CO.	0.4526	0.4405	0.4200	0.4257
140068	2	TOPSHAM TEL. CO., INC.	0.3204	0.2899	0.3097	0.3212
140069	2	WAITSFIELD/FAYSTON TEL. CO.	0.3668	0.2895	0.2695	0.2676
143331	2	NORTHLAND TELEPHONE COMPANY OF VERMONT	0.3391	0.3144	0.2835	0.2641
145115	1	NEW ENGLAND TELVT	0.2527	0.2346	0.2180	0.2163
147332	2	VERMONT TELEPHONE COMPANY, INC.	0.3767	0.3455	0.3193	0.3444
AVERAGE		VIRGIN ISLANDS	0.1672	0.1672	0.1672	0.1672
643300	2	VIRGIN ISLANDS TELEPHONE CORPORATION	0.1672	0.1672	0.1672	0.1672
AVERAGE		VIRGINIA	0.1737	0.1709	0.1624	0.1622
190217	2	AMELIA TEL. CORP.	0.1058	0.1026	0.0954	0.0960
190233	1	CONTEL OF VA, INC. DBA GTE VA	0.1894	0.1884	0.1744	0.1606
190249	2	ROANOKE & BOTETOURT TEL. CO.	0.1365	0.1421	0.1422	0.1422
190254	2	CENTRAL TEL. CO. OF VA	0.1686	0.1470	0.1470	0.1877
190479	1	GTE SOUTH INC VIRGINIA	0.1122	0.1174	0.1061	0.1030
190567	i	UNITED INTER-MOUNTAIN TEL. COVA	0.1442	0.1554	0.1554	0.1838
193029	2	NEW CASTLE TEL. CO.	0.1201	0.1199	0.1208	0.1058
195040	1	C & P TEL. CO. OF VA	0.1738	0.1714	0.1627	0.1606
1,500.0	•		011750	0.17.1	0.1027	0.1000
AVERAGE		WASHINGTON	0.1694	0.1645	0.1524	0.1425
522400	2	UNITED TELEPHONE CO OF THE NW - WA	0.1780	0.1773	0.1751	0.1727
522404	2	ASOTIN TELEPHONE COMPANY - WA	0.2094	0.2084	0.2109	0.1933
522404	2	CENTURYTEL OF WASHINGTON, INC.	0.1888	0.1880	0.1769	0.1737
522410	2	CENTURYTEL OF COWICHE, INC.	0.1193	0.1218	0.1769	0.1737
522410	2	ELLENSBURG TELEPHONE COMPANY	0.2229	0.1218	0.2082	0.1808
522412	1	GTE NORTHWEST INC WASHINGTON	0.1438	0.1400	0.1320	0.1225
522417	1			0.1400		
	2	HAT ISLAND TELEPHONE COMPANY			0.0000	
522/10	2	HAT ISLAND TELEPHONE COMPANY PEND OREIL I E TELEPHONE COMPANY	0.3333	0.0000	0.0000	1.0000
522418 522419	2	PEND OREILLE TELEPHONE COMPANY	0.3333 0.0000	0.0000 0.0000	0.2745	0.2087
522419	2 2	PEND OREILLE TELEPHONE COMPANY HOOD CANAL TELEPHONE COMPANY	0.3333 0.0000 0.2679	0.0000 0.0000 0.2757	0.2745 0.2553	0.2087 0.2600
522419 522423	2 2 2	PEND OREILLE TELEPHONE COMPANY HOOD CANAL TELEPHONE COMPANY INLAND TELEPHONE COMPANY - WA	0.3333 0.0000 0.2679 0.2244	0.0000 0.0000 0.2757 0.2406	0.2745 0.2553 0.2690	0.2087 0.2600 0.2640
522419 522423 522426	2 2 2 2	PEND OREILLE TELEPHONE COMPANY HOOD CANAL TELEPHONE COMPANY INLAND TELEPHONE COMPANY - WA KALAMA TELEPHONE COMPANY	0.3333 0.0000 0.2679 0.2244 0.2829	0.0000 0.0000 0.2757 0.2406 0.2989	0.2745 0.2553 0.2690 0.2814	0.2087 0.2600 0.2640 0.2652
522419 522423 522426 522427	2 2 2 2 2	PEND OREILLE TELEPHONE COMPANY HOOD CANAL TELEPHONE COMPANY INLAND TELEPHONE COMPANY - WA KALAMA TELEPHONE COMPANY LEWIS RIVER TELEPHONE COMPANY INC.	0.3333 0.0000 0.2679 0.2244 0.2829 0.2080	0.0000 0.0000 0.2757 0.2406 0.2989 0.2143	0.2745 0.2553 0.2690 0.2814 0.2042	0.2087 0.2600 0.2640 0.2652 0.1375
522419 522423 522426 522427 522431	2 2 2 2 2 2	PEND OREILLE TELEPHONE COMPANY HOOD CANAL TELEPHONE COMPANY INLAND TELEPHONE COMPANY - WA KALAMA TELEPHONE COMPANY LEWIS RIVER TELEPHONE COMPANY INC. MASHELL TELECOM INC.	0.3333 0.0000 0.2679 0.2244 0.2829 0.2080 0.1462	0.0000 0.0000 0.2757 0.2406 0.2989 0.2143 0.1344	0.2745 0.2553 0.2690 0.2814 0.2042 0.1432	0.2087 0.2600 0.2640 0.2652 0.1375 0.1436
522419 522423 522426 522427 522431 522437	2 2 2 2 2 2 2 2 2	PEND OREILLE TELEPHONE COMPANY HOOD CANAL TELEPHONE COMPANY INLAND TELEPHONE COMPANY - WA KALAMA TELEPHONE COMPANY LEWIS RIVER TELEPHONE COMPANY INC. MASHELL TELECOM INC. PIONEER TELEPHONE COMPANY	0.3333 0.0000 0.2679 0.2244 0.2829 0.2080 0.1462 0.2412	0.0000 0.0000 0.2757 0.2406 0.2989 0.2143 0.1344 0.2343	0.2745 0.2553 0.2690 0.2814 0.2042 0.1432 0.2095	0.2087 0.2600 0.2640 0.2652 0.1375 0.1436 0.1734
522419 522423 522426 522427 522431 522437 522442	2 2 2 2 2 2 2 2 2 2	PEND OREILLE TELEPHONE COMPANY HOOD CANAL TELEPHONE COMPANY INLAND TELEPHONE COMPANY - WA KALAMA TELEPHONE COMPANY LEWIS RIVER TELEPHONE COMPANY INC. MASHELL TELECOM INC. PIONEER TELEPHONE COMPANY ST. JOHN TELEPHONE CO.	0.3333 0.0000 0.2679 0.2244 0.2829 0.2080 0.1462 0.2412 0.2127	0.0000 0.0000 0.2757 0.2406 0.2989 0.2143 0.1344 0.2343 0.2244	0.2745 0.2553 0.2690 0.2814 0.2042 0.1432 0.2095 0.2046	0.2087 0.2600 0.2640 0.2652 0.1375 0.1436 0.1734 0.1722
522419 522423 522426 522427 522431 522437 522442 522446	2 2 2 2 2 2 2 2 2 2 2 2 2 2 2 2 2 2 2	PEND OREILLE TELEPHONE COMPANY HOOD CANAL TELEPHONE COMPANY INLAND TELEPHONE COMPANY - WA KALAMA TELEPHONE COMPANY LEWIS RIVER TELEPHONE COMPANY INC. MASHELL TELECOM INC. PIONEER TELEPHONE COMPANY ST. JOHN TELEPHONE CO. TENINO TEL. CO.	0.3333 0.0000 0.2679 0.2244 0.2829 0.2080 0.1462 0.2412 0.2127 0.2521	0.0000 0.0000 0.2757 0.2406 0.2989 0.2143 0.1344 0.2343 0.2244	0.2745 0.2553 0.2690 0.2814 0.2042 0.1432 0.2095 0.2046 0.2658	0.2087 0.2600 0.2640 0.2652 0.1375 0.1436 0.1734 0.1722 0.2926
522419 522423 522426 522427 522431 522437 522442 522446 522447	2 2 2 2 2 2 2 2 2 2 2 2 2 2 2 2 2 2 2	PEND OREILLE TELEPHONE COMPANY HOOD CANAL TELEPHONE COMPANY INLAND TELEPHONE COMPANY - WA KALAMA TELEPHONE COMPANY LEWIS RIVER TELEPHONE COMPANY INC. MASHELL TELECOM INC. PIONEER TELEPHONE COMPANY ST. JOHN TELEPHONE CO. TENINO TEL. CO. TOLEDO TELEPHONE COMPANY INC.	0.3333 0.0000 0.2679 0.2244 0.2829 0.2080 0.1462 0.2412 0.2127 0.2521 0.3118	0.0000 0.0000 0.2757 0.2406 0.2989 0.2143 0.1344 0.2343 0.2244 0.3284	0.2745 0.2553 0.2690 0.2814 0.2042 0.1432 0.2095 0.2046 0.2658 0.2106	0.2087 0.2600 0.2640 0.2652 0.1375 0.1436 0.1734 0.1722 0.2926 0.1675
522419 522423 522426 522427 522431 522437 522442 522446 522447 522449	2 2 2 2 2 2 2 2 2 2 2 2 2 2 1	PEND OREILLE TELEPHONE COMPANY HOOD CANAL TELEPHONE COMPANY INLAND TELEPHONE COMPANY - WA KALAMA TELEPHONE COMPANY LEWIS RIVER TELEPHONE COMPANY INC. MASHELL TELECOM INC. PIONEER TELEPHONE COMPANY ST. JOHN TELEPHONE CO. TENINO TEL. CO. TOLEDO TELEPHONE COMPANY INC. CONTEL NORTHWEST INC. DBA GTE SYSTEMS NW-WA	0.3333 0.0000 0.2679 0.2244 0.2829 0.2080 0.1462 0.2412 0.2127 0.2521 0.3118 0.1700	0.0000 0.0000 0.2757 0.2406 0.2989 0.2143 0.1344 0.2343 0.2244 0.3284 0.2268	0.2745 0.2553 0.2690 0.2814 0.2042 0.1432 0.2095 0.2046 0.2658 0.2106 0.1078	0.2087 0.2600 0.2640 0.2652 0.1375 0.1436 0.1734 0.1722 0.2926 0.1675 0.0913
522419 522423 522426 522427 522431 522437 522442 522446 522447 522449 522451	2 2 2 2 2 2 2 2 2 2 2 2 2 2 2 2 2 2 2	PEND OREILLE TELEPHONE COMPANY HOOD CANAL TELEPHONE COMPANY INLAND TELEPHONE COMPANY - WA KALAMA TELEPHONE COMPANY LEWIS RIVER TELEPHONE COMPANY INC. MASHELL TELECOM INC. PIONEER TELEPHONE COMPANY ST. JOHN TELEPHONE CO. TENINO TEL. CO. TOLEDO TELEPHONE COMPANY INC. CONTEL NORTHWEST INC. DBA GTE SYSTEMS NW-WA WESTERN WAHKIAKUM COUNTY TEL COMPANY	0.3333 0.0000 0.2679 0.2244 0.2829 0.2080 0.1462 0.2412 0.2127 0.2521 0.3118 0.1700 0.2414	0.0000 0.0000 0.2757 0.2406 0.2989 0.2143 0.1344 0.2343 0.2244 0.3284 0.2268 0.1293 0.2552	0.2745 0.2553 0.2690 0.2814 0.2042 0.1432 0.2095 0.2046 0.2658 0.2106 0.1078 0.2660	0.2087 0.2600 0.2640 0.2652 0.1375 0.1436 0.1734 0.1722 0.2926 0.1675 0.0913 0.2540
522419 522423 522426 522427 522431 522437 522442 522446 522447 522449 522451 522452	2 2 2 2 2 2 2 2 2 2 2 2 2 2 2 2 2 2 2	PEND OREILLE TELEPHONE COMPANY HOOD CANAL TELEPHONE COMPANY INLAND TELEPHONE COMPANY - WA KALAMA TELEPHONE COMPANY LEWIS RIVER TELEPHONE COMPANY INC. MASHELL TELECOM INC. PIONEER TELEPHONE COMPANY ST. JOHN TELEPHONE CO. TENINO TEL. CO. TOLEDO TELEPHONE COMPANY INC. CONTEL NORTHWEST INC. DBA GTE SYSTEMS NW-WA WESTERN WAHKIAKUM COUNTY TEL COMPANY WHIDBEY TEL. CO.	0.3333 0.0000 0.2679 0.2244 0.2829 0.2080 0.1462 0.2412 0.2127 0.2521 0.3118 0.1700 0.2414 0.2441	0.0000 0.0000 0.2757 0.2406 0.2989 0.2143 0.1344 0.2343 0.2244 0.3284 0.2268 0.1293 0.2552	0.2745 0.2553 0.2690 0.2814 0.2042 0.1432 0.2095 0.2046 0.2658 0.2106 0.1078 0.2660 0.2424	0.2087 0.2600 0.2640 0.2652 0.1375 0.1436 0.1734 0.1722 0.2926 0.1675 0.0913 0.2540 0.2499
522419 522423 522426 522427 522431 522437 522442 522446 522447 522449 522451 522452 522453	2 2 2 2 2 2 2 2 2 2 2 2 2 2 2 2 2 2 2	PEND OREILLE TELEPHONE COMPANY HOOD CANAL TELEPHONE COMPANY INLAND TELEPHONE COMPANY - WA KALAMA TELEPHONE COMPANY LEWIS RIVER TELEPHONE COMPANY INC. MASHELL TELECOM INC. PIONEER TELEPHONE COMPANY ST. JOHN TELEPHONE CO. TENINO TEL. CO. TOLEDO TELEPHONE COMPANY INC. CONTEL NORTHWEST INC. DBA GTE SYSTEMS NW-WA WESTERN WAHKIAKUM COUNTY TEL COMPANY WHIDBEY TEL. CO. YCOM NETWORKS, INC.	0.3333 0.0000 0.2679 0.2244 0.2829 0.2080 0.1462 0.2412 0.2127 0.2521 0.3118 0.1700 0.2414 0.2441 0.1700	0.0000 0.0000 0.2757 0.2406 0.2989 0.2143 0.1344 0.2343 0.2244 0.3284 0.2268 0.1293 0.2552 0.2582 0.1597	0.2745 0.2553 0.2690 0.2814 0.2042 0.1432 0.2095 0.2046 0.2658 0.2106 0.1078 0.2660 0.2424 0.1637	0.2087 0.2600 0.2640 0.2652 0.1375 0.1436 0.1734 0.1722 0.2926 0.1675 0.0913 0.2540 0.2499 0.1600
522419 522423 522426 522427 522431 522437 522442 522446 522447 522449 522451 522452	2 2 2 2 2 2 2 2 2 2 2 2 2 2 2 2 2 2 2	PEND OREILLE TELEPHONE COMPANY HOOD CANAL TELEPHONE COMPANY INLAND TELEPHONE COMPANY - WA KALAMA TELEPHONE COMPANY LEWIS RIVER TELEPHONE COMPANY INC. MASHELL TELECOM INC. PIONEER TELEPHONE COMPANY ST. JOHN TELEPHONE CO. TENINO TEL. CO. TOLEDO TELEPHONE COMPANY INC. CONTEL NORTHWEST INC. DBA GTE SYSTEMS NW-WA WESTERN WAHKIAKUM COUNTY TEL COMPANY WHIDBEY TEL. CO.	0.3333 0.0000 0.2679 0.2244 0.2829 0.2080 0.1462 0.2412 0.2127 0.2521 0.3118 0.1700 0.2414 0.2441	0.0000 0.0000 0.2757 0.2406 0.2989 0.2143 0.1344 0.2343 0.2244 0.3284 0.2268 0.1293 0.2552	0.2745 0.2553 0.2690 0.2814 0.2042 0.1432 0.2095 0.2046 0.2658 0.2106 0.1078 0.2660 0.2424	0.2087 0.2600 0.2640 0.2652 0.1375 0.1436 0.1734 0.1722 0.2926 0.1675 0.0913 0.2540 0.2499
522419 522423 522426 522427 522431 522437 522442 522446 522447 522449 522451 522452 522453 525161	2 2 2 2 2 2 2 2 2 2 2 2 2 2 2 2 2 2 2	PEND OREILLE TELEPHONE COMPANY HOOD CANAL TELEPHONE COMPANY INLAND TELEPHONE COMPANY - WA KALAMA TELEPHONE COMPANY LEWIS RIVER TELEPHONE COMPANY INC. MASHELL TELECOM INC. PIONEER TELEPHONE COMPANY ST. JOHN TELEPHONE CO. TENINO TEL. CO. TOLEDO TELEPHONE COMPANY INC. CONTEL NORTHWEST INC. DBA GTE SYSTEMS NW-WA WESTERN WAHKIAKUM COUNTY TEL COMPANY WHIDBEY TEL. CO. YCOM NETWORKS, INC. PACIFIC NORTHWEST BELL-WASHINGTON	0.3333 0.0000 0.2679 0.2244 0.2829 0.2080 0.1462 0.2412 0.2127 0.2521 0.3118 0.1700 0.2414 0.2441 0.1700 0.1724	0.0000 0.0000 0.2757 0.2406 0.2989 0.2143 0.1344 0.2343 0.2244 0.3284 0.2268 0.1293 0.2552 0.2582 0.1597 0.1679	0.2745 0.2553 0.2690 0.2814 0.2042 0.1432 0.2095 0.2046 0.2658 0.2106 0.1078 0.2660 0.2424 0.1637 0.1554	0.2087 0.2600 0.2640 0.2652 0.1375 0.1436 0.1734 0.1722 0.2926 0.1675 0.0913 0.2540 0.2499 0.1600 0.1455
522419 522423 522426 522427 522431 522437 522442 522446 522447 522449 522451 522452 522453	2 2 2 2 2 2 2 2 2 2 2 2 2 2 2 2 2 2 2	PEND OREILLE TELEPHONE COMPANY HOOD CANAL TELEPHONE COMPANY INLAND TELEPHONE COMPANY - WA KALAMA TELEPHONE COMPANY LEWIS RIVER TELEPHONE COMPANY INC. MASHELL TELECOM INC. PIONEER TELEPHONE COMPANY ST. JOHN TELEPHONE CO. TENINO TEL. CO. TOLEDO TELEPHONE COMPANY INC. CONTEL NORTHWEST INC. DBA GTE SYSTEMS NW-WA WESTERN WAHKIAKUM COUNTY TEL COMPANY WHIDBEY TEL. CO. YCOM NETWORKS, INC.	0.3333 0.0000 0.2679 0.2244 0.2829 0.2080 0.1462 0.2412 0.2127 0.2521 0.3118 0.1700 0.2414 0.2441 0.1700	0.0000 0.0000 0.2757 0.2406 0.2989 0.2143 0.1344 0.2343 0.2244 0.3284 0.2268 0.1293 0.2552 0.2582 0.1597	0.2745 0.2553 0.2690 0.2814 0.2042 0.1432 0.2095 0.2046 0.2658 0.2106 0.1078 0.2660 0.2424 0.1637	0.2087 0.2600 0.2640 0.2652 0.1375 0.1436 0.1734 0.1722 0.2926 0.1675 0.0913 0.2540 0.2499 0.1600

		BY STUDY AREA				
SACODE	TYPE	NAME	1995	1996	1997	1998
200250	2	HARDY TEL CO	0.2210	0.2427	0.2200	0.2420
200259	2	HARDY TEL. CO.	0.2310	0.2427	0.2308	0.2439
200267	2	ARMSTRONG TEL. CO.	0.1480	0.1469	0.1503	0.1560
200271	2	CITIZENS MOUNTAIN STATE TEL. CO.	0.1639	0.1930	0.1743	0.2603
204338	2	CITIZENS UTILITIES CO. DBA CITIZENS OF W VA	0.1277	0.1876	0.2661	0.2632
204339	2	CITIZENS UTILITIES CO. DBA CITIZENS OF W VA	0.1844	0.2035	0.1586	0.2086
205050	1	C & P TEL. CO. OF W VA	0.1453	0.1472	0.1340	0.1297
AVERAGE		WISCONSIN	0.1394	0.1384	0.1375	0.1349
330841	2	CENCOM OF WISCONSIN INC DBA PTI COMMUNICATION	0.1631	0.1702	0.1654	0.1751
330844	2	BADGER TELECOM, INC.	0.0000	0.1702	0.0000	0.1731
330855	2	BRUCE TEL. CO., INC.	0.1565	0.1538	0.1736	0.1515
330857	2	CASCO TEL. CO.	0.1303	0.1336	0.1750	0.0954
330857	2	CENTRAL STATE TEL. CO.	0.0716	0.0733	0.0833	0.0934
330859						0.2821
	2 2	CHEQUAMEGON TEL. COOP., INC.	0.2540	0.2893	0.2694	
330870		CRANDON TEL. CO.	0.1172	0.1176	0.1086	0.1086
330877	2	CENTURY TEL. OF FAIRWATER-BRANDON-ALTO, INC.	0.1045	0.0981	0.1039	0.0960
330884	2	CENTURY TELEPHONE OF FORESTVILLE, INC.	0.1087	0.1208	0.1068	0.1151
330886	1	GTE NORTH INC WISCONSIN	0.1344	0.1347	0.1363	0.1353
330891	2	HEADWATERS TEL. CO.	0.1641	0.1716	0.1954	0.1954
330895	2	CENTURY TEL. OF WISCONSIN, INC.	0.1770	0.1724	0.1682	0.1709
330898	2	CENTURY TEL. OF LARSEN-READFIELD, INC.	0.1094	0.1122	0.1369	0.1401
330908	2	MARQUETTE-ADAMS TEL. COOP. INC.	0.2378	0.2322	0.1642	0.1561
330909	2	MIDWAY TEL. CO.	0.1411	0.1402	0.1381	0.1370
330910	2	MILLTOWN MUTUAL TEL. CO.	0.2437	0.2038	0.2225	0.1819
330912	2	FRONTIER COMM. OF MONDOVI, INC.	0.1252	0.1353	0.1266	0.1537
		WISCONSIN (CONT.)	0.4044	0.1001	0.4000	0.1001
330913	2	CENTURY TEL. OF MONROE COUNTY, INC.	0.1912	0.1906	0.1898	0.1934
330916	2	MOUNT HOREB TEL. CO.	0.1892	0.1888	0.1880	0.1878
330917	2	MOUNT VERNON TEL. CO.	0.1583	0.1273	0.1646	0.1798
330920	2	NIAGARA TEL. CO.	0.2995	0.2829	0.2988	0.4049
330922	2	CENTURYTEL OF THE MIDWEST-WI/NORTHWEST	0.1340	0.1577	0.1596	0.1680
330924	2	CENTURYTEL OF THE MIDWEST-KENDALL, INC.	0.0000	0.0000	0.0000	0.0000
330931	2	CENTURY TEL. OF SOUTHERN WISCONSIN, INC.	0.1421	0.1458	0.1497	0.1359
330934	2	CENTURYTEL OF THE MIDWEST-WI/PLATTEVILLE	0.1626	0.1653	0.1665	0.1589
330936	2	INDIANHEAD TEL. CO.	0.2304	0.2082	0.1957	0.1802
330937	2	PRICE COUNTY TEL. CO.	0.2310	0.2225	0.2225	0.1556
330940	2	RHINELANDER TEL. CO.	0.1747	0.1828	0.1931	0.1931
330941	2	RIB LAKE TEL. CO.	0.1599	0.1531	0.1561	0.1561
330950	2	CENTURY TEL. OF NORTHWEST WISCONSIN, INC.	0.2611	0.2552	0.2609	0.2693
330952	2	SOUTHEAST TEL. CO. OF WIS., INC.	0.1457	0.1621	0.1743	0.1835
330956	2	CENTURY TEL. OF NORTHERN WISCONSIN, INC.	0.1901	0.1897	0.1824	0.2001
330958	2	TENNEY TEL. CO.	0.1840	0.2125	0.2120	0.1954
330959	2	CENTURYTEL OF MIDWEST-WI/THORP	0.1243	0.1343	0.1324	0.1572
330963	2	UTELCO, INC	0.1466	0.1546	0.1570	0.1567
330964	2	FRONTIER COMM. OF WISCONSIN, INC.	0.1360	0.1418	0.1522	0.1416
330973	2	WITTENBERG TEL. CO.	0.1437	0.1154	0.1123	0.0907
330974	2	WOOD COUNTY TEL. CO.	0.1526	0.1531	0.1531	0.1531
335220	1	WISCONSIN BELL	0.1369	0.1350	0.1336	0.1301
AVERAGE		WYOMING	0.2739	0.2744	0.2679	0.2711
511595	2	UNITED TELEPHONE CO. OF THE WEST-WY	0.2886	0.2986	0.2986	0.3149
512251	2	RANGE TEL. COOPERATIVE INCWY	0.3129	0.3104	0.2875	0.2641
512289	2	CHUGWATER TELEPHONE COMPANY	0.3317	0.3316	0.3240	0.3012
512290	2	ALL WEST COMMUNICATIONS-WY	0.4005	0.3951	0.3910	0.3910
512291	2	DUBOIS TELEPHONE EXCHANGE INC.	0.3797	0.3683	0.3731	0.3481
512295	2	SILVER STAR TEL. CO WY	0.3894	0.3346	0.3002	0.2802
512296	2	TRI-COUNTY TEL. ASSN. INCWY	0.2708	0.2705	0.2775	0.2828
512297	2	UNION TELEPHONE CO.	0.3200	0.3362	0.3097	0.3315
512299	2	CENTURYTEL OF WYOMING, INC.	0.3582	0.3702	0.3407	0.3268
515108	1	MOUNTAIN BELL-WYOMING	0.2677	0.2680	0.2631	0.2679
AVERAGE		TIER 1 COST COMPANIES	0.1486	0.1483	0.1436	0.1376
AVERAGE		TIER 2 COST COMPANIES	0.1719	0.1735	0.1719	0.1767
AVERAGE		ALL COST COMPANIES	0.1497	0.1496	0.1450	0.1395
AVERAGE		AVERAGE SCHEDULE COMPANIES	0.1719	0.1735	0.1719	0.1767
AVERAGE		TOTAL INDUSTRY	0.1501	0.1500	0.1454	0.1401

		BY STUDY AREA				
SACODE	TYPE	NAME	1995	1996	1997	1998
		ALABAMA				
250281	2	CONTEL OF THE SOUTH, INC AL	0.1248	0.1314	0.1382	0.1303
250282	2	BLOUNTSVILLE TEL. CO., INC.	0.2791	0.2495	0.2015	0.3304
250284	2	BUTLER TEL. CO., INC.	0.3986	0.4176	0.4330	0.4317
250290	2	FARMERS TEL COOP INC - ALABAMA	0.0000	0.0000	0.0000	0.0987
250293	1	GTE SOUTH INC ALABAMA	0.1526	0.1536	0.1485	0.1394
250296	2	GOSHEN TEL. CO.	0.3746	0.3527	0.3821	0.3755
250297	2	GROVE HILL TEL. CORP.	0.3358	0.3777	0.3312	0.3714
250298	2	GULF TEL. COAL	0.5334	0.5390	0.5635	0.5639
250299	2	HAYNEVILLE TEL. CO., INC.	0.0000	0.3450	0.3749	0.3626
250300	2	HOPPER TEL. CO., INC.	0.3989	0.4043	0.4575	0.1057
250302	2	ALLTEL ALABAMA	0.2623	0.2623	0.2568	0.2503
250304	2	MILLRY TEL. CO., INC.	0.4135	0.4394	0.4223	0.1491
250305	2	MON-CRE TEL. COOP. INC.	0.5634	0.5187	0.3227	0.1192
250306	2	FRONTIER COMM. OF AL, INC.	0.3939	0.4096	0.4121	0.4055
250314	2	PEOPLES TEL. CO.	0.3404	0.3381	0.3597	0.3574
250315	2	PINE BELT TEL. CO.	0.3153	0.3603	0.4251	0.1553
250316	2	RAGLAND TEL. CO.	0.2736	0.1788	0.2221	0.1916
250318	2	FRONTIER COMM. OF THE SOUTH, INC.	0.6207	0.5562	0.5636	0.5540
255181	1	SOUTH CENTRAL BELL-AL	0.1104	0.1081	0.1038	0.0967
		ALASKA				
613000	2	ALASKA COMMUNICATIONS SYSTEMS, INC. D/B/A ATU	0.1687	0.1746	0.2461	0.2505
613001	2	ARCTIC SLOPE TEL. ASSOCIATION COOP.INC.	0.8500	0.8500	0.8500	0.8500
613002	2	BETTLES TELEPHONE CO. INC.	0.0000	0.8500	0.8500	0.8500
613003	2	BRISTOL BAY TELEPHONE COOP. INC.	0.8500	0.8500	0.8500	0.8500
613004	2	BUSH-TELL INC.	0.3915	0.4688	0.5365	0.5385
613006	2	COPPER VALLEY TEL. COOP. INC.	0.7643	0.8025	0.8500	0.8176
613007	2	CORDOVA TELEPHONE COOPERATIVE, INC.	0.8500	0.8500	0.8500	0.8500
613008	2	FAIRBANKS MUNICIPAL UTILITIES SYSTEM	0.3215	0.2797	0.2436	0.2599
613009	2	GTE ALASKA INCORPORATED	0.5069	0.5069	0.3837	0.4576
613010	2	GLACIER STATE TELEPHONE COMPANY	0.3998	0.3830	0.3968	0.3987
613011	2	INTERIOR TELEPHONE COMPANY INC.	0.8500	0.8500	0.8500	0.8500
613012	2	JUNEAU & DOUGLAS TELEPHONE COMPANY	0.5324	0.4268	0.4355	0.4399
613013	2	KETCHIKAN PUBLIC UTILITIES	0.8500	0.8500	0.8198	0.7803
613015	2	MATANUSKA TELEPHONE ASSOC., INC.	0.3494	0.3749	0.3403	0.3431
613016	2	MUKLUK TEL. COMPANY, INC.	0.4828	0.5497	0.6673	0.7039
613018	2	NUSHAGAK TELEPHONE COOPERATIVE, INC.	0.5840	0.6315	0.6389	0.6358
613019	2	OTZ TELEPHONE COOPERATIVE, INC.	0.5945	0.7023	0.7359	0.7526
613020	2	SITKA TELEPHONE COMPANY	0.6393	0.6499	0.6763	0.6689
613022	2	TELEPHONE UTILITIES OF ALASKA	0.8500	0.8500	0.8500	0.8500
613023	2	UNITED UTILITIES INC.	0.2587	0.2579	0.3025	0.2775
613025	2	YUKON TELEPHONE COMPANY, INC.	0.7697	0.8031	0.8500	0.8500
613028	2	SUMMIT TEL & TEL CO OF ALASKA	0.8500	0.8500	0.8500	0.8500
452160		ARIZONA	0.0000	0.0000	0.4566	0.1071
452169	2	SAN CARLOS APACHE TELECOMM. UTILITY, INC.	0.0000	0.0000	0.4766	0.1971
452171	2	ARIZONA TEL. CO.	0.8500	0.8500	0.8500	0.8500
452172	2	CITIZENS UTILITIES RURAL COMPANY INC.	0.3873	0.3766	0.2651	0.5149
452173	2	PAPAGO TRIBAL UTILITY AUTHORITY	0.4068	0.4134	0.4174	0.4147
452174	2	SOUTHWESTERN TEL. CO.	0.8500	0.8500	0.8500	0.8500
452175	2	CENTURY TELEPHONE OF SOUTHWEST, INCAZ	0.8028	0.8500	0.7611	0.8334
452176 452179	2 2	VALLEY TELEPHONE COOPERATIVE INC-AZ GILA RIVER TELECOMMUNICATIONS, INC.	0.8500 0.4622	0.8500 0.4443	0.7568 0.5290	0.8500 0.1980
452179	2	ACCIPITER COMMUNICATIONS, INC.	0.4622	0.0000	0.3290	0.5439
452200	2	FORT MOJAVE TELECOMMUNICATIONS, INC.	0.8500	0.8500	0.8500	0.4039
452226	2	MIDVALE TELEPHONE EXCHANGE, INCARIZONA	0.8300	0.8300	0.8300	0.7423
452302	1	CONTEL OF CALIFORNIA - ARIZONA	0.8500	0.8500	0.8500	0.8500
453334	2	TABLE TOP TELEPHONE COMPANY, INC.	0.8500	0.8500	0.8500	0.3250
454426	2	CITIZENS UTILITIES CO. DBA CITIZENS-ARIZONA	0.4074	0.5932	0.8500	0.6712
454449	1	NAVAJO COMMUNICATIONS CO INC-AZ	0.8500	0.8500	0.8328	0.8500
455101	1	MOUNTAIN BELL-ARIZONA	0.1960	0.1948	0.1829	0.1803
433101	1	MOCIVITAIN BEEE MAZONA	0.1700	0.1740	0.102)	0.1003
		ARKANSAS				
401691	2	ALLTEL ARKANSAS, INC.	0.1701	0.1684	0.1534	0.1476
401692	2	ARKANSAS TELEPHONE COMPANY	0.6164	0.6114	0.5737	0.6141
401697	2	CENTRAL ARKANSAS TEL. COOP INC.	0.3741	0.4707	0.4372	0.4762
401698	2	CLEVELAND CTY TEL. CO.	0.2129	0.2600	0.2494	0.2569
401699	2	DECATUR TELEPHONE CO INC- ARKANSAS	0.7051	0.6361	0.5723	0.5901
401702	2	SOUTH ARKANSAS TEL. CO.,INC.	0.4124	0.4449	0.5356	0.5039
401705	2	CENTURY TELEPHONE OF ARKANSAS, INC.	0.5557	0.5520	0.5311	0.5395
401709	2	MADISON COUNTY TEL. CO. INC.	0.5469	0.4230	0.4681	0.3993
401711	2	CENTURY TELEPHONE OF MOUNTAIN HOME, INC.	0.6729	0.4987	0.4648	0.4818
		ARKANSAS (CONT.)				
401713	2	NORTHERN ARKANSAS TEL. CO.,INC.	0.8193	0.7699	0.7350	0.7455
401720	2	CENTURY TELEPHONE OF REDFIELD, INC.	0.4751	0.5262	0.3938	0.4750
401724	2	SOUTHWEST ARKANSAS TEL. COOP. INC.	0.4356	0.4596	0.4018	0.4504
401726	2	TRI-COUNTY TEL. CO. INCAR	0.4540	0.4367	0.4414	0.4341

		BY STUDY AREA				
CACODE	TVDE		1005	1996	1007	1998
SACODE	LIPE	NAME	1995	1990	1997	1998
401727	2	CENTURY TELEPHONE OF SOUTH ARKANSAS, INC.	0.6297	0.6647	0.6301	0.6633
401729	2	WALNUT HILL TELEPHONE COMPANY	0.5734	0.6203	0.6007	0.5920
401730	2	CONTEL OF AR, INC. DBA GTE ARKANSAS	0.1753	0.1608	0.1598	0.1616
401733	2	YELCOT TEL. CO.,INC.	0.6111	0.6112	0.6112	0.5282
401734	2	YELL COUNTY TELEPHONE COMPANY	0.4863	0.6297	0.6363	0.6168
401790	2	CONTEL KS DBA GTE SYSTEMS OF ARKANSAS	0.3716	0.2801	0.3204	0.3465
402080	1	GTE SOUTHWEST INC ARKANSAS	0.1443	0.1455	0.1445	0.1412
403031	2	SCOTT COUNTY TELEPHONE COMPANY	0.8500	0.8500	0.8500	0.8500
405211	1	SOUTHWESTERN BELL-ARKANSAS	0.1531	0.1551	0.1522	0.1459
		CALIFORNIA				
542301	2	CALAVERAS TELEPHONE COMPANY	0.3376	0.3059	0.3113	0.3181
542302	1	CONTEL OF CALIFORNIA - CALIFORNIA	0.1348	0.1352	0.1350	0.1345
542308	2	CITIZENS UTILITIES CO. OF CALIF.	0.1496	0.2142	0.2488	0.1638
542306		CAL ODE TELEPHONE GO				
542311	2	CAL-ORE TELEPHONE CO.	0.8500	0.8099	0.7482	0.8150
542313	2	DUCOR TELEPHONE COMPANY	0.3860	0.4210	0.3191	0.3703
542315	2	EVANS TELEPHONE COMPANY	0.3427	0.2969	0.2962	0.3095
542318	2	FORESTHILL TELEPHONE COMPANY	0.4601	0.4768	0.5052	0.4764
542319	1	GENERAL TEL CO OF CALIFORNIA	0.1043	0.1045	0.1027	0.0990
542321	2	HAPPY VALLEY TELEPHONE COMPANY	0.3478	0.3458	0.4062	0.3504
542322	2	HORNITOS TELEPHONE COMPANY	0.5430	0.5946	0.5773	0.5633
542323	2	WINTERHAVEN TELEPHONE COMPANY	0.8500	0.8500	0.8500	0.8500
542324	2	KERMAN TELEPHONE COMPANY	0.2015	0.2146	0.2455	0.2425
542332	2	THE PONDEROSA TELEPHONE COMPANY	0.3847	0.3854	0.3932	0.3904
542334	2	ROSEVILLE TELEPHONE COMPANY	0.1170	0.1179	0.1368	0.1807
542338	2	SIERRA TELEPHONE COMPANY, INC.	0.3072	0.3120	0.3196	0.2395
542339	2	THE SISKIYOU TELEPHONE CO.	0.4816	0.4787	0.5215	0.4850
542343	2	THE VOLCANO TELEPHONE COMPANY	0.4337	0.4282	0.3857	0.3439
542344	1	WEST COAST TEL. CO. OF CALIFORNIA	0.5413	0.5131	0.5040	0.5020
542346	2	PINNACLES TELEPHONE COMPANY	0.5620	0.6876	0.6167	0.6564
543402	2	CITIZENS TELECOMMUNICATIONS OF GOLDEN STATE	0.3721	0.3400	0.4247	0.4483
544342	2	CITIZENS TELECOMMUNICATIONS CO. OF TUOLUMNE	0.2777	0.2620	0.4478	0.3872
545170	1	PACIFIC BELL	0.1144	0.1135	0.1219	0.1101
		COLORADO				<u>.</u>
461835	2	SUNFLOWER TELEPHONE CO.,INC CO	0.6693	0.6942	0.8170	0.7618
462181	2	BIJOU TEL COOPERATIVE ASSOC. INC	0.6711	0.6659	0.6757	0.6692
462182	2	BLANCA TELEPHONE CO.	0.8446	0.8312		0.8044
					0.8228	
462184	2	DELTA COUNTY TELE-COMM INC.	0.6488	0.6447	0.6293	0.6340
462185	2	CENTURYTEL OF EAGLE, INC.	0.2465	0.2414	0.2224	0.2217
462186	2	EASTERN SLOPE RURAL TEL ASSN INC	0.6605	0.7095	0.7186	0.7104
462187	2	EL PASO COUNTY MUTUAL TEL CO	0.5231	0.5273	0.5070	0.5153
462188	2	FARMERS TEL CO, INC COLORADO	0.7855	0.7889	0.7789	0.8096
462190	2	HAXTUN TELEPHONE COMPANY	0.8500	0.8500	0.8500	0.7465
462192	2	BIG SANDY TELECOM INC.	0.4648	0.4767	0.4349	0.4607
462193	2	NUCLA-NATURITA TEL. CO.	0.6115	0.6784	0.6430	0.6481
462194	2	NUNN TEL. COMPANY	0.7836	0.7193	0.7395	0.7177
462195	2	SOUTH PARK TELEPHONE COMPANY	0.0000	0.0000	0.0000	0.8137
462196	2	PEETZ COOP, TEL, CO.	0.8449	0.8170	0.7761	0.8180
462199	2	PLAINS COOPERATIVE TEL. ASSOC. INC.	0.4870	0.4593	0.4754	0.4366
462201	2	RICO TEL. CO.	0.8500	0.8500	0.8500	0.3766
462202	2	ROGGEN TELEPHONE COOPERATIVE CO.	0.8325	0.8153	0.8475	0.7423
462203	2	THE RYE TELEPHONE CO. INC.	0.6687	0.6484	0.7184	0.6616
462204	2	COLUMBINE ACQ CORP DBA COLUMBINE TELECOM CO	0.8500	0.8222	0.8332	0.7946
462207	2	STRASBURG TEL. CO.	0.6197	0.7026	0.6890	0.6971
462208	2	CENTURY TELEPHONE OF COLORADO, INC.	0.8500	0.8500	0.8500	0.8500
		· · · · · · · · · · · · · · · · · · ·				
462209	2	WIGGINS TEL. ASSOC.	0.5444	0.5373	0.4672	0.4938
465102	1	MOUNTAIN BELL-COLORADO	0.1987	0.1976	0.1903	0.1811
		CONNECTICUT		•		
135200	1	SOUTHERN NEW ENGLAND TEL.	0.2013	0.2008	0.1952	0.1938
155200	•	TO THE RESERVE TO THE TENTON OF THE TENTON O	0.2013	0.2000	5.1752	0.1/50
		DELAWADE				
		DELAWARE DELAWARE		0.220	0.212	0.2100
565010	1	DIAMOND STATE TEL. CO.	0.2188	0.2296	0.2171	0.2189
		DISTRICT OF COLUMBIA				
575020	1	C & P TELEPHONE COMPANY OF WA D.C.	0.2027	0.2038	0.1918	0.1979
373020	1	CWI IEEE HOLE COMPANION WAD.C.	0.2021	0.2030	0.1710	0.1717
		ELODIDA				
6105		FLORIDA	A 4 = =	0.107		0.1500
210291	2	FLORALA TELEPHONE COMPANY- FLORIDA	0.4607	0.4856	0.4540	0.4538
210318	2	FRONTIER COMM. OF THE SOUTH-FL	0.2917	0.3102	0.3090	0.3094
210328	1	GTE FLORIDA INCORPORATED	0.1652	0.1608	0.1553	0.1481
210329	2	GTC, INC.(GULF)	0.3484	0.3312	0.3249	0.3354
	2	VISTA-UNITED TELECOMM. SYSTEMS	0.7841		0.6257	0.5354
210330				0.6758		
210331	2	INDIANTOWN TEL. SYSTEM	0.6486	0.7241	0.7289	0.7349
210335	2	NORTHEAST FLORIDA TEL. CO., INC.	0.2928	0.2972	0.2848	0.3167
210336	2	ALLTEL FLORIDA INC.	0.1399	0.1445	0.1426	0.1401
210338	2	QUINCY TEL. COFL DIV.	0.1962	0.1918	0.2232	0.3184
210330	2	VOLUCT TED. CO. TE DIT.	0.1702	0.1710	0.2232	0.5104

		BY STUDY AR	EA			
CACODE	TVDE			1006	1007	1000
SACODE	TYPE	NAME	1995	1996	1997	1998
210339	2	GTC, INC.(ST. JOSEPH)	0.3186	0.3194	0.2970	0.3002
210341	1	SPRINT-FLORIDA, INCORPORATED	0.1922	0.1991	0.1882	0.1428
215191	1	SOUTHERN BELL-FL	0.1564	0.1543	0.1425	0.1280
		GEORGIA				
220338	2	QUINCY TEL. COGA DIV.	0.4728	0.4993	0.5028	0.5141
220344	2	ALMA TEL. CO., INC.	0.2794	0.3050	0.3012	0.3027
220347	2	BRANTLEY TEL. CO., INC.	0.3596	0.3591	0.3637	0.3543
220348	2	BULLOCH CNTY. RURAL TEL. COOP., INC.	0.3821	0.3421	0.3807	0.3536
220351	2	CAMDEN TEL & TEL CO INC - GEORGIA	0.7407	0.7397	0.5902	0.5834
220354	2	CHICKAMAUGA TEL. CORP.	0.2023	0.2102	0.1809	0.1987
220355	2	CITIZENS TEL. CO., INCGA	0.3125	0.3348	0.3649	0.3376
220356	2	COASTAL UTILITIES INC	0.5985	0.5976	0.5873	0.5849
220357	2	ALLTEL GEORGIA INC.	0.1186	0.1145	0.1084	0.1145
220358	2	DARIEN TEL. CO., INC.	0.4812	0.4616	0.4206	0.4669
220360	2	ELLIJAY TEL. CO.	0.3172	0.2840	0.3037	0.2963
220362	2	FAIRMOUNT TELEPHONE CO. INC.	0.5443	0.6098	0.2430	0.5009
220368	2	HART TEL. CO.	0.0000	0.0000	0.4603	0.4226
220369	2	COMSOUTH TELECOMMUNICATIONS, INC.	0.3756	0.3825	0.3819	0.4160
220309	2	INTERSTATE TEL. CO.	0.2803	0.3522	0.4292	0.3856
220376	2	PEMBROKE TEL. CO., INC.	0.0000	0.0000	0.1725	0.1990
220377	2	PINELAND TEL. COOP.	0.2356	0.2628	0.3236	0.3146
220378	2	PLANTERS RURAL TEL. COOP INC.	0.0000	0.2805	0.3505	0.3005
220379	2	PLANT TEL. CO.	0.3818	0.3816	0.3310	0.3936
220381	2	PUBLIC SERVICE TEL. CO.	0.2389	0.2047	0.2257	0.2262
220386	2	STANDARD TEL. CO.	0.1719	0.1723	0.1730	0.1981
220392	2	WAVERLY HALL TEL. CO., INC.	0.4645	0.4385	0.4486	0.4465
220394	2	WILKES TEL & ELECTRIC CO.	0.2768	0.2944	0.3318	0.3098
223036	1	GEORGIA ALLTEL TELECOM	0.2708	0.1566	0.1381	0.1337
223030	1	ALLTEL GEORGIA COMMUNICATIONS CORP.		0.1303	0.1381	0.1357
			0.1260			
225192	1	SOUTHERN BELL-GA	0.1425	0.1361	0.1356	0.1168
		GUAM				
663800	2	GUAM TELEPHONE AUTHORITY	0.0000	0.0000	0.1085	0.1089
		HAWAII				
623021	2	SANDWICH ISLES COMMUNICATIONS, INC.	0.0000	0.0000	0.0000	0.1252
623100	1	GTE HAWAIIAN TEL. CO. INC.	0.1323	0.1326	0.1343	0.1329
623205	2	TELHAWAII, INC.	0.0000	0.0000	0.0000	0.7242
		IDAHO				
472213	2	ALBION TEL. CO. INC.	0.8500	0.8500	0.8500	0.8500
472215	2	CAMBRIDGE TEL. CO.,INCID	0.8500	0.8500	0.8500	0.8500
472218	2	CUSTER TEL. COOPERATIVE INC.	0.8500	0.8500	0.8500	0.8500
472220	2	FILER MUTUAL TELEPHONE COMPANY - ID	0.8500	0.8500	0.6388	0.8500
472222	2	FREMONT TELCOM CO.	0.0000	0.3217	0.8500	0.8500
472223	2	CENTURYTEL OF THE GEM STATE - ID	0.8500	0.8500	0.8500	0.8500
472225	2	CENTURY TELEPHONE OF IDAHO	0.8500	0.8500	0.8500	0.8500
472226	2	MIDVALE TEL. EXCH. INC.	0.8500	0.8500	0.8500	0.2902
472230	2	POTLATCH TELEPHONE COMPANY INC.	0.8500	0.8500	0.8500	0.8500
472231	2	PROJECT MUTUAL TEL. COOP. ASSN.	0.4338	0.4112	0.4153	0.1151
472232	2	DIRECT COMMUNICATIONS ROCKLAND, INC.	0.8134	0.3307	0.8500	0.8500
472233	2	RURAL TELEPHONE COMPANY - ID	0.8500	0.8500	0.8500	0.8500
472234	2	TROY TELEPHONE COMPANY	0.8500	0.8500	0.8500	0.8500
472295	2	SILVER STAR TEL. CO. INCID	0.8500	0.8500	0.8500	0.8500
472416	1	GTE NORTHWEST INC IDAHO	0.2734	0.2814	0.2668	0.2510
472423	2	INLAND TELEPHONE COMPANY - ID	0.8500	0.8500	0.7756	0.7255
474427	2	CITIZENS TELECOMMUNICATIONS COMPANY OF IDAHO	0.5077	0.7170	0.6417	0.5236
475103	1	MOUNTAIN BELL-IDAHO	0.2170	0.2097	0.1915	0.1862
475162	1	PACIFIC NORTHWEST BELL-IDAHO	0.4200	0.3976	0.3580	0.3543
		********				
240070		ILLINOIS	=.=	0.5.50	0.5004	0.2221
340978	2	ALHAMBRA-GRANTFORK TEL. CO.	0.4795	0.5653	0.5804	0.2321
340984	2	CASS COUNTY TEL. CO.	0.4715	0.5450	0.5632	0.1799
340985	2	CENTRAL TEL. CO. OF IL	0.1839	0.1839	0.1839	0.0000
341003	2	EGYPTIAN TEL. COOP. ASSN.	0.6700	0.6593	0.5182	0.6123
341004	2	EL PASO TEL. CO.	0.5553	0.5503	0.5605	0.2825
341009	2	C-R TEL. CO.	0.5037	0.5037	0.5037	0.5038
341011	2	FRONTIER COMM. OF LAKESIDE, INC.	0.6678	0.6880	0.5722	0.1512
341012	2	FLAT ROCK MUTUAL TELEPHONE COMPANY	0.5815	0.6524	0.6053	0.6993
341015	1	GTE NORTH INC ILLINOIS	0.1289	0.1373	0.1355	0.1296
341020	2	GRAFTON TEL. CO.	0.6011	0.6241	0.5809	0.2564
341020	2	GRIDLEY TEL. CO.	0.5785	0.5977	0.5773	0.5966
341025	2	SHAWNEE TEL. CO.		0.5027	0.5699	0.2236
		SHAWNEE IEL. CO.	0.4595	U3U4 /	บากฯฯ	U 7.7.3D
		HADDISONVII I E TEL CO	0.0000			
341026	2	HARRISONVILLE TEL. CO.	0.0000	0.5517	0.5727	0.2137
341026		HARRISONVILLE TEL. CO. HOME TEL. COST. JACOB	0.0000 0.5537			

		F	BY STUDY AREA				
CACODE	TVDE		31 510511111111	1005	1006	1007	1000
SACODE	LIPE	NAME		1995	1996	1997	1998
341036	1	CONTEL OF IL, INC. DBA GTE IL		0.1615	0.1625	0.1629	0.1595
341037	2	ILLINOIS CONS. TEL. CO.		0.1761	0.1751	0.1751	0.1751
341038	2	FRONTIER COMM. OF ILLINOIS, INC.		0.5248	0.6013	0.6451	0.1856
341043	2	LA HARPE TEL. CO.		0.5802	0.5764	0.5728	0.5894
341045	2	LEAF RIVER TEL. CO.		0.7908	0.8119	0.8500	0.2954
341048	2	MCNABB TEL. CO.		0.5246	0.6270	0.5437	0.6500
341049	2	MADISON TEL. CO.		0.5690	0.5831	0.6333	0.5871
	2						
341055		FRONTIER COMMMIDLAND, INC.		0.7274	0.7831	0.8500	0.2417
341057	2	GALLATIN RIVER COMMUNICATIONS L.L.C.		0.0000	0.0000	0.0000	0.0000
341058	2	MONTROSE MUTUAL TEL. CO.		0.4338	0.4591	0.4591	0.4591
341060	2	MOULTRIE INDEPENDENT TEL. CO.		0.4355	0.4810	0.6360	0.8017
341061	2	FRONTIER COMM. OF MT. PULASKI, INC.		0.8500	0.8500	0.4787	0.1459
341065	2	ODIN TEL. EXCHANGE, INC.		0.4914	0.4944	0.5871	0.5075
341066	2	ONEIDA TEL. EXCHANGE		0.5292	0.5586	0.5586	0.5638
341067	2	FRONTIER COMM. OF ORION, INC.		0.5828	0.5721	0.5660	0.5682
341073	2	FRONTIER COMMPRAIRIE, INC.		0.5174	0.5186	0.4999	0.1695
341079	2	FRONTIER COMMSCHUYLER, INC.		0.7148	0.6571	0.7037	0.2334
	2						
341088		WABASH TEL. COOP., INC.		0.4005	0.4548	0.4548	0.1516
341091	2	WOODHULL COMMUNITY TEL. CO.		0.5779	0.5815	0.6034	0.5888
341093	2	YATES CITY TEL. CO.		0.0000	0.5128	0.5514	0.5152
343035	2	GTE SOUTH INC ILLINOIS		0.3176	0.3180	0.3250	0.3309
345070	1	ILLINOIS BELL TEL CO		0.1433	0.1484	0.1574	0.1607
3-3010	1	ILEIT (OID BELLE TELL CO		U.1733	0.1707	0.13/4	0.1007
		DIDIANA					
		INDIANA					
320742	2	BLOOMINGDALE HOME TEL. CO. INC.		0.4926	0.5181	0.4477	0.5121
320747	2	CENTRAL INDIANA TEL. CO., INC.		0.4200	0.3877	0.3973	0.3990
320753	$\frac{2}{2}$	CLAY CTY RURAL TEL. COOP. INC.		0.5919	0.5924	0.6253	0.5799
320759	2	DAVIESS-MARTIN CTY RURAL TEL CORP		0.2940	0.2558	0.2450	0.2531
320772	1	GTE NORTH INC INDIANA		0.1453	0.1474	0.1459	0.1374
320776	2	COMM. CORP. OF INDIANA		0.4003	0.4012	0.4048	0.3530
320779	2	CONTEL OF INDIANA, INC.		0.1749	0.1741	0.1650	0.1679
320788	2	MERCHANTS & FARMERS TEL. CO.		0.6131	0.5022	0.4683	0.4505
320797	2	NEW PARIS TEL., INC.		0.6210	0.6136	0.5996	0.6063
320800	2	NORTHWESTERN INDIANA TEL. CO. INC.		0.5387	0.5706	0.5813	0.5471
320801	2	CENTURY TELEPHONE OF ODON, INC.		0.3895	0.3787	0.3863	0.3755
320819	2	SOUTHEASTERN IND. RURAL TEL. COOP INC.		0.5179	0.5177	0.5194	0.5179
320828	$\frac{2}{2}$				0.4344		
		FRONTIER COMM. OF THORNTOWN, INC.		0.4367		0.4429	0.1605
320832	1	UNITED TEL. CO. OF INDIANA, INC.		0.1685	0.1686	0.1686	0.2142
323034	1	CONTEL OF SOUTH, INC. DBA GTE SYSTEMS	OF IN	0.4364	0.4392	0.4078	0.3843
325080	1	INDIANA BELL TEL CO		0.1356	0.1351	0.1341	0.1324
		IOWA					
251105	_			0.4020	0.5147	0.5200	0.5001
351105	2	AYRSHIRE FMRS. MUT. TEL. CO.		0.4839	0.5147	0.5300	0.5221
351106	2	ALPINE COMMUNICATIONS, L.C.		0.0000	0.0000	0.5457	0.5243
351110	2	BERNARD TEL. CO., INC.		0.8500	0.8500	0.7685	0.8500
351127	2	CENTRAL TELEPHONE COMPANY - IOWA		0.1957	0.2054	0.1845	0.1649
351186	1	GTE NORTH INC IOWA		0.1475	0.1504	0.1492	0.1352
351207	1	CONTEL OF IA, INC., DBA GTE IA		0.1606	0.1634	0.1577	0.1482
351229	2	LOST NATION - ELWOOD TEL. CO.		0.8500	0.8500	0.8500	0.8500
351316	2	UNITED FARMERS TEL. CO.		0.8500	0.8500	0.8500	0.8500
351327	2	WEBB-DICKENS TEL. CORP.		0.6559	0.6876	0.6828	0.6972
351341	2	FRONTIER COMMSCHUYLER, INC.		0.4730	0.3779	0.3696	0.3720
351346	2	ACE TEL. ASSNIA		0.7004	0.6816	0.6329	0.6598
351790	2	CONTEL OF KANSAS DBA CONTEL SYSTEM O	JF IUWA	0.1845	0.1871	0.1799	0.1684
351888	2	GRAND RIVER MUT. TEL. CORPIA		0.5210	0.4888	0.4656	0.4961
355141	1	NORTHWESTERN BELL-IA		0.1805	0.1863	0.1715	0.1615
		IZ A NIC A C					
		KANSAS	270.0	0.4	0 :		
411317	2	THE UTC OF IOWA DBA UTC OF EASTERN KA	NSAS	0.1717	0.1707	0.1707	0.1770
411746	2	BLUE VALLEY TELEPHONE COMPANY		0.8141	0.8131	0.8500	0.7815
411761	2	CUNNINGHAM TELEPHONE CO. INC.		0.5585	0.6474	0.5446	0.6478
	2	ELKHART TELEPHONE COMPANY INC.					
411764				0.8500	0.8500	0.8481	0.8500
411777	2	GOLDEN BELT TELEPHONE ASSN. INC.		0.5577	0.5958	0.6504	0.6293
411781	2	H & B COMMUNICATIONS INC.		0.4163	0.5607	0.7111	0.4078
411782	2	HOME TELEPHONE COMPANY INC.		0.7183	0.7452	0.7255	0.7420
411785	2	J. B. N. TELEPHONE COMPANY INC.		0.4924	0.5874	0.5843	0.5370
	2				0.6758		
411788		KANOKLA TEL. ASSOC. INC KS		0.6653		0.6758	0.6549
411801	2	MADISON TEL. CO. INC KS		0.4971	0.4804	0.5197	0.4853
411807	2	MOKAN DIAL, INC KS		0.7538	0.8008	0.6314	0.7296
411808	2	MOUNDRIDGE TEL. CO.		0.8148	0.8500	0.8423	0.8500
411809	$\frac{2}{2}$	MUTUAL TELEPHONE COMPANY		0.6704	0.6830	0.6432	0.6508
411814	2	PEOPLES MUTUAL TEL. COKS		0.7757	0.7593	0.7014	0.6968
411817	2	PIONEER TELEPHONE ASSOCIATION INC.		0.5784	0.5386	0.5315	0.5796
411818	2	CRAW-KAN TELEPHONE COOP INC- KS		0.6589	0.6820	0.7367	0.6214
411826	2	RURAL TEL. SERVICE CO.,INC.		0.7214	0.6804	0.5770	0.5712
		· · · · · · · · · · · · · · · · · · ·					
411827	2	S & T TEL. COOP. ASSN.		0.6998	0.7672	0.7367	0.7605
411829	2	S & A TEL. CO.,INC.		0.5222	0.5621	0.4422	0.5005

		BY STU	JDY AREA			
SACODE	TYPE	NAME	1995	1996	1997	1998
Bricobe		TURNE	1773	1770	1,,,,,	1770
411831	2	SOUTH CENTRAL TEL. ASSN. INCKS	0.8149	0.8245	0.8499	0.7859
411833	2	SOUTHERN KANSAS TEL. CO.,INC.	0.7617	0.7006	0.7430	0.6505
411835	2	SUNFLOWER TEL. CO.,INC.	0.6991	0.6973	0.5788	0.7058
411840	2	TWIN VALLEY TEL. INCKS	0.6092	0.6363	0.7672	0.7578
411841	2	UNITED TELEPHONE ASSN. INC.	0.8023	0.8095	0.8500	0.8215
411842	2	UNITED TELEPHONE CO OF KS	0.2216	0.2262	0.2262	0.1835
411847	2	WHEAT STATE TELEPHONE, INC.	0.4459	0.4459	0.4459	0.4570
411849	2	WILSON TELEPHONE COMPANY INC.	0.6027	0.6208	0.5730	0.6146
411852	2	ZENDA TELEPHONE COMPANY INC.	0.4514	0.4777	0.4645	0.4570
	2					
411957		THE UTC OF MO DBA UTC OF SE. KS	0.8500	0.8500	0.8500	0.8500
412030	2	TOTAH TELEPHONE CO. INC.	0.7710	0.8500	0.8500	0.8500
415214	1	SOUTHWESTERN BELL-KANSAS	0.1707	0.1660	0.1561	0.1528
		KENTUCKY				
260402	2	ALLTEL KENTUCKY, INC.	0.1838	0.1895	0.2007	0.1970
260407	1	GTE SOUTH INC KENTUCKY	0.1213	0.1209	0.1206	0.1190
260410	2	CONTEL KY, INC. DBA GTE KENTUCKY	0.1310	0.1289	0.1249	0.1268
260411	2	LESLIE COUNTY TEL. CO., INC.	0.2156	0.2107	0.2601	0.2260
265061	1	CINCINNATI BELL-KENTUCKY	0.1251	0.1440	0.1379	0.1194
265182	i	SOUTH CENTRAL BELL-KENTUCKY	0.1205	0.1157	0.1130	0.1069
203102	1	SOUTH CENTRAL BEEL-RENTOCKT	0.1203	0.1137	0.1150	0.1007
		LOUICIANA				
270422	^	LOUISIANA CENTRALI CHISLANA TELEBHONE COMBANY	0.0740	0.2022	0.2007	0.0700
270423	2	CENTRAL LOUISIANA TELEPHONE COMPANY	0.2768	0.2823	0.3005	0.2728
270424	2	CENTURY TEL. OF SOUTHEAST LA, INC.	0.1947	0.2034	0.1981	0.2009
270425	2	CAMERON TEL. CO LA	0.6861	0.6678	0.7204	0.5910
270427	2	CENTURY TEL. OF CHATHAM, INC.	0.3884	0.4524	0.4703	0.4383
270429	2	EAST ASCENSION TEL. CO.	0.1811	0.1830	0.2233	0.2079
270430	2	ELIZABETH TEL. CO., INC.	0.4023	0.4195	0.3945	0.4082
270431	2	CADDOAN TELEPHONE COMPANY	0.5504	0.5636	0.5413	0.5468
270433	2	LAFOURCHE TEL. CO.	0.3033	0.3109	0.2853	0.2967
270434	2	CENTURY TEL. OF EVANGELINE. INC.	0.2039	0.1869	0.1840	0.1743
		the state of the s				
270435	2	NORTHEAST LOUISIANA TEL. CO., INC.	0.2572	0.2597	0.2556	0.2846
270436	2	CENTURY TEL. OF NORTH LOUISIANA, INC.	0.4703	0.4606	0.4644	0.4585
270438	2	RESERVE TEL. CO.	0.2342	0.3571	0.3478	0.3536
270439	2	CENTURY TELEPHONE OF RINGGOLD, INC.	0.0000	0.0000	0.3763	0.3927
270440	2	CENTURY TEL. CO. OF EAST LA	0.4354	0.4450	0.4625	0.4133
270441	2	STAR TEL. CO., INC.	0.0000	0.2371	0.2610	0.2567
270442	2	CENTURY TEL. OF SOUTHWEST LA, INC.	0.4459	0.4237	0.4338	0.4285
275183	1	SOUTH CENTRAL BELL-LA	0.1164	0.1196	0.1100	0.1015
273103	•	SOCIII CENTRIE BEEE EN	0.1101	0.1170	0.1100	0.1013
		MAINE				
100002	2	BRYANT POND TEL. CO.	0.0000	0.0000	0.0000	0.2856
100003	2	LINCOLNVILLE TEL. CO.	0.6763	0.6637	0.5969	0.6308
100004	2	CHINA TEL. CO.	0.5240	0.6138	0.6461	0.2375
100007	2	ISLAND TEL. CO.	0.6847	0.8391	0.8262	0.8497
100010	2	HAMPDEN TEL. CO.	0.6062	0.6040	0.5852	0.5979
100011	2	HARTLAND & ST. ALBANS TEL. CO.	0.6127	0.5760	0.5617	0.5757
100024	2	SOMERSET TEL. CO.	0.5570	0.5183	0.5276	0.5040
100025	2	STANDISH TEL. CO.	0.6658	0.6604	0.6387	0.5879
100027	2	UNION RIVER TEL. CO.	0.6537	0.6932	0.6799	0.6819
100029	2	UNITY TEL. CO., INC.	0.6379	0.6884	0.6959	0.1817
100023	2	WARREN TEL. CO.	0.5736	0.5545	0.4518	0.4990
100031	2	WEST PENOBSCOT TEL. & TEL. CO.	0.5863	0.5720	0.5134	0.5106
100034		MAINE (CONT.)	0.3603	0.3140	V.J1J4	0.5100
103313	2	NORTHLAND TEL. CO. OF MAINE	0.4139	0.4068	0.3661	0.1704
103315	2	MID MAINE TELECOM, INC.	0.5036	0.4954	0.4413	0.4708
105111	1	NEW ENGLAND TELMAINE	0.2067	0.1886	0.1727	0.1694
		MARYLAND				
185030	1	C & P TEL. CO. OF MD	0.1431	0.1512	0.1480	0.1439
		MASSACHUSETTS				
110037	2	RICHMOND TEL. CO.	0.8500	0.8500	0.8266	0.8500
115112	1	NEW ENGLAND TELMA	0.1729	0.1747	0.1710	0.1546
119112	1	1.2. L.ODIIID IDD. IIII	0.172)	0.1/7/	0.1/10	0.1540
-		MICHIGAN				
310671	2	CENTURY TEL. MIDWEST, INC.	0.2752	0.2422	0.2447	0.2463
	2			0.2433		
310672	2	COMM. CORP. OF MICHIGAN	0.0000	0.0000	0.0000	0.1098
310677	2	ISLAND TEL. CO.	0.6908	0.7219	0.6749	0.6926
310679	2	BLOOMINGDALE TEL. CO.	0.4725	0.4720	0.4563	0.4859
310680	2	CHIPPEWA COUNTY TEL. CO.	0.5874	0.4963	0.4443	0.5073
310682	_	C, C & S TELCO, INC MICHIGAN	0.3112	0.3290	0.3210	0.1347
	2					
310683		CARR TEL. CO.	0.410/	0.4825	0.4958	0.5156
310683 310685	2	CARR TEL. CO. CHATHAM TEL. COMI	0.4167 0.4613	0.4825 0.4890	0.4958 0.4369	0.5156 0.4924
310685	2 2	CHATHAM TEL. COMI	0.4613	0.4890	0.4369	0.4924
310685 310689	2 2 2	CHATHAM TEL. COMI CENTURYTEL OF UPPER MICHIGAN	0.4613 0.0000	0.4890 0.0000	0.4369 0.0000	0.4924 0.2937
310685 310689 310691	2 2 2 2	CHATHAM TEL. COMI CENTURYTEL OF UPPER MICHIGAN DEERFIELD FARMERS TEL. CO.	0.4613 0.0000 0.6182	0.4890 0.0000 0.6179	0.4369 0.0000 0.5985	0.4924 0.2937 0.2116
310685 310689 310691 310695	2 2 2 2 1	CHATHAM TEL. COMI CENTURYTEL OF UPPER MICHIGAN DEERFIELD FARMERS TEL. CO. GTE NORTH INC MICHIGAN	0.4613 0.0000 0.6182 0.1065	0.4890 0.0000 0.6179 0.1097	0.4369 0.0000 0.5985 0.1076	0.4924 0.2937 0.2116 0.1032
310685 310689 310691	2 2 2 2	CHATHAM TEL. COMI CENTURYTEL OF UPPER MICHIGAN DEERFIELD FARMERS TEL. CO.	0.4613 0.0000 0.6182	0.4890 0.0000 0.6179	0.4369 0.0000 0.5985	0.4924 0.2937 0.2116

		BY ST	TUDY AREA			
SACODE	TVPE	NAME	1995	1996	1997	1998
SACODE	IIIL	IVAIVIL	1773	1770	1///	1770
310704	2	ACE TEL. CO. OF MI, INC.	0.7714	0.8167	0.8305	0.8228
310711	2	MIDWAY TEL. CO.	0.4937	0.5920	0.6334	0.5971
310713	2	HIAWATHA TEL. CO.	0.5588	0.5487	0.5123	0.5395
310714	2	OGDEN TEL. CO.	0.5499	0.5461	0.5002	0.5309
310717	2	ONTONAGON COUNTY TEL. CO.	0.5911	0.6760	0.6795	0.6696
310720	2	PENINSULA TEL. COMI	0.4963	0.5666	0.5810	0.2020
310721	2	PIGEON TEL. CO.	0.4323	0.4806	0.4253	0.4756
310726	2	SHIAWASSEE TEL. CO.	0.0000	0.0000	0.0000	0.0993
310728	2	SPRINGPORT TEL. CO.	0.5049	0.4884	0.5026	0.0972
310732	2	UPPER PENINSULA TEL. CO.	0.6448	0.6570	0.6398	0.6287
	2	WALDRON TEL. CO.				
310734			0.6870	0.7015	0.7204	0.1908
310737	2	WINN TEL. CO.	0.6663	0.6485	0.6504	0.6328
310738	2	WOLVERINE TEL. CO.	0.3325	0.3032	0.2934	0.3038
313033	1	CONTEL OF SOUTH, INC. DBA GTE SYSTEMS OF M	II 0.2787	0.2840	0.1948	0.1309
315090	1	MICHIGAN BELL TEL CO	0.1089	0.1134	0.1167	0.1174
		MINNESOTA				
2611.40			0.1271	0.120.4	0.1221	0.1155
361140	2	CONTEL OF MINNESOTA, INC.	0.1354	0.1284	0.1221	0.1175
361186	1	GTE NORTH INC MINNESOTA	0.4485	0.4550	0.4500	0.4434
361346	2	ACE TEL. ASSNMN	0.8500	0.8500	0.8500	0.8500
361350	2	ARVIG TEL. CO.	0.5610	0.5733	0.5193	0.5399
361357	2	BLACKDUCK TEL. CO.	0.5661	0.6127	0.5931	0.6040
	2	CENTRAL TELEPHONE COMPANY - MN		0.1678		
361367			0.1551		0.1611	0.1546
361370	2	CLARA CITY TEL. EXCH. CO.	0.4822	0.4094	0.4212	0.4076
361374	2	ARROWHEAD COMM. CORP.	0.5821	0.4556	0.5249	0.4864
361385	2	EAST OTTER TAIL TEL. CO.	0.4555	0.4673	0.4305	0.4407
361387	2	EMILY COOP. TEL. CO.	0.6780	0.6837	0.5841	0.1788
361391	2	FELTON TEL. CO., INC.	0.4451	0.4893	0.4824	0.4964
361395	2	GARDEN VALLEY TEL. CO.	0.4431	0.4225	0.4489	0.4287
361399	2	GRANADA TEL. CO.	0.3845	0.3929	0.4498	0.4272
361410	2	JOHNSON TELEPHONE COMPANY	0.6045	0.5484	0.4807	0.5419
361414	2	LAKEDALE TELEPHONE COMPANY	0.4673	0.3719	0.3447	0.3954
361433	2	MID STATE TELEPHONE COMPANY	0.4110	0.4270	0.4226	0.4184
361442	2	NEW ULM TELECOM, INC.	0.4668	0.4216	0.3916	0.3978
361445	2	CENTURYTEL OF MINNESOTA, INC.	0.0000	0.0000	0.0000	0.1498
361451	2	PAUL BUNYAN RURAL TEL. COOP.	0.4377	0.4066	0.4244	0.4211
361453	2	PEOPLES TELEPHONE COMPANY - MN	0.0000	0.0000	0.5999	0.6031
361454	2	PINE ISLAND TELEPHONE COMPANY	0.3755	0.3686	0.3423	0.3673
361456	2	UNITED TELEPHONE CO OF MINN	0.1305	0.1334	0.1334	0.1471
361483	2	SLEEPY EYE TEL. CO.	0.4794	0.4996	0.5145	0.4990
361491	2	TWIN VALLEY-ULEN TEL CO INC.	0.6513	0.5884	0.5787	0.5641
365142	1	NORTHWESTERN BELL-MINNESOTA	0.1462	0.1503	0.1457	0.1463
		MISSISSIPPI				
280446	2	BAY SPRINGS TEL. CO., INC.	0.1801	0.1691	0.3299	0.0000
280452	2	DELTA TEL. CO., INC.	0.3386	0.3472	0.3890	0.3390
280453	2	ALLTEL MISSISSIPPI INC.	0.3643	0.2982	0.3115	0.3020
280454	2	FRANKLIN TEL. CO., INCMS	0.3783	0.3563	0.3801	0.3561
		MISSISSIPPI (CONT.)				
280456	2	GEORGETOWN TELE. CO., INC.	0.4730	0.6627	0.6550	0.1263
280457	2	LAKESIDE TEL. CO., INC.	0.4925	0.5060	0.5245	0.1882
280458	2	CENTURY TEL. OF NORTH MISSISSIPPI, INC.	0.4214	0.3869	0.4153	0.4039
280461	2	NOXAPATER TEL. CO.	0.2280	0.2521	0.2740	0.2537
280466	2	SLEDGE TEL. CO., INC.	0.3174	0.3494	0.3527	0.3524
	2					
283301		SOUTHEAST MISSISSIPPI TEL. CO.	0.5712	0.6099	0.5847	0.5745
285184	1	SOUTH CENTRAL BELL-MISSISSIPPI	0.1386	0.1377	0.1356	0.1285
		MISSOURI				
420463	2	BPS TELEPHONE COMPANY	0.0000	0.6940	0.6632	0.6541
420472	2	CASS COUNTY TELEPHONE COMPANY	0.0000	0.8500	0.8500	0.8500
421186	1	GTE NORTH INC MISSOURI	0.1501	0.1524	0.1295	0.1113
421789	2	THE KS STATE TEL CO DBA CONTEL OF E. MO	0.1301	0.3901	0.3938	
						0.3714
421807	2	MOKAN DIAL, INC MO	0.2787	0.2715	0.2569	0.2586
421846	1	CONTEL SYSTEMS MO DBA GTE SYSTEMS OF MO		0.1568	0.1520	0.1364
421864	2	CHARITON VALLEY TELEPHONE CO.	0.4034	0.4255	0.4248	0.4510
421865	2	CITIZENS TELEPHONE CO - MISSOURI	0.5000	0.5381	0.5015	0.5551
421866	2	OZARK TELEPHONE COMPANY	0.0000	0.8500	0.8500	0.8500
421882	2	FIDELITY TELEPHONE COMPANY	0.3547	0.3609	0.3858	0.3770
421885	2	ALLTEL MISSOURI INC.	0.1693	0.1698	0.1656	0.3770
421886	2	GOODMAN TEL. CO.	0.7788	0.8012	0.7996	0.7922
421888	2	GRAND RIVER MUTUAL TEL CORP - MO	0.4380	0.4345	0.4397	0.4662
421890	2	GREEN HILLS TELEPHONE CORP.	0.0000	0.0000	0.4397	0.3945
421901	2	KINGDOM TELEPHONE COMPANY	0.5081	0.4670	0.4856	0.4943
421908	2	LE-RU TELEPHONE COMPANY	0.8500	0.8500	0.8500	0.8500
421912	2	MCDONALD COUNTY TELEPHONE CO.	0.0000	0.0000	0.0000	0.0000
421914	2	MARK TWAIN RURAL TELEPHONE CO.	0.0000	0.5461	0.5526	0.5953
421917	2	MID-MISSOURI TELEPHONE CO.	0.0000	0.0000	0.5465	0.5695
421922	2	CONTEL OF MISSOURI, INC.	0.1953	0.1705	0.1685	0.1640

		BY STUDY AREA	Δ.			
SACODE	TYPE	NAME	1995	1996	1997	1998
BIICODE			1775	1,,,0	2227	1,,,0
421928	2	NEW LONDON TEL. CO.	0.4443	0.4118	0.3832	0.4041
421929	2	HOLWAY TELEPHONE COMPANY	0.3816	0.6098	0.5598	0.5929
421931	2	NORTHEAST MISSOURI RURAL TEL. CO.	0.7159	0.6792	0.6591	0.6893
421934	2	ORCHARD FARM TELEPHONE COMPANY	0.2844	0.0792	0.2640	0.2828
421949	2	STEELVILLE TEL. EXCH. INC.	0.3692	0.3649	0.3659	0.3652
421951	2	STOUTLAND TELEPHONE COMPANY	0.3885	0.3049	0.3975	0.3643
421951	2		0.3883	0.3714		
		UNITED TELEPHONE CO. OF MISSOURI			0.1862	0.2138
425213	1	SOUTHWESTERN BELL-MISSOURI	0.1364	0.1363	0.1375	0.1359
		MONTANA				
482235	2	BLACKFOOT TEL. COOPERATIVE INC.	0.8500	0.8500	0.8500	0.3073
482241	2	HOT SPRINGS TEL. CO.	0.8500	0.8500	0.7357	0.2350
482242	2	INTERBEL TEL. COOPERATIVE INC.	0.8500	0.8500	0.8500	0.3969
482244	2	LINCOLN TEL. CO. INC.	0.8500	0.8500	0.8500	0.3574
482246	2	MID-RIVERS TEL. COOPERATIVE INC.	0.6010	0.6013	0.6121	0.6283
482247	2	NEMONT TELEPHONE COOP MONTANA	0.5909	0.6922	0.7096	0.2747
482248	2	NORTHERN TEL. COOP INC MT	0.8500	0.8500	0.8500	0.8500
482249	2	CENTURYTEL OF MONTANA, INC.	0.2104	0.2094	0.2161	0.2205
482250	2	PROJECT TEL. CO.	0.5564	0.8500	0.8329	0.8500
482251	2	RANGE TEL. COOP INCMT	0.7830	0.8500	0.8145	0.2585
482254	2	SOUTHERN MONTANA TEL. CO.	0.8500	0.8500	0.8500	0.8500
482255	2	3-RIVERS TEL. COOPERATIVE INC.	0.6121	0.5930	0.6003	0.2590
482257	2	TRIANGLE TEL. COOPERATIVE ASSN. INC.	0.6061	0.6195	0.7730	0.2787
483308	2	CLARK FORK TELECOMMUNICATIONS, INC.	0.8500	0.8500	0.8500	0.8500
483310	2	CENTRAL MONTANA COMMUNICATIONS, INC.	0.7926	0.8260	0.8500	0.3092
484322	2	CITIZENS TELECOMMUNICATIONS CO. OF MONTANA	0.5688	0.7259	0.7071	0.7513
485104	1	MOUNTAIN BELL-MONTANA	0.2251	0.7235	0.2066	0.2109
.05101			0.2231	0.2210	0.2000	0.2107
		NEBRASKA				
371186	1	GTE NORTH INC NEBRASKA	0.1258	0.1358	0.1508	0.1482
371516	2	ARAPAHOE TELEPHONE COMPANY	0.6359	0.6360	0.6607	0.6220
371517	2	ARLINGTON TELEPHONE COMPANY	0.5491	0.5227	0.4326	0.4651
371518	2	ELSIE COMMUNICATIONS, INC.	0.0000	0.0000	0.8188	0.8126
371524	2	BLAIR TELEPHONE COMPANY	0.7884	0.7840	0.6510	0.7000
371525	2	THREE RIVER TELCO	0.6168	0.6960	0.6875	0.6526
371526	2	CAMBRIDGE TELEPHONE COMPANY - NE	0.6041	0.5649	0.5665	0.5486
371531	2	CLARKS TELEPHONE COMPANY	0.4686	0.4807	0.4763	0.4858
371534	2	COZAD TELEPHONE COMPANY	0.7126	0.7198	0.6407	0.6843
371536	2	CURTIS TELEPHONE COMPANY	0.5472	0.5817	0.6456	0.6016
371537	2	DALTON TEL. CO.,INC.	0.8303	0.8500	0.8500	0.8500
371540	2	DILLER TELEPHONE COMPANY	0.6644	0.6803	0.8133	0.6663
371542	2	EASTERN NEBRASKA TELEPHONE COMPANY	0.6691	0.7368	0.6911	0.7001
371553	2	GLENWOOD TELEPHONE MEMBERSHIP CORP.	0.5000	0.5111	0.4995	0.5072
		NEBRASKA (CONT.)				
371557	2	HARTMAN TELEPHONE EXCHANGES INC.	0.8500	0.8500	0.8500	0.8500
371558	2	HEMINGFORD COOP. TELEPHONE COMPANY	0.4980	0.5234	0.5576	0.5277
371567	2	KEYSTONE-ARTHUR TELEPHONE COMPANY	0.8500	0.8500	0.8500	0.8500
371568	1	ALIANT COMMUNICATIONS CO.	0.1701	0.1722	0.1635	0.1707
371574	2	NEBRASKA CENTRAL TELEPHONE COMPANY	0.5056	0.5852	0.5881	0.5887
371577	2	GREAT PLAINS COMMUNICATIONS, INC.	0.4371	0.4371	0.4360	0.4189
371586	2	ROCK COUNTY TEL. CO.	0.5184	0.5606	0.5402	0.5453
371591	2	SOUTHEAST NEBRASKA TEL. CO.	0.8500	0.8500	0.8500	0.8500
371592	2	STANTON TEL. CO.,INC.	0.8500	0.8500	0.8500	0.8500
371595	2	UNITED TELEPHONE CO. OF THE WEST-NE	0.4062	0.4055	0.4055	0.4476
371597	2	WAUNETA TEL. CO.	0.6478	0.6306	0.6401	0.6430
372455	2	BENKELMAN TELEPHONE COMPANY INC.	0.7707	0.7216	0.6601	0.7140
375143	1	NORTHWESTERN BELL-NEBRASKA	0.1770	0.1771	0.1719	0.1782
		MEVADA				
550000	- 2	NEVADA	0.0500	0.0500	0.0500	0.0500
552220	2	FILER MUTUAL TELEPHONE COMPANY - NV	0.8500	0.8500	0.8500	0.8500
552223	2	CENTURYTEL OF THE GEM STATE-NV	0.8500	0.8500	0.8500	0.8500
552233	2	RURAL TELEPHONE COMPANY - NV	0.8500	0.8500	0.8500	0.8500
552284	2	BEEHIVE TELEPHONE COMPANY, INC., NV	0.8500	0.5913	0.5210	0.8500
552302	1	CONTEL OF CALIFORNIA - NEVADA	0.8111	0.8111	0.8111	0.8111
552348	1	CENTRAL TELEPHONE COMPANY - NEVADA	0.2227	0.2122	0.2122	0.1900
552349 552351	2	CHURCHILL CO. TEL. & TEL. SYSTEM	0.8500	0.8500	0.8500	0.8500
552351	2	LINCOLN COUNTY TELEPHONE SYSTEM INC.	0.8500	0.8500	0.8500	0.8500
552353 552356	2 2	MOAPA VALLEY TELEPHONE COMPANY RIO VIRGIN TELEPHONE COMPANY	0.8172 0.8500	0.8332 0.8500	0.8500 0.8500	0.8500 0.8500
553304 554431	2 2	HUMBOLDT TELEPHONE COMPANY CITIZENS TELECOMMUNICATIONS OF NEVADA-NORTH	0.8500 0.7882	0.8500 0.5876	0.8500 0.5512	0.8500 0.6180
554431 554432	2	CITIZENS TELECOMMUNICATIONS OF NEVADA-NORTH CITIZENS TELECOMMUNICATIONS OF NEVADA-SOUTH	0.7882	0.8500	0.7850	0.8277
555173	1	NEVADA BELL	0.2370	0.8300	0.7850	0.8277
3331/3	1	NE LADA DELL	0.2370	0.2238	0.1703	0.1391
		NEW HAMPSHIRE				
120038	2	BRETTON WOODS TEL. CO.	0.8500	0.8500	0.8500	0.8500
120038	2	GRANITE STATE TEL., INC.	0.8500	0.8391	0.8317	0.2799
120039	2	CHICHESTER TEL. CO.	0.7715	0.7679	0.8500	0.8473
120070	-		0.7713	0.1017	3.0300	5.5175

		BY STUDY AREA				
SACODE	TYPE	NAME	1995	1996	1997	1998
5.10022			1,,,0	1,,,0		1,,,0
120045	2	KEARSARGE TEL. CO.	0.8500	0.8500	0.8500	0.8500
120046	2	MERIDEN TEL. CO.	0.8500	0.8500	0.8500	0.8500
120047	2	MERRIMACK COUNTY TEL. CO.	0.8500	0.8500	0.8500	0.8418
120049	2	UNION TEL. CO.	0.8471	0.8500	0.8500	0.7808
120050	2	WILTON TEL. CO NH	0.8500	0.8500	0.7780	0.2760
123321	2	MCTA, INC.	0.8500	0.8500	0.7787	0.8500
125113	1	NEW ENGLAND TELNH	0.2849	0.2704	0.2469	0.2339
		NEW JERSEY				
160135	2	WARWICK VALLEY TEL. CONJ	0.7183	0.7373	0.7064	0.6083
160138	1	UNITED TEL. CO. OF NJ, INC.	0.2345	0.2349	0.2336	0.2463
165120	1	NEW JERSEY BELL	0.2205	0.2154	0.1987	0.1852
		NEW MEXICO				
492066	2	DELL TELEPHONE CO-OP. INCNM	0.8500	0.8500	0.8500	0.8500
492080	1	GTE SOUTHWEST INC NEW MEXICO	0.3653	0.3787	0.4897	0.4260
492176	2	VALLEY TELEPHONE COOPERATIVE INC-NM	0.8500	0.8500	0.8500	0.8500
492177	2	CONTEL OF THE WEST - NEW MEXICO	0.3733	0.3771	0.3567	0.3598
492259	2	BACA VALLEY TEL. CO.	0.8500	0.8500	0.8500	0.3332
492262	2	E.N.M.R. TEL COOP. INCNM	0.8375	0.7301	0.7609	0.7481
492263	2	LA JICARITA RURAL TEL. COOP. INC.	0.5108	0.4845	0.5031	0.5239
492264	2	LEACO RURAL TEL. COOPERATIVE INC.	0.8500	0.8500	0.8500	0.8500
492265	2	TULAROSA BASIN TELEPHONE COMPANY, INC.	0.0000	0.6570	0.6866	0.6512
492268	2	WESTERN NEW MEXICO TEL. CO., INC.	0.8500	0.8500	0.8500	0.8500
492270	2	PENASCO VALLEY TEL. COOPERATIVE INC.	0.8500	0.8500	0.8500	0.8300
492272	2	ROOSEVELT COUNTY RURAL TEL. COOP.,INC.	0.7675	0.7257	0.5908	0.2028
492274	2	CENTURY TELEPHONE OF SOUTHWEST, INCNM	0.8500	0.8500	0.8500	0.8500
494449	2	NAVAJO COMMUNICATIONS CO INC-NM	0.8500	0.8500	0.8500	0.8500
495105	1	MOUNTAIN BELL-NEW MEXICO	0.2019	0.2021	0.1893	0.1879
		NEW MORE				
150071	2	NEW YORK	0.0000	0 5 4 1 4	0.4063	0.4046
150071	2	ARMSTRONG TEL. CONY	0.0000	0.5414	0.4962	0.4946
150072	2	AU SABLE VALLEY TEL. CO. INC.	0.6409	0.6006	0.5746	0.5958
150073	2	BERKSHIRE TEL. CORP.	0.4911	0.5050	0.5059	0.5053
150077	2	CHAMPLAIN TEL. CO.	0.8497	0.7602	0.7208	0.7387
150078	2	CHAUTAUQUA & ERIE TEL. CORP.	0.5014	0.5071	0.5075	0.2030
150079	2	CHAZY & WESTPORT TEL. CORP.	0.5024	0.4941	0.4693	0.4774
150081	2	CITIZENS TEL. CO. OF HAMMOND, NY	0.5466	0.5242	0.4679	0.5412
100001						
		NEW YORK (CONT.)				
150084	2	NEW YORK (CONT.) TACONIC TEL. CORP.	0.5174	0.4734	0.4965	0.5005
150084 150085	2 2	NEW YORK (CONT.) TACONIC TEL. CORP. CROWN POINT TEL. CORP.	0.4507	0.4526	0.4526	0.4526
150084	2	NEW YORK (CONT.) TACONIC TEL. CORP.				
150084 150085	2 2	NEW YORK (CONT.) TACONIC TEL. CORP. CROWN POINT TEL. CORP.	0.4507	0.4526	0.4526	0.4526
150084 150085 150089	2 2 2	NEW YORK (CONT.) TACONIC TEL. CORP. CROWN POINT TEL. CORP. DEPOSIT TELEPHONE CO. INC.	0.4507 0.4302	0.4526 0.4454	0.4526 0.4292	0.4526 0.4279
150084 150085 150089 150091	2 2 2 2	NEW YORK (CONT.) TACONIC TEL. CORP. CROWN POINT TEL. CORP. DEPOSIT TELEPHONE CO. INC. DUNKIRK AND FREDONIA TEL. CO.	0.4507 0.4302 0.4205	0.4526 0.4454 0.4406	0.4526 0.4292 0.3689	0.4526 0.4279 0.3669
150084 150085 150089 150091 150092	2 2 2 2 2 2	NEW YORK (CONT.) TACONIC TEL. CORP. CROWN POINT TEL. CORP. DEPOSIT TELEPHONE CO. INC. DUNKIRK AND FREDONIA TEL. CO. EDWARDS TELEPHONE CO. INC.	0.4507 0.4302 0.4205 0.3365	0.4526 0.4454 0.4406 0.3355	0.4526 0.4292 0.3689 0.3268	0.4526 0.4279 0.3669 0.3169
150084 150085 150089 150091 150092 150093 150095	2 2 2 2 2 2 2 2 2	NEW YORK (CONT.) TACONIC TEL. CORP. CROWN POINT TEL. CORP. DEPOSIT TELEPHONE CO. INC. DUNKIRK AND FREDONIA TEL. CO. EDWARDS TELEPHONE CO. INC. EMPIRE TELEPHONE CORP - NEW YORK THE FISHERS ISLAND TEL. CO.	0.4507 0.4302 0.4205 0.3365 0.5015 0.8500	0.4526 0.4454 0.4406 0.3355 0.5482 0.8500	0.4526 0.4292 0.3689 0.3268 0.5527 0.8500	0.4526 0.4279 0.3669 0.3169 0.5405
150084 150085 150089 150091 150092 150093 150095 150097	2 2 2 2 2 2 2 2 2 2 2	NEW YORK (CONT.) TACONIC TEL. CORP. CROWN POINT TEL. CORP. DEPOSIT TELEPHONE CO. INC. DUNKIRK AND FREDONIA TEL. CO. EDWARDS TELEPHONE CO. INC. EMPIRE TELEPHONE CORP - NEW YORK THE FISHERS ISLAND TEL. CO. GERMANTOWN TEL. CO., INC.	0.4507 0.4302 0.4205 0.3365 0.5015 0.8500 0.5824	0.4526 0.4454 0.4406 0.3355 0.5482 0.8500 0.5863	0.4526 0.4292 0.3689 0.3268 0.5527 0.8500 0.3286	0.4526 0.4279 0.3669 0.3169 0.5405 0.8500 0.4962
150084 150085 150089 150091 150092 150093 150095 150097 150099	2 2 2 2 2 2 2 2 2 2 2 2 2 2 2 2 2 2 2	NEW YORK (CONT.) TACONIC TEL. CORP. CROWN POINT TEL. CORP. DEPOSIT TELEPHONE CO. INC. DUNKIRK AND FREDONIA TEL. CO. EDWARDS TELEPHONE CO. INC. EMPIRE TELEPHONE CORP - NEW YORK THE FISHERS ISLAND TEL. CO. GERMANTOWN TEL. CO., INC. HANCOCK TEL. CONY	0.4507 0.4302 0.4205 0.3365 0.5015 0.8500 0.5824 0.6589	0.4526 0.4454 0.4406 0.3355 0.5482 0.8500 0.5863 0.7721	0.4526 0.4292 0.3689 0.3268 0.5527 0.8500 0.3286 0.8140	0.4526 0.4279 0.3669 0.3169 0.5405 0.8500 0.4962 0.7887
150084 150085 150089 150091 150092 150093 150095 150097 150099 150100	2 2 2 2 2 2 2 2 2 2 2 2 2 2 2 2 2 2 2	NEW YORK (CONT.) TACONIC TEL. CORP. CROWN POINT TEL. CORP. DEPOSIT TELEPHONE CO. INC. DUNKIRK AND FREDONIA TEL. CO. EDWARDS TELEPHONE CO. INC. EMPIRE TELEPHONE CORP - NEW YORK THE FISHERS ISLAND TEL. CO. GERMANTOWN TEL. CO., INC. HANCOCK TEL. CONY FRONTIER COMM. OF NY, INC.	0.4507 0.4302 0.4205 0.3365 0.5015 0.8500 0.5824 0.6589 0.2488	0.4526 0.4454 0.4406 0.3355 0.5482 0.8500 0.5863 0.7721 0.2424	0.4526 0.4292 0.3689 0.3268 0.5527 0.8500 0.3286 0.8140 0.2331	0.4526 0.4279 0.3669 0.3169 0.5405 0.8500 0.4962 0.7887 0.1469
150084 150085 150089 150091 150092 150093 150095 150097 150100 150104	2 2 2 2 2 2 2 2 2 2 2 2 2 2 2 2 2 2 2	NEW YORK (CONT.) TACONIC TEL. CORP. CROWN POINT TEL. CORP. DEPOSIT TELEPHONE CO. INC. DUNKIRK AND FREDONIA TEL. CO. EDWARDS TELEPHONE CO. INC. EMPIRE TELEPHONE CORP - NEW YORK THE FISHERS ISLAND TEL. CO. GERMANTOWN TEL. CO., INC. HANCOCK TEL. CONY FRONTIER COMM. OF NY, INC. MARGARETVILLE TEL. CO. INC.	0.4507 0.4302 0.4205 0.3365 0.5015 0.8500 0.5824 0.6589 0.2488 0.5899	0.4526 0.4454 0.4406 0.3355 0.5482 0.8500 0.5863 0.7721 0.2424 0.6178	0.4526 0.4292 0.3689 0.3268 0.5527 0.8500 0.3286 0.8140 0.2331 0.6367	0.4526 0.4279 0.3669 0.3169 0.5405 0.8500 0.4962 0.7887 0.1469 0.6454
150084 150085 150089 150091 150092 150093 150095 150097 150100 150104 150105	2 2 2 2 2 2 2 2 2 2 2 2 2 2 2 2 2 2 2	NEW YORK (CONT.) TACONIC TEL. CORP. CROWN POINT TEL. CORP. DEPOSIT TELEPHONE CO. INC. DUNKIRK AND FREDONIA TEL. CO. EDWARDS TELEPHONE CO. INC. EMPIRE TELEPHONE CORP - NEW YORK THE FISHERS ISLAND TEL. CO. GERMANTOWN TEL. CO., INC. HANCOCK TEL. CONY FRONTIER COMM. OF NY, INC. MARGARETVILLE TEL. CO. INC. MIDDLEBURGH TELEPHONE CO.	0.4507 0.4302 0.4205 0.3365 0.5015 0.8500 0.5824 0.6589 0.2488 0.5899 0.4413	0.4526 0.4454 0.4406 0.3355 0.5482 0.8500 0.5863 0.7721 0.2424 0.6178 0.4530	0.4526 0.4292 0.3689 0.3268 0.5527 0.8500 0.3286 0.8140 0.2331 0.6367 0.5198	0.4526 0.4279 0.3669 0.3169 0.5405 0.8500 0.4962 0.7887 0.1469 0.6454 0.4770
150084 150085 150085 150091 150092 150093 150095 150097 150109 150104 150105 150106	2 2 2 2 2 2 2 2 2 2 2 2 2 2 2 2 2 2 2	NEW YORK (CONT.) TACONIC TEL. CORP. CROWN POINT TEL. CORP. DEPOSIT TELEPHONE CO. INC. DUNKIRK AND FREDONIA TEL. CO. EDWARDS TELEPHONE CO. INC. EMPIRE TELEPHONE CORP - NEW YORK THE FISHERS ISLAND TEL. CO. GERMANTOWN TEL. CO., INC. HANCOCK TEL. CONY FRONTIER COMM. OF NY, INC. MARGARETVILLE TEL. CO. INC. MIDDLEBURGH TELEPHONE CO. ALLTEL NEW YORK INC FULTON	0.4507 0.4302 0.4205 0.3365 0.5015 0.8500 0.5824 0.6589 0.2488 0.5899 0.4413 0.2261	0.4526 0.4454 0.4406 0.3355 0.5482 0.8500 0.5863 0.7721 0.2424 0.6178 0.4530 0.2357	0.4526 0.4292 0.3689 0.3268 0.5527 0.8500 0.3286 0.8140 0.2331 0.6367 0.5198 0.2276	0.4526 0.4279 0.3669 0.3169 0.5405 0.8500 0.4962 0.7887 0.1469 0.6454 0.4770 0.2330
150084 150085 150089 150091 150092 150093 150095 150097 150099 150100 150104 150105 150106 150107	2 2 2 2 2 2 2 2 2 2 2 2 2 2 2 2 2 2 2	NEW YORK (CONT.) TACONIC TEL. CORP. CROWN POINT TEL. CORP. DEPOSIT TELEPHONE CO. INC. DUNKIRK AND FREDONIA TEL. CO. EDWARDS TELEPHONE CO. INC. EMPIRE TELEPHONE CORP - NEW YORK THE FISHERS ISLAND TEL. CO. GERMANTOWN TEL. CO., INC. HANCOCK TEL. CONY FRONTIER COMM. OF NY, INC. MARGARETVILLE TEL. CO. INC. MIDDLEBURGH TELEPHONE CO. ALLTEL NEW YORK INC FULTON NEWPORT TEL. CO.,INC.	0.4507 0.4302 0.4205 0.3365 0.5015 0.8500 0.5824 0.6589 0.2488 0.5899 0.4413 0.2261 0.2590	0.4526 0.4454 0.4406 0.3355 0.5482 0.8500 0.5863 0.7721 0.2424 0.6178 0.4530 0.2357 0.2601	0.4526 0.4292 0.3689 0.3268 0.5527 0.8500 0.3286 0.8140 0.2331 0.6367 0.5198 0.2276	0.4526 0.4279 0.3669 0.3169 0.5405 0.8500 0.4962 0.7887 0.1469 0.6454 0.4770 0.2330 0.2431
150084 150085 150089 150091 150092 150093 150095 150097 150099 150100 150104 150105 150106 150107 150108	2 2 2 2 2 2 2 2 2 2 2 2 2 2 2 2 2 2 2	NEW YORK (CONT.) TACONIC TEL. CORP. CROWN POINT TEL. CORP. DEPOSIT TELEPHONE CO. INC. DUNKIRK AND FREDONIA TEL. CO. EDWARDS TELEPHONE CO. INC. EMPIRE TELEPHONE CORP - NEW YORK THE FISHERS ISLAND TEL. CO. GERMANTOWN TEL. CO., INC. HANCOCK TEL. CONY FRONTIER COMM. OF NY, INC. MARGARETVILLE TEL. CO. INC. MIDDLEBURGH TELEPHONE CO. ALLTEL NEW YORK INC FULTON NEWPORT TEL. CO.,INC. NICHOLVILLE TEL. CO. INC.	0.4507 0.4302 0.4205 0.3365 0.5015 0.8500 0.5824 0.6589 0.2488 0.5899 0.4413 0.2261 0.2590 0.3923	0.4526 0.4454 0.4406 0.3355 0.5482 0.8500 0.5863 0.7721 0.2424 0.6178 0.4530 0.2357 0.2601 0.3924	0.4526 0.4292 0.3689 0.3268 0.5527 0.8500 0.3286 0.8140 0.2331 0.6367 0.5198 0.2276 0.2600 0.3923	0.4526 0.4279 0.3669 0.3169 0.5405 0.8500 0.4962 0.7887 0.1469 0.6454 0.4770 0.2330 0.2431 0.3915
150084 150085 150089 150091 150092 150093 150095 150097 150099 150100 150104 150105 150106 150107 150108	2 2 2 2 2 2 2 2 2 2 2 2 2 2 2 2 2 2 2	NEW YORK (CONT.) TACONIC TEL. CORP. CROWN POINT TEL. CORP. DEPOSIT TELEPHONE CO. INC. DUNKIRK AND FREDONIA TEL. CO. EDWARDS TELEPHONE CO. INC. EMPIRE TELEPHONE CORP - NEW YORK THE FISHERS ISLAND TEL. CO. GERMANTOWN TEL. CO., INC. HANCOCK TEL. CONY FRONTIER COMM. OF NY, INC. MARGARETVILLE TEL. CO. INC. MIDDLEBURGH TELEPHONE CO. ALLTEL NEW YORK INC FULTON NEWPORT TEL. CO.,INC. NICHOLVILLE TEL. CO. INC. ALLTEL NEW YORK INC JAMESTOWN	0.4507 0.4302 0.4205 0.3365 0.5015 0.8500 0.5824 0.6589 0.2488 0.5899 0.4413 0.2261 0.2590 0.3923 0.2865	0.4526 0.4454 0.4406 0.3355 0.5482 0.8500 0.5863 0.7721 0.2424 0.6178 0.4530 0.2357 0.2601 0.3924 0.3032	0.4526 0.4292 0.3689 0.3268 0.5527 0.8500 0.3286 0.8140 0.2331 0.6367 0.5198 0.2276 0.2600 0.3923 0.2959	0.4526 0.4279 0.3669 0.3169 0.5405 0.8500 0.4962 0.7887 0.1469 0.6454 0.4770 0.2330 0.2431 0.3915 0.3008
150084 150085 150089 150091 150092 150093 150095 150097 150100 150104 150105 150106 150107 150108 150109 150110	2 2 2 2 2 2 2 2 2 2 2 2 2 2 2 2 2 2 2	NEW YORK (CONT.) TACONIC TEL. CORP. CROWN POINT TEL. CORP. DEPOSIT TELEPHONE CO. INC. DUNKIRK AND FREDONIA TEL. CO. EDWARDS TELEPHONE CO. INC. EMPIRE TELEPHONE CORP - NEW YORK THE FISHERS ISLAND TEL. CO. GERMANTOWN TEL. CO., INC. HANCOCK TEL. CONY FRONTIER COMM. OF NY, INC. MARGARETVILLE TEL. CO. INC. MIDDLEBURGH TELEPHONE CO. ALLTEL NEW YORK INC FULTON NEWPORT TEL. CO., INC. NICHOLVILLE TEL. CO. INC. ALLTEL NEW YORK INC JAMESTOWN OGDEN TELEPHONE COMPANY - NY	0.4507 0.4302 0.4205 0.3365 0.5015 0.8500 0.5824 0.6589 0.2488 0.5899 0.4413 0.2261 0.2590 0.3923 0.2865 0.3238	0.4526 0.4454 0.4406 0.3355 0.5482 0.8500 0.5863 0.7721 0.2424 0.6178 0.4530 0.2357 0.2601 0.3924 0.3032 0.30244	0.4526 0.4292 0.3689 0.3268 0.5527 0.8500 0.3286 0.8140 0.2331 0.6367 0.5198 0.2276 0.2600 0.3923 0.2959	0.4526 0.4279 0.3669 0.3169 0.5405 0.8500 0.4962 0.7887 0.1469 0.6454 0.4770 0.2330 0.2431 0.3915 0.3008
150084 150085 150089 150090 150092 150093 150095 150097 150100 150104 150105 150106 150107 150108 150109 150110	2 2 2 2 2 2 2 2 2 2 2 2 2 2 2 2 2 2 2	NEW YORK (CONT.) TACONIC TEL. CORP. CROWN POINT TEL. CORP. DEPOSIT TELEPHONE CO. INC. DUNKIRK AND FREDONIA TEL. CO. EDWARDS TELEPHONE CO. INC. EMPIRE TELEPHONE CORP - NEW YORK THE FISHERS ISLAND TEL. CO. GERMANTOWN TEL. CO., INC. HANCOCK TEL. CONY FRONTIER COMM. OF NY, INC. MARGARETVILLE TEL. CO. INC. MIDDLEBURGH TELEPHONE CO. ALLTEL NEW YORK INC FULTON NEWPORT TEL. CO., INC. NICHOLVILLE TEL. CO. INC. ALLTEL NEW YORK INC JAMESTOWN OGDEN TELEPHONE COMPANY - NY ONEIDA COUNTY RURAL TEL. CO.	0.4507 0.4302 0.4205 0.3365 0.5015 0.8500 0.5824 0.6589 0.2488 0.5899 0.4413 0.2261 0.2590 0.3923 0.2865 0.3238 0.3273	0.4526 0.4454 0.4406 0.3355 0.5482 0.8500 0.5863 0.7721 0.2424 0.6178 0.4530 0.2357 0.2601 0.3924 0.3032 0.3244 0.3235	0.4526 0.4292 0.3689 0.3268 0.5527 0.8500 0.3286 0.8140 0.2331 0.6367 0.5198 0.2276 0.2600 0.3923 0.2959 0.3244 0.3350	0.4526 0.4279 0.3669 0.3169 0.5405 0.8500 0.4962 0.7887 0.1469 0.6454 0.4770 0.2330 0.2431 0.3915 0.3008 0.3244
150084 150085 150085 150099 150092 150093 150095 150097 150100 150104 150105 150106 150107 150108 150109 150110 150111	2 2 2 2 2 2 2 2 2 2 2 2 2 2 2 2 2 2 2	NEW YORK (CONT.) TACONIC TEL. CORP. CROWN POINT TEL. CORP. DEPOSIT TELEPHONE CO. INC. DUNKIRK AND FREDONIA TEL. CO. EDWARDS TELEPHONE CO. INC. EMPIRE TELEPHONE CORP - NEW YORK THE FISHERS ISLAND TEL. CO. GERMANTOWN TEL. CO., INC. HANCOCK TEL. CONY FRONTIER COMM. OF NY, INC. MARGARETVILLE TEL. CO. INC. MIDDLEBURGH TELEPHONE CO. ALLTEL NEW YORK INC FULTON NEWPORT TEL. CO., INC. NICHOLVILLE TEL. CO. INC. ALLTEL NEW YORK INC JAMESTOWN OGDEN TELEPHONE COMPANY - NY ONEIDA COUNTY RURAL TEL. CO. ALLTEL NY INC RED JACKET	0.4507 0.4302 0.4205 0.3365 0.5015 0.8500 0.5824 0.6589 0.2488 0.5899 0.4413 0.2261 0.2590 0.3923 0.2865 0.3238 0.3273 0.5526	0.4526 0.4454 0.4406 0.3355 0.5482 0.8500 0.5863 0.7721 0.2424 0.6178 0.4530 0.2357 0.2601 0.3924 0.3032 0.3244 0.3235 0.5612	0.4526 0.4292 0.3689 0.3268 0.5527 0.8500 0.3286 0.8140 0.2331 0.6367 0.5198 0.2276 0.2600 0.3923 0.2959 0.3244 0.3350 0.5593	0.4526 0.4279 0.3669 0.3169 0.5405 0.8500 0.4962 0.7887 0.1469 0.6454 0.4770 0.2330 0.2431 0.3915 0.3008 0.3244 0.3306 0.5446
150084 150085 150089 150091 150092 150093 150095 150097 150100 150104 150105 150106 150107 150108 150109 150110 150111 150113	2 2 2 2 2 2 2 2 2 2 2 2 2 2 2 2 2 2 2	NEW YORK (CONT.) TACONIC TEL. CORP. CROWN POINT TEL. CORP. DEPOSIT TELEPHONE CO. INC. DUNKIRK AND FREDONIA TEL. CO. EDWARDS TELEPHONE CO. INC. EMPIRE TELEPHONE CORP - NEW YORK THE FISHERS ISLAND TEL. CO. GERMANTOWN TEL. CO., INC. HANCOCK TEL. CONY FRONTIER COMM. OF NY, INC. MARGARETVILLE TEL. CO. INC. MIDDLEBURGH TELEPHONE CO. ALLTEL NEW YORK INC FULTON NEWPORT TEL. CO., INC. NICHOLVILLE TEL. CO. INC. ALLTEL NEW YORK INC JAMESTOWN OGDEN TELEPHONE COMPANY - NY ONEIDA COUNTY RURAL TEL. CO. ALLTEL NY INC RED JACKET ORISKANY FALLS TEL. CORP.	0.4507 0.4302 0.4205 0.3365 0.5015 0.8500 0.5824 0.6589 0.2488 0.5899 0.4413 0.2261 0.2590 0.3923 0.2865 0.3238 0.3273 0.5526 0.3241	0.4526 0.4454 0.4406 0.3355 0.5482 0.8500 0.5863 0.7721 0.2424 0.6178 0.4530 0.2357 0.2601 0.3924 0.3032 0.3244 0.3235 0.5612 0.3196	0.4526 0.4292 0.3689 0.3268 0.5527 0.8500 0.3286 0.8140 0.2331 0.6367 0.5198 0.2276 0.2600 0.3923 0.2959 0.3244 0.3350 0.5593 0.3120	0.4526 0.4279 0.3669 0.3169 0.5405 0.8500 0.4962 0.7887 0.1469 0.6454 0.4770 0.2330 0.2431 0.3915 0.3008 0.3244 0.3306 0.5446
150084 150085 150089 150091 150092 150093 150095 150097 150100 150104 150105 150106 150107 150108 150109 150110 150111 150113 150114 150116	2 2 2 2 2 2 2 2 2 2 2 2 2 2 2 2 2 2 2	NEW YORK (CONT.) TACONIC TEL. CORP. CROWN POINT TEL. CORP. DEPOSIT TELEPHONE CO. INC. DUNKIRK AND FREDONIA TEL. CO. EDWARDS TELEPHONE CO. INC. EMPIRE TELEPHONE CORP - NEW YORK THE FISHERS ISLAND TEL. CO. GERMANTOWN TEL. CO., INC. HANCOCK TEL. CONY FRONTIER COMM. OF NY, INC. MARGARETVILLE TEL. CO. INC. MIDDLEBURGH TELEPHONE CO. ALLTEL NEW YORK INC FULTON NEWPORT TEL. CO., INC. NICHOLVILLE TEL. CO. INC. ALLTEL NEW YORK INC JAMESTOWN OGDEN TELEPHONE COMPANY - NY ONEIDA COUNTY RURAL TEL. CO. ALLTEL NY INC RED JACKET ORISKANY FALLS TEL. CORP. PATTERSONVILLE TEL CO. NEW YORK	0.4507 0.4302 0.4205 0.3365 0.5015 0.8500 0.5824 0.6589 0.2488 0.5899 0.4413 0.2261 0.2590 0.3923 0.2865 0.3238 0.3273 0.5526 0.3241 0.5223	0.4526 0.4454 0.4406 0.3355 0.5482 0.8500 0.5863 0.7721 0.2424 0.6178 0.4530 0.2357 0.2601 0.3924 0.3032 0.3244 0.3235 0.5612 0.3196 0.5537	0.4526 0.4292 0.3689 0.3268 0.5527 0.8500 0.3286 0.8140 0.2331 0.6367 0.5198 0.2276 0.2600 0.3923 0.2959 0.3244 0.3350 0.5593 0.3120 0.5573	0.4526 0.4279 0.3669 0.3169 0.5405 0.8500 0.4962 0.7887 0.1469 0.6454 0.4770 0.2330 0.2431 0.3915 0.3008 0.3244 0.3306 0.5446 0.3066 0.5804
150084 150085 150089 150091 150092 150093 150095 150099 150100 150104 150105 150106 150107 150108 150109 150110 150111 150113 150114 150116 150118	2 2 2 2 2 2 2 2 2 2 2 2 2 2 2 2 2 2 2	NEW YORK (CONT.) TACONIC TEL. CORP. CROWN POINT TEL. CORP. DEPOSIT TELEPHONE CO. INC. DUNKIRK AND FREDONIA TEL. CO. EDWARDS TELEPHONE CO. INC. EMPIRE TELEPHONE CORP - NEW YORK THE FISHERS ISLAND TEL. CO. GERMANTOWN TEL. CO., INC. HANCOCK TEL. CONY FRONTIER COMM. OF NY, INC. MARGARETVILLE TEL. CO. INC. MIDDLEBURGH TELEPHONE CO. ALLTEL NEW YORK INC FULTON NEWPORT TEL. CO., INC. NICHOLVILLE TEL. CO. INC. ALLTEL NEW YORK INC JAMESTOWN OGDEN TELEPHONE COMPANY - NY ONEIDA COUNTY RURAL TEL. CO. ALLTEL NY INC RED JACKET ORISKANY FALLS TEL. CORP. PATTERSONVILLE TEL. CO. NEW YORK PORT BYRON TEL. CO.	0.4507 0.4302 0.4205 0.3365 0.5015 0.8500 0.5824 0.6589 0.2488 0.5899 0.4413 0.2261 0.2590 0.3923 0.2865 0.3238 0.3273 0.5526 0.3241 0.5223 0.2842	0.4526 0.4454 0.4406 0.3355 0.5482 0.8500 0.5863 0.7721 0.2424 0.6178 0.4530 0.2357 0.2601 0.3924 0.3032 0.3244 0.3235 0.5612 0.3196 0.5537 0.2859	0.4526 0.4292 0.3689 0.3268 0.5527 0.8500 0.3286 0.8140 0.2331 0.6367 0.5198 0.2276 0.2600 0.3923 0.2959 0.3244 0.3350 0.5593 0.3120 0.5573 0.3111	0.4526 0.4279 0.3669 0.3169 0.5405 0.8500 0.4962 0.7887 0.1469 0.6454 0.4770 0.2330 0.2431 0.3915 0.3008 0.3244 0.3306 0.5446 0.3066 0.5804 0.2873
150084 150085 150089 150091 150092 150093 150095 150097 150100 150104 150105 150106 150107 150108 150109 150110 150111 150111 150111 150111 150111 150111 150111 150111	2 2 2 2 2 2 2 2 2 2 2 2 2 2 2 2 2 2 2	NEW YORK (CONT.) TACONIC TEL. CORP. CROWN POINT TEL. CORP. DEPOSIT TELEPHONE CO. INC. DUNKIRK AND FREDONIA TEL. CO. EDWARDS TELEPHONE CO. INC. EMPIRE TELEPHONE CORP - NEW YORK THE FISHERS ISLAND TEL. CO. GERMANTOWN TEL. CO., INC. HANCOCK TEL. CONY FRONTIER COMM. OF NY, INC. MARGARETVILLE TEL. CO. INC. MIDDLEBURGH TELEPHONE CO. ALLTEL NEW YORK INC FULTON NEWPORT TEL. CO., INC. NICHOLVILLE TEL. CO. INC. ALLTEL NEW YORK INC JAMESTOWN OGDEN TELEPHONE COMPANY - NY ONEIDA COUNTY RURAL TEL. CO. ALLTEL NY INC RED JACKET ORISKANY FALLS TEL. CORP. PATTERSONVILLE TEL. CO. FRONTIER CORP.	0.4507 0.4302 0.4205 0.3365 0.5015 0.8500 0.5824 0.6589 0.2488 0.5899 0.4413 0.2261 0.2590 0.3923 0.2865 0.3238 0.3273 0.5526 0.3241 0.5223 0.2842 0.1477	0.4526 0.4454 0.4406 0.3355 0.5482 0.8500 0.5863 0.7721 0.2424 0.6178 0.4530 0.2357 0.2601 0.3924 0.3032 0.3244 0.3235 0.5612 0.3196 0.5537 0.2859 0.1552	0.4526 0.4292 0.3689 0.3268 0.5527 0.8500 0.3286 0.8140 0.2331 0.6367 0.5198 0.2276 0.2600 0.3923 0.2959 0.3244 0.3350 0.5593 0.3120 0.5573 0.3111	0.4526 0.4279 0.3669 0.3169 0.5405 0.8500 0.4962 0.7887 0.1469 0.6454 0.4770 0.2330 0.2431 0.3915 0.3008 0.3244 0.3306 0.5446 0.5804 0.2873 0.1057
150084 150085 150085 150099 150092 150093 150095 150097 150100 150104 150105 150106 150107 150108 150109 150110 150111 150113 150114 150116 150118 150118	2 2 2 2 2 2 2 2 2 2 2 2 2 2 2 2 2 2 2	NEW YORK (CONT.) TACONIC TEL. CORP. CROWN POINT TEL. CORP. DEPOSIT TELEPHONE CO. INC. DUNKIRK AND FREDONIA TEL. CO. EDWARDS TELEPHONE CO. INC. EMPIRE TELEPHONE CORP - NEW YORK THE FISHERS ISLAND TEL. CO. GERMANTOWN TEL. CO., INC. HANCOCK TEL. CONY FRONTIER COMM. OF NY, INC. MARGARETVILLE TEL. CO. INC. MIDDLEBURGH TELEPHONE CO. ALLTEL NEW YORK INC FULTON NEWPORT TEL. CO., INC. NICHOLVILLE TEL. CO. INC. ALLTEL NEW YORK INC JAMESTOWN OGDEN TELEPHONE COMPANY - NY ONEIDA COUNTY RURAL TEL. CO. ALLTEL NY INC RED JACKET ORISKANY FALLS TEL. CORP. PATTERSONVILLE TEL. CO. FRONTIER COMP. FRONTIER COMM. OF SENECA GORHAM, INC.	0.4507 0.4302 0.4205 0.3365 0.5015 0.8500 0.5824 0.6589 0.2488 0.5899 0.4413 0.2261 0.2590 0.3923 0.2865 0.3238 0.3273 0.5526 0.3241 0.5223 0.2842 0.1477 0.5313	0.4526 0.4454 0.4406 0.3355 0.5482 0.8500 0.5863 0.7721 0.2424 0.6178 0.4530 0.2357 0.2601 0.3924 0.3032 0.3244 0.3235 0.5612 0.3196 0.5537 0.2859 0.1552 0.5305	0.4526 0.4292 0.3689 0.3268 0.5527 0.8500 0.3286 0.8140 0.2331 0.6367 0.5198 0.2276 0.2600 0.3923 0.2959 0.3244 0.3350 0.5593 0.3120 0.5573 0.3111 0.1586 0.5133	0.4526 0.4279 0.3669 0.3169 0.5405 0.8500 0.4962 0.7887 0.1469 0.6454 0.4770 0.2330 0.2431 0.3915 0.3008 0.3244 0.3306 0.5446 0.3066 0.5804 0.2873 0.1057 0.5129
150084 150085 150089 150091 150092 150093 150095 150097 150100 150104 150105 150106 150107 150108 150109 150110 150111 150113 150114 150116 150118 150118 150122 150128	2 2 2 2 2 2 2 2 2 2 2 2 2 2 2 2 2 2 2	NEW YORK (CONT.) TACONIC TEL. CORP. CROWN POINT TEL. CORP. DEPOSIT TELEPHONE CO. INC. DUNKIRK AND FREDONIA TEL. CO. EDWARDS TELEPHONE CO. INC. EMPIRE TELEPHONE CORP - NEW YORK THE FISHERS ISLAND TEL. CO. GERMANTOWN TEL. CO., INC. HANCOCK TEL. CONY FRONTIER COMM. OF NY, INC. MARGARETVILLE TEL. CO. INC. MIDDLEBURGH TELEPHONE CO. ALLTEL NEW YORK INC FULTON NEWPORT TEL. CO., INC. NICHOLVILLE TEL. CO. INC. ALLTEL NEW YORK INC JAMESTOWN OGDEN TELEPHONE COMPANY - NY ONEIDA COUNTY RURAL TEL. CO. ALLTEL NY INC RED JACKET ORISKANY FALLS TEL. CORP. PATTERSONVILLE TEL CO. PEW YORK PORT BYRON TEL. CO. FRONTIER COMM. OF SENECA GORHAM, INC. FRONTIER COMM. OF SYLVAN LAKE, INC.	0.4507 0.4302 0.4205 0.3365 0.5015 0.8500 0.5824 0.6589 0.2488 0.5899 0.4413 0.2261 0.2590 0.3923 0.2865 0.3238 0.3273 0.5526 0.3241 0.5223 0.2842 0.1477 0.5313 0.3505	0.4526 0.4454 0.4406 0.3355 0.5482 0.8500 0.5863 0.7721 0.2424 0.6178 0.4530 0.2357 0.2601 0.3924 0.3032 0.3244 0.3235 0.5612 0.3196 0.5537 0.2859 0.1552 0.5305 0.3271	0.4526 0.4292 0.3689 0.3268 0.5527 0.8500 0.3286 0.8140 0.2331 0.6367 0.5198 0.2276 0.2600 0.3923 0.2959 0.3244 0.3350 0.5593 0.3120 0.5573 0.3111 0.1586 0.5133 0.3350	0.4526 0.4279 0.3669 0.3169 0.5405 0.8500 0.4962 0.7887 0.1469 0.6454 0.4770 0.2330 0.2431 0.3915 0.3008 0.3244 0.3306 0.5446 0.3066 0.5804 0.2873 0.1057 0.5129 0.3337
150084 150085 150089 150091 150092 150093 150095 150097 150100 150104 150105 150106 150107 150108 150109 150110 150111 150113 150114 150116 150118 150118 150121 150122	2 2 2 2 2 2 2 2 2 2 2 2 2 2 2 2 2 2 2	NEW YORK (CONT.) TACONIC TEL. CORP. CROWN POINT TEL. CORP. DEPOSIT TELEPHONE CO. INC. DUNKIRK AND FREDONIA TEL. CO. EDWARDS TELEPHONE CO. INC. EMPIRE TELEPHONE CORP - NEW YORK THE FISHERS ISLAND TEL. CO. GERMANTOWN TEL. CO., INC. HANCOCK TEL. CONY FRONTIER COMM. OF NY, INC. MARGARETVILLE TEL. CO. INC. MIDDLEBURGH TELEPHONE CO. ALLTEL NEW YORK INC FULTON NEWPORT TEL. CO., INC. NICHOLVILLE TEL. CO. INC. ALLTEL NEW YORK INC JAMESTOWN OGDEN TELEPHONE COMPANY - NY ONEIDA COUNTY RURAL TEL. CO. ALLTEL NY INC RED JACKET ORISKANY FALLS TEL. CORP. PATTERSONVILLE TEL. CO. FRONTIER COMP. FRONTIER COMM. OF SENECA GORHAM, INC. FRONTIER COMM. OF SYLVAN LAKE, INC. TOWNSHIP TEL. CO., INC.	0.4507 0.4302 0.4205 0.3365 0.5015 0.8500 0.5824 0.6589 0.2488 0.5899 0.4413 0.2261 0.2590 0.3923 0.2865 0.3238 0.3273 0.5526 0.3241 0.5223 0.2842 0.1477 0.5313 0.3505 0.4386	0.4526 0.4454 0.4406 0.3355 0.5482 0.8500 0.5863 0.7721 0.2424 0.6178 0.4530 0.2357 0.2601 0.3924 0.3032 0.3234 0.3235 0.5612 0.3196 0.5537 0.2859 0.1552 0.5305 0.3271 0.4554	0.4526 0.4292 0.3689 0.3268 0.5527 0.8500 0.3286 0.8140 0.2331 0.6367 0.5198 0.2276 0.2600 0.3923 0.2959 0.3244 0.3350 0.5593 0.3120 0.5573 0.3111 0.1586 0.5133 0.3350 0.4112	0.4526 0.4279 0.3669 0.3169 0.5405 0.8500 0.4962 0.7887 0.1469 0.6454 0.4770 0.2330 0.2431 0.3915 0.3008 0.3244 0.3306 0.5446 0.3066 0.5804 0.2873 0.1057 0.5129 0.3337 0.4044
150084 150085 150089 150091 150092 150093 150095 150099 150100 150104 150105 150106 150107 150108 150109 150110 150111 150113 150114 150116 150118 150121 150122 150128 150129 150131	2 2 2 2 2 2 2 2 2 2 2 2 2 2 2 2 2 2 2	NEW YORK (CONT.) TACONIC TEL. CORP. CROWN POINT TEL. CORP. DEPOSIT TELEPHONE CO. INC. DUNKIRK AND FREDONIA TEL. CO. EDWARDS TELEPHONE CO. INC. EMPIRE TELEPHONE CORP - NEW YORK THE FISHERS ISLAND TEL. CO. GERMANTOWN TEL. CO., INC. HANCOCK TEL. CONY FRONTIER COMM. OF NY, INC. MARGARETVILLE TEL. CO. INC. MIDDLEBURGH TELEPHONE CO. ALLTEL NEW YORK INC FULTON NEWPORT TEL. CO., INC. NICHOLVILLE TEL. CO. INC. ALLTEL NEW YORK INC JAMESTOWN OGDEN TELEPHONE COMPANY - NY ONEIDA COUNTY RURAL TEL. CO. ALLTEL NY INC RED JACKET ORISKANY FALLS TEL. CORP. PATTERSONVILLE TEL CO. FRONTIER COMP. FRONTIER COMM. OF SENECA GORHAM, INC. FRONTIER COMM. OF SYLVAN LAKE, INC. TOWNSHIP TEL. CO., INC. TRUMANSBURG HOME TEL. CO.	0.4507 0.4302 0.4205 0.3365 0.5015 0.8500 0.5824 0.6589 0.2488 0.5899 0.4413 0.2261 0.2590 0.3923 0.2865 0.3238 0.3273 0.5526 0.3241 0.5223 0.2842 0.1477 0.5313 0.3505 0.4386 0.4726	0.4526 0.4454 0.4406 0.3355 0.5482 0.8500 0.5863 0.7721 0.2424 0.6178 0.4530 0.2357 0.2601 0.3924 0.3032 0.3244 0.3235 0.5612 0.3196 0.5537 0.2859 0.1552 0.5305 0.3271 0.4554 0.4982	0.4526 0.4292 0.3689 0.3268 0.5527 0.8500 0.3286 0.8140 0.2331 0.6367 0.5198 0.2276 0.2600 0.3923 0.2959 0.3244 0.3350 0.5593 0.3120 0.5573 0.3111 0.1586 0.5133 0.3350 0.4112 0.5206	0.4526 0.4279 0.3669 0.3169 0.5405 0.8500 0.4962 0.7887 0.1469 0.6454 0.4770 0.2330 0.2431 0.3915 0.3008 0.3244 0.3306 0.5446 0.3066 0.5804 0.2873 0.1057 0.5129 0.3337 0.4044 0.4768
150084 150085 150089 150091 150092 150093 150095 150097 150100 150104 150105 150106 150107 150108 150110 150111 150113 150114 150116 150118 150121 150122 150128 150129 150131	2 2 2 2 2 2 2 2 2 2 2 2 2 2 2 2 2 2 2	NEW YORK (CONT.)  TACONIC TEL. CORP. CROWN POINT TEL. CORP. DEPOSIT TELEPHONE CO. INC. DUNKIRK AND FREDONIA TEL. CO. EDWARDS TELEPHONE CO. INC. EMPIRE TELEPHONE CORP - NEW YORK THE FISHERS ISLAND TEL. CO. GERMANTOWN TEL. CO., INC. HANCOCK TEL. CONY FRONTIER COMM. OF NY, INC. MARGARETVILLE TEL. CO. INC. MIDDLEBURGH TELEPHONE CO. ALLTEL NEW YORK INC FULTON NEWPORT TEL. CO., INC. NICHOLVILLE TEL. CO. INC. ALLTEL NEW YORK INC JAMESTOWN OGDEN TELEPHONE COMPANY - NY ONEIDA COUNTY RURAL TEL. CO. ALLTEL NY INC RED JACKET ORISKANY FALLS TEL. CORP. PATTERSONVILLE TEL. CO. FRONTIER COMP. FRONTIER COMM. OF SENECA GORHAM, INC. FRONTIER COMM. OF SENECA GORHAM, INC. TRUMANSBURG HOME TEL. CO. VERNON TEL. CO., INC.	0.4507 0.4302 0.4205 0.3365 0.5015 0.8500 0.5824 0.6589 0.2488 0.5899 0.4413 0.2261 0.2590 0.3923 0.2865 0.3238 0.3273 0.5526 0.3241 0.5223 0.2842 0.1477 0.5313 0.3505 0.4386 0.4726 0.4272	0.4526 0.4454 0.4406 0.3355 0.5482 0.8500 0.5863 0.7721 0.2424 0.6178 0.4530 0.2357 0.2601 0.3924 0.3032 0.3244 0.3235 0.5612 0.3196 0.5537 0.2859 0.1552 0.5305 0.3271 0.4554 0.4982 0.4273	0.4526 0.4292 0.3689 0.3268 0.5527 0.8500 0.3286 0.8140 0.2331 0.6367 0.5198 0.2276 0.2600 0.3923 0.2959 0.3244 0.3350 0.5593 0.3120 0.5573 0.3111 0.1586 0.5133 0.3350 0.4112 0.5206 0.3826	0.4526 0.4279 0.3669 0.3169 0.5405 0.8500 0.4962 0.7887 0.1469 0.6454 0.4770 0.2330 0.2431 0.3915 0.3008 0.3244 0.3306 0.5446 0.5804 0.2873 0.1057 0.5129 0.3337 0.4044 0.4768 0.4045
150084 150085 150089 150091 150092 150093 150095 150097 150100 150104 150105 150106 150107 150108 150110 150111 150113 150114 150116 150118 150112 150122 150128 150129 150131 150133	2 2 2 2 2 2 2 2 2 2 2 2 2 2 2 2 2 2 2	NEW YORK (CONT.) TACONIC TEL. CORP. CROWN POINT TEL. CORP. DEPOSIT TELEPHONE CO. INC. DUNKIRK AND FREDONIA TEL. CO. EDWARDS TELEPHONE CO. INC. EMPIRE TELEPHONE CORP - NEW YORK THE FISHERS ISLAND TEL. CO. GERMANTOWN TEL. CO., INC. HANCOCK TEL. CONY FRONTIER COMM. OF NY, INC. MARGARETVILLE TEL. CO. INC. MIDDLEBURGH TELEPHONE CO. ALLTEL NEW YORK INC FULTON NEWPORT TEL. CO., INC. NICHOLVILLE TEL. CO. INC. ALLTEL NEW YORK INC JAMESTOWN OGDEN TELEPHONE COMPANY - NY ONEIDA COUNTY RURAL TEL. CO. ALLTEL NY INC RED JACKET ORISKANY FALLS TEL. CORP. PATTERSONVILLE TEL. CO. FRONTIER CORP. FRONTIER COMM. OF SENECA GORHAM, INC. FRONTIER COMM. OF SENECA GORHAM, INC. TOWNSHIP TEL. CO., INC. TURMANSBURG HOME TEL. CO. VERNON TEL. CO., INC. WARWICK VALLEY TEL. CONY	0.4507 0.4302 0.4205 0.3365 0.5015 0.8500 0.5824 0.6589 0.2488 0.5899 0.4413 0.2261 0.2590 0.3923 0.2865 0.3238 0.3273 0.5526 0.3241 0.5223 0.2842 0.1477 0.5313 0.3505 0.4386 0.4726 0.4272 0.6372	0.4526 0.4454 0.4406 0.3355 0.5482 0.8500 0.5863 0.7721 0.2424 0.6178 0.4530 0.2357 0.2601 0.3924 0.3032 0.3244 0.3235 0.5612 0.3196 0.5537 0.2859 0.1552 0.5305 0.3271 0.4554 0.4982 0.4273 0.6529	0.4526 0.4292 0.3689 0.3268 0.5527 0.8500 0.3286 0.8140 0.2331 0.6367 0.5198 0.2276 0.2600 0.3923 0.2959 0.3244 0.3350 0.5593 0.3120 0.5573 0.3111 0.1586 0.5133 0.3350 0.4112 0.5206 0.3826 0.6470	0.4526 0.4279 0.3669 0.3169 0.5405 0.8500 0.4962 0.7887 0.1469 0.6454 0.4770 0.2330 0.2431 0.3915 0.3008 0.3244 0.3306 0.5446 0.3066 0.5804 0.2873 0.1057 0.5129 0.3337 0.4044 0.4768 0.4045 0.6470
150084 150085 150089 150091 150092 150093 150095 150097 150100 150104 150105 150106 150107 150108 150110 150111 150113 150114 150116 150118 150121 150122 150128 150129 150131	2 2 2 2 2 2 2 2 2 2 2 2 2 2 2 2 2 2 2	NEW YORK (CONT.)  TACONIC TEL. CORP. CROWN POINT TEL. CORP. DEPOSIT TELEPHONE CO. INC. DUNKIRK AND FREDONIA TEL. CO. EDWARDS TELEPHONE CO. INC. EMPIRE TELEPHONE CORP - NEW YORK THE FISHERS ISLAND TEL. CO. GERMANTOWN TEL. CO., INC. HANCOCK TEL. CONY FRONTIER COMM. OF NY, INC. MARGARETVILLE TEL. CO. INC. MIDDLEBURGH TELEPHONE CO. ALLTEL NEW YORK INC FULTON NEWPORT TEL. CO., INC. NICHOLVILLE TEL. CO. INC. ALLTEL NEW YORK INC JAMESTOWN OGDEN TELEPHONE COMPANY - NY ONEIDA COUNTY RURAL TEL. CO. ALLTEL NY INC RED JACKET ORISKANY FALLS TEL. CORP. PATTERSONVILLE TEL. CO. FRONTIER COMP. FRONTIER COMM. OF SENECA GORHAM, INC. FRONTIER COMM. OF SENECA GORHAM, INC. TRUMANSBURG HOME TEL. CO. VERNON TEL. CO., INC.	0.4507 0.4302 0.4205 0.3365 0.5015 0.8500 0.5824 0.6589 0.2488 0.5899 0.4413 0.2261 0.2590 0.3923 0.2865 0.3238 0.3273 0.5526 0.3241 0.5223 0.2842 0.1477 0.5313 0.3505 0.4386 0.4726 0.4272	0.4526 0.4454 0.4406 0.3355 0.5482 0.8500 0.5863 0.7721 0.2424 0.6178 0.4530 0.2357 0.2601 0.3924 0.3032 0.3244 0.3235 0.5612 0.3196 0.5537 0.2859 0.1552 0.5305 0.3271 0.4554 0.4982 0.4273	0.4526 0.4292 0.3689 0.3268 0.5527 0.8500 0.3286 0.8140 0.2331 0.6367 0.5198 0.2276 0.2600 0.3923 0.2959 0.3244 0.3350 0.5593 0.3120 0.5573 0.3111 0.1586 0.5133 0.3350 0.4112 0.5206 0.3826	0.4526 0.4279 0.3669 0.3169 0.5405 0.8500 0.4962 0.7887 0.1469 0.6454 0.4770 0.2330 0.2431 0.3915 0.3008 0.3244 0.3306 0.5446 0.5804 0.2873 0.1057 0.5129 0.3337 0.4044 0.4768 0.4045
150084 150085 150089 150091 150092 150093 150095 150097 150100 150104 150105 150106 150107 150108 150110 150111 150113 150114 150116 150118 150112 150122 150128 150129 150131 150133	2 2 2 2 2 2 2 2 2 2 2 2 2 2 2 2 2 2 2	NEW YORK (CONT.) TACONIC TEL. CORP. CROWN POINT TEL. CORP. DEPOSIT TELEPHONE CO. INC. DUNKIRK AND FREDONIA TEL. CO. EDWARDS TELEPHONE CO. INC. EMPIRE TELEPHONE CORP - NEW YORK THE FISHERS ISLAND TEL. CO. GERMANTOWN TEL. CO., INC. HANCOCK TEL. CONY FRONTIER COMM. OF NY, INC. MARGARETVILLE TEL. CO. INC. MIDDLEBURGH TELEPHONE CO. ALLTEL NEW YORK INC FULTON NEWPORT TEL. CO., INC. NICHOLVILLE TEL. CO. INC. ALLTEL NEW YORK INC JAMESTOWN OGDEN TELEPHONE COMPANY - NY ONEIDA COUNTY RURAL TEL. CO. ALLTEL NY INC RED JACKET ORISKANY FALLS TEL. CORP. PATTERSONVILLE TEL. CO. FRONTIER CORP. FRONTIER COMM. OF SENECA GORHAM, INC. FRONTIER COMM. OF SENECA GORHAM, INC. TOWNSHIP TEL. CO., INC. TURMANSBURG HOME TEL. CO. VERNON TEL. CO., INC. WARWICK VALLEY TEL. CONY	0.4507 0.4302 0.4205 0.3365 0.5015 0.8500 0.5824 0.6589 0.2488 0.5899 0.4413 0.2261 0.2590 0.3923 0.2865 0.3238 0.3273 0.5526 0.3241 0.5223 0.2842 0.1477 0.5313 0.3505 0.4386 0.4726 0.4272 0.6372	0.4526 0.4454 0.4406 0.3355 0.5482 0.8500 0.5863 0.7721 0.2424 0.6178 0.4530 0.2357 0.2601 0.3924 0.3032 0.3244 0.3235 0.5612 0.3196 0.5537 0.2859 0.1552 0.5305 0.3271 0.4554 0.4982 0.4273 0.6529	0.4526 0.4292 0.3689 0.3268 0.5527 0.8500 0.3286 0.8140 0.2331 0.6367 0.5198 0.2276 0.2600 0.3923 0.2959 0.3244 0.3350 0.5593 0.3120 0.5573 0.3111 0.1586 0.5133 0.3350 0.4112 0.5206 0.3826 0.6470	0.4526 0.4279 0.3669 0.3169 0.5405 0.8500 0.4962 0.7887 0.1469 0.6454 0.4770 0.2330 0.2431 0.3915 0.3008 0.3244 0.3306 0.5446 0.3066 0.5804 0.2873 0.1057 0.5129 0.3337 0.4044 0.4768 0.4045 0.6470
150084 150085 150089 150091 150092 150093 150095 150097 150100 150104 150105 150106 150107 150108 150109 150110 150111 150113 150114 150116 150118 150122 150128 150129 150131 150131 150133 150135 150135	2 2 2 2 2 2 2 2 2 2 2 2 2 2 2 2 2 2 2	NEW YORK (CONT.)  TACONIC TEL. CORP.  CROWN POINT TEL. CORP.  DEPOSIT TELEPHONE CO. INC.  DUNKIRK AND FREDONIA TEL. CO.  EDWARDS TELEPHONE CO. INC.  EMPIRE TELEPHONE CO. INC.  EMPIRE TELEPHONE CORP - NEW YORK  THE FISHERS ISLAND TEL. CO.  GERMANTOWN TEL. CO., INC.  HANCOCK TEL. CONY  FRONTIER COMM. OF NY, INC.  MARGARETVILLE TEL. CO. INC.  MIDDLEBURGH TELEPHONE CO.  ALLTEL NEW YORK INC FULTON  NEWPORT TEL. CO., INC.  NICHOLVILLE TEL. CO. INC.  ALLTEL NEW YORK INC JAMESTOWN  OGDEN TELEPHONE COMPANY - NY  ONEIDA COUNTY RURAL TEL. CO.  ALLTEL NY INC RED JACKET  ORISKANY FALLS TEL. CORP.  PATTERSONVILLE TEL CO. PEW YORK  PORT BYRON TEL. CO.  FRONTIER CORP.  FRONTIER COMM. OF SENECA GORHAM, INC.  FRONTIER COMM. OF SYLVAN LAKE, INC.  TOWNSHIP TEL. CO., INC.  TRUMANSBURG HOME TEL. CO.  VERNON TEL. CO., INC.  WARWICK VALLEY TEL. CONY  CITIZENS TELECOMM. CO. OF NY-NY	0.4507 0.4302 0.4205 0.3365 0.5015 0.8500 0.5824 0.6589 0.2488 0.5899 0.4413 0.2261 0.2590 0.3923 0.2865 0.3238 0.3273 0.5526 0.3241 0.5223 0.2842 0.1477 0.5313 0.3505 0.4386 0.4726 0.4272 0.6372 0.1333	0.4526 0.4454 0.4406 0.3355 0.5482 0.8500 0.5863 0.7721 0.2424 0.6178 0.4530 0.2357 0.2601 0.3924 0.3032 0.3244 0.3235 0.5612 0.3196 0.5537 0.2859 0.1552 0.5305 0.3271 0.4554 0.4982 0.4273 0.6529 0.1490	0.4526 0.4292 0.3689 0.3268 0.5527 0.8500 0.3286 0.8140 0.2331 0.6367 0.5198 0.2276 0.2600 0.3923 0.2959 0.3244 0.3350 0.5593 0.3120 0.5573 0.3111 0.1586 0.5133 0.3350 0.4112 0.5206 0.3826 0.6470 0.1398	0.4526 0.4279 0.3669 0.3169 0.5405 0.8500 0.4962 0.7887 0.1469 0.6454 0.4770 0.2330 0.2431 0.3915 0.3008 0.3244 0.3306 0.5446 0.3066 0.5804 0.2873 0.1057 0.5129 0.3337 0.4044 0.4768 0.4045 0.6470 0.1897
150084 150085 150089 150091 150092 150093 150095 150097 150100 150104 150105 150106 150107 150108 150109 150110 150111 150113 150114 150116 150118 150121 150122 150128 150129 150131 150133 150135 154532 154533	2 2 2 2 2 2 2 2 2 2 2 2 2 2 2 2 2 2 2	NEW YORK (CONT.) TACONIC TEL. CORP. CROWN POINT TEL. CORP. DEPOSIT TELEPHONE CO. INC. DUNKIRK AND FREDONIA TEL. CO. EDWARDS TELEPHONE CO. INC. EMPIRE TELEPHONE CORP - NEW YORK THE FISHERS ISLAND TEL. CO. GERMANTOWN TEL. CO., INC. HANCOCK TEL. CONY FRONTIER COMM. OF NY, INC. MARGARETVILLE TEL. CO. INC. MIDDLEBURGH TELEPHONE CO. ALLTEL NEW YORK INC FULTON NEWPORT TEL. CO., INC. NICHOLVILLE TEL. CO. INC. ALLTEL NEW YORK INC JAMESTOWN OGDEN TELEPHONE COMPANY - NY ONEIDA COUNTY RURAL TEL. CO. ALLTEL NY INC RED JACKET ORISKANY FALLS TEL. CORP. PATTERSONVILLE TEL CO. PEW YORK PORT BYRON TEL. CO. FRONTIER CORP. FRONTIER COMM. OF SENECA GORHAM, INC. FRONTIER COMM. OF SYLVAN LAKE, INC. TOWNSHIP TEL. CO., INC. TRUMANSBURG HOME TEL. CO. VERNON TEL. CO., INC. WARWICK VALLEY TEL. COPY CITIZENS TELECOMM. CO. OF NY-NY CITIZENS TELECOMM. CO. OF NY-NED	0.4507 0.4302 0.4205 0.3365 0.5015 0.8500 0.5824 0.6589 0.2488 0.5899 0.4413 0.2261 0.2590 0.3923 0.2865 0.3238 0.3273 0.5526 0.3241 0.5223 0.2842 0.1477 0.5313 0.3505 0.4386 0.4726 0.4272 0.6372 0.1333 0.4928	0.4526 0.4454 0.4406 0.3355 0.5482 0.8500 0.5863 0.7721 0.2424 0.6178 0.4530 0.2357 0.2601 0.3924 0.3032 0.3244 0.3235 0.5612 0.3196 0.5537 0.2859 0.1552 0.5305 0.3271 0.4554 0.4982 0.4273 0.6529 0.1490 0.5020	0.4526 0.4292 0.3689 0.3268 0.5527 0.8500 0.3286 0.8140 0.2331 0.6367 0.5198 0.2276 0.2600 0.3923 0.2959 0.3244 0.3350 0.5593 0.3120 0.5573 0.3111 0.1586 0.5133 0.3350 0.4112 0.5206 0.3826 0.6470 0.1398 0.5361	0.4526 0.4279 0.3669 0.3169 0.5405 0.8500 0.4962 0.7887 0.1469 0.6454 0.4770 0.2330 0.2431 0.3915 0.3008 0.3244 0.3306 0.5446 0.3066 0.5804 0.2873 0.1057 0.5129 0.3337 0.4044 0.4768 0.4045 0.6470 0.1897 0.4761
150084 150085 150089 150091 150092 150093 150095 150097 150100 150104 150105 150106 150107 150108 150110 150111 150113 150114 150116 150118 150121 150122 150128 150129 150133 150133 150135 154532 154533	2 2 2 2 2 2 2 2 2 2 2 2 2 2 2 2 2 2 2	NEW YORK (CONT.)  TACONIC TEL. CORP.  CROWN POINT TEL. CORP.  DEPOSIT TELEPHONE CO. INC.  DUNKIRK AND FREDONIA TEL. CO.  EDWARDS TELEPHONE CO. INC.  EMPIRE TELEPHONE CORP - NEW YORK  THE FISHERS ISLAND TEL. CO.  GERMANTOWN TEL. CO., INC.  HANCOCK TEL. CONY  FRONTIER COMM. OF NY, INC.  MARGARETVILLE TEL. CO. INC.  MIDDLEBURGH TELEPHONE CO.  ALLTEL NEW YORK INC FULTON  NEWPORT TEL. CO., INC.  NICHOLVILLE TEL. CO. INC.  ALLTEL NEW YORK INC JAMESTOWN  OGDEN TELEPHONE COMPANY - NY  ONEIDA COUNTY RURAL TEL. CO.  ALLTEL NY INC RED JACKET  ORISKANY FALLS TEL. CORP.  PATTERSONVILLE TEL CO. NEW YORK  PORT BYRON TEL. CO.  FRONTIER COMM. OF SENECA GORHAM, INC.  FRONTIER COMM. OF SYLVAN LAKE, INC.  TOWNSHIP TEL. CO., INC.  WARWICK VALLEY TEL. CONY  CITIZENS TELECOMM. CO. OF NY-NY  CITIZENS TELECOMM. CO. OF NY-NEET. CNTY	0.4507 0.4302 0.4205 0.3365 0.5015 0.8500 0.5824 0.6589 0.2488 0.5899 0.4413 0.2261 0.2590 0.3923 0.2865 0.3238 0.3273 0.5526 0.3241 0.5223 0.2842 0.1477 0.5313 0.3505 0.4386 0.4726 0.4272 0.6372 0.1333 0.4928 0.3548	0.4526 0.4454 0.4406 0.3355 0.5482 0.8500 0.5863 0.7721 0.2424 0.6178 0.4530 0.2357 0.2601 0.3924 0.3032 0.3244 0.3235 0.5612 0.3196 0.5537 0.2859 0.1552 0.5305 0.3271 0.4554 0.4982 0.4273 0.6529 0.1490 0.5020 0.3686	0.4526 0.4292 0.3689 0.3268 0.5527 0.8500 0.3286 0.8140 0.2331 0.6367 0.5198 0.2276 0.2600 0.3923 0.2959 0.3244 0.3350 0.5593 0.3120 0.5573 0.3111 0.1586 0.5133 0.3350 0.4112 0.5206 0.3826 0.6470 0.1398 0.5361 0.2698	0.4526 0.4279 0.3669 0.3169 0.5405 0.8500 0.4962 0.7887 0.1469 0.6454 0.4770 0.2330 0.2431 0.3915 0.3008 0.3244 0.3306 0.5446 0.3066 0.5804 0.2873 0.1057 0.5129 0.3337 0.4044 0.4768 0.4045 0.6470 0.1897 0.4761 0.3465
150084 150085 150089 150091 150092 150093 150095 150097 150100 150104 150105 150106 150107 150108 150110 150111 150113 150114 150116 150118 150121 150122 150128 150129 150133 150133 150135 154532 154533	2 2 2 2 2 2 2 2 2 2 2 2 2 2 2 2 2 2 2	NEW YORK (CONT.)  TACONIC TEL. CORP.  CROWN POINT TEL. CORP.  DEPOSIT TELEPHONE CO. INC.  DUNKIRK AND FREDONIA TEL. CO.  EDWARDS TELEPHONE CO. INC.  EMPIRE TELEPHONE CORP - NEW YORK  THE FISHERS ISLAND TEL. CO.  GERMANTOWN TEL. CO., INC.  HANCOCK TEL. CONY  FRONTIER COMM. OF NY, INC.  MARGARETVILLE TEL. CO. INC.  MIDDLEBURGH TELEPHONE CO.  ALLTEL NEW YORK INC FULTON  NEWPORT TEL. CO., INC.  NICHOLVILLE TEL. CO. INC.  ALLTEL NEW YORK INC JAMESTOWN  OGDEN TELEPHONE COMPANY - NY  ONEIDA COUNTY RURAL TEL. CO.  ALLTEL NY INC RED JACKET  ORISKANY FALLS TEL. CORP.  PATTERSONVILLE TEL CO. NEW YORK  PORT BYRON TEL. CO.  FRONTIER COMM. OF SENECA GORHAM, INC.  FRONTIER COMM. OF SYLVAN LAKE, INC.  TOWNSHIP TEL. CO., INC.  WARWICK VALLEY TEL. CONY  CITIZENS TELECOMM. CO. OF NY-NY  CITIZENS TELECOMM. CO. OF NY-NEET. CNTY	0.4507 0.4302 0.4205 0.3365 0.5015 0.8500 0.5824 0.6589 0.2488 0.5899 0.4413 0.2261 0.2590 0.3923 0.2865 0.3238 0.3273 0.5526 0.3241 0.5223 0.2842 0.1477 0.5313 0.3505 0.4386 0.4726 0.4272 0.6372 0.1333 0.4928 0.3548	0.4526 0.4454 0.4406 0.3355 0.5482 0.8500 0.5863 0.7721 0.2424 0.6178 0.4530 0.2357 0.2601 0.3924 0.3032 0.3244 0.3235 0.5612 0.3196 0.5537 0.2859 0.1552 0.5305 0.3271 0.4554 0.4982 0.4273 0.6529 0.1490 0.5020 0.3686	0.4526 0.4292 0.3689 0.3268 0.5527 0.8500 0.3286 0.8140 0.2331 0.6367 0.5198 0.2276 0.2600 0.3923 0.2959 0.3244 0.3350 0.5593 0.3120 0.5573 0.3111 0.1586 0.5133 0.3350 0.4112 0.5206 0.3826 0.6470 0.1398 0.5361 0.2698	0.4526 0.4279 0.3669 0.3169 0.5405 0.8500 0.4962 0.7887 0.1469 0.6454 0.4770 0.2330 0.2431 0.3915 0.3008 0.3244 0.3306 0.5446 0.3066 0.5804 0.2873 0.1057 0.5129 0.3337 0.4044 0.4768 0.4045 0.6470 0.1897 0.4761 0.3465
150084 150085 150089 150091 150092 150093 150095 150097 150100 150104 150105 150106 150107 150108 150110 150111 150113 150114 150116 150118 150121 150122 150128 150129 150133 150133 150135 154532 154533	2 2 2 2 2 2 2 2 2 2 2 2 2 2 2 2 2 2 2	NEW YORK (CONT.)  TACONIC TEL. CORP. CROWN POINT TEL. CORP. DEPOSIT TELEPHONE CO. INC. DUNKIRK AND FREDONIA TEL. CO. EDWARDS TELEPHONE CO. INC. EMPIRE TELEPHONE CORP - NEW YORK THE FISHERS ISLAND TEL. CO. GERMANTOWN TEL. CO., INC. HANCOCK TEL. CONY FRONTIER COMM. OF NY, INC. MARGARETVILLE TEL. CO. INC. MIDDLEBURGH TELEPHONE CO. ALLTEL NEW YORK INC FULTON NEWPORT TEL. CO., INC. NICHOLVILLE TEL. CO. INC. ALLTEL NEW YORK INC JAMESTOWN OGDEN TELEPHONE COMPANY - NY ONEIDA COUNTY RURAL TEL. CO. ALLTEL NY INC RED JACKET ORISKANY FALLS TEL. CORP. PATTERSONVILLE TEL. CO. FRONTIER CORP. FRONTIER COMM. OF SENECA GORHAM, INC. FRONTIER COMM. OF SYLVAN LAKE, INC. TOWNSHIP TEL. CO., INC. TRUMANSBURG HOME TEL. CO. VERNON TEL. CO., INC. WARWICK VALLEY TEL. CO-NY CITIZENS TELECOMM. CO. OF NY-NY CITIZENS TELECOMM. CO. OF NY-WEST. CNTY NEW YORK TEL.	0.4507 0.4302 0.4205 0.3365 0.5015 0.8500 0.5824 0.6589 0.2488 0.5899 0.4413 0.2261 0.2590 0.3923 0.2865 0.3238 0.3273 0.5526 0.3241 0.5223 0.2842 0.1477 0.5313 0.3505 0.4386 0.4726 0.4272 0.6372 0.1333 0.4928 0.3548	0.4526 0.4454 0.4406 0.3355 0.5482 0.8500 0.5863 0.7721 0.2424 0.6178 0.4530 0.2357 0.2601 0.3924 0.3032 0.3244 0.3235 0.5612 0.3196 0.5537 0.2859 0.1552 0.5305 0.3271 0.4554 0.4982 0.4273 0.6529 0.1490 0.5020 0.3686	0.4526 0.4292 0.3689 0.3268 0.5527 0.8500 0.3286 0.8140 0.2331 0.6367 0.5198 0.2276 0.2600 0.3923 0.2959 0.3244 0.3350 0.5593 0.3120 0.5573 0.3111 0.1586 0.5133 0.3350 0.4112 0.5206 0.3826 0.6470 0.1398 0.5361 0.2698	0.4526 0.4279 0.3669 0.3169 0.5405 0.8500 0.4962 0.7887 0.1469 0.6454 0.4770 0.2330 0.2431 0.3915 0.3008 0.3244 0.3306 0.5446 0.3066 0.5804 0.2873 0.1057 0.5129 0.3337 0.4044 0.4768 0.4045 0.6470 0.1897 0.4761 0.3465
150084 150085 150089 150091 150092 150093 150095 150097 150100 150104 150105 150106 150107 150108 150110 150111 150113 150114 150116 150118 150121 150122 150128 150129 150131 150133 150135 154532 154533 154534 155130	2 2 2 2 2 2 2 2 2 2 2 2 2 2 2 2 2 2 2	NEW YORK (CONT.) TACONIC TEL. CORP. CROWN POINT TEL. CORP. DEPOSIT TELEPHONE CO. INC. DUNKIRK AND FREDONIA TEL. CO. EDWARDS TELEPHONE CO. INC. EMPIRE TELEPHONE CORP. NEW YORK THE FISHERS ISLAND TEL. CO. GERMANTOWN TEL. CO., INC. HANCOCK TEL. CONY FRONTIER COMM. OF NY, INC. MARGARETVILLE TEL. CO. INC. MIDDLEBURGH TELEPHONE CO. ALLTEL NEW YORK INC FULTON NEWPORT TEL. CO., INC. NICHOLVILLE TEL. CO. INC. ALLTEL NEW YORK INC JAMESTOWN OGDEN TELEPHONE COMPANY - NY ONEIDA COUNTY RURAL TEL. CO. ALLTEL NY INC RED JACKET ORISKANY FALLS TEL. CORP. PATTERSONVILLE TEL CO. NEW YORK PORT BYRON TEL. CO. FRONTIER CORP. FRONTIER COMM. OF SENECA GORHAM, INC. FRONTIER COMM. OF SYLVAN LAKE, INC. TOWNSHIP TEL. CO., INC. TRUMANSBURG HOME TEL. CO. VERNON TEL. CO., INC. WARWICK VALLEY TEL. CONY CITIZENS TELECOMM. CO. OF NY-NY CITIZENS TELECOMM. CO. OF NY-RED HOOK CITIZENS TELECOMM. CO. OF NY-RED HOOK CITIZENS TELECOMM. CO. OF NY-WEST. CNTY NEW YORK TEL.	0.4507 0.4302 0.4205 0.3365 0.5015 0.8500 0.5824 0.6589 0.2488 0.5899 0.4413 0.2261 0.2590 0.3923 0.2865 0.3238 0.3273 0.5526 0.3241 0.5223 0.2842 0.1477 0.5313 0.3505 0.4386 0.4726 0.4272 0.6372 0.1333 0.4928 0.3548 0.1619	0.4526 0.4454 0.4406 0.3355 0.5482 0.8500 0.5863 0.7721 0.2424 0.6178 0.4530 0.2357 0.2601 0.3924 0.3032 0.3244 0.3235 0.5612 0.3196 0.5537 0.2859 0.1552 0.5305 0.3271 0.4554 0.4982 0.4273 0.6529 0.1490 0.5020 0.3686 0.1643	0.4526 0.4292 0.3689 0.3268 0.5527 0.8500 0.3286 0.8140 0.2331 0.6367 0.5198 0.2276 0.2600 0.3923 0.2959 0.3244 0.3350 0.5593 0.3120 0.5573 0.3111 0.1586 0.5133 0.3350 0.4112 0.5206 0.3826 0.6470 0.1398 0.5361 0.2698 0.1503	0.4526 0.4279 0.3669 0.3169 0.5405 0.8500 0.4962 0.7887 0.1469 0.6454 0.4770 0.2330 0.2431 0.3915 0.3008 0.3244 0.3306 0.5446 0.3066 0.5804 0.2873 0.1057 0.5129 0.3337 0.4044 0.4768 0.4045 0.6470 0.1897 0.4761 0.3465 0.1501
150084 150085 150089 150091 150092 150093 150095 150097 150100 150104 150105 150106 150107 150108 150109 150110 150111 150113 150114 150116 150118 150122 150122 150128 150129 150131 150133 150135 154532 154533 154534 155130	2 2 2 2 2 2 2 2 2 2 2 2 2 2 2 2 2 2 2	NEW YORK (CONT.) TACONIC TEL. CORP. CROWN POINT TEL. CORP. DEPOSIT TELEPHONE CO. INC. DUNKIRK AND FREDONIA TEL. CO. EDWARDS TELEPHONE CO. INC. EMPIRE TELEPHONE CORP - NEW YORK THE FISHERS ISLAND TEL. CO. GERMANTOWN TEL. CO., INC. HANCOCK TEL. CO.NY FRONTIER COMM. OF NY, INC. MARGARETVILLE TEL. CO. INC. MIDDLEBURGH TELEPHONE CO. ALLTEL NEW YORK INC. FULTON NEWPORT TEL. CO.,INC. NICHOLVILLE TEL. CO. INC. ALLTEL NEW YORK INC JAMESTOWN OGDEN TELEPHONE COMPANY - NY ONEIDA COUNTY RURAL TEL. CO. ALLTEL NY INC RED JACKET ORISKANY FALLS TEL. CORP. PATTERSONVILLE TEL CO. FRONTIER CORP. FRONTIER CORP. FRONTIER COMM. OF SENECA GORHAM, INC. FRONTIER COMM. OF SYLVAN LAKE, INC. TOWNSHIP TEL. CO., INC. TRUMANSBURG HOME TEL. CO. VERNON TEL. CO., INC. WARWICK VALLEY TEL. CONY CITIZENS TELECOMM. CO. OF NY-NY CITIZENS TELECOMM. CO. OF NY-RED HOOK CITIZENS TELECOMM. CO. OF NY-WEST. CNTY NEW YORK TEL.  NORTH CAROLINA ATLANTIC TEL. MEMB. CORP.	0.4507 0.4302 0.4205 0.3365 0.5015 0.8500 0.5824 0.6589 0.2488 0.5899 0.4413 0.2261 0.2590 0.3923 0.2865 0.3238 0.3273 0.5526 0.3241 0.5223 0.2842 0.1477 0.5313 0.3505 0.4386 0.4726 0.4272 0.6372 0.1333 0.4928 0.3548 0.1619	0.4526 0.4454 0.4406 0.3355 0.5482 0.8500 0.5863 0.7721 0.2424 0.6178 0.4530 0.2357 0.2601 0.3924 0.3032 0.3244 0.3235 0.5612 0.3196 0.5537 0.2859 0.1552 0.5305 0.3271 0.4554 0.4982 0.4273 0.6529 0.1490 0.5020 0.3686 0.1643	0.4526 0.4292 0.3689 0.3268 0.5527 0.8500 0.3286 0.8140 0.2331 0.6367 0.5198 0.2276 0.2600 0.3923 0.2959 0.3244 0.3350 0.5593 0.3120 0.5573 0.3111 0.1586 0.5133 0.3350 0.4112 0.5206 0.3826 0.6470 0.1398 0.5361 0.2698 0.1503	0.4526 0.4279 0.3669 0.3169 0.5405 0.8500 0.4962 0.7887 0.1469 0.6454 0.4770 0.2330 0.2431 0.3915 0.3008 0.3244 0.3306 0.5446 0.3066 0.5804 0.2873 0.1057 0.5129 0.3337 0.4044 0.4768 0.4045 0.6470 0.1897 0.4761 0.3465 0.1501
150084 150085 150089 150091 150092 150093 150095 150097 150100 150104 150105 150106 150107 150108 150110 150111 150113 150114 150116 150118 150121 150122 150128 150129 150131 150133 150135 154534 155130	2 2 2 2 2 2 2 2 2 2 2 2 2 2 2 2 2 2 2	NEW YORK (CONT.)  TACONIC TEL. CORP. CROWN POINT TEL. CORP. DEPOSIT TELEPHONE CO. INC. DUNKIRK AND FREDONIA TEL. CO. EDWARDS TELEPHONE CO. INC. EMPIRE TELEPHONE COPP - NEW YORK THE FISHERS ISLAND TEL. CO. GERMANTOWN TEL. CO., INC. HANCOCK TEL. CONY FRONTIER COMM. OF NY, INC. MARGARETVILLE TEL. CO. INC. MIDDLEBURGH TELEPHONE CO. ALLTEL NEW YORK INC FULTON NEWPORT TEL. CO., INC. NICHOLVILLE TEL. CO. INC. ALLTEL NEW YORK INC JAMESTOWN OGDEN TELEPHONE COMPANY - NY ONEIDA COUNTY RURAL TEL. CO. ALLTEL NY INC RED JACKET ORISKANY FALLS TEL. CORP. PATTERSONVILLE TEL CO. FRONTIER CORP. FRONTIER COMM. OF SENECA GORHAM, INC. FRONTIER COMM. OF SYLVAN LAKE, INC. TOWNSHIP TEL. CO., INC. TRUMANSBURG HOME TEL. CO. VERNON TEL. CO., INC. WARWICK VALLEY TEL. CONY CITIZENS TELECOMM. CO. OF NY-NY CITIZENS TELECOMM. CO. OF NY-NY CITIZENS TELECOMM. CO. OF NY-RED HOOK CITIZENS TELECOMM. CO. OF NY-RED HOOK CITIZENS TELECOMM. CO. OF NY-RED HOOK CITIZENS TELECOMM. CO. OF NY-WEST. CNTY NEW YORK TEL.  NORTH CAROLINA ATLANTIC TEL. MEMB. CORP. BARNARDSVILLE TEL. CO.	0.4507 0.4302 0.4205 0.3365 0.5015 0.8500 0.5824 0.6589 0.2488 0.5899 0.4413 0.2261 0.2590 0.3923 0.2865 0.3238 0.3273 0.5226 0.3241 0.5223 0.2842 0.1477 0.5313 0.3505 0.4386 0.4726 0.4272 0.6372 0.1333 0.4928 0.3548 0.1619	0.4526 0.4454 0.4406 0.3355 0.5482 0.8500 0.5863 0.7721 0.2424 0.6178 0.4530 0.2357 0.2601 0.3924 0.3032 0.3244 0.3235 0.5612 0.3196 0.5537 0.2859 0.1552 0.5305 0.3271 0.4554 0.4982 0.4273 0.6529 0.1643	0.4526 0.4292 0.3689 0.3268 0.5527 0.8500 0.3286 0.8140 0.2331 0.6367 0.5198 0.2276 0.2600 0.3923 0.2959 0.3244 0.3350 0.5593 0.3120 0.5573 0.3111 0.1586 0.5133 0.3350 0.4112 0.5206 0.3826 0.6470 0.1398 0.5361 0.2698 0.1503	0.4526 0.4279 0.3669 0.3169 0.5405 0.8500 0.4962 0.7887 0.1469 0.6454 0.4770 0.2330 0.2431 0.3915 0.3008 0.3244 0.3306 0.5446 0.3066 0.5804 0.2873 0.1057 0.5129 0.3337 0.4044 0.4768 0.4045 0.6470 0.1897 0.4761 0.3465 0.1501

		BY STUDY AREA				
SACODE	TVDE	NAME	1995	1996	1997	1998
SACODE	TITE	NAME	1993	1990	1997	1990
230473	2	CITIZENS TEL. CONC	0.5000	0.4811	0.5155	0.4973
230474	2	THE CONCORD TEL. CO.	0.1414	0.1398	0.1403	0.1407
230476	2	ALLTEL CAROLINA INC NORTH	0.1588	0.1530	0.1368	0.1389
230479	1	GTE SOUTH INC NORTH CAROLINA	0.1502	0.1387	0.1259	0.1181
230483	2	LEXCOM TELEPHONE COMPANY	0.0000	0.0000	0.2060	0.2074
230498	2	SALUDA MOUNTAIN TEL. CO.	0.6581	0.6869	0.6887	0.6772
230502	2	STAR TEL. MEMB. CORP.	0.4457	0.4455	0.4453	0.4455
230509	1	CONTEL OF NC, INC. DBA GTE NC	0.1593	0.1655	0.1512	0.1462
230510	2	WILKES TEL. MEMB. CORP.	0.1889	0.2048	0.2227	0.1402
235193	1	SOUTHERN BELL-NC	0.1423	0.1555	0.1358	0.1152
		NORTH DAKOTA				
381447	2	CONTEL OF ND, INC., DBA GTE ND	0.3858	0.6074	0.6110	0.6200
381604	2	BEK COMMUNICATIONS COOPERATIVE	0.3998	0.5821	0.5819	0.5824
381607	2	CONSOLIDATED TELEPHONE COOPERATIVE		0.7566	0.7756	0.7687
			0.5783			
381610	2	DAKOTA CENTRAL RURAL TEL COOP ASSN	0.5335	0.6930	0.7111	0.7161
381616	2	INTER-COMMUNITY TELEPHONE COMPANY	0.6680	0.7503	0.7559	0.7432
381617	2	MIDSTATE TELEPHONE COMPANY	0.8500	0.8500	0.8500	0.8500
381630	2	POLAR COMMUNICATIONS MUTUAL AID CORP	0.6375	0.6923	0.7028	0.2218
381632	2	RESERVATION TELEPHONE COOPERATIVE	0.5496	0.5948	0.5976	0.6115
381634	2	SOURIS RIVER TELECOMMUNICATIONS COOPERATIVE	0.7713	0.6721	0.6407	0.6733
381637	2	WEST RIVER MUTUAL AID TELEPHONE CORP	0.6332	0.5443	0.5311	0.5556
385144	1	NORTHWESTERN BELL-NORTH DAKOTA	0.2030	0.1970	0.1776	0.1688
		NORTHERN MARIANA ISLANDS				
653700	1	MICRONESIAN TELECOMMUNICATIONS CORPORATION	0.8500	0.8500	0.2731	0.3388
033700	1	WICKONESIAN TELECOWIWIUNICATIONS CURPURATION	0.8300	0.6500	0.2/31	0.5588
		O.V.Y.O.				
		OHIO				
300597	2	CHILLICOTHE TEL. CO.	0.1468	0.2697	0.2519	0.2566
300598	2	MCCLURE TEL. CO.	0.5947	0.6262	0.6188	0.6592
300607	2	CONTINENTAL TEL. CO. OF OHIO	0.3525	0.3465	0.3231	0.3477
	2					
300612		THE FARMERS MUTUAL TEL CO - OKOLONA, OH	0.3797	0.4822	0.5265	0.1706
300613	2	LITTLE MIAMI COMM. CORP.	0.3874	0.3849	0.3690	0.3758
		OHIO (CONT.)				
300615	1	GTE NORTH INC OHIO	0.1128	0.1157	0.1137	0.1117
300630	2	CENTRAL TELEPHONE COMPANY OF OHIO	0.1308	0.1348	0.1527	0.1589
300644	2	THE NOVA TEL. CO.	0.4620	0.5292	0.4636	0.5531
300658	2	SYCAMORE TEL. CO.	0.3854	0.3827	0.4765	0.4474
300661	1	UNITED TEL. CO. OF OHIO	0.1460	0.1481	0.1481	0.1610
300665	2	ALLTEL OHIO INC - WESTERN OHIO	0.1148	0.1202	0.1291	0.1348
300666	2	WESTERN RESERVE TEL. CO.	0.1507	0.1533	0.1541	0.1546
300682	2	C, C & S TELCO, INC OHIO	0.8500	0.8500	0.8500	0.8426
305062	1	CINCINNATI BELL-OHIO	0.1159	0.1156	0.1191	0.1168
305150	1	OHIO BELL TEL CO	0.1123	0.1163	0.1168	0.1193
		OKLAHOMA				
431788	2	KANOKLA TELEPHONE ASSN.INC OK	0.7471	0.8500	0.8500	0.8500
431831	2	SOUTH CENTRAL TEL. ASSN., INCOK	0.7620	0.8500	0.8275	0.7616
431965	2	ALLTEL OKLAHOMA, INC.	0.4969	0.4945	0.5084	0.4664
431966	2	ATLAS TELEPHONE CO.	0.6482	0.6819	0.8301	0.7333
431969	2	BIXBY TELEPHONE CO.	0.3482	0.3386	0.3090	0.3484
431974	2	CANADIAN VALLEY TELEPHONE CO.	0.6797	0.6974	0.6985	0.6708
431976	2	CARNEGIE TELEPHONE CO.INC.	0.5122	0.5898	0.6197	0.6698
431977	2	CENTRAL OKLAHOMA TELEPHONE CO.	0.3944	0.3932	0.3897	0.3928
431979	2	CHEROKEE TELEPHONE CO.	0.6648	0.6843	0.6833	0.6893
431980	2	CHICKASAW TELEPHONE CO.	0.7679	0.8381	0.8381	0.8235
431981	2	CHOUTEAU TELEPHONE CO.	0.5053	0.5053	0.4868	0.4794
431984	2	OKLAHOMA COMMUNICATION SYSTEMS INC.	0.2733	0.2769	0.2859	0.1217
431985	2	CROSS TELEPHONE CO.	0.5411	0.5376	0.5667	0.5470
431988	2	DOBSON TELEPHONE CO.	0.5740	0.6980	0.6128	0.6691
431994	2	GRAND TELEPHONE CO. INC.	0.7035	0.6217	0.6214	0.6305
431995	2	HINTON TELEPHONE CO.	0.3912	0.4289	0.5612	0.4557
432006	2	MCLOUD TELEPHONE CO.	0.3774	0.3900	0.3836	0.4006
432010	2	MID-AMERICA TEL.,INC.	0.6184	0.5334	0.5565	0.5214
432011	2	OKLAHOMA ALLTEL, INC.	0.5487	0.5334	0.5106	0.5048
432013	2	OKLAHOMA TELEPHONE & TELEGRAPH INC.	0.4195	0.6472	0.5741	0.5970
432013	2					
		OKLAHOMA WESTERN TELEPHONE CO.	0.5071	0.5677	0.6070	0.5923
432016	2	PANHANDLE TELEPHONE COOPERATIVE INC.	0.8136	0.8500	0.8500	0.7470
432017	2	PINE TELEPHONE CO INC- OK	0.4424	0.6007	0.7116	0.6668
432018	2	PIONEER TEL. COOP. INC.	0.3157	0.3433	0.3581	0.3532
432020	2	POTTAWATOMIE TELEPHONE CO.	0.4288	0.4601	0.4497	0.4529
432022	2	SALINA-SPAVINAW TEL. CO.,INC.	0.5906	0.5903	0.5328	0.5934
432025	2	SOUTHWEST OKLAHOMA TEL. CO.	0.6845	0.6547	0.6410	0.6401
432029	2	TERRAL TEL. CO.	0.8500	0.8500	0.8500	0.8500
432030	2	TOTAH TELEPHONE CO. INC.	0.5965	0.7291	0.7251	0.7871
432032	2	VALLIANT TELEPHONE COMPANY	0.5194	0.4928	0.4966	0.4871
432034	2	WYANDOTTE TELEPHONE COMPANY	0.8500	0.8500	0.8500	0.8500
	1					
432080	1	GTE SOUTHWEST INC OKLAHOMA	0.1458	0.1539	0.1435	0.1360

CACODE	TVDE	NAME BY STUDY AREA	1995	1996	1007	1998
SACODE	TYPE	NAME	1995	1996	1997	1998
435215	5 1 SOUTHWESTERN BELL-OKLAHOMA		0.1535	0.1466	0.1469	0.1352
		OREGON				
532226	2	MIDVALE TEL. EXCH. INC OR	0.8500	0.8500	0.8500	0.8500
532359	2	BEAVER CREEK COOPERATIVE TEL. CO.	0.4616	0.4744	0.4831	0.4825
532361	2	CENTURYTEL OF EASTERN OREGON	0.2132	0.2277	0.2083	0.1922
532362	2	CANBY TELEPHONE ASSOCIATION	0.4816	0.5014	0.4138	0.4175
532363 532364	2 2	CLEAR CREEK MUTUAL TELEPHONE CO. COLTON TELEPHONE COMPANY	0.4175 0.5103	0.4357 0.5003	0.4685 0.5199	0.4501 0.5159
532369	2	EAGLE TELEPHONE SYSTEM INC.	0.8444	0.8500	0.8500	0.8500
532309	2	CASCADE UTILITIES INC.	0.3995	0.4155	0.4179	0.4229
532375	2	ROOME TELECOMMUNICATIONS INC.	0.8500	0.8500	0.8500	0.8500
532376	2	HELIX TELEPHONE COMPANY	0.7915	0.8500	0.8500	0.8500
532377	2	HOME TELEPHONE COMPANY	0.6216	0.6807	0.6713	0.6692
532378	2	TRANS-CASCADES TELEPHONE COMPANY	0.6490	0.6851	0.7755	0.6386
532383	2	MOLALLA TELEPHONE COMPANY	0.4872	0.4844	0.4821	0.4894
532384	2	MONITOR COOPERATIVE TELEPHONE CO	0.4864	0.5483	0.6009	0.5641
532385	2	MONROE TELEPHONE COMPANY	0.7180	0.7363	0.6497	0.7149
532387	2	NEHALEM TELEPHONE AND TELEGRAPH	0.7570	0.7365	0.7602	0.7516
532388	2	NORTH STATE TELEPHONE COMPANY - OR	0.8417	0.8500	0.8500	0.8500
532389	2	OREGON TELEPHONE CORPORATION	0.7960	0.8500	0.8409	0.8500
532390	2 2	OREGON-IDAHO UTILITIES, INC. PINE TELEPHONE SYSTEM INC OR	0.8500	0.8500	0.8500	0.8500
532392 532393	2	PIONEER TELEPHONE COOPERATIVE	0.8500 0.5499	0.8500 0.5336	0.8500 0.5099	0.8500 0.5161
532397	2	SCIO MUTUAL TEL. ASSOCIATION	0.5732	0.5595	0.5155	0.5525
532400	2	UNITED TELEPHONE CO OF THE NW - OR	0.2067	0.2067	0.2128	0.3323
532404	2	ASOTIN TELEPHONE COMPANY - OREGON	0.8500	0.8500	0.8500	0.8500
532416	1	GTE NORTHWEST INC OREGON	0.1595	0.1700	0.1638	0.1510
		OREGON (CONT.)				
532456	2	MALHEUR HOME TELEPHONE COMPANY	0.6772	0.6850	0.6221	0.6461
533401	2	CITIZENS TELECOMMUNICATIONS COMPANY OF OREGON	0.6048	0.6023	0.5834	0.5574
535163	1	PACIFIC NORTHWEST BELL-OREGON	0.1888	0.1816	0.1728	0.1657
		PENNSYLVANIA				
170149	2	BREEZEWOOD TELEPHONE COMPANY	0.6896	0.7692	0.7711	0.7729
170152	2	CANTON TELEPHONE COMPANY	0.4904	0.5063	0.5088	0.5094
170168	2	ENTERPRISE TELEPHONE COMPANY	0.4394	0.3574	0.3679	0.3630
170169	1	GTE NORTH INC PENNSYLVANIA	0.1179	0.1223	0.1311	0.1322
170170	1	CONTEL OF PA, INC. DBA GTE PA	0.1398	0.1393	0.1305	0.1302
170176	2	ALLTEL PENNSYLVANIA INC.	0.1376	0.1365	0.1274	0.1236
170177	2	LACKAWAXEN TEL. CO.	0.8500	0.8500	0.8500	0.8500
170178 170183	2 2	FRONTIER COMMLAKEWOOD, INC. MAHANOY & MAHANTONGO TEL. CO.	0.3527 0.3480	0.3598 0.3756	0.3808	0.3722 0.3710
170183	2	ARMSTRONG TEL. COPA	0.5697	0.5385	0.3708 0.5003	0.5214
170192	2	NORTH PENN TEL. CO.	0.8350	0.8500	0.8500	0.8500
170194	2	FRONTIER COMMOSWAYO RIVER, INC.	0.8500	0.6802	0.7767	0.7109
170201	1	GTE NORTH, INC PA	0.3780	0.3719	0.3689	0.3654
170206	2	SUGAR VALLEY TEL. CO.	0.5249	0.5036	0.5040	0.4669
170209	1	UNITED TEL. CO. OF PA	0.1488	0.1471	0.1459	0.1775
175000	1	BELL OF PENNSYLVANIA	0.1511	0.1520	0.1413	0.1377
		PUERTO RICO				
633200	1	PUERTO RICO COMMUNICATION AUTHORITY	0.1286	0.1363	0.1440	0.1450
633201	1	PUERTO RICO TEL. CO.	0.1537	0.1393	0.1425	0.1504
		RHODE ISLAND				
585114	1	NEW ENGLAND TELRI	0.2028	0.2018	0.1940	0.1809
		SOUTH CAROLINA				
240479	1	GTE SOUTH INC SOUTH CAROLINA	0.1665	0.1749	0.1721	0.1738
240506	2	UNITED TEL. CO. OF THE CAROLINAS	0.1634	0.1696	0.1696	0.1753
240512	2	BLUFFTON TEL. CO., INC.	0.8500	0.8500	0.8500	0.8500
240517	2	ALLTEL SOUTH CAROLINA INC.	0.2866	0.2968	0.1493	0.1447
240520	2	FARMERS TEL COOP INC - SC	0.2609	0.2656	0.1346	0.1294
240521 240523	2 2	FORT MILL TEL. CO. HARGRAY TEL. CO. INC.	0.0000 0.8500	0.0000 0.8500	0.6191 0.8500	0.6188 0.4268
240526	1	CONTEL OF SC, INC. DBA GTE SC	0.8500	0.8300	0.4007	0.4208
240527	2	HOME TEL. CO., INCSC	0.0000	0.0000	0.3403	0.3216
240528	2	HORRY TEL. COOP. INC.	0.2220	0.2117	0.2238	0.2297
240531	2	LANCASTER TEL. CO.	0.0000	0.0000	0.2159	0.2289
240533	2	MCCLELLANVILLE TEL. CO. INC.	0.4423	0.4919	0.4632	0.4760
240539	2	PBT TELECOM, INC.	0.1760	0.2256	0.2313	0.2427
240542	2	ROCK HILL TEL. CO.	0.0000	0.0000	0.3113	0.1534
240551	2	WILLISTON TEL. CO.	0.3267	0.3020	0.2862	0.2968
245194	1	SOUTHERN BELL-SC	0.1397	0.1388	0.1341	0.1250
		SOUTH DAKOTA				
391647	2	CHEYENNE RIVER SIOUX TRIBAL TEL AUTH	0.5057	0.5446	0.5337	0.5924

		BY STUDY AREA				
SACODE	TYPE	NAME	1995	1996	1997	1998
Bricobe	IIIL	TV LIVIE	1773	1770	1///	1770
201652	2	DAMOTA COORTELECONO CINICATIONS CO DIG	0.5571	0.5007	0.6217	0.57.42
391652	2	DAKOTA COOP TELECOMMUNICATIONS CO INC	0.5571	0.5997	0.6217	0.5743
391659	2	GOLDEN WEST TELECOMM. COOP, INC.	0.4685	0.5303	0.4701	0.5022
391666	2	JEFFERSON TELEPHONE COMPANY - SD	0.8500	0.8500	0.8500	0.8500
391667	2	KADOKA TELEPHONE COMPANY	0.8500	0.8500	0.8464	0.8500
391668	2	KENNEBEC TELEPHONE COMPANY	0.8467	0.8500	0.7804	0.8123
391676	2	SANBORN TEL. COOP.	0.6201	0.7387	0.6384	0.7145
391679	2	STOCKHOLM-STRANDBURG TEL. CO.	0.6429	0.8500	0.8500	0.8500
391680	2	SULLY BUTTES TELEPHONE COOP. INC.	0.5783	0.5908	0.4827	0.5360
	2					
391685		VALLEY TELECOMM. COOP. ASSN.,INC.	0.6158	0.5944	0.6040	0.5837
391689	2	WEST RIVER COOPERATIVE TEL. CO.	0.6848	0.8500	0.8500	0.8500
395145	1	NORTHWESTERN BELL-SOUTH DAKOTA	0.2372	0.2427	0.2276	0.2525
		TENNESSEE				
290280	2	ARDMORE TEL. CO., INC.	0.0000	0.0000	0.3413	0.3450
290552	2	ADAMSVILLE TELEPHONE COMPANY INC.	0.4702	0.4633	0.4628	0.4582
290557	2	CENTURY TEL. OF CLAIBORNE, INC.	0.3222	0.3448	0.3285	0.1132
290562	2	DEKALB TEL. COOP, INC.	0.2491	0.2631	0.3061	0.2661
290567	1	UNITED INTER-MOUNTAIN TEL. COTN	0.1403	0.1391	0.1391	0.1913
290571	2		0.2736	0.1391	0.2897	0.1913
		MILLINGTON TEL. CO., INC.				
290573	2	NORTH CENTRAL TEL COOP, INC.	0.2218	0.2436	0.2697	0.2591
290575	2	TENNESSEE TEL. CO.	0.1337	0.1389	0.1588	0.1567
290578	2	TELLICO TEL. CO., INC.	0.0000	0.0000	0.0000	0.1201
290579	2	TWIN LAKES TEL. COOP. CORP.	0.3026	0.3185	0.3445	0.2964
,		TENNESSEE (CONT.)				
290580	2	CITIZENS TELECOM OF THE VOLUNTEER STATE, LLC	0.2336	0.2357	0.2212	0.1997
294336	1	CITIZENS UTILITIES DBA CITIZENS OF TENN	0.1285	0.1249	0.1824	0.1367
295185	1	SOUTH CENTRAL BELL-TENNESSEE	0.1260	0.1219	0.1163	0.1029
473103	1	SOUTH CENTRAL DELETENNESSEE	0.1200	0.1419	0.1103	0.1029
		TIEN/ A C				
4.40.42.5	_	TEXAS	0.5011	0.5305	0.5511	0.5102
440425	2	CAMERON TELEPHONE COMPANY - TEXAS	0.5211	0.5295	0.5511	0.5183
442039	2	BIG BEND TELEPHONE COMPANY INC.	0.7838	0.7465	0.6252	0.7474
442040	2	BRAZORIA TEL. CO.	0.3034	0.2698	0.2752	0.2705
442041	2	BRAZOS TELEPHONE COOPERATIVE INC.	0.8099	0.5502	0.5053	0.4742
442046	2	CAP ROCK TELEPHONE COMPANY INC.	0.5261	0.5163	0.6179	0.5509
442052	2	CENTRAL TEXAS TELEPHONE CO-OP. INC.	0.4333	0.4125	0.4049	0.3958
442057	2	COLEMAN COUNTY TELEPHONE CO-OP. INC.	0.2420	0.3377	0.4085	0.3902
442059	2	COLORADO VALLEY TELEPHONE CO-OP. INC.	0.3452	0.3927	0.4823	0.4342
442060	2	COMANCHE COUNTY TEL COMPANY INC.	0.5313	0.5841	0.6643	0.6310
442061	2	COMMUNITY TELEPHONE COMPANY, INC.	0.3289	0.3800	0.3666	0.3785
442065	2	CUMBY TELEPHONE COOPERATIVE INC.	0.7964	0.7772	0.8066	0.7613
442066	2	DELL TELEPHONE CO-OP. INC TX	0.8500	0.8500	0.8500	0.8500
442068	2	EASTEX TELEPHONE COOPERATIVE INC.	0.2794	0.2907	0.2381	0.2755
442069	2	ELECTRA TELEPHONE COMPANY, INC.	0.3514	0.4062	0.3639	0.3632
442070	2	ETEX TELEPHONE COOPERATIVE INC.	0.2739	0.3089	0.3267	0.3211
442071	2	FIVE AREA TELEPHONE CO-OP. INC.	0.5118	0.5857	0.6067	0.5802
442072	2	FORT BEND TELEPHONE COMPANY	0.3075	0.2858	0.2580	0.2702
442073	2	BORDER TO BORDER COMMUNICATIONS	0.8500	0.8500	0.8500	0.8500
442076	2	GANADO TELEPHONE COMPANY INC.	0.2472	0.2850	0.3319	0.1177
442080	1	GTE SOUTHWEST INC TEXAS	0.1212	0.1205	0.1174	0.1107
442083	2	GUADALUPE VALLEY TEL CO-OP. INC.	0.4584	0.4577	0.4580	0.4580
442084	2	UNITED TELEPHONE CO. OF TEXAS INC.	0.1169	0.1208	0.1208	0.1431
442086	2	HILL COUNTRY TELEPHONE CO-OP. INC.	0.3972	0.4765	0.4740	0.4597
442090	2	ALENCO COMMUNICATIONS, INC.	0.5997	0.6435	0.5706	0.6410
442091	2	ETS TELEPHONE COMPANY, INC.	0.0000	0.1939	0.4868	0.2376
442093	2	INDUSTRY TELEPHONE COMPANY	0.5510	0.5593	0.6680	0.6288
442097	2	KERRVILLE TELEPHONE COMPANY	0.5068	0.3867	0.3727	0.3565
	2	CENTURY TELEPHONE OF LAKE DALLAS, INC.				
442101		LA WARD TELEPHONE EXCHANGE INC.	0.5723	0.5184	0.5743	0.5456
442103	2		0.4828	0.5774	0.4338	0.1308
442104	2	LAKE LIVINGSTON TEL. CO.	0.6836	0.7232	0.6562	0.6963
442105	2	LIPAN TELEPHONE COMPANY	0.4592	0.5018	0.5015	0.4875
442109	2	LUFKIN-CONROE TELEPHONE EXCHANGE, INC.	0.1199	0.1226	0.1118	0.0979
442112	2	MID-PLAINS RURAL TEL. CO-OP. INC.	0.7065	0.7894	0.8365	0.8348
442114	2	CENTRAL TELEPHONE COMPANY OF TEXAS	0.1566	0.1559	0.1559	0.1626
442116	2	MUENSTER TELEPHONE CORP. OF TEXAS	0.5068	0.5655	0.6059	0.5348
442117	2	CENTURY TELEPHONE OF PORT ARANSAS, INC.	0.8500	0.7552	0.6607	0.7454
442130	2	PEOPLES TELEPHONE COOPERATIVE - TX	0.5320	0.5039	0.4371	0.4779
442131	2	POKA-LAMBRO TELEPHONE COOPERATIVE, INC.	0.5374	0.4990		
					0.4962	0.4729
442134	2	RIVIERA TELEPHONE COMPANY INC.	0.6293	0.5832	0.6522	0.6410
442135	2	SOUTHWEST TEXAS TELEPHONE COMPANY	0.3991	0.5432	0.5700	0.5560
442140	2	CENTURY TELEPHONE OF SAN MARCOS, INC.	0.2985	0.2879	0.3294	0.3122
442141	2	SANTA ROSA TEL. COOP.,INC.	0.4493	0.5011	0.5596	0.4817
442143	2	SOUTH PLAINS TEL. COOP.,INC.	0.3802	0.4028	0.3545	0.3948
442147	2	SUGAR LAND TEL. CO.	0.1406	0.1272	0.1252	0.1267
442150	2	TATUM TEL. CO.	0.3688	0.4030	0.4330	0.3359
442151	2	TAYLOR TEL. CO-OP.,INC.	0.4857	0.3495	0.3269	0.3535
442153	2	TEXAS-ALLTEL, INC.	0.2814	0.2859	0.3093	0.2816
442154	1	CONTEL OF TEXAS, INC.	0.1035	0.1004	0.0963	0.0915
442159	2	VALLEY TELEPHONE CO-OP. INC TX	0.2819	0.2827	0.2746	0.2800

		BY STUDY AREA				
CACODE	TVDE		1995	1996	1007	1998
SACODE	LIPE	NAME	1993	1990	1997	1998
442166	2	WEST TEXAS RURAL TEL. CO-OP. INC.	0.5120	0.5677	0.5554	0.5967
442168	2	WES-TEX TELEPHONE CO-OP.	0.4778	0.5041	0.4785	0.4442
442170	2	XIT RURAL TELEPHONE CO-OP. INC.	0.8303	0.8500	0.8500	0.8500
442262	$\frac{2}{2}$	E.N.M.R. TEL. COOP.,INCTX	0.4665	0.4175	0.5045	0.4252
445216	1	SOUTHWESTERN BELL-TEXAS	0.1135	0.1135	0.1135	0.1076
		UTAH				
502277	2	CENTRAL UTAH TEL. INC.	0.4049	0.3981	0.5125	0.4466
502278	2	EMERY COUNTY FARMERS UNION TEL ASSN	0.4789	0.5297	0.5709	0.5539
502284	2	BEEHIVE TELEPHONE CO., INC., UT	0.8500	0.8500	0.8500	0.8500
502286	2			0.8259		0.8186
		SOUTH CENTRAL UTAH TEL. ASSN. INC.	0.8500		0.8076	
502287	2	UINTAH BASIN TEL. ASSN. INC.	0.7027	0.6820	0.6524	0.6747
502288	2	ALL WEST COMMUNICATIONS-UT	0.6272	0.6477	0.5962	0.5962
503032	2	BEAR LAKE COMMUNICATIONS	0.6806	0.6078	0.8167	0.6797
504429	2	CITIZENS TELECOMMUNICATIONS COMPANY OF UTAH	0.6058	0.7533	0.7584	0.4355
504449	2	NAVAJO COMMUNICATIONS CO INC-UT	0.8500	0.8500	0.8500	0.8500
505107	1	MOUNTAIN BELL-UTAH	0.1716	0.1713	0.1651	0.1605
303107	1	MOCIVIAIN BEEE CIVIII	0.1710	0.1713	0.1031	0.1003
		VEDMONT				
		VERMONT	0.0700	0.0500	0.0400	0.0500
140058	2	LUDLOW TEL. CO.	0.8500	0.8500	0.8500	0.8500
140061	2	NORTHFIELD TEL. CO.	0.8500	0.8500	0.8319	0.8500
140062	2	PERKINSVILLE TEL. CO.	0.8500	0.8500	0.8500	0.8500
140068	2	TOPSHAM TEL. CO., INC.	0.8500	0.8500	0.8500	0.3212
140069	2	WAITSFIELD/FAYSTON TEL. CO.	0.7335	0.7238	0.6738	0.5572
143331	2	NORTHLAND TELEPHONE COMPANY OF VERMONT	0.7533	0.8500	0.8500	0.8500
145115	1	NEW ENGLAND TELVT	0.2531	0.2351	0.2181	0.2165
147332	2	VERMONT TELEPHONE COMPANY, INC.	0.7534	0.8500	0.7981	0.3444
		VIRGIN ISLANDS				
643300	2	VIRGIN ISLANDS TELEPHONE CORPORATION	0.1672	0.1672	0.1672	0.1672
		VIRGINIA				<u>.</u>
190217	2	AMELIA TEL. CORP.	0.3173	0.3079	0.2863	0.3012
190233	1	CONTEL OF VA, INC. DBA GTE VA	0.1894	0.1884	0.1744	0.1606
190249	2	ROANOKE & BOTETOURT TEL. CO.	0.4094	0.4263	0.4265	0.1422
190254	2	CENTRAL TEL. CO. OF VA	0.1686	0.1470	0.1470	0.1422
190479	1	GTE SOUTH INC VIRGINIA	0.2244	0.2347	0.2121	0.2204
190567	1	UNITED INTER-MOUNTAIN TEL. COVA	0.1442	0.1554	0.1554	0.1838
193029	2	NEW CASTLE TEL. CO.	0.3603	0.3597	0.3624	0.3455
195040	1	C & P TEL. CO. OF VA	0.1738	0.1714	0.1627	0.1606
		WASHINGTON				
522400	2	UNITED TELEPHONE CO OF THE NW - WA	0.1780	0.1773	0.1751	0.1727
522404	2	ASOTIN TELEPHONE COMPANY - WA	0.6281	0.6251	0.6328	0.6101
522408	2	CENTURYTEL OF WASHINGTON, INC.	0.1888	0.1880	0.1769	0.1737
522410	2	CENTURYTEL OF COWICHE, INC.	0.3580	0.3653	0.4099	0.3924
522412	2	ELLENSBURG TELEPHONE COMPANY				
			0.5572	0.4403	0.4163	0.4010
522416	1	GTE NORTHWEST INC WASHINGTON	0.1438	0.1400	0.1320	0.1225
522417	2	HAT ISLAND TELEPHONE COMPANY	0.0000	0.0000	0.0000	0.8500
522418	2	PEND OREILLE TELEPHONE COMPANY	0.0000	0.0000	0.8235	0.7577
522419	2	HOOD CANAL TELEPHONE COMPANY	0.8038	0.8270	0.7659	0.8113
522423	2	INLAND TELEPHONE COMPANY - WA	0.6731	0.7219	0.8069	0.7453
522426	2	KALAMA TELEPHONE COMPANY	0.8488	0.8500	0.8442	0.2652
522427	2	LEWIS RIVER TELEPHONE COMPANY INC.	0.6241	0.6429	0.6126	0.5661
522427	2		0.4386	0.4031	0.4296	
		MASHELL TELECOM INC.				0.4123
522437	2	PIONEER TELEPHONE COMPANY	0.7237	0.7029	0.6286	0.6420
522442	2	ST. JOHN TELEPHONE CO.	0.6381	0.6732	0.6137	0.6210
522446	2	TENINO TEL. CO.	0.7562	0.8500	0.7974	0.8500
522447	2	TOLEDO TELEPHONE COMPANY INC.	0.8500	0.6803	0.6318	0.6210
522449	1	CONTEL NORTHWEST INC. DBA GTE SYSTEMS NW-WA	0.1700	0.1293	0.1078	0.0913
522451	2	WESTERN WAHKIAKUM COUNTY TEL COMPANY	0.8500	0.8500	0.7980	0.8500
522452	2	WHIDBEY TEL. CO.	0.8500	0.8500	0.8500	0.8500
522453	2	YCOM NETWORKS, INC.	0.5099	0.4459	0.4093	0.3996
525161	1	PACIFIC NORTHWEST BELL-WASHINGTON	0.1724	0.1679	0.1554	0.1455
		WIECT VIDOUNIA				
200250		WEST VIRGINIA	0.0001	0.7200	0.6024	0.7202
200259	2	HARDY TEL. CO.	0.6931	0.7280	0.6924	0.7292
200267	2	ARMSTRONG TEL. CO.	0.4440	0.4406	0.4509	0.4497
200271	2	CITIZENS MOUNTAIN STATE TEL. CO.	0.3278	0.3859	0.3487	0.5207
204338	2	CITIZENS UTILITIES CO. DBA CITIZENS OF W VA	0.2553	0.3751	0.5322	0.5263
204339	2	CITIZENS UTILITIES CO. DBA CITIZENS OF W VA	0.1844	0.2035	0.1586	0.2086
205050	1	C & P TEL. CO. OF W VA	0.1453	0.1472	0.1340	0.1297
				· <del>-</del>		
		WISCONSIN				
330841	2	CENCOM OF WISCONSIN INC DBA PTI COMMUNICATION	0.3263	0.3404	0.3309	0.3453
330844	2	BADGER TELECOM, INC.	0.0000	0.0000	0.0000	0.1324
		- ,				
330855	2	BRUCE TEL. CO., INC.	0.4696	0.4615	0.5209	0.1515
330857	2	CASCO TEL. CO.	0.2148	0.2205	0.2566	0.2424

		DISIO	JI AKLA			
SACODE	TYPE	NAME	1995	1996	1997	1998
330859	2	CENTRAL STATE TEL. CO.	0.4118	0.3681	0.2835	0.2958
330860	2	CHEQUAMEGON TEL. COOP., INC.	0.7620	0.8500	0.8082	0.2821
330870	2	CRANDON TEL. CO.	0.3515	0.3529	0.3258	0.3439
330877	2	CENTURY TEL. OF FAIRWATER-BRANDON-ALTO, INC		0.2944	0.3116	0.2922
330884	2	CENTURY TELEPHONE OF FORESTVILLE, INC.	0.3260	0.3623	0.3205	0.3566
330886	1	GTE NORTH INC WISCONSIN	0.1344	0.1347	0.1363	0.1353
330891	2	HEADWATERS TEL. CO.	0.4923	0.5148	0.5861	0.1954
330895	2	CENTURY TEL. OF WISCONSIN, INC.	0.1770	0.1724	0.1682	0.1709
330898	2	CENTURY TEL. OF LARSEN-READFIELD, INC.	0.3281	0.3367	0.4107	0.3646
330908	2	MARQUETTE-ADAMS TEL. COOP. INC.	0.7135	0.6965	0.4927	0.6204
330909	2	MIDWAY TEL. CO.	0.4233	0.4206	0.4144	0.4173
330910	2	MILLTOWN MUTUAL TEL. CO.	0.7310	0.6115	0.6675	0.1819
330912	2	FRONTIER COMM. OF MONDOVI, INC.	0.3755	0.4058	0.3798	0.4242
		WISCONSIN (CONT.)				
330913	2	CENTURY TEL. OF MONROE COUNTY, INC.	0.5737	0.4765	0.4744	0.4793
330916	2	MOUNT HOREB TEL. CO.	0.5676	0.5665	0.5639	0.1878
330917	2	MOUNT VERNON TEL. CO.	0.4749	0.5093	0.4939	0.5193
330920	2	NIAGARA TEL. CO.	0.8500	0.8487	0.8500	0.4049
330922	2	CENTURYTEL OF THE MIDWEST-WI/NORTHWEST	0.1340	0.1577	0.1596	0.1680
330924	2	CENTURYTEL OF THE MIDWEST-KENDALL, INC.	0.0000	0.0000	0.0000	0.0000
330931	2	CENTURY TEL. OF SOUTHERN WISCONSIN, INC.	0.4263	0.4374	0.4491	0.4275
330934	2	CENTURYTEL OF THE MIDWEST-WI/PLATTEVILLE	0.4879	0.4958	0.4995	0.4895
330936	2	INDIANHEAD TEL. CO.	0.6913	0.6246	0.5872	0.1802
330937	2	PRICE COUNTY TEL. CO.	0.6931	0.6675	0.6675	0.6006
330940	2	RHINELANDER TEL. CO.	0.4366	0.4569	0.4827	0.1931
330941	2	RIB LAKE TEL. CO.	0.4796	0.4593	0.4684	0.1561
330950	2	CENTURY TEL. OF NORTHWEST WISCONSIN, INC.	0.6528	0.6380	0.6523	0.6522
330952	2	SOUTHEAST TEL. CO. OF WIS., INC.	0.4372	0.4863	0.5230	0.1835
330956	2	CENTURY TEL. OF NORTHERN WISCONSIN, INC.	0.4753	0.4742	0.4560	0.4846
330958	2	TENNEY TEL. CO.	0.5520	0.6375	0.6361	0.6204
330959	2	CENTURYTEL OF MIDWEST-WI/THORP	0.3729	0.4029	0.3973	0.4258
330963	2	UTELCO, INC	0.3665	0.3865	0.3926	0.3886
330964	2	FRONTIER COMM. OF WISCONSIN, INC.	0.2596	0.2916	0.2920	0.2874
330973	2	WITTENBERG TEL. CO.	0.4310	0.3463	0.3370	0.0907
330974	2	WOOD COUNTY TEL. CO.	0.3052	0.3062	0.3062	0.1531
335220	1	WISCONSIN BELL	0.1369	0.1350	0.1336	0.1301
		WYOMING				_
511595	2	UNITED TELEPHONE CO. OF THE WEST-WY	0.8500	0.8500	0.8500	0.8500
512251	2	RANGE TEL. COOPERATIVE INCWY	0.7822	0.7759	0.7189	0.2641
512289	2	CHUGWATER TELEPHONE COMPANY	0.8500	0.8500	0.8500	0.3012
512290	2	ALL WEST COMMUNICATIONS-WY	0.8500	0.8500	0.8500	0.8500
512291	2	DUBOIS TELEPHONE EXCHANGE INC.	0.8500	0.8500	0.8500	0.8500
512295	2	SILVER STAR TEL. CO WY	0.8500	0.8500	0.8500	0.8500
512296	2	TRI-COUNTY TEL. ASSN. INCWY	0.8124	0.8116	0.8326	0.2828
512297	2	UNION TELEPHONE CO.	0.8500	0.8500	0.8500	0.8500
512299	2	CENTURYTEL OF WYOMING, INC.	0.8500	0.8500	0.8500	0.8500
515108	1	MOUNTAIN BELL-WYOMING	0.2677	0.2680	0.2631	0.2679
		AVERAGE SCHEDULE ESTIMATE	0.4159	0.4145	0.4039	0.4153

### TABLE 8.13 STATE CODE REFERENCE

SORTED BY STATE ALPHABET	IICALLY	SORTED B	Y STATE CODE NUMERICALLY
	STATE	STATE	
STATE	CODE	CODE	STATE
ALABAMA	25	10	MAINE
ALASKA	61	11	MASSACHUSETTS
ARIZONA	45	12	NEW HAMPSHIRE
ARKANSAS	40	13	CONNECTICUT
CALIFORNIA	54	14	VERMONT
COLORADO	46	15	NEW YORK
CONNECTICUT	13	16	NEW JERSEY
DELAWARE	56	17	PENNSYLVANIA
DISTRICT OF COLUMBIA	57	18	MARYLAND
FLORIDA	21	19	VIRGINIA
GEORGIA	22	20	WEST VIRGINIA
GUAM	66	21	FLORIDA
HAWAII	62	22	GEORGIA
IDAHO	47	23	NORTH CAROLINA
	34	23	SOUTH CAROLINA
ILLINOIS			
INDIANA	32	25	ALABAMA
IOWA	35	26	KENTUCKY
KANSAS	41	27	LOUISIANA
KENTUCKY	26	28	MISSISSIPPI
LOUISIANA	27	29	TENNESSEE
MAINE	10	30	OHIO
MARYLAND	18	31	MICHIGAN
MASSACHUSETTS	11	32	INDIANA
MICHIGAN	31	33	WISCONSIN
MINNESOTA	36	34	ILLINOIS
		35	IOWA
MISSISSIPPI	28		
MISSOURI	42	36	MINNESOTA
MONTANA	48	37	NEBRASKA
NEBRASKA	37	38	NORTH DAKOTA
NEVADA	55	39	SOUTH DAKOTA
NEW HAMPSHIRE	12	40	ARKANSAS
NEW JERSEY	16	41	KANSAS
NEW MEXICO	49	42	MISSOURI
NEW YORK	15	43	OKLAHOMA
NORTH CAROLINA	23	44	TEXAS
NORTH DAKOTA	38	45	ARIZONA
NORTHERN MARIANA ISLANDS	65	46	
			COLORADO
OHIO	30	47	IDAHO
OKLAHOMA	43	48	MONTANA
OREGON	53	49	NEW MEXICO
PENNSYLVANIA	17	50	UTAH
PUERTO RICO	63	51	WYOMING
RHODE ISLAND	58	52	WASHINGTON
SOUTH CAROLINA	24	53	OREGON
SOUTH DAKOTA	39	54	CALIFORNIA
TENNESSEE	29	55	NEVADA
TEXAS	44	56	DELAWARE
UTAH	50	57	DISTRICT OF COLUMBIA
VERMONT	14	58	RHODE ISLAND
VIRGIN ISLANDS	64	61	ALASKA
VIRGINIA	19	62	HAWAII
WASHINGTON	52	63	PUERTO RICO
WEST VIRGINIA	20	64	VIRGIN ISLANDS
WISCONSIN	33	65	NORTHERN MARIANA ISLAND

## 9. Quality of Service

This section summarizes various kinds of service quality data filed by certain local exchange telephone companies in April 2000 covering the 1999 calendar year. The Federal Communications Commission (FCC or Commission) does not impose service quality standards, *per se*, on communications common carriers. Rather, the Commission annually monitors carrier-submitted data and publishes the most recent quality of service available in this data section prior to releasing a separate report on recent quality of service trends. <sup>1</sup> The data contained here provides an initial view of the most current quality of service data including customer-initiated trouble reports and company responses. This section publicizes information about company performance and, specifically, statistics about company responsiveness to network failures and associated consumer complaints. We include, in the tables following the text of this section, company comparison data about various service parameters including installation, maintenance, switch downtime, and trunk blocking, along with associated customer perception data.

## Background

At the end of 1983, anticipating AT&T's imminent divestiture of its local operating companies, the Commission directed the Common Carrier Bureau to establish a monitoring program that would provide a basis for detecting adverse trends in network service quality. Throughout 1985, the Bureau modified the service quality reporting requirements to reduce unnecessary paperwork and to ensure that needed information would be provided in a more uniform format. The data were received semiannually, typically in March and August, and formed the basis for FCC summary reports published in June 1990 and July 1991.

With the implementation of price-cap regulation for certain local exchange carriers, the Commission made several major changes to the service quality monitoring program beginning with reports filed in 1991. First, the Commission expanded the class of companies filing reports to include non-Bell carriers subject to price-cap regulation. Second, the Commission included service quality reports as part of the Automated Reporting Management Information System (ARMIS). Third, the Commission ordered significant changes to the kinds of data reported. Following these developments,

1 The last report was released December 1, 1999 (mimeo number 96662), which covered data for 1996, 1997 and 1998.

See Policy and Rules Concerning Rates for Dominant Carriers, Second Report and Order, 5 FCC Rcd 6786, 6827-31 (1990) (LEC Price Cap Order) (establishing the current service quality monitoring program and incorporating the service quality reports into the ARMIS program), Erratum, 5 FCC Rcd 7664 (Com. Car. Bur. 1990), modified on recon., 6 FCC Rcd 2637 (1991); aff'd sub nom., Nat'l Rural Telecom Ass'n v. FCC, 988 F.2d 174 (D.C.Cir. 1993).

3 *LEC Price Cap Order*, 5 FCC Rcd 6786, 6827-30. The ARMIS database includes a variety of mechanized company financial and infrastructure reports in addition to the quality-of-service reports. Most data are available disaggregated to a study area or state level.

4 LEC Price Cap Order, 5 FCC Rcd 6786, 6827-30; See Policy and Rules Concerning

the Commission released service quality summary reports in February 1993, March 1994, March 1996, September 1998, and December 1999. Pursuant to requirements in the Telecommunications Act of 1996<sup>5</sup> the Commission reduced the frequency of the filed data from quarterly to annual submissions.<sup>6</sup> In May 1997 relevant definitions were clarified further and these changes have been reflected starting with data covering the 1997 calendar year.<sup>7</sup> This section represents an early view of data filed for 1999, which are subject to revision by the companies.

## Data

The source data used in preparing this section can be extracted from an online database maintained on FCC website at www.fcc.gov/ccb/armis/db. The data are also available from ITS, Inc., at (202) 857-3800. Selected paper filings are available in the Common Carrier Bureau public reference room at 445 12th Street, SW, Washington, D.C. 20554.

The data presented in this section summarize ARMIS 43-05 and 43-06 carrier filings for 1999 and represent an initial view of the data. The tables accompanying this section highlight many of the data elements now received. Tables include data from each major holding company: the regional Bell companies, GTE (including Contel), and Sprint.<sup>8</sup>

Rates for Dominant Carriers, Memorandum Opinion and Order, 6 FCC Rcd 2974 (Com. Car. Bur. 1991) (Service Quality Order), reconsideration 6 FCC Rcd 7462 (Com. Car. Bur. 1991). Previously the Common Carrier Bureau had collected data on five basic service quality measurements from the Bell Operating Companies. These were customer satisfaction levels, dial tone delay, transmission quality, on time service orders, and percentage of call blocking due to equipment failure.

- 5 Telecommunications Act of 1996, Pub. L. No. 104-104, 110 Stat. 56 (1996 Act).
- Orders implementing filing frequency and other reporting requirement changes associated with implementation of the Telecommunications Act of 1996 are as follows: *Implementation of the Telecommunications Act of 1996: Reform of Filing Requirements and Carrier Classifications*, Order and Notice of Proposed Rulemaking, 11 FCC Rcd 11716 (rel. Sep. 12, 1996); *Revision of ARMIS Quarterly Report (FCC Report 43-01) et al.*, Order, 11 FCC Rcd 22508 (Com. Car. Bur., rel. Dec. 17, 1996); *Policy and Rules Concerning Rates for Dominant Carriers*, Memorandum Opinion and Order, 12 FCC Rcd 8115 (rel. May 30, 1997); *Revision of ARMIS Annual Summary Report (FCC Report 43-01) et al.*, Order, 12 FCC Rcd 21831 (Com. Car. Bur., rel. Dec. 16, 1997).
- 7 See Policy and Rules Concerning Rates for Dominant Carriers, Memorandum Opinion and Order, 12 FCC Rcd 8115 (rel. May 30, 1997).
- In February 1992, United Telecommunications Inc. became Sprint Corporation [Local Division]; and in March 1993, Sprint Corporation acquired Centel Corporation. Although Bell Atlantic and NYNEX merged in August 1997, the tables continue to reflect the merged entities separately. Similarly, SBC, Pacific Telesis and Ameritech facilities are shown separately despite the merger of the SBC and Pacific in April 1997 and SBC and Ameritech in October 1999. Bell Atlantic's recent with GTE and its new name Verizon Communications is not reflected in

The data items summarized in the tables largely contain raw data measurements that are not scaled by company indexing processes. This removes a degree of procedural variation among companies. For example, companies file a fairly extensive amount of raw data about switching outages, including outage durations and number of lines affected.

The data summarized in this section contain sums, or weighted averages, of data reported by states or study areas and may be useful in assessing overall trends. Where information is reported in terms of percentages or average time intervals, data presented here are based on a composite of individual study area data that are calculated by weighting the percentage or time interval figures. For example, we weight the percent of commitments met by the corresponding number of orders provided in the filed data.

The items contained in the tables are summarized below. Installation, maintenance and customer complaint data are shown in Table 9.1, and switch downtime and trunk servicing data are shown in Table 9.2. Installation and maintenance data are presented separately for services provided to end users and for interexchange carrier access facilities. Outage data categorized by cause are shown in Table 9.3. Customer perception data are contained in Table 9.4 and the associated survey sample sizes are contained in Table 9.5.

This section has attempted to display data elements that have remained roughly comparable over the past few years. More detailed information on the raw data from which this section has been developed is contained on the Commission's website for the ARMIS database noted above. In addition, complete data descriptions are available in the Commission Orders referenced above. The row numbers and columns associated with the raw source data in the ARMIS 43-05 report are included in the descriptions below.

this report, which reflects carrier status as of the end of 1999.

- Company composite data were typically recalculated on a consistent basis from study area data, as a number of company supplied composites could not be confirmed. Although the companies have prepared their own company rollups, we have discovered various inconsistencies or inaccuracies in some of these company-prepared composites. We have therefore weighted data involving percentages or time intervals in order to arrive at the more consistent composite data shown in the tables and expect that the companies will want to review their procedures for preparing composites. Parameters used for weighting in this section were appropriate for the composite being calculated and were based on the raw data filed by the carriers but are not necessarily shown in the tables. For example, we calculate composite installation interval data by summing the individual study area results multiplied by the number of installation orders reported for each study area and then dividing the result by the total number of orders.
- 10 See footnote 6, supra.
- For rows 110-121 in the raw machine readable data sets, column a or aa is the first column; for rows 130 to 151, column d or ad is the first column; for rows 180 to 190, column k or ak is the first column; for rows 200 to 214, column n or an is the first column; for rows 220 to 319 and

#### 1. Percent of Installation Commitments Met

Percent of installations that were met by the date promised by the company to the customer. It is presented separately for residential and business customers' local service (row 132, columns f and i or af and ai, respectively) and access services provided to carriers (row 112, columns a and c or aa and ac).

### 2. Average Installation Interval (in days)

Average interval (in days) between the installation service order and completion of installation. It is shown separately for access services provided to carriers (row 114, column a and c or aa and ac) and for residential and business customers' local service (row 134, columns f and i or af and ai, respectively). Data on intervals for missed installations (rows 113 and 133) were replaced by average interval described above.

### 3. Average Repair Interval

Average time (in hours) for the company to repair access lines and service subcategories for switched access, high-speed special access, and all special access. Only data for switched and special access services provided to carriers are presented. (See row 121, column a and c or aa and ac.)

# 4. Initial Trouble Reports per Thousand Access Lines

Calculated as the total count of trouble reports reported as "initial trouble reports," divided by the number of access lines in thousands. (Note that multiple calls within a 30 day period associated with the same problem are counted as a single initial trouble, and the number of

333-500, column t is the first column; and for rows 320 to 332, column aa or da is the first column. The companies also file printed copies of their submissions where rows 110-121 are designated as Table I, rows 130-170 are designated as Table II, rows 180-190 are designated as Table III, rows 200-214 are designated as Table IV, rows 220-319 and 333-500 are designated as Table IV-A, and rows 320-332 are designated as Table V. Note that some of the row numbers in the data such as rows 142, 143 and 160 do not appear in numerical order. In addition to definitional wording changes, most of which are minor, rows 111, 131, 160 and 170 (missed installations for customer reasons and subsequent trouble reports) have been added with the 1997 data; however, not all companies have populated the added rows. Many column designations have also been changed and most column labels are now preceded by the letter "a". The reader should note that there are variations in numbers of switches and access lines in the various ARMIS reports that may lead to inconsistencies when comparing data sources; however, these variations are not believed to be significant enough to alter the observations made in this section. Because the entire row and column descriptions and definitions for each year in question are too voluminous to reproduce here, the reader should refer to the relevant Commission Order referenced in a prior footnote describing requirements for the specific data year of interest.

access lines reported and used in the calculation is the total number of access lines divided by 1,000.) This item is subcategorized by Metropolitan Statistical Areas (MSA) (the sum of row 141, column d or ad and row 141, column g or ag divided by the sum of row 140, column d or ad and row 140, column g or ag); non-MSA (the sum of row 141, column e or ae and row 141, column h or ah divided by the sum of row 140, column e or ae and row 140, column h or ah); residence (row 141, column f or af divided by row 140, column f or af); and business (row 141, column i divided by row 140, column i or ai). Note that access lines for data filed in 1997 were requested in whole numbers, but were requested in thousands for prior years.

# 5. Found or Verified Troubles per Thousand Access Lines

Calculated as described in item 4, above. Represents the number of trouble reports in which the company identified a problem (row 141, column j or aj less row 143, column j or aj divided by row 140, column j or aj).

### 6. Repeat Troubles as a percent of Initial Trouble Reports

Calculated as the number of initial trouble reports acted on that recur, or remain unresolved, within 30 days of the initial trouble report, divided by the number of initial trouble reports as described above (row 142, column j or aj divided by row 141, column j or aj). Provides a measure of the effectiveness of the company in resolving troubles at the outset. Subcategorized by MSA, non-MSA, residence, and business. (Also refer to the discussion of data qualifications that follows.)

# 7. Complaints per Million Access Lines

The number of residential and business customer complaints, per million access lines, reported to state or federal regulatory bodies during the reporting period. (Total residence complaints are calculated as the sum of row 331, column aa and row 332, column aa; total business complaints are calculated as the sum of row 321, column aa or da and row 322, column aa or da).

#### 8. Number of Access Lines, Trunk Groups and Switches

The count of in-service access lines (row 140, column j or aj), trunk groups (row 180, column k or ak), and switches (the sum of row 200, column n or an and row 201, column n or an or the sum of row 210, column n or an through row 214, column n or an). Ttrunk groups only include common trunk groups between Local Exchange Carrier (LEC) access tandems and LEC end offices. When comparing current data herein with data in prior reports the reader should note that access lines were reported in thousands in pre 1997 data submissions. Starting with 1997 data submissions access line data was requested in whole numbers. Data for 1995 was annualized as the average of quarterly data.

#### 9. Switches with Downtime

Number of network switches experiencing downtime and the percentage of the total number of company network switches experiencing downtime (row 210, column o or ao through row 214, column o or ao or the sum of row 200, column o or ao and row 201, column o or ao).

# 10. Average Switch Downtime in Seconds per Switch

Total switch downtime divided by the total number of company network switches indicates the average switch downtime in seconds per switch. Shown for all occurrences (the sum of row 200, column p or ap and row 201, column p or ap, multiplied by 60 and divided by the sum of row 200, column n or an and row 201, column n or an) and for unscheduled occurrences greater than 2 minutes (data derived from rows 220 through 319 and rows 333 through 500, columns t through z in the source data divided by the sum of rows 200 and 201, column n or an).

# 11. Unscheduled Downtime Over 2 Minutes per Occurrence

Number of occurrences of more than 2 minutes in duration that were unscheduled, the number of occurrences per million access lines, the average number of minutes per occurrence, the average number of lines affected per occurrence, the average number of line-minutes per occurrence in thousands, and the outage line-minutes per access line. For each outage, the number of lines affected was multiplied by the duration of the outage to provide the line-minutes of outage. The resulting sum of these data represents total outage line-minutes. This number was divided by the total number of access lines to provide line-minutes-per-access-line, and, by the number of occurrences, to provide the line-minutes-per-occurrence. This categorizes the normalized magnitude of the outage in two ways and provides a realistic means to compare the impact of such outages between companies. A separate table is provided for each company showing the number of outages and outage line-minutes by cause. (These items are derived from data in rows 220 through 319 and 333 through 500, columns t through z, in the source data).

# 12. Scheduled Downtime Over 2 Minutes per Occurrence

Determined as in item 11, above, except that it consists of scheduled occurrences. (These items are derived from data contained on rows 220 through 319, and rows 333 through 500, columns t through z, in the source data).

#### 13. Percent of Trunk Groups Meeting Design Objectives

This data item provides the percentage of trunk groups exceeding an industry standard for blocking over the reporting interval (the sum of rows 189 and 190, column k, divided by row 180, column k for 1995 data and the sum of rows 189 and 190, column ak divided by row 180 column ak starting with 1996 data). The trunk groups measured and reported are interexchange access facilities. These represent only a small portion of the total trunk groups in service.

#### Qualifications

The data presented in this section are a first view of recently filed. As in the past we have identified several pitfalls and general qualifications in using quality of service data that are presented below.

Overall, we caution readers to be aware of potential methodological shortcomings and inconsistencies associated with use of the service quality data presented in this section. First, carriers periodically revise submitted data as problems are discovered and data presented here may contain errors or may not reflect the latest updates. Second, although the data are subject to an initial screening by Commission staff and certain problems may have been corrected in carrier-submitted revised filings, there are still potential flaws in the data that will only become apparent when users subject the data to further analysis or compare it with data from other sources.<sup>12</sup>

Third, Commission staff have recalculated holding company totals or data composites and these might not match company-filed totals or composites.<sup>13</sup> This is primarily due to calculation variations regarding, *e.g.*, percentages or average intervals that require weighting in the calculations. Carriers have updated earlier filings numerous times. The data presented here typically reflect data updates to the most recent ARMIS filing of April 2000. We therefore caution the reader that some of the problems that may be discovered in connection with the data presented here resulted from differences in aggregation methodologies, errors including data irregularities, or data revisions that either could not be used or were not available in time for use in this section.<sup>14</sup>

Fourth, outage measurements should be considered in context. For example, the average number of lines affected per event would tend to favor a company with a larger number of smaller or remote switches with lower line counts per switch, while the average outage duration might favor a company with larger switches. Thus, using the average number of lines per event measurement, one 25,000 line switch that is out of service for five minutes would appear to have a greater service impact than ten 2,500 line switches that are out of service for five minutes. That is why we present a grouping

For example, small variations between GTE prepared composites and those that we calculated independently appear to have been caused by inclusion or exclusion of data from study areas such as Micronesia (GTMC) and Alaska (GTAK).

Recent Commission orders have modified definitions in the data collection process in an attempt to remove perceived ambiguities. We note, however, that because this section contains many items whose composites are calculated as weighted sums or averages, we have recalculated company composites for this section to improve consistency and we have pointed out general cautions in using the data. We expect that this will be useful to the companies in their review of internal processes associated with calculation of composites and may enable us to use company-calculated composites in the future.

We have noted in some cases that total access lines as reported in the last column of row 140 does not agree with the sum of the first column entry of rows 320 and 330. Variations in access line and switch counts may affect normalized outage data reported in the tables. In some instances irregularities inherent in the underlying data at the study area level may have resulted in other undetected errors in the calculated composites.

of outage measurements that include the outage line-minutes per event and per 1,000 access lines. We have also added the number of outages per switch as another metric for measuring a company's performance.

Except in the calculation of company composites, we have not, in most cases, deleted or adjusted data. It is expected that the process of data correction will continue as problems are further identified and corrected.

This section presents data that reflect several different ways of measuring switch outages, including line-minutes-per-access line and line-minutes-per-event. Outage line-minutes is a measure that combines both duration and number of lines affected in a single parameter. We derived this parameter from the raw data by simply multiplying the number of lines involved in each outage by the duration of the outage, summing the resulting values and dividing the sum by the total number of access lines or events. Because outage measurements tend to exhibit more variability than other measurements, we have shown in the tables several ways of presenting the results. Improvements in responding to outages by some of the reporting companies may be associated with efforts to improve switch reliability, including working with manufacturers to replace poorly performing switches and to improve performance of existing ones.<sup>15</sup>

Because performance within any single data category may vary widely over time, evaluating a given company's performance by looking at a single measurement may be misleading, especially considering that long lead times might be needed to correct certain problems or that corrections might already be underway. On the other hand, problems that are observed in several service quality measurement categories could also reflect overall service deterioration. We believe that customer complaint and perception levels should be viewed in the context of other measures of performance. However, we have found that it is practically impossible to ascertain whether changes in aggregate customer complaint levels result from developments in a single problem area or reflect a perception of a wider ranging set of problems. For these reasons and because data is now filed annually rather than quarterly we recommend the use of both trend and pattern analysis of the data.

Finally, one of the measurements for which service quality data are collected is the number of service affecting troubles reported by customers. Because of the various classifications of trouble reports, the Commission's May 1997 Order addressed problems relating to subtleties in the definitions associated with the terms "initial" and "repeat" trouble reports. This and other issues were addressed

GTE representatives previously expressed concerns about presentation of its outage data in this section, asserting that the raw number of outages taken out of context would result in GTE appearing worse than other companies due to the large number of small and remote switches in its territory. The use of a menu of data elements as a description of outage performance actually tends to portray performance more equitably for all companies and reduces reporting bias that would tend to result from a more limited description of the data.

This issue was discussed in the last report on service quality and was addressed in recent Commission orders. See Policy and Rules Concerning Rates for Dominant Carriers, Memorandum Opinion and Order, 12 FCC Rcd 8115, 8133 (rel. May 30, 1997); Revision of ARMIS Annual Summary Report (FCC Report 43-01) et al., Order, 12 FCC Rcd 21831, 21835 (Com. Car. Bur., rel. Dec. 16, 1997). See also Federal Communications Commission,

in an October 1993 Order modifying filing requirements and were the subject of further clarification and expansion in subsequent orders leading to the reporting of a new category of recurring trouble reports.<sup>17</sup>

All of these reflections and observations essentially relate to the issue of maintaining the necessary continuity of data measurements. While an attempt has been made to preserve continuity up to this point, detection of errors and changes in reporting requirements that are deemed necessary will introduce discontinuities into certain time series data or eliminate certain items of data entirely.

We note that changes in service quality measurements may be dictated by changes in technology and that the companies periodically wish to change their internal measurement procedures, from which regulatory data are drawn, adding difficulty to long-term measurements. In some cases procedural changes in the data measurement and collection process may be subtle enough so that they are not immediately noticeable in the data. Significant changes in company procedures, however, usually result in noticeable and abrupt changes in data levels. It appears that at least some of these changes are not reported to the Commission. These factors tend to limit the number of years of data available to track service quality trends and will affect the frequency and availability of summary reports that are prepared by the Commission. Although the Commission has made every effort to standardize and rationalize data reporting over the years, given the number of changes to the reporting regimes and predictable future changes, one should not assume exact comparability on all measurements for data sets as they are presented year by year.

It is our experience that service reliability data are, by their nature, subject to a greater volatility than other types of company data. As a general rule, one should be cautious about interpreting individual measurements until one develops a sense of what the data measurements disclose about company performance.

Industry Analysis Division, *Quality-of-Service for the Local Operating Companies Aggregated to the Holding Company Level*, released March 22, 1996 (mimeo 60268) for further discussion.

- See Policy and Rules Concerning Rates for Dominant Carriers, Memorandum Opinion and Order, 8 FCC Rcd 7474, ¶ 26 and attachments (1993). See also Revision of ARMIS Annual Summary Report (FCC Report 43-01) et al., 12 FCC Rcd 21831 (introducing reporting of "subsequent" troubles).
- For those interested in trending customer perception data in this section with that available in prior Reports it should be noted that Bell Atlantic, for example, reported changes to its customer perception surveys that were reflected in its post-1990 data, and Pacific Telesis had noted changes effective in January 1992.

Table 9.1: Company Comparison -- Installation, Maintenance, & Customer Complaints -- 1999

Company	Bell Atlantic I North	Bell Atlantic South	BellSouth	SBC Ameritech	SBC Pacific	SBC Southwestern	US West	GTE	Sprint
ACCESS SERVICES PROVIDED TO CARRIERS S	SWITCHED ACCE	SS							
Percent Installation Commitments Met	97.7	94.2	96.2	91.4	60.7	64.0	86.5	95.7	82.3
Average Installation Interval (days)	41.4	25.7	26.0	70.1	26.8	27.8	41.0	29.5	2.7
Average Repair Interval (hours)	3.2	4.9	2.6	25.7	11.9	4.3	9.7	5.2	13.5
ACCESS SERVICES PROVIDED TO CARRIERS 9	SPECIAL ACCESS	}							
Percent Installation Commitments Met	84.0	85.4	85.1	93.6	74.9	97.0	84.0	90.6	80.0
Average Installation Interval (days)	20.4	15.1	15.9	15.7	22.3	0.0	23.3	20.6	9.8
Average Repair Interval (hours)	4.0	4.2	4.4	3.0	4.4	2.7	4.4	7.9	13.5
LOCAL SERVICES PROVIDED TO RESIDENTIAL A	ND BUSINESS CL	JSTOMERS							
Percent Installation Commitments Met	98.3	97.7	97.3	98.9	98.9	98.5	98.2	98.3	97.7
Residence	98.5	98.3	97.8	99.0	99.0	98.6	98.5	95.5	97.9
Business	97.0	94.0	91.8	97.7	98.0	97.8	96.1	98.6	96.1
Average Installation Interval (days)	1.2	2.2	1.4	2.2	1.8	0.9	1.7	1.6	4.7
Residence	1.1	2.1	1.2	2.1	1.5	0.8	1.4	1.4	4.5
Business	1.8	3.2	2.6	2.9	3.7	1.1	3.2	3.4	5.9
Initial Trouble Reports per Thousand Lines	182.6	156.1	287.8	208.3	153.3	205.1	202.2	173.7	235.8
Total MSA	184.3	157.4	272.5	204.9	152.0	178.2	201.8	166.5	230.1
Total Non MSA	170.6	140.6	379.2	255.1	188.7	346.5	203.7	192.6	247.4
Total Residence	222.8	198.2	336.9	263.2	205.8	245.2	246.5	201.7	277.7
Total Business	108.4	82.1	173.9	110.1	72.1	112.9	109.2	108.2	127.8
Troubles Found per Thousand Lines	131.2	105.1	144.1	147.4	106.6	142.6	141.3	173.4	144.2
Repeat Troubles as a Pct. of Trouble Rpts.	20.1%	22.0%	19.9%	18.1%	16.0%	14.3%	38.4%	NA	13.6%
Total Residence	20.2%	22.5%	20.6%	18.6%	16.3%	14.6%	38.0%	NA	14.0%
Total Business	19.6%	19.9%	16.9%	16.0%	14.8%	12.9%	40.3%	NA	11.1%
Res. Complaints per Mill. Res. Access Lines	263.3	402.6	265.4	312.4	57.0	44.3	1,053.1	131.1	249.4
Bus.Complaints per Mill. Bus. Access Lines	146.6	77.7	120.4	44.4	15.2	12.8	391.1	41.1	118.3

Table 9.2: Company Comparision -- Switch Downtime & Trunk Blocking -- 1999

Company	Bell Atlantic E North	Bell Atlantic South	BellSouth	SBC Ameritech	SBC Pacific	SBC Southwestern	US West	GTE	Sprint
Total Access Lines in Thousands	19,103	22,730	24,458	21,036	18,285	16,287	17,449	20,015	7,879
Total Trunk Groups	1,054	1,090	3,712	1,289	2,089	932	2,920	2,494	4,697
Total Switches	1,297	1,339	1,649	1,432	799	1,658	1,428	4,531	1,359
Switches with Downtime									
Number of Switches	65	59	137	336	109	285	1,107	154	171
As a percentage of Total Switches	5.0%	4.4%	8.3%	23.5%	13.6%	17.2%	77.5%	3.4%	12.6%
Average Switch Downtime in seconds per Switch									
For All Events	59.5	49.7	168.2	61.1	4.4	36.1	214.1	215.4	739.6
For Unscheduled Events Over 2 Minutes	53.1	47.3	158.7	32.0	165.2	3.6	134.7	214.2	665.8
For Unscheduled Downtime More than 2 Minutes									
Number of Occurrences or Events	20	22	98	39	5	10	90	151	119
Events per Hundred Switches	1.5	1.6	5.9	2.7	0.6	0.6	6.3	3.3	8.8
Events per Million Access Lines	1.05	0.97	4.01	1.85	0.27	0.61	5.16	7.54	15.10
Average Outage Duration in Minutes	57.4	48.0	44.5	19.6	440.0	10.0	35.6	107.1	126.7
Average Lines Affected per Event in Thousands	19.0	27.5	20.2	31.3	38.5	42.9	8.8	3.2	4.3
Outage Line-Minutes per Event in Thousands	835.4	1,711.9	602.0	662.5	15,377.5	342.3	515.6	154.1	538.3
Outage Line-Minutes per 1,000 Access Lines	874.6	1,656.9	2,412.1	1,228.2	4,204.9	210.2	2,659.1	1,162.3	8,129.4
For Scheduled Downtime More than 2 Minutes									
Number of Occurrences or Events	18	5	28	22	4	38	469	2	85
Events per Hundred Switches	1.4	0.4	1.7	1.5	0.5	2.3	32.8	0.0	6.3
Events per Million Access Lines	0.94	0.22	1.14	1.05	0.22	2.33	26.88	0.10	10.79
Average Outage Duration in Minutes	6.1	3.3	6.4	23.0	257.7	5.1	2.3	3.6	19.7
Avg. Lines Affected per Event in Thousands	41.1	32.1	21.9	20.5	48.9	38.7	10.4	9.5	10.9
Outage Line-Minutes per Event in Thousands	241.1	106.9	115.2	120.1	19,180.8	178.8	24.9	33.8	164.6
Outage Line-Minutes per 1,000 Access Lines	227.1	23.5	131.9	125.6	4,195.9	417.1	670.1	3.4	1,775.5
% Trunk Grps. Exceeding Blocking Objectives	5.50%	20.73%	3.80%	0.93%	4.88%	1.29%	8.63%	0.64%	1.11%

Table 9.3: Company Comparison -- Switch Downtime Causes -- 1999

Company	Bell Atlantic E	Bell Atlantic	BellSouth	SBC	SBC	SBC	<b>US</b> West	GTE	Sprint
	North	South		Ameritech	Pacific	Southwestern			·
TOTAL NUMBER OF OUTAGES									
1. Scheduled	18	5	28	22	4	38	469	2	85
<ol><li>Proced. Errors Telco. (Inst./Maint.)</li></ol>	5	3	0	2	2	2	3	8	16
<ol><li>Proced. Errors Telco. (Other)</li></ol>	0	1	12	5	0	2	1	6	1
<ol><li>Procedural Errors System Vendors</li></ol>	1	2	12	8	1	1	2	1	1
5. Procedural Errors Other Vendors	1	0	3	0	0	0	1	9	5
6. Software Design	1	4	34	17	0	1	41	16	5
7. Hardware design	0	0	4	0	0	0	4	0	0
8. Hardware Failure	5	5	26	7	0	1	29	69	33
9. Natural Causes	0	1	1	0	0	0	0	10	7
10. Traffic Overload	0	0	0	0	0	0	0	0	0
11. Environmental	0	1	0	0	0	0	0	1	1
<ol><li>12. External Power Failure</li></ol>	2	0	3	0	0	0	6	30	8
13. Massive Line Outage	0	0	0	0	0	0	0	0	13
14. Remote	1	1	0	0	0	0	1	1	13
15. Other/Unknown	4	4	3	0	2	3	2	0	16
TOTAL OUTAGE LINE-MINUTES PER THOUSAND ACC	ESS LINES								
1. Scheduled	227.1	23.5	131.9	125.6	4195.9	417.1	670.1	3.4	1775.5
<ol><li>Proced. Errors Telco. (Inst./Maint.)</li></ol>	463.0	168.8	0.0	10.8	1967.9	15.2	1934.3	21.0	2058.1
<ol><li>Proced. Errors Telco. (Other)</li></ol>	0.0	6.2	81.3	382.9	0.0	82.0	3.3	36.9	2.8
<ol><li>Procedural Errors System Vendors</li></ol>	5.6	54.5	248.2	278.3	1472.8	3.6	1.8	0.3	768.5
<ol><li>Procedural Errors Other Vendors</li></ol>	1.0	0.0	13.8	0.0	0.0	0.0	8.5	96.6	200.2
Software Design	6.0	39.1	752.6	433.7	0.0	10.8	233.8	123.3	1133.3
7. Hardware design	0.0	0.0	13.7	0.0	0.0	0.0	10.3	0.0	0.0
8. Hardware Failure	87.0	102.7	416.0	122.5	0.0	8.3	219.0	565.4	1466.4
9. Natural Causes	0.0	1252.7	0.6	0.0	0.0	0.0	0.0	148.0	478.0
10. Traffic Overload	0.0	0.0	0.0	0.0	0.0	0.0	0.0	0.0	0.0
11. Environmental	0.0	25.6	0.0	0.0	0.0	0.0	0.0	55.1	2.7
<ol><li>12. External Power Failure</li></ol>	204.3	0.0	794.2	0.0	0.0	0.0	240.6	110.6	295.1
13. Massive Line Outage	0.0	0.0	0.0	0.0	0.0	0.0	0.0	0.0	1256.9
14. Remote	15.7	0.5	0.0	0.0	0.0	0.0	2.9	5.3	106.9
15. Other/Unknown	92.1	6.8	91.6	0.0	764.2	90.2	4.7	0.0	360.5

Table 9.4: Company Comparision -- 1999 Customer Perception Surveys

Company	Bell Atlantic North	Bell Atlantic South	BellSouth	SBC Ameritech	SBC Pacific	SBC Southwestern	US West	GTE
Percentage of Customers Dissatisfied								
Installations:								
Residential	5.06	5.66	9.15	7.80	16.34	5.70	7.08	7.08
Small Business	9.46	8.57	8.21	11.30	16.10	7.39	17.40	12.53
Large Business	7.19	10.26	6.06	NA	17.05	7.38	NA	3.27
Repairs:								
Residential	13.87	15.84	15.09	15.30	23.77	7.94	12.97	11.59
Small Business	10.79	13.00	10.73	14.08	16.81	5.98	16.05	12.22
Large Business	10.00	13.02	6.77	NA	19.50	8.12	NA	2.59
Business Office:								
Residential	7.43	5.65	8.39	8.63	13.94	6.54	2.78	1.81
Small Business	8.27	9.94	10.63	14.21	17.37	7.37	6.85	3.44
Large Business	7.55	10.82	6.34	5.17	15.10	5.58	NA	0.90

Table 9.5: Company Comparision -- 1999 Customer Perception Surveys

Company	Bell Atlantic North	Bell Atlantic South	BellSouth	SBC Ameritech	SBC Pacific	SBC Southwestern	US West	GTE
Sample Sizes Customer Perception Surve	eys							
Installations:								
Residential	14,730	10,066	37,611	29,324	15,682	9,365	17,826	21,337
Small Business	14,941	10,590	18,254	27,211	13,470	13,942	7,382	21,413
Large Business	2,019	1,345	NA	NA	4,466	6,112	NA	825
Repairs:								
Residential	14,729	10,042	29,489	28,457	16,108	18,634	11,309	21,345
Small Business	15,105	10,617	20,714	27,986	15,193	14,066	2,706	21,539
Large Business	1,960	1,248	NA	NA	3,813	5,264	NA	754
Business Office:								
Residential	15,995	19,599	27,513	49,513	15,985	27,909	8,509	20,711
Small Business	5,051	6,631	9,798	5,873	26,894	27,627	5,493	14,027
Large Business	1,365	961	962	1,141	6,654	2,062	NA	781

## 10. Infrastructure

The infrastructure information contained in this report is based upon data collected by the FCC as part of its price-cap monitoring procedures. This summary is intended to highlight changes in the use of technology in the local telephone company plant.

The data (ARMIS 43-07 reports<sup>2</sup>) upon which this infrastructure summary is based are filed April 1 for the previous calendar year. This infrastructure report includes data through 1999.<sup>3</sup> The most recent data were filed in April 2000.

# Background

The data items presented here summarize ARMIS Report 43-07, which is filed by local exchange carriers subject to mandatory price-cap regulation. The information contained in this report is for the years 1991 through 1999.

The ARMIS 43-07 reports are filed only by those local exchange companies originally subject to mandatory price-cap regulation--the Bell operating companies (BOCs) and the telephone operating companies owned by GTE.<sup>4</sup> Together, these large companies provide service to more than 90% of the nation's telephone lines. The data are generally filed at the study area level, which typically consists of a company's operations within a state. The state-by-state data are available from the Commission's ARMIS web page at http://www.fcc.gov/ccb/armis/db/ on the World Wide Web.

The information summarized in this report is organized into two tables: Table 10.1 shows switching system data and gross plant expenditures covering all types of plant. Table 10.2 shows transmission system data. Each table contains segments for each of the regional Bell operating companies, one for the companies owned by GTE, and two that summarize data for all the BOCs and

1 These procedures were established in CC Docket No. 87-313.

- 2 ARMIS, an acronym for Automated Reporting Management Information System, is a publicly available repository of financial, plant, demand, and quality-of-service data. Additional infrastructure data are contained in the ARMIS 43-08 report. See Statistics of Communications Common Carriers, published annually by the FCC's Industry Analysis Division for a compilation of 43-08 infrastructure data.
- 3 See Infrastructure of the Local Operating Companies Aggregated to the Holding Company Level, released April 24, 1994 for data for the years 1989 and 1990. Those early years have not been included in this report because some of the data apparently contain discrepancies and are inconsistent with the later years. Reports containing data for the early years can be found in the infrastructure section of the FCC-State Link internet site at http://www.fcc.gov/ccb/stats on the World Wide Web under the file names INFRA99.ZIP, INFRA98.ZIP, INFRA95.ZIP, and INFRA93.ZIP.
- See Policy and Rules Concerning Rates for Dominant Carriers, CC Docket No. 87-313, 5 4 FCC Rcd 6786 (1990) (LEC Price Cap Order), Erratum, 5 FCC Rcd 7664 (1990), and 8 FCC Rcd 7474 (1993).

all reporting companies. The data summarized for each holding company reflect the aggregate of data filed for individual states or study areas and should be useful in assessing overall trends.

In some cases, refiled data may cause values to differ from prior summary reports. Totals associated with GTE and Contel entities have been aggregated into a single GTE composite. Similarly, NYNEX data are included in the Bell Atlantic Total Company data.

# Description of the Technologies and Analysis of the Data

The data in the attached tables provide a historical series for a variety of plant elements that illustrate the deployment of technology in the networks of the major local exchange carriers.<sup>5</sup> The data items provide a picture of the technologies currently in use. For example, although the issue of fiber in the local loop has gained a great deal of attention because of its potential for facilitating development of wideband video services, the progression of lower data-rate digital technologies to greater numbers of customers through an increased use of digital local access has been occurring for some time. Both switching and transmission technologies provide the building blocks that make this possible. In the switch, Signaling System 7 (SS7) provides a means for networks and interoffice switches to communicate with each other. This system uses separate digital links outside the voice channel to accomplish this. Other elements in the data relating to equal access switches and touch-tone capable switches show that nearly all switches now are equipped for both equal access and touch-tone dialing.

A useful overall measure of company activity is the dollar amount of total gross capital expenditures, which increased about 14% for the BOCs in 1999 and 2.5% in 1998. The data reported includes all plant additions on both switching and transmission facilities motivated by modernization, replacement and growth. Total gross capital expenditures should therefore continue to be an important overall parameter in assessing deployment of infrastructure in the local service business. Because construction expenditures may ultimately affect quality of service levels, broad long term changes in the relationship between construction expenditures and access line growth should be of continued interest.

Although there is considerable interest in digital switching, the term "digital switch" by itself is often misleading and does not address the important issues of switching capability and modularity which allows for lower-cost upgrading and capacity expansion. For example, while most network switches are currently classified as digital stored-program-controlled-switches, this classification by itself does not

A number of irregularities including several time series anomalies were noted in the data. Not all data revisions were available in time for inclusion in this report. GTE indicates that at least some of the discrepancies have resulted from system changes made to its data collection systems over the past year. BellSouth indicates that ISDN capable line data (row 490) reflects a change in methodology. Prior data was based on equipped central office pairs. Data for 1999 is based on working lines.

The data is provided as a single number in the ARMIS 43-07 report and includes additions to plant accounts 2110, 2210, 2220, 2230, 2310, 2410, 2680, and 2690.

indicate whether the switch has ISDN or SS7 capability and does not address the issue of modularity that allows lower-cost expansion. Because there are multiple capabilities that may be available in modern digital switches, assessment of digital switching proliferation requires one to look at more than a single statistic. While there are no across-the-board relationships between modularity and switch capability, many of the switches with ISDN capability also tend to be modular in design and can often be upgraded with software that can facilitate lower-cost expansion. ARMIS data currently mandated and being collected only cover circuit switches that provide a dedicated path through the network for the duration of a call, not routers or switches that are used in connection with frame relay, ATM and internet services that are specifically designed to handle data packets or bursts. Information on call routers (packet switches), frame relay and ATM switches is not currently collected but would more accurately portray deployment of current technology than the simple digital/analog categories

ISDN technology provides the service protocols and channel designations for digital services to customers and can convey voice, computer data or compressed video. Basic-rate ISDN services are provided as two 64-kilobit data channels and one 16-kilobit control channel associated with each basic-rate access line. The control channels allow the transfer of special information between the switch and the customer, unavailable with in-band signaling, as well as advanced network-control features currently used in a number of enhanced services. Primary rate ISDN provides the capacity of twenty-three 64-kilobit data channels and one 64-kilobit control channel. Availability of the service is significant and expanding, and newer services are now available that offer broadband digital capability using special terminal equipment that enhances the capability of existing copper access lines.<sup>7</sup> Readers interested in more disaggregated information may wish to examine data at a more localized level than presented here.<sup>8</sup>

In the aggregate, there was a very small increase (less than 1%) in the number of ISDN-capable switches in 1999 following a 15% increase in 1998 and a 22% increase in 1997. The number of ISDN-capable switches has doubled since 1994 and has gone up more than five-fold since 1991 but now with the availability of xDSL access technologies ISDN appears to be growing much more slowly.

These services are generally referred to as xDSL (Digital Subscriber Loop) services. Limited data on the proliferation of xDSL terminal equipment by incumbent carriers are contained in Table 8 of our most recent *Fiber Deployment Update*, released September 9, 1999.

Individual study-area data are also available to address more localized issues. This information is available on the ARMIS Web page at http://www.fcc.gov/ccb/armis/db/ on the World Wide Web.

<sup>9</sup> The companies can promote network modernization along with the systematic growth of high bandwidth services by attracting new customers to digital services with a wider range of digital consumer choices at a variety of data rates and cost. Data trends suggest that rate adjustments and service offerings that promote ISDN as an entry level digital alternative to the broader bandwidth xDSL services might be an effective way to increase the overall market for digital services and allow greater penetration of digital facilities in less urbanized areas. New service offerings at ISDN data rates, could, for example, include a lower cost entry-level non-switched digital service geared to internet users.

Although switch capabilities and modularity tend to vary by vendor, these switches tend to be better able to deal with the changing characteristics of telecommunication traffic.<sup>10</sup>

The companies typically report the number of access lines that can be connected to ISDN service within each wire center or switch. Because ISDN is a digital service, it is equipped to handle communication between computers without the need to first convert the signal to an analog form. Early on it was primarily marketed as a medium for enhanced voice services and was primarily targeted to business users. It has become an increasingly attractive alternative for residential customers and small businesses needing a second line for a computer, and therefore its pricing in relation to the cost of two analog lines can significantly affect proliferation of the service. Not all transmission lines are capable of ISDN or higher rate digital operation. Thus, information on lines capable of handling ISDN data rates was added to the ARMIS 43-07 filing requirements starting with end-of-year 1997 data. This data will be helpful in assessing the capability of existing incumbent carriers to provide basic digital services and is included with this year's summary.

Many of the companies had installed digital switches in response to the equal-access requirements of divestiture. Today, nearly 100% of the Bell company switching entities have equal-access. Although 98% of the BOCs' switches are digital stored-program-controlled switches, only about one-third have ISDN capability. The companies generally have been responding to increased interest in ISDN service and internet use by replacing or upgrading existing switches for ISDN capability. <sup>11</sup>

A number of transmission elements are included in the tables. These illustrate the rapid development of fiber capacity in terms of terminations, sheath kilometers, and links. The number of sheath kilometers of fiber has more than doubled from 1991-1999, with over a half million fiber sheath kilometers being reported in 1999. The number of sheath kilometers of copper has remained steady at about 5.2 million and other sheath data, in relative terms, are not significant.

Table 10.2 also highlights the relative magnitude of equipped and working channels, providing an indication of termination equipment utilization. In both cases, copper has grown about 15% from 1991 to 1999, whereas fiber has increased over five-fold. Analog links have almost disappeared, and the number of interoffice fiber carrier links has surpassed the number of copper carrier links. Although data on links and channels show that circuits connecting local central offices could typically be provided on only two fibers, the economics of fiber deployment have resulted in deployments of typical fiber cables containing more than 40 fibers. This suggests that there is a significant amount of fiber capacity currently unused in the *interoffice* transmission plant.<sup>12</sup>

<sup>10</sup> Continuing changes in demand patterns for new access lines, and in the character of telephone traffic from pure voice traffic to a changing mix of voice and data, underscore the desirability of targeted improvement to the switching infrastructure. Use of easily upgradeable switching systems will be increasingly important.

New marketing, pricing and regulatory approaches designed to promote greater ISDN use by smaller business and residential customers will also promote the use of broadband capabilities and result in improvements to the local infrastructure.

<sup>12</sup> A large portion of the cost of fiber deployment is associated with labor and installation rather

Although the overall level of growth in fiber has been high, its use in the local loop at present is relatively small. The BOCs had an installed base of about 189 million copper-pair mainframe terminations in their central offices for local loop use in 1999. About 2 million BOC fiber terminations had been installed by end-of-year 1999. The data show that growth in central office fiber terminations increased about 10% during 1999 as compared to about 21% in 1998; however customer DS-1 and DS-3 terminations on fiber facilities increased dramatically in 1999 as compared to 1998. Over the longer term, fiber and hybrid copper/fiber systems will likely become increasingly important in the local loop as the number of high-quality copper pairs available to support digital services declines.

than with the cable itself. Thus, the incremental cost of installing a larger fiber cable is typically relatively small. This suggests that the sheath-kilometer parameter shown in the attached tables may be a better measure of fiber coverage than fiber kilometers. In general, care should be exercised in interpreting aggregate fiber data when determining, for example, whether fiber is concentrated in certain parts of a company's service area with relatively little fiber elsewhere. See *FCC Fiber Deployment Update - End of Year 1998*, released September 9, 1999.

			Switching D						
	1991	1992	1993	1994	1995	1996	1997	1998	1999
Total Gross Capital Expenditures (Millions)	\$17,286	\$17,292	\$17,384	\$17,405	\$18,009	\$20,122	\$21,233	\$21,847	\$24,299
Local Switches	16,251	16,506	16,650	16,017	16,157	16,267	16,186	16,117	16,261
Tandems	461	477	475	456	470	484	481	493	492
Hosts	2,000	2,217	2,366	2,309	2,382	2,432	2,515	2,471	2,461
Remotes (Stand Alone Only)	5,632	5,689	6,349	6,706	7,140	7,098	7,164	7,977	8,103
Total Switches	16,392	16,701	16,858	16,195	16,342	16,486	16,448	16,395	16,516
Electromechanical	2,610	1,954	1,493	1,029	739	394	168	0	0
Analog Stored Program Control	2,265	2,007	1,632	1,179	1,002	735	558	431	314
Digital Stored Program Control	11,517	12,739	13,733	13,987	14,601	15,356	15,722	15,964	16,202
Total Number Access Lines in Service (000)	123,022	125,776	129,642	133,409	138,907	143,239	150,043	155,530	159,364
Electromechanical Lines Served	3,310	1,977	1,348	912	596	286	157	0	0
Analog Stored Program Control Lines Served	54,838	49,989	42,746	33,699	29,409	24,803	21,416	16,688	11,713
Digital Stored Program Control Lines Served	64,873	73,815	85,549	98,799	108,903	118,149	128,470	138,842	147,651
Touch-Tone Capable Switches	16,137	16,506	16,697	16,017	16,199	16,267	16,185	16,117	16,262
Access Lines with Touch-Tone Capability (000)	122,849	125,776	129,642	133,376	138,870	143,239	150,043	155,530	159,364
Switches Equipped for Equal Access	11,607	14,211	15,096	15,055	15,600	15,967	16,245	16,374	16,475
Access Lines with Equal Access (000)	118,626	123,193	128,062	132,456	138,324	142,946	149,878	155,530	159,364
Total Switches Equipped w/SS7-394 (InterLATA) Svc.	1,248	5,745	8,037	10,358	11,890	13,171	13,879	15,151	15,994
Lines with SS7-394 (InterLATA) Service (000)	23,377	71,033	96,117	118,616	129,232	137,458	146,677	154,022	158,475
Total Switches Equipped w/SS7-317 (IntraLATA) Svc.	4,091	7,434	8,845	10,584	11,907	13,504	13,903	15,173	16,010
Lines with SS7-317 (IntraLATA) Service (000)	62,193	85,559	102,208	120,239	129,436	137,778	146,743	154,125	158,533
Total Switches Equipped with ISDN	964	1,437	2,146	2,670	3,258	3,852	4,681	5,392	5,404
Lines with Access to ISDN (000)	21,295	29,775	41,970	61,549	77,523	95,113	106,575	121,408	127,030
Basic Rate ISDN (BRI) Interfaces Equipped	298,176	491,430	591,561	801,518	1,039,456	1,507,551	1,797,254	2,491,509	2,720,871
Primary Rate ISDN (PRI) Interfaces Equipped	1,730	3,147	5,816	15,526	32,580	67,885	136,233	234,515	334,910

	To	Table 10.1 otal - Bell Ope	Switching Derating Com						
	1991	1992	1993	1994	1995	1996	1997	1998	1999
Total Gross Capital Expenditures (Millions)	\$14,502	\$14,629	\$14,683	\$14,667	\$15,436	\$17,494	\$18,212	\$18,663	\$21,317
Local Switches	9,829	9,909	9,919	9,862	9,883	9,768	9,733	9,579	9,602
Tandems	302	315	317	313	313	318	316	331	328
Hosts	1,263	1,293	1,411	1,460	1,498	1,503	1,576	1,516	1,516
Remotes (Stand Alone Only)	3,584	4,131	4,617	4,939	5,109	5,173	5,204	5,239	5,242
Total Switches	9,951	10,069	10,089	10,023	10,051	9,966	9,965	9,791	9,825
Electromechanical	1,148	615	296	95	60	1	0	0	0
Analog Stored Program Control	2,167	1,924	1,554	1,133	976	718	548	431	314
Digital Stored Program Control	6,636	7,530	8,239	8,795	9,015	9,247	9,417	9,360	9,511
Total Number Access Lines in Service (000)	107,389	109,995	113,368	117,345	122,266	125,846	131,722	136,426	139,349
Electromechanical Lines Served	1,876	717	264	115	63	1	0	0	0
Analog Stored Program Control Lines Served	53,450	48,959	41,912	33,191	29,031	24,561	21,219	16,688	11,713
Digital Stored Program Control Lines Served	52,062	60,324	71,192	84,040	93,172	101,283	110,503	119,738	127,636
Touch-Tone Capable Switches	9,715	9,909	9,966	9,862	9,925	9,768	9,732	9,579	9,603
Access Lines with Touch-Tone Capability (000)	107,216	109,995	113,368	117,312	122,229	125,846	131,722	136,426	139,349
Switches Equipped for Equal Access	8,601	9,281	9,697	9,933	9,978	9,845	9,936	9,768	9,784
Access Lines with Equal Access (000)	105,415	109,007	112,993	117,266	122,210	125,845	131,722	136,426	139,349
Total Switches Equipped w/SS7-394 (InterLATA) Svc.	1,248	4,246	6,003	8,108	8,960	9,274	9,664	9,624	9,685
Lines with SS7-394 (InterLATA) Service (000)	23,377	64,527	87,232	107,842	116,364	122,266	130,712	135,878	139,214
Total Switches Equipped w/SS7-317 (IntraLATA) Svc.	3,670	5,392	6,688	8,334	8,977	9,286	9,688	9,646	9,701
Lines with SS7-317 (IntraLATA) Service (000)	57,322	76,486	92,493	109,465	116,568	122,344	130,778	135,981	139,271
Total Switches Equipped with ISDN	920	1,219	1,874	2,400	2,868	3,329	3,902	4,146	4,352
Lines with Access to ISDN (000)	20,565	28,376	39,875	56,546	71,274	85,435	95,956	106,834	112,103
Basic Rate ISDN (BRI) Interfaces Equipped	289,292	468,667	560,820	738,506	948,130	1,409,406	1,670,308	2,352,038	2,552,907
Primary Rate ISDN (PRI) Interfaces Equipped	1,653	2,672	4,920	14,120	29,877	60,508	119,768	198,129	287,322

			Switching D lantic Total	ata					
	1991	1992	1993	1994	1995	1996	1997	1998	1999
Total Gross Capital Expenditures (Millions)	\$4,451	\$4,113	\$4,285	\$4,315	\$4,706	\$5,030	\$5,333	\$5,670	\$6,830
Local Switches	2,720	2,733	2,712	2,705	2,696	2,684	2,703	2,616	2,636
Tandems	72	65	65	65	65	71	67	67	74
Hosts	364	354	349	358	371	367	365	369	381
Remotes (Stand Alone Only)	1,170	1,329	1,365	1,407	1,424	1,444	1,447	1,405	1,437
Total Switches	2,750	2,768	2,747	2,738	2,729	2,723	2,737	2,655	2,682
Electromechanical	128	0	0	0	0	0	0	0	0
Analog Stored Program Control	541	463	349	246	194	137	86	37	16
Digital Stored Program Control	2,081	2,305	2,398	2,492	2,535	2,586	2,651	2,618	2,666
Total Number Access Lines in Service (000)	33,159	33,879	34,774	35,745	36,959	38,305	39,714	40,838	41,833
Electromechanical Lines Served	447	0	0	0	0	0	0	0	0
Analog Stored Program Control Lines Served	13,564	11,797	9,750	7,569	5,576	4,057	2,975	1,442	568
Digital Stored Program Control Lines Served	19,148	22,082	25,024	28,176	31,383	34,248	36,739	39,396	41,266
Touch-Tone Capable Switches	2,633	2,733	2,712	2,705	2,692	2,684	2,703	2,616	2,636
Access Lines with Touch-Tone Capability (000)	33,034	33,879	34,774	35,745	36,959	38,305	39,714	40,838	41,833
Switches Equipped for Equal Access	2,578	2,723	2,728	2,738	2,729	2,723	2,737	2,655	2,682
Access Lines with Equal Access (000)	32,833	33,787	34,722	35,745	36,959	38,305	39,714	40,838	41,833
Total Switches Equipped w/SS7-394 (InterLATA) Svc.	161	1,183	1,690	2,381	2,577	2,650	2,707	2,644	2,671
Lines with SS7-394 (InterLATA) Service (000)	3,147	15,819	24,540	31,970	34,877	37,173	39,422	40,515	41,778
Total Switches Equipped w/SS7-317 (IntraLATA) Svc.	1,608	2,045	2,328	2,493	2,576	2,661	2,718	2,655	2,682
Lines with SS7-317 (IntraLATA) Service (000)	20,307	25,639	29,521	32,881	34,948	37,222	39,473	40,573	41,833
Total Switches Equipped with ISDN	359	409	629	839	930	1,079	1,220	1,298	1,306
Lines with Access to ISDN (000)	9,357	9,977	13,406	21,107	22,117	27,682	31,125	34,367	36,336
Basic Rate ISDN (BRI) Interfaces Equipped	42,409	132,307	164,380	282,051	363,320	505,652	660,542	1,088,060	1,167,022
Primary Rate ISDN (PRI) Interfaces Equipped	7	301	958	6,393	12,507	24,775	43,922	71,983	97,177

			Switching Da Companies						
	1991	1992	1993	1994	1995	1996	1997	1998	1999
Total Gross Capital Expenditures (Millions)	\$2,841	\$2,925	\$3,012	\$3,118	\$3,160	\$3,269	\$3,477	\$3,459	\$4,317
Local Switches	1,666	1,664	1,661	1,658	1,647	1,650	1,654	1,653	1,649
Tandems	62	66	70	70	71	70	70	71	71
Hosts	270	272	269	280	289	297	317	307	306
Remotes (Stand Alone Only)	696	703	714	732	742	747	766	765	765
Total Switches	1,680	1,678	1,680	1,677	1,668	1,670	1,674	1,673	1,668
Electromechanical	0	0	0	0	0	0	0	0	0
Analog Stored Program Control	318	283	236	182	158	130	106	100	83
Digital Stored Program Control	1,362	1,395	1,444	1,495	1,510	1,540	1,568	1,573	1,585
Total Number Access Lines in Service (000)	17,972	18,607	19,233	20,141	21,064	22,019	23,080	23,909	24,458
Electromechanical Lines Served	0	0	0	0	0	0	0	0	0
Analog Stored Program Control Lines Served	7,726	7,173	5,929	4,837	4,455	4,020	3,746	3,536	2,972
Digital Stored Program Control Lines Served	10,246	11,434	13,304	15,304	16,609	17,999	19,334	20,373	21,486
Touch-Tone Capable Switches	1,666	1,664	1,661	1,658	1,647	1,650	1,654	1,653	1,649
Access Lines with Touch-Tone Capability (000)	17,972	18,607	19,233	20,141	21,064	22,019	23,080	23,909	24,458
Switches Equipped for Equal Access	1,680	1,678	1,680	1,677	1,668	1,670	1,674	1,673	1,668
Access Lines with Equal Access (000)	17,972	18,607	19,233	20,141	21,064	22,019	23,080	23,909	24,458
Total Switches Equipped w/SS7-394 (InterLATA) Svc.	590	966	1,447	1,627	1,629	1,652	1,674	1,673	1,668
Lines with SS7-394 (InterLATA) Service (000)	9,391	14,231	18,067	20,118	20,737	21,874	23,080	23,909	24,458
Total Switches Equipped w/SS7-317 (IntraLATA) Svc.	956	1,121	1,452	1,628	1,630	1,652	1,674	1,673	1,668
Lines with SS7-317 (IntraLATA) Service (000)	14,635	15,959	18,122	20,136	20,755	21,874	23,080	23,909	24,458
Total Switches Equipped with ISDN	171	224	324	407	467	518	584	596	645
Lines with Access to ISDN (000)	3,319	4,934	7,606	9,708	10,988	12,948	14,894	15,980	17,413
Basic Rate ISDN (BRI) Interfaces Equipped	34,613	50,774	65,607	76,348	80,641	122,043	167,512	183,458	202,391
Primary Rate ISDN (PRI) Interfaces Equipped	282	559	1,814	3,534	4,803	9,154	21,389	33,564	51,669

	S	Table 10.1 S BC Ameri	Switching Date tech Compa						
	1991	1992	1993	1994	1995	1996	1997	1998	1999
Total Gross Capital Expenditures (Millions)	\$1,877	\$1,716	\$1,719	\$1,517	\$1,578	\$1,997	\$1,912	\$2,250	\$2,244
Local Switches	1,421	1,433	1,422	1,413	1,415	1,410	1,435	1,419	1,432
Tandems	49	46	47	47	46	46	47	51	52
Hosts	224	178	230	236	238	236	243	236	234
Remotes (Stand Alone Only)	654	666	684	717	731	743	769	764	775
Total Switches	1,438	1,473	1,469	1,460	1,461	1,456	1,482	1,470	1,485
Electromechanical	46	0	0	0	0	0	0	0	0
Analog Stored Program Control	373	318	224	119	97	71	58	46	39
Digital Stored Program Control	1,019	1,155	1,245	1,341	1,364	1,385	1,424	1,424	1,446
Total Number Access Lines in Service (000)	16,634	16,887	17,500	18,122	19,310	19,553	20,335	20,790	21,036
Electromechanical Lines Served	65	6	0	0	0	0	0	0	0
Analog Stored Program Control Lines Served	9,076	7,898	5,862	3,845	3,727	3,228	2,793	2,193	1,811
Digital Stored Program Control Lines Served	7,492	8,988	11,638	14,278	15,583	16,324	17,541	18,597	19,225
Touch-Tone Capable Switches	1,394	1,433	1,469	1,413	1,461	1,410	1,434	1,419	1,433
Access Lines with Touch-Tone Capability (000)	16,586	16,887	17,500	18,122	19,310	19,553	20,335	20,790	21,036
Switches Equipped for Equal Access	1,390	1,459	1,469	1,450	1,461	1,410	1,482	1,470	1,484
Access Lines with Equal Access (000)	16,563	16,855	17,500	18,122	19,310	19,553	20,335	20,790	21,036
Total Switches Equipped w/SS7-394 (InterLATA) Svc.	213	646	1,001	1,254	1,400	1,438	1,463	1,451	1,476
Lines with SS7-394 (InterLATA) Service (000)	4,779	9,099	13,376	16,482	18,538	19,293	20,266	20,694	20,998
Total Switches Equipped w/SS7-317 (IntraLATA) Svc.	502	818	1,116	1,347	1,417	1,439	1,463	1,462	1,481
Lines with SS7-317 (IntraLATA) Service (000)	7,662	9,838	13,961	17,217	18,653	19,322	20,280	20,739	21,001
Total Switches Equipped with ISDN	108	181	387	444	489	601	695	784	0 816
Lines with Access to ISDN (000)	1,738	3,839	8,056	10,259	12,860	13,802	15,464	16,804	17,472
Basic Rate ISDN (BRI) Interfaces Equipped	55,890	56,352	67,415	87,862	97,550	226,355	180,280	220,867	259,312
Primary Rate ISDN (PRI) Interfaces Equipped	703	728	707	1,505	1,677	4,247	14,569	24,800	38,037

	SB	Table 10.1 : C Pacific 1							
	1991	1992	1993	1994	1995	1996	1997	1998	1999
Total Gross Capital Expenditures (Millions)	\$1,688	\$1,625	\$1,734	\$1,620	\$1,664	\$1,877	\$2,209	\$2,165	\$2,354
Local Switches	842	853	846	837	840	833	810	801	799
Tandems	19	20	20	20	20	20	21	24	24
Hosts	102	103	111	121	117	114	135	121	116
Remotes (Stand Alone Only)	238	253	302	320	316	310	364	361	350
Total Switches	862	873	866	857	860	853	830	824	822
Electromechanical	4	3	3	2	1	0	0	0	0
Analog Stored Program Control	242	218	176	109	87	72	49	38	17
Digital Stored Program Control	616	652	687	746	772	781	781	786	805
Total Number Access Lines in Service (000)	14,381	14,661	14,971	15,417	16,021	16,460	17,155	18,158	18,285
Electromechanical Lines Served	1	1	1	1	0	0	0	0	0
Analog Stored Program Control Lines Served	8,557	8,128	7,036	5,029	4,036	3,354	2,422	1,825	754
Digital Stored Program Control Lines Served	5,823	6,532	7,934	10,387	11,985	13,106	14,733	16,333	17,531
Touch-Tone Capable Switches	842	853	846	837	840	833	810	801	799
Access Lines with Touch-Tone Capability (000)	14,381	14,661	14,971	15,384	15,984	16,460	17,155	18,158	18,285
Switches Equipped for Equal Access	832	844	844	834	838	852	810	801	799
Access Lines with Equal Access (000)	14,348	14,630	14,949	15,360	15,966	16,460	17,155	18,158	18,285
Total Switches Equipped w/SS7-394 (InterLATA) Svc.	53	374	522	764	772	794	791	803	796
Lines with SS7-394 (InterLATA) Service (000)	1,161	9,638	12,490	14,781	15,512	15,616	16,956	18,134	18,285
Total Switches Equipped w/SS7-317 (IntraLATA) Svc.	253	374	522	764	772	794	804	803	796
Lines with SS7-317 (IntraLATA) Service (000)	7,190	9,638	12,490	14,781	15,512	15,616	16,956	18,134	18,285
Total Switches Equipped with ISDN	88	150	229	347	417	473	531	551	574
Lines with Access to ISDN (000)	1,567	2,905	5,349	8,494	10,291	11,895	13,632	15,134	16,202
Basic Rate ISDN (BRI) Interfaces Equipped	36,246	47,661	65,683	115,146	171,305	304,182	314,003	468,493	489,369
Primary Rate ISDN (PRI) Interfaces Equipped	113	308	357	708	3,491	13,448	20,125	31,345	47,794

	SBC	Table 10.1 : Southwes	Switching Date tern Bell Cor						
	1991	1992	1993	1994	1995	1996	1997	1998	1999
Total Gross Capital Expenditures (Millions)	\$1,519	\$1,835	\$1,723	\$1,739	\$1,759	\$2,326	\$2,741	\$2,752	\$2,602
Local Switches	1,356	1,392	1,437	1,511	1,644	1,670	1,690	1,644	1,658
Tandems	48	67	64	60	60	60	60	67	56
Hosts	131	191	230	233	245	241	267	230	228
Remotes (Stand Alone Only)	311	488	672	779	935	1,077	1,077	1,158	1,163
Total Switches	1,380	1,425	1,469	1,539	1,679	1,730	1,750	1,711	1,727
Electromechanical	398	222	83	73	58	0	0	0	0
Analog Stored Program Control	366	348	308	264	252	162	136	115	88
Digital Stored Program Control	616	855	1,078	1,202	1,369	1,568	1,614	1,596	1,639
Total Number Access Lines in Service (000)	12,357	12,693	13,180	13,611	14,095	14,104	15,306	15,872	16,287
Electromechanical Lines Served	686	314	102	96	62	0	0	0	0
Analog Stored Program Control Lines Served	7,704	7,455	7,078	6,608	6,531	5,657	5,055	4,119	3,107
Digital Stored Program Control Lines Served	3,967	4,924	6,000	6,907	7,502	8,447	10,251	11,753	13,180
Touch-Tone Capable Switches	1,356	1,392	1,437	1,511	1,644	1,670	1,690	1,644	1,658
Access Lines with Touch-Tone Capability (000)	12,357	12,693	13,180	13,611	14,095	14,104	15,306	15,872	16,287
Switches Equipped for Equal Access	871	1,119	1,340	1,511	1,644	1,670	1,741	1,711	1,710
Access Lines with Equal Access (000)	11,517	12,284	13,060	13,611	14,095	14,104	15,306	15,872	16,287
Total Switches Equipped w/SS7-394 (InterLATA) Svc.	0	607	723	1,263	1,466	1,597	1,724	1,707	1,724
Lines with SS7-394 (InterLATA) Service (000)	0	8,117	8,828	12,787	13,289	13,890	15,249	15,858	16,276
Total Switches Equipped w/SS7-317 (IntraLATA) Svc.	105	563	649	1,263	1,466	1,597	1,724	1,707	1,724
Lines with SS7-317 (IntraLATA) Service (000)	2,332	7,733	8,468	12,787	13,289	13,890	15,249	15,858	16,276
Total Switches Equipped with ISDN	79	92	92	123	303	331	331	360	428
Lines with Access to ISDN (000)	981	1,964	1,476	1,933	8,826	9,440	10,577	13,361	12,158
Basic Rate ISDN (BRI) Interfaces Equipped	47,230	88,960	88,960	57,041	108,784	104,604	185,018	225,427	267,190
Primary Rate ISDN (PRI) Interfaces Equipped	161	380	410	1,238	5,084	6,150	15,434	31,570	46,533

			Switching D T Companie						
	1991	1992	1993	1994	1995	1996	1997	1998	1999
Total Gross Capital Expenditures (Millions)	\$2,126	\$2,413	\$2,210	\$2,359	\$2,570	\$2,995	\$2,540	\$2,366	\$2,970
Local Switches	1,824	1,834	1,841	1,738	1,641	1,521	1,441	1,446	1,428
Tandems	52	51	51	51	51	51	51	51	51
Hosts	172	195	222	232	238	248	249	253	251
Remotes (Stand Alone Only)	515	692	880	984	961	852	781	786	752
Total Switches	1,841	1,852	1,858	1,752	1,654	1,534	1,492	1,458	1,441
Electromechanical	572	390	210	20	1	1	0	0	0
Analog Stored Program Control	327	294	261	213	188	146	113	95	71
Digital Stored Program Control	942	1,168	1,387	1,519	1,465	1,387	1,379	1,363	1,370
Total Number Access Lines in Service (000)	12,886	13,268	13,710	14,309	14,817	15,405	16,132	16,859	17,449
Electromechanical Lines Served	677	396	161	18	1	1	0	0	0
Analog Stored Program Control Lines Served	6,823	6,508	6,257	5,303	4,706	4,245	4,228	3,574	2,501
Digital Stored Program Control Lines Served	5,386	6,364	7,292	8,988	10,110	11,159	11,905	13,286	14,948
Touch-Tone Capable Switches	1,824	1,834	1,841	1,738	1,641	1,521	1,441	1,446	1,428
Access Lines with Touch-Tone Capability (000)	12,886	13,268	13,710	14,309	14,817	15,405	16,132	16,859	17,449
Switches Equipped for Equal Access	1,250	1,458	1,636	1,723	1,638	1,520	1,492	1,458	1,441
Access Lines with Equal Access (000)	12,182	12,844	13,529	14,287	14,816	15,404	16,132	16,859	17,449
Total Switches Equipped w/SS7-394 (InterLATA) Svc.	231	470	620	819	1,116	1,143	1,305	1,346	1,350
Lines with SS7-394 (InterLATA) Service (000)	4,899	7,623	9,931	11,704	13,411	14,420	15,739	16,769	17,418
Total Switches Equipped w/SS7-317 (IntraLATA) Svc.	246	471	621	839	1,116	1,143	1,305	1,346	1,350
Lines with SS7-317 (IntraLATA) Service (000)	5,196	7,679	9,931	11,663	13,411	14,420	15,739	16,769	17,418
Total Switches Equipped with ISDN	115	163	213	240	262	327	541	557	583
Lines with Access to ISDN (000)	3,603	4,757	3,982	5,045	6,192	9,668	10,264	11,189	12,522
Basic Rate ISDN (BRI) Interfaces Equipped	72,904	92,613	108,775	120,058	126,530	146,570	162,953	165,733	167,623
Primary Rate ISDN (PRI) Interfaces Equipped	387	396	674	742	2,315	2,734	4,329	4,867	6,112

			Switching Date ompanies	ata					
	1991	1992	1993	1994	1995	1996	1997	1998	1999
Total Gross Capital Expenditures (Millions)	\$2,784	\$2,663	\$2,700	\$2,738	\$2,573	\$2,628	\$3,021	\$3,184	\$2,983
Local Switches	6,422	6,597	6,731	6,155	6,274	6,499	6,453	6,538	6,659
Tandems	159	162	158	143	157	166	165	162	164
Hosts	737	924	955	849	884	929	939	955	945
Remotes (Stand Alone Only)	2,048	1,558	1,732	1,767	2,031	1,925	1,960	2,738	2,861
Total Switches	6,441	6,632	6,769	6,172	6,291	6,520	6,483	6,604	6,691
Electromechanical	1,462	1,339	1,197	934	679	393	168	0	0
Analog Stored Program Control	98	83	78	46	26	17	10	0	0
Digital Stored Program Control	4,881	5,209	5,494	5,192	5,586	6,109	6,305	6,604	6,691
Total Number Access Lines in Service (000)	15,633	15,781	16,274	16,064	16,641	17,393	18,321	19,105	20,015
Electromechanical Lines Served	1,434	1,260	1,084	797	533	285	157	0	0
Analog Stored Program Control Lines Served	1,388	1,030	834	508	378	242	197	0	0
Digital Stored Program Control Lines Served	12,811	13,491	14,357	14,759	15,731	16,866	17,966	19,105	20,015
Touch-Tone Capable Switches	6,422	6,597	6,731	6,155	6,274	6,499	6,453	6,538	6,659
Access Lines with Touch-Tone Capability (000)	15,633	15,781	16,274	16,064	16,641	17,393	18,321	19,105	20,015
Switches Equipped for Equal Access	3,006	4,930	5,399	5,122	5,622	6,122	6,309	6,606	6,691
Access Lines with Equal Access (000)	13,211	14,186	15,069	15,190	16,114	17,101	18,156	19,105	20,015
Total Switches Equipped w/SS7-394 (InterLATA) Svc.	0	1,499	2,034	2,250	2,930	3,897	4,215	5,527	6,309
Lines with SS7-394 (InterLATA) Service (000)	0	6,506	8,885	10,774	12,868	15,192	15,965	18,143	19,261
Total Switches Equipped w/SS7-317 (IntraLATA) Svc.	421	2,042	2,157	2,250	2,930	4,218	4,215	5,527	6,309
Lines with SS7-317 (IntraLATA) Service (000)	4,871	9,073	9,715	10,774	12,868	15,434	15,965	18,143	19,261
Total Switches Equipped with ISDN	44	218	272	270	390	523	779	1,246	1,052
Lines with Access to ISDN (000)	730	1,399	2,095	5,003	6,249	9,678	10,619	14,574	14,926
Basic Rate ISDN (BRI) Interfaces Equipped	8,884	22,763	30,741	63,012	91,326	98,145	126,946	139,471	167,964
Primary Rate ISDN (PRI) Interfaces Equipped	77	475	896	1,406	2,703	7,377	16,465	36,386	47,588

# Table 10.2 Transmission System Data Total - All Companies

	1991	1992	1993	1994	1995	1996	1997	1998	1999
Sheath Kilometers:									
Total Sheath Kilometers	5,768,111	5,825,538	5,631,823	5,570,853	5,553,702	5,587,572	5,664,315	5,763,419	5,862,588
Copper	5,251,928	5,248,771	5,281,958	5,185,466	5,127,707	5,124,940	5,163,039	5,212,873	5,255,778
Fiber	245,150	291,471	341,415	378,038	419,175	456,814	495,380	536,520	576,868
Other	271,035	285,296	8,451	7,350	6,819	5,819	5,896	14,026	13,672
Interofice Working Facilities:									
Digital Carrier Links	3,480,813	3,909,481	4,567,066	4,994,143	6,433,855	8,720,221	11,203,512	14,822,362	17,755,449
Copper	1,127,431	980,270		686,515	604,164	723,700	861,424	909,263	679,446
Radio	83,446	102,347	102,680	92,924	79,573	51,798	50,629	44,977	38,860
Fiber	2,269,936	2,826,864	3,540,922	4,214,704	5,750,118	7,944,723	10,291,459	13,868,122	17,037,143
Total Circuit Links	19,086,423	19,926,411	20,533,013	23,293,421	25,385,271	24,387,840	28,847,081	32,231,481	41,456,836
Baseband	1,463,701	968,452	692,383	547,345	423,463	380,113	319,122	311,350	360,437
Analog Carrier	87,492	37,080	23,063	12,206	8,647	3,498	2,260	989	493
Digital Carrier	17,535,230	18,920,879	19,817,544	22,733,870	24,953,161	24,004,229	28,525,699	31,919,142	39,249,268
Loop Plant - Central Office Terminations:									
Total Equipped Channels	215,602,988	227,730,736	248,436,477	254,793,596	263,768,547	255,430,475	264,429,362	279,341,845	301,323,866
	207,367,142	217,154,922	221,879,025	222,353,743	226,953,330	227,384,081	230,903,175	236,490,113	239,529,969
Fiber Digital Carrier	8,227,643	10,569,994	26,549,664	32,433,491	36,809,055	28,041,605	33,515,370	42,846,429	54,608,075
Other	8,202	5,821	7,791	6,360	6,162	4,789	10,817	5,303	4,538
Total Working Channels	136,482,321	139,618,361	142,822,216	149,000,831	155,980,548	163,245,940	170,083,120	182,546,160	194,450,381
Copper	131,199,676	132,456,117	133,010,643	136,073,024	141,452,266	144,576,836	147,286,389	151,593,687	153,540,207
Fiber Digital Carrier	5,278,258	7,159,115	9,807,620	12,924,773	14,525,425	18,666,394	22,793,636	30,950,165	40,663,228
Other	4,386	3,131	3,955	3,035	2,857	2,710	3,095	2,308	246,946
Other Transmission Facility Data:									
Copper Pairs Term Main Frame (Loop Plant Only)	208,381,202	209,059,369	212,060,160	210,515,830	212,867,099	213,115,863	215,534,261	218,990,613	220,996,180
Fiber Strands Term in the CO (Loop Plant Only)	277,698	476,713	598,657	982,625	1,203,705	1,465,877	1,651,999	2,006,581	2,178,743
Fiber Term at Customer Premises DS1 Rate	75,141	106,758	146,405	184,235	222,040	294,808	363,189	421,075	790,145
Fiber Term at Customer Premises DS3 Rate & Highe	17,991	14,824		19,963	22,699	32,352	29,893	47,205	247,066
ISDN Capable Lines							105,949,660	107,514,214	127,868,963

# Table 10.2 Transmission System Data Total - Bell Operating Companies

Copper 1967, 93,555,622 3,365,405 3,376,101 3,934,243 3,960,342 3,947,238 3,974,204 4,009,772 4,00 1967,91 238,406 280,017 314,661 351,907 386,011 416,105 449,554 44,000 11,228 10,993 8,451 7,350 6,819 5,819 5,896 14,026 11,026 11,028 10,093 8,451 7,350 6,819 5,819 5,896 14,026 11,026 11,028 11,028 10,093 8,451 7,350 6,819 5,819 5,896 14,026 11,026 11,028 1										
Total Sheath Kilometers		1991	1992	1993	1994	1995	1996	1997	1998	1999
Copper 1,955,622 3,965,405 3,976,101 3,934,243 3,960,342 3,947,238 3,974,204 4,009,772 4,00   Cher 196,791 238,406 280,017 314,661 351,907 386,011 416,105 449,554 41   Cher 11,228 10,993 8,451 7,350 6,819 5,819 5,896 14,026   Cher 11,228 10,993 8,451 7,350 6,819 5,819 5,896 140,026   Cher 11,228 10,993 8,451 7,350 6,819 5,819 5,896 140,026   Cher 11,228 10,993 8,451 7,350 6,819 5,819 5,896 140,026   Cher 11,228 10,993 8,451 7,350 6,819 5,819 5,819 5,896 140,026   Cher 11,228 10,993 8,451 7,350 6,819 5,819 5,819 5,896 140,026   Cher 11,228 10,993 8,451 7,350 6,819 5,819 5,819 5,896 140,026   Cher 11,228 10,993 8,451 7,350 6,819 5,819 5,819 5,819 5,819   Cher 11,228 10,993 8,451 7,350 6,819 5,819 5,819 5,819 5,819   Cher 11,228 10,993 8,451 7,350 6,819 5,819 5,819 5,819 5,819   Cher 11,228 10,993 8,451 7,350 6,819 5,819 5,819 5,819 5,819 5,819 5,819   Cher 11,228 10,993 8,451 7,350 6,819 5	Sheath Kilometers:									
Fiber   196,791   238,406   280,017   314,661   351,907   386,011   416,105   449,554   44,000   449,554   44,000   449,554   44,000   449,554   44,000   449,554   44,000   449,554   44,000	Total Sheath Kilometers	4,163,639	4,214,804	4,264,568	4,256,253	4,319,069	4,339,067	4,396,205	4,473,351	4,550,151
Other 11,228 10,993 8,451 7,350 6,819 5,819 5,896 14,026 1 Interofice Working Facilities:  Digital Carrier Links 3,271,023 3,564,847 4,159,574 4,495,728 5,828,645 7,955,574 10,067,498 13,558,832 16,67 Copper 1,039,316 864,931 805,290 568,197 485,909 433,758 413,204 420,488 44 Radio 7,664 89,731 90,175 81,137 68,563 44,421 43,693 38,515 51 1,564 1,066 1		3,955,622	3,965,405	3,976,101	3,934,243	3,960,342		3,974,204		4,036,521
Digital Carrier Links 3,271,023 3,564,847 4,159,574 4,495,728 5,828,645 7,955,574 10,067,498 13,558,832 16,67	Fiber	196,791	238,406	280,017	314,661	351,907	386,011	416,105	449,554	483,688
Digital Carrier Links	Other	11,228	10,993	8,451	7,350	6,819	5,819	5,896	14,026	13,672
Copper Radio         1,039,316         864,931         805,290         568,197         485,909         433,758         413,204         420,488         448,640           Radio         77,664         89,731         90,175         81,137         68,563         44,421         43,693         38,515         61,515           Fiber         2,154,043         2,610,185         3,264,106         3,846,394         5,274,173         7,477,395         9,610,601         13,099,829         16,31           Total Circuit Links         16,382,990         16,936,496         17,480,159         19,862,967         21,280,627         22,487,142         26,385,683         29,786,010         37,88           Baseband         1,324,771         905,946         660,0460         488,510         367,759         336,461         278,352         271,269         33           Analog Carrier         66,571         28,956         16,135         7,470         4,918         2,123         1,427         619         20,514,122         35,70           Loop Plant - Central Office Terminations:         187,777,737         199,711,901         219,835,083         226,750,190         233,174,719         225,301,948         234,150,782         247,886,836         258,72           Copper Plant -	Interofice Working Facilities:									
Radio 77,664 89,731 90,175 81,137 68,563 44,421 43,693 38,515 5 7,576	Digital Carrier Links	3,271,023	3,564,847	4,159,574	4,495,728	5,828,645	7,955,574	10,067,498	13,558,832	16,674,514
Fiber 2,154,043 2,610,185 3,264,106 3,846,394 5,274,173 7,477,395 9,610,601 13,099,829 16,175 Total Circuit Links 16,382,990 16,936,496 17,480,159 19,862,967 21,280,627 22,487,142 26,385,683 29,786,010 37,818 Baseband 1,324,771 905,946 630,460 488,510 367,759 336,461 278,352 271,269 33,480,200 16,931,400,159 16,135 7,470 4,918 2,123 1,427 619 14,991,648 16,001,594 16,833,542 19,366,987 20,907,950 22,148,558 26,105,904 29,514,122 35,700 Plant - Central Office Terminations:  Total Equipped Channels 187,777,737 199,711,901 219,835,083 226,750,190 233,174,719 225,301,948 234,150,782 247,886,836 258,73	Copper	1,039,316	864,931	805,290	568,197	485,909	433,758	413,204	420,488	465,365
Total Circuit Links  16,382,990 16,936,496 17,480,159 19,862,967 21,280,627 22,487,142 26,385,683 29,786,010 37,81 Baseband 1,324,771 905,946 630,460 488,510 367,759 336,461 278,352 271,269 37,470 4,918 2,123 1,427 619 Digital Carrier 14,991,648 16,001,594 16,833,542 19,366,987 20,907,950 22,148,558 26,105,904 29,514,122 35,70 Loop Plant - Central Office Terminations:  Total Equipped Channels 187,777,737 199,711,901 219,835,083 226,750,190 233,174,719 225,301,948 234,150,782 247,886,836 258,70 Copper 180,538,025 190,509,931 194,889,380 196,073,469 198,236,366 199,237,109 203,193,297 208,249,299 209,676 190,00 1	Radio	77,664	89,731	90,175	81,137	68,563	44,421	43,693	38,515	38,804
Baseband	Fiber	2,154,043	2,610,185	3,264,106	3,846,394	5,274,173	7,477,395	9,610,601	13,099,829	16,170,345
Baseband Analog Carrier 66,571 28,956 16,135 7,470 4,918 2,123 1,427 619 Digital Carrier 14,991,648 16,001,594 16,833,542 19,366,987 20,907,950 22,148,558 26,105,904 29,514,122 35,70 Loop Plant - Central Office Terminations:  Total Equipped Channels Copper 180,538,025 190,509,931 194,889,380 196,073,469 198,236,366 199,237,109 203,193,297 208,249,299 209,6 Fiber Digital Carrier 7,234,047 9,199,377 24,942,615 30,675,406 34,937,147 26,063,083 30,956,125 39,636,465 49,00 Other 118,654,346 120,848,353 124,191,050 130,191,511 136,230,815 142,823,739 149,428,649 160,620,830 168,44 Copper 114,046,814 114,609,436 115,495,808 118,436,706 122,975,273 125,595,227 128,436,312 131,867,374 133,33; Fiber Digital Carrier Other 2,347 1,192 1,427 309 249 689 257 207  Other Transmission Facility Data:  Copper Pairs Term Main Frame (Loop Plant Only) Fiber Strands Term in the CO (Loop Plant Only) 560,159 560,159 5927,144 1,131,943 1,385,505 1,558,761 1,879,977 2,01	Total Circuit Links	16,382,990	16,936,496	17,480,159	19,862,967	21,280,627	22,487,142	26,385,683	29,786,010	37,868,903
Digital Carrier  14,991,648 16,001,594 16,833,542 19,366,987 20,907,950 22,148,558 26,105,904 29,514,122 35,70  Loop Plant - Central Office Terminations:  Total Equipped Channels  187,777,737 199,711,901 219,835,083 226,750,190 233,174,719 225,301,948 234,150,782 247,886,836 258,72  Copper 180,538,025 190,509,931 194,889,380 196,073,469 198,236,366 199,237,109 203,193,297 208,249,299 209,64  Fiber Digital Carrier 7,234,047 9,199,377 24,942,615 30,675,406 34,937,147 26,063,083 30,956,125 39,636,465 49,00  Other 5,665 2,594 3,091 1,313 1,206 1,756 1,360 1,072  Total Working Channels  118,654,346 120,848,353 124,191,050 130,191,511 136,230,815 142,823,739 149,428,649 160,620,830 168,40  Copper Pairs Digital Carrier 4,605,184 6,237,727 8,693,817 11,754,497 13,255,293 17,227,823 20,992,080 28,753,249 35,13  Other Transmission Facility Data:  Copper Pairs Term Main Frame (Loop Plant Only) 181,769,794 182,448,499 183,819,758 184,441,462 184,159,296 185,310,972 185,820,281 188,677,100 189,37  Fiber Strands Term in the CO (Loop Plant Only) 259,058 450,209 560,159 927,144 1,131,943 1,385,505 1,558,761 1,879,977 2,00	Baseband	1,324,771								321,907
Loop Plant - Central Office Terminations:  Total Equipped Channels Copper 180,538,025 190,509,931 194,889,380 196,073,469 198,236,366 199,237,109 203,193,297 208,249,299 209,68 Fiber Digital Carrier 7,234,047 9,199,377 24,942,615 30,675,406 34,937,147 26,063,083 30,956,125 39,636,465 49,08 Other 5,665 2,594 3,091 1,313 1,206 1,756 1,360 1,072  Total Working Channels 118,654,346 120,848,353 124,191,050 130,191,511 136,230,815 142,823,739 149,428,649 160,620,830 168,48 Copper 114,046,814 114,609,436 115,495,808 118,436,706 122,975,273 125,595,227 128,436,312 131,867,374 133,33,33,33,33,33,33,33,33,33,33,33,33,	Analog Carrier	66,571	28,956	16,135	7,470	4,918	2,123	1,427	619	329
Total Equipped Channels Copper 187,777,737 199,711,901 219,835,083 226,750,190 233,174,719 225,301,948 234,150,782 247,886,836 258,73 (20pper) 180,538,025 190,509,931 194,889,380 196,073,469 198,236,366 199,237,109 203,193,297 208,249,299 209,67 (20pper) 180,538,025 190,509,931 194,889,380 196,073,469 198,236,366 199,237,109 203,193,297 208,249,299 209,67 (20pper) 180,538,025 190,509,931 194,889,380 196,073,469 198,236,366 199,237,109 203,193,297 208,249,299 209,67 (20pper) 180,538,025 190,509,931 194,889,380 196,073,469 198,236,366 199,237,109 203,193,297 208,249,299 209,67 (20pper) 180,538,025 190,509,931 194,889,380 196,073,469 198,236,366 199,237,109 203,193,297 208,249,299 209,67 (20pper) 180,538,025 190,509,931 194,889,380 196,073,469 198,236,366 199,237,109 203,193,297 208,249,299 209,67 (20pper) 180,538,025 190,509,931 194,889,380 196,073,469 198,236,366 199,237,109 203,193,297 208,249,299 209,67 (20pper) 180,538,025 190,509,931 194,889,380 196,073,469 198,236,366 199,237,109 203,193,297 208,249,299 209,67 (20pper) 180,538,025 190,509,931 194,889,380 196,073,469 198,236,366 199,237,109 203,193,297 208,249,299 209,67 (20pper) 180,538,025 190,509,931 194,889,380 196,073,469 198,236,366 199,237,109 203,193,297 208,249,299 209,67 (20pper) 180,538,025 190,509,931 194,889,380 196,073,469 198,236,366 199,237,109 203,193,297 208,249 209,67 (20pper) 180,538,025 190,509,931 194,889,380 196,073,469 198,236,366 199,237,109 203,193,297 208,249 209,67 (20pper) 180,538,025 190,509,931 194,889,380 196,073,469 198,236,366 199,237,109 203,193,297 208,249 209,67 (20pper) 180,538,025 190,509,931 194,889,380 196,073,469 198,236,366 199,237,109 203,193,297 208,249 209,67 (20pper) 180,538,025 190,509,931 194,889,380 196,073,469 198,236,366 199,237,109 203,193,297 208,249 209,67 (20pper) 180,538,025 190,509,931 194,899,380 196,073,469 198,236,366 199,237,109 203,193,297 208,249 209,67 (20pper) 180,538,025 190,509,931 194,899,380 196,073,469 198,236,369 198,237,109 209,680 209,730 209,290 209,680 209,730 209,290 209,680 209,730	Digital Carrier	14,991,648	16,001,594	16,833,542	19,366,987	20,907,950	22,148,558	26,105,904	29,514,122	35,700,029
Copper	Loop Plant - Central Office Terminations:									
Copper	Total Equipped Channels	187,777,737	199,711,901	219,835,083	226,750,190	233,174,719	225,301,948	234,150,782	247,886,836	258,724,799
Other       5,665       2,594       3,091       1,313       1,206       1,756       1,360       1,072         Total Working Channels       118,654,346 120,848,353 124,191,050 130,191,511 136,230,815 142,823,739 149,428,649 160,620,830 168,40         Copper       114,046,814 114,609,436 115,495,808 118,436,706 122,975,273 125,595,227 128,436,312 131,867,374 133,33         Fiber Digital Carrier       4,605,184 6,237,727 8,693,817 11,754,497 13,255,293 17,227,823 20,992,080 28,753,249 35,13         Other       2,347 1,192 1,427 309 249 689 257 207         Other Transmission Facility Data:         Copper Pairs Term Main Frame (Loop Plant Only)       181,769,794 182,448,499 183,819,758 184,441,462 184,159,296 185,310,972 185,820,281 188,677,100 189,33         Fiber Strands Term in the CO (Loop Plant Only)       259,058 450,209 560,159 927,144 1,131,943 1,385,505 1,558,761 1,879,977 2,06	• • •	180,538,025	190,509,931	194,889,380	196,073,469	198,236,366	199,237,109	203,193,297	208,249,299	209,641,211
Total Working Channels  Copper	Fiber Digital Carrier	7,234,047	9,199,377	24,942,615	30,675,406	34,937,147	26,063,083	30,956,125	39,636,465	49,082,186
Copper Strands Term In the CO (Loop Plant Only)  114,046,814 114,609,436 115,495,808 118,436,706 122,975,273 125,595,227 128,436,312 131,867,374 133,33   4,605,184 6,237,727 8,693,817 11,754,497 13,255,293 17,227,823 20,992,080 28,753,249 35,13   2,347 1,192 1,427 309 249 689 257 207  181,769,794 182,448,499 183,819,758 184,441,462 184,159,296 185,310,972 185,820,281 188,677,100 189,33   Fiber Strands Term in the CO (Loop Plant Only) 259,058 450,209 560,159 927,144 1,131,943 1,385,505 1,558,761 1,879,977 2,06	Other	5,665	2,594	3,091	1,313	1,206	1,756	1,360	1,072	1,402
Copper Copper	Total Working Channels	118,654,346	120,848,353	124,191,050	130,191,511	136,230,815	142,823,739	149,428,649	160,620,830	168,462,701
Fiber Digital Carrier 4,605,184 6,237,727 8,693,817 11,754,497 13,255,293 17,227,823 20,992,080 28,753,249 35,13 20,000 2	Copper	114,046,814	114,609,436	115,495,808	118,436,706	122,975,273	125,595,227	128,436,312	131,867,374	133,325,001
Other Transmission Facility Data:  Copper Pairs Term Main Frame (Loop Plant Only) 181,769,794 182,448,499 183,819,758 184,441,462 184,159,296 185,310,972 185,820,281 188,677,100 189,37 Fiber Strands Term in the CO (Loop Plant Only) 259,058 450,209 560,159 927,144 1,131,943 1,385,505 1,558,761 1,879,977 2,00										
Copper Pairs Term Main Frame (Loop Plant Only) 181,769,794 182,448,499 183,819,758 184,441,462 184,159,296 185,310,972 185,820,281 188,677,100 189,37 Fiber Strands Term in the CO (Loop Plant Only) 259,058 450,209 560,159 927,144 1,131,943 1,385,505 1,558,761 1,879,977 2,00	Other	2,347	1,192	1,427	309	249	689	257	207	361
Fiber Strands Term in the CO (Loop Plant Only) 259,058 450,209 560,159 927,144 1,131,943 1,385,505 1,558,761 1,879,977 2,00	Other Transmission Facility Data:									
Fiber Strands Term in the CO (Loop Plant Only) 259,058 450,209 560,159 927,144 1,131,943 1,385,505 1,558,761 1,879,977 2,00	Copper Pairs Term Main Frame (Loop Plant Only)	181,769,794	182,448,499	183,819,758	184,441,462	184,159,296	185,310,972	185,820,281	188,677,100	189,375,937
Fiber Firm at Customer Premises DS1 Rate 73,731 102,303 139,865 176,294 207,421 278,339 339,709 416,229 5	Fiber Term at Customer Premises DS1 Rate	73,731	102,303				278,339	339,709	416,229	518,619
									,	94,336
ISDN Capable Lines 93,014,032 93,781,745 111,60		,	•	•	•	,	•			

# Table 10.2 Transmission System Data Bell Atlantic Total Company

949,646 880,017 66,619 3,011 631,790 144,092 11,753 475,945 5,142,664 553,149 0 4,589,515	958,275 877,352 78,415 2,507 694,744 112,514 10,290 571,940 5,159,173 416,456 0 4,742,716	738,158 115,170 9,103 613,885 5,201,204 318,210	770,523 111,706 8,067 650,750 5,213,347 212,813	979,664 871,984 107,141 539 867,765 98,410 6,054 763,301 5,357,022 187,389	992,970 873,583 118,987 401 1,138,588 104,494 4,920 1,029,174 5,853,744 147,412	1,008,405 876,739 130,872 794 1,434,388 110,408 3,666 1,320,314 6,834,238 132,650	1,022,395 879,768 141,888 739 937,802 116,694 2,502 818,606 8,687,801
880,017 66,619 3,011 631,790 144,092 11,753 475,945 5,142,664 553,149 0	877,352 78,415 2,507 694,744 112,514 10,290 571,940 5,159,173 416,456 0	875,728 89,132 2,224 738,158 115,170 9,103 613,885 5,201,204 318,210 0	872,797 98,425 1,927 770,523 111,706 8,067 650,750 5,213,347 212,813	871,984 107,141 539 867,765 98,410 6,054 763,301 5,357,022 187,389	873,583 118,987 401 1,138,588 104,494 4,920 1,029,174 5,853,744	876,739 130,872 794 1,434,388 110,408 3,666 1,320,314 6,834,238	879,768 141,888 739 937,802 116,694 2,502 818,606 8,687,801
880,017 66,619 3,011 631,790 144,092 11,753 475,945 5,142,664 553,149 0	877,352 78,415 2,507 694,744 112,514 10,290 571,940 5,159,173 416,456 0	875,728 89,132 2,224 738,158 115,170 9,103 613,885 5,201,204 318,210 0	872,797 98,425 1,927 770,523 111,706 8,067 650,750 5,213,347 212,813	871,984 107,141 539 867,765 98,410 6,054 763,301 5,357,022 187,389	873,583 118,987 401 1,138,588 104,494 4,920 1,029,174 5,853,744	876,739 130,872 794 1,434,388 110,408 3,666 1,320,314 6,834,238	879,768 141,888 739 937,802 116,694 2,502 818,606 8,687,801
66,619 3,011 631,790 144,092 11,753 475,945 5,142,664 553,149 0	78,415 2,507 694,744 112,514 10,290 571,940 5,159,173 416,456 0	738,158 115,170 9,103 613,885 5,201,204 318,210 0	98,425 1,927 770,523 111,706 8,067 650,750 5,213,347 212,813	107,141 539 867,765 98,410 6,054 763,301 5,357,022 187,389	118,987 401 1,138,588 104,494 4,920 1,029,174 5,853,744	130,872 794 1,434,388 110,408 3,666 1,320,314 6,834,238	141,888 739 937,802 116,694 2,502 818,606 8,687,801
3,011 631,790 144,092 11,753 475,945 5,142,664 553,149 0	2,507 694,744 112,514 10,290 571,940 5,159,173 416,456 0	2,224 738,158 115,170 9,103 613,885 5,201,204 318,210 0	1,927  770,523 111,706 8,067 650,750  5,213,347 212,813	539 867,765 98,410 6,054 763,301 5,357,022 187,389	1,138,588 104,494 4,920 1,029,174 5,853,744	794 1,434,388 110,408 3,666 1,320,314 6,834,238	937,802 116,694 2,502 818,606 8,687,801
631,790 144,092 11,753 475,945 5,142,664 553,149 0	694,744 112,514 10,290 571,940 5,159,173 416,456 0	738,158 115,170 9,103 613,885 5,201,204 318,210 0	770,523 111,706 8,067 650,750 5,213,347 212,813	867,765 98,410 6,054 763,301 5,357,022 187,389	1,138,588 104,494 4,920 1,029,174 5,853,744	1,434,388 110,408 3,666 1,320,314 6,834,238	937,802 116,694 2,502 818,606 8,687,801
144,092 11,753 475,945 5,142,664 553,149 0	112,514 10,290 571,940 5,159,173 416,456 0	115,170 9,103 613,885 5,201,204 318,210 0	111,706 8,067 650,750 5,213,347 212,813	98,410 6,054 763,301 5,357,022 187,389	104,494 4,920 1,029,174 5,853,744	110,408 3,666 1,320,314 6,834,238	116,694 2,502 818,606 8,687,801
144,092 11,753 475,945 5,142,664 553,149 0	112,514 10,290 571,940 5,159,173 416,456 0	115,170 9,103 613,885 5,201,204 318,210 0	111,706 8,067 650,750 5,213,347 212,813	98,410 6,054 763,301 5,357,022 187,389	104,494 4,920 1,029,174 5,853,744	110,408 3,666 1,320,314 6,834,238	116,694 2,502 818,606 8,687,801
11,753 475,945 5,142,664 553,149 0	10,290 571,940 5,159,173 416,456 0	9,103 613,885 5,201,204 318,210 0	8,067 650,750 5,213,347 212,813	6,054 763,301 5,357,022 187,389	4,920 1,029,174 5,853,744	3,666 1,320,314 6,834,238	2,502 818,606 8,687,801
475,945 5,142,664 553,149 0	571,940 5,159,173 416,456 0	613,885 5,201,204 318,210 0	650,750 5,213,347 212,813	763,301 5,357,022 187,389	1,029,174 5,853,744	1,320,314 6,834,238	818,606 8,687,801
5,142,664 553,149 0	5,159,173 416,456 0	5,201,204 318,210 0	5,213,347 212,813	5,357,022 187,389	5,853,744	6,834,238	8,687,801
553,149 0	416,456 0	318,210 0	212,813	187,389			
553,149 0	416,456 0	318,210 0	212,813	187,389			
-	0	0				102,000	108,811
4,589,515	4 742 716			U	0	0	0
	1,1 12,1 10	4,882,994	5,000,534	5,169,633	5,706,332	6,701,588	8,584,990
65,747,651	82,980,954	86,021,165	90,107,803	77,287,239	80,327,245	86,996,490	92,301,202
62,105,433	65,122,822	65,275,522	65,663,036	65,333,981	66,426,101	67,001,475	66,662,496
3,642,219	17,858,134	20,745,643	24,444,767	11,953,258	13,901,144	19,995,015	25,638,706
0	0	0	0	0	0	0	0
38,168,035	40,222,933	40,922,175	43,690,966	45,428,073	48,600,177	53,815,181	58,961,565
36,121,824	36,776,495	36,387,944	37,927,283	37,998,341	39,429,529	39,221,423	39,882,421
	3,446,439				9,170,648		19,079,144
0	0	0	0	0	0	0	0
59,659,102	60,557,866	60,577,213	60,635,648	60,742,136	61,342,895	61,875,146	61,342,016
							1,247,579
		•	•		131,829		147,132
					4,094		13,277
010	,	,	, = = 0	-,	31,943,090	40,648,786	52,446,784
	38,168,035 36,121,824 2,046,213 0	0 0 38,168,035 40,222,933 36,121,824 36,776,495 2,046,213 3,446,439 0 0 59,659,102 60,557,866 213,998 273,279 33,090 47,833	0 0 0 0  38,168,035 40,222,933 40,922,175  36,121,824 36,776,495 36,387,944  2,046,213 3,446,439 4,534,231 0 0  59,659,102 60,557,866 60,577,213 213,998 273,279 604,501 33,090 47,833 65,929	0 0 0 0 0 0 0 0 0 0 0 0 0 0 38,168,035 40,222,933 40,922,175 43,690,966 36,121,824 36,776,495 36,387,944 37,927,283 2,046,213 3,446,439 4,534,231 5,763,683 0 0 0 0 0 0 0 0 0 0 0 0 0 0 0 0 0 0 0	0       0       0       0       0       0         38,168,035       40,222,933       40,922,175       43,690,966       45,428,073         36,121,824       36,776,495       36,387,944       37,927,283       37,998,341         2,046,213       3,446,439       4,534,231       5,763,683       7,429,732         0       0       0       0       0         59,659,102       60,557,866       60,577,213       60,635,648       60,742,136         213,998       273,279       604,501       704,901       804,787         33,090       47,833       65,929       78,266       103,307	0       0       0       0       0       0       0         38,168,035       40,222,933       40,922,175       43,690,966       45,428,073       48,600,177         36,121,824       36,776,495       36,387,944       37,927,283       37,998,341       39,429,529         2,046,213       3,446,439       4,534,231       5,763,683       7,429,732       9,170,648         0       0       0       0       0       0       0         59,659,102       60,557,866       60,577,213       60,635,648       60,742,136       61,342,895         213,998       273,279       604,501       704,901       804,787       872,210         33,090       47,833       65,929       78,266       103,307       131,829         676       1,306       1,767       2,333       3,381       4,094	0       0       0       0       0       0       0       0       0         38,168,035       40,222,933       40,922,175       43,690,966       45,428,073       48,600,177       53,815,181         36,121,824       36,776,495       36,387,944       37,927,283       37,998,341       39,429,529       39,221,423         2,046,213       3,446,439       4,534,231       5,763,683       7,429,732       9,170,648       14,593,758         0       0       0       0       0       0       0       0         59,659,102       60,557,866       60,577,213       60,635,648       60,742,136       61,342,895       61,875,146         213,998       273,279       604,501       704,901       804,787       872,210       1,074,947         33,090       47,833       65,929       78,266       103,307       131,829       106,632         676       1,306       1,767       2,333       3,381       4,094       9,515

# Table 10.2 Transmission System Data BellSouth Companies

1992 179,751 121,509 56,692 1,550	993,633 927,265 65,100 1,268 991,318 86,357 27,188 877,770 2,935,085 17,575 99 2,917,390	1,005,397 930,812 73,370 1,215 1,035,397 52,806 24,234 958,357 4,287,654 14,713 50 4,272,891	1,020,809 937,626 82,012 1,171 1,210,164 48,503 16,393 1,145,268 4,756,430 9,985 0 4,746,445	1,034,601 943,090 90,093 1,418 1,490,563 69,210 6,942 1,414,411 5,245,925 16,635 0 5,229,290	1,050,186 951,758 96,852 1,576 1,873,566 66,326 2,082 1,805,158 6,107,816 12,054 0 6,095,762	1,074,896 965,108 105,335 4,453 2,457,119 89,213 928 2,366,978 6,134,728 9,675 0 6,125,053	1,110,838 973,995 116,507 4,067 2,543,675 113,962 652 2,429,061 8,564,658 6,054 0 8,558,604
221,509 56,692 1,550 792,255 89,209 27,597 75,449 702,141 28,095 122 673,924	927,265 65,100 1,268 991,318 86,357 27,188 877,770 2,935,085 17,575 99	930,812 73,370 1,215 1,035,397 52,806 24,234 958,357 4,287,654 14,713 50	937,626 82,012 1,171 1,210,164 48,503 16,393 1,145,268 4,756,430 9,985 0	943,090 90,093 1,418 1,490,563 69,210 6,942 1,414,411 5,245,925 16,635 0	951,758 96,852 1,576 1,873,566 66,326 2,082 1,805,158 6,107,816 12,054 0	965,108 105,335 4,453 2,457,119 89,213 928 2,366,978 6,134,728 9,675 0	973,995 116,507 4,067 2,543,675 113,962 652 2,429,061 8,564,658 6,054 0
221,509 56,692 1,550 792,255 89,209 27,597 75,449 702,141 28,095 122 673,924	927,265 65,100 1,268 991,318 86,357 27,188 877,770 2,935,085 17,575 99	930,812 73,370 1,215 1,035,397 52,806 24,234 958,357 4,287,654 14,713 50	937,626 82,012 1,171 1,210,164 48,503 16,393 1,145,268 4,756,430 9,985 0	943,090 90,093 1,418 1,490,563 69,210 6,942 1,414,411 5,245,925 16,635 0	951,758 96,852 1,576 1,873,566 66,326 2,082 1,805,158 6,107,816 12,054 0	965,108 105,335 4,453 2,457,119 89,213 928 2,366,978 6,134,728 9,675 0	973,995 116,507 4,067 2,543,675 113,962 652 2,429,061 8,564,658 6,054 0
56,692 1,550 792,255 89,209 27,597 75,449 702,141 28,095 122 673,924	65,100 1,268 991,318 86,357 27,188 877,770 2,935,085 17,575 99	73,370 1,215 1,035,397 52,806 24,234 958,357 4,287,654 14,713 50	82,012 1,171 1,210,164 48,503 16,393 1,145,268 4,756,430 9,985 0	90,093 1,418 1,490,563 69,210 6,942 1,414,411 5,245,925 16,635 0	96,852 1,576 1,873,566 66,326 2,082 1,805,158 6,107,816 12,054 0	105,335 4,453 2,457,119 89,213 928 2,366,978 6,134,728 9,675 0	116,507 4,067 2,543,675 113,962 652 2,429,061 8,564,658 6,054 0
1,550 (92,255 89,209 27,597 (75,449 (02,141 28,095 122 (73,924	1,268 991,318 86,357 27,188 877,770 2,935,085 17,575 99	1,215 1,035,397 52,806 24,234 958,357 4,287,654 14,713 50	1,171 1,210,164 48,503 16,393 1,145,268 4,756,430 9,985 0	1,418 1,490,563 69,210 6,942 1,414,411 5,245,925 16,635 0	1,576 1,873,566 66,326 2,082 1,805,158 6,107,816 12,054 0	4,453 2,457,119 89,213 928 2,366,978 6,134,728 9,675 0	4,067 2,543,675 113,962 652 2,429,061 8,564,658 6,054
792,255 89,209 27,597 675,449 702,141 28,095 122 673,924	991,318 86,357 27,188 877,770 2,935,085 17,575 99	1,035,397 52,806 24,234 958,357 4,287,654 14,713 50	1,210,164 48,503 16,393 1,145,268 4,756,430 9,985 0	1,490,563 69,210 6,942 1,414,411 5,245,925 16,635 0	1,873,566 66,326 2,082 1,805,158 6,107,816 12,054 0	2,457,119 89,213 928 2,366,978 6,134,728 9,675 0	2,543,675 113,962 652 2,429,061 8,564,658 6,054
89,209 27,597 675,449 702,141 28,095 122 673,924	86,357 27,188 877,770 2,935,085 17,575 99	52,806 24,234 958,357 4,287,654 14,713 50	48,503 16,393 1,145,268 4,756,430 9,985 0	69,210 6,942 1,414,411 5,245,925 16,635 0	66,326 2,082 1,805,158 6,107,816 12,054 0	89,213 928 2,366,978 6,134,728 9,675 0	113,962 652 2,429,061 8,564,658 6,054 0
89,209 27,597 675,449 702,141 28,095 122 673,924	86,357 27,188 877,770 2,935,085 17,575 99	52,806 24,234 958,357 4,287,654 14,713 50	48,503 16,393 1,145,268 4,756,430 9,985 0	69,210 6,942 1,414,411 5,245,925 16,635 0	66,326 2,082 1,805,158 6,107,816 12,054 0	89,213 928 2,366,978 6,134,728 9,675 0	113,962 652 2,429,061 8,564,658 6,054 0
27,597 675,449 702,141 28,095 122 673,924	27,188 877,770 2,935,085 17,575 99	24,234 958,357 4,287,654 14,713 50	16,393 1,145,268 4,756,430 9,985 0	6,942 1,414,411 5,245,925 16,635 0	2,082 1,805,158 6,107,816 12,054 0	928 2,366,978 6,134,728 9,675 0	652 2,429,061 8,564,658 6,054 0
75,449 702,141 28,095 122 373,924	877,770 2,935,085 17,575 99	958,357 4,287,654 14,713 50	1,145,268 4,756,430 9,985 0	1,414,411 5,245,925 16,635 0	1,805,158 6,107,816 12,054 0	2,366,978 6,134,728 9,675 0	2,429,061 8,564,658 6,054 0
702,141 28,095 122 373,924	2,935,085 17,575 99	4,287,654 14,713 50	4,756,430 9,985 0	5,245,925 16,635 0	6,107,816 12,054 0	6,134,728 9,675 0	8,564,658 6,054 0
28,095 122 573,924	17,575 99	14,713 50	9,985 0	16,635 0	12,054 0	9,675 0	6,054 0
122 373,924	99	50	0	16,635 0	0	0	0
573,924			-	-		•	•
,	2,917,390	4,272,891	4,746,445	5,229,290	6,095,762	6,125,053	8,558,604
.40.404							
42,421	33,070,338	34,669,704	36,022,283	37,866,890	39,550,588	40,957,871	42,025,575
21,672	29,291,200	29,995,720	30,351,794	30,903,216	31,270,774	31,917,878	31,849,537
19,937	3,778,341	4,673,140	5,669,647	6,962,832	8,278,972	9,039,151	10,175,104
812	798	842	842	842	842	842	934
96,488	21,275,558	23,284,636	24,682,894	26,230,400	27,921,162	29,836,968	30,422,706
74,950	18,288,532	19,283,574	19,871,262	20,318,019	20,708,890	21,233,672	21,237,643
321,451	2,986,937	4,000,986	4,811,550	5,912,292	7,212,190	8,603,214	9,184,935
87	90	77	82	89	82	82	128
82,231	26,433,408	26,451,200	26,527,293	26,342,776	26,703,438	27,082,625	26,602,864
52,591	59,663	73,260	106,710	138,364	157,957	185,416	205,840
4,681	9,078	13,941	19,132	27,482	36,911	50,431	67,886
5,490	3,294	4,034	4,559	5,353	6,847	8,974	35,492
	•	•	•	•			13,049,641
	74,950 21,451 87 82,231 52,591 4,681	21,451 2,986,937 87 90 82,231 26,433,408 52,591 59,663 4,681 9,078	74,950 18,288,532 19,283,574 21,451 2,986,937 4,000,986 87 90 77 82,231 26,433,408 26,451,200 52,591 59,663 73,260 4,681 9,078 13,941	74,950     18,288,532     19,283,574     19,871,262       21,451     2,986,937     4,000,986     4,811,550       87     90     77     82       82,231     26,433,408     26,451,200     26,527,293       52,591     59,663     73,260     106,710       4,681     9,078     13,941     19,132	74,950     18,288,532     19,283,574     19,871,262     20,318,019       21,451     2,986,937     4,000,986     4,811,550     5,912,292       87     90     77     82     89       82,231     26,433,408     26,451,200     26,527,293     26,342,776       52,591     59,663     73,260     106,710     138,364       4,681     9,078     13,941     19,132     27,482	74,950       18,288,532       19,283,574       19,871,262       20,318,019       20,708,890         21,451       2,986,937       4,000,986       4,811,550       5,912,292       7,212,190         87       90       77       82       89       82         82,231       26,433,408       26,451,200       26,527,293       26,342,776       26,703,438         52,591       59,663       73,260       106,710       138,364       157,957         4,681       9,078       13,941       19,132       27,482       36,911         5,490       3,294       4,034       4,559       5,353       6,847	74,950       18,288,532       19,283,574       19,871,262       20,318,019       20,708,890       21,233,672         21,451       2,986,937       4,000,986       4,811,550       5,912,292       7,212,190       8,603,214         87       90       77       82       89       82       82         82,231       26,433,408       26,451,200       26,527,293       26,342,776       26,703,438       27,082,625         52,591       59,663       73,260       106,710       138,364       157,957       185,416         4,681       9,078       13,941       19,132       27,482       36,911       50,431

# Table 10.2 Transmission System Data SBC -- Ameritech Companies

	1991	1992	1993	1994	1995	1996	1997	1998	1999
Sheath Kilometers:									
Total Sheath Kilometers	547,157	552,792	556,814	537,133	562,934	575,407	586,712	598,858	601,779
Copper	522,154	522,374	521,187	498,239	519,775	526,955	533,491	541,197	540,170
Fiber	24,559	29,468	34,655	37,980	42,370	47,676	52,450	56,687	60,637
Other	444	950	971	915	789	776	771	974	972
Interofice Working Facilities:									
Digital Carrier Links	291,366	335,813	452,223	535,035	715,311	915,501	1,084,919	1,350,740	1,670,368
Copper	91,888	84,340	69,609	55,193	46,806	36,261	29,355	36,092	33,811
Radio	5,041	4,662	4,651	3,861	759	281	279	293	237
Fiber	194,437	246,811	377,963	475,981	667,746	878,959	1,055,285	1,314,355	1,636,320
Total Circuit Links	2,628,075	2,783,389	2,800,655	2,964,296	3,278,058	3,577,253	4,118,183	4,912,927	5,990,907
Baseband	187,964	151,207	59,460	56,164	56,287	53,688	47,196	46,197	43,915
Analog Carrier	3,295	1,734	468	440	189	38	38	35	32
Digital Carrier	2,436,816	2,630,448	2,740,727	2,907,692	3,221,582	3,523,527	4,070,949	4,866,695	4,094,322
Loop Plant - Central Office Terminations:									
Total Equipped Channels	29,845,701	29,831,652	30,818,287	31,847,802	31,957,236	33,365,840	34,740,814	36,301,862	37,842,246
Copper	29,005,103	28,551,452	29,549,359	29,482,850	29,124,886	29,571,017	29,797,059	30,063,619	30,255,769
Fiber Digital Carrier	840,598	1,280,200	1,268,928	2,364,952	2,832,350	3,794,823	4,943,755	6,238,243	7,586,477
Other	0	0	0	0	0	0	0	0	0
Total Working Channels	19,055,582	19,283,745	18,610,716	19,105,653	19,714,345	20,506,219	21,152,075	21,782,557	22,227,572
Copper	18,588,687	18,317,812	17,811,513	18,096,153	18,478,770	18,896,376	19,082,995	19,216,231	19,135,507
Fiber Digital Carrier	466,895	965,933	799,203	1,009,500	1,235,575	1,609,843	2,069,080	2,566,326	3,092,065
Other	0	0	0	0	0	0	0	0	0
Other Transmission Facility Data:									
Copper Pairs Term Main Frame (Loop Plant Only)	28,038,407	28,244,797	28,687,860	28,645,733	28,217,638	28,693,470	28,970,660	29,303,138	29,605,539
Fiber Strands Term in the CO (Loop Plant Only)	31,299	40,664	56,834	66,035	79,661	103,648	123,302	141,621	165,171
Fiber Term at Customer Premises DS1 Rate	13,964	18,905	23,675	26,660	31,941	39,124	46,366	53,506	62,090
Fiber Term at Customer Premises DS3 Rate & Highe	1,462	1,871	2,434	2,755	3,192	3,874	4,453	5,145	5,788
ISDN Capable Lines							9,339,241	9,476,166	9,499,034

Table 10.2 Transmission System Data SBC -- Pacific Telesis Companies

	1991	1992	1993	1994	1995	1996	1997	1998	1999
Sheath Kilometers:									
Total Sheath Kilometers	348,654	351,748	351,695	343,658	346,127	349,697	363,726	368,122	363,304
Copper	335,484	336,461	334,674	324,942	325,537	327,040	339,207	341,563	334,493
Fiber	11,266	13,412	15,814	17,598	19,472	21,513	23,375	25,416	27,648
Other	1,904	1,875	1,207	1,118	1,118	1,144	1,144	1,144	1,163
Interofice Working Facilities:									
Digital Carrier Links	1,012,194	839,177	890,295	962,296	1,383,235	2,544,964	3,280,630	4,514,485	5,811,424
Copper	439,280	344,605	334,947	153,090	122,703	117,589	110,587	88,363	63,984
Radio	7,381	7,761	8,501	7,568	8,489	9,914	10,533	11,091	11,104
Fiber	565,533	486,811	546,847	801,638	1,252,043	2,417,461	3,159,510	4,415,031	5,736,336
Total Circuit Links	2,233,398	2,104,431	2,137,179	2,568,706	2,646,904	2,240,779	3,369,967	3,760,855	4,352,282
Baseband	118,782	89,606	66,642	42,095	35,016	30,232	27,020	22,639	18,370
Analog Carrier	1,854	710	609	451	256	297	263	92	104
Digital Carrier	2,112,762	2,014,115	2,069,928	2,526,160	2,611,632	2,210,250	3,342,684	3,738,124	4,333,808
Loop Plant - Central Office Terminations:									
Total Equipped Channels	16,684,591	25,576,494	26,287,306	26,447,355	26,850,298	27,732,011	28,635,080	29,739,661	30,750,502
Copper	16,417,534	25,239,670	25,859,697	25,914,609	26,178,875	26,951,967	27,548,645	28,348,883	29,074,479
Fiber Digital Carrier	266,970	336,737	427,522	532,661	671,162	779,783	1,086,411	1,390,754	1,675,811
Other	87	87	87	85	261	261	24	24	212
Total Working Channels	15,393,192	15,624,516	15,840,904	16,110,206	16,877,850	17,719,765	18,254,128	20,103,518	20,981,860
Copper	15,222,339	15,400,695	15,556,249	15,758,760	16,448,199	17,212,991	17,569,012	19,235,044	19,944,469
Fiber Digital Carrier	170,776	223,744	284,575	351,364	429,536	506,657	685,092	868,450	1,037,263
Other	77	77	80	82	115	117	24	24	128
Other Transmission Facility Data:									
Copper Pairs Term Main Frame (Loop Plant Only)	23,813,846	24,098,663	24,632,897	24,577,002	24,619,462	25,055,625	25,412,880	25,953,289	26,639,408
Fiber Strands Term in the CO (Loop Plant Only)	31,676	35,565	39,830	33,538	34,692	37,156	88,192	97,385	101,516
Fiber Term at Customer Premises DS1 Rate	570	628	701	756	655	719	762	854	894
Fiber Term at Customer Premises DS3 Rate & Highe	7,772	1,710	2,410	3,108	4,047	3,113	6,145	7,432	9,430
ISDN Capable Lines							12,803,002	14.007.670	14,466,224

Table 10.2 Transmission System Data SBC -- Southwestern Bell Companies

	1991	1992	1993	1994	1995	1996	1997	1998	1999
Sheath Kilometers:									
Total Sheath Kilometers	631,229	637,840	646,283	652,224	662,108	676,945	685,526	700,914	715,915
Copper	603,323	605,825	608,238	609,725	612,764	617,776	622,960	634,236	645,280
Fiber	24,226	28,407	35,548	40,621	47,530	57,228	60,561	66,074	70,023
Other	3,682	3,608	2,497	1,878	1,814	1,942	2,005	604	612
Interofice Working Facilities:									
Digital Carrier Links	402,312	537,239	660,586	717,040	1,116,103	1,236,919	1,510,025	2,278,495	3,768,834
Copper	129,880	104,474	112,915	119,260	120,492	44,702	35,545	32,033	55,698
Radio	17,454	13,055	15,354	13,261	13,094	5,172	7,256	4,023	4,323
Fiber	254,978	419,710	532,317	584,519	982,517	1,187,045	1,467,224	2,242,439	3,708,813
Total Circuit Links	1,812,234	2,028,241	2,132,469	2,271,891	2,583,685	2,887,611	3,374,225	4,013,947	5,040,973
Baseband	68,676	50,622	42,930	32,798	26,474	21,045	19,123	24,501	53,980
Analog Carrier	14,371	6,676	2,080	827	97	26	11	15	19
Digital Carrier	1,729,187	1,970,943	2,087,459	2,238,266	2,557,114	2,866,540	3,355,091	3,989,431	4,986,974
Loop Plant - Central Office Terminations:									
Total Equipped Channels	22,805,215	23,280,470	22,801,616	23,675,325			26,003,155		27,781,986
Copper	22,387,043	22,835,410	21,895,338	22,010,813	23,356,682	22,976,132	24,957,200	25,399,685	26,437,109
Fiber Digital Carrier	414,723	444,970	906,188	1,664,422	633,547	789,425	1,045,955	1,174,299	1,344,877
Other	3,449	90	90	90	0	0	0	0	C
Total Working Channels	12,924,549	13,400,320	13,431,477	15,446,486	15,917,610	16,579,937	16,305,661	17,626,797	17,857,937
Copper	12,595,246	13,047,301	12,703,861		15,376,311	15,937,288	15,532,286	16,738,819	16,854,720
Fiber Digital Carrier	327,985	352,945	727,542	1,399,626	541,299	642,649	773,375	887,978	1,003,217
Other	1,318	74	74	74	0	0	0	0	C
Other Transmission Facility Data:									
Copper Pairs Term Main Frame (Loop Plant Only)	21,723,564	22,047,874	21,379,496	22,010,903	21,990,829	22,185,268	22,926,817	22,904,300	23,579,244
Fiber Strands Term in the CO (Loop Plant Only)	37,827	41,947	56,560	66,497	124,026	189,365	193,409	206,178	158,881
Fiber Term at Customer Premises DS1 Rate	28,216	33,162	38,568	44,622	48,552	77,598	77,545	113,701	103,739
Fiber Term at Customer Premises DS3 Rate & Highe	1,338	1,612	1,916	2,566	2,733	4,365	5,039	5,615	1,995
ISDN Capable Lines							3,773,275	4,157,674	12,158,269

# Table 10.2 Transmission System Data U S WEST Companies

	1991	1992	1993	1994	1995	1996	1997	1998	1999
Sheath Kilometers:									
Total Sheath Kilometers	727,800	743,027	757,868	750,756	753,942	722,753	717,084	722,157	735,920
Copper	692,088	699,219	707,384	694,797	691,844	660,393	653,205	650,929	662,816
Fiber	35,712	43,808	50,485	55,960	62,098	62,360	63,880	65,171	66,986
Other	0	0	0	0	0	0	0	6,057	6,119
Interofice Working Facilities:									
Digital Carrier Links	390,509	428,573	470,408	507,802	633,309	899,862	1,179,770	1,523,605	1,942,411
Copper	124,037	98,211	88,948	72,678	35,699	67,586	66,897	64,379	81,216
Radio	23,550	24,903	24,191	23,110	21,761	16,058	18,623	18,514	19,986
Fiber	242,922	305,459	357,269	412,014	575,849	816,218	1,094,250	1,440,712	1,841,209
Total Circuit Links	2,050,073	2,175,630	2,315,598	2,569,216	2,802,203	3,178,552	3,561,748	4,129,315	5,232,282
Baseband	55,824	33,267	27,397	24,530	27,184	27,472	25,547	35,607	90,777
Analog Carrier	46,224	19,714	12,879	5,702	4,376	1,762	1,115	477	174
Digital Carrier	1,948,025	2,122,649	2,275,322	2,538,984	2,770,643	3,149,318	3,535,086	4,093,231	5,141,331
Loop Plant - Central Office Terminations:									
Total Equipped Channels	23,249,345	23,533,213	23,876,582	24,088,839	24,246,870	25,284,411	24,893,900	27,316,968	28,023,288
Copper	22,812,488	22,956,294	23,170,964	23,393,955	23,561,093	23,500,796	23,193,518	25,517,759	25,361,821
Fiber Digital Carrier	435,420	575,314	703,502	694,588	685,674	1,782,962	1,699,888	1,799,003	2,661,211
Other	1,437	1,605	2,116	296	103	653	494	206	256
Total Working Channels	13,690,957	14,175,249	14,809,462	15,322,355	15,347,150	16,359,345	17,195,446	17,455,809	18,011,061
Copper	13,482,875	13,846,854	14,359,158	14,863,489	14,873,448	15,232,212	16,113,600	16,222,185	16,270,241
Fiber Digital Carrier	207,186	327,441	449,121	458,790	473,650	1,126,650	1,081,695	1,233,523	1,740,715
Other	896	954	1,183	76	52	483	151	101	105
Other Transmission Facility Data:									
Copper Pairs Term Main Frame (Loop Plant Only)	21,773,704	22,015,832	22,128,231	22,179,411	22,168,426	22,291,697	20,463,591	21,558,602	21,606,866
Fiber Strands Term in the CO (Loop Plant Only)	51,375	65,444	73,993	83,313	81,953	112,185	123,691	174,430	183,490
Fiber Term at Customer Premises DS1 Rate	10,882	11,837	20,010	24,386	28,875	30,109	46,296	91,105	136,878
Fiber Term at Customer Premises DS3 Rate & Highe	1,088	1,434	1,066	1,297	1,289	1,223	1,142	6,085	28,354
ISDN Capable Lines	•	,	,	•	•	•	9,236,842	9,650,184	9,983,398

# Table 10.2 Transmission System Data GTE Companies

	1991	1992	1993	1994	1995	1996	1997	1998	1999
Sheath Kilometers:									
Total Sheath Kilometers	1,604,472	1,610,734	1,367,255	1,314,600	1,234,633	1,248,505	1,268,110	1,290,068	1,312,437
Copper	1,296,306	1,283,366	1,305,857	1,251,223	1,167,365	1,177,702	1,188,835	1,203,101	1,219,257
Fiber	48,359	53,065	61,398	63,377	67,268	70,803	79,275	86,966	93,180
Other	259,807	274,303	0	0	0	0	0	0	0
Interofice Working Facilities:									
Digital Carrier Links	209,790	344,634	407,492	498,415	605,210	764,647	1,136,014	1,263,530	1,080,935
Copper	88,115	115,339	118,171	118,318	118,255	289,942	448,220	488,775	214,081
Radio	5,782	12,616	12,505	11,787	11,010	7,377	6,936	6,462	56
Fiber	115,893	216,679	276,816	368,310	475,945	467,328	680,858	768,293	866,798
Total Circuit Links	2,703,433	2,989,915	3,052,854	3,430,454	4,104,644	1,900,698	2,461,398	2,445,471	3,587,933
Baseband	138,930	62,506	61,923	58,835	55,704	43,652	40,770	40,081	38,530
Analog Carrier	20,921	8,124	6,928	4,736	3,729	1,375	833	370	164
Digital Carrier	2,543,582	2,919,285	2,984,002	3,366,883	4,045,211	1,855,671	2,419,795	2,405,020	3,549,239
Loop Plant - Central Office Terminations:									
Total Equipped Channels	27.825.251	28,018,835	28,601,394	28,043,406	30.593.828	30,128,527	30.278.580	31,455,009	42,599,067
Copper	26.829.117	, ,	26,989,645	26,280,274		28,146,972		28,240,814	29,888,758
Fiber Digital Carrier	993,596	1,370,617	1,607,049	1,758,085	1,871,908	1,978,522	2,559,245	3,209,964	5,525,889
Other	2,537	3,227	4,700	5,047	4,956	3,033	9,457	4,231	3,136
Total Working Channels	17.827.975	18,770,008	18,631,166	18,809,320	19.749.733	20,422,201	20,654,471	21,925,330	25,987,680
Copper	, ,	17,846,681	17,514,835	17,636,318		18,981,609	18,850,077	19,726,313	20,215,206
Fiber Digital Carrier	673,074	921,388	1,113,803	1,170,276	1,270,132	1,438,571	1,801,556	2,196,916	5,525,889
Other	2,039	1,939	2,528	2,726	2,608	2,021	2,838	2,101	246,585
Other Transmission Facility Data:									
Copper Pairs Term Main Frame (Loop Plant Only)	26.611.408	26,610,870	28.240.402	26.074.368	28,707,803	27.804.891	29,713,980	30,313,513	31.620.243
Fiber Strands Term in the CO (Loop Plant Only)	18,640	26,504	38,498	55,481	71,762	80,372	93,238	126,604	116,266
Fiber Term at Customer Premises DS1 Rate	1,410	4,455	6,540	7,941	14,619	16,469	23,480	4,846	271,526
Fiber Term at Customer Premises DS3 Rate & Highe	523	2,031	3,825	4,436	4,546	11,043	2,173	4,439	152,730
ISDN Capable Lines	3-0	_,	-,0	.,	.,	,	12,935,628	13,732,469	16,265,613

# 11. Revenues, Expenses, and Investment

This section provides information on revenues, expenses and investment by major local telephone companies. The information included in this section is calculated from some of the summary information in ARMIS. The original data plus more detailed data can be found in the ARMIS reports, which are available for public access on the ARMIS internet site (http://www.fcc.gov/ccb/armis/db/).

The source of the data in this section is ARMIS 43-01 Annual Summary Report, prescribed for every local exchange carrier with operating revenues in 1998 in excess of \$119 million. The report is filed on a study area basis and includes data on revenues, expenses and investment to enable the Commission to monitor the carriers' operations. For this section, information was derived from ARMIS 43-01 data for 1999.

Table 11.1 shows Revenues and Other Operating Items.

Table 11.2 shows Expenses and Taxes.

Table 11.3 shows Gross Investment.

Table 11.4 shows Total Investment Reserves--row 1890 of the ARMIS report.

Table 11.5 shows Net Income which is the difference between

Table 11.1--Revenues and Other Operating Items and

Table 11.2--Expenses and Taxes.

Table 11.6 shows Average Net Investment--row 1910 of the ARMIS report--which is the difference between

Table 11.3--Gross Investment and

Table 11.4--Total Investment Reserves.

Tables 11.7 and 11.8 show the detailed items that when aggregated constitute Table 11.1--Revenues and Other Operating Items.

Table 11.7 shows Total Operating Revenues--row 1090 of the ARMIS report.

Table 11.8 shows Other Operating Income or Loss--row 1290 of the ARMIS report. Tables 11.9 through 11.11 show the detailed items that when aggregated constitute Table 11.2--Expenses and Taxes.

<sup>1 11</sup> Tier 1 carriers furnished the data for 128 study areas used in this report. The data covers all 50 states (except Alaska), the District of Columbia, and the Commonwealth of Puerto Rico. Smaller carriers that, in the aggregate, serve about 7% of the nation's telephone lines do not file ARMIS data.

Table 11.9 shows Total Operating Expenses--row 1190 of the ARMIS report.

Table 11.10 shows Total Non-operating Items--row 1390 of the ARMIS report.

Table 11.11 shows Taxes (Federal, State and Other)--rows 1490, 1590, and 1595 of the ARMIS report.<sup>2</sup>

Tables 11.12 and 11.13 show the detailed items that when aggregated constitute Table 11.3--Gross Investments.

Table 11.12 shows Total Plant Investment--row 1690 of the ARMIS report.

Table 11.13 shows Total Other Investments--row 1790 of the ARMIS report.

Each table in this section contains columns headed "Subject to Separations", "Intrastate", and "Interstate". The "Subject to Separations" column reflects the total amount that is subject to separations allocations between the state and interstate jurisdictions pursuant to Part 36 of the Commission's Rules. The "Interstate" and "Intrastate" columns reflect the amounts allocated to the interstate and state jurisdictions pursuant to those rules. In some instances, the "Interstate" column also reflects FCC prescribed adjustments made after the separations process. These adjustments are made only at the interstate level; consequently, the "Intrastate" and "Interstate" columns may not necessarily add up to the "Subject to Separations" column.

Each table also contains a column headed "Percent Interstate". The data in this column is calculated by dividing the data in the "Interstate" column by the data in the "Subject to Separations" column.

Table 11.6--Average Net Investment--has one additional column headed "Interstate Rate of Return". The data in this column is calculated by dividing the data in the "Interstate" column of Table 11.5--Net Income--by the data in the "Interstate" column of Table 11.6.

Beginning in 1999, mid-sized companies (carriers other than the Bell operating companies and GTE subsidiaries) no longer report taxes to different governments separately. Therefore, Table 11.11 shows the sum of rows 1490 and 1590 for the Bell operating companies and GTE subsidiaries and row 1595 for mid-sized companies.

These are reported in columns (f), (g), and (h) in the ARMIS 43-01 reports. The numbers are in thousands of dollars.

# TABLE 11.1 REVENUES AND OTHER OPERATING ITEMS (\$000) -- 1999

STUDY AREA		Subject to Separations	Intrastate	Interstate	Percent Interstate	
ALL REPORTING LOCAL EXCHANGE COS.		\$105,280,883	\$76,990,121	\$28,290,747	26.87	
BELL OPERATING COS.		85,090,856	62,344,506	22,746,340	26.73	
OTHER REPORTING LOCAL EXCHANGE COS.		20,190,027	14,645,615	5,544,407	27.46	
BELLSOUTH - ALABAMA	AL	1,304,335	1,001,274	303,062	23.23	
GTE CONTEL SO - ALABAMA	AL	86,646	64,644	22,002	25.39	
GTE SO - ALABAMA GTE CONTEL - ARIZONA	AL AZ	126,900 8,251	86,515 5,288	40,385 2,962	31.829	
U S WEST ARIZONA	AZ	1,625,172	1,142,559	482,614	29.70	
GTE SW - ARKANSAS	AR	72,509	46,629	25,880	35.69	
SBC - SOUTHWESTERN BELL - ARKANSAS	AR	700,738	533,436	167,302	23.88	
GTE CALIFORNIA	CA	2,776,703	2,154,733	621,969	22,40	
GTE CONTEL - CALIFORNIA	CA	263,393	190,927	72,465	27.51	
GTE NW - WEST COAST OF CA	CA	13,066	8,051	5,015	38.38	
SBC - PACIFIC BELL - CALIFORNIA U S WEST COLORADO	CA	8,990,195 1,933,746	6,763,752 1,370,780	2,226,441 562,966	24.77 29.11	
SBC - SOUTHERN NEW ENGLAND TEL CT	CT	1,378,886	963,260	415,626	30.14	
BELL ATLANTIC - DELAWARE	DE	280,162	187,922	92,239	32.92	
BELL ATLANTIC - DISTRICT OF COLUMBIA	DC	604,040	374,958	229,083	37.93	
BELLSOUTH - FLORIDA	FL	3,948,791	2,875,082	1,073,707	27.19	
GTE FLORIDA	FL	1,471,119	1,068,189	402,930	27.39	
SPRINT FLORIDA	FL	1,212,356	854,252	358,103	29.54	
ALLTEL - GEORGIA	GA	238,570	182,499	56,071	23.50	
BELLSOUTH - GEORGIA	GA HI	3,060,355	2,263,328	797,026	26.04	
GTE HAWAIIAN TELEPHONE GTE NW - IDAHO	ID	501,444 112,355	362,688 58,551	138,756 53,805	27.67 47.89	
U S WEST IDAHO	ID	302,629	207,959	94,670	31.28	
U S WEST IDAHO	ID	20,128	12,816	7,310	36.32	
SBC - AMERITECH - ILLINOIS BELL	IL	4,032,950	3,069,980	962,969	23.88	
GTE NO - CONTEL ILLINOIS	IL	119,104	82,852	36,252	30.44	
GTE NO - ILLINOIS	IL	422,028	304,608	117,421	27.82	
GTE SO - ILLINOIS	IL	24,390	16,845	7,544	30.93	
SBC - AMERITECH - INDIANA BELL	IN	1,304,786	987,913	316,874	24.29	
GTE CONTEL SO - INDIANA GTE NO - CONTEL INDIANA	IN IN	6,024	4,235	1,789	29.70 30.29	
GTE NO - INDIANA	IN	127,926 560,468	89,177 399,035	38,749 161,433	28.80	
SPRINT UTC OF INDIANA	IN	161,223	117,599	43,624	27.00	
GTE MD - CONTEL - IOWA	IA	56,787	39,306	17,480	30.78	
GTE MD - CONTEL SYSTEMS OF IOWA	IA	44,291	29,152	15,139	34.18	
GTE MD - IOWA	IA	82,204	58,117	24,087	29.30	
US WEST IOWA	IA	581,687	397,079	184,610	31.74	
SBC - SOUTHWESTERN BELL - KANSAS	KS	912,307	685,369	226,938	24.88	
BELLSOUTH - KENTUCKY	KY	801,669	599,400	202,270	25.23	
CINCINNATI BELL TELEPHONE CO KENTUCKY GTE SO - CONTEL - KENTUCKY	KY KY	115,793 72,166	92,178 49,490	23,615 22,675	20.39 31.42	
GTE SO - KENTUCKY	KY	367,717	269,693	98,023	26.60	
BELLSOUTH - LOUISIANA	LA	1,561,055	1,210,139	350,916	22.48	
BELL ATLANTIC - NEW ENGLAND - ME	ME	515,097	380,220	134,877	26.18	
BELL ATLANTIC - MARYLAND	MD	2,122,489	1,534,522	587,967	27.70	
BELL ATLANTIC - NEW ENGLAND - MA	MA	2,741,565	1,895,012	846,553	30.88	
SBC - AMERITECH - MICHIGAN BELL	MI	3,391,565	2,652,498	739,066	21.79	
GTE CONTEL SO - MICHIGAN	MI	27,794	20,740	7,054	25.38	
GTE NO - MICHIGAN	MI	437,230	334,801	102,430	23.43	
U S WEST MINNESOTA BELLSOUTH - MISSISSIPPI	MN MS	1,333,688 987,089	938,986 769,116	394,705 217,972	29.60	
GTE MD - CONTEL OF EASTERN MO	MO	3,359	2,017	1,342	39.9	
GTE MD - CONTEL OF SYS MO	MO	37,101	25,444	11,657	31.4	
GTE MD - CONTEL MISSOURI	MO	214,102	161,263	52,839	24.6	
GTE MD - MISSOURI	MO	93,398	69,531	23,867	25.5	
SBC - SOUTHWESTERN BELL - MISSOURI	MO	1,695,784	1,247,337	448,448	26.4	
SPRINT UTC OF MISSOURI	MO	194,712	139,958	54,754	28.1	
U S WEST MONTANA	MT	252,471	180,337	72,133	28.5	
ALIANT TELECOMMUNICATIONS CO.	NE	181,629	134,377	47,252	26.0	
GTE MD - NEBRASKA	NE	36,216	24,966	11,249	31.00	

# TABLE 11.1 REVENUES AND OTHER OPERATING ITEMS (\$000) -- 1998

STUDY AREA	State Code	Subject to Separations	Intrastate	Interstate	Percent Interstate
GTE CONTEL NEVADA	NV	22,545	11,741	10,804	47.929
SBC - NEVADA BELL	NV	176,623	113,113	63,510	35.969
SPRINT CENTEL OF NEVADA	NV	393,656	275,059	118,598	30.13
BELL ATLANTIC - NEW ENGLAND - NH	NH	503,025	328,308	174,717	34.73
BELL ATLANTIC - NEW JERSEY	NJ	3,548,064	2,439,296	1,108,768	31.25
SPRINT UTC OF NEW JERSEY	NJ	133,231	97,141	36,089	27.09
GTE SW - CONTEL - NEW MEXICO	NM	36,424	22,835	13,589	37.31
GTE SW - NEW MEXICO	NM	32,985	21,149	11,835	35.88
U S WEST NEW MEXICO	NM	517,668	368,302	149,365	28.85
BELL ATLANTIC - NEW YORK	NY	7,993,680	5,844,079	2,149,601	26.89
CITIZENS TELECOM RED HOOK CITIZENS TELECOM UPSTATE	NY	13,000	7,754	5,246	40.35
CITIZENS TELECOM UPSTATE CITIZENS TELECOM W. COUNTIES	NY NY	195,401	133,142	62,260	31.86 39.82
FRONTIER OF ROCHESTER	NY NY	21,019 321,031	12,649 252,540	8,370 68,491	21.33
ALLTEL - CAROLINA	NC	116,717	93,069	23,648	20.26
BELLSOUTH - NORTH CAROLINA	NC	1,688,566	1,264,848	423,717	25.09
GTE SO - CONTEL - NORTH CAROLINA	NC	89,095	60,276	28,820	32.35
GTE SO - NORTH CAROLINA	NC	200,254	141,166	59,088	29.51
SPRINT CAROLINA TEL & TEL OF NC	NC	704,677	520,260	184,417	26.17
SPRINT CENTEL OF NORTH CAROLINA	NC	173,388	135,799	37,589	21.68
U S WEST NORTH DAKOTA	ND	165,469	111,737	53,731	32.47
SBC - AMERITECH - OHIO BELL	ОН	2,254,794	1,647,415	607,379	26.94
CINCINNATI BELL TELEPHONE CO OHIO	ОН	530,200	405,115	125,085	23.59
ALLTEL - WESTERN RESERVE - OHIO	ОН	120,804	95,028	25,776	21.34
GTE - NO - OHIO	ОН	520,447	377,134	143,313	27.54
SPRINT UTC OF OHIO	ОН	443,399	335,190	108,209	24.40
GTE SW - OKLAHOMA	OK	69,293	46,992	22,301	32.18
SBC - SOUTHWESTERN BELL - OKLAHOMA	OK	986,631	731,497	255,133	25.86
GTE NW - OREGON	OR	319,284	206,191	113,094	35.42
SPRINT UTC OF THE NW - OREGON	OR	54,976	35,610	19,366	35.23
U S WEST OREGON	OR	852,290	595,743	256,546	30.10
ALLTEL - PENNSYLVANIA	PA	141,613	112,966	28,646	20.23
BELL ATLANTIC OF PENNSYLVANIA	PA	3,391,587	2,411,628	979,958	28.89
GTE NO - CONTEL - PENNSYLANIA	PA	42,096	29,855	12,241	29.08
GTE NO - CONTEL - QUAKER STATE GTE NO - PENNSYLVANIA	PA PA	30,203	20,758	9,445	31.27
SPRINT UTC OF PENNSYLVANIA	PA PA	331,245 254,251	244,415 200,306	86,830 53,945	26.21 21.22
GTE - PUERTO RICO TEL CO	PR	135,327	80,759	54,568	40.32
GTE - PUERTO RICO TEL CO - CENTRAL	PR	885,229	594,833	290,396	32.80
BELL ATLANTIC - NEW ENGLAND - RI	RI	374,945	258,733	116,211	30.99
BELLSOUTH - SOUTH CAROLINA	SC	1,044,050	806,051	237,999	22.80
GTE SO - CONTEL - SOUTH CAROLINA	SC	18,414	11,231	7,182	39.00
GTE SO - CAROLINA	SC	146,220	103,467	42,755	29.24
U S WEST SOUTH DAKOTA	SD	188,001	127,924	60,077	31.96
BELLSOUTH - TENNESSEE	TN	1,729,598	1,291,052	438,548	25.36
SPRINT UTC SE - TENNESSEE	TN	144,273	103,184	41,089	28.48
GTE SW - CONTEL - TEXAS	TX	134,962	94,066	40,896	30.30
GTE SW - TEXAS	TX	1,234,040	890,258	343,782	27.86
SBC - SOUTHWESTERN BELL - TEXAS	TX	6,303,308	4,789,850	1,513,457	24.01
SPRINT CENTEL OF TEXAS	TX	140,659	94,930	45,729	32.51
SPRINT UTC OF TEXAS	TX	105,243	78,276	26,967	25.62
U S WEST UTAH	UT	677,501	459,243	218,259	32,22
BELL ATLANTIC - NEW ENGLAND - VT	VT	249,376	177,945	71,431	28.64
BELL ATLANTIC - VIRGINIA	VA	2,147,057	1,525,968	621,088	28.93
GTE SO - CONTEL - VIRGINIA	VA	345,765	209,640	136,125	39.3
GTE SO - VIRGINIA	VA	23,807	16,322	7,485	31.44
SPRINT CENTEL OF VIRGINIA	VA	191,466	148,128	43,338	22.6
SPRINT UTC SE - VIRGINIA	VA	70,344	51,192	19,150	27.2
GTE NW - CONTEL - WASHINGTON	WA	66,974	47,245	19,730	29.4
GTE NW - WASHINGTON	WA	595,370	411,152	184,219	30.9
SPRINT UTC OF THE NW - WA	WA	57,559	39,138	18,421	32.0
U.S. WEST WASHINGTON	WA	1,462,726	1,020,682	442,045	30.2
BELL ATLANTIC - WEST VIRGINIA	WV	604,806	438,527	166,280	27.4
SBC - AMERITECH - WISCONSIN BELL	WI	1,224,048	912,710	311,338	25.44 27.01
GTE NO - WISCONSIN	WI	314,167	229,304	84,862	

### TABLE 11.2 EXPENSES AND TAXES (\$000) -- 1999

STUDY AREA	State Code	Subject to Separations	Intrastate	Interstate	Percent Interstate
ALL REPORTING LOCAL EXCHANGE COS.		\$85,852,865	\$63,789,259	\$21,832,260	25.43%
BELL OPERATING COS.		70,514,549	52,190,256	18,049,661	25.60%
OTHER REPORTING LOCAL EXCHANGE COS.		15,338,316	11,599,003	3,782,599	24.66%
BELLSOUTH - ALABAMA	AL	1,009,215	759,718	249,021	24.67%
GTE CONTEL SO - ALABAMA	AL	69,519	53,804	18,322	26.36%
GTE SO - ALABAMA GTE CONTEL - ARIZONA	AL AZ	98,077 6,376	71,728 4,027	30,626 2,402	31.23% 37.67%
U S WEST ARIZONA	AZ	1,365,376	991,817	373,662	27.379
GTE SW - ARKANSAS	AR	58,165	41,866	21,880	37.629
SBC - SOUTHWESTERN BELL - ARKANSAS	AR	588,082	438,838	141,661	24.09
GTE CALIFORNIA	CA	2,128,376	1,681,568	450,213	21.15
GTE CONTEL - CALIFORNIA	CA	200,381	153,052	47,758	23.83
GTE NW - WEST COAST OF CA	CA	8,996	5,760	4,025	44.749
SBC - PACIFIC BELL - CALIFORNIA	CA	7,789,525	5,915,887	1,731,107	22.229
U S WEST COLORADO SBC - SOUTHERN NEW ENGLAND TEL CT	CT	1,646,720 1,240,117	1,199,930 893,331	446,755 347,763	28.049
BELL ATLANTIC - DELAWARE	DE	237,028	166,039	71,005	29.969
BELL ATLANTIC - DISTRICT OF COLUMBIA	DC	513,567	344,265	169,286	32.96
BELLSOUTH - FLORIDA	FL	3,084,789	2,261,909	822,750	26.67
GTE FLORIDA	FL	1,196,296	898,590	297,755	24.899
SPRINT FLORIDA	FL	853,566	650,125	203,441	23.83
ALLTEL - GEORGIA	GA	133,860	100,882	35,986	26.88
BELLSOUTH - GEORGIA	GA	2,297,726	1,691,289	605,625	26.36
GTE HAWAIIAN TELEPHONE	HI	387,099	290,576	96,685	24.989
GTE NW - IDAHO U S WEST IDAHO	ID ID	81,153	48,439	37,577	46.30° 30.05°
US WEST IDAHO	ID	234,677 15,291	164,231 10,307	70,514 4,981	32.579
SBC - AMERITECH - ILLINOIS BELL	IL	3,026,181	2,338,382	690,532	22.829
GTE NO - CONTEL ILLINOIS	IL	83,360	60,620	22,742	27.289
GTE NO - ILLINOIS	IL	311,816	232,657	79,172	25.399
GTE SO - ILLINOIS	IL	17,970	12,813	5,157	28.70%
SBC - AMERITECH - INDIANA BELL	IN	950,388	724,519	231,217	24.33
GTE CONTEL SO - INDIANA	IN	4,506	3,222	1,285	28.529
GTE NO - CONTEL INDIANA	IN	84,468	60,883	23,586	27.929
GTE NO - INDIANA	IN IN	395,837	293,284	102,562	25.919
SPRINT UTC OF INDIANA GTE MD - CONTEL - IOWA	IA	108,218 44,215	80,378 31,230	27,840 12,986	25.739
GTE MD - CONTEL SYSTEMS OF IOWA	IA	31,047	21,963	9,085	29.269
GTE MD - IOWA	IA	65,903	48,525	17,379	26.37
US WEST IOWA	IA	496,761	350,504	146,256	29.44
SBC - SOUTHWESTERN BELL - KANSAS	KS	786,721	581,303	204,929	26.05
BELLSOUTH - KENTUCKY	KY	621,469	465,149	156,264	25.14
CINCINNATI BELL TELEPHONE CO KENTUCKY	KY	76,975	58,754	18,221	23.679
GTE SO - CONTEL - KENTUCKY	KY	57,013	42,250	18,824	33.029
GTE SO - KENTUCKY	KY	275,285	207,711	67,914	24.67
BELLSOUTH - LOUISIANA	LA ME	1,200,349	923,940	276,021	23.00
BELL ATLANTIC - NEW ENGLAND - ME BELL ATLANTIC - MARYLAND	MD	415,686 1,702,336	313,211 1,236,712	102,485 465,739	24.65° 27.36°
BELL ATLANTIC - NEW ENGLAND - MA	MA	2,347,491	1,663,902	683,721	29.139
SBC - AMERITECH - MICHIGAN BELL	MI	2,440,310	1,935,523	517,671	21.21
GTE CONTEL SO - MICHIGAN	MI	24,287	19,179	5,109	21.04
GTE NO - MICHIGAN	MI	354,754	281,055	74,079	20.889
US WEST MINNESOTA	MN	1,088,153	795,788	292,375	26.879
BELLSOUTH - MISSISSIPPI	MS	726,667	550,359	176,108	24.24
GTE MD - CONTEL OF EASTERN MO	MO	2,579	1,796	1,155	44.789
GTE MD - CONTEL OF SYS MO	MO	29,749	22,174	8,790	29.55
GTE MD - CONTEL MISSOURI	MO	169,437	132,982	39,079	23.06
GTE MD - MISSOURI SBC - SOUTHWESTERN BELL - MISSOURI	MO MO	79,144	61,182	19,027	24.04° 25.82°
SPRINT UTC OF MISSOURI	MO	1,425,489 144,921	1,056,013 108,997	368,084 35,924	24.79
U S WEST MONTANA	MT	208,109	150,314	57,811	27.78
ALIANT TELECOMMUNICATIONS CO.	NE	123,125	92,038	31,100	25.26
GTE MD - NEBRASKA	NE	26,825	19,670	7,154	26.67
U S WEST NEBRASKA	NE	359,178	255,241	104,002	28.96

### TABLE 11.2 EXPENSES AND TAXES (\$000) -- 1998

(4000) 1000									
STUDY AREA	AREA State Subject to Code Separations Intrastate		Interstate	Percent Interstate					
GTE CONTEL NEVADA	NV	16,949.00	9,447.00	7,506.00	44.29%				
SBC - NEVADA BELL	NV	171,291.00	119,919.00	51,183.00	29.88%				
SPRINT CENTEL OF NEVADA	NV	309,966.00	248,661.00	61,306.00	19.78%				
BELL ATLANTIC - NEW ENGLAND - NH	NH	408,894.00	281,315.00	127,598.00	31.21%				
BELL ATLANTIC - NEW JERSEY	NJ	3,177,328.00	2,321,290.00	856,067.00	26.94%				
SPRINT UTC OF NEW JERSEY	NJ	84,918.00	66,674.00	18,244.00	21.48%				
GTE SW - CONTEL - NEW MEXICO GTE SW - NEW MEXICO	NM NM	26,698.00 21,969.00	18,010.00 14,496.00	10,163.00 7,477.00	38.07% 34.03%				
US WEST NEW MEXICO	NM	428,859.00	311,568.00	117,341.00	27.36%				
BELL ATLANTIC - NEW YORK	NY	7,340,010.00	5,321,806.00	2,018,680.00	27.50%				
CITIZENS TELECOM RED HOOK	NY	6,940.00	4,449.00	2,490.00	35.88%				
CITIZENS TELECOM UPSTATE	NY	127,402.00	91,577.00	36,706.00	28.81%				
CITIZENS TELECOM W. COUNTIES	NY	14,067.00	9,657.00	5,611.00	39.89%				
FRONTIER OF ROCHESTER	NY	212,943.00	172,724.00	40,219.00	18.89%				
ALLTEL - CAROLINA	NC	81,209.00	62,636.00	18,461.00	22.73%				
BELLSOUTH - NORTH CAROLINA	NC	1,288,922.00	967,408.00	321,332.00	24.93%				
GTE SO - CONTEL - NORTH CAROLINA	NC	71,856.00	52,454.00	21,935.00	30.53%				
GTE SO - NORTH CAROLINA	NC	171,071.00	129,143.00	41,933.00	24.51%				
SPRINT CAROLINA TEL & TEL OF NC	NC	553,730.00	412,715.00	141,015.00	25.47%				
SPRINT CENTEL OF NORTH CAROLINA US WEST NORTH DAKOTA	NC ND	126,587.00 130,645.00	99,547.00	27,041.00	21.36% 29.91%				
SBC - AMERITECH - OHIO BELL	OH	1,751,458.00	91,560.00	39,078.00 434,190.00	24.79%				
CINCINNATI BELL TELEPHONE CO OHIO	OH	325,314.00	254,816.00	70,504.00	21.67%				
ALLTEL - WESTERN RESERVE - OHIO	ОН	76,133.00	57,166.00	18,971.00	24.92%				
GTE - NO - OHIO	OH	410,445.00	310,100.00	100,349.00	24.45%				
SPRINT UTC OF OHIO	ОН	294,414.00	214,912.00	79,503.00	27.00%				
GTE SW - OKLAHOMA	OK	62,681.00	47,012.00	15,671.00	25.00%				
SBC - SOUTHWESTERN BELL - OKLAHOMA	OK	863,876.00	646,741.00	217,160.00	25.14%				
GTE NW - OREGON	OR	235,873.00	164,160.00	71,721.00	30.41%				
SPRINT UTC OF THE NW - OREGON	OR	37,043.00	27,588.00	9,455.00	25.52%				
US WEST OREGON	OR	720,026.00	522,835.00	197,193.00	27.39%				
ALLTEL - PENNSYLVANIA	PA	96,679.00	75,654.00	21,023.00	21.75%				
BELL ATLANTIC OF PENNSYLVANIA	PA	2,975,432.00	2,214,169.00	761,355.00	25.59%				
GTE NO - CONTEL - PENNSYLANIA	PA	27,588.00	20,420.00	7,169.00	25.99%				
GTE NO - CONTEL - QUAKER STATE GTE NO - PENNSYLVANIA	PA PA	20,316.00 251,531.00	14,339.00 193,558.00	5,979.00 57,984.00	29.43% 23.05%				
SPRINT UTC OF PENNSYLVANIA	PA	173,924.00	135,766.00	38,157.00	23.05%				
GTE - PUERTO RICO TEL CO	PR	122,102.00	85,911.00	36,425.00	29.83%				
GTE - PUERTO RICO TEL CO - CENTRAL	PR	860,983.00	629,183.00	231,828.00	26.93%				
BELL ATLANTIC - NEW ENGLAND - RI	RI	302,770.00	217,272.00	85,512.00	28.24%				
BELLSOUTH - SOUTH CAROLINA	SC	788,432.00	601,294.00	186,993.00	23.72%				
GTE SO - CONTEL - SOUTH CAROLINA	SC	12,932.00	8,537.00	4,396.00	33.99%				
GTE SO - CAROLINA	SC	109,937.00	80,871.00	29,071.00	26.44%				
U S WEST SOUTH DAKOTA	SD	146,420.00	102,705.00	43,728.00	29.86%				
BELLSOUTH - TENNESSEE	TN	1,349,930.00	1,004,893.00	344,754.00	25.54%				
SPRINT UTC SE - TENNESSEE	TN	105,171.00	80,264.00	24,907.00	23.68%				
GTE SW - CONTEL - TEXAS	TX	129,733.00	99,463.00	30,556.00	23.55%				
GTE SW - TEXAS	TX	1,016,822.00	774,314.00	242,531.00	23.85%				
SBC - SOUTHWESTERN BELL - TEXAS	TX	5,658,653.00	4,163,694.00	1,331,716.00	23.53%				
SPRINT CENTEL OF TEXAS  SPRINT UTC OF TEXAS	TX TX	95,133.00 85,837.00	72,041.00 65,517.00	23,092.00 20,319.00	24.27% 23.67%				
U S WEST UTAH	UT	549,552.00	387,521.00	162,107.00	29.50%				
BELL ATLANTIC - NEW ENGLAND - VT	VT	203,434.00	147,920.00	55,530.00	27.30%				
BELL ATLANTIC - VIRGINIA	VA	1,639,027.00	1,169,705.00	469,285.00	28.63%				
GTE SO - CONTEL - VIRGINIA	VA	280,887.00	195,135.00	85,757.00	30.53%				
GTE SO - VIRGINIA	VA	21,406.00	15,622.00	6,790.00	31.72%				
SPRINT CENTEL OF VIRGINIA	VA	137,442.00	104,345.00	33,097.00	24.08%				
SPRINT UTC SE - VIRGINIA	VA	46,365.00	34,706.00	11,659.00	25.15%				
GTE NW - CONTEL - WASHINGTON	WA	42,174.00	30,763.00	11,696.00	27.73%				
GTE NW - WASHINGTON	WA	412,608.00	302,167.00	110,500.00	26.78%				
SPRINT UTC OF THE NW - WA	WA	36,067.00	27,509.00	8,558.00	23.73%				
U.S. WEST WASHINGTON	WA	1,242,651.00	920,117.00	321,495.00	25.87%				
BELL ATLANTIC - WEST VIRGINIA	WV	487,465.00	359,694.00	127,794.00	26.22%				
SBC - AMERITECH - WISCONSIN BELL	WI WI	925,439.00 251 173 00	702,715.00	227,571.00	24.59%				
GTE NO - WISCONSIN US WEST WYOMING	WY	251,173.00 146,634.00	191,194.00 101,978.00	59,984.00 44,654.00	23.88% 30.45%				
3 3 VVLOT VV TOWNING	44.1	140,034.00	101,970.00	74,034.00	30.43 76				

### TABLE 11.3 GROSS INVESTMENT (\$000) -- 1999

STUDY AREA	State Code	Subject to Separations	Intrastate	Interstate	Percent Interstate
ALL REPORTING LOCAL EXCHANGE COS.		\$322,505,842	\$235,921,100	\$87,594,731	27.16%
BELL OPERATING COS.		256,625,202	185,687,476	71,180,415	27.74%
OTHER REPORTING LOCAL EXCHANGE COS.		65,880,640	50,233,624	16,414,316	24.92%
BELLSOUTH - ALABAMA	AL	4,541,820	3,350,053	1,198,691	26.39%
GTE CONTEL SO - ALABAMA	AL	290,074	224,743	66,431	22.90%
GTE SO - ALABAMA	AL	378,387	287,472	93,933	24.82%
GTE CONTEL - ARIZONA	AZ	21,850	12,725	9,197	42.09%
U S WEST ARIZONA	AZ	4,978,397	3,651,486	1,337,095	26.86%
GTE SW - ARKANSAS SBC - SOUTHWESTERN BELL - ARKANSAS	AR AR	253,656 2,156,491	192,440 1,580,986	62,877 568,812	24.79% 26.38%
GTE CALIFORNIA	CA	9,143,600	7,209,119	2,105,359	23.03%
GTE CONTEL - CALIFORNIA	CA	969,461	753,027	217,278	22.41%
GTE NW - WEST COAST OF CA	CA	40,081	26,860	13,516	33.72%
SBC - PACIFIC BELL - CALIFORNIA	CA	29,449,717	22,856,219	6,435,002	21.85%
U S WEST COLORADO	CO	6,477,527	4,728,158	1,764,683	27.24%
SBC - SOUTHERN NEW ENGLAND TEL CT	CT	4,697,173	3,403,675	1,306,884	27.82%
BELL ATLANTIC - DELAWARE	DE	925,365	646,000	279,162	30.17%
BELL ATLANTIC - DISTRICT OF COLUMBIA	DC	1,677,907	1,049,968	633,893	37.78%
BELLSOUTH - FLORIDA GTE FLORIDA	FL	11,968,254	8,863,817	3,137,659	26.22%
	FL FL	4,662,269	3,475,604	1,247,152 964,861	26.75%
SPRINT FLORIDA ALLTEL - GEORGIA	GA	3,925,505 788,226	2,982,704 601,685	187,782	24.58%
BELLSOUTH - GEORGIA	GA	8,965,616	6,501,846	2,486,217	27.73%
GTE HAWAIIAN TELEPHONE	HI	1,799,358	1,379,613	472,098	26.24%
GTE NW - IDAHO	ID	383,765	276,582	111,260	28.99%
US WEST IDAHO	ID	959,966	641,658	321,649	33.51%
US WEST IDAHO	ID	69,676	47,250	22,712	32.60%
SBC - AMERITECH - ILLINOIS BELL	IL	10,287,728	7,846,396	2,513,907	24.44%
GTE NO - CONTEL ILLINOIS	IL	412,100	315,534	100,899	24.48%
GTE NO - ILLINOIS	IL	1,467,189	1,128,707	381,795	26.02%
GTE SO - ILLINOIS	IL.	127,132	92,419	27,620	21.73%
SBC - AMERITECH - INDIANA BELL GTE CONTEL SO - INDIANA	IN IN	3,380,477	2,518,878	869,158	25.71% 25.13%
GTE NO - CONTEL INDIANA	IN	28,077 365,169	20,303 270,979	7,055 97,180	26.61%
GTE NO - INDIANA	IN	1,757,835	1,345,715	434,710	24.73%
SPRINT UTC OF INDIANA	IN	507,394	379,771	135,654	26.74%
GTE MD - CONTEL - IOWA	IA	197,322	141,558	56,207	28.48%
GTE MD - CONTEL SYSTEMS OF IOWA	IA	151,359	112,207	36,419	24.06%
GTE MD - IOWA	IA	313,691	239,932	76,439	24.37%
U S WEST IOWA	IA	1,977,194	1,366,852	612,744	30.99%
SBC - SOUTHWESTERN BELL - KANSAS	KS	2,555,574	1,806,011	736,304	28.81%
BELLSOUTH - KENTUCKY	KY	2,542,637	1,856,570	694,086	27.30%
CINCINNATI BELL TELEPHONE CO KENTUCKY	KY	339,132	256,162	82,913	24.45%
GTE SO - CONTEL - KENTUCKY GTE SO - KENTUCKY	KY KY	262,285 1,088,827	199,931 824,705	64,251 279,689	24.50% 25.69%
BELLSOUTH - LOUISIANA	LA	5,018,644	3,863,635	1,165,631	23.23%
BELL ATLANTIC - NEW ENGLAND - ME	ME	1,532,271	1,115,299	419,558	27.38%
BELL ATLANTIC - MARYLAND	MD	6,065,333	4,171,252	1,904,206	31.39%
BELL ATLANTIC - NEW ENGLAND - MA	MA	9,207,392	6,372,419	2,844,616	30.89%
SBC - AMERITECH - MICHIGAN BELL	MI	8,759,800	6,772,606	2,017,820	23.04%
GTE CONTEL SO - MICHIGAN	MI	134,456	103,839	25,934	19.29%
GTE NO - MICHIGAN	MI	1,511,229	1,165,924	389,266	25.76%
U S WEST MINNESOTA	MN	4,108,844	2,964,981	1,158,366	28.19%
BELLSOUTH - MISSISSIPPI	MS	3,038,883	2,248,094	791,324	26.04%
GTE MD - CONTEL OF SASTERN MO	MO	10,686	7,939	2,776	25.98%
GTE MD - CONTEL OF SYS MO GTE MD - CONTEL MISSOURI	MO MO	141,819 803,158	109,336 617,946	32,760 189,245	23.10% 23.56%
GTE MD - CONTEL MISSOURI GTE MD - MISSOURI	MO	303,386	617,946 236,948	189,245 68,906	23.56%
SBC - SOUTHWESTERN BELL - MISSOURI	MO	5,447,859	3,858,823	1,577,561	28.96%
SPRINT UTC OF MISSOURI	MO	542,941	398,259	154,660	28.49%
U S WEST MONTANA	MT	791,830	539,153	253,101	31.96%
ALIANT TELECOMMUNICATIONS CO.	NE	548,522	407,729	141,828	25.86%
GTE MD - NEBRASKA	NE	122,724	93,714	29,965	24.42%
U S WEST NEBRASKA	NE	1,388,719	925,863	466,608	33.60%

### TABLE 11.3 GROSS INVESTMENT (\$000) -- 1998

STUDY AREA	State Code	Subject to Separations	Intrastate	Interstate	Percent Interstate
GTE CONTEL NEVADA	NV	85,109	48,912	36,415	42.79%
SBC - NEVADA BELL	NV	651,569	483,499	168,966	25.93%
SPRINT CENTEL OF NEVADA	NV	1,217,842	926,433	296,996	24.39%
BELL ATLANTIC - NEW ENGLAND - NH	NH	1,761,937	1,193,692	568,414	32.26%
BELL ATLANTIC - NEW JERSEY	NJ	9,576,608	6,322,108	3,293,249	34.39%
SPRINT UTC OF NEW JERSEY GTE SW - CONTEL - NEW MEXICO	NJ NM	347,710	262,560	89,529	25.75%
GTE SW - CONTEL - NEW MEXICO	NM	126,191 109,668	89,375 72,878	37,283 37,634	29.54% 34.32%
US WEST NEW MEXICO	NM	1,834,032	1,305,707	533,557	29.09%
BELL ATLANTIC - NEW YORK	NY	22,739,927	15,681,688	7,091,306	31.18%
CITIZENS TELECOM RED HOOK	NY	27,916	18,371	9,543	34.18%
CITIZENS TELECOM UPSTATE	NY	592,176	446,589	145,585	24.58%
CITIZENS TELECOM W. COUNTIES	NY	67,026	47,262	19,763	29.49%
FRONTIER OF ROCHESTER	NY	1,017,426	785,412	234,542	23.05%
ALLTEL - CAROLINA	NC	388,842	296,328	93,236	23.98%
BELLSOUTH - NORTH CAROLINA GTE SO - CONTEL - NORTH CAROLINA	NC NC	5,286,529 309,944	3,933,358 234,344	1,368,917 77,296	25.89% 24.94%
GTE SO - CONTEL - NORTH CAROLINA GTE SO - NORTH CAROLINA	NC NC	634,056	484,562	156,000	24.94%
SPRINT CAROLINA TEL & TEL OF NC	NC	2,140,652	1,586,923	583,230	27.25%
SPRINT CENTEL OF NORTH CAROLINA	NC	466,453	357,273	109,105	23.39%
U S WEST NORTH DAKOTA	ND	500,411	326,808	176,439	35.26%
SBC - AMERITECH - OHIO BELL	OH	6,447,958	4,787,925	1,682,092	26.09%
CINCINNATI BELL TELEPHONE CO OHIO	OH	1,385,769	1,080,340	305,239	22.03%
ALLTEL - WESTERN RESERVE - OHIO	ОН	397,176	300,520	97,366	24.51%
GTE - NO - OHIO	OH	1,799,536	1,391,738	451,789	25.11%
SPRINT UTC OF OHIO	OH	1,295,591	967,101	351,195	27.11%
GTE SW - OKLAHOMA SBC - SOUTHWESTERN BELL - OKLAHOMA	OK OK	290,673 3,105,655	219,632 2,259,356	72,968 832,043	25.10% 26.79%
GTE NW - OREGON	OR	998,081	743,208	264,150	26.47%
SPRINT UTC OF THE NW - OREGON	OR	180,937	132,698	50,344	27.82%
US WEST OREGON	OR	2,632,742	1,868,881	778,700	29.58%
ALLTEL - PENNSYLVANIA	PA	476,556	366,718	110,673	23.22%
BELL ATLANTIC OF PENNSYLVANIA	PA	10,034,533	6,972,255	3,066,870	30.56%
GTE NO - CONTEL - PENNSYLANIA	PA	105,446	81,503	26,883	25.49%
GTE NO - CONTEL - QUAKER STATE	PA	89,448	63,113	26,827	29.99%
GTE NO - PENNSYLVANIA SPRINT UTC OF PENNSYLVANIA	PA PA	1,074,914	827,796	279,542	26.01%
GTE - PUERTO RICO TEL CO	PR	741,478 337,452	563,851 254,059	186,722 84,916	25.18% 25.16%
GTE - PUERTO RICO TEL CO - CENTRAL	PR	2,934,332	2,198,501	746,835	25.45%
BELL ATLANTIC - NEW ENGLAND - RI	RI	1,061,750	758,113	306,166	28.84%
BELLSOUTH - SOUTH CAROLINA	SC	3,052,559	2,240,067	819,078	26.83%
GTE SO - CONTEL - SOUTH CAROLINA	SC	48,615	33,410	15,787	32.47%
GTE SO - CAROLINA	SC	416,311	313,123	106,059	25.48%
U S WEST SOUTH DAKOTA	SD	626,040	419,881	207,544	33.15%
BELLSOUTH - TENNESSEE	TN	4,941,058	3,585,641	1,363,070	27.59%
SPRINT UTC SE - TENNESSEE	TN TX	465,669	353,286	117,168	25.16%
GTE SW - CONTEL - TEXAS GTE SW - TEXAS	TX	716,859 4,276,940	559,665 3,237,656	157,561 1,078,564	21.98% 25.22%
SBC - SOUTHWESTERN BELL - TEXAS	TX	19,567,942	13,932,833	5,567,689	28.45%
SPRINT CENTEL OF TEXAS	TX	451,859	345,488	107,268	23.74%
SPRINT UTC OF TEXAS	TX	413,980	315,459	104,621	25.27%
U S WEST UTAH	UT	2,373,968	1,677,931	703,741	29.64%
BELL ATLANTIC - NEW ENGLAND - VT	VT	874,858	613,288	262,207	29.97%
BELL ATLANTIC - VIRGINIA	VA	5,914,524	3,996,353	1,929,848	32.63%
GTE SO - CONTEL - VIRGINIA	VA	1,145,449	856,684	296,001	25.84%
GTE SO - VIRGINIA	VA	91,749	68,471	25,017	27.27%
SPRINT CENTEL OF VIRGINIA SPRINT UTC SE - VIRGINIA	VA VA	640,300 216,597	488,938 160,014	148,143 58,987	23.14% 27.23%
GTE NW - CONTEL - WASHINGTON	WA	216,597	172,865	49,030	22.19%
GTE NW - WASHINGTON	WA	1,960,778	1,528,142	453,126	23.11%
SPRINT UTC OF THE NW - WA	WA	178,602	135,052	45,670	25.57%
U S WEST WASHINGTON	WA	5,021,939	3,679,387	1,365,455	27.19%
BELL ATLANTIC - WEST VIRGINIA	WV	1,863,187	1,348,008	516,643	27.73%
SBC - AMERITECH - WISCONSIN BELL	WI	3,036,354	2,236,584	826,259	27.21%
GTE NO - WISCONSIN	WI	1,204,867	925,240	301,793	25.05%
U S WEST WYOMING	WY	748,028	516,165	234,713	31.38%

# TABLE 11.4 TOTAL INVESTMENT RESERVES (\$000) -- 1999

STUDY AREA	State Code	Subject to Separations	Intrastate	Interstate	Percent Interstate
ALL REPORTING LOCAL EXCHANGE COS.		\$204,751,626	\$151,356,321	\$53,697,138	26.23%
BELL OPERATING COS.		163,394,312	119,557,568	44,139,440	27.019
OTHER REPORTING LOCAL EXCHANGE COS.		41,357,314	31,798,753	9,557,698	23.119
BELLSOUTH - ALABAMA	AL	2,978,881	2,226,683	752,200	25.25%
GTE CONTEL SO - ALABAMA	AL	181,327	145,426	35,901	19.809
GTE SO - ALABAMA GTE CONTEL - ARIZONA	AL AZ	243,415	192,068	51,347	21.099
U S WEST ARIZONA	AZ AZ	13,513 3,041,629	7,789 2,229,285	5,723 812.342	42.35° 26.71°
GTE SW - ARKANSAS	AR	153,924	114,549	39,375	25.58
SBC - SOUTHWESTERN BELL - ARKANSAS	AR	1,350,626	977,100	373,526	27.66
GTE CALIFORNIA	CA	6,331,717	4,999,295	1,332,421	21.04
GTE CONTEL - CALIFORNIA	CA	628,986	495,952	133,034	21.15
GTE NW - WEST COAST OF CA	CA	23,808	15,969	7,838	32.92
SBC - PACIFIC BELL - CALIFORNIA	CA	17,704,107	13,681,894	4,022,212	22.72
U S WEST COLORADO	CO	3,667,704	2,678,422	989,282	26.97
SBC - SOUTHERN NEW ENGLAND TEL CT	CT	2,824,963	2,040,613	784,351	27.77
BELL ATLANTIC - DELAWARE	DE	529,730	375,069	160,835	30.36
BELL ATLANTIC - DISTRICT OF COLUMBIA BELLSOUTH - FLORIDA	DC FL	951,503	616,069	351,346	36.93 25.99
GTE FLORIDA	FL	7,592,943 2,934,663	5,619,277 2,249,854	1,973,666 684,809	23.34
SPRINT FLORIDA	FL	2,378,246	1,788,161	590,084	24.81
ALLTEL - GEORGIA	GA	412,825	314,952	97,873	23.71
BELLSOUTH - GEORGIA	GA	5,536,328	4,070,824	1,465,505	26.47
GTE HAWAIIAN TELEPHONE	HI	1,042,081	798,385	243,696	23.39
GTE NW - IDAHO	ID	221,994	159,758	62,236	28.03
US WEST IDAHO	ID	606,296	404,480	201,817	33.29
US WEST IDAHO	ID	48,735	32,892	15,843	32.51
SBC - AMERITECH - ILLINOIS BELL	IL	7,492,354	5,937,526	1,554,625	20.75
GTE NO - CONTEL ILLINOIS	IL	297,224	228,245	68,979	23.21
GTE NO - ILLINOIS	IL 	966,253	748,095	218,158	22.58
GTE SO - ILLINOIS SBC - AMERITECH - INDIANA BELL	IL IN	63,829	46,595	17,235	27.00 22.33
GTE CONTEL SO - INDIANA	IN	2,591,757 14,767	2,013,133 10,703	578,623 4,064	27.52
GTE NO - CONTEL INDIANA	IN	250,746	188,418	62,327	24.86
GTE NO - INDIANA	IN	1,174,020	911,128	262,893	22.39
SPRINT UTC OF INDIANA	IN	394,273	294,826	99,448	25.22
GTE MD - CONTEL - IOWA	IA	144,947	105,974	38,972	26.89
GTE MD - CONTEL SYSTEMS OF IOWA	IA	91,125	67,825	23,301	25.57
GTE MD - IOWA	IA	196,046	149,047	46,999	23.97
U S WEST IOWA	IA	1,379,380	948,755	430,626	31.22
SBC - SOUTHWESTERN BELL - KANSAS	KS	1,620,754	1,139,603	481,151	29.69
BELLSOUTH - KENTUCKY	KY	1,637,539	1,208,988	428,550	26.17
CINCINNATI BELL TELEPHONE CO KENTUCKY GTE SO - CONTEL - KENTUCKY	KY KY	0	0 146,445	40.200	0.00 24.80
GTE SO - KENTUCKY	KY	194,735 168,842	133,085	48,288 35,757	21.18
BELLSOUTH - LOUISIANA	LA	718,203	556,385	161,818	22.53
BELL ATLANTIC - NEW ENGLAND - ME	ME	3,260,364	2,470,156	790,208	24.24
BELL ATLANTIC - MARYLAND	MD	1,007,951	733,729	274,222	27.21
BELL ATLANTIC - NEW ENGLAND - MA	MA	3,624,218	2,545,021	1,125,465	31.05
SBC - AMERITECH - MICHIGAN BELL	MI	5,926,683	4,098,896	1,827,787	30.84
GTE CONTEL SO - MICHIGAN	MI	6,744,767	5,413,136	1,331,632	19.74
GTE NO - MICHIGAN	MI	72,999	59,401	13,598	18.63
US WEST MINNESOTA	MN	1,043,615	831,133	212,481	20.36
BELLSOUTH - MISSISSIPPI	MS	2,646,793	1,910,282	736,512	27.83
GTE MD - CONTEL OF EASTERN MO	MO	2,035,169	1,516,765	518,405	25.47
GTE MD - CONTEL MISSOURI	MO	3,276	2,636	640	19.54
GTE MD - MISSOURI	MO MO	86,694 472,288	68,357 377 130	18,337	21.15
GTE MD - MISSOURI SBC - SOUTHWESTERN BELL - MISSOURI	MO MO	472,288 168,970	377,130 138,134	95,159 30,835	20.15 18.25
SPRINT UTC OF MISSOURI	MO	3,273,234	2,317,518	955,716	29.20
US WEST MONTANA	MT	273,491	200,406	73,085	26.72
ALIANT TELECOMMUNICATIONS CO.	NE	497,518	338,015	159,502	32.06
GTE MD - NEBRASKA	NE	343,380	255,258	88,122	25.66
U S WEST NEBRASKA	NE	85,344	66,861	18,483	21.66

### TABLE 11.4 TOTAL INVESTMENT RESERVES (\$000) -- 1998

STUDY AREA	State Code	Subject to Separations	Intrastate	Interstate	Percent Interstate
GTE CONTEL NEVADA	NV	939,779	622,486	317,291	33.76%
SBC - NEVADA BELL	NV	48,525	27,717	20,809	42.88%
SPRINT CENTEL OF NEVADA	NV	356,193	263,636	92,556	25.98%
BELL ATLANTIC - NEW ENGLAND - NH	NH	602,710	457,819	144,163	23.92%
BELL ATLANTIC - NEW JERSEY	NJ	1,100,047	747,349	352,697	32.06%
SPRINT UTC OF NEW JERSEY GTE SW - CONTEL - NEW MEXICO	NJ NM	5,913,590	4,075,479	1,929,323	32.63% 24.82%
GTE SW - CONTEL - NEW MEXICO	NM	216,094 85,768	162,462 60,616	53,632 25,151	29.32%
U S WEST NEW MEXICO	NM	79,031	52,388	26,642	33.71%
BELL ATLANTIC - NEW YORK	NY	1,163,114	824,642	338,474	29.10%
CITIZENS TELECOM RED HOOK	NY	14,420,650	9,906,273	4,514,378	31.30%
CITIZENS TELECOM UPSTATE	NY	16,646	10,957	5,689	34.18%
CITIZENS TELECOM W. COUNTIES	NY	325,242	244,850	80,393	24.72%
FRONTIER OF ROCHESTER	NY	39,179	27,291	11,888	30.34%
ALLTEL - CAROLINA	NC	588,007	454,679	133,328	22.67%
BELLSOUTH - NORTH CAROLINA	NC	210,270	159,551	50,720	24.12%
GTE SO - CONTEL - NORTH CAROLINA	NC	3,175,634	2,349,944	825,691	26.00%
GTE SO - NORTH CAROLINA	NC	201,802	157,016	44,787	22.19%
SPRINT CAROLINA TEL & TEL OF NC	NC	398,439	312,776	85,663	21.50%
SPRINT CENTEL OF NORTH CAROLINA	NC	1,500,210	1,100,895	399,180	26.61%
U.S. WEST NORTH DAKOTA	ND	264,017	201,280	62,739	23.76%
SBC - AMERITECH - OHIO BELL CINCINNATI BELL TELEPHONE CO OHIO	OH OH	348,596	226,191	122,402	35.11%
ALLTEL - WESTERN RESERVE - OHIO	OH	4,793,435 812,503	3,730,153 634,040	1,063,282 178,465	22.18% 21.96%
GTE - NO - OHIO	ОН	222,223	166,753	55,471	24.96%
SPRINT UTC OF OHIO	ОН	1,176,621	915,785	260,836	22.17%
GTE SW - OKLAHOMA	OK	949,850	705,306	244,544	25.75%
SBC - SOUTHWESTERN BELL - OKLAHOMA	OK	184,631	145,425	39,206	21.23%
GTE NW - OREGON	OR	2,103,689	1,530,681	573,007	27.24%
SPRINT UTC OF THE NW - OREGON	OR	551,151	413,319	137,832	25.01%
US WEST OREGON	OR	115,491	84,661	30,830	26.69%
ALLTEL - PENNSYLVANIA	PA	1,589,100	1,128,554	459,965	28.95%
BELL ATLANTIC OF PENNSYLVANIA	PA	275,287	212,139	63,148	22.94%
GTE NO - CONTEL - PENNSYLANIA	PA	6,081,423	4,318,590	1,851,393	30.44%
GTE NO - CONTEL - QUAKER STATE	PA	77,838	62,369	15,469	19.87%
GTE NO - PENNSYLVANIA	PA	65,814	48,609	17,205	26.14%
SPRINT UTC OF PENNSYLVANIA	PA	780,048	618,918	161,130	20.66%
GTE - PUERTO RICO TEL CO	PR PR	497,669	376,678	120,990	24.31%
GTE - PUERTO RICO TEL CO - CENTRAL  BELL ATLANTIC - NEW ENGLAND - RI	RI	171,021 1,579,099	127,572 1,179,522	43,449 399,577	25.41% 25.30%
BELLSOUTH - SOUTH CAROLINA	SC	674,495	480,533	193,962	28.76%
GTE SO - CONTEL - SOUTH CAROLINA	SC	1,986,388	1,475,244	511,142	25.73%
GTE SO - CAROLINA	SC	27,778	19,606	8,172	29.42%
U S WEST SOUTH DAKOTA	SD	267,206	205,757	61,449	23.00%
BELLSOUTH - TENNESSEE	TN	415,030	277,237	137,791	33.20%
SPRINT UTC SE - TENNESSEE	TN	3,105,231	2,287,750	817,483	26.33%
GTE SW - CONTEL - TEXAS	TX	305,390	232,700	72,690	23.80%
GTE SW - TEXAS	TX	485,091	387,326	97,765	20.15%
SBC - SOUTHWESTERN BELL - TEXAS	TX	2,704,466	2,100,868	603,598	22.32%
SPRINT CENTEL OF TEXAS	TX	12,181,261	8,738,519	3,442,741	28.26%
SPRINT UTC OF TEXAS	TX	262,405	199,096	63,308	24.13%
U S WEST UTAH	UT	264,318	200,568	63,750	24.12%
BELL ATLANTIC - NEW ENGLAND - VT	VT	1,344,426	949,690	394,735	29.36%
BELL ATLANTIC - VIRGINIA	VA	567,240	398,083	169,157	29.82%
GTE SO - VIRGINIA	VA	3,586,769	2,511,011	1,116,202 157,332	31.12% 24.87%
GTE SO - VIRGINIA SPRINT CENTEL OF VIRGINIA	VA VA	632,616 56,413	475,284 42,444	157,332	24.87% 24.76%
SPRINT CENTEL OF VIRGINIA  SPRINT UTC SE - VIRGINIA	VA	356,939	272,933	84,006	23.549
GTE NW - CONTEL - WASHINGTON	WA	150,375	113,168	37,207	24.74%
GTE NW - WASHINGTON	WA	126,830	97,814	29,016	22.889
SPRINT UTC OF THE NW - WA	WA	971,602	741,000	230,602	23.739
U S WEST WASHINGTON	WA	105,032	79,461	25,571	24.35%
BELL ATLANTIC - WEST VIRGINIA	WV	3,101,800	2,273,731	828,054	26.70%
SBC - AMERITECH - WISCONSIN BELL	WI	1,225,977	906,304	334,649	27.30%
GTE NO - WISCONSIN	WI	2,165,690	1,658,391	507,253	23.42%
U.S. WEST WYOMING	WY	814,101	641,090	173,011	21.25%

### TABLE 11.5 NET INCOME (\$000) -- 1999

STUDY AREA	State Code	Subject to Separations	Intrastate	Interstate	Percent Interstate
ALL REPORTING LOCAL EXCHANGE COS.		\$19,428,018	\$13,200,862	\$6,458,487	33.24%
BELL OPERATING COS.		14,576,307	10,154,250	4,696,679	32.22%
OTHER REPORTING LOCAL EXCHANGE COS.		4,851,711	3,046,612	1,761,808	36.31%
BELLSOUTH - ALABAMA	AL	295,120	241,556	54,041	18.31%
GTE CONTEL SO - ALABAMA	AL	17,127	10,840	3,680	21.49%
GTE SO - ALABAMA GTE CONTEL - ARIZONA	AL AZ	28,823 1,875	14,787 1,261	9,759 560	33.86% 29.87%
US WEST ARIZONA	AZ AZ	259,796	150,742	108,952	41.94%
GTE SW - ARKANSAS	AR	14,344	4,763	4,000	27.89%
SBC - SOUTHWESTERN BELL - ARKANSAS	AR	112,656	94,598	25,641	22.76%
GTE CALIFORNIA	CA	648,327	473,165	171,756	26.49%
GTE CONTEL - CALIFORNIA	CA	63,012	37,875	24,707	39.21%
GTE NW - WEST COAST OF CA	CA CA	4,070	2,291	990	24.32%
SBC - PACIFIC BELL - CALIFORNIA US WEST COLORADO	CO	1,200,670 287,026	847,865 170,850	495,334 116,211	41.25%
SBC - SOUTHERN NEW ENGLAND TEL CT	CT	138,769	69,929	67,863	48.90%
BELL ATLANTIC - DELAWARE	DE	43,134	21,883	21,234	49.23%
BELL ATLANTIC - DISTRICT OF COLUMBIA	DC	90,473	30,693	59,797	66.09%
BELLSOUTH - FLORIDA	FL	864,002	613,173	250,957	29.05%
GTE FLORIDA	FL	274,823	169,599	105,175	38.27%
SPRINT FLORIDA	FL	358,790	204,127	154,662	43.11%
ALLTEL - GEORGIA	GA GA	104,710	81,617	20,085	19.18%
BELLSOUTH - GEORGIA GTE HAWAIIAN TELEPHONE	HI	762,629 114,345	572,039 72.112	191,401 42,071	25.10% 36.79%
GTE NW - IDAHO	ID	31,202	10,112	16,228	52.01%
US WEST IDAHO	ID	67,952	43,728	24,156	35.55%
US WEST IDAHO	ID	4,837	2,509	2,329	48.15%
SBC - AMERITECH - ILLINOIS BELL	IL	1,006,769	731,598	272,437	27.06%
GTE NO - CONTEL ILLINOIS	IL	35,744	22,232	13,510	37.80%
GTE NO - ILLINOIS	IL	110,212	71,951	38,249	34.70%
GTE SO - ILLINOIS SBC - AMERITECH - INDIANA BELL	IL.	6,420	4,032	2,387	37.18%
GTE CONTEL SO - INDIANA	IN IN	354,398 1,518	263,394 1,013	85,657 504	24.17% 33.20%
GTE NO - CONTEL INDIANA	IN	43,458	28,294	15,163	34.89%
GTE NO - INDIANA	IN	164,631	105,751	58,871	35.76%
SPRINT UTC OF INDIANA	IN	53,005	37,221	15,784	29.78%
GTE MD - CONTEL - IOWA	IA	12,572	8,076	4,494	35.75%
GTE MD - CONTEL SYSTEMS OF IOWA	IA	13,244	7,189	6,054	45.71%
GTE MD - IOWA	IA	16,301	9,592	6,708	41.15%
U S WEST IOWA	IA	84,926	46,575	38,354	45.16%
SBC - SOUTHWESTERN BELL - KANSAS BELLSOUTH - KENTUCKY	KS KY	125,586	104,066	22,009	17.53% 25.53%
CINCINNATI BELL TELEPHONE CO KENTUCKY	KY	180,200 38,818	134,251 33,424	46,006 5,394	13.90%
GTE SO - CONTEL - KENTUCKY	KY	15,153	7,240	3,851	25.41%
GTE SO - KENTUCKY	KY	92,432	61,982	30,109	32.57%
BELLSOUTH - LOUISIANA	LA	360,706	286,199	74,895	20.76%
BELL ATLANTIC - NEW ENGLAND - ME	ME	99,411	67,009	32,392	32.58%
BELL ATLANTIC - MARYLAND	MD	420,153	297,810	122,228	29.09%
BELL ATLANTIC - NEW ENGLAND - MA	MA	394,074	231,110	162,832	41.32%
SBC - AMERITECH - MICHIGAN BELL GTE CONTEL SO - MICHIGAN	MI MI	951,255 3,507	716,975 1,561	221,395 1,945	23.27% 55.46%
GTE CONTEL SO - MICHIGAN  GTE NO - MICHIGAN	MI	3,507 82,476	53,746	28,351	34.37%
US WEST MINNESOTA	MN	245,535	143,198	102,330	41.68%
BELLSOUTH - MISSISSIPPI	MS	260,422	218,757	41,864	16.08%
GTE MD - CONTEL OF EASTERN MO	MO	780	221	187	23.97%
GTE MD - CONTEL OF SYS MO	MO	7,352	3,270	2,867	39.00%
GTE MD - CONTEL MISSOURI	MO	44,665	28,281	13,760	30.81%
GTE MD - MISSOURI	MO	14,254	8,349	4,840	33.96%
SBC - SOUTHWESTERN BELL - MISSOURI SPRINT UTC OF MISSOURI	MO	270,295	191,324	80,364	29.73% 37.82%
US WEST MONTANA	MO MT	49,791 44,362	30,961 30,023	18,830 14,322	32.28%
ALIANT TELECOMMUNICATIONS CO.	NE	58,504	42,339	16,152	27.61%
		20,007	,000	. 0, . 02	/0
GTE MD - NEBRASKA	NE	9,391	5,296	4,095	43.61%

TABLE 11.5 NET INCOME (\$000) -- 1998

STUDY AREA	State Code	Subject to Separations	Intrastate	Interstate	Percent Interstate
GTE CONTEL NEVADA	NV	5,596	2,294	3,298	58.93%
SBC - NEVADA BELL	NV	5,332	(6,806)	12,327	231.19%
SPRINT CENTEL OF NEVADA	NV	83,690	26,398	57,292	68.46%
BELL ATLANTIC - NEW ENGLAND - NH	NH	94,131	46,993	47,119	50.06%
BELL ATLANTIC - NEW JERSEY	NJ	370,736	118,006	252,701	68.16%
SPRINT UTC OF NEW JERSEY	NJ	48,313	30,467	17,845	36.94%
GTE SW - CONTEL - NEW MEXICO GTE SW - NEW MEXICO	NM NM	9,726 11,016	4,825 6,653	3,426 4,358	35.23% 39.56%
US WEST NEW MEXICO	NM	88,809	56.734	32,024	36.06%
BELL ATLANTIC - NEW YORK	NY	653,670	522,273	130,921	20.03%
CITIZENS TELECOM RED HOOK	NY	6,060	3,305	2,756	45.48%
CITIZENS TELECOM UPSTATE	NY	67,999	41,565	25,554	37.58%
CITIZENS TELECOM W. COUNTIES	NY	6,952	2,992	2,759	39.69%
FRONTIER OF ROCHESTER	NY	108,088	79,816	28,272	26.16%
ALLTEL - CAROLINA	NC	35,508	30,433	5,187	14.61%
BELLSOUTH - NORTH CAROLINA GTE SO - CONTEL - NORTH CAROLINA	NC NC	399,644 17,239	297,440 7,822	102,385 6,885	25.62% 39.94%
GTE SO - CONTEL - NORTH CAROLINA	NC	29,183	12,023	17,155	58.78%
SPRINT CAROLINA TEL & TEL OF NC	NC	150,947	107,545	43,402	28.75%
SPRINT CENTEL OF NORTH CAROLINA	NC	46,801	36,252	10,548	22.54%
U S WEST NORTH DAKOTA	ND	34,824	20,177	14,653	42.08%
SBC - AMERITECH - OHIO BELL	OH	503,336	313,699	173,189	34.41%
CINCINNATI BELL TELEPHONE CO OHIO	OH	204,886	150,299	54,581	26.64%
ALLTEL - WESTERN RESERVE - OHIO	OH	44,671	37,862	6,805	15.23%
GTE - NO - OHIO	OH	110,002	67,034	42,964	39.06%
SPRINT UTC OF OHIO GTE SW - OKLAHOMA	OH	148,985	120,278	28,706	19.27%
SBC - SOUTHWESTERN BELL - OKLAHOMA	OK OK	6,612 122,755	(20) 84,756	6,630 37,973	100.27% 30.93%
GTE NW - OREGON	OR	83,411	42.031	41,373	49.60%
SPRINT UTC OF THE NW - OREGON	OR	17,933	8,022	9,911	55.27%
US WEST OREGON	OR	132,264	72,908	59,353	44.87%
ALLTEL - PENNSYLVANIA	PA	44,934	37,312	7,623	16.96%
BELL ATLANTIC OF PENNSYLVANIA	PA	416,155	197,459	218,603	52.53%
GTE NO - CONTEL - PENNSYLANIA	PA	14,508	9,435	5,072	34.96%
GTE NO - CONTEL - QUAKER STATE	PA	9,887	6,419	3,466	35.06%
GTE NO - PENNSYLVANIA SPRINT UTC OF PENNSYLVANIA	PA PA	79,714	50,857	28,846	36.19%
GTE - PUERTO RICO TEL CO	PR	80,327 13,225	64,540 (5,152)	15,788 18,143	19.65% 137.19%
GTE - PUERTO RICO TEL CO - CENTRAL	PR	24,246	(34,350)	58,568	241.56%
BELL ATLANTIC - NEW ENGLAND - RI	RI	72,175	41,461	30,699	42.53%
BELLSOUTH - SOUTH CAROLINA	SC	255,618	204,757	51,006	19.95%
GTE SO - CONTEL - SOUTH CAROLINA	SC	5,482	2,694	2,786	50.82%
GTE SO - CAROLINA	SC	36,283	22,596	13,684	37.71%
U S WEST SOUTH DAKOTA	SD	41,581	25,219	16,349	39.32%
BELLSOUTH - TENNESSEE	TN	379,668	286,159	93,794	24.70%
SPRINT UTC SE - TENNESSEE  GTE SW - CONTEL - TEXAS	TN TX	39,102 5,229	22,920	16,182 10,340	41.38% 197.74%
GTE SW - CONTEL - TEXAS GTE SW - TEXAS	TX	5,229 217,218	(5,397) 115,944	10,340	46.61%
SBC - SOUTHWESTERN BELL - TEXAS	TX	644,655	626,156	181,741	28.19%
SPRINT CENTEL OF TEXAS	TX	45,526	22,889	22,637	49.72%
SPRINT UTC OF TEXAS	TX	19,406	12,759	6,648	34.26%
U S WEST UTAH	UT	127,949	71,722	56,152	43.89%
BELL ATLANTIC - NEW ENGLAND - VT	VT	45,942	30,025	15,901	34.61%
BELL ATLANTIC - VIRGINIA	VA	508,030	356,263	151,803	29.88%
GTE SO - CONTEL - VIRGINIA	VA	64,878	14,505	50,368	77.63%
GTE SO - VIRGINIA	VA	2,401	700	695	28.95%
SPRINT CENTEL OF VIRGINIA SPRINT UTC SE - VIRGINIA	VA VA	54,024 23,979	43,783 16,486	10,241 7,491	18.96% 31.24%
GTE NW - CONTEL - WASHINGTON	WA	23,979	16,482	8,034	31.24%
GTE NW - WASHINGTON	WA	182,762	108,985	73,719	40.34%
SPRINT UTC OF THE NW - WA	WA	21,492	11,629	9,863	45.89%
U S WEST WASHINGTON	WA	220,075	100,565	120,550	54.78%
BELL ATLANTIC - WEST VIRGINIA	WV	117,341	78,833	38,486	32.80%
SBC - AMERITECH - WISCONSIN BELL	WI	298,609	209,995	83,767	28.05%
GTE NO - WISCONSIN	WI	62,994	38,110	24,878	39.49%
U S WEST WYOMING	WY	33,883	18,367	15,516	45.79%

## TABLE 11.6 AVERAGE NET INVESTMENT (\$000) -- 1999

STUDY AREA	State Code	Subject to Separations	Intrastate	Interstate	Percent Interstate	Rate of Return
ALL REPORTING LOCAL EXCHANGE COS.		\$117,754,216	\$84,564,779	\$33,897,593	28.79%	19.05%
BELL OPERATING COS. OTHER REPORTING LOCAL EXCHANGE COS.		93,230,890 24,523,326	66,129,908	27,040,975	29.00% 27.96%	17.37% 25.70%
OTHER REPORTING LOCAL EXCHANGE COS.		24,523,326	18,434,871	6,856,618	27.90%	25.70
BELLSOUTH - ALABAMA	AL	1,562,939	1,123,370	446,491	28.57%	12.109
GTE CONTEL SO - ALABAMA GTE SO - ALABAMA	AL AL	108,747 134,972	79,317 95,404	30,530 42,586	28.07% 31.55%	12.05° 22.92°
GTE CONTEL - ARIZONA	AZ	8,337	4,936	3,474	41.67%	16.12
U S WEST ARIZONA	AZ	1,936,768	1,422,201	524,753	27.09%	20.76
GTE SW - ARKANSAS	AR	99,732	77,891	23,502	23.57%	17.02
SBC - SOUTHWESTERN BELL - ARKANSAS	AR	805,865	603,886	195,286	24.23%	13.13
GTE CALIFORNIA GTE CONTEL - CALIFORNIA	CA CA	2,811,883 340,475	2,209,824 257,075	772,938 84,244	27.49% 24.74%	22.22° 29.33°
GTE NW - WEST COAST OF CA	CA	16,273	10,891	5,678	34.89%	17.44
SBC - PACIFIC BELL - CALIFORNIA	CA	11,745,610	9,174,325	2,412,790	20.54%	20.53
U S WEST COLORADO	CO	2,809,823	2,049,736	775,401	27.60%	14.99
SBC - SOUTHERN NEW ENGLAND TEL CT	CT	1,872,210	1,363,062	522,533	27.91%	12.99
BELL ATLANTIC - DISTRICT OF COLLIMBIA	DE DC	395,635	270,931 433,899	118,327 282,547	29.91% 38.90%	17.95° 21.16°
BELL ATLANTIC - DISTRICT OF COLUMBIA  BELLSOUTH - FLORIDA	FL	726,404 4,375,311	3,244,540	1,163,993	26.60%	21.16
GTE FLORIDA	FL	1,727,606	1,225,750	562,343	32.55%	18.70
SPRINT FLORIDA	FL	1,547,259	1,194,543	374,777	24.22%	41.27
ALLTEL - GEORGIA	GA	375,401	286,733	89,909	23.95%	22.34
BELLSOUTH - GEORGIA	GA	3,429,288	2,431,022	1,020,712	29.76%	18.75
GTE HAWAIIAN TELEPHONE	HI	757,277	581,228	228,402	30.16%	18.42
GTE NW - IDAHO U S WEST IDAHO	ID ID	161,771 353,670	116,824 237,178	49,024 119,832	30.30% 33.88%	33.10 20.16
U S WEST IDAHO	ID	20,941	14,358	6,869	32.80%	33.91
SBC - AMERITECH - ILLINOIS BELL	IL	2,795,374	1,908,870	959,282	34.32%	28.40
GTE NO - CONTEL ILLINOIS	IL	114,876	87,289	31,920	27.79%	42.32
GTE NO - ILLINOIS	IL	500,936	380,612	163,637	32.67%	23.37
GTE SO - ILLINOIS	IL.	63,303	45,824	10,385	16.41%	22.99
SBC - AMERITECH - INDIANA BELL GTE CONTEL SO - INDIANA	IN IN	788,720 13,310	505,745 9,600	290,535 2,991	36.84% 22.47%	29.48 16.85
GTE NO - CONTEL INDIANA	IN	114,423	82,561	34,853	30.46%	43.51
GTE NO - INDIANA	IN	583,815	434,587	171,817	29.43%	34.26
SPRINT UTC OF INDIANA	IN	113,121	84,945	36,206	32.01%	43.59
GTE MD - CONTEL - IOWA	IA	52,375	35,584	17,235	32.91%	26.07
GTE MD - CONTEL SYSTEMS OF IOWA	IA	60,234	44,382	13,118	21.78%	46.15
GTE MD - IOWA	IA	117,645	90,885	29,440	25.02%	22.79
U S WEST IOWA SBC - SOUTHWESTERN BELL - KANSAS	IA KS	597,814 934,820	418,097 666,408	182,118 255,153	30.46% 27.29%	21.06 8.63
BELLSOUTH - KENTUCKY	KY	905,098	647,582	265,536	29.34%	17.33
CINCINNATI BELL TELEPHONE CO KENTUCKY		339,132	256,162	82,913	24.45%	6.51
GTE SO - CONTEL - KENTUCKY	KY	67,550	53,486	15,963	23.63%	24.12
GTE SO - KENTUCKY	KY	919,985	691,620	243,932	26.51%	12.34
BELLSOUTH - LOUISIANA	LA	4,300,441	3,307,250	1,003,813	23.34%	7.46
BELL ATLANTIC - NEW ENGLAND - ME BELL ATLANTIC - MARYLAND	ME MD	(1,728,093) 5,057,382	(1,354,857) 3,437,523	(370,650) 1,629,984	21.45% 32.23%	-8.74 7.50
BELL ATLANTIC - NEW ENGLAND - MA	MA	5,583,174	3,827,398	1,719,151	30.79%	9.47
SBC - AMERITECH - MICHIGAN BELL	MI	2,833,117	2,673,710	190,033	6.71%	116.50
GTE CONTEL SO - MICHIGAN	MI	(6,610,311)	(5,309,297)	(1,305,698)	19.75%	-0.15
GTE NO - MICHIGAN	MI	1,438,230	1,106,523	375,668	26.12%	7.55
U S WEST MINNESOTA	MN	3,065,229	2,133,848	945,885	30.86%	10.82
BELLSOUTH - MISSISSIPPI	MS	392,090	337,812	54,812	13.98%	76.38
GTE MD - CONTEL OF EASTERN MO GTE MD - CONTEL OF SYS MO	MO MO	(2,024,483) 138,543	(1,508,826) 106,700	(515,629) 32,120	25.47% 23.18%	-0.04 8.93
GTE MD - CONTEL OF STS MO	MO	716,464	549,589	170,908	23.18%	8.05
GTE MD - MISSOURI	MO	(168,902)	(140,182)	(26,253)	15.54%	-18.44
SBC - SOUTHWESTERN BELL - MISSOURI	MO	5,278,889	3,720,689	1,546,726	29.30%	5.20
SPRINT UTC OF MISSOURI	MO	(2,730,293)	(1,919,259)	(801,056)	29.34%	-2.35
U S WEST MONTANA	MT	518,339	338,747	180,016	34.73%	7.96
ALIANT TELECOMMUNICATIONS CO.	NE	51,004	69,714	(17,674)	-34.65%	-91.39
GTE MD - NEBRASKA	NE	(220,656)	(161,544)	(58,157) 448,125	26.36% 34.38%	-7.04

#### TABLE 11.6 AVERAGE NET INVESTMENT (\$000) -- 1998

STUDY AREA	State Code	Subject to Separations	Intrastate	Interstate	Percent Interstate	Rate of Return
GTE CONTEL NEVADA	NV	(854,670)	(573,574)	(280,876)	32.86%	-1.17%
SBC - NEVADA BELL	NV	603,044	455,782	148,157	24.57%	8.32%
SPRINT CENTEL OF NEVADA	NV	861,649	662,797	204,440	23.73%	28.02%
BELL ATLANTIC - NEW ENGLAND - NH	NH	1,159,227	735,873	424,251	36.60%	11.11%
BELL ATLANTIC - NEW JERSEY SPRINT UTC OF NEW JERSEY	NJ NJ	8,476,561 (5,565,880)	5,574,759 (3,812,919)	2,940,552 (1,839,794)	34.69% 33.05%	8.59% -0.97%
GTE SW - CONTEL - NEW MEXICO	NM	(89,903)	(3,812,919)	(16,349)	18.19%	-20.96%
GTE SW - NEW MEXICO	NM	23,900	12,262	12,483	52.23%	34.91%
U S WEST NEW MEXICO	NM	1,755,001	1,253,319	506,915	28.88%	6.32%
BELL ATLANTIC - NEW YORK	NY	21,576,813	14,857,046	6,752,832	31.30%	1.94%
CITIZENS TELECOM RED HOOK	NY	(14,392,734)	(9,887,902)	(4,504,835)	31.30%	-0.06%
CITIZENS TELECOM UPSTATE	NY	575,530	435,632	139,896	24.31%	18.27%
CITIZENS TELECOM W. COUNTIES	NY	(258,216)	(197,588)	(60,630)	23.48%	-4.55%
FRONTIER OF ROCHESTER	NY	978,247	758,121	222,654	22.76%	12.70%
ALLTEL - CAROLINA	NC	(199,165)	(158,351)	(40,092)	20.13%	-12.94%
BELLSOUTH - NORTH CAROLINA GTE SO - CONTEL - NORTH CAROLINA	NC NC	5,076,259 (2,865,690)	3,773,807 (2,115,600)	1,318,197 (748,395)	25.97% 26.12%	7.77% -0.92%
GTE SO - NORTH CAROLINA	NC	432,254	327,546	111,213	25.73%	15.43%
SPRINT CAROLINA TEL & TEL OF NC	NC	1,742,213	1,274,147	497,567	28.56%	8.72%
SPRINT CENTEL OF NORTH CAROLINA	NC	(1,033,757)	(743,622)	(290,075)	28.06%	-3.64%
U S WEST NORTH DAKOTA	ND	236,394	125,528	113,700	48.10%	12.89%
SBC - AMERITECH - OHIO BELL	OH	6,099,362	4,561,734	1,559,690	25.57%	11.10%
CINCINNATI BELL TELEPHONE CO OHIO	OH	(3,407,666)	(2,649,813)	(758,043)	22.25%	-7.20%
ALLTEL - WESTERN RESERVE - OHIO	OH	(415,327)	(333,520)	(81,099)	19.53%	-8.39%
GTE - NO - OHIO	OH	1,577,313	1,224,985	396,318	25.13%	10.84%
SPRINT UTC OF OHIO	OH	118,970	51,316	90,359	75.95%	31.77%
GTE SW - OKLAHOMA	OK	(659,177)	(485,674)	(171,576)	26.03%	-3.86%
SBC - SOUTHWESTERN BELL - OKLAHOMA GTE NW - OREGON	OK OR	2,921,024	2,113,931	792,837	27.14%	4.79% -13.40%
SPRINT UTC OF THE NW - OREGON	OR	(1,105,608) (370,214)	(787,473) (280,621)	(308,857) (87,488)	23.63%	-13.40%
US WEST OREGON	OR	2,517,251	1,784,220	747,870	29.71%	7.94%
ALLTEL - PENNSYLVANIA	PA	(1,112,544)	(761,836)	(349,292)	31.40%	-2.18%
BELL ATLANTIC OF PENNSYLVANIA	PA	9,759,246	6,760,116	3,003,722	30.78%	7.28%
GTE NO - CONTEL - PENNSYLANIA	PA	(5,975,977)	(4,237,087)	(1,824,510)	30.53%	-0.28%
GTE NO - CONTEL - QUAKER STATE	PA	11,610	744	11,358	97.83%	30.52%
GTE NO - PENNSYLVANIA	PA	1,009,100	779,187	262,337	26.00%	11.00%
SPRINT UTC OF PENNSYLVANIA	PA	(38,570)	(55,067)	25,592	-66.35%	61.69%
GTE - PUERTO RICO TEL CO	PR	(160,217)	(122,619)	(36,074)	22.52%	-50.29%
GTE - PUERTO RICO TEL CO - CENTRAL  BELL ATLANTIC - NEW ENGLAND - RI	PR RI	2,763,311	2,070,929	703,386	25.45% 18.06%	-32.86%
BELLSOUTH - SOUTH CAROLINA	SC	(517,349) 2,378,064	(421,409) 1,759,534	(93,411) 625,116	26.29%	8.16%
GTE SO - CONTEL - SOUTH CAROLINA	SC	(1,937,773)	(1,441,834)	(495,355)	25.56%	-0.56%
GTE SO - CAROLINA	SC	388,533	293,517	97,887	25.19%	13.98%
U S WEST SOUTH DAKOTA	SD	358,834	214,124	146,095	40.71%	11.19%
BELLSOUTH - TENNESSEE	TN	4,526,028	3,308,404	1,225,279	27.07%	7.65%
SPRINT UTC SE - TENNESSEE	TN	(2,639,562)	(1,934,464)	(700,315)	26.53%	-2.31%
GTE SW - CONTEL - TEXAS	TX	411,469	326,965	84,871	20.63%	12.18%
GTE SW - TEXAS	TX	3,791,849	2,850,330	980,799	25.87%	10.32%
SBC - SOUTHWESTERN BELL - TEXAS	TX	16,863,476	11,831,965	4,964,091	29.44%	3.66%
SPRINT CENTEL OF TEXAS	TX	(11,729,402)	(8,393,031)	(3,335,473)	28.44%	-0.68% 16.09%
SPRINT UTC OF TEXAS US WEST UTAH	TX UT	151,575 2,109,650	116,363 1,477,363	41,313 639,991	27.26% 30.34%	16.09% 8.77%
BELL ATLANTIC - NEW ENGLAND - VT	VT	(469,568)	(336,402)	(132,528)	28.22%	-12.00%
BELL ATLANTIC - VIRGINIA	VA	5,347,284	3,598,270	1,760,691	32.93%	8.62%
GTE SO - CONTEL - VIRGINIA	VA	(2,441,320)	(1,654,327)	(820,201)	33.60%	-6.14%
GTE SO - VIRGINIA	VA	(540,867)	(406,813)	(132,315)	24.46%	-0.53%
SPRINT CENTEL OF VIRGINIA	VA	583,887	446,494	134,174	22.98%	7.63%
SPRINT UTC SE - VIRGINIA	VA	(140,342)	(112,919)	(25,019)	17.83%	-29.94%
GTE NW - CONTEL - WASHINGTON	WA	70,625	59,697	11,823	16.74%	67.95%
GTE NW - WASHINGTON	WA	1,833,948	1,430,328	424,110	23.13%	17.38%
SPRINT UTC OF THE NW - WA	WA	(793,000)	(605,948)	(184,932)	23.32%	-5.33%
U.S. WEST WASHINGTON	WA WV	4,916,907	3,599,926	1,339,884	27.25%	9.00%
BELL ATLANTIC - WEST VIRGINIA	WI	(1,238,613) 1,810,377	(925,723) 1,330,280	(311,411) 491,610	25.14% 27.16%	-12.36% 17.04%
	4 4 1	1,010,011	1,000,200	+31,010	4/.1U/0	17.0470
SBC - AMERITECH - WISCONSIN BELL GTE NO - WISCONSIN	WI	(960,823)	(733,151)	(205,460)	21.38%	-12.11%

## TABLE 11.7 TOTAL OPERATING REVENUES (\$000) -- 1999

STUDY AREA	State Code	Subject to Separations	Intrastate	Interstate	Percent Interstate
ALL REPORTING LOCAL EXCHANGE COS.		\$105,225,986	\$76,950,631	\$28,275,348	26.87%
BELL OPERATING COS.		\$85,038,989	\$62,307,338	\$22,731,644	26.73%
OTHER REPORTING LOCAL EXCHANGE COS.		\$20,186,997	\$14,643,293	\$5,543,704	27.46%
BELLSOUTH - ALABAMA	AL	1,304,297	1,001,245	303,052	23.23%
GTE CONTEL SO - ALABAMA	AL	86,599	64,608	21,991	25.39%
GTE SO - ALABAMA	AL	126,900	86,515	40,385	31.82%
GTE CONTEL - ARIZONA U S WEST ARIZONA	AZ AZ	8,251 1,625,172	5,288 1,142,559	2,962 482,614	35.90% 29.70%
GTE SW - ARKANSAS	AR	72,509	46,629	25,880	35.69%
SBC - SOUTHWESTERN BELL - ARKANSAS	AR	700,372	533,171	167,201	23.87%
GTE CALIFORNIA	CA	2,776,323	2,154,436	621,887	22.40%
GTE CONTEL - CALIFORNIA	CA	263,400	190,933	72,467	27.51%
GTE NW - WEST COAST OF CA	CA	13,064	8,050	5,014	38.38%
SBC - PACIFIC BELL - CALIFORNIA	CA	8,981,075	6,756,623	2,224,451	24.77%
U S WEST COLORADO	CO	1,933,746	1,370,780	562,966	29.11%
SBC - SOUTHERN NEW ENGLAND TEL CT	CT	1,386,040	968,430	417,610	30.13%
BELL ATLANTIC - DELAWARE	DE	280,143	187,909	92,234	32.92%
BELL ATLANTIC - DISTRICT OF COLUMBIA BELLSOUTH - FLORIDA	DC FL	603,971 3,950,844	2,876,616	229,058 1,074,227	37.93% 27.19%
GTE FLORIDA	FL	1,470,942	1,068,057	402,885	27.19%
SPRINT FLORIDA	FL	1,212,671	854,492	358,179	29.54%
ALLTEL - GEORGIA	GA	238,570	182,499	56,071	23.50%
BELLSOUTH - GEORGIA	GA	3,060,076	2,263,122	796,954	26.04%
GTE HAWAIIAN TELEPHONE	Н	501,112	362,433	138,679	27.67%
GTE NW - IDAHO	ID	112,355	58,551	53,805	47.89%
US WEST IDAHO	ID	302,629	207,959	94,670	31.28%
US WEST IDAHO	ID	20,128	12,816	7,310	36.32%
SBC - AMERITECH - ILLINOIS BELL	IL 	4,034,362	3,071,054	963,308	23.88%
GTE NO - CONTEL ILLINOIS	IL 	119,104	82,852	36,252	30.44%
GTE NO - ILLINOIS GTE SO - ILLINOIS	IL IL	422,087 24,390	304,653	117,435	27.82% 30.93%
SBC - AMERITECH - INDIANA BELL	IN	1,305,126	16,845 988,167	7,544 316,960	24.29%
GTE CONTEL SO - INDIANA	IN	6,024	4,235	1,789	29.70%
GTE NO - CONTEL INDIANA	IN	127,925	89,177	38,749	30.29%
GTE NO - INDIANA	IN	560,451	399,022	161,429	28.80%
SPRINT UTC OF INDIANA	IN	161,219	117,596	43,623	27.06%
GTE MD - CONTEL - IOWA	IA	56,787	39,306	17,480	30.78%
GTE MD - CONTEL SYSTEMS OF IOWA	IA	44,292	29,153	15,139	34.18%
GTE MD - IOWA	IA	82,215	58,125	24,090	29.30%
U S WEST IOWA	IA	581,687	397,079	184,610	31.74%
SBC - SOUTHWESTERN BELL - KANSAS BELLSOUTH - KENTUCKY	KS KY	912,889	685,777	227,112	24.88%
CINCINNATI BELL TELEPHONE CO KENTUCKY	KY	801,644 115,793	599,381 92,178	202,264 23,615	25.23% 20.39%
GTE SO - CONTEL - KENTUCKY	KY	72,165	49,489	22,675	31.42%
GTE SO - KENTUCKY	KY	367,701	269,681	98,019	26.66%
BELLSOUTH - LOUISIANA	LA	1,561,313	1,210,332	350,980	22.48%
BELL ATLANTIC - NEW ENGLAND - ME	ME	514,848	380,031	134,817	26.19%
BELL ATLANTIC - MARYLAND	MD	2,122,741	1,534,709	588,032	27.70%
BELL ATLANTIC - NEW ENGLAND - MA	MA	2,738,449	1,892,699	845,750	30.88%
SBC - AMERITECH - MICHIGAN BELL	MI	3,392,190	2,652,976	739,214	21.79%
GTE CONTEL SO - MICHIGAN	MI	27,785	20,733	7,052	25.38%
GTE NO - MICHIGAN	MI	437,171	334,755	102,416	23.43%
U.S. WEST MINNESOTA	MN	1,333,688	938,986	394,705	29.60%
BELLSOUTH - MISSISSIPPI GTE MD - CONTEL OF EASTERN MO	MS MO	987,283 3,359	769,263	218,019 1,342	22.08% 39.95%
GTE MD - CONTEL OF EASTERN MO	MO	3,359 37,101	2,017 25,444	1,342	39.95% 31.42%
GTE MD - CONTEL MISSOURI	MO	214,102	161,263	52,839	24.68%
GTE MD - MISSOURI	MO	93,398	69,531	23,867	25.55%
SBC - SOUTHWESTERN BELL - MISSOURI	МО	1,693,968	1,246,020	447,948	26.44%
SPRINT UTC OF MISSOURI	МО	194,710	139,957	54,754	28.12%
US WEST MONTANA	MT	252,471	180,337	72,133	28.57%
ALIANT TELECOMMUNICATIONS CO.	NE	181,629	134,377	47,252	26.02%
	NIE.	36,215	24,966	11,249	31.06%
GTE MD - NEBRASKA U S WEST NEBRASKA	NE NE	443,147	314,476	128,668	29.04%

## TABLE 11.7 TOTAL OPERATING REVENUES (\$000) -- 1998

STUDY AREA	State Code	Subject to Separations	Intrastate	Interstate	Percent Interstate
GTE CONTEL NEVADA	NV	22,545	11,741	10,804	47.929
SBC - NEVADA BELL	NV	176,605	113,100	63,505	35.96%
SPRINT CENTEL OF NEVADA	NV	393,657	275,060	118,598	30.13%
BELL ATLANTIC - NEW ENGLAND - NH	NH	502,737	328,046	174,691	34.75%
BELL ATLANTIC - NEW JERSEY	NJ	3,548,021	2,439,265	1,108,756	31.25%
SPRINT UTC OF NEW JERSEY GTE SW - CONTEL - NEW MEXICO	NJ NM	133,229 36,424	97,140 22,835	36,089 13,589	27.09% 37.31%
GTE SW - NEW MEXICO	NM	33,026	21,177	11,849	35.88%
U S WEST NEW MEXICO	NM	517.668	368,302	149,365	28.85%
BELL ATLANTIC - NEW YORK	NY	7,945,887	5,810,443	2,135,444	26.87
CITIZENS TELECOM RED HOOK	NY	13,000	7,754	5,246	40.35
CITIZENS TELECOM UPSTATE	NY	193,713	131,866	61,846	31.939
CITIZENS TELECOM W. COUNTIES	NY	21,019	12,649	8,370	39.829
FRONTIER OF ROCHESTER	NY	321,031	252,540	68,491	21.33
ALLTEL - CAROLINA	NC	116,717	93,069	23,648	20.269
BELLSOUTH - NORTH CAROLINA	NC	1,688,631	1,264,894	423,736	25.099
GTE SO - CONTEL - NORTH CAROLINA GTE SO - NORTH CAROLINA	NC NC	89,096	60,277	28,820	32.359
SPRINT CAROLINA TEL & TEL OF NC	NC NC	200,097 704,689	141,046 520,269	59,051 184,420	29.51° 26.17°
SPRINT CENTEL OF NORTH CAROLINA	NC	173,389	135,800	37,589	21.68
U S WEST NORTH DAKOTA	ND	165,469	111,737	53,731	32.47
SBC - AMERITECH - OHIO BELL	OH	2,255,077	1,647,626	607,451	26.94
CINCINNATI BELL TELEPHONE CO OHIO	ОН	530,200	405,115	125,085	23.59
ALLTEL - WESTERN RESERVE - OHIO	ОН	120,804	95,028	25,776	21.34
GTE - NO - OHIO	ОН	520,452	377,138	143,314	27.54
SPRINT UTC OF OHIO	OH	443,499	335,265	108,234	24.40
GTE SW - OKLAHOMA	OK	69,293	46,992	22,301	32.18
SBC - SOUTHWESTERN BELL - OKLAHOMA	OK	986,417	731,341	255,075	25.86
GTE NW - OREGON	OR	319,122	206,070	113,052	35.43
SPRINT UTC OF THE NW - OREGON	OR	54,976	35,610	19,366	35.23
U.S. WEST OREGON	OR	852,290	595,743	256,546	30.10
ALLTEL - PENNSYLVANIA BELL ATLANTIC OF PENNSYLVANIA	PA PA	141,613	112,966	28,646	20.23 28.89
GTE NO - CONTEL - PENNSYLANIA	PA	3,391,164 42,070	2,411,317 29,835	979,847 12,235	28.89
GTE NO - CONTEL - PLINISTEANIA  GTE NO - CONTEL - QUAKER STATE	PA	30,203	29,853	9,445	31.27
GTE NO - PENNSYLVANIA	PA	331,242	244,413	86,829	26.21
SPRINT UTC OF PENNSYLVANIA	PA	254,239	200,297	53,942	21.22
GTE - PUERTO RICO TEL CO	PR	135,327	80,759	54,568	40.32
GTE - PUERTO RICO TEL CO - CENTRAL	PR	885,229	594,833	290,396	32.80
BELL ATLANTIC - NEW ENGLAND - RI	RI	374,479	258,344	116,134	31.01
BELLSOUTH - SOUTH CAROLINA	SC	1,044,042	806,045	237,997	22.80
GTE SO - CONTEL - SOUTH CAROLINA	SC	18,414	11,231	7,182	39.00
GTE SO - CAROLINA	SC	146,226	103,471	42,756	29.24
U.S. WEST SOUTH DAKOTA	SD	188,001	127,924	60,077	31.96
BELLSOUTH - TENNESSEE	TN TN	1,729,561	1,291,024	438,538	25.36
SPRINT UTC SE - TENNESSEE  GTE SW - CONTEL - TEXAS	TX	144,273	103,184	41,089	28.48
GTE SW - CONTEL - TEXAS GTE SW - TEXAS	TX	134,965 1,234,457	94,068 890,573	40,897 343,884	30.30 27.86
SBC - SOUTHWESTERN BELL - TEXAS	TX	6,302,882	4,789,544	1,513,337	24.01
SPRINT CENTEL OF TEXAS	TX	140,659	94,930	45,729	32.51
SPRINT UTC OF TEXAS	TX	105,242	78,275	26,967	25.62
US WEST UTAH	UT	677,501	459,243	218,259	32.22
BELL ATLANTIC - NEW ENGLAND - VT	VT	249,182	177,794	71,388	28.65
BELL ATLANTIC - VIRGINIA	VA	2,147,035	1,525,952	621,082	28.93
GTE SO - CONTEL - VIRGINIA	VA	345,789	209,658	136,131	39.37
GTE SO - VIRGINIA	VA	23,803	16,319	7,484	31.44
SPRINT CENTEL OF VIRGINIA	VA	191,464	148,127	43,338	22.64
SPRINT UTC SE - VIRGINIA	VA	70,342	51,191	19,150	27.22
GTE NW - CONTEL - WASHINGTON	WA	66,974	47,245	19,730	29.46
GTE NW - WASHINGTON	WA	594,428	410,419	184,009	30.96
SPRINT UTC OF THE NW - WA	WA	57,559	39,138	18,421	32.00
U S WEST WASHINGTON BELL ATLANTIC - WEST VIRGINIA	WA WV	1,462,726 604,805	1,020,682 438,526	442,045 166,280	30.22 27.49
SBC - AMERITECH - WISCONSIN BELL	WI	1,223,993	912,670	311,323	25.44
GTE NO - WISCONSIN	WI	314,182	229,316	84,866	27.01
3.E 110 111000110111	**1	J17,10Z	220,010	07,000	47.01

# TABLE 11.8 OTHER OPERATING INCOME OR LOSS (\$000) -- 1999

STUDY AREA	State Code	Subject to Separations	Intrastate	Interstate	Percent Interstat
ALL REPORTING LOCAL EXCHANGE COS.		\$54,897	\$39,490	\$15,399	28.05
BELL OPERATING COS.		51,867	37,168	14,696	28.33
OTHER REPORTING LOCAL EXCHANGE COS.		3,030	2,322	703	23.20
BELLSOUTH - ALABAMA	AL	38	29	10	26.32
GTE CONTEL SO - ALABAMA	AL	47	36	11	23.40
GTE SO - ALABAMA	AL	0	0	0	0.00
GTE CONTEL - ARIZONA U S WEST ARIZONA	AZ AZ	0	0	0	0.00
GTE SW - ARKANSAS	AR	0	0	0	0.0
SBC - SOUTHWESTERN BELL - ARKANSAS	AR	366	265	101	27.6
GTE CALIFORNIA	CA	380	297	82	21.5
GTE CONTEL - CALIFORNIA	CA	(7)	(6)	(2)	28.5
GTE NW - WEST COAST OF CA	CA	2	1	1	50.0
SBC - PACIFIC BELL - CALIFORNIA	CA	9,120	7,129	1,990	21.8
U S WEST COLORADO	CO	0	0 (5.470)	0 (4.00.4)	0.0
SBC - SOUTHERN NEW ENGLAND TEL CT	CT	(7,154)	(5,170)	(1,984)	27.7
BELL ATLANTIC - DELAWARE	DE	19	13 44	5	26.3
BELL ATLANTIC - DISTRICT OF COLUMBIA BELLSOUTH - FLORIDA	DC FL	(2,053)	(1,534)	25 (520)	36.2 25.3
GTE FLORIDA	FL	(2,053)	(1,534)	(520)	25.4
SPRINT FLORIDA	FL	(315)	(240)	(76)	24.1
ALLTEL - GEORGIA	GA	0	0	0	0.0
BELLSOUTH - GEORGIA	GA	279	206	72	25.8
GTE HAWAIIAN TELEPHONE	HI	332	255	77	23.1
GTE NW - IDAHO	ID	0	0	0	0.0
US WEST IDAHO	ID	0	0	0	0.0
US WEST IDAHO	ID	0	0	0	0.0
SBC - AMERITECH - ILLINOIS BELL	IL 	(1,412)	(1,074)	(339)	24.0
GTE NO - CONTEL ILLINOIS	IL 	0	0	0	0.0
GTE NO - ILLINOIS GTE SO - ILLINOIS	IL IL	(59)	(45)	(14)	23.7
SBC - AMERITECH - INDIANA BELL	IN	(340)	(254)	(86)	25.2
GTE CONTEL SO - INDIANA	IN	0	0	0	0.0
GTE NO - CONTEL INDIANA	IN	1	0	0	0.0
GTE NO - INDIANA	IN	17	13	4	23.5
SPRINT UTC OF INDIANA	IN	4	3	1	25.0
GTE MD - CONTEL - IOWA	IA	0	0	0	0.0
GTE MD - CONTEL SYSTEMS OF IOWA	IA	(1)	(1)	0	0.0
GTE MD - IOWA	IA	(11)	(8)	(3)	27.2
U S WEST IOWA	IA	0	0	0	0.0
SBC - SOUTHWESTERN BELL - KANSAS	KS	(582)	(408)	(174)	29.9
BELLSOUTH - KENTUCKY CINCINNATI BELL TELEPHONE CO KENTUCKY	KY KY	25 0	19 0	6	24.0
GTE SO - CONTEL - KENTUCKY	KY	1	1	0	0.0 0.0
GTE SO - CONTEE - KENTOCKT	KY	16	12	4	25.0
BELLSOUTH - LOUISIANA	LA	(258)	(193)	(64)	24.8
BELL ATLANTIC - NEW ENGLAND - ME	ME	249	189	60	24.1
BELL ATLANTIC - MARYLAND	MD	(252)	(187)	(65)	25.7
BELL ATLANTIC - NEW ENGLAND - MA	MA	3,116	2,313	803	25.7
SBC - AMERITECH - MICHIGAN BELL	MI	(625)	(478)	(148)	23.6
GTE CONTEL SO - MICHIGAN	MI	9	7	2	22.2
GTE NO - MICHIGAN	MI	59	46	14	23.7
U S WEST MINNESOTA	MN	0	0 (4.47)	0	0.0
BELLSOUTH - MISSISSIPPI	MS	(194)	(147)	(47)	24.2
GTE MD - CONTEL OF EASTERN MO	MO	0	0	0	0.0
GTE MD - CONTEL OF SYS MO GTE MD - CONTEL MISSOURI	MO MO	0	0	0	0.0 0.0
GTE MD - CONTEL MISSOURI GTE MD - MISSOURI	MO	0	0	0	0.0
SBC - SOUTHWESTERN BELL - MISSOURI	MO	1,816	1,317	500	27.5
SPRINT UTC OF MISSOURI	MO	1,616	1,317	0	0.0
U S WEST MONTANA	MT	0	0	0	0.0
ALIANT TELECOMMUNICATIONS CO.	NE	0	0	0	0.0
GTE MD - NEBRASKA	NE	1	0	0	0.0
U S WEST NEBRASKA	NE	0	0	0	0.0

# TABLE 11.8 OTHER OPERATING INCOME OR LOSS (\$000) -- 1998

STUDY AREA	State Code	Subject to Separations	Intrastate	Interstate	Percent Interstate
GTE CONTEL NEVADA	NV	0	0	0	0.00%
SBC - NEVADA BELL	NV	18	13	5	27.78%
SPRINT CENTEL OF NEVADA	NV	(1)	(1)	0	0.00%
BELL ATLANTIC - NEW ENGLAND - NH	NH	288	262	26	9.03%
BELL ATLANTIC - NEW JERSEY	NJ	43	31	12	27.91%
SPRINT UTC OF NEW JERSEY  GTE SW - CONTEL - NEW MEXICO	NJ	2	0	0	0.00%
GTE SW - CONTEL - NEW MEXICO	NM NM	0 (41)	(28)	(14)	0.00% 34.15%
US WEST NEW MEXICO	NM	0	0	0	0.00%
BELL ATLANTIC - NEW YORK	NY	47,793	33,636	14,157	29.62%
CITIZENS TELECOM RED HOOK	NY	0	0	0	0.00%
CITIZENS TELECOM UPSTATE	NY	1,688	1,276	414	24.53%
CITIZENS TELECOM W. COUNTIES	NY	0	0	0	0.00%
FRONTIER OF ROCHESTER	NY	0	0	0	0.00%
ALLTEL - CAROLINA	NC	0	0	0	0.00%
BELLSOUTH - NORTH CAROLINA	NC	(65)	(46)	(19)	29.23%
GTE SO - CONTEL - NORTH CAROLINA GTE SO - NORTH CAROLINA	NC NC	(1) 157	(1) 120	0 37	0.00% 23.57%
SPRINT CAROLINA TEL & TEL OF NC	NC NC	(12)	(9)	(3)	25.00%
SPRINT CAROLINA TEL® TEL OF NO SPRINT CENTEL OF NORTH CAROLINA	NC	(12)	(1)	0	0.00%
US WEST NORTH DAKOTA	ND	0	0	0	0.00%
SBC - AMERITECH - OHIO BELL	ОН	(283)	(211)	(72)	25.44%
CINCINNATI BELL TELEPHONE CO OHIO	ОН	0	0	0	0.00%
ALLTEL - WESTERN RESERVE - OHIO	ОН	0	0	0	0.00%
GTE - NO - OHIO	OH	(5)	(4)	(1)	20.00%
SPRINT UTC OF OHIO	OH	(100)	(75)	(25)	25.00%
GTE SW - OKLAHOMA	OK	0	0	0	0.00%
SBC - SOUTHWESTERN BELL - OKLAHOMA	OK	214	156	58	27.10%
GTE NW - OREGON	OR	162	121	42	25.93%
SPRINT UTC OF THE NW - OREGON US WEST OREGON	OR OR	0	0	0	0.00% 0.00%
ALLTEL - PENNSYLVANIA	PA	0	0	0	0.00%
BELL ATLANTIC OF PENNSYLVANIA	PA	423	311	111	26.24%
GTE NO - CONTEL - PENNSYLANIA	PA	26	20	6	23.08%
GTE NO - CONTEL - QUAKER STATE	PA	0	0	0	0.00%
GTE NO - PENNSYLVANIA	PA	3	2	1	33.33%
SPRINT UTC OF PENNSYLVANIA	PA	12	9	3	25.00%
GTE - PUERTO RICO TEL CO	PR	0	0	0	0.00%
GTE - PUERTO RICO TEL CO - CENTRAL	PR	0	0	0	0.00%
BELL ATLANTIC - NEW ENGLAND - RI	RI	466	389	77	16.52%
BELLSOUTH - SOUTH CAROLINA GTE SO - CONTEL - SOUTH CAROLINA	SC SC	8	6 0	2	25.00% 0.00%
GTE SO - CAROLINA	SC	(6)	(4)	(1)	16.67%
U.S. WEST SOUTH DAKOTA	SD	0	0	0	0.00%
BELLSOUTH - TENNESSEE	TN	37	28	10	27.03%
SPRINT UTC SE - TENNESSEE	TN	0	0	0	0.00%
GTE SW - CONTEL - TEXAS	TX	(3)	(2)	(1)	33.33%
GTE SW - TEXAS	TX	(417)	(315)	(102)	24.46%
SBC - SOUTHWESTERN BELL - TEXAS	TX	426	306	120	28.17%
SPRINT CENTEL OF TEXAS	TX	0	0	0	0.00%
SPRINT UTC OF TEXAS	TX	1	1	0	0.00%
U.S. WEST UTAH	UT VT	0 194	0	43	0.00%
BELL ATLANTIC - NEW ENGLAND - VT BELL ATLANTIC - VIRGINIA	VA	194	151 16	6	22.16% 27.27%
GTE SO - CONTEL - VIRGINIA	VA	(24)	(18)	(6)	25.00%
GTE SO - VIRGINIA	VA	4	3	1	25.00%
SPRINT CENTEL OF VIRGINIA	VA	2	1	0	0.00%
SPRINT UTC SE - VIRGINIA	VA	2	1	0	0.00%
GTE NW - CONTEL - WASHINGTON	WA	0	0	0	0.00%
GTE NW - WASHINGTON	WA	942	733	210	22.29%
SPRINT UTC OF THE NW - WA	WA	0	0	0	0.00%
U S WEST WASHINGTON	WA	0	0	0	0.00%
BELL ATLANTIC - WEST VIRGINIA	WV	1	1 10	0	0.00%
SBC - AMERITECH - WISCONSIN BELL	WI	55 (15)	40	15	27.27%
GTE NO - WISCONSIN US WEST WYOMING	WY	(15)	(12) 0	(4)	26.67% 0.00%
CO WEOT WICHMING	44.1	l	U	U	0.0076

## TABLE 11.9 TOTAL OPERATING EXPENSES (\$000) -- 1999

STUDY AREA	State Code	Subject to Separations	Intrastate	Interstate	Percent Interstate
ALL REPORTING LOCAL EXCHANGE COS.		\$70,087,587	\$52,195,944	\$17,958,064	25.62
BELL OPERATING COS.		57,106,945	42,219,046	14,886,547	26.07
OTHER REPORTING LOCAL EXCHANGE COS.		12,980,642	9,976,898	3,071,517	23.66
BELLSOUTH - ALABAMA	AL	802,812	586,252	215,769	26.88
GTE CONTEL SO - ALABAMA	AL	54,318	42,254	16,210	29.84
GTE SO - ALABAMA GTE CONTEL - ARIZONA	AL AZ	74,456 4,900	56,441 3,054	24,819 1,933	33.33 39.45
US WEST ARIZONA	AZ	1,155,015	863,867	291,201	25.21
GTE SW - ARKANSAS	AR	49,326	39,541	18,970	38.46
SBC - SOUTHWESTERN BELL - ARKANSAS	AR	487,491	359,935	127,577	26.17
GTE CALIFORNIA	CA	1,654,035	1,321,384	338,376	20.46
GTE CONTEL - CALIFORNIA	CA	150,631	119,209	32,143	21.34
GTE NW - WEST COAST OF CA	CA	5,952	4,020	3,262	54.81
SBC - PACIFIC BELL - CALIFORNIA	CA	6,409,246	4,982,570	1,426,693	22.26
U S WEST COLORADO	CO	1,453,867	1,080,163 844,314	373,580 309,804	25.70 26.84
SBC - SOUTHERN NEW ENGLAND TEL CT BELL ATLANTIC - DELAWARE	DE	1,154,118 193,559	136,693	56,881	29.39
BELL ATLANTIC - DISTRICT OF COLUMBIA	DC	370,293	245,950	124,328	33.58
BELLSOUTH - FLORIDA	FL	2,436,090	1,785,836	649,943	26.68
GTE FLORIDA	FL	913,942	684,570	229,446	25.11
SPRINT FLORIDA	FL	855,318	651,469	203,849	23.8
ALLTEL - GEORGIA	GA	134,536	101,398	36,146	26.8
BELLSOUTH - GEORGIA	GA	1,800,555	1,308,136	491,081	27.2
GTE HAWAIIAN TELEPHONE	HI	318,195	245,539	72,906	22.9
GTE NW - IDAHO	ID	58,481	39,669	26,943	46.0
U S WEST IDAHO	ID	188,032	130,815	57,306	30.4
U S WEST IDAHO	ID "	11,730	8,198	3,529	30.09
SBC - AMERITECH - ILLINOIS BELL GTE NO - CONTEL ILLINOIS	IL IL	2,303,007 60,747	1,783,582	520,233	22.59 24.60
GTE NO - ILLINOIS	IL	236,665	45,790 180,053	14,961 56,630	23.9
GTE SO - ILLINOIS	IL	12,693	9,137	3,556	28.0
SBC - AMERITECH - INDIANA BELL	IN	696,996	526,014	171,184	24.50
GTE CONTEL SO - INDIANA	IN	3,338	2,383	955	28.6
GTE NO - CONTEL INDIANA	IN	54,635	40,333	14,303	26.1
GTE NO - INDIANA	IN	277,486	211,697	65,803	23.7
SPRINT UTC OF INDIANA	IN	108,163	80,300	27,863	25.70
GTE MD - CONTEL - IOWA	IA	33,498	24,548	8,952	26.7
GTE MD - CONTEL SYSTEMS OF IOWA	IA	22,779	17,179	5,601	24.5
GTE MD - IOWA U S WEST IOWA	IA IA	54,075	41,968	12,108	22.39 27.99
SBC - SOUTHWESTERN BELL - KANSAS	KS	415,135 676,894	299,162 491,282	115,954 185,624	27.4
BELLSOUTH - KENTUCKY	KY	486,577	360,322	126,153	25.9
CINCINNATI BELL TELEPHONE CO KENTUCKY	KY	77,133	58,873	18,260	23.6
GTE SO - CONTEL - KENTUCKY	KY	41,393	31,802	16,400	39.6
GTE SO - KENTUCKY	KY	198,634	151,215	47,987	24.1
BELLSOUTH - LOUISIANA	LA	909,758	686,282	222,923	24.5
BELL ATLANTIC - NEW ENGLAND - ME	ME	333,148	255,146	78,007	23.4
BELL ATLANTIC - MARYLAND	MD	1,309,033	932,430	376,718	28.7
BELL ATLANTIC - NEW ENGLAND - MA	MA	2,050,409	1,473,064	577,445	28.1
SBC - AMERITECH - MICHIGAN BELL	MI	1,834,941	1,457,770	377,860	20.5
GTE CONTEL SO - MICHIGAN GTE NO - MICHIGAN	MI MI	17,158 253,854	13,367 198 155	3,792 56.283	22.1
US WEST MINNESOTA	MN	253,854 896,255	198,155 666,446	56,283 229,768	22.1° 25.6
BELLSOUTH - MISSISSIPPI	MS	539,831	397,320	142,184	26.3
GTE MD - CONTEL OF EASTERN MO	MO	1,839	1,410	1,033	56.1
GTE MD - CONTEL OF SYS MO	MO	21,399	16,539	6,829	31.9
GTE MD - CONTEL MISSOURI	MO	119,092	92,231	31,121	26.1
GTE MD - MISSOURI	MO	62,236	48,115	15,849	25.4
SBC - SOUTHWESTERN BELL - MISSOURI	MO	1,178,919	858,111	320,846	27.2
SPRINT UTC OF MISSOURI	MO	142,288	106,364	35,924	25.2
U.S. WEST MONTANA	MT	156,327	111,326	45,008	28.7
ALIANT TELECOMMUNICATIONS CO.	NE	122,805	91,793	31,025	25.20
GTE MD - NEBRASKA	NE	18,278	13,805	4,474	24.4

### TABLE 11.9 TOTAL OPERATING EXPENSES (\$000) -- 1998

STUDY AREA	State Code	Subject to Separations	Intrastate	Interstate	Percent Interstate
GTE CONTEL NEVADA	NV	14,018	8,248	5,776	41.20
SBC - NEVADA BELL	NV	164,723	119,814	45,666	27.729
SPRINT CENTEL OF NEVADA	NV	310,095	248,548	61,547	19.85
BELL ATLANTIC - NEW ENGLAND - NH	NH	352,045	250,592	101,464	28.82
BELL ATLANTIC - NEW JERSEY	NJ	2,301,029	1,623,844	677,215	29.43
SPRINT UTC OF NEW JERSEY GTE SW - CONTEL - NEW MEXICO	NJ NM	85,366 20,802	67,012 15,147	18,354 8,093	21.50° 38.90°
GTE SW - NEW MEXICO	NM	15,186	10,442	4,748	31.27
US WEST NEW MEXICO	NM	363,350	266,227	97,160	26.74
BELL ATLANTIC - NEW YORK	NY	6,279,554	4,464,921	1,814,945	28.90
CITIZENS TELECOM RED HOOK	NY	7,105	4,614	2,490	35.05
CITIZENS TELECOM UPSTATE	NY	129,633	93,808	36,706	28.32
CITIZENS TELECOM W. COUNTIES	NY	13,738	9,427	5,512	40.12
FRONTIER OF ROCHESTER	NY	214,974	174,260	40,714	18.94
ALLTEL - CAROLINA	NC	81,780	63,071	18,597	22.74
BELLSOUTH - NORTH CAROLINA GTE SO - CONTEL - NORTH CAROLINA	NC NC	1,006,357 57,077	745,461 43,431	260,578 17,847	25.89 31.27
GTE SO - NORTH CAROLINA	NC	139,560	108,375	31,191	22.35
SPRINT CAROLINA TEL & TEL OF NC	NC	554,439	413,235	141,204	25.47
SPRINT CENTEL OF NORTH CAROLINA	NC	126,566	99,535	27,031	21.36
U.S. WEST NORTH DAKOTA	ND	105,241	73,915	31,311	29.75
SBC - AMERITECH - OHIO BELL	ОН	1,341,906	1,021,958	321,059	23.93
CINCINNATI BELL TELEPHONE CO OHIO	OH	331,091	260,314	70,783	21.38
ALLTEL - WESTERN RESERVE - OHIO	OH	76,651	57,558	19,097	24.91
GTE - NO - OHIO	OH	327,825	252,574	75,256	22.96
SPRINT UTC OF OHIO	OH	293,594	214,106	79,489	27.07
GTE SW - OKLAHOMA	OK	45,748	34,853	10,898	23.82
SBC - SOUTHWESTERN BELL - OKLAHOMA GTE NW - OREGON	OK OR	776,389 171,978	583,842 126,675	192,581 45,313	24.80
SPRINT UTC OF THE NW - OREGON	OR	37,047	27,591	9,456	25.52
U S WEST OREGON	OR	582,388	423,019	159,345	27.36
ALLTEL - PENNSYLVANIA	PA	96,788	75,738	21,048	21.75
BELL ATLANTIC OF PENNSYLVANIA	PA	2,322,656	1,703,260	619,488	26.67
GTE NO - CONTEL - PENNSYLANIA	PA	16,520	12,638	3,884	23.51
GTE NO - CONTEL - QUAKER STATE	PA	12,521	8,782	3,741	29.88
GTE NO - PENNSYLVANIA	PA	169,571	130,663	38,925	22.95
SPRINT UTC OF PENNSYLVANIA	PA	173,806	135,581	38,225	21.99
GTE - PUERTO RICO TEL CO GTE - PUERTO RICO TEL CO - CENTRAL	PR PR	109,261 811,722	84,380 620,552	25,242 191,213	23.10 23.50
BELL ATLANTIC - NEW ENGLAND - RI	RI	233,497	171,772	61,730	26.44
BELLSOUTH - SOUTH CAROLINA	SC	591,530	439,141	152,138	25.72
GTE SO - CONTEL - SOUTH CAROLINA	SC	9,155	6,477	2,679	29.26
GTE SO - CAROLINA	SC	79,553	59,738	19,821	24.92
U.S. WEST SOUTH DAKOTA	SD	115,426	81,546	33,886	29.30
BELLSOUTH - TENNESSEE	TN	1,055,420	773,527	281,424	26.66
SPRINT UTC SE - TENNESSEE	TN	105,293	80,358	24,935	23.68
GTE SW - CONTEL - TEXAS	TX	114,287	89,873	24,851	21.74
GTE SW - TEXAS	TX	817,846	634,198	183,675	22.40
SBC - SOUTHWESTERN BELL - TEXAS	TX	4,729,593	3,508,985	1,220,746	25.81
SPRINT CENTEL OF TEXAS SPRINT UTC OF TEXAS	TX TX	95,422 86,063	72,280 65,689	23,142 20,374	24.25 23.67
U S WEST UTAH	UT	480,541	346,945	133,658	27.81
BELL ATLANTIC - NEW ENGLAND - VT	VT	163,385	119,411	43,988	26.92
BELL ATLANTIC - VIRGINIA	VA	1,320,513	948,563	371,913	28.10
GTE SO - CONTEL - VIRGINIA	VA	246,445	190,889	55,562	22.55
GTE SO - VIRGINIA	VA	19,804	15,015	6,437	32.50
SPRINT CENTEL OF VIRGINIA	VA	137,641	104,514	33,127	24.0
SPRINT UTC SE - VIRGINIA	VA	46,412	34,740	11,672	25.15
GTE NW - CONTEL - WASHINGTON	WA	31,229	24,222	7,443	23.83
GTE NW - WASHINGTON	WA	313,118	242,724	70,483	22.5
SPRINT UTC OF THE NW - WA	WA	36,095	27,530	8,565	23.73
U.S. WEST WASHINGTON	WA	1,088,883	826,651	260,585	23.93
BELL ATLANTIC - WEST VIRGINIA	WV	370,300	269,819	100,505	27.14
SBC - AMERITECH - WISCONSIN BELL GTE NO - WISCONSIN	WI	689,651 183,539	528,836 141,888	160,954 41,659	23.34 22.70
OIL INO - WIGOODINGIN	V V I	103,339	141,000	41,009	44.70

## TABLE 11.10 TOTAL NON-OPERATING ITEMS (\$000) -- 1999

STUDY AREA	State Code	Subject to Separations	Intrastate	Interstate	Percent Interstate
ALL REPORTING LOCAL EXCHANGE COS.		\$2,041,107	\$2,077,241	(\$36,134)	-1.77%
BELL OPERATING COS.		1,593,322	1,627,412	(34,091)	-2.14%
OTHER REPORTING LOCAL EXCHANGE COS.		447,785	449,829	(2,043)	-0.46%
BELLSOUTH - ALABAMA	AL	22,009	22,077	(67)	-0.30%
GTE CONTEL SO - ALABAMA	AL	5,421	5,406	15	0.28%
GTE SO - ALABAMA	AL	6,487	6,465	22	0.34%
GTE CONTEL - ARIZONA	AZ	(18)	(7)	(11)	61.11%
U S WEST ARIZONA	AZ	621	1,794	(1,173)	-188.89%
GTE SW - ARKANSAS	AR	(1,728)	(1,741)	13	-0.75%
SBC - SOUTHWESTERN BELL - ARKANSAS GTE CALIFORNIA	AR	18,946	18,708	238	1.26%
GTE CALIFORNIA GTE CONTEL - CALIFORNIA	CA CA	62,220	61,833 12,219	387 52	0.62% 0.42%
GTE NW - WEST COAST OF CA	CA	12,271 0	12,219	1	0.427
SBC - PACIFIC BELL - CALIFORNIA	CA	457,572	462,167	(4,595)	-1.00%
U S WEST COLORADO	CO	(549)	871	(1,419)	258.47%
SBC - SOUTHERN NEW ENGLAND TEL CT	CT	18,207	18,749	(542)	-2.98%
BELL ATLANTIC - DELAWARE	DE	5,984	6,107	(123)	-2.06%
BELL ATLANTIC - DISTRICT OF COLUMBIA	DC	21,687	22,081	(394)	-1.82%
BELLSOUTH - FLORIDA	FL	7,911	8,819	(905)	-11.44%
GTE FLORIDA	FL	89,707	89,663	44	0.05%
SPRINT FLORIDA	FL	(1,752)	(1,344)	(408)	23.29%
ALLTEL - GEORGIA	GA	(676)	(516)	(160)	23.67%
BELLSOUTH - GEORGIA	GA	14,071	14,632	(560)	-3.98%
GTE HAWAIIAN TELEPHONE	Н	(7,997)	(8,070)	73	-0.91%
GTE NW - IDAHO	ID	2,659	2,660	(1)	-0.04%
US WEST IDAHO	ID	8,624	8,767	(143)	-1.66%
US WEST IDAHO	ID	489	489	(1)	-0.20%
SBC - AMERITECH - ILLINOIS BELL	IL	59,555	59,615	(60)	-0.10%
GTE NO - CONTEL ILLINOIS	IL	3,042	3,044	(2)	-0.07%
GTE NO - ILLINOIS	IL	11,202	11,167	35	0.31%
GTE SO - ILLINOIS	IL	682	691	(9)	-1.32%
SBC - AMERITECH - INDIANA BELL	IN	10,547	10,516	31	0.29%
GTE CONTEL SO - INDIANA	IN	160	161	(1)	-0.63%
GTE NO - CONTEL INDIANA	IN	3,194	3,215	(21)	-0.66%
GTE NO - INDIANA	IN	15,458	15,530	(73)	-0.47%
SPRINT UTC OF INDIANA	IN	55	78	(23)	-41.82%
GTE MD - CONTEL - IOWA	IA	1,060	1,041	18	1.70%
GTE MD - CONTEL SYSTEMS OF IOWA	IA	(884)	(886)	2	-0.23%
GTE MD - IOWA	IA	(2,196)	(2,211)	15	-0.68%
U S WEST IOWA	IA	8,135	8,283	(149)	-1.83%
SBC - SOUTHWESTERN BELL - KANSAS	KS	(583)	(599)	15	-2.57%
BELLSOUTH - KENTUCKY	KY	7,192	7,427	(235)	-3.27%
CINCINNATI BELL TELEPHONE CO KENTUCKY	KY	(158)	(119)	(39)	24.68%
GTE SO - CONTEL - KENTUCKY	KY	6,045	6,045	0	0.00%
GTE SO - KENTUCKY	KY	16,047	16,029	19	0.12%
BELL ATLANTIC - NEW ENGLAND - ME	LA ME	29,727	29,815 3,342	(87)	-0.29%
BELL ATLANTIC - NEW ENGLAND - ME		3,073	*	(269)	-8.75% -2.90%
BELL ATLANTIC - MARYLAND  BELL ATLANTIC - NEW ENGLAND - MA	MD MA	37,908	39,009 36,752	(1,101)	-2.90% -8.49%
BELL ATLANTIC - NEW ENGLAND - MA SBC - AMERITECH - MICHIGAN BELL	MI	33,876 13,164	36,752 13,170	(2,876)	-0.05%
GTE CONTEL SO - MICHIGAN	MI	4,044	4,048	(4)	-0.10%
GTE CONTEL 30 - MICHIGAN	MI	45,902	45,826	76	0.179
US WEST MINNESOTA	MN	42,220	42,803	(584)	-1.38%
BELLSOUTH - MISSISSIPPI	MS	(3,564)	(3,451)	(114)	3.20%
GTE MD - CONTEL OF EASTERN MO	MO	220	222	(2)	-0.91%
GTE MD - CONTEL OF SYS MO	MO	3,010	3,008	3	0.10%
GTE MD - CONTEL MISSOURI	MO	24,562	24,561	0	0.009
GTE MD - MISSOURI	MO	6,643	6,648	(5)	-0.089
SBC - SOUTHWESTERN BELL - MISSOURI	MO	28,833	28,409	424	1.479
SPRINT UTC OF MISSOURI	MO	2,633	2,633	0	0.00%
U S WEST MONTANA	MT	7,999	8,034	(34)	-0.43%
ALIANT TELECOMMUNICATIONS CO.	NE	320	245	75	23.44%
GTE MD - NEBRASKA	NE	2,376	2,379	(4)	-0.179
U S WEST NEBRASKA	NE	2,460	2,525	(67)	-2.72%

### TABLE 11.10 TOTAL NON-OPERATING ITEMS (\$000) -- 1998

GTE CONTEL NEVADA SBC - NEVADA BELL SPRINT CENTEL OF NEVADA BELL ATLANTIC - NEW ENGLAND - NH	NV				Interstate
SPRINT CENTEL OF NEVADA		(118)	(55)	(63)	53.39%
	NV	3,378	3,599	(221)	-6.54%
BELL ATLANTIC - NEW ENGLAND - NH	NV	(129)	113	(241)	186.82%
	NH	3,019	3,565	(546)	-18.09%
BELL ATLANTIC - NEW JERSEY	NJ	248,726	250,682	(1,956)	-0.79%
SPRINT UTC OF NEW JERSEY GTE SW - CONTEL - NEW MEXICO	NJ	(448)	(338)	(110)	24.55%
GTE SW - CONTEL - NEW MEXICO	NM NM	28 (205)	39 (162)	(11) (42)	-39.29% 20.49%
U S WEST NEW MEXICO	NM	77	264	(188)	-244.16%
BELL ATLANTIC - NEW YORK	NY	213,924	222,715	(8,791)	-4.11%
CITIZENS TELECOM RED HOOK	NY	(165)	(165)	0	0.00%
CITIZENS TELECOM UPSTATE	NY	(2,231)	(2,231)	0	0.00%
CITIZENS TELECOM W. COUNTIES	NY	329	230	99	30.09%
FRONTIER OF ROCHESTER	NY	(2,031)	(1,536)	(495)	24.37%
ALLTEL - CAROLINA	NC	(571)	(435)	(136)	23.82%
BELLSOUTH - NORTH CAROLINA GTE SO - CONTEL - NORTH CAROLINA	NC	13,755	14,123	(368)	-2.68%
GTE SO - CONTEL - NORTH CAROLINA GTE SO - NORTH CAROLINA	NC NC	5,247 10,614	5,243 10,603	3 12	0.06% 0.11%
SPRINT CAROLINA TEL & TEL OF NC	NC	(709)	(520)	(189)	26.66%
SPRINT CENTEL OF NORTH CAROLINA	NC	21	12	10	47.62%
U S WEST NORTH DAKOTA	ND	4,076	4,090	(14)	-0.34%
SBC - AMERITECH - OHIO BELL	ОН	10,883	11,077	(193)	-1.77%
CINCINNATI BELL TELEPHONE CO OHIO	ОН	(5,777)	(5,498)	(279)	4.83%
ALLTEL - WESTERN RESERVE - OHIO	ОН	(518)	(392)	(126)	24.32%
GTE - NO - OHIO	OH	360	251	110	30.56%
SPRINT UTC OF OHIO	OH	820	806	14	1.71%
GTE SW - OKLAHOMA	OK	10,369	10,358	11	0.11%
SBC - SOUTHWESTERN BELL - OKLAHOMA	OK	(6,260)	(6,399)	139	-2.22%
GTE NW - OREGON SPRINT UTC OF THE NW - OREGON	OR OR	7,753	7,861	(108)	-1.39%
US WEST OREGON	OR	(4) 35,284	(3) 35,668	(1) (384)	25.00% -1.09%
ALLTEL - PENNSYLVANIA	PA	(109)	(84)	(25)	22.94%
BELL ATLANTIC OF PENNSYLVANIA	PA	123,882	125,498	(1,616)	-1.30%
GTE NO - CONTEL - PENNSYLANIA	PA	2,188	2,175	13	0.59%
GTE NO - CONTEL - QUAKER STATE	PA	1,510	1,515	(5)	-0.33%
GTE NO - PENNSYLVANIA	PA	22,893	22,841	52	0.23%
SPRINT UTC OF PENNSYLVANIA	PA	118	185	(68)	-57.63%
GTE - PUERTO RICO TEL CO	PR	0	0	0	0.00%
GTE - PUERTO RICO TEL CO - CENTRAL	PR	7.500	7.704	0 (222)	0.00%
BELL ATLANTIC - NEW ENGLAND - RI BELLSOUTH - SOUTH CAROLINA	RI SC	7,502 17,123	7,784 17,138	(282)	-3.76% -0.09%
GTE SO - CONTEL - SOUTH CAROLINA	SC	409	406	(10)	0.73%
GTE SO - CAROLINA	SC	4,728	4,738	(10)	-0.21%
U.S. WEST SOUTH DAKOTA	SD	5,307	5,371	(64)	-1.21%
BELLSOUTH - TENNESSEE	TN	22,074	22,107	(33)	-0.15%
SPRINT UTC SE - TENNESSEE	TN	(122)	(94)	(28)	22.95%
GTE SW - CONTEL - TEXAS	TX	11,711	11,793	(82)	-0.70%
GTE SW - TEXAS	TX	63,446	63,601	(155)	-0.24%
SBC - SOUTHWESTERN BELL - TEXAS	TX	19,219	21,459	(2,241)	-11.66%
SPRINT CENTEL OF TEXAS	TX	(289)	(239)	(50)	17.30%
SPRINT UTC OF TEXAS US WEST UTAH	UT	(226) 456	(172) 1,002	(55) (546)	24.34% -119.74%
BELL ATLANTIC - NEW ENGLAND - VT	VT	5,976	6,155	(179)	-3.00%
BELL ATLANTIC - VIRGINIA	VA	(7,954)	(6,986)	(968)	12.17%
GTE SO - CONTEL - VIRGINIA	VA	839	768	71	8.46%
GTE SO - VIRGINIA	VA	51	44	7	13.73%
SPRINT CENTEL OF VIRGINIA	VA	(199)	(169)	(30)	15.08%
SPRINT UTC SE - VIRGINIA	VA	(47)	(34)	(13)	27.66%
GTE NW - CONTEL - WASHINGTON	WA	(2,158)	(2,147)	(11)	0.51%
GTE NW - WASHINGTON	WA	(10,364)	(10,205)	(159)	1.53%
SPRINT UTC OF THE NW - WA U S WEST WASHINGTON	WA WA	(28)	(21)	(7)	25.00%
BELL ATLANTIC - WEST VIRGINIA	WV	5,131 8,212	5,833 8,412	(702)	-13.68% -2.44%
SBC - AMERITECH - WISCONSIN BELL	WI	(1,562)	(1,680)	118	-7.55%
	WI	20,788	20,824	(36)	-0.17%
GTE NO - WISCONSIN	+	-, -,	-,-	()	-0.88%

## TABLE 11.11 TAXES (FEDERAL, STATE AND OTHER) (\$000) -- 1999

STUDY AREA	State Code	Subject to Separations	Intrastate	Interstate	Percent Interstat
ALL REPORTING LOCAL EXCHANGE COS.		\$14,428,320	\$9,996,437	\$4,145,419	28.73
BELL OPERATING COS.		\$11,814,282	\$8,343,798	\$3,197,205	27.06
OTHER REPORTING LOCAL EXCHANGE COS.		\$2,614,038	\$1,652,639	\$948,214	36.27
BELLSOUTH - ALABAMA	AL	184,394	151,389	33,319	18.07
GTE CONTEL SO - ALABAMA	AL	9,780	6,144	2,097	21.44
GTE SO - ALABAMA	AL	17,134	8,822	5,785	33.76
GTE CONTEL - ARIZONA	AZ	1,494	980	480	32.13
U S WEST ARIZONA	AZ	209,740	126,156	83,634	39.88
GTE SW - ARKANSAS	AR	10,567	4,066	2,897	27.42
SBC - SOUTHWESTERN BELL - ARKANSAS	AR	81,645	60,195	13,846	16.90
GTE CALIFORNIA	CA	412,121	298,351	111,450	27.04
GTE CONTEL - CALIFORNIA	CA	37,479	21,624	15,563	41.52
GTE NW - WEST COAST OF CA	CA	3,044	1,740	762	25.03
SBC - PACIFIC BELL - CALIFORNIA	CA	922,707	471,150	309,009	33.49
U S WEST COLORADO	CO	193,402	118,896	74,594	38.5
SBC - SOUTHERN NEW ENGLAND TEL CT	CT	67,792	30,268	38,501	56.79
BELL ATLANTIC - DELAWARE	DE	37,485	23,239	14,247	38.0
BELL ATLANTIC - DISTRICT OF COLUMBIA	DC	121,587	76,234	45,352	37.3
BELLSOUTH - FLORIDA GTE FLORIDA	FL FL	640,788	467,254	173,712	27.1 35.4
	FL FL	192,647	124,357	68,265 50,375	
SPRINT FLORIDA ALLTEL - GEORGIA	GA	136,202 39,750	76,827 30,871	59,375 7,827	43.5 19.6
BELLSOUTH - GEORGIA	GA	483,100	368,521	115,104	23.8
GTE HAWAIIAN TELEPHONE	HI	76,901	53.107	23,706	30.8
GTE NW - IDAHO	ID	20,013	6,110	10,635	53.1
US WEST IDAHO	ID	38,021	24,649	13,351	35.1
US WEST IDAHO	ID	3,072	1,620	1,453	47.3
SBC - AMERITECH - ILLINOIS BELL	IL	663,619	495,185	170,359	25.6
GTE NO - CONTEL ILLINOIS	IL	19,571	11,786	7,783	39.7
GTE NO - ILLINOIS	IL	63,949	41,437	22,507	35.2
GTE SO - ILLINOIS	IL	4,595	2,985	1,610	35.0
SBC - AMERITECH - INDIANA BELL	IN	242,845	187,989	60,002	24.7
GTE CONTEL SO - INDIANA	IN	1,008	678	331	32.8
GTE NO - CONTEL INDIANA	IN	26,639	17,335	9,304	34.9
GTE NO - INDIANA	IN	102,893	66,057	36,832	35.8
SPRINT UTC OF INDIANA	IN	20,839	14,349	6,490	31.1
GTE MD - CONTEL - IOWA	IA	9,657	5,641	4,016	41.5
GTE MD - CONTEL SYSTEMS OF IOWA	IA	9,152	5,670	3,482	38.0
GTE MD - IOWA	IA	14,024	8,768	5,256	37.4
U S WEST IOWA	IA	73,491	43,059	30,451	41.4
SBC - SOUTHWESTERN BELL - KANSAS	KS	110,410	90,620	19,290	17.4
BELLSOUTH - KENTUCKY	KY	127,700	97,400	30,346	23.7
CINCINNATI BELL TELEPHONE CO KENTUCKY	KY	12,005	10,447	1,562	13.0
GTE SO - CONTEL - KENTUCKY	KY	9,575	4,403	2,424	25.3
GTE SO - KENTUCKY	KY	60,604	40,467	19,908	32.8
BELLSOUTH - LOUISIANA	LA	260,864	207,843	53,185	20.3
BELL ATLANTIC - NEW ENGLAND - ME	ME	79,465	54,723	24,747	31.1
BELL ATLANTIC - MARYLAND	MD	355,395	265,273	90,122	25.3
BELL ATLANTIC - NEW ENGLAND - MA	MA	263,206	154,086	109,152	41.4
SBC - AMERITECH - MICHIGAN BELL	MI	592,205	464,583	139,817	23.6
GTE CONTEL SO - MICHIGAN	MI	3,085	1,764	1,321	42.8
GTE NO - MICHIGAN	MI	54,998	37,074	17,720	32.2
US WEST MINNESOTA	MN	149,678	86,539	63,191	42.2
BELLSOUTH - MISSISSIPPI	MS	190,400	156,490	34,038	17.8
GTE MD - CONTEL OF EASTERN MO	MO	520	164	124	23.8
GTE MD - CONTEL OF SYS MO	MO	5,340	2,627	1,958	36.6
GTE MD - CONTEL MISSOURI	MO	25,783	16,190	7,958	30.8
GTE MD - MISSOURI	MO	10,265	6,419	3,183	31.0
SBC - SOUTHWESTERN BELL - MISSOURI	MO	217,737	169,493	46,814	21.5
SPRINT UTC OF MISSOURI	МО	19,109	11,800	7,310	38.2
US WEST MONTANA	MT	43,783	30,954	12,837	29.3
ALIANT TELECOMMUNICATIONS CO.	NE	23,212	16,805	6,277	27.0
GTE MD - NEBRASKA	NE	6,171	3,486	2,684	43.4
U S WEST NEBRASKA	NE	58,496	43,944	14,522	24.8

## TABLE 11.11 TAXES (FEDERAL, STATE AND OTHER) (\$000) -- 1998

STUDY AREA	State Code	Subject to Separations	Intrastate	Interstate	Percent Interstate
GTE CONTEL NEVADA	NV	3,049	1,254	1,793	58.81%
SBC - NEVADA BELL	NV	3,190	(3,494)	5,738	179.87%
SPRINT CENTEL OF NEVADA	NV	24,761	5,754	19,007	76.76%
BELL ATLANTIC - NEW ENGLAND - NH	NH	53,830	27,158	26,680	49.56%
BELL ATLANTIC - NEW JERSEY SPRINT UTC OF NEW JERSEY	NJ NJ	627,573 20,225	446,764 12,771	180,808 7,455	28.81% 36.86%
GTE SW - CONTEL - NEW MEXICO	NM	5,868	2,824	2,081	35.46%
GTE SW - NEW MEXICO	NM	6,988	4,216	2,771	39.65%
U S WEST NEW MEXICO	NM	65,432	45,077	20,369	31.139
BELL ATLANTIC - NEW YORK	NY	846,532	634,170	212,526	25.11%
CITIZENS TELECOM RED HOOK	NY	0	0	1,065	0.009
CITIZENS TELECOM UPSTATE	NY	0	0	10,253	0.009
CITIZENS TELECOM W. COUNTIES	NY	0	0	1,126	0.009
FRONTIER OF ROCHESTER	NY	28,176	19,718	8,457	30.019
ALLTEL - CAROLINA BELLSOUTH - NORTH CAROLINA	NC NC	13,501 268,810	11,718 207,824	1,823 61,122	13.50% 22.74%
GTE SO - CONTEL - NORTH CAROLINA	NC	9,532	3,780	4,085	42.86%
GTE SO - NORTH CAROLINA	NC	20,897	10,165	10,730	51.35%
SPRINT CAROLINA TEL & TEL OF NC	NC	62,514	44,614	17,900	28.639
SPRINT CENTEL OF NORTH CAROLINA	NC	16,995	13,197	3,798	22.359
U S WEST NORTH DAKOTA	ND	21,328	13,555	7,781	36.489
SBC - AMERITECH - OHIO BELL	OH	398,669	300,681	113,324	28.439
CINCINNATI BELL TELEPHONE CO OHIO	OH	66,927	48,036	18,888	28.229
ALLTEL - WESTERN RESERVE - OHIO	OH	18,823	16,111	2,711	14.40
GTE - NO - OHIO	OH	82,260	57,275	24,983	30.379
SPRINT UTC OF OHIO GTE SW - OKLAHOMA	OH OK	63,626 6,564	50,692 1,801	12,935 4,762	20.33° 72.55°
SBC - SOUTHWESTERN BELL - OKLAHOMA	OK	93,747	69,298	24,440	26.079
GTE NW - OREGON	OR	56,142	29,624	26,516	47.239
SPRINT UTC OF THE NW - OREGON	OR	6,762	2,925	3,837	56.749
US WEST OREGON	OR	102,354	64,148	38,232	37.359
ALLTEL - PENNSYLVANIA	PA	20,399	17,245	3,155	15.47%
BELL ATLANTIC OF PENNSYLVANIA	PA	528,894	385,411	143,483	27.139
GTE NO - CONTEL - PENNSYLANIA	PA	8,880	5,607	3,272	36.85
GTE NO - CONTEL - QUAKER STATE	PA	6,285	4,042	2,243	35.699
GTE NO - PENNSYLVANIA SPRINT UTC OF PENNSYLVANIA	PA PA	59,067	40,054	19,007	32.18
GTE - PUERTO RICO TEL CO	PR	35,278 12,841	28,229 1,531	7,049 11,183	19.98° 87.09°
GTE - PUERTO RICO TEL CO - CENTRAL	PR	49,261	8,631	40,615	82.459
BELL ATLANTIC - NEW ENGLAND - RI	RI	61,771	37,716	24,064	38.96
BELLSOUTH - SOUTH CAROLINA	SC	179,779	145,015	34,871	19.40
GTE SO - CONTEL - SOUTH CAROLINA	SC	3,368	1,654	1,714	50.899
GTE SO - CAROLINA	SC	25,656	16,395	9,260	36.09
U S WEST SOUTH DAKOTA	SD	25,687	15,788	9,906	38.56
BELLSOUTH - TENNESSEE	TN	272,436	209,259	63,363	23.26
SPRINT UTC SE - TENNESSEE	TN	14,637	8,477	6,160	42.09
GTE SW - CONTEL - TEXAS GTE SW - TEXAS	TX TX	3,735 135,530	(2,203) 76,515	5,787 59,011	154.94° 43.54°
SBC - SOUTHWESTERN BELL - TEXAS	TX	909,841	633,250	113,211	12.449
SPRINT CENTEL OF TEXAS	TX	16,723	8,607	8,116	48.53
SPRINT UTC OF TEXAS	TX	8,543	5,817	2,726	31.91
U S WEST UTAH	UT	68,555	39,574	28,995	42.29
BELL ATLANTIC - NEW ENGLAND - VT	VT	34,073	22,354	11,721	34.40
BELL ATLANTIC - VIRGINIA	VA	326,468	228,128	98,340	30.129
GTE SO - CONTEL - VIRGINIA	VA	33,603	3,478	30,124	89.65
GTE SO - VIRGINIA	VA	1,551	563	346	22.31
SPRINT CENTEL OF VIRGINIA	VA	18,948	15,453	3,494	18.44
SPRINT UTC SE - VIRGINIA	VA	8,708	5,945	2,763	31.73
GTE NW - CONTEL - WASHINGTON GTE NW - WASHINGTON	WA	13,103	8,688	4,264	32.54
SPRINT UTC OF THE NW - WA	WA WA	109,854 7,486	69,648 3,955	40,176 3,530	36.57 47.15
U S WEST WASHINGTON	WA	7,486 148,637	3,955 87,633	61,612	47.15
BELL ATLANTIC - WEST VIRGINIA	WV	108,953	81,463	27,489	25.23
SBC - AMERITECH - WISCONSIN BELL	WI	237,350	175,559	66,499	28.02
GTE NO - WISCONSIN	WI	46,846	28,482	18,361	39.19
U S WEST WYOMING	WY	17,346	9,715	7,636	44.02

## TABLE 11.12 TOTAL PLANT INVESTMENT (\$000) -- 1999

STUDY AREA	State Code	Subject to Separations	Intrastate	Interstate	Percent Interstat
ALL REPORTING LOCAL EXCHANGE COS.		\$319,781,162	\$234,737,021	\$85,044,132	26.59
BELL OPERATING COS.		255,210,560	185,555,600	69,654,962	27.29
OTHER REPORTING LOCAL EXCHANGE COS.		64,570,602	49,181,421	15,389,170	23.83
BELLSOUTH - ALABAMA	AL	4,670,601	3,497,330	1,173,271	25.12
GTE CONTEL SO - ALABAMA	AL	288,216	223,311	64,905	22.52
GTE SO - ALABAMA GTE CONTEL - ARIZONA	AL AZ	376,963 21,242	286,398 12,365	90,565 8,877	24.02 41.79
U S WEST ARIZONA	AZ	4,799,922	3,520,594	1,279,326	26.65
GTE SW - ARKANSAS	AR	253,248	192,135	61,113	24.1
SBC - SOUTHWESTERN BELL - ARKANSAS	AR	2,069,296	1,498,268	571,027	27.6
GTE CALIFORNIA	CA	8,850,344	6,935,313	1,915,031	21.6
GTE CONTEL - CALIFORNIA	CA	951,935	738,501	213,434	22.4
GTE NW - WEST COAST OF CA	CA	39,754	26,634	13,120	33.0
SBC - PACIFIC BELL - CALIFORNIA U S WEST COLORADO	CA	28,516,054 6,201,301	22,079,894 4,527,356	6,436,160 1,673,947	22.5
SBC - SOUTHERN NEW ENGLAND TEL CT	CT	4,574,087	3,298,553	1,275,534	27.8
BELL ATLANTIC - DELAWARE	DE	903,601	626,743	276,858	30.6
BELL ATLANTIC - DISTRICT OF COLUMBIA	DC	1,714,139	1,094,073	620,066	36.1
BELLSOUTH - FLORIDA	FL	11,848,067	8,788,478	3,059,588	25.8
GTE FLORIDA	FL	4,626,496	3,448,970	1,177,526	25.4
SPRINT FLORIDA	FL	3,840,935	2,918,552	922,384	24.0
ALLTEL - GEORGIA	GA	765,561	584,446	181,115	23.6
BELLSOUTH - GEORGIA	GA HI	9,180,332	6,764,825	2,415,507	26.3
GTE HAWAIIAN TELEPHONE GTE NW - IDAHO	ID	1,789,080 375,001	1,371,762 268,436	417,318 106,564	23.3
U S WEST IDAHO	ID	941,902	629,540	312,362	33.1
US WEST IDAHO	ID	69,531	47,144	22,389	32.2
SBC - AMERITECH - ILLINOIS BELL	IL	10,087,388	7,662,673	2,424,714	24.0
GTE NO - CONTEL ILLINOIS	IL	408,594	312,859	95,734	23.4
GTE NO - ILLINOIS	IL	1,455,293	1,119,589	335,704	23.0
GTE SO - ILLINOIS	IL	99,123	72,055	27,068	27.3
SBC - AMERITECH - INDIANA BELL	IN	3,362,945	2,508,013	854,932	25.4
GTE CONTEL SO - INDIANA GTE NO - CONTEL INDIANA	IN IN	25,030 360,703	18,099 267,668	6,931 93,035	27.6 25.7
GTE NO - CONTLE INDIANA GTE NO - INDIANA	IN	1,737,477	1,330,174	407,302	23.4
SPRINT UTC OF INDIANA	IN	502,615	376,016	126,600	25.1
GTE MD - CONTEL - IOWA	IA	196,291	140,824	55,467	28.2
GTE MD - CONTEL SYSTEMS OF IOWA	IA	137,413	101,870	35,543	25.8
GTE MD - IOWA	IA	312,856	239,297	73,559	23.5
US WEST IOWA	IA	1,949,959	1,348,032	601,927	30.8
SBC - SOUTHWESTERN BELL - KANSAS	KS	2,475,880	1,738,993	736,887	29.7
BELLSOUTH - KENTUCKY CINCINNATI BELL TELEPHONE CO KENTUCKY	KY	2,612,215	1,935,646	676,566	25.9
GTE SO - CONTEL - KENTUCKY	KY KY	335,076 260,685	253,130 198,716	81,943 61,969	24.4 23.7
GTE SO - CONTEE - KENTOCKT	KY	1,082,469	819,904	262,565	24.2
BELLSOUTH - LOUISIANA	LA	4,743,362	3,603,150	1,140,214	24.0
BELL ATLANTIC - NEW ENGLAND - ME	ME	1,509,929	1,099,063	410,865	27.2
BELL ATLANTIC - MARYLAND	MD	6,217,640	4,347,870	1,869,771	30.0
BELL ATLANTIC - NEW ENGLAND - MA	MA	8,956,658	6,201,842	2,754,816	30.7
SBC - AMERITECH - MICHIGAN BELL	MI	8,697,170	6,722,015	1,975,154	22.7
GTE CONTEL SO - MICHIGAN	MI	111,326	85,979	25,347	22.7
GTE NO - MICHIGAN U S WEST MINNESOTA	MN	1,494,867 4,000,707	1,153,422 2,887,085	341,445 1,113,621	22.8 27.8
BELLSOUTH - MISSISSIPPI	MS	3,105,934	2,323,872	782,060	25.1
GTE MD - CONTEL OF EASTERN MO	MO	10,431	7,750	2,681	25.7
GTE MD - CONTEL OF SYS MO	MO	141,216	108,873	32,343	22.9
GTE MD - CONTEL MISSOURI	MO	797,863	613,878	183,984	23.0
GTE MD - MISSOURI	MO	300,506	234,726	65,779	21.8
SBC - SOUTHWESTERN BELL - MISSOURI	MO	5,376,229	3,803,036	1,573,194	29.2
SPRINT UTC OF MISSOURI	MO	542,905	400,263	142,642	26.2
U.S. WEST MONTANA	MT	783,155	533,244	249,911	31.9
ALIANT TELECOMMUNICATIONS CO.	NE	538,049	399,977	138,073	25.6
GTE MD - NEBRASKA	NE NE	121,984 1,369,441	93,150 913,046	28,834 456,397	23.6 33.3

### TABLE 11.12 TOTAL PLANT INVESTMENT (\$000) -- 1998

STUDY AREA	State Code	Subject to Separations	Intrastate	Interstate	Percent Interstate
GTE CONTEL NEVADA	NV	82,639	47,471	35,168	42.56%
SBC - NEVADA BELL	NV	621,493	458,078	163,415	26.29%
SPRINT CENTEL OF NEVADA	NV	1,177,556	895,505	282,051	23.95%
BELL ATLANTIC - NEW ENGLAND - NH	NH	1,723,726	1,167,764	555,963	32.25%
BELL ATLANTIC - NEW JERSEY	NJ	10,384,792	7,172,040	3,212,752	30.94%
SPRINT UTC OF NEW JERSEY	NJ	339,849	256,639	83,210	24.48%
GTE SW - CONTEL - NEW MEXICO GTE SW - NEW MEXICO	NM NM	124,385 106,408	88,091 70,703	36,294 35,706	29.18% 33.56%
US WEST NEW MEXICO	NM	1,800,607	1,281,918	518,687	28.81%
BELL ATLANTIC - NEW YORK	NY	22,166,820	15,293,485	6,873,336	31.01%
CITIZENS TELECOM RED HOOK	NY	26,239	17,261	8,976	34.21%
CITIZENS TELECOM UPSTATE	NY	566,011	426,892	139,118	24.58%
CITIZENS TELECOM W. COUNTIES	NY	63,235	44,586	18,648	29.49%
FRONTIER OF ROCHESTER	NY	936,720	722,081	214,639	22.91%
ALLTEL - CAROLINA	NC	372,188	283,650	88,537	23.79%
BELLSOUTH - NORTH CAROLINA	NC	5,215,570	3,880,941	1,334,630	25.59%
GTE SO - CONTEL - NORTH CAROLINA GTE SO - NORTH CAROLINA	NC NC	306,930	232,067	74,863	24.39%
SPRINT CAROLINA TEL & TEL OF NC	NC NC	627,514 2,106,709	479,586 1,561,768	147,928 544,940	23.57% 25.87%
SPRINT CANCEINA TEE & TEE OF NO SPRINT CENTEL OF NORTH CAROLINA	NC	461,823	353,730	108,092	23.41%
US WEST NORTH DAKOTA	ND	493,370	322,218	171,152	34.69%
SBC - AMERITECH - OHIO BELL	ОН	6,399,162	4,752,211	1,646,952	25.74%
CINCINNATI BELL TELEPHONE CO OHIO	ОН	1,384,523	1,083,592	300,932	21.74%
ALLTEL - WESTERN RESERVE - OHIO	ОН	375,486	284,100	91,387	24.34%
GTE - NO - OHIO	OH	1,774,587	1,369,161	405,426	22.85%
SPRINT UTC OF OHIO	OH	1,273,222	949,771	323,451	25.40%
GTE SW - OKLAHOMA	OK	289,875	219,034	70,840	24.44%
SBC - SOUTHWESTERN BELL - OKLAHOMA GTE NW - OREGON	OK OR	3,078,143	2,239,311 724,292	838,832 251,567	27.25% 25.78%
SPRINT UTC OF THE NW - OREGON	OR	975,859 179,060	131,320	47,740	26.66%
U S WEST OREGON	OR	2,564,090	1,820,124	743,969	29.01%
ALLTEL - PENNSYLVANIA	PA	452,519	348,292	104,227	23.03%
BELL ATLANTIC OF PENNSYLVANIA	PA	10,484,004	7,461,271	3,022,733	28.83%
GTE NO - CONTEL - PENNSYLANIA	PA	105,094	81,234	23,860	22.70%
GTE NO - CONTEL - QUAKER STATE	PA	88,901	62,723	26,178	29.45%
GTE NO - PENNSYLVANIA	PA	1,070,059	824,062	245,997	22.99%
SPRINT UTC OF PENNSYLVANIA	PA PR	730,883	555,707	175,176	23.97%
GTE - PUERTO RICO TEL CO GTE - PUERTO RICO TEL CO - CENTRAL	PR	329,097 2,801,753	247,769 2,099,194	81,328 702,559	24.71% 25.08%
BELL ATLANTIC - NEW ENGLAND - RI	RI	1,034,521	738,684	295,838	28.60%
BELLSOUTH - SOUTH CAROLINA	SC	3,142,399	2,340,365	802,032	25.52%
GTE SO - CONTEL - SOUTH CAROLINA	SC	48,272	33,171	15,101	31.28%
GTE SO - CAROLINA	SC	413,845	311,510	102,335	24.73%
U S WEST SOUTH DAKOTA	SD	609,963	409,100	200,860	32.93%
BELLSOUTH - TENNESSEE	TN	5,182,912	3,840,181	1,342,732	25.91%
SPRINT UTC SE - TENNESSEE	TN	461,828	350,869	110,959	24.03%
GTE SW - CONTEL - TEXAS	TX	699,542	546,166	153,376	21.93%
GTE SW - TEXAS	TX	4,232,190	3,201,192	1,030,998	24.36%
SBC - SOUTHWESTERN BELL - TEXAS SPRINT CENTEL OF TEXAS	TX TX	19,488,534 441,778	13,962,410 337,691	5,526,124 104,087	28.36% 23.56%
SPRINT UTC OF TEXAS	TX	405,899	309,317	96,583	23.79%
U S WEST UTAH	UT	2,301,012	1,626,382	674,631	29.32%
BELL ATLANTIC - NEW ENGLAND - VT	VT	860,275	603,056	257,219	29.90%
BELL ATLANTIC - VIRGINIA	VA	6,432,343	4,535,754	1,896,589	29.49%
GTE SO - CONTEL - VIRGINIA	VA	1,138,628	851,581	287,046	25.21%
GTE SO - VIRGINIA	VA	91,203	68,063	23,140	25.37%
SPRINT CENTEL OF VIRGINIA	VA	632,078	482,663	149,415	23.64%
SPRINT UTC SE - VIRGINIA	VA	215,101	159,167	55,934	26.00%
GTE NW - CONTEL - WASHINGTON GTE NW - WASHINGTON	WA WA	219,135	171,422 1 495 523	47,714 427,815	21.77% 22.24%
SPRINT UTC OF THE NW - WA	WA	1,923,338 176,610	1,495,523 133,549	427,815 43,060	24.38%
US WEST WASHINGTON	WA	4,887,424	3,580,806	1,306,617	26.73%
BELL ATLANTIC - WEST VIRGINIA	WV	1,862,104	1,353,014	509,090	27.34%
SBC - AMERITECH - WISCONSIN BELL	WI	2,999,886	2,205,526	794,360	26.48%
GTE NO - WISCONSIN	WI	1,190,484	914,214	276,269	23.21%
US WEST WYOMING	WY	739,965	510,583	229,385	31.00%

## TABLE 11.13 TOTAL OTHER INVESTMENT (\$000) -- 1999

STUDY AREA	State Code	Subject to Separations	Intrastate	Interstate	Percent Interstate
ALL REPORTING LOCAL EXCHANGE COS.		\$2,724,680	\$1,184,079	\$2,550,599	93.61%
BELL OPERATING COS.		1,414,642	131,876	1,525,453	107.83%
OTHER REPORTING LOCAL EXCHANGE COS.		1,310,038	1,052,203	1,025,146	78.25%
BELLSOUTH - ALABAMA	AL	(128,781)	(147,277)	25,420	-19.74%
GTE CONTEL SO - ALABAMA	AL	1,858	1,432	1,526	82.13%
GTE SO - ALABAMA	AL	1,424	1,074	3,368	236.52%
GTE CONTEL - ARIZONA	AZ	608	360	320	52.63%
U S WEST ARIZONA	AZ	178,475	130,892	57,769	32.37%
GTE SW - ARKANSAS	AR	408	305	1,764	432.35%
SBC - SOUTHWESTERN BELL - ARKANSAS GTE CALIFORNIA	AR CA	87,195 293,256	82,718 273,806	(2,215) 190,328	-2.54% 64.90%
GTE CALIFORNIA GTE CONTEL - CALIFORNIA	CA	17,526	14,526	3,844	21.93%
GTE NW - WEST COAST OF CA	CA	327	226	396	121.10%
SBC - PACIFIC BELL - CALIFORNIA	CA	933,663	776,325	(1,158)	-0.12%
U S WEST COLORADO	CO	276,226	200,802	90,736	32.85%
SBC - SOUTHERN NEW ENGLAND TEL CT	CT	123,086	105,122	31,350	25.47%
BELL ATLANTIC - DELAWARE	DE	21,764	19,257	2,304	10.59%
BELL ATLANTIC - DISTRICT OF COLUMBIA	DC	(36,232)	(44,105)	13,827	-38.16%
BELLSOUTH - FLORIDA	FL	120,187	75,339	78,071	64.96%
GTE FLORIDA	FL	35,773	26,634	69,626	194.63%
SPRINT FLORIDA	FL	84,570	64,152	42,477	50.23%
ALLTEL - GEORGIA	GA	22,665	17,239	6,667	29.42%
BELLSOUTH - GEORGIA	GA	(214,716)	(262,979)	70,710	-32.93%
GTE HAWAIIAN TELEPHONE	HI	10,278	7,851	54,780	532.98%
GTE NW - IDAHO	ID	8,764	8,146	4,696	53.58%
U S WEST IDAHO	ID	18,064	12,118	9,287	51.41%
U S WEST IDAHO SBC - AMERITECH - ILLINOIS BELL	ID IL	145 200,340	106	323	222.76%
GTE NO - CONTEL ILLINOIS	IL IL	200,340 3,506	183,723 2,675	89,193 5,165	44.52% 147.32%
GTE NO - ILLINOIS	IL	11,896	9,118	46,091	387.45%
GTE SO - ILLINOIS	IL	28,009	20,364	552	1.97%
SBC - AMERITECH - INDIANA BELL	IN	17,532	10,865	14,226	81.14%
GTE CONTEL SO - INDIANA	IN	3,047	2,204	124	4.07%
GTE NO - CONTEL INDIANA	IN	4,466	3,311	4,145	92.81%
GTE NO - INDIANA	IN	20,358	15,541	27,408	134.63%
SPRINT UTC OF INDIANA	IN	4,779	3,755	9,054	189.45%
GTE MD - CONTEL - IOWA	IA	1,031	734	740	71.77%
GTE MD - CONTEL SYSTEMS OF IOWA	IA	13,946	10,337	876	6.28%
GTE MD - IOWA	IA	835	635	2,880	344.91%
U S WEST IOWA	IA	27,235	18,820	10,817	39.72%
SBC - SOUTHWESTERN BELL - KANSAS	KS	79,694	67,018	(583)	-0.73%
BELLSOUTH - KENTUCKY CINCINNATI BELL TELEPHONE CO KENTUCKY	KY KY	(69,578)	(79,076)	17,520 970	-25.18% 23.92%
GTE SO - CONTEL - KENTUCKY	KY	4,056 1,600	3,032 1,215	2,282	142.63%
GTE SO - KENTUCKY	KY	6,358	4,801	17,124	269.33%
BELLSOUTH - LOUISIANA	LA	275,282	260,485	25,417	9.23%
BELL ATLANTIC - NEW ENGLAND - ME	ME	22,342	16,236	8,693	38.91%
BELL ATLANTIC - MARYLAND	MD	(152,307)	(176,618)	34,435	-22.61%
BELL ATLANTIC - NEW ENGLAND - MA	MA	250,734	170,577	89,800	35.81%
SBC - AMERITECH - MICHIGAN BELL	MI	62,630	50,591	42,666	68.12%
GTE CONTEL SO - MICHIGAN	MI	23,130	17,860	587	2.54%
GTE NO - MICHIGAN	MI	16,362	12,502	47,821	292.27%
U S WEST MINNESOTA	MN	108,137	77,896	44,745	41.38%
BELLSOUTH - MISSISSIPPI	MS	(67,051)	(75,778)	9,264	-13.82%
GTE MD - CONTEL OF EASTERN MO	MO	255	189	95	37.25%
GTE MD - CONTEL OF SYS MO	MO	603	463	417	69.15%
GTE MD - CONTEL MISSOURI	MO	5,295	4,068	5,261	99.36%
GTE MD - MISSOURI SBC - SOUTHWESTERN BELL - MISSOURI	MO MO	2,880 71,630	2,222	3,127	108.58%
SPRINT UTC OF MISSOURI	MO	71,630	55,787 (2,004)	4,367 12,018	6.10% 33383.33%
U S WEST MONTANA	MT	8,675	5,909	3,190	36.77%
ALIANT TELECOMMUNICATIONS CO.	NE	10,473	7,752	3,755	35.85%
GTE MD - NEBRASKA	NE	740	564	1,131	152.84%
				.,	

### TABLE 11.13 TOTAL OTHER INVESTMENT (\$000) -- 1998

STUDY AREA	State Code	Subject to Separations	Intrastate	Interstate	Percent Interstate
GTE CONTEL NEVADA	NV	2,470	1,441	1,247	50.49%
SBC - NEVADA BELL	NV	30,076	25,421	5,551	18.46%
SPRINT CENTEL OF NEVADA	NV	40,286	30,928	14,945	37.10%
BELL ATLANTIC - NEW ENGLAND - NH	NH	38,211	25,928	12,451	32.58%
BELL ATLANTIC - NEW JERSEY	NJ	(808,184)	(849,932)	80,497	-9.96%
SPRINT UTC OF NEW JERSEY GTE SW - CONTEL - NEW MEXICO	NJ NM	7,861 1,806	5,921 1,284	6,319 989	80.38% 54.76%
GTE SW - NEW MEXICO	NM	3,260	2,175	1,928	59.14%
U S WEST NEW MEXICO	NM	33,425	23,789	14,870	44.49%
BELL ATLANTIC - NEW YORK	NY	573,107	388,203	217,970	38.03%
CITIZENS TELECOM RED HOOK	NY	1,677	1,110	567	33.81%
CITIZENS TELECOM UPSTATE	NY	26,165	19,697	6,467	24.72%
CITIZENS TELECOM W. COUNTIES	NY	3,791	2,676	1,115	29.41%
FRONTIER OF ROCHESTER ALLTEL - CAROLINA	NY NC	80,706 16,654	63,331 12,678	19,903 4,699	24.66% 28.22%
BELLSOUTH - NORTH CAROLINA	NC	70,959	52,417	34,287	48.32%
GTE SO - CONTEL - NORTH CAROLINA	NC	3,014	2,277	2,433	80.72%
GTE SO - NORTH CAROLINA	NC	6,542	4,976	8,072	123.39%
SPRINT CAROLINA TEL & TEL OF NC	NC	33,943	25,155	38,290	112.81%
SPRINT CENTEL OF NORTH CAROLINA	NC	4,630	3,543	1,013	21.88%
U S WEST NORTH DAKOTA	ND	7,041	4,590	5,287	75.09%
SBC - AMERITECH - OHIO BELL	OH	48,796	35,714	35,140	72.01%
CINCINNATI BELL TELEPHONE CO OHIO	OH	1,246	(3,252)	4,307	345.67%
ALLTEL - WESTERN RESERVE - OHIO GTE - NO - OHIO	OH OH	21,690 24,949	16,420 22,577	5,979 46,363	27.57% 185.83%
SPRINT UTC OF OHIO	OH	22,369	17,330	27,744	124.03%
GTE SW - OKLAHOMA	OK	798	598	2,128	266.67%
SBC - SOUTHWESTERN BELL - OKLAHOMA	OK	27,512	20,045	(6,789)	-24.68%
GTE NW - OREGON	OR	22,222	18,916	12,583	56.62%
SPRINT UTC OF THE NW - OREGON	OR	1,877	1,378	2,604	138.73%
U S WEST OREGON	OR	68,652	48,757	34,731	50.59%
ALLTEL - PENNSYLVANIA	PA	24,037	18,426	6,446	26.82%
BELL ATLANTIC OF PENNSYLVANIA GTE NO - CONTEL - PENNSYLANIA	PA PA	(449,471) 352	(489,016) 269	44,137 3,023	-9.82% 858.81%
GTE NO - CONTEL - QUAKER STATE	PA	547	390	649	118.65%
GTE NO - PENNSYLVANIA	PA	4,855	3,734	33,545	690.94%
SPRINT UTC OF PENNSYLVANIA	PA	10,595	8,144	11,546	108.98%
GTE - PUERTO RICO TEL CO	PR	8,355	6,290	3,588	42.94%
GTE - PUERTO RICO TEL CO - CENTRAL	PR	132,579	99,307	44,276	33.40%
BELL ATLANTIC - NEW ENGLAND - RI	RI	27,229	19,429	10,328	37.93%
BELLSOUTH - SOUTH CAROLINA GTE SO - CONTEL - SOUTH CAROLINA	SC SC	(89,840)	(100,298)	17,046	-18.97% 200.00%
GTE SO - CONTEL - SOUTH CAROLINA GTE SO - CAROLINA	SC	343 2,466	239 1,613	686 3,724	200.00% 151.01%
U.S. WEST SOUTH DAKOTA	SD	16,077	10,781	6,684	41.57%
BELLSOUTH - TENNESSEE	TN	(241,854)	(254,540)	20,338	-8.41%
SPRINT UTC SE - TENNESSEE	TN	3,841	2,417	6,209	161.65%
GTE SW - CONTEL - TEXAS	TX	17,317	13,499	4,185	24.17%
GTE SW - TEXAS	TX	44,750	36,464	47,566	106.29%
SBC - SOUTHWESTERN BELL - TEXAS	TX	79,408	(29,577)	41,565	52.34%
SPRINT CENTEL OF TEXAS	TX	10,081	7,797	3,181	31.55%
SPRINT UTC OF TEXAS US WEST UTAH	TX UT	8,081 72,956	6,142 51,549	8,038 29,110	99.47% 39.90%
BELL ATLANTIC - NEW ENGLAND - VT	VT	14,583	10,232	4,988	34.20%
BELL ATLANTIC - VIRGINIA	VA	(517,819)	(539,401)	33,259	-6.42%
GTE SO - CONTEL - VIRGINIA	VA	6,821	5,103	8,955	131.29%
GTE SO - VIRGINIA	VA	546	408	1,877	343.77%
SPRINT CENTEL OF VIRGINIA	VA	8,222	6,275	(1,272)	-15.47%
SPRINT UTC SE - VIRGINIA	VA	1,496	847	3,053	204.08%
GTE NW - CONTEL - WASHINGTON	WA	1,865	1,443	1,316	70.56%
GTE NW - WASHINGTON SPRINT UTC OF THE NW - WA	WA WA	37,440	32,619	25,311	67.60%
US WEST WASHINGTON	WA	1,992 134,515	1,503 98,581	2,610 58,838	131.02% 43.74%
BELL ATLANTIC - WEST VIRGINIA	WV	1,083	(5,006)	7,553	697.41%
SBC - AMERITECH - WISCONSIN BELL	WI	36,468	31,058	31,899	87.47%
GTE NO - WISCONSIN	WI	14,383	11,026	25,524	177.46%
U S WEST WYOMING	WY	8,063	5,582	5,328	66.08%
		1			

### Customer Response

Publication:	Monitoring	Report
		2000

You can help us provide the best possible information to the public by completing this form and returning it to the Industry Analysis Division of the FCC's Common Carrier Bureau.

1.	press current telecomm potential teleco business custome consultant, law other business c academic/student residential cust FCC employee other federal go state or local g Other (please spec	unications ommunications revaluating firm, lobbyi ustomer omer	carrie s carr g vend st	er ier dors/service o	options	_	
2.	Please rate the report:	Excellent	Good	Satisfactory	Poor	No opinion	
	Data accuracy Data presentation Timeliness of data Completeness of data Text clarity Completeness of text	(_) (_) (_) (_)	(_) (_) (_) (_)	(_) (_) (_) (_) (_)	(_) (_) (_) (_) (_) (_)	(_) (_) (_) (_) (_) (_)	
3.	Overall, how do you rate this report?  Excellent Good Satisfactory Poor No opinion						
		(_)	(_)	(_)	(_)	(_)	
4.	How can this report be i	mproved?					
5.	May we contact you to di Name: Telephone #:	scuss possib	ole im	mprovements?			
				tion in this Division at 2			
	Fax this response to			or		Mail this response to	
	202-418-0520					FCC/CCB/IAD 445 12 <sup>th</sup> St. SW Washington, DC 20554	