

Spatial modeling of vegetation dynamics after disturbance:

The vegetation dynamics scenario builder

Kathryn Thomas, Ph.D., U.S. Geological Survey, Flagstaff, Arizona Robert H. Webb Ph.D., U.S. Geological Survey, Tucson, Arizona Becci Dale Anderson U.S. Geological Survey, Flagstaff, Arizona

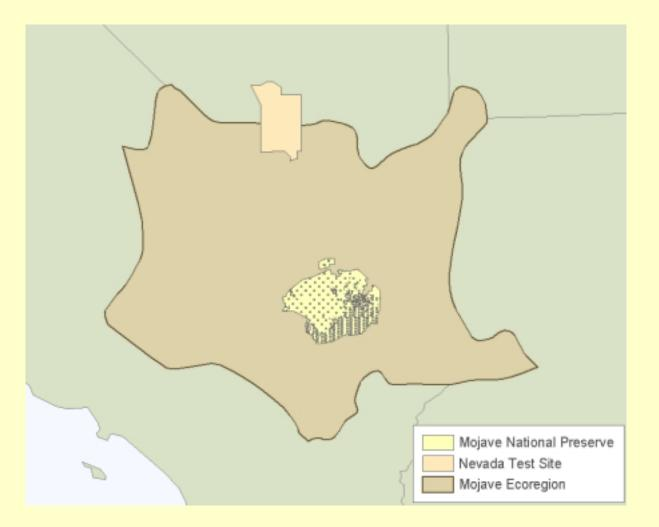


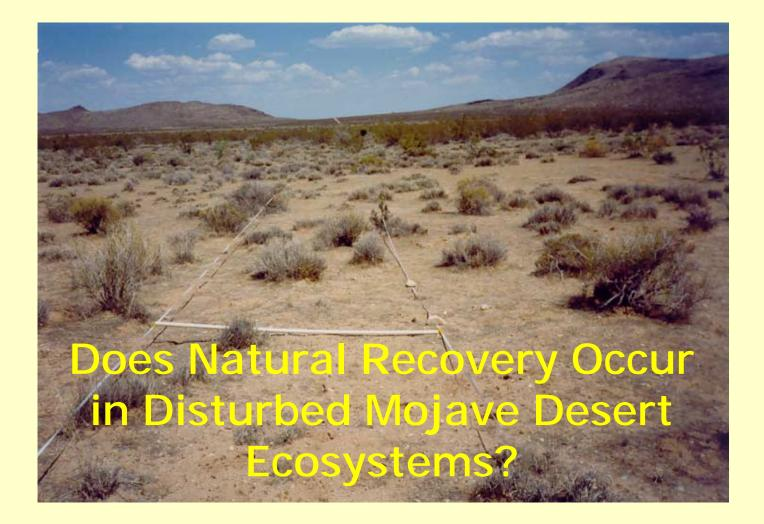
2003 Goal

 To develop spatially explicit scenarios of vegetation dynamics for the Nevada Test Site and Mojave National Preserve after severe disturbance based on measured recovery on dated sites



Mojave Ecoregion







Creosote Shrubland: Coaxil Cable Line



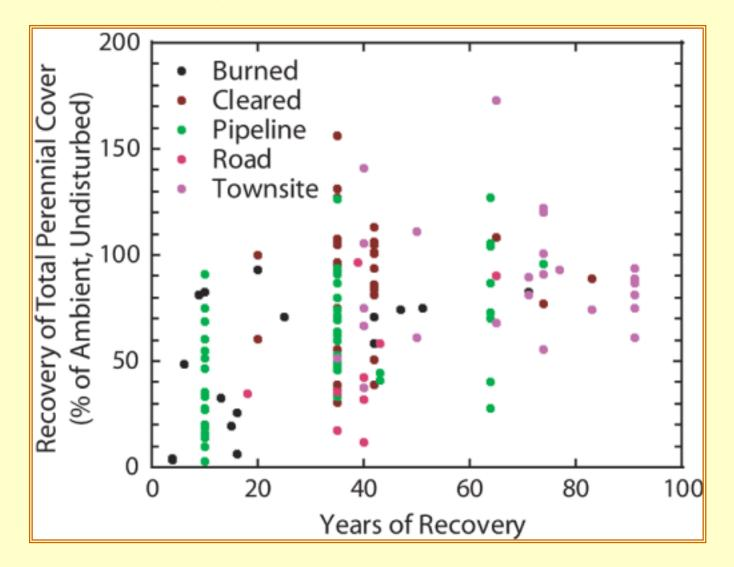


Recovery response

- Regeneration of cover, regardless of species
- Density of plants, regardless of species
- Reestablishment of initial species composition

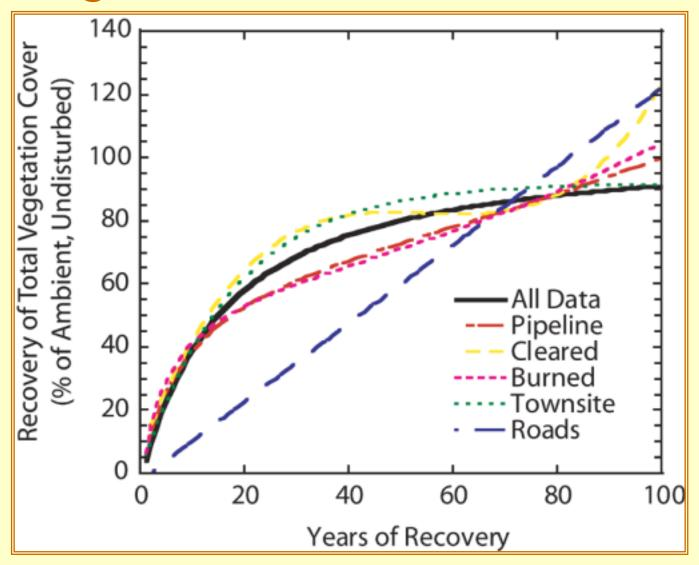


Recovery of Total Perennial Vegetation Cover (n = 134)



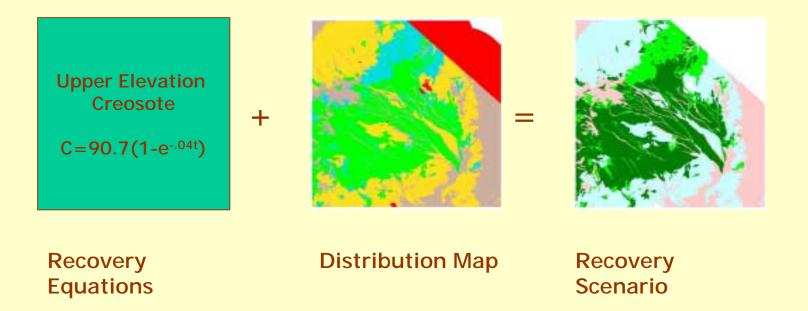


Recovery of Total Perennial Vegetation Cover (6 treatments, n=134)



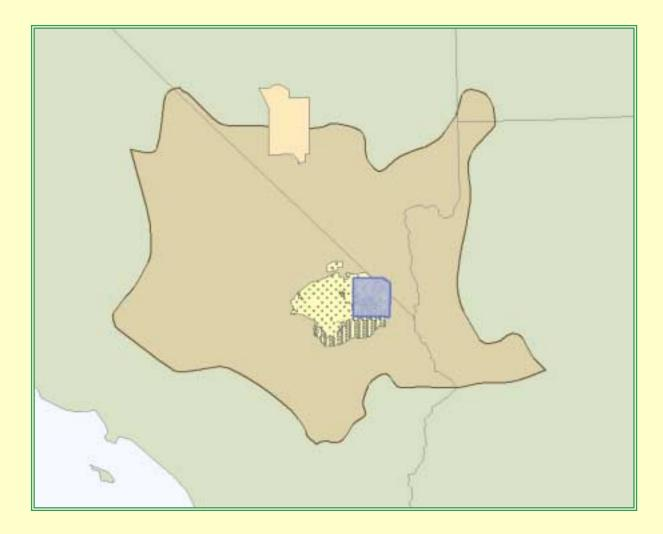


 Apply statistical descriptions of vegetation recovery in time to distribution maps of vegetation to create spatially explicit predictions of vegetation recovery



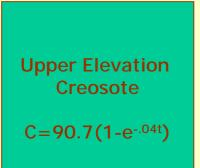


Pilot Area – Lanfair Valley



What do we predict the cover of vegetation will be 25 years after disturbance?





Recovery Equations


Equations for Recovery of Cover

Upper Elevation Creosote Cover = 90.73(1-exp^(-.04t))

Mixed Mojave Shrub Cover = 98.42(1-exp^(-.04t))

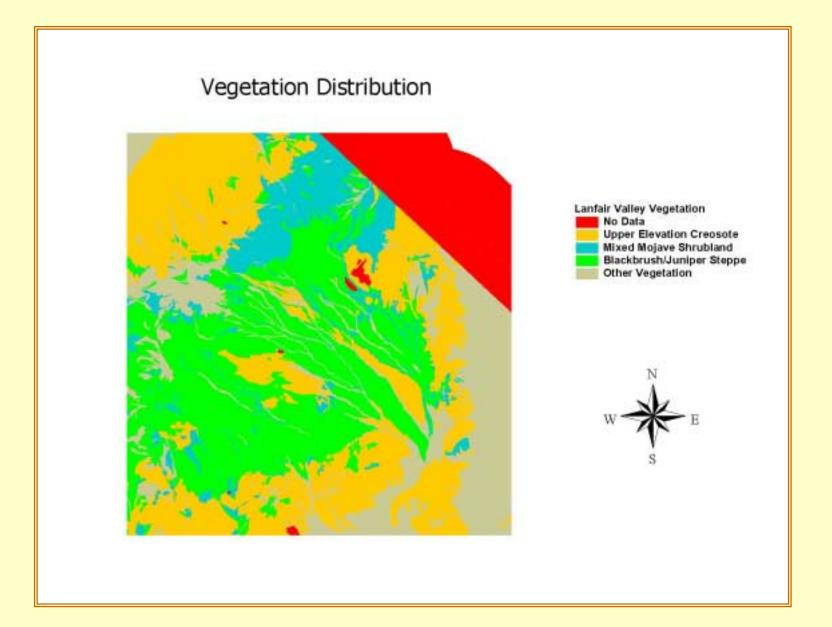
Blackbrush & Blackbrush Juniper Cover = 65.28(1-exp^(-.12t))



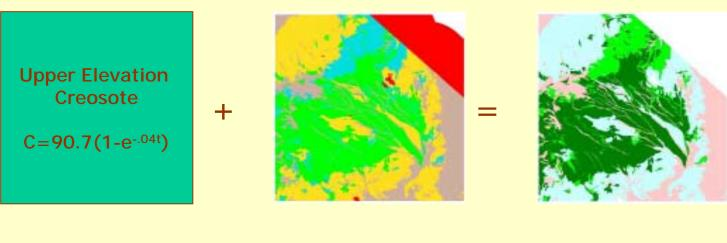


Recovery Equations

Distribution Map

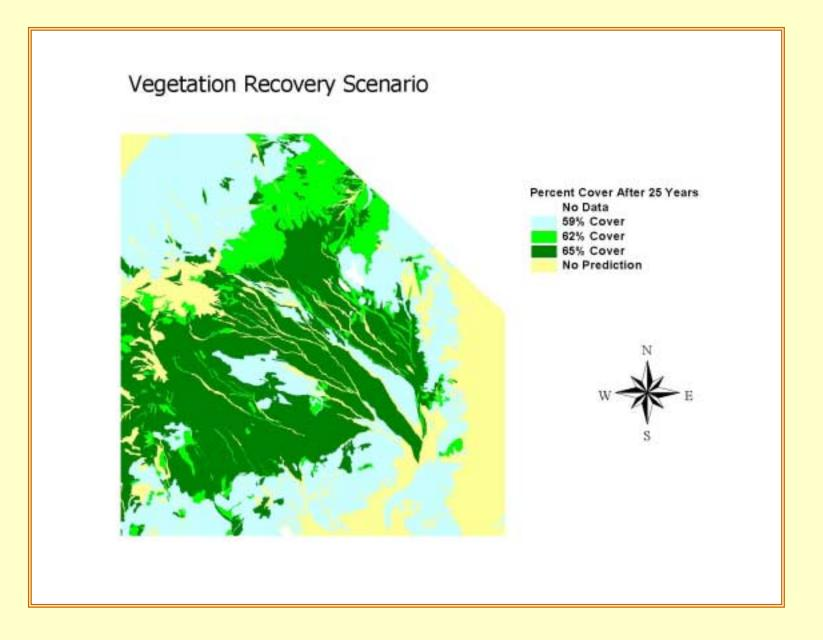






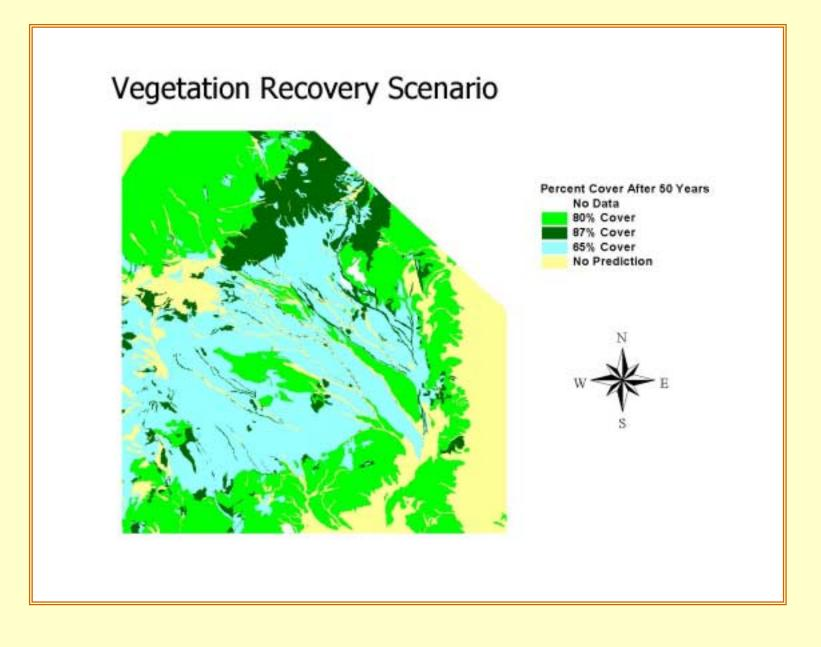
Recovery Equations **Distribution Map**

Recovery Scenario





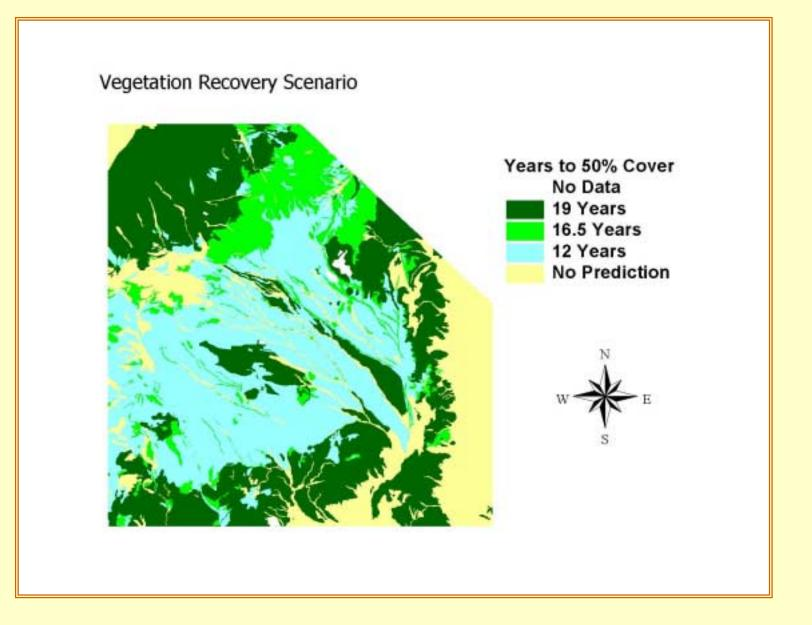
What do we predict the cover of vegetation will be 50 years after disturbance?





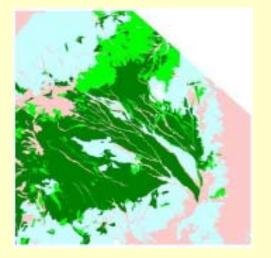
How many years will it take for cover to be 50% of ambient vegetation?

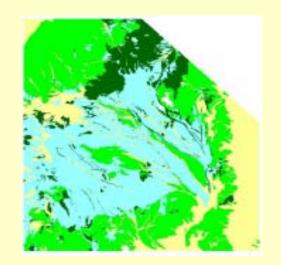







Lessons Learned







Cover after 25 Years

Cover after 50 Years



Recovery Questions

- How does size of disturbance influence recovery?
- Is the number of wet/dry periods a better indicator of recovery than simple years passed?
- How does soils compaction influence recovery?
- Does the same vegetation type or species show different recovery rates depending on location surficial geology?



Modeling Questions

- Does scaling up from plots to landscapes influence the scenario predictions?
- How do we express uncertainty in the model?
- How do we verify predicted changes?





What's Next?

- Expand the pilot project to the entire Mojave National Preserve and Nevada Test Site
- Identify 'gaps' in our information input into the vegetation dynamics scenario builder
- Further develop the functionality of the vegetation dynamics scenario builder



