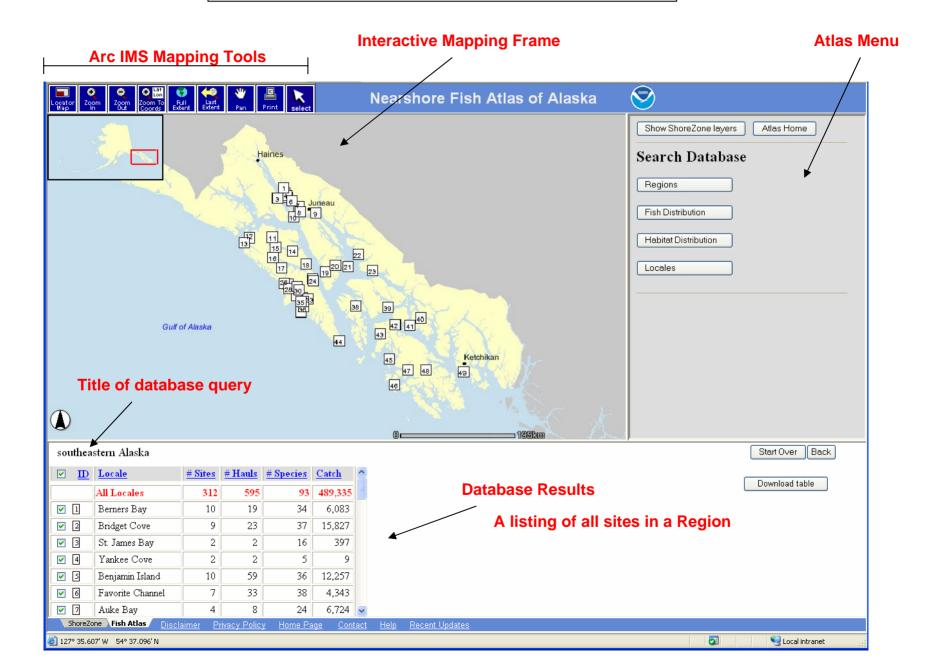
#### **How to Use the Online Nearshore Fish Atlas**

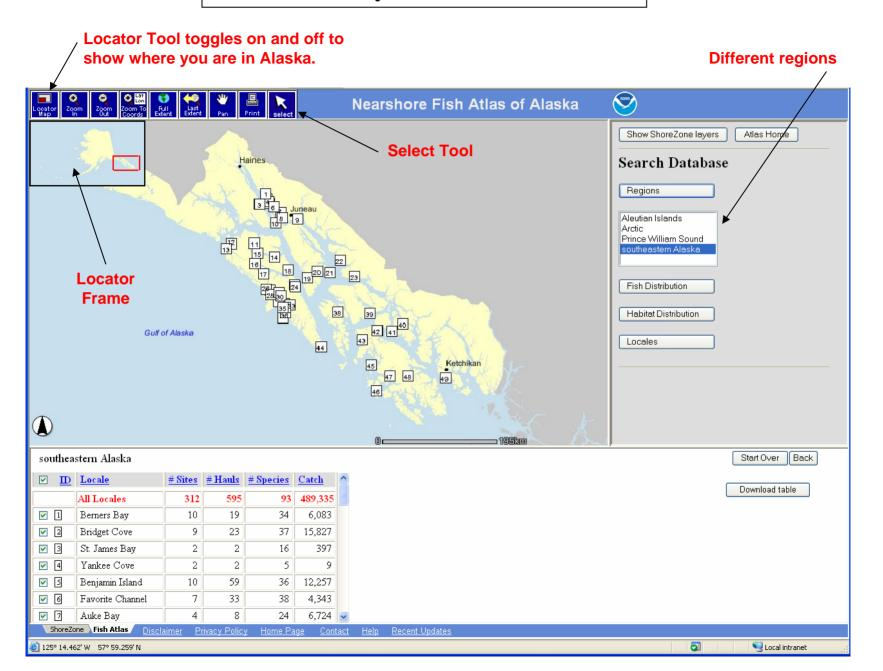
http://www.fakr.noaa.gov/habitat/fishatlas/



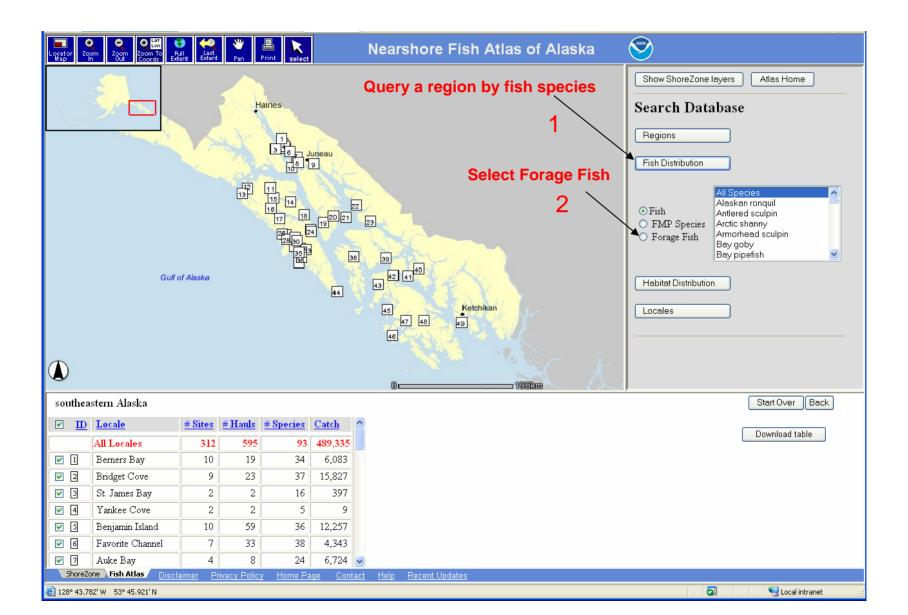
Click on southeastern Alaska Region

### **Know Your Way Around the Atlas Desktop**



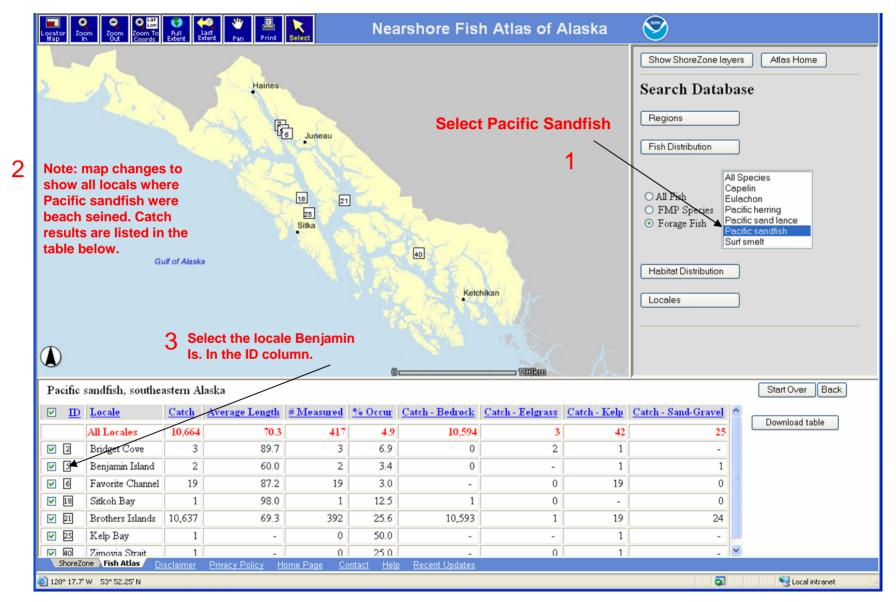


**Query:** Where were Pacific sandfish caught in southeastern Alaska?



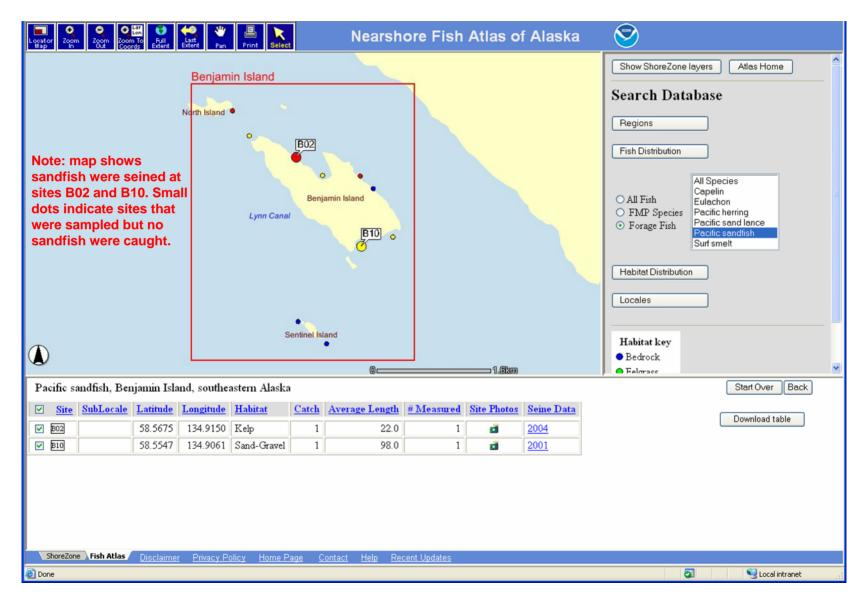
**Query:** Where were Pacific sandfish caught in southeastern Alaska?

Result: 10,664 sandfish were caught at 7 locales.



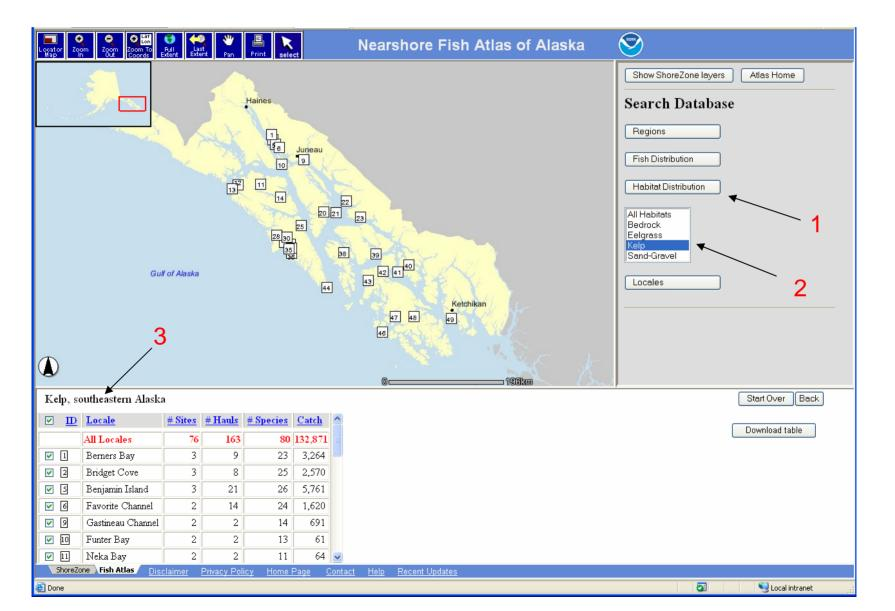
**Query:** Where were Pacific sandfish caught at Benjamin Is.?

Result: Two sites.



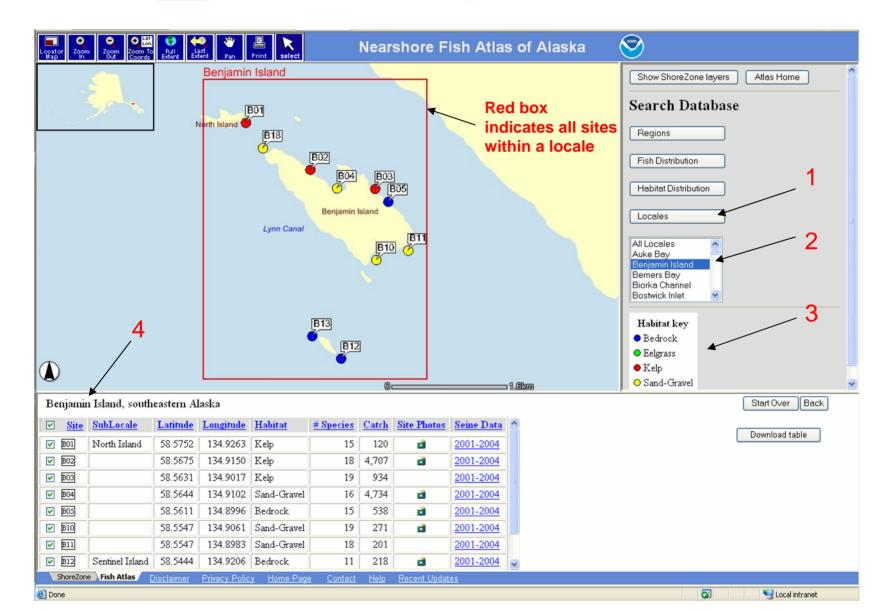
**Query:** What locales had kelp beds beach seined in southeastern Alaska?

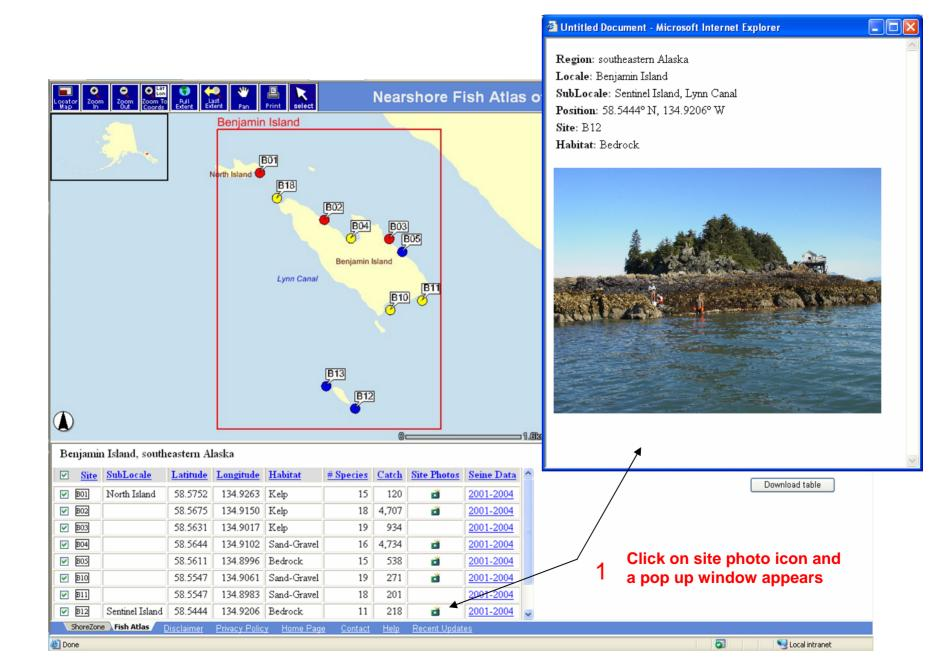
Result: 33 Locales in southeastern Alaska, see database table below



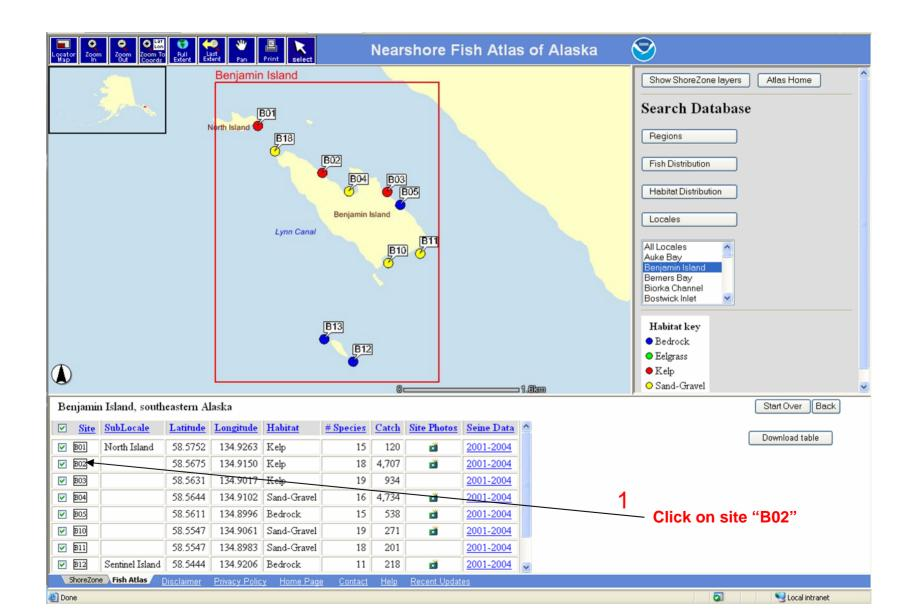
**Query:** What sites and habitats were sampled at the locale Benjamin Is.?

Result: 10 Sites, 3 different habitat types, see database table below



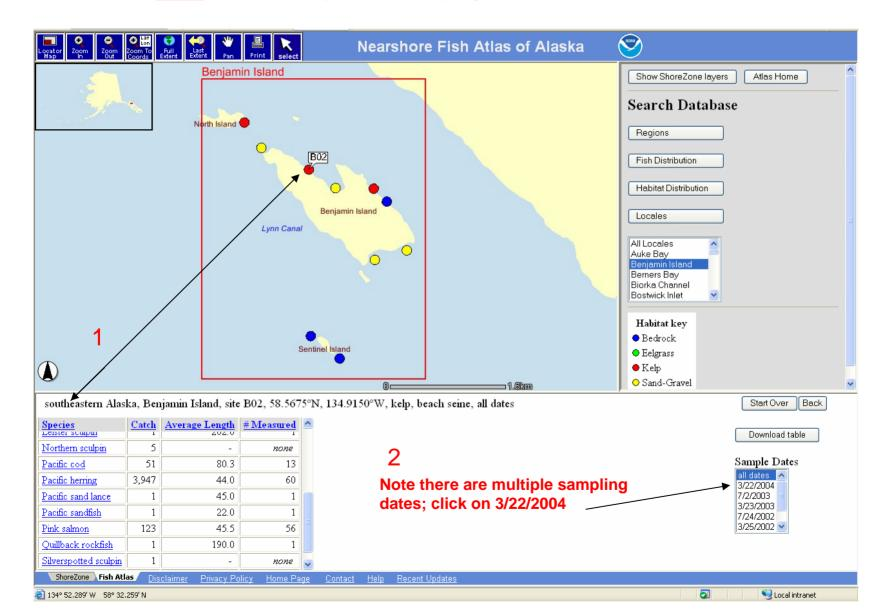


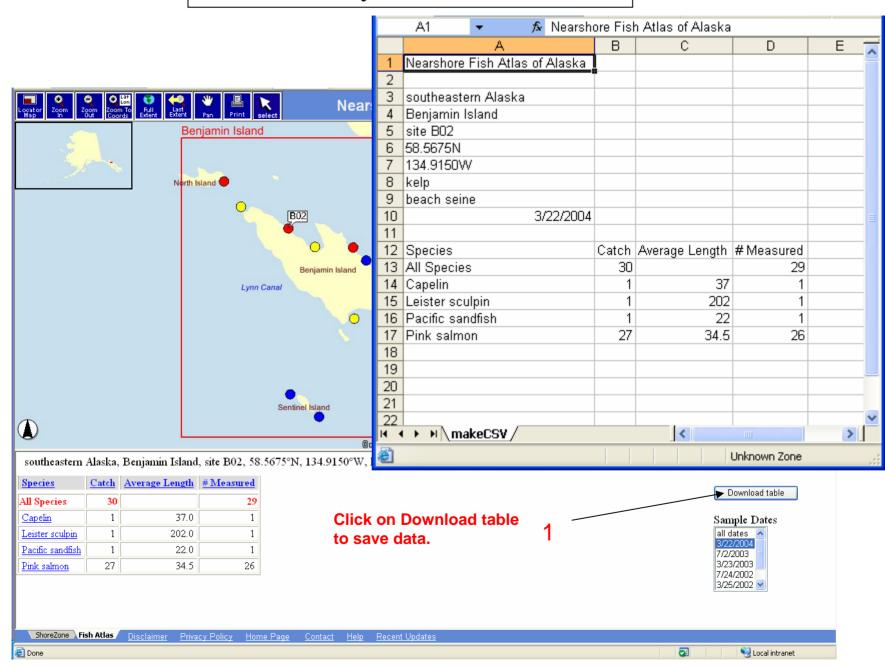
**Query:** What was caught at site B02?

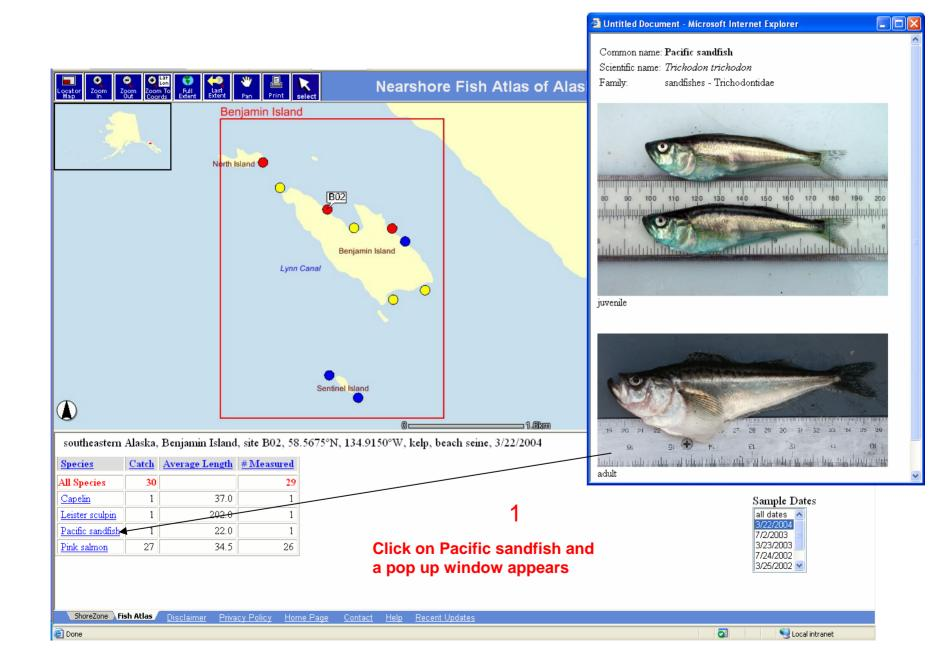


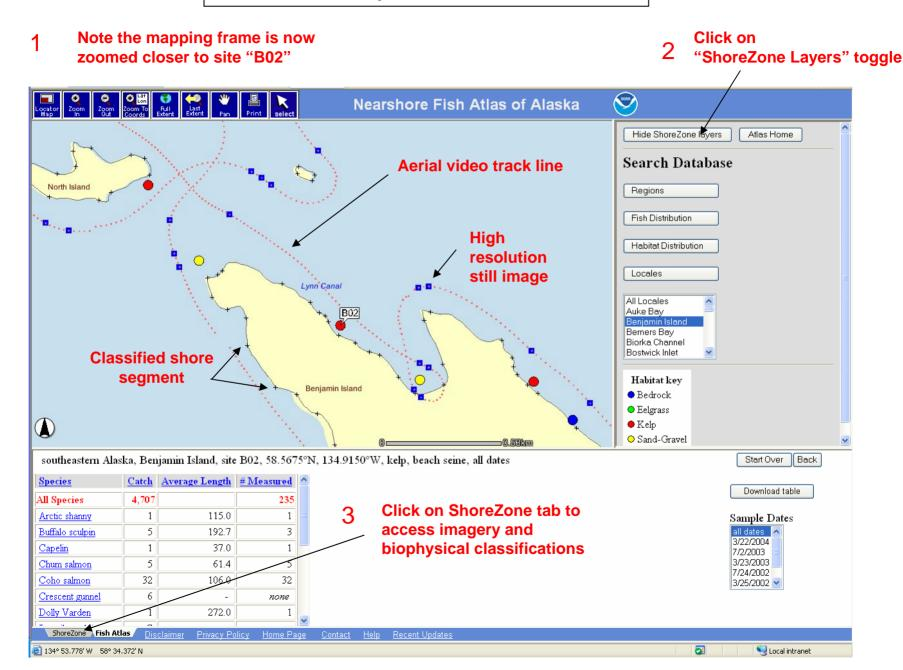
**Query:** What was caught at site B02?

Result: A list of species and sampling dates for this site



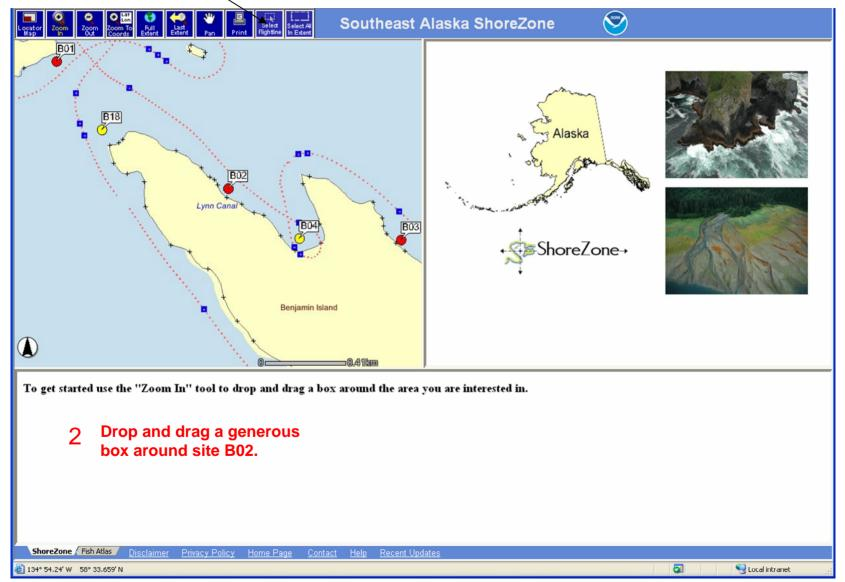




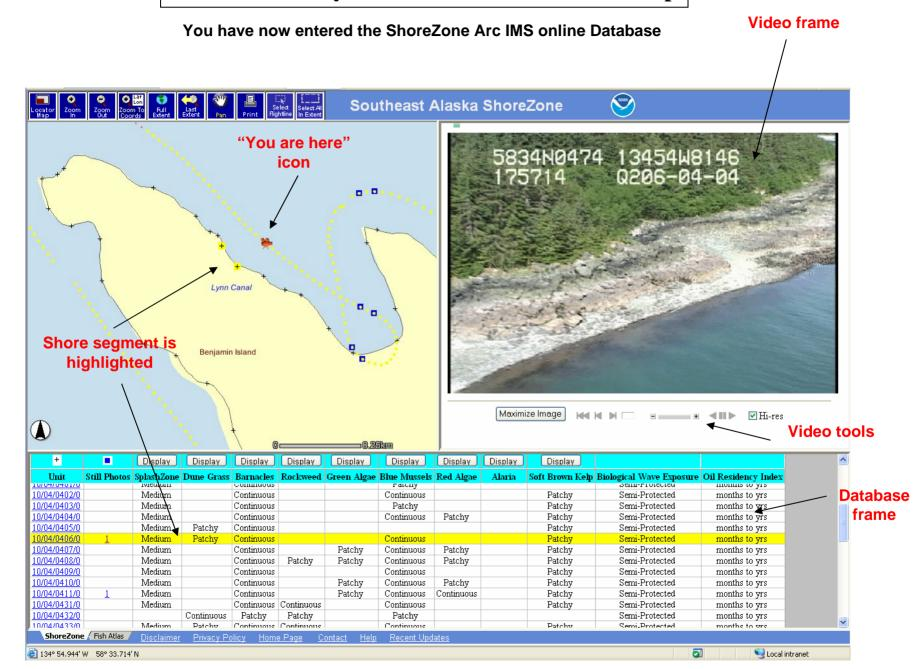


You are now entering the ShoreZone ArcIMS site.

Click on Select tool to activate video frame



### **Know Your Way Around the ShoreZone Desktop**



### **Know Your Way Around the ShoreZone Desktop**

