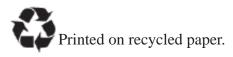


April 7, 2009







United States Department of the Interior

BUREAU OF LAND MANAGEMENT

Wyoming State Office 5353 Yellowstone Road Cheyenne, Wyoming 82009 P.O. Box 1828 Cheyenne, Wyoming 82003-1828 http://www.blm.gov/wy/

February 20, 2009

Notice of Competitive Oil and Gas Lease Sale

We wish to announce that in accordance with 43 CFR Part 3120, we will offer for competitive sale certain land in the States of Wyoming and Nebraska for Federal oil and gas leasing. This notice describes-

- The time and place of the sale;
- How the sale will be conducted;
- How to participate in the bidding process;
- The sale process;
- How long the sale will last;
- The conditions of the sale;
- How to file a noncompetitive offer after the sale;
- How to file a presale noncompetitive offer; and
- How to file a protest for land offered in this Notice.

Beginning on page 1 of this Notice is a list of the land we are offering at this sale. The land is described by parcel number and legal land description. They are listed in Range and Township order by state and land type and will be offered in that sequence. Below each parcel we have included any stipulations, lease notices, special conditions, or restrictions that will be made a part of the lease at the time we issue it. We have also identified those parcels where the United States owns less than 100 percent interest in the oil and gas mineral rights, have pending presale noncompetitive offers to lease, and are not available for noncompetitive offers to lease if they receive no bid at this sale. For your convenience, we are also including copies of the stipulations, lease notices, etc. affecting the parcels in this sale.

Both this Sale Notice and the results list will be available on our public Internet site at: http://www.blm.gov/wy. This Notice also is available on the BLM home page at: http://www.blm.gov.

Oil and gas forms are available on the Internet at: www.blm.gov/blmforms.

Information regarding leasing of Federal minerals overlain with private surface, referred to as "Split Estate", is available at the following Washington Office website. A Split Estate brochure

is available at this site. The brochure outlines the rights, responsibilities, and opportunities of private surface owners and oil and gas operators in the planning, lease sale, permitting/development, and operations/production phases of the oil and gas program: http://www.blm.gov/bmp/Split_Estate.htm.

When and where will the sale take place?

When: The competitive sale will begin at 8:00 a.m. on Tuesday, April 7, 2009. The sale

room and receiving room will open one hour earlier so you can register and get

your bidding number.

Where: We will hold the sale at the Holiday Inn, Convention Center, 204 West Fox Farm

Road (I-80 and US85), Cheyenne, Wyoming. A block of rooms at the rate of \$70.00 for single occupancy and \$80.00 for double occupancy has been reserved for sale participants at the Holiday Inn. For room reservations, contact the Holiday Inn at (307) 638-4466. When making room reservations, please state that

you are attending the BLM Oil and Gas Auction.

Access: The sale room is accessible to persons with disabilities. If you need an auxiliary

aid or service to participate in the sale, such as sign language interpreter or materials in an alternate format, contact Sue Moberley at (307) 775-6175 or

JoAnne Best at (307) 775-6253 by March 24, 2009.

How will the sale be conducted?

The sale will be conducted by oral auction. You must make your bids verbally. The winning bid is the highest verbal bid equal to or exceeding the national minimum acceptable bid.

How do I participate in the bidding process?

To participate in the bidding process, you must fill out a registration form identifying the lessee's name and address that will be shown on the lease form and get a bidder number. If you are bidding for more than one party, you must register and obtain a separate bidder number for each company or individual you represent. We will begin registering bidders at 7:00 a.m. on the day of the sale in the receiving room. You must display your bidder number to the auctioneer when you make a bid.

When you register to bid, you will be asked to sign a statement that your bid is a good faith intention to acquire an oil and gas lease and that you understand that any winning bid will constitute a legally binding commitment to accept the lease and pay monies owed, whether or not a lease is subsequently issued. Further, you will acknowledge that you understand it is a crime under 18 U.S.C. 1001 and 43 U.S.C. 1212 to knowingly and willfully make any false, fictitious or fraudulent statements or representations regarding your bidder registration and intent to bid, accept a lease and pay monies owed.

What is the sale process?

Starting at 8:00 a.m. on the day of the sale-

- The auctioneer will offer the parcels in the order they are shown in this Notice, beginning on page 1;
- All bids are on a per-acre basis for the entire acreage in the parcel; and
- The decision of the auctioneer is final. However, if you believe the auctioneer has made an error or not acknowledged your bid, you must immediately make your concerns known to the auctioneer. Once the auctioneer has opened the bidding on the next parcel available for an oil and gas lease, the decisions made on the previous parcels offered are final.

The minimum bid BLM can accept is \$2 per acre or fraction of an acre. If a parcel contains fractional acreage, round it up to the next whole acre. For example, a parcel of 100.51 acres requires a minimum bid of \$202 (\$2 x 101 acres).

How long will the sale last?

We begin the sale at 8:00 a.m. and it continues until all of the parcels in this Notice have been offered. The length of the sale depends on the number of parcels we are offering and the pace of the bidding. We usually take a 15-minute break at 9:30 a.m. to give you a chance to stretch, get refreshments or make phone calls. Normally, the sale is done by noon. However, there are times when the sale goes into the afternoon. When that happens, we will take a lunch break.

What conditions apply to the lease sale?

- Parcel withdrawal or sale cancellation: We reserve the right to withdraw any or all parcels before the sale begins. If we withdraw a parcel(s), and time permits, we will post a notice in the Wyoming State Office Public Room before the day of the sale. We will announce withdrawn parcels before beginning the sale. If we cancel the sale, we will notify you as soon as possible.
- Fractional interests: If the United States owns less than 100 percent of the oil and gas mineral interest for the land in a parcel we will show that information with the parcel. When we issue the lease, it will be for the percentage or fraction of interest the United States owns. However, you must calculate your bonus bid and advance rental payment on the gross acreage in the parcel, not the United States net interest. For example, if a parcel contains 200 acres and the United States owns 50 percent of the oil and gas mineral interest, the minimum bonus bid will be \$400 (\$2 X 200 acres) and the advance annual rental will be \$300 (\$1.50 X 200 acres) for the first 5-years and \$400 (\$2 X 200 acres) for the remainder of the lease term. Conversely, your chargeable acreage and royalty on production will be calculated on the United States net oil and gas mineral interest.
- Payment due on the day of the sale: You cannot withdraw a bid. Your bid is a legally binding contract. For each parcel you are the successful high bidder, you must pay the

minimum bonus bid of \$2 per acre or fraction of an acre; the first years' advance annual rental of \$1.50 per acre or fraction of an acre; and a non-refundable administrative fee of \$140. These are monies you owe the United States, whether or not a lease is issued. You must make this payment in our receiving room at the sale site either during, or immediately following the sale.

The minimum monies owed the day of the sale for a winning bid are monies owed to the United States, whether or not a lease is issued. (43 CFR 3120.5-2(b) and 43 CFR 3120.5-3(a). If payment of minimum monies owed the day of the sale is not received by the date and time above, the Bureau of Land Management will issue a bill for the monies owed, and if payment is not received by the bill due date, the United States will pursue collection by all appropriate methods, and when appropriate issue late fees, civil penalties, interest, administrative charges and penalties on past due amounts. (See, e.g., Federal Claims Collection Act of 1966, as amended; Debt Collection Improvement Act of 1996; and 31 CFR 285.)

- Remaining payments: If your bonus bid was more than \$2 per acre or fraction of an acre and you didn't pay the full amount on the day of the sale, you must pay the balance of your bonus bid by 4:00 p.m. on April 21, 2009, which is the 10th working day following the sale. Payment must be made to the proper BLM office (CFR §3120.5-2(c)). If you do not pay in full by this date or if you make payment to any other office or entity other than the BLM Wyoming State Office (i.e. MMS), you lose the right to the lease and you will forfeit the money you paid on the day of the sale. If you forfeit a parcel, we may offer it at a later sale.
- Forms of payment: You may pay by personal check, certified check, money order, or credit card (Visa, MasterCard, American Express or Discover Card only). We cannot accept cash. If you plan to make your payment using a credit card, you should contact your bank prior to the sale and let them know you will be making a substantial charge against your account. Please note, we will not accept credit or debit card payments for an amount equal to or greater than \$100,000. We also will not accept aggregated smaller amounts to bypass this requirement. If you pay by check, please make your check payable to: Department of the Interior-BLM. If a check you have sent to us in the past has been returned for insufficient funds, we may ask that you give us a guaranteed payment, such as a certified check. If you pay by credit card and the transaction is refused, we will try to notify you early enough so that you can make other payment arrangements. However, we cannot grant you any extension of time to pay the money that is due the day of the sale.
- **Bid form:** On the day of the sale, if you are the successful bidder, you must give us a properly completed and signed competitive bid form (Form 3000-2, Oct. 1989, or later edition, copy included) with your payment. This form is a legally binding offer by the prospective lessee to accept a lease and all its terms and conditions. Once the form is signed, you cannot change it. We will not accept any bid form that has information crossed out or is otherwise altered.

Your completed bid form certifies that:

- (1) You and the prospective lessee are qualified to hold an oil and gas lease under our regulations at 43 CFR 3102.5-2; and
- (2) Both of you have complied with 18 U.S.C. 1860, a law that prohibits unlawful combinations, intimidation of and collusion among bidders.
- Federal acreage limitations: Qualified individuals, associations, or corporations may only participate in a competitive lease sale and purchase Federal oil and gas leases from this office if such purchase will not result in exceeding the State limit of 246,080 acres of public domain land and 246,080 acres of acquired land (30 U.S.C. 184(d)). For the purpose of chargeable acreage limitations, you are charged with your proportionate share of the lease acreage holdings of partnerships or corporations in which you own an interest greater than 10 percent. Lease acreage committed to a unit agreement, communitization agreement or development contract that you hold, own or control and acreage in leases for which royalty (including compensatory royalty or royalty-in-kind) was paid in the preceding calendar year is excluded from chargeability for acreage limitation purposes.

The acreage limitations and certification requirements apply for competitive oil and gas lease sales, noncompetitive lease offers, transfer of interest by assignment of record title or operating rights, and options to acquire interest in leases regardless of whether an individual, association, or corporation has received, under 43 CFR 3101.2-4, additional time to divest excess acreage acquired through merger or acquisition.

- Lease terms: A lease issued as a result of this sale will have a primary term of 10 years. It will continue beyond its primary term as long as oil or gas is produced in paying quantities on or for the benefit of the lease. Advance rental at \$1.50 per acre or fraction of an acre for the first 5 years (\$2 per acre after that) is due on or before the anniversary date each year until production begins. Once a lease is producing, you must pay a royalty of 12.5 percent of the value or the amount of production removed or sold from the lease. You will find other lease terms on our standard lease form (Form 3100-11, June 1988 or later edition, copy included).
- **Stipulations:** Stipulations are part of the lease and supersede any inconsistent provisions of the lease form.
- Lease Issuance: After we receive the bid form, all money due, and, if appropriate, your unit joinder information, we can issue the lease. Usually, a lease is effective the first day of the month following the month in which we sign it. If you want your lease to be effective the first day of the month in which we sign it, you must ask us in writing to do this. We have to receive your request before we sign the lease.
- **Legal Land Descriptions:** We prepared this Notice with land status information from our Legacy Rehost 2000 (LR2000) case recordation system. We are providing you with the following information to assist you in understanding the legal descriptions given for each parcel:

- Township and range contains additional zeros. For example, T. 37 N., R. 62 W., is shown as, T.0370N, R.0620W (additional zeros underlined).
- Section numbers contain additional leading zeros. For example, section 4 is shown as Sec. 004.
- Lots, aliquot parts, tracts, and exceptions to survey for each section are described separately.
- Railroad rights-of-way exclusions are described as to only the land affected.
- LR2000 will code a ½ township as a 2 in the database. This 2 will appear as the last digit in the number. For example, T. 14½ N., will appear as T.0142N.
- **Cellular Phone Usage:** You are restricted from using cellular phones in the sale room during the oral auction. You must confine your cellular phone usage to the hallway or terrace area outside the sale room when the auction is taking place.
- Other Conditions of the Sale: At the time the sale begins, we will make any rules regarding sale procedures that we feel are necessary for the proper conduct of the sale.

NONCOMPETITIVE OFFERS TO LEASE

What parcels are available for noncompetitive offers to lease?

Unless stated in this Notice, parcels that do not receive a bid at the competitive sale are available for noncompetitive offers to lease beginning the first business day following the day of the sale. If not withdrawn, these parcels are available for noncompetitive offers to lease for a period of two years following the day of the sale.

How do I file a noncompetitive offer to lease after the sale?

If you want to file a noncompetitive offer to lease on an unsold parcel, you must give us-

- Three copies of form 3100-11, *Offer to Lease and Lease for Oil and Gas* properly completed and signed. (**Note: Computer generated forms are available on the Internet at: http://www.blm.gov/blmforms**). You must describe the land in your offer as specified in our regulations at 43 CFR §3110.5; and
- Your payment for the total of the \$365 filing fee and, except for noncompetitive future interest lease offers, the first year's advance rental computed at \$1.50 per acre or fraction of an acre. Remember to round up any fractional acreage when you calculate the rental amount.

For your convenience, a drop box will be available at the sale site on the day of the sale to receive your noncompetitive offers to lease. We consider all offers filed the day of a sale and the first business day after it, for any of the unsold parcels, to be filed as of 9:00 a.m. the first business day following the day of the sale. If a parcel receives more than one offer, we will hold a drawing to pick the winner (see 43 CFR 1822.17). We have identified those parcels that have pending presale offers. A noncompetitive presale offer to lease has priority over any other noncompetitive offer to lease filed after the sale.

How do I file a noncompetitive presale offer?

Under our regulations at 43 CFR 3110.1(a), you may file a noncompetitive presale offer to lease for land that-

- Is available; and
- Has not been under lease during the previous one-year period; or
- Has not been included in a competitive lease sale within the previous two-year period.

Your noncompetitive presale offer to lease must be filed prior to the official posting of this sale Notice. If your presale offer was timely filed, was complete and we do not receive a bid for the parcel that contains the land in your offer, it has priority over any other noncompetitive offer to lease for that parcel filed after the sale. Your presale offer to lease is your consent to the terms and conditions of the lease, including any additional stipulations. If you want to file a presale offer, follow the guidance listed above for filing a noncompetitive offer after the sale and the regulations at 43 CFR 3110.1(a).

When are the next competitive oil and gas lease sales scheduled?

We have tentatively scheduled our next four competitive lease sales for June 2, 2009, August 4, 2009, October 2, 2009 (Friday), and December 1, 2009.

How can I find out the results of this sale?

We will post the sale results in our Public Room. You can buy (\$5) a printed copy of the results list by contacting our Public Information Section at (307) 775-6256. Both this Sale Notice and the results list will be available on our public Internet site at: http://www.blm.gov/wy. This Notice also is available on the BLM home page at: http://www.blm.gov.

May I protest BLM's decision to offer the land in this Notice for lease?

Yes, under regulation 43 CFR 3120.1-3, you may protest the inclusion of a parcel listed in this sale notice. All protests must meet the following requirements:

- We must receive a protest no later than 4:00 p.m. local time on March 23, 2009, the 15th calendar day prior to the date of the sale. If our office is not open on the 15th day prior to the date of the sale, a protest received on the next day our office is open to the public will be considered timely filed. The protest must also include any statement of reasons to support the protest. We will dismiss a late-filed protest or a protest filed without a statement of reasons.
- A protest must state the interest of the protesting party in the matter.
- You may file a protest either by mail in hardcopy form or by telefax. You may not file a protest by electronic mail. A protest filed by fax must be sent to 307-775-6203. A protest sent to a fax number other than the fax number identified or a protest filed by electronic mail will be dismissed.
- If the party signing the protest is doing so on behalf of an association, partnership or corporation, the signing party must reveal the relationship between them. For example, unless an environmental group authorizes an individual member of its group to act for it, the individual cannot make a protest in the group's name.

If BLM receives a timely protest of a parcel advertised on this Sale Notice, how does it affect bidding on the parcel?

We will announce receipt of any protests at the beginning of the sale. We will also announce a decision to either withdraw the parcel or proceed with offering it at the sale.

If I am the high bidder at the sale for a protested parcel, when will BLM issue my lease?

We will make every effort to decide the protest within 60 days after the sale. We will issue no lease for a protested parcel until the State Director makes a decision on the protest. If the State Director denies the protest, we will issue your lease concurrently with that decision.

If I am the successful bidder of a protested parcel, may I withdraw my bid and receive a refund of my first year's rental and bonus bid?

No. In accordance with BLM regulations (43 CFR 3120.5-3) you may not withdraw your bid.

If BLM upholds the protest, how does that affect my competitive bid?

If we uphold a protest and withdraw the parcel from leasing, we will refund your first year's rental, bonus bid and administrative fee. If the decision upholding the protest results in additional stipulations, we will offer you an opportunity to accept or reject the lease with the additional stipulations prior to lease issuance. If you do not accept the additional stipulations, we will reject your bid and we will refund your first year's rental, bonus bid and administrative fee.

If BLM's decision to uphold the protest results in additional stipulations, may I appeal that decision?

Yes, you may. Note, an appeal from the State Director's decision must meet the requirements of Title 43 CFR §4.411 and Part 1840.

May I appeal BLM's decision to deny my protest?

Yes, you may. Note, an appeal from the State Director's decision must meet the requirements of Title 43 CFR §4.411 and Part 1840.

May I withdraw my bid if the protestor files an appeal?

No. If the protestor appeals our decision to deny the protest, you may not withdraw your bid. We will issue your lease concurrently with the decision to deny the protest. If resolution of the appeal results in lease cancellation, we will authorize refund of the bonus bid, rentals and administrative fee if—

- There is no evidence that the lessee(s) derived any benefit from possession of the lease during the time they held it; and,
- There is no indication of bad faith or other reasons not to refund the rental, bonus bid and administrative fee.


You may review the decision to offer the land for lease and the supporting National Environmental Policy Act documents in our Public Room. Our Public Room hours are from 9 a.m. to 4 p.m. Monday through Friday, except on Federal Holidays.

Whom should I contact if I have a question?

If you have questions on BLM stipulations, lease notices, etc., please contact the appropriate BLM Field Office for assistance. We have included a map that depicts the boundary of each of our Field Offices and a list of their addresses and telephone numbers. If you have questions on another surface management agency's stipulations or restrictions, etc., for parcels under their surface management jurisdiction, please contact Gene Zinkowich, Bureau of Reclamation, Great Plains Region, P.O. Box 36900, Billings, MT 59107-6900, (telephone number 406-247-7716). For general information about the competitive oil and gas lease sale process, this Notice, or to receive copies of the bid receipt and lease form, please contact **Sue Moberley at (307) 775-6175** or **JoAnne Best at (307) 775-6253.**

/s/ Julie L. Weaver

Julie L. Weaver Acting Chief, Branch of Fluid Minerals Adjudication



WY-0904-001 317.890 Acres

T.0170N, R.0650W, 06th PM, WY Sec. 030 LOTS 1,2; 030 NE,E2NW;

Laramie County
Rawlins FO
Stipulations:
Lease Notice No. 1

Lease Notice No. 1 Lease Notice No. 2

Lease Notice No. 3

Special Lease Stipulation

(1) The lease area may now or hereafter contain plants, animals, or their habitats determined to be threatened, endangered, or other special status species. BLM may recommend modifications to exploration and development proposals to further its conservation and management objective to avoid BLM-approved activity that will contribute to a need to list such a species or their habitat. BLM may require modifications to or disapprove proposed activity that is likely to result in jeopardy to the continued existence of a proposed or listed threatened or endangered species or result in the destruction or adverse modification of a designated or proposed critical habitat. BLM will not approve any ground-disturbing activity that may affect any such species or critical habitat until it completes its obligations under applicable requirements of the Endangered Species Act as amended, 16 U.S.C. § 1531 $\underline{\text{et}}$ $\underline{\text{seq.}}$, including completion of any required procedure for conference or consultation; (2) as mapped on the Rawlins Field Office GIS database; (3) protecting Gaura neomexicanna spp. coloradensis (Colorado butterfly plant); Species affected by water

depletions from the Platte River system.

```
WY-0904-002 2120.000 Acres
```

T.0410N, R.0650W, 06th PM, WY Sec. 015 S2NE, SE; 022 ALL;

028 N2, N2SW, SESW, SE;

033 ALL;

Niobrara and Weston Counties

Newcastle FO Stipulations:

Lease Notice No. 1

Lease Notice No. 2

Lease Notice No. 3

Special Lease Stipulation

CLS (1) Feb 1 to Jul 31; (2) as mapped on the Newcastle Field Office GIS database; (3) protecting nesting Raptors.

TLS (1) Mar 15 to Jul 15; (2) as mapped on the Newcastle Field Office GIS database; (3) protecting nesting Greater sage-grouse.

CSU (1) The lease area may now or hereafter contain plants, animals, or their habitats determined to be threatened, endangered, or other special status species. BLM may recommend modifications to exploration and development proposals to further its conservation and management objective to avoid BLM-approved activity that will contribute to a need to list such a species or their habitat. BLM may require modifications to or disapprove proposed activity that is likely to result in jeopardy to the continued existence of a proposed or listed threatened or endangered species or result in the destruction or adverse modification of a designated or proposed critical habitat. BLM will not approve any ground-disturbing activity that may affect any such species or critical habitat until it completes its obligations under applicable requirements of the Endangered Species Act as amended, 16 U.S.C. § 1531 $\underline{\text{et}}$ $\underline{\text{seq}}$., including completion of any required procedure for conference or consultation; (2) as mapped on the Newcastle Field Office/Niobrara County Oil and Gas Map Overlay System; (3) protecting Centrocercus urophasianus (Greater sage-grouse).

CSU (1) Surface occupancy or use may be restricted or prohibited if paleontological sites exist unless paleontological sites are avoided or the operator and surface managing agency arrive at an acceptable plan for mitigation of anticipated impacts; (2) as mapped on the Newcastle Field Office/Niobrara County Oil and Gas Map Overlay System; (3) protecting Lance Creek Fossil Area paleontological values.

WY-0904-003 680.000 Acres

Special Lease Stipulation TLS (1) Feb 1 to Jul 31; (2) as mapped on

Lease Notice No. 3

the Casper Field Office GIS database; (3) protecting nesting Raptors.

CSU (1) Surface occupancy or use within 1/4 mile of Class I and Class II waters may be restricted or prohibited unless the operator and surface managing agency arrive at an acceptable plan for mitigation of anticipated impacts; (2) as mapped on the Casper Field Office GIS database; (3) protecting Class I and Class II waters.

CSU (1) The lease area may now or hereafter contain plants, animals, or their habitats determined to be threatened, endangered, or other special status species. BLM may recommend modifications to exploration and development proposals to further its conservation and management objective to avoid BLM-approved activity that will contribute to a need to list such a species or their habitat. BLM may require modifications to or disapprove proposed activity that is likely to result in jeopardy to the continued existence of a proposed or listed threatened or endangered species or result in the destruction or adverse modification of a designated or proposed critical habitat. BLM will not approve any ground-disturbing activity that may affect any such species or critical habitat until it completes its obligations under applicable requirements of the Endangered Species Act as amended, 16 U.S.C. § 1531 $\underline{\text{et}}$ $\underline{\text{seq.}}$, including completion of any required procedure for conference or consultation; (2) as mapped on the Casper Field Office GIS database; (3) protecting Cynomys ludovicianus (Black-tailed prairie dog); Penstemon haydenii (Blowout penstemon); Spiranthes diluvialis (Ute ladies'-tresses); Species affected by water depletions from the

Platte River system.

WY-0904-004 1440.000 Acres

T.0410N, R.0660W, 06th PM, WY
Sec. 019 NESW,SE;
020 SW;
028 SW,E2SE;
029 N2NW,SWNW,S2;
030 E2,E2SW;
Niobrara and Weston Counties
Newcastle FO

Stipulations:

Lease Notice No. 1 Lease Notice No. 2

Lease Notice No. 3

Special Lease Stipulation

TLS (1) Feb 1 to Jul 31; (2) as mapped on the Newcastle Field Office GIS database; (3)

protecting nesting Raptors.

CSU (1) The lease area may now or hereafter contain plants, animals, or their habitats determined to be threatened, endangered, or other special status species. BLM may recommend modifications to exploration and development proposals to further its conservation and management objective to avoid BLM-approved activity that will contribute to a need to list such a species or their habitat. BLM may require modifications to or disapprove proposed activity that is likely to result in jeopardy to the continued existence of a proposed or listed threatened or endangered species or result in the destruction or adverse modification of a designated or proposed critical habitat. BLM will not approve any ground-disturbing activity that may affect any such species or critical habitat until it completes its obligations under applicable requirements of the Endangered Species Act as amended, 16 U.S.C. § 1531 et seq., including completion of any required procedure for conference or consultation; (2) as mapped on the Newcastle Field Office GIS database; (3) protecting

Spiranthes diluvialis (Ute ladies'-tresses).

WY-0904-005 160.000 Acres

T.0410N, R.0660W, 06th PM, WY Sec. 021 E2W2;

Weston County Newcastle FO

Stipulations:

Lease Notice No. 1

Lease Notice No. 2

Lease Notice No. 3

Special Lease Stipulation

TLS (1) Feb 1 to Jul 31; (2) as mapped on the Newcastle Field Office GIS database; (3) protecting nesting Raptors.

CSU (1) The lease area may now or hereafter contain plants, animals, or their habitats determined to be threatened, endangered, or other special status species. BLM may recommend modifications to exploration and development proposals to further its conservation and management objective to avoid BLM-approved activity that will contribute to a need to list such a species or their habitat. BLM may require modifications to or disapprove proposed activity that is likely to result in jeopardy to the continued existence of a proposed or listed threatened or endangered species or result in the destruction or adverse modification of a designated or proposed critical habitat. BLM will not approve any ground-disturbing activity that may affect any such species or critical habitat until it completes its obligations under applicable requirements of the Endangered Species Act as amended, 16 U.S.C. § 1531 et seq., including completion of any required procedure for conference or consultation; (2) as mapped on the Newcastle Field Office GIS database; (3) protecting

Spiranthes diluvialis (Ute ladies'-tresses).

```
WY-0904-006 1359.760 Acres
```

T.0410N, R.0660W, 06th PM, WY

Sec. 031 LOTS 1,2; 031 E2,E2NW;

031 NW, SE;

033 N2,SW,W2SE;

Niobrara County

Newcastle FO

Stipulations:

Lease Notice No. 1

Lease Notice No. 2

Lease Notice No. 3

Special Lease Stipulation

LS (1) Mar 15 to Jul 15; (2) as mapped on the Newcastle Field Office GIS database; (3) protecting nesting Greater sage-grouse.

TLS (1) Feb 1 to Jul 31; (2) as mapped on the Newcastle Field Office GIS database; (3) protecting nesting Raptors.

CSU (1) The lease area may now or hereafter contain plants, animals, or their habitats determined to be threatened, endangered, or other special status species. BLM may recommend modifications to exploration and development proposals to further its conservation and management objective to avoid BLM-approved activity that will contribute to a need to list such a species or their habitat. BLM may require modifications to or disapprove proposed activity that is likely to result in jeopardy to the continued existence of a proposed or listed threatened or endangered species or result in the destruction or adverse modification of a designated or proposed critical habitat. BLM will not approve any ground-disturbing activity that may affect any such species or critical habitat until it completes its obligations under applicable requirements of the Endangered Species Act as amended, 16 U.S.C. \S 1531 <u>et seq.</u>, including completion of any required procedure for conference or consultation; (2) as mapped on the Newcastle Field Office GIS database and the Newcastle Field Office/Niobrara County Oil and Gas Map Overlay System; (3) protecting Spiranthes diluvialis (Ute ladies'-tresses); Centrocercus

urophasianus (Greater sage-grouse).

```
WY-0904-007
                    1599.570 Acres
  T.0170N, R.0670W, 06th PM, WY
    Sec. 005 S2N2, SE;
        019
              SENE:
         021
              S2SE;
         022
              S2SW, SE;
         023
              SW;
         028
              S2NW, NESE;
         029
              S2NE, NW, N2S2;
         030
              LOTS 4;
         030
              NE, NESE;
Laramie County
Rawlins FO
Stipulations:
Lease Notice No. 1
Lease Notice No. 2
Lease Notice No. 3
Special Lease Stipulation
    (1) Nov 15 to Apr 30; (2) as mapped on
      the Rawlins Field Office GIS database; (3)
     protecting big game on crucial winter range.
CSU
     (1) The lease area may now or hereafter
      contain plants, animals, or their habitats
      determined to be threatened, endangered, or
      other special status species. BLM may
      recommend modifications to exploration and
      development proposals to further its
      conservation and management objective to avoid
      BLM-approved activity that will contribute to
      a need to list such a species or their
      habitat. BLM may require modifications to or
      disapprove proposed activity that is likely to
      result in jeopardy to the continued existence
      of a proposed or listed threatened or
      endangered species or result in the
      destruction or adverse modification of a
      designated or proposed critical habitat. BLM
      will not approve any ground-disturbing
      activity that may affect any such species or
      critical habitat until it completes its
      obligations under applicable requirements of
      the Endangered Species Act as amended, 16
      U.S.C. § 1531 et seq., including completion of
      any required procedure for conference or
      consultation; (2) as mapped on the Rawlins
      Field Office GIS database; (3) protecting
      Gaura neomexicanna spp. coloradensis (Colorado
      butterfly plant); Species affected by water
      depletions from the Platte River system.
```

```
WY-0904-008
                    2278.410 Acres
  T.0180N, R.0670W, 06th PM, WY
    Sec. 006 LOTS 3-5;
              LOTS 3;
         007
         007
              SENE:
         013
              N2, N2S2;
         014
              ALL:
         015
              W2:
         017
               NE, E2NW;
         019
              SWNE;
         020
              SWNE, SENW, SWSE;
         021 E2W2, NWNW, SWSW;
Laramie County
Rawlins FO
Stipulations:
Lease Notice No. 1
Lease Notice No. 2
Lease Notice No. 3
Special Lease Stipulation
CSU (1) The lease area may now or hereafter
      contain plants, animals, or their habitats
     determined to be threatened, endangered, or
     other special status species. BLM may
     recommend modifications to exploration and
      development proposals to further its
     conservation and management objective to avoid
      BLM-approved activity that will contribute to
      a need to list such a species or their
     habitat. BLM may require modifications to or
      disapprove proposed activity that is likely to
     result in jeopardy to the continued existence
      of a proposed or listed threatened or
      endangered species or result in the
      destruction or adverse modification of a
      designated or proposed critical habitat. BLM
     will not approve any ground-disturbing
     activity that may affect any such species or
      critical habitat until it completes its
      obligations under applicable requirements of
     the Endangered Species Act as amended, 16
     U.S.C. § 1531 et seq., including completion of
      any required procedure for conference or
     consultation; (2) as mapped on the Rawlins
     Field Office GIS database; (3) protecting
      Gaura neomexicanna spp. coloradensis (Colorado
     butterfly plant); Species affected by water
```

depletions from the Platte River system.

```
WY-0904-009 2160.000 Acres
```

T.0180N, R.0670W, 06th PM, WY
Sec. 022 ALL;
023 SENE, NENW, NWSW, SE;
024 NE, NENW, S2NW, S2;
025 ALL;
Laramie County
Rawlins FO
Stipulations:
Lease Notice No. 1
Lease Notice No. 2
Lease Notice No. 3
Special Lease Stipulation
CSU (1) The lease area may now

(1) The lease area may now or hereafter contain plants, animals, or their habitats determined to be threatened, endangered, or other special status species. BLM may recommend modifications to exploration and development proposals to further its conservation and management objective to avoid BLM-approved activity that will contribute to a need to list such a species or their habitat. BLM may require modifications to or disapprove proposed activity that is likely to result in jeopardy to the continued existence of a proposed or listed threatened or endangered species or result in the destruction or adverse modification of a designated or proposed critical habitat. BLM will not approve any ground-disturbing activity that may affect any such species or critical habitat until it completes its obligations under applicable requirements of the Endangered Species Act as amended, 16 U.S.C. § 1531 et seq., including completion of any required procedure for conference or consultation; (2) as mapped on the Rawlins Field Office GIS database; (3) protecting Gaura neomexicanna spp. coloradensis (Colorado butterfly plant); Species affected by water depletions from the Platte River system.

```
WY-0904-010 2144.510 Acres
```

T.0180N, R.0670W, 06th PM, WY Sec. 026 NE, NENW, S2NW; 027 SENE, N2NW, S2SW, SE; 028 N2, NWSW, SESE; 029 NENE, S2N2, N2SW, NWSE; 030 LOTS 1-3; 030 W2NE, SENE, E2NW; 031 LOTS 3,4; 031 E2SW, NWSE; 033 E2NW,SW; Laramie County

Rawlins FO
Stipulations:
Lease Notice No. 1

Lease Notice No. 2 Lease Notice No. 3

Special Lease Stipulation TLS (1) Nov 15 to Apr 30; (2) as mapped on

CSU (1) The lease area may now or hereafter contain plants, animals, or their habitats determined to be threatened, endangered, or other special status species. BLM may recommend modifications to exploration and development proposals to further its conservation and management objective to avoid BLM-approved activity that will contribute to a need to list such a species or their habitat. BLM may require modifications to or disapprove proposed activity that is likely to result in jeopardy to the continued existence of a proposed or listed threatened or endangered species or result in the destruction or adverse modification of a designated or proposed critical habitat. BLM will not approve any ground-disturbing activity that may affect any such species or critical habitat until it completes its obligations under applicable requirements of the Endangered Species Act as amended, 16 U.S.C. § 1531 et seq., including completion of any required procedure for conference or consultation; (2) as mapped on the Rawlins Field Office GIS database; (3) protecting

Gaura neomexicanna spp. coloradensis (Colorado butterfly plant); Critical Habitat for Gaura neomexicanna spp. coloradensis (Colorado butterfly plant); Species affected by water depletions from the Platte River system.

the Rawlins Field Office GIS database; (3)

protecting big game on crucial winter range.

WY-0904-011 39.780 Acres

T.0320N, R.0670W, 06th PM, WY Sec. 002 LOTS 2; Niobrara County

Newcastle FO Stipulations:

Lease Notice No. 1

Lease Notice No. 2

Lease Notice No. 3

Special Lease Stipulation

TLS (1) Feb 1 to Jul 31; (2) as mapped on the Newcastle Field Office GIS database; (3) protecting nesting Raptors.

(1) The lease area may now or hereafter contain plants, animals, or their habitats determined to be threatened, endangered, or other special status species. BLM may recommend modifications to exploration and development proposals to further its conservation and management objective to avoid BLM-approved activity that will contribute to a need to list such a species or their habitat. BLM may require modifications to or disapprove proposed activity that is likely to result in jeopardy to the continued existence of a proposed or listed threatened or endangered species or result in the destruction or adverse modification of a designated or proposed critical habitat. BLM will not approve any ground-disturbing activity that may affect any such species or critical habitat until it completes its obligations under applicable requirements of the Endangered Species Act as amended, 16 U.S.C. § 1531 $\underline{\text{et}}$ $\underline{\text{seq.}}$, including completion of any required procedure for conference or consultation; (2) as mapped on the Newcastle Field Office GIS database; (3) protecting Spiranthes diluvialis (Ute ladies'-tresses); Species affected by water depletions from the Platte River system.

WY-0904-012 279.350 Acres

T.0440N, R.0670W, 06th PM, WY Sec. 001 LOTS 1,2; 001 S2NE.N2SE.SWSE:

001 S2NE, N2SE, SWSE; Weston County

Newcastle FO

Stipulations:
Lease Notice No. 1

Lease Notice No. 2

Lease Notice No. 2

Lease Notice No. 3

Special Lease Stipulation

TLS $\,$ (1) Feb 1 to Jul 31; (2) as mapped on the Newcastle Field Office; (3) protecting nesting Raptors.

CSU (1) The lease area may now or hereafter contain plants, animals, or their habitats determined to be threatened, endangered, or other special status species. BLM may recommend modifications to exploration and development proposals to further its conservation and management objective to avoid BLM-approved activity that will contribute to a need to list such a species or their habitat. BLM may require modifications to or disapprove proposed activity that is likely to result in jeopardy to the continued existence of a proposed or listed threatened or endangered species or result in the destruction or adverse modification of a designated or proposed critical habitat. BLM will not approve any ground-disturbing activity that may affect any such species or critical habitat until it completes its obligations under applicable requirements of the Endangered Species Act as amended, 16 U.S.C. \S 1531 <u>et</u> <u>seq</u>., including completion of any required procedure for conference or consultation; (2) entire lease; (3) protecting Species listed under the Endangered Species Act as amended, 16 U.S.C. § 1531 et seq.

WY-0904-013 111.180 Acres

T.0470N, R.0670W, 06th PM, WY Sec. 007 LOTS 1-3;

Weston County Newcastle FO

Stipulations:

Lease Notice No. 1

Lease Notice No. 2

Lease Notice No. 3

Special Lease Stipulation

TLS (1) Mar 15 to Jul 15; (2) as mapped on the Newcastle Field Office GIS database; (3) protecting nesting Greater sage-grouse.

TLS (1) Feb 1 to Jul 31; (2) as mapped on the Newcastle Field Office GIS database; (3) protecting nesting Raptors.

TLS (1) Nov 15 to Apr 30; (2) entire lease; (3) protecting big game on crucial winter range.

CSU (1) The lease area may now or hereafter contain plants, animals, or their habitats determined to be threatened, endangered, or other special status species. BLM may recommend modifications to exploration and development proposals to further its conservation and management objective to avoid BLM-approved activity that will contribute to a need to list such a species or their habitat. BLM may require modifications to or disapprove proposed activity that is likely to result in jeopardy to the continued existence of a proposed or listed threatened or endangered species or result in the destruction or adverse modification of a designated or proposed critical habitat. BLM will not approve any ground-disturbing activity that may affect any such species or critical habitat until it completes its obligations under applicable requirements of the Endangered Species Act as amended, 16 U.S.C. § 1531 <u>et seq.</u>, including completion of any required procedure for conference or consultation; (2) as mapped on the Newcastle Field Office/Niobrara County Oil and Gas Map Overlay System; (3) protecting Centrocercus urophasianus (Greater sage-grouse).

WY-0904-014 79.920 Acres

T.0540N, R.0670W, 06th PM, WY Sec. 006 LOTS 3;

Crook County Newcastle FO

Stipulations:

Lease Notice No. 1

Lease Notice No. 2

Lease Notice No. 3

Special Lease Stipulation

TLS (1) Mar 15 to Jul 15; (2) as mapped on the Newcastle Field Office GIS database; (3) protecting nesting Greater sage-grouse.

TLS (1) Feb 1 to Jul 31; (2) as mapped on the Newcastle Field Office GIS database; (3) protecting nesting Raptors.

CSU (1) The lease area may now or hereafter contain plants, animals, or their habitats determined to be threatened, endangered, or other special status species. BLM may recommend modifications to exploration and development proposals to further its conservation and management objective to avoid BLM-approved activity that will contribute to a need to list such a species or their habitat. BLM may require modifications to or disapprove proposed activity that is likely to result in jeopardy to the continued existence of a proposed or listed threatened or endangered species or result in the destruction or adverse modification of a designated or proposed critical habitat. BLM will not approve any ground-disturbing activity that may affect any such species or critical habitat until it completes its obligations under applicable requirements of the Endangered Species Act as amended, 16 U.S.C. § 1531 et seq., including completion of any required procedure for conference or consultation; (2) as mapped on the Newcastle Field Office/Niobrara County Oil and Gas Map Overlay System; (3) protecting Centrocercus urophasianus (Greater sage-grouse).

WY-0904-015 40.000 Acres

T.0550N, R.0670W, 06th PM, WY Sec. 019 NENW;

Crook County Newcastle FO Stipulations:

Lease Notice No. 1

Lease Notice No. 2

Lease Notice No. 3

Special Lease Stipulation

TLS (1) Mar 15 to Jul 15; (2) as mapped on the Newcastle Field Office GIS database; (3) protecting nesting Greater sage-grouse.

(1) The lease area may now or hereafter contain plants, animals, or their habitats determined to be threatened, endangered, or other special status species. BLM may recommend modifications to exploration and development proposals to further its conservation and management objective to avoid BLM-approved activity that will contribute to a need to list such a species or their habitat. BLM may require modifications to or disapprove proposed activity that is likely to result in jeopardy to the continued existence of a proposed or listed threatened or endangered species or result in the destruction or adverse modification of a designated or proposed critical habitat. BLM will not approve any ground-disturbing activity that may affect any such species or critical habitat until it completes its obligations under applicable requirements of the Endangered Species Act as amended, 16 U.S.C. § 1531 $\underline{\text{et}}$ $\underline{\text{seq.}}$, including completion of any required procedure for conference or consultation; (2) as mapped on the Newcastle Field Office GIS database; (3) protecting Centrocercus urophasianus (Greater sagearouse).

WY-0904-016 80.000 Acres

T.0470N, R.0680W, 06th PM, WY Sec. 035 E2SW;

Weston County Newcastle FO

Stipulations: Lease Notice No. 1

Lease Notice No. 2

Lease Notice No. 3

Special Lease Stipulation

- TLS (1) Feb 1 to Jul 31; (2) as mapped on the Newcastle Field Office GIS database; (3) protecting nesting Raptors.
- TLS (1) Nov 15 to Apr 30; (2) entire lease; (3) protecting big game on crucial winter range.
- CSU (1) The lease area may now or hereafter contain plants, animals, or their habitats determined to be threatened, endangered, or other special status species. BLM may recommend modifications to exploration and development proposals to further its conservation and management objective to avoid ${\tt BLM-approved}$ activity that will contribute to a need to list such a species or their habitat. BLM may require modifications to or disapprove proposed activity that is likely to result in jeopardy to the continued existence of a proposed or listed threatened or endangered species or result in the destruction or adverse modification of a designated or proposed critical habitat. BLM will not approve any ground-disturbing activity that may affect any such species or critical habitat until it completes its obligations under applicable requirements of the Endangered Species Act as amended, 16 U.S.C. § 1531 et seq., including completion of any required procedure for conference or consultation; (2) entire lease; (3) protecting Species listed under the Endangered Species Act as amended, 16 U.S.C. § 1531 et seq.

WY-0904-017 40.000 Acres

T.0480N, R.0680W, 06th PM, WY Sec. 004 SWSW;

Weston County Newcastle FO

Stipulations:

Lease Notice No. 1

Lease Notice No. 2

Lease Notice No. 3

Special Lease Stipulation

TLS (1) Mar 15 to Jul 15; (2) as mapped on the Newcastle Field Office GIS database; (3) protecting nesting Greater sage-grouse.

TLS (1) Feb 1 to Jul 31; (2) as mapped on the Newcastle Field Office GIS database; (3) protecting nesting Raptors.

CSU (1) The lease area may now or hereafter contain plants, animals, or their habitats determined to be threatened, endangered, or other special status species. BLM may recommend modifications to exploration and development proposals to further its conservation and management objective to avoid BLM-approved activity that will contribute to a need to list such a species or their habitat. BLM may require modifications to or disapprove proposed activity that is likely to result in jeopardy to the continued existence of a proposed or listed threatened or endangered species or result in the destruction or adverse modification of a designated or proposed critical habitat. BLM will not approve any ground-disturbing activity that may affect any such species or critical habitat until it completes its obligations under applicable requirements of the Endangered Species Act as amended, 16 U.S.C. § 1531 et seq., including completion of any required procedure for conference or consultation; (2) as mapped on the Newcastle Field Office/Niobrara County Oil and Gas Map Overlay System; (3) protecting Centrocercus urophasianus (Greater sage-grouse).

WY-0904-018 80.000 Acres

T.0480N, R.0680W, 06th PM, WY Sec. 017 W2NW;

Weston County Newcastle FO

Stipulations:

Lease Notice No. 1

Lease Notice No. 2

Lease Notice No. 3

Special Lease Stipulation

- TLS (1) Mar 15 to Jul 15; (2) as mapped on the Newcastle Field Office GIS database; (3) protecting nesting Greater sage-grouse.
- TLS (1) Feb 1 to Jul 31; (2) as mapped on the Newcastle Field Office GIS database; (3) protecting nesting Raptors.
- CSU (1) The lease area may now or hereafter contain plants, animals, or their habitats determined to be threatened, endangered, or other special status species. BLM may recommend modifications to exploration and development proposals to further its conservation and management objective to avoid BLM-approved activity that will contribute to a need to list such a species or their habitat. BLM may require modifications to or disapprove proposed activity that is likely to result in jeopardy to the continued existence of a proposed or listed threatened or endangered species or result in the destruction or adverse modification of a designated or proposed critical habitat. BLM will not approve any ground-disturbing activity that may affect any such species or critical habitat until it completes its obligations under applicable requirements of the Endangered Species Act as amended, 16 U.S.C. § 1531 et seq., including completion of any required procedure for conference or consultation; (2) as mapped on the Newcastle Field Office/Niobrara County Oil and Gas Map Overlay System; (3) protecting Centrocercus

urophasianus (Greater sage-grouse).

WY-0904-019 121.170 Acres

T.0490N, R.0680W, 06th PM, WY Sec. 003 LOTS 6,7,12;

Crook County Newcastle FO Stipulations:

Lease Notice No. 1

Lease Notice No. 2

Lease Notice No. 3

Special Lease Stipulation

(1) Mar 15 to Jul 15; (2) as mapped on the Newcastle Field Office GIS database; (3) protecting nesting Greater sage-grouse. (1) Feb 1 to Jul 31; (2) as mapped on the TLS

Newcastle Field Office GIS database; (3) protecting nesting Raptors.

CSU (1) The lease area may now or hereafter contain plants, animals, or their habitats determined to be threatened, endangered, or other special status species. BLM may recommend modifications to exploration and development proposals to further its conservation and management objective to avoid BLM-approved activity that will contribute to a need to list such a species or their habitat. BLM may require modifications to or disapprove proposed activity that is likely to result in jeopardy to the continued existence of a proposed or listed threatened or endangered species or result in the destruction or adverse modification of a designated or proposed critical habitat. BLM will not approve any ground-disturbing activity that may affect any such species or critical habitat until it completes its obligations under applicable requirements of the Endangered Species Act as amended, 16 U.S.C. § 1531 $\underline{\text{et}}$ $\underline{\text{seq.}}$, including completion of any required procedure for conference or consultation; (2) as mapped on the Newcastle Field Office/Niobrara County Oil and Gas Map Overlay System; (3) protecting Centrocercus

urophasianus (Greater sage-grouse).

WY-0904-020 313.680 Acres

T.0500N, R.0680W, 06th PM, WY Sec. 003 LOTS 15-18; 010 LOTS 4,5,9,10;

Crook County Newcastle FO

Stipulations:

Lease Notice No. 1

Lease Notice No. 2

Lease Notice No. 3

Special Lease Stipulation

TLS (1) Mar 15 to Jul 15; (2) as mapped on the Newcastle Field Office GIS database; (3) protecting nesting Greater sage-grouse.

TLS (1) Feb 1 to Jul 31; (2) as mapped on the Newcastle Field Office

GIS database; (3) protecting nesting Raptors. CSU (1) The lease area may now or hereafter

contain plants, animals, or their habitats determined to be threatened, endangered, or other special status species. BLM may recommend modifications to exploration and development proposals to further its conservation and management objective to avoid BLM-approved activity that will contribute to a need to list such a species or their habitat. BLM may require modifications to or disapprove proposed activity that is likely to result in jeopardy to the continued existence of a proposed or listed threatened or endangered species or result in the destruction or adverse modification of a designated or proposed critical habitat. BLM will not approve any ground-disturbing activity that may affect any such species or critical habitat until it completes its obligations under applicable requirements of the Endangered Species Act as amended, 16 U.S.C. § 1531 et seq., including completion of any required procedure for conference or consultation; (2) as mapped on the Newcastle Field Office/Niobrara County Oil and Gas Map Overlay System; (3) protecting Centrocercus urophasianus (Greater sage-grouse).

WY-0904-021 80.790 Acres

T.0540N, R.0680W, 06th PM, WY Sec. 012 LOTS 1,8;

Crook County Newcastle FO

Stipulations:

Lease Notice No. 1

Lease Notice No. 2

Lease Notice No. 3

Special Lease Stipulation

TLS (1) Feb 1 to Jul 31; (2) as mapped on the Newcastle Field Office GIS database; (3) protecting nesting Raptors.

CSU (1) The lease area may now or hereafter contain plants, animals, or their habitats determined to be threatened, endangered, or other special status species. BLM may recommend modifications to exploration and development proposals to further its conservation and management objective to avoid BLM-approved activity that will contribute to a need to list such a species or their habitat. BLM may require modifications to or disapprove proposed activity that is likely to result in jeopardy to the continued existence of a proposed or listed threatened or endangered species or result in the destruction or adverse modification of a designated or proposed critical habitat. BLM will not approve any ground-disturbing activity that may affect any such species or critical habitat until it completes its obligations under applicable requirements of the Endangered Species Act as amended, 16 U.S.C. § 1531 et seq., including completion of any required procedure for conference or consultation; (2) entire lease; (3) protecting Species listed under the Endangered Species Act as amended, 16 U.S.C. § 1531 et seq.

WY-0904-022 82.270 Acres

T.0470N, R.0690W, 06th PM, WY Sec. 020 LOTS 9,12;

Campbell County

Buffalo FO

Stipulations:

Lease Notice No. 1

Lease Notice No. 2

Lease Notice No. 3

Special Lease Stipulation

- TLS (1) Mar 15 to Jul 15; (2) as mapped on the Buffalo Field Office GIS database; (3) protecting nesting Greater sage-grouse.
- CSU (1) Surface occupancy or use within 1/4 mile of a Greater sage-grouse strutting/dancing ground will be restricted or prohibited unless the operator and surface managing agency arrive at an acceptable plan for mitigation of anticipated impacts; (2) as mapped on the Buffalo Field Office GIS database; (3) protecting Greater sage-grouse breeding habitat.
- CSU (1) The lease area may now or hereafter contain plants, animals, or their habitats determined to be threatened, endangered, or other special status species. BLM may recommend modifications to exploration and development proposals to further its conservation and management objective to avoid BLM-approved activity that will contribute to a need to list such a species or their habitat. BLM may require modifications to or disapprove proposed activity that is likely to result in jeopardy to the continued existence of a proposed or listed threatened or endangered species or result in the destruction or adverse modification of a designated or proposed critical habitat. BLM will not approve any ground-disturbing activity that may affect any such species or critical habitat until it completes its obligations under applicable requirements of the Endangered Species Act as amended, 16 U.S.C. § 1531 et seq., including completion of any required procedure for conference or consultation; (2) as mapped on the Buffalo Field Office GIS database; (3) protecting Centrocercus urophasianus (Greater sagegrouse).

WY-0904-023 77.760 Acres

T.0510N, R.0690W, 06th PM, WY Sec. 019 LOTS 7,9;

Campbell County Buffalo FO Stipulations:

Lease Notice No. 1 Lease Notice No. 2

Lease Notice No. 3

Special Lease Stipulation

(1) The lease area may now or hereafter contain plants, animals, or their habitats determined to be threatened, endangered, or other special status species. BLM may recommend modifications to exploration and development proposals to further its conservation and management objective to avoid BLM-approved activity that will contribute to a need to list such a species or their habitat. BLM may require modifications to or disapprove proposed activity that is likely to result in jeopardy to the continued existence of a proposed or listed threatened or endangered species or result in the destruction or adverse modification of a designated or proposed critical habitat. BLM will not approve any ground-disturbing activity that may affect any such species or critical habitat until it completes its obligations under applicable requirements of the Endangered Species Act as amended, 16 U.S.C. § 1531 et seq., including completion of any required procedure for conference or consultation; (2) as mapped on the Buffalo RMP map; (3) protecting Haliaeetus leucocephalus (Bald eagle).

WY-0904-024 38.620 Acres

T.0510N, R.0690W, 06th PM, WY Sec. 033 LOTS 1;

Campbell County Buffalo FO

Stipulations:

Lease Notice No. 1

Lease Notice No. 2

Lease Notice No. 3

Special Lease Stipulation

CSU (1) The lease area may now or hereafter contain plants, animals, or their habitats determined to be threatened, endangered, or other special status species. BLM may recommend modifications to exploration and development proposals to further its conservation and management objective to avoid BLM-approved activity that will contribute to a need to list such a species or their habitat. BLM may require modifications to or disapprove proposed activity that is likely to result in jeopardy to the continued existence of a proposed or listed threatened or endangered species or result in the destruction or adverse modification of a designated or proposed critical habitat. BLM will not approve any ground-disturbing activity that may affect any such species or critical habitat until it completes its obligations under applicable requirements of the Endangered Species Act as amended, 16 U.S.C. § 1531 et seq., including completion of any required procedure for conference or consultation; (2) as mapped on the Buffalo RMP map; (3) protecting Haliaeetus leucocephalus (Bald eagle).

WY-0904-025 82.850 Acres

T.0500N, R.0700W, 06th PM, WY Sec. 034 LOTS 2,3;

Campbell County Buffalo FO

Stipulations:

Lease Notice No. 1

Lease Notice No. 2

Lease Notice No. 3

Special Lease Stipulation

TLS (1) Feb 1 to Jul 31; (2) as mapped on the Buffalo Field Office GIS database; (3) protecting nesting Raptors.

CSU (1) Surface occupancy or use will be restricted or prohibited unless the operator and surface managing agency arrive at an acceptable plan for mitigation of anticipated impacts; (2) as mapped on the Buffalo Field Office GIS database; (3) protecting Class I and/or Class II Visual Resource Management Areas.

CSU (1) The lease area may now or hereafter contain plants, animals, or their habitats determined to be threatened, endangered, or other special status species. BLM may recommend modifications to exploration and development proposals to further its conservation and management objective to avoid BLM-approved activity that will contribute to a need to list such a species or their habitat. BLM may require modifications to or disapprove proposed activity that is likely to result in jeopardy to the continued existence of a proposed or listed threatened or endangered species or result in the destruction or adverse modification of a designated or proposed critical habitat. BLM will not approve any ground-disturbing activity that may affect any such species or critical habitat until it completes its obligations under applicable requirements of the Endangered Species Act as amended, 16 U.S.C. § 1531 et seq., including completion of any required procedure for conference or consultation; (2) entire lease; (3) protecting Species listed under the Endangered Species Act as amended, 16 U.S.C. § 1531 et seq.

WY-0904-026 162.900 Acres

T.0520N, R.0700W, 06th PM, WY Sec. 006 LOTS 8,15; 033 LOTS 1,2;

Campbell County

Buffalo FO

Stipulations:

Lease Notice No. 1

Lease Notice No. 2

Lease Notice No. 3

Special Lease Stipulation

TLS (1) Mar 15 to Jul 15; (2) as mapped on the Buffalo Field Office GIS database; (3) protecting nesting Greater sage-grouse.

CSU

(1) Surface occupancy or use within 1/4
mile of a Greater sage-grouse
strutting/dancing ground will be restricted or
prohibited unless the operator and surface
managing agency arrive at an acceptable plan
for mitigation of anticipated impacts; (2) as
mapped on the Buffalo Field Office GIS
database; (3) protecting Greater sage-grouse
breeding habitat.

CSU (1) The lease area may now or hereafter contain plants, animals, or their habitats determined to be threatened, endangered, or other special status species. BLM may recommend modifications to exploration and development proposals to further its conservation and management objective to avoid BLM-approved activity that will contribute to a need to list such a species or their habitat. BLM may require modifications to or disapprove proposed activity that is likely to result in jeopardy to the continued existence of a proposed or listed threatened or endangered species or result in the destruction or adverse modification of a designated or proposed critical habitat. BLM will not approve any ground-disturbing activity that may affect any such species or critical habitat until it completes its obligations under applicable requirements of the Endangered Species Act as amended, 16 U.S.C. § 1531 $\underline{\text{et}}$ $\underline{\text{seq.}}$, including completion of any required procedure for conference or consultation; (2) as mapped on the Buffalo Field Office GIS database; (3) protecting Centrocercus urophasianus (Greater sagegrouse).

WY-0904-027

80.810 Acres

T.0510N, R.0710W, 06th PM, WY Sec. 015 LOTS 1,2;

Campbell County Buffalo FO

Stipulations:

Lease Notice No. 1 Lease Notice No. 2

Lease Notice No. 3

Special Lease Stipulation

- TLS (1) Mar 15 to Jul 15; (2) as mapped on the Buffalo Field Office GIS database; (3) protecting nesting Greater sage-grouse.
- (1) Surface occupancy or use within 1/4 mile of a Greater sage-grouse strutting/dancing ground will be restricted or prohibited unless the operator and surface managing agency arrive at an acceptable plan for mitigation of anticipated impacts; (2) as mapped on the Buffalo Field Office GIS database; (3) protecting Greater sage-grouse breeding habitat.
- CSU (1) The lease area may now or hereafter contain plants, animals, or their habitats determined to be threatened, endangered, or other special status species. BLM may recommend modifications to exploration and development proposals to further its conservation and management objective to avoid BLM-approved activity that will contribute to a need to list such a species or their habitat. BLM may require modifications to or disapprove proposed activity that is likely to result in jeopardy to the continued existence of a proposed or listed threatened or endangered species or result in the destruction or adverse modification of a designated or proposed critical habitat. BLM will not approve any ground-disturbing activity that may affect any such species or critical habitat until it completes its obligations under applicable requirements of the Endangered Species Act as amended, 16 U.S.C. § 1531 et seq., including completion of any required procedure for conference or consultation; (2) as mapped on the Buffalo Field Office GIS database; (3) protecting Centrocercus urophasianus (Greater sagegrouse); Haliaeetus leucocephalus (Bald eagle).

WY-0904-028 90.930 Acres

T.0510N, R.0710W, 06th PM, WY Sec. 024 LOTS 2,3;

Campbell County

Buffalo FO

Stipulations: Lease Notice No. 1

Lease Notice No. 2

Lease Notice No. 3

Special Lease Stipulation

- TLS (1) Mar 15 to Jul 15; (2) as mapped on the Buffalo Field Office GIS database; (3) protecting nesting Greater sage-grouse.
- TLS (1) Feb 1 to Jul 31; (2) as mapped on the Buffalo Field Office GIS database; (3) protecting nesting Raptors.
- CSU (1) Surface occupancy or use within 1/4 mile of a Greater sage-grouse strutting/dancing ground will be restricted or prohibited unless the operator and surface managing agency arrive at an acceptable plan for mitigation of anticipated impacts; (2) as mapped on the Buffalo Field Office GIS database; (3) protecting Greater sage-grouse breeding habitat.
- (1) The lease area may now or hereafter contain plants, animals, or their habitats determined to be threatened, endangered, or other special status species. BLM may recommend modifications to exploration and development proposals to further its conservation and management objective to avoid BLM-approved activity that will contribute to a need to list such a species or their habitat. BLM may require modifications to or disapprove proposed activity that is likely to result in jeopardy to the continued existence of a proposed or listed threatened or endangered species or result in the destruction or adverse modification of a designated or proposed critical habitat. BLM will not approve any ground-disturbing activity that may affect any such species or critical habitat until it completes its obligations under applicable requirements of the Endangered Species Act as amended, 16 U.S.C. § 1531 $\underline{\text{et}}$ $\underline{\text{seq.}}$, including completion of any required procedure for conference or consultation; (2) as mapped on the Buffalo Field Office GIS database; (3) protecting Centrocercus urophasianus (Greater sagegrouse).

WY-0904-029 78.970 Acres

T.0520N, R.0710W, 06th PM, WY Sec. 023 LOTS 1,2; Campbell County Buffalo FO Stipulations:

Lease Notice No. 1 Lease Notice No. 2

Lease Notice No. 3
Special Lease Stipulation

(1) The lease area may now or hereafter contain plants, animals, or their habitats determined to be threatened, endangered, or other special status species. BLM may recommend modifications to exploration and development proposals to further its conservation and management objective to avoid BLM-approved activity that will contribute to a need to list such a species or their habitat. BLM may require modifications to or disapprove proposed activity that is likely to result in jeopardy to the continued existence of a proposed or listed threatened or endangered species or result in the destruction or adverse modification of a designated or proposed critical habitat. BLM will not approve any ground-disturbing activity that may affect any such species or critical habitat until it completes its obligations under applicable requirements of the Endangered Species Act as amended, 16 U.S.C. § 1531 et seq., including completion of any required procedure for conference or consultation; (2) entire lease; (3) protecting Species listed under the Endangered Species

Act as amended, 16 U.S.C. § 1531 et seq.

WY-0904-030 93.160 Acres

T.0520N, R.0710W, 06th PM, WY Sec. 033 LOTS 6,7;

Campbell County Buffalo FO

Stipulations:

Lease Notice No. 1

Lease Notice No. 2

Lease Notice No. 3

Special Lease Stipulation

CSU (1) The lease area may now or hereafter contain plants, animals, or their habitats determined to be threatened, endangered, or other special status species. BLM may recommend modifications to exploration and development proposals to further its conservation and management objective to avoid BLM-approved activity that will contribute to a need to list such a species or their habitat. BLM may require modifications to or disapprove proposed activity that is likely to result in jeopardy to the continued existence of a proposed or listed threatened or endangered species or result in the destruction or adverse modification of a designated or proposed critical habitat. BLM will not approve any ground-disturbing activity that may affect any such species or critical habitat until it completes its obligations under applicable requirements of the Endangered Species Act as amended, 16 U.S.C. § 1531 et seq., including completion of any required procedure for conference or consultation; (2) entire lease; (3) protecting Species listed under the Endangered Species Act as amended, 16 U.S.C. § 1531 et seq.

WY-0904-031 80.110 Acres

T.0540N, R.0710W, 06th PM, WY Sec. 013 LOTS 10,11;

Campbell County Buffalo FO

Stipulations:

Lease Notice No. 1 Lease Notice No. 2

Lease Notice No. 3

Special Lease Stipulation

mile of a Greater sage-grouse
strutting/dancing ground will be restricted or
prohibited unless the operator and surface
managing agency arrive at an acceptable plan
for mitigation of anticipated impacts; (2) as
mapped on the Buffalo Field Office GIS
database; (3) protecting Greater sage-grouse
breeding habitat.

CSII (1) The lease area may now or hereafter contain plants, animals, or their habitats determined to be threatened, endangered, or other special status species. BLM may recommend modifications to exploration and development proposals to further its conservation and management objective to avoid BLM-approved activity that will contribute to a need to list such a species or their habitat. BLM may require modifications to or disapprove proposed activity that is likely to result in jeopardy to the continued existence of a proposed or listed threatened or endangered species or result in the destruction or adverse modification of a designated or proposed critical habitat. BLM will not approve any ground-disturbing activity that may affect any such species or critical habitat until it completes its obligations under applicable requirements of the Endangered Species Act as amended, 16 U.S.C. § 1531 $\underline{\text{et}}$ $\underline{\text{seq}}$., including completion of any required procedure for conference or consultation; (2) as mapped on the Buffalo Field Office GIS database; (3) protecting Centrocercus urophasianus (Greater sagegrouse); Haliaeetus leucocephalus (Bald eagle).

WY-0904-032 440.000 Acres

T.0400N, R.0740W, 06th PM, WY Sec. 011 NWSW, S2S2; 012 W2W2, SESW, SWSE;

Converse County

Casper FO

Stipulations:

Lease Notice No. 1

Lease Notice No. 2

Lease Notice No. 3

Special Lease Stipulation

TLS (1) Feb 1 to Jul 31; (2) as mapped on the Casper Field Office GIS database; (3) protecting nesting Raptors.

(1) The lease area may now or hereafter contain plants, animals, or their habitats determined to be threatened, endangered, or other special status species. BLM may recommend modifications to exploration and development proposals to further its conservation and management objective to avoid BLM-approved activity that will contribute to a need to list such a species or their habitat. BLM may require modifications to or disapprove proposed activity that is likely to result in jeopardy to the continued existence of a proposed or listed threatened or endangered species or result in the destruction or adverse modification of a designated or proposed critical habitat. BLM will not approve any ground-disturbing activity that may affect any such species or critical habitat until it completes its obligations under applicable requirements of the Endangered Species Act as amended, 16 U.S.C. \S 1531 <u>et</u> <u>seq</u>., including completion of any required procedure for conference or consultation; (2) as mapped on the Casper Field Office GIS database; (3) protecting Cynomys ludovicianus (Black-tailed prairie dog).

WY-0904-033 160.000 Acres

T.0400N, R.0750W, 06th PM, WY Sec. 022 NW;

Converse County Casper FO

Stipulations:

Lease Notice No. 1

Lease Notice No. 2

Lease Notice No. 3

Special Lease Stipulation

(1) The lease area may now or hereafter contain plants, animals, or their habitats determined to be threatened, endangered, or other special status species. BLM may recommend modifications to exploration and development proposals to further its conservation and management objective to avoid BLM-approved activity that will contribute to a need to list such a species or their habitat. BLM may require modifications to or disapprove proposed activity that is likely to result in jeopardy to the continued existence of a proposed or listed threatened or endangered species or result in the destruction or adverse modification of a designated or proposed critical habitat. BLM will not approve any ground-disturbing activity that may affect any such species or critical habitat until it completes its obligations under applicable requirements of the Endangered Species Act as amended, 16 U.S.C. § 1531 et seq., including completion of any required procedure for conference or consultation; (2) entire lease; (3) protecting Species listed under the Endangered Species Act as amended, 16 U.S.C. § 1531 et seq.

WY-0904-034 40.000 Acres

T.0410N, R.0760W, 06th PM, WY Sec. 033 SENE;

Converse County

Casper FO

Stipulations:

Lease Notice No. 1

Lease Notice No. 2

Lease Notice No. 3

Special Lease Stipulation

CSU (1) The lease area may now or hereafter contain plants, animals, or their habitats determined to be threatened, endangered, or other special status species. BLM may recommend modifications to exploration and development proposals to further its conservation and management objective to avoid BLM-approved activity that will contribute to a need to list such a species or their habitat. BLM may require modifications to or disapprove proposed activity that is likely to result in jeopardy to the continued existence of a proposed or listed threatened or endangered species or result in the destruction or adverse modification of a designated or proposed critical habitat. BLM will not approve any ground-disturbing activity that may affect any such species or critical habitat until it completes its obligations under applicable requirements of the Endangered Species Act as amended, 16 U.S.C. § 1531 et seq., including completion of any required procedure for conference or consultation; (2) entire lease; (3) protecting Species listed under the Endangered Species Act as amended, 16 U.S.C. § 1531 et seq.

WY-0904-035 40.000 Acres

T.0420N, R.0770W, 06th PM, WY Sec. 032 SWSW;
Johnson County
Buffalo FO
Stipulations:
Lease Notice No. 1
Lease Notice No. 2
Lease Notice No. 3
Special Lease Stipulation
CSU (1) The lease area may not

(1) The lease area may now or hereafter contain plants, animals, or their habitats determined to be threatened, endangered, or other special status species. BLM may recommend modifications to exploration and development proposals to further its conservation and management objective to avoid BLM-approved activity that will contribute to a need to list such a species or their habitat. BLM may require modifications to or disapprove proposed activity that is likely to result in jeopardy to the continued existence of a proposed or listed threatened or endangered species or result in the destruction or adverse modification of a designated or proposed critical habitat. BLM will not approve any ground-disturbing activity that may affect any such species or critical habitat until it completes its obligations under applicable requirements of the Endangered Species Act as amended, 16 U.S.C. § 1531 et seq., including completion of any required procedure for conference or consultation; (2) entire lease; (3) protecting Species listed under the Endangered Species Act as amended, 16 U.S.C. § 1531 et seq.

```
WY-0904-036 2228.930 Acres
```

T.0240N, R.0880W, 06th PM, WY Sec. 006 LOTS 8-23;
T.0240N, R.0890W, 06th PM, WY Sec. 001 LOTS 5-14;
002 LOTS 5-20;
012 LOTS 1-15;
012 SESE;

Carbon County Rawlins FO Stipulations:

Lease Notice No. 1

Lease Notice No. 2

Lease Notice No. 3

Special Lease Stipulation

TLS (1) Feb 1 to Jul 31; (2) as mapped on the Rawlins Field Office GIS database; (3) protecting nesting Raptors.

TLS (1) Nov 15 to Apr 30; (2) as mapped on the Rawlins Field Office GIS database; (3) protecting big game on crucial winter range.

CSU (1) The lease area may now or hereafter contain plants, animals, or their habitats determined to be threatened, endangered, or other special status species. BLM may recommend modifications to exploration and development proposals to further its conservation and management objective to avoid BLM-approved activity that will contribute to a need to list such a species or their habitat. BLM may require modifications to or disapprove proposed activity that is likely to result in jeopardy to the continued existence of a proposed or listed threatened or endangered species or result in the destruction or adverse modification of a designated or proposed critical habitat. BLM will not approve any ground-disturbing activity that may affect any such species or critical habitat until it completes its obligations under applicable requirements of the Endangered Species Act as amended, 16 U.S.C. § 1531 et seq., including completion of any required procedure for conference or consultation; (2) as mapped on the Rawlins Field Office GIS database; (3) protecting non block-cleared area for Mustela nigripes (Black-footed ferret); Rorippa calycina (Persistent sepal yellowcress).

WY-0904-037 119.990 Acres

T.0150N, R.0910W, 06th PM, WY Sec. 004 LOTS 8; 009 E2NE;

Carbon County

Rawlins FO

JACK SPARROW (CBNG) UNIT

Stipulations:

Lease Notice No. 1

Lease Notice No. 2

Lease Notice No. 3

Special Lease Stipulation

TLS (1) Mar 1 to Jul 15; (2) as mapped on the Rawlins Field Office GIS database; (3) protecting nesting Greater sage-grouse.

TLS (1) Feb 1 to Jul 31; (2) as mapped on the Rawlins Field Office GIS database; (3) protecting nesting Raptors.

(1) The lease area may now or hereafter CSII contain plants, animals, or their habitats determined to be threatened, endangered, or other special status species. BLM may recommend modifications to exploration and development proposals to further its conservation and management objective to avoid BLM-approved activity that will contribute to a need to list such a species or their habitat. BLM may require modifications to or disapprove proposed activity that is likely to result in jeopardy to the continued existence of a proposed or listed threatened or endangered species or result in the destruction or adverse modification of a designated or proposed critical habitat. BLM will not approve any ground-disturbing activity that may affect any such species or critical habitat until it completes its obligations under applicable requirements of the Endangered Species Act as amended, 16 U.S.C. § 1531 $\underline{\text{et}}$ $\underline{\text{seq.}}$, including completion of any required procedure for conference or consultation; (2) as mapped on the Rawlins Field Office GIS database; (3) protecting Cynomys leucurus (White-tailed prairie dog); Charadrius mountanus (Mountain plover); non block-cleared area for Mustela nigripes (Black-footed ferret); Species affected by water depletions from the Colorado River system; Centrocercus urophasianus (Greater sage-grouse).

CSU (1) Surface occupancy or use within 1/4 mile or visual horizon of the trail, whichever is closer, may be restricted or prohibited unless the operator and surface managing agency arrive at an acceptable plan for mitigation of anticipated impacts; (2) as mapped on the Rawlins Field Office GIS database; (3) protecting cultural and scenic values of the Cherokee Trail.

WY-0904-038 305.180 Acres

T.0190N, R.0930W, 06th PM, WY Sec. 018 LOTS 1-4; 018 E2W2;

Carbon County

Rawlins FO

Stipulations:

Lease Notice No. 1

Lease Notice No. 2

Lease Notice No. 3

Special Lease Stipulation

CSU (1) The lease area may now or hereafter contain plants, animals, or their habitats determined to be threatened, endangered, or other special status species. BLM may recommend modifications to exploration and development proposals to further its conservation and management objective to avoid BLM-approved activity that will contribute to a need to list such a species or their habitat. BLM may require modifications to or disapprove proposed activity that is likely to result in jeopardy to the continued existence of a proposed or listed threatened or endangered species or result in the destruction or adverse modification of a designated or proposed critical habitat. BLM will not approve any ground-disturbing activity that may affect any such species or critical habitat until it completes its obligations under applicable requirements of the Endangered Species Act as amended, 16 U.S.C. § 1531 et seq., including completion of any required procedure for conference or consultation; (2) as mapped on the Rawlins Field Office GIS database; (3) protecting Charadrius mountanus (Mountain plover); non block-cleared area for Mustela nigripes (Black-footed ferret); Species affected by water depletions from the Platte River system.

```
WY-0904-039 80.370 Acres
```

T.0430N, R.0930W, 06th PM, WY Sec. 002 LOTS 1,2; Hot Springs County Worland FO Stipulations: Lease Notice No. 1 Lease Notice No. 2 Lease Notice No. 3 Special Lease Stipulation (1) Mar 15 to Jul 15; (2) as mapped on the Worland Field Office GIS database; (3) protecting nesting Greater sage-grouse. (1) Nov 15 to Apr 30; (2) as mapped on TLS the Worland Field Office GIS database; (3) protecting big game on crucial winter range. CSU (1) The lease area may now or hereafter

contain plants, animals, or their habitats determined to be threatened, endangered, or other special status species. BLM may recommend modifications to exploration and development proposals to further its conservation and management objective to avoid BLM-approved activity that will contribute to a need to list such a species or their habitat. BLM may require modifications to or disapprove proposed activity that is likely to result in jeopardy to the continued existence of a proposed or listed threatened or endangered species or result in the destruction or adverse modification of a designated or proposed critical habitat. will not approve any ground-disturbing activity that may affect any such species or critical habitat until it completes its obligations under applicable requirements of the Endangered Species Act as amended, 16 U.S.C. § 1531 $\underline{\text{et}}$ $\underline{\text{seq.}}$, including completion of any required procedure for conference or consultation; (2) entire lease; (3) protecting Centrocercus urophasianus (Greater sagegrouse).

```
WY-0904-040 965.200 Acres
```

T.0130N, R.0940W, 06th PM, WY Sec. 001 LOTS 1-4; 001 S2N2,SE; 002 LOTS 1-4; 002 S2N2,SE;

Sweetwater County Rawlins FO

Rawlins FO

ROAD CUT UNIT

Stipulations:

Lease Notice No. 1

Lease Notice No. 2

Lease Notice No. 3

Special Lease Stipulation

TLS (1) Mar 1 to Jul 15; (2) as mapped on the Rawlins Field Office GIS database; (3) protecting nesting Greater sage-grouse.

TLS (1) Feb 1 to Jul 31; (2) as mapped on the Rawlins Field Office GIS database; (3) protecting nesting Raptors.

CSU (1) The lease area may now or hereafter contain plants, animals, or their habitats determined to be threatened, endangered, or other special status species. BLM may recommend modifications to exploration and development proposals to further its conservation and management objective to avoid BLM-approved activity that will contribute to a need to list such a species or their habitat. BLM may require modifications to or disapprove proposed activity that is likely to result in jeopardy to the continued existence of a proposed or listed threatened or endangered species or result in the destruction or adverse modification of a designated or proposed critical habitat. BLM will not approve any ground-disturbing activity that may affect any such species or critical habitat until it completes its obligations under applicable requirements of the Endangered Species Act as amended, 16 U.S.C. § 1531 et $\underline{\text{seq}}$., including completion of any required procedure for conference or consultation; (2) as mapped on the Rawlins Field Office GIS database; (3) protecting Cynomys leucurus (White-tailed prairie dog); Penstemon gibbensii (Gibbons' beardtongue); non block-cleared area for Mustela nigripes (Black-footed ferret); Brachylagus idahoensis (Pygmy rabbit); Species affected by water depletions from the Colorado River system; Centrocercus urophasianus (Greater sagegrouse).

CSU (1) Surface occupancy or use within 1/4 mile or visual horizon of the trail, whichever is closer, may be restricted or prohibited unless the operator and surface managing agency arrive at an acceptable plan for mitigation of anticipated impacts; (2) as mapped on the Rawlins Field Office GIS database; (3) protecting cultural and scenic values of the Cherokee Trail.

WY-0904-041 880.000 Acres

T.0130N, R.0940W, 06th PM, WY Sec. 003 W2SE; 015 SW; 022 ALL:

Sweetwater County Rawlins FO

Stipulations:

Lease Notice No. 1

Lease Notice No. 2

Lease Notice No. 3

Special Lease Stipulation

TLS (1) Feb 1 to Jul 31; (2) as mapped on the Rawlins Field Office GIS database; (3) protecting nesting Raptors.

CSU (1) The lease area may now or hereafter contain plants, animals, or their habitats determined to be threatened, endangered, or other special status species. BLM may recommend modifications to exploration and development proposals to further its conservation and management objective to avoid BLM-approved activity that will contribute to a need to list such a species or their habitat. BLM may require modifications to or disapprove proposed activity that is likely to result in jeopardy to the continued existence of a proposed or listed threatened or endangered species or result in the destruction or adverse modification of a designated or proposed critical habitat. BLM will not approve any ground-disturbing activity that may affect any such species or critical habitat until it completes its obligations under applicable requirements of the Endangered Species Act as amended, 16 U.S.C. § 1531 et seq., including completion of any required procedure for conference or consultation; (2) as mapped on the Rawlins Field Office GIS database; (3) protecting Cynomys leucurus (White-tailed prairie dog); Penstemon gibbensii (Gibbons' beardtongue); non block-cleared area for Mustela nigripes (Black-footed ferret); Species affected by water depletions from the Colorado River

system.

CSU (1) Surface occupancy or use within 1/4
mile or visual horizon of the trail, whichever
is closer, may be restricted or prohibited
unless the operator and surface managing
agency arrive at an acceptable plan for
mitigation of anticipated impacts; (2) as
mapped on the Rawlins Field Office GIS
database; (3) protecting cultural and scenic
values of the Cherokee Trail.

```
WY-0904-042 800.000 Acres
```

T.0140N, R.0940W, 06th PM, WY Sec. 010 SE; 011 S2; 015 E2:

Sweetwater County Rawlins FO

ROAD CUT UNIT

ROAD COI UNII

Stipulations:

Lease Notice No. 1 Lease Notice No. 2

Lease Notice No. 2

Lease Notice No. 3

Special Lease Stipulation

TLS (1) Feb 1 to Jul 31; (2) as mapped on the Rawlins Field Office GIS database; (3) protecting nesting Raptors.

(1) The lease area may now or hereafter CSU contain plants, animals, or their habitats determined to be threatened, endangered, or other special status species. BLM may recommend modifications to exploration and development proposals to further its conservation and management objective to avoid BLM-approved activity that will contribute to a need to list such a species or their habitat. BLM may require modifications to or disapprove proposed activity that is likely to result in jeopardy to the continued existence of a proposed or listed threatened or endangered species or result in the destruction or adverse modification of a designated or proposed critical habitat. BLM will not approve any ground-disturbing activity that may affect any such species or critical habitat until it completes its obligations under applicable requirements of the Endangered Species Act as amended, 16 U.S.C. § 1531 et seq., including completion of any required procedure for conference or consultation; (2) as mapped on the Rawlins Field Office GIS database; (3) protecting Penstemon gibbensii (Gibbons' beardtongue); non block-cleared area for Mustela nigripes (Black-footed ferret); Species affected by water depletions from the Colorado River system.

```
WY-0904-043
                     628.560 Acres
  T.0190N, R.0940W, 06th PM, WY
    Sec. 006 LOTS 5-7;
006 S2NE, SENW
              S2NE, SENW, E2SW, SE;
         006 LOTS 1-4 (EXCL 22.96 AC
         006 IN RR ROW UNDER ACT OF
         006
               3/3/1875);
Sweetwater County
Rawlins FO
Stipulations:
Lease Notice No. 1
Lease Notice No. 2
Lease Notice No. 3
Special Lease Stipulation
     (1) The lease area may now or hereafter
      contain plants, animals, or their habitats
      determined to be threatened, endangered, or
      other special status species. BLM may
      recommend modifications to exploration and
      development proposals to further its
      conservation and management objective to avoid
      BLM-approved activity that will contribute to
      a need to list such a species or their
      habitat. BLM may require modifications to or
      disapprove proposed activity that is likely to
      result in jeopardy to the continued existence
      of a proposed or listed threatened or
      endangered species or result in the
      destruction or adverse modification of a
      designated or proposed critical habitat. BLM
      will not approve any ground-disturbing
      activity that may affect any such species or
      critical habitat until it completes its
      obligations under applicable requirements of
      the Endangered Species Act as amended, 16
      U.S.C. § 1531 \underline{\text{et}} \underline{\text{seq.}}, including completion of
      any required procedure for conference or
      consultation; (2) as mapped on the Rawlins
      Field Office GIS database; (3) protecting non
      block-cleared area for Mustela nigripes
      (Black-footed ferret); Rorippa calycina
      (Persistent sepal yellowcress); Charadrius
     mountanus (Mountain plover).
     (1) Surface occupancy or use within 1/4
     mile or visual horizon of the trail, whichever
      is closer, may be restricted or prohibited
      unless the operator and surface managing
      agency arrive at an acceptable plan for
      mitigation of anticipated impacts; (2) as
     mapped on the Rawlins Field Office GIS
```

database; (3) protecting cultural and scenic values of the Lincoln ${\tt Hwy/UPRR}$ Grade.

```
T.0500N, R.0940W, 06th PM, WY
   Sec. 006 LOTS 6,7;
              E2SW:
        006
         023 E2;
         028 N2,SW;
Big Horn County
Worland FO
Stipulations:
Lease Notice No. 1
Lease Notice No. 2
Lease Notice No. 3
Special Lease Stipulation
     (1) Mar 15 to Jul 15; (2) as mapped on
      the Worland Field Office GIS database; (3)
     protecting nesting Greater sage-grouse.
CSU
     (1) The lease area may now or hereafter
      contain plants, animals, or their habitats
      determined to be threatened, endangered, or
      other special status species. BLM may
      recommend modifications to exploration and
      development proposals to further its
      conservation and management objective to avoid
     {\tt BLM-approved} activity that will contribute to
      a need to list such a species or their
     habitat. BLM may require modifications to or
      disapprove proposed activity that is likely to
     result in jeopardy to the continued existence
     of a proposed or listed threatened or
     endangered species or result in the
      destruction or adverse modification of a
      designated or proposed critical habitat. BLM
     will not approve any ground-disturbing
      activity that may affect any such species or
     critical habitat until it completes its
     obligations under applicable requirements of
      the Endangered Species Act as amended, 16
     U.S.C. \S 1531 <u>et</u> <u>seq</u>., including completion of
      any required procedure for conference or
     consultation; (2) entire lease; (3) protecting
      Centrocercus urophasianus (Greater sage-
     grouse).
```

954.680 Acres

WY-0904-044

WY-0904-045 120.000 Acres

T.0160N, R.0950W, 06th PM, WY Sec. 018 SENE, E2SE;

Sweetwater County Rock Springs FO Stipulations:

Lease Notice No. 1

Lease Notice No. 2

Lease Notice No. 3

Special Lease Stipulation

Special Lease Notice:

Monument Valley objectives are found in the Green River RMP ROD page 37 and are expected to be met. A transportation plan is required. A paleontological survey is required.

- TLS (1) Nov 15 to Apr 30; (2) as mapped on the Rock Springs Field Office GIS database; (3) protecting big game on crucial winter range.
- CSU (1) Surface occupancy or use within the Monument Valley Area will be restricted or prohibited unless the operator and surface managing agency arrive at an acceptable plan for mitigation of anticipated impacts; (2) as mapped on the Rock Springs Field Office GIS database; (3) protecting steep slopes, visual resources, recreational, watershed, cultural, and wildlife values.
- CSU (1) Surface occupancy or use will be restricted or prohibited unless the operator and surface managing agency arrive at an acceptable plan for mitigation of anticipated impacts; (2) as mapped on the Rock Springs Field Office GIS database; (3) protecting Class I and/or Class II Visual Resource Management Areas.
- CSU (1) The lease area may now or hereafter contain plants, animals, or their habitats determined to be threatened, endangered, or other special status species. BLM may recommend modifications to exploration and development proposals to further its conservation and management objective to avoid BLM-approved activity that will contribute to a need to list such a species or their habitat. BLM may require modifications to or disapprove proposed activity that is likely to result in jeopardy to the continued existence of a proposed or listed threatened or endangered species or result in the destruction or adverse modification of a designated or proposed critical habitat. BLM will not approve any ground-disturbing activity that may affect any such species or critical habitat until it completes its obligations under applicable requirements of the Endangered Species Act as amended, 16 U.S.C. § 1531 et seq., including completion of any required procedure for conference or consultation; (2) as mapped on the Rock Springs Field Office GIS database; (3) protecting Amphispiza billineata (Sage sparrow); Athene cunicularia (Burrowing owl); Brachylagus idahoensis (Pygmy rabbit); Buteo regalis (Ferruginous hawk); Centrocercus urophasianus (Greater sage-grouse); Charadrius melodus (Piping plover); Cynomys leucurus (White-tailed prairie dog); Lanius ludovicianus (Loggerhead shrike); Mustela nigripes (Black-footed ferret); Oreoscoptes montanus (Sage thrasher); Sorex nanus (Dwarf shrew); Spizella breweri (Brewer's sparrow); Thomomys clusius (Wyoming pocket gopher);

Vulpes velox (Swift fox); Species affected by water depletions from the Colorado River system.

CSU (1) Surface occupancy or use will be restricted or prohibited unless the operator and surface managing agency arrive at an acceptable plan for mitigation of anticipated impacts; (2) as mapped on the Rock Springs Field Office GIS database; (3) protecting steep slopes 25% or greater.

WY-0904-046 80.000 Acres

T.0150N, R.0960W, 06th PM, WY Sec. 025 SESW, NWSE;

Sweetwater County Rawlins FO

Stipulations:

Lease Notice No. 1

Lease Notice No. 2

Lease Notice No. 3

Special Lease Stipulation

- TLS (1) Mar 1 to Jul 15; (2) as mapped on the Rawlins Field Office GIS database; (3) protecting nesting Greater sage-grouse.
- TLS (1) Feb 1 to Jul 31; (2) as mapped on the Rawlins Field Office GIS database; (3) protecting nesting Raptors.
- CSU (1) The lease area may now or hereafter contain plants, animals, or their habitats determined to be threatened, endangered, or other special status species. BLM may recommend modifications to exploration and development proposals to further its conservation and management objective to avoid BLM-approved activity that will contribute to a need to list such a species or their habitat. BLM may require modifications to or disapprove proposed activity that is likely to result in jeopardy to the continued existence of a proposed or listed threatened or endangered species or result in the destruction or adverse modification of a designated or proposed critical habitat. BLM will not approve any ground-disturbing activity that may affect any such species or critical habitat until it completes its obligations under applicable requirements of the Endangered Species Act as amended, 16 U.S.C. § 1531 $\underline{\text{et}}$ $\underline{\text{seq.}}$, including completion of any required procedure for conference or consultation; (2) as mapped on the Rawlins Field Office GIS database; (3) protecting non block-cleared area for Mustela nigripes (Black-footed ferret); Species affected by water depletions from the Colorado River system; Centrocercus urophasianus (Greater sage-grouse).
- CSU (1) Surface occupancy or use within the Adobe Town Dispersed Recreation Use Area will be restricted or prohibited unless the operator and surface managing agency arrive at an acceptable plan for mitigation of anticipated impacts; (2) as mapped on the Rawlins Field Office GIS database; (3) protecting Recreational Opportunity Classes.

WY-0904-047

120.000 Acres

T.0150N, R.0960W, 06th PM, WY Sec. 025 NESE, S2SE;

Sweetwater County Rawlins FO ENDURANCE UNIT

Stipulations:

Lease Notice No. 1

Lease Notice No. 2

Lease Notice No. 3

Special Lease Stipulation

- TLS (1) Mar 1 to Jul 15; (2) as mapped on the Rawlins Field Office GIS database; (3) protecting nesting Greater sage-grouse.
- TLS (1) Feb 1 to Jul 31; (2) as mapped on the Rawlins Field Office GIS database; (3) protecting nesting Raptors.
- CSU (1) The lease area may now or hereafter contain plants, animals, or their habitats determined to be threatened, endangered, or other special status species. BLM may recommend modifications to exploration and development proposals to further its conservation and management objective to avoid BLM-approved activity that will contribute to a need to list such a species or their habitat. BLM may require modifications to or disapprove proposed activity that is likely to result in jeopardy to the continued existence of a proposed or listed threatened or endangered species or result in the destruction or adverse modification of a designated or proposed critical habitat. BT_IM will not approve any ground-disturbing activity that may affect any such species or critical habitat until it completes its obligations under applicable requirements of the Endangered Species Act as amended, 16 U.S.C. § 1531 et seq., including completion of any required procedure for conference or consultation; (2) as mapped on the Rawlins Field Office GIS database; (3) protecting non block-cleared area for *Mustela nigripes* (Black-footed ferret); Species affected by water depletions from the Colorado River system; Centrocercus urophasianus (Greater sage-grouse).
- CSU (1) Surface occupancy or use within the Adobe Town Dispersed Recreation Use Area will be restricted or prohibited unless the operator and surface managing agency arrive at an acceptable plan for mitigation of anticipated impacts; (2) as mapped on the Rawlins Field Office GIS database; (3) protecting Recreational Opportunity Classes.

WY-0904-048 160.000 Acres

T.0150N, R.0960W, 06th PM, WY Sec. 035 S2NE, NESE, SWSE;

Sweetwater County Rawlins FO

BARRICADE UNIT

Stipulations:

Lease Notice No. 1

Lease Notice No. 2

Lease Notice No. 3

Special Lease Stipulation

- TLS (1) Mar 1 to Jul 15; (2) as mapped on the Rawlins Field Office GIS database; (3) protecting nesting Greater sage-grouse.
- TLS (1) Feb 1 to Jul 31; (2) as mapped on the Rawlins Field Office GIS database; (3) protecting nesting Raptors.
- CSU (1) The lease area may now or hereafter contain plants, animals, or their habitats determined to be threatened, endangered, or other special status species. BLM may recommend modifications to exploration and development proposals to further its conservation and management objective to avoid BLM-approved activity that will contribute to a need to list such a species or their habitat. BLM may require modifications to or disapprove proposed activity that is likely to result in jeopardy to the continued existence of a proposed or listed threatened or endangered species or result in the destruction or adverse modification of a designated or proposed critical habitat. BLM will not approve any ground-disturbing activity that may affect any such species or critical habitat until it completes its obligations under applicable requirements of the Endangered Species Act as amended, 16 U.S.C. § 1531 et seq., including completion of any required procedure for conference or consultation; (2) as mapped on the Rawlins Field Office GIS database; (3) protecting non block-cleared area for Mustela nigripes (Black-footed ferret); Species affected by water depletions from the Colorado River system; Centrocercus urophasianus (Greater sage-grouse).
- CSU (1) Surface occupancy or use within the Adobe Town
 Dispersed Recreation Use Area will be restricted
 or prohibited unless the operator and surface
 managing agency arrive at an acceptable plan for
 mitigation of anticipated impacts; (2) as mapped
 on the Rawlins Field Office GIS database; (3)
 protecting Recreational Opportunity Classes.

WY-0904-049

625.920 Acres

T.0150N, R.0970W, 06th PM, WY Sec. 006 LOTS 1-7; 006 S2NE, SENW, E2SW, SE;

Sweetwater County Rock Springs FO DESOLATION ROAD UNIT Stipulations: Lease Notice No. 1

Lease Notice No. 2 Lease Notice No. 3

Special Lease Stipulation

Special Lease Notice:

Monument Valley objectives are found in the Green River RMP ROD page 37 and are expected to be met. A transportation plan is required. A paleontological survey is required.

(1) Surface occupancy or use within the Monument Valley Area will be restricted or prohibited unless the operator and surface managing agency arrive at an acceptable plan for mitigation of anticipated impacts; (2) as mapped on the Rock Springs Field Office GIS database; (3) protecting steep slopes, visual resources, recreational, watershed, cultural, and wildlife values.

CSII (1) Surface occupancy or use will be restricted or prohibited unless the operator and surface managing agency arrive at an acceptable plan for mitigation of anticipated impacts; (2) as mapped on the Rock Springs Field Office GIS database; (3) protecting Class I and/or Class II Visual Resource Management Areas.

(1) The lease area may now or hereafter contain plants, animals, or their habitats determined to be threatened, endangered, or other special status species. BLM may recommend modifications to exploration and development proposals to further its conservation and management objective to avoid BLM-approved activity that will contribute to a need to list such a species or their habitat. BLM may require modifications to or disapprove proposed activity that is likely to result in jeopardy to the continued existence of a proposed or listed threatened or endangered species or result in the destruction or adverse modification of a designated or proposed critical habitat. BLM will not approve any ground-disturbing activity that may affect any such species or critical habitat until it completes its obligations under applicable requirements of the Endangered Species Act as amended, 16 U.S.C. § 1531 $\underline{\text{et}}$ $\underline{\text{seq.}}$, including completion of any required procedure for conference or consultation; (2) as mapped on the Rock Springs Field Office GIS database; (3) protecting Amphispiza billineata (Sage sparrow); Athene cunicularia (Burrowing owl); Brachylagus idahoensis (Pygmy rabbit); Buteo regalis (Ferruginous hawk); Centrocercus urophasianus (Greater sage-grouse); Charadrius melodus (Piping plover); Cynomys leucurus (White-tailed prairie dog); Lanius ludovicianus (Loggerhead shrike); Mustela nigripes (Black-footed ferret); Oreoscoptes montanus (Sage thrasher); Sorex nanus (Dwarf shrew); Spizella breweri (Brewer's sparrow); Thomomys clusius (Wyoming pocket gopher); Vulpes velox (Swift fox); Species affected by water depletions from the Colorado River

CSU

(1) Surface occupancy or use will be restricted or prohibited unless the operator and surface managing agency arrive at an acceptable plan for mitigation of anticipated impacts; (2) as mapped on the Rock Springs Field Office GIS database; (3) protecting steep slopes 25% or greater.

```
WY-0904-050
                     2218.930 Acres
  T.0160N, R.0970W, 06th PM, WY
    Sec. 004 S2;
              LOTS 1-12;
        006
         006 E2SW, SE;
         008
              ALL;
         018
              LOTS 2-4;
        018
              E2, SENW, E2SW;
Sweetwater County
Rock Springs FO
Stipulations:
Lease Notice No. 1
Lease Notice No. 2
Lease Notice No. 3
Special Lease Stipulation
      (1) As mapped on the Rock Springs Field
      Office GIS database; (2) protecting Raptor
      nests.
TLS
      (1) Feb 1 to Jul 31; (2) as mapped on
      the Rock Springs Field Office GIS database;
      (3) protecting nesting Raptors.
CSU
      (1) The lease area may now or hereafter
      contain plants, animals, or their habitats
      determined to be threatened, endangered, or
      other special status species. BLM may
      recommend modifications to exploration and
      development proposals to further its
      conservation and management objective to avoid
      BLM-approved activity that will contribute to
      a need to list such a species or their
      habitat. BLM may require modifications to or
      disapprove proposed activity that is likely to
      result in jeopardy to the continued existence
      of a proposed or listed threatened or
      endangered species or result in the
      destruction or adverse modification of a
      designated or proposed critical habitat.
      will not approve any ground-disturbing
      activity that may affect any such species or
      critical habitat until it completes its
      obligations under applicable requirements of
      the Endangered Species Act as amended, 16
      U.S.C. § 1531 et seq., including completion of
      any required procedure for conference or
      consultation; (2) as mapped on the Rock
      Springs Field Office GIS database; (3)
      protecting Amphispiza billineata (Sage
      sparrow); Athene cunicularia (Burrowing owl);
      Brachylagus idahoensis (Pygmy rabbit); Buteo
      regalis (Ferruginous hawk); Centrocercus
      urophasianus (Greater sage-grouse); Charadrius
      melodus (Piping plover); Cynomys leucurus
      (White-tailed prairie dog); Lanius
      ludovicianus (Loggerhead shrike); Mustela
      nigripes (Black-footed ferret); Oreoscoptes
      montanus (Sage thrasher); Sorex nanus (Dwarf
      shrew); Spizella breweri (Brewer's sparrow);
      Thomomys clusius (Wyoming pocket gopher);
      Vulpes velox (Swift fox); Species affected by
      water depletions from the Colorado River
      system.
CSU
      (1) Surface occupancy or use within 1/2
      mile of active raptor nests will be restricted
      or prohibited unless the operator and surface
      managing agency arrive at an acceptable plan
      for mitigation of anticipated impacts; (2) as
      mapped on the Rock Springs Field Office GIS
     database; (3) protecting raptor nesting areas.
CSU
      (1) Surface occupancy or use within 1/4
      mile or visual horizon of the trail, whichever
      is closer, may be restricted or prohibited
      unless the operator and surface managing
      agency arrive at an acceptable plan for
```

mitigation of anticipated impacts; (2) as mapped on the Rock Springs Field Office GIS database; (3) protecting cultural and scenic values of the Overland Trail.

WY-0904-051

1360.000 Acres

T.0160N, R.0970W, 06th PM, WY

Sec. 027 E2SE; 028 ALL;

028 ALL;

Sweetwater County Rock Springs FO

DESOLATION ROAD UNIT

Stipulations:

Lease Notice No. 1

Lease Notice No. 2

Lease Notice No. 3

Special Lease Stipulation

Special Lease Notice:

Monument Valley objectives are found in the Green River RMP ROD page 37 and are expected to be met. A transportation plan is required. A paleontological survey is required.

- NSO (1) As mapped on the Rock Springs Field
 Office GIS database; (2) protecting Raptor
 nests.
- TLS (1) Feb 1 to Jul 31; (2) as mapped on the Rock Springs Field Office GIS database;
 - (3) protecting nesting Raptors.
- CSU (1) Surface occupancy or use within the Monument Valley Area will be restricted or prohibited unless the operator and surface managing agency arrive at an acceptable plan for mitigation of anticipated impacts; (2) as mapped on the Rock Springs Field Office GIS database; (3) protecting steep slopes, visual resources, recreational, watershed, cultural, and wildlife values.
- CSU (1) Surface occupancy or use will be restricted or prohibited unless the operator and surface managing agency arrive at an acceptable plan for mitigation of anticipated impacts; (2) as mapped on the Rock Springs Field Office GIS database; (3) protecting Class I and/or Class II Visual Resource Management Areas.
- (1) The lease area may now or hereafter contain plants, animals, or their habitats determined to be threatened, endangered, or other special status species. BLM may recommend modifications to exploration and development proposals to further its conservation and management objective to avoid BLM-approved activity that will contribute to a need to list such a species or their habitat. BLM may require modifications to or disapprove proposed activity that is likely to result in jeopardy to the continued existence of a proposed or listed threatened or endangered species or result in the destruction or adverse modification of a designated or proposed critical habitat. BLM will not approve any ground-disturbing activity that may affect any such species or critical habitat until it completes its obligations under applicable requirements of the Endangered Species Act as amended, 16 U.S.C. § 1531 $\underline{\text{et}}$ $\underline{\text{seq.}}$, including completion of any required procedure for conference or consultation; (2) as mapped on the Rock Springs Field Office GIS database; (3) protecting Amphispiza billineata (Sage sparrow); Athene cunicularia (Burrowing owl); Brachylagus idahoensis (Pygmy rabbit); Buteo regalis (Ferruginous hawk); Centrocercus urophasianus (Greater sage-grouse); Charadrius melodus (Piping plover); Cynomys leucurus (White-tailed prairie dog); Lanius

ludovicianus (Loggerhead shrike); Mustela nigripes (Black-footed ferret); Oreoscoptes montanus (Sage thrasher); Sorex nanus (Dwarf shrew); Spizella breweri (Brewer's sparrow); Thomomys clusius (Wyoming pocket gopher); Vulpes velox (Swift fox); Species affected by water depletions from the Colorado River system.

- CSU (1) Surface occupancy or use within will be restricted or prohibited unless the operator and surface managing agency arrive at an acceptable plan for mitigation of anticipated impacts; (2) as mapped on the Rock Springs Field Office GIS database; (3) protecting steep slopes 25% or greater.
- CSU (1) Surface occupancy or use within 1/2
 mile of active Raptor nests will be restricted
 or prohibited unless the operator and surface
 managing agency arrive at an acceptable plan
 for mitigation of anticipated impacts; (2) as
 mapped on the Rock Springs Field Office GIS
 database; (3) protecting Raptor nesting areas.

WY-0904-052 621.320 Acres

T.0160N, R.0970W, 06th PM, WY Sec. 030 LOTS 1-4; 030 E2,E2W2;

Sweetwater County Rock Springs FO Stipulations:

Lease Notice No. 2 Lease Notice No. 3

Special Lease Stipulation

Special Lease Notice:

Monument Valley objectives are found in the Green River RMP ROD page 37 and are expected to be met. A transportation plan is required. A paleontological survey is required.

- NSO (1) As mapped on the Rock Springs Field Office GIS database; (2) protecting Raptor nests.
- TLS (1) Feb 1 to Jul 31; (2) as mapped on the Rock Springs Field Office GIS database; (3) protecting nesting Raptors.
- CSU (1) Surface occupancy or use within the Monument Valley Area will be restricted or prohibited unless the operator and surface managing agency arrive at an acceptable plan for mitigation of anticipated impacts; (2) as mapped on the Rock Springs Field Office GIS database; (3) protecting steep slopes, visual resources, recreational, watershed, cultural, and wildlife values.
- CSU (1) Surface occupancy or use will be restricted or prohibited unless the operator and surface managing agency arrive at an acceptable plan for mitigation of anticipated impacts; (2) as mapped on the Rock Springs Field Office GIS database; (3) protecting Class I and/or Class II Visual Resource Management Areas.
- (1) The lease area may now or hereafter CSU contain plants, animals, or their habitats determined to be threatened, endangered, or other special status species. BLM may recommend modifications to exploration and development proposals to further its conservation and management objective to avoid BLM-approved activity that will contribute to a need to list such a species or their habitat. BLM may require modifications to or disapprove proposed activity that is likely to result in jeopardy to the continued existence of a proposed or listed threatened or endangered species or result in the destruction or adverse modification of a designated or proposed critical habitat. BLM will not approve any ground-disturbing activity that may affect any such species or critical habitat until it completes its obligations under applicable requirements of the Endangered Species Act as amended, 16 U.S.C. § 1531 $\underline{\text{et}}$ $\underline{\text{seq.}}$, including completion of any required procedure for conference or consultation; (2) as mapped on the Rock Springs Field Office GIS database; (3) protecting Amphispiza billineata (Sage sparrow); Athene cunicularia (Burrowing owl); Brachylagus idahoensis (Pygmy rabbit); Buteo regalis (Ferruginous hawk); Centrocercus urophasianus (Greater sage-grouse); Charadrius melodus (Piping plover); Cynomys leucurus (White-tailed prairie dog); Lanius ludovicianus (Loggerhead shrike); Mustela nigripes (Black-footed ferret); Oreoscoptes

montanus (Sage thrasher); Sorex nanus (Dwarf shrew); Spizella breweri (Brewer's sparrow); Thomomys clusius (Wyoming pocket gopher); Vulpes velox (Swift fox); Species affected by water depletions from the Colorado River system.

(1) Surface occupancy or use within will be restricted or prohibited unless the operator and surface managing agency arrive at an acceptable plan for mitigation of anticipated impacts; (2) as mapped on the Rock Springs Field Office GIS database; (3) protecting steep slopes 25% or greater.

CSU

(1) Surface occupancy or use within 1/2
mile of active Raptor nests will be restricted
or prohibited unless the operator and surface
managing agency arrive at an acceptable plan
for mitigation of anticipated impacts; (2) as
mapped on the Rock Springs Field Office GIS
database; (3) protecting Raptor nesting areas.

```
WY-0904-053
                    1309.240 Acres
  T.0570N, R.0970W, 06th PM, WY
   Sec. 004 LOTS 1;
        004
              SENE, S2;
        005
             LOTS 1,2;
        0.05
              S2NE, SE;
        006
              LOTS 3,4;
        006
             SENW;
        009
             E2;
        026
             SWNE, NWNW, W2SENW, NWSE;
Big Horn County
Cody FO
Stipulations:
Lease Notice No. 1
Lease Notice No. 2
Lease Notice No. 3
Special Lease Stipulation
     (1) Feb 1 to Jul 31; (2) as mapped on
     the Cody Field Office GIS database; (3)
     protecting nesting Raptors.
     (1) Apr 10 to Jul 10; (2) as mapped on
TLS
     the Cody Field Office GIS database; (3)
     protecting nesting Long Billed curlew and/or
     Mountain plover.
CSU
     (1) Surface occupancy or use within 1/4
     mile or visual horizon of the trail, whichever
     is closer, may be restricted or prohibited
     unless the operator and surface managing
     agency arrive at an acceptable plan for
     mitigation of anticipated impacts; (2) as
     mapped on the Cody Field Office GIS database;
      (3) protecting cultural and scenic values of
     the Sidon Ditch and the Bridger Trail.
     (1) Surface occupancy or use within 500'
CSU
     of riparian areas will be restricted or
     prohibited unless the operator and surface
     managing agency arrive at an acceptable plan
      for mitigation of anticipated impacts; (2) as
     mapped on the Cody Field Office GIS database;
     (3) protecting aquatic, watershed and riparian
     areas.
CSII
     (1) The lease area may now or hereafter
     contain plants, animals, or their habitats
     determined to be threatened, endangered, or
     other special status species. BLM may
     recommend modifications to exploration and
     development proposals to further its
     conservation and management objective to avoid
     BLM-approved activity that will contribute to
     a need to list such a species or their
     habitat. BLM may require modifications to or
     disapprove proposed activity that is likely to
     result in jeopardy to the continued existence
     of a proposed or listed threatened or
     endangered species or result in the
     destruction or adverse modification of a
     designated or proposed critical habitat. BLM
```

will not approve any ground-disturbing activity that may affect any such species or critical habitat until it completes its obligations under applicable requirements of the Endangered Species Act as amended, 16 U.S.C. § 1531 et seq., including completion of any required procedure for conference or consultation; (2) entire lease; (3) protecting Species listed under the Endangered Species Act as amended, 16 U.S.C. § 1531 et seq.

```
WY-0904-054
                     272.600 Acres
  T.0570N, R.0970W, 06th PM, WY
    Sec. 028 TR 9 (EXCL 4.13 AC IN RR
              ROW WYW0153949);
        028
         032
              SENW, SW;
         032
              TR 3;
Big Horn County
Codv FO
Stipulations:
Lease Notice No. 1
Lease Notice No. 2
Lease Notice No. 3
Special Lease Stipulation
      (1) Feb 1 to Jul 31; (2) as mapped on
      the Cody Field Office GIS database; (3)
      protecting nesting Raptors.
TLS
      (1) Apr 10 to Jul 10; (2) as mapped on
      the Cody Field Office GIS database; (3)
      protecting nesting Long Billed curlew and/or
      Mountain plover.
CSU
      (1) Surface occupancy or use within 500'
      of riparian areas will be restricted or
      prohibited unless the operator and surface
      managing agency arrive at an acceptable plan
      for mitigation of anticipated impacts; (2) as
      mapped on the Cody Field Office GIS database;
      (3) protecting aquatic, watershed and riparian
      areas.
CSU (1) The lease area may now or hereafter
      contain plants, animals, or their habitats
      determined to be threatened, endangered, or
      other special status species. BLM may
      recommend modifications to exploration and
      development proposals to further its
      conservation and management objective to avoid
      BLM-approved activity that will contribute to
      a need to list such a species or their
      habitat. BLM may require modifications to or
      disapprove proposed activity that is likely to
     result in jeopardy to the continued existence
      of a proposed or listed threatened or
      endangered species or result in the
     destruction or adverse modification of a
     designated or proposed critical habitat. BLM
      will not approve any ground-disturbing
      activity that may affect any such species or
      critical habitat until it completes its
      obligations under applicable requirements of
      the Endangered Species Act as amended, 16
      U.S.C. \S 1531 <u>et</u> <u>seq</u>., including completion of
      any required procedure for conference or
      consultation; (2) entire lease; (3) protecting
      Species listed under the Endangered Species
      Act as amended, 16 U.S.C. § 1531 et seq.
```

WY-0904-055 66.700 Acres

T.0570N, R.0970W, 06th PM, WY Sec. 029 TR 7,8; 030 TR 25,27,29;

Big Horn County

Cody FO

Stipulations:

Lease Notice No. 1

Lease Notice No. 2

Lease Notice No. 3

Special Lease Stipulation

- (1) Feb 1 to Jul 31; (2) as mapped on the Cody Field Office GIS database; (3) protecting nesting Raptors.
- (1) Apr 10 to Jul 10; (2) as mapped on TLS the Cody Field Office GIS database; (3) protecting nesting Long Billed curlew and/or Mountain plover.
- CSU (1) Surface occupancy or use within 500' of riparian areas will be restricted or prohibited unless the operator and surface managing agency arrive at an acceptable plan for mitigation of anticipated impacts; (2) as mapped on the Cody Field Office GIS database; (3) protecting aquatic, watershed and riparian areas.
- CSII (1) The lease area may now or hereafter contain plants, animals, or their habitats determined to be threatened, endangered, or other special status species. BLM may recommend modifications to exploration and development proposals to further its conservation and management objective to avoid BLM-approved activity that will contribute to a need to list such a species or their habitat. BLM may require modifications to or disapprove proposed activity that is likely to result in jeopardy to the continued existence of a proposed or listed threatened or endangered species or result in the destruction or adverse modification of a designated or proposed critical habitat. BLM will not approve any ground-disturbing activity that may affect any such species or critical habitat until it completes its obligations under applicable requirements of the Endangered Species Act as amended, 16 U.S.C. § 1531 et seq., including completion of any required procedure for conference or consultation; (2) entire lease; (3) protecting Species listed under the Endangered Species Act as amended, 16 U.S.C. § 1531 et seq.

```
WY-0904-056
                  1912.590 Acres
```

T.0580N, R.0970W, 06th PM, WY Sec. 020 LOTS 1,2; S2NE, SE; 020 028 NW; 030 LOTS 1-4: 030 NE, E2NW, N2SE, SESE; 031 LOTS 3,4; 031 E2SW, SE;

ATITI:

Big Horn County

Cody FO

Stipulations:

Lease Notice No. 1 Lease Notice No. 2

032

Lease Notice No. 3

Special Lease Stipulation

- TLS (1) Feb 1 to Jul 31; (2) as mapped on the Cody Field Office GIS database; (3) protecting nesting Raptors.
- (1) Apr 10 to Jul 10; (2) as mapped on TLS the Cody Field Office GIS database; (3) protecting nesting Long Billed curlew and/or Mountain plover.
- CSU (1) Surface occupancy or use within 1/4 mile or visual horizon of the trail, whichever is closer, may be restricted or prohibited unless the operator and surface managing agency arrive at an acceptable plan for mitigation of anticipated impacts; (2) as mapped on the Cody Field Office GIS database; (3) protecting cultural and scenic values of the Bridger Trail.
- CSU (1) Surface occupancy or use within 500' of riparian areas will be restricted or prohibited unless the operator and surface managing agency arrive at an acceptable plan for mitigation of anticipated impacts; (2) as mapped on the Cody Field Office GIS database; (3) protecting aquatic, watershed and riparian areas.
- CSU (1) The lease area may now or hereafter contain plants, animals, or their habitats determined to be threatened, endangered, or other special status species. BLM may recommend modifications to exploration and development proposals to further its conservation and management objective to avoid BLM-approved activity that will contribute to a need to list such a species or their habitat. BLM may require modifications to or disapprove proposed activity that is likely to result in jeopardy to the continued existence of a proposed or listed threatened or endangered species or result in the destruction or adverse modification of a designated or proposed critical habitat. BLM will not approve any ground-disturbing activity that may affect any such species or critical habitat until it completes its obligations under applicable requirements of the Endangered Species Act as amended, 16 U.S.C. § 1531 $\underline{\text{et}}$ $\underline{\text{seq.}}$, including completion of any required procedure for conference or consultation; (2) entire lease; (3) protecting Species listed under the Endangered Species Act as amended, 16 U.S.C. § 1531 et seq.

```
WY-0904-057
                    2320.000 Acres
  T.0130N, R.0980W, 06th PM, WY
   Sec. 007 E2, E2W2;
        008
              ALL:
        017
              W2,SE;
              S2NE, E2W2, SE;
        018
        019
              E2;
Sweetwater County
Rawlins FO
Stipulations:
Lease Notice No. 1
Lease Notice No. 2
Lease Notice No. 3
Special Lease Stipulation
     (1) Feb 1 to Jul 31; (2) as mapped on
TLS
     the Rawlins Field Office GIS database; (3)
     protecting nesting Raptors.
CSU
     (1) The lease area may now or hereafter
     contain plants, animals, or their habitats
     determined to be threatened, endangered, or
     other special status species. BLM may
     recommend modifications to exploration and
     development proposals to further its
     conservation and management objective to avoid
     BLM-approved activity that will contribute to
     a need to list such a species or their
     habitat. BLM may require modifications to or
     disapprove proposed activity that is likely to
     result in jeopardy to the continued existence
     of a proposed or listed threatened or
     endangered species or result in the
     destruction or adverse modification of a
     designated or proposed critical habitat.
                                                BT<sub>1</sub>M
     will not approve any ground-disturbing
     activity that may affect any such species or
     critical habitat until it completes its
     obligations under applicable requirements of
     the Endangered Species Act as amended, 16
     U.S.C. § 1531 et seq., including completion of
     any required procedure for conference or
     consultation; (2) as mapped on the Rawlins
     Field Office GIS database; (3) protecting
```

CSII (1) Surface occupancy or use within the Adobe Town Dispersed Recreation Use Area will be restricted or prohibited unless the operator and surface managing agency arrive at an acceptable plan for mitigation of anticipated impacts; (2) as mapped on the Rawlins Field Office GIS database; (3) protecting Recreational Opportunity Classes.

Colorado River system.

Species affected by water depletions from the

```
T.0130N, R.0980W, 06th PM, WY
    Sec. 020 N2, SE;
         021
               AT.T.:
         028
               ALL;
         029
               NE, SW;
         030
               E2;
Sweetwater County
Rawlins FO
```

WY-0904-058

Stipulations:

Lease Notice No. 1 Lease Notice No. 2

Lease Notice No. 3

Special Lease Stipulation

(1) Feb 1 to Jul 31; (2) as mapped on TLS the Rawlins Field Office GIS database; (3) protecting nesting Raptors.

2400.000 Acres

TLS (1) Nov 15 to Apr 30; (2) as mapped on the Rawlins Field Office GIS database; (3) protecting big game on crucial winter range.

CSU (1) The lease area may now or hereafter contain plants, animals, or their habitats determined to be threatened, endangered, or other special status species. BLM may recommend modifications to exploration and development proposals to further its conservation and management objective to avoid BLM-approved activity that will contribute to a need to list such a species or their habitat. BLM may require modifications to or disapprove proposed activity that is likely to result in jeopardy to the continued existence of a proposed or listed threatened or endangered species or result in the destruction or adverse modification of a designated or proposed critical habitat. BLM will not approve any ground-disturbing activity that may affect any such species or critical habitat until it completes its obligations under applicable requirements of the Endangered Species Act as amended, 16 U.S.C. § 1531 $\underline{\text{et}}$ $\underline{\text{seq.,}}$ including completion of any required procedure for conference or consultation; (2) as mapped on the Rawlins Field Office GIS database; (3) protecting Species affected by water depletions from the Colorado River system.

CSU (1) Surface occupancy or use within the Adobe Town Dispersed Recreation Use Area will be restricted or prohibited unless the operator and surface managing agency arrive at an acceptable plan for mitigation of anticipated impacts; (2) as mapped on the Rawlins Field Office GIS database; (3) protecting Recreational Opportunity Classes.

WY-0904-059 2281.550 Acres

T.0150N, R.0980W, 06th PM, WY Sec. 002 LOTS 1-4; S2N2,S2; 002 012 W2NW,SW; 013 NENW; 014 ALL; 023 AT.T.: 024 W2SW;

Sweetwater County Rock Springs FO Stipulations: Lease Notice No. 1 Lease Notice No. 2 Lease Notice No. 3 Special Lease Stipulation

Special Lease Notice:

Monument Valley objectives are found in the Green River RMP ROD page 37 and are expected to be met. A transportation plan is required. A paleontological survey is required.

- NSO (1) As mapped on the Rock Springs Field Office GIS database; (2) protecting Raptor nests.
- TLS (1) Feb 1 to Jul 31; (2) as mapped on the Rock Springs Field Office GIS database;
 - (3) protecting nesting Raptors.
- (1) Surface occupancy or use within the Monument Valley Area will be restricted or prohibited unless the operator and surface managing agency arrive at an acceptable plan for mitigation of anticipated impacts; (2) as mapped on the Rock Springs Field Office GIS database; (3) protecting steep slopes, visual resources, recreational, watershed, cultural, and wildlife values.
- CSU (1) Surface occupancy or use will be restricted or prohibited unless the operator and surface managing agency arrive at an acceptable plan for mitigation of anticipated impacts; (2) as mapped on the Rock Springs Field Office GIS database; (3) protecting Class I and/or Class II Visual Resource Management Areas.
- CSII (1) The lease area may now or hereafter contain plants, animals, or their habitats determined to be threatened, endangered, or other special status species. BLM may recommend modifications to exploration and development proposals to further its conservation and management objective to avoid BLM-approved activity that will contribute to a need to list such a species or their habitat. BLM may require modifications to or disapprove proposed activity that is likely to result in jeopardy to the continued existence of a proposed or listed threatened or endangered species or result in the destruction or adverse modification of a designated or proposed critical habitat. will not approve any ground-disturbing activity that may affect any such species or critical habitat until it completes its obligations under applicable requirements of the Endangered Species Act as amended, 16 U.S.C. § 1531 $\underline{\text{et}}$ $\underline{\text{seq}}$., including completion of any required procedure for conference or consultation; (2) as mapped on the Rock Springs Field Office GIS database; (3) protecting Amphispiza billineata (Sage sparrow); Athene cunicularia (Burrowing owl); Brachylagus idahoensis (Pygmy rabbit); Buteo regalis (Ferruginous hawk); Centrocercus

urophasianus (Greater sage-grouse); Charadrius melodus (Piping plover); Cynomys leucurus (White-tailed prairie dog); Lanius ludovicianus (Loggerhead shrike); Mustela nigripes (Black-footed ferret); Oreoscoptes montanus (Sage thrasher); Sorex nanus (Dwarf shrew); Spizella breweri (Brewer's sparrow); Thomomys clusius (Wyoming pocket gopher); Vulpes velox (Swift fox); Species affected by water depletions from the Colorado River system.

- CSU (1) Surface occupancy or use within will be restricted or prohibited unless the operator and surface managing agency arrive at an acceptable plan for mitigation of anticipated impacts; (2) as mapped on the Rock Springs Field Office GIS database; (3) protecting Steep slopes 25% or greater.
- CSU (1) Surface occupancy or use within 1/2 mile of active Raptor nests will be restricted or prohibited unless the operator and surface managing agency arrive at an acceptable plan for mitigation of anticipated impacts; (2) as mapped on the Rock Springs Field Office GIS database; (3) protecting Raptor nesting areas.

```
WY-0904-060
                     2306.320 Acres
  T.0150N, R.0980W, 06th PM, WY
    Sec. 020 SWSW;
        029
              S2;
             LOTS 1-4;
        030
             E2,E2W2;
        030
        031
              LOTS 1-4;
        031 E2,E2W2;
        032 ALL;
Sweetwater County
Rawlins FO
Rock Springs FO
Stipulations:
Lease Notice No. 1
Lease Notice No. 2
Lease Notice No. 3
Special Lease Stipulation
CSII
     (1) The lease area may now or hereafter
     contain plants, animals, or their habitats
     determined to be threatened, endangered, or
     other special status species. BLM may
     recommend modifications to exploration and
     development proposals to further its
     conservation and management objective to avoid
     BLM-approved activity that will contribute to
     a need to list such a species or their
     habitat. BLM may require modifications to or
     disapprove proposed activity that is likely to
     result in jeopardy to the continued existence
     of a proposed or listed threatened or
     endangered species or result in the
     destruction or adverse modification of a
     designated or proposed critical habitat. BLM
     will not approve any ground-disturbing
     activity that may affect any such species or
     critical habitat until it completes its
     obligations under applicable requirements of
     the Endangered Species Act as amended, 16
     U.S.C. § 1531 et seq., including completion of
     any required procedure for conference or
     consultation; (2) as mapped on the Rock
      Springs Field Office GIS database and the
     Rawlins Field Office GIS database; (3)
     protecting Amphispiza billineata (Sage
     sparrow); Athene cunicularia (Burrowing owl);
     Brachylagus idahoensis (Pygmy rabbit); Buteo
     regalis (Ferruginous hawk); Centrocercus
     urophasianus (Greater sage-grouse); Charadrius
     melodus (Piping plover); Cynomys leucurus
      (White-tailed prairie dog); Lanius
     ludovicianus (Loggerhead shrike); Mustela
     nigripes (Black-footed ferret); Oreoscoptes
     montanus (Sage thrasher); Sorex nanus (Dwarf
     shrew); Spizella breweri (Brewer's sparrow);
      Thomomys clusius (Wyoming pocket gopher);
      Vulpes velox (Swift fox); Species affected by
     water depletions from the Colorado River
     system.
CSII
     (1) Surface occupancy or use within the Adobe Town
     Dispersed Recreation Use Area will be restricted
     or prohibited unless the operator and surface
     managing agency arrive at an acceptable plan for
     mitigation of anticipated impacts; (2) as mapped
     on the Rawlins Field Office GIS database; (3)
     protecting Recreational Opportunity Classes.
```

WY-0904-061

2280.000 Acres

T.0150N, R.0980W, 06th PM, WY Sec. 022 ALL; 025 W2,W2SE; 026 ALL;

027 N2, N2SW, SESW, SE;

Sweetwater County
Rock Springs FO
Stipulations:
Lease Notice No. 1
Lease Notice No. 2
Lease Notice No. 3
Special Lease Stipulation

Special Lease Notice:

Monument Valley objectives are found in the Green River RMP ROD page 37 and are expected to be met. A transportation plan is required. A paleontological survey is required.

- (1) Surface occupancy or use within the Monument Valley Area will be restricted or prohibited unless the operator and surface managing agency arrive at an acceptable plan for mitigation of anticipated impacts; (2) as mapped on the Rock Springs Field Office GIS database; (3) protecting steep slopes, visual resources, recreational, watershed, cultural, and wildlife values.
- CSU (1) Surface occupancy or use will be restricted or prohibited unless the operator and surface managing agency arrive at an acceptable plan for mitigation of anticipated impacts; (2) as mapped on the Rock Springs Field Office GIS database; (3) protecting Class I and/or Class II Visual Resource Management Areas.
- CSU (1) The lease area may now or hereafter contain plants, animals, or their habitats determined to be threatened, endangered, or other special status species. BLM may recommend modifications to exploration and development proposals to further its conservation and management objective to avoid BLM-approved activity that will contribute to a need to list such a species or their habitat. BLM may require modifications to or disapprove proposed activity that is likely to result in jeopardy to the continued existence of a proposed or listed threatened or endangered species or result in the destruction or adverse modification of a designated or proposed critical habitat. will not approve any ground-disturbing activity that may affect any such species or critical habitat until it completes its obligations under applicable requirements of the Endangered Species Act as amended, 16 U.S.C. § 1531 et seq., including completion of any required procedure for conference or consultation; (2) as mapped on the Rock Springs Field Office GIS database; (3) protecting Amphispiza billineata (Sage sparrow); Athene cunicularia (Burrowing owl); Brachylagus idahoensis (Pygmy rabbit); Buteo regalis (Ferruginous hawk); Centrocercus urophasianus (Greater sage-grouse); Charadrius melodus (Piping plover); Cynomys leucurus (White-tailed prairie dog); Lanius ludovicianus (Loggerhead shrike); Mustela nigripes (Black-footed ferret); Oreoscoptes montanus (Sage thrasher); Sorex nanus (Dwarf shrew); Spizella breweri (Brewer's sparrow); Thomomys clusius (Wyoming pocket gopher); Vulpes velox (Swift fox); Species affected by

water depletions from the Colorado River system.

CSU

- (1) Surface occupancy or use will be restricted or prohibited unless the operator and surface managing agency arrive at an acceptable plan for mitigation of anticipated impacts; (2) as mapped on the Rock Springs Field Office GIS database; (3) protecting steep slopes 25% or greater.
- CSU (1) Surface occupancy or use within 1/2 mile of active Raptor nests will be restricted or prohibited unless the operator and surface managing agency arrive at an acceptable plan for mitigation of anticipated impacts; (2) as mapped on the Rock Springs Field Office GIS database; (3) protecting Raptor nesting areas.

WY-0904-062 2440.000 Acres T.0150N, R.0980W, 06th PM, WY Sec. 028 NENE, W2E2, W2, SESE; 033 ALL: 034 NE, NENW, S2NW, S2; 035 ALL; Sweetwater County Rawlins FO Rock Springs FO Stipulations: Lease Notice No. 1 Lease Notice No. 2 Lease Notice No. 3 Special Lease Stipulation (1) Surface occupancy or use will be CSII restricted or prohibited unless the operator and surface managing agency arrive at an acceptable plan for mitigation of anticipated impacts; (2) as mapped on the Rock Springs Field Office GIS database; (3) protecting Class I and/or Class II Visual Resource Management Areas. CSU (1) The lease area may now or hereafter contain plants, animals, or their habitats determined to be threatened, endangered, or other special status species. BLM may recommend modifications to exploration and development proposals to further its conservation and management objective to avoid BLM-approved activity that will contribute to a need to list such a species or their habitat. BLM may require modifications to or disapprove proposed activity that is likely to result in jeopardy to the continued existence of a proposed or listed threatened or endangered species or result in the destruction or adverse modification of a designated or proposed critical habitat. BLM will not approve any ground-disturbing activity that may affect any such species or critical habitat until it completes its obligations under applicable requirements of the Endangered Species Act as amended, 16 U.S.C. § 1531 et seq., including completion of any required procedure for conference or consultation; (2) as mapped on the Rock Springs Field Office GIS database and the Rawlins Field Office GIS database; (3) protecting Amphispiza billineata (Sage sparrow); Athene cunicularia (Burrowing owl); Brachylagus idahoensis (Pygmy rabbit); Buteo regalis (Ferruginous hawk); Centrocercus urophasianus (Greater sage-grouse); Charadrius melodus (Piping plover); Cynomys leucurus (White-tailed prairie dog); Lanius ludovicianus (Loggerhead shrike); Mustela nigripes (Black-footed ferret); Oreoscoptes montanus (Sage thrasher); Sorex nanus (Dwarf shrew); Spizella breweri (Brewer's sparrow); Thomomys clusius (Wyoming pocket gopher); Vulpes velox (Swift fox); Species affected by water depletions from the Colorado River system.

(1) Surface occupancy or use within the Adobe Town Dispersed Recreation Use Area will be restricted or prohibited unless the operator and surface managing agency arrive at an acceptable plan for mitigation of anticipated impacts; (2) as mapped on the Rawlins Field Office GIS database; (3) protecting Recreational Opportunity Classes.

CSU

```
WY-0904-063
                    2030.200 Acres
 T.0160N, R.0980W, 06th PM, WY
```

Sec. 002 LOTS 1-8;

S2; 010 ALL; 012 ALL;

002

Sweetwater County Rock Springs FO

Stipulations:

Lease Notice No. 1

Lease Notice No. 2

Lease Notice No. 3

Special Lease Stipulation

(1) As mapped on the Rock Springs Field Office GIS database; (2) protecting Raptor

(1) Feb 1 to Jul 31; (2) as mapped on TLS the Rock Springs Field Office GIS database;

(3) protecting nesting Raptors.

CSU (1) The lease area may now or hereafter contain plants, animals, or their habitats determined to be threatened, endangered, or other special status species. BLM may recommend modifications to exploration and development proposals to further its conservation and management objective to avoid BLM-approved activity that will contribute to a need to list such a species or their habitat. BLM may require modifications to or disapprove proposed activity that is likely to result in jeopardy to the continued existence of a proposed or listed threatened or endangered species or result in the destruction or adverse modification of a designated or proposed critical habitat. BLM will not approve any ground-disturbing activity that may affect any such species or critical habitat until it completes its obligations under applicable requirements of the Endangered Species Act as amended, 16 U.S.C. § 1531 $\underline{\text{et}}$ $\underline{\text{seq}}$., including completion of any required procedure for conference or consultation; (2) as mapped on the Rock Springs Field Office GIS database; (3) protecting Amphispiza billineata (Sage sparrow); Athene cunicularia (Burrowing owl); Brachylagus idahoensis (Pygmy rabbit); Buteo regalis (Ferruginous hawk); Centrocercus urophasianus (Greater sage-grouse); Charadrius melodus (Piping plover); Cynomys leucurus (White-tailed prairie dog); Lanius ludovicianus (Loggerhead shrike); Mustela nigripes (Black-footed ferret); Oreoscoptes montanus (Sage thrasher); Sorex nanus (Dwarf shrew); Spizella breweri (Brewer's sparrow); Thomomys clusius (Wyoming pocket gopher); Vulpes velox (Swift fox); Species affected by

CSU (1) Surface occupancy or use within 1/2 mile of active Raptor nests will be restricted or prohibited unless the operator and surface managing agency arrive at an acceptable plan for mitigation of anticipated impacts; (2) as mapped on the Rock Springs Field Office GIS database; (3) protecting Raptor nesting areas. CSU (1) Surface occupancy or use within 1/4 mile or visual horizon of the trail, whichever is closer, may be restricted or prohibited unless the operator and surface managing agency arrive at an acceptable plan for mitigation of anticipated impacts; (2) as mapped on the Rock Springs Field Office GIS

water depletions from the Colorado River

system.

database; (3) protecting cultural and scenic values of the Overland Trail.

WY-0904-064 2134.840 Acres T.0160N, R.0980W, 06th PM, WY Sec. 004 LOTS 1-8; 004 S2; 006 LOTS 1-12; 006 E2SW, SE; 008 ALL: Sweetwater County Rock Springs FO Stipulations: Lease Notice No. 1 Lease Notice No. 2 Lease Notice No. 3 Special Lease Stipulation (1) Mar 15 to Jul 15; (2) as mapped on the Rock Springs Field Office GIS database; (3) protecting nesting Greater sage-grouse. CSU (1) The lease area may now or hereafter contain plants, animals, or their habitats determined to be threatened, endangered, or other special status species. BLM may recommend modifications to exploration and development proposals to further its conservation and management objective to avoid BLM-approved activity that will contribute to a need to list such a species or their habitat. BLM may require modifications to or disapprove proposed activity that is likely to result in jeopardy to the continued existence of a proposed or listed threatened or endangered species or result in the destruction or adverse modification of a designated or proposed critical habitat. BLM will not approve any ground-disturbing activity that may affect any such species or critical habitat until it completes its obligations under applicable requirements of the Endangered Species Act as amended, 16 U.S.C. § 1531 et seq., including completion of any required procedure for conference or consultation; (2) as mapped on the Rock Springs Field Office GIS database; (3) protecting Amphispiza billineata (Sage sparrow); Athene cunicularia (Burrowing owl); Brachylagus idahoensis (Pygmy rabbit); Buteo regalis (Ferruginous hawk); Centrocercus urophasianus (Greater sage-grouse); Charadrius melodus (Piping plover); Cynomys leucurus (White-tailed prairie dog); Lanius ludovicianus (Loggerhead shrike); Mustela nigripes (Black-footed ferret); Oreoscoptes montanus (Sage thrasher); Sorex nanus (Dwarf shrew); Spizella breweri (Brewer's sparrow); Thomomys clusius (Wyoming pocket gopher); Vulpes velox (Swift fox); Species affected by water depletions from the Colorado River system. (1) Surface occupancy or use within 1/4

mile or visual horizon of the trail, whichever

is closer, may be restricted or prohibited

unless the operator and surface managing agency arrive at an acceptable plan for

mitigation of anticipated impacts; (2) as

values of the Overland Trail.

mapped on the Rock Springs Field Office GIS

database; (3) protecting cultural and scenic

```
T.0160N, R.0980W, 06th PM, WY
    Sec. 014 ALL;
        022
              ALL:
         026
              AT.T.:
         034
              AT.T.:
Sweetwater County
Rock Springs FO
Stipulations:
Lease Notice No. 1
Lease Notice No. 2
Lease Notice No. 3
Special Lease Stipulation
     (1) As mapped on the Rock Springs Field
     Office GIS database; (2) protecting Raptor
     (1) Feb 1 to Jul 31; (2) as mapped on
TLS
      the Rock Springs Field Office GIS database;
      (3) protecting nesting Raptors.
CSU (1) The lease area may now or hereafter
      contain plants, animals, or their habitats
     determined to be threatened, endangered, or
     other special status species. BLM may
      recommend modifications to exploration and
      development proposals to further its
     conservation and management objective to avoid
     BLM-approved activity that will contribute to
     a need to list such a species or their
     habitat. BLM may require modifications to or
     disapprove proposed activity that is likely to
     result in jeopardy to the continued existence
     of a proposed or listed threatened or
     endangered species or result in the
     destruction or adverse modification of a
     designated or proposed critical habitat. BLM
     will not approve any ground-disturbing
     activity that may affect any such species or
     critical habitat until it completes its
     obligations under applicable requirements of
     the Endangered Species Act as amended, 16
     U.S.C. § 1531 et seq., including completion of
     any required procedure for conference or
     consultation; (2) as mapped on the Rock
     Springs Field Office GIS database; (3)
     protecting Amphispiza billineata (Sage
      sparrow); Athene cunicularia (Burrowing owl);
     Brachylagus idahoensis (Pygmy rabbit); Buteo
     regalis (Ferruginous hawk); Centrocercus
     urophasianus (Greater sage-grouse); Charadrius
     melodus (Piping plover); Cynomys leucurus
     (White-tailed prairie dog); Lanius
     ludovicianus (Loggerhead shrike); Mustela
      nigripes (Black-footed ferret); Oreoscoptes
     montanus (Sage thrasher); Sorex nanus (Dwarf
      shrew); Spizella breweri (Brewer's sparrow);
      Thomomys clusius (Wyoming pocket gopher);
      Vulpes velox (Swift fox); Species affected by
      water depletions from the Colorado River
      system.
CSU
      (1) Surface occupancy or use within 1/2
      mile of active Raptor nests will be restricted
      or prohibited unless the operator and surface
     managing agency arrive at an acceptable plan
     for mitigation of anticipated impacts; (2) as
     mapped on the Rock Springs Field Office GIS
```

database; (3) protecting Raptor nesting areas.

2560.000 Acres

WY-0904-065

```
WY-0904-066
                     1755.540 Acres
  T.0160N, R.0980W, 06th PM, WY
    Sec. 018 LOTS 1-4;
              E2, E2W2;
        018
         020 ALL;
         030
              LOTS 3,4;
         030
              E2, E2SW;
Sweetwater County
Rock Springs FO
Stipulations:
Lease Notice No. 1
Lease Notice No. 2
Lease Notice No. 3
Special Lease Stipulation
     (1) Mar 15 to Jul 15; (2) as mapped on
      the Rock Springs Field Office GIS database;
      (3) protecting nesting Greater sage-grouse.
TLS
      (1) Feb 1 to Jul 31; (2) as mapped on
      the Rock Springs Field Office GIS database;
      (3) protecting nesting Raptors.
CSU
      (1) Surface occupancy or use within 1/4
     mile of a Greater sage-grouse
      strutting/dancing ground will be restricted or
      prohibited unless the operator and surface
      managing agency arrive at an acceptable plan
      for mitigation of anticipated impacts; (2) as
      mapped on the Rock Springs Field Office GIS
      database; (3) protecting Greater sage-grouse
     breeding habitat.
CSU
      (1) The lease area may now or hereafter
      contain plants, animals, or their habitats
      determined to be threatened, endangered, or
      other special status species. BLM may
      recommend modifications to exploration and
      development proposals to further its
      conservation and management objective to avoid
      BLM-approved activity that will contribute to
      a need to list such a species or their
      habitat. BLM may require modifications to or
      disapprove proposed activity that is likely to
      result in jeopardy to the continued existence
      of a proposed or listed threatened or
      endangered species or result in the
      destruction or adverse modification of a
      designated or proposed critical habitat. BLM
      will not approve any ground-disturbing
      activity that may affect any such species or
      critical habitat until it completes its
      obligations under applicable requirements of
      the Endangered Species Act as amended, 16
      U.S.C. § 1531 et seq., including completion of
      any required procedure for conference or
      consultation; (2) as mapped on the Rock
      Springs Field Office GIS database; (3)
      protecting Amphispiza billineata (Sage
      sparrow); Athene cunicularia (Burrowing owl);
      Brachylagus idahoensis (Pygmy rabbit); Buteo
      regalis (Ferruginous hawk); Centrocercus
      urophasianus (Greater sage-grouse); Charadrius
      melodus (Piping plover); Cynomys leucurus
      (White-tailed prairie dog); Lanius
      ludovicianus (Loggerhead shrike); Mustela
      nigripes (Black-footed ferret); Oreoscoptes
      montanus (Sage thrasher); Sorex nanus (Dwarf
      shrew); Spizella breweri (Brewer's sparrow);
      Thomomys clusius (Wyoming pocket gopher);
      Vulpes velox (Swift fox); Species affected by
      water depletions from the Colorado River
      system.
CSU
      (1) Surface occupancy or use within 1/2
      mile of active Raptor nests will be restricted
```

or prohibited unless the operator and surface managing agency arrive at an acceptable plan

for mitigation of anticipated impacts; (2) as mapped on the Rock Springs Field Office GIS database; (3) protecting Raptor nesting areas.

WY-0904-067 1589.810 Acres WY-0904-068 120.000 Acres T.0540N, R.0980W, 06th PM, WY T.0560N, R.0980W, 06th PM, WY Sec. 019 LOTS 1-8; Sec. 006 LOTS 9; 019 E2W2; 006 E2SE: 028 LOTS 1,2; Park County 029 LOTS 1-5; Cody FO 029 W2; BUREAU OF RECLAMATION 031 LOTS 1-4; Stipulations: 031 E2,E2W2; Lease Notice No. 1 Park County Lease Notice No. 2 Cody FO Lease Notice No. 3 Stipulations: BR 3109-1 Lease Notice No. 1 BR GP-135 Special Lease Stipulation Lease Notice No. 2 (1) Feb 1 to Jul 31; (2) as mapped on Lease Notice No. 3 TLS Special Lease Stipulation the Cody Field Office GIS database; (3) (1) Feb 1 to Jul 31; (2) as mapped on protecting nesting Raptors. the Cody Field Office GIS database; (3) TLS (1) Apr 10 to Jul 10; (2) as mapped on protecting nesting Raptors. the Cody Field Office GIS database; (3) TLS (1) Feb 1 to Jul 31; (2) as mapped on protecting nesting Long Billed curlew and/or the Cody Field Office GIS database; (3) Mountain plover. protecting nesting Greater sage-grouse. CSII (1) Surface occupancy or use within 500' TLS (1) Apr 10 to Jul 10; (2) as mapped on of riparian areas will be restricted or the Cody Field Office GIS database; (3) prohibited unless the operator and surface protecting nesting Long Billed curlew and/or managing agency arrive at an acceptable plan for mitigation of anticipated impacts; (2) as Mountain plover. CSII (1) Surface occupancy or use within 500' mapped on the Cody Field Office GIS database; of riparian areas will be restricted or (3) protecting aquatic, watershed and riparian prohibited unless the operator and surface areas. managing agency arrive at an acceptable plan CSU (1) The lease area may now or hereafter for mitigation of anticipated impacts; (2) as contain plants, animals, or their habitats mapped on the Cody Field Office GIS database; determined to be threatened, endangered, or other special status species. BLM may (3) protecting aquatic, watershed and riparian areas. recommend modifications to exploration and CSU (1) The lease area may now or hereafter development proposals to further its contain plants, animals, or their habitats conservation and management objective to avoid determined to be threatened, endangered, or BLM-approved activity that will contribute to other special status species. BLM may a need to list such a species or their recommend modifications to exploration and habitat. BLM may require modifications to or development proposals to further its disapprove proposed activity that is likely to conservation and management objective to avoid result in jeopardy to the continued existence BLM-approved activity that will contribute to of a proposed or listed threatened or endangered species or result in the a need to list such a species or their habitat. BLM may require modifications to or destruction or adverse modification of a disapprove proposed activity that is likely to designated or proposed critical habitat. BLM result in jeopardy to the continued existence will not approve any ground-disturbing activity that may affect any such species or of a proposed or listed threatened or endangered species or result in the critical habitat until it completes its destruction or adverse modification of a obligations under applicable requirements of designated or proposed critical habitat. BLM the Endangered Species Act as amended, 16 U.S.C. § 1531 $\underline{\text{et}}$ $\underline{\text{seq.}}$, including completion of will not approve any ground-disturbing activity that may affect any such species or any required procedure for conference or critical habitat until it completes its consultation; (2) entire lease; (3) protecting obligations under applicable requirements of Species listed under the Endangered Species Act as amended, 16 U.S.C. § 1531 et seq. the Endangered Species Act as amended, 16 U.S.C. § 1531 $\underline{\text{et}}$ $\underline{\text{seq.,}}$ including completion of (1) Surface occupancy or use may be any required procedure for conference or restricted or prohibited if paleontological consultation; (2) entire lease; (3) protecting sites exist unless paleontological sites are Centrocercus urophasianus (Greater sageavoided or the operator and surface managing

39

agency arrive at an acceptable plan for

mitigation of anticipated impacts; (2) as

(3) protecting significant Bighorn Basin

paleontological resources.

mapped on the Cody Field Office GIS database;

grouse).

(1) Surface occupancy or use may be

paleontological resources.

restricted or prohibited if paleontological

sites exist unless paleontological sites are

avoided or the operator and surface managing

agency arrive at an acceptable plan for mitigation of anticipated impacts; (2) as mapped on the Cody Field Office GIS database; (3) protecting significant Bighorn Basin

CSU

```
WY-0904-069
                     105.000 Acres
                                                          WY-0904-070
                                                                               2527.570 Acres
  T.0560N, R.0980W, 06th PM, WY
                                                            T.0150N, R.0990W, 06th PM, WY
    Sec. 006 LOTS 10,29;
006 NWSE,N2NWSWSE,E2E2SWSE;
                                                              Sec. 006 LOTS 1-7;
                                                                   006
Park County
                                                                   008
                                                                        ALL;
Cody FO
                                                                   018
BUREAU OF RECLAMATION
                                                                   018
Stipulations:
                                                                   020
                                                                         AT.T.:
Lease Notice No. 1
                                                          Sweetwater County
Lease Notice No. 2
                                                          Rock Springs FO
Lease Notice No. 3
                                                          Stipulations:
BR 3109-1
                                                          Lease Notice No. 1
BR GP-135
                                                          Lease Notice No. 2
Special Lease Stipulation
                                                          Lease Notice No. 3
     (1) Feb 1 to Jul 31; (2) as mapped on
      the Cody Field Office GIS database; (3)
      protecting nesting Raptors.
TLS
      (1) Apr 10 to Jul 10; (2) as mapped on
      the Cody Field Office GIS database; (3)
      protecting nesting Long Billed curlew and/or
      Mountain plover.
CSU
      (1) Surface occupancy or use within 500'
      of riparian areas will be restricted or
      prohibited unless the operator and surface
      managing agency arrive at an acceptable plan
      for mitigation of anticipated impacts; (2) as
      mapped on the Cody Field Office GIS database;
      (3) protecting aquatic, watershed and riparian
      areas.
CSU
      (1) The lease area may now or hereafter
      contain plants, animals, or their habitats
      determined to be threatened, endangered, or
      other special status species. BLM may
      recommend modifications to exploration and
      development proposals to further its
      conservation and management objective to avoid
      BLM-approved activity that will contribute to
      a need to list such a species or their
      habitat. BLM may require modifications to or
      disapprove proposed activity that is likely to
      result in jeopardy to the continued existence
      of a proposed or listed threatened or
      endangered species or result in the
      destruction or adverse modification of a
      designated or proposed critical habitat. BLM
      will not approve any ground-disturbing
      activity that may affect any such species or
      critical habitat until it completes its
      obligations under applicable requirements of
      the Endangered Species Act as amended, 16
      U.S.C. § 1531 \underline{\text{et}} \underline{\text{seq.}}, including completion of
      any required procedure for conference or
      consultation; (2) entire lease; (3) protecting
      Species listed under the Endangered Species
      Act as amended, 16 U.S.C. § 1531 et seq.
      (1) Surface occupancy or use may be restricted
      or prohibited if paleontological sites exist
      unless paleontological sites are avoided or
                                                                system.
                                                          CSII
      the operator and surface managing agency
      arrive at an acceptable plan for mitigation of
      anticipated impacts; (2) as mapped on the Cody
      Field Office GIS database; (3) protecting
                                                                unless the operator and surface managing
```

significant Bighorn Basin paleontological

resources.

S2NE, SENW, E2SW, SE; LOTS 1-4: E2, E2W2; Special Lease Stipulation (1) Mar 15 to Jul 15; (2) as mapped on the Rock Springs Field Office GIS database; (3) protecting nesting Greater sage-grouse. (1) The lease area may now or hereafter contain plants, animals, or their habitats determined to be threatened, endangered, or other special status species. BLM may recommend modifications to exploration and development proposals to further its conservation and management objective to avoid BLM-approved activity that will contribute to a need to list such a species or their habitat. BLM may require modifications to or disapprove proposed activity that is likely to result in jeopardy to the continued existence of a proposed or listed threatened or endangered species or result in the destruction or adverse modification of a designated or proposed critical habitat. BLM will not approve any ground-disturbing activity that may affect any such species or critical habitat until it completes its obligations under applicable requirements of the Endangered Species Act as amended, 16 U.S.C. § 1531 et seq., including completion of any required procedure for conference or consultation; (2) as mapped on the Rock Springs Field Office GIS database; (3) protecting Amphispiza billineata (Sage sparrow); Athene cunicularia (Burrowing owl); Brachylagus idahoensis (Pygmy rabbit); Buteo regalis (Ferruginous hawk); Centrocercus urophasianus (Greater sage-grouse); Charadrius melodus (Piping plover); Cynomys leucurus (White-tailed prairie dog); Lanius ludovicianus (Loggerhead shrike); Mustela nigripes (Black-footed ferret); Oreoscoptes montanus (Sage thrasher); Sorex nanus (Dwarf shrew); Spizella breweri (Brewer's sparrow); Thomomys clusius (Wyoming pocket gopher); Vulpes velox (Swift fox); Species affected by water depletions from the Colorado River (1) Surface occupancy or use within 1/4 mile or visual horizon of the trail, whichever is closer, may be restricted or prohibited

agency arrive at an acceptable plan for

mitigation of anticipated impacts; (2) as mapped on the Rock Springs Field Office GIS database; (3) protecting cultural and scenic values of the Overland Trail/Pine Butte

Variant.

WY-0904-071 640.000 Acres

T.0150N, R.0990W, 06th PM, WY

Sec. 024 ALL; Sweetwater County

Rock Springs FO

Stipulations:

Lease Notice No. 1

Lease Notice No. 2

Lease Notice No. 3

Special Lease Stipulation

(1) The lease area may now or hereafter contain plants, animals, or their habitats determined to be threatened, endangered, or other special status species. BLM may recommend modifications to exploration and development proposals to further its conservation and management objective to avoid BLM-approved activity that will contribute to a need to list such a species or their habitat. BLM may require modifications to or disapprove proposed activity that is likely to result in jeopardy to the continued existence of a proposed or listed threatened or endangered species or result in the destruction or adverse modification of a designated or proposed critical habitat. BLM will not approve any ground-disturbing activity that may affect any such species or critical habitat until it completes its obligations under applicable requirements of the Endangered Species Act as amended, 16 U.S.C. § 1531 et seq., including completion of any required procedure for conference or consultation; (2) as mapped on the Rock Springs Field Office GIS database; (3) protecting Amphispiza billineata (Sage sparrow); Athene cunicularia (Burrowing owl); Brachylagus idahoensis (Pygmy rabbit); Buteo regalis (Ferruginous hawk); Centrocercus urophasianus (Greater sage-grouse); Charadrius melodus (Piping plover); Cynomys leucurus (White-tailed prairie dog); Lanius ludovicianus (Loggerhead shrike); Mustela nigripes (Black-footed ferret); Oreoscoptes montanus (Sage thrasher); Sorex nanus (Dwarf shrew); Spizella breweri (Brewer's sparrow); Thomomys clusius (Wyoming pocket gopher); Vulpes velox (Swift fox); Species affected by water depletions from the Colorado River system.

(1) Surface occupancy or use within 1/4 mile or visual horizon of the trail, whichever is closer, may be restricted or prohibited unless the operator and surface managing agency arrive at an acceptable plan for mitigation of anticipated impacts; (2) as mapped on the Rock Springs Field Office GIS database; (3) protecting cultural and scenic values of the Overland Trail/Pine Butte Variant.

```
WY-0904-072
                  2229.680 Acres
```

T.0150N, R.0990W, 06th PM, WY Sec. 028 ALL;

LOTS 1-4; 030 030 E2,E2W2;

032 AT.T.:

033 E2SE; 034 NE, W2SW;

Sweetwater County

Rock Springs FO

Stipulations:

Lease Notice No. 1

Lease Notice No. 2

Lease Notice No. 3

Special Lease Stipulation

TLS (1) Mar 15 to Jul 15; (2) as mapped on the Rock Springs Field Office GIS database;

(3) protecting nesting Greater sage-grouse. CSU (1) The lease area may now or hereafter

contain plants, animals, or their habitats determined to be threatened, endangered, or other special status species. BLM may recommend modifications to exploration and development proposals to further its conservation and management objective to avoid BLM-approved activity that will contribute to a need to list such a species or their habitat. BLM may require modifications to or disapprove proposed activity that is likely to result in jeopardy to the continued existence of a proposed or listed threatened or endangered species or result in the destruction or adverse modification of a designated or proposed critical habitat. BLM will not approve any ground-disturbing activity that may affect any such species or critical habitat until it completes its obligations under applicable requirements of the Endangered Species Act as amended, 16 U.S.C. § 1531 et seq., including completion of any required procedure for conference or consultation; (2) as mapped on the Rock Springs Field Office GIS database; (3) protecting Amphispiza billineata (Sage sparrow); Athene cunicularia (Burrowing owl); Brachylagus idahoensis (Pygmy rabbit); Buteo regalis (Ferruginous hawk); Centrocercus urophasianus (Greater sage-grouse); Charadrius melodus (Piping plover); Cynomys leucurus (White-tailed prairie dog); Lanius ludovicianus (Loggerhead shrike); Mustela nigripes (Black-footed ferret); Oreoscoptes montanus (Sage thrasher); Sorex nanus (Dwarf shrew); Spizella breweri (Brewer's sparrow); Thomomys clusius (Wyoming pocket gopher); Vulpes velox (Swift fox); Species affected by water depletions from the Colorado River system.

CSII (1) Surface occupancy or use within 1/4 mile or visual horizon of the trail, whichever is closer, may be restricted or prohibited unless the operator and surface managing agency arrive at an acceptable plan for mitigation of anticipated impacts; (2) as mapped on the Rock Springs Field Office GIS database; (3) protecting cultural and scenic values of the Overland Trail/Pine Butte Variant.

```
WY-0904-073
                     1162.940 Acres
  T.0460N, R.1010W, 06th PM, WY
    Sec. 015 LOTS 4,5;
              E2SW, W2SE;
        015
         022 LOTS 1,3,4,7;
         022
              E2E2, NWNE;
         026
               W2W2, SESW;
         027
              LOTS 1:
         027
              SWNE, S2SE;
              NE;
         0.34
         0.35
              NW:
Park County
Worland FO
Stipulations:
Lease Notice No. 1
Lease Notice No. 2
Lease Notice No. 3
Special Lease Stipulation
    (1) Feb 1 to Jul 31; (2) as mapped on
      the Worland Field Office GIS database; (3)
      protecting nesting Raptors.
TLS
      (1) May 1 to Jun 30; (2) as mapped on
      the Worland Field Office GIS database; (3)
      protecting big game during parturition.
TLS
      (1) Nov 15 to Apr 30; (2) as mapped on
      the Worland Field Office GIS database; (3)
      protecting big game on crucial winter range.
CSII
      (1) Surface occupancy or use within the
      overlapping big game crucial winter ranges
      will be restricted or prohibited unless the
      operator and surface managing agency arrive at
      an acceptable plan for mitigation of
      anticipated impacts. This may include
      development, operations and maintenance of
      facilities; (2) as mapped on the Worland Field
      Office GIS database; (3) protecting habitat
      quality and preventing loss of overlapping big
      game crucial winter ranges.
CSU
      (1) The lease area may now or hereafter
      contain plants, animals, or their habitats
      determined to be threatened, endangered, or
      other special status species. BLM may
      recommend modifications to exploration and
      development proposals to further its
      conservation and management objective to avoid
      BLM-approved activity that will contribute to
      a need to list such a species or their
      habitat. BLM may require modifications to or
      disapprove proposed activity that is likely to
      result in jeopardy to the continued existence
      of a proposed or listed threatened or
      endangered species or result in the
      destruction or adverse modification of a
      designated or proposed critical habitat. BLM
      will not approve any ground-disturbing
      activity that may affect any such species or
      critical habitat until it completes its
      obligations under applicable requirements of
      the Endangered Species Act as amended, 16
      U.S.C. § 1531 \underline{\text{et}} \underline{\text{seq.}}, including completion of
```

any required procedure for conference or consultation; (2) entire lease; (3) protecting Ursus arctos horribilis (Grizzly bear).

```
WY-0904-074
                    160.000 Acres
  T.0470N, R.1010W, 06th PM, WY
    Sec. 009 N2NE, SWNE;
        010
              SWNW;
Park County
Cody FO
Stipulations:
Lease Notice No. 1
Lease Notice No. 2
Lease Notice No. 3
Special Lease Stipulation
     (1) Feb 1 to Jul 31; (2) as mapped on
      the Cody Field Office GIS database; (3)
      protecting nesting Raptors.
TLS
     (1) Nov 15 to Apr 30; (2) as mapped on
      the Cody Field Office GIS database; (3)
      protecting big game on crucial winter range.
CSII
      (1) The lease area may now or hereafter
      contain plants, animals, or their habitats
      determined to be threatened, endangered, or
      other special status species. BLM may
      recommend modifications to exploration and
      development proposals to further its
      conservation and management objective to avoid
     BLM-approved activity that will contribute to
     a need to list such a species or their
     habitat. BLM may require modifications to or
     disapprove proposed activity that is likely to
     result in jeopardy to the continued existence
     of a proposed or listed threatened or
     endangered species or result in the
      destruction or adverse modification of a
      designated or proposed critical habitat. BLM
      will not approve any ground-disturbing
      activity that may affect any such species or
      critical habitat until it completes its
     obligations under applicable requirements of
      the Endangered Species Act as amended, 16
      U.S.C. § 1531 et seq., including completion of
     any required procedure for conference or
      consultation; (2) entire lease; (3) protecting
      Species listed under the Endangered Species
     Act as amended, 16 U.S.C. § 1531 et seq.
```

WY-0904-075 626.790 Acres

T.0230N, R.1060W, 06th PM, WY Sec. 018 LOTS 1-4; 018 E2,E2W2;

Sweetwater County Rock Springs FO Stipulations:

Lease Notice No. 1

Lease Notice No. 2

Lease Notice No. 3

Special Lease Stipulation

- NSO (1) As mapped on the Rock Springs Field Office GIS database; (2) protecting Raptor nests.
- TLS (1) Mar 15 to Jul 15; (2) as mapped on the Rock Springs Field Office GIS database; (3) protecting nesting Greater sage-grouse.
- TLS (1) Feb 1 to Jul 31; (2) as mapped on the Rock Springs Field Office GIS database;
 - (3) protecting nesting Raptors.
- TLS (1) Nov 15 to Apr 30; (2) as mapped on the Rock Springs Field Office GIS database; (3) protecting big game on crucial winter range.
- CSU (1) Surface occupancy or use within 1/4
 mile of a Greater sage-grouse
 strutting/dancing ground will be restricted or
 prohibited unless the operator and surface
 managing agency arrive at an acceptable plan
 for mitigation of anticipated impacts; (2) as
 mapped on the Rock Springs Field Office GIS
 database; (3) protecting Greater sage-grouse
 breeding habitat.
- CSU (1) The lease area may now or hereafter contain plants, animals, or their habitats determined to be threatened, endangered, or other special status species. BLM may recommend modifications to exploration and development proposals to further its conservation and management objective to avoid BLM-approved activity that will contribute to a need to list such a species or their habitat. BLM may require modifications to or disapprove proposed activity that is likely to result in jeopardy to the continued existence of a proposed or listed threatened or endangered species or result in the destruction or adverse modification of a designated or proposed critical habitat. BLM will not approve any ground-disturbing activity that may affect any such species or critical habitat until it completes its obligations under applicable requirements of the Endangered Species Act as amended, 16 U.S.C. § 1531 $\underline{\text{et}}$ $\underline{\text{seq.}}$, including completion of any required procedure for conference or consultation; (2) as mapped on the Rock Springs Field Office GIS database; (3) protecting Amphispiza billineata (Sage sparrow); Athene cunicularia (Burrowing owl); Brachylagus idahoensis (Pygmy rabbit); Buteo regalis (Ferruginous hawk); Centrocercus urophasianus (Greater sage-grouse); Charadrius melodus (Piping plover); Cynomys leucurus (White-tailed prairie dog); Lanius ludovicianus (Loggerhead shrike); Mustela nigripes (Black-footed ferret); Oreoscoptes montanus (Sage thrasher); Sorex nanus (Dwarf shrew); Spizella breweri (Brewer's sparrow); Thomomys clusius (Wyoming pocket gopher); Vulpes velox (Swift fox); Species affected by water depletions from the Colorado River system.

(1) Surface occupancy or use within 1/2 mile of active Raptor nests will be restricted or prohibited unless the operator and surface managing agency arrive at an acceptable plan for mitigation of anticipated impacts; (2) as mapped on the Rock Springs Field Office GIS database; (3) protecting Raptor nesting areas.

CSII

```
WY-0904-076
                     2427.320 Acres
  T.0230N, R.1070W, 06th PM, WY
    Sec. 001 LOTS 1-7;
              SWNE, S2NW, SW, W2SE;
        0.01
         002 LOTS 1-4;
         002
              S2N2,S2;
         003
              LOTS 1-4;
        003 S2N2,S2;
         004 LOTS 1-4;
        004
             S2N2, SE;
Sweetwater County
Rock Springs FO
Stipulations:
Lease Notice No. 1
Lease Notice No. 2
Lease Notice No. 3
Special Lease Stipulation
     (1) Mar 15 to Jul 15; (2) as mapped on
      the Rock Springs Field Office GIS database;
      (3) protecting nesting Greater sage-grouse.
      (1) Feb 1 to Jul 31; (2) as mapped on
TLS
      the Rock Springs Field Office GIS database;
      (3) protecting nesting Raptors.
TLS
      (1) Nov 15 to Apr 30; (2) as mapped on
      the Rock Springs Field Office GIS database;
      (3) protecting big game on crucial winter
      range.
CSU
      (1) Surface occupancy or use within 1/4
     mile of a Greater sage-grouse
      strutting/dancing ground will be restricted or
     prohibited unless the operator and surface
      managing agency arrive at an acceptable plan
      for mitigation of anticipated impacts; (2) as
      mapped on the Rock Springs Field Office GIS
      database; (3) protecting Greater sage-grouse
     breeding habitat.
CSU
      (1) The lease area may now or hereafter
      contain plants, animals, or their habitats
      determined to be threatened, endangered, or
     other special status species. BLM may
      recommend modifications to exploration and
      development proposals to further its
      conservation and management objective to avoid
      BLM-approved activity that will contribute to
      a need to list such a species or their
      habitat. BLM may require modifications to or
     disapprove proposed activity that is likely to
      result in jeopardy to the continued existence
      of a proposed or listed threatened or
      endangered species or result in the
      destruction or adverse modification of a
     designated or proposed critical habitat. BLM
      will not approve any ground-disturbing
     activity that may affect any such species or
      critical habitat until it completes its
      obligations under applicable requirements of
      the Endangered Species Act as amended, 16
      U.S.C. § 1531 et seq., including completion of
      any required procedure for conference or
      consultation; (2) as mapped on the Rock
      Springs Field Office GIS database; (3)
      protecting Amphispiza billineata (Sage
      sparrow); Athene cunicularia (Burrowing owl);
      Brachylagus idahoensis (Pygmy rabbit); Buteo
      regalis (Ferruginous hawk); Centrocercus
      urophasianus (Greater sage-grouse); Charadrius
      melodus (Piping plover); Cynomys leucurus
      (White-tailed prairie dog); Lanius
      ludovicianus (Loggerhead shrike); Mustela
      nigripes (Black-footed ferret); Oreoscoptes
      montanus (Sage thrasher); Sorex nanus (Dwarf
      shrew); Spizella breweri (Brewer's sparrow);
      Thomomys clusius (Wyoming pocket gopher);
```

Vulpes velox (Swift fox); Species affected by water depletions from the Colorado River system.

CSU

CSU

(1) Surface occupancy or use within 1/4 mile or visual horizon of the trail, whichever is closer, may be restricted or prohibited unless the operator and surface managing agency arrive at an acceptable plan for mitigation of anticipated impacts; (2) as mapped on the Rock Springs Field Office GIS database; (3) protecting cultural and scenic values of the Green River to South Pass Stage Road/the Bryan to South Pass Stage Road. (1) Surface occupancy or use within 1/2 mile of Raptor nests will be restricted or prohibited unless the operator and surface managing agency arrive at an acceptable plan for mitigation of anticipated impacts; (2) as mapped on the Rock Springs Field Office GIS database; (3) protecting Raptor nesting area.

```
WY-0904-077
                     1590.640 Acres
 T.0230N, R.1070W, 06th PM, WY
    Sec. 010 ALL;
        011
              ALL:
         012
             LOTS 1-4;
              W2E2;
         012
Sweetwater County
Rock Springs FO
Stipulations:
Lease Notice No. 1
Lease Notice No. 2
Lease Notice No. 3
Special Lease Stipulation
     (1) Mar 15 to Jul 15; (2) as mapped on
      the Rock Springs Field Office GIS database;
      (3) protecting nesting Greater sage-grouse.
TLS
      (1) Feb 1 to Jul 31; (2) as mapped on
      the Rock Springs Field Office GIS database;
      (3) protecting nesting Raptors.
TLS
      (1) Nov 15 to Apr 30; (2) as mapped on
      the Rock Springs Field Office GIS database;
      (3) protecting big game on crucial winter
CSU
      (1) Surface occupancy or use within 1/4
      mile of a Greater sage-grouse
      strutting/dancing ground will be restricted or
      prohibited unless the operator and surface
      managing agency arrive at an acceptable plan
      for mitigation of anticipated impacts; (2) as
      mapped on the Rock Springs Field Office GIS
      database; (3) protecting Greater sage-grouse
      breeding habitat.
CSU
     (1) The lease area may now or hereafter
      contain plants, animals, or their habitats
      determined to be threatened, endangered, or
      other special status species. BLM may
      recommend modifications to exploration and
      development proposals to further its
      conservation and management objective to avoid
      {\tt BLM-approved} activity that will contribute to
      a need to list such a species or their
      habitat. BLM may require modifications to or
      disapprove proposed activity that is likely to
      result in jeopardy to the continued existence
      of a proposed or listed threatened or
      endangered species or result in the
      destruction or adverse modification of a
      designated or proposed critical habitat. BLM
      will not approve any ground-disturbing
      activity that may affect any such species or
      critical habitat until it completes its
      obligations under applicable requirements of
      the Endangered Species Act as amended, 16
      U.S.C. § 1531 \underline{\text{et}} \underline{\text{seq.}}, including completion of
      any required procedure for conference or
      consultation; (2) as mapped on the Rock
      Springs Field Office GIS database; (3)
      protecting Amphispiza billineata (Sage
      sparrow); Athene cunicularia (Burrowing owl);
      Brachylagus idahoensis (Pygmy rabbit); Buteo
      regalis (Ferruginous hawk); Centrocercus
      urophasianus (Greater sage-grouse); Charadrius
      melodus (Piping plover); Cynomys leucurus
      (White-tailed prairie dog); Lanius
      ludovicianus (Loggerhead shrike); Mustela
      nigripes (Black-footed ferret); Oreoscoptes
      montanus (Sage thrasher); Sorex nanus (Dwarf
      shrew); Spizella breweri (Brewer's sparrow);
      Thomomys clusius (Wyoming pocket gopher);
      Vulpes velox (Swift fox); Species affected by
```

water depletions from the Colorado River

(1) Surface occupancy or use within 1/4

system.

CSU

mile or visual horizon of the trail, whichever is closer, may be restricted or prohibited unless the operator and surface managing agency arrive at an acceptable plan for mitigation of anticipated impacts; (2) as mapped on the Rock Springs Field Office GIS database; (3) protecting cultural and scenic values of the Green River to South Pass Stage Road/the Bryan to South Pass Stage Road.

```
WY-0904-078 1920.000 Acres
T.0230N, R.1070W, 06th PM, WY
```

Sec. 022 ALL; 024 ALL; 035 ALL:

Sweetwater County Rock Springs FO Stipulations: Lease Notice No. 1

Lease Notice No. 2 Lease Notice No. 3

Special Lease Stipulation

TLS (1) Mar 15 to Jul 15; (2) as mapped on the Rock Springs Field Office GIS database; (3) protecting nesting Greater sage-grouse.

TLS (1) Nov 15 to Apr 30; (2) as mapped on the Rock Springs Field Office GIS database; (3) protecting big game on crucial winter range.

CSU (1) The lease area may now or hereafter contain plants, animals, or their habitats determined to be threatened, endangered, or other special status species. BLM may recommend modifications to exploration and development proposals to further its conservation and management objective to avoid BLM-approved activity that will contribute to a need to list such a species or their habitat. BLM may require modifications to or disapprove proposed activity that is likely to result in jeopardy to the continued existence of a proposed or listed threatened or endangered species or result in the destruction or adverse modification of a designated or proposed critical habitat. BLM will not approve any ground-disturbing activity that may affect any such species or critical habitat until it completes its obligations under applicable requirements of the Endangered Species Act as amended, 16 U.S.C. § 1531 $\underline{\text{et}}$ $\underline{\text{seq}}$., including completion of any required procedure for conference or consultation; (2) as mapped on the Rock Springs Field Office GIS database; (3) protecting Amphispiza billineata (Sage sparrow); Athene cunicularia (Burrowing owl); Brachylagus idahoensis (Pygmy rabbit); Buteo regalis (Ferruginous hawk); Centrocercus urophasianus (Greater sage-grouse); Charadrius melodus (Piping plover); Cynomys leucurus (White-tailed prairie dog); Lanius ludovicianus (Loggerhead shrike); Mustela nigripes (Black-footed ferret); Oreoscoptes montanus (Sage thrasher); Sorex nanus (Dwarf shrew); Spizella breweri (Brewer's sparrow); Thomomys clusius (Wyoming pocket gopher); Vulpes velox (Swift fox); Species affected by water depletions from the Colorado River system.

CSU (1) Surface occupancy or use within 1/4 mile or visual horizon of the trail, whichever is closer, may be restricted or prohibited unless the operator and surface managing agency arrive at an acceptable plan for mitigation of anticipated impacts; (2) as mapped on the Rock Springs Field Office GIS database; (3) protecting cultural and scenic values of the Green River to South Pass Stage Road/the Bryan to South Pass Stage Road.

WY-0904-079 322.500 Acres

T.0240N, R.1070W, 06th PM, WY Sec. 002 LOTS 2-4; 002 SW.W2SE;

Sweetwater County Rock Springs FO Stipulations: Lease Notice No. 1

Lease Notice No. 2

Lease Notice No. 3

Special Lease Stipulation

- (1) Mar 15 to Jul 15; (2) as mapped on the Rock Springs Field Office GIS database;
 - (3) protecting nesting Greater sage-grouse.
- TLS (1) Nov 15 to Apr 30; (2) as mapped on the Rock Springs Field Office GIS database; (3) protecting big game on crucial winter
 - range.
- (1) Surface occupancy or use within 1/4 mile or visual horizon of the trail, whichever is closer, may be restricted or prohibited unless the operator and surface managing agency arrive at an acceptable plan for mitigation of anticipated impacts; (2) as mapped on the Rock Springs Field Office GIS database; (3) protecting cultural and scenic values of the Oregon/Mormon Trail and Emigrant
- Trail. (1) The lease area may now or hereafter CSII
 - contain plants, animals, or their habitats determined to be threatened, endangered, or other special status species. BLM may recommend modifications to exploration and development proposals to further its conservation and management objective to avoid BLM-approved activity that will contribute to a need to list such a species or their habitat. BLM may require modifications to or disapprove proposed activity that is likely to result in jeopardy to the continued existence of a proposed or listed threatened or endangered species or result in the destruction or adverse modification of a designated or proposed critical habitat. BLM will not approve any ground-disturbing activity that may affect any such species or critical habitat until it completes its obligations under applicable requirements of the Endangered Species Act as amended, 16 U.S.C. \S 1531 <u>et</u> <u>seq</u>., including completion of any required procedure for conference or consultation; (2) as mapped on the Rock Springs Field Office GIS database; (3) protecting Amphispiza billineata (Sage sparrow); Athene cunicularia (Burrowing owl); Brachylagus idahoensis (Pygmy rabbit); Buteo regalis (Ferruginous hawk); Centrocercus urophasianus (Greater sage-grouse); Charadrius melodus (Piping plover); Cynomys leucurus (White-tailed prairie dog); Lanius ludovicianus (Loggerhead shrike); Mustela nigripes (Black-footed ferret); Oreoscoptes montanus (Sage thrasher); Sorex nanus (Dwarf shrew); Spizella breweri (Brewer's sparrow); Thomomys clusius (Wyoming pocket gopher); Vulpes velox (Swift fox); Species affected by water depletions from the Colorado River system.

WY-0904-080 320.000 Acres

T.0240N, R.1070W, 06th PM, WY

Sec. 014 S2; Sweetwater County

Rock Springs FO

Stipulations:

Lease Notice No. 1

Lease Notice No. 2

Lease Notice No. 3

Special Lease Stipulation

- NSO (1) As mapped on the Rock Springs Field Office GIS database; (2) protecting Raptor nests.
- TLS (1) Mar 15 to Jul 15; (2) as mapped on the Rock Springs Field Office GIS database; (3) protecting nesting Greater sage-grouse.
- TLS (1) Feb 1 to Jul 31; (2) as mapped on the Rock Springs Field Office GIS database;
 - (3) protecting nesting Raptors.
- TLS (1) Nov 15 to Apr 30; (2) as mapped on the Rock Springs Field Office GIS database; (3) protecting big game on crucial winter range.
- CSU (1) The lease area may now or hereafter contain plants, animals, or their habitats determined to be threatened, endangered, or other special status species. BLM may recommend modifications to exploration and development proposals to further its conservation and management objective to avoid BLM-approved activity that will contribute to a need to list such a species or their habitat. BLM may require modifications to or disapprove proposed activity that is likely to result in jeopardy to the continued existence of a proposed or listed threatened or endangered species or result in the destruction or adverse modification of a designated or proposed critical habitat. will not approve any ground-disturbing activity that may affect any such species or critical habitat until it completes its obligations under applicable requirements of the Endangered Species Act as amended, 16 U.S.C. § 1531 $\underline{\text{et}}$ $\underline{\text{seq.}}$, including completion of any required procedure for conference or consultation; (2) as mapped on the Rock Springs Field Office GIS database; (3) protecting Amphispiza billineata (Sage sparrow); Athene cunicularia (Burrowing owl); Brachylagus idahoensis (Pygmy rabbit); Buteo regalis (Ferruginous hawk); Centrocercus urophasianus (Greater sage-grouse); Charadrius melodus (Piping plover); Cynomys leucurus (White-tailed prairie dog); Lanius ludovicianus (Loggerhead shrike); Mustela nigripes (Black-footed ferret); Oreoscoptes montanus (Sage thrasher); Sorex nanus (Dwarf shrew); Spizella breweri (Brewer's sparrow); Thomomys clusius (Wyoming pocket gopher); Vulpes velox (Swift fox); Species affected by water depletions from the Colorado River system.
- CSU (1) Surface occupancy or use within 1/4 mile or visual horizon of the trail, whichever is closer, may be restricted or prohibited unless the operator and surface managing agency arrive at an acceptable plan for mitigation of anticipated impacts; (2) as mapped on the Rock Springs Field Office GIS database; (3) protecting cultural and scenic values of the Bryan to South Pass Stage Road and Emigrant Trail.

(1) surface occupancy or use within floodplains, wetlands, and riparian areas will be restricted or prohibited unless the operator and surface managing agency arrive at an acceptable plan for mitigation of anticipated impacts; (2) as mapped on the Rock Springs Field Office GIS database; (3) protecting floodplains, wetlands, and riparian areas.

CSU

CSU (1) Surface occupancy or use within 1/2
mile of active Raptor nests will be restricted
or prohibited unless the operator and surface
managing agency arrive at an acceptable plan
for mitigation of anticipated impacts; (2) as
mapped on the Rock Springs Field Office GIS
database; (3) protecting Raptor nesting areas.

WY-0904-081 80.000 Acres

T.0240N, R.1070W, 06th PM, WY Sec. 024 E2NW;

Sweetwater County Rock Springs FO

Stipulations:

Lease Notice No. 1

Lease Notice No. 2

Lease Notice No. 3

svstem.

Special Lease Stipulation

- (1) Nov 15 to Apr 30; (2) as mapped on the Rock Springs Field Office GIS database; (3) protecting big game on crucial winter
- CSII (1) The lease area may now or hereafter contain plants, animals, or their habitats determined to be threatened, endangered, or other special status species. BLM may recommend modifications to exploration and development proposals to further its conservation and management objective to avoid BLM-approved activity that will contribute to a need to list such a species or their habitat. BLM may require modifications to or disapprove proposed activity that is likely to result in jeopardy to the continued existence of a proposed or listed threatened or endangered species or result in the destruction or adverse modification of a designated or proposed critical habitat. BLM will not approve any ground-disturbing activity that may affect any such species or critical habitat until it completes its obligations under applicable requirements of the Endangered Species Act as amended, 16 U.S.C. § 1531 $\underline{\text{et}}$ $\underline{\text{seq.}}$, including completion of any required procedure for conference or consultation; (2) as mapped on the Rock Springs Field Office GIS database; (3) protecting Amphispiza billineata (Sage sparrow); Athene cunicularia (Burrowing owl); Brachylagus idahoensis (Pygmy rabbit); Buteo regalis (Ferruginous hawk); Centrocercus urophasianus (Greater sage-grouse); Charadrius melodus (Piping plover); Cynomys leucurus (White-tailed prairie dog); Lanius ludovicianus (Loggerhead shrike); Mustela nigripes (Black-footed ferret); Oreoscoptes montanus (Sage thrasher); Sorex nanus (Dwarf shrew); Spizella breweri (Brewer's sparrow); Thomomys clusius (Wyoming pocket gopher); Vulpes velox (Swift fox); Species affected by water depletions from the Colorado River
- CSII (1) Surface occupancy or use within 1/4 mile or visual horizon of the trail, whichever is closer, may be restricted or prohibited unless the operator and surface managing agency arrive at an acceptable plan for mitigation of anticipated impacts; (2) as mapped on the Rock Springs Field Office GIS database; (3) protecting cultural and scenic values of the Bryan to South Pass Stage Road and Emigrant Trail.

WY-0904-082 320.000 Acres

T.0240N, R.1070W, 06th PM, WY Sec. 025 N2S2; 026 E2SW,N2SE;

Sweetwater County Rock Springs FO

Stipulations:

Lease Notice No. 1

Lease Notice No. 2

Lease Notice No. 3

Special Lease Stipulation

- (1) Mar 15 to Jul 15; (2) as mapped on the Rock Springs Field Office GIS database;
 - (3) protecting nesting Greater sage-grouse.
- (1) Nov 15 to Apr 30; (2) as mapped on TLS the Rock Springs Field Office GIS database; (3) protecting big game on crucial winter
- range. (1) The lease area may now or hereafter
 - contain plants, animals, or their habitats determined to be threatened, endangered, or other special status species. BLM may recommend modifications to exploration and development proposals to further its conservation and management objective to avoid BLM-approved activity that will contribute to a need to list such a species or their habitat. BLM may require modifications to or disapprove proposed activity that is likely to result in jeopardy to the continued existence of a proposed or listed threatened or endangered species or result in the destruction or adverse modification of a designated or proposed critical habitat. BLM will not approve any ground-disturbing activity that may affect any such species or critical habitat until it completes its obligations under applicable requirements of the Endangered Species Act as amended, 16 U.S.C. § 1531 et seq., including completion of any required procedure for conference or consultation; (2) as mapped on the Rock Springs Field Office GIS database; (3) protecting Amphispiza billineata (Sage sparrow); Athene cunicularia (Burrowing owl); Brachylagus idahoensis (Pygmy rabbit); Buteo regalis (Ferruginous hawk); Centrocercus urophasianus (Greater sage-grouse); Charadrius melodus (Piping plover); Cynomys leucurus (White-tailed prairie dog); Lanius ludovicianus (Loggerhead shrike); Mustela nigripes (Black-footed ferret); Oreoscoptes montanus (Sage thrasher); Sorex nanus (Dwarf shrew); Spizella breweri (Brewer's sparrow); Thomomys clusius (Wyoming pocket gopher); Vulpes velox (Swift fox); Species affected by water depletions from the Colorado River system.
- CSII (1) Surface occupancy or use within 1/4 mile or visual horizon of the trail, whichever is closer, may be restricted or prohibited unless the operator and surface managing agency arrive at an acceptable plan for mitigation of anticipated impacts; (2) as mapped on the Rock Springs Field Office GIS database; (3) protecting cultural and scenic values of the Bryan to South Pass Stage Road and Emigrant Trail.

WY-0904-083 879.660 Acres T.0250N, R.1070W, 06th PM, WY Sec. 001 W2SW, NESE; 002 S2SW, N2SE; 003 LOTS 2,4; 003 SWSE; 010 N2NE, S2SW; 012 SWNW.SESE: 013 NWNW, S2SE; 014 SWSW, E2SE; Sweetwater County Rock Springs FO Stipulations: Lease Notice No. 1 Lease Notice No. 2 Lease Notice No. 3 Special Lease Stipulation TLS (1) Mar 15 to Jul 15; (2) as mapped on the Rock Springs Field Office GIS database; (3) protecting nesting Greater sage-grouse. (1) Nov 15 to Apr 30; (2) as mapped on TLS the Rock Springs Field Office GIS database; (3) protecting big game on crucial winter range. CSU (1) Surface occupancy or use within 1/4mile of a Greater sage-grouse strutting/dancing ground will be restricted or prohibited unless the operator and surface managing agency arrive at an acceptable plan for mitigation of anticipated impacts; (2) as mapped on the Rock Springs Field Office GIS database; (3) protecting Greater sage-grouse breeding habitat. CSU (1) The lease area may now or hereafter contain plants, animals, or their habitats determined to be threatened, endangered, or other special status species. BLM may recommend modifications to exploration and development proposals to further its conservation and management objective to avoid BLM-approved activity that will contribute to a need to list such a species or their habitat. BLM may require modifications to or disapprove proposed activity that is likely to result in jeopardy to the continued existence of a proposed or listed threatened or endangered species or result in the destruction or adverse modification of a designated or proposed critical habitat. BLM will not approve any ground-disturbing activity that may affect any such species or critical habitat until it completes its obligations under applicable requirements of the Endangered Species Act as amended, 16 U.S.C. § 1531 $\underline{\text{et}}$ $\underline{\text{seq}}$., including completion of any required procedure for conference or consultation; (2) as mapped on the Rock Springs Field Office GIS database; (3) protecting Amphispiza billineata (Sage sparrow); Athene cunicularia (Burrowing owl); Brachylagus idahoensis (Pygmy rabbit); Buteo regalis (Ferruginous hawk); Centrocercus urophasianus (Greater sage-grouse); Charadrius melodus (Piping plover); Cynomys leucurus (White-tailed prairie dog); Lanius ludovicianus (Loggerhead shrike); Mustela nigripes (Black-footed ferret); Oreoscoptes montanus (Sage thrasher); Sorex nanus (Dwarf shrew); Spizella breweri (Brewer's sparrow); Thomomys clusius (Wyoming pocket gopher); Vulpes velox (Swift fox); Species affected by

water depletions from the Colorado River

system.

(1) Surface occupancy or use within 1/4 mile or visual horizon of the trail, whichever is closer, may be restricted or prohibited unless the operator and surface managing agency arrive at an acceptable plan for mitigation of anticipated impacts; (2) as mapped on the Rock Springs Field Office GIS database; (3) protecting cultural and scenic values of the Emigrant Trail.

CSU

WY-0904-084 1920.000 Acres 1912.160 Acres T.0250N, R.1070W, 06th PM, WY WY-0904-085 T.0260N, R.1070W, 06th PM, WY Sec. 022 ALL; Sec. 031 LOTS 1-4; SW, W2SE, SESE; 023 024 NENW: 031 E2,E2W2; 032 N2: 032 AT.T.: 033 N2; 033 ALL: 035 N2: Sweetwater County Sweetwater County Rock Springs FO Stipulations: Rock Springs FO Stipulations: Lease Notice No. 1 Lease Notice No. 1 Lease Notice No. 2 Lease Notice No. 2 Lease Notice No. 3 Lease Notice No. 3 Special Lease Stipulation Special Lease Stipulation TLS (1) Mar 15 to Jul 15; (2) as mapped on the Rock Springs Field Office GIS database; (3) protecting nesting Greater sage-grouse. TLS (1) Nov 15 to Apr 30; (2) as mapped on the Rock Springs Field Office GIS database; (3) protecting big game on crucial winter range. range. CSU (1) The lease area may now or hereafter contain plants, animals, or their habitats determined to be threatened, endangered, or other special status species. BLM may recommend modifications to exploration and development proposals to further its conservation and management objective to avoid BLM-approved activity that will contribute to a need to list such a species or their habitat. BLM may require modifications to or disapprove proposed activity that is likely to result in jeopardy to the continued existence of a proposed or listed threatened or endangered species or result in the destruction or adverse modification of a designated or proposed critical habitat. BLM will not approve any ground-disturbing activity that may affect any such species or critical habitat until it completes its obligations under applicable requirements of the Endangered Species Act as amended, 16 U.S.C. \S 1531 <u>et seq.</u>, including completion of any required procedure for conference or consultation; (2) as mapped on the Rock Springs Field Office GIS database; (3) protecting Amphispiza billineata (Sage sparrow); Athene cunicularia (Burrowing owl); Brachylagus idahoensis (Pygmy rabbit); Buteo regalis (Ferruginous hawk); Centrocercus urophasianus (Greater sage-grouse); Charadrius melodus (Piping plover); Cynomys leucurus (White-tailed prairie dog); Lanius ludovicianus (Loggerhead shrike); Mustela nigripes (Black-footed ferret); Oreoscoptes

system. (1) Surface occupancy or use within 1/4 mile or visual horizon of the trail, whichever is closer, may be restricted or prohibited unless the operator and surface managing agency arrive at an acceptable plan for mitigation of anticipated impacts; (2) as mapped on the Rock Springs Field Office GIS database; (3) protecting cultural and scenic values of the Emigrant Trail.

montanus (Sage thrasher); Sorex nanus (Dwarf shrew); Spizella breweri (Brewer's sparrow);

Vulpes velox (Swift fox); Species affected by

Thomomys clusius (Wyoming pocket gopher);

water depletions from the Colorado River

(1) Mar 15 to Jul 15; (2) as mapped on the Rock Springs Field Office GIS database; (3) protecting nesting Greater sage-grouse. (1) Nov 15 to Apr 30; (2) as mapped on the Rock Springs Field Office GIS database; (3) protecting big game on crucial winter CSU (1) The lease area may now or hereafter contain plants, animals, or their habitats determined to be threatened, endangered, or other special status species. BLM may recommend modifications to exploration and development proposals to further its conservation and management objective to avoid BLM-approved activity that will contribute to a need to list such a species or their habitat. BLM may require modifications to or disapprove proposed activity that is likely to result in jeopardy to the continued existence of a proposed or listed threatened or endangered species or result in the destruction or adverse modification of a designated or proposed critical habitat. BLM will not approve any ground-disturbing activity that may affect any such species or critical habitat until it completes its obligations under applicable requirements of the Endangered Species Act as amended, 16 U.S.C. § 1531 et seq., including completion of any required procedure for conference or consultation; (2) as mapped on the Rock Springs Field Office GIS database; (3) protecting Amphispiza billineata (Sage sparrow); Athene cunicularia (Burrowing owl); Brachylagus idahoensis (Pygmy rabbit); Buteo regalis (Ferruginous hawk); Centrocercus urophasianus (Greater sage-grouse); Charadrius melodus (Piping plover); Cynomys leucurus (White-tailed prairie dog); Lanius ludovicianus (Loggerhead shrike); Mustela nigripes (Black-footed ferret); Oreoscoptes montanus (Sage thrasher); Sorex nanus (Dwarf shrew); Spizella breweri (Brewer's sparrow); Thomomys clusius (Wyoming pocket gopher); Vulpes velox (Swift fox); Species affected by water depletions from the Colorado River system. CSU (1) Surface occupancy or use within 1/4 mile or visual horizon of the trail, whichever is closer, may be restricted or prohibited unless the operator and surface managing agency arrive at an acceptable plan for mitigation of anticipated impacts; (2) as mapped on the Rock Springs Field Office GIS database; (3) protecting cultural and scenic

values of the Slate Creek Cutoff.

```
WY-0904-086
                     2400.000 Acres
  T.0240N, R.1080W, 06th PM, WY
   Sec. 009 W2,SE;
020 ALL;
         028 ALL;
         029
              ALL;
Sweetwater County
Rock Springs FO
Stipulations:
Lease Notice No. 1
Lease Notice No. 2
Lease Notice No. 3
Special Lease Stipulation
      (1) Mar 15 to Jul 15; (2) as mapped on
      the Rock Springs Field Office GIS database;
      (3) protecting nesting Greater sage-grouse.
TLS
      (1) Nov 15 to Apr 30; (2) as mapped on
      the Rock Springs Field Office GIS database;
      (3) protecting big game on crucial winter
      range.
CSU
      (1) Surface occupancy or use within 1/4
     mile of a Greater sage-grouse
      strutting/dancing ground will be restricted or
      prohibited unless the operator and surface
      managing agency arrive at an acceptable plan
      for mitigation of anticipated impacts; (2) as
      mapped on the Rock Springs Field Office GIS
      database; (3) protecting Greater sage-grouse
     breeding habitat.
CSU
      (1) The lease area may now or hereafter
      contain plants, animals, or their habitats
      determined to be threatened, endangered, or
      other special status species. BLM may
      recommend modifications to exploration and
      development proposals to further its
      conservation and management objective to avoid
      BLM-approved activity that will contribute to
      a need to list such a species or their
      habitat. BLM may require modifications to or
      disapprove proposed activity that is likely to
      result in jeopardy to the continued existence
      of a proposed or listed threatened or
      endangered species or result in the
      destruction or adverse modification of a
      designated or proposed critical habitat.
      will not approve any ground-disturbing
      activity that may affect any such species or
      critical habitat until it completes its
      obligations under applicable requirements of
      the Endangered Species Act as amended, 16
      U.S.C. § 1531 et seq., including completion of
      any required procedure for conference or
      consultation; (2) as mapped on the Rock
      Springs Field Office GIS database; (3)
      protecting Amphispiza billineata (Sage
      sparrow); Athene cunicularia (Burrowing owl);
      Brachylagus idahoensis (Pygmy rabbit); Buteo
      regalis (Ferruginous hawk); Centrocercus
      urophasianus (Greater sage-grouse); Charadrius
      melodus (Piping plover); Cynomys leucurus
      (White-tailed prairie dog); Lanius
      ludovicianus (Loggerhead shrike); Mustela
      nigripes (Black-footed ferret); Oreoscoptes
      montanus (Sage thrasher); Sorex nanus (Dwarf
      shrew); Spizella breweri (Brewer's sparrow);
      Thomomys clusius (Wyoming pocket gopher);
      Vulpes velox (Swift fox); Species affected by
      water depletions from the Colorado River
      system.
CSU
      (1) Surface occupancy or use within 1/4
      mile or visual horizon of the trail, whichever
```

is closer, may be restricted or prohibited unless the operator and surface managing

agency arrive at an acceptable plan for mitigation of anticipated impacts; (2) as mapped on the Rock Springs Field Office GIS database; (3) protecting cultural and scenic values of the Emigrant Trail.

WY-0904-087 40.000 Acres

T.0240N, R.1080W, 06th PM, WY Sec. 011 SESE;

Sweetwater County

Rock Springs FO

Stipulations:

Lease Notice No. 1

Lease Notice No. 2

Lease Notice No. 3

svstem.

Special Lease Stipulation

- TLS (1) Nov 15 to Apr 30; (2) as mapped on the Rock Springs Field Office GIS database; (3) protecting big game on crucial winter
- CSII (1) The lease area may now or hereafter contain plants, animals, or their habitats determined to be threatened, endangered, or other special status species. BLM may recommend modifications to exploration and development proposals to further its conservation and management objective to avoid BLM-approved activity that will contribute to a need to list such a species or their habitat. BLM may require modifications to or disapprove proposed activity that is likely to result in jeopardy to the continued existence of a proposed or listed threatened or endangered species or result in the destruction or adverse modification of a designated or proposed critical habitat. BLM will not approve any ground-disturbing activity that may affect any such species or critical habitat until it completes its obligations under applicable requirements of the Endangered Species Act as amended, 16 U.S.C. § 1531 $\underline{\text{et}}$ $\underline{\text{seq.}}$, including completion of any required procedure for conference or consultation; (2) as mapped on the Rock Springs Field Office GIS database; (3) protecting Amphispiza billineata (Sage sparrow); Athene cunicularia (Burrowing owl); Brachylagus idahoensis (Pygmy rabbit); Buteo regalis (Ferruginous hawk); Centrocercus urophasianus (Greater sage-grouse); Charadrius melodus (Piping plover); Cynomys leucurus (White-tailed prairie dog); Lanius ludovicianus (Loggerhead shrike); Mustela nigripes (Black-footed ferret); Oreoscoptes montanus (Sage thrasher); Sorex nanus (Dwarf shrew); Spizella breweri (Brewer's sparrow); Thomomys clusius (Wyoming pocket gopher); Vulpes velox (Swift fox); Species affected by water depletions from the Colorado River
- CSU (1) Surface occupancy or use within 1/4 mile or visual horizon of the trail, whichever is closer, may be restricted or prohibited unless the operator and surface managing agency arrive at an acceptable plan for mitigation of anticipated impacts; (2) as mapped on the Rock Springs Field Office GIS database; (3) protecting cultural and scenic values of the Emigrant Trail.

```
WY-0904-088 1997.720 Acres
```

T.0240N, R.1080W, 06th PM, WY Sec. 018 LOTS 1-4; 018 E2,E2W2; 019 LOTS 1-4; 019 E2,E2W2; 030 LOTS 1-4; 030 E2,E2W2;

Sweetwater County Rock Springs FO

ROCK Springs FC

Stipulations:

Lease Notice No. 1 Lease Notice No. 2

Lease Notice No. 3

Special Lease Stipulation

- TLS (1) Mar 15 to Jul 15; (2) as mapped on the Rock Springs Field Office GIS database; (3) protecting nesting Greater sage-grouse.
- TLS (1) Nov 15 to Apr 30; (2) as mapped on the Rock Springs Field Office GIS database;
 - (3) protecting big game on crucial winter range.
- CSU (1) Surface occupancy or use within 1/4
 mile of a Greater sage-grouse
 strutting/dancing ground will be restricted or
 prohibited unless the operator and surface
 managing agency arrive at an acceptable plan
 for mitigation of anticipated impacts; (2) as
 mapped on the Rock Springs Field Office GIS
 database; (3) protecting Greater sage-grouse
 breeding habitat.
- CSU (1) The lease area may now or hereafter contain plants, animals, or their habitats determined to be threatened, endangered, or other special status species. BLM may recommend modifications to exploration and development proposals to further its conservation and management objective to avoid BLM-approved activity that will contribute to a need to list such a species or their habitat. BLM may require modifications to or disapprove proposed activity that is likely to result in jeopardy to the continued existence of a proposed or listed threatened or endangered species or result in the destruction or adverse modification of a designated or proposed critical habitat. BLM will not approve any ground-disturbing activity that may affect any such species or critical habitat until it completes its obligations under applicable requirements of the Endangered Species Act as amended, 16 U.S.C. \S 1531 <u>et</u> <u>seq</u>., including completion of any required procedure for conference or consultation; (2) as mapped on the Rock Springs Field Office GIS database; (3) protecting Amphispiza billineata (Sage sparrow); Athene cunicularia (Burrowing owl); Brachylagus idahoensis (Pygmy rabbit); Buteo regalis (Ferruginous hawk); Centrocercus urophasianus (Greater sage-grouse); Charadrius melodus (Piping plover); Cynomys leucurus (White-tailed prairie dog); Lanius ludovicianus (Loggerhead shrike); Mustela nigripes (Black-footed ferret); Oreoscoptes montanus (Sage thrasher); Sorex nanus (Dwarf shrew); Spizella breweri (Brewer's sparrow); Thomomys clusius (Wyoming pocket gopher); Vulpes velox (Swift fox); Species affected by water depletions from the Colorado River system.

```
1280.000 Acres
WY-0904-089
```

T.0260N, R.1080W, 06th PM, WY Sec. 017 N2; T.0260N, R.1090W, 06th PM, WY Sec. 021 S2; 024 ALL;

Sweetwater County Rock Springs FO

Stipulations:

Lease Notice No. 1

Lease Notice No. 2

Lease Notice No. 3

system.

Special Lease Stipulation

(1) The lease area may now or hereafter contain plants, animals, or their habitats determined to be threatened, endangered, or other special status species. BLM may recommend modifications to exploration and development proposals to further its conservation and management objective to avoid BLM-approved activity that will contribute to a need to list such a species or their habitat. BLM may require modifications to or disapprove proposed activity that is likely to result in jeopardy to the continued existence of a proposed or listed threatened or endangered species or result in the destruction or adverse modification of a designated or proposed critical habitat. BLM will not approve any ground-disturbing activity that may affect any such species or critical habitat until it completes its obligations under applicable requirements of the Endangered Species Act as amended, 16 U.S.C. § 1531 $\underline{\text{et}}$ $\underline{\text{seq.}}$, including completion of any required procedure for conference or consultation; (2) as mapped on the Rock Springs Field Office GIS database; (3) protecting Amphispiza billineata (Sage sparrow); Athene cunicularia (Burrowing owl); Brachylagus idahoensis (Pygmy rabbit); Buteo regalis (Ferruginous hawk); Centrocercus urophasianus (Greater sage-grouse); Charadrius melodus (Piping plover); Cynomys leucurus (White-tailed prairie dog); Lanius ludovicianus (Loggerhead shrike); Mustela nigripes (Black-footed ferret); Oreoscoptes montanus (Sage thrasher); Sorex nanus (Dwarf shrew); Spizella breweri (Brewer's sparrow); Thomomys clusius (Wyoming pocket gopher); Vulpes velox (Swift fox); Species affected by water depletions from the Colorado River

CSII (1) Surface occupancy or use within 1/4 mile or visual horizon of the trail, whichever is closer, may be restricted or prohibited unless the operator and surface managing agency arrive at an acceptable plan for mitigation of anticipated impacts; (2) as mapped on the Rock Springs Field Office GIS database; (3) protecting cultural and scenic values of the Slate Creek Cutoff.

```
WY-0904-090
                  2058.320 Acres
```

T.0240N, R.1090W, 06th PM, WY Sec. 001 LOTS 1-4; 001 S2; 002 LOTS 1-4; 002 S2: 011 ALL: 023 NE.S2:

Sweetwater County

Rock Springs FO

Stipulations:

Lease Notice No. 1

Lease Notice No. 2

Lease Notice No. 3

Special Lease Stipulation

(1) Mar 15 to Jul 15; (2) as mapped on the Rock Springs Field Office GIS database;

(3) protecting nesting Greater sage-grouse.

(1) The lease area may now or hereafter contain plants, animals, or their habitats determined to be threatened, endangered, or other special status species. BLM may recommend modifications to exploration and development proposals to further its conservation and management objective to avoid BLM-approved activity that will contribute to a need to list such a species or their habitat. BLM may require modifications to or disapprove proposed activity that is likely to result in jeopardy to the continued existence of a proposed or listed threatened or endangered species or result in the destruction or adverse modification of a designated or proposed critical habitat. BLM will not approve any ground-disturbing activity that may affect any such species or critical habitat until it completes its obligations under applicable requirements of the Endangered Species Act as amended, 16 U.S.C. \S 1531 <u>et</u> <u>seq</u>., including completion of any required procedure for conference or consultation; (2) as mapped on the Rock Springs Field Office GIS database; (3) protecting Amphispiza billineata (Sage sparrow); Athene cunicularia (Burrowing owl); Brachylagus idahoensis (Pygmy rabbit); Buteo regalis (Ferruginous hawk); Centrocercus urophasianus (Greater sage-grouse); Charadrius melodus (Piping plover); Cynomys leucurus (White-tailed prairie dog); Lanius ludovicianus (Loggerhead shrike); Mustela nigripes (Black-footed ferret); Oreoscoptes montanus (Sage thrasher); Sorex nanus (Dwarf shrew); Spizella breweri (Brewer's sparrow); Thomomys clusius (Wyoming pocket gopher); Vulpes velox (Swift fox); Species affected by water depletions from the Colorado River system.

CSII (1) Surface occupancy or use within 1/4mile or visual horizon of the trail, whichever is closer, may be restricted or prohibited unless the operator and surface managing agency arrive at an acceptable plan for mitigation of anticipated impacts; (2) as mapped on the Rock Springs Field Office GIS database; (3) protecting cultural and scenic values of the Emigrant Trail.

```
WY-0904-091
                    1983.580 Acres
                                                        WY-0904-092
  T.0240N, R.1090W, 06th PM, WY
   Sec. 005 LOTS 1-4;
        0.05
              S2N2,S2;
        006 LOTS 1-14;
              S2NE, SE;
        006
        007
              LOTS 1-8,11,12;
             E2;
        007
        018
             SE;
Sweetwater County
Rock Springs FO
Stipulations:
Lease Notice No. 1
Lease Notice No. 2
Lease Notice No. 3
Special Lease Stipulation
     (1) The lease area may now or hereafter
     contain plants, animals, or their habitats
     determined to be threatened, endangered, or
     other special status species. BLM may
     recommend modifications to exploration and
     development proposals to further its
     conservation and management objective to avoid
     BLM-approved activity that will contribute to
     a need to list such a species or their
     habitat. BLM may require modifications to or
     disapprove proposed activity that is likely to
     result in jeopardy to the continued existence
     of a proposed or listed threatened or
     endangered species or result in the
     destruction or adverse modification of a
     designated or proposed critical habitat. BLM
     will not approve any ground-disturbing
     activity that may affect any such species or
     critical habitat until it completes its
     obligations under applicable requirements of
     the Endangered Species Act as amended, 16
     U.S.C. § 1531 et seq., including completion of
     any required procedure for conference or
     consultation; (2) as mapped on the Rock
     Springs Field Office GIS database; (3)
     protecting Amphispiza billineata (Sage
     sparrow); Athene cunicularia (Burrowing owl);
     Brachylagus idahoensis (Pygmy rabbit); Buteo
     regalis (Ferruginous hawk); Centrocercus
      urophasianus (Greater sage-grouse); Charadrius
     melodus (Piping plover); Cynomys leucurus
      (White-tailed prairie dog); Lanius
      ludovicianus (Loggerhead shrike); Mustela
```

nigripes (Black-footed ferret); Oreoscoptes

montanus (Sage thrasher); Sorex nanus (Dwarf

shrew); Spizella breweri (Brewer's sparrow);

Vulpes velox (Swift fox); Species affected by

Thomomys clusius (Wyoming pocket gopher);

water depletions from the Colorado River

system.

```
T.0240N, R.1090W, 06th PM, WY
    Sec. 031 LOTS 7-12;
        031
              E2:
Sweetwater County
Rock Springs FO
Stipulations:
Lease Notice No. 1
Lease Notice No. 2
Lease Notice No. 3
Special Lease Stipulation
     (1) Mar 15 to Jul 15; (2) as mapped on
      the Rock Springs Field Office GIS database;
      (3) protecting nesting Greater sage-grouse.
CSII
     (1) Surface occupancy or use within 1/4
      mile or visual horizon of the trail, whichever
      is closer, may be restricted or prohibited
      unless the operator and surface managing
      agency arrive at an acceptable plan for
      mitigation of anticipated impacts; (2) as
      mapped on the Rock Springs Field Office GIS
      database; (3) protecting cultural and scenic
      values of the Oregon/Mormon Trail.
CSU
     (1) The lease area may now or hereafter
      contain plants, animals, or their habitats
      determined to be threatened, endangered, or
      other special status species. BLM may
      recommend modifications to exploration and
      development proposals to further its
      conservation and management objective to avoid
      BLM-approved activity that will contribute to
      a need to list such a species or their
      habitat. BLM may require modifications to or
      disapprove proposed activity that is likely to
      result in jeopardy to the continued existence
      of a proposed or listed threatened or
      endangered species or result in the
      destruction or adverse modification of a
      designated or proposed critical habitat.
      will not approve any ground-disturbing
      activity that may affect any such species or
      critical habitat until it completes its
      obligations under applicable requirements of
      the Endangered Species Act as amended, 16
      U.S.C. § 1531 \underline{\text{et}} \underline{\text{seq.}}, including completion of
      any required procedure for conference or
      consultation; (2) as mapped on the Rock
      Springs Field Office GIS database; (3)
      protecting Amphispiza billineata (Sage
      sparrow); Athene cunicularia (Burrowing owl);
      Brachylagus idahoensis (Pygmy rabbit); Buteo
      regalis (Ferruginous hawk); Centrocercus
      urophasianus (Greater sage-grouse); Charadrius
      melodus (Piping plover); Cynomys leucurus
      (White-tailed prairie dog); Lanius
      ludovicianus (Loggerhead shrike); Mustela
      nigripes (Black-footed ferret); Oreoscoptes
      montanus (Sage thrasher); Sorex nanus (Dwarf
      shrew); Spizella breweri (Brewer's sparrow);
      Thomomys clusius (Wyoming pocket gopher);
      Vulpes velox (Swift fox); Species affected by
      water depletions from the Colorado River
```

521.910 Acres

system.

WY-0904-093

160.000 Acres

T.0240N, R.1090W, 06th PM, WY Sec. 035 NW; Sweetwater County Rock Springs FO Stipulations: Lease Notice No. 1 Lease Notice No. 2 Lease Notice No. 3 Special Lease Stipulation

(1) The lease area may now or hereafter contain plants, animals, or their habitats determined to be threatened, endangered, or other special status species. BLM may recommend modifications to exploration and development proposals to further its conservation and management objective to avoid BLM-approved activity that will contribute to a need to list such a species or their habitat. BLM may require modifications to or disapprove proposed activity that is likely to result in jeopardy to the continued existence of a proposed or listed threatened or endangered species or result in the destruction or adverse modification of a designated or proposed critical habitat. BLM will not approve any ground-disturbing activity that may affect any such species or critical habitat until it completes its obligations under applicable requirements of the Endangered Species Act as amended, 16 U.S.C. § 1531 et seq., including completion of any required procedure for conference or consultation; (2) as mapped on the Rock Springs Field Office GIS database; (3) protecting Amphispiza billineata (Sage sparrow); Athene cunicularia (Burrowing owl); Brachylagus idahoensis (Pygmy rabbit); Buteo regalis (Ferruginous hawk); Centrocercus urophasianus (Greater sage-grouse); Charadrius melodus (Piping plover); Cynomys leucurus (White-tailed prairie dog); Lanius ludovicianus (Loggerhead shrike); Mustela nigripes (Black-footed ferret); Oreoscoptes montanus (Sage thrasher); Sorex nanus (Dwarf shrew); Spizella breweri (Brewer's sparrow); Thomomys clusius (Wyoming pocket gopher); Vulpes velox (Swift fox); Species affected by water depletions from the Colorado River system.

CSU (1) Surface occupancy or use within 1/4 mile or visual horizon of the trail, whichever is closer, may be restricted or prohibited unless the operator and surface managing agency arrive at an acceptable plan for mitigation of anticipated impacts; (2) as mapped on the Rock Springs Field Office GIS database; (3) protecting cultural and scenic values of the Oregon Trail.

```
WY-0904-094
                  1440.000 Acres
```

T.0250N, R.1090W, 06th PM, WY Sec. 014 E2; 023 E2: 026 E2: S2N2,S2; 034 Sweetwater County

Rock Springs FO Stipulations: Lease Notice No. 1

Lease Notice No. 2 Lease Notice No. 3

Special Lease Stipulation

(1) The lease area may now or hereafter contain plants, animals, or their habitats determined to be threatened, endangered, or other special status species. BLM may recommend modifications to exploration and development proposals to further its conservation and management objective to avoid BLM-approved activity that will contribute to a need to list such a species or their habitat. BLM may require modifications to or disapprove proposed activity that is likely to result in jeopardy to the continued existence of a proposed or listed threatened or endangered species or result in the destruction or adverse modification of a designated or proposed critical habitat. BLM will not approve any ground-disturbing activity that may affect any such species or critical habitat until it completes its obligations under applicable requirements of the Endangered Species Act as amended, 16 U.S.C. § 1531 $\underline{\text{et}}$ $\underline{\text{seq.}}$, including completion of any required procedure for conference or consultation; (2) as mapped on the Rock Springs Field Office GIS database; (3) protecting Amphispiza billineata (Sage sparrow); Athene cunicularia (Burrowing owl); Brachylagus idahoensis (Pygmy rabbit); Buteo regalis (Ferruginous hawk); Centrocercus urophasianus (Greater sage-grouse); Charadrius melodus (Piping plover); Cynomys leucurus (White-tailed prairie dog); Lanius ludovicianus (Loggerhead shrike); Mustela nigripes (Black-footed ferret); Oreoscoptes montanus (Sage thrasher); Sorex nanus (Dwarf shrew); Spizella breweri (Brewer's sparrow); Thomomys clusius (Wyoming pocket gopher); Vulpes velox (Swift fox); Species affected by water depletions from the Colorado River

```
WY-0904-095 160.000 Acres
```

T.0250N, R.1090W, 06th PM, WY
Sec. 024 NE;
Sweetwater County
Rock Springs FO
Stipulations:
Lease Notice No. 1
Lease Notice No. 2
Lease Notice No. 3
Special Lease Stipulation

(1) The lease area may now or hereafter contain plants, animals, or their habitats determined to be threatened, endangered, or other special status species. BLM may recommend modifications to exploration and development proposals to further its conservation and management objective to avoid BLM-approved activity that will contribute to a need to list such a species or their habitat. BLM may require modifications to or disapprove proposed activity that is likely to result in jeopardy to the continued existence of a proposed or listed threatened or endangered species or result in the destruction or adverse modification of a designated or proposed critical habitat. BLM will not approve any ground-disturbing activity that may affect any such species or critical habitat until it completes its obligations under applicable requirements of the Endangered Species Act as amended, 16 U.S.C. § 1531 et seq., including completion of any required procedure for conference or consultation; (2) as mapped on the Rock Springs Field Office GIS database; (3) protecting Amphispiza billineata (Sage sparrow); Athene cunicularia (Burrowing owl); Brachylagus idahoensis (Pygmy rabbit); Buteo regalis (Ferruginous hawk); Centrocercus urophasianus (Greater sage-grouse); Charadrius melodus (Piping plover); Cynomys leucurus (White-tailed prairie dog); Lanius ludovicianus (Loggerhead shrike); Mustela nigripes (Black-footed ferret); Oreoscoptes montanus (Sage thrasher); Sorex nanus (Dwarf shrew); Spizella breweri (Brewer's sparrow); Thomomys clusius (Wyoming pocket gopher); Vulpes velox (Swift fox); Species affected by water depletions from the Colorado River system.

```
T.0170N, R.1140W, 06th PM, WY
    Sec. 002 LOTS 1,2,4;
               S2NE, SWNW, NWSW, SE;
         002
         002
               LOT 3, SENW, NESW, S2SW
         002
               (EXCL 25.26 AC IN RR ROW
         002
               UNDER ACT OF 3/3/1875);
         004
               LOTS 1-4;
         004
               S2N2,S2;
         008
               W2:
         010
               NWNE, NW, NWSW, NESE, S2SE;
         010
               NENE, S2NE, NESW, S2SW, NWSE
         010
               (EXCL 33.52 AC IN RR ROW
         010
               UNDER ACT OF 3/3/1875);
         012
               N2;
Uinta County
Kemmerer FO
Stipulations:
Lease Notice No. 1
Lease Notice No. 2
Lease Notice No. 3
Special Lease Stipulation
TLS (1) Mar 15 to Jul 15; (2) as mapped on the
      Kemmerer Field Office GIS database; (3)
      protecting nesting Greater sage-grouse.
    (1) The lease area may now or hereafter
      contain plants, animals, or their habitats
      determined to be threatened, endangered, or
      other special status species. BLM may
      recommend modifications to exploration and
      development proposals to further its
      conservation and management objective to avoid
      BLM-approved activity that will contribute to
      a need to list such a species or their
      habitat. BLM may require modifications to or
      disapprove proposed activity that is likely to
      result in jeopardy to the continued existence
      of a proposed or listed threatened or
      endangered species or result in the
      destruction or adverse modification of a
      designated or proposed critical habitat. BLM
      will not approve any ground-disturbing
      activity that may affect any such species or
      critical habitat until it completes its
      obligations under applicable requirements of
      the Endangered Species Act as amended, 16
      U.S.C. § 1531 \underline{\text{et}} \underline{\text{seq.}}, including completion of
      any required procedure for conference or
      consultation; (2) as mapped on the Kemmerer
      Field Office GIS database; (3) protecting
      Species affected by water depletions from the
      Colorado River system, and protecting
      Centrocercus urophasianus (Greater sage-
      grouse).
CSII
     (1) Surface occupancy or use within 1/4
      mile of a Greater sage-grouse
      strutting/dancing ground will be restricted
      or prohibited unless the operator and surface
      managing agency arrive at an acceptable plan
      for mitigation of anticipated impacts; (2) as
      mapped on the Kemmerer Field Office GIS
      database; (3) protecting Greater sage-grouse
      breeding habitat.
```

2501.570 Acres

WY-0904-096

```
WY-0904-097
                     1440.000 Acres
  T.0170N, R.1140W, 06th PM, WY
    Sec. 012 S2;
        014
              ALL;
         024
              E2:
         026
              N2N2:
Uinta County
Kemmerer FO
Stipulations:
Lease Notice No. 1
Lease Notice No. 2
Lease Notice No. 3
Special Lease Stipulation
      (1) Mar 15 to Jul 15; (2) as mapped on the
     Kemmerer Field Office GIS database; (3)
     protecting nesting Greater sage-grouse.
CSU
      (1) The lease area may now or hereafter
      contain plants, animals, or their habitats
      determined to be threatened, endangered, or
      other special status species. BLM may
      recommend modifications to exploration and
      development proposals to further its
      conservation and management objective to avoid
      BLM-approved activity that will contribute to
      a need to list such a species or their
      habitat. BLM may require modifications to or
      disapprove proposed activity that is likely to
      result in jeopardy to the continued existence
      of a proposed or listed threatened or
      endangered species or result in the
      destruction or adverse modification of a
      designated or proposed critical habitat. BLM
      will not approve any ground-disturbing
      activity that may affect any such species or
      critical habitat until it completes its
      obligations under applicable requirements of
      the Endangered Species Act as amended, 16
      U.S.C. § 1531 \underline{\text{et}} \underline{\text{seq.}}, including completion of
      any required procedure for conference or
      consultation; (2) as mapped on the Kemmerer
      Field Office GIS database; (3) protecting
```

Species affected by water depletions from the

Colorado River system; Centrocercus urophasianus (Greater sage-grouse).

```
T.0170N, R.1140W, 06th PM, WY
    Sec. 018 LOTS 1-4;
               E2,E2W2;
         018
               NENE, S2NE, SENW, S2;
         020
         020
               NWNE, N2NW, SWNW (EXCL
         020
               18.37 AC IN RR ROW UNDER
         020
              ACT OF 3/3/1875);
         022
               W2E2,W2;
         028
               AT<sub>1</sub>T<sub>1</sub>;
Uinta County
Kemmerer FO
Stipulations:
Lease Notice No. 1
Lease Notice No. 2
Lease Notice No. 3
Special Lease Stipulation
TLS (1) Mar 15 to Jul 15; (2) as mapped on the
      Kemmerer Field Office GIS database; (3)
      protecting nesting Greater sage-grouse.
CSU
     (1) The lease area may now or hereafter
      contain plants, animals, or their habitats
      determined to be threatened, endangered, or
      other special status species. BLM may
      recommend modifications to exploration and
      development proposals to further its
      conservation and management objective to avoid
      BLM-approved activity that will contribute to
      a need to list such a species or their
      habitat. BLM may require modifications to or
      disapprove proposed activity that is likely to
      result in jeopardy to the continued existence
      of a proposed or listed threatened or
      endangered species or result in the
      destruction or adverse modification of a
      designated or proposed critical habitat. BLM
      will not approve any ground-disturbing
      activity that may affect any such species or
      critical habitat until it completes its
      obligations under applicable requirements of
      the Endangered Species Act as amended, 16
      U.S.C. § 1531 \underline{\text{et}} \underline{\text{seq.,}} including completion of
      any required procedure for conference or
      consultation; (2) as mapped on the Kemmerer
      Field Office GIS database; (3) protecting
      Species affected by water depletions from the
      Colorado River system; Centrocercus
      urophasianus (Greater sage-grouse).
```

2388.350 Acres

WY-0904-098

```
WY-0904-099
                     2543.270 Acres
  T.0180N, R.1140W, 06th PM, WY
    Sec. 026 ALL;
         028
              ALL:
         030
              LOTS 1-4;
         030
              SENE, NENW, SE;
         030
              N2NE, SWNE, SENW, E2SW (EXCL
         030
              27.09 AC IN RR ROW UNDER
         030
             ACT OF 3/3/1875);
         032
              AT<sub>1</sub>T<sub>1</sub>:
Uinta County
Kemmerer FO
Stipulations:
Lease Notice No. 1
Lease Notice No. 2
Lease Notice No. 3
Special Lease Stipulation
     (1) Mar 15 to Jul 15; (2) as mapped on the
      Kemmerer Field Office GIS database; (3)
      protecting nesting Greater sage-grouse.
      (1) Nov 15 to Apr 30; (2) as mapped on
TLS
      the Kemmerer Field Office GIS database; (3)
      protecting big game on crucial winter range.
CSU
      (1) Surface occupancy or use within
      crucial big game winter range will be
      restricted or prohibited unless the operator
      and surface managing agency arrive at an
      acceptable plan for mitigation of anticipated
      impacts. This plan may include development,
      operations, as well as the number, location,
      and maintenance of facilities; (2) as mapped
      on the Kemmerer Field Office GIS database; (3)
      limiting winter access, protecting habitat
      quality, and preventing the loss of crucial
      big game winter range.
     (1) The lease area may now or hereafter
CSU
      contain plants, animals, or their habitats
      determined to be threatened, endangered, or
      other special status species. BLM may
      recommend modifications to exploration and
      development proposals to further its
      conservation and management objective to avoid
      BLM-approved activity that will contribute to
      a need to list such a species or their
      habitat. BLM may require modifications to or
      disapprove proposed activity that is likely to
      result in jeopardy to the continued existence
      of a proposed or listed threatened or
      endangered species or result in the
      destruction or adverse modification of a
      designated or proposed critical habitat. BLM
      will not approve any ground-disturbing
      activity that may affect any such species or
      critical habitat until it completes its
      obligations under applicable requirements of
      the Endangered Species Act as amended, 16
      U.S.C. § 1531 et seq., including completion of
      any required procedure for conference or
      consultation; (2) as mapped on the Kemmerer
      Field Office GIS database; (3) protecting
      Species affected by water depletions from the
      Colorado River system; Centrocercus
      urophasianus (Greater sage-grouse).
```

```
WY-0904-100
                                                         575.200 Acres
     T.0210N, R.1160W, 06th PM, WY
           Sec. 018 LOTS 5-8;
                        018
                                       W2;
                        019 LOTS 5-10;
                         019
                                       W2NW:
                         021
                                        NESE;
                         021 LOT 1, SENE (EXCL 36.73 AC
                         021 IN RR ROW WYE01834);
Lincoln County
Kemmerer FO
Stipulations:
Lease Notice No. 1
Lease Notice No. 2
Lease Notice No. 3
Special Lease Stipulation
                (1) Mar 15 to Jul 15; (2) as mapped on the
                Kemmerer Field Office GIS database; (3)
               protecting nesting Greater sage-grouse.
CSU
                (1) Surface use or occupancy shall not be
                allowed by oil and gas lessee(s), operating
                rights holder(s), and/or oil and gas % \left( 1\right) =\left( 1\right) \left( 1\right) \left(
                operator(s) on this Federal oil and gas lease
                to conduct any oil and gas operation,
                including drilling for, removing, or disposing
                of oil and/or gas contained in the Federal
                coal leases WYW0055246 and WYW0075207 unless a
                plan for mitigation of anticipated impacts is
                developed between the oil and gas and the coal
                lessees, and the plan is approved by the
                Authorized Officer; (2) as mapped on the
                Kemmerer Field Office GIS database; (3) for
                the purpose of protecting the first in time
                valid existing rights of the coal lessee, the
                Authorized Officer reserves the right to alter
                or modify any oil and gas operations on the
                lands described in this lease ensuring: a.)
                the orderly development of the coal resource
                by surface and/or underground mining methods;
                b.) coal mine worker safety; and/or c.) coal
                production rates or recovery of the coal
                resource. The oil and gas lessee(s),
                operating rights holder(s), and/or oil and gas
                operator(s) of this Federal oil and gas lease
                shall not hold the United States as lessor,
                coal lessee(s), sub-lessee(s), and/or coal
                operator(s) liable for any damage or loss of
                the oil and gas resource, including the
                venting of coal bed methane gas, caused by
                coal exploration or mining operations
                conducted on Federal coal leases WYW0055246
                and WYW0075207.
CSU
                 (1) The lease area may now or hereafter
                contain plants, animals, or their habitats
                determined to be threatened, endangered, or
                other special status species. BLM may
                recommend modifications to exploration and
                development proposals to further its
                conservation and management objective to avoid
                BLM-approved activity that will contribute to
                a need to list such a species or their
                habitat. BLM may require modifications to or
                disapprove proposed activity that is likely to
                result in jeopardy to the continued existence
                of a proposed or listed threatened or
                endangered species or result in the
                destruction or adverse modification of a
                designated or proposed critical habitat. BLM
                will not approve any ground-disturbing
                activity that may affect any such species or
                critical habitat until it completes its
```

obligations under applicable requirements of the Endangered Species Act as amended, 16

U.S.C. § 1531 $\underline{\text{et}}$ $\underline{\text{seq}}$., including completion of any required procedure for conference or consultation; (2) as mapped on the Kemmerer Field Office GIS database; (3) protecting Species affected by water depletions from the Colorado River system; Centrocercus urophasianus (Greater sage-grouse).

```
WY-0904-101
                     438.200 Acres
  T.0220N, R.1160W, 06th PM, WY
    Sec. 028 W2;
              LOTS 5;
         030
         030
              LOT 9 OF LOT 53;
         030
              LOT 1 OF LOT 54;
         030
               LOT 7 OF LOT 54;
         030
             LOT 8 OF LOT 54;
Lincoln County
Kemmerer FO
Stipulations:
Lease Notice No. 1
Lease Notice No. 2
Lease Notice No. 3
Special Lease Stipulation
     (1) Mar 15 to Jul 15; (2) as mapped on the
      Kemmerer Field Office GIS database; (3)
      protecting nesting Greater sage-grouse.
TLS
      (1) Nov 15 to Apr 30; (2) as mapped on the
      Kemmerer Field Office GIS database; (3)
      protecting big game on crucial winter range.
CSU
     (1) Surface occupancy or use will be
      restricted or prohibited unless the operator
      and surface managing agency arrive at an
      acceptable plan for mitigation of anticipated
      impacts; (2) as mapped on the Kemmerer Field
      Office GIS database; (3) protecting Class I
      and/or Class II Visual Resource Management
      Areas.
CSU
     (1) Surface occupancy or use within 1/4 mile
      or visual horizon of the trail, whichever is
      closer, may be restricted or prohibited unless
      the operator and surface managing agency
      arrive at an acceptable plan for mitigation of
      anticipated impacts; (2) as mapped on the
      Kemmerer Field Office GIS database; (3)
      protecting cultural and scenic values of the
      Oregon/Mormon Trail.
CSU
      (1) The lease area may now or hereafter
      contain plants, animals, or their habitats
      determined to be threatened, endangered, or
      other special status species. BLM may
      recommend modifications to exploration and
      development proposals to further its
      conservation and management objective to avoid
      BLM-approved activity that will contribute to
      a need to list such a species or their
      habitat. BLM may require modifications to or
      disapprove proposed activity that is likely to
      result in jeopardy to the continued existence
      of a proposed or listed threatened or
      endangered species or result in the
      destruction or adverse modification of a
      designated or proposed critical habitat. BLM
      will not approve any ground-disturbing
      activity that may affect any such species or
      critical habitat until it completes its
      obligations under applicable requirements of
      the Endangered Species Act as amended, 16
      U.S.C. § 1531 \underline{\text{et}} \underline{\text{seq.}}, including completion of
      any required procedure for conference or
      consultation; (2) as mapped on the Kemmerer
      Field Office GIS database; (3) protecting
      Species affected by water depletions from the
      Colorado River system; Centrocercus
      urophasianus (Greater sage-grouse).
CSU
      (1) Surface occupancy or use within crucial
      big game winter range will be restricted or
      prohibited unless the operator and surface
      managing agency arrive at an acceptable plan
      for mitigation of anticipated impacts. This
      plan may include development, operations, as
```

well as the number, location, and maintenance

of facilities; (2) as mapped on the Kemmerer Field Office GIS database; (3) limiting winter access, protecting habitat quality, and preventing the loss of crucial big game winter range.

CSU (1) Surface use or occupancy shall not be allowed by oil and gas lessee(s), operating rights holder(s), and/or oil and gas operator(s) on this Federal oil and gas lease to conduct any oil and gas operation, including drilling for, removing, or disposing of oil and/or gas contained in the Federal coal leases WYW0056471, WYW0060274, and WYW0294513 unless a plan for mitigation of anticipated impacts is developed between the oil and gas and the coal lessees, and the plan is approved by the Authorized Officer; (2) as mapped on the Kemmerer Field Office GIS database; (3) for the purpose of protecting the first in time valid existing rights of the coal lessee, the Authorized Officer reserves the right to alter or modify any oil and gas operations on the lands described in this lease ensuring: a.) the orderly development of the coal resource by surface and/or underground mining methods; b.) coal mine worker safety; and/or c.) coal production rates or recovery of the coal resource. The oil and gas lessee(s), operating rights holder(s), and/or oil and gas operator(s) of this Federal oil and gas lease shall not hold the United States as lessor, coal lessee(s), sub-lessee(s), and/or coal operator(s) liable for any damage or loss of the oil and gas resource, including the venting of coal bed methane gas, caused by coal exploration or mining operations conducted on Federal coal leases WYW0056471, WYW0060274, and WYW0294513.

NEBRASKA ACQUIRED

```
WY-0904-102
                  40.000 Acres
```

T.0010N, R.0400W, 06th PM, NE Sec. 030 SENE; Dundy County Newcastle FO US OWNS 50% MINERAL INTEREST Stipulations: Lease Notice No. 1 Lease Notice No. 2 Lease Notice No. 3 Special Lease Stipulation (1) The lease area may now or hereafter contain plants, animals, or their habitats determined to be threatened, endangered, or other special status species. BLM may recommend modifications to exploration and development proposals to further its

conservation and management objective to avoid BLM-approved activity that will contribute to a need to list such a species or their habitat. BLM may require modifications to or disapprove proposed activity that is likely to result in jeopardy to the continued existence of a proposed or listed threatened or endangered species or result in the destruction or adverse modification of a designated or proposed critical habitat. BLM will not approve any ground-disturbing activity that may affect any such species or critical habitat until it completes its obligations under applicable requirements of the Endangered Species Act as amended, 16 U.S.C. § 1531 $\underline{\text{et}}$ $\underline{\text{seq.,}}$ including completion of any required procedure for conference or consultation; (2) as mapped on the Newcastle Field Office/Niobrara County Oil and Gas Map Overlay System; (3) protecting Grus americana (Whooping crane); Mustela nigripes (Blackfooted ferret); Species affected by water depletions from the Platte River system.

Number of Parcels - 102 Total Acreage - 98235.240

Total Number of Parcels with Presale Offers - 0 Parcel Number of Parcels with Presale Offers - 0

Total Acreage With Presale Offers - 0

Any portion of the listed lands may be deleted upon determination that such lands are not available for leasing.

BLM Offices in Wyoming

Wyoming State Office

5353 Yellowstone Road P.O. Box 1828 Cheyenne, WY 82003-1828

Buffalo Field Office

1425 Fort Street Buffalo, WY 82834-2436 (307) 684-1100 Fax: (307) 684-1122

Kemmerer Field Office

312 Highway 189 N. Kemmerer, WY 83101-9711 (307) 828-4500 Fax: (307) 828-4539

Pinedale Field Office

432 E. Mill Street P.O. Box 768 Pinedale, WY 82941-0768 (307) 367-5300 Fax: (307) 367-5329

Casper Field Office

2987 Prospector Drive Casper, WY 82604-2968 (307) 261-7600 Fax: (307) 261-7587

Lander Field Office

1335 Main P.O. Box 589 Lander, WY 82520-0589 (307) 332-8400 Fax: (307) 332-8447

Rawlins Field Office

1300 N. Third P.O. Box 2407 Rawlins, WY 82301-2407 (307) 328-4200 or (307) 328-4256 Fax: (307) 328-4224

Cody Field Office

Telephone: 307-775-6256

FAX: 307-775-6129

www.blm.gov/wy

1002 Blackburn Cody, WY 82414-8464 (307) 578-5900 Fax: (307) 578-5939

Newcastle Field Office

1101 Washington Blvd. Newcastle, WY 82701-2968 (307) 746-6600 Fax: (307) 746-6639

Rock Springs Field Office

280 Highway 191 N. Rock Springs, WY 82901-3447 (307) 352-0256 Fax: (307) 352-0329

Worland Field Office

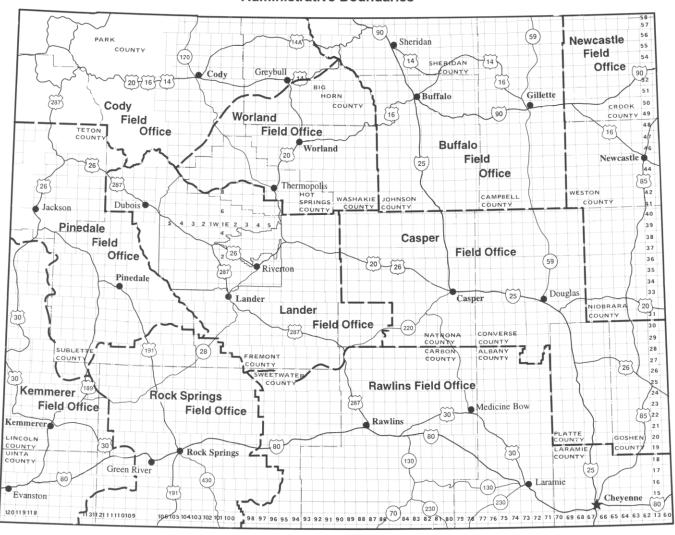
101 South 23rd P.O. Box 119 Worland, WY 82401-0119 (307) 347-5100 Fax: (307) 347-5228

Wyoming State Office Reservoir Management Group

2987 Prospector Drive Casper, WY 82604-2968 (307) 261-7600 Fax: (307) 261-7539



WYOMING
Bureau of Land Management
Administrative Boundaries



Big Horn	4,515.810	Lincoln	1,013.400
Campbell	868.380	Niobrara	4,959.540
Carbon	2,654.100	Park	3,137.750
Converse	640.000	Platte	680.000
Crook	635.560	Sweetwater	60,846.230
Hot Springs	80.370	Uinta	8,873.190
Johnson	40.000	Weston	750.530
Laramie	8,500,380		

Form 3100-11 (July 2006)

UNITED STATES DEPARTMENT OF THE INTERIOR BUREAU OF LAND MANAGEMENT

Serial Number

OFFER TO LEASE AND LEASE FOR OIL AND GAS

1920, as amended		S.C. 181 et seq.), the Mineral	Leasing Act for	Acquired Lands of 1947, as amended (30	
1. Name Street City, State, Zij		READ INSTRUCTI	ONS BEFORE	COMPLETING	
2. This applicatio	on/offer/lease is for: (Check	(Only One) PUBLIC DO	MAIN LANDS	ACQUIRED LANDS (percent U.S. in	nterest)
Surface manag	ging agency if other than B	ıreau of Land Management (I	BLM):	Unit/Project	
		rcel No.:elow prior to comple		*Sale Date (mm/dd/yyyy): Number and Sale Date.	
T.	R.	Meridian	State	County	
A	tto de Eiling foo f	Rental :	foo \$	Total acres applied fo	
Amount remi	tted: Filing fee \$	Rental	iee \$	Total \$	
		DO NOT WR	ITE BELOW T	HIS LINE	
3. Land include	ded in lease:				
T.	R.	Meridian	State	County	
				Total acres in lease Rental retained \$	
described in Ite renewal or exter and attached stip and formal orde NOTE: This lea	m 3 together with the rightsion in accordance with topulations of this lease, the rs hereafter promulgated wase is issued to the high b	nt to build and maintain nec he appropriate leasing author Secretary of the Interior's reg then not inconsistent with lea	essary improver ority. Rights gra gulations and for use rights granted luly executed bi	dispose of all the oil and gas (except hel ments thereupon for the term indicated be nted are subject to applicable laws, the to mal orders in effect as of lease issuance, and or specific provisions of this lease. d or nomination form submitted under his form.	pelow, subject to erms, conditions, and to regulations
Type and prim	ary term:			THE UNITED STATES OF AMERICA	
• • •	titive lease (ten years)		by		
Competitive	e lease (ten years)			(BLM)	
-				(Title)	(Date)
Other			EFFECTIVI	E DATE OF LEASE	

4. (a) Undersigned certifies that (1) offeror is a citizen of the United States; an association of such citizens; a municipality; or a corporation organized under the laws of the United States or of any State or Territory thereof, (2) all parties holding an interest in the offer are in compliance with 43 CFR 3100 and the leasing authorities; (3) offeror's chargeable interests, direct and indirect, in each public domain and acquired lands separately in the same State, do not exceed 246,080 acres in oil and gas leases (of which up to 200,000 acres may be in oil and gas options or 300,000 acres in leases in each leasing District in Alaska of which up to 200,000 acres may be in options, (4) offeror is not considered a minor under the laws of the State in which the lands covered by this offer are located; (5) offeror is in compliance with qualifications concerning Federal coal lease holdings provided in sec. 2(a)2(A) of the Mineral Leasing Act; (6) offeror is in compliance with reclamation requirements for all Federal oil and gas lease holdings as required by sec. 17(g) of the Mineral Leasing Act; and (7) offeror is not in violation of sec. 41 of the Act. (b) Undersigned agrees that signature to this offer constitutes acceptance of this lease, including all terms conditions, and stipulations of which offeror has been given notice, and any amendment or separate lease that may include any land described in this offer open to leasing at the time this offer was filed but omitted for any reason from this lease. The offeror further agrees that this offer cannot be withdrawn, either in whole or in part unless the withdrawal is received by the proper BLM State Office before this lease, an amendment to this lease, or a separate lease, whichever covers the land described in the withdrawal, has been signed on behalf of the United States.

This offer will be rejected and will afford offeror no priority if it is not properly completed and executed in accordance with the regulations, or if it is not accompanied by the required payments.

Duly executed this	day of	, 20	
			(Signature of Lessee or Attorney-in-fact)

Title 18 U.S.C. Section 1001 and Title 43 U.S.C. Section 1212 make it a crime for any person knowingly and willfully to make to any department or Agency of the United States any false, fictitious, or fraudulent statements or representations as to any matter within its jurisdiction.

LEASE TERMS

Sec. 1. Rentals--Rentals must be paid to proper office of lessor in advance of each lease year. Annual rental rates per acre or fraction thereof are:

- (a) Noncompetitive lease, \$1.50 for the first 5 years; thereafter \$2.00;
- (b) Competitive lease, \$1.50; for the first 5 years; thereafter \$2.00;
- (c) Other, see attachment, or

as specified in regulations at the time this lease is issued.

If this lease or a portion thereof is committed to an approved cooperative or unit plan which includes a well capable of producing leased resources, and the plan contains a provision for allocation of production, royalties must be paid on the production allocated to this lease. However, annual rentals must continue to be due at the rate specified in (a), (b), or (c) rentals for those lands not within a participating area.

Failure to pay annual rental, if due, on or before the anniversary date of this lease (or next official working day if office is closed) must automatically terminate this lease by operation of law. Rentals may be waived, reduced, or suspended by the Secretary upon a sufficient showing by lessee.

See. 2. Royalties--Royalties must be paid to proper office of lessor. Royalties must be computed in accordance with regulations on production removed or sold. Royalty rates are:

- (a) Noncompetitive lease, 12 1/2%;
- (b) Competitive lease, 12 1/2 %;
- (c) Other, see attachment; or

as specified in regulations at the time this lease is issued.

Lessor reserves the right to specify whether royalty is to be paid in value or in kind, and the right to establish reasonable minimum values on products after giving lessee notice and an opportunity to be heard. When paid in value, royalties must be due and payable on the last day of the month following the month in which production occurred. When paid in kind, production must be delivered, unless otherwise agreed to by lessor, in merchantable condition on the premises where produced without cost to lessor. Lessee must not be required to hold such production in storage beyond the last day of the month following the month in which production occurred, nor must lessee be held liable for loss or destruction of royalty oil or other products in storage from causes beyond the reasonable control of lessee.

Minimum royalty in lieu of rental of not less than the rental which otherwise would be required for that lease year must be payable at the end of each lease year beginning on or after a discovery in paying quantities. This minimum royalty may be waived, suspended, or reduced, and the above royalty rates may be reduced, for all or portions of this lease if the Secretary determines that such action is necessary to encourage the greatest ultimate recovery of the leased resources, or is otherwise justified.

An interest charge will be assessed on late royalty payments or underpayments in accordance with the Federal Oil and Gas Royalty Management Act of 1982 (FOGRMA) (30 U.S.C. 1701). Lessee must be liable for royalty payments on oil and gas lost or wasted from a lease site when such loss or waste is due to negligence on the part of the operator, or due to the failure to comply with any rule, regulation, order, or citation issued under FOGRMA or the leasing authority.

(Continued on page 3) (Form 3100-11, page 2)

Sec. 3. Bonds - A bond must be filed and maintained for lease operations as required under regulations.

Sec. 4. Diligence, rate of development, unitization, and drainage - Lessee must exercise reasonable diligence in developing and producing, and must prevent unnecessary damage to, loss of, or waste of leased resources. Lessor reserves right to specify rates of development and production in the public interest and to require lessee to subscribe to a cooperative or unit plan, within 30 days of notice, if deemed necessary for proper development and operation of area, field, or pool embracing these leased lands. Lessee must drill and produce wells necessary to protect leased lands from drainage or pay compensatory royalty for drainage in amount determined by lessor.

Sec. 5. Documents, evidence, and inspection - Lessee must file with proper office of lessor, not later than 30 days after effective date thereof, any contract or evidence of other arrangement for sale or disposal of production. At such times and in such form as lessor may prescribe, lessee must furnish detailed statements showing amounts and quality of all products removed and sold, proceeds therefrom, and amount used for production purposes or unavoidably lost. Lessee may be required to provide plats and schematic diagrams showing development work and improvements, and reports with respect to parties in interest, expenditures, and depreciation costs. In the form prescribed by lessor, lessee must keep a daily drilling record, a log, information on well surveys and tests, and a record of subsurface investigations and furnish copies to lessor when required. Lessee must keep open at all reasonable times for inspection by any representative of lessor, the leased premises and all wells, improvements, machinery, and fixtures thereon, and all books, accounts, maps, and records relative to operations, surveys, or investigations on or in the leased lands. Lessee must maintain copies of all contracts, sales agreements, accounting records, and documentation such as billings, invoices, or similar documentation that supports costs claimed as manufacturing, preparation, and/or transportation costs. All such records must be maintained in lessee's accounting offices for future audit by lessor. Lessee must maintain required records for 6 years after they are generated or, if an audit or investigation is underway, until released of the obligation to maintain such records by lessor.

During existence of this lease, information obtained under this section will be closed to inspection by the public in accordance with the Freedom of Information Act (5 U.S.C. 552).

Sec. 6. Conduct of operations - Lessee must conduct operations in a manner that minimizes adverse impacts to the land, air, and water, to cultural, biological, visual, and other resources, and to other land uses or users. Lessee must take reasonable measures deemed necessary by lessor to accomplish the intent of this section. To the extent consistent with lease rights granted, such measures may include, but are not limited to, modification to siting or design of facilities, timing of operations, and specification of interim and final reclamation measures. Lessor reserves the right to continue existing uses and to authorize future uses upon or in the leased lands, including the approval of easements or rights-of-way. Such uses must be conditioned so as to prevent unnecessary or unreasonable interference with rights of lessee.

Prior to disturbing the surface of the leased lands, lessee must contact lessor to be apprised of procedures to be followed and modifications or reclamation measures that may be necessary. Areas to be disturbed may require inventories or special studies to determine the extent of impacts to other resources. Lessee may be required to complete minor inventories or short term special studies under guidelines provided by lessor. If in the conduct of operations, threatened or endangered species, objects of historic or scientific interest, or substantial unanticipated environmental effects are observed, lessee must immediately contact lessor. Lessee must cease any operations that would result in the destruction of such species or objects.

Sec. 7. Mining operations - To the extent that impacts from mining operations would be substantially different or greater than those associated with normal drilling operations, lessor reserves the right to deny approval of such operations.

Sec. 8. Extraction of helium - Lessor reserves the option of extracting or having extracted helium from gas production in a manner specified and by means provided by lessor at no expense or loss to lessee or owner of the gas. Lessee must include in any contract of sale of gas the provisions of this section.

Sec. 9. Damages to property - Lessee must pay lessor for damage to lessor's improvements, and must save and hold lessor harmless from all claims for damage or harm to persons or property as a result of lease operations.

Sec. 10. Protection of diverse interests and equal opportunity - Lessee must pay, when due, all taxes legally assessed and levied under laws of the State or the United States; accord all employees complete freedom of purchase; pay all wages at least twice each month in lawful money of the United States; maintain a safe working environment in accordance with standard industry practices; and take measures necessary to protect the health and safety of the public.

Lessor reserves the right to ensure that production is sold at reasonable prices and to prevent monopoly. If lessee operates a pipeline, or owns controlling interest in a pipeline or a company operating a pipeline, which may be operated accessible to oil derived from these leased lands, lessee must comply with section 28 of the Mineral Leasing Act of 1920.

Lessee must comply with Executive Order No. 11246 of September 24, 1965, as amended, and regulations and relevant orders of the Secretary of Labor issued pursuant thereto. Neither lessee nor lessee's subcontractors must maintain segregated facilities.

Sec. 11. Transfer of lease interests and relinquishment of lease - As required by regulations, lessee must file with lessor any assignment or other transfer of an interest in this lease. Lessee may relinquish this lease or any legal subdivision by filing in the proper office a written relinquishment, which will be effective as of the date of filing, subject to the continued obligation of the lessee and surety to pay all accrued rentals and royalties.

Sec. 12. Delivery of premises - At such time as all or portions of this lease are returned to lessor, lessee must place affected wells in condition for suspension or abandonment, reclaim the land as specified by lessor and, within a reasonable period of time, remove equipment and improvements not deemed necessary by lessor for preservation of producible wells.

Sec. 13. Proceedings in case of default - If lessee fails to comply with any provisions of this lease, and the noncompliance continues for 30 days after written notice thereof, this lease will be subject to cancellation unless or until the leasehold contains a well capable of production of oil or gas in paying quantities, or the lease is committed to an approved cooperative or unit plan or communitization agreement which contains a well capable of production of unitized substances in paying quantities. This provision will not be construed to prevent the exercise by lessor of any other legal and equitable remedy, including waiver of the default. Any such remedy or waiver will not prevent later cancellation for the same default occurring at any other time. Lessee will be subject to applicable provisions and penalties of FOGRMA (30 U.S.C. 1701).

Sec. 14. Heirs and successors-in-interest - Each obligation of this lease will extend to and be binding upon, and every benefit hereof will inure to the heirs, executors, administrators, successors, beneficiaries, or assignees of the respective parties hereto.

(Continued on page 4) (Form 3100-11, page 3)

A. General:

- 1. Page 1 of this form is to be completed only by parties filing for a noncompetitive lease. The BLM will complete page 1 of the form for all other types of leases.
- 2. Entries must be typed or printed plainly in ink. Offeror must sign Item 4 in ink.
- An original and two copies of this offer must be prepared and filed in the proper BLM State Office. See regulations at 43 CFR 1821.2-1 for office locations.
- 4. If more space is needed, additional sheets must be attached to each copy of the form submitted.

B. Special:

Item 1 - Enter offeror's name and billing address.

Item 2 - Identify the mineral status and, if acquired lands, percentage of Federal ownership of applied for minerals. Indicate the agency controlling the surface of the land and the name of the unit or project which the land is a part. The same offer may not include both Public

Domain and Acquired lands. Offeror also may provide other information that will assist in establishing title for minerals. The description of land must conform to 43 CFR 3110. A single parcel number and Sale Date will be the only acceptable description during the period from the first day following the end of a competitive process until the end of that same month, using the parcel number on the List of Lands Available for Competitive Nominations or the Notice of Competitive Lease Sale, whichever is appropriate.

Payments: The amount remitted must include the filing fee and the first year's rental at the rate of \$1.50 per acre or fraction thereof. The full rental based on the total acreage applied for must accompany an offer even if the mineral interest of the United States is less than 100 percent. The filing fee will be retained as a service charge even if the offer is completely rejected or withdrawn. To protect priority, it is important that the rental submitted be sufficient to cover all the land requested. If the land requested includes lots or irregular quarter-quarter sections, the exact area of which is not known to the offeror, rental should be submitted on the basis of each such lot or quarter-quarter section containing 40 acres. If the offer is withdrawn or rejected in whole or in part before a lease issues, the rental remitted for the parts withdrawn or rejected will be returned.

Item 3 - This space will be completed by the United States.

NOTICES

The Privacy Act of 1974 and the regulations in 43 CFR 2.48(d) provide that you be furnished with the following information in connection with information required by this oil and gas lease offer.

AUTHORITY: 30 U.S.C. 181 et seq.; 30 U.S.C 351-359.

PRINCIPAL PURPOSE: The information is to be used to process oil and gas offers and leases.

ROUTINE USES: (1) The adjudication of the lessee's rights to the land or resources. (2) Documentation for public information in support of notations made on land status records for the management, disposal, and use of public lands and resources. (3) Transfer to appropriate Federal agencies when consent or concurrence is required prior to granting a right in public lands or resources. (4)(5) Information from the record and/or the record will be transferred to appropriate Federal, State, local or foreign agencies, when relevant to civil, criminal or regulatory investigations or prosecutions.

EFFECT OF NOT PROVIDING INFORMATION: If all the information is not provided, the offer may be rejected. See regulations at 43 CFR 3100.

The Paperwork Reduction Act of 1995 requires us to inform you that:

This information is being collected pursuant to the law.

This information will be used to create and maintain a record of oil and gas lease activity.

Response to this request is required to obtain a benefit.

BLM would like you to know that you do not have to respond to this or any other Federal agency-sponsored information collection unless it displays a currently valid OMB control number.

BURDEN HOURS STATEMENT: Public reporting burden for this form is estimated to average 1 hour per response including the time for reviewing instructions, gathering and maintaining data, and completing and reviewing the form. Direct comments regarding the burden estimate or any other aspect of this form to U.S. Department of the Interior, Bureau of Land Management (1004-0185), Bureau Information Collection Clearance Officer (WO-630), 1849 C Street, N.W., Mail Stop, 401LS, Washington, D.C. 20240.

UNITED STATES DEPARTMENT OF THE INTERIOR BUREAU OF LAND MANAGEMENT

COMPETITIVE OIL AND GAS OR GEOTHERMAL RESOURCES LEASE BID

FORM APPROVED
OMB NO. 1004-0074
Expires: September 30, 2006

30 U.S.C. 181 et seq.; 30 U.S.C. 351-359; 30 U.S.C.1001-1025; 42 U.S.C. 6508	State	Date of sale	
	AMOUNT OF BID (See Instructions below)		
PARCEL NUMBER	TOTAL BID	PAYMENT SUBMITTED WITH BID	
THE BID IS FOR (Check one):			
Oil and Gas Parcel Number			
Geothermal Parcel Number			
Name of Known Geothermal Resource Area (KGRA)			
The appropriate regulations applicable to this bid are: (1) for oil and gas le leases43 CFR 3132; and (3) for Geothermal resources leases43 CFR 3			
I CERTIFY THAT I have read and am in compliance with, and not in violation for this bid.	ation of, the lessee qualification requirer	ments under the applicable regulations	
CERTIFY THAT this bid is not in violation of 18 U.S.C. 1860 which probine bid was arrived at independently and is tendered without collusion violation.			
MPORTANT NOTICE: Execution of this form, where the offer is the conditions. Failure to comply with the applicable laws and regulations uncell monies submitted.			

INSTRUCTIONS

Zip Code

INSTRUCTIONS FOR OIL AND GAS BID (Except NPR-A)

City

Print or Type Name of Lessee

Address of Lessee

State

- 1. Separate bid for each parcel is required. Identify parcel by the parcel number assigned in the *Notice of Competitive Lease Sale*.
- 2. Bid must be accompanied by the national minimum acceptable bid, the first year's rental and the administrative fee. The remittance must be in the form specified in 43 CFR 3103.1-1. The remainder of the bonus bid, if any, must be submitted to the proper BLM office within 10 working days after the last day of the oral auction. Failure to submit the remainder of the bonus bid within 10 working days will result in rejection of the bid offer and forfeiture of all monies paid.
- 3. If bidder is **not** the sole party in interest in the lease for which the bid is submitted, all other parties in interest may be required to furnish evidence of their qualifications upon written request by the authorized officer.
- 4. This bid may be executed (*signed*) before the oral auction. If signed before the oral auction, this form cannot be modified without being executed again.
- 5. In view of the above requirement (4), bidder may wish to leave, AMOUNT OF BID section blank so that final bid amount may be either completed by the bidder or the Bureau of Land Management at the oral auction.

INSTRUCTIONS FOR GEOTHERMAL OR NPR-A OIL AND GAS BID

1. Separate bid for each parcel is required. Identify parcel by the number assigned to a tract.

Signature of Lessee or Bidder

- 2. Bid **must** be accompanied by one-fifth of the total amount of bid. The remittance **must** be in the form specified in 43 CFR 3220.4 for a Geothermal Resources bid and 3132.2 for a NPR-A lease bid.
- 3. Mark envelope Bid for Geothermal Resources Lease in (*Name of KGRA*) or Bid for NPR-A Lease, as appropriate. Be sure correct parcel number of tract on which bid is submitted and date of bid opening are noted plainly on envelope. No bid may be modified or withdrawn unless such modification or withdrawal is received prior to time fixed for opening of bids.
- 4. Mail or deliver bid to the proper BLM office or place indicated in the *Notice of Competitive Lease Sale*.
- 5. If bidder is **not** the sole party in interest in the lease for which bid is submitted, all other parties in interest may be required to furnish evidence of their qualifications upon written request by the authorized officer.

Title 18 U.S.C. Section 1001 and Title 43 U.S.C. Section 1212 make it a crime for any person knowingly and willfully to make to any department or agency of the United States any false, fictitious, or fraudulent statements or representations as to any matter within its jurisdiction.

(Continued on page 2) Form 3000-2 (April 2004)

QUALIFICATIONS

For leases that may be issued as a result of this sale under the Mineral Leasing Act (The Act) of 1920; as amended, the oral bidder must: (1) Be a citizen of the United States; an association (including partnerships and trusts) of such citizens; a municipality; or a corporation organized under the laws of the United States or of any State or Territory thereof; (2) Be in compliance with acreage limitation requirements wherein the bidder's interests, direct and indirect, in oil and gas leases in the State identified do not exceed 246,080 acres each in public domain or acquired lands including acreage covered by this bid, of which not more than 200,000 acres are under options. If this bid is submitted for lands in Alaska, the bidder's holdings in each of the Alaska leasing districts do not exceed 300,000 acres, of which no more than 200,000 acres are under options in each district; (3) Be in compliance with Federal coal lease holdings as provided in sec. 2(a)(2)(A) of the Act; (4) Be in compliance with reclamation requirements for all Federal oil and gas holdings as required by sec. 17 of the Act; (5) Not be in violation of sec. 41 of the Act; and (6) Certify that all parties in interest in this bid are in compliance with 43 CFR Groups 3000 and 3100 and the leasing authorities cited herein.

For leases that may be issued as a result of this sale under the Geothermal Steam Act of 1970, as amended, the bidder must: (1) Be a Citizen of the United States; an association of such citizens; a municipality; or a corporation organized under the laws of the United States or of any State or Territory thereof; and (2) Be in compliance with acreage limitation requirements wherein the bidder's interests, direct and indirect, do not exceed 51,200 acres: and (3) Certify that all parties in interest in this bid are in compliance with 43 CFR Group 3200 and the leasing authority cited herein.

For leases that may be issued as a result of this sale under the Department of the Interior Appropriations Act of 1981, the bidder must: (1) Be a citizen or national of the United States; an alien lawfully admitted for permanent residence; a private, public or municipal corporation organized under the laws of the United States or of any State or Territory thereof; an association of such Citizens, nationals, resident aliens or private, public or municipal corporations, and (2) Certify that all parties in interest in this bid are in compliance with 43 CFR Part 3130 and the leasing authorities cited herein.

NOTICE

The Privacy Act of 1974 and the regulation in 43 CFR 2.48(d) provide that you be furnished the following information in connection with information required by this bid for a Competitive Oil and Gas or Geothermal Resources Lease.

AUTHORITY: 30 U.S.C. 181 et seq.; 30 U.S.C. 351-359; 30 U.S.C. 1001-1025; 42 U.S.C. 6508

PRINCIPAL PURPOSE: The information is to be used to process your bid.

ROUTINE USES: (1) The adjudication of the bidder's right to the resources for which this bid is made. (2) Documentation for public information. (3) Transfer to appropriate Federal agencies when comment or concurrence is required prior to granting a right in public lands or resources. (4)(5) Information from the record and/or the record will be transferred to appropriate Federal, State, local or foreign agencies, when relevant to civil, criminal or regulatory investigations or prosecutions

EFFECT OF NOT PROVIDING INFORMATION: Disclosure of the information is voluntary. If all the information is not provided, your bid may be rejected.

The Paperwork Reduction Act of 1995 (44 U.S.C. 3501 et seq.) requires us to inform you that:

This information is being collected in accordance with 43 CFR 3120, 43 CFR 3130, or 43 CFR 3220.

This information will be used to determine the bidder submitting the highest bid.

Response to this request is required to obtain a benefit.

BLM would like you to know that you do not have to respond to this or any other Federal agency-sponsored information collection unless it displays a currently valid OMB control number.

BURDEN HOURS STATEMENT

Public reporting burden for this form is estimated to average 2 hours per response including the time for reviewing instructions, gathering and maintaining data, and completing and reviewing the form. Direct comments regarding the burden estimate or any other aspect of this form to U.S. Department of the Interior, Bureau of Land Management, (1004-0074), Bureau Clearance Officer (WO-630), 1620 L Street, Mail Stop 401LS, Washington, D.C. 20036

MULTIPLE MINERAL DEVELOPMENT STIPULATION

Operations will not be approved which, in the opinion of the authorized officer, would unreasonably interfere with the orderly development and/or production from a valid existing mineral lease issued prior to this one for the same lands.

THIS STIPULATION APPLIES TO ALL PARCELS

LEASE NOTICE NO. 1

Under Regulation 43 CFR 3101.1-2 and terms of the lease (BLM Form 3100-11), the authorized officer may require reasonable measures to minimize adverse impacts to other resource values, land uses, and users not addressed in lease stipulations at the time operations are proposed. Such reasonable measures may include, but are not limited to, modification of siting or design of facilities, timing of operations, and specification of interim and final reclamation measures, which may require relocating proposed operations up to 200 meters, but not off the leasehold, and prohibiting surface disturbance activities for up to 60 days.

The lands within this lease may include areas not specifically addressed by lease stipulations that may contain special values, may be needed for special purposes, or may require special attention to prevent damage to surface and/or other resources. Possible special areas are identified below. Any surface use or occupancy within such special areas will be strictly controlled or, if absolutely necessary, prohibited. Appropriate modifications to imposed restrictions will be made for the maintenance and operation of producing wells.

- 1. Slopes in excess of 25 percent.
- 2. Within 500 feet of surface water and/or riparian areas.
- 3. Construction with frozen material or during periods when the soil material is saturated or when watershed damage is likely to occur.
- 4. Within 500 feet of Interstate highways and 200 feet of other existing rights-of-way (i.e., U.S. and State highways, roads, railroads, pipelines, powerlines).
- 5. Within 1/4 mile of occupied dwellings.
- Material sites.

GUIDANCE:

The intent of this notice is to inform interested parties (potential lessees, permittees, operators) that when one or more of the above conditions exist, surface disturbing activities will be prohibited unless or until the permittee or the designated representative and the surface management agency (SMA) arrive at an acceptable plan for mitigation of anticipated impacts. This negotiation will occur prior to development and become a condition for approval when authorizing the action.

Specific threshold criteria (e.g., 500 feet from water) have been established based upon the best information available. However, geographical areas and time periods of concern must be delineated at the field level (i.e., "surface water and/or riparian areas" may include both intermittent and ephemeral water sources or may be limited to perennial surface water).

The referenced oil and gas leases on these lands are hereby made subject to the stipulation that the exploration or drilling activities will not interfere materially with the use of the area as a materials site/free use permit. At the time operations on the above lands are commenced, notification will be made to the appropriate agency. The name of the appropriate agency may be obtained from the proper BLM Field Office.

THIS NOTICE APPLIES TO ALL PARCELS

LEASE NOTICE NO. 2

BACKGROUND:

The Bureau of Land Management (BLM), by including National Historic Trails within its National Landscape Conservation System, has recognized these trails as national treasures. Our responsibility is to review our strategy for management, protection, and preservation of these trails. The National Historic Trails in Wyoming, which include the Oregon, California, Mormon Pioneer, and Pony Express Trails, as well as the Nez Perce Trail, were designated by Congress through the National Trails System Act (P.L. 90-543; 16 U.S.C. 1241-1251) as amended through P.L. 106-509 dated November 13, 2000. Protection of the National Historic Trails is normally considered under the National Historic Preservation Act (P.L. 89-665; 16 U.S.C. 470 et seq.) as amended through 1992 and the National Trails System Act. Additionally, Executive Order 13195, "Trails for America in the 21st Century," signed January 18, 2001, states in Section 1: "Federal agencies will...protect, connect, promote, and assist trails of all types throughout the United States. This will be accomplished by: (b) Protecting the trail corridors associated with national scenic trails and the high priority potential sites and segments of national historic trails to the degrees necessary to ensure that the values for which each trail was established remain intact." Therefore, the BLM will be considering all impacts and intrusions to the National Historic Trails, their associated historic landscapes, and all associated features, such as trail traces, grave sites, historic encampments, inscriptions, natural features frequently commented on by emigrants in journals, letters and diaries, or any other feature contributing to the historic significance of the trails. Additional National Historic Trails will likely be designated amending the National Trails System Act. When these amendments occur, this notice will apply to those newly designated National Historic Trails as well.

STRATEGY:

The BLM will proceed in this objective by conducting a viewshed analysis on either side of the designated centerline of the National Historic Trails in Wyoming, except, at this time, for the Nez Perce Trail, for the purpose of identifying and evaluating potential impacts to the trails, their associated historic landscapes, and their associated historic features. Subject to the viewshed analysis and archaeological inventory, reasonable mitigation measures may be applied. These may include, but are not limited to, modification of siting or design of facilities to camouflage or otherwise hide the proposed operations within the viewshed. Additionally, specification of interim and final reclamation measures may require relocating the proposed operations within the leasehold. Surface disturbing activities will be analyzed in accordance with the National Environmental Policy Act of 1969 (P.L. 91-190; 42 U.S.C. 4321-4347) as amended through P.L. 94-52, July 3, 1975 and P.L. 94-83, August 9, 1975, and the National Historic Preservation Act, supra, to determine if any design, siting, timing, or reclamation requirements are necessary. This strategy is necessary until the BLM determines that, based on the results of the completed viewshed analysis and archaeological inventory, the existing land use plans (Resource Management Plans) have to be amended.

The use of this lease notice is a predecisional action, necessary until final decisions regarding surface disturbing restrictions are made. Final decisions regarding surface disturbing restrictions will take place with full public disclosure and public involvement over the next several years if BLM determines that it is necessary to amend existing land use plans.

GUIDANCE:

The intent of this notice is to inform interested parties (potential lessees, permittees, operators) that when any oil and gas lease contains remnants of National Historic Trails, or is located within the viewshed of a National Historic Trails' designated centerline, surface disturbing activities will require the lessee, permittee, operator or, their designated representative, and the surface management agency (SMA) to arrive at an acceptable plan for mitigation of anticipated impacts. This negotiation will occur prior to development and become a condition for approval when authorizing the action.

THIS NOTICE APPLIES TO ALL PARCELS

LEASE NOTICE NO. 3

<u>Greater Sage-Grouse Habitat:</u> The lease may in part, or in total, contain important Greater sage-grouse habitats as identified by the BLM, either currently or prospectively. The operator may be required to implement specific measures to reduce impacts of oil and gas operations on the Greater sage-grouse populations and habitat quality. Such measures shall be developed during the Application for Permit to Drill (APD) on-site and environmental review process and will be consistent with the lease rights granted.

THIS NOTICE APPLIES TO ALL PARCELS

SPECIAL LEASE STIPULATION

This lease may be found to contain historic properties and/or resources protected under the National Historic Preservation Act (NHPA), American Indian Religious Freedom Act, Native American Graves Protection and Repatriation Act, E.O. 13007, or other statutes and executive orders. The BLM will not approve any ground disturbing activities that may affect any such properties or resources until it completes its obligations under applicable requirements of the NHPA and other authorities. The BLM may require modification to exploration or development proposals to protect such properties, or disapprove any activity that is likely to result in adverse effects that cannot be successfully avoided, minimized or mitigated.

THIS STIPULATION APPLIES TO ALL PARCELS

ATTACHMENT TO EACH LEASE

NOTICE TO LESSEE

Provisions of the Mineral Leasing Act (MLA) of 1920, as amended by the Federal Coal Leasing Amendments Act of 1976, affect an entity's qualifications to obtain an oil and gas lease. Section 2(a)(2)(A) of the MLA, 30 U.S.C. 201 (a)(2)(A), requires that any entity that holds and has held a Federal coal lease for 10 years beginning on or after August 4, 1976, and who is not producing coal in commercial quantities from each such lease, cannot qualify for the issuance of any other lease granted under the MLA. Compliance by coal lessees with Section 2(a)(2)(A) is explained in 43 CFR 3472.

In accordance with the terms of this oil and gas lease, with respect to compliance by the initial lessee with qualifications concerning Federal coal lease holdings, all assignees and transferees are hereby notified that this oil and gas lease is subject to cancellation if: (1) the initial lessee as assignor or as transferor has falsely certified compliance with Section 2(a)(2)(A), or (2) because of a denial or disapproval by a State Office of a pending coal action, i.e., arms-length assignment, relinquishment, or logical mining unit, the initial lessee as assignor or as transferor is no longer in compliance with Section 2(a)(2)(A). The assignee, sublessee or transferee does not qualify as a bona fide purchaser and, thus, has no rights to bona fide purchaser protection in the event of cancellation of this lease due to noncompliance with Section 2(a)(2)(A).

Information regarding assignor, sublessor or transferor compliance with Section 2(a)(2)(A) is contained in the lease case file as well as in other Bureau of Land Management records available through the State Office issuing this lease.

UNIT AGREEMENTS

Before issuance of lease for lands within an approved unit, the offeror may be required to join the unit (43 CFR 3101.3-1). The following parcels are within approved units. However, any lands included in this Notice that are determined to be in a unit prior to lease issuance are subject to regulation (43 CFR 3101.3-1).

Jack Sparrow Unit	WY-0904-037
Road Cut Unit	WY-0904-040
Road Cut Unit	WY-0904-042
Endurance Unit	WY-0904-047
Barricade Unit	WY-0904-048
Desolation Unit	WY-0904-049
Desolation Unit	WY-0904-051

NO SURFACE OCCUPANCY STIPULATION - NSO

No surface occupancy or use is allowed on the lands described below (legal subdivision or other description).
NSO (1)
For the purpose of:
NSO (2)
Any changes to this stipulation will be made in accordance with the land use plan and/or the regulatory provisions for such changes. (For guidance on the use of this stipulation, see BLM Manual 1624 and 3101 or FS Manual 1950 and 2820.)

TIMING LIMITATION STIPULATION - TLS

No surface use is allowed during the following time period(s). This stipulation does not apply to operation and maintenance of production facilities.
TLS (1)
On the lands described below:
TLS (2)
For the purpose of (reasons):
TLS (3)
Any changes to this stipulation will be made in accordance with the land use plan and/or the regulatory provisions for such changes. (For guidance on the use of this stipulation, see BLM Manual 1624 and 3101 or FS Manual 1950 and 2820.)

CONTROLLED SURFACE USE STIPULATION - CSU

Surface occupancy or use is subject to the following special operating constraints.
CSU (1)
On the lands described below:
CSU (2)
For the purpose of:
CSU (3)
Any changes to this stipulation will be made in accordance with the land use plan and/or the regulatory provisions for such changes. (For guidance on the use of this stipulation, see BLM Manual 1624 and 3101 or FS Manual 1950 and 2820.)

SPECIAL STIPULATION - BUREAU OF RECLAMATION

To avoid interference with recreation development and/or impacts to fish and wildlife habitat and to assist in preventing damage to any Bureau of Reclamation dams, reservoirs, canals, ditches, laterals, tunnels, and related facilities, and contamination of the water supply therein, the lessee agrees that the following conditions shall apply to all exploration and developmental activities and other operation of the works thereafter on lands covered by this lease:

1. Prior to commencement of any surface-disturbing work including drilling, access road work, and well location construction, a surface use and operations plan will be filed with the appropriate officials. A copy of this plan will be furnished to the Regional Director, Great Plains Region, Bureau of Reclamation, P.O. Box 36900, Billings, MT 59107-6900, for review and consent prior to approval of the plan. Such approval will be conditioned on reasonable requirements needed to prevent soil erosion, water pollution, and unnecessary damages to the surface vegetation and other resources, including cultural resources, of the United States, its lessees, permittees, or licensees, and to provide for the restoration of the land surface and vegetation. The plan shall contain provisions as the Bureau of Reclamation may deem necessary to maintain proper management of the water, recreation, lands, structures, and resources, including cultural resources, within the prospecting, drilling, or construction area.

Drilling sites for all wells and associated investigations such as seismograph work shall be included in the above-mentioned surface use and operation plan.

If later explorations require departure from or additions to the approved plan, these revisions or amendments, together with a justification statement for proposed revisions, will be submitted for approval to the Regional Director, Great Plains Region, Bureau of Reclamation, or his/her authorized representative.

Any operations conducted in advance of approval of an original, revised, or amended prospecting plan, or which are not in accordance with an approved plan constitute a violation of the terms of this lease. The Bureau of Reclamation reserves the right to close down operations until such corrective action, as is deemed necessary, is taken by the lessee.

- 2. No occupancy of the surface of the following excluded areas is authorized by this lease. It is understood and agreed that the use of these areas for Bureau of Reclamation purposes is superior to any other use. The following restrictions apply only to mineral tracts, located within the boundary of a Bureau of Reclamation project, where the United States owns 100 percent of the fee mineral interest in said tract, or tracts.
 - a. Within 500 feet on either side of the centerline of any and all roads or highways within the leased area.
 - b. Within 200 feet on either side of the centerline of any and all trails within the leased area.
 - c. Within 500 feet of the normal high-water line of any and all streams in the leased area.
 - d. Within 400 feet of any and all recreation developments within the leased area.
- e. Within 400 feet of any improvements either owned, permitted, leased, or otherwise authorized by the Bureau of Reclamation within the leased area.
 - f. Within 200 feet of established crop fields, food plots, and tree/shrub plantings within the leased area.
 - g. Within 200 feet of slopes steeper than 2:1 gradient within the leased area.
 - h. Within established rights-or-way of canals, laterals, and drainage ditches within the leased area.
- i. Within a minimum of 500 feet horizontal from the centerline of the facility or 50 feet from the outside toe of the canal, lateral, or drain embankment, whichever distance is greater, for irrigation facilities without clearly marked rights-of-way within the leased area.

- j. Providing that appropriate environmental compliance measures can be ensured, and providing further that Reclamation project works and other public interests can be protected, Reclamation <u>may</u> consider, on a case-by-case basis, waiving the requirements specified in Section 2 hereof. HOWEVER, LESSEES ARE ADVISED THAT OBTAINING SUCH A WAIVER CAN BE A DIFFICULT, TIME CONSUMING, AND COSTLY PROCESS WITH NO GUARANTEE THAT RECLAMATION WILL GRANT THE REQUESTED WAIVER.
- 3. No occupancy of the surface or surface drilling will be allowed in the following areas. In addition, no directional drilling will be allowed that would intersect the subsurface zones delineated by a vertical plane in these areas. The following restrictions apply only to mineral tracts, located within the boundary of a Bureau of Reclamation project, where the United States owns 100 percent of the fee mineral interest in said tract, or tracts.
- a. Within 1,000 feet of the maximum water surface, as defined in the Standard Operating Procedures (SOP), of any reservoirs and related facilities located within the lease area.
- b. Within 2,000 feet of dam embankments and appurtenance structures such as spillway structures, outlet works, etc.
 - c. Within one-half (1/2) mile horizontal from the centerline of any tunnel within the leased area.
- d. Providing that appropriate environmental compliance measures can be ensured, and providing further that Reclamation project works and other public interests can be protected, Reclamation <u>may</u> consider, on a case-by-case basis, waiving the requirements specifies in Section 3 hereof. HOWEVER, LESSEES ARE ADVISED THAT OBTAINING SUCH A WAIVER CAN BE A DIFFICULT, TIME CONSUMING, AND COSTLY PROCESS WITH NO GUARANTEE THAT RECLAMATION WILL GRANT THE REQUESTED WAIVER.
- 4. The distances stated in items 2 and 3 above are intended to be general indicators only. The Bureau of Reclamation reserves the right to revise the distances as needed to protect Bureau of Reclamation facilities.
- 5. The use of explosives in any manner shall be so controlled that the works and facilities of the United States, its successors and assigns, will in no way be endangered or damaged. In this connection, an explosives use plan shall be submitted to and approved by the Regional Director, Great Plains Region, Bureau of Reclamation, or his/her authorized representative.
- 6. The lessee shall be liable for all damage to the property of the United States, its successors or assigns, resulting from the exploration, development, or operation of the works contemplated by this lease, and shall further hold the United States, its successors or assigns, and its officers, agents, and employees, harmless from all claims of third parties for injury or damage sustained in any way resulting from the exercise of the rights and privileges conferred by the lease.
- 7. The lessee shall be liable for all damages to crops or improvements of any entryman, nonmineral applicant, or patentee, their successors or assigns, caused by or resulting from the drilling or other operations of the lessee, including reimbursement of any entryman or patentee, their successors or assigns, for all construction, operation, and maintenance charges becoming due on any portion of their said lands damaged as a result of the drilling or other operation of the lessee.
- 8. In addition to any other bond required under the provisions of this lease, the lessee shall provide such bond as the United States may at any time require for damages which may arise under the liability provisions of Section six (6) and seven (7) above.

THIS STIPULATION APPLIES TO PARCEL(S): WY-0904-068 AND WY-0904-069.

SPECIAL STIPULATION - BUREAU OF RECLAMATION

To avoid interference with recreation development and/or impacts to fish and wildlife habitat and to assist in preventing damage to any Bureau of Reclamation dams, reservoirs, canals, ditches, laterals, tunnels, and related facilities, and contamination of the water supply therein, the lessee agrees that the following conditions shall apply to all exploration and developmental activities and other operation of the works thereafter on lands covered by this lease:

1. Prior to commencement of any surface-disturbing work including drilling, access road work, and well location construction, a surface use and operations plan will be filed with the appropriate officials. A copy of this plan will be furnished to the Regional Director, Great Plains Region, Bureau of Reclamation, P.O. Box 36900, Billings, MT 59107-6900, for review and consent prior to approval of the plan. Such approval will be conditioned on reasonable requirements needed to prevent soil erosion, water pollution, and unnecessary damages to the surface vegetation and other resources, including cultural resources, of the United States, its lessees, permittees, or licensees, and to provide for the restoration of the land surface and vegetation. The plan shall contain provisions as the Bureau of Reclamation may deem necessary to maintain proper management of the water, recreation, lands, structures, and resources, including cultural resources, within the prospecting, drilling, or construction area.

Drilling sites for all wells and associated investigations such as seismograph work shall be included in the above-mentioned surface use and operation plan.

If later explorations require departure from or additions to the approved plan, these revisions or amendments, together with a justification statement for proposed revisions, will be submitted for approval to the Regional Director, Great Plains Region, Bureau of Reclamation, or his/her authorized representative.

Any operations conducted in advance of approval of an original, revised, or amended prospecting plan, or which are not in accordance with an approved plan constitute a violation of the terms of this lease. The Bureau of Reclamation reserves the right to close down operations until such corrective action, as is deemed necessary, is taken by the lessee.

- 2. No occupancy of the surface of the following excluded areas is authorized by this lease. It is understood and agreed that the use of these areas for Bureau of Reclamation purposes is superior to any other use. The following restrictions apply only to mineral tracts, located within the boundary of a Bureau of Reclamation project, where the United States owns 100 percent of the fee mineral interest in said tract, or tracts.
 - a. Within 500 feet on either side of the centerline of any and all roads or highways within the leased area.
 - b. Within 200 feet on either side of the centerline of any and all trails within the leased area.
 - c. Within 500 feet of the normal high-water line of any and all streams in the leased area.
 - d. Within 400 feet of any and all recreation developments within the leased area.
- e. Within 400 feet of any improvements either owned, permitted, leased, or otherwise authorized by the Bureau of Reclamation within the leased area.
 - f. Within 200 feet of established crop fields, food plots, and tree/shrub plantings within the leased area.
 - g. Within 200 feet of slopes steeper than 2:1 gradient within the leased area.
 - h. Within established rights-or-way of canals, laterals, and drainage ditches within the leased area.
- i. Within a minimum of 500 feet horizontal from the centerline of the facility or 50 feet from the outside toe of the canal, lateral, or drain embankment, whichever distance is greater, for irrigation facilities without clearly marked rights-of-way within the leased area.

- j. Providing that appropriate environmental compliance measures can be ensured, and providing further that Reclamation project works and other public interests can be protected, Reclamation <u>may</u> consider, on a case-by-case basis, waiving the requirements specified in Section 2 hereof. HOWEVER, LESSEES ARE ADVISED THAT OBTAINING SUCH A WAIVER CAN BE A DIFFICULT, TIME CONSUMING, AND COSTLY PROCESS WITH NO GUARANTEE THAT RECLAMATION WILL GRANT THE REQUESTED WAIVER.
- 3. No occupancy of the surface or surface drilling will be allowed in the following areas. In addition, no directional drilling will be allowed that would intersect the subsurface zones delineated by a vertical plane in these areas. The following restrictions apply only to mineral tracts, located within the boundary of a Bureau of Reclamation project, where the United States owns 100 percent of the fee mineral interest in said tract, or tracts.
- a. Within 1,000 feet of the maximum water surface, as defined in the Standard Operating Procedures (SOP), of any reservoirs and related facilities located within the lease area.
- b. Within 2,000 feet of dam embankments and appurtenance structures such as spillway structures, outlet works, etc.
 - c. Within one-half (1/2) mile horizontal from the centerline of any tunnel within the leased area.
- d. Providing that appropriate environmental compliance measures can be ensured, and providing further that Reclamation project works and other public interests can be protected, Reclamation <u>may</u> consider, on a case-by-case basis, waiving the requirements specifies in Section 3 hereof. HOWEVER, LESSEES ARE ADVISED THAT OBTAINING SUCH A WAIVER CAN BE A DIFFICULT, TIME CONSUMING, AND COSTLY PROCESS WITH NO GUARANTEE THAT RECLAMATION WILL GRANT THE REQUESTED WAIVER.
- 4. The distances stated in items 2 and 3 above are intended to be general indicators only. The Bureau of Reclamation reserves the right to revise the distances as needed to protect Bureau of Reclamation facilities.
- 5. The use of explosives in any manner shall be so controlled that the works and facilities of the United States, its successors and assigns, will in no way be endangered or damaged. In this connection, an explosives use plan shall be submitted to and approved by the Regional Director, Great Plains Region, Bureau of Reclamation, or his/her authorized representative.
- 6. The lessee shall be liable for all damage to the property of the United States, its successors or assigns, resulting from the exploration, development, or operation of the works contemplated by this lease, and shall further hold the United States, its successors or assigns, and its officers, agents, and employees, harmless from all claims of third parties for injury or damage sustained in any way resulting from the exercise of the rights and privileges conferred by the lease.
- 7. The lessee shall be liable for all damages to crops or improvements of any entryman, nonmineral applicant, or patentee, their successors or assigns, caused by or resulting from the drilling or other operations of the lessee, including reimbursement of any entryman or patentee, their successors or assigns, for all construction, operation, and maintenance charges becoming due on any portion of their said lands damaged as a result of the drilling or other operation of the lessee.
- 8. In addition to any other bond required under the provisions of this lease, the lessee shall provide such bond as the United States may at any time require for damages which may arise under the liability provisions of Section six (6) and seven (7) above.

THIS STIPULATION APPLIES TO PARCEL(S): WY-0904-068 AND WY-0904-069.