## Navigating the Gulf: Past & Present



#### St Marks National Wildlife Refuge





U.S. Fish & Wildlife Service

## Navigating the Gulf: Past & Present -- FCAT Standards

Meets the social studies Sunshine State Standards for a student.

#### **Grades PreK-2:**

- SS.B.1.1.2 uses simple maps, globes, and other three-dimensional models to identify and locate places.
- SS.B.2.1.5 knows the modes of transportation used to move people, products, and ideas from place to place, their importance, and their advantages and disadvantages.

#### Grades 3-5:

- SS.A.2.2.2 Understands developments in transportation and communication in various societies
- SS.B.1.2.4 Knows how changing transportation and communication technology have affected relationships between locations.

#### Grades 6-8 – Meets the social studies Sunshine State Standards for a student:

- SS.A.2.3.4. Understands the impact of geographical factors on the historical development of civilizations.
- SS.A.4.3.2 Knows the role of physical and cultural geography in shaping events in the United States

#### **Grades 9-12:**

- **SS.B.1.4.1** Uses a variety of maps, geographic technologies including geographic information systems and satellite-produced imagery, and other advanced graphic representations to depict geographic problems.
- SS.B.2.4.6 Understands the relationships between resources and the exploration, colonization, and settlement of different regions of the world.

#### **OBJECTIVES**

- 1. Students will exhibit an understanding of the impact of transportation on the interactions between the Native Americans and European Explorers.
- 2. Students will be able to identify the importance of resources to the development of trade through Apalachee Bay.
- 3. Students will identify the influence of geographic and environmental factors such as hurricanes, rivers, coastline, etc on cultural development
- 4.. Students will use historic maps to understand the problems of navigation and its impact on the development of economics, trade, and population centers.
- 5. Students will demonstrate the use of modern directional finding aids.

# Chronology of Sea Navigation in the Gulf

Part One: Colonial 1512-1821

Part Two: US Acquires Florida 1821-1865

Part Three: Danger in the Gulf 1870-1945

Part Four: Modern 1945-present




## Purposes of Navigation

- Exploration
- Transportation
- Military



## Components of Navigation

- Types of Vessels
- Ports
- Navigational Aids

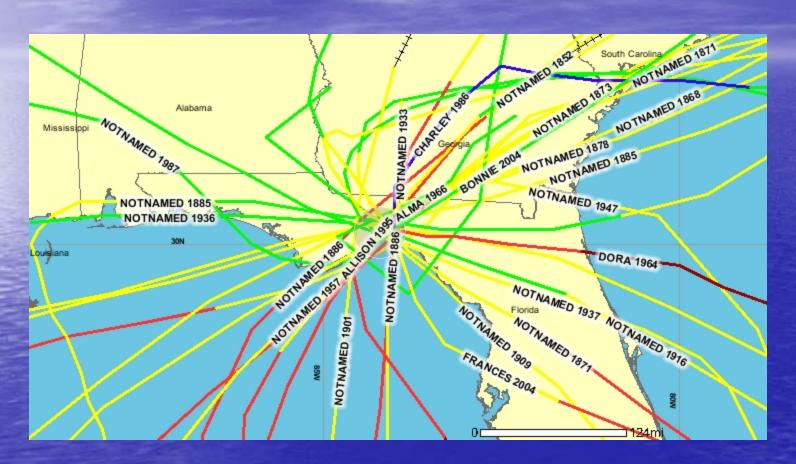


### Hazards to Navigation

- Weather
- Natural
  Obstacles
- Man-made

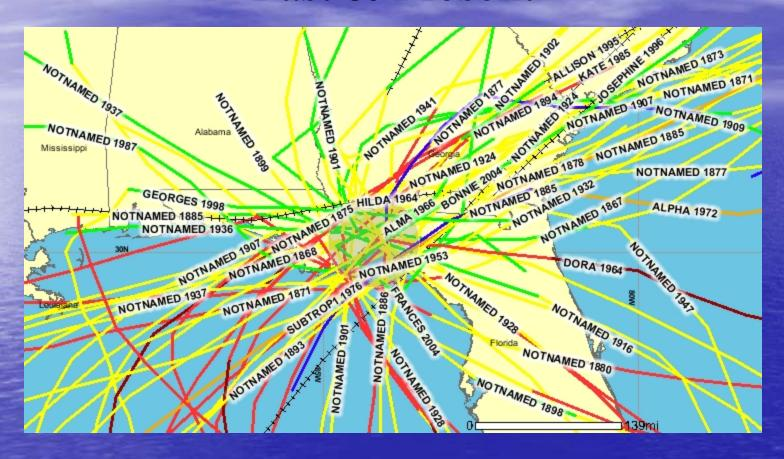


## Navigating the Gulf: Past & Present




Thirty-five hurricanes have approached within 25 miles of St. Marks from 1852.

## Navigating the Gulf: Past & Present




Ninety-Nine hurricanes have approached within 50 miles of St. Marks from 1852.

#### PART ONE: Colonial Period 1519-1821



**SPAIN** 



ENGLAND

FRANCE

#### Native Americans





- From 12,000 B.C.- Lived along Coast
- Settlements & camps
- Shell middens
- Settlements moved inland
- Dugouts canoes

#### Native Americans: Apalachee





- Towns around Tallahassee
- Temporary fishing camps along coast

## Spanish Explorers

- Columbus
- Cortez & Pizarro
  - Ponce de Leon



#### Spanish Explorers In Florida



Hernando DeSoto 1539 Panfilo de Narvaez 1528

#### Narvaez Expedition 1528





Panfilo de Narvaez lands at Tampa in 1528

**Encounters the Apalachee Indians** 

#### Fateful Decision for Narvaez





Tired from fighting the Apalachee, low on supplies, and unable to find his supply ships, Narvaez decides to leave Florida. They converted their weapons into tools, set up a working forge and constructed four crude wooden boats.

#### The End of the Narvaez Expedition





On 1529 they loaded the homemade ships and set off for Mexico

Only Four survived the Journey.

#### The DeSoto Expedition



In 1539 he leads a large expedition of "700, men 2 women, horses and pigs" to colonize La Florida



Hernando DeSoto

#### The DeSoto Expedition



Landing near Tampa
Bay, they travel up the
Florida peninsula in
search of gold and
Treasure.



They occupy the main town of the Apalachee by force.

DeSoto fortifies it and settles in for the winter.



## DeSoto Sends for Supplies



Juan de Añasco with 80 cavalry returns back to Tampa Bay and the fleet

#### Supplies to DeSoto

Desoto's men find the remnants of Navarez's camp. They hang large "yellow pennants" to mark the mouth of the St. Marks.





Desoto's supply fleet sails from Tampa Bay and locates the expedition at the mouth of the St. Marks River.

#### Spanish Missions







San Luis de Talimali 1659-1704

#### Mission San Luis: Trade



**Apalachee Province** 



Port on the St. Marks River

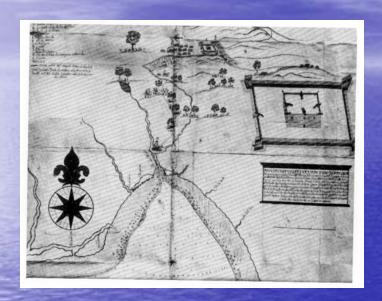






Food

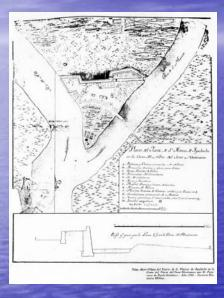
#### Pirates on the Gulf





French Pirates attacked the fort in 1680 As France and Spain competed in the Gulf of Mexico, San Marcos de Apalachee became an important port.

#### Fort San Marcos de Apalachee



The wooden fort was rebuilt in 1718.



•The whole garrison, of about forty men were drowned in a hurricane in 1758. the fort was rebuilt out of stone.

A Tower was built across the river with a signal fire at the top, used for Navigation. Possibly the first lighthouse in the present United states.

#### England Divides Florida

Britain gained Florida from Spain in 1763.







West Florida
extended from the
Mississippi to the
Apalachicola river.
St. Marks was part
of East Florida.

#### Shipwrecked on the Coast-1767

I767 the French brigantine Le Tigre shipwrecked near Dog Island. Only 2 survived after many difficulties.






Published in 1771, the "Shipwreck and Adventures of *Monsieur Pierre Viaud*" became very popular.

#### Panton Leslie Trading Post

After the Revolutionary War Florida is traded back to Spain in 1783.

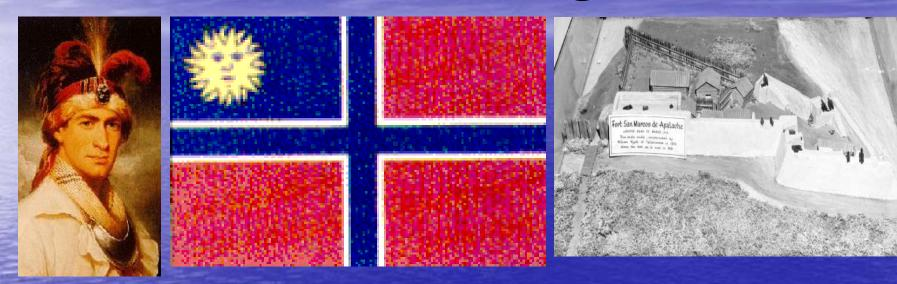


The Panton Leslie Company of Scottish merchants headquartered in Pensacola developed a monopoly on the Indian Trade.



They had an important trading post to the Seminoles on the Wakulla River, three miles north of Ft. St. Marks.

# William Bowles and the State of Muskogee



William Augustus Bowles, a loyalist from Maryland, became a chief of the Lower Creeks. After raiding the Panton-Leslie trading post in 1792, a congress of Creeks and Seminoles elected him director general of the State of Muskogee in 1799. After a brief siege they capture the Spanish Fort at St. Marks in 1800.

#### State of Muskogee - Privateers




The State of Muskogee licensed four "Privateers" that operated out of Apalachee bay attacking Spanish Coastal shipping.



The privateers were manned by "Seminoles, Creeks, escaped Slaves, and French, English and Spanish sailors from the Carribean."

#### Andrew Jackson at St. Marks -1818



In 1818 President Monroe sent Andrew Jackson with an army into Spanish Florida to subdue the Seminoles.



After seizing the Spanish fort at t St. Marks, Andrew Jackson tried and executed two British citizens accused of inciting the Indians: **Robert Armbrister** and **Alexander Arbuthnot**, a 70-year-old Scottish Indian trader.

#### Milly Francis



Milly (Malee), daughter of Francis the Prophet (Hillis Hadjo) saved the life of Duncan McKrimmon by pleading with her father.



Her Father, Francis the prophet did not receive similar mercy when he mistook the U.S. *Thomas Shields* for a British ship and was captured and hung by General Jackson.

## The End

# Navigating the Gulf: Apalachee Bay

St Marks National Wildlife Refuge



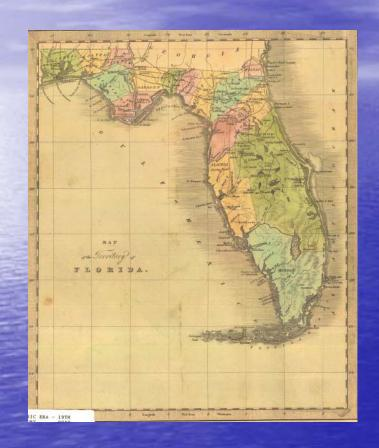


U.S. Fish & Wildlife Service


# PART TWO: US Acquires Florida 1821-1865



#### Territory of Florida




The United States acquired Florida from Spain in 1821.



Tallahassee was founded as the Capitol in 1824. Soon flourishing plantations were shipping cotton through the port of St. Marks.

#### The First Lighthouse at St. Marks







Due to navigational hazards, Congress authorized a lighthouse at the St. Marks river. It was completed in 1831.


#### <sup>2nd</sup> Lighthouse - 1842



- Capt J P Hungerford 2<sup>nd</sup> Keeper 1839
- Hurricane of 1843- 13 drowned at Lighthouse
   Lighthouse



#### Survey of the Coast



In 1849 Robert E.
Lee with the board
of engineers made a
survey for the
construction of
fortifications in
Florida.

#### 1851 Hurricane



erial view of St. Marks Light Station taken mid-1940s. The photograph shows a wood picket fence, wood cistern, privy, teacher's

#### The Civil War

The Confederates were determined to keep the port of St. Marks open..




They built Ft. Williams near the lighthouse in 1861 and armed the steamboat Spray to protect the river.


The Union Blockading fleet was equally determine to close the port.



The Union destroyed Ft. Williams.
Above runaway slaves, escaping
to the safety of the Union
Blackade in 1862

#### The Blockade






Salt was a valuable commodity to the South for preserving meat. There were many salt works in the Apalachee bay area.

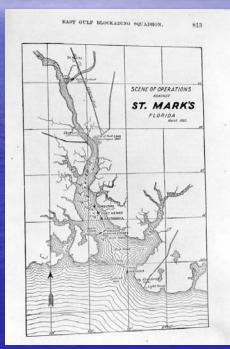
The Union Blockading often sent raiding parties to destroy the salt works. Above the "Stars and Stripes on the Ochlocknee"

#### Battle of Natural Bridge

In March 1865 Union General Newton planned an offensive aimed at capturing Newport, St. Marks and Tallahassee.



His blockading fleet safely landed almost 1000 men near the Lighthouse, but they were unable to cross at Newport, the bridge was destroyed.



Newton's' amphibious force of 500 men was unable to negotiate the St. Marks river and had to turn back.




Newton attempted to cross the St. Marks river at Natural Bridge but was stopped by Confederate forces.

Part Three:
Danger in
the Gulf
1870-1945




#### Steamboat on the Bay "Walkatomica"

Bypassed by the railroad commercial shipping on the bay slowed after the Civil War.



However the passenger steamboat "Walkatomica" operated from St. Marks to:







Newport

Carrabelle

St. Teresa

#### Naval Stores










Turpentine and lumber became an important industry, while some were shipped by boat, most went by the railroad.

#### 1892- Keeper Fine & Family



Rebuilt after the Civil War, the lighthouse survived a major hurricane in 1871. Charles Fine became the keeper in 1891. In 1904 he disappeared and was replaced by his wife Sarah Fine.

#### St Marks Lighthouse 1926





By 1926, a porch, fence, and dock had been added to the Lighthouse. It still served as an important navigational beacon in the bay.

#### World War III





German submarines attacked Gulf shipping starting in 1942, some off the panhandle coast.

### 922<sup>nd</sup> Rescue Squadron

A small rescue squadron was stationed at St. Marks during WWII.



"US Army P-75"



The "Ruptured Duck"

#### Part Four: Modern 1945-Present



## Shrimp Boats





# Oceanographic Research ship "Princess Mary"



#### Tugboat #1846



#### Leisure boating on the St. Marks





#### Hurricane Dennis





Recent Hurricane Dennis served as a remainder of the dangers on the Gulf Coast.

# The End

# Navigating the Gulf: Apalachee Bay

St Marks National Wildlife Refuge





U.S. Fish & Wildlife Service