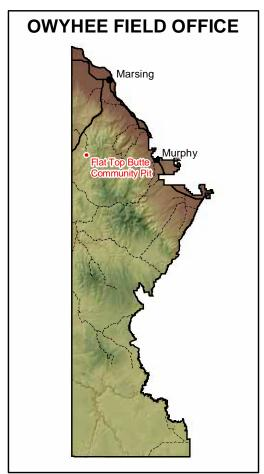
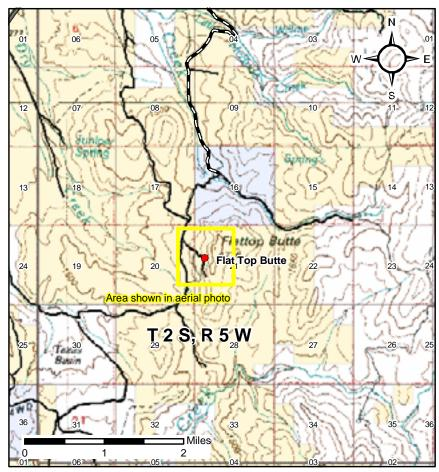
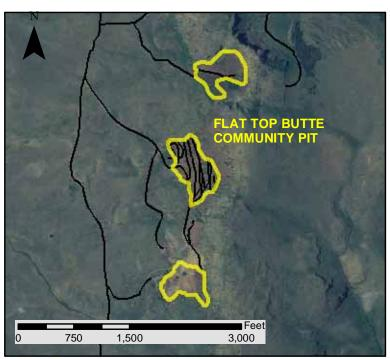
Flat Top Butte Community Pit





Flat Top Butte Community Pit is located east of Highway 95, 4 miles east of the Oregon border; T 2 S , R 5 W,Section 21, W 1/2, NW 1/4, SW 1/4; E 1/2, SW 1/4, NW 1/4. It is located within Miocene Rhyolite of the Silver City Range, which is reddish-brown and flow layered. The rock at this location is good for decorative stone. The area of disturbance is approximately 18.4 acres, and the permit is for 40 acres.





Created 8/10/2005



