Big South Fork National River and Recreation Area

TENNESSEE Safety Zones

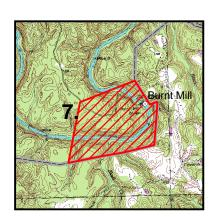


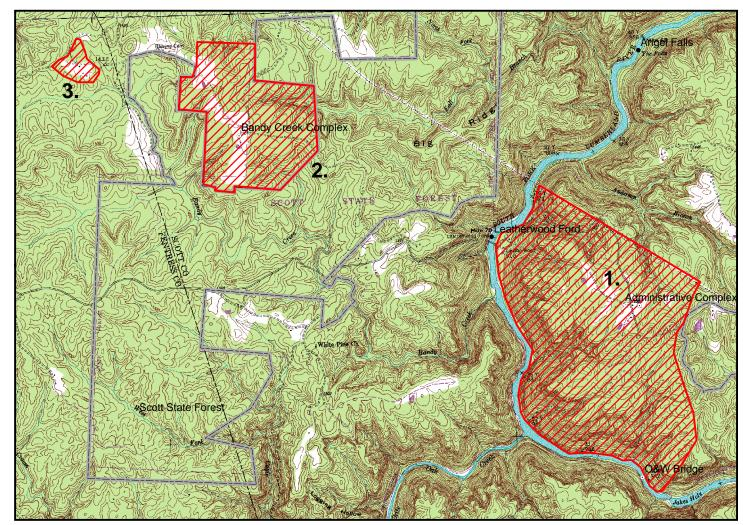


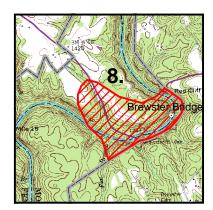


Safety zones have been established around major public use areas. They are signed and marked with yellow bands on trees. NO HUNTING is permitted within these zones.

Zone boundaries are generalizations only and should not be substituted for actual location of marked area.









National Park Service Boundary Safety Zone

- 1. East Rim Area
- 2. Bandy Creek Area
- 3. Oscar Blevins Farm
- 4. Station Camp Horse Camp
- 5. Station Camp Crossing
- 6. Charit Creek
- 7. Burnt Mill Bridge
- 8. Brewster Bridge
- 9. Peters Bridge

