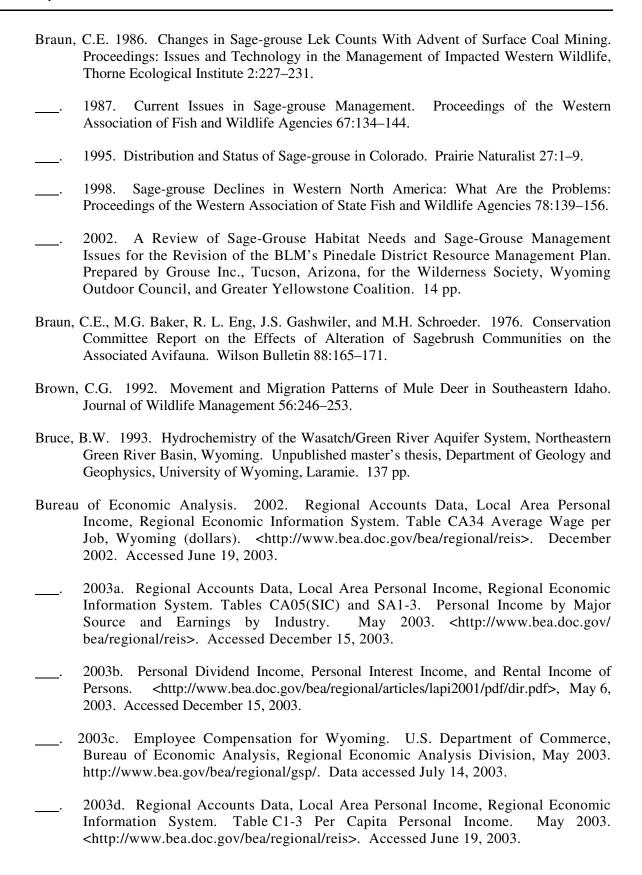
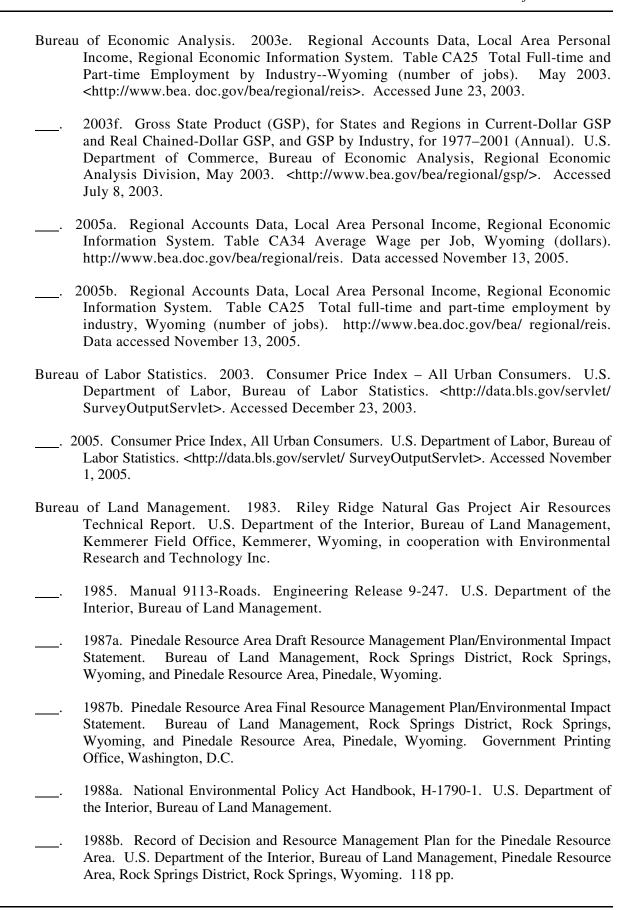
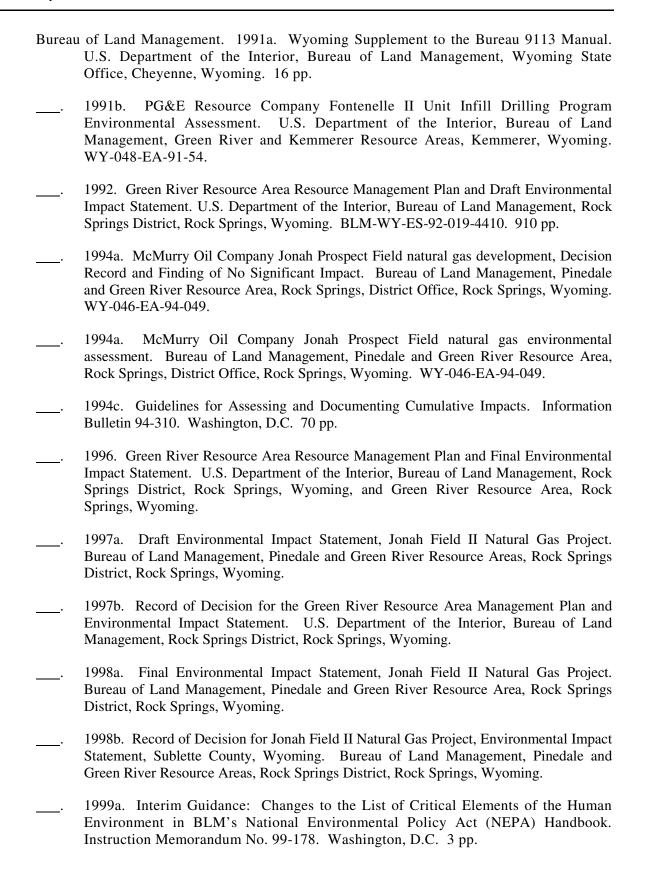
## **CHAPTER 7 — REFERENCES**

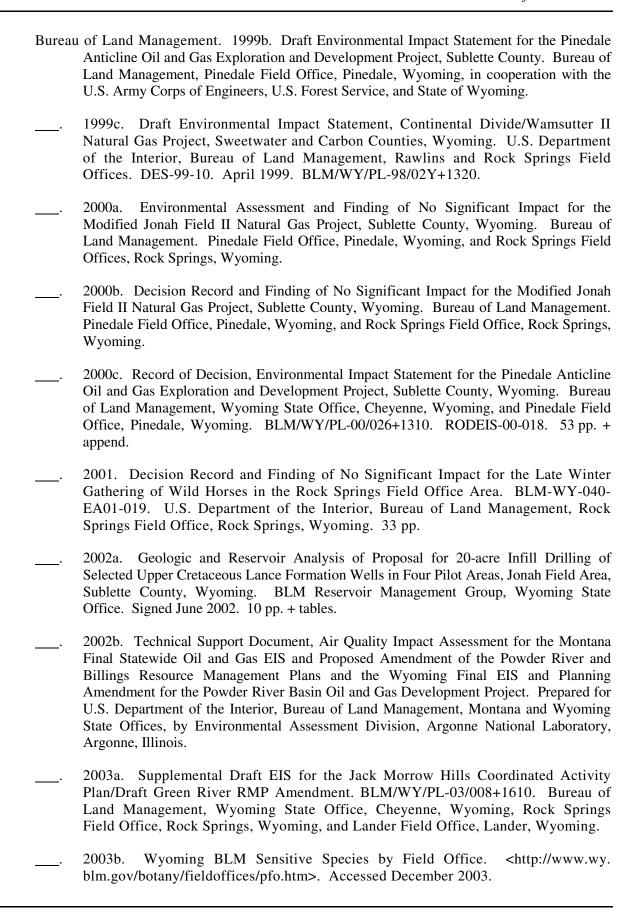
## **Printed References**

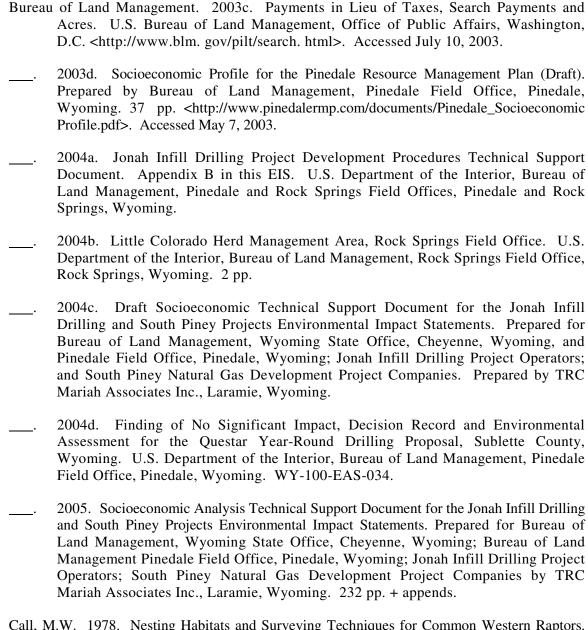
- Ahern, J., M. Colletine, and S. Cooke. 1981. Occurrence and Characteristics of Groundwater in the Green River Basin and Overthrust Belt, Wyoming. Prepared for U.S. Environmental Protection Agency by Water Resources Institute, University of Wyoming, Laramie. 123 pp. + appends.
- Air Resource Specialists. 2002. Green River Basin Visibility Study: Monitored Air Quality Data. Air Resource Specialists, Fort Collins, Colorado.
- American Gas Association. 2003. Fueling the Future. New Gas and New Technology for a Cleaner 21st Century. <a href="https://www.aga.org">www.aga.org</a>. Accessed January 12, 2004.
- Amoco Production Company. 1993. Environmental, Occupational Health and Safety Policy. Mimeo. 2 pp.
- \_\_\_\_. 1995. Safety Manual, U.S. Operations, 1995 edition. Mimeo.
- Baxter and Stone. 1980. Amphibians and Reptiles of Wyoming. Wyoming Game and Fish Department. 137 pp.
- Berger, J. 2003. The Last Mile: How to Sustain Long-distance Migration in Mammals. Conservation Biology 18:320–331.
- Bingaman, M., T. Thibodeau, W. Gribb, J. Teichert, N. Gribb, C. McManus, S. Tessman. 2003. The 2003–2008 Wyoming Statewide Comprehensive Outdoor Recreation Plan. Wyoming Division of State Parks and Historic Sites, Cheyenne, Wyoming.
- BKS Environmental Associates, Inc. 2003. Soil Mapping Results for T29N, R107W, Sections 28-31; T29N, R108W, Sections 25, 32, 36, Jonah Infill Area, Sublette County, Wyoming. Unpublished. Prepared for TRC Mariah Associates Inc., Laramie, Wyoming, by BKS Environmental, Gillette, Wyoming.
- Blevins, A., K. Jensen, M. Coburn, and S. Utz. 2004. Executive Summary. *In* Social and Economic Impact Assessment of Oil and Gas Development in Sublette and Sweetwater Counties. Prepared for Shell Exploration and Production Company by University of Wyoming, Department of Sociology, Laramie.
- Bowker, K. A. and J. W. Robinson. 1997. "Jonah Field: A Shallow Sweetspot in the Basin-Centered Gas Accumulation of the Northern Green River Basin, Wyoming." American Association of Petroleum Geologists Bulletin, Vol. 81, p. 1219.
- BP America Production Company. 2004. Jonah Field wind data (unpublished).











- Call, M.W. 1978. Nesting Habitats and Surveying Techniques for Common Western Raptors. U.S. Department of the Interior, Bureau of Land Management, Technical Note No. 316. 115 pp.
- Campbell, P. 1997. Population Projections: States, 1995-2025. Current Population Reports, P25-1131. Prepared for Census Bureau. <a href="http://www.census.gov/prod/2/pop/p25/p25-1131.pdf">http://www.census.gov/prod/2/pop/p25/p25-1131.pdf</a>>. Accessed December 15, 2003.
- Case, J.C. 1997. Earthquakes and Active Faults in Wyoming. Wyoming State Geological Survey Preliminary Hazards Report 97-2. 58 pp.
- Case, J.C., and C. Boyd. 1987. Preliminary Map of Wind Blown Sand Areas in Wyoming. Wyoming Geological Survey Open File Report 87-9.

- Case, J.C., L.L. Larsen, C.S. Boyd, and J.C. Cannia. 1995. Earthquake Epicenters and Suspected Active Faults With Surficial Expression in Wyoming. The Geological Survey of Wyoming Preliminary Hazards Report 97-1. Map.
- Clark, T.W., and M.R. Stromberg. 1987. Mammals in Wyoming. University of Kansas, Museum of Natural History. 314 pp.
- Colorado River Basin Salinity Control Forum. 2002. 2002 Review Water Quality Standards for Salinity Colorado River System. Prepared by Colorado River Basin Salinity Control Forum. October 2002.
- Connelly, J.W., and C.E. Braun. 1997. Long-term Changes in Sage-grouse *Centre Centre Changes in Vertical Control of the Contr*
- Connelly, J.W., S.T. Knick, M.A. Schroeder, and S.J. Stiver. 2004. Conservation Assessment of Greater Sage-grouse and Sagebrush Habitats. Western Association of Fish and Wildlife Agenceis. Unpublished Report. Cheyenne, Wyoming.
- Connelly, J.W., M.A. Schroeder, A.R. Sands, and C.E. Braun. 2000. Guidelines to Manage Sage-Grouse Populations and Their Habitats. Wildlife Society Bulletin, 2B(4):967–985.
- Consensus Revenue Estimating Group. 2003. Wyoming State Government Revenue Forecast Fiscal Year 2003–Fiscal Year 2008. January 2003.
- \_\_\_\_. 2004. Wyoming State Government Revenue Forecast Fiscal Year 2004–Fiscal Year 2008. January 2004.
- \_\_\_\_\_. 2005. Wyoming State Government Revenue Forecast Fiscal Year 2005 Fiscal Year 2010. January 2005 Consensus Revenue Estimating Group. Wyoming State Government.
- Cooperative Institute for Research in the Atmosphere. 2003. Interagency Monitoring of Protected Visual Environments (IMPROVE). Summary data provided by Scott Copeland, Cooperative Institute for Research in the Atmosphere (CIRA), Colorado State University, October 2003.
- Council on Environmental Quality. 1997. Considering Cumulative Effects Under the National Environmental Policy Act. 64 pp. + append.
- Coupal, R., T. Taylor, and T. Foulke. 2003. Wyoming Economic Atlas: PILT. University of Wyoming Department of Agricultural and Applied Economics. <a href="http://agecon.uwyo.edu/econdev/PILT1.htm">http://agecon.uwyo.edu/econdev/PILT1.htm</a>.
- Dean Runyan Associates. 2005. The Economic Impact of Travel on Wyoming: 1997-2004 Detailed State and County Estimates. Prepared for the Wyoming Business Council.
- Dorn, J.L., and R.D. Dorn. 1999. Wyoming Birds. Second Edition. Mountain West Publishing. Cheyenne, Wyoming. 187 pp.
- Dorn, R.D. 1992. Vascular Plants of Wyoming. Mountain West Publishing, Cheyenne, Wyoming.

- Easterly, T.E., A.W. Wood, and T Litchfield. 1991. Responses of Pronghorn and Mule Deer to Petroleum Development On Crucial Winter Range in the Rattlesnake Hills. Wyoming Game and Fish Department.
- Eckerle, W., and M. Taddie. 1997. Archaeological Sensitivity Model for the Bureau of Land Management, Burma Road Soil Survey Area. Jonah Natural Gas Field, Sublette County, Wyoming. Submitted to Bureau of Land Management, Pinedale. Western GeoArch Research, Salt Lake City.
- Edwards, C.C. 1969. Winter Behavior and Population Dynamics of American Eagles in Utah. Ph. D. dissertation, Brigham Young University, Provo, Utah. 156 pp.
- EnCana Oil & Gas (U.S.A.), Inc. 2002a. Contractor Expectations for Environment, Health and Safety. U.S. Rockies Region Booklet.
- \_\_\_\_. 2002b. Spill Prevention Control and Countermeasure Plan for Yellow Point Area, Jonah Field, Sublette County, Wyoming. Prepared for EnCana Oil & Gas (U.S.A.), Inc., Denver, Colorado, by LESAIR Environmental, Inc., Littleton, Colorado. 22 pp.
- \_\_\_\_\_. 2003. An Application for a Bio Remediation Cell Pad Facility to be Located in the Jonah Field Adjacent and Contiguous to McMurry Oil Company Stud Horse Butte #7-36 Production Battery Which is Located in the SWNE/4, Section 36, T29N, R108W Sublette County, Wyoming. Submitted by EnCana Oil & Gas (USA), Inc., Denver, Colorado, to the Wyoming Oil and Gas Conservation Committee, Casper. Prepared by L.C. Roberts, ASCE #320326. 8 pp. + append.
- \_\_\_\_. 2004. Jonah Infill Drilling Project Evaluation of Directional Drilling. Prepared for EnCana Oil and Gas (U.S.A.) Inc., Denver, Colorado, by Reservoir Management Services, Inc. 22 pp.
- Energy Information Administration. 2001. Energy in the United States: A Brief History and Current Trends. United States Department of Energy, Energy Information Administration. June 2001. <a href="http://www.eia.doe.gov/emeu/aer/eh1999/eh1999">http://www.eia.doe.gov/emeu/aer/eh1999/eh1999</a>. html>. Accessed July 10, 2003.
- \_\_\_\_. 2004. Natural Gas Annual 2002. <a href="http://www.eia.doe.gov">http://www.eia.doe.gov</a>>. Accessed April 2004.
- Eng, R.L., and P. Schladweiler. 1972. Sage Grouse Winter Movements and Habitat Use in Central Montana. Journal of Wildlife Management 36:141–146.
- Environmental Protection Agency. 1990. New Source Review Workshop Manual (Draft). Office of Air Quality Planning and Standards, Research Triangle Park, North Carolina.
- \_\_\_\_\_. 1997. National Air Toxics Information Clearinghouse (NATICH) database. Office of Air Quality Planning and Standards, Research Triangle Park, North Carolina.
- \_\_\_\_. 1998. Control of Emissions from Nonroad Diesel Engines. Federal Register 64:5696.

- Environmental Protection Agency. 2002. Air Toxics Database. Dose-response Assessment for Assessing Health Risks Associated with Exposure to Hazardous Air Pollutants, Table 2. Office of Air Quality Planning and Standards (OAQPS). Technology Transfer Network Air Toxics website. <a href="http://www.epa.gov/ttn/atw/toxsource/summary.html">http://www.epa.gov/ttn/atw/toxsource/summary.html</a>. Accessed June 20, 2003.
- \_\_\_\_\_. 2003. EnviroMapper for Environmental Justice. <a href="http://map10.epa.gov/enviromapper/">http://map10.epa.gov/enviromapper/</a>. Accessed September 9, 2003.
- Eratham-Vanir Geological Consultants. 1997. Paleontologic Resource Evaluation, Proposed Jonah Field II Project, Sublette County, Wyoming. Prepared for TRC Mariah Associates Inc., Laramie, Wyoming, by Erathem-Vanir Geological Consultants, Pocatello, Idaho. 29 pp. + append.
- ERO Resources Corporation. 1988. Burma Road Soil Survey. Prepared for the U.S. Department of the Interior, Bureau of Land Management, Pinedale Resource Area, Rock Springs District by ERO Resources Corporation, Golden Colorado. February 1988. 157 pp. + append.
- Federal Land Managers' Air Quality Related Values Workgroup. 2000. Federal Land Managers' Air Quality Related Workgroup (FLAG) Phase I Report. USDA Forest Service Air Quality Program, National Park Service Air Resources Division, U.S. Fish and Wildlife Service Air quality Branch.
- Fertig, W. 1993. Survey of Plant Species of Special Concern in the Yellow Point Ridge area, Sublette County, Wyoming. Prepared for McMurry Oil Company, Casper, Wyoming, and Bureau of Land Management, Pinedale Resource area by Wyoming Natural Diversity Database, Laramie, Wyoming. 5 pp.
- \_\_\_\_\_. 1994. Wyoming Rare Plant Field Guide. Prepared for U.S. Bureau of Land Management, U.S. Forest Service, and U.S. Fish and Wildlife Service, by Wyoming Rare Plant Technical Committee.
- Forman, R.T.T., and L.E. Alexander. 1998. Roads and Their Major Ecological Effects. Annual Review of Ecological Systems 29:207-231.
- Forrest, S.C., T.W. Clark, L. Richardson, and T.M. Campbell III. 1985. Black-footed Ferret Habitat: Some Management and Reintroduction Considerations. Wyoming Bureau of Land Management Wildlife Technical Bulletin No. 2. 49 pp.
- Foulke, T., R. Coupal, and D. Taylor. 2001. Economic Trends in Wyoming's Mineral Sector: Gas and Oil. Editor, Hattie Penny. University of Wyoming College of Agriculture Department of Agricultural and Applied Economics, Laramie. B-1112, August 2001. 22 pp.
- Fox, D., A.M. Bartuska, J.G. Byrne, E. Cowling, R. Fisher, G.E. Likens, S.E. Lindberg, R.A. Linthurst, J. Messer, and D.S. Nichols. 1989. A Screening Procedure to Evaluate Air Pollution Effects on Class I Wilderness Areas. General Technical Report RM-168. USDA Forest Service, Rocky Mountain Forest and Range Experiment Station, Fort Collins, Colorado. 36 pp.

- Frison, G.C. 1991. Prehistoric Hunters of the High Plains. 2nd edition. Academic Press, New York.
- \_\_\_\_\_. 1993. The Wardell Buffalo Trap 48SU301: Communal Procurement in the Upper Green River Basin, Wyoming. Anthropological Papers of the Museum of Anthropology No. 48. University of Michigan, Ann Arbor.
- Gearino, J. 2005. Sweetwater County needs workers, housing. Casper Star Tribune. November 4, 2005.
- Gee, G.W., A. Bauer, and R.S. Decker. 1978. Physical Analyses of Overburden Material and Mine Land Soils. *In* F.W. Schaller and P. Sutton (eds), Reclamation of Drastically Disturbed Lands. American Society of Agronomy. Madison, Wisconsin. 742 pp.
- Grande, L. 1984. Paleontology of the Green River Formation, With a Review of the Fish Fauna. Second Edition. Geological Survey of Wyoming, Bulletin 63. 333 pp.
- Gray, D., S. Boerner, D. Todorovic-Marinic, and Y. Zheng. 2003. "Analyzing Fractures from Seismic for Improved Drilling Success." World Oil Magazine 224(10).
- Greater Yellowstone Winter Wildlife Working Group. 1999. Effects of Winter Recreation On Wildlife on the Greater Yellowstone Area: A literature review and assessment. Yellowstone National Park, Wyoming. 161 pp. + append.
- Guenzel, R.J. 1987. Rattlesnake Antelope. Pages 146–183 *In* District 7, 1987 Annual Big Game Herd Unit Reports. Wyoming Game and Fish Department, Cheyenne.
- Gusey, W.F. 1986. Terrestrial Wildlife and Petroleum Industry: Interactions and Relationships. Draft report. Shell Oil Company, Houston, Texas.
- Hallsten, G.P., Q.D Skinner, and A.A. Beetle. 1987. Grasses of Wyoming. Research Journal 202, Agricultural Experiment Station, University of Wyoming. September 1987. 431 pp.
- Harris, R.E. 1996. Industrial Minerals and Construction Materials Map of Wyoming. Wyoming State Geological Survey Map Series 47.
- \_\_\_\_. 1997. Radioactive Mineral Occurrences in Sublette County, Wyoming. Wyoming State Geological Survey Radioactive Mineral Report RM-97-01. 23 pp.
- Hausel, W.D. 1997. Copper, Lead, Zinc, Molybdenum, and Associated Metal Deposits of Wyoming. Wyoming State Geological Survey Bulletin 70.
- Holloran, M., and S.H. Anderson. 2003. Potential Impacts of Natural Gas Field Development on Sage-Grouse Behavior, Preliminary Progress Report, December 3, 2003. Wyoming Cooperative Research Unit, University of Wyoming, Laramie, Wyoming. 7 pp.
- Holloran, M.J. 1999. Sage-grouse (*Centrocercus urophasianus*) Seasonal Habitat Use Near Casper, Wyoming. M.S., Department of Zoology and Physiology, University of Wyoming.

- HydroGeo, Inc. 2004. Groundwater Flow Model and Hydrologic Impact Assessment, Jonah Infill Project EIS. Prepared for TRC Mariah Associates Inc., Laramie, Wyoming, by HydroGeo, Inc., Crested Butte, Colorado. 17 pp.
- \_\_\_\_. 2005. Erosion, Sediment Transport, and Salinity Modeling Technical Report: Jonah Infill Drilling Project, Sublette County, Wyoming. Prepared for TRC Mariah Associates, Inc., Laramie, WY, by HydroGeo, Inc., Crested Butte, Colorado.
- Ingelfinger, F. 2001. The effects of natural gas development on sagebrush-steppe passerines in Sublette County, Wyoming. M.S. thesis. University of Wyoming, Laramie. 110 pp.
- Interagency Monitoring of Protected Visual Environments (IMPROVE). 2005. IMPROVE Summary Data.
- Intermountain Ecosystems LC. 1996. McMurry Oil Company Jonah Natural Gas Field EIS, Special Plant Inventory. Prepared for McMurry Oil Company, Casper, Wyoming, by Intermountain Ecosystems LC., Springfield, Utah. 5 pp.
- Jones, R.W. 1991. Coal Map of Wyoming. Wyoming Geological Survey. Map Series 34.
- Keinath, D., B. Heidel, and G.P. Beauvais. 2003. Wyoming Plant and Animal Species of Concern, Wyoming Natural Diversity Database, Species of Concern Plant Abstracts (2003). Prepared by the Wyoming Natural Diversity Database University of Wyoming, Laramie, Wyoming <a href="http://uwadmnweb.uwyo.edu/wyndd">http://uwadmnweb.uwyo.edu/wyndd</a>>.
- Kohler, T., Hays, H.G., and K.W. Thompson. 2003. Class III Cultural Resources Inventory and Subsurface Investigations for Paulsson Geophysical Services 3-D Seismic Project, Sublette County, Wyoming. Prepared for Paulsson Geophysical Services, Inc., Denver. SWCA Environmental Consultants, Westminster, Colorado.
- Lindzey, F. 2002. Energy and Conservation: Does Big Oil Mix With Big Game? Opening Remarks. Transactions, North American Wildlife and Natural Resources Conference. 27:311–312.
- Lummis, C.M., S. Garland, and G. Shaffer. 2000. Annual Report of the Treasurer of the State of Wyoming For the Period July 1, 1999 through June 30, 2000. Prepared by Cynthia M. Lummis, State Treasurer; Sharon Garland, Deputy State Treasurer; and Glenn Shaffer, Chief Investment Officer.
- \_\_\_\_\_. 2001. Annual Report of the Treasurer of the State of Wyoming For the Period July 1, 2000 through June 30, 2001. Prepared by Cynthia M. Lummis, State Treasurer; Sharon Garland, Deputy State Treasurer; and Glenn Shaffer, Chief Investment Officer.
- \_\_\_\_. 2002. Annual Report of the Treasurer of the State of Wyoming For the Period July 1, 2001 through June 30, 2002. Prepared by Cynthia M. Lummis, State Treasurer; Sharon Garland, Deputy State Treasurer; and Glenn Shaffer, Chief Investment Officer.

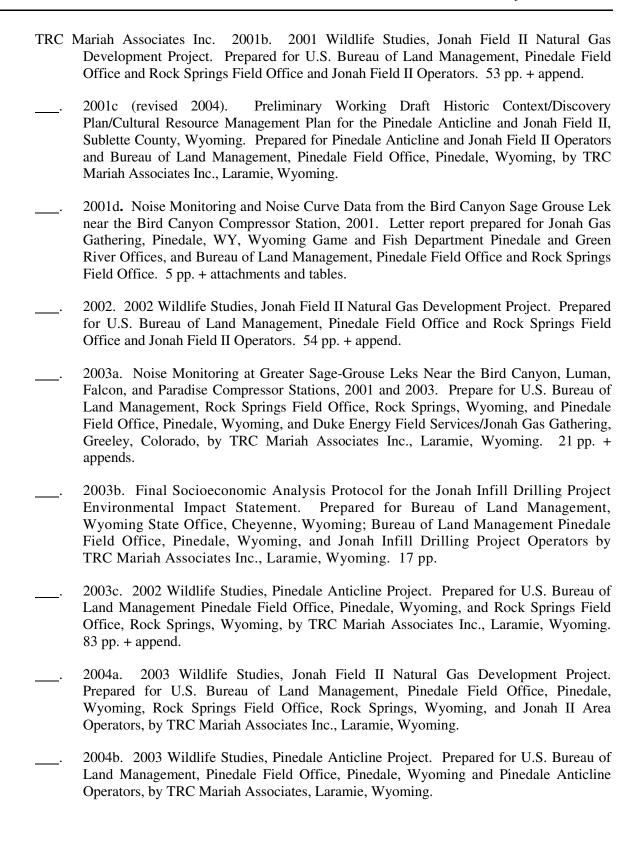
- Lummis, C.M., S. Garland, and G. Shaffer. 2003. Annual Report of the Treasurer of the State of Wyoming For the Period July 1, 2002 through June 30, 2003. Prepared by Cynthia M. Lummis, State Treasurer; Sharon Garland, Deputy State Treasurer; and Glenn Shaffer, Chief Investment Officer.
- \_\_\_\_\_. 2004. Annual Report of the Treasurer of the State of Wyoming for the Period July 1, 2003 through June 30, 2004. Prepared by Cynthia M. Lummis, State Treasurer; Sharon Garland, Deputy State Treasurer; and Glenn Shaffer, Chief Investment Officer.
- Lyon, A.G. 2000. The Potential Effects of Natural Gas Development on Sage-grouse (*Centrocercus urophasianus*) Near Pinedale, Wyoming. M.S. Department of Zoology and Physiology, University of Wyoming, May 2000.
- Lyon, A.G., and S.H Anderson. 2003. Potential Gas Development Impacts on Sage-grouse Nest Initiation and Movement. Wildlife Society Bulletin 31:486–491.
- Malm, W.C. 2000. Spatial and Seasonal Patterns and Temporal Variability of Haze and Its Constituents in the United States, Report III, Cooperative Institute for Research in the Atmosphere, Colorado State University, ISSN 0737-5352-47.
- Martin, J.W., and B.A. Carlson. 1998. Sage sparrow. The birds of North America 326:1–19.
- Mast, T. 2004. Labor shortages vary across state. Casper Star-Tribune. November 7, 2004.
- McKern, S.T., and B. Current. 2002. Archaeological Investigation of the McKeva Ryka Site (Site 48SU2094): A Multi-occupational Waystation on Sand Draw. Prepared for McMurry Oil Company by Current Archaeological Research, Rock Springs, Wyoming.
- \_\_\_\_\_. 2003. Archaeological Investigation of Jonah's House Site, Site 48SU2324: A Multi-occupational Waystation on Sand Draw. Prepared for McMurry Oil Company by Current Archaeological Research, Rock Springs, Wyoming.
- \_\_\_\_\_. 2004. Archaeological Investigation of the J. David Love Site (48SU4479): Another Multi-occupational Waystation on Sand Draw. Prepared for McMurry Oil Company by Current Archaeological Research, Rock Springs, Wyoming.
- McKern, S.T., and L.L. Harrell. 2004. Archaic Way Stations: A Prelude of Things to Come? Photocopy.
- McNees, L.M. 1992. Implications of the Current Investigations for the Culture Historic Chronology of Southwest Wyoming. *In* Data Recovery Investigations at the Black Butte and Leucite Hills Mine Permit Areas, Sweetwater County, Wyoming, by L.M. McNees, T.P. Reust, R. Weathermon, C. Smith, R. Anduze, B. McClelland, W. Harding, K. Kibler, F. Oglesby, and C. Webb, pp. 30-1 to 30-46. Prepared for the Black Butte Coal Company, Point of Rocks, Wyoming. Mariah Associates, Inc., Laramie, Wyoming.

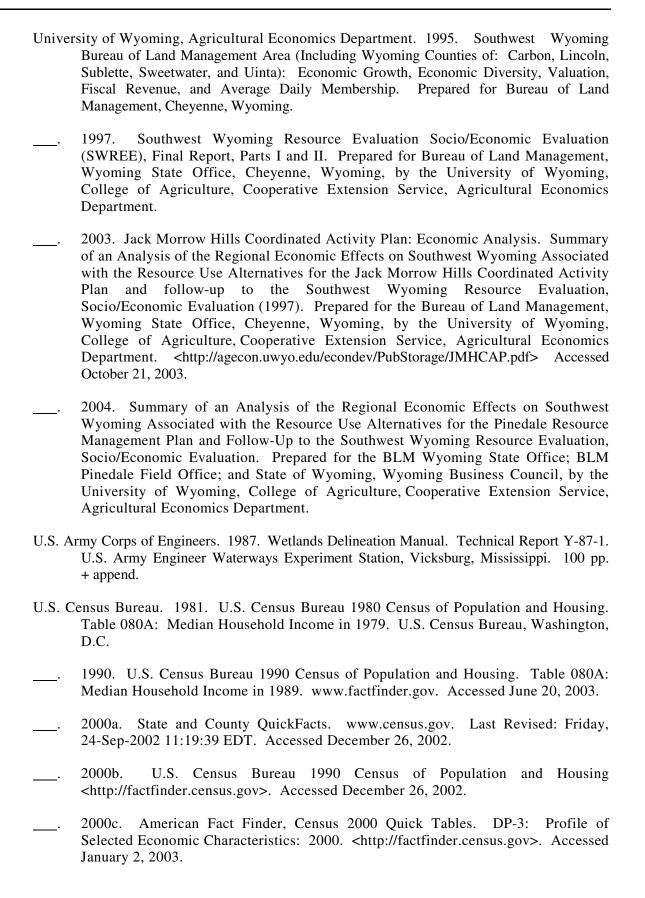
- McNees, L.M. 1998. Cultural Resource Overview of the Continental Divide/Wamsutter II Environmental Impact Statement Project Area. Prepared for the Bureau of Land Management, Great Divide and Green River Resource Areas, Rawlins and Rock Springs. TRC Mariah Associates Inc., Laramie, Wyoming..
- McNees, L.M., T.P. Reust, R. Weathermon, C. Smith, R. Anduze, B. McClelland, W. Harding, K. Kibler, F. Oglesby, and C. Webb. 1992. Data Recovery Investigations at the Black Butte and Leucite Hills Mine Permit Areas, Sweetwater County, Wyoming. Prepared for the Black Butte Coal Company, Point of Rocks, Wyoming. Mariah Associates, Inc., Laramie, Wyoming.
- McMurry Oil Company. 2003. Storm Water Pollution Prevention Plan, Jonah Field. Prepared for McMurry Oil Company, an affiliate of EnCana Oil & Gas (U.S.A.), Inc., Denver, Colorado, by Lesair Environmental, Inc., Littleton, Colorado. 7 pp. + append.
- Metcalf, M.D. 1987. Contributions to the Prehistoric Chronology of the Wyoming Basin. *In* Perspectives on Archaeological Resources Management in the "Great Plains," edited by A.J. Osborn and R.C. Hassler, pp. 233-261. I & O Publishing Company, Omaha, Nebraska.
- Miner, T.L. 2001. Phase II, Cultural Resource Inventory of the BP Amoco Production Company, Sections 12 and 13, T29N, R108W, Sublette County, Wyoming. Prepared for BP Amoco Production Company and Bureau of Land Management, Pinedale Field Office. Current Archaeological Research, Inc., Rock Springs.
- Munn, L.C., and C.S. Arneson. 1999a. Draft 1:100,000 Scale Digital Soils Map of Sublette County: University of Wyoming Agricultural Experimental Station. <a href="http://www.sdv.uwyo.edu/100k/soil100.html">http://www.sdv.uwyo.edu/100k/soil100.html</a>>.
- \_\_\_\_\_. 1999b. Draft 1:100,000 Scale Digital Soils Map of Sweetwater County: University of Wyoming Agricultural Experimental Station. <a href="http://www.sdv.uwyo.edu/100k/soil100.html">http://www.sdv.uwyo.edu/100k/soil100.html</a>.
- National Center for Education Statistics. 2003. Common Core of Data, America's Public Schools. Data obtained from "Build a Table" <a href="http://nces.ed.gov/ccd/bat/index.asp">http://nces.ed.gov/ccd/bat/index.asp</a>. Accessed July 3, 2003.
- National Park Service. 2001. Guidance on Nitrogen and Sulfur Deposition Analysis Thresholds. National Park Service and U.S. Fish and Wildlife Service. National Park Service Air Resources Division. <a href="http://www.aqd.nps.gov/ard/flagfree/2001">http://www.aqd.nps.gov/ard/flagfree/2001</a>>. Accessed July 2003.
- \_\_\_\_. 2004. Guidance on Nitrogen and Sulfur Deposition Analysis Thresholds. U.S. Department of the Interior, National Park Service. ParkNet, NatureNet: Nature and Science. <a href="http://www2.nature.nps.gov/air/Permits/flag/NSDATGuidance.htm">http://www2.nature.nps.gov/air/Permits/flag/NSDATGuidance.htm</a>. Accessed July 2004. 6 pp.
- National Petroleum Council. 2003. Balancing Natural Gas Policy Fueling the Demands of a Growing Economy. Volume 1. Summary of Findings and Recommendations. A report of the National Petroleum Council. Prepared for the Secretary of Energy, Washington D.C.

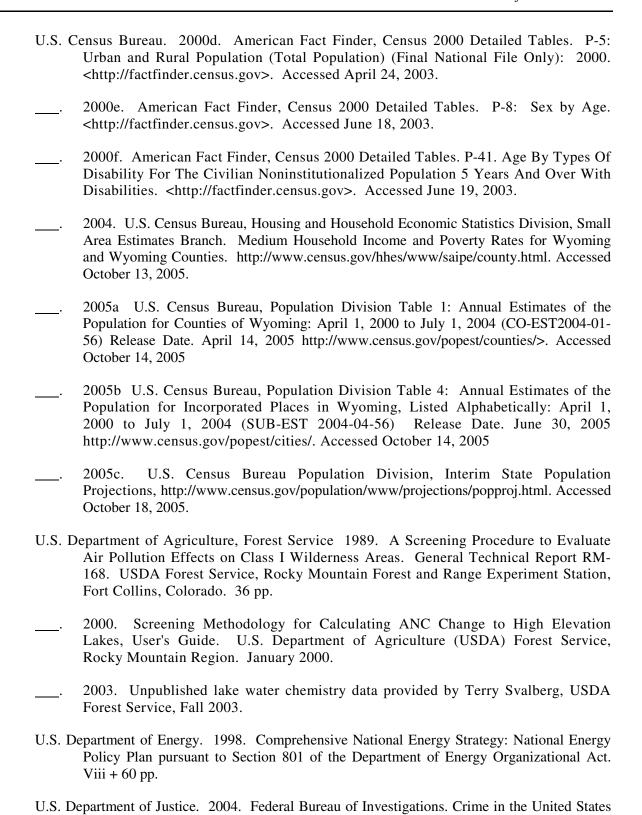
- Natural Resources Conservation Service. 2003. Soil Mapping Results, Unpublished, for T29N, R108W, Sections 32 and 36, Jonah Infill Area, Sublette County, Wyoming, by Ron Reckner, Natural Resources Conservation Service, Pinedale, Wyoming.
- Nelson, M.A., and R. Richard. 2004. Archaeological Excavations at Site 48SU3835, Sublette County, Wyoming. Prepared for BP America Production Company, Wamsutter, Wyoming. TRC Mariah Associates Inc., Laramie, Wyoming.
- Nicholoff, S.H. (compiler). 2003. Wyoming Bird Conservation Plan, Version 2.0. Wyoming Partners in Flight. Wyoming Game and Fish Department, Lander, Wyoming.
- Noss, R.F., and B. Csuti. 1994. Habitat Fragmentation. Pages 237–264 *In* G.K. Meffe and C.R. Carroll, eds. Principles of Conservation Biology. Sinauer Associates, Sunderland, Massachusetts.
- Office of Management and Budget. 1987. 1987 Standard Industrial Classification Manual. Office of Management and Budget. Washington, D.C.
- Patterson, R.L. 1952. The Sage Grouse in Wyoming. Sage Books, Inc., Denver, Colorado.
- Peterson, A. 1986. Habitat Suitability Index Models: Bald Eagle (Breeding Season). U.S. Fish and Wildlife Service Biological Report 82(10.126). 25 pp.
- Pinedale Anticline Working Group. 2005. SocioEconomic Task Group Monitoring Plan.
- Pinedale Online. 2002. <a href="http://pinedaleonline.com">http://pinedaleonline.com</a>>. Designed and maintained by Wind River Web Services and Office Outlet in Pinedale, Wyoming. Accessed January 2, 2003.
- Plastino, A.T. 1999. McMurry Oil Company Stud Horse Butte 5-32 Well, Access, and Pipeline Class III Cultural Resource Inventory (99-CAR-41). Prepared for McMurry Oil Company, Casper, Wyoming. Current Archaeological Research, Rock Springs.
- Plastino, A.T., and J. Randolph. 2000. McMurry Oil Company Stud Horse Butte 3-32 Well, Access Road and Pipeline, Monitor of Construction (99-CAR-175). Prepared for McMurry Oil Company, Casper, Wyoming. Current Archaeological Research, Rock Springs.
- Reeve, A.F. 1984. Environmental Influence on Male Pronghorn Home Range And Pronghorn Behavior. Unpublished Ph.D. dissertation, University of Wyoming, Laramie. 172 pp.
- Rock Springs Chamber of Commerce. 2004. <a href="http://www.rockspringswyoming.net/">http://www.rockspringswyoming.net/</a>>. Accessed February 24, 2004.
- Royster, W. 2004. Growth strains social services. Casper Star-Tribune. November 7, 2004.
- Sawyer, H., F. Lindzey, D. McWhiter, and K. Andrews. 2001. Potential Effects of Oil and Gas Development on Mule Deer and Pronghorn Populations in Western Wyoming. Transactions of the 67th North American Wildlife and Natural Resource Conference. 18 pp.

- Scheffe, R.D. 1988. VOC/NO<sub>x</sub> Point Source Screening Tables. Office of Air Quality Planning and Standards, Research Triangle Park, North Carolina. August 1988.
- Schlumberger Oil Field Services Companies. 2003. Scoping Comment Letter. Letter to Bureau of Land Management, Pinedale Field Office, Pinedale, Wyoming from James Stewart, General Manager, U.S. Land Western Region, Schlumberger Oil Field Services Company, Greenwood Village, Colorado. April 25, 2003. 4 pp.
- Schroeder, M.A., J.R. Young, and C.E. Braun. 1999. Sage-grouse (*Centrocercus urophasianus*). The Birds of North America 425:1–28.
- Sheets, R.G., R.L. Linder, and R.B. Dahlgren. 1972. Food Habits of Two Litters of Black-footed Ferrets in South Dakota. American Midland Naturalist 87:249–251.
- Sines, T. and S. Roufs. 2001. McMurry Oil Company Stud Horse Butte 1-28 Well Pad and Access Road Monitor of Construction Preliminary Report (00-CAR-023). Prepared for McMurry Oil Company, Denver. Current Archaeological Research, Rock Springs.
- Slater, S.J. 2003. Sage-grouse (*Centrocercus urophasianus*) Use of Different-aged Burns and the Effects of Coyote Control in Southwestern Wyoming. M.S., Department of Zoology and Physiology, University of Wyoming.
- Smith, C.S. 2003. Hunter-Gatherer Mobility, Storage, and Houses in a Marginal Environment: An Example from the Mid-Holocene of Wyoming. Journal of Anthropological Research.
- Snow, C. 1973. Habitat Management Series for Endangered Species. Report No. 1: American Peregrine Falcon (*Falco peregrinus anatum*) and Arctic Peregrine Falcon (*F. p. tundris*).
  U.S. Department of the Interior, Bureau of Land Management, Technical Note No. 167.
  35 pp.
- Soil Conservation Service. 1978. Soil Reconstruction Material for Drastically Disturbed Areas. National Soil Handbook. Notice 24. Washington, D.C.
- Spackman, S., B. Jennings, J. Coles, C. Dawson, M. Minton, A. Kratz, and C. Spurrier. 1997. Colorado Rare Plant Field Guide. Prepared for the Bureau of Land Management, the U.S. Forest Service, and the U.S. Fish and Wildlife Service by the Colorado Natural Heritage Program.
- Stahlmaster, M.V. 1987. The Bald Eagle. Universe Books, New York, New York. 227 pp.
- Steenhof, K. 1978. Management of Wintering Bald Eagles. U.S. Fish and Wildlife Service FWS/OBS-78/79. 59 pp.
- Stubbendieck, J., S.L. Hatch, and C.H. Butterfield. 1997. North American Range Plants. Fifth edition. University of Nebraska Press, Lincoln, Nebraska. 501 pp.
- Sublette County Board of Commissioners and Sublette County Planning Commission. 2003. Sublette County Comprehensive Plan: County Vision, Goals and Policies. 64 pp.
- Sublette County Sheriff's Department. 2002. <a href="http://www.sublette.com/government/sheriff">http://www.sublette.com/government/sheriff</a>>. Accessed January 2, 2003.

- Sublette.Com. 2001. <a href="http://www.sublette.com">http://www.sublette.com</a>>. Designed and maintained by Wind River Web Services and Office Outlet in Pinedale, Wyoming. Accessed January 2, 2003.
- Surdam, R. C. 2001. "Anomalously Pressured Gas Accumulations in Rocky Mountain Laramide Basins." World Oil Magazine 222(9).
- Swenson, J.E., K.L. Alt, and R.L. Eng. 1986. The Ecology of the Bald Eagle in the Greater Yellowstone Ecosystem. Journal of Wildlife Management 42:506–513.
- Tax Reform 2000 Committee. 1999. Building Wyoming's Tax Structure for the 21st Century, Report of the State of Wyoming Tax Reform 2000 Committee, June 1999. Presented to Honorable Jim Geringer, Governor, State of Wyoming; Honorable Jim Twiford, President, Wyoming State Senate; and Honorable Eli D. Bebout, Speaker of the House, Wyoming House of Representatives.
- Taylor, D.T., and S. Lieske. 2002a. Population Change in Wyoming, 1990–2000. Wyoming Open Spaces Research Group. B-1121, April 2002.
- \_\_\_\_. 2002b. Second Home Growth in Wyoming, 1990–2000. Wyoming Open Spaces Research Group. B-1120, April 2002.
- Thompson, K.W., and J.V. Pastor. 1995. People of the Sage: 10,000 Years of Occupation in Southwest Wyoming. Cultural Resources Management Report No. 67. Archaeological Services-Western Wyoming College, Rock Springs.
- Thuman, A., and R.K. Miller. 1996. Fundamentals of Noise Control Engineering. Prentice-Hall, Englewood Cliffs, New Jersey. 287 pp.
- Tipler, P.A. 1991. Physics for Scientists and Engineers. Third Edition. P.A. Tipler. 1,167 pp. + append.
- TRC Environmental Corporation. 2004. Draft Air Quality Technical Support Document for the Jonah Infill Drilling Project Environmental Impact Statement. Prepared for Bureau of Land Management, Wyoming State Office, Cheyenne, Wyoming, and the Jonah Infill Drilling Project Operators. Prepared by TRC Environmental Corporation.
- TRC Environmental Corporation. 2006. Final Air Quality Technical Support Document for the Jonah Infill Drilling Project Environmental Impact Statement. Prepared for Bureau of Land Management, Wyoming State Office, Cheyenne, Wyoming, and the Jonah Infill Drilling Project Operators. Prepared by TRC Environmental Corporation.
- TRC Mariah Associates Inc. 1999. 1997 and 1998 Wildlife Studies Jonah Field II Natural Gas Development Project. Prepared for U.S. Bureau of Land Management Pinedale Field Office, Pinedale, Wyoming, and Rock Springs Field Office, Rock Springs, Wyoming, by TRC Mariah Associates Inc., Laramie, Wyoming. 32 pp. + append.
- \_\_\_\_. 2001a. 1999-2000 Wildlife Studies. Jonah Field II Natural Gas Project. Prepared for U.S. Bureau of Land Management Pinedale Field Office, Pinedale Wyoming, and Rock Springs Field Office, Rock Springs, Wyoming by TRC Mariah Associates Inc., Laramie, Wyoming. 47 pp. + append.







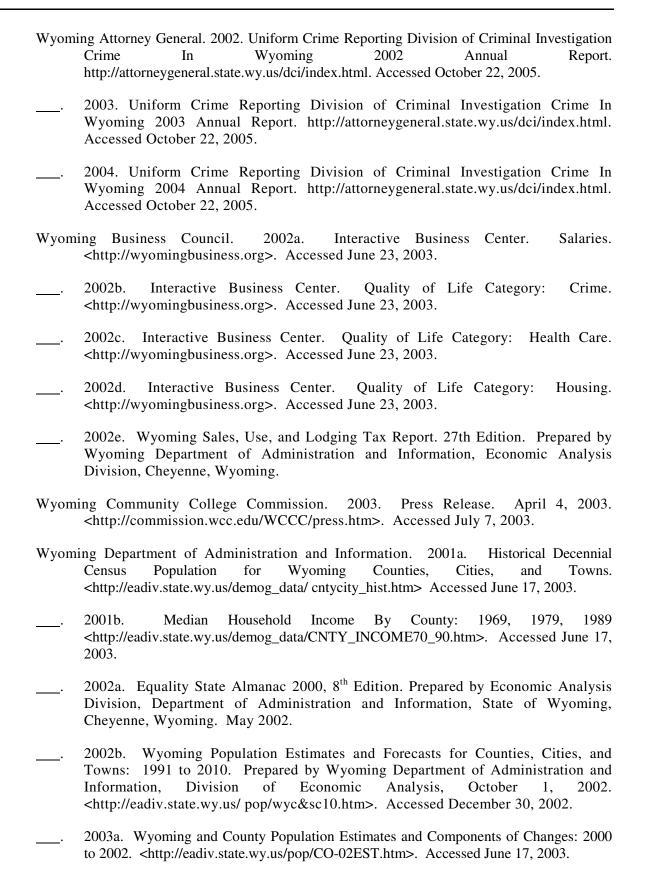
2004. <a href="http://www.fbi.gov/ucr/cius">http://www.fbi.gov/ucr/cius</a> 04/persons arrested/index.html> Accessed October

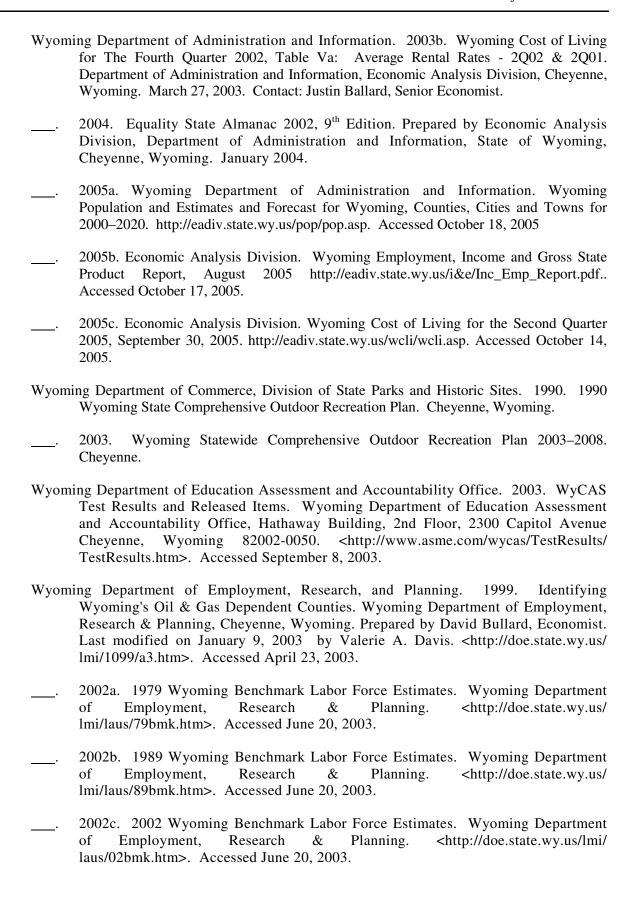
31, 2005.

Environmental Policy Act of 1969, Chapter 11: Managing the NEPA Process – Bureau of Land Management. Effective Date 5/27/04. U.S. Department of the Interior, Washington, D.C. U.S. Fish and Wildlife Service. 1987. Final Recovery Implementation Program for Endangered Fish Species in the Upper Colorado River Basin. U.S. Department of the Interior, Fish and Wildlife Service, Region 6, Denver, Colorado. 1989. Black-footed Ferret Survey Guidelines for Compliance with the Endangered Species Act. U.S. Fish and Wildlife Service, Denver, Colorado and Albuquerque, New Mexico. April 1989. 10 pp.+ append. 1992. Interim Survey Requirements for Spiranthes diluvialis. November 23, 1992 U.S. Fish and Wildlife Service, Ecological Services, Wyoming Field Office, Cheyenne, Wyoming. 1997. National Wetlands Inventory – A System for Mapping Riparian Areas in the Western United States. Washington, D.C. 2002. Mountain Plover Survey Guidelines. U.S. Fish and Wildlife Service, March 2002. 7 pp. 2003. Memorandum regarding scoping comments for the Jonah Infill Drilling Project from Jodi L. Bush, Acting Field Supervisor, U.S. Fish and Wildlife Service, Wyoming Field Office, Chevenne, to Priscilla Mecham, Field Manager, Bureau of Land Management, Pinedale Field Office, Pinedale, Wyoming, dated May 9, 2003. ES-6141/W.02/ WY7064. 2004. Letter to Interested Party from Brian T. Kelly, Field Supervisor, Wyoming Field Office. U.S. Department of the Interior, Fish and Wildlife Service, Cheyenne, Wyoming. ES-61411/BFF/wY7746. 3 pp. + attach. 2005a U.S. Census Bureau, Population Division Table 1: Annual Estimates of the Population for Counties of Wyoming: April 1, 2000 to July 1, 2004 (CO-EST2004-01-56) Release Date. April 14, 2005 http://www.census.gov/popest/counties/>. Accessed October 14, 2005 2005b U.S. Census Bureau, Population Division Table 4: Annual Estimates of the Population for Incorporated Places in Wyoming, Listed Alphabetically: April 1, 2000 to 2004 (SUB-EST 2004-04-56). Release Date. June http://www.census.gov/popest/cities/. Accessed October 14, 2005 2005c. U.S. Census Bureau Population Division, Interim State Population Projections, http://www.census.gov/population/www/projections/popproj.html. Accessed October 18, 2005. 2005d. Endangered and Threatened Wildlife and Plants; 12-month finding for Petitions to List the Greater Sage-grouse as Threatened or Endangered; Proposed Rule. Federal Register 70:2244–2282.

U.S. Department of the Interior. 2004. Environmental Quality Programs Part 516: National

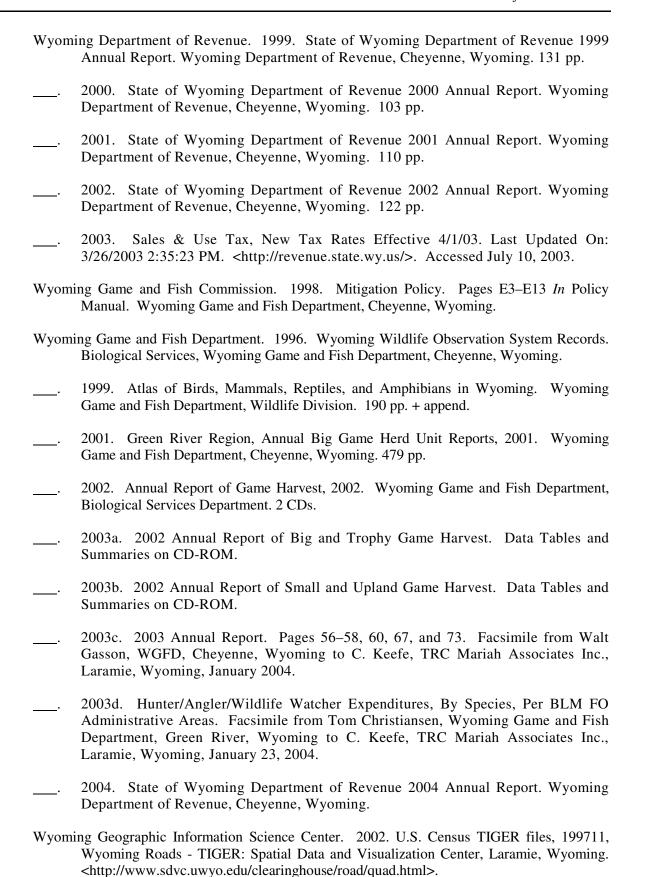
- Vlcek, D.T. 1997a. Jonah/Pinedale Anticline Gas Field Research Design-An Archaic Laboratory. Draft Manuscript. Bureau of Land Management, Pinedale Field Office, Pinedale, Wyoming.
- \_\_\_\_\_. 1997b. McKean or Not McKean...Is That the Question? Paper presented at the Third Biennial Rocky Mountain Anthropological Conference, Bozeman, Montana. Ms on file, Bureau of Land Management, Pinedale Field Office, Pinedale, Wyoming.
- Wakkinen, W.L. 1990. Nest Site Characteristics and Spring-Summer Movements of Migratory Sage Grouse in Southeastern Idaho. Thesis, University of Idaho, Moscow, Idaho.
- Welder, G.E. 1968. Groundwater Reconnaissance of the Green River Basin, Southeastern Wyoming. U.S. Geological Survey Hydrologic Investigations. Atlas HA-290. 5 pp.+ 2 sheets.
- Weller, C., J. Thompson, P. Morton, and G. Aplet. 2002. Fragmenting Our Lands: The Ecological Footprint from Oil and Gas Development. A Spatial Analysis of a Wyoming Gas Field. The Wilderness Society. 24 pp.
- Western EcoSystems Technology Inc. 2003. An Evaluation of the 1988 BLM Pinedale Resource Management Plan, 2000 BLM Pinedale Anticline Final EIS and Recommendations for the Current Revision of the Pinedale Resource Management Plan, January 22, 2003. Prepared for Peter Aengst, The Wilderness Society, Bozeman, Montana, Kelly Matheson, The Wyoming Outdoor Council, Lander, Wyoming, and Scot Groene, The Greater Yellowstone Coalition, Jackson, Wyoming, by Western EcoSystems Technology Inc., Cheyenne, Wyoming. 57 pp.
- Western Regional Climate Center. 2004. Climate and Weather Information, Kemmerer, Wyoming. Online, Western Regional Climate Center. <a href="http://www.wrcc.dir.edu">http://www.wrcc.dir.edu</a>>.
- Wetlands Training Institute, Inc. 1995. Field Guide for Wetland Delineation. 1987 Corps of Engineers Manual. Poolesville, Maryland. WTI 95-3. 143 pp.
- Wheeler, C.W., G.S. Firebaugh, W.L. Shields, and E.K. Wade. 1986. 5500 Years on the Great Plains-Great Basin Frontier: An Excavation of Sites in Section 14. Western Cultural Resources Management, Inc., Fort Collins, Colorado.
- Wilderness Society. 2002. Fragmenting Our Lands: The Ecological Footprint from Oil and Gas Development. 24 pp.
- Wyoming Attorney General. 1999. Uniform Crime Reporting Division of Criminal Investigation Crime In Wyoming 1999 Annual Report. http://attorneygeneral.state.wy.us/dci/index.html. Accessed October 22, 2005.
- \_\_\_\_\_. 2000. Uniform Crime Reporting Division of Criminal Investigation Crime In Wyoming 2000 Annual Report. http://attorneygeneral.state.wy.us/dci/index.html. Accessed October 22, 2005.
- \_\_\_\_\_. 2001. Uniform Crime Reporting Division of Criminal Investigation Crime In Wyoming 2001 Annual Report. http://attorneygeneral.state.wy.us/dci/index.html. Accessed October 22, 2005.





Wyoming Department of Employment, Research, and Planning. 2003. Tables 8, 83, 86, and 89. In ES-202 Report (Second Run date: September 2003). Preliminary Wyoming Statewide Employing Units, Employment, and Wages by NAICS Sector, First Quarter Prepared Nancy Brennan, 09/09/2003. <a href="http://doe.state.wy.us/lmi/03Q1\_202/toc.htm">http://doe.state.wy.us/lmi/03Q1\_202/toc.htm</a>. Accessed February 25, 2004. Wyoming Department of Environmental Quality. 1990. Water Quality Rules and Regulations. Chapter I. Wyoming Department of Environmental Quality, Water Quality Division. 87 pp. 1993. Wyoming Air Quality Standards and Regulations, including revisions through 1993. Cheyenne, Wyoming. 2001. Oil and Gas Production Facilities Chapter 6, Section 2 Permitting Guidance, Wyoming Department of Environmental Quality-Air Quality Division. June 1997 with revisions through August 2001. 2003. Section 303(2) Data Files. <a href="http://deq.state.wy.us/wqd/downloads/events/2-2227-2003">http://deq.state.wy.us/wqd/downloads/events/2-2227-2003</a>. doc.pdf>. Accessed December 2003. 2004. Letter from John Corra, Director, Wyoming Department of Environmental Quality, to Prill Mecham, Pinedale Field Office Manager, U.S. Bureau of Land Management, Dated October 14, 2004. 2005. Letter from John Corra, Director, Wyoming Department of Environmental Quality, to Don Simpson, Deputy State Director, Wyoming State Office, U.S. Bureau of Land Management. Dated March 9, 2005. Wyoming Department of Environmental Quality, Air Quality Division. 2003. Wyoming's Long Term Strategy for Visibility Protection 2003 Review Report - Appendix E, Visibility Monitoring Data Assessment. Wyoming Department of Environmental Quality, Air Quality Division. May 29, 2003. Wyoming Department of Environmental Quality, Land Quality Division. 1981. Guideline No. 1, Topsoil and Overburden. J.K.W. and D.F./January 1981. 34 pp. Wyoming Department of Environmental Quality, Water Quality Division. 1993. Water Quality Rules and Regulations. Chapter I. Wyoming Department of Environmental Quality, Water Quality Division. 87 pp. 2001. Water Quality Division. Water Quality Division Surface Water Standards. <a href="http://deq.state.wy.us/wqd/surface">http://deq.state.wy.us/wqd/surface</a> standards>. 2004. Wyoming's 2004 305(b) State Water Quality Assessment Report and 2004 303(d) List of Waters Requiring TMDLs. June 2004. Wyoming Department of Environmental Quality, Water Quality Division. <a href="http://deq.state.wy.us/wdeq/watershed/">http://deq.state.wy.us/wdeq/watershed/</a> index.asp>. Accessed December 21, 2004.

Wyoming Department of Revenue. 1998. State of Wyoming Department of Revenue 1998 Annual Report. Wyoming Department of Revenue, Cheyenne, Wyoming. 131 pp.



- Wyoming Geographic Information Science Center. 2003a. Surface and Bedrock Geology Files and Geologic Hazards Data. Spatial Data and Visualization Center, Laramie, Wyoming. Accessed October, 2003, <www.sdvc.uwyo.edu/clearinghouse>. 2003b. Analysis, Wyoming Gap, 1996, Hydrography and Land Cover for Wyoming: Spatial Data and Visualization Center, Laramie, Wyoming. Accessed December 2003. <a href="http://www.sdvc.uwyo.edu/24k/hydro100.html">http://www.sdvc.uwyo.edu/24k/hydro100.html</a> and <a href="http://www.sdvc.uwyo.edu/24k/hydro100.html">ht sdvc.uwyo.edu/24k/landcov.html>. 2003c. Watersheds: 5th and 6<sup>th</sup> Level Hydrologic Unit Boundaries for Wyoming. Wyoming Watershed Boundary Dataset Edition 1. Wyoming Geologic Information Science Center. University of Wyoming, Laramie. <a href="http://www.wygisc.uwyo.edu/">http://www.wygisc.uwyo.edu/</a> clearinghouse/>. Accessed October 2003. Wyoming Housing Database Partnership. 2003. A Profile of Wyoming Demographics, Economics, and Housing Semiannual Report, Ending June 30, 2003, Final Report. August 28, 2003. Prepared by Western Economic Services, LLC, Portland Oregon. 2005. A Profile of Wyoming Demographics, Economics and Housing Semiannual Report, Ending June 30, 2005, Final Report. August 29, 2005. Prepared by Western Portland Economic Services, LLC, Oregon. http://www.wyomingcda. com/PDFfiles/ProfileJune05\_Link.pdf. Accessed October 14, 2005. Wyoming Natural Diversity Database. 2003. August, 2003 Data Compilation for the Proposed Jonah Infill Drilling Project. Unpublished report. WYNDD, University of Wyoming, Laramie, Wyoming. Wyoming Office of State Lands and Investments. 2002. Annual Report for Fiscal Year Ending June 30, 2002. Office of State Lands and Investments, Cheyenne, Wyoming. 49 pp. Wyoming Oil and Gas Conservation Commission. 2003. Multiple Data Files. <a href="http://">http://</a> wogcc.state.wy.us>. Accessed December 2003. Multiple Data Files. <a href="http://wogcc.state.wy.us">http://wogcc.state.wy.us</a>. Accessed March and October 2004.

**Personal Communications** 

Bain, Frank. Geologist, Bureau of Land Management, Pinedale Field Office. November 2003.

Wyoming State Land Use Commission. 1979. Wyoming State Land Use Plan. 180 pp.

Wyoming State Engineer's Office. 2005. Water Rights Database. <a href="http://seo.state.wy.us/wrdb/">http://seo.state.wy.us/wrdb/</a>

Brown, Vickie. Big Piney Town Clerk. May 20, 2004.

index.aspx>. Accessed November 10, 2005.

Caplan, Susan. Air Quality Specialist, Bureau of Land Management, Wyoming State Office, Cheyenne. December 2004.

- Case, Jim. Wyoming Geological Survey. October 1996.
- Clause, Dean. Biologist, Wyoming Game and Fish Department. December 2004.
- Doncaster, Dennis. Water Resources Specialist, Bureau of Land Management, Rock Springs Field Office. November 2003.
- Hudson, Martin. Recreation Specialist, Bureau of Land Management, Pinedale Field Office. October 20 and October 26, 2005.
- Langford, Mary. Sublette County Clerk. May 20, 2004.
- Saxton, Jeness. 2005. Sublette County Assessor's Office, email correspondence. November 9, 2005.
- Svalberg, Terry. Air Quality Specialist, U.S. Forest Service, Pinedale Ranger District. January 2005.
- Yurek, Christie. Validation Supervisor, Wyoming Department of Revenue, Administrative Services Division). July 8, 2003.