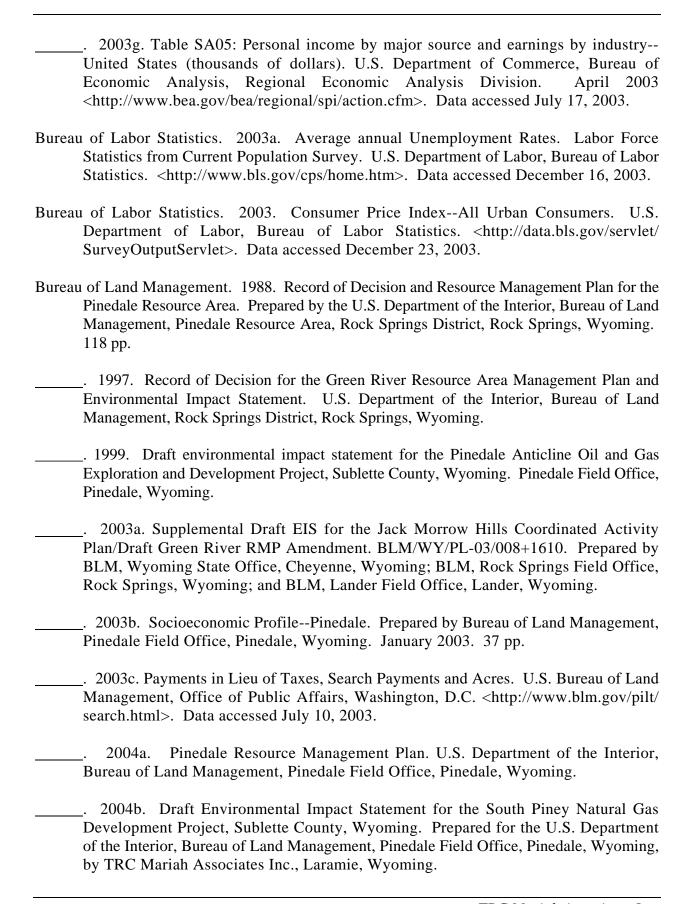
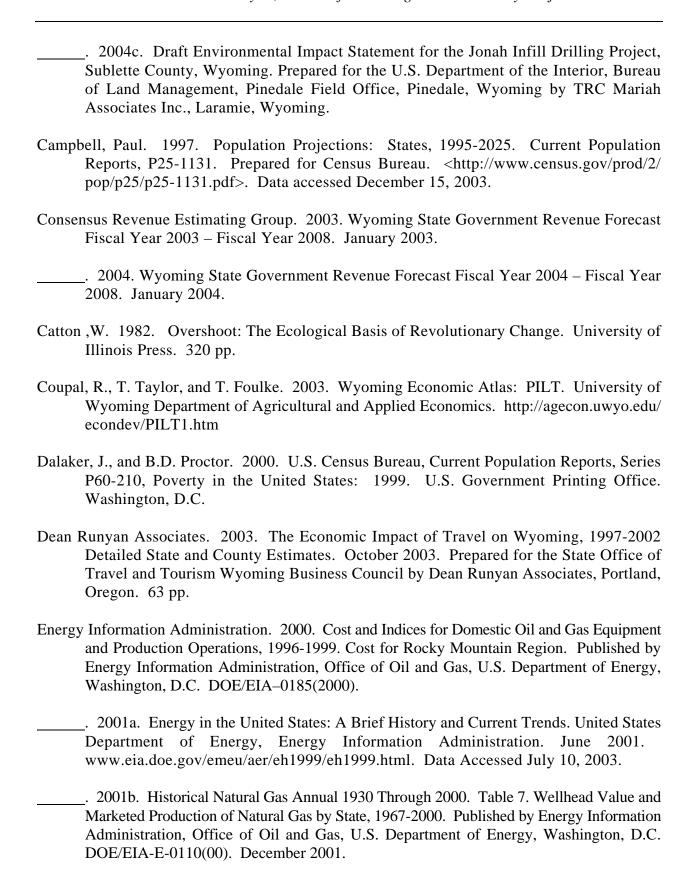
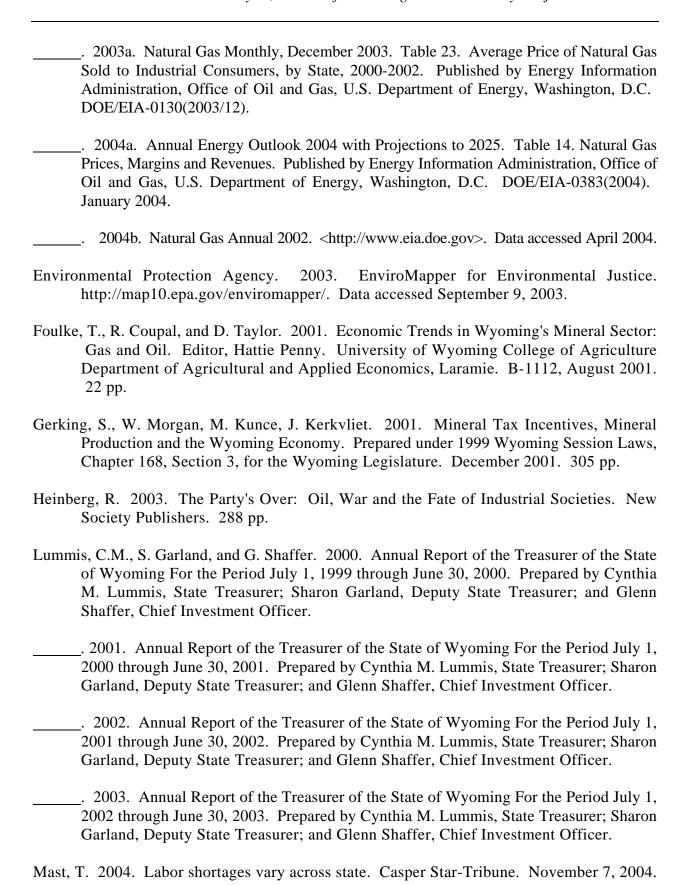
10.0 REFERENCES

- Blevins, A., K. Jensen, M. Coburn, and S. Utz. 2004. Executive Summary. *In* Social and Economic Impact Assessment of Oil and Gas Development in Sublette and Sweetwater Counties. Prepared for Shell Exploration and Production Company by University of Wyoming, Department of Sociology, Laramie.
- Bureau of Economic Analysis. 2002. Regional Accounts Data, Local Area Personal Income, Regional Economic Information System. Table CA34 Average Wage per Job, Wyoming (dollars). http://www.bea.doc.gov/bea/regional/reis. December 2002. Data accessed June 19, 2003.
- ______. 2003a. Regional Accounts Data, Local Area Personal Income, Regional Economic Information System. Tables CA05(SIC) and SA1-3. Personal Income by Major Source and Earnings by Industry. May 2003. http://www.bea.doc.gov/bea/regional/reis>. Data accessed December 15, 2003.
- . 2003b. Personal Dividend Income, Personal Interest Income, and Rental Income of Persons. http://www.bea.doc.gov/bea/regional/articles/lapi2001/pdf/dir.pdf, May 6, 2003. Data accessed December 15, 2003.
- _______. 2003c. Regional Accounts Data, Local Area Personal Income, Regional Economic Information System. Table CA25 Total full-time and part-time employment by industry. U.S. Department of Commerce, Bureau of Economic Analysis, Regional Economic Analysis Division. May 2003. http://www.bea.doc.gov/bea/regional/reis. Data accessed June 19, 2003.
- ______. 2003d. Regional Accounts Data, Local Area Personal Income, Regional Economic Information System. Table C1-3 Per capita personal income. May 2003. http://www.bea.doc.gov/bea/regional/reis. Data accessed June 19, 2003.
 - _____. 2003e. Regional Accounts Data, Local Area Personal Income, Regional Economic Information System. Table CA25 Total full-time and part-time employment by industry--Wyoming (number of jobs). May 2003. http://www.bea.doc.gov/bea/regional/reis. Data accessed June 23, 2003.
- . 2003f. Gross State Product (GSP), for states and regions in current-dollar GSP and real chained-dollar GSP, and GSP by industry, for 1977–2001 (annual). U.S. Department of Commerce, Bureau of Economic Analysis, Regional Economic Analysis Division -- May 2003. http://www.bea.gov/bea/regional/gsp/. Data accessed July 8, 2003.
- ______. 2003f. Employee Compensation for Wyoming. U.S. Department of Commerce, Bureau of Economic Analysis, Regional Economic Analysis Division -- May 2003. http://www.bea.gov/bea/regional/gsp/. Data accessed July 14, 2003.







- Minnesota IMPLAN Group, Inc. 2000. Users Guide. IMPLAN Professional[®], Version 2.0 Social Accounting and Impact Analysis Software, 2nd Edition, June 2000. Minnesota IMPLAN Group, Inc. Stillwater, Minnesota. 418 pp.
- National Agriculture Statistical Service. 1999. 1997 Census of Agriculture Volume 1: Part 50,
 Chapter 2, Wyoming County-Level Data. Table 1: County Summary Highlights. AC97-A-51. U.S. Department of Agriculture, National Agriculture Statistical Service, Washington, D.C. March 1999.
- National Center for Education Statistics. 2003. Common Core of Data, America's Public Schools. Data obtained from "Build a Table" http://nces.ed.gov/ccd/bat/index.asp. Data accessed July 3, 2003.
- National Energy Technology Laboratory. 2003. Strategic Planning & Policy Support, Policy Support Environmental Drivers. Prepared by the U.S. Department of Energy, National Energy Technology Laboratory, Strategic Center for Natural Gas. July 18, 2003. http://www.netl.doe.gov/scng/. Data accessed July 23, 2003.
- Office of Management and Budget. 1987. 1987 Standard Industrial Classification Manual. Office of Management and Budget. Washington, D.C.
- ______. 2004. Memorandum for the Heads of Departments and Agencies, 2004 Discount Rates for OMB Circular No. A-94. M-04-06, Office of Management and Budget, February 13, 2004.
- Pinedale Online. 2002. http://pinedaleonline.com. Designed and maintained by Wind River Web Services and Office Outlet in Pinedale, Wyoming. Data accessed January 2, 2003.
- Royster, W. 2004. Growth strains social services. Casper Star-Tribune. November 7, 2004.
- Schlumberger Oil Field Services Companies. 2003. Scoping Comment Letter. Letter to Bureau of Land Management, Pinedale Field Office, Pinedale, Wyoming from James Stewart, General Manager, U.S. Land Western Region, Schlumberger Oil Field Services Company, Greenwood Village, Colorado. April 25, 2003. 4 pp.
- Sonoran Institute. 2003. Economic Profile System. Sonoran Institute, Northwest Office, Bozeman, Montana.
- Sublette.Com. 2001. http://www.sublette.com. Designed and maintained by Wind River Web Services and Office Outlet in Pinedale, Wyoming. Data accessed January 2, 2003.
- Sublette County Board of Commissioners and Sublette County Planning Commission. 2003. Sublette County Comprehensive Plan: County Vision, Goals and Policies

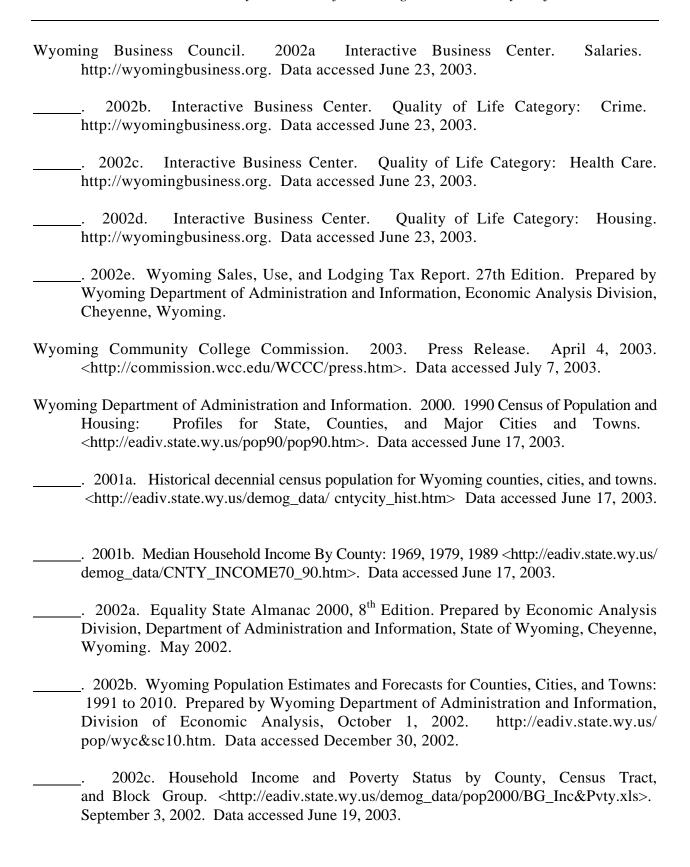
- Sublette County Sheriff's Department. 2002. http://www.sublette.com/government/sheriff. Data accessed January 2, 2003.
- Taylor, D.T., and S. Lieske. 2002. Population Change in Wyoming, 1990-2000. Wyoming Open Spaces Research Group. B-1121, April 2002.
- Tax Reform 2000 Committee. 1999. Building Wyoming's Tax Structure for the 21st Century, Report of the State of Wyoming Tax Reform 2000 Committee, June 1999. Presented to Honorable Jim Geringer, Governor, State of Wyoming; Honorable Jim Twiford, President, Wyoming State Senate; and Honorable Eli D. Bebout, Speaker of the House, Wyoming House of Representatives.
- TRC Mariah Associates Inc. 2003. Final Socioeconomic Analysis Protocol for the Jonah Infill Drilling Project Environmental Impact Statement. Prepared for Bureau of Land Management, Wyoming State Office, Cheyenne, Wyoming; Bureau of Land Management Pinedale Field Office, Pinedale, Wyoming, and Jonah Infill Drilling Project Operators by TRC Mariah Associates Inc., Laramie, Wyoming. 17 pp.
- University of Wyoming, College of Agriculture, Cooperative Extension Service, Agricultural Economics Department. 1997. Southwest Wyoming Resource Evaluation Socio/Economic Evaluation (SWREE), Final Report, Parts I and II. Prepared for Bureau of Land Management, Wyoming State Office, Cheyenne, Wyoming, by the University of Wyoming, College of Agriculture, Cooperative Extension Service, Agricultural Economics Department.
- ______. 2003. Jack Morrow Hills Coordinated Activity Plan: Economic Analysis. Summary of an analysis of the regional economic effects on Southwest Wyoming associated with the resource use alternatives for the Jack Morrow Hills Coordinated Activity Plan and follow-up to the Southwest Wyoming Resource Evaluation, Socio/Economic Evaluation (1997). Prepared for the Bureau of Land Management, Wyoming State Office, Cheyenne, Wyoming, by the University of Wyoming, College of Agriculture, Cooperative Extension Service, Agricultural Economics Department. http://agecon.uwyo.edu/econdev/PubStorage/JMHCAP.pdf Report accessed October 21, 2003.
- . 2004. Summary of an analysis of the regional economic effects on Southwest Wyoming associated with the resource use alternatives for the Pinedale Resource Management Plan and follow-up to the Southwest Wyoming Resource Evaluation, Socio/Economic Evaluation. Prepared for the BLM Wyoming State Office; BLM Pinedale Field Office; and State of Wyoming, Wyoming Business Council, by the University of Wyoming, College of Agriculture, Cooperative Extension Service, Agricultural Economics Department.

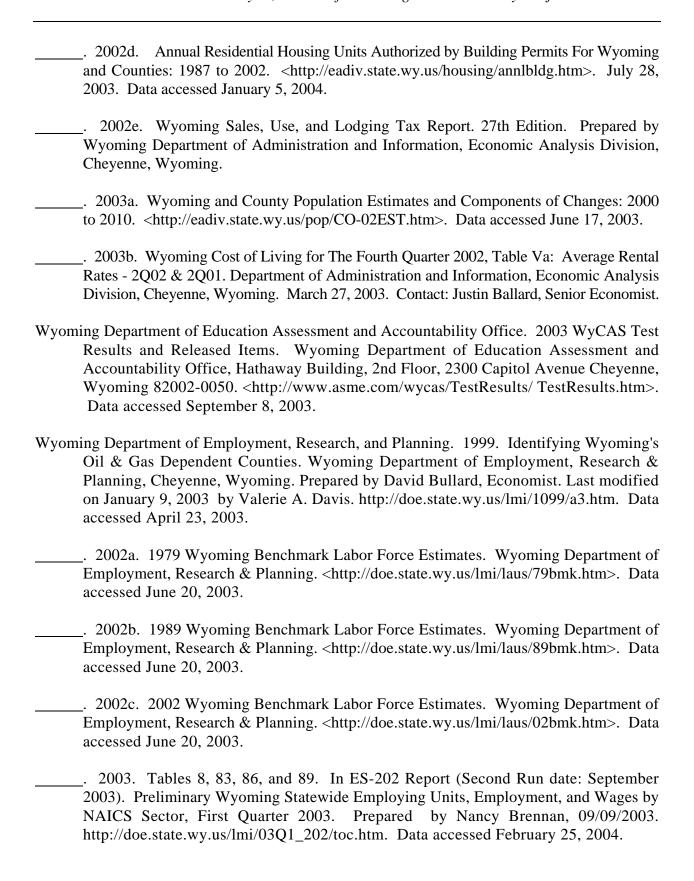
- U.S. Census Bureau. 1981. U.S. Census Bureau 1980 Census of Population and Housing. Table 080A: Median Household Income in 1979. U.S. Census Bureau, Washington, D.C. . 1990. U.S. Census Bureau 1990 Census of Population and Housing. Table 080A: Median Household Income in 1989. www.factfinder.gov. Data accessed June 20, 2003. 2000a. State and County QuickFacts. www.census.gov. Last Revised: Friday, 24-Sep-2002 11:19:39 EDT. Data accessed December 26, 2002. U.S. Census Bureau 1990 Census of Population and Housing (http://factfinder.census.gov). Data accessed December 26, 2002. . 2000c. American Fact Finder, Census 2000 Quick Tables. DP-3: Profile of Selected Economic Characteristics: 2000. http://factfinder.census.gov. Data accessed January 2, 2003. . 2000d. American Fact Finder, Census 2000 Detailed Tables. P-5: Urban and Rural Population (Total Population) (Final National File Only): 2000. http://factfinder.census.gov. Data accessed April 24, 2003. _. 2000e. American Fact Finder, Census 2000 Detailed Tables. P-8: Sex by Age. http://factfinder.census.gov. Data accessed June 18, 2003. . 2000f. American Fact Finder, Census 2000 Detailed Tables. P-41. Age By Types Of Disability For The Civilian Noninstitutionalized Population 5 Years And Over With Disabilities. http://factfinder.census.gov. Data accessed June 19, 2003. . 2003. Source: U.S. Census Bureau, Current Population Survey, 2003 Annual Social Supplement. and Economic http://www.census.gov/hhes/poverty/threshld/thresh02.html. Last revised October 14, 2003. Data accessed January 25, 2004. U.S. Department of Energy, Energy Information System. 2000. Wyoming State Data: Natural Gas Summary. 2000. http://www.eia.doe.gov/pub/oil_gas/natural_gas/data_
- Workman, J.P. 1986. Range Economics. McMillan Publishing, Inc. New York, New York.

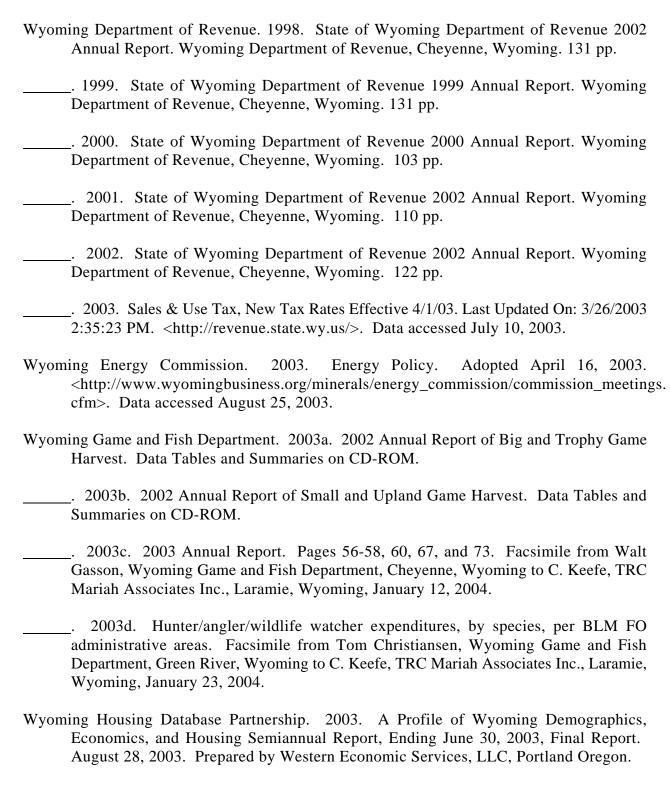
publications/natural_gas_annual/current/pdf/table_092.pdf. Data accessed January 23,

Wyoming Agricultural Statistics Service. 2003. Wyoming Agricultural Statistics 2003. Issued cooperatively by the Wyoming Business Council; University of Wyoming, College of Agriculture, Agricultural Experiment Station, and Department of Agricultural and Applied Economics; and U.S. Department of Agriculture, National Agricultural Statistics Service. Wyoming Agricultural Statistics Service, Cheyenne, Wyoming.

2003.







Wyoming Office of State Lands and Investments. 2002. Annual Report for Fiscal Year Ending June 30, 2002. Office of State Lands and Investments, Cheyenne, Wyoming. 49 pp.

Wyoming State Land Use Commission. 1979. Wyoming State Land Use Plan. 180 pp.

Wyoming Recreation Commission. 1987. Bairoil survey of regional recreation monitoring program, summary results. Cheyenne, Wyoming.

