
An Inconvenient Park: Urban Development and Resource Protection at Kaloko-Honokohau NHP

"to provide a center for the **preservation**, **interpretation** and **perpetuation** of traditional native Hawaiian activities and culture"



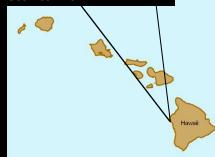
Kaloko-Honokohau National Historical Park

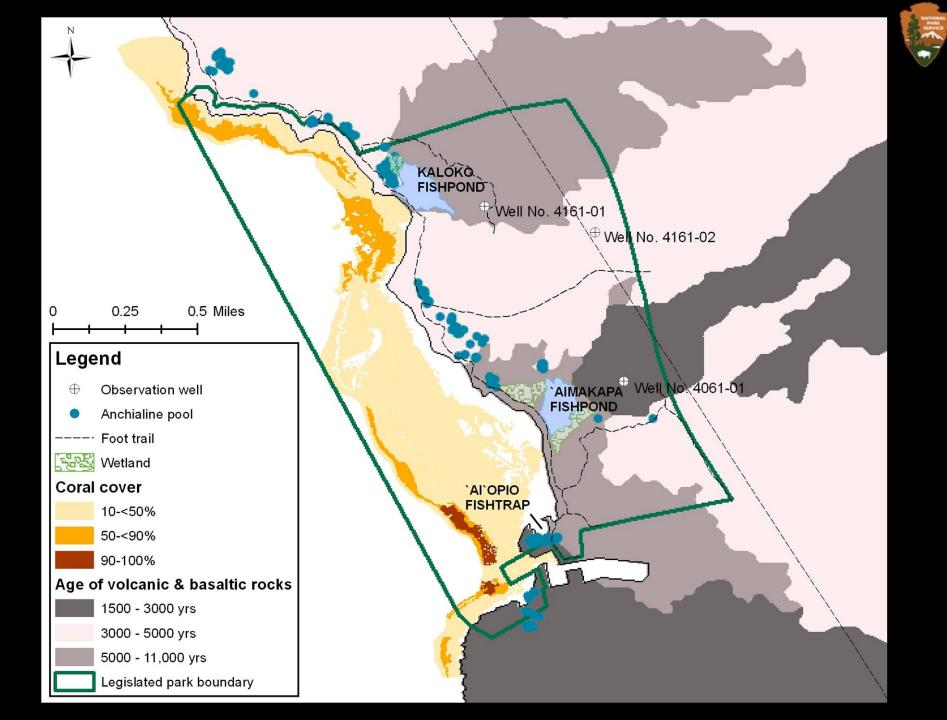


- Setting
 - 481 authorized total hectares (217 ha marine waters)
 - Four Ahupua`a (land divisions)
- Extensive Cultural Resources
- Natural Resources
 - Coastal terrestrial & marine habitats
 - Two ancient Hawaiian Fishponds, wetlands
 - Anchialine pool habitat
 - Endemic & indigenous biota 16 threatened, endangered and candidate species



Kaloko-Honokōhau National Historical Park





Groundwater Discharge to Ocean

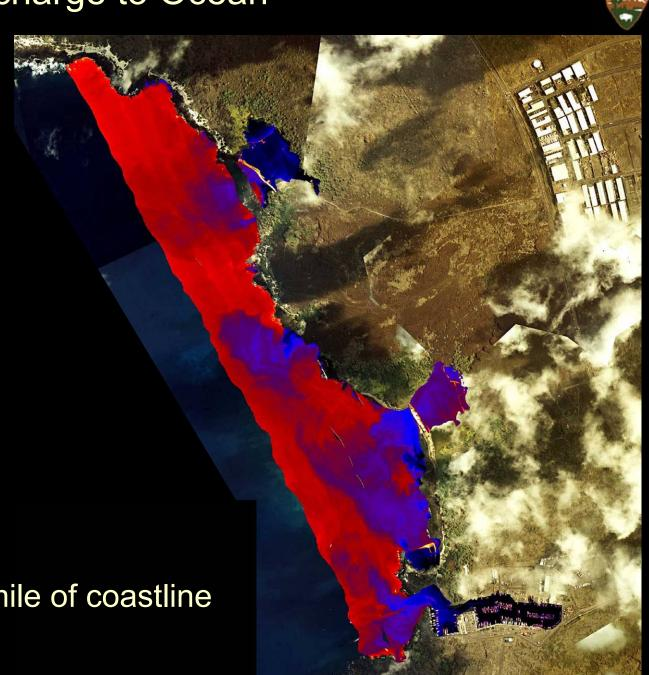


2005 Thermal Infrared Image, A. Johnson, UH Manoa

Red = Warm, Salty
Ocean Water

Blue = Cold, Fresher Groundwater Input

≈ 3 Mgal/day per mile of coastline



Anchialine Pools



Opae `ula (*Metabetaus lohena* and *Halocardinia rubra*)




orange-black damselfly, Megalagrion xanthomelas











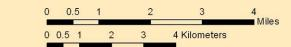
Land Use Districts State of Hawaii



1978 2008







Kaloko-Honokohau National Historical Park

State of Hawaii Land Use Districts

Current Petition to change to Urban

Agriculture


Conservation

Urban



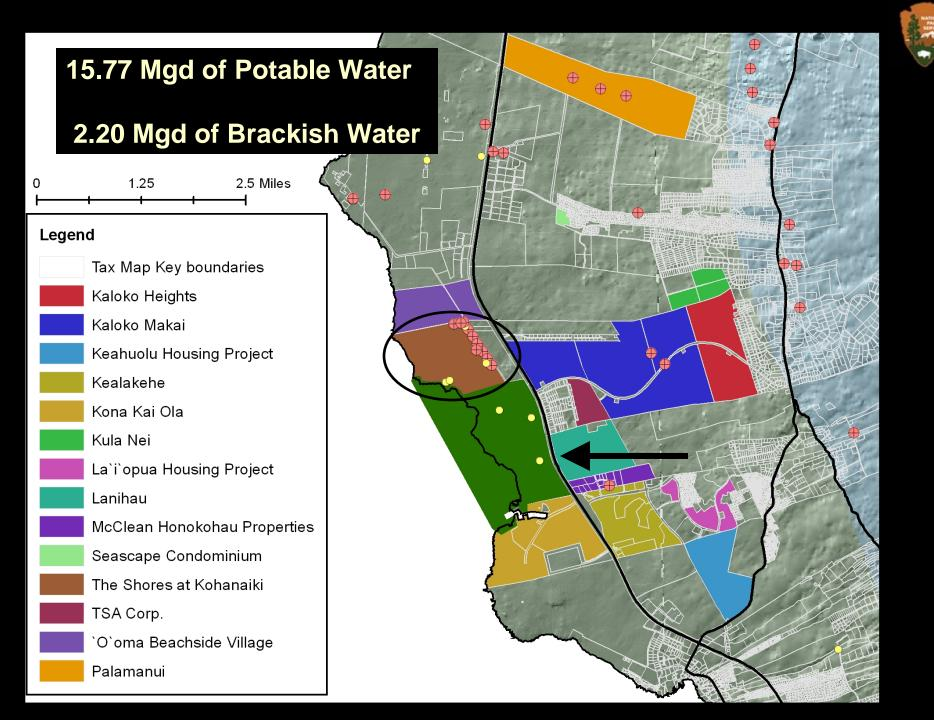
Land Development: Resource use/change





National Park: natural and cultural resource protection





Water Quality: Non-Point Source Pollution



















National Park: natural and cultural resource protection

Nonpoint Source Pollution: Participation in administrative proceedings.



Land Use Commission

- Light Industrial Park. (2001)
 - 13 hearings, >100 exhibits
 - 23 protective conditions
 Stormwater; Wastewater;
 Pollution prevention
- Stipulated agreements
 - Mixed Industrial Park (2002)
 - Light Industrial Park (2002)
 - Residential (2007)
- Intent to intervene
 - Commercial/Residential (2007)
 - Commercial/Residential (2008)

Hawaii County Council (2002)

- Pilot storm drain program for roadways in Kaloko-Honokohau region
- Storm drain filtration devices
- Potentially include other developments



Basal Aquifer Water Withdrawal: administrative proceedings, working group.

Kaloko Fishpond

- Commission on Water Resources Management
 - Well Construction and Pump Installation Permits
- County of Hawaii Planning Department
 - Special Management Area Permit
- Department of Health
 - Underground Injection Control Permit
- Working Group of Stakeholders
 - Raise awareness of potential impacts; Cooperate on resource protection; Collaborate on data sharing and developing tools to evaluate sustainability
 Shores at Koha

Park Boundary Shores at Kohanaiki 2.2 Mgd for irrigation 8 production wells 1 injection well

Positive Results

- Raise awareness of resources & ecosystem needs
- Protective conditions and standards - monitoring, testing
- Conditions binding on landowner



Limitations



- Only immediate area protected
- Large time and resource investment, incl. length of time to decision
- Only new developments, new wells
- No effective enforcement mechanism
- Singular actions, Incremental and sporadic, development by development, well by well; cumulative effects not considered

