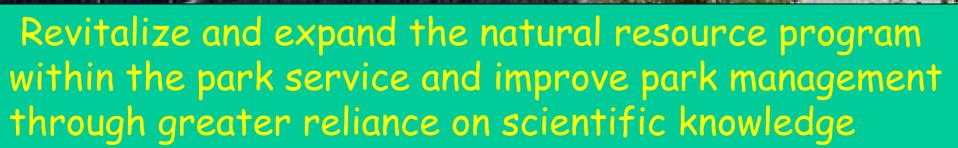
# Crown of the Continent Research Learning Center

Leigh Welling, Director Sallie Hejl, Resource Education Specialist Billie Thomas, Administrative Assistant

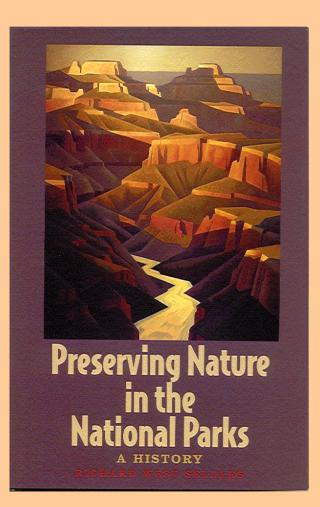
# Natural Resource Challenge



# NPS Natural Resource Challenge Science for Parks - Parks for Science

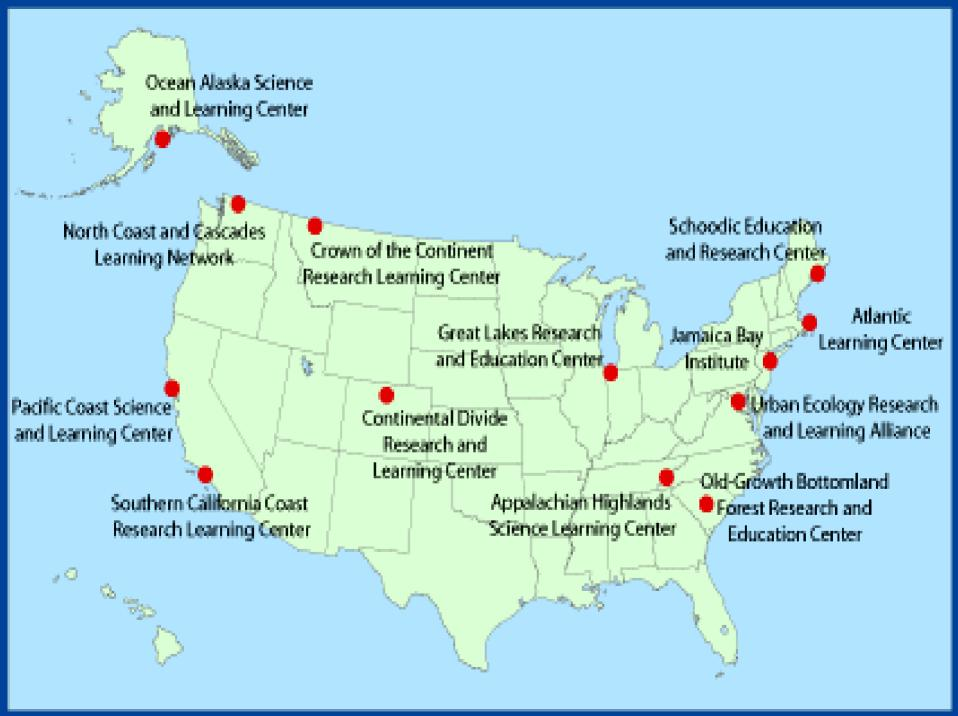
- Add natural resource stewardship to NPS visitor services capability
- Learn what is in parks (inventories), and monitor the vital signs of natural systems
- Engage the scientific community and the public, and facilitate their inquiries
  - Share the information widely

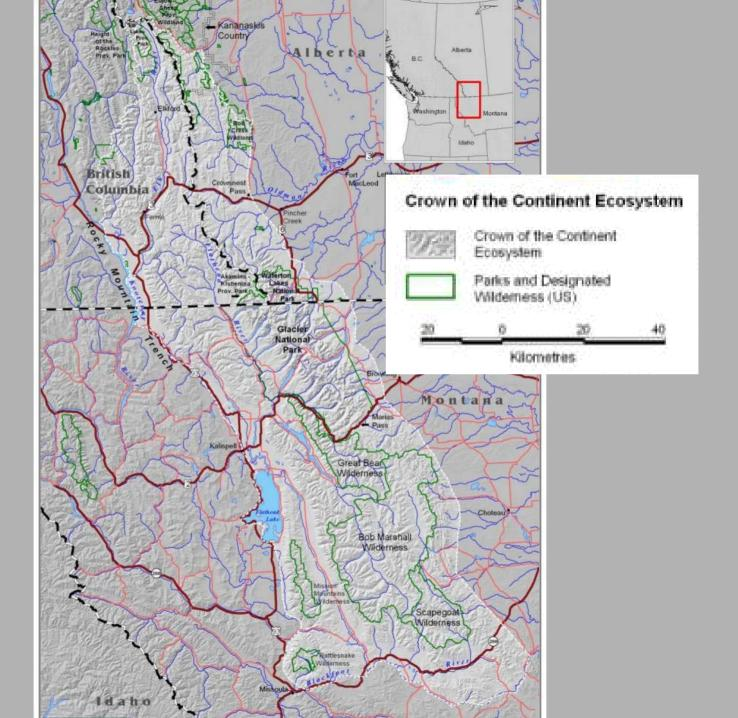
# Natural Resource Challenge: The Beginning



- Stimulated in late 1997 by Richard Sellar's book publication & deliberations of NPS Director with Leadership Council
- NPS undertook a lengthy internal "conversation" about our future...









# Crown of the Continent Research Learning Center

### **Mission:**

To facilitate inquiry and learning in and about the Crown of the Continent Ecosystem toward assisting communities in making informed decisions and enhancing stewardship of the region's cultural and natural resources

Attract and facilitate research in the park

Support science-informed management decisions

**Provide education and outreach on research results** 

### CCRLC Roundtable May 28, 2003

Discussed objectives and priorities for the newly established Learning Center

Overarching theme: Beterntrufic anthony anthony Schange among park staff, research scientists, educators, and the public.

Outcome: The Learning Conter can and abouild provide a forum for communication and a means for building support toward Exotion Specificatel sustainability and stewardship.

- Biodiversity monitoring
- Climate/climate change
- Bridge
  Recreational impacts of mix ildlife
- Cultural issues help strengthen relationship between park and tribes Disseminate

# **Research Facilitation**





### Natural Resources – some current issues

- Habitat use scale and connectivity; where are important corridors outside park?
- How does landscape scale change outside park boundaries affect the park ecosystem?
- Exotic species what are the biggest threats and how do we most effectively deal with them?

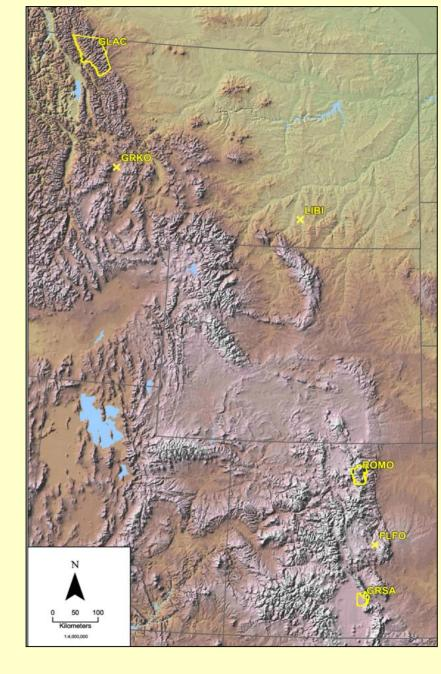
d how?

Watersheds – is the timing and amount of available fresh water changing

Scientific input to resource issues is vital to making informed decisions!

### Rocky Mountain Network (ROMN) Six diverse parks in MT and CO

- "Mountain Parks"
  - Glacier NP
  - Rocky Mountain NP
  - Great Sand Dunes NPr
- "Paleo Park"
  - Florissant Fossil Beds NM
- "Cultural Parks" (cultural and natural resources inseparable)
  - Grant-Kohrs Ranch NHS
  - Little Bighorn Battlefield NHS



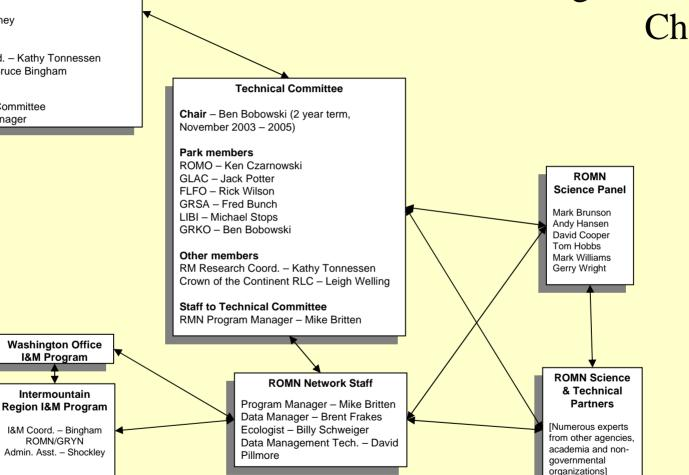
### Board of Directors

Chair - Vaughn Baker (2 yrs) Park members GLAC - Leo Marnell ROMO - Vaughn Baker GRKO – Ben Bobowski LIBI - Michael Stops FLFO - Rick Wilson GRSA - Steve Chanev

#### Other members

RM Research Coord. - Kathy Tonnessen IMR I&M Coord. - Bruce Bingham

Staff to BoD Chair of Technical Committee **ROMN Program Manager** 




### **ROMN** Organization Chart

# NPS I&M Monitoring Goals

- 1. Determine status and trends in selected indicators of the condition of park ecosystems to allow managers to make better-informed decisions and to work more effectively with other agencies and individuals for the benefit of park resources
- 2. Provide early warning of abnormal conditions of selected resources to help develop effective mitigation measures and reduce costs of management
- 3. Provide data to better understand the dynamic nature and condition of park ecosystems and to provide reference points for comparisons with other, altered environments
- 4. Provide data to meet certain legal and Congressional mandates related to natural resource protection and visitor enjoyment
- 5. Provide a means of measuring progress towards performance goals

# Vital Signs Monitoring

- A Healthy Ecosystem.....
- Has all its parts
- Has no extra parts
- Responds normally to disturbance
- Is resilient, resists alien invasions



# **ROMN** Planning Schedule

- October 2004 Phase I
  - Background information/data mining
  - Conceptual Ecosystem Models
- October 2005 Phase II
  - Objectives for "candidate Vital Signs"
  - Select suite of Vital Signs to monitor
- December 2006 Phase III
  - Draft of full VS Monitoring Plan
    - Vital Signs
    - Sample Design
    - Field Protocols
    - Data Management Plan
    - Implementation Plan
- October 2007 Final VS Monitoring Plan
- FY 2008 implement monitoring


# The Land Ethic

• "A thing is right when it tends to preserve the integrity, stability, and beauty of the biotic community. It is wrong when it tends otherwise."

- Aldo Leopold, 1949 A Sand County Almanac

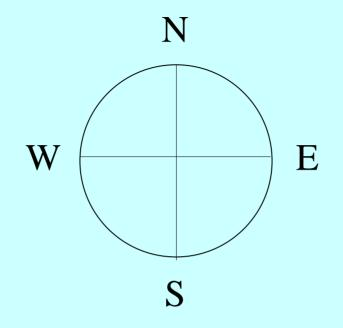
# Cultural Resources

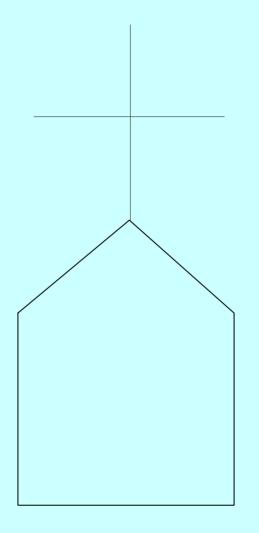
Interdisciplinary approach to programs → demonstrate connectivity between natural and cultural landscapes



# 2 6

# = 8









The land, the sky, and all that is within them – the landscape – includes human beings...

...and the interrelationships between them are complex and fragile

# Ethnographic Study of Chief Mountain

Gathering Ethnographic Data

Historical Listing of Chief Mountain

Spatial Visualization of the Landscape

# Build and strengthen partnerships

### Internal to NPS

- I&M Technical Committee
- National RLC Advisory Council
- CESU Cluster and National meetings
- CFP Zion


### External to NPS

- Write proposals
- Science meetings
- Programmatic reviews
- Various Consortia and other Partnerships

### Housing for Researchers: CCRLC CROWN OF THE CONTINENT Residence



### RESEARCH LEARNING CENTER



- · One key per group (unless staying an extended period of time)
- · Keep residence locked

act person

s. Administrat

998 Phone: I

- · Be respectful of noise level; some residents have very early hours
- · Be considerate of work/study atmosphere
- · Wash dishes after each use
- · Clean up after yourself; empty trash as needed
- · Washing Machine & Dryer available for personal laundry (located in basement)
- · Use calling cards for long distance calls

PLEAS

ji, Resource E

Upon departure:

- · Wash and fold bedding/towels; lay bedding on bed and towels on dresser
- · Return key to Research Learning Center; if no one ailable return





MT 50036-0128

PLEASE KEEP THIS BATHROOM

### Shower

- . CLEAN SHOWER AFTER FA USF . SPRAY SHOWER FLOOR WITH CLEANER
- . WIPE CLEAN WITH SPONGE OR Toilet
- . CLEAN TOILET DAILY
- . CLEANER AND PAPER TOWELS
- LOCATED UNDER SINK Sink
- . USE CLEANER AND PAPER TOWELS LOR SPONGE) Floor
  - . SWEEP AND CLEAN FLOOR BEFORE YOU CHECK OUT
- CALL 888-5827 when low on supplies:
- THANK YOU, Billie Themas Admin. Asst. CCRLC

43.24

# CCRLC Residents

- Western Airborne Contaminants Project (WACAP) – USEPA, National Health and Environmental Effects Research Laboratory, Corvallis, Oregon
- Parkwide bird point counts -RM CESU and TGF



- Effects of 2003 fires on fire-dependent birds NPS BRMD
- Habitat Use Patterns and Presence of Rare Forest Carnivores Wild Things Unlimited, Bozeman, MT
- Atmospheric deposition in surface water of alpine lakes USGS Water Resources Division

# **CCRLC** Residents

- Invasive Plant Survey and Mapping – Dept of Land Resources and Environmental Sciences, Montana State University
- Black Swift surveys to determine population status and trends - Parks Canada
- Greenhouse Gas (GHG) Emission Assessment for Glacier National Park. Funded through the NPS Green Parks Partnership. Conducted by ICF Consulting, Washington, DC





# **CCRLC** Residents

- Impacts on water quality from 2003 fires - USGS NRPP and RM CESU.
- Harlequin duck population status and trends. Funded through the Montana Heritage Program.
- Vegetation Mapping Project. Conducted through the USGS



• Baseline monitoring for assessing the impacts of Going-to-the-Sun Road reconstruction to large carnivores over next 10 years

### **Research Needs in Glacier National Park**



### **Research Needs in Glacier National Park**



Natural features Plants Animals Environmental factors Ecosystems Disturbance History and culture Social sciences

### **Natural features**

Glacial geology Geomorphology Paleontology Soils

### **Plants**

### Native plants Exotic weeds Plant communities Restoration

# Animals

Amphibians Birds Fish Invertebrates Mammals Reptiles

# **Environmental factors**

1. 14

Air quality Climate change Hydrology Water quality

# **Ecosystems**

Aquatic ecology Ecosystem modeling Landscape ecology

0 400

# Disturbance

# Fire Natural disturbances Soundscape Other human-induced disturbances

# **History and culture**



# Historical studies Cultural studies Architectural research Library and curatorial collections





# **Social sciences**




Visitor perceptions, expectations, knowledge, and behavior

#### Impacts of visitors on park resources



# http://www.nps.gov/glac/research/researchneeds.htm



#### http://www.nps.gov/glac/research.htm

#### **Joint Fire Science Project:**

Understanding the influence of local and landscape conditions on the occurrence and abundance of Black-backed Woodpeckers in burned forest patches

\$325,030 total; \$256,270 for research

Hutto, Austin, and Hejl

2005-2007

# **Research:**

**Extensive survey of Black-backed Woodpeckers** 

Different classes: fire severity and fuel reduction

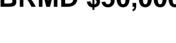
Intensive mapping and monitoring of nests



# Quantifying the effects of 2003 fires on fire-dependent bird species












#### Gniadek, Hutto, Hejl, and Potter





Extensive survey of fire-dependent bird species in Glacier NP Different classes: fire severity and fuel reduction Intensive mapping and monitoring of nests Conducting Bird Point Counts Throughout Glacier NP





\$28,250: RM-CESU & Glacier Fund

Steve Gniadek, Dick Hutto, and Sallie Hejl

## Status and distribution of species Bird-habitat relationships Landbird monitoring









#### 2004 & 2005

# **Decision Support**

# • GO TO NEXT SLIDE SHOW

