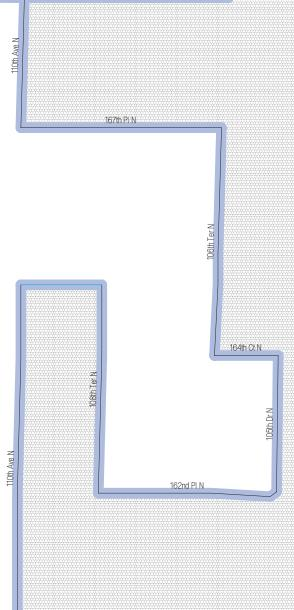


U.S. DEPARTMENT OF COMMERCE Economics and Statistics Administration U.S. Census Bureau

URBAN CLUSTER OUTLINE MAP (CENSUS 2000) West Jupiter, FL

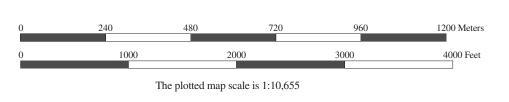
Milantown CODES 5:65

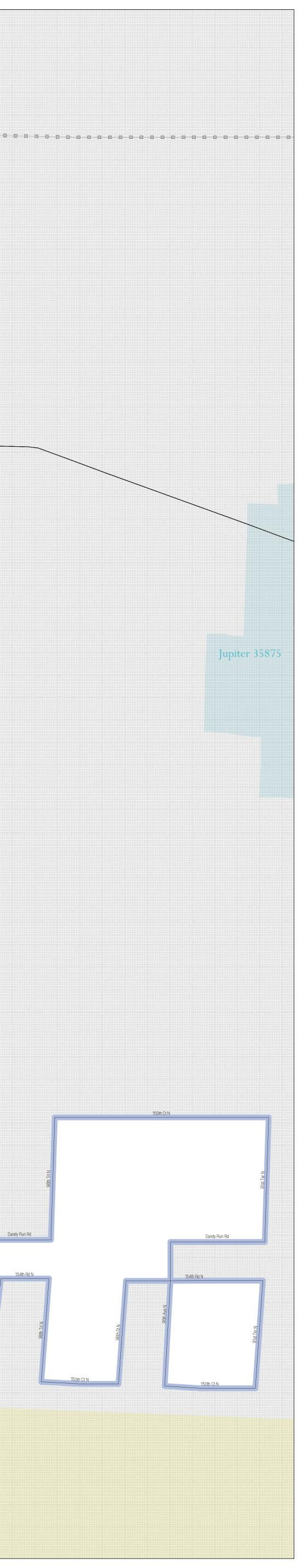
StHwy 706 (Indiantown Rd) W Indiantown Rd 178th Rd N Randolf Siding Ro 106th Ter N 167th PI N



Palm Beach Gardens 54075

159th Ct N





LI	EGEND
SYMBOL DESCRIPTION / SYMBOL	NAME STYLE
International $\star \star \star \star \star$	CANADA
AIR (Federal) ¹	L'ANSE RES (1880)
Frust Land / Home Land	T1880
DTSA / TDSA / ANVSA	KAW OTSA (5340)
Tribal Subdivision	SHONTO (620)
AIR (State) ¹	Tama Res (4125)
SDAISA	Lumbee (9815)
ANRC	NANA ANRC 52120
Urbanized Area	Baltimore, MD 04843
Urban Cluster	Tooele, UT 88057
State or Statistically Equivalent Entity	NEW YORK 36
County or Statistically Equivalent Entity	ERIE 029
Minor Civil Division (MCD) ¹	Pike Twp 59742
Census County Division (CCD)	Kula CCD 91890
Consolidated City	MILFORD 47500
Incorporated Place ¹	
	Rome 63418
Census Designated Place (CDP)	
	Zena 84187
	boundaries coincide, or where American Indian reservations a he boundary symbol for only the highest-ranking of these

Home Land = Hawaiian Home Land; OTSA = Oklahoma Tribal Statistical Area; TDSA = Tribal Designated Statistical Area; ANVSA = Alaska Native Village Statistical Area; Tribal Subdivision = American Indian Tribal Subdivision; SDAISA = State Designated American Indian Statistical Area; ANRC = Alaska Native Regional Corporation				
FEATURE	SYMBOL	<u>FEATURE</u>	SYMBOL	
Major Roads	1-95	Stream or Shoreline ²	Rock Creek	
Other Roads ²	Marsh Ln	Large River or Lake	SpringLake	
Railroad ²		Military Installation	Fort Hood	
Pipeline or Power Line ²	*** *** *** ***			
Ridgeline or other physical feature ²	-··	Outside Subject Area		
Nonvisible Boundary ²		Major Airports	+ BWI	
Other Boundary Feature ³				

¹ A 'o' following an entity name indicates that the entity is also a false MCD; the false MCD name is not shown. ² Feature shown only when coincident with the subject urbanized area / urban cluster boundary. 3 Feature coincident with the boundary of an entity other than the subject urbanized area / urban cluster.

URBAN CLUSTER OUTLINE MAP (Census 2000) West Jupiter, FL (94159) Map Sheet: 1 (Total Sheets: 1)