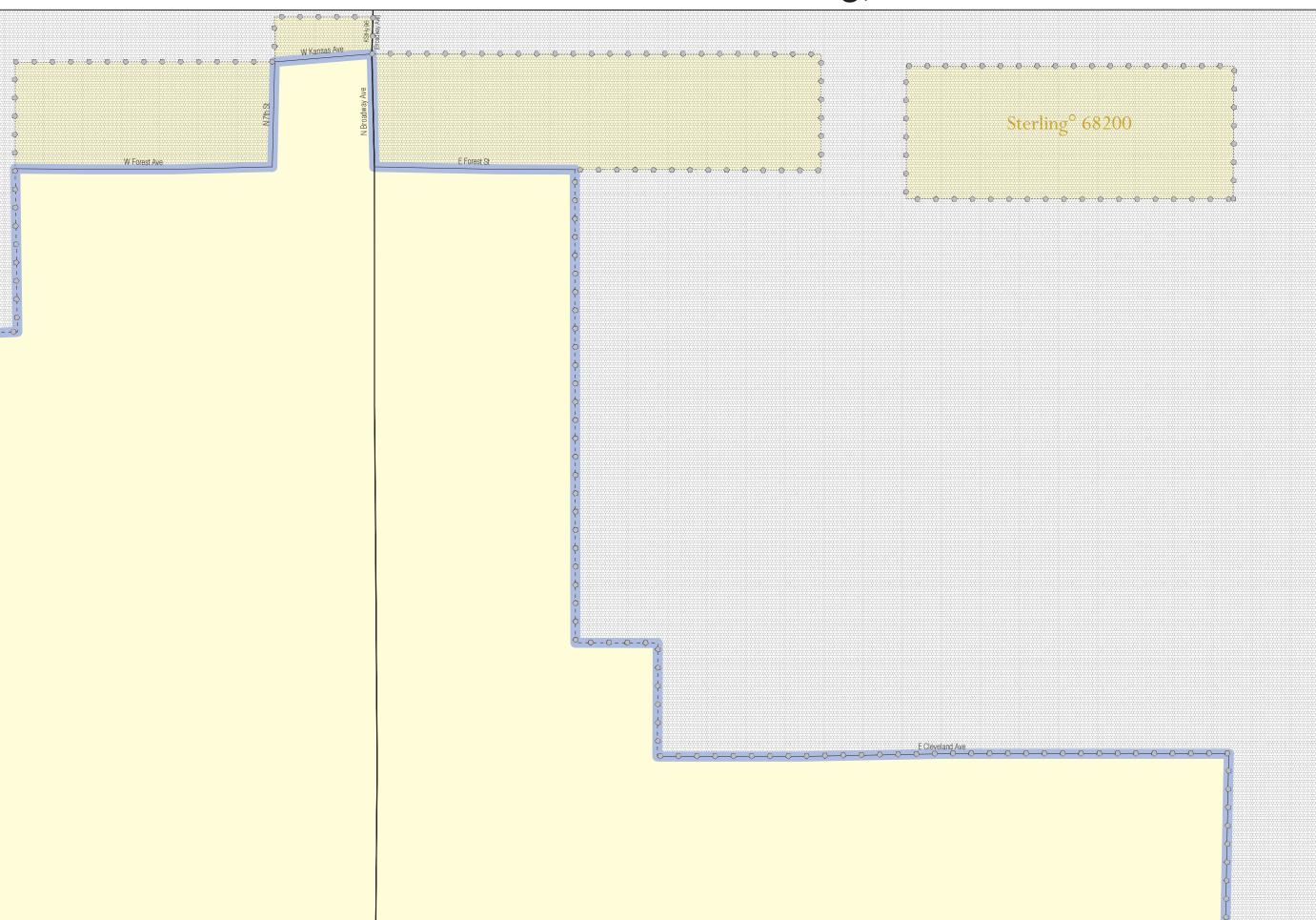


determination of jursidictional authority or rights of ownership or entitlement. Source: U.S. Census Bureau's TIGER database Projection: State-based Alber's Equal Area U.S. DEPARTMENT OF COMMERCE Economics and Statistics Administration U.S. Census Bureau

URBAN CLUSTER OUTLINE MAP (CENSUS 2000) Sterling, KS

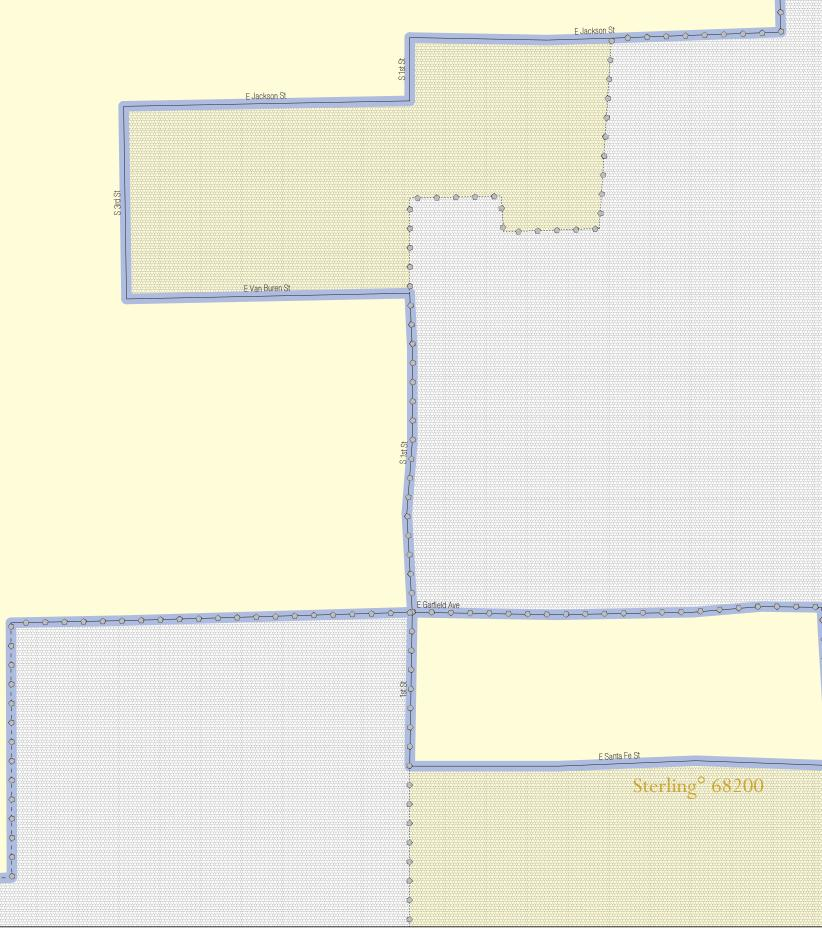


Sterling, KS 84844

Sterling[°] 68200

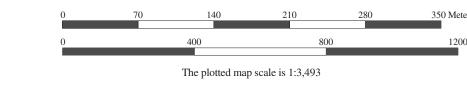
 Tig 2

TERM CONTRACT OF C





∠E Garfield Ave



Sterling word:225

LEGEND SYMBOL DESCRIPTION / SYMBOL NAME STYLE International CANADA * * * * * AIR (Federal) 1 L'ANSE RES (1880) ____ Trust Land / Home Land **T1880** ____ OTSA / TDSA / ANVSA KAW OTSA (5340) _____ Tribal Subdivision SHONTO (620) AIR (State) 1 Tama Res (4125) _ _ _ _ SDAISA Lumbee (9815) _ _ _ _ _ ANRC NANA ANRC 52120 ____ Urbanized Area Baltimore, MD 04843 Urban Cluster *Tooele, VT 88057* State or Statistically Equivalent Entity NEW YORK 36 County or Statistically Equivalent Entity ERIE 029 Minor Civil Division (MCD)¹ **Pike Twp 59742** 0 0 0 0 0 Census County Division (CCD) *Kula CCD 91890* 0 0 0 0 0 Consolidated City MILFORD 47500 ____ Incorporated Place 1 Rome 63418 Census Designated Place (CDP) Zena 84187 Where international, state, county, and/or MCD / CCD boundaries coincide, or where American Indian reservations and tribal subdivision boundaries coincide, the map shows the boundary symbol for only the highest-ranking of these boundary symbol for only the highest symbol.

boundaries. ABBREVIATION REFERENCE: AIR = American Indian Reservation; Trust Land = Off-Reservation Trust Land; Home Land = Hawaiian Home Land; OTSA = Oklahoma Tribal Statistical Area; TDSA = Tribal Designated Statistical Area; ANVSA = Alaska Native Village Statistical Area; Tribal Subdivision = American Indian Tribal Subdivision; SDAISA = State Designated American Indian Statistical Area; ANRC = Alaska Native Basicanel Correction Regional Corporation FEATURE SYMBOL FEATURE <u>SYMBOL</u> Rock Creek Major Roads 1-95 Stream or Shoreline² Spring Lake Marsh Ln Large River or Lake Other Roads 2 Railroad² Fort Hood Military Installation Pipeline or Power Line² Ridgeline or Outside Subject Area other physical feature ² Nonvisible Boundary ² -----**+**_{BWI} Major Airports Other Boundary Feature ³ ¹ A 'o' following an entity name indicates that the entity is also a false MCD; the false MCD name is not shown.

² Feature shown only when coincident with the subject urbanized area / urban cluster boundary.
³ Feature coincident with the boundary of an entity other than the subject urbanized area / urban cluster.