


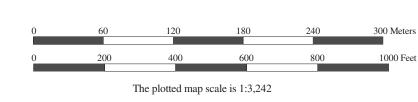
URBAN CLUSTER OUTLINE MAP (CENSUS 2000) Sibley, IA


Sibley, IA 81766


Holman Twp 91968


Sibley 72975



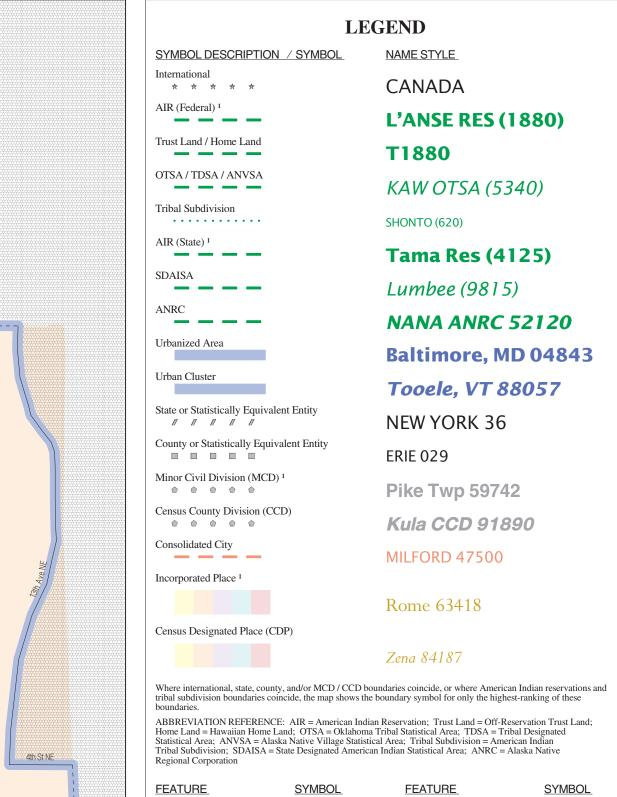








Egret Ln



FEATURE	SYMBOL	FEATURE	SYMBOL
Major Roads	1-95	Stream or Shoreline ²	Rock Creek
Other Roads ²	Marsh Ln	Large River or Lake	Spring Lake
Railroad ²		Military Installation	Fort Hood
Pipeline or Power Line ²	*** *** *** ***		
Ridgeline or other physical feature ²	_ · _ · _ · _	Outside Subject Area	
Nonvisible Boundary ²		Major Airports	+ BWI
Other Boundary Feature ³			

¹ A 'o' following an entity name indicates that the entity is also a false MCD; the false MCD name is not shown. ² Feature shown only when coincident with the subject urbanized area / urban cluster boundary. 3 Feature coincident with the boundary of an entity other than the subject urbanized area / urban cluster.

<u>--</u>1

URBAN CLUSTER OUTLINE MAP (Census 2000) Sibley, IA (81766) Map Sheet: 1 (Total Sheets: 1)