

U.S. DEPARTMENT OF COMMERCE Economics and Statistics Administration U.S. Census Bureau


URBAN CLUSTER OUTLINE MAP (CENSUS 2000) Red Oak, IA

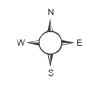
USHwy 34

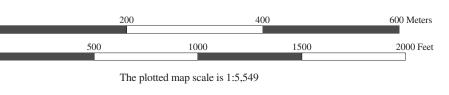
Red Oak, IA 73909

Red Oak Twp 93555

Red Oak 66135







L	EGEND
SYMBOL DESCRIPTION / SYMBOL	NAME STYLE
International	CANADA
AIR (Federal) ¹	L'ANSE RES (1880)
Trust Land / Home Land	T1880
OTSA / TDSA / ANVSA	KAW OTSA (5340)
Tribal Subdivision	SHONTO (620)
AIR (State) ¹	Tama Res (4125)
SDAISA	Lumbee (9815)
ANRC	NANA ANRC 52120
Urbanized Area	Baltimore, MD 04843
Urban Cluster	Tooele, VT 88057
State or Statistically Equivalent Entity	NEW YORK 36
County or Statistically Equivalent Entity	ERIE 029
Minor Civil Division (MCD) ¹	Pike Twp 59742
Census County Division (CCD)	Kula CCD 91890
Consolidated City	MILFORD 47500
Incorporated Place ¹	
	Rome 63418
Census Designated Place (CDP)	
	Zena 84187

boundaries.					
Home Land = Hawaiian Home Statistical Area; ANVSA = Ala	ABBREVIATION REFERENCE: AIR = American Indian Reservation; Trust Land = Off-Reservation Trust Land; Home Land = Hawaiian Home Land; OTSA = Oklahoma Tribal Statistical Area; TDSA = Tribal Designated Statistical Area; ANVSA = Alaska Native Village Statistical Area; Tribal Subdivision = American Indian Fribal Subdivision; SDAISA = State Designated American Indian Statistical Area; ANRC = Alaska Native Regional Corporation				
FEATURE	SYMBOL	FEATURE_	<u>SYMBOL</u>		
Major Roads	1-95	Stream or Shoreline ²	Rock Creek		
Other Roads ²	MarshLn	Large River or Lake	Spring-Lake		
Railroad ²	+++++++++++++++++++++++++++++++++++++++	Military Installation	Fort Hood		
Pipeline or Power Line ²					
Ridgeline or other physical feature ²		Outside Subject Area			
Nonvisible Boundary ²		Major Airports			
Other Boundary Feature ³			DWI		

¹ A 'o' following an entity name indicates that the entity is also a false MCD; the false MCD name is not shown. $^{\rm 2}$ Feature shown only when coincident with the subject urbanized area / urban cluster boundary. 3 Feature coincident with the boundary of an entity other than the subject urbanized area / urban cluster.

URBAN CLUSTER OUTLINE MAP (Census 2000) Red Oak, IA (73909) Map Sheet: 1 (Total Sheets: 1)