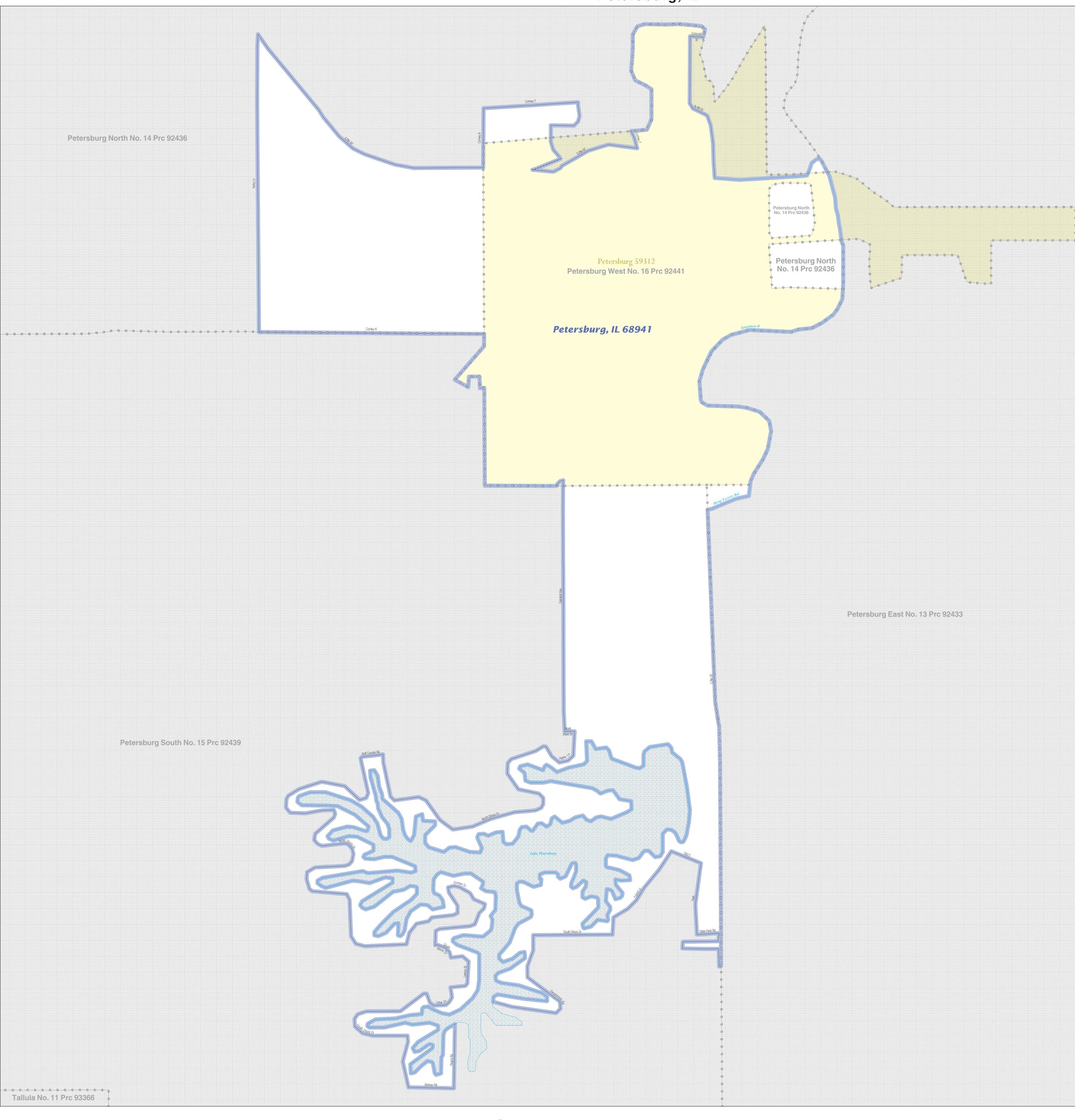
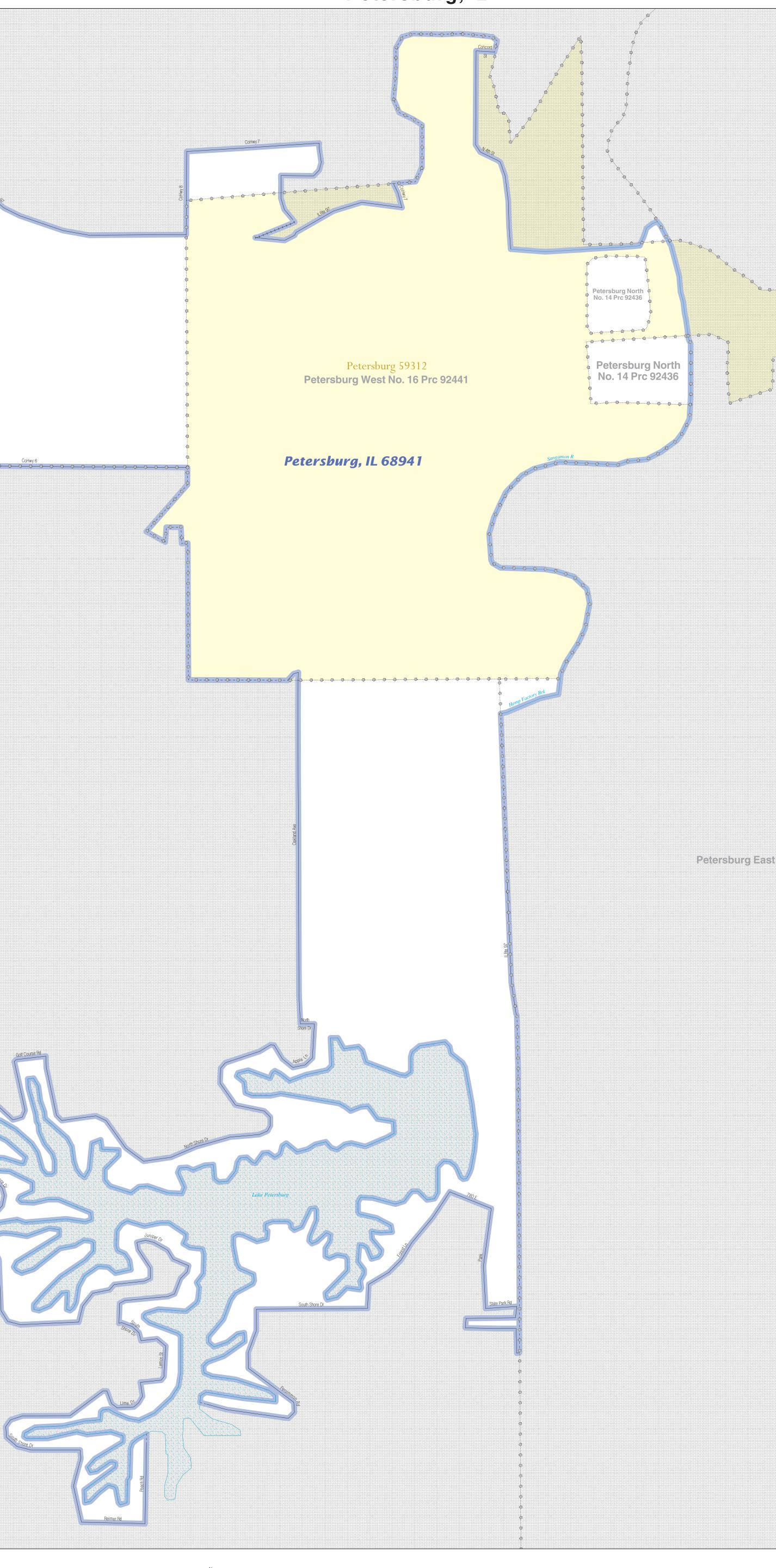


Petersburg North No. 14 Prc 92436

Petersburg South No. 15 Prc 92439





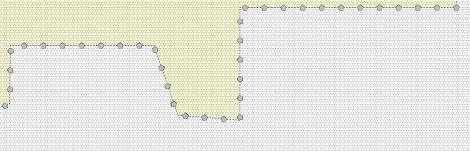
The plotted map scale is 1:7,795

Tallula No. 11 Pro 95366

The urban areas (urbanized areas and urban clusters) are defined using Census 2000 blocks and population data for statistical purposes only. The detailed criteria for defining urban areas were published in the Federal Register (67 FR 11663.) All legal boundaries and names are as of January 1, 2000. The boundaries shown on this map are for Census Bureau statistical data collection and tabulation purposes only; their depiction and designation for statistical purposes does not constitute a determination of jursidictional authority or rights of ownership or entitlement. Source: U.S. Census Bureau's TIGER database Projection: State-based Alber's Equal Area

U.S. DEPARTMENT OF COMMERCE Economics and Statistics Administration U.S. Census Bureau

URBAN CLUSTER OUTLINE MAP (CENSUS 2000) Petersburg, IL



LEGEND NAME STYLE SYMBOL DESCRIPTION / SYMBOL International CANADA * * * * * AIR (Federal) 1 L'ANSE RES (1880) Trust Land / Home Land **T1880** ____ OTSA / TDSA / ANVSA KAW OTSA (5340) _ _ _ _ _ Tribal Subdivision SHONTO (620) AIR (State) 1 Tama Res (4125) _____ SDAISA Lumbee (9815) ____ ANRC NANA ANRC 52120 _ _ _ _ _ Urbanized Area Baltimore, MD 04843 Urban Cluster *Tooele, VT* 88057 State or Statistically Equivalent Entity NEW YORK 36 County or Statistically Equivalent Entity ERIE 029 Minor Civil Division (MCD)¹ **Pike Twp 59742** Census County Division (CCD) Kula CCD 91890 0 0 0 0 0 Consolidated City MILFORD 47500 ____ Incorporated Place 1 Rome 63418 Census Designated Place (CDP) Zena 84187

boundaries.	oincide, the map shows the t	boundary symbol for only the highes	t-ranking of these
Home Land = Hawaiian Home Statistical Area; ANVSA = Ala	Land; OTSA = Oklahoma 7 aska Native Village Statistica	Reservation; Trust Land = Off-Res Fribal Statistical Area; TDSA = Trib Il Area; Tribal Subdivision = Ameri Indian Statistical Area; ANRC = A	al Designated can Indian
FEATURE	SYMBOL	FEATURE	<u>SYMBOL</u>
Major Roads	1-95	Stream or Shoreline ²	Rock Creek
Other Roads ²	Marsh Ln	Large River or Lake	Spring Lake
Railroad ²	· · · · · · · · · · · · · · ·	Military Installation	Fort Hood
Pipeline or Power Line ²	••• ••• •••		
Ridgeline or other physical feature ²		Outside Subject Area	
Nonvisible Boundary ²		Major Airports	+ BWI
Other Boundary Feature ³			

² Feature shown only when coincident with the subject urbanized area / urban cluster boundary. 3 Feature coincident with the boundary of an entity other than the subject urbanized area / urban cluster.

URBAN CLUSTER OUTLINE MAP (Census 2000) Petersburg, IL (68941)

Map Sheet: 1 (Total Sheets: 1)