

E 123rd Ave 123rd

The urban areas (urbanized areas and urban clusters) are defined using Census 2000 blocks and population data for statistical purposes only. The detailed criteria for defining urban areas were published in the Federal Register (67 FR 11663.) All legal boundaries and names are as of January 1, 2000. The boundaries shown on this map are for Census Bureau statistical data collection and tabulation purposes only; their depiction and designation for statistical purposes does not constitute a determination of jursidictional authority or rights of ownership or entitlement. Source: U.S. Census Bureau's TIGER database Projection: State-based Alber's Equal Area

U.S. DEPARTMENT OF COMMERCE Economics and Statistics Administration U.S. Census Bureau

E 126th Ave

124th Pl Brookside Dr

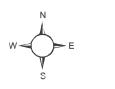
URBAN CLUSTER OUTLINE MAP (CENSUS 2000) Lakes of the Four Seasons, IN

√^\$ 675 W

Union 1 wp 77/57/0

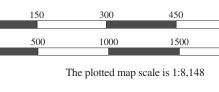
W Division Ro

Borte awy 15 1132




Big Bass Lake

W 275 S



2000 2500 Feet



	LF	EGEND		
SYMBOL DESCRIPTION	/ SYMBOL	NAME STYLE		
International		CANADA		
AIR (Federal) ¹		L'ANSE RES (1880)		
Trust Land / Home Land		T1880		
OTSA / TDSA / ANVSA		KAW OTSA (534	40)	
Tribal Subdivision		SHONTO (620)	10)	
AIR (State) ¹		Tama Res (41	25)	
SDAISA		Lumbee (9815)	,	
ANRC		NANA ANRC 5		
Urbanized Area		Baltimore, MI		
Urban Cluster		Tooele, VT 88		
State or Statistically Equivalent Entity		NEW YORK 36		
		ERIE 029		
Minor Civil Division (MCD) ¹		Pike Twp 59742		
Census County Division (CCD))	Kula CCD 91890		
Consolidated City				
Incorporated Place ¹		MILFORD 47500		
		Rome 63418		
Census Designated Place (CDI))			
		Zena 84187		
		boundaries coincide, or where American he boundary symbol for only the highest		
ABBREVIATION REFERENCE: Home Land = Hawaiian Home Lan Statistical Area; ANVSA = Alaska	d; OTSA = Oklahor Native Village Statis	dian Reservation; Trust Land = Off-Ress na Tribal Statistical Area; TDSA = Triba stical Area; Tribal Subdivision = Americ can Indian Statistical Area; ANRC = Al	al Designated an Indian	
FEATURE	<u>SYMBOL</u>	FEATURE	SYMBOL	
Major Roads _	1-95	Stream or Shoreline ²	Rock Creek	

Major Roads	1-95	Stream or Shoreline ²	Rock Creek
Other Roads ²	Marsh Ln	Large River or Lake	SpringLake
Railroad ²	+++++++++++++++++++++++++++++++++++++++	Military Installation	Fort Hood
Pipeline or Power Line ²			
Ridgeline or other physical feature ²	_ · _ · _ · _	Outside Subject Area	
Nonvisible Boundary ²		Major Airports	+ BWI
Other Boundary Feature ³			2

¹ A ^{••} following an entity name indicates that the entity is also a false MCD; the false MCD name is not shown.
² Feature shown only when coincident with the subject urbanized area / urban cluster boundary.
³ Feature coincident with the boundary of an entity other than the subject urbanized area / urban cluster.

URBAN CLUSTER OUTLINE MAP (Census 2000) Lakes of the Four Seasons, IN (47125) Map Sheet: 1 (Total Sheets: 1)