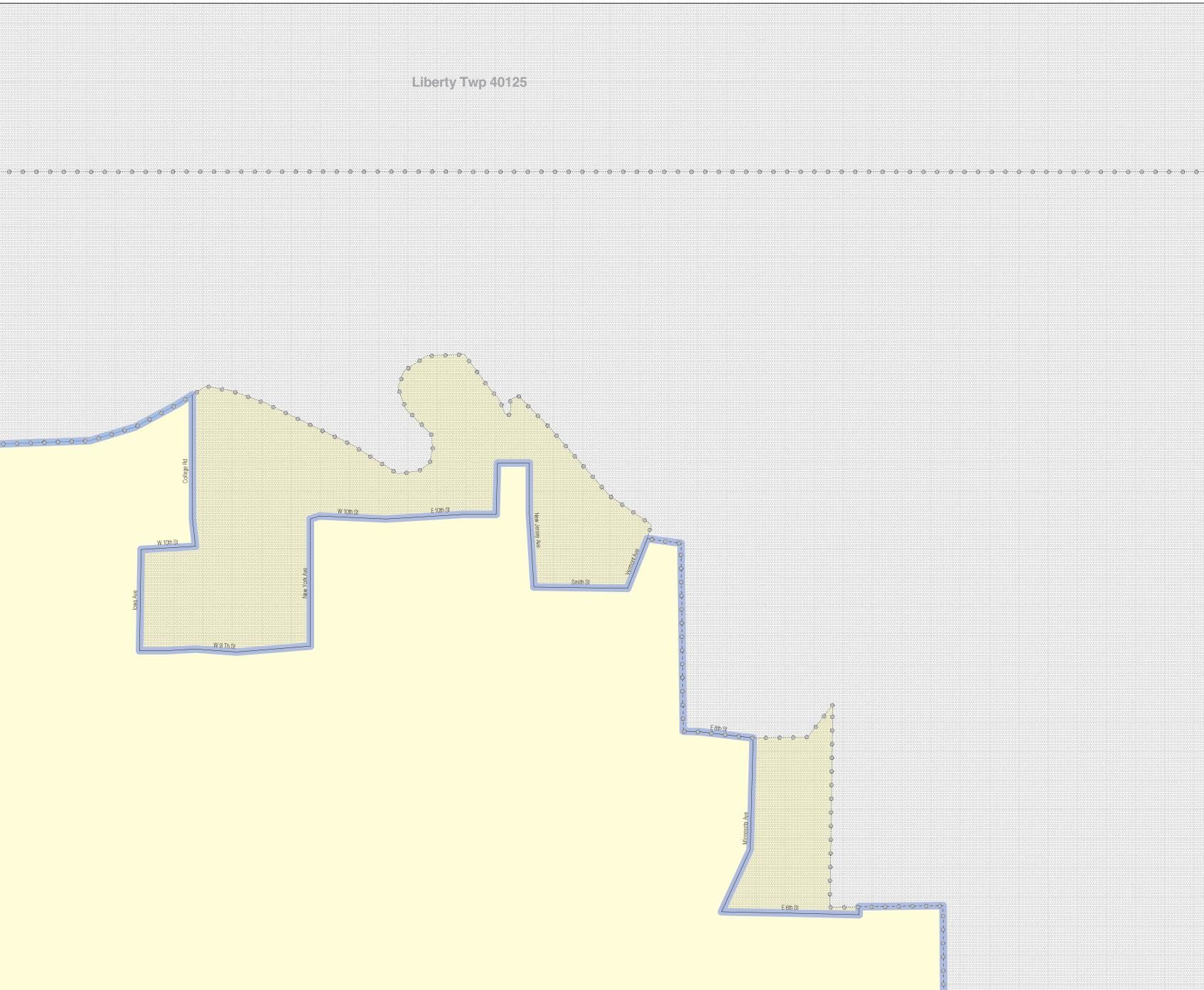
			on [°] 32825	Ho		125	ny <u>ampi4(</u> 0	Lib
• • • • • • • • • • • • • • • •		\$\$ _{\$}	00 00	ooo	oooooo		•··••·••	•-••
	USHwy 75							
	5							
	- - - - - - - - - -							
						<u>-0-0-0-0-0</u> -0		
		- ()()() -				<u> </u>		
								6 6 7
					W 4th St			
					W 4th St			
					W 4th St			
					W 4th St			
					W 4th St			
					W 4th St			

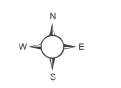
U.S. DEPARTMENT OF COMMERCE Economics and Statistics Administration U.S. Census Bureau

URBAN CLUSTER OUTLINE MAP (CENSUS 2000) Holton, KS

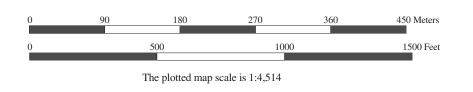


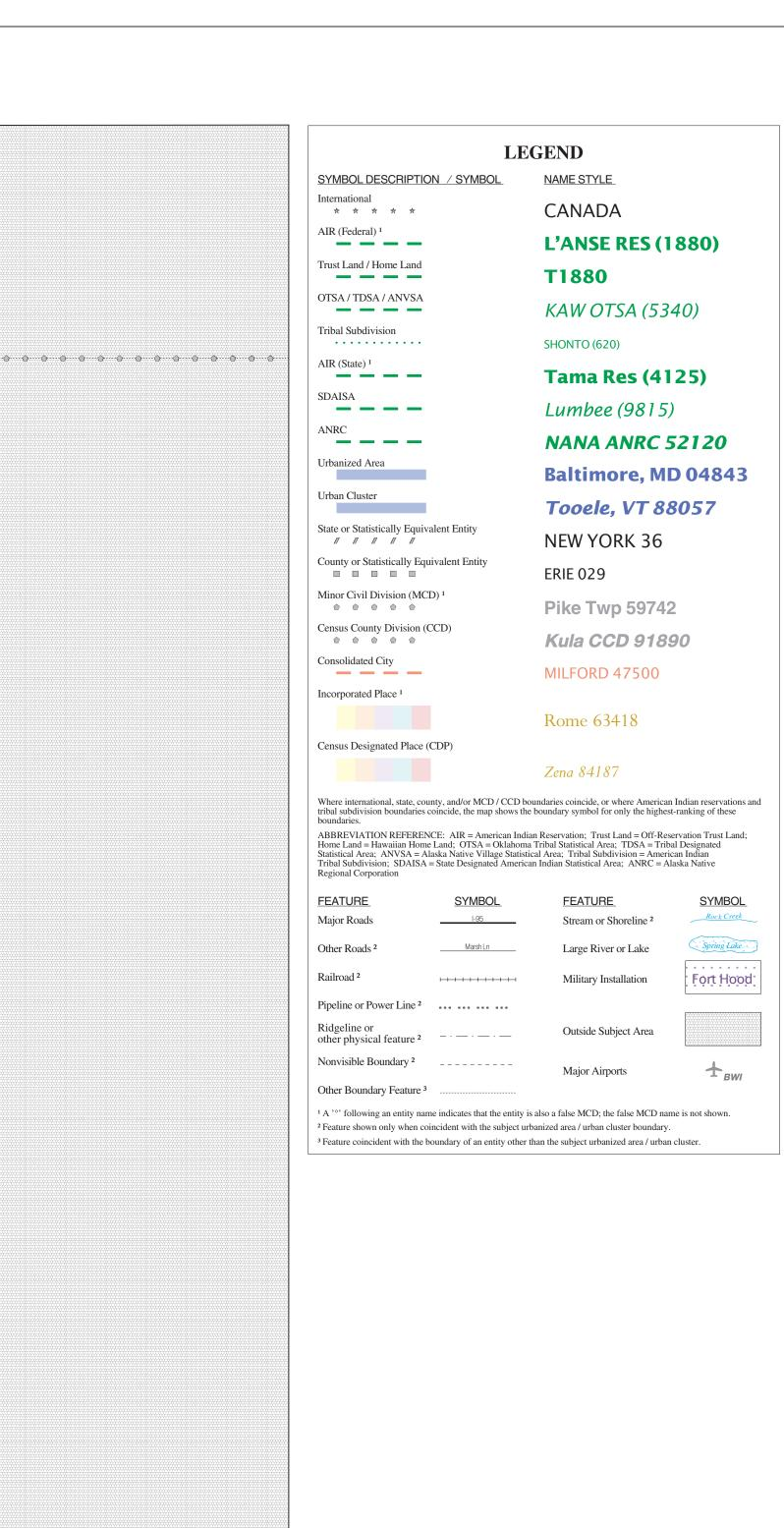
Holton, KS 39592


Holton[°] 32825



StHwy 16 (4th St)







URBAN CLUSTER OUTLINE MAP (Census 2000) Holton, KS (39592) Map Sheet: 1 (Total Sheets: 1)