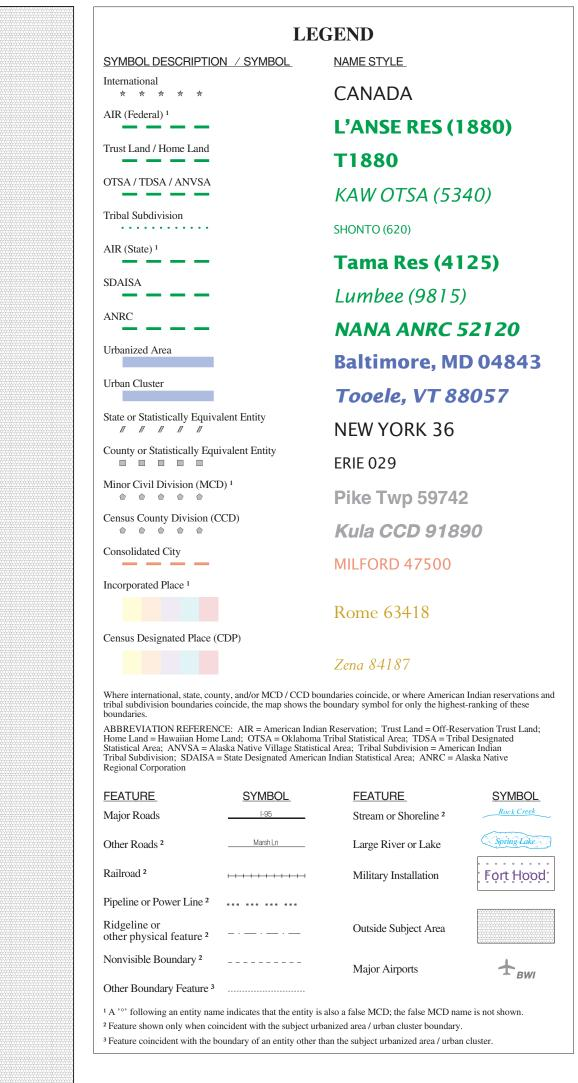
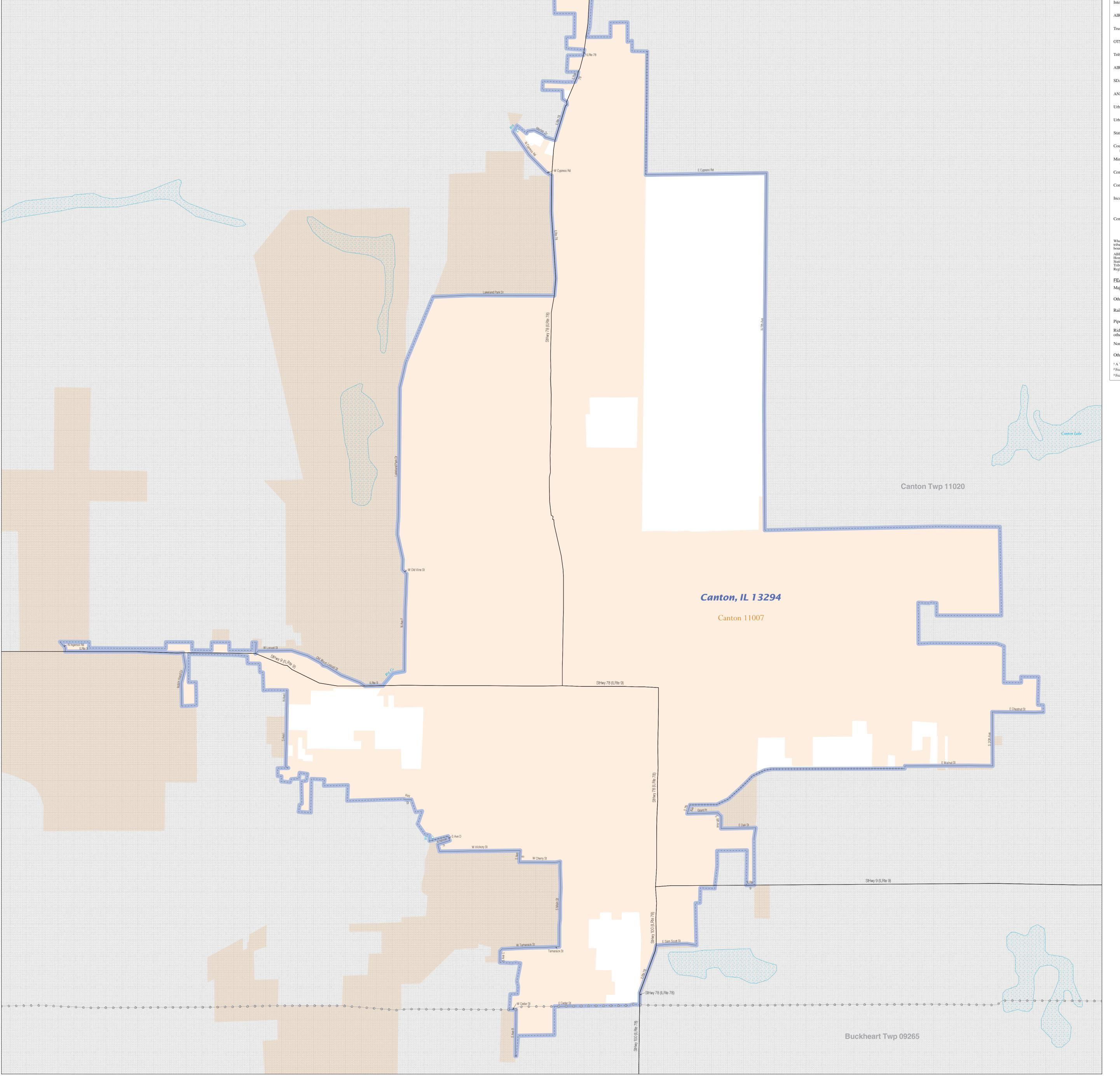
URBAN CLUSTER OUTLINE MAP (CENSUS 2000) Canton, IL






The urban areas (urbanized areas and urban clusters) are defined using Census 2000 blocks and population data for statistical purposes only. The detailed criteria for defining urban areas were published in the Federal Register (67 FR 11663.) All legal boundaries and names are as of January 1, 2000. The boundaries shown on this map are for Census Bureau statistical data collection and tabulation purposes only; their depiction and designation for statistical purposes does not constitute a determination of jursidictional authority or rights of ownership or entitlement.

Source: U.S. Census Bureau's TIGER database Projection: State-based Alber's Equal Area

U.S. DEPARTMENT OF COMMERCE Economics and Statistics Administration U.S. Census Bureau



URBAN CLUSTER OUTLINE MAP (Census 2000) Canton, IL (13294) Map Sheet: 1 (Total Sheets: 1)