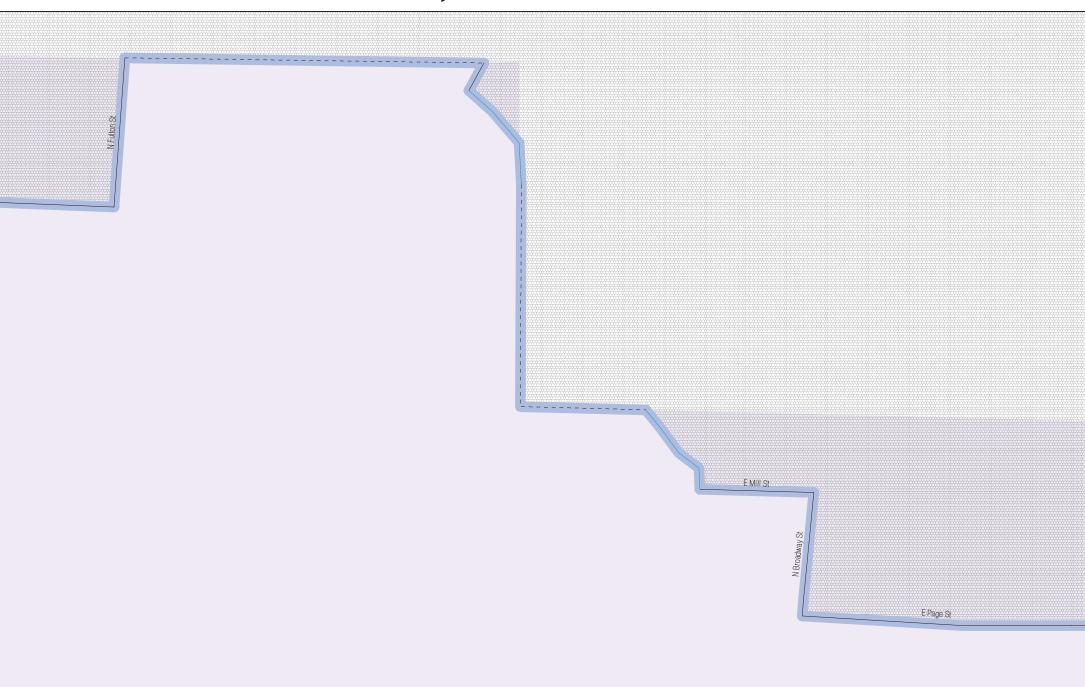


U.S. DEPARTMENT OF COMMERCE Economics and Statistics Administration U.S. Census Bureau

URBAN CLUSTER OUTLINE MAP (CENSUS 2000) Butler, MO



Page St

E Dakota St

E Fort Scott St

E Oak St

E Dakota

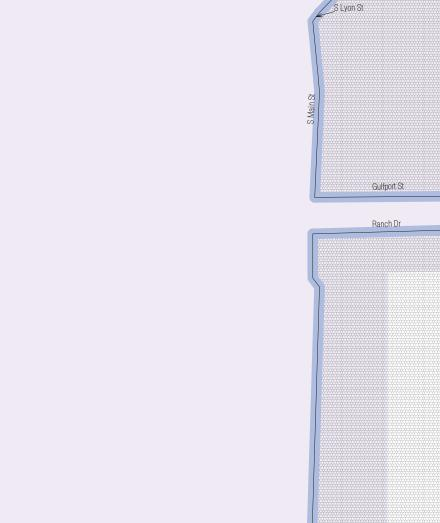
E Lake


Butler, MO 11971

W Lee St

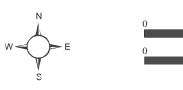
Butler 10054


Mount Pleasant Twp 50546





E Nursery St





Country Club Ter





| NAME STYLE CANADA L'ANSE RES (1880) L'ANSE RES (1880) T1880 KAW OTSA (5340) SHONTO (620) Tama Res (4125) Lumbee (9815) NANA ANRC 52120 Baltimore, MD 04843 |
|--|
| L'ANSE RES (1880) T1880 KAW OTSA (5340) SHONTO (620) Tama Res (4125) Lumbee (9815) NANA ANRC 52120 |
| T1880 KAW OTSA (5340) SHONTO (620) Tama Res (4125) Lumbee (9815) NANA ANRC 52120 |
| <i>KAW OTSA (5340)</i> SHONTO (620) Tama Res (4125) <i>Lumbee (9815)</i> <i>NANA ANRC 52120</i> |
| SHONTO (620) Tama Res (4125) <i>Lumbee (9815)</i> NANA ANRC 52120 |
| Tama Res (4125) Lumbee (9815) NANA ANRC 52120 |
| Lumbee (9815) NANA ANRC 52120 |
| NANA ANRC 52120 |
| |
| Raltimore MD 04843 |
| |
| Tooele, VT 88057 |
| NEW YORK 36 |
| ERIE 029 |
| Pike Twp 59742 |
| Kula CCD 91890 |
| MILFORD 47500 |
| |
| Rome 63418 |
| |
| Zena 84187 |
| ndaries coincide, or where American Indian reservations an soundary symbol for only the highest-ranking of these |
| |

| Tribal Subdivision; SDAISA = State Designated American Indian Statistical Area; ANRC = Alaska Native Regional Corporation | | | |
|---|---------------------------------------|----------------------------------|-------------|
| FEATURE | SYMBOL | FEATURE | SYMBOL |
| Major Roads | I-95 | Stream or Shoreline ² | Rock Creek |
| Other Roads ² | Marsh Ln | Large River or Lake | Spring Lake |
| Railroad ² | · · · · · · · · · · · · · · · · · · · | Military Installation | Fort Hood |
| Pipeline or Power Line ² | | | |
| Ridgeline or other physical feature ² | -·-·- | Outside Subject Area | |
| Nonvisible Boundary ² | | Major Airports | + BWI |
| Other Boundary Feature ³ | | | |

¹ A 'o' following an entity name indicates that the entity is also a false MCD; the false MCD name is not shown. $^{\rm 2}$ Feature shown only when coincident with the subject urbanized area / urban cluster boundary. 3 Feature coincident with the boundary of an entity other than the subject urbanized area / urban cluster.

URBAN CLUSTER OUTLINE MAP (Census 2000) Butler, MO (11971) Map Sheet: 1 (Total Sheets: 1)