# Library and Information Services Division Current References 2007-1

# Selected Publications on TIROS Satellites and Satellite Meteorology Available from the NOAA Central Library Network



TIROS satellite attached to rocket for launching

# **Prepared by Anna Fiolek**



U. S. Department of Commerce
National Oceanic and Atmospheric Administration
National Environmental Satellite, Data, and Information Service
National Oceanographic Data Center
NOAA Central Library

April 17, 2000, Rev. January 2007



#### Preface to the 2007 revision

The original *Bibliography* was prepared to mark the 40<sup>th</sup> anniversary of the launch of TIROS I, the world's first weather satellite, in April 2000. This *Bibliography*, revised and enlarged as of January 2007, includes selected, unique, printed and online resources on TIROS, other meteorological satellites, and satellite meteorology from NOAA Central Library's collection. This revised document also provides full-text access to some of the listed items and has been enhanced with the addition of a section of Internet resources. It is published online under LISD Current Reference Series 2006-2.

Publications listed in this *Bibliography* may be requested through your local library's Interlibrary Loan (ILL) service. For more information on this consult NOAA Central Library's ILL home page at: <a href="http://www.lib.noaa.gov/docs/ill.html">http://www.lib.noaa.gov/docs/ill.html</a>

This publication is available online for downloading in HTML and PDF formats at: <a href="http://www.lib.noaa.gov/edocs/TIROSbib.html">http://www.lib.noaa.gov/edocs/TIROSbib.html</a> <a href="http://www.lib.noaa.gov/edocs/TIROSbib.pdf">http://www.lib.noaa.gov/edocs/TIROSbib.pdf</a>

This *Bibliography* would not have been possible without the assistance of many individuals at the NOAA Central Library: Janice Beattie, Director, and Doria Grimes, Chief of Contract Operations Branch for their help and support for this project; Albert E. "Skip" Theberge for his assistance with the selection of historical documents; and Librarian Liselle Drake for her editorial assistance and advice.

Anna Fiolek, M.A., M.L.S. NOAA Central Library Silver Spring, MD e-mail: Anna.Fiolek@noaa.gov

January 2007

# **Contents:**

I.	Introduction	5 – 7
II.	Printed Resources on TIROS, other Meteorological Satellites, and Satellite Meteorology	8 – 37
III.	Internet Resources on TIROS, other Meteorological Satellites,	38 - 46



#### I. Introduction

TIROS I - Television Infrared Observation Satellite I was launched on April 1, 1960 from Cape Canaveral, Florida. The main objective of the TIROS program was to demonstrate the feasibility and capability of observing the Earth's cloud cover and weather patterns from space. Although the program was experimental, this first space-borne system demonstrated the capability to acquire information which meteorologists could use immediately in an operational setting.

TIROS I was the world's first weather satellite to test the experimental television techniques leading to a world-wide meteorological satellite information system. It also was the first satellite to test sun angle and horizon sensor systems for spacecraft orientation. There were several participating agencies in the test, including: NASA, the US ARMY Signal Research and Development Lab, the US Weather Bureau, RCA, and the US Naval Photographic Interpretation Center.



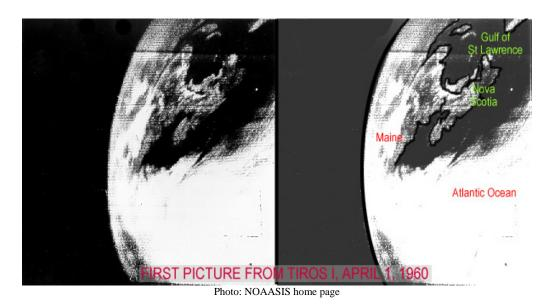
Photo: NOAASIS home page

TIROS I launch at Cape Canaveral

The spacecraft was 42 inches in diameter, 19 inches high and weighed 270 pounds. The craft was made of aluminum alloy and stainless steel covered by 9200 solar cells. The solar cells served to charge the nickel-cadmium (nicad) batteries. Three pairs of solid-propellant spin rockets were mounted on the base plate. Two television cameras were housed in the craft, one low resolution and one high resolution. A magnetic tape recorder for each camera was supplied for storing photographs while the satellite was out of range of the ground station network. The antennas consisted of four rods from the base plate to serve as transmitters and one vertical rod from the center of the top plate to serve as a receiver. The craft was spin-stabilized and space oriented (not Earth-oriented). Therefore,

the cameras were only operated while they were pointing at the Earth when that portion of the Earth was in sunlight. The video systems relayed thousands of pictures containing cloud-cover views of the Earth. Early photographs provided information concerning the structure of large-scale cloud regimes.

TIROS I was operational for only 78 days, but proved that satellites could be a useful tool for surveying global weather conditions from space. It was followed by nine more test satellites launched between November 23, 1960 (TIROS II) and July 2, 1965 (TIROS X) to provide routine, daily weather observations. For more information on TIROS satellites, please consult the TIROS satellite index page developed by the Dept. of Meteorology, Florida State University. [1]




First picture from Space - TIROS I satellite, April 1, 1960

"Since those first exciting days, satellite systems have become an intrinsic part of weather forecasting, oceanography, terrestrial mapping, and hazard detection. NESDIS and its ancestor organizations have processed, interpreted, and archived millions of satellite images that were acquired by those early systems and the thirty or so NOAA owned and operated satellites that have done so much to protect and warn the citizens of the United States." [2]

To view the a pictorial history of TIROS and other NOAA satellites consult the NOAA in Space album of images at: <a href="http://www.photolib.noaa.gov/space/index.html">http://www.photolib.noaa.gov/space/index.html</a>

"Today, the nation's environmental satellites are operated by NOAA's National Environmental Satellite, Data, and Information Service in Suitland, MD. NOAA's environmental satellite system is composed of two types of satellites: geostationary operational environmental satellites for national, regional, short-range warning and now-casting; and polar-orbiting environmental satellites for global, long-term forecasting and environmental monitoring. Both GOES and POES are necessary for providing a complete

global weather monitoring system. Both also carry search and rescue instruments to relay signals from aviators and mariners in distress."[3]



TIROS I during preliminary test stage

TIROS I – Construction

- [1]. Weather satellites: TIROS I. In: Explores!: Satellites [home page]. Florida State University. URL: http://www.met.fsu.edu/explores/satellites/TIROS/index.html
- [2]. Albert E. Theberge, Jr. NOAA in space. In: NOAA Photo Library. URL: <a href="http://www.photolib.noaa.gov/space/index.html">http://www.photolib.noaa.gov/space/index.html</a>
- [3]. Viets, Pat. 2000. April 1 marks 40<sup>th</sup> anniversary of first weather satellite. In: NOAA 2000-023 [press release]. URL:

http://www.publicaffairs.noaa.gov/releases2000/mar00/noaa00023.html

# II. Printed Resources on TIROS, other Meteorological Satellites, and Satellite Meteorology

Graumann, A., D. Ross, M. Sittel-Orkand. **1997 Atlantic tropical storms : views from the NOAA satellites.** Asheville, NC : National Climatic Data Center, 1998. QC983 .T4 no.98-01 Online access:

 $\underline{\text{http://ols.nndc.noaa.gov/plolstore/plsql/olstore.prodspecific?prodnum=}C00500\text{-}PUB-A0001}$ 

Graumann, A., N. Lott. **1998 Atlantic tropical storms : views from the NOAA satellites.** Asheville, N.C. : U.S. Dept. of Commerce, National Oceanic and Atmospheric Administration, National Environmental Satellite Data and Information Service, National Climatic Data Center, [1999]

QC983 .T43 no.99-01

Online access: <a href="http://www1.ncdc.noaa.gov/pub/data/techrpts/tr9901/tr9901.pdf">http://www1.ncdc.noaa.gov/pub/data/techrpts/tr9901/tr9901.pdf</a>

Graumann, A., N. Lott. **1999 Atlantic tropical storms : views from the NOAA satellites.** Asheville, N.C. : U.S. Dept. of Commerce, National Oceanic and Atmospheric Administration, National Environmental Satellite Data and Information Service, National Climatic Data Center, [2000] QC983 .T43 no.2000-03

Wark, David Q. Adjustment of TIROS operational vertical sounder data to a vertical view. Washington, D.C.: U.S. Dept. of Commerce, National Oceanic and Atmospheric Administration, National Environmental Satellite, Data, and Information Service, [1993]. Series: NOAA technical report NESDIS; 64. QC879.5. U47 no.64

**Advanced TIROS-N (ATN): NOAA-[Letter].** Suitland, Md.: National Environmental Satellite, Data, and Information Service; Greenbelt Md.: National Aeronautics and Space Administration, Goddard Space Flight Center, [between 1980 and 1993].

TL798.M4 A38 (1982-1983?) NOAA-E

TL798.M4 A38 (1983-1994?) NOAA-F

TL798.M4 A38 (1987-1988?) NOAA-H

TL798.M4 A38 (1992-1993?) NOAA-I

**Advanced TIROS-N (ATN): NOAA-G.** Suitland, Md.: National Environmental Satellite, Data, and Information Service; Greenbelt Md.: National Aeronautics and Space Administration, Goddard Space Flight Center, 1985. TL798.M4 A38 1985 photocopy

**Advanced TIROS-N (ATN): NOAA-J.** Suitland, Md.: National Environmental Satellite, Data, and Information Service; Greenbelt Md.: National Aeronautics and Space Administration, Goddard Space Flight Center, [between 1993 and 2000] TL798.M4 A38 1993

Albert, E. G. and R.W. White. **Analysis of TIROS picture rectification errors.** [Washington, D.C.: s.n.], 1962. M07.362.2 U587ana

Ruff, I. ... [et al.] **Angular distribution of solar radiation reflected from clouds as determined from TIROS IV radiometer measurements.** Washington, D.C., National Environmental Satellite Center, 1967. Series: PB 174 729. M07.362.2 U587re no.38

Baker, D.R., A.F. Flanders, and M. Fleming. **Annotated bibliography of reports, studies, and investigations relating to satellite hydrology.** Washington, D.C.: U.S. Dept. of Commerce, Environmental Science Services Administration, National Environmental Satellite Center, 1970. QC879.5. U4 no.10

Skidmore, Rance W., James F.W. Purdom. **Application of meteorological satellite data in analysis and forecasting.** Washington, D.C.: United States, National Environmental Satellite Service, 1973. Series: ESSA technical report NESC; 51 suppl.2. QC879.5. U45 no.51 suppl.2

**Application of satellite technology annual progress report, 1986.** [Geneva] : World Meteorological Organization, [1987?]. Series: WMO satellite reports ; SAT-5 ; WMO/TD ; no. 183. TL798.M4 W6 no.5

Menzel, W. Paul. **Applications with meteorological satellites.** Geneva: World Meteorological Organization, 2001. TL798.M4 W6 no.28

**APT, Automatic Picture Transmission training classes.** [Washington: U.S. Weather Bureau, National Weather Satellite Center?], 1963. Issued with: Emergency procedures for preparation of the OEC chart. M07.362.2 U587apt

Sauer, Herbert H. Atlas of polar cap energetic particle observations. Volume I. TIROS-N, 1 January 1979 to 28 February 1981. Boulder, Colo.: National Oceanic and Atmospheric Administration, Environmental Research Laboratories, Space Environment Laboratory, 1978. Series: NOAA data report ERL SEL; 3. QC802.U6 S3 no.3

Sauer, Herbert H. Atlas of polar cap energetic particle observations. Volume II. NOAA-6, 8 July 1979 to 10 May 1983. Boulder, Colo.: National Oceanic and Atmospheric Administration, Environmental Research Laboratories, Space Environment Laboratory, 1984. Series: NOAA data report ERL SEL; 4. QC802.U6 S3 no.4

Winston, Jay S. and V. Ray Taylor. **Atlas of world maps of long-wave radiation and albedo: for seasons and months based on measurements from TIROS IV and TIROS VII.** Washington, D.C.: National Environmental Satellite Center, 1967. Series: PB 176 569, Technical report; NESC-43cn M07.362.2 U587re no.43

**Atmospheric sounding user's guide.** Adolf Werbowetzki, editor. Washington, D.C.: National Oceanic and Atmospheric Administration, National Earth Satellite Service, 1981. (NOAA technical report NESS; 83) QC879.5. U45 no.83

**Best of TIROS.** NASA, Goddard Space Flight Center. [Greenbelt, Md. : Goddard Space Flight Center, 1966? TL798.M4 B37 1966

Doolittle, Russell C. Calibration of image distortion in TIROS wide angle photography. Washington, D.C.: U.S. Dept. of Commerce, Weather Bureau, [1963] QC879.5. U45 no.15

Weinreb, Michael P. and Michael L. Hill. Calculation of atmospheric radiances and brightness temperatures: in infrared window channels of satellite radiometers. Washington, D.C.: U.S. Dept. of Commerce, National Oceanic and Atmospheric Administration, National Environmental Satellite Service, 1980. QC8979.5. U45 no.80

Catalog of TIROS 6 and 7 cloud photography, for June, July, and Aug. 1963: TIROS 6 passes 3729 thru 5070, 5084-5659, TIROS 7 passes 0001 thru 1087, 1092-2429. Washington, D.C.: National Weather Satellite Center, 1963-M07.362.2 U587cat TIROS6-7

Catalog of meteorological satellite data: ... television cloud photography. [Silver Spring, Md.]: Environmental Data Service, 196?- .Subtitle varies with name of satellite: TIROS; ESSA; ITOS. Series: Key to meteorological records documentation. Z6685 .U64 no.5.324-5.334

Catalog of meteorological satellite data. ESSA 3 and ESSA 5 television cloud photography. U.S. Department of Commerce, Environmental Science Services Administration, Environmental Data Service. Washington, D.C.: The Service, 1968-1970. Series: Key to meteorological records documentation; no. 5.314-5.318.

Contents: [pt. 1]. April 4 - June 30, 1967 -- [pt. 2]. July 1 - September 30, 1967 -- [pt. 3]. October - December 1967 -- [pt. 4]. January 1 - March 31, 1968 -- [pt. 5]. April 1 - June 30, 1968. QC879.5. C38 1968 ESSA 3/ESSA 5 pt.1 QC879.5. C38 1968 ESSA 3/ESSA 5 pt.2 QC879.5. C38 1968 ESSA 3/ESSA 5 pt.3 QC879.5. C38 1968 ESSA 3/ESSA 5 pt.4 QC879.5. C38 1968 ESSA 3/ESSA 5

Pyle, Robert L. and Louis Novotny. **Catalog of radarscope photography concurrent with TIROS I satellite observations**. Washington: [United States Weather Bureau?], 1961.

M:77 U587ca

Catalog of meteorological satellite data. Part 1, TIROS X television cloud photography. U.S. Department of Commerce, Environmental Science Services Administration. Washington, D.C.: G.P.O., 1967. Series: Key to meteorological records documentation; no. 5.310. QC879.5. C38 1967 TIROS X

Pyle, Robert L. Catalog of supplemental meteorological data concurrent with TIROS satellite observations: TIROS I, II, III, IV, V. Washington, D.C.: [U.S. Weather Bureau?], 1962. Series: Report (United States. Weather Bureau. Meteorological Satellite Laboratory); no. 12. M07.362.2 U587re no.12

Catalog of meteorological satellite data. ESSA 3, ESSA 5, and ESSA 7 television cloud photography. Silver Spring, Md.: U.S. Department of Commerce, Environmental Science Services Administration, Environmental Data Service, 1970. Series: Key to meteorological records documentation; no. 5.319-5.322.

<u>Contents:</u> [pt. 1]. July 1, 1968 - September 30, 1968 -- [pt. 2]. October 1, 1968 - December 31, 1968 -- [pt. 3]. January 1, 1969 - March 31, 1969 -- [pt. 4]. April 1, 1969 - June 30, 1969.

QC879.5 .C38 1970 ESSA 3,5,7 pt.1 QC879.5 .C38 1970 ESSA 3,5,7 pt.2 QC879.5 .C38 1970 ESSA 3,5,7 pt.3 QC879.5 .C38 1970 ESSA 3,5,7 pt.4

Catalog of TIROS 7 and 8 cloud photography, for Dec. 1963, Jan.-Dec. 1964: TIROS 7 passes 2437-8292, TIROS 8 passes 0004-5457. Washington, D.C.: National Satellite Center, 1964-

M07.362.2 U587cat TIROS7-8

#### Catalog of meteorological satellite data. ESSA 3 television cloud photography. U.S.

Department of Commerce, Environmental Science Services Administration, Environmental Data Service. Washington, D.C.: The Service, 1967-1968. Series: Key to meteorological records documentation; no. 5.313.

<u>Contents:</u> pt. 1. October 4 - December 31, 1966 -- pt. 2. January 1 - March 31, 1967. QC879.5 .C38 1967 ESSA 3 pt.1

QC879.5 .C38 1967 ESSA 3 pt.2

## Catalogue of meteorological satellite data. TIROS I television cloud photography.

Washington, D.C.: U.S. Dep. of Commerce, Weather Bureau, 1961. Series: Key to meteorological records documentation; no. 5.31. "April 1 to June 15, 1960." OC879.5. C38 1961 TIROS I

# Catalogue of meteorological satellite data. TIROS II television cloud photography.

Washington, D.C.: U.S. Dept. of Commerce, Weather Bureau, 1963. Series: Key to meteorological records documentation; no. 5.32. "Nov. 23, 1960 to Sept. 27, 1961." QC879.5. C38 1963 TIROS II

Catalogue of meteorological satellite data. TIROS III television cloud photography /

Washington, D.C.: U.S. Dept. of Commerce, Weather Bureau, 1963? Series: Key to meteorological records documentation; no. 5.33. "June 12 to Oct. 31, 1961." QC879.5.C38 1962 TIROS III

Catalogue of meteorological satellite data. TIROS IV television cloud photography.

Washington, D.C.: U.S. Dept. of Commerce, Weather Bureau, 1963? Series: Key to meteorological records documentation; no. 5.34. "Feb. 8 to June 16, 1962." OC879.5.C38 1963 TIROS IV

Catalogue of meteorological satellite data. TIROS V television cloud photography.

Washington, D.C.: U.S. Dept. of Commerce, Weather Bureau, 1964. Series: Key to meteorological records documentation; no.5.35. "June 19, 1962 to May 14, 1963." QC879.5. C38 1964 TIROS V

#### Catalogue of meteorological satellite data. TIROS VI television cloud photography.

Washington, D.C.: U.S. Dept. of Commerce, Weather Bureau, 1964. Series: Key to meteorological records documentation; no. 5.36. "Sept. 18, 1962 to Oct. 11, 1963." QC879.5. C38 1964 TIROS VI

### Catalogue of meteorological satellite data. TIROS VII television cloud photography.

Washington, D.C.: U.S. Dept. of Commerce, Weather Bureau, 1965-1966. Series: Key to meteorological records documentation; no. 5.37.

<u>Contents:</u> pt. 1. June 19, 1963 to December 31, 1963 -- pt. 2. January 1, 1964 to June 30, 1964 -- pt. 3. July 1, 1964 to December 30, 1964 -- pt. 4. January 1, 1965 to December 31, 1965.

QC879.5 .C38 1965 TIROS VII pt.1

QC879.5 .C38 1965 TIROS VII pt.2

QC879.5 .C38 1965 TIROS VII pt.3

QC879.5 .C38 1965 TIROS VII pt.4

#### Catalogue of meteorological satellite data. TIROS VIII television cloud

**photography.** Washington, D.C.: U.S. Dept. of Commerce, Weather Bureau, 1965? Series: Key to meteorological records documentation; no. 5.38.

<u>Contents:</u> pt. 1. December 21, 1963 to June 30, 1964 -- pt. 2. July 1, 1964 to December 31, 1964 -- pt. 3. January 1, 1965 to August 31, 1965.

QC879.5 .C38 1965 TIROS VIII pt.1

QC879.5 .C38 1965 TIROS VIII pt.2

QC879.5 .C38 1965 TIROS VIII pt.3

#### Catalogue of meteorological satellite data. TIROS IX television cloud photography.

Washington, D.C.: U.S. Dept. of Commerce, Environmental Science Services Administration, Environmental Data Service, 1966. Series: Key to meteorological records documentation; no.5.39.

Contents: pt. 1. January 22, 1965 to April 30, 1965 -- pt. 2. May 1, 1965 to July 26, 1965.

QC879.5 .C38 1966 TIROS IX pt.1

QC879.5 .C38 1966 TIROS IX pt.2

# Catalogue of meteorological satellite data. ESSA 1 television cloud photography.

Washington, D.C.: U.S. Dept. of Commerce, Environmental Science Services Administration, Environmental Data Service, 1966-1968. Series: Key to meteorological records documentation; no. 5.311.

Contents: pt. 1. February 3 - March 31, 1966 -- pt. 2. April 1 - October 6, 1966.

QC879.5 .C38 1966 ESSA 1 pt.1

QC879.5 .C38 1966 ESSA 1 pt.2

**Cloud conference summary.** Edited by Linwood F. Whitney, Jr. Summaries of presentations and discussion during the conference, which was held Dec. 14-15, 1959 in Washington, D.C. Washington, D.C.: U.S. Dept. of Commerce, Weather Bureau, 1960. QC879.5 .U45 no.1

Scoggins, James R. ... [et al.]. **Comparative analysis of rawinsonde and Nimbus 6 and TIROS N satellite profile data.** Washington, D.C.: National Aeronautics and Space Administration, Scientific and Technical Information Branch, 1981. Series: NASA reference publication; 1070. TL521.U55 no.1070

Bristor, C. L. **Computer processing of satellite cloud pictures.** Publication info: Washington, D.C.: U.S. Dept. of Commerce, Environmental Science Services Administration, National Environmental Satellite Center, 1968. QC879.5 .U4 no.3

Gross, J. F. Computer processing of TOS attitude data. Washington, D.C.: [s.n.], 1968. Series: Technical memorandum; NESCTM-6. M(055) U5887te NESCTM-6

Conference on Infrared Measurements from Satellites (1959: Washington, D.C.) [Transcript of the May 1, 1959 conference]. Washington, D.C.: [s.n.], 1959. M21.61 C748tr

Conference on Satellite Ice Studies (1962: Washington, D.C.). Conference on Satellite Ice Studies. Edited by Maurice D. Baliles, Herbert Neiss. Washington, D.C.: U.S. Dept. of Commerce, Weather Bureau, [1963]. Series: Meteorological Satellite Laboratory report; no. 20. QC879.5. U45 no.20

# Conference on Satellite Meteorology and Oceanography ... Boston, Mass. : American

Meteorological Society.

TL798.M4 C61 9th 1998 v.1-2

TL798.M4 C61 10th 2000

TL798.M4 C61 11th 2001

TL798.M4 .C61 3th 2004 CD-ROM

# Conference on sferics measurements from satellites. Edited by Stanley D. Soules.

Washington, D.C.: U.S. Dept. of Commerce, Weather Bureau, 1962. Series:

Meteorological Satellite Laboratory report; no. 13.

QC879.5 .U45 no.13

## Contribution of satellite data and services to WMO programmes in the next decade.

Geneva, Switzerland: Secretariat of the World Meteorological Organization, 1987.

Series: Technical note (World Meteorological Organization); no. 189.

OC851 .W6445 no.679

**Contributions to satellite meteorology**. Bedford, Mass. : Atmospheric Circulations Laboratory, Geophysics Research Directorate, Air Force Cambridge Research Center, 1960-1961.

QC801 .U55 no.36 v.1-2.

#### Data extraction and calibration of TIROS-N/NOAA radiometers. Rev. Oct. 1988.

Walter G. Planet, editor. Rev. October 1988. Washington, D.C.: U.S. Dept. of Commerce, National Oceanic and Atmospheric Administration, National Environmental Satellite, Data, and Information Service, [1988]. Series: NOAA technical memorandum NESS; 107.

QC879.5 .U4 no.107 1988

Lauritson, Levin, Gary J. Nelson, Frank W. Porto. **Data extraction and calibration of TIROS-N/NOAA radiometers.** Washington, D.C.: National Environmental Satellite Service, 1979. Series: NOAA technical memorandum; NESS 107. QC879.5. U4 no.107

Gruber, Arnold, Irwin Ruff, and Charles Earnest. **Determination of the planetary radiation budget from TIROS-N satellites.** Washington, D.C.: National Oceanic and Atmospheric Administration, National Environmental Satellite, Data, and Information Service, 1983. Series: NOAA technical report NESDIS; 3. QC879.5. U47 no.3

Hubert, Lester F. **Documentation for TIROS III television data.** Washington, D.C.: [U.S. Weather Bureau?], 1962. Series: Report (United States. Weather Bureau. Meteorological Satellite Laboratory); no. 9. M07.362.2 U587re no.9

Earth science and applications from space: urgent needs and opportunities to serve the nation. Washington, DC: National Academies Press, 2005.

online access: http://books.nap.edu/catalog/11281.html

TL796.5.U5 N34 2005 (Online)

Pyle, Robert L. **Documentation for TIROS IV television data.** Washington: [U.S. Weather Bureau?], 1963. Series: Report (United States. Weather Bureau. Meteorological Satellite Laboratory); no. 16. M07.362.2 U587re no.16

Hussey, John W. **Economic benefits of operational environmental satellites.** Rev. ed. Washington, D.C.: National Oceanic and Atmospheric Administration, National Environmental Satellite, Data, and Information Service, 1983. TL798.M4 H4 1983.

**ESSA weather watch in space.** [Washington, D.C.: U.S. Dept. of Commerce, Environmental Science Services Administration, 1966] TL798.M4 E87 1966

Vaeth, J. Gordon. **Establishing an operational weather satellite system.** New York, N.Y.: Academic Press Inc., 1965. TL798.M4 V34 1965

Girz Griffith, Cecilia. Estimation from satellite imagery of summertime rainfall over varied space and time scales. Boulder, Colo.: National Oceanic and Atmospheric Administration, Environmental Research Laboratories, Environmental Sciences Group, 1987. Series: NOAA technical memorandum ERL ESG; 25. QC807.5.U6 E2 no.25

Wydick, James E., Paul A. Davis, Arnold Gruber. **Estimation of broadband planetary albedo from operational narrowband satellite measurements.** Washington, D.C.: National Oceanic and Atmospheric Administration, National Environmental Satellite, Data, and Information Service, 1987. Series: NOAA technical report NESDIS; 27. QC879.5. U47 no.27

**EUMETSAT annual report = Rapport annuel EUMETSAT.** Darmstadt-Eberstadt, Germany: EUMETSAT, 1987- Latest issue also available online from EUMETSAT Home Page at <a href="http://www.eumetsat.de/en/">http://www.eumetsat.de/en/</a> [Select: Publications, select: Annual report] QC879.562.E852 E96

Wright, David. **Evaluation of TIROS-N data, January-June 1979.** Washington, D.C.: [National Meteorological Center], National Weather Service, 1980. Series: NOAA technical memorandum; NWS-65. QC851.U6 N5 no.65

Stogner, Lawrence B. Evaluation of a quarter wave stub antenna for TIROS satellite application. Miami, Fla.: National Oceanic and Atmospheric Administration, National Marine Fisheries Service, Southeast Fisheries Center, 1980. Series: NOAA technical memorandum NMFS SEFC; 13. SH11.A2 S65 no.13

Rao, Krishna P. Evolution of the Weather Satellite Program in the U.S. Department of Commerce: a brief outline. Washington, D.C.: U.S. Dept. of Commerce, National Oceanic and Atmospheric Administration, National Environmental Satellite, Data, and Information Service, [2001] OC879.5. U47 no.101

Widger, William K., Jr. Examples of Project TIROS data and their practical meteorological use. Bedford, Mass.: Atmospheric Circulations Laboratory, Geophysics Research Directorate, Air Force Research Division, Air Research and Development Command, U.S. Air Force, 1960. Series: GRD research notes; no. 38. QC801.U55 no.38

Killeen, T. L. ... [et al.]. **Feasibility study for an atmospheric density specification satellite.** Hanscom AFB, Mass. : Geophysics Laboratory, Ionospheric Physics Division, [1989]. Series: GL-TR; 89-0081; Environmental research papers (Hanscom AFB, Mass.); no. 1026. QC807.5. U55 no.1026

First five years of the environmental satellite program: an assessment: a report to the administrator of the National Oceanic and Atmospheric Administration. U.S. Dept. of Commerce, National Oceanic and Atmospheric Administration, National Environmental Satellite Service. Washington, D.C., 1971. QC879.5. U498 1971

From research to operations in weather satellites and numerical weather prediction: crossing the valley of death. Board on Atmospheric Sciences and Climate, Commission on Geosciences, Environment, and Resources, National Research Council. Washington, D.C.: National Academy Press, 2000.
Online access: <a href="http://www.nap.edu/books/0309069416/html/">http://www.nap.edu/books/0309069416/html/</a>
QC879.562.U62 N37 2000

**The GMS users' guide.** Meteorological Satellite Center. Tokyo, Japan, 1980-QC879.4 .N33 2006

Geostationary operational environmental satellite system (GOES), GOES-R sounder and imager cost/benefit analysis (CBA). Washington, D.C.: U.S. Dept. of Commerce, NOAA, NESDIS, Office of Systems Development, 2002. Online access: <a href="http://www.osd.noaa.gov/goes\_R/docs/GOES-R\_CBA\_Final\_Jan\_9\_2003.pdf">http://www.osd.noaa.gov/goes\_R/docs/GOES-R\_CBA\_Final\_Jan\_9\_2003.pdf</a>
TL798.M4 G35 2002 (Online)

Dambeck, William J. **Geostationary satellite position and attitude determination using picture landmarks.** Washington, D.C.: U.S. Dept. of Commerce, National Oceanic and Atmospheric Administration, National Environmental Satellite Service, 1972. QC879.4.N33 2006

Diazdelcastillo, Alfonso. GOES & POLAR glossary.

DOC/NOAA/NESDIS/OSO/SOCC. [Washington, D.C.: U.S. Dept. of Commerce, National Oceanic and Atmospheric Administration, National Environmental Satellite Data Information Service, Office of Satellite Operations, Spacecraft Operations Control Center, [1995]

TL798.M4 D53 1995

**GOES-N report.** Prepared by Advanced Missions Analysis Office, Goddard Space Flight Center; study project manager, Dr. Harry E. Montgomery; study project scientist, Dr. Robert Adler. [Greenbelt, Md.]: Goddard Space Flight Center, [1991-1992] TL798.M4 G65 v.1

GOES products and services catalog. Edited by Francis C. Holt and Steven R. Olson; contributors, Steve Arnet ... [et al.]. 2nd ed. Washington, D.C.: U.S. Dept. of Commerce, National Oceanic and Atmospheric Administration, National Environmental Satellite, Data, and Information Service, [1999] QC875.2.G64 2nd ed. 1999

**GOES-8 and beyond**. Edward R. Washwell, chair/editor; sponsored by SPIE--the International Society for Optical Engineering; cooperating organizations, NARSIA--North American Remote Sensing Industries Association [and] ASPRS--American Society for Photogrammetry and Remote Sensing. Bellingham, Wash.: SPIE, c1996. TL798.M4 G647 1996

**GRD research notes.** Bedford, Mass. : Geophysics Research Directorate, Air Force Cambridge Research Laboratories, Office of Aerospace Research, United States Air Force.

QC801 .U55 no.1 (Aug.1958)-no.82

Schneider, John R. **Guide for designing RF ground receiving stations for TIROS-N.** Washington, D.C.: National Oceanic and Atmospheric Administration, National Environmental Satellite Service, 1976. Series: NOAA technical report; NESS 75. QC879.5 .U45 no.75

**How weather satellite systems work** [Washington, D.C.] : U.S. Dept. of Commerce, Weather Bureau, [1961?] TL798.M4 H6 1961

Wark, D. Q. and R.W. Popham. **Ice photography from the meteorological satellites TIROS I and TIROS II.** Washington: [U.S. Weather Bureau?], 1962. Series: Report

(United States. Weather Bureau. Meteorological Satellite Laboratory); no. 8. M07.362.2 U587re no.8

Erickson, Carl O. and Lester F. Hubert. **Identification of cloud forms from TIROS I pictures.** Washington, D.C.: [U.S. Weather Bureau?], 1961. Series: Report (United States. Weather Bureau. Meteorological Satellite Laboratory); no. 7. M07.362.2 U587re no.7

Albert, Edward G. **Improved TIROS operational satellite.** Washington, D.C: National Environmental Satellite Center, 1969. Series: Technical memorandum (United States. National Environmental Satellite Center); NESCTM 7. M(055) U5887te NESCTM-7

Seiler, David G. ... [et al.]. Improved characterization and evaluation measurements for HgCdTe detector materials, processes, and devices used on the GOES and TIROS satellites. Gaithersburg, MD: U.S. Dept. of Commerce, Technology Administration, National Institute of Standards and Technology, 1994. Series: Semiconductor measurement technology; NIST special publication; 400-94. QC100.U57 no.400-94

Albert, Edward G. **Improved TIROS operational satellite.** Washington, D.C: National Environmental Satellite Center, 1969. Series: Technical memorandum (United States. National Environmental Satellite Center); NESCTM 7 M(055) U5887te NESCTM-7

D.Q. Wark, G. Yamamoto, and J. Lienesch. **Infrared flux and surface temperature determinations from TIROS radiometer measurements.** Washington, D.C.: U.S. Dept. of Commerce, Weather Bureau, 1962. Series: Report (United States. Weather Bureau. Meteorological Satellite Laboratory); no. 10. QC879.5 .U45 no.10 M07.362.2 U587re no.10

Birkenheuer, Daniel. **The initial formulation of a technique to employ gradient information in a simple variational minimization scheme.** Boulder, Colo.: U.S. Dept. of Commerce, National Oceanic and Atmospheric Administration, Oceanic and Atmospheric Research Laboratories, Earth System Research Laboratory, 2006. Online access:

http://laps.fsl.noaa.gov/birk/papers/tech\_memos/GSD\_Tech\_Memo\_32.pdf QC807.5.U6 F7 no.32

Roodenburg, J. Inpassing van Meteosat informatie in de meteorologische besluitvorming. Title translation: Integrating Meteosat information into meteorological decision-making. deBilt, [Netherlands]: Koninklijk Nederlands Meteorologisch Instituut, 1988. Series: Technische rapporten, ISSN0169-1708; TR-108. QC989.N4 T4 no.108

Gibson, Jannie. **International Satellite Cloud Climatology Project (ISCCP) central archive : catalog of data and products.** Washington, D.C. : National Oceanic and Atmospheric Administration, National Environmental Satellite, Data, and Information Service, National Climatic Data Center, Satellite Data Services Division, 1987. QC921 .I58

International Satellite Cloud Climatology Project (ISCCP): sixth session of the International Working Group on Data Management, Ft. Collins, USA, 16-18 June 1987. [Geneva, Switzerland]: International Council of Scientific Unions: World Meteorological Organization, [1988]. Series: WMO/TD; no. 210. QC851.W675 no.3

Sampson, Charles R. **International TOVS processing package : an evaluation.**Monterey, Calif. : Naval Environmental Prediction Research Facility, [1989]. Series: Technical report TR; 89-05.
QC983.U555 no.89-05

International TOVS Study Conference (6th: 1991: Airlie, Va.) Technical proceedings of the Sixth International TOVS Study Conference, Airlie, Virginia, 1-6 May 1991. Edited by W.P. Menzel. Madison, Wis.: University of Wisconsin, Space Science and Engineering Center, Cooperative Institute for Meteorological Satellite Studies, [1991] QC879.4. I86 6th 1991

International Workshop on the Validation of Satellite Precipitation Measurements for the Global Precipitation Climatology Project (1986: Washington, D.C.) **Report of the International Workshop on the Validation of Satellite Precipitation Measurements for the Global Precipitation Climatology Project**. Edited by J.C. Wilkerson; organized by World Climate Research Programme, Committee on Space Research in co-operation with National Aeronautics and Space Administration, National Oceanic and Atmospheric Administration. [Geneva, Switzerland]: World Meteorological Organization, 1988. Series: WMO/TD; no. 203; WCRP (Series); 1. QC851.W675 no.1

Rao, P. Krishna, Elford G. Astling, and Francis J. Winninghoff. **Investigation of degradation errors in TIROS IV scanning radiometer data and the determination of correction factors.** Washington, D.C.: U.S. Dept. of Commerce, Weather Bureau, [1965]. Series: Meteorological Satellite Laboratory report; no. 34. QC879.5. U45 no.34

Mohler, Paul I., Aylmer H, Thompson. **Investigation of radiation patterns in the 8-12 micron range as observed by TIROS III over the Caribbean Sea during the period 20-21 July 1961.** College Station, Tex.: Texas A & M University, Department of Oceanography, 1964. Project 285 (Texas A & M University. Dept. of Oceanography and Meteorology) Reference; no. 64-5T. Contract No. AF 19(604)-8450, Project No. 6698. 525.8 T35AMC Proj. 285 Ref. 64-5

Kidwell, Katherine B. and Daniel R. Poltar. **ISCCP, central archive, catalog of data and products.** Version 1.0. Computer data. Asheville, N.C.: National Climatic Data Center; Suitland, MD: NCDC Satellite Services Branch, [1998-] Online access: <a href="http://www2.ncdc.noaa.gov/docs/isccp/toc.htm">http://www2.ncdc.noaa.gov/docs/isccp/toc.htm</a> QC921.375 .I5 1998

**ITOS:** night-day meteorological satellite. Prepared by: TOS Project/Goddard Space Flight Center, NASA. [Greenbelt, Md.: Goddard Space Flight Center, 1970.] TL798.M4 G63 1970

**Keeping a weather eye out in space : the meteorological satellite program.** Greenbelt, Md. : National Aeronautics and Space Administration, Goddard Space Flight Center, 1963.

TL798.M4 K33 1963

Vonder Haar, T. H. and D.W. Hillger. **Lecture notes on the applications of meteorological satellite services and data.** Geneva, Switzerland: Secretariat of the World Meteorological Organization, 1986. Series: WMO/TD; no. 152; Education and Training Programme (Series); ETR-1. QC869.V6 1986

Revilly, Albert. **Les nuages, la pluie, et la neige = [Clouds, rain, and snow].** [Paris : Dupuis, 1???] M R454n

**Looking at earth from space : teacher's guide with activities for earth and space science.** [Washington, D.C.?] : National Aeronautics and Space Administration, Office of Mission to Planet Earth, [1994].

NAS 1.18:L 87

Ottenbacher, Andreas. **Low-level cloud motion winds from METEOSAT high-resolution visible imagery.** Reading, Berks. : European Centre for Medium-Range Weather Forecasts, 1996. OC879.562.E852 E97 no.2

Booth, Arthur L. and V. Ray Taylor. **Meso-scale archive and products of digitized video data from ESSA satellites.** Washington, D.C.: U.S. Dept. of Commerce, Environmental Science Services Administration, National Environmental Satellite Center, 1968. OC879.5. U4 no.9

Hadfield, R. G. ... [et al.]. **Meteorological interpretation of satellite cloud photographs** : prepared for U.S. Department of Commerce Weather Bureau. Menlo Park, Calif. : Stanford Research Institute, [1964] QC922 .M47 1964

**Meteorological satellites.** Statement by Dr. Morris Tepper, Director of Meteorological Systems, National Aeronautics and Space Administration. Second Conference on Peaceful Uses of Space. [Washington, D.C.: National Aeronautics and Space Administration, 1962] TL798.M4 T4 1962

Reichelderfer, Francis W. Meteorological satellite systems in weather research and services: hurricane, cyclone, tornado, typhoon?: TIROS cloud photographs fill in many gaps in our observation and measurement of the atmosphere. [Easton, Pa.: Institute of the Aerospace Sciences, 1961] Reprinted from: Aerospace engineering, vol. 20, no. 3 (Mar. 1961). TL798.M4 R45 1961

Fritz, Sigmund. **Meteorological satellites.** [New York : McGraw-Hill Book Co., Inc., 1962.] Reprinted by permission from McGraw-Hill Yearbook of Science and Technology.

TL798.M4 F74 1962

Wexler, H. **Meteorological satellites.** [Chicago, Ill.]: Educational Foundation for Nuclear Science, Inc., 1961. Reprinted for private circulation from: Bulletin of the Atmospheric Scientists, vol. XVII, nos. 5-6, May-June 1961. TL798.M4 W49 1961

Ellrod, Gary P. **METEOSAT imagery coverage of North America.** Washington, D.C.: Satellite Applications Laboratory (NOAA/NESDIS), 1992. QC879.4 .S2 no.92/2

Schwalb, Arthur. **Modified version of the Improved TIROS Operational Satellite** (**ITOS D-G**). Washington, D.C.: National Environmental Satellite Service, 1972. Series: NOAA technical memorandum NESS; 35 cn QC879.5. U4 no.35

Schwalb, Arthur. **Modified version of the TIROS N/NOAA A-G satellite series** (**NOAA E-J) - advanced TIROS N (ATN).** Washington, D.C.: National Oceanic and Atmospheric Administration, National Earth Satellite Service, 1982. Series: NOAA technical memorandum NESS; 116. QC879.5. U4 no.116

**Monthly report of Meteorological Satellite Center**. Japan : Meteorological Satellite Center, 1996-present QC879.59.J3 M61 CD-ROMs

**National Climatic Data Center's satellite manuals collection.** Collection prepared by Jeff Robel, Remote Sensing and Applications Division, National Climatic Data Center]. Asheville, N.C.: National Climatic Data Center, 2006.

Online access: <a href="ftp://ftp.ncdc.noaa.gov/pub/data/noaalincaccesspublications/">ftp://ftp.ncdc.noaa.gov/pub/data/noaalincaccesspublications/</a> QC879.4.N33 2006 (Online)

National Environmental Satellite, Data, and Information Service, 1996-97. [Washington, D.C.]: The Service, [1998?]

QC879.5 .U67 1996/97

Cheng-Zhi Zou. **National Ice Center sea ice training lecture series : AVHRR imagery.** National Ice Center, 2000? Online access: <a href="http://www.natice.noaa.gov/IICWG%20WEB/JQR-AVHRR\_Imagery.pdf">http://www.natice.noaa.gov/IICWG%20WEB/JQR-AVHRR\_Imagery.pdf</a> QC475.8 .Z6 (Online)

National Operational Meteorological Satellite System: fact sheet. Washington, D.C.: U.S. Dept. of Commerce, Weather Bureau, 1962. TL798.M4 T577 1962

NESDIS GOES & POES programs: papers prepared for the 82nd annual meeting of the American Meteorological Society: Orlando, Florida, January 13-17, 2002. Washington, D.C.: U.S. Dept. of Commerce, National Oceanic and Atmospheric Administration, 2002. QC879.4.A44 2002

Reale, Anthony L. **NESDIS operational soundings in the upper stratosphere.** Washington, DC: U.S. Dept. of Commerce, National Oceanic and Atmospheric Administration, National Environmental Satellite, Data, and Information Service, [2001] QC879.5. U43 no.45

**NESDIS:** who we are, what we do. Silver Spring, Md.: U.S. Dept. of Commerce, National Oceanic and Atmospheric Administration, National Environmental Satellite Data and Information Service, 2005?

Online access: <a href="http://www.nesdis.noaa.gov/About/NESDIS\_captioned.mov">http://www.nesdis.noaa.gov/About/NESDIS\_captioned.mov</a>
QC879.5. U6 2005 CD-ROM

National plan for a common system of meteorological observation satellites (COSMOS): a panel report. Washington, D.C.: U.S. Department of Commerce, Weather Bureau, 1960. QC875.U6 T4 no.3

NOAA environmental data: foundation for Earth observations and data management system. Editors, Allan Eustis and David Vercelli; U.S. Dept. of Commerce, National Oceanic and Atmospheric Administration.

Online access: <a href="http://www.ngdc.noaa.gov/noaa\_pubs/pdf/foundations\_040225.pdf">http://www.ngdc.noaa.gov/noaa\_pubs/pdf/foundations\_040225.pdf</a>
QH541.15.M64 N63 2003

**NOAA KLM user's guide.** Edited by Geoffrey Goodrum, Katherine B. Kidwell, Wayne Winston; contributors, Roberto Aleman ... [et al.]. Computer data and programs.

Asheville, N.C.: U.S. Dept. of Commerce, National Oceanic and Atmospheric Administration, National Environmental Satellite, Data, and Information Service, National Climatic Data Center, Climate Services Division, Satellite Services Branch, [1999-] Updated version as of September 2000

Online access: <a href="http://www2.ncdc.noaa.gov/docs/klm/index.htm">http://www2.ncdc.noaa.gov/docs/klm/index.htm</a>

C 55.281/2-2:IM 1/2/CD July 1999

NOAA-K. National Aeronautics and Space Administration, Goddard Space Flight Center; National Environmental Satellite, Data, and Information Service, Systems Acquisition Office. [Silver Spring, Md.: The Office, 1997?] TL798.M4 N63 1997

Goldstein, Allen. **NOAA-L external independent readiness review : summary briefing.** El Segundo, Calif. : Aerospace Corporation, 2000. TL798.M4 G653 2000

NOAA-L on-orbit verification results: presentation to NOAA, December 4, 2000. NASA/GSFC. [Greenbelt, Md.?: NASA Goddard Space Flight Center?], 2000. TL798.M4 N6312 2000

**NOAA-M.** Greenbelt, Md.: National Aeronautics and Space Administration, Goddard Space Flight Center; Suitland Md.: U.S. Dept. of Commerce, National Oceanic and Atmospheric Administration, National Environmental Satellite, Data and Information Service, [2002?]
TL798.M4 N632 2002

NOAA/NASA Pathfinder climate data. The CD-ROM was created at NGDC by Patrick J. Hayes under the supervision of Ted Habermann. Boulder, Colo.: National Environmental Satellite, Data, and Information Service, National Geophysical Data Center, 1998.

<u>Abstract:</u> CD-ROM hot links to the related Internet Web sites. Documentation, preview and tour of CD-ROM available from NGDC home page. Abstract: Contains seven data sets from the NOAA/NASA Pathfinder Program. The majority of the data are one- by one-degree girded files with many parameters, most of which are climate-related and can be used for analysis and research. Also includes GeoVu Data Browse display program and various data conversion and export programs.

Online access: <a href="http://www.ngdc.noaa.gov/seg/cdroms/Pathfinder98/pathfind.htm">http://www.ngdc.noaa.gov/seg/cdroms/Pathfinder98/pathfind.htm</a> QC981.8.C5 H39 1998 CD-ROM

NOAA operational sounding products from advanced-TOVS polar orbiting environmental satellites. Washington, D.C.: U.S. Dept. of Commerce, National Oceanic and Atmospheric Administration, National Environmental Satellite, Data, and Information Service; Springfield, Va.: Available from the National Technical Information Service, U.S. Dept. of Commerce, 2001. TD178.8. U6 A2 no.102

NOAA operational sounding products for advanced-TOVS, 2002. Washington, D.C.: U.S. Dept. of Commerce, National Oceanic and Atmospheric Administration, National Environmental Satellite, Data, and Information Service; Springfield, Va.: Available from the National Technical Information Service, U.S. Dept. of Commerce, 2002. TD178.8.U6 A2 no.107

Paris, Cecil A. **NOAA polar satellite calibration : a system description.** Washington, D.C. : U.S. Dept. of Commerce, National Oceanic and Atmospheric Administration, National Environmental Satellite, Data, and Information Service, [1994]. Series: NOAA technical report NESDIS; 77. QC879.5. U47 no.77

Kidwell, Katherine B. **NOAA polar orbiter data** (**TIROS-N and NOAA-6**) **users guide.** Washington, D.C.: National Oceanic and Atmospheric Administration, Environmental Data and Information Service, National Climatic Center, Satellite Data Services Division, 1981.

Updated version of November 1998 also available online: <a href="http://www2.ncdc.noaa.gov/docs/podug/index.htm">http://www2.ncdc.noaa.gov/docs/podug/index.htm</a> QC879.5 .N6

Kidwell, Katherine B. **NOAA polar orbiter data** (**TIROS-N, NOAA-6, and NOAA-7**) **users guide.** Washington, D.C.: National Oceanic and Atmospheric Administration, Environmental Data and Information Service, National Climatic Center, Satellite Data Services Division, 1981.

Updated version of November 1998 also available online: <a href="http://www2.ncdc.noaa.gov/docs/podug/index.htm">http://www2.ncdc.noaa.gov/docs/podug/index.htm</a> QC879.5 .N62

Kidwell, Katherine B. **NOAA polar orbiter data** (**TIROS-N, NOAA-6, NOAA-7, and NOAA-8) users guide.** Washington, D.C.: National Oceanic and Atmospheric Administration, National Environmental Satellite, Data, and Information Service, National Climatic Data Center, Satellite Data Services Division, 1984. Updated version of November 1998 also available online: <a href="http://www2.ncdc.noaa.gov/docs/podug/index.htm">http://www2.ncdc.noaa.gov/docs/podug/index.htm</a> QC879.5.N622

Kidwell, Katherine B. **NOAA polar orbiter data** (**TIROS-N, NOAA-6, NOAA-7, NOAA-8, NOAA-9 and NOAA-10**) **users guide.** Rev. January 1988. Washington, D.C.: National Oceanic and Atmospheric Administration, National Environmental Satellite, Data, and Information Service, National Climatic Data Center, Satellite Data Services Division, 1986.

Updated version of November 1998 also available online: <a href="http://www2.ncdc.noaa.gov/docs/podug/index.htm">http://www2.ncdc.noaa.gov/docs/podug/index.htm</a> QC879.5 .N622

Kidwell, Katherine B. NOAA polar orbiter data (TIROS-N, NOAA-6, NOAA-7, NOAA-8, NOAA-9, NOAA-10 & NOAA-11) users guide. Rev. Jan. 1988, NOAA-11 update Dec. 1988. Washington, D.C.: National Oceanic and Atmospheric Administration, National Environmental Satellite, Data, and Information Service, National Climatic Data Center, Satellite Data Services Division, 1988. Updated version of November 1998 also available online: http://www2.ncdc.noaa.gov/docs/podug/index.htm

QC879.5 .N622 1988a

Kidwell, Katherine B. NOAA polar orbiter data users guide (TIROS-N, NOAA-6, NOAA-7, NOAA-8, NOAA-9, NOAA-10, NOAA-11, and NOAA-12). Washington, D.C.: National Oceanic and Atmospheric Administration, National Environmental Satellite, Data, and Information Service, National Climatic Data Center, Satellite Data

Updated version of November 1998 also available online:

http://www2.ncdc.noaa.gov/docs/podug/index.htm

QC879.5 .N622 1991

Services Division, [1991]

Kidwell, Katherine B. NOAA polar orbiter data users guide: (TIROS-N, NOAA-6, NOAA-7, NOAA-8, NOAA-9 NOAA-10, NOAA-11, NOAA-12, NOAA-13, and NOAA-14). Washington, D.C.: National Oceanic and Atmospheric Administration, National Environmental Satellite, Data, and Information Service, National Climatic Data Center, Satellite Data Services Division, [1995] Updated version of November 1998 also available online: <a href="http://www2.ncdc.noaa.gov/docs/podug/index.htm">http://www2.ncdc.noaa.gov/docs/podug/index.htm</a> QC879.5.N6221995

**NOAA satellite programs briefing.** [Washington, D.C.?] : National Oceanic and Atmospheric Administration, National Environmental Satellite, Data, and Information Service, 1985. NESDIS programs, NOAA satellite operations. QC879.5 .N65 1985

**NOAA satellites theme page**. Silver Spring, Md.: National Oceanic and Atmospheric Administration, [1999?-]

Online access: <a href="http://www.noaa.gov/satellites.html">http://www.noaa.gov/satellites.html</a>

NOAA satellites: will weather forecasting be put at risk?: hearing before the Subcommittee on Environment, Technology, and Standards, Committee on Science, House of Representatives, One Hundred Eighth Congress, first session, July 15, 2003. Washington, D.C.: U.S. G.P.O., 2003. KF27.S3965 2003

**NOAA's storm watch.** Silver Spring, Md.: National Oceanic and Atmospheric Administration (NOAA), 1999-

Online access: <a href="http://www.noaa.gov/stormwatch/">http://www.noaa.gov/stormwatch/</a>

QC941.N63 1999

Clapp, Philip F. Northern Hemisphere cloud cover for selected late fall seasons using **TIROS nephanalyses.** Suitland, Md.: U.S. Dept. of Commerce, Environmental Science Services Administration, Weather Bureau, National Meteorological Center, 1968. Series: Technical memorandum (United States. Environmental Science Services Administration); no. 44.

Online access: <a href="http://docs.lib.noaa.gov/rescue/JNWP/Clapp\_1968.PDF">http://docs.lib.noaa.gov/rescue/JNWP/Clapp\_1968.PDF</a>
Online access: <a href="http://www.ngdc.noaa.gov/seg/fliers/pathfinder.shtml">http://www.ngdc.noaa.gov/seg/fliers/pathfinder.shtml</a> (Related link) WBTM Q09.312 U583t no.44
QC996 .T33 no. 44 RAREBOOK

NPOESS: sentinels against the storm.: National Polar-orbiting Operational Environmental Satellite System: sentinels against the storm. Silver Spring, Md.: U.S. Dept. of Commerce, National Oceanic and Atmospheric Administration, National Environmental Satellite, Data and Information Service, NPOESS Integrated Program Office; [Atlanta, Ga.]: The Weather Channel, Inc., c2003. QC879.562.U62 N7 2003 CD-ROM

Grody, Norman C. and William C. Shen. **Observations of Hurricane David (1979) using the microwave sounding unit.** Washington, D.C.: U.S. Dept. of Commerce, National Oceanic and Atmospheric Administration, National Earth Satellite Service, 1982.

QC879.5 .U45 no.88

Tai, C. K. On the spatial and temporal resolving power of satellite data in repeat sampling configuration. Silver Spring, Md.: U.S. Dept. of Commerce, National Oceanic and Atmospheric Administration, National Ocean Service, [Office of Ocean and Earth Sciences, 1995]. Series: NOAA technical memorandum NOS OES; 017. GC58.N633 no.17

**Operational use of weather satellites : preliminary report on task 33.** Norfolk, Va. : U.S. Navy Weather Research Facility, U.S. Naval Air Station, [1960] TL798.M4 O64 1960

Frankel, Morris, Charles L. Bristor. **Perspective locator grids for TIROS pictures.** Washington, D.C.: [U.S. Weather Bureau?], 1962. Series: Report (United States. Weather Bureau. Meteorological Satellite Laboratory); no. 11. M07.362.2 U587re no.11

René V. Cormier. **Photographs from meteorological satellites : a collection of the picture of the month series from ''Monthly Weather Review'', January 1963 to May 1967.** Norfolk, Va. : Navy Weather Research Facility, 1967. "NWRF 33-0667-125." TL798.M4 P5 1967

Sigmund Fritz. **Pictures from meteorological satellites and their interpretations.** [Dordrecht, Holland : D. Reidel Publishing Company, 1964]. Reprinted from: Space

science reviews 3 (1964) 541-580. QC879.59 .F86 1964

**Plan for a National Operational Meteorological Satellite System.** Prepared by Panel on Operational Meteorological Satellites, under the auspices of National Coordinating Committee for Aviation Meteorology. [Washington, D.C.: G.P.O., 1961] TL798.M4 P35 1961

Fritz, S. and H. Wexler. **Planet Earth as seen from space.** [Chicago: University of Chicago Press, 1961]. Reprinted for private circulation from The Solar System, Vol. III: Planets and Satellites, c1961. QB637.F74.1961

Polar orbiting satellites and applications to marine meteorology and oceanography: report of the CMM-IGOSS-IODE Sub-group on Ocean Satellites and Remote Sensing. CMM-IGOSS-IODE Sub-group on Ocean Satellites and Remote Sensing. Geneva: World Meteorological Organization, 1996. QC993.83.M3 no.34

Kondrat'ev, Kirill Iakovlevic, E. P. Borisenkov, A.A. Morozkin. **Prakticheskoe ispol'zovanie dannykh meteorologicheskikh sputnikov.** Leningrad : Gidrometeorologicheskoie iizd-vo, 1966. Translation of title: Practical utilization of meteorological satellite data. M07.362.2 K82p

Chenggang, Yang and Andrew Timchalk. **Precipitation detection with satellite microwave data.** [Washington, D.C.]: National Environmental Satellite, Data, and Information Service, 1988]. Series: NOAA technical report NESDIS; 32. QC879.5. U47 no.32

Whitney, M.B., R.C. Doolittle, and B. Goddard. **Processing and display experiments using digitized ATS-1 spin scan camera data.** Washington, D.C.: National Environmental Satellite Center, 1968. QC879.5 .U45 no.44

Proceedings of the International Meteorological Satellite Workshop, Washington, D.C., November 13-22, 1961. Washington, D.C.: U.S. G.P.O., [1961] TL798.M4 I584 1961

Publications by staff members, National Environmental Satellite Center and final reports on contracts and grants sponsored by the National Environmental Satellite Center, 1967. Washington, D.C.: U.S. Dept. of Commerce, Environmental Science Services Administration, National Environmental Satellite Center, 1968. QC879.5. U4 no.2

Galand, Marina, David Evans. **Radiation damage of the proton MEPED detector on POES (TIROS/NOAA) satellites.** Boulder, Colo.: U.S. Dept. of Commerce, National Oceanic and Atmospheric Administration, Oceanic and Atmospheric Research Laboratories, Space Environment Center, 2000] QC807.5. U66 no.456

D'Souza, Giles. **Rainfall estimation over Africa using satellite data**. Thesis (Ph.D.)--University of Bristol, 1988. QC925.6.A1 D75 1988

Prabhakara, C. ... [et al.]. Rainfall estimation over oceans from scanning multichannel microwave radiometer and special sensor microwave/imager microwave data. Greenbelt, Md.: Goddard Space Flight Center, 1991. QC973 .R34 no.104546

**Reduction and use of data obtained by TIROS meteorological satellites.** Prepared by the National Weather Satellite Center of the United States Weather Bureau at the request of the WMO Executive Committee Panel of Experts on Artificial Satellites. Geneva, Switzerland: Secretariat of the World Meteorological Organization, 1963. Series: Technical note (World Meteorological Organization); no. 49. WMO (Series); no. 131. QC851.W6445 no.131

Svensson, Jan. Remote sensing of atmospheric temperature profiles by TIROS operational vertical sounder. Norrköping: Swedish Meteorological and Hydrological Institute, 1985. Series: SMHI rapporter; Meteorologi och klimatologi; nr. RMK 45. QC851.S872 no.45

Weinreb, M. P. ... [et al.]. **Removing stripes in GOES images by matching empirical distribution functions.** Washington, D.C.: U.S. Dept. of Commerce, National Oceanic and Atmospheric Administration, National Environmental Satellite, Data, and Information Service, [1989]. Series: NOAA technical memorandum NESDIS; 26. QC879.5. U43 no.26

Fritz, Sigmund. **Research with satellite cloud pictures**. U.S. Weather Bureau. [Easton, Pa.: American Institute of Aeronautics and Astronautics, 1963]. Reprinted from Astronautics and Aerospace Engineering, April 1963. QC921.6.R4 F74 1963

Leese, John A. **Role of advection in the formation of vortex cloud patterns**. Bedford, Mass.: Meteorological Research Laboratory, Geophysics Research Directorate, Air Force Cambridge Research Laboratories, 1962. Series: GRD research notes; no. 78; AFCRL (Series); 62-286. Project 6698, task 66982. QC801.U55 no.78

Role of small satellites in NASA and NOAA earth observation programs. Committee on Earth Studies, Space Studies Board, Commission on Physical Sciences, Mathematics,

and Applications, National Research Council. Washington, D.C.: National Academy Press, c2000.

Online access via National Academy Press: <a href="http://www.nap.edu/catalog/9819.html">http://www.nap.edu/catalog/9819.html</a> TL795.4 .R65 2000

Johnson, David S. **Satellite capabilities to 1995 for meteorology and operational hydrology.** [Geneva]: World Meteorological Organization, [1985]. Series: WMO satellite reports; SAT-2; WMO/TD; no. 56. TL798.M4 W6 no.2

Satellite data management at NOAA: hearing before the Subcommittee on Environment, Technology, and Standards, Committee on Science, House of Representatives, One Hundred Seventh Congress, second session, July 24, 2002. Washington, D.C.: GPO, 2002. Y 4.SCI 2:107-80

Ferrigno, Jane G. ... [et al.]. **Satellite image map of Antarctica.**; prepared by the U.S. Geological Survey with joint support from the National Science Foundation Interagency Agreement OPP-9114787. Reston, VA: Interior-Geological Survey; Denver, CO: For sale by U.S. Geological Survey Information Services, 2000. I 19.91:I-2560/2000

Satellite instrument calibration for measuring global climate change: report of a workshop at the University of Maryland Inn and Conference Center, College Park, MD, November 12-14, 2002. Edited by George Ohring ... [et al.]. Gaithersburg, Md.: U.S. Dept. of Commerce, Technology Administration, National Institute of Standards and Technology, 2004. GE149.S38 2004

Kidder, Stanley Q., Thomas H. Vonder Haar. **Satellite meteorology : an introduction**. San Diego, Calif. : Academic Press, c1995. QC879.5 .K53 1995

Elvidge, Chris. **Satellite monitoring of California squid fisheries : nightly DMSP image loops, 1992-2000 full set.** Boulder, Colo. : [U.S. Dept. of Commerce, National Oceanic and Atmospheric Administration], National Geophysical Data Center, 2000. SH374.52.U6 S33 2000

Satellite remote sensing and GIS applications in agricultural meteorology: proceedings of the training workshop 7-11 July, 2003, Dehra Dun, India. Editors, M.V.K. Sivakumar ... [et al.]. Geneva, Switzerland: World Meteorological Organisation, 2004.

G70.39 .S38 2003

Haynes, Robert. **Sentinels in the sky: weather satellites.** [Washington, D.C.]: National Aeronautics and Space Administration, 1988?]. Series: NASA facts; NF-152(S) TL798.M4 H3 1988

Fett, Robert W. Some characteristics of the formative stage of typhoon development: satellite study. Washington, D.C.: [Weather Bureau?], 1964. Presented at: National Conference on the Physics and Dynamics of Clouds, Chicago, March 24-26, 1964. M15.2 U587so

Reichelderfer, Francis W. **Space science aids the weatherman.** [Washington, D.C.: United States Information Services, 1962?] Includes time line: History of U.S Weather Bureau.

TL798.M4 R45 1962

Brodrick, Harold J., Carmella Watkins, and Arnold Gruber. **Statistical and synoptic evaluations of TIROS-N and NOAA-6 retrievals.** Washington, D.C.: National Oceanic and Atmospheric Administration, National Earth Satellite Service, 1981. Series: NOAA technical report NESS; 86.

QC879.5 .U45 no.86

La Seur, N.E., Edward J. Zipser. **Studies of TIROS data over the tropical Atlantic, supplemented by concurrent aircraft** photography. Tallahassee: Dept. of Meteorology, Florida State University, 1964. 551.5 L34

Sigmund Fritz ... [et al.]. **Synoptic use of meteorological satellite data and prospects for the future.** Washington, D.C.: U.S. Dept. of Commerce, Weather Bureau, [1965] QC879.59 .S96 1965

Technical documentation with imagery and digital data: NOAA polar orbiter data user's guide (August 1997) and NOAA global vegetation index user's guide (July 1997). [Produced by National Climatic Data Center]. Version 1.0. Asheville, NC: U.S. Dept. of Commerce, National Oceanic and Atmospheric Administration, National Climatic Data Center, [1997]

<u>Abstract:</u> Contains description of the instruments on the NOAA POES series from TIROS-N through NOAA-14, the level 1b data format that NOAA uses to distribute raw data to users, and derived data products including TOVS soundings, sea surface temperature (SST), mapped GAC, and radiation budget; it also describes the various products derived from NOAA POES data to monitor global vegetation growth and distribution.

Online access: <a href="http://www2.ncdc.noaa.gov/docs/podug/">http://www2.ncdc.noaa.gov/docs/podug/</a> (Polar orbiter data user's guide. Updated November 1998 version); <a href="http://www2.ncdc.noaa.gov/docs/gviug/">http://www2.ncdc.noaa.gov/docs/gviug/</a> (Global vegetation index user's guide)

C 55.281/2-2:IM

**Technical proceedings of the Sixth International TOVS Study Conference, Airlie, Virginia, 1-6 May 1991.** Edited by W.P. Menzel. Madison, Wis.: University of Wisconsin, Space Science and Engineering Center, Cooperative Institute for Meteorological Satellite Studies, [1991] QC879.4 .186 6th 1991

**Technical proceedings of the Seventh International TOVS Study Conference, Igls, Austria, 10-16 February 1993.** Edited by J.R. Eyre. Reading, Berks.: European Centre for Medium-range Weather Forecasts, 1993. QC879.4 .I86 7th (1993)

Fujita, Tetsuya Theodore. **Technique for precise analysis for satellite data. Vol. I, Photogrammetry**. Washington, D.C.: U.S. Dept. of Commerce, Weather Bureau, [1963]. Series: Research paper (University of Chicago, Dept. of Geophysical Sciences. Mesometeorology Project); no. 13. QC879.5. U45 no.14

Popham, R. W. and Maurice Baliles. **TIROS cloud free atlas: North America, Eastern United States, Spring season.** Washington, D. C.: National Environmental Satellite Center, 1967.

M07.362.2 U5887ti

Popham, R. W. and Maurice Baliles. **TIROS cloud free atlas: North America, Western United States, Spring season.** Washington, D. C.: National Environmental Satellite Center, 1966. M07.362.2 U5887ti

Popham, R. W. and Maurice Baliles. **TIROS cloud free atlas: North America, Central United States, Spring season.** Washington, D. C.: National Environmental Satellite Center, 1967.

M07.362.2 U5887ti

Hubert, Lester F. **TIROS I**: camera attitude data, analysis of location errors, and derivation of correction for calibration. Washington, D.C.: [U.S. Weather Bureau?], 1961. Series: Report (United States. Weather Bureau. Meteorological Satellite Laboratory); no. 5. Supplement: Canadian grids for TIROS I: additional orientation data errata / by Lester F. Hubert. Washington, D.C.,1961. M07.362.2 U587re no.5

**TIROS I picture documentation.** United States Weather Bureau. Washington, D.C.: Meteorological Satellite Laboratory, 1961. "This preliminary draft documents picture sequences from orbit passes 1 through 109." M:77 U587ti

**TIROS II radiation data catalog.** By staff members of the Aeronomy and Meteorology Division, Goddard Space Flight Center, and the Meteorological Satellite Laboratory, United States Weather Bureau.[Greenbelt, Md.: The Center,] 1961. TL798.M4 U552

**TIROS:** a story of achievement. Astro-Electronics Division, Defense Electronic Products, Radio Corporation of America. Princeton, N.J.: The Division, 1964. AED P-

5167A.

TL798.M4 T576 1964

Popham, R. W. and Maurice Baliles. **TIROS cloud free atlas: North America, Western United States, Spring season.** Washington, D. C.: National Environmental Satellite Center, 1966.

M07.362.2 U5887ti

Popham, R. W. and Maurice Baliles. **TIROS cloud free atlas: North America, Eastern United States, Spring season.** Washington, D. C.: National Environmental Satellite Center, 1967.

M07.362.2 U5887ti

Wexler, Harry. **TIROS experiment results.** [Dordrecht, Holland: D. Reidel Publishing Company, 1962] Reprinted from: Space science reviews, 1 (1962) 7-27. TL798.M4 W49 1962 TL798.M4 W393 1962

**TIROS : Television Infra-red Observation Satellite** / [National Aeronautics and Space Administration]. [Washington, D.C. : G.P.O., 1961] TL798.M4 T577 1961

TIROS: weather observation satellite built for NASA by Radio Corporation of America. RCA. Princeton, N.J.: Radio Corporation of America, Astro-Electronics Division, 1963?
TL798.M4 T57 1963

**TIROS Operational Satellite (TOS) System : fact sheet.** U.S. Dept. of Commerce, Weather Bureau. June 1965. TL798.M4 T577 1965

Day, R. M. **TIROS operational vertical sounder. Subtask: instrument sequencing and control study: final report.** Albuquerque, N.M.: Gulton Industries, Inc., Data Systems Division, 1973. Contract 2-35402. QC879.25 .G823

Goranson, R. W. **TIROS operational vertical sounder. Subtask: analog channel study: final report.** Albuquerque, N.M.: Gulton Industries, Inc., Data Systems Division, 1973. Contract 2-35402. OC879.25 .G822

**TIROS** operational vertical sounder, basic sounder unit. Subtask; scanner mechanism design and test report: final report. Anaheim: Beckman Instruments, Inc., Advanced Technology Operations, 1973. "FR-1110-102."Contract 2-35402. QC879.25.B4

**TIROS** operational vertical sounder, basic sounder unit. Design definition study: final system report. Albuquerque, N.M.: Gulton Industries, Inc., Data Systems Division, 1973. Contract 2-35402. QC879.25 .G8

**TIROS** operational vertical sounder, basic sounder unit. Subtask; optics design and test report: final report. Anaheim: Beckman Instruments, Inc., Advanced Technology Operations, 1973. "FR-1110-104." Prepared for Gulton Industries, inc., Data Systems Division, which was under contract: 2-35402 to the National Environmental Satellite Service. Vol.2, Appendix to final report, by B.D Henderson. QC879.25.B422 v.1 QC879.25.B422 v.2

Fett, Robert W. **TIROS** photographs and mosaic sequences of tropical cyclones in the western Pacific during 1962. Washington, D.C.: U.S. Dept. of Commerce, Weather Bureau, [1964] QC879.5.U45 no.32

Jakes, John. **TIROS, weather eye in space.** New York, N.Y.: J. Messner, [1966] TL798.M4 J3 1966

Hussey, W. John. **TIROS-N polar orbiting environmental satellite system.**Washington, D.C.: National Environmental Satellite Service, 1977. Presented at the Tenth Session of the ESCAP/WMO Typhoon Committee on October 28, 1977 in Tokyo. TL798.M4 H842

Schwalb, Arthur. **TIROS-N/NOAA A-G satellite series.** Washington, D.C.: National Environmental Satellite Service, 1978. NOAA technical memorandum; NESS 95. QC879.5. U4 no.95

Raben, V. J. ... [et al.]. **TIROS/NOAA satellites space environment monitor data archive documentation: 1995 update.** Boulder, Colo.: U.S. Dept. of Commerce, National Oceanic and Atmospheric Administration, Environmental Research Laboratories, Space Environment Laboratory, 1995] QC807.5.U6 S3 no.86

Hill, V. J., D.S. Evans, H.H. Sauer. **TIROS/NOAA satellites space environment monitor archive tape documentation: 1988 update.** Boulder, Colo.: U.S. Dept. of Commerce, National Oceanic and Atmospheric Administration, Environmental Research Laboratories, [1988]. Series: NOAA technical memorandum ERL SEL; 77. QC807.5.U6 S3 no.77

Hill, V. J., D.S. Evans, H.H. Sauer. **TIROS/NOAA satellites space environment monitor archive tape documentation**. Boulder, Colo.: National Oceanic and Atmospheric Administration, Environmental Research Laboratories, Space Environment

Laboratory, 1985. Series: NOAA technical memorandum ERL SEL; 71. QC807.5.U6 S3 no.71

Raben, V. J. ...[et al.]. **TIROS/NOAA** satellites space environment monitor data archive documentation: **1995** update. Boulder, Colo.: U.S. Dept. of Commerce, National Oceanic and Atmospheric Administration, Environmental Research Laboratories, Space Environment Laboratory, 1995]. Series: NOAA technical memorandum ERL SEL; 86. QC807.5.U6 S3 no.86

Barnes, James C., Michael D. Smallwood. **TIROS-N series direct readout services users guide.** Washington, D.C.: National Oceanic and Atmospheric Administration, National Earth Satellite Service, 1982. TL798.4 .B3

Seale, R. A., R.H. Bushnell. **TIROS-N/NOAA A-J space environment monitor subsystem.** Boulder, Colo.: National Oceanic and Atmospheric Administration, Environmental Research Laboratories, Space Environment Laboratory, 1987. Series: NOAA technical memorandum ERL SEL; 75. QC807.5.U6 S3 no.75

Hussey, W. John. **TIROS-N/NOAA operational satellite system.** Washington, D.C.: National Environmental Satellite Service, 1979. Presented at the NOAA-A Scientific Colloquium on May 3, 1979 in Washington, D. C. and on May 5, 1979 in Geneva, Switzerland.

TL798.M4 H843

Hernandez, Angeles, Graeme Kelly and Sakari Uppala. **TOVS/ATOVS observing system in ERA-40.** TOVS/ATOVS observing system in the European Centre for Medium Range Weather Forecasts 40-year Re-analysis Project. Reading, Berkshire, U.K.: European Centre for Medium Range Weather Forecasts, 2004. QC994.95 .E7 no.16

**Toward a global earth observation system of systems : future national operational environmental satellite systems**. Silver Spring, Md.? : U.S. Dept. of Commerce, National Oceanic and Atmospheric Administration, 2005? QC879.4 T6 2005 CD-ROM

Weinreb, M. P. ... [et al.]. **Transmittances for the TIROS operational vertical sounder.** Washington, D.C.: National Oceanic and Atmospheric Administration, National Earth Satellite Service, 1981. Series: NOAA technical report NESS; 85. QC879.5. U45 no.85.

Johnson, McClure H. and Robert W. Fett. **Tropospheric conditions over the tropical Atlantic as observed by two TIROS satellites and research aircraft during 22 September 1962.** Washington, D.C.: U.S. Dept. of Commerce, Weather Bureau, [1964].

Series: Meteorological Satellite Laboratory report; no. 29.

QC879.5 .U45 no.29

The use of earth observing satellites for hazard support [electronic resource]: assessments & scenarios: final report of the CEOS Disaster Management Support Group. Silver Spring, Md.: U.S. Dept. of Commerce], National Oceanic and

Atmospheric Administration, 2003?

Online access:

 $\underline{http://ceos.esa.int/plenary16/papers/plenary16\_doc14\_dmsg\_final/final\_report/DMSG\_final.html$ 

QC879.562.U6 C465 2002

Hanson, Donald M. **Use of meteorological satellite data in analysis and forecasting.** Washington, D.C.: [s.n.], 1963. Series: Technical note (United States. Office of Forecast Development); no. 13. M(055) U587of no.13

The Utilization of satellite data and dynamics in understanding and predicting global weather phenomena. University Park, Pa.: Pennsylvania State University, Dept. of Meteorology, 1985.

TL521.3.C6 A3 no. 171577

Weather satellites: economies available by converging government meteorological satellites: report to Congressional committees and subcommittees. Washington, D.C.: U. S. General Accounting Office., [1987] TL798.M4 U5

**Weather analysis from satellite observations.** Norfolk, Va.: U.S. Navy Weather Research Facility, U.S. Naval Air Station, [1960] NWRF 33-1260-039. TL798.M4 W43 1960

**Weather satellite systems.** [Washington, D.C.: U.S. Dept. of Commerce, Weather Bureau, National Weather Satellite Center, 1963] TL798.M4 M3 1963

**Weather satellites.** U.S. Dept. of Commerce, Weather Bureau. [Washington, D.C.: G.P.O., 1962] TL798.M4 W438 1962

Weather satellites: economies available by converging government meteorological satellites: report to Congressional committees and subcommittees. Washington, D.C.: U. S. General Accounting Office, [1987] TL798.M4 U5

Weather satellites: user views on the consequences of eliminating a civilian polar orbiter: report to Chairman, Subcommittee on Natural Resources, Agriculture


Research, and Environment, Committee on Science and Technology, House of Representatives. Washington, D.C.: U. S. General Accounting Office, 1986. TL798.M4 U5 1986

Timchalk, A., L. F. Hubert, and S. Fritz. **Wind speeds from TIROS pictures of storms in the tropics.** Washington, D.C.: U.S. Dept. of Commerce, Weather Bureau, [1965]. Series: Meteorological Satellite Laboratory report; no. 33. QC879.5. U45 no.33

World Ocean Circulation Experiment satellite data CD-ROM. World Ocean Circulation Experiment, Florida State University, NASA, Physical Oceanography DAAC. Southampton, U.K.: WOCE International Project Office, Data Information Unit; Silver Spring, Md.: Available from the U.S. National Oceanographic Data Center, 1998-

GC228.5 .W45 1998 CD-ROM (disc 13)

World Weather Watch global observing system; satellite sub-system: information on meteorological and other environmental satellites. 2nd ed. Geneva, Switzerland: Secretariat of the World Meteorological Organization, 1989. WMO (Series); no. 411. QC851.W6445 no.411



TIROS I images of North Pacific storm system on May 19-20, 1960. TIROS I launch on upper left; TIROS I satellite on upper right; processing images on lower left.

# III. Internet Resources on TIROS, other Meteorological Satellites, and Satellite Meteorology

[The entries bellow are listed in alphabetical order by the website title. The URL addresses were viewed for their accuracy between August 2006 and January 2007]

The advanced very high resolution radiometer (AVHRR): a brief reference guide / David A. Hastings. U.S. Dept. of Commerce, National Oceanic and Atmospheric Administration, National Geophysical Data Center. In: Journal Photogrammetric Engineering and Remote Sensing, v. 58, no. 8, August 1992, pp. 1183-1188. http://www.ngdc.noaa.gov/seg/cdroms/AVHRR97\_d1/avhrr2.htm

American Institute of Aeronautics and Astronautics home page. American Institute of Aeronautics and Astronautics, Inc., 2007 <a href="http://www.aiaa.org/index.cfm">http://www.aiaa.org/index.cfm</a>

Automatic Weather Stations Project and Antarctic Meteorological Research Center. Space Science and Engineering Center, University of Wisconsin-Madison, 2007? <a href="http://amrc.ssec.wisc.edu/index.html">http://amrc.ssec.wisc.edu/index.html</a>

CIMSS real-time GOES page. CIMSS is the Cooperative Institute for Meteorological Satellite Studies formed through a Memorandum of Understanding between the University of Wisconsin-Madison (UW-Madison), the National Oceanic and Atmospheric Administration (NOAA) and the National Aeronautics and Space Administration (NASA). CIMSS scientists conduct research using passive remote sensing systems for meteorological and surface-based applications. http://cimss.ssec.wisc.edu/goes/realtime/realtime.html

CIMSS GOES real-time derived products. Cooperative Institute for Meteorological Satellite Studies, 2007. This website contains various GOES derived product images (DPI) as well as composite displays made routinely at CIMSS, usually every hour, using current GOES multi-spectral sounding data. <a href="http://cimss.ssec.wisc.edu/goes/rt/">http://cimss.ssec.wisc.edu/goes/rt/</a>

**CIMSS tropical cyclones.** Cooperative Institute for Meteorological Satellite Studies, 2007. <a href="http://cimss.ssec.wisc.edu/tropic/tropic.html">http://cimss.ssec.wisc.edu/tropic/tropic.html</a>

**CIRA : Cooperative Institute for Research in the Atmosphere.** Cooperative Institute for Research in the Atmosphere, Colorado State University. Fort Collins, CO, 2006. <a href="http://www.cira.colostate.edu/">http://www.cira.colostate.edu/</a>

CIRS's AMSU website. Cooperative Institute for Research in the Atmosphere, Colorado State University. Fort Collins, CO, 2006. AMSU stands for Advanced Microwave Sounding Unit. It is derived from the Microwave Sounding Unit (MSU) which began service in 1978 on TIROS-N and continued on the NOAA 6 through 14 satellites. http://amsu.cira.colostate.edu/

**NASM space artifacts : civilian space applications : TIROS.** Washington, D.C. : Smithsonian, National Air and Space Museum, Space History Division, 1999. http://www.nasm.si.edu/research/dsh/artifacts/CS-TIROS.htm

**COMET : Cooperative Program for Operational Meteorology, Education and Training.** University Corporation for Atmospheric Research, National Center for Atmospheric Research. <a href="http://www.comet.ucar.edu/">http://www.comet.ucar.edu/</a>

Comprehensive Large Array-data Stewardship System (CLASS). Silver Spring, MD: NOAA, National Environmental Satellites, Data, and Information Service (NESDIS). The Comprehensive Large Array-data Stewardship System (CLASS) is an electronic library of NOAA environmental data. This web site provides capabilities for finding and obtaining those data. CLASS is NOAA's premiere on-line facility for the distribution of NOAA and US Department of Defense (DoD) Polar-orbiting Operational Environmental Satellite (POES) data, NOAA's Geostationary Operational Environmental Satellite (GOES) data, and derived data. http://www.class.noaa.gov/nsaa/products/welcome

Cooperative Institute for Meteorological Satellite Studies. University Wisconsin-Madison, Space Science and Engineering Center, 2006. <a href="http://cimss.ssec.wisc.edu/">http://cimss.ssec.wisc.edu/</a>

**Destination Earth : 40+ years of Earth Science : Television Infrared Observation Satellite (TIROS).** National Aeronautics and Space Administration (NASA). Washington, D.C., 2004. <a href="http://www.earth.nasa.gov/history/TIROS/TIROS.html">http://www.earth.nasa.gov/history/TIROS/TIROS.html</a>

**Destination Earth : 40+ years of Earth Science : NOAA Program.** National Aeronautics and Space Administration (NASA). Washington, D.C., 2004. http://www.earth.nasa.gov/history/noaa/noaa.html

**EUMETSAT home**. European Organisation for the Exploitation of Meteorological Satellites. In English and French.

http://www.eumetsat.int/Home/Head/FAQ/index.htm?l=en (English version) http://www.eumetsat.int/Home/index.htm?l=fr (French version)

**Earth Observing System Data Gateway.** National Aeronautics and Space Administration (NASA). Washington, D.C., 2007. Science data products from NASA. <a href="http://redhook.gsfc.nasa.gov/~imswww/pub/imswelcome/plain.html">http://redhook.gsfc.nasa.gov/~imswww/pub/imswelcome/plain.html</a>

Global Climate Observing System (GCOS) home page. The Global Climate Observing System (GCOS) was established in 1992 to ensure that the observations and information needed to address climate-related issues are obtained and made available to all potential users. It is co-sponsored by the World Meteorological Organization (WMO), the Intergovernmental Oceanographic Commission (IOC) of UNESCO, the United Nations Environment Programme (UNEP) and the International Council for Science (ICSU). <a href="http://www.wmo.ch/web/gcos/gcoshome.html">http://www.wmo.ch/web/gcos/gcoshome.html</a>

**Goddard Library: Goddard's projects directory.** NASA Goddard Space Flight Center, 2006. <a href="http://library01.gsfc.nasa.gov/cgi-bin/gdprojs/searchform.pl">http://library01.gsfc.nasa.gov/cgi-bin/gdprojs/searchform.pl</a>. [Search database on: "TIROS"]

GOES Project science. NASA, NOAA, 2007. http://goes.gsfc.nasa.gov/

GOES soundings: GOES sounder temperature and moisture products. U.S. Dept. Of Commerce, National Oceanic and Atmospheric Administration, National Environmental Satellite, Data, and Information Service. Silver Spring, MD, 2006. <a href="http://www.orbit.nesdis.noaa.gov/smcd/opdb/goes/soundings/index.html">http://www.orbit.nesdis.noaa.gov/smcd/opdb/goes/soundings/index.html</a>

GOES-East satellite products from the Global Hydrology and Climate Center.

NASA, 2007. The GHCC obtains GOES East (GOES-12) real-time satellite data from a roof-top antenna. Data from both the Imager and Sounder instruments on-board the GOES satellite are ingested and are used to monitor developing weather conditions and to develop a number of useful products. The Imager provides high spatial resolution images

(1 km visible and 4 km infrared) of the CONtinental United States (CONUS) up to 4 times an hour for 5 spectral channels. The Sounder provides 10 km resolution data of the CONUS once an hour for 19 spectral channels. http://wwwghcc.msfc.nasa.gov/goesprod/

**Hurricanes.** U.S. Dept. Of Commerce, National Oceanic and Atmospheric Administration. Silver Spring, MD, 2006. <a href="http://hurricanes.noaa.gov/">http://hurricanes.noaa.gov/</a>

International Satellite Cloud Climatology Project (ISCCP): catalog of data and products / compiled and edited by Katherine B. Kidwell and Daniel R. Poltar. Ashville, N.C.: National Oceanic and Atmospheric Administration (NOAA), National Environmental Satellites, Data, and Information Services (NESDIS), National Climatic Data Center (NCDC), 1998. (September 1998) Online access: <a href="http://www2.ncdc.noaa.gov/docs/isccp/cover.htm">http://www2.ncdc.noaa.gov/docs/isccp/cover.htm</a>

Jonathan McDowell. **Jonathan's Space home page.** 2006. Jonathan McDowell, astrophysicist working at the <u>Harvard-Smithsonian Center for Astrophysics</u>. http://www.planet4589.org/space/

**Landsat satellites.** U. S. Dept. of Interior, U.S. Geological Survey, 2007. <a href="http://landsat7.usgs.gov/">http://landsat7.usgs.gov/</a>

Manual of synoptic satellite meteorology conceptual models and case studies. Version 6.0. Contributed by DHMZ, FMI, KNMI, ZAMG; supported by EUMETSAT. <a href="http://www.zamg.ac.at/docu/Manual/">http://www.zamg.ac.at/docu/Manual/</a>

**MetEd:** satellite meteorology. University Corporation for Atmospheric Research, National Center for Atmospheric Research. http://meted.ucar.edu/topics\_satellite.php

**Meteorological satellites**. U.S. Centennial of Flight Commission. http://www.centennialofflight.gov/essay/SPACEFLIGHT/metsats/SP35.htm Monitoring stratospheric ozone. Australian Government, Bureau of Meteorology, 2007. The Bureau monitors ozone so that it can have data for the initialization and verification of global modeling and analysis products, so that we can detect long term trends and in order to resolve questions about the dynamics of the stratosphere and the ozone layer. The Bureau's network is a part of the WMO's Global Atmosphere Watch. <a href="http://www.bom.gov.au/inside/oeb/atmoswatch/aboutozone.shtml">http://www.bom.gov.au/inside/oeb/atmoswatch/aboutozone.shtml</a>

NASA Earth Observatory home page. National Aeronautics and Space Administration. Washington, D.C., 2007? The purpose of NASA's Earth Observatory is to provide a freely-accessible publication on the Internet where the public can obtain new satellite imagery and scientific information about our home planet. The focus is on Earth's climate and environmental change. In particular, we hope our site is useful to public media and educators. Any and all materials published on the Earth Observatory are freely available for re-publication or re-use, except where copyright is indicated. <a href="http://earthobservatory.nasa.gov/">http://earthobservatory.nasa.gov/</a>

**NASA home page.** National Aeronautics and Space Administration. Washington, D.C., 2007. <a href="http://www.nasa.gov/">http://www.nasa.gov/</a>

**NASA History Division home page.** National Aeronautics and Space Administration. Washington, D.C., 2006. <a href="http://history.nasa.gov/">http://history.nasa.gov/</a>

National Aeronautics and Space Agency photographs. The Dwight D. Eisenhower Presidential Library and Museum. Abilene, KS. <a href="http://www.eisenhower.archives.gov/avwebsite/selectlistofphotographs/19531961/space/Space\_Related\_Photographs.html">http://www.eisenhower.archives.gov/avwebsite/selectlistofphotographs/19531961/space/Space\_Related\_Photographs.html</a>

**National Air and Space Museum home page.** Smithsonian Institution. Washington, D.C., 2007. The Smithsonian Institution's National Air and Space Museum maintains the largest collection of historic air and spacecraft in the world. It is also a vital center for research into the history, science, and technology of aviation and space flight, as well as planetary science and terrestrial geology and geophysics. http://www.nasm.si.edu/museum/

National Hurricane Center/Tropical Prediction Center home page. National Oceanic and Atmospheric Administration, National Weather Service, National Hurricane Center/Tropical Prediction Center. Miami, FL, 2007. <a href="http://www.nhc.noaa.gov/index.shtml">http://www.nhc.noaa.gov/index.shtml</a>

**NESDIS/StAR/CoRP/RAMMB comprehensive publications list.** NOAA, National Environmental Satellites, Data, and Information Service (NESDIS). Silver Spring, MD, 2006. http://rammb.cira.colostate.edu/resources/publications.asp

**NOAA CoastWatch.** U.S. Dept. Of Commerce, National Oceanic and Atmospheric Administration, National Environmental Satellite, Data, and Information Service,

Satellite Services Division. Silver Spring, MD, 2006. http://coastwatch.noaa.gov/cw\_index.html

**NOAA Data and Applications.** Australian Government, Bureau of Meteorology, 2007. <a href="http://www.bom.gov.au/weather/satellite/paper1NOAA.shtml">http://www.bom.gov.au/weather/satellite/paper1NOAA.shtml</a>

**NOAA Photo Library : NOAA in space.** Prepared by Albert E. Theberge Jr. Silver Spring, MD: NOAA Central Library.

http://www.photolib.noaa.gov/space/index.html
http://www.photolib.noaa.gov/space/spind2.htm (Catalog of images)

NOAA Satellite and Information Service: National Environmental Satellites, Data, and Information Service (NESDIS). U.S. Dept. Of Commerce, National Oceanic and Atmospheric Administration, National Environmental Satellite, Data, and Information Service. Silver Spring, MD, 2007. NESDIS home page provides timely access to global environmental data from satellites and other sources to promote, protect, and enhance the Nation's economy, security, environment, and quality of life. <a href="http://www.nesdis.noaa.gov/">http://www.nesdis.noaa.gov/</a>

**NOAAWatch: NOAA's all hazard monitor.** Silver Spring, Md.: U.S. National Oceanic and Atmospheric Administration, 2006-present.

Web portal offering information about ongoing environmental events, and explains the role of NOAA in prediction, monitoring, and recovery from environmental hazards. It provides public access to current information on a number of environmental threats ranging from oil spills, to hurricanes and tsunamis, to space weather. NOAAWatch integrates NOAA data, products, observations, satellite images, and other information pertaining to environmental hazards. It pulls many of NOAA's Web offerings together so that web visitors can get all NOAA information related to a storm or event on one site. <a href="http://www.noaawatch.gov/">http://www.noaawatch.gov/</a>

NPOESS: National Polar-orbiting Operational Environmental Satellite System.

U.S. Dept. Of Commerce, National Oceanic and Atmospheric Administration, National Environmental Satellite, Data, and Information Service (NESDIS). Silver Spring, MD, 2007. NPOESS home page provides timely information and data from the NPOESS satellite system. The National Polar-orbiting Operational Environmental Satellite System (NPOESS) is a satellite system used to monitor global environmental conditions, and collect and disseminate data related to: weather, atmosphere, oceans, land and near-space

**Other satellites.** Australian Government, Bureau of Meteorology, 2007. http://www.bom.gov.au/weather/satellite/paper1Other.shtml

environment. http://www.ipo.noaa.gov/

**PO.DAC home.** NASA, Jet Propulsion Laboratory, California Institute of Technology, Pasadena, CA, 1999-2007. <a href="http://podaac.jpl.nasa.gov/">http://podaac.jpl.nasa.gov/</a>

**Polar Orbiting Satellite Data Archive.** Australian Government, Bureau of Meteorology, 2007. The Bureau of Meteorology receives polar orbiter data (i.e. data from satellites whose orbit cross the north and south poles) from two satellites, USA's NOAA satellite, and China's FY-1D satellite.

http://www.bom.gov.au/sat/archive\_new/orbsat.shtml

**Polar-orbiting weather satellites.** Developed by Don Hillger and Gary Toth, Colorado State University, 2001-2007. The home page serves as a checklists of polar-orbiting weather satellites, launch dates, and images of the satellites. <a href="http://www1.cira.colostate.edu/ramm/hillger/polar-wx.htm">http://www1.cira.colostate.edu/ramm/hillger/polar-wx.htm</a>

**RAMSDIS online : real-time satellite data animations.** CIRA/RAMM of Colorado State University, 2006. <a href="http://www1.cira.colostate.edu/ramm/Rmsdsol/main.html">http://www1.cira.colostate.edu/ramm/Rmsdsol/main.html</a>

**RAP Real-time weather data : satellite.** National Center for Atmospheric Research (NCAR), 2007. <a href="http://www.rap.ucar.edu/weather/satellite/">http://www.rap.ucar.edu/weather/satellite/</a>

Satellite and Mesometeorology Research Project Reports. Texas Tech University, Wind Science and Engineering Research Center. Lubbock, TX, 2007. <a href="http://www.wind.ttu.edu/Pubs/Fujita01.php">http://www.wind.ttu.edu/Pubs/Fujita01.php</a>

**Satellite interpretation discussion: NOAA/NESDIS.** Regional and Mesoscale Meteorology Team, Cooperative Institute for Research in the Atmosphere (CIRA), Colorado State University. Fort Collins, CO, 2005. http://www1.cira.colostate.edu/ramm/picoday/discussion.html

**Satellite imagery.** NOAA, National Weather Service, Central Pacific Hurricane Center, Honolulu Forecast Office, 2007? http://www.prh.noaa.gov/cphc/pages/csatellite.php

**Satellite imagery.** NOAA, National Weather Service, Western Region Headquarters, Salt Lake City, 2007? <a href="http://www.wrh.noaa.gov/satellite/">http://www.wrh.noaa.gov/satellite/</a>

**Satellite images.** Australian Government, Bureau of Meteorology, 2007. The Bureau collects and uses data from satellites in the World Meteorological Organization's World Weather Watch system. This satellite information enables national weather services like the Bureau to monitor day to day weather conditions and longer term climate change over the entire globe. <a href="http://www.bom.gov.au/weather/satellite/">http://www.bom.gov.au/weather/satellite/</a>

**Satellite Services Division home page.** U.S. Dept. Of Commerce, National Oceanic and Atmospheric Administration, National Environmental Satellite, Data, and Information Service, Satellite Services Division. Silver Spring, MD, 2006. <a href="http://www.ssd.noaa.gov/">http://www.ssd.noaa.gov/</a>

Satellite Services Division: precipitation products: Real Time Satellite Data, North American GOES Imagery. U.S. Dept. Of Commerce, National Oceanic and Atmospheric Administration, National Environmental Satellite, Data, and Information Service. Silver Spring, MD, 2006. http://www.ssd.noaa.gov/PS/PCPN/pcpn-na.html

**Satellite Services Division : volcano products.** U.S. Dept. Of Commerce, National Oceanic and Atmospheric Administration, National Environmental Satellite, Data, and Information Service. Silver Spring, MD, 2006. <a href="http://www.ssd.noaa.gov/VAAC/">http://www.ssd.noaa.gov/VAAC/</a>

Satellite tracking. Science@NASA, 2006. http://science.nasa.gov/realtime/

**Satellite Meteorology.** Naval Research Laboratory, Monterey Marine Meteorology Division (code 7500), 2006. http://www.nrlmry.navy.mil/sat\_products.html

**Satellite meteorology : online remote sensing guide.** Prepared by WW2010, Urbana-Champaign : University of Illinois. http://ww2010.atmos.uiuc.edu/(Gh)/guides/rs/sat/home.rxml

**Satellite meteorology for grades 7 – 12**. Created at the University of Wisconsin, Madison. 2004. <a href="http://cimss.ssec.wisc.edu/satmet/">http://cimss.ssec.wisc.edu/satmet/</a>

**Satellite meteorology glossary and list of acronyms**. Created at the University of Wisconsin, Madison. 2004. http://cimss.ssec.wisc.edu/satmet/glossary/glossary.html

**Satellite products and archives.** Australian Government, Bureau of Meteorology. 2007. <a href="http://www.bom.gov.au/weather/satellite/">http://www.bom.gov.au/weather/satellite/</a>

**Satellites.** U.S. Dept. Of Commerce, National Oceanic and Atmospheric Administration, National Environmental Satellite, Data, and Information Service. Silver Spring, MD: NOAA/NESDIS, 2006. <a href="http://www.nesdis.noaa.gov/satellites.html">http://www.nesdis.noaa.gov/satellites.html</a>

**Satellites:** An historical look at each civilian weather satellite launched by the **United States.** Florida State University, home page. 2005. The EXPLORES! satellite home page is a complete guide to the history of all weather satellites launched by the U.S. <a href="http://www.met.fsu.edu/explores/satellites/">http://www.met.fsu.edu/explores/satellites/</a>

**SatMet website index.** University Corporation for Atmospheric Research, National Center for Atmospheric Research, 2006. Website with online training and courses in satellite meteorology.

http://www.comet.ucar.edu/class/satmet/common/html/website index/index.htm

**SeaWiFS Project.** NASA Goddard Space Center. Greenbelt, MD, 2006. http://oceancolor.gsfc.nasa.gov/SeaWiFS/

**Space-based Observations of the Earth.** Home page developed by David Herring and Michael King. Available via Earth Observatory home page at NASA. The purpose of NASA's Earth Observatory is to provide a freely-accessible publication on the Internet where the public can obtain new satellite imagery and scientific information about our home planet. The focus is on Earth's climate and environmental change. http://earthobservatory.nasa.gov/Library/Observing/printall.php

**SSEC - images and data.** Space Science and Engineering Center, University of Wisconsin-Madison, 2006. <a href="http://www.ssec.wisc.edu/data/">http://www.ssec.wisc.edu/data/</a>; <a href="http://ww

**STAR - Center for Satellite Applications and Research.** Silver Spring, MD: NOAA/NESDIS, 2006. <a href="http://www.orbit.nesdis.noaa.gov/star/index.php">http://www.orbit.nesdis.noaa.gov/star/index.php</a>

**Texas Meteorological Satellite Images.** Texas Commission on Environmental Quality. 2002-2007.

http://www.tceq.state.tx.us/compliance/monitoring/air/monops/goes.html (GOES) http://www.tceq.state.tx.us/compliance/monitoring/air/monops/poes.html (POES) http://www.tceq.state.tx.us/compliance/monitoring/air/monops/modis.html (MODIS)

"TIROS I" & "TIROS II" ground stations at the Camp Evans Project Diana site. Infoage Science/History Learning Center, 2003. This page shows how at this same part of Camp Evans, called the Project Diana site, the Army played a major role in the development of technology to receive cloud cover photos from a satellite orbiting above the ionosphere. <a href="http://www.infoage.org/TIROS1-2.html">http://www.infoage.org/TIROS1-2.html</a>

**TIROS : encyclopedia.** Allexperts home page. About, Inc., 2006. Free encyclopedia online. <a href="http://en.allexperts.com/">http://en.allexperts.com/</a>

**TIROS I : first eye in the sky** / by Keith C. Heidorn. April 1, 2000. In: The Weather Doctor : weather people and history home page. <a href="http://www.islandnet.com/~see/weather/history/TIROS1.htm">http://www.islandnet.com/~see/weather/history/TIROS1.htm</a>

**TIROS : Television InfraRed Observation Satellites.** Explores! TIROS satellite index page. Tallahassee, FL: Dept. of Meteorology, Florida State University. <a href="http://www.met.fsu.edu/explores/Guide/TIROSindex.html">http://www.met.fsu.edu/explores/Guide/TIROSindex.html</a>

**Vertical temperature profile radiometer (VTPR) data.** Asheville, NC: U.S. Dept. of Commerce, National Oceanic and Atmospheric Administration, National Environmental Satellite, Data, and Information Service, National Climatic Data Center, [2006?] online access: <a href="http://www.ncdc.noaa.gov/oa/rsad/vtpr.html">http://www.ncdc.noaa.gov/oa/rsad/vtpr.html</a>

Weather reports and forecasts: satellite images, tropical cyclones, world climate data. Allmetsat, 2007. Allmetsat maintains this website to facilitate free access to weather information. <a href="http://www.allmetsat.com/index.html">http://www.allmetsat.com/index.html</a> (general home page); <a href="http://en.allmetsat.com/index.html">http://en.allmetsat.com/index.html</a> (English version)

**Weather satellites.** NOAA's National Weather Service, Weather Forecast Office, Jackson, KY, 2006. <a href="http://www.crh.noaa.gov/jkl/virtual\_tour/satellites.php">http://www.crh.noaa.gov/jkl/virtual\_tour/satellites.php</a>



Photo: NASM home page

Mockup of TIROS-1 on display at the National Air and Space Museum

**Prepared by:** Anna Fiolek, Librarian **NOAA** Central Library Silver Spring, Maryland 20910 tel. 301-713-2607, ext. 147

e-mail: Anna.Fiolek@noaa.gov