

February 12, 2009

Heery International, Inc. 1099 14th Street, N.W. Suite 101 Washington, D.C. 20005

- Attn.: Mr. Ruben E. Belen, RA Project Manager
- Re: Environmental Assessment National Archives – Moat Entry Flood Control Walls 700 Pennsylvania Avenue, N.W. Washington, D.C. 20408 Contract Number: NAMA-04-SEM-0008 PSI Project No: 512-8E008

Dear Mr. Belen

Professional Service Industries, Inc. (PSI) has prepared an Environmental Assessment (EA) report for the above referenced property. Please find one copy of the final report enclosed.

Thank you for choosing PSI as your consultant for this project. If you have any questions, or if we can be of additional service, please call us at (703) 698-9300.

Respectfully submitted,

PROFESSIONAL SERVICE INDUSTRIES, INC.

ician thomas

William Thomas Project Manager Environmental Services

Jynn P. Kaerwer

Lynn P. Kaerwer, P.E. (VA) Principal Consultant

Enclosures

ENVIRONMENTAL ASSESSMENT

For the

NATIONAL ARCHIVES – MOAT ENTRY FLOOD CONTROL WALLS 700 PENNSYLVANIA AVENUE, N.W. WASHINGTON, D.C. 20408

Prepared for

HEERY INTERNATIONAL, INC. 1099 14TH STREET, N.W. SUITE 101 WASHINGTON, D.C. 20005

Prepared by

Professional Service Industries, Inc. 2930 Eskridge Road, Suite C Fairfax, Virginia 22031 Telephone (703) 698-0039

PSI Project No. 512-8E008

February 12, 2009



a lection

William Thomas Project Manager

Jynn P. Kaeuver

Lynn P. Kaerwer, P.E. (VA) Principal Consultant

TABLE OF CONTENTS

1.0	INT	RODUCTION	1
	1.1	SITE DESCRIPTION	1
	1.2	SITE LOCATION	
20	SITI	E INFORMATION	2
2.0	2.1	SITE SELECTION	
	2.2	LOCAL COMMUNITY ISSUES.	
	2.3	ALTERNATIVES CONSIDERED	
3.0		SESSMENT OF POTENTIAL IMPACTS	
	3.1	WILDERNESS AREA RECORDS REVIEW	
	3.2	WILDLIFE PRESERVE RECORDS REVIEW	-
	3.3	THREATENED OR ENDANGERED SPECIES RECORDS REVIEW	
	3.4	HISTORIC BUILDINGS OR STRUCTURES RECORDS REVIEW	
	3.5	NATIVE AMERICAN RELIGIOUS SITES RECORDS REVIEW	
	3.6	FLOOD PLAIN RECORDS REVIEW	
	3.7	SIGNIFICANT CHANGE IN SURFACE FEATURES	7
4.0	EN\	/IRONMENTAL CONSEQUENCES	8
5.0	SUN	MMARY AND RECOMMENDATIONS	9
6.0		T OF FIGURES	
	Figu	ire 1 Site Vicinity Map	
7.0	LIS	T OF APPENDICIES	

Appendix A – Site Photographs Appendix B – NEPA Report and Environmental Database Report Appendix C – Supporting Document Appendix D - Credentials



1.0 INTRODUCTION

National Archives facility is located at 700 Pennsylvania Avenue, N.W., Washington, D.C. and consists of approximately two square city blocks. National Archives is bounded by Pennsylvania Avenue to the north, 7th Street to the east, Constitution Avenue to the south and 9th Street to the west. The National Archives is an independent agency of the United States government and is responsible for the preservation and management of historical records of the United States government. The building was originally constructed in 1934. The National Archives and Records Administration (NARA) proposes to construct Moat Entry Flood Control Walls that would be located at the 7th and 9th Street entrances to improve stormwater drainage and to help protect against future flooding issues. In accordance with the National Environmental Policy Act of 1969 (NEPA) and Council of Environmental Quality (CEQ) regulations for implementation of NEPA (40 CFR Parts 1500 - 1508), as well as National Capital Planning Commission (NCPC) Environmental and Historic Preservation Policies and Procedures, this Environmental Assessment has been prepared for NARA and Heery International, Inc. to address the potential environmental effects which may be associated with the construction of the flood control walls.

The purpose of the proposed action is to provide Moat Entry Flood Control Walls, that would prevent or reduce the amount of future stormwater flooding.

1.1 SITE DESCRIPTION

National Archives facility is located at 700 Pennsylvania Avenue, N.W., Washington, D.C. and consists of approximately two square city blocks. National Archives is bounded by Pennsylvania Avenue to the north, 7th Street to the east, Constitution Avenue to the south and 9th Street to the west. The National Archives was originally constructed in 1934.

The proposed Moat Entry Flood Control Wall units are located at the east and west entrance gates of the National Archives building along 7th and 9th streets, respectively. The proposed construction at each entrance includes one 25-foot wide wall installed in a vault beneath grade. The walls will be raised during rain events to protect the building from stormwater buildup in the moat area and along the building walls. Please refer to the Architectural/Construction Drawings located in Appendix C for further design and construction details regarding the installation of the Moat Entry Flood Control Walls.

1.2 SITE LOCATION

The subject property is known as the National Archives Washington, D.C. facility, which is located at 700 Pennsylvania Avenue N.W., Washington, D.C. Adjoining properties include the Pennsylvania Avenue followed by the Navy Memorial and Market Square office buildings to the north; 7th Street N.W. followed by the Federal Trade Commission Building to the east; Constitution Avenue followed by the National Gallery of Art & Sculpture Gardens to south and 9th Street N.W. followed by the Department of Justice federal building. Please refer to Figure 1 for a site vicinity map.



2.0 SITE INFORMATION

2.1 SITE SELECTION

The proposed Moat Entry Flood Control Walls locations along the 7th and 9th Street entrances were selected based upon the current property development. In 2006, during a heavy rainfall the current moat area was flooded with city storm water and was identified to have inadequate drainage.

2.2 LOCAL COMMUNITY ISSUES

A discussion of the impact of the development of the proposed Moat Entry Flood Control Walls with regard to local community issues, including zoning, erosion control, traffic control, noise levels, ambient air quality, and socioeconomic considerations, is discussed below. Also, information relating to the public comment period for the EA is provided at the end of this section.

Zoning

The proposed area of construction is part of the National Archives facility and due to the federal occupancy of the site the proposed Moat Entry Flood Control Wall construction is exempt from local zoning regulations. However, the proposed activities at the subject site appear to be consistent with that of adjoining properties, which includes Pennsylvania Avenue followed by the Navy Memorial and Market Square office buildings to the north; 7th Street N.W. followed by the Federal Trade Commission Building to the east; Constitution Avenue followed by the National Gallery of Art & Sculpture Gardens to south and 9th Street N.W. followed by the Department of Justice federal building.

Erosion Control

The development of the Moat Entry Flood Control Walls will require minimal excavation of soils at the site. A current United States Geological Survey (USGS) 7.5 minute topographic map showing the area where the property is located was obtained and reviewed. The 1994 USGS "Alexandria, VA-DC-MD" quadrangle map was reviewed. According to the contour lines on the topographic map, the property is located approximately 30-50 feet above mean sea level. The contour lines in the area of the property indicate the area has a regional slope to the southwest, toward the Potomac River. According to the *Soil Survey of the District of Columbia* prepared by the United States Department of Agriculture Soil Conservation Service, issued July 1976, soils at the site are classified as Urban Land (Ub). This mapping unit consists of areas where more than 80 percent of the soils types are reported to be hydric or highly erodible.

Review of construction plans for the proposed Moat Entry Flood Control Walls indicates excavated soils from the property will be re-used on-site or disposed off-site in accordance with Federal, State, and local regulations.



Groundwater Aquifers

According to the EPA's listing of sole source aquifers, the site is not underlain by a sole source aquifer. Therefore, it is anticipated that there will be no impact to groundwater quality or sole source aquifers as a result of the development of the flood control gates.

Traffic Control

The proposed Moat Entry Flood Control Walls will be located along the east and west sides of the National Archives facility, which is directly adjoining 7th and 9th Streets. 7th and 9th Streets are four-lane roads, which service the local community. The development of the Moat Entry Flood Control Walls is not anticipated to significantly impact the local traffic patterns, or necessitate a change in traffic control measures in the area.

Noise Levels

The National Archives facility is not located in a residential area. Current noise levels in the area appear to be attributed to roadway traffic as a result of the north adjoining Pennsylvania Avenue (8-lane road), east adjoining 7th Street (4-lane road), south adjoining Constitution Avenue (8-lane road) and west adjoining 9th Street (4-lane road). No manufacturing or industrial facilities or major highways are located on or adjacent to the subject site. Surrounding properties included Pennsylvania Avenue followed by the Navy Memorial and Market Square office buildings to the north; 7th Street N.W. followed by the Federal Trade Commission Building to the east; Constitution Avenue followed by the Department of Justice federal building. Construction activities and usage of the entrances will be limited to daytime hours and will be consistent with the usage of the entrances are not considered to be a significant concern for the local community.

Ambient Air Quality

The Clean Air Act required the Environmental Protection Agency (EPA) to establish National Ambient Air Quality Standards for pollutants considered harmful to public health. These standards have been established for six principal pollutants, including carbon monoxide, nitrogen dioxide, ozone, lead, particulate, and sulfur dioxide. No stationary sources of these pollutants will be located at the proposed Moat Entry Flood Control Walls. However, construction containment measures, including wet methods, will be used during the development of the Moat Entry Flood Control Walls to limit the particulate released to the air and air quality impacts as a result of the development of the Moat Entry Flood Control Walls are not considered to be significant or a concern for the local community.

Socioeconomic Considerations

As noted previously, the National Archives facility is not located in a residential setting. No impacts to public drinking water or wastewater services are anticipated, as no such services will be needed for the Moat Entry Flood Control Walls. Electrical services will be provided to the site in order to operate on-site lighting, security cameras, and automatic access gates. However, electrical services at the site will connect to the



NARA facility. The addition of these services to the site is not anticipated to overload the local power system. Public transportation is available in various locations surrounding the subject property in the form of public bus and metro rail. Therefore, no socioeconomic issues are considered to be a concern with regard to the construction of the Moat Entry Flood Control Walls.

Public Comment

Public notice submission for this undertaking in accordance with the National Environmental Policy Act of 1969 (NEPA) and Council of Environmental Quality (CEQ) regulations for implementation of NEPA (40 CFR Parts 1500 – 1508) will be handled by others.



2.3 ALTERNATIVES CONSIDERED

Due to the poor drainage and flooding issues at the National Archives facility, NARA proposes to develop Moat Entry Flood Control Walls within the 7th and 9th Street entrances. The alternative to this proposed action is "**no action**", leaving the entrances in their current configuration.

It is reported that the current moat area floods during heavy rain events. In 2006, during a heavy rainfall the current moat area was flooded with city storm water and was identified to have inadequate drainage. The "no action" alternative would not alleviate the flooding. This alternative will not remedy the problems, but would simply defer them to the future and allow problems to accumulate and perhaps increase in severity. The presence of standing water presents safety hazards to National Archives occupants, especially those who occupy the basement office spaces located within close proximity of the 7th and 9th Street entrances, as well as pedestrians in the area Standing water also causes deterioration of the building. Most of the major electrical and mechanical systems for the building are located in the lower levels of the building, flooding of the lower levels makes the building unusable until systems are restored which could be extended period of time. In addition, if the HVAC systems and electrical systems are out of operation, there is no way to condition the space within the building which puts most of the holding (extremely valuable archival holdings) at risk of damage due to moisture and mold. Based on these concerns for public health and safety, the no action alternative is not considered a desired option.



3.0 ASSESSMENT OF POTENTIAL IMPACTS

In accordance with 40 CFR, Parts 1500 through 1508, assessment of potential environmental impacts is provided below. Included in this section is a statement as to whether each one of these items is applicable and if so, a discussion of the potential environmental effects is included.

3.1 WILDERNESS AREA RECORDS REVIEW

Review of the USGS 7.5-minute quadrangle map titled "Alexandria, VA-DC-MD-" dated 1994, indicated no officially designated wilderness areas located within on or adjacent to the subject site. A copy of a portion of the topographic map is included as Figure 1 of this report. According to the National Wilderness Preserve web page, http://www.wilderness.net/nwps/map.cfm, reviewed on January 5, 2009, no designated wilderness preserves are located in the District of Columbia. PSI also obtained a NEPA Report from Environmental Data Resources, Inc. (EDR), which indicates no officially designated wilderness areas are located within one mile of the subject site. Based on this information, PSI concludes the subject site is not located in an officially designated wilderness area.

3.2 WILDLIFE PRESERVE RECORDS REVIEW

Review of the USGS 7.5-minute guadrangle map titled "Alexandria, VA-DC-MD" dated 1994 showed that there are no officially designated wildlife preserves located within one mile of the subject site. A copy of a portion of the maps is included as Figure 1 of this report. According the United States Fish and Wildlife to webpage. http://refuges.fws.gov, reviewed on January 5, 2009, no designated wildlife refuges are located within one mile of the subject site. According to the NEPA Report obtained from EDR, no officially designated wildlife preserves are located within one mile of the subject site. Based on this information, PSI concludes the subject site is not located in an officially designated wildlife preserve.

3.3 THREATENED OR ENDANGERED SPECIES RECORDS REVIEW

PSI conducted an Endangered Species Screening through review of an Environmental Data Resources (EDR) NEPA Check Report and an inquiry to the Chesapeake Bay Field Office of the U.S. Fish and Wildlife Service. According to the U.S. Fish and Wildlife Service webpage <u>http://www.fws.gov</u>, reviewed on January 5, 2009, the Hay's Spring Amphipod is the only Federal Listed Endangered and Threatened Species located for the District of Columbia. This crustacean is only known from Hay's Spring, on the grounds of the National Zoological Park in Washington, DC.

PSI obtained a NEPA report from EDR, which indicated no threatened or endangered species critical habitat areas were identified within one mile of the subject site. Therefore, based on review of the above documentation, PSI concludes no threatened or endangered species will likely be impacted by the development of the Moat Entry Flood Control Walls.

3.4 HISTORIC BUILDINGS OR STRUCTURES RECORDS REVIEW



According the National Register Information System (NRIS) web site, <u>www.cr.nps.gov/nr/research/nris.htm</u>, the subject property is listed on the National Registry of Historic Places (NRHP). The NEPA report obtained from EDR indicates the National Archives facility is listed as a Historic Property.

PSI was provided a letter from the DC State Historic Preservation Office (DC SHPO) from the client in regards to the impact of the proposed Moat Entry Flood Controls Walls. The DC SHPO found that the proposed flood control measures would have "no adverse effect" upon the National Archives Building. The DC SHPO issued these findings in a letter dated August 15, 2008 to NARA.

3.5 NATIVE AMERICAN RELIGIOUS SITES RECORDS REVIEW

According to the National Park Service, no Tribal Preservation Offices or known Native American religious sites are located within the District of Columbia. Therefore, based on the development of the Moat Entry Flood Control Walls are not considered to have a significant impact on Native American religious sites.

3.6 FLOOD PLAIN RECORDS REVIEW

Review of the NEPA report obtained from EDR, indicates that wetlands and floodplains are not located at or surrounding the subject property. No surface water bodies are currently identified on the subject site and/or adjoining properties. Therefore, the development of the Moat Entry Flood Control Walls is in an area outside the 100-year floodplain and is not considered to have a significant impact on local floodplains.

3.7 SIGNIFICANT CHANGE IN SURFACE FEATURES

The proposed construction site is currently developed as the National Archives, Washington, DC facility. The proposed construction site is fully developed, with concrete cover. According to the National Wetlands Inventory (NWI) Map of the "Washington East, DC-MD-VA" quadrangle, the subject site is not listed as a wetland area. The soils identified at the subject site during a field survey of endangered and threatened species are not listed as hydric soils. No indications of wetlands at the subject site were identified during PSI's site reconnaissance of the subject site. Therefore, the development of the proposed flood control gates is not considered to have a significant impact on wetlands at the property or in the site vicinity.



4.0 ENVIRONMENTAL CONSEQUENCES

No potential adverse environmental effects were identified during the environmental investigations conducted for this site.



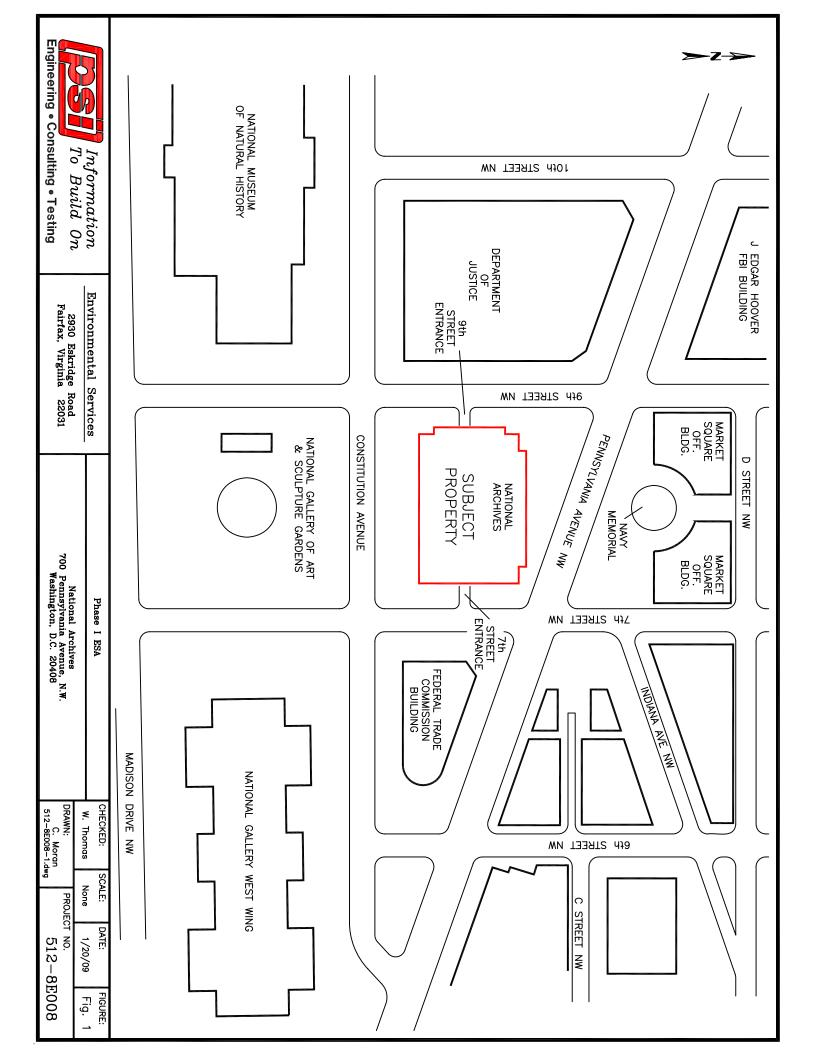
5.0 SUMMARY AND RECOMMENDATIONS

This Environmental Assessment was prepared to explain the environmental consequences of the construction of the proposed flood control walls on the subject site for the National Archives and Records Administration to reach a determination that the proposed activity will or will not have a significant environmental effect.

No potential adverse environmental effects were identified during the environmental investigations conducted for this site. Therefore, PSI recommends a "Finding of No Significant Impact" (FONSI) be prepared for the proposed action.



6.0 FIGURES



7.0 APPENDICIES

APPENDIX A

SITE PHOTOGRAPHS



2. View of Constitution Avenue, looking east.





3. View of Constitution Avenue, looking west.



4. View of 7th Street and Constitution Avenue intersection.





5. View of 7th Street, looking north towards Pennsylvania Avenue.



6. View of the current moat area of the 7th Street entrance into the National Archives.





8. View of the southern portion of the 7th Street entrance moat area.





9. View of the 7th Street entrance, looking from the north exterior landscaped area.



10. View of a stormwater drain, located on 7th Street, approximately 25 feet from the 7th Street entrance.





11. View of a Washington Gas line, located approximately 30 feet north of the 7th Street entrance.



12. View of a Metro Bus UUPPbus stop, located approximately 50 feet north of the 7th Street entrance.





13. View of the 9th Street entrance, looking from 9th Street.



14. View of 9^{th} Street, looking south towards Constitution Avenue.





15. View of 9th Street, looking north towards Pennsylvania Avenue.



16. View of a stormwater drain, located approximately 15 feet north of the 9th Street entrance.







18. View of the southern portion of the 9th Street entrance.



APPENDIX B

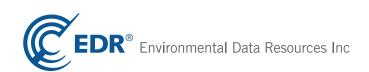
NEPA REPORT and ENVIRONMENTAL DATABASE REPORT

National Archives

700 Pennsylvania Avenue, N.W. Washington, DC 20004

Inquiry Number: 2381455.1s December 11, 2008

EDR NEPACheck®



440 Wheelers Farms Road Milford, CT 06461 Toll Free: 800.352.0050 www.edrnet.com

TABLE OF CONTENTS

SECTION	PAGE
EDR NEPACheck [®] Description	. 1
Map Findings Summary	2
Natural Areas	3
Historic Sites	5
Flood Plain	66
Wetlands	68
Wetlands Classification System	70
FCC & FAA Sites	74
Key Contacts and Government Records Searched	107

Thank you for your business. Please contact EDR at 1-800-352-0050 with any questions or comments.

Disclaimer - Copyright and Trademark Notice

This Report contains certain information obtained from a variety of public and other sources reasonably available to Environmental Data Resources, Inc. It cannot be concluded from this Report that coverage information for the target and surrounding properties does not exist from other sources. NO WARRANTY EXPRESSED OR IMPLIED, IS MADE WHATSOEVER IN CONNECTION WITH THIS REPORT. ENVIRONMENTAL DATA RESOURCES, INC. SPECIFICALLY DISCLAIMS THE MAKING OF ANY SUCH WARRANTIES, INCLUDING WITHOUT LIMITATION, MERCHANTABILITY OR FITNESS FOR A PARTICULAR USE OR PURPOSE. ALL RISK IS ASSUMED BY THE USER. IN NO EVENT SHALL ENVIRONMENTAL DATA RESOURCES, INC. BE LIABLE TO ANYONE, WHETHER ARISING OUT OF ERRORS OR OMISSIONS, NEGLIGENCE, ACCIDENT OR ANY OTHER CAUSE, FOR ANY LOSS OF DAMAGE, INCLUDING, WITHOUT LIMITATION, SPECIAL, INCIDENTAL, CONSEQUENTIAL, OR EXEMPLARY DAMAGES. ANY LIABILITY ON THE PART OF ENVIRONMENTAL DATA RESOURCES, INC. IS STRICTLY LIMITED TO A REFUND OF THE AMOUNT PAID FOR THIS REPORT. Purchaser accepts this Report "AS IS". Any analyses, estimates, ratings, environmental risk levels or risk codes provided in this Report are provided for illustrative purposes only, and are not intended to provide, nor should they be interpreted as providing any facts regarding, or prediction or forecast of, any environmental risk for any property. Only a Phase I Environmental Sit Assessment performed by an environmental professional can provide information regarding the environmental risk for any property. Additionally, the information provided in this Report is not to be construed as legal advice.

Copyright 2008 by Environmental Data Resources, Inc. All rights reserved. Reproduction in any media or format, in whole or in part, of any report or map of Environmental Data Resources, Inc., or its affiliates, is prohibited without prior written permission.

EDR and its logos (including Sanborn and Sanborn Map) are trademarks of Environmental Data Resources, Inc. or its affiliates. All other trademarks used herein are the property of their respective owners.

EDR NEPACheck[®] DESCRIPTION

The National Environmental Policy Act of 1969 (NEPA) requires that Federal agencies include in their decision-making processes appropriate and careful consideration of all environmental effects and actions, analyze potential environmental effects of proposed actions and their alternatives for public understanding and scrutiny, avoid or minimize adverse effects of proposed actions, and restore and enhance environmental quality as much as possible.

The EDR NEPACheck provides information which may be used, in conjunction with additional research, to determine whether a proposed site or action will have significant environmental effect.

The report provides maps and data for the following items (where available). Search results are provided in the Map Findings Summary on page 2 of this report.

Key Contacts and Government Records Searched

Section Natural Areas Map • Federal Lands Data:	Regulation
 Officially designated wilderness areas Officially designated wildlife preserves, sanctuaries and refuges 	47 CFR 1.1307(1) 47 CFR 1.1307(2)
 Wild and scenic rivers Fish and Wildlife Threatened or Endangered Species, Fish 	40 CFR 6.302(e) 40 CFR 6.302 47 CFR 1.1307(3); 40 CFR 6.302
and Wildlife, Critical Habitat Data (where available)	
 Historic Sites Map National Register of Historic Places State Historic Places (where available) Indian Reservations 	47 CFR 1.1307(4); 40 CFR 6.302
Flood Plain Map • National Flood Plain Data (where available)	47 CFR 1.1307(6); 40 CFR 6.302
Wetlands Map National Wetlands Inventory Data (where available) 	47 CFR 1.1307(7); 40 CFR 6.302
FCC & FAA Map • FCC antenna/tower sites, AM Radio Towers, FAA Markings and Obstructions, AM Radio Interference Zones, Airports, Topographic gradient	47 CFR 1.1307(8)

MAP FINDINGS SUMMARY

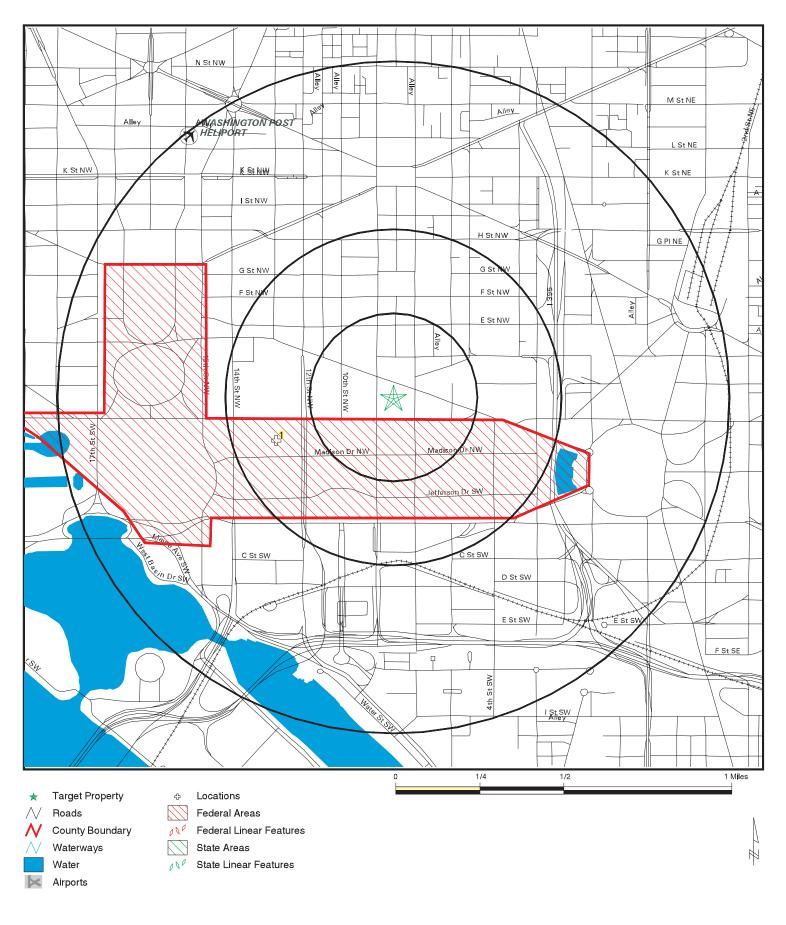
The databases searched in this report are listed below. Database descriptions and other agency contact information is contained in the Key Contacts and Government Records Searched section on page 107 of this report.

TARGET PROPERTY ADDRESS

NATIONAL ARCHIVES 700 PENNSYLVANIA AVENUE, N.W. WASHINGTON, DC 20004	Inquiry #: 2381455.1s Date: 12/11/8
TARGET PROPERTY COORDINATES	
Latitude (North):	38.893002 - 38° 53' 34.8" 77 023117 - 77° 1' 23 2"

Universal Tranverse Mercator: UTM X (Meters): UTM Y (Meters):	Zone 18 324538.7 4306640.5			
Applicable Regulation from 47 CFR/FCC Checklist	Database	Search Distance (Miles)	Within Search	Within 1/8 Mile
NATURAL AREAS MAP				
1.1307a (1) Officially Designated Wilderness Area 1.1307a (2) Officially Designated Wildlife Preserve	US Federal Lands US Federal Lands	1.00 1.00	YES YES	YES YES
HISTORIC SITES MAP 1.1307a (4) Listed or eligible for National Register	National Register Hist. Places Indian Reservation	1.00 1.00	YES NO	YES NO
FLOODPLAIN MAP 1.1307 (6) Located in a Flood Plain	FLOODPLAIN	1.00	YES	NO
WETLANDS MAP 1.1307 (7) Change in surface features (wetland fill)	NWI	1.00	YES	NO
FCC & FAA SITES MAP				
	FCC Cellular	1.00	YES	NO
	FCC Antenna	1.00	YES	NO
	FCC Tower	1.00	YES	NO
	FCC AM Tower FAA DOF	1.00 1.00	NO YES	NO NO
	Airports	1.00	YES	YES
	Power Lines	1.00	YES	YES

Natural Areas Map



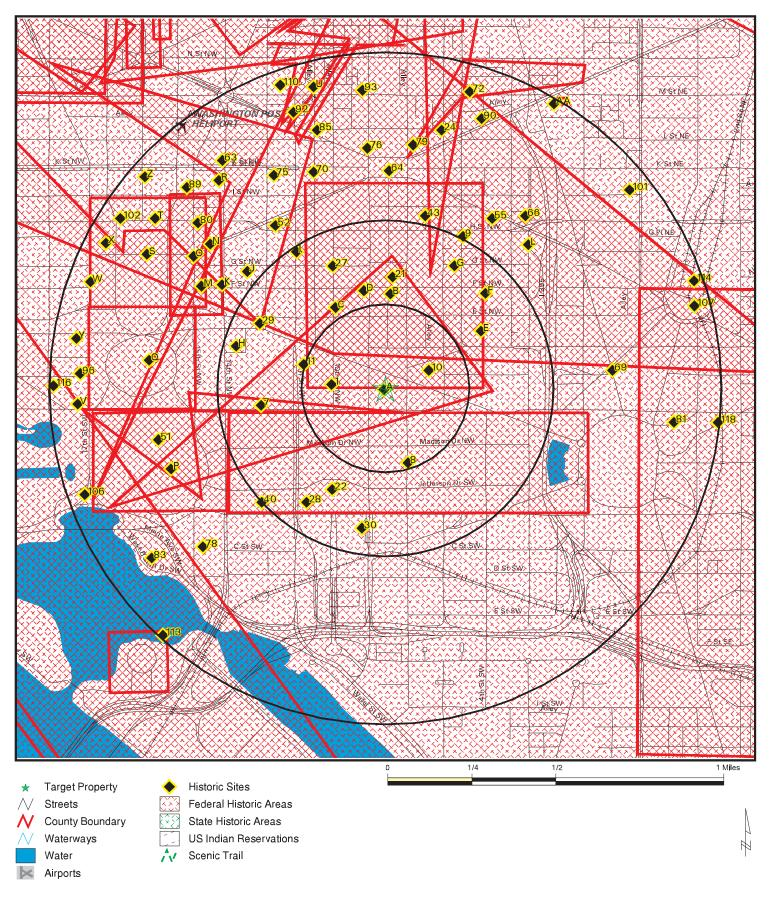
SITE NAME:National ArchivesCLIENT:PSI, Inc.ADDRESS:700 Pennsylvania Avenue, N.W. Washington DC 20004CONTACT:William ThomasLAT/LONG:38.8930 / 77.0231DATE:December 11, 2008	1
---	---

TC2381455.1s Page 3 of 112

NATURAL AREAS MAP FINDINGS

Distance Distance (f	t.)		EDR ID Database
1 South 0-1/8 mi 347	Feature1: Feature2: Feature3: Agbur: Url: Name1: Name2: Name3: State: State fips:	National Mall NPS Not Reported Not Reported National Park Service. http://www.nps.gov/nama National Mall Not Reported Not Reported DC 11	CUSA133873 US Federal Lands

Historic Sites Map



SITE NAME: ADDRESS:	National Archives 700 Pennsylvania Avenue, N.W.
	Washington DC 20004
LAT/LONG:	38.8930 / 77.0231

CLIENT: PSI, Inc. CONTACT: William Thomas INQUIRY#: 2381455.1s DATE: December 11, 2008

TC2381455.1s Page 5 of 112

Copyright © 2008 EDR, Inc. © 2008 Tele Atlas Rel. 07/2007.

HISTORIC SITES MAP FINDINGS

Map ID
Direction
Distance
Distance (ft.)

EDR ID Database

1 North 0-1/8 mi 0	Certification Date: Number of Buildings: Number of Sites: Number of non-contri Number of non-contri Number of non-contribu Applicable Criteria:	0Num. of Structures: 1buting Buildings:0buting Objects:0buting Sites:0	66000865 National Register Hist. Places
A2 North 0-1/8 mi 0	Resource Name: Alternate Name: Resource Address: Resource Type: Location: County: Primary Certification: Certification Date: Number of Buildings: Number of non-contri Number of non-contri Number of non-contri Number of non-contri Number of non-contri Number of non-contri Number of non-contri Num. of non-contribu Applicable Criteria: Areas of Significance Current Function: Building Material: Other Names:	17Num. of Structures: 0buting Buildings:0buting Objects:0buting Sites:0ting Structures:0Event0	74000274 National Register Hist. Places

HISTORIC SITES MAP FINDINGS

Map ID Direction Distance Distance (ft	:.)		EDR ID Database
A3	Resource Name:	L'Enfant Plan of the City of Washington, District of	
North	Alternate Name:	Columbia Not Reported	97000332
0-1/8 mi	Resource Address:	Roughly bounded by Florida Ave. from Rock Cr., NW. to 15th	57000052
_		St., NE., S to C St., and E to the Anacostia River	National Register Hist. Place
0	Resource Type: Location:	Structure Washington, DC	
	County:	District of Columbia, DC	
	,	Listed in the national register	
	Certification Date:	19970424 Acreage: 35000	
	Number of Buildings:		
	Number of Sites: Number of non-contril	27 Num. of Structures: 8 buting Buildings: 21	
	Number of non-contril	buting Delects: 36	
	Number of non-contril		
	Num. of non-contribut	ing Structures: 15	
	Applicable Criteria:	Event, Person, Architecture/Engineering	
	Areas of Significance:	Community planning and development, Landscape architecture, Politics/government, Transportation	
	Current Function:	Landscape, Transportation, Recreation and culture	
	Building Material:	None listed, Wood, Metal	
B4 North 0-1/8 mi 8	Certification Date: Number of Buildings:		84003901 National Register Hist. Place
	Number of Sites: Number of non-contril Number of non-contril Num. of non-contribut Applicable Criteria: Areas of Significance: Current Function: Building Material:	buting Objects: 0 buting Sites: 0	

HISTORIC SITES MAP FINDINGS

Map ID
Direction
Distance
Distance (ft.)

_

EDR ID Database

A5 SSE 0-1/8 mi 127	Resource Name: Alternate Name: Resource Address: Resource Type: Location: County: Primary Certification: Certification Date: Number of Buildings: Number of Non-contri Number of non-contri Number of non-contri Number of non-contribu Applicable Criteria: Areas of Significance Current Function: Building Material:	0 Num. of Structures: 0 buting Buildings: 0 buting Objects: 0 buting Sites: 0 ting Structures: 0 Architecture/Engineering	71001004 National Register Hist. Places
A6 WNW 0-1/8 mi 137	Resource Name: Alternate Name: Resource Address: Resource Type: Location: County: Primary Certification: Certification Date: Number of Buildings: Number of Non-contri Number of non-contri Number of non-contri Number of non-contri Number of non-contribu Applicable Criteria: Areas of Significance Current Function: Building Material:	Not ReportedNum. of Structures: Not Reportedbuting Buildings:Not Reportedbuting Objects:Not Reportedbuting Sites:Not Reportedting Structures:Not ReportedNot ReportedNot Reported	01000271 National Register Hist. Places

Map ID
Direction
Distance
Distance (ft.)

EDR ID	
Database	

7 South 0-1/8 mi 354	Resource Name: Alternate Name: Resource Address: Resource Type: Location: County: Primary Certification: Certification Date: Number of Buildings: Number of non-contri Number of non-contri Num. of non-contribu Applicable Criteria: Areas of Significance Current Function: Building Material: Other Names:	0 Num. of Structures: 4 buting Buildings: 0 buting Objects: 0 buting Sites: 0 ting Structures: 0 Architecture/Engineering	73002120 National Register Hist. Places
8 South 0-1/8 mi 382	Certification Date: Number of Buildings: Number of Sites: Number of non-contri Number of non-contri Number of non-contribu Applicable Criteria:	1 Num. of Structures: 0 buting Buildings: 0 buting Objects: 0 buting Sites: 0	66000031 National Register Hist. Places

Map ID
Direction
Distance
Distance (ft.)

EDR ID	
Database	

78000256 National Register Hist. Places

9 North 0-1/8 mi 509	Resource Name: Alternate Name: Resource Address: Resource Type: Location: County: Primary Certification: Certification Date: Number of Buildings: Number of Non-contril Number of significance: Current Function:	Object Washington, DC District of Columbia Listed in the nation 19780714 0 0 buting Buildings: buting Objects: buting Structures: Event, Person : Military, Politics/go	d various parks with a, DC hal register Acreage: Number of Objects Num. of Structures 0 0 0 0	9 : 14
	Areas of Significance: Current Function:	Military, Politics/go Recreation and cul		
	Building Material:	Marble, None lister	d, Bronze	
	Other Names:	Monumental Statua	ary Commemorating	the American Revolution

10 ENE 1/8- 740	1/4 mi	Resource Name: Alternate Name: Resource Address: Resource Type: Location: County:	Not Reported 301 7th St., N.W. Building Washington, DC District of Columbia		74002169 National Register Hist. Places
		Primary Certification:			
		Certification Date:	19740508	Acreage: 2	
		Number of Buildings:	1	Number of Objects: 0	
		Number of Sites:	0	Num. of Structures: 0	
		Number of non-contril	outing Buildings:	0	
		Number of non-contril	outing Objects:	0	
		Number of non-contril		0	
		Num. of non-contribut		0	
		Applicable Criteria:		Éngineering	
		Areas of Significance:			
		Current Function:	Commerce/trade		
		Building Material:		Slate, Metal, Granite, Iron	
		-			

Map ID
Direction
Distance
Distance (ft.)

Location:

Certification Date:

Number of Sites:

Applicable Criteria:

Current Function:

Building Material:

Other Names:

Number of Buildings: 1

County:

EDR ID Database

73002105 National Register Hist. Places

11 WNW 1/4-1/2 mi 1338	Resource Name: Alternate Name: Resource Address: Resource Type: Location: County: Primary Certification: Certification Date: Number of Buildings: Number of non-contril Number of non-contril Number of non-contrilut Applicable Criteria: Areas of Significance: Current Function: Building Material:	19730411 1 0 buting Buildings: buting Objects: buting Sites: ing Structures: Event, Architecture	at 12th St., NW. a, DC nal register Acreage: Number of Objects: Num. of Structures: 0 0 0 0 0 0 0 0 0	
B12 North 1/4-1/2 mi 1359	Resource Name: Alternate Name: Resource Address: Resource Type:	General Post Offic Not Reported E and F Sts. betwee Building	e een 7th and 8th Sts.,	NW

Washington, DC

Primary Certification: Listed in the national register

0

Number of non-contributing Buildings:

Number of non-contributing Objects:

Num. of non-contributing Structures:

Number of non-contributing Sites:

19690324

Areas of Significance: Architecture, Politics/government

Government

Marble, None listed

Tariff Commission Building

District of Columbia, DC

Acreage:

0

0

0

0

Event, Architecture/Engineering

Number of Objects: 0

Num. of Structures: 0

15

Map ID
Direction
Distance
Distance (ft.)

EDR ID	
Database	

C13 NNW 1/4-1/2 mi 1460	Resource Type: Location: County:	Ford's Theatre National Historic Site Not Reported 10th St., NW., between E and F Sts. Building Washington, DC District of Columbia, DC :: Listed in the national register		
	Certification Date:		Acreage:	9
	Number of Buildings:	2	Number of Objects	: 0
	Number of Sites:	0	Num. of Structures	: 0
	Number of non-contril	buting Buildings:	0	
	Number of non-contril	buting Objects:	0	
	Number of non-contril	buting Sites:	0	
	Num. of non-contribut	ing Structures:	0	
	Applicable Criteria:	Person		
Areas of Significance: Politics/government, Performing arts				
	Current Function:	on: Recreation and culture, Landscape		
	Building Material:	None listed, Brick,	Slate, Wood, Iron	
	Other Names:	Ford's Theatre and	I the Petersen House	e where Lincoln Died

66000034 National Register Hist. Places

B14	Resource Name:	Eight Hundred Blo	ck of F St. NW	
North	Alternate Name:	Not Reported		
1/4-1/2 mi	Resource Address:	800818 F St. and	1 527 9th St., NW.	
1491	Resource Type:	Building		
	Location:	Washington, DC		
	County:	District of Columbi	a, DC	
	Primary Certification:	Listed in the natior	nal register	
	Certification Date:	19740402	Acreage:	5
	Number of Buildings:	5	Number of Objects:	0
	Number of Sites:	0	Num. of Structures:	0
	Number of non-contri	buting Buildings:	0	
	Number of non-contri	buting Objects:	0	
	Number of non-contri	buting Sites:	0	
	Num. of non-contribut	ting Structures:	0	
	Applicable Criteria:	Event, Architecture	e/Engineering	
	Areas of Significance	: Commerce, Archite	ecture, Social history	
	Current Function:	Commerce/trade		
	Building Material:	Brick, None listed,	Wood, Iron	

Map ID
Direction
Distance
Distance (ft.)

EDR ID Database

90001375 National Register Hist. Places

D15 NNW 1/4-1/2 mi 1491	Resource Name: Alternate Name: Resource Address: Resource Type: Location: County: Primary Certification:	National Union Bui Not Reported 918 F St., NW Building Washington, DC District of Columbia Listed in the nation	a, DC	
	Certification Date:	19900921	Acreage:	9
	Number of Buildings:	1	Number of Objects:	0
	Number of Sites:	0	Num. of Structures:	0
	Number of non-contril	outing Buildings:	0	
	Number of non-contril	outing Objects:	0	
	Number of non-contril	outing Sites:	0	
	Num. of non-contribut	ing Structures:	0	
	Applicable Criteria:	Person, Architectu	re/Engineering	
	Areas of Significance: Current Function:	Community plannir Commerce/trade	ng and development,	Architecture
	Building Material:		ete, Brick, Slate, San	dstone

C16	Resource Name:	Sun Building		
NNW	Alternate Name:	Not Reported		
1/4-1/2 mi	Resource Address:	1317 F St., NW		
1524	Resource Type:	Building		
	Location:	Washington, DC		
	County:	District of Columbi	a, DC	
	Primary Certification:	Listed in the natior	al register	
	Certification Date:	19850327	Acreage:	9
	Number of Buildings:	1	Number of Objects	
	Number of Sites:	0	Num. of Structures	: 0
	Number of non-contri	0 0	0	
	Number of non-contri	0,	0	
	Number of non-contri		0	
	Num. of non-contribu		0	
	Applicable Criteria:			
	Areas of Significance		eering, Architecture	
	Current Function:			
	Building Material:	Marble, None liste	, , , ,	
	Other Names:	American Bank Bu	liding	

Map ID	
Direction	
Distance	
Distance (ft)	l.

Distance Distance (ft	.)		EDR ID Database
D17	Resource Name:	Riggs National Bank, Washington Loan And Trust Company Branch	
NNW 1/4-1/2 mi 1542	Certification Date: Number of Buildings: Number of Sites: Number of non-contri Number of non-contri Number of non-contribu Applicable Criteria:	Not ReportedSW corner of 9th and F Sts., NW.BuildingWashington, DCDistrict of Columbia, DCListed in the national register19710506Acreage:31Number of Objects:0buting Buildings:0buting Objects:0buting Sites:0	71001005 National Register Hist. Places
D18 NNW 1/4-1/2 mi 1612	Certification Date: Number of Buildings: Number of Sites: Number of non-contri Number of non-contri Number of non-contribu Applicable Criteria:	0 Num. of Structures: 0 buting Buildings: 0 buting Objects: 0 buting Sites: 0	94001515 National Register Hist. Places

Map ID
Direction
Distance
Distance (ft.)

D19 Resource Name: Lansburgh, Julius, Furniture Co., Inc. NNW Alternate Name: Not Reported 909 F St., NW. 1/4-1/2 mi Resource Address: Resource Type: 1642 Building Location: Washington, DC District of Columbia, DC County: Primary Certification: Listed in the national register Certification Date: 19740508 Acreage: 2 Number of Buildings: 1 Number of Objects: 0 Number of Sites: 0 Num. of Structures: 0 Number of non-contributing Buildings: 0 0 Number of non-contributing Objects: Number of non-contributing Sites: 0 Num. of non-contributing Structures: 0 Applicable Criteria: Event, Architecture/Engineering Areas of Significance: Social history, Architecture Current Function: Commerce/trade Building Material: Stone, Brick, None listed, Sandstone Other Names: Old Masonic Temple

74002164 National Register Hist. Places

EDR ID Database

E20 Resource Name: U.S. Court Of Military Appeals Not Reported NE Alternate Name: 450 E St., NW. 1/4-1/2 mi Resource Address: 1688 Resource Type: Building Location: Washington, DC District of Columbia, DC County: Primary Certification: Listed in the national register Certification Date: 19740121 Acreage: 3 Number of Objects: 0 Number of Buildings: 1 Number of Sites: 0 Num. of Structures: 0 Number of non-contributing Buildings: 0 Number of non-contributing Objects: 0 Number of non-contributing Sites: 0 Num. of non-contributing Structures: 0 Applicable Criteria: Architecture/Engineering Areas of Significance: Architecture Current Function: Government **Building Material:** None listed, Copper, Limestone Other Names: **District of Columbia Court of Appeals**

74002174 National Register Hist. Places

TC2381455.1s Page 15 of 112

Map ID Direction Distance Distance (ft.)

EDR ID Database

66000902 National Register Hist. Places

21 North 1/4-1/2 mi 1754	Resource Name: Alternate Name: Resource Address: Resource Type: Location: County:	National Portrait Gallery Not Reported F and G Sts. between 7th and 9th Sts., NW Building Washington, DC District of Columbia, DC		
	Primary Certification:	Listed in the nation	al register	
	Certification Date:	19661015	Acreage:	0
	Number of Buildings:	1	Number of Objects	: 0
	Number of Sites:	0	Num. of Structures	: 0
	Number of non-contril	buting Buildings:	0	
	Number of non-contril	buting Objects:	0	
	Number of non-contril		0	
	Num. of non-contribut		0	
	Applicable Criteria:		/Engineering	
	Areas of Significance:	Science, Architectu	re. Invention	
	Current Function:	Recreation and cul	,	
	Building Material:	Marble. None listed	, Granite, Sandston	е
	Other Names:	,	lational Collection of	

22 SSW 1/4-1/2 mi 1794	Resource Name: Alternate Name: Resource Address: Resource Type: Location: County: Primary Certification: Certification Date: Number of Buildings: Number of Sites:	19661015	th St., SW a, DC al register	
	Number of non-contril Number of non-contril Number of non-contril	outing Objects:	0 0 0	
	Num. of non-contribut		0	
	Applicable Criteria: Areas of Significance: Current Function: Building Material: Other Names:	Event, Architecture Science, Architectu	ure, Invention ture, Commerce/trade tone	9

Map ID Direction Distance Distance (ft.)		EDR ID Database
E23 ENE 1/4-1/2 mi 1821	Resource Name: Alternate Name: Resource Address: Resource Type: Location: County: Primary Certification: Certification Date: Number of Buildings: Number of Non-contrit Number of non-contrit Number of non-contritut Number of non-contribut Applicable Criteria: Areas of Significance: Current Function: Building Material: Other Names:	0Num. of Structures: 0buting Buildings:0buting Objects:0buting Sites:0ing Structures:0Event, Person0	66000857 National Register Hist. Place
24 NNE 1/4-1/2 mi 1957	Certification Date: Number of Buildings: Number of Sites: Number of non-contrit Number of non-contrit Number of non-contribut Applicable Criteria:	0Num. of Structures: 0buting Buildings:1buting Objects:0buting Sites:0	74002165 National Register Hist. Place

Map ID
Direction
Distance
Distance (ft.)

EDR ID Database

95001086 National Register Hist. Places

F25 NE	Resource Name: Alternate Name:	US General Account Not Reported	nting Office Building	
1/4-1/2 mi		441 G St., NW.		
2047	Resource Type:	Building		
2047	Location:	Washington, DC		
	County:	District of Columbia		
	Primary Certification:		,	
				0
	Certification Date:	19950921	Acreage:	9
	Number of Buildings:	1	Number of Objects:	: 0
	Number of Sites:	0	Num. of Structures:	0
	Number of non-contril	outing Buildings:	0	
	Number of non-contril	outing Objects:	0	
	Number of non-contril		0	
	Num. of non-contribut	ing Structures:	0	
	Applicable Criteria:	Architecture/Engine	eering	
	Areas of Significance:	Architecture, Art	-	
	Current Function:	Government		
	Building Material:	Stone, Asphalt, Co	ncrete	
	Other Names:		eral Accounting Offic	e Building

G26 NNE 1/4-1/2 mi 2082	Resource Name: Alternate Name: Resource Address: Resource Type: Location: County: Primary Certification: Certification Date: Number of Buildings: Number of Buildings: Number of non-contril Number of non-contril Number of non-contril Number of non-contril Number of non-contril Number of non-contril Number of non-contril Num. of non-contribut Applicable Criteria: Areas of Significance: Current Function:	19690324 1 0 buting Buildings: buting Objects: buting Sites: ing Structures: Event Religion	и. а, DC	
	Current Function: Building Material:		Wood	

Map ID
Direction
Distance
Distance (ft.)

EDR ID	
Database)

86003042 National Register Hist. Places

1
0
0

28 SW 1/4-1/2 mi 2177	Resource Name: Alternate Name: Resource Address: Resource Type: Location: County:	Freer Gallery Of A Not Reported 12th St. and Jeffer Building Washington, DC District of Columbia	son Dr., SW.	
	Primary Certification:		,	
	Certification Date:	19690623	Acreage:	9
	Number of Buildings:		Number of Objects:	-
	Number of Sites:	0	Num. of Structures:	
	Number of non-contril	outing Buildings:	0	
	Number of non-contril	outing Objects:	0	
	Number of non-contril	Ų	0	
	Num. of non-contribut	•	0	
	Applicable Criteria:	0	eering	
	Areas of Significance			
	Current Function:	Recreation and cul		
	Building Material:	Marble, None lister	d, Granite	

Map ID
Direction
Distance
Distance (ft.)

EDR ID	
Database	

78000256 National Register Hist. Places

29 WNW 1/4-1/2 mi 2210	Resource Name: Alternate Name: Resource Address: Resource Type: Location: County: Primary Certification:	Object Washington, DC District of Columbia	d various parks with a, DC	in DC
	Certification Date:		Acreage:	9
	Number of Buildings:		Number of Objects	-
	Number of Sites:	0	Num. of Structures	
	Number of non-contri	buting Buildings:	0	
	Number of non-contri		0	
	Number of non-contri	buting Sites:	0	
	Num. of non-contribut	ting Structures:	0	
	Applicable Criteria:	Event, Person		
	Areas of Significance	: Military, Politics/go	vernment	
	Current Function:	Recreation and cu	lture, Landscape	
	Building Material:	Marble, None liste	d, Bronze	
	Other Names:	Monumental Statu	ary Commemorating	the American Revolution

30 South 1/4-1/2 mi 2227	Resource Name: Alternate Name: Resource Address: Resource Type: Location: County: Primary Certification: Certification Date: Number of Buildings: Number of Sites: Number of non-contril Number of non-contril Num. of non-contribut Applicable Criteria: Areas of Significance: Current Function: Building Material: Other Names:	19711111 1 0 buting Buildings: buting Objects: buting Sites: ing Structures: Architecture/Engine Architecture Recreation and cult Brick, Slate, Granite	SW. SW. Acreage: Number of Objects: Num. of Structures: 0 0 0 0 0 0 0 0 0 0 0 0 0		7100 Natio
				-	

Map ID
Direction
Distance
Distance (ft.)

EDR ID Database

78000256 National Register Hist. Places

K31 WNW 1/4-1/2 mi 2238	Resource Name: Alternate Name: Resource Address: Resource Type: Location: County: Primary Certification:	Object Washington, DC District of Columbia	d various parks with a, DC	in DC
	Certification Date:	19780714	Acreage:	9
	Number of Buildings:	0	Number of Objects	: 14
	Number of Sites:	0	Num. of Structures	: 0
	Number of non-contril	buting Buildings:	0	
	Number of non-contril	buting Objects:	0	
	Number of non-contril	buting Sites:	0	
	Num. of non-contribut	ting Structures:	0	
	Applicable Criteria:	Event, Person		
	Areas of Significance	: Military, Politics/go	vernment	
	Current Function:	Recreation and cul	ture, Landscape	
	Building Material:	Marble, None lister	d, Bronze	
	Other Names:	Monumental Statua	ary Commemorating	the American Revolution

0	e: 4 r of Objects: 0 f Structures: 0
---	--

Map ID
Direction
Distance
Distance (ft.)

EDR ID Database

94001041 National Register Hist. Places

1/4-1/2 min Resource Address. bos off St., HW. 2283 Resource Type: Building Location: Washington, DC County: District of Columbia, DC Primary Certification: Listed in the national register Certification Date: 19940909 Acreage: 9 Number of Buildings: 1 Number of Objects: 0 Number of Sites: 0 Num. of Structures: 0 Number of non-contributing Buildings: 0 Number of non-contributing Objects: 0 Number of non-contributing Sites: 0 Num. of non-contributing Structures: 0 Num. of non-contributing Structures: 0 Applicable Criteria: Event, Architecture/Engineering Areas of Significance: Community planning and development, Architecture Current Function: Vacant/not in use Building Material: Brick, None listed	G33 NNE 1/4-1/2 mi 2283	Resource Type: Location: County: Primary Certification: Certification Date: Number of Buildings: Number of Sites: Number of non-contr Number of non-contr Number of non-contr Number of non-contribu Applicable Criteria: Areas of Significance Current Function:	603 6th St., NW. Building Washington, DC District of Columbi Listed in the nation 19940909 1 0 ibuting Buildings: ibuting Objects: ibuting Sites: ting Structures: Event, Architectures community plannin Vacant/not in use	a, DC hal register Acreage: Number of Objects Num. of Structures 0 0 0 0 0	9 x: 0 x: 0
--	----------------------------------	--	---	---	-------------------

F34 NE	Resource Name: Alternate Name:	Pension Building Not Reported		
1/4-1/2 mi			tween F and G Sts.,	
2298			iween F and G Sis.,	
2290	Resource Type:	Building		
	Location:	Washington, DC		
	County:	District of Columbia, DC		
	Primary Certification:	Listed in the nation	al register	
	Certification Date:	19690324	Acreage:	0
	Number of Buildings:	1	Number of Objects	: 0
	Number of Sites:	0	Num. of Structures:	: 0
	Number of non-contrib	outing Buildings:	0	
	Number of non-contrib	outing Objects:	0	
	Number of non-contrib	0,	0	
	Num. of non-contribut	•	0	
	Applicable Criteria:	0	/Engineering	
	Areas of Significance:		0 0	romont
	0	0 0/	, 0	mment
	Current Function:	Recreation and cult	,	
	Building Material:	Stone, Terra cotta,	Brick, None listed	

Map ID
Direction
Distance
Distance (ft.)

EDR ID	
Database	

86002898 National Register Hist. Places

H35	Resource Name:	US Department of the Interior Building		
WNW	Alternate Name:	Not Reported	•	
1/4-1/2 mi	Resource Address:	Eighteenth and C S	Sts. NW	
2433	Resource Type:	Building		
	Location:	Washington, DC		
	County:	District of Columbia	a, DC	
	Primary Certification:	Listed in the nation	al register	
	Certification Date:	19861110	Acreage:	50
	Number of Buildings:	1	Number of Objects:	: 0
	Number of Sites:	0	Num. of Structures:	: 0
	Number of non-contril		0	
	Number of non-contril	outing Objects:	0	
	Number of non-contrib	outing Sites:	0	
	Num. of non-contribut	ing Structures:	0	
	Applicable Criteria:	Event, Architecture	/Engineering	
	Areas of Significance:	Art, Conservation,	Architecture, Politics	/government
	Current Function:	Government		
	Building Material:	None listed, Wood,	Granite, Limestone	
	Other Names:	The New Interior B	uilding	

H36 WNW 1/4-1/2 mi 2441	Resource Name: Alternate Name: Resource Address: Resource Type: Location: County: Primary Certification:	District Building Not Reported SE corner of 14th a Building Washington, DC District of Columbia	a, DC	
	Certification Date:	19720316	Acreage:	11
	Number of Buildings:		Number of Objects:	
	Number of Sites:	0	Num. of Structures:	
	Number of non-contril	outing Buildings:	0	
	Number of non-contril	outing Objects:	0	
	Number of non-contril	outing Sites:	0	
	Num. of non-contribut	ing Structures:	0	
	Applicable Criteria:	0	eering	
	Areas of Significance:	-		
	Current Function:	Government		
	Building Material:	Stone, Marble, Nor	ne listed, Granite	

Map ID
Direction
Distance
Distance (ft.)
Distance (II.)

EDR ID	
Database	

P37	Resource Name:	Washington Monu	Iment					
West	Alternate Name:	Not Reported				6	6000035	
1/4-1/2 mi	Resource Address:	The Mall, betweer	n 14th and 17th	n Sts., N∖	V.	N	National Register Hist. Places	
2484	Resource Type:	Structure						
	Location:	Washington, DC						
	County:	District of Columbi	ia, DC					
	Primary Certification:	Listed in the nation	nal register					
	Certification Date:	19661015	Acreage:	1	061			
	Number of Buildings:	2	Number of C	Dbjects: 1				
	Number of Sites:	1	Num. of Stru					
	Number of non-contri	ibuting Buildings:	7					
	Number of non-contri	ibuting Objects:	0					
	Number of non-contri		0					
	Num. of non-contribu		1					
	Applicable Criteria:		e/Enaineerina.	Person				
	Areas of Significance				litics/government.			
		Architecture	,g	3 ,				
	Current Function:	Recreation and cu	ulture. Landsca	pe				
	Building Material:	Glass, Aluminum,	,		e listed			
	= ananig materiali	e ,		,	0			

I38 NNW 1/4-1/2 mi 2558	Resource Name: Alternate Name: Resource Address: Resource Type: Location: County: Primary Certification:	Not Reported 722 Twelfth St., NW Building Washington, DC District of Columbia	a, DC	88000652 National Register Hist. Places
		,	v	National Register Hist. Places
2000	~ .			
		0 /	D 2	
			-, -	
	Primary Certification:	Listed in the nationa	al register	
	Certification Date:	19880613	Acreage: 2	
	Number of Buildings:	1	Number of Objects: 0	
	Number of Sites:	0	Num. of Structures: 0	
	Number of non-contril	outing Buildings:	0	
	Number of non-contril	outing Objects:	0	
	Number of non-contril	outing Sites:	0	
	Num. of non-contribut	ing Structures:	0	
	Applicable Criteria:		/Engineering	
	Areas of Significance:	Architecture, Comm	nunications	
		Commerce/trade		
	Building Material:		Brick, Granite, Limestone	
	Banang matorian			

Map ID Direction Distance Distance (ft.)		EDR ID Database
I39 NNW 1/4-1/2 mi 2558	Certification Date: Number of Buildings: Number of Sites: Number of non-contrit Number of non-contrit Number of non-contribut Applicable Criteria:	0Num. of Structures: 0buting Buildings:0buting Objects:0buting Sites:0	88001112 National Register Hist. Place
40 SW 1/2-1 mi 2642	Certification Date: Number of Buildings: Number of Sites: Number of non-contrit Number of non-contrit Number of non-contribut Applicable Criteria:	0Num. of Structures: 0buting Buildings:0buting Objects:0buting Sites:0	74002175 National Register Hist. Place

Map ID Direction Distance Distance (ft.)		EDR ID Database
J41 NW 1/2-1 mi 2653	Resource Name: Alternate Name: Resource Address: Resource Type: Location: County: Primary Certification: Certification Date: Number of Buildings: Number of Non-contril Number of non-contril Number of non-contril Number of non-contril Number of non-contril Number of non-contril Applicable Criteria: Areas of Significance: Current Function: Building Material:	0 Num. of Structures: 0 buting Buildings: 0 buting Objects: 0 buting Sites: 0 ing Structures: 0 Architecture/Engineering	94001408 National Register Hist. Plac
J42 NW 1/2-1 mi 2707	Certification Date: Number of Buildings: Number of Sites: Number of non-contril Number of non-contril Number of non-contribut Applicable Criteria:	0Num. of Structures: 0buting Buildings:0buting Objects:0buting Sites:0	94001407 National Register Hist. Plac

Direction Distance Distance (ft.))		EDR ID Database
43 NNE 1/2-1 mi 2783	Certification Date: Number of Buildings: Number of Sites: Number of non-contril Number of non-contril Number of non-contribut Applicable Criteria:	0Num. of Structures: 0buting Buildings:0buting Objects:0buting Sites:0	83003532 National Register Hist. Places
O44 WNW 1/2-1 mi 2811	Certification Date: Number of Buildings: Number of Sites: Number of non-contril Number of non-contril Number of non-contribut Applicable Criteria:	0 Num. of Structures: 0 buting Buildings: 10 buting Objects: 0 buting Sites: 0	84003900 National Register Hist. Places

Map ID Direction Distance Distance (f	t.)		EDR ID Database
J45 NW 1/2-1 mi 2934	Certification Date: Number of Buildings: Number of Sites: Number of non-contril Number of non-contril Number of non-contril Num. of non-contribut Applicable Criteria:	0 Num. of Structures: 0 buting Buildings: 0 buting Objects: 0 buting Sites: 0	71000996 National Register Hist. Plac
K46 WNW 1/2-1 mi 2953	Certification Date: Number of Buildings: Number of Sites: Number of non-contril Number of non-contril Number of non-contribut Num. of non-contribut Applicable Criteria:	0Num. of Structures: 0buting Buildings:0buting Objects:0buting Sites:0	95000353 National Register Hist. Plac

Map ID
Direction
Distance
Distance (ft.)

Resource Name:

J47

EDR ID Database

94001516 National Register Hist. Places

017	Recording runno.	Cocona National D	ann	
NW	Alternate Name:	Banks and Financi	al Institutions MPS	
1/2-1 mi	Resource Address:	1331 G St., NW.		
2956	Resource Type:	Building		
	Location:	Washington, DC		
	County:	District of Columbia	a, DC	
	Primary Certification:	Listed in the nation	al register	
	Certification Date:	19941229	Acreage:	9
	Number of Buildings:	1	Number of Objects	: 0
	Number of Sites:	0	Num. of Structures	: 0
	Number of non-contril	buting Buildings:	0	
	Number of non-contril	buting Objects:	0	
	Number of non-contril	buting Sites:	0	
	Num. of non-contribut		0	
	Applicable Criteria:	Event, Architecture	/Engineering	
	Areas of Significance	Architecture, Comr	nerce	
	Current Function:	Commerce/trade		
	Building Material:	Asphalt, None liste	d, Granite, Bronze, I	_imestone
	-	•		

Second National Bank

J48 NW 1/2-1 mi 2969	Resource Name: Alternate Name: Resource Address: Resource Type: Location: County: Primary Certification:	FederalAmerican Banks and Financia 615621 14th St., Building Washington, DC District of Columbia Listed in the nation	al Institutions MPS NW. a, DC	
	Certification Date:	19941229	Acreage:	9
	Number of Buildings:	1	Number of Objects:	: 0
	Number of Sites:	0	Num. of Structures	: 0
	Number of non-contril	outing Buildings:	0	
	Number of non-contril	outing Objects:	0	
	Number of non-contril		0	
	Num. of non-contribut		0	
	Applicable Criteria:		/Engineering	
	Areas of Significance:			
	Current Function:	Commerce/trade, \		
	Building Material: Other Names:	Asphalt, Granite, L		of Washington

Map ID
map ib
Direction
Direction
Distance
Distance
Dictored (ft)
Distance (ft.)

EDR ID Database

Q49 West 1/2-1 mi 2986	Resource Name: Alternate Name: Resource Address: Resource Type: Location: County: Primary Certification: Certification Date: Number of Buildings:	19800506	ı, DC	520 7
	Number of Sites:	1	Num. of Structures:	
	Number of non-contrib	outing Buildings:	0	
	Number of non-contrib	outing Objects:	0	
	Number of non-contrib	outing Sites:	0	
	Num. of non-contribut	ing Structures:	0	
	Applicable Criteria:	Architecture/Engine	ering	
	Areas of Significance:		,	
	Current Function:	Recreation and cult	· ·	
	Building Material: Other Names:	Inapplicable, Marble The Ellipse and adj	,	

KEO	Descurse Neme	Willord Hotal			
K50	Resource Name:	Willard Hotel			71000177
WNW	Alternate Name:	Not Reported			74002177
1/2-1 mi	Resource Address:	14011409 Pennsy	/Ivania Ave., NW.		National Register Hist. Places
2999	Resource Type:	Building			
	Location:	Washington, DC			
	County:	District of Columbia	a, DC		
	Primary Certification:	Listed in the nationa	al register		
	Certification Date:	19740215	Acreage:	8	
	Number of Buildings:	1	Number of Objects:	0	
	Number of Sites:	0	Num. of Structures:	0	
	Number of non-contrib	outing Buildings:	0		
	Number of non-contrib	outing Objects:	0		
	Number of non-contrib	outing Sites:	0		
	Num. of non-contribut	ing Structures:	0		
	Applicable Criteria:		/Engineering		
	Areas of Significance:			nment. Social history	
	5	Vacant/not in use	g	······, •••••··,	
			ete, Brick, Slate, Iron,	Limestone	
	Banang matorial.				

Map ID
Direction
Distance
Distance (ft.)

EDR ID	
Database	

NW.

73002120 National Register Hist. Places

51 West 1/2-1 mi 3075	Resource Name: Alternate Name: Resource Address: Resource Type: Location: County: Primary Certification:	Not Reported 7th, 15th, and 17th Structure Washington, DC District of Columbia	,	
	Certification Date:	19731130	Acreage:	54
	Number of Buildings:	2	Number of Objects	: 0
	Number of Sites:	0	Num. of Structures	: 4
	Number of non-contril	buting Buildings:	0	
	Number of non-contril	buting Objects:	0	
	Number of non-contril	buting Sites:	0	
	Num. of non-contribut	ing Structures:	0	
	Applicable Criteria:	Architecture/Engine	eering	
	Areas of Significance	Architecture		
	Current Function:	Recreation and cul	ture, Landscape	
	Building Material:	Brick, None listed,	Concrete, Sandston	е
	Other Names:	Bulfinch Gatehous	es and Gateposts	

52 NW 1/2-1 mi 3088	Resource Name: Alternate Name: Resource Address: Resource Type: Location: County: Primary Certification:	Masonic Temple Not Reported 801 Thirteenth St., Building Washington, DC District of Columbi Listed in the natior	a, DC	
	Certification Date:	19870218	Acreage:	3
	Number of Buildings:	1	Number of Objects:	0
	Number of Sites:	0	Num. of Structures:	0
	Number of non-contri	buting Buildings:	0	
	Number of non-contri	buting Objects:	0	
	Number of non-contri	buting Sites:	0	
	Num. of non-contribut	ting Structures:	0	
	Applicable Criteria:	Event, Architecture	e/Engineering	
	Areas of Significance	: Architecture, Socia	al history	
	Current Function:	Work in progress	-	
	Building Material:	Terra cotta, None	listed, Brick, Limestor	ne
	Other Names:	National Museum	of Women in the Arts	

Map ID Direction Distance Distance (ft.)		EDR ID Database
S53 WNW 1/2-1 mi 3095	Resource Name: Alternate Name: Resource Address: Resource Type: Location: County: Primary Certification: Certification Date: Number of Buildings: Number of Sites: Number of non-contril Number of non-contril Number of non-contril Number of non-contrilut Applicable Criteria:	1 Num. of Structures: 0 buting Buildings: 0 buting Objects: 0 buting Sites: 0	70000833 National Register Hist. Plac
L54 NE 1/2-1 mi 3096	Certification Date: Number of Buildings: Number of Sites: Number of non-contril Number of non-contril Number of non-contribut Applicable Criteria:	0 Num. of Structures: 0 outing Buildings: 0 outing Objects: 0 outing Sites: 0	94001036 National Register Hist. Plac

Map ID Direction Distance Distance (ft.)		EDR ID Database
55 NNE 1/2-1 mi 3155	Resource Name: Alternate Name: Resource Address: Resource Type: Location: County: Primary Certification: Certification Date: Number of Buildings: Number of Non-contri Number of non-contri Num. of non-contribut Applicable Criteria: Areas of Significance Current Function: Building Material:	0 Num. of Structures: 0 buting Buildings: 0 buting Objects: 0 buting Sites: 0 ting Structures: 0 Architecture/Engineering	75002052 National Register Hist. Plac
M56 WNW 1/2-1 mi 3219	Resource Name: Alternate Name: Resource Address: Resource Type: Location: County: Primary Certification: Certification Date: Number of Buildings: Number of Buildings: Number of non-contri Number of non-contri Number of non-contri Number of non-contribut Applicable Criteria: Areas of Significance Current Function: Building Material: Other Names:	0 Num. of Structures: 0 buting Buildings: 0 buting Objects: 0 buting Sites: 0 ting Structures: 0 Architecture/Engineering 0	95000352 National Register Hist. Plac

Map ID
Direction
Distance
Distance (ft.)

EDR ID Database

91001488 National Register Hist. Places

K57	Resource Name:	Commercial Nation	al Bank	
NW	Alternate Name:	Not Reported		
1/2-1 mi	Resource Address:	1405 G St., NW.		
3250	Resource Type:	Building		
	Location:	Washington, DC		
	County:	District of Columbia	a, DC	
	Primary Certification:	Listed in the nation	al register	
	Certification Date:	19911011	Acreage:	9
	Number of Buildings:	1	Number of Objects:	: 0
	Number of Sites:	0	Num. of Structures:	: 0
	Number of non-contrib	outing Buildings:	0	
	Number of non-contrib	outing Objects:	0	
	Number of non-contrib		0	
	Num. of non-contribut	ing Structures:	0	
	Applicable Criteria:	Architecture/Engine	eering	
	Areas of Significance:	Architecture	·	
	Current Function:		ndustry/processing/e	extraction
	Building Material:	None listed, Limest	tone	
	Other Names:	Western Union Bui		
			5	

L58 NE 1/2-1 mi 3275	Resource Name: Alternate Name: Resource Address: Resource Type: Location:	Germuiller Row Not Reported 748 3rd St. and 30 Building Washington, DC	0302 H St., NW.	
	County:	District of Columbi	a, DC	
	Primary Certification:	Listed in the natior	nal register	
	Certification Date:	19941201	Acreage: 9	
	Number of Buildings:	3	Number of Objects: 0	
	Number of Sites:	0	Num. of Structures: 0	
	Number of non-contri	buting Buildings:	0	
	Number of non-contri	buting Objects:	0	
	Number of non-contri	buting Sites:	0	
	Num. of non-contribut	ting Structures:	0	
	Applicable Criteria:	Architecture/Engin	eering	
	Areas of Significance	: Architecture		
	Current Function:	Domestic, Vacant/	not in use	
	Building Material:	Brick, Metal, None	listed	

Map ID
Direction
Distance
Distance (ft.)

EDR ID	
Database	

69000301 National Register Hist. Places

M59 WNW 1/2-1 mi 3328	Resource Name: Alternate Name: Resource Address: Resource Type: Location: County: Primary Certification: Certification Date: Number of Buildings: Number of Non-contril Number o	Building Washington, DC District of Columbia Listed in the nation 19690324 1 0 buting Buildings: buting Objects: buting Structures: Event, Architectures: Commerce, Military Commerce/trade Stone, Stucco, Nor	Acreage: Acreage: Number of Objects Num. of Structures 0 0 0 0 e/Engineering y, Architecture	: 0
	Other Names:	Bank of the Metrop	oolis;Corcoran & Rig	gs

Q60 WNW 1/2-1 mi 3352	Number of non-contril Number of non-contril Number of non-contril	Object Washington, DC District of Columbia Listed in the nation 19780714 0 0 buting Buildings: buting Objects: buting Sites:	d various parks with a, DC al register Acreage: Number of Objects Num. of Structures 0 0	9 : 14	7
	Number of non-contril	buting Sites:	-		
	Num. of non-contribut Applicable Criteria:	0	0		
	Areas of Significance:	: Military, Politics/go	vernment		
	Current Function:	Recreation and cul	ture, Landscape		
	Building Material:	Marble, None listed	,		
	Other Names:	Monumental Statua	ary Commemorating	the American Revolution	

Map ID
Direction
Distance
Distance (ft.)

EDR ID Database

83001415 National Register Hist. Places

N61 NW 1/2-1 mi 3377	Resource Name: Alternate Name: Resource Address: Resource Type: Location: County:	Bond Building Not Reported 1404 New York Ave Building Washington, DC District of Columbia	a, DC	
	Primary Certification:		0	0
	Certification Date:	19830915	Acreage:	3
	Number of Buildings:	1	Number of Objects	: 0
	Number of Sites:	0	Num. of Structures	: 0
	Number of non-contril	outing Buildings:	0	
	Number of non-contril	outing Objects:	0	
	Number of non-contril	outing Sites:	0	
	Num. of non-contribut	ing Structures:	0	
	Applicable Criteria:		eering	
	Areas of Significance:		Ū	
	Current Function:	Education, Comme	rce/trade	
	Building Material:	,	Concrete, Brick, No	ne listed

M62 WNW 1/2-1 mi 3379	Resource Name: Alternate Name: Resource Address: Resource Type: Location: County:	National Metropoli Not Reported 613 15th St., NW. Building Washington, DC District of Columbi	a, DC	
	Primary Certification:		nal register	
	Certification Date:	19780913	Acreage:	2
	Number of Buildings:	1	Number of Objects:	0
	Number of Sites:	0	Num. of Structures:	0
	Number of non-contri	buting Buildings:	0	
	Number of non-contri	buting Objects:	0	
	Number of non-contri	buting Sites:	0	
	Num. of non-contribut		0	
	Applicable Criteria: Areas of Significance	Event, Architecture		
	Current Function:	Commerce/trade		
	Building Material:	Marble, None liste	d, Copper	

Map ID
Direction
Distance
Distance (ft.)

63

WNW

3380

1/2-1 mi

Building Material:

Other Names:

EDR ID	
Database	

Resource Name: American Revolution Statuary Alternate Name: Not Reported 78000256 Resource Address: Public buildings and various parks within DC National Register Hist. Places Resource Type: Object Washington, DC Location: District of Columbia, DC County: Primary Certification: Listed in the national register Certification Date: 19780714 Acreage: 9 Number of Buildings: 0 Number of Objects: 14 Number of Sites: 0 Num. of Structures: 0 Number of non-contributing Buildings: 0 Number of non-contributing Objects: 0 Number of non-contributing Sites: 0 Num. of non-contributing Structures: 0 Applicable Criteria: Event, Person Areas of Significance: Military, Politics/government Current Function: Recreation and culture, Landscape

Monumental Statuary Commemorating the American Revolution

64 North 1/2-1 mi 3420	Resource Name: Alternate Name: Resource Address: Resource Type: Location: County: Primary Certification: Certification Date: Number of Buildings: Number of Non-contri Number of non-contribut Applicable Criteria: Areas of Significance Current Function: Building Material: Other Names:	Building Washington, DC District of Columbi Listed in the natior 19691203 1 0 buting Buildings: buting Objects: buting Sites: ting Structures: Event, Architecture : Education, Archite	, 8th and K Sts., NW a, DC nal register Acreage: Number of Objects Num. of Structures 0 0 0 0 0 0 0	0 :: 0
---------------------------------	--	---	---	-----------

Marble, None listed, Bronze

Map ID
Direction
Distance
Distance (ft.)

EDR ID	
Database	

O65 WNW 1/2-1 mi 3439	Certification Date: Number of Buildings: Number of Sites: Number of non-contri Number of non-contri Number of non-contri Num. of non-contribut Applicable Criteria:	0 Num. of Structures: 0 buting Buildings: 0 buting Objects: 0 buting Sites: 0	78003053 National Register Hist. Places
66 NE 1/2-1 mi 3492	Certification Date: Number of Buildings: Number of Sites: Number of non-contri Number of non-contri Number of non-contri Num. of non-contribut Applicable Criteria:	0 Num. of Structures: 0 buting Buildings: 0 buting Objects: 0 buting Sites: 0	94001046 National Register Hist. Places

	_
Map ID	
Direction	
Distance	
Distance (ft.)	

EDR ID Database

71001007 National Register Hist. Places

P67 WSW 1/2-1 mi 3500	Resource Name: Alternate Name: Resource Address: Resource Type: Location: County: Primary Certification: Certification Date: Number of Buildings: Number of Sites: Number of non-contrik Number of non-contrik Number of non-contrik Number of non-contrik Number of non-contribut Applicable Criteria: Areas of Significance: Current Function:	19711111 0 0 buting Buildings: buting Objects: buting Sites: ing Structures: Architecture/Engine	Ave., NW a, DC al register Acreage: 0 Number of Objects: 0 Num. of Structures: 0 0 0 0
	Building Material: Other Names:	None listed, Sands	tone Square Historic District

S68 WNW 1/2-1 mi 3528	Resource Name: Alternate Name: Resource Address: Resource Type: Location: County: Primary Certification:	Object Washington, DC District of Columbi	nd various parks with	in DC	78000256 National Re
	Certification Date:	19780714	Acreage:	9	
	Number of Buildings:	0	Number of Objects	: 14	
	Number of Sites:	0	Num. of Structures	: 0	
	Number of non-contri	buting Buildings:	0		
	Number of non-contri		0		
	Number of non-contri	U ,	0		
	Num. of non-contribut	0	0		
	Applicable Criteria:				
	Areas of Significance: Military, Politics/government				
	Current Function:	Recreation and cu			
	Building Material:	Marble, None liste	<i>i</i>		
	Other Names:	,	,	the American Revolution	
	outor rantos.	Monaniental Otata	ary commenteriorating		

Map ID
Direction
Distance
Distance (ft.)

EDR ID Database

95000526 National Register Hist. Places

69 East 1/2-1 mi 3580	Number of Buildings: Number of Sites: Number of non-contril Number of non-contril Number of non-contribut Applicable Criteria: Areas of Significance: Current Function:	19950427 1 0 buting Buildings: buting Objects: buting Sites: ting Structures: Architecture/Engine : Architecture Commerce/trade	al Institutions MPS Ave., NW. a, DC al register Acreage: Number of Objects Num. of Structures 0 0 0 0 0	: 0
	Building Material:		Wood, Metal, Sands	tone
	Other Names:	Seaton House;St. I	Marc Hotel;Apex Bui	lding;Sears House

70 NNW 1/2-1 mi 3581	Resource Name: Alternate Name: Resource Address: Resource Type: Location: County:	Not Reported Eleventh and K Sts Building Washington, DC District of Columbia	leventh and K Sts. NW Building	
	Primary Certification:	Listed in the nation	al register	
	Certification Date:	19861101	Acreage:	3
	Number of Buildings:	1	Number of Objects:	0
	Number of Sites:	0	Num. of Structures:	0
	Number of non-contrib	outing Buildings:	0	
	Number of non-contrib	outing Objects:	0	
	Number of non-contrib	outing Sites:	0	
	Num. of non-contributi		0	
		Event		
		e: Black, Social history, Religion		
	Current Function:	Religion	<i>,</i> 0	
	Building Material:	None listed, Granite	e, Limestone	
	-			

Direction Distance Distance (ft.)		EDR ID Database
N71 NW 1/2-1 mi 3606	Resource Name: Alternate Name: Resource Address: Resource Type: Location: County: Primary Certification: Certification Date: Number of Buildings: Number of Non-contribut Number of non-contribut Number of non-contribut Number of non-contribut Applicable Criteria: Areas of Significance: Current Function: Building Material: Other Names:	0 Num. of Structures: 0 buting Buildings: 0 buting Objects: 0 buting Sites: 0 ing Structures: 0 Architecture/Engineering 0	90002150 National Register Hist. Plac
72 North 1/2-1 mi 3638	Certification Date: Number of Buildings: Number of Sites: Number of non-contrik Number of non-contrik Number of non-contribut Applicable Criteria:	Not ReportedNum. of Structures: Not Reportedbuting Buildings:13buting Objects:Not Reportedbuting Sites:Not Reported	99001071 National Register Hist. Plac

Map ID
Direction
Distance
Distance (ft.)

EDR ID Database

72001428 National Register Hist. Places

N73 NW 1/2-1 mi 3710	Resource Name: Alternate Name: Resource Address: Resource Type: Location: County: Primary Certification:	National Saving And Trust Company Not Reported New York Ave. and 15th St., NW. Building Washington, DC District of Columbia, DC Listed in the national register	
	Certification Date:	19720316	Acreage: 3
	Number of Buildings:	1	Number of Objects: 0
	Number of Sites:	0	Num. of Structures: 0
	Number of non-contril	outing Buildings:	0
	Number of non-contril	outing Objects:	0
	Number of non-contril	outing Sites:	0
	Num. of non-contributing Structures:		0
	Applicable Criteria:	Event, Architecture	/Engineering
	Areas of Significance: Commerce, Architecture		ecture
	Current Function:	Commerce/trade	
	Building Material:	None listed, Brick,	Sandstone, Bronze
	Other Names:	National Safe Depo	osit Company

O74 NW 1/2-1 mi 3757	Resource Name: Alternate Name: Resource Address: Resource Type: Location: County: Primary Certification:	American Security and Trust Company Not Reported 15th and Pennsylvania Ave., NW. Building Washington, DC District of Columbia, DC		
	Certification Date:	19730716	Acreage:	2
	Number of Buildings:	1	Number of Objects	: 0
	Number of Sites:	0	Num. of Structures	: 0
	Number of non-contri	buting Buildings:	0	
	Number of non-contri	buting Objects:	0	
	Number of non-contri	buting Sites:	0	
Num. of non-contributing Structures:		ting Structures:	0	
	Applicable Criteria:	Event, Architecture/Engineering e: Commerce, Architecture		
	Areas of Significance			
	Current Function:	Commerce/trade		
	Building Material:	Stone, None listed	, Granite	

Direction Distance Distance (f	ít.)		EDR ID Database
75 NNW 1/2-1 mi 3780	Certification Date: Number of Buildings: Number of Sites: Number of non-contrik Number of non-contrik Number of non-contribut Num. of non-contribut Applicable Criteria:	0Num. of Structures: 0buting Buildings:0buting Objects:0buting Sites:0	73002085 National Register Hist. Place
76 North 1/2-1 mi 3784	Resource Name: Alternate Name: Resource Address: Resource Type: Location: County: Primary Certification: Certification Date: Number of Buildings: Number of Buildings: Number of non-contrit Number of non-contrit Num. of non-contr	0Num. of Structures: 0buting Buildings:0buting Objects:0buting Sites:0ing Structures:0Event0	74002154 National Register Hist. Place

Map ID
Direction
Distance
Distance (ft.)

EDR ID Database

O77 NW 1/2-1 mi 3789	Certification Date: Number of Buildings: Number of Sites: Number of non-contri Number of non-contri Number of non-contribut Applicable Criteria:	0 Num. of Structures: 0 buting Buildings: 0 buting Objects: 0 buting Sites: 0	73002113 National Register Hist. Places
78 SW 1/2-1 mi 3796	Certification Date: Number of Buildings: Number of Sites: Number of non-contri Number of non-contri Number of non-contribu Applicable Criteria:	0 Num. of Structures: 0 buting Buildings: 0 buting Objects: 0 buting Sites: 0	78003051 National Register Hist. Places

Buildings at 1000 Block of Seventh Street, and 649-651 New

Map ID
Direction
Distance
Distance (ft.)

Resource Name:

79

EDR	ID
Data	base

84000861 National Register Hist. Places

North	Alternate Name:	Not Reported		
1/2-1 mi	Resource Address:	1005-1035 7th St.,	and 649-651 New Y	ork Ave. NW
3850	Resource Type:	Building		
	Location:	Washington, DC		
	County:	District of Columbia	a, DC	
	Primary Certification:			
	Certification Date:	19840202	Acreage:	8
	Number of Buildings:	13	Number of Objects	: 0
	Number of Sites:	0	Num. of Structures	: 0
	Number of non-contri	buting Buildings:	0	
	Number of non-contri	buting Objects:	0	
	Number of non-contri	buting Sites:	0	
	Num. of non-contribut	ting Structures:	0	
	Applicable Criteria:	Architecture/Engin	eering	
	Areas of Significance	: Architecture	0	
	Current Function:	Commerce/trade		
	Building Material:	None listed, Brick,	Wood, Iron	

York Avenue NW

80 NW 1/2-1 mi 3929	Resource Name: Alternate Name: Resource Address: Resource Type: Location:	Union Trust Buildir Not Reported 740 15th St. NW Building Washington, DC	
	County:	District of Columbia	
	Primary Certification:		al register
	Certification Date:	19840119	Acreage: 4
	Number of Buildings:	1	Number of Objects: 0
	Number of Sites:	0	Num. of Structures: 0
	Number of non-contril	buting Buildings:	0
	Number of non-contri	buting Objects:	0
	Number of non-contri	buting Sites:	0
	Num. of non-contribut	ing Structures:	0
	Applicable Criteria:		e/Engineering
	Areas of Significance	Commerce, Archite	ecture
	Current Function:		
	Building Material:	None listed, Concr	ete, Granite, Steel
	Other Names:	First American Bar	nk Building

Map ID	
Direction	
Distance	

Distance Distance (f	t.)		EDR ID Database
81	Recourse Name:	Capital Hill Historia District	
East	Resource Name: Alternate Name:	Capitol Hill Historic District Not Reported	76002127
1/2-1 mi	Resource Address:	Roughly bounded by Virginia Ave., SE., S. Capitol St., F St. NE., and 14th Sts. SE & NE.	National Register Hist. Places
3988	Certification Date: Number of Buildings: Number of Sites: Number of non-contril Number of non-contril Number of non-contril Num. of non-contribut Applicable Criteria:	0Num. of Structures: 0buting Buildings:2buting Objects:0buting Sites:0	
R82 NW 1/2-1 mi 4030	Certification Date: Number of Buildings: Number of Sites:	Tower Building Not Reported 1401 K St., NW. Building Washington, DC District of Columbia, DC Listed in the national register 19950907 Acreage: 9 1 Number of Objects: 0 0 Num. of Structures: 0 buting Buildings: 0	95001084 National Register Hist. Places

Distance Distance (ft.	.)		EDR ID Database
83	Resource Name:	East and West Potomac Parks	
SW	Alternate Name:	Not Reported	73000217
1/2-1 mi	Resource Address:	Bounded by Constitution Ave., 17th St., Independence Ave.,	
10.10		Washington Channel, Potomac River, and Rock Creek Park	National Register Hist. Place
4042	Resource Type: Location:	District Washington, DC	
	County:	District of Columbia, DC	
		Listed in the national register	
	Certification Date:	19731130 Acreage: 3949	
	Number of Buildings:	3 Number of Objects: 9	
	Number of Sites:	5 Num. of Structures: 3	
	Number of non-contril	buting Buildings: 2	
	Number of non-contril		
	Number of non-contril		
	Num. of non-contribut Applicable Criteria:	Architecture/Engineering	
		Landscape architecture, Architecture	
	Current Function:	Recreation and culture, Landscape, Landscape	
	Building Material:	Inapplicable	
	Other Names:	Potomac Flats	
U84 NNW 1/2-1 mi 4089	Resource Name: Alternate Name: Resource Address: Resource Type: Location: County: Primary Certification: Certification Date: Number of Buildings: Number of Sites: Number of non-contril Number of non-contril Number of non-contril Number of non-contril	Not ReportedNum. of Structures: Not Reportedbuting Buildings:106buting Objects:Not Reportedbuting Sites:Not Reported	99001070 National Register Hist. Place

Direction Distance Distance (ft.)		EDR ID Database
85 NNW 1/2-1 mi 4197	Certification Date: Number of Buildings: Number of Sites: Number of non-contrik Number of non-contrik Number of non-contribut Applicable Criteria:	0Num. of Structures: 0buting Buildings:0buting Objects:0buting Sites:0	90002149 National Register Hist. Place
U86 NNW 1/2-1 mi 4335	Certification Date: Number of Buildings: Number of Sites: Number of non-contrib Number of non-contrib Number of non-contribut Applicable Criteria:	Not ReportedNum. of Structures: Not Reportedbuting Buildings:106buting Objects:Not Reportedbuting Sites:Not Reported	99001070 National Register Hist. Place

Map ID
Direction
Distance
Distance (ft.)

EDR ID Database

94001042 National Register Hist. Places

R87 NW 1/2-1 mi 4346	Resource Name: Alternate Name: Resource Address: Resource Type: Location: County:	1424 K St., NW. Building Washington, DC District of Columbia	is in Washington, DC a, DC	C, MPS
	Primary Certification:			-
	Certification Date:	19940907	Acreage:	9
	Number of Buildings:	1	Number of Objects:	: 0
	Number of Sites:	0	Num. of Structures	: 0
	Number of non-contril	outing Buildings:	0	
	Number of non-contril		0	
	Number of non-contril		0	
	Num. of non-contribut		0	
	Applicable Criteria:	Event, Architecture		• • • • •
	Areas of Significance		ng and development,	Architecture
	Current Function:	Commerce/trade		
	Building Material:	Marble, Concrete,	Brick, None listed	
	Other Names:	Orme Building		

T88 NW 1/2-1 mi 4421	Resource Name: Alternate Name: Resource Address: Resource Type: Location:	Ashburton House Not Reported 1525 H St., NW. Building Washington, DC	50	
	County:	District of Columbia	,	
	Primary Certification:			0
	Certification Date:		Acreage:	9
	Number of Buildings:	1	Number of Objects:	
	Number of Sites:	0	Num. of Structures:	0
	Number of non-contrib	outing Buildings:	0	
	Number of non-contrib	outing Objects:	0	
	Number of non-contrib		0	
	Num. of non-contributi		0	
	Applicable Criteria:			
	Areas of Significance:	Politics/government	t	
	Current Function:	Religion	-	
	Building Material:	Stone, None listed,	Iron Sandstone	
	Other Names:		Parish House;British	Logation
	Other Manles.	St. John S Church F	ansii i iuuse,Diilisii	Legation

Map ID
Direction
Distance
Distance (ft.)

EDR ID Database

89001214 National Register Hist. Places

89 NW 1/2-1 mi 4438	Resource Name: Alternate Name: Resource Address: Resource Type: Location:	Macfeely, Gen. Ro Not Reported 2015 I St., NW. Building Washington, DC	bert, House
	County:	District of Columbia	a, DC
	Primary Certification:	Listed in the nation	al register
	Certification Date:	19890915	Acreage: 9
	Number of Buildings:	1	Number of Objects: 0
	Number of Sites:	0	Num. of Structures: 0
	Number of non-contril	outing Buildings:	0
	Number of non-contril	outing Objects:	0
	Number of non-contril	outing Sites:	0
	Num. of non-contribut	ing Structures:	0
	Applicable Criteria:	Person, Architectu	re/Engineering
	Areas of Significance:	Social history, Arch	nitecture
	Current Function:	Social	
	Building Material:	Tin, Brick, Sandsto	ne
	Other Names:	Arts Club of Washi	ngton

90 NNE 1/2-1 mi 4500	Resource Name: Alternate Name: Resource Address: Resource Type: Location: County: Primary Certification:	Yale Steam Laund Not Reported 437-443 New York Building Washington, DC District of Columbia Listed in the nation	a, DC	
	Certification Date:	19990318	Acreage:	9
	Number of Buildings:		Number of Objects	
	Number of Sites:	Not Reported	Num. of Structures	: Not Reported
	Number of non-contri	buting Buildings:	Not Reported	
	Number of non-contri	buting Objects:	Not Reported	
	Number of non-contri	buting Sites:	Not Reported	
	Num. of non-contribut	ting Structures:	Not Reported	
	Applicable Criteria:	Architecture/Engin	eering, Event	
	Areas of Significance			
	Current Function:	Vacant/not in use	y ,	
	Building Material:	Other, Brick		
	Applicable Criteria: Areas of Significance Current Function:	Architecture/Engin Architecture, Indus Vacant/not in use	eering, Event	

Map ID
Direction
Distance
Distance (ft.)

EDR ID	
Database	

66000868 National Register Hist. Places

T91 NW 1/2-1 mi 4574	Resource Name: Alternate Name: Resource Address: Resource Type: Location: County: Primary Certification: Certification Date: Number of Buildings: Number of Sites: Number of non-contrik Number of non-contrik Number of non-contrik Number of non-contrik Number of non-contrikut Applicable Criteria: Areas of Significance: Current Function: Building Material:	outing Objects: outing Sites: ing Structures: Event, Architecture,	a, DC al register Acreage: 5 Number of Objects: 0 Num. of Structures: 0 0 0 0 0 (Engineering s/government
	Building Material: Other Names:	Stucco, None listed St. John's Church (

92 NNW 1/2-1 mi 4573	Resource Name: Alternate Name: Resource Address: Resource Type: Location: County: Primary Certification:	Church of the Asce Not Reported 1215 Massachuset Building Washington, DC District of Columbia Listed in the nation	ts Ave. NW	
	Certification Date:	19840119	Acreage:	3
	Number of Buildings:		Number of Objects	•
	Number of Sites:	0	Num. of Structures	
	Number of non-contrib	outing Buildings:	0	
	Number of non-contrib	outing Objects:	0	
	Number of non-contrib	outing Sites:	0	
	Num. of non-contribut	ing Structures:	0	
	Applicable Criteria:	Event, Architecture	/Engineering	
	Areas of Significance:	Architecture, Religi	on	
	Current Function:	Religion		
	Building Material:		ne listed, Sandstone	
	Other Names:	St. Agnes		

Map ID
Direction
Distance
Distance (ft.)

EDR ID Database

93 North 1/2-1 mi 4698	Resource Name: Alternate Name: Resource Address: Resource Type: Location: County: Primary Certification:	Bruce, Blanche K., Not Reported 909 M St., NW Building Washington, DC District of Columbia Listed in the nation	a, DC	
	Certification Date:	19750515	Acreage:	9
	Number of Buildings:	1	Number of Objects: 0	
	Number of Sites:	0	Num. of Structures	: 0
	Number of non-contril	buting Buildings:	0	
	Number of non-contril	buting Objects:	0	
	Number of non-contril	buting Sites:	0	
	Num. of non-contribut	ting Structures:	0	
	Applicable Criteria:	Person		
	Areas of Significance:	: Black, Politics/gove	ernment, Social histo	ory
	Current Function:	Domestic		-
	Building Material:	Brick, Slate		
	Primary Certification: Certification Date: Number of Buildings: Number of Sites: Number of non-contril Number of non-contril Number of non-contrilut Applicable Criteria: Areas of Significance: Current Function:	District of Columbia Listed in the nation 19750515 1 0 buting Buildings: buting Objects: buting Sites: ting Structures: Person : Black, Politics/gove Domestic	al register Acreage: Number of Objects Num. of Structures 0 0 0 0	: 0 : 0

	V94 West 1/2-1 mi 4734	Resource Name: Alternate Name: Resource Address: Resource Type: Location: County: Primary Certification: Certification Date: Number of Buildings: Number of Non-contril Number of non-contril Number of non-contril Number of non-contril Number of non-contril Number of non-contril Num. of non-contribut Applicable Criteria: Areas of Significance: Current Function: Building Material:	19731130 1 0 buting Buildings: buting Objects: buting Sites: ting Structures: Event, Architecture	St. and Constitution a, DC nal register Acreage: Number of Object Num. of Structure 0 0 0 0 0 0 0 0 0 0 0 0	on Ave., NW. 9 cts: 0 res: 0	73000218 National Register Hist. Places
--	---------------------------------	---	--	--	---------------------------------------	--

Map ID
Direction
Distance
Distance (ft.)

EDR ID Database

69000293 National Register Hist. Places

W95 WNW 1/2-1 mi 4777	Resource Name: Alternate Name: Resource Address: Resource Type: Location: County: Primary Certification:	Executive Office B Not Reported Pennsylvania Ave. Building Washington, DC District of Columbia Listed in the nation	and 17th St., NW	
	Certification Date:	19690604	Acreage:	50
	Number of Buildings:	1	Number of Objects	: 0
	Number of Sites:	0	Num. of Structures	: 0
	Number of non-contril	buting Buildings:	0	
	Number of non-contril	buting Objects:	0	
	Number of non-contril		0	
	Num. of non-contribut	0	0	
	Applicable Criteria:		/Engineering	
		ce: Military, Politics/government, Architecture		
	Current Function:	Government	,	
	Building Material:	None listed, Slate,	Granite	
	Other Names:	State, War and Na		

96 West 1/2-1 mi 4801	Resource Name: Alternate Name: Resource Address: Resource Type: Location: County: Primary Certification:	Memorial Continen Not Reported 17th St., between O Building Washington, DC District of Columbia Listed in the nation	C and D Sts., NW	
	Certification Date:	19721128	Acreage:	3
	Number of Buildings:	1	Number of Objects:	0
	Number of Sites:	0	Num. of Structures:	0
	Number of non-contrib	outing Buildings:	0	
	Number of non-contrib	outing Objects:	0	
	Number of non-contrib	outing Sites:	0	
	Num. of non-contribut	ing Structures:	0	
	Applicable Criteria:	Event		
	Areas of Significance:	Military		
	Current Function:	Recreation and cul	ture, Commerce/trad	le
	Building Material:	Marble, None listed	ł	
	Other Names:	Site of Washington	Conference of 1921	-22
		C C		

	_
Map ID	
Direction	
Distance	
Distance (ft.)	
210101100 (11)	

Resource Name:

Alternate Name:

Resource Type:

Resource Address:

X97

WNW

4822

1/2-1 mi

	EDR ID Database
Carnegie Endowment for International Peace Not Reported 700 Jackson PI., NW Building Washington, DC	74002156 National Register Hist. Places

Location:	Washington, DC		
County:	District of Columbia	, DC	
Primary Certification:	Listed in the nationa	al register	
Certification Date:	19740913	Acreage:	9
Number of Buildings:	0	Number of Objects:	0
Number of Sites:	0	Num. of Structures:	0
Number of non-contrib	outing Buildings:	0	
Number of non-contrib	outing Objects:	0	
Number of non-contrib	outing Sites:	0	
Num. of non-contribut	ing Structures:	0	
Applicable Criteria:	Person		
Areas of Significance:	Social history		
Current Function:	Government		
Building Material:	None listed, Brick, \	Nood, Sandstone	
Other Names:	See Also:Lafayette	Square Historic Dist	rict

Y98 West 1/2-1 mi 4906	Resource Name: Alternate Name: Resource Address: Resource Type: Location:	American National Not Reported 17th and D Sts., N Building Washington, DC		
	County:	District of Columbi	a, DC	
	Primary Certification:	Listed in the natior	nal register	
	Certification Date:	19661015	Acreage:	13
	Number of Buildings:	1	Number of Objects	: 0
	Number of Sites:	0	Num. of Structures	: 0
	Number of non-contri	buting Buildings:	0	
	Number of non-contri	buting Objects:	0	
	Number of non-contri	buting Sites:	0	
	Num. of non-contribut	ting Structures:	0	
	Applicable Criteria:	Event		
	Areas of Significance	: Social history		
	Current Function:	Commerce/trade		
	Building Material:	Marble, None liste	d	
	Other Names:	American Red Cro	ss National Headqua	rters

Map ID
Direction
Distance
Distance (ft.)

EDR ID Database

74002155 National Register Hist. Places

X99 WNW 1/2-1 mi 4915	Resource Name: Alternate Name: Resource Address: Resource Type: Location: County: Primary Certification: Certification Date: Number of Buildings: Number of non-contrit Number of non-contrit Number of non-contrit	19740913 0 0 buting Buildings: buting Objects:	W. a, DC
	Number of non-contrib		0
	Num. of non-contribut	ing Structures:	0
	Applicable Criteria: Areas of Significance: Current Function: Building Material: Other Names:	Commerce/trade None listed, Brick,	Sandstone Square Historic District
		a.a.j e.i.e	

Y100 West	Resource Name: Alternate Name:	Corcoran Gallery of Not Reported		
1/2-1 mi	Resource Address:	17th St. at New Yo	ork Ave., NW.	
4936	Resource Type:	Building		
	Location:	Washington, DC		
	County:	District of Columbi	a, DC	
	Primary Certification:	Listed in the natior	nal register	
	Certification Date:	19710506	Acreage:	17
	Number of Buildings:	1	Number of Objects	5: 0
	Number of Sites:	0	Num. of Structures	5: 0
	Number of non-contri	buting Buildings:	0	
	Number of non-contri	buting Objects:	0	
	Number of non-contri	buting Sites:	0	
	Num. of non-contribut		0	
	Applicable Criteria:	Person, Event, Arc	chitecture/Engineerin	g
	Areas of Significance	: Architecture, Educ	ation, Art	
	Current Function:	Recreation and cu	Iture, Education	
	Building Material:	Glass, Stone, Marl	ble, Copper, Granite	

Map ID Direction Distance Distance (f	t.)		EDR ID Database
101 NE 1/2-1 mi 4944	Resource Name: Alternate Name: Resource Address: Resource Type: Location: County: Primary Certification: Certification Date: Number of Buildings: Number of Non-contril Number of non-contril Num. of non-contril Number of Significance: Current Function: Building Material:	0 Num. of Structures: 0 buting Buildings: 0 buting Objects: 0 buting Sites: 0 ting Structures: 0 Architecture/Engineering	73002116 National Register Hist. Place
102 WNW 1/2-1 mi 4946	Certification Date: Number of Buildings: Number of Sites: Number of non-contril Number of non-contril Number of non-contril Num. of non-contribut Applicable Criteria:	0 Num. of Structures: 0 buting Buildings: 0 buting Objects: 0 buting Sites: 0	92000499 National Register Hist. Place

Map ID
Direction
Distance
Distance (ft.)

EDR ID	
Database	

69000298 National Register Hist. Places

V103 West 1/2-1 mi 4954	Resource Name: Alternate Name: Resource Address: Resource Type: Location: County: Brimory Cortification:	Building Washington, DC District of Columbi	C St. and Constitution	n Ave., NW.
	Primary Certification: Certification Date:		Acreage:	0
	Number of Buildings:		Number of Objects	•
	Number of Sites:	0	Num. of Structures	
	Number of non-contri	buting Buildings:	0	
	Number of non-contri	buting Objects:	0	
	Number of non-contri	buting Sites:	0	
	Num. of non-contribut	ting Structures:	0	
	Applicable Criteria:	Event, Architecture	e/Engineering	
	Areas of Significance	: Commerce, Educa	ation, Architecture, P	olitics/government, Social
		history		
	Current Function:	•		nmerce/trade, Social
	Building Material:	, , ,	eramic tile, None list	
	Other Names:	International Unior	n of the American Re	publics

Z104Resource Name:Carlton HotelNWAlternate Name:Not Reported1/2-1 miResource Address:923 16th St., NW.4973Resource Type:BuildingLocation:Washington, DCCounty:District of ColumbiaPrimary Certification:Listed in the nationalCertification Date:19900628Number of Buildings:1Number of Sites:0Number of non-contributing Buildings:Number of non-contributing Objects:Number of non-contributing Sites:Num. of non-contributing Structures:Applicable Criteria:Architecture/EngineAreas of Significance:ArchitectureCurrent Function:Building Material:Other Names:Sheraton Carlton H	Al register Acreage: Number of Objects: Num. of Structures: 0 0 0 0 eering one listed, Limestone	0
--	---	---

Map ID Direction Distance Distance (f	t.)		EDR ID Database
U105 NNW 1/2-1 mi 5005	Resource Name: Alternate Name: Resource Address: Resource Type: Location: County: Primary Certification: Certification Date: Number of Buildings: Number of Non-contri Number of non-contri Number of non-contri Number of non-contri Number of non-contri Number of non-contri Number of non-contri Num. of non-contribut Applicable Criteria: Areas of Significance Current Function: Building Material:	0 Num. of Structures: 0 buting Buildings: 0 buting Objects: 0 buting Sites: 0 ting Structures: 0 Architecture/Engineering	86001242 National Register Hist. Pla
106 WSW 1/2-1 mi 5011	Certification Date: Number of Buildings: Number of Sites: Number of non-contri Number of non-contri Number of non-contri Num. of non-contribut Applicable Criteria:	0Num. of Structures: 0buting Buildings:0buting Objects:0buting Sites:0	74002173 National Register Hist. Pla

Map ID
Direction
Distance
Distance (ft.)

EDR ID Database

80004523 National Register Hist. Places

107 ENE 1/2-1 mi 5027	Resource Name: Alternate Name: Resource Address: Resource Type: Location: County: Primary Certification:	Union Station Plaza and Columbus Fountain Not Reported 1st St., Massachusetts and Louisiana Aves., Structure Washington, DC District of Columbia, DC n: Listed in the national register		
	Certification Date:	19800409	Acreage:	95
	Number of Buildings:	0	Number of Objects	: 0
	Number of Sites:	0	Num. of Structures	: 2
	Number of non-contril	outing Buildings:	0	
	Number of non-contril	outing Objects:	0	
	Number of non-contril	outing Sites:	0	
	Num. of non-contribut	ing Structures:	0	
	Applicable Criteria:		eering	
	Areas of Significance:	Art	·	
	Current Function:	ction: Recreation and culture, Landsca		
	Building Material:	Inapplicable, Grani	te, Iron	
	Other Names:	See Also:Union Sta		

X108 WNW 1/2-1 mi	Resource Name: Alternate Name: Resource Address:	Decatur House Not Reported 748 Jackson Pl., N	IW.
5033	Resource Type:	Building	
	Location:	Washington, DC	
	County:	District of Columbi	a, DC
	Primary Certification:	Listed in the natior	nal register
	Certification Date:	19661015	Acreage: 5
	Number of Buildings:	1	Number of Objects: 0
	Number of Sites:	0	Num. of Structures: 0
	Number of non-contri	buting Buildings:	0
	Number of non-contri	buting Objects:	0
	Number of non-contri	buting Sites:	0
	Num. of non-contribut	ting Structures:	0
	Applicable Criteria:	Architecture/Engin	eering, Person
	Areas of Significance	: Military, Architectu	re, Politics/government
	Current Function:	Recreation and cu	lture
	Building Material:	Stone, Brick, Slate	e, Wood

Map ID
Direction
Distance
Distance (ft.)

EDR	ID
Data	base

69000300 National Register Hist. Places

X109 WNW 1/2-1 mi 5036	Resource Name: Alternate Name: Resource Address: Resource Type: Location: County: Primary Certification:	Renwick Museum Not Reported NE corner, 17th St. and Pennsylvania Ave., I Building Washington, DC District of Columbia, DC : Listed in the national register		Ave., NW
	Certification Date:	19690324	Acreage:	0
	Number of Buildings:		Number of Objects	: 0
	Number of Sites:	0	Num. of Structures	: 0
	Number of non-contril	ntributing Buildings: 0		
	Number of non-contril	buting Objects:	0	
	Number of non-contril	buting Sites:	0	
	Num. of non-contribut	ing Structures:	0	
	Applicable Criteria:	Architecture/Engine	eering	
	Areas of Significance:			
	Current Function:	Recreation and culture		
	Building Material:	None listed, Brick,	Slate, Iron, Sandstor	ne
	Other Names:	Old Corcoran Art G	Sallery	

110 NNW 1/2-1 mi 5042	Resource Name: Alternate Name: Resource Address: Resource Type: Location: County: Primary Certification: Certification Date: Number of Buildings: Number of Buildings: Number of non-contrik Number of non-contrik Num. of non-contribut Applicable Criteria: Areas of Significance: Current Function: Building Material: Other Names:	19941229 1 0 buting Buildings: buting Objects: buting Sites: ing Structures: Event, Architecture Architecture, Trans Transportation, Con Tin, Concrete, Brick	a, DC al register Acreage: Number of Objects Num. of Structures 0 0 0 0 /Engineering portation mmerce/trade	: 0
--------------------------------	--	---	--	-----

Map ID
Direction
Distance
Distance (ft.)

EDR ID Database

> 69000303 National Register Hist. Places

W111 WNW 1/2-1 mi 5077	Resource Name: Alternate Name: Resource Address: Resource Type: Location: County: Primary Certification: Certification Date: Number of Buildings: Number of Sites: Number of non-contril Number of non-contril Num. of non-contril Number of Sites:	19690324 1 0 buting Buildings: buting Objects: buting Sites: cing Structures: Event t Military, Politics/go	al register Acreage: Number of Objects Num. of Structures 0 0 0 0 vernment	
---------------------------------	---	---	--	--

Z112 NW	Resource Name: Alternate Name:	United Mine Worke Not Reported	ers of America	
1/2-1 mi	Resource Address:	900 Fifteenth St. N	IW	
5095	Resource Type:	Building		
	Location:	Washington, DC		
	County:	District of Columbi	a, DC	
	Primary Certification:	Listed in the natior	nal register	
	Certification Date:	20000913	Acreage:	9
	Number of Buildings:	1	Number of Objects	•
	Number of Sites:	Not Reported	Num. of Structures	: Not Reported
	Number of non-contri		Not Reported	
	Number of non-contri	0,	Not Reported	
	Number of non-contri	U U	Not Reported	
	Num. of non-contribu		Not Reported	
	Applicable Criteria:	, ,	0	0
	Areas of Significance	,	nitecture, Politics/gov	vernment
	Current Function:	Commerce/trade		
	Building Material:	Concrete, Brick, Li	mestone	
	Other Names:	University Club		

Direction Distance Distance (ft	.)		EDR ID Database
113 SW 1/2-1 mi 5130	Certification Date: Number of Buildings: Number of Sites: Number of non-contril Number of non-contril Number of non-contribut Applicable Criteria:	0Num. of Structures: 1buting Buildings:0buting Objects:0buting Sites:0	66000029 National Register Hist. Place
114 ENE	Resource Name: Alternate Name:	Union Station Not Reported	69000302
1/2-1 mi	Resource Address:	Intersection of Massachusetts and Louisiana Aves. and 1st St., NE.	National Register Hist. Place
5135	Resource Type: Location: County: Primary Certification: Certification Date: Number of Buildings: Number of non-contril Number of non-contril Number of non-contrilut Number of non-contribut Applicable Criteria: Areas of Significance: Current Function: Building Material: Other Names:	Building Washington, DC District of Columbia, DC Listed in the national register 19690324 Acreage: 9 1 Number of Objects: 0 Num. of Structures: butting Buildings: 0 butting Structures: 0 butting Sites: 0 butting Structures: 0 Event 0	

Map ID Direction Distance Distance (ff	t.)		EDR ID Database
AA115 NNE 1/2-1 mi 5143	Certification Date: Number of Buildings: Number of Sites: Number of non-contrit Number of non-contrit Number of non-contribut Num. of non-contribut Applicable Criteria:	0Num. of Structures: 0buting Buildings:0buting Objects:0buting Sites:0	94001032 National Register Hist. Place
116 West 1/2-1 mi 5214	Resource Name: Alternate Name: Resource Address: Resource Type: Location: County: Primary Certification: Certification Date: Number of Buildings: Number of Non-contrit Number of non-contrit Number of non-contrit Number of non-contrit Number of non-contritut Number of non-contribut Applicable Criteria:	0Num. of Structures: 0buting Buildings:0buting Objects:0buting Sites:0	85002724 National Register Hist. Place

 Areas of Significance: Art, Entertainment/recreation, Architecture, Politics/government, Social history

 Current Function:
 Recreation and culture, Social

 Building Material:
 None listed, Limestone, Bronze

Man ID
Map ID
Direction
Distance
Distance (ft.)

EDR ID Database

> 86002924 National Register Hist. Places

AA117 NNE 1/2-1 mi 5224	Building Material:	19861023 1 0 buting Buildings: buting Objects: buting Sites: ing Structures: Event Education Vacant/not in use Terra cotta, Stone,	a, DC al register Acreage: 9 Number of Objects: (Num. of Structures: (0 0 0 0	
	Other Names:	Perry School	NUTE IISTER, DIICK	

118 East 1/2-1 mi 5257	Resource Name: Alternate Name: Resource Address: Resource Type: Location: County: Primary Certification: Certification Date: Number of Buildings: Number of Sites: Number of non-contrik Number of non-contrik Number of non-contrik Number of non-contrik Number of non-contribut Applicable Criteria: Areas of Significance: Current Function: Building Material:	19730720 1 0 buting Buildings: buting Objects: buting Sites: ing Structures: Architecture/Engine Architecture, Politic Commerce/trade Stone, Stucco, Bric	, NE a, DC al register Acreage: Number of Objects: Num. of Structures: 0 0 0 0 0 0 eering, Person cs/government	: 0
	Building Material: Other Names:	, ,	,	orial Building;Parkington

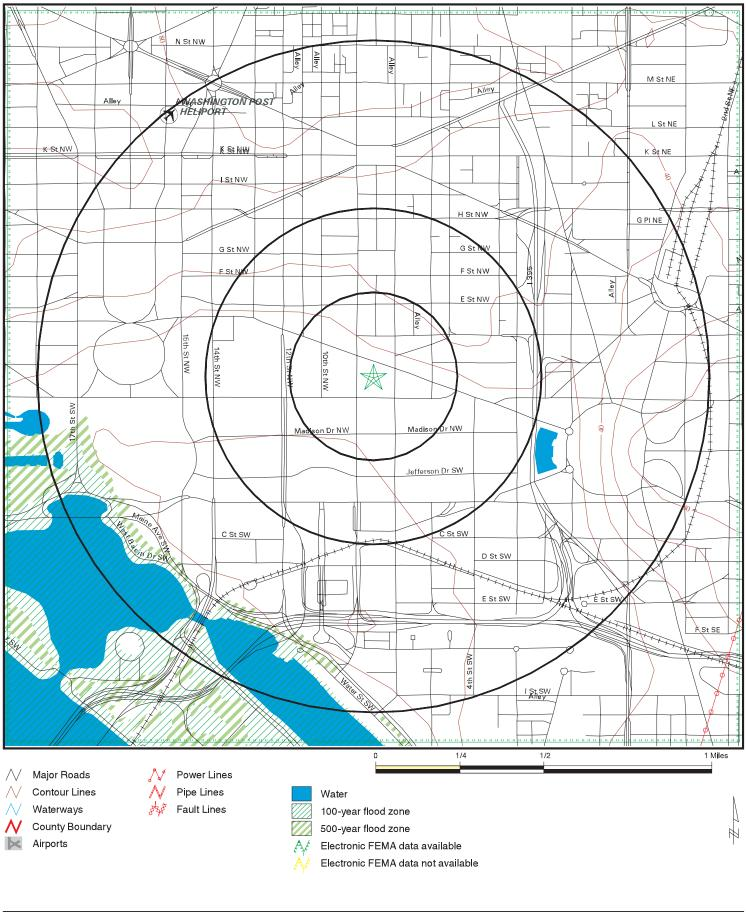
UNMAPPABLE HISTORIC SITES

Due to poor or inadequate address information, the following sites were not mapped:

Status	
edr Id	
Database	

No unmapped sites were found in EDR's search of available government records.

Flood Plain Map



ADDRESS:	Washington DC 20004	INQUIRY #:	PSI, Inc. William Thomas 2381455.1s	T000014551 D << 5110
LAT/LONG:	38.8930 / 77.0231	DATE:	December 11, 2008	TC2381455.1s Page 66 of 112
		Company	t @ 2008 EDD Inc. @ 2008 Tele Atlan Del 07/2007	

FLOOD PLAIN MAP FINDINGS

Source: FEMA Q3 Flood Data

County

FEMA flood data electronic coverage

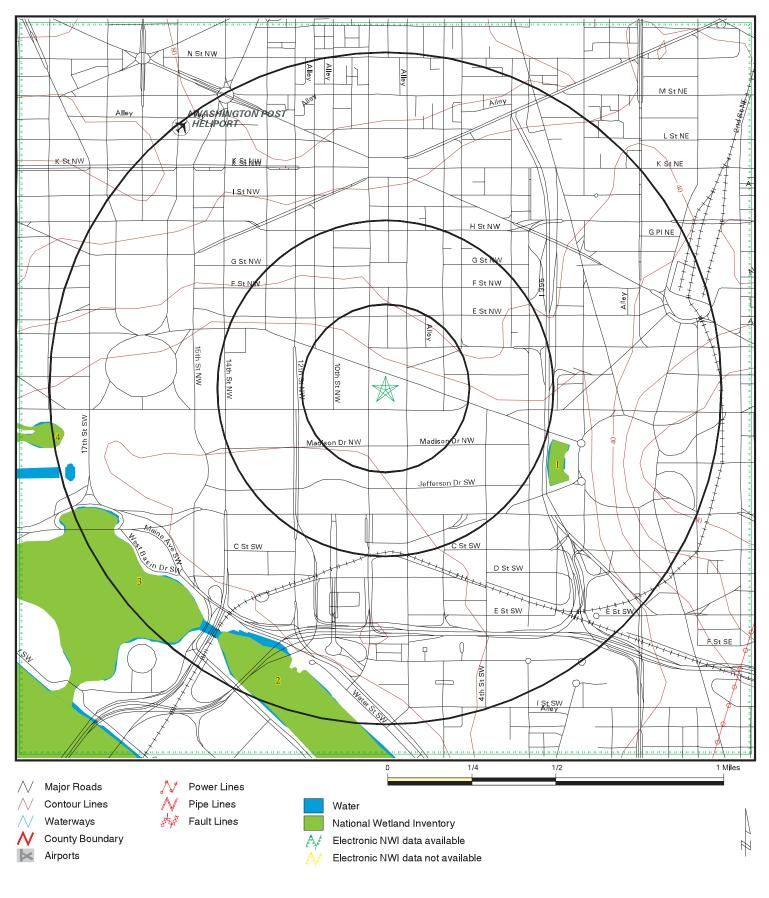
WASHINGTON, DC

YES

1100010020B

Flood Plain panel at target property: Additional Flood Plain panel(s) in search area: 1100010015B 1100010030B 1100010025B

National Wetlands Inventory Map



SITE NAME: National Archives	CLIENT: PSI, Inc.
ADDRESS: 700 Pennsylvania Avenue, N.W.	CONTACT: William Thomas
Washington DC 20004	INQUIRY #: 2381455.1s
LAT/LONG: 38.8930 / 77.0231	DATE: December 11, 2008 TC2381455.1s Page 68 of 112
LAT/LUNG. 38.8930777.0231	DATE: December 11, 2008 TC2381455.1s Page 68 of 112

WETLANDS MAP FINDINGS

Source: Fish and Wildlife Service NWI data

NWI hardcopy map at target property: Washington West Additional NWI hardcopy map(s) in search area: Not reported in source data

Map ID Direction Distance Distance (ft.) Code and Description*	Database
1 ESE 1/2-1 mi 2745	PUBHx [P] Palustrine, [UB] Unconsolidated Bottom, [H] Permanently Flooded, [x] Excavated	NWI
2 SSW 1/2-1 mi 4433	R1UBV [R] Riverine, [1] Tidal, [UB] Unconsolidated Bottom, [V] Permenant-Tidal	NWI
3 SW 1/2-1 mi 4435	L1UBH [L] Lacustrine, [1] Limnetic, [UB] Unconsolidated Bottom, [H] Permanently Flooded	NWI
4 West 1/2-1 mi	PUBHx [P] Palustrine, [UB] Unconsolidated Bottom, [H] Permanently Flooded, [x] Excavated	NWI

5092

WETLANDS CLASSIFICATION SYSTEM

National Wetland Inventory Maps are produced by the U.S. Fish and Wildlife Service, a sub-department of the U.S. Department of the Interior. In 1974, the U.S. Fish and Wildlife Service developed a criteria for wetland classification with four long range objectives:

- · to describe ecological units that have certain homogeneous natural attributes,
- · to arrange these units in a system that will aid decisions about resource management,
- · to furnish units for inventory and mapping, and
- · to provide uniformity in concepts and terminology throughout the U.S.

High altitude infrared photographs, soil maps, topographic maps and site visits are the methods used to gather data for the productions of these maps. In the infrared photos, wetlands appear as different colors and these wetlands are then classified by type. Using a hierarchical classification, the maps identify wetland and deepwater habitats according to:

- system
- subsystem
- class
- subclass
- modifiers

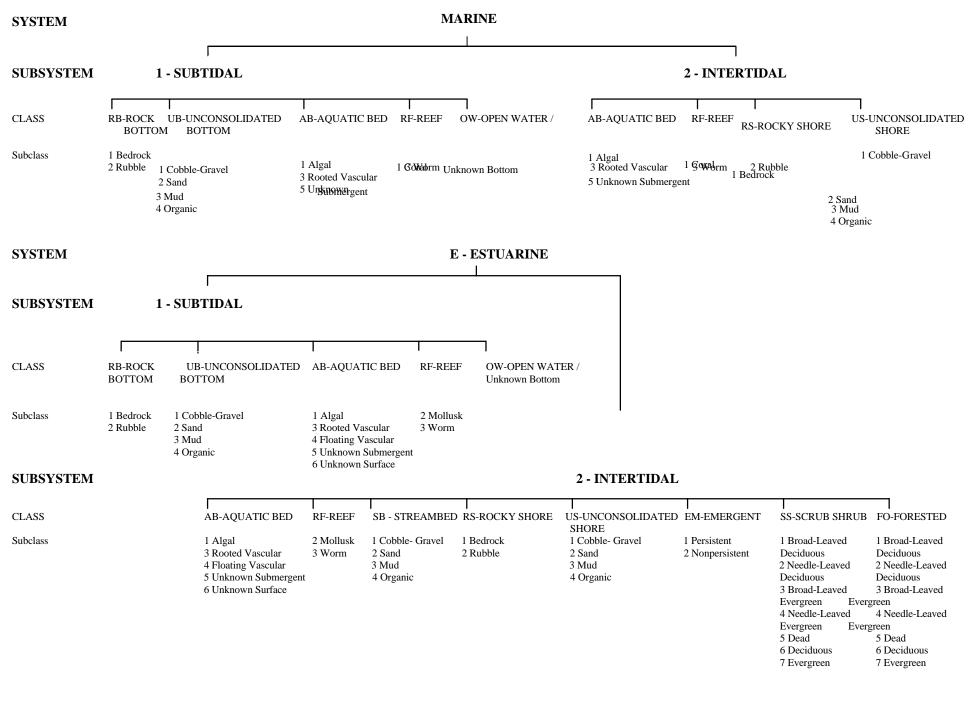
(as defined by Cowardin, et al. U.S. Fish and Wildlife Service FWS/OBS 79/31. 1979.)

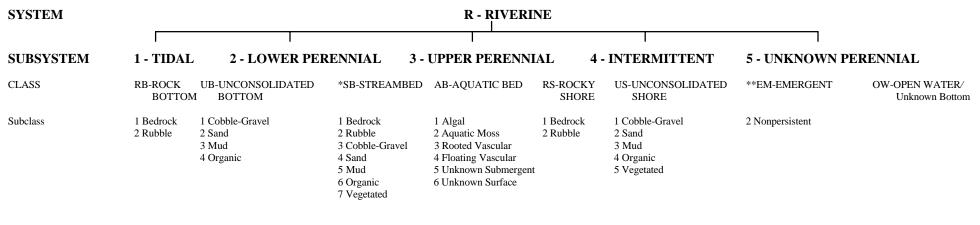
The classification system consists of five systems:

- 1. marine
- 2. estuarine
- 3. riverine
- 4. lacustrine
- 5. palustrine

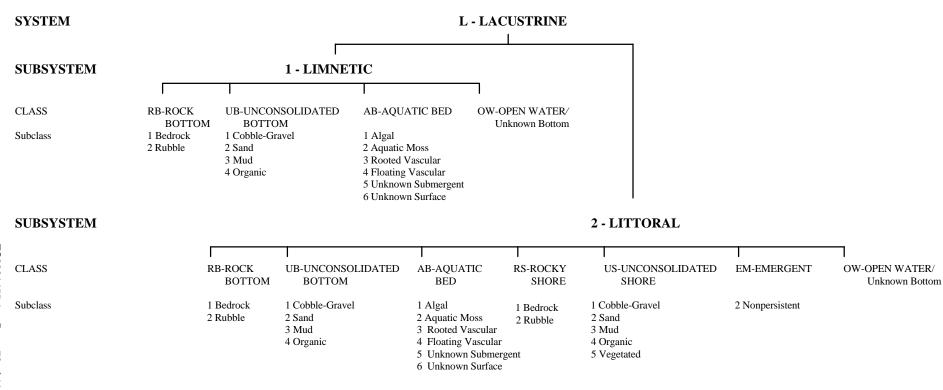
The marine system consists of deep water tidal habitats and adjacent tidal wetlands. The riverine system consists of all wetlands contained within a channel. The lacustrine systems includes all nontidal wetlands related to swamps, bogs & marshes. The estuarine system consists of deepwater tidal habitats and where ocean water is diluted by fresh water. The palustrine system includes nontidal wetlands dominated by trees and shrubs and where salinity is below .5% in tidal areas. All of these systems are divided in subsystems and then further divided into class.

National Wetland Inventory Maps are produced by transferring gathered data on a standard 7.5 minute U.S.G.S. topographic map. Approximately 52 square miles are covered on a National Wetland Inventory map at a scale of 1:24,000. Electronic data is compiled by digitizing these National Wetland Inventory Maps.





* STREAMBED is limited to TIDAL and INTERMITTENT SUBSYSTEMS, and comprises the only CLASS in the INTERMITTENT SUBSYSTEM. **EMERGENT is limited to TIDAL and LOWER PERENNIAL SUBSYSTEMS.



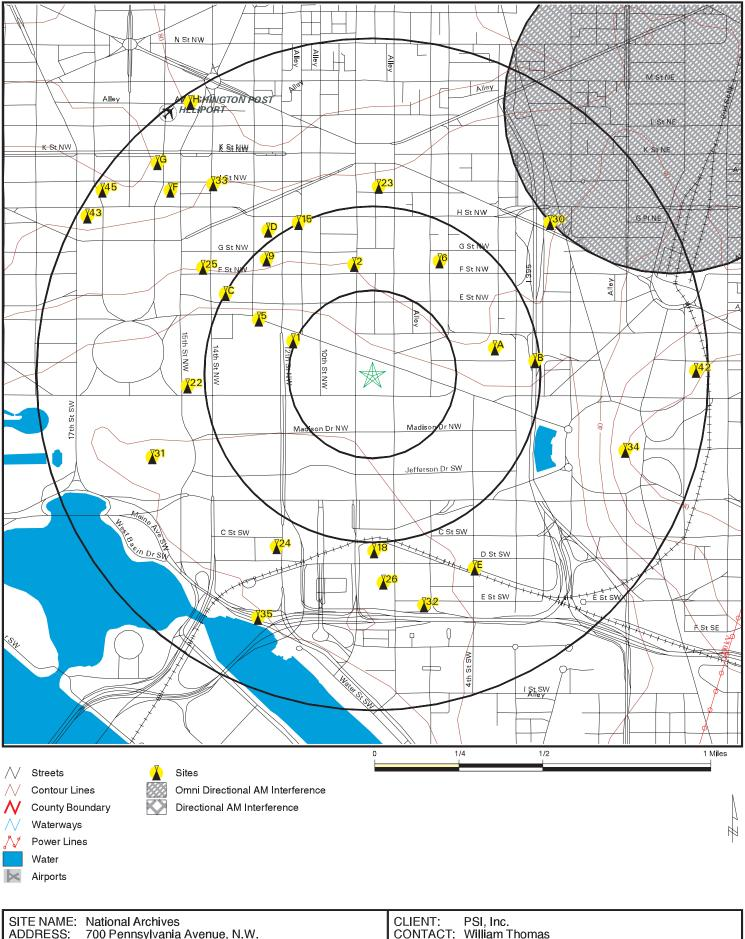
TC2381455.1s Page 72 of 112

SUBSYSTEM P				P - PALUS	P - PALUSTRINE				
CLASS Bottom	RBROCK BOTTOM	UBUNCONSOLIDATED BOTTOM	AB-AQUATIC BED	USUNCONSOLIDATED SHORE	MLMOSS- LICHEN	EMEMERGENT	SSSCRUB-SHRUB	FOFORESTED	OW-OPEN WATER/ Unknown
Subclass	1 Bedrock 2 Rubble 3 Mud 4 Organic	1 Cobble-Gravel 2 Sand	1 Algal 2 Aquatic Moss 3 Rooted Vascular 4 Floating Vascular 5 Unknown Submergent 6 Unknown Surface	1 Cobble-Gravel 2 Sand 3 Mud 4 Organic 5 Vegetated	1 Moss 2 Lichen	1 Persistent 2 Nonpersistent	1 Broad-Leaved Deciduous 2 Needle-Leaved Deciduous 3 Broad-Leaved Evergreen Everg 4 Needle-Leaved Evergreen Everg 5 Dead 6 Deciduous 6Dec 7 Evergreen	4 Needle-Leaved	

MODIFIERS In order to more adequately describe wetland and deepwater habitats one or more of the water regime, water chemistry, soil, or special modifiers may be applied at the class or lower level in the hierarchy. The farmed modifier may also be applied to the ecological system.								
WA	ATER REGIME			WATER CHEMISTRY			SOIL	SPECIAL MODIFIERS
B Saturated J Interr C Seasonally Flooded K Artif D Seasonally Flooded/ W Inte Well Drained Floo E Seasonally Flooded/ Y Satu Saturated Seas F Semipermanently Z Inter	nanently Flooded mittently Flooded fficially Flooded ermittently oded/Temporary irated/Semipermanent/ sonal rmittently osed/Permanent	e	ifiersfor *S Temporary-Tidal *R Seasonal-Tidal *T Semipermanent -Tidal V Permanent -Tidal U Unknown mes are only used in d, freshwater systems.	1 Hyperhaline 2 Euhaline 3 Mixohaline (Brackish) 4 Polyhaline 5 Mesohaline 6 Oligohaline 0 Fresh	7 Hypersaline 8 Eusaline 9 Mixosaline 0 Fresh	all Fresh Water a Acid t Circumneutral i Alkaline	g Organic n Mineral	b Beaver d Partially Drained/Ditched f Farmed h Diked/Impounded r Artificial Substrate s Spoil x Excavated

Source: U.S. Department of the Interior Fish and Wildlife Service National Wetlands Inventory

FCC & FAA Sites Map



		Copyrigh	t © 2008 EDR, Inc. © 2008 Tele Atlas Rel. 07/2007.	
		DATE:	December 11, 2008	TC2381455.1s Page 74 of 112
	Washington DC 20004	INQUIRY #:	2381455.1s	
ADDRESS:	700 Pennsylvania Avenue, N.W.	CONTACT:	William Thomas	
SHE NAME.	National Archives	ULIENT.	PSI, INC.	

Map ID Direction Distance Distance (ft.)				EDR ID Database
1 WNW 1/4-1/2 mi				DOF100000072010 FAA DOF
1352 Nacg code: O or u: City name: Latmin: Latsec:	09 O WASHINGTON 53 40	Obs number: State id: Latdeg:	0038 DC 38	
Lat hemi: Longmin:	N 1	Longdeg:	77	
Longsec: Long hemi: Frequency: Amsl ht: Acc h: Mark ind: Act acd dt: Dat file:	39 W Not Reported 00324 1 N C90113 AEA	Obs type: Agl ht: Strobe ind: Acc v: Faa stdy n: Datchk cd: Site id:	BLDG 0314 N A 99OC0443 228516 DOF1000000720	10
2 North				DOF100000072034 FAA DOF
1/4-1/2 mi 1750				FAA DOF
Nacg code: O or u: City name: Latmin:	09 O WASHINGTON 53	Obs number: State id: Latdeg:	0063 DC 38	
Latsec: Lat hemi: Longmin:	51.86 N 1	Longdeg:	77	
Longsec: Long hemi: Frequency: Amsl ht: Acc h: Mark ind: Act acd dt: Dat file:	26.88 W Not Reported 00170 1 N CA4207 AEA	Obs type: Agl ht: Strobe ind: Acc v: Faa stdy n: Datchk cd: Site id:	BLDG 0134 N A 03EA1776 229811 DOF1000000720	34

Map ID Direction Distance Distance (ft.)			EDR ID Database
A3 ENE 1/4-1/2 mi 1827			ANT100000009129 ANTREG
Tower ID: Address:	100937 300 INDIANA AV NW, WASH		
Lat (NAD 27): Lat (NAD 83): Construction Date:	385339 99/99/1999	Lon (NAD 27): Lon (NAD 83): Dismantled Date:	0770102
Nepa Flag:		FAA ID:	89-AEA-303-OE
Structure Type: Structure Hgt (M): Hgt Above Ground (M):	BTW 51.2000	Elevation (M): Hgt Above Ground: Hgt Above Mean Sea Level (M):	63.4000
Date Activated: Date Keyed: Date Processed:	Sep 13 1989	License Issue Date: Date Printed: Date Received:	
Licensee Signature Nature of Modification: Company (DBA) Name:		Purpose:	
Owner Name: Attention:	DISTRICT OF COLUMBIA		
Owner Address: Owner PO Box: E-Mail Address: Internet Domain:	, , ,	Phone Number:	
Painting & Lighting Specs: Special Conditions #1: Special Conditions #2: Key Remarks:		Date of Last Remarks:	

Map ID Direction Distance Distance (ft.)			EDR ID Database
A4 ENE 1/4-1/2 mi 1827			TOW10000000454 TOWER
Tower ID: Tower Owner Name: 300 INDIANA AV NW, Latitude: Longitude: Transmitter Latitude: Construction Date: FAA Date: File Number: Antenna Height: Beacon Height: Beacon Height: Elevation: Elevation FAA (M): Structure Height FAA: Supporting Struct Hgt: Tower Height: Structure Type: Key Remarks: Key Site: ID Exam: Paint and Lighting Specs: Special Conditions/Remar	38 53' 140019" 77 1' 2" 385339 99/99/1999 Aug 22 1989 0235534 0.0000 0.0000 208.0000 63.4000 168.0000 0.0000 0.0000 BTW 43441 ASB6	Latitude (in seconds): Longitude (in seconds): Transmitter Longitude Activation Date: FCC Date: FAA ID: Antenna Height (M): Beacon Height (M): Elevation FAA: Elevation FAA: Elevation (M): Structure Height (M): Structure Height FAA (M): Supporting Struct Hgt (M): Tower Height (M): Tower Type: Date: Record Action: ID_ASB_ACC:	140019 277262 0770102 Sep 13 1989 89-AEA-303-OE 0.0000 0.0000 208.0000 63.4000 51.2000 51.2000 0.0000 E ADD C

5 WNW 1/4-1/2 mi				DOF10000072017 FAA DOF
1/4-1/2 111				
Nacg code:	09	Obs number:	0068	
O or u:	0	State id:	DC	
City name:	ECKINGTON	Latdeg:	38	
Latmin:	53			
Latsec:	43.38			
Lat hemi:	Ν	Longdeg:	77	
Longmin:	1			
Longsec:	45.83			
Long hemi:	W	Obs type:	BLDG	
Frequency:	Not Reported	Agl ht:	0128	

Map ID Direction Distance Distance (ft.)				EDR ID Database
Amsl ht: Acc h: Mark ind: Act acd dt: Dat file:	00139 5 N CA5044 AEA	Strobe ind: Acc v: Faa stdy n: Datchk cd: Site id:	N D 01EA0398 228495 DOF100000	072017
6 NNE 1/4-1/2 mi 2070				TOW100000050655 TOWER
Tower ID: Tower Owner Nan , WASHINGTO Latitude: Longitude: Transmitter Latitud Construction Date FAA Date: File Number: Antenna Height: Beacon Height: Elevation: Elevation FAA (M) Structure Height: Structure Height: Structure Height: Structure Height: Structure Type: Key Remarks: Key Site: ID Exam: Paint and Lighting Special Conditions	DN, DC 38 53' 140032" 77 1' 11" de: 385352 : 99/99/1999 Jun 22 1976 25130 LR-66 0.0000 0.0000 217.3000 : 66.2000 178.0000 Hgt: 0.0000 B 43457 Specs:	Transmitte Activation I FCC Date: FAA ID: Antenna He Beacon He Elevation F Elevation (I Structure H Structure H	(in seconds): r Longitude Date: eight (M): sight (M): AA: M): Height (M): Height FAA (M): Struct Hgt (M): ght (M): e:	140032 277271 0770111 Jul 9 1976 76-EA-5350-OE 0.0000 0.0000 217.3000 66.2000 54.3000 54.3000 54.3000 0.0000 E OLD C

Direction Distance Distance (ft.)			EDR ID Database
N7 East /4-1/2 mi			CEL10000000623 CELLULAR
113			
Low Frequency:	825.03000000	High Frequency:	834.99000000
Callsign:	KNKA243	Radio Code:	CL
DBA Name:		ELL MOBILE SYSTEMS	
Contact:	Not Reported		
Licensee:	SUITE 100A	ELL MOBILE SYSTEMS	
T	DALLAS, TX 75252		
Transmitter Address:	200 CONSTITUTION	AVENUE, N.W.	
Country	WASHINGTON, DC		
County:	Not Reported		0770050
Latitude:	385338	Longitude:	0770058
Elevation:	00000	Height:	00000
Height Average:	00000	Effective Height:	00220
Structure Height:	00110	Class Code:	MO
ERP:	0000000	Database ID:	
License Date:	940927	Emissions:	40K0F3E 40K0F1
Issue Date:	940727	Expiration Date:	931001
Mobile Vehicles:	Not Reported	Total Units:	Not Reported
Control Point Auth:	00	Authorization Type:	L
This record is for a licer	00		L .
This record is for a licer	00	Authorization Type:	L .
This record is for a licer 8 ast /4-1/2 mi	00	Authorization Type:	L CEL10000029328
This record is for a licer 8 ast /4-1/2 mi 113	00 nse, and it may or may not	Authorization Type: indicate a site which has been built.	L CEL100000029328 CELLULAR
This record is for a licer 8 ast /4-1/2 mi 113 Low Frequency:	00 nse, and it may or may not 870.03000000	Authorization Type: indicate a site which has been built. High Frequency:	L CEL100000029328 CELLULAR 879.99000000
This record is for a licer 8 ast /4-1/2 mi 113 Low Frequency: Callsign:	00 nse, and it may or may not 870.03000000 KNKA243	Authorization Type: indicate a site which has been built. High Frequency: Radio Code:	L CEL100000029328 CELLULAR
This record is for a licer 8 ast /4-1/2 mi 113 Low Frequency: Callsign: DBA Name:	00 nse, and it may or may not 870.03000000 KNKA243 SOUTHWESTERN BE	Authorization Type: indicate a site which has been built. High Frequency:	L CEL100000029328 CELLULAR 879.99000000
This record is for a licer 8 ast /4-1/2 mi 113 Low Frequency: Callsign:	00 nse, and it may or may not 870.03000000 KNKA243 SOUTHWESTERN BE Not Reported SOUTHWESTERN BE	Authorization Type: indicate a site which has been built. High Frequency: Radio Code:	L CEL100000029328 CELLULAR 879.99000000
This record is for a licer 8 ast /4-1/2 mi 113 Low Frequency: Callsign: DBA Name: Contact:	00 nse, and it may or may not 870.03000000 KNKA243 SOUTHWESTERN BE Not Reported SOUTHWESTERN BE SUITE 100A	Authorization Type: indicate a site which has been built. High Frequency: Radio Code: ELL MOBILE SYSTEMS	L CEL100000029328 CELLULAR 879.99000000
This record is for a licer 8 ast /4-1/2 mi 113 Low Frequency: Callsign: DBA Name: Contact:	00 nse, and it may or may not 870.03000000 KNKA243 SOUTHWESTERN BE Not Reported SOUTHWESTERN BE SUITE 100A DALLAS, TX 75252 200 CONSTITUTION	Authorization Type: indicate a site which has been built. High Frequency: Radio Code: ELL MOBILE SYSTEMS ELL MOBILE SYSTEMS	L CEL100000029328 CELLULAR 879.99000000
This record is for a licer 8 ast /4-1/2 mi 113 Low Frequency: Callsign: DBA Name: Contact: Licensee: Transmitter Address:	00 nse, and it may or may not 870.03000000 KNKA243 SOUTHWESTERN BE Not Reported SOUTHWESTERN BE SUITE 100A DALLAS, TX 75252 200 CONSTITUTION WASHINGTON, DC	Authorization Type: indicate a site which has been built. High Frequency: Radio Code: ELL MOBILE SYSTEMS ELL MOBILE SYSTEMS	L CEL100000029328 CELLULAR 879.99000000
This record is for a licer 8 ast /4-1/2 mi 113 Low Frequency: Callsign: DBA Name: Contact: Licensee: Transmitter Address: County:	00 nse, and it may or may not 870.03000000 KNKA243 SOUTHWESTERN BE Not Reported SOUTHWESTERN BE SUITE 100A DALLAS, TX 75252 200 CONSTITUTION WASHINGTON, DC Not Reported	Authorization Type: indicate a site which has been built. High Frequency: Radio Code: ELL MOBILE SYSTEMS ELL MOBILE SYSTEMS ELL MOBILE SYSTEMS	L CEL100000029328 CELLULAR 879.99000000 CL
This record is for a licer 8 ast /4-1/2 mi 113 Low Frequency: Callsign: DBA Name: Contact: Licensee: Transmitter Address: County: Latitude:	00 nse, and it may or may not 870.03000000 KNKA243 SOUTHWESTERN BE Not Reported SOUTHWESTERN BE SUITE 100A DALLAS, TX 75252 200 CONSTITUTION WASHINGTON, DC Not Reported 385338	Authorization Type: indicate a site which has been built. High Frequency: Radio Code: ELL MOBILE SYSTEMS ELL MOBILE SYSTEMS ELL MOBILE SYSTEMS AVENUE, N.W. Longitude:	L CEL100000029328 CELLULAR 879.99000000 CL 0770058
This record is for a licer 8 ast /4-1/2 mi 113 Low Frequency: Callsign: DBA Name: Contact: Licensee: Transmitter Address: County: Latitude: Elevation:	00 hse, and it may or may not 870.03000000 KNKA243 SOUTHWESTERN BE Not Reported SOUTHWESTERN BE SUITE 100A DALLAS, TX 75252 200 CONSTITUTION WASHINGTON, DC Not Reported 385338 00000	Authorization Type: indicate a site which has been built. High Frequency: Radio Code: ELL MOBILE SYSTEMS ELL MOBILE SYSTEMS ELL MOBILE SYSTEMS AVENUE, N.W. Longitude: Height:	L CEL10000029328 CELLULAR 879.99000000 CL 0770058 00000
This record is for a licer 8 ast /4-1/2 mi 113 Low Frequency: Callsign: DBA Name: Contact: Licensee: Transmitter Address: County: Latitude: Elevation: Height Average:	00 hse, and it may or may not 870.03000000 KNKA243 SOUTHWESTERN BE Not Reported SOUTHWESTERN BE SUITE 100A DALLAS, TX 75252 200 CONSTITUTION WASHINGTON, DC Not Reported 385338 00000 00000	Authorization Type: indicate a site which has been built. High Frequency: Radio Code: ELL MOBILE SYSTEMS ELL MOBILE SYSTEMS ELL MOBILE SYSTEMS AVENUE, N.W. Longitude: Height: Effective Height:	L CEL100000029324 CELLULAR 879.99000000 CL 0770058 00000 00220
This record is for a licer 8 ast /4-1/2 mi 113 Low Frequency: Callsign: DBA Name: Contact: Licensee: Transmitter Address: County: Latitude: Elevation: Height Average: Structure Height:	00 hse, and it may or may not 870.03000000 KNKA243 SOUTHWESTERN BE Not Reported SOUTHWESTERN BE SUITE 100A DALLAS, TX 75252 200 CONSTITUTION WASHINGTON, DC Not Reported 385338 00000 00000 00110	Authorization Type: indicate a site which has been built. High Frequency: Radio Code: ELL MOBILE SYSTEMS ELL MOBILE SYSTEMS ELL MOBILE SYSTEMS AVENUE, N.W. Longitude: Height: Effective Height: Class Code:	L CEL10000029328 CELLULAR 879.99000000 CL 0770058 00000 00220 FB
This record is for a licer ast /4-1/2 mi 113 Low Frequency: Callsign: DBA Name: Contact: Licensee: Transmitter Address: County: Latitude: Elevation: Height Average: Structure Height: ERP:	00 hse, and it may or may not 870.03000000 KNKA243 SOUTHWESTERN BE Not Reported SOUTHWESTERN BE SUITE 100A DALLAS, TX 75252 200 CONSTITUTION WASHINGTON, DC Not Reported 385338 00000 00000 00110 00000000	Authorization Type: indicate a site which has been built. High Frequency: Radio Code: ELL MOBILE SYSTEMS ELL MOBILE SYSTEMS ELL MOBILE SYSTEMS AVENUE, N.W. Longitude: Height: Effective Height: Class Code: Database ID:	L CEL10000029328 CELLULAR 879.99000000 CL 0770058 00000 00220 FB Y
This record is for a licer ast /4-1/2 mi 113 Low Frequency: Callsign: DBA Name: Contact: Licensee: Transmitter Address: County: Latitude: Elevation: Height Average: Structure Height: ERP: License Date:	00 hse, and it may or may not 870.03000000 KNKA243 SOUTHWESTERN BE Not Reported SOUTHWESTERN BE SUITE 100A DALLAS, TX 75252 200 CONSTITUTION WASHINGTON, DC Not Reported 385338 00000 00000 00110 00000000 940927	Authorization Type: indicate a site which has been built. High Frequency: Radio Code: ELL MOBILE SYSTEMS ELL MOBILE SYSTEMS AVENUE, N.W. Longitude: Height: Effective Height: Class Code: Database ID: Emissions:	L CEL100000029328 CELLULAR 879.99000000 CL 0770058 00000 00220 FB Y 40K0F3E 40K0F1
This record is for a licer A8 East /4-1/2 mi 1113 Low Frequency: Callsign: DBA Name: Contact: Licensee: Transmitter Address: County: Latitude: Elevation: Height Average: Structure Height: ERP:	00 hse, and it may or may not 870.03000000 KNKA243 SOUTHWESTERN BE Not Reported SOUTHWESTERN BE SUITE 100A DALLAS, TX 75252 200 CONSTITUTION WASHINGTON, DC Not Reported 385338 00000 00000 00110 00000000	Authorization Type: indicate a site which has been built. High Frequency: Radio Code: ELL MOBILE SYSTEMS ELL MOBILE SYSTEMS ELL MOBILE SYSTEMS AVENUE, N.W. Longitude: Height: Effective Height: Class Code: Database ID:	L CEL10000029328 CELLULAR 879.99000000 CL 0770058 00000 00220 FB Y

Map ID Direction Distance Distance (ft.)				EDR ID Database
9 NW 1/4-1/2 mi				DOF10000072038 FAA DOF
2460 Nacg code: O or u: City name: Latmin:	09 O WASHINGTON 53	Obs number: State id: Latdeg:	0073 DC 38	
Latsec: Lat hemi: Longmin:	52.7 N 1	Longdeg:	77	
Longsec: Long hemi: Frequency: Amsl ht: Acc h: Mark ind: Act acd dt: Dat file:	44.3 W Not Reported 00235 2 N CA5254 AEA	Obs type: Agl ht: Strobe ind: Acc v: Faa stdy n: Datchk cd: Site id:	BLDG 0198 N C 05EA0101 228583 DOF10000007203	8
B10 East				DOF100000071999 FAA DOF
1/4-1/2 mi 2478				
Nacg code: O or u: City name: Latmin:	09 O WASHINGTON 53	Obs number: State id: Latdeg:	0062 DC 38	
Latsec: Lat hemi: Longmin:	35.4 N O	Longdeg:	77	
Longsec: Long hemi: Frequency: Amsl ht: Acc h: Mark ind: Act acd dt: Dat file:	51.91 W Not Reported 00185 4 N CA4200 AEA	Obs type: Agl ht: Strobe ind: Acc v: Faa stdy n: Datchk cd: Site id:	BLDG 0155 N D 03EA1806 228827 DOF10000007199	9

CEL1000000 CELLULAR
High Frequency:834.99000000Radio Code:CLBILE SYSTEMSBILE SYSTEMS
E, N.W.
Longitude: 0770053 Height: 00000
Class Code: MO
Total Units: Not Reported
CEL1000002 CELLULAR
CELLULAR High Frequency: 879.99000000 Radio Code: CL BILE SYSTEMS
CELLULAR High Frequency: 879.99000000 Radio Code: CL
CELLULAR High Frequency: 879.99000000 Radio Code: CL BILE SYSTEMS BILE SYSTEMS
CELLULAR High Frequency: 879.99000000 Radio Code: CL BILE SYSTEMS BILE SYSTEMS
CELLULAR High Frequency: 879.99000000 Radio Code: CL BILE SYSTEMS BILE SYSTEMS E, N.W. Longitude: 0770053 Height: 00000
CELLULAR High Frequency: 879.99000000 Radio Code: CL BILE SYSTEMS BILE SYSTEMS E, N.W. Longitude: 0770053 Height: 00000 Effective Height: 00220
High Frequency: 879.99000000 Radio Code: CL BILE SYSTEMS CL BILE SYSTEMS BILE SYSTEMS E, N.W. 0770053 Height: 00000 Effective Height: 00220 Class Code: FB
CELLULAR High Frequency: 879.99000000 Radio Code: CL BILE SYSTEMS BILE SYSTEMS E, N.W. Longitude: 0770053 Height: 00000 Effective Height: 00220
High Frequency: 879.99000000 Radio Code: CL BILE SYSTEMS CL BILE SYSTEMS BILE SYSTEMS E, N.W. 0770053 Height: 00000 Effective Height: 00220 Class Code: FB Database ID: Y
High Frequency: 879.99000000 Radio Code: CL BILE SYSTEMS CL BILE SYSTEMS BILE SYSTEMS BILE SYSTEMS 00000 E, N.W. 0770053 Height: 00000 Effective Height: 00220 Class Code: FB Database ID: Y Emissions: 40K0F3E
E, N.W. Longitude: 0770053 Height: 00000 Effective Height: 00220 Class Code: MO Database ID: Y Emissions: 40K0F3E Expiration Date: 931001

Distance Distance (ft.)			EDR ID Database
C13 VNW /4-1/2 mi			TOW10000088854 TOWER
2531			
Tower ID:	98730		
Tower Owner Name: 1331 PENNSYLVAN	AMERICAN SATELITE IA AVE., WASHINGTON, I	CO.&WESTERN UNION CORP	
Latitude:	38 53' 140027"	Latitude (in seconds):	140027
Longitude:	77 1' 52"	Longitude (in seconds):	277312
Transmitter Latitude:	385347	Transmitter Longitude	0770152
Construction Date:		Activation Date:	Jul 8 1989
FAA Date:		FCC Date:	Jul 24 1985
File Number:	CSG-85-054-P/L	FAA ID:	
Antenna Height:	0.0000	Antenna Height (M):	0.0000
Beacon Height:	0.0000	Beacon Height (M):	0.0000
Elevation:	210.0000	Elevation FAA:	0.0000
Elevation FAA (M):	0.0000	Elevation (M):	64.0000
Structure Height:	180.0000	Structure Height (M):	54.9000
Structure Height FAA:	0.0000	Structure Height FAA (M):	54.9000
Supporting Struct Hgt:	0.0000	Supporting Struct Hgt (M):	0.0000
Tower Height:	0.0000	Tower Height (M):	0.0000
Structure Type:	BTW	Tower Type:	E
Key Remarks:		Date:	
Key Site:	43451	Record Action:	ADD
ID Exam:	ASB8	ID ASB ACC:	С

C14 WNW 1/4-1/2 mi 2589 Nacg code:	09	Obs number:	0057	DOF100000072026 FAA DOF
O or u:	0	State id:	DC	
City name:	WASHINGTON	Latdeg:	38	
Latmin: Latsec:	53 47.09			
Lat hemi:	N	Longdeg:	77	
Longmin:	1			
Longsec:	51.97			
Long hemi:	W	Obs type:	BLDG	
Frequency:	Not Reported	Agl ht:	0192	

Direction Distance Distance (ft.)					EDR ID Database
Amsl ht: Acc h: Mark ind: Act acd dt: Dat file:	0020 1 N CA5: AEA	254	Strobe ind: Acc v: Faa stdy n: Datchk cd: Site id:	N A 03EA2956 230715 DOF100000	0072026
15 NNW 1/2-1 mi 2653					TOW10000000203 TOWER
Tower ID: Tower Owner N 1100 H ST Latitude: Longitude: Transmitter Lat Construction D FAA Date: File Number: Antenna Heigh Beacon Height Elevation FAA Structure Heigh Structure Heigh Structure Heigh Structure Height: Structure Type Key Remarks: Key Site: ID Exam: Paint and Light	NW, WAS itude: ate: t: : (M): nt FAA: uct Hgt: : ing Specs		Latitude (ir Longitude Transmitte Activation FCC Date: FAA ID: Antenna H Beacon He Elevation F Elevation (Structure H	leight (M): EAA: (M): Height (M): Height (M): Struct Hgt (M): ght (M): he:	140038 277299 0770139 Jan 25 1990 Dec 1 1989 0.0000 0.0000 0.0000 67.1000 51.8000 51.8000 51.8000 51.8000 E ADD C

Map ID Direction Distance Distance (ft.)			EDR ID Database
C16 WNW 1/2-1 mi 2692			TOW100000050653 TOWER
Tower ID: Tower Owner Name:	34045 S. AVE, WASHINGTON, DC		
Latitude:	38 53' 140026"	Latitude (in seconds):	140026
Longitude:	77 1'55"	Longitude (in seconds):	277315
Transmitter Latitude:	385346	Transmitter Longitude	0770155
Construction Date:	99/99/1999	Activation Date:	Oct 21 1982
FAA Date:		FCC Date:	Oct 8 1982
File Number:	37510-IB	FAA ID:	NONE
Antenna Height:	0.0000	Antenna Height (M):	0.0000
Beacon Height:	0.0000	Beacon Height (M):	0.0000
Elevation:	270.0000	Elevation FAA:	0.0000
Elevation FAA (M):	0.0000	Elevation (M):	82.3000
Structure Height:	240.0000	Structure Height (M):	73.2000
Structure Height FAA:	0.0000 0.0000	Structure Height FAA (M):	73.2000 0.0000
Supporting Struct Hgt:	0.0000	Supporting Struct Hgt (M):	0.0000
Tower Height: Structure Type:	BTW	Tower Height (M): Tower Type:	0.0000 E
Key Remarks:	BIW	Date:	E
Key Site:	43449	Record Action:	OLD
ID Exam:	70773	ID ASB ACC:	Y
Paint and Lighting Spece		12_100_100.	

This record is for a license, and it may or may not indicate a site which has been built.

Special Conditions/Remarks:

Direction Distance Distance (ft.)			EDR ID Database
C17 WNW 1/2-1 mi 2721			TOW10000070342 TOWER
Tower ID: Tower Owner Name: , WASHINGTON, DC	60432 NATIONAL TELEPORT, INC.		
Latitude:	38 53' 140028"	Latitude (in seconds):	140028
Longitude:	77 1'54"	Longitude (in seconds):	277314
Transmitter Latitude:	385348	Transmitter Longitude	0770154
Construction Date:	99/99/1999	Activation Date:	Nov 21 1984
FAA Date:		FCC Date:	
File Number:	000240-DSE-P/L-85	FAA ID:	NONE
Antenna Height:	0.0000	Antenna Height (M):	0.0000
Beacon Height:	0.0000	Beacon Height (M):	0.0000
Elevation:	223.0000	Elevation FAA:	0.0000
Elevation FAA (M):	0.0000	Elevation (M):	68.0000
Structure Height:	193.0000	Structure Height (M):	58.8000
Structure Height FAA:	0.0000	Structure Height FAA (M):	58.8000
Supporting Struct Hgt:	0.0000	Supporting Struct Hgt (M):	0.0000
Tower Height:	0.0000	Tower Height (M):	0.0000
Structure Type:	TOW	Tower Type:	E
Key Remarks:	10.155	Date:	
Key Site:	43455	Record Action:	ADD
ID Exam:		ID_ASB_ACC:	C
Paint and Lighting Specs: Special Conditions/Remar			

18 South				DOF100000071945 FAA DOF
1/2-1 mi 2772				
Nacg code:	09	Obs number:	0064	
O or u:	0	State id:	DC	
City name:	WASHINGTON	Latdeg:	38	
Latmin:	53			
Latsec:	7.4			
Lat hemi:	N	Longdeg:	77	
Longmin:	1			
Longsec:	22.92			
Long hemi:	W	Obs type:	BLDG	
Frequency:	Not Reported	Agl ht:	0097	

Map ID Direction Distance Distance (ft.)				EDR ID Database
Amsl ht: Acc h: Mark ind: Act acd dt: Dat file:	00134 4 N CA4200 AEA	Strobe ind: Acc v: Faa stdy n: Datchk cd: Site id:	N D 03EA1805 228592 DOF10000007194	5
D19 NW 1/2-1 mi				DOF10000072049 FAA DOF
2781 Nacg code: O or u: City name: Latmin: Latsec:	09 O WASHINGTON 53 57	Obs number: State id: Latdeg:	0020 DC 38	
Lat hemi: Longmin: Longsec:	N 1 44	Longdeg:	77	
Long hemi: Frequency: Amsl ht: Acc h: Mark ind: Act acd dt: Dat file:	W Not Reported 00260 5 N C92279 AEA	Obs type: Agl ht: Strobe ind: Acc v: Faa stdy n: Datchk cd: Site id:	BLDG 0215 N D 010E1217 229298 DOF10000007204	9

Map ID Direction Distance Distance (ft.)			EDR ID Database
B20			TOW100000050646
East 1/2-1 mi 2794			TOWER
Tower ID: Tower Owner Name:	34037		
300 INDIANA AVE, V			
Latitude:	38 53' 140015"	Latitude (in seconds):	140015
Longitude:	77 0' 49"	Longitude (in seconds):	277249
Transmitter Latitude:	385335	Transmitter Longitude	0770049
Construction Date:		Activation Date:	Jan 7 1981
FAA Date: File Number:	CITIZENS	FCC Date: FAA ID:	Dec 22 1980
	0.0000		0.0000
Antenna Height: Beacon Height:	0.0000	Antenna Height (M): Beacon Height (M):	0.0000
Elevation:	256.0000	Elevation FAA:	0.0000
Elevation FAA (M):	0.0000	Elevation (M):	78.0000
Structure Height:	112.0000	Structure Height (M):	34.1000
Structure Height FAA:	0.0000	Structure Height FAA (M):	34.1000
Supporting Struct Hgt:	0.0000	Supporting Struct Hgt (M):	0.0000
Tower Height:	0.0000	Tower Height (M):	0.0000
Structure Type:	TOW	Tower Type:	E
Key Remarks:		Date:	
Key Site:	43436	Record Action:	OLD
ID Exam:		ID_ASB_ACC:	С
Paint and Lighting Spece	s: 1 2		
Special Conditions/Remain	arks:		

Map ID Direction Distance Distance (ft.)			EDR ID Database
D21 NW 1/2-1 mi 2812 Tower ID:	34052		TOW100000050657 TOWER
Tower Owner Name: 725 13TH ST NW, W Latitude: Longitude: Transmitter Latitude: Construction Date:	38 53' 140037" 77 1' 45" 385357 99/99/1999	Latitude (in seconds): Longitude (in seconds): Transmitter Longitude Activation Date:	140037 277305 0770145 Mar 13 1962
FAA Date: File Number: Antenna Height: Beacon Height: Elevation: Elevation FAA (M):	Mar 6 1962 2494-C2-P-62 0.0000 0.0000 260.0000 79.2000	FCC Date: FAA ID: Antenna Height (M): Beacon Height (M): Elevation FAA: Elevation (M):	1-OE-1217 0.0000 0.0000 260.0000 79.2000
Structure Height: Structure Height FAA: Supporting Struct Hgt: Tower Height: Structure Type:	215.0000 215.0000 0.0000 0.0000 TOW	Structure Height (M): Structure Height FAA (M): Supporting Struct Hgt (M): Tower Height (M): Tower Type:	65.5000 65.5000 0.0000 0.0000 E
Key Remarks: Key Site: ID Exam: Paint and Lighting Specs Special Conditions/Rema		Date: Record Action: ID_ASB_ACC:	OLD A

22				DOF10000071995
West				FAA DOF
1/2-1 mi				
2912				
Nacg code:	09	Obs number:	0054	
O or u:	U	State id:	DC	
City name:	WASHINGTON	Latdeg:	38	
Latmin:	53			
Latsec:	33			
Lat hemi:	N	Longdeg:	77	
Longmin:	2			
Longsec:	0			
Long hemi:	W	Obs type:	TOWER	
Frequency:	Not Reported	Agl ht:	0151	

Map ID Direction				
Direction Distance Distance (ft.)				EDR ID Database
Amsl ht: Acc h: Mark ind: Act acd dt: Dat file:	00158 Not Reported N A98089 AEA	Strobe ind: Acc v: Faa stdy n: Datchk cd: Site id:	N Not Reported 98EA0564 226474 DOF1000000719	95
23 North 1/2-1 mi				DOF10000072073 FAA DOF
2956 Nacg code: O or u: City name: Latmin: Latsec:	09 O WASHINGTON 54 4	Obs number: State id: Latdeg:	0006 DC 38	
Lat hemi: Longmin: Longsec:	4 N 1 22	Longdeg:	77	
Long hemi: Frequency: Amsl ht: Acc h: Mark ind: Act acd dt:	W Not Reported 00250 Not Reported Not Reported D83293	Obs type: Agl ht: Strobe ind: Acc v: Faa stdy n: Datchk cd:	TOWER 0193 Not Reported Not Reported Not Reported 163968	
Dat file:	AEA	Site id:	DOF1000000720	73
24 SSW 1/2-1 mi 3099				DOF100000071948 FAA DOF
Nacg code: O or u: City name: Latmin:	09 O WASHINGTON 53	Obs number: State id: Latdeg:	0067 DC 38	
Latsec: Lat hemi: Longmin:	8.03 N 1	Longdeg:	77	
Longsec: Long hemi: Frequency: Amsl ht: Acc h: Mork ind:	42.29 W Not Reported 00170 1 N	Obs type: Agl ht: Strobe ind: Acc v:	BLDG 0141 N A 035 0 2070	
Mark ind: Act acd dt: Dat file:	N CA4207 AEA	Faa stdy n: Datchk cd: Site id:	03EA2272 228099 DOF1000000719	48

Map ID Direction Distance Distance (ft.)			EDR ID Database
o			TO:N/4 00000050054
25			TOW10000050654
WNW 1/2-1 mi			TOWER
3148			
5170			
Tower ID:	34047		
Tower Owner Name:			
1401 F ST NW, WAS	SHINGTON, DC		
Latitude:	38 53' 140031"	Latitude (in seconds):	140031
Longitude:	77 1'58"	Longitude (in seconds):	277318
Transmitter Latitude:	385351	Transmitter Longitude	0770158
Construction Date:	99/99/1999	Activation Date:	Jun 13 1972
FAA Date:	Apr 25 1972	FCC Date:	
File Number:	16570-IB-12	FAA ID:	72-EA-310-OE
Antenna Height:	0.0000	Antenna Height (M):	0.0000
Beacon Height:	0.0000	Beacon Height (M):	0.0000
Elevation:	221.0000	Elevation FAA:	221.0000
Elevation FAA (M):	67.4000	Elevation (M):	67.4000
Structure Height:	181.0000	Structure Height (M):	55.2000
Structure Height FAA:	181.0000	Structure Height FAA (M):	55.2000
Supporting Struct Hgt:	0.0000	Supporting Struct Hgt (M):	0.0000
Tower Height:	0.0000	Tower Height (M):	0.0000
Structure Type:	BTW	Tower Type:	E
Key Remarks:	40.450	Date:	
Key Site:	43456	Record Action:	OLD
ID Exam:		ID_ASB_ACC:	С
Paint and Lighting Spece			

This record is for a license, and it may or may not indicate a site which has been built.

Special Conditions/Remarks:

26 South				DOF100000071938 FAA DOF
1/2-1 mi				
3272				
Nacg code:	09	Obs number:	0072	
O or u:	0	State id:	DC	
City name:	WASHINGTON	Latdeg:	38	
Latmin:	53	-		
Latsec:	2.5			
Lat hemi:	N	Longdeg:	77	
Longmin:	1	0 0		
Longsec:	21.08			
Long hemi:	W	Obs type:	BLDG	
Frequency:	Not Reported	Agl ht:	0179	
			0.10	

		FCC & FAA S TOW	SITES MAP FIND ERS	INGS	
	Map ID Direction Distance Distance (ft.)				EDR ID Database
	Amsl ht:0021Acc h:5Mark ind:NAct acd dt:AA62Dat file:AEA	-	Strobe ind: Acc v: Faa stdy n: Datchk cd: Site id:	R D 02EA2518 229593 DOF10000007	1938
_	E27 SSE 1/2-1 mi 3435				ANT100000023430 ANTREG
	Tower ID: Address: Lat (NAD 27): Lat (NAD 83): Construction Date:	102386 500 N. CAPITAL ST. 385304	. NW, WASHINGTON, DC Lon (NAD 27): Lon (NAD 83): Dismantled Dat	e:	0770105
	Nepa Flag: Structure Type: Structure Hgt (M): Hgt Above Ground (M): Date Activated: Date Keyed: Date Processed: Licensee Signature	BTW 42.1000 Nov 9 1989	FAA ID: Elevation (M): Hgt Above Grou Hgt Above Mea License Issue D Date Printed: Date Received:	n Sea Level (M):	54.3000
	Nature of Modification: Company (DBA) Name: Owner Name: Attention:	KEYSTONE COMM	Purpose: UNICATIONS, L.P.		
	Owner Address: Owner PO Box: E-Mail Address: Internet Domain:	,,	Phone Number:		
	Painting & Lighting Spece Special Conditions #1: Special Conditions #2: Key Remarks:	3:	Date of Last Re	marks:	

Map ID Direction Distance Distance (ft.)			EDR ID Database
E28 SSE 1/2-1 mi 3435			TOW1000000123 TOWER
Tower ID: Tower Owner Name: 500 N. CAPITAL ST.	102386 KEYSTONE COMMUNI NW, WASHINGTON, DC	CATIONS, L.P.	
Latitude:	38 53' 139984"	Latitude (in seconds):	139984
Longitude:	77 1'5"	Longitude (in seconds):	277265
Transmitter Latitude:	385304	Transmitter Longitude	0770105
Construction Date:		Activation Date:	Nov 9 1989
FAA Date:		FCC Date:	Oct 25 1989
File Number:	13101-CF-P-90	FAA ID:	
Antenna Height:	7.0000	Antenna Height (M):	2.1000
Beacon Height:	0.0000	Beacon Height (M):	0.0000
Elevation:	178.0000	Elevation FAA:	0.0000
Elevation FAA (M):	0.0000	Elevation (M):	54.3000
Structure Height:	138.0000	Structure Height (M):	42.1000
Structure Height FAA:	0.0000	Structure Height FAA (M):	42.1000
Supporting Struct Hgt:	131.0000	Supporting Struct Hgt (M):	39.9000
Tower Height:	0.0000	Tower Height (M):	0.0000
Structure Type:	BTW	Tower Type: Date:	E
Key Remarks:	43399	Record Action:	
Key Site: ID Exam:	43399 ASB3	ID ASB ACC:	ADD C
Paint and Lighting Spece			C
Special Conditions/Rem			

Map ID Direction Distance Distance (ft.)			EDR ID Database
E29 SSE 1/2-1 mi 3459			TOW100000022379 TOWER
Tower ID: Tower Owner Name: 400 VIRGINIA AVE S Latitude: Longitude: Transmitter Latitude: Construction Date: FAA Date: File Number: Antenna Height: Beacon Height: Elevation: Elevation FAA (M): Structure Height: Structure Height FAA: Supporting Struct Hgt: Tower Height: Structure Type: Key Remarks: Key Site:	126757 MARTIN MARIETTA COR SW, WASHINGTON, DC 38 53' 139985" 77 1' 2" 385305 Nov 18 1994 357849 0.0000 0.0000 132.0000 40.2000 112.0000 112.0000 90.0000 22.0000 BAN 77563	RPORATION Latitude (in seconds): Longitude (in seconds): Transmitter Longitude Activation Date: FCC Date: FAA ID: Antenna Height (M): Beacon Height (M): Elevation FAA: Elevation FAA: Elevation (M): Structure Height (M): Structure Height FAA (M): Supporting Struct Hgt (M): Tower Height (M): Tower Type: Date: Record Action:	139985 277262 0770102 Dec 7 1994 Jun 6 1994 94-AEA-1647-OE 0.0000 0.0000 132.0000 40.2000 34.1000 34.1000 34.1000 27.4000 6.7000 E ADD
Key Site: ID Exam: Paint and Lighting Specs Special Conditions/Rema	PRB0	Record Action: ID_ASB_ACC:	ADD

Map ID Direction Distance Distance (ft.)			EDR ID Database
30 NE 1/2-1 mi 3674			TOW100000087589 TOWER
Tower ID: Tower Owner Name: 111 MASSACHUSET Latitude: Longitude: Transmitter Latitude: Construction Date: FAA Date: File Number: Antenna Height: Beacon Height: Elevation: Elevation FAA (M): Structure Height: Structure Height FAA: Supporting Struct Hgt: Tower Height: Structure Type: Key Remarks: Key Site: ID Exam: Paint and Lighting Specs	95826 CNN AMERICA, INC. TS AVE. NW, WASHINGTO 38 53' 140038" 77 0' 49" 385358 99/99/1999 BPLRE-890123MO 30.0000 0.0000 171.0000 0.0000 130.0000 130.0000 0.0000 BTW 43465 ASB3	DN, DC Latitude (in seconds): Longitude (in seconds): Transmitter Longitude Activation Date: FCC Date: FAA ID: Antenna Height (M): Beacon Height (M): Elevation FAA: Elevation (M): Structure Height (M): Structure Height FAA (M): Supporting Struct Hgt (M): Tower Height (M): Tower Type: Date: Record Action: ID_ASB_ACC:	140038 277249 0770049 Apr 5 1989 Jan 23 1989 9.1000 0.0000 0.0000 52.1000 39.6000 39.6000 30.5000 0.0000 E ADD C

31 WSW 1/2-1 mi				DOF100000071977 FAA DOF
3694 Nacg code: O or u:	09 O	Obs number: State id:	0021 DC	
City name: Latmin:	WASHINGTON 53	Latdeg:	38	
Latsec: Lat hemi: Longmin:	22 N 2	Longdeg:	77	
Longsec: Long hemi: Frequency:	7 W Not Reported	Obs type: Agl ht:	MONUMENT 0556	

Map ID Direction Distance Distance (ft.)				EDR ID Database
Amsl ht: Acc h: Mark ind: Act acd dt: Dat file:	00596 1 N C82216 AEA	Strobe ind: Acc v: Faa stdy n: Datchk cd: Site id:	R A 99OC0443 252868 DOF100000071977	
32 SSE 1/2-1 mi				DOF100000071928 FAA DOF
3711 Nacg code: O or u: City name: Latmin: Latsec:	09 O WASHINGTON 52 59	Obs number: State id: Latdeg:	0039 DC 38	
Lat hemi: Longmin:	N 1 13	Longdeg:	77	
Longsec: Long hemi: Frequency: Amsl ht: Acc h: Mark ind: Act acd dt: Dat file:	W Not Reported 00220 1 N C90197 AEA	Obs type: Agl ht: Strobe ind: Acc v: Faa stdy n: Datchk cd: Site id:	SPIRE 0200 N B 990C0443 235614 DOF100000071928	ł

Map ID Direction Distance Distance (ft.)			EDR ID Database
33 NW 1/2-1 mi			TOW100000004353 TOWER
3902			
Tower ID:	108146		
Tower Owner Name:	UNITED PRESS INTERN	IATIONAL, INC.	
	, WASHINGTON, DC		
Latitude:	38 54' 140044"	Latitude (in seconds):	140044
Longitude:	77 1' 56"	Longitude (in seconds):	277316
Transmitter Latitude:	385404	Transmitter Longitude	0770156
Construction Date:	99/99/1999	Activation Date:	Jul 3 1990
FAA Date:		FCC Date:	Jun 6 1990
File Number:	1360-DSE-MP-L-90	FAA ID:	
Antenna Height:	0.0000	Antenna Height (M):	0.0000
Beacon Height:	0.0000	Beacon Height (M):	0.0000
Elevation:	199.0000	Elevation FAA:	0.0000
Elevation FAA (M):	0.0000	Elevation (M):	60.7000
Structure Height:	139.0000	Structure Height (M):	42.4000
Structure Height FAA:	0.0000	Structure Height FAA (M):	42.4000
Supporting Struct Hgt:	139.0000	Supporting Struct Hgt (M):	42.4000
Tower Height:	0.0000	Tower Height (M):	0.0000 E
Structure Type: Key Remarks:	BTW	Tower Type: Date:	E
Key Site:	43475	Record Action:	ADD
ID Exam:	43475 ASB3		C
Paint and Lighting Specs		ID_ASB_ACC:	C
Special Conditions/Rema			

34 ESE 1/2-1 mi				DOF100000071982 FAA DOF
4148 Nacg code: O or u:	09 O	Obs number: State id:	0025 DC	
City name: Latmin: Latsec:	WASHINGTON 53 23	Latdeg:	38	
Lat hemi: Longmin:	N 0	Longdeg:	77	
Longsec: Long hemi: Frequency:	33 W Not Reported	Obs type: Agl ht:	MONUMENT 0307	

Map ID Direction Distance Distance (ft.)				EDR ID Database
Amsl ht: Acc h: Mark ind: Act acd dt: Dat file:	00377 1 N C90113 AEA	Strobe ind: Acc v: Faa stdy n: Datchk cd: Site id:	N A 990C0443 251169 DOF10000007198	2
35 SSW 1/2-1 mi				DOF10000071921 FAA DOF
4220 Nacg code: O or u: City name: Latmin: Latsec:	09 O WASHINGTON 52 57.06	Obs number: State id: Latdeg:	0065 DC 38	
Lat hemi: Longmin:	N 1	Longdeg:	77	
Longsec: Long hemi: Frequency: Amsl ht: Acc h: Mark ind: Act acd dt: Dat file:	46 W Not Reported 00191 5 N CA4200 AEA	Obs type: Agl ht: Strobe ind: Acc v: Faa stdy n: Datchk cd: Site id:	BLDG 0168 R D 03EA1809 229577 DOF10000007192	1

Distance (ft.)			EDR ID Database
36 IW /2-1 mi 267			CEL100000029329 CELLULAR
Low Frequency: Callsign: DBA Name: Contact: Licensee:	Not Reported	High Frequency: Radio Code: LL MOBILE SYSTEMS LL MOBILE SYSTEMS	879.9900000 CL
Transmitter Address:		G 811 VERMONT AVENUE N	
County: Latitude: Elevation: Height Average: Structure Height: ERP: License Date: Issue Date: Mobile Vehicles: Control Point Auth:	DC 385403 00000 00160 00000000 940927 940727 Not Reported 00	Longitude: Height: Effective Height: Class Code: Database ID: Emissions: Expiration Date: Total Units: Authorization Type:	0770204 00000 00220 FB Y 40K0F3E 40K0F1 931001 Not Reported L
This record is for a licen	se, and it may or may not	ndicate a site which has been built	
37			
37 IW /2-1 mi 267			CEL10000000624 CELLULAR
IW /2-1 mi	Not Reported SOUTHWESTERN BE SUITE 100A	High Frequency: Radio Code: LL MOBILE SYSTEMS LL MOBILE SYSTEMS	
IW /2-1 mi 267 Low Frequency: Callsign: DBA Name: Contact:	KNKA243 SOUTHWESTERN BE Not Reported SOUTHWESTERN BE SUITE 100A DALLAS, TX 75252 LAFAYETTE BUILDIN	High Frequency: Radio Code: LL MOBILE SYSTEMS	CELLULAR 834.99000000
IW /2-1 mi 267 Low Frequency: Callsign: DBA Name: DBA Name: Contact: Licensee:	KNKA243 SOUTHWESTERN BE Not Reported SOUTHWESTERN BE SUITE 100A DALLAS, TX 75252	High Frequency: Radio Code: LL MOBILE SYSTEMS LL MOBILE SYSTEMS	CELLULAR 834.99000000

Map ID Direction Distance Distance (ft.)			EDR ID Database
F38 NW 1/2-1 mi 4324			CEL100000029330 CELLULAR
Low Frequency: Callsign: DBA Name: Contact: Licensee:	Not Reported	High Frequency: Radio Code: LL MOBILE SYSTEMS	879.99000000 CL
Transmitter Address:		G 811 VERMONT AVENUE N	
County: Latitude: Elevation: Height Average: Structure Height: ERP: License Date: Issue Date: Mobile Vehicles: Control Point Auth:	DC 385403 00000 00000 000000 940927 940727 Not Reported 00	Longitude: Height: Effective Height: Class Code: Database ID: Emissions: Expiration Date: Total Units: Authorization Type:	0770205 00000 00220 FB Y 40K0F3E 40K0F1 931001 Not Reported L
F39	se, and it may or may not	indicate a site which has been built.	CEL1000000062
NW 1/2-1 mi 4324			CELLULAR
Low Frequency: Callsign: DBA Name: Contact: Licensee:	Not Reported SOUTHWESTERN BE SUITE 100A	High Frequency: Radio Code: ILL MOBILE SYSTEMS ILL MOBILE SYSTEMS	834.99000000 CL
Transmitter Address:	DALLAS, TX 75252 LAFAYETTE BUILDIN WASHINGTON, DC	G 811 VERMONT AVENUE N	
County: Latitude: Elevation: Height Average: Structure Height: ERP:	DC 385403 00000 00000 00000 0000000	Longitude: Height: Effective Height: Class Code: Database ID:	0770205 00000 00220 MO Y
License Date: Issue Date: Mobile Vehicles: Control Point Auth:	940927 940727 Not Reported 00	Emissions: Expiration Date: Total Units: Authorization Type:	40K0F3E 40K0F1 931001 Not Reported L

Direction Distance Distance (ft.)			EDR ID Database
G40 NW 1/2-1 mi 4717			TOW100000014156 TOWER
Tower ID: Tower Owner Name: 920 15TH ST NW, W		N RAILWAY COMPANY	
Latitude:	38 54' 140047"	Latitude (in seconds):	140047
Longitude:	77 2'7"	Longitude (in seconds):	277327
Transmitter Latitude:	385407	Transmitter Longitude	0770207
Construction Date:		Activation Date:	Oct 26 1992
FAA Date:	Sep 14 1992	FCC Date:	Jul 30 1992
File Number:	786600	FAA ID:	92-AEA-1391-OE
Antenna Height:	0.0000	Antenna Height (M):	0.0000
Beacon Height:	0.0000	Beacon Height (M):	0.0000
Elevation:	241.0000	Elevation FAA:	241.0000
Elevation FAA (M):	73.5000	Elevation (M):	73.5000
Structure Height:	181.0000	Structure Height (M):	55.2000
Structure Height FAA:	181.0000	Structure Height FAA (M):	55.2000
Supporting Struct Hgt:	141.0000	Supporting Struct Hgt (M):	43.0000
Tower Height:	40.0000	Tower Height (M):	12.2000
Structure Type:	BTW	Tower Type:	E
Key Remarks:		Date:	
Key Site:	43478	Record Action:	ADD
ID Exam:	PRB4	ID_ASB_ACC:	A
Paint and Lighting Specs Special Conditions/Rema			

G41 NW 1/2-1 mi				DOF100000072078 FAA DOF
4765 Nacg code: O or u: City name:	09 O WASHINGTON	Obs number: State id: Latdeg:	0049 DC 38	
Latmin: Latsec: Lat hemi:	54 8 N	Longdeg:	77	
Longmin: Longsec: Long hemi: Frequency:	2 6 W Not Reported	Obs type: Agl ht:	BLDG-TWR 0171	

Direction Distance Distance (ft.)				EDR ID Database
Amsl ht: Acc h: Mark ind: Act acd dt: Dat file:	00236 5 N C98110 AEA	Strobe ind: Acc v: Faa stdy n: Datchk cd: Site id:	N D 97EA2605 247937 DOF100000	0072078
42 East 1/2-1 mi 5086				TOW10000008710 TOWER
Tower ID: Tower Owner Nar 2ND & C ST. I Latitude: Longitude: Transmitter Latitud Construction Date FAA Date: File Number: Antenna Height: Beacon Height: Elevation: Elevation FAA (M) Structure Height Structure Height F Supporting Struct Tower Height: Structure Type: Key Remarks: Key Site: ID Exam: Paint and Lighting Special Conditions	N.E., WASHINGTON, Do 38 53' 140015 77 0' 20" de: 385335 99/99/1999 0747653 0.0000 170.0000 170.0000 100.0000 AA: 0.0000 Hgt: 0.0000 Hgt: 0.0000 BTW 43435 ASB3 Specs:	C 5" Latitude (i Longitude Transmitte Activation FCC Date FAA ID: Antenna H Beacon H Elevation Elevation Structure Structure	e: Height (M): FAA: (M): Height (M): Height FAA (M): g Struct Hgt (M): ight (M): pe: ction:	140015 277220 0770020 Mar 2 1989 Jan 5 1989 0.0000 0.0000 51.8000 30.5000 30.5000 80.5000 E ADD C

Map ID Direction Distance Distance (ft.)			EDR ID Database
43 WNW 1/2-1 mi 5126			TOW10000081765 TOWER
Tower ID: Tower Owner Name:	80137 DISTRICT CABLEVISION		
, WASHINGTON, DC	DISTRICT CABLE VISION		
Latitude:	38 53' 140039"	Latitude (in seconds):	140039
Longitude:	77 2'21"	Longitude (in seconds):	277341
Transmitter Latitude:	385359	Transmitter Longitude	0770221
Construction Date:	99/99/1999	Activation Date:	Jan 27 1988
FAA Date:		FCC Date:	Jan 27 1988
File Number:	CAR-29071-01-1	FAA ID:	
Antenna Height:	0.0000	Antenna Height (M):	0.0000
Beacon Height:	0.0000	Beacon Height (M):	0.0000
Elevation:	259.0000	Elevation FAA:	0.0000
Elevation FAA (M):	0.0000	Elevation (M):	78.9000
Structure Height:	159.0000	Structure Height (M):	48.5000
Structure Height FAA:	0.0000	Structure Height FAA (M):	48.5000
Supporting Struct Hgt:	0.0000	Supporting Struct Hgt (M):	0.0000
Tower Height:	0.0000 TOW	Tower Height (M):	0.0000 E
Structure Type: Key Remarks:		Tower Type: Date:	E
Key Site:	43467	Record Action:	ADD
ID Exam:	ASB6	ID ASB ACC:	C
Paint and Lighting Specs:	1000	10_/100_/100.	0

Paint and Lighting Specs: Special Conditions/Remarks:

H44 NNW				DOF10000072096 FAA DOF
1/2-1 mi				1707001
5133				
Nacg code:	09	Obs number:	0058	
O or u:	0	State id:	DC	
City name:	WASHINGTON	Latdeg:	38	
Latmin:	54			
Latsec:	17.69			
Lat hemi:	N	Longdeg:	77	
Longmin:	1			
Longsec:	57.92			
Long hemi:	W	Obs type:	BLDG	
Frequency:	Not Reported	Agl ht:	0166	

Map ID Direction Distance Distance (ft.)					EDR ID Database
Amsl ht: Acc h: Mark ind: Act acd dt: Dat file:	00238 1 N CA420 AEA	7	Strobe ind: Acc v: Faa stdy n: Datchk cd: Site id:	N A 03EA2273 229973 DOF100000	072096
45 NW 1/2-1 mi 5136					TOW1000007424 TOWER
Tower ID: Tower Owner N 815 CONN Latitude: Longitude: Transmitter Lat Construction D FAA Date: File Number: Antenna Heigh Beacon Height Elevation FAA Structure Heigl Structure Heigl Structure Heigl Structure Heigl Structure Height: Tower Height: Structure Type Key Remarks: Key Site: ID Exam: Paint and Light	Name: AVE., NW, V titude: ate: (M): ht: ht: ht FAA: uct Hgt: : ting Specs:	67620 METRONET WASHINGTON, DC 38 54' 140043" 77 2' 18" 385403 99/99/1999 1739-CF-P-85 0.0000 0.0000 220.0000 0.0000 155.0000 0.0000 0.0000 0.0000 TOW 43474	Longit Trans Activa FCC I FAA I Anten Beaco Eleva Eleva Struct Struct Suppo Towel Towel Date: Recor		140043 277338 0770218 Apr 1 1986 Jan 25 1985 NONE 0.0000 0.0000 67.1000 47.2000 47.2000 47.2000 0.0000 E MOD C

Distance Distance (ft.)			EDR ID Database
146 IW /2-1 mi 155			TOW10000050668 TOWER
Tower ID: Tower Owner Name: , WASHINGTON, DC	34069		
Latitude:	38 54' 140056"	Latitude (in seconds):	140056
Longitude:	77 2'2"	Longitude (in seconds):	277322
Transmitter Latitude:	385416	Transmitter Longitude	0770202
Construction Date:	99/99/1999	Activation Date:	Jan 3 1984
FAA Date:	Oct 13 1983	FCC Date:	
File Number:	739-CF-P-84	FAA ID:	83-AEA-1175-OE
Antenna Height:	0.0000	Antenna Height (M):	0.0000
Beacon Height:	0.0000	Beacon Height (M):	0.0000
Elevation:	226.0000	Elevation FAA:	226.0000
Elevation FAA (M):	68.9000	Elevation (M):	68.9000
Structure Height:	149.0000	Structure Height (M):	45.4000
Structure Height FAA:	149.0000	Structure Height FAA (M):	45.4000
Supporting Struct Hgt:	0.0000	Supporting Struct Hgt (M):	0.0000
Tower Height:	0.0000	Tower Height (M):	0.0000
Structure Type:	TOW	Tower Type:	E
Key Remarks:		Date:	
Key Site:	43492	Record Action:	OLD
ID Exam:		ID_ASB_ACC:	C
Paint and Lighting Specs Special Conditions/Rema			

FCC & FAA SITES MAP FINDINGS AIRPORTS

EDR ID Database

AIR03074 AIRPORTS

Site Number: 03001.4*H HELIPORT Airport Type: County: WASHINGTON WASHINGTON POST Facility Name: Use: PR **Owner Address** Not Reported 202-334-7100 Phone: Mgmt Address: 1150 15TH STREET NW Mgmt Phone: 202-334-5104 Longitude: 077-02-03.916W Elev (ft): 175 Aero chart: WASHINGTON Dir from Business: N Certified Date: Not Reported Is Int'l Airport?: Not Reported Inspection Method: 2 Last inspected: Not Reported PHONE REQ Lighting: Beacon Color: CY Single engine: Not Reported Jet engines: Not Reported Gliders: Not Reported Ultralights: Not Reported Air taxis: Not Reported Runway id: H1 Width: 66 Lights Intensity: LOW Markings: Not Reported Longitude: Not Reported Approach lights: Not Reported Centerline Lights: Not Reported Not Reported Recip End ID: Recip Lat: Not Reported Recip Elev: Not Reported Recip End Lgts: Not Reported

State: City: Owner type: PR Owner: City/State: Mgmt Name: Mgmt City/St: Latitude: Lat Method: Е Elev method: Е Dist from Business: 00 Date Active: Fed agreements: Is Customs Airport?: Inspected by: Ν Attendance: Has ATC Tower: Ν Landing fee: Ν Multi engine: Helicopters: Military: Commercial: Local ops: Length: Surface: Base End Id: H1 Latitude: Elevation: End Lights: Touchdown Lights: Recip markings: Recip Long: Not Reported Recip App Lgts: Not Reported Recip Ctr Lgts: Not Reported

DIST. OF COLUMBIA WASHINGTON WASHINGTON POST Not Reported TERRY WISEMAN WASHINGTON, DC 20071 38-54-15.402N Not Reported Not Reported Not Reported UNATNDD Not Reported Not Reported Not Reported Not Reported Not Reported 139 ASPH Not Reported Not Reported Not Reported Not Reported Not Reported

EDR ID Database

POW0011615

Msid: Rangeflg: 0 Type: AC Corridor: Ν Dominion Own_name: Ownr_flg: S Physaddres: Physstate: Mailaddres: Virginia Mailstate: 804-771-3000 Phone: Webpage: www.vapower.com

MSX1007178-1 One James River Plaza PO Box 26666 Virginia

Voltage: Hi_range: Status: Ownr_id: Opr_id: Coname: Physcity: Physiposta: Mailcity: Mailpostal: Fax:

POWERLINES 230 0 AC DOMRES VPCO Dominion Virginia Power Richmond 23219 Richmond 23261 804-273-4458

Various Federal laws and executive orders address specific environmental concerns. NEPA requires the responsible offices to integrate to the greatest practical extent the applicable procedures required by these laws and executive orders. EDR provides key contacts at agencies charged with implementing these laws and executive orders to supplement the information contained in this report.

NATURAL AREAS

Officially designated wilderness areas Government Records Searched in This Report

FED LAND: Federal Lands Source: USGS Telephone: 703-648-5094 Federal data from Bureau of Land Management, National Park Service, Forest Service, and Fish and Wildlife Service - National Parks - Forests - Monuments

- Wildlife Sanctuaries, Preserves, Refuges
- Federal Wilderness Areas.
- Date of Government Version: 12/31/2005

Federal Contacts for Additional Information National Park Service, National Capital Region 1100 Ohio Drive, SW Washington, DC 20242 202-619-7256

Fish & Wildlife Service, Region 5 Div. Of Personnel Mgmt. 300 Westgate Center Drive Hadley, MA 01035-9589 413-253-8313

Officially designated wildlife preserves, sanctuaries and refuges

Government Records Searched in This Report

FED LAND: Federal Lands Source: USGS Telephone: 703-648-5094 Federal data from Bureau of Land Management, National Park Service, Forest Service, and Fish and Wildlife Service. - National Parks - Forests - Monuments - Wildlife Sanctuaries, Preserves, Refuges - Federal Wilderness Areas.

Date of Government Version: 12/31/2005

Federal Contacts for Additional Information

Fish & Wildlife Service, Region 5 Div. Of Personnel Mgmt. 300 Westgate Center Drive Hadley, MA 01035-9589 413-253-8313

State Contacts for Additional Information

Wild and scenic rivers

Government Records Searched in This Report

FED_LAND: Federal Lands

Source: USGS Telephone: 703-648-5094 Federal data from Bureau of Land Management, National Park Service, Forest Service, and Fish and Wildlife Service.

- National Parks
- Forests
- Monuments
- Wildlife Sanctuaries, Preserves, Refuges
- Federal Wilderness Areas.
- Date of Government Version: 12/31/2005

Federal Contacts for Additional Information

Fish & Wildlife Service, Region 5 Div. Of Personnel Mgmt. 300 Westgate Center Drive Hadley, MA 01035-9589 413-253-8313

Endangered Species

Government Records Searched in This Report

Endangered Species Protection Program Database A listing of endangered species by county. Source: Environmental Protection Agency Telephone: 703-305-5239

Federal Contacts for Additional Information

Fish & Wildlife Service, Region 5 Div. Of Personnel Mgmt. 300 Westgate Center Drive Hadley, MA 01035-9589 413-253-8313

State Contacts for Additional Information

LANDMARKS, HISTORICAL, AND ARCHEOLOGICAL SITES Historic Places

Government Records Searched in This Report

National Register of Historic Places:

The National Register of Historic Places is the official federal list of districts, sites, buildings, structures, and objects significant in American history, architecture, archeology, engineering, and culture. These contribute to an understanding of the historical and cultural foundations of the nation. The National Register includes:

- All prehistoric and historic units of the National Park System;
- National Historic Landmarks, which are properties recognized by the Secretary of the Interior as possessing national significance; and
- Properties significant in American, state, or local prehistory and history that have been nominated by State Historic Preservation Officers, federal agencies, and others, and have been approved for listing by the National Park Service.

Date of Government Version: 03/23/2006

Federal Contacts for Additional Information Park Service; Advisory Council on Historic Preservation 1849 C Street NW Washington, DC 20240 Phone: (202) 208-6843

State Contacts for Additional Information Historic Preservation Division 202-442-4570

Indian Religious Sites

Government Records Searched in This Report Indian Reservations: This map layer portrays Indian administrated lands of the United States that have any area equal to or greater than 640 acres. Source: USGS Phone: 888-275-8747 Date of Government Version: 12/31/2005

Federal Contacts for Additional Information Department of the Interior- Bureau of Indian Affairs Office of Public Affairs 1849 C Street, NW Washington, DC 20240-0001 Office: 202-208-3711 Fax: 202-501-1516

National Association of Tribal Historic Preservation Officers 1411 K Street NW, Suite 700 Washington, DC 20005 Phone: 202-628-8476 Fax: 202-628-2241

State Contacts for Additional Information

A listing of local Tribal Leaders and Bureau of Indian Affairs Representatives can be found at: http://www.doi.gov/bia/areas/agency.html

FLOOD PLAIN, WETLANDS AND COASTAL ZONE

Flood Plain Management

Government Records Searched in This Report

Flood Zone Data: This data, available in select counties across the country, was obtained by EDR in 1999 from the Federal Emergency Management Agency (FEMA). Data depicts 100-year and 500-year flood zones as defined by FEMA.

Federal Contacts for Additional Information Federal Emergency Management Agency 877-3362-627

State Contacts for Additional Information

Wetlands Protection

Government Records Searched in This Report

NWI: National Wetlands Inventory. This data, available in select counties across the country, was obtained by EDR in 2004 from the U.S. Fish and Wildlife Service.

Federal Contacts for Additional Information Fish & Wildlife Service 813-570-5412

State Contacts for Additional Information

Coastal Zone Management

Government Records Searched in This Report

CAMA Management Areas Dept. of Env., Health & Natural Resources 919-733-2293

Federal Contacts for Additional Information Office of Ocean and Coastal Resource Management N/ORM, SSMC4 1305 East-West Highway Silver Spring, Maryland 20910 301-713-3102

State Contacts for Additional Information

FCC & FAA SITES MAP

For NEPA actions that come under the authority of the FCC, the FCC requires evaluation of Antenna towers and/or supporting structures that are to be equipped with high intensity white lights which are to be located in residential neighborhoods, as defined by the applicable zoning law.

Government Records Searched in This Report

Cellular

Federal Communications Commission Mass Media Bureau 2nd Floor - 445 12th Street SW Washington DC 20554 USA Telephone (202) 418-2700 Portions copyright (C) 1999 Percon Corporation. All rights reserved.

Tower

Federal Communications Commission Mass Media Bureau 2nd Floor - 445 12th Street SW Washington DC 20554 USA Telephone (202) 418-2700 Portions copyright (C) 1999 Percon Corporation. All rights reserved.

Antenna Registration

Federal Communications Commission Mass Media Bureau 2nd Floor - 445 12th Street SW Washington DC 20554 USA Telephone (202) 418-2700 Portions copyright (C) 1999 Percon Corporation. All rights reserved.

AM Tower

Federal Communications Commission Mass Media Bureau 2nd Floor - 445 12th Street SW Washington DC 20554 USA Telephone (202) 418-2700

FAA Digital Obstacle File

Federal Aviation Administration (FAA) 1305 East-West Highway, Station 5631 Silver Sprinng, MD 20910-3281 Telephone: 301-713-2817 Describes known obstacles of interest to aviation users in the US. Used by the Federal Aviation Administration (FAA) and the National Oceanic and Atmospheric Administration to manage the National Airspace System.

Airport Landing Facilities

Federal Aviation Administration Telephone (800) 457-6656 Private and public use landing facilities.

Electric Power Transmission Line Data

PennWell Corporation

Telephone: (800) 823-6277

This map includes information copyrighted by PennWell Corporation. This information is provided on a best effort basis and PennWell Corporation does not guarantee its accuracy nor warrant its fitness for any particular purpose. Such information has been reprinted with the permission of PennWell.

Excessive Radio Frequency Emission

For NEPA actions that come under the authority of the FCC, Commission actions granting construction permits, licenses to transmit or renewals thereof, equipment authorizations or modifications in existing facilities, require the determination of whether the particular facility, operation or transmitter would cause human exposure to levels of radio frequency in excess of certain limits.

Federal Contacts for Additional Information

Office of Engineering and Technology Federal Communications Commission 445 12th Street SW Washington, DC 20554 Phone: 202-418-2470

OTHER CONTACT SOURCES

NEPA Single Point of Contact

State Contacts for Additional Information Office of Grants Management & Development 717 14th Street, N.W. 2nd Floor Washington, DC 20005 202-727-1705

STREET AND ADDRESS INFORMATION

(c) 2006 Tele Atlas North America, Inc. All rights reserved. This material is proprietary and the subject of copyright protection and other intellectual property rights owned by or licensed to Tele Atlas North America, Inc. The use of this material is subject to the terms of a license agreement. You will be held liable for any unauthorized copying or disclosure of this material.

APPENDIX C

SUPPORTING DOCUMENTATION

GOVERNMENT OF THE DISTRICT OF COLUMBIA HISTORIC PRESERVATION OFFICE OFFICE OF PLANNING

August 15, 2008

Mr. Richard Judson Director, Space and Security Management Division (NAS) National Archives and Records Administration 8601 Adelphi Road College Park, MD 20740-6001

RE: National Archives Flood Control Walls

Dear Mr. Judson:

Thank you for contacting the DC State Historic Preservation Office (DC SHPO) regarding the above-referenced undertaking. We have reviewed your submittal in accordance with Section 106 of the National Historic Preservation Act and are writing to provide our comments regarding effects on historic properties.

As you will recall, DC SHPO staff participated in the May 22, 2008 meeting in which the proposed flood control project was discussed along with representatives from the Commission of Fine Arts (CFA) and the National Capital Planning Commission (NCPC). We appreciate your following up with drawings that reflect the concerns expressed during that meeting. Based upon our review of the revised plans, we have determined that the proposed flood control measures will have "no adverse effect" upon the National Archives Building, a property that is listed in the National Register of Historic Places. Therefore, no further DC SHPO review or comment will be necessary.

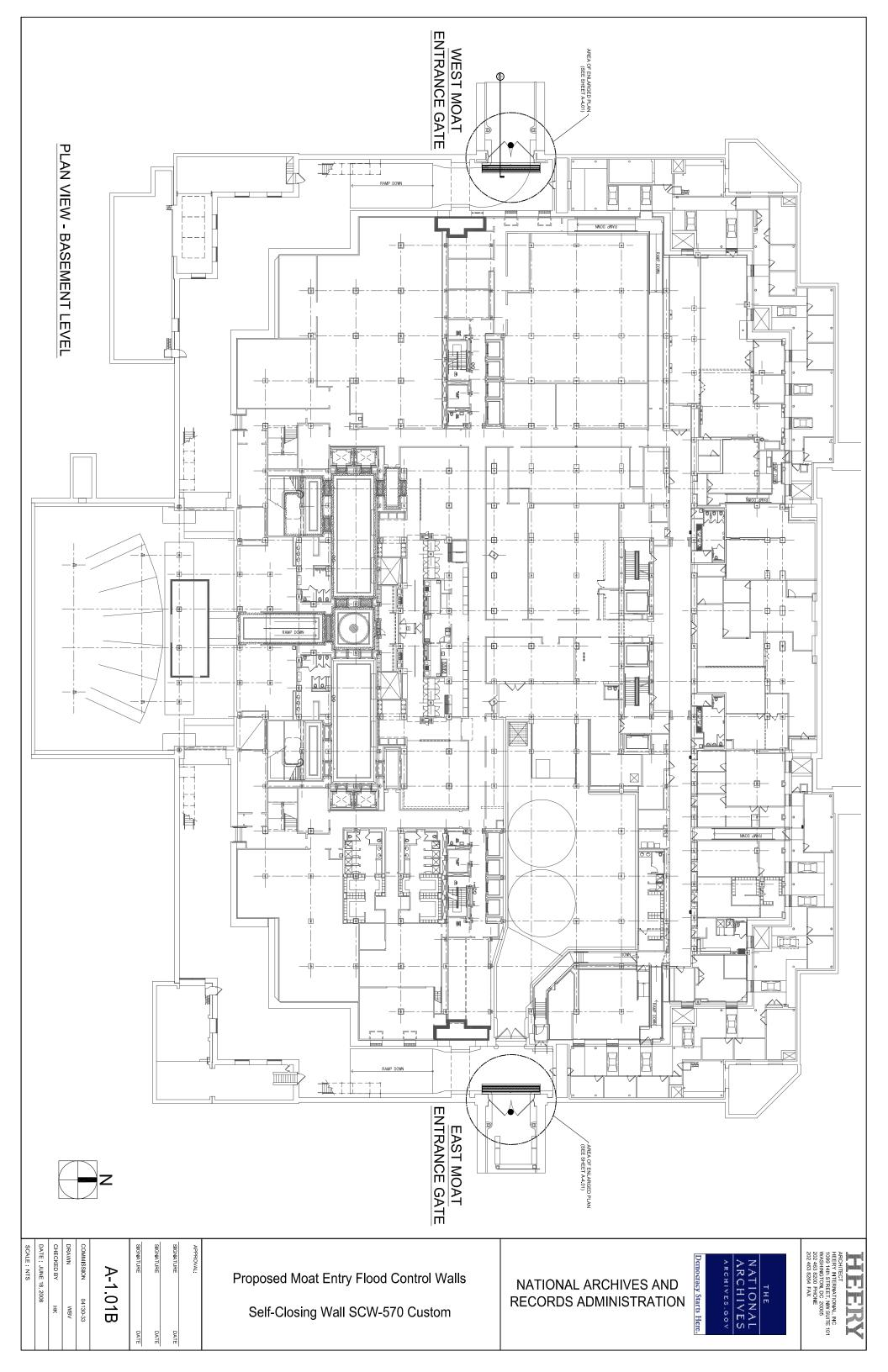
If you should have any questions or comments regarding this matter, please contact me at <u>andrew.lewis@dc.gov</u> or 202-442-8841. Otherwise, thank you for providing an opportunity to review and comment on this important project.

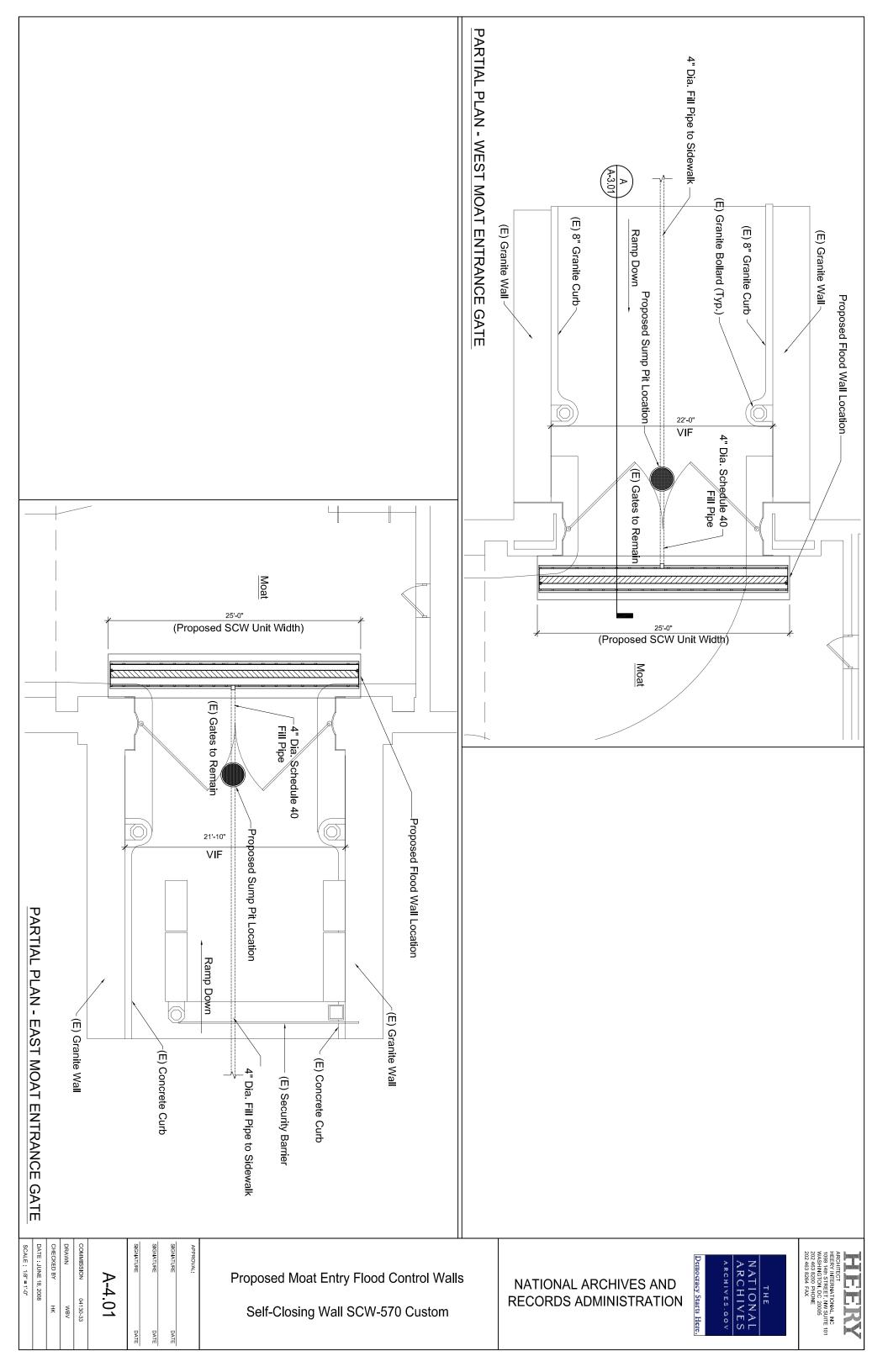
Sincerely,

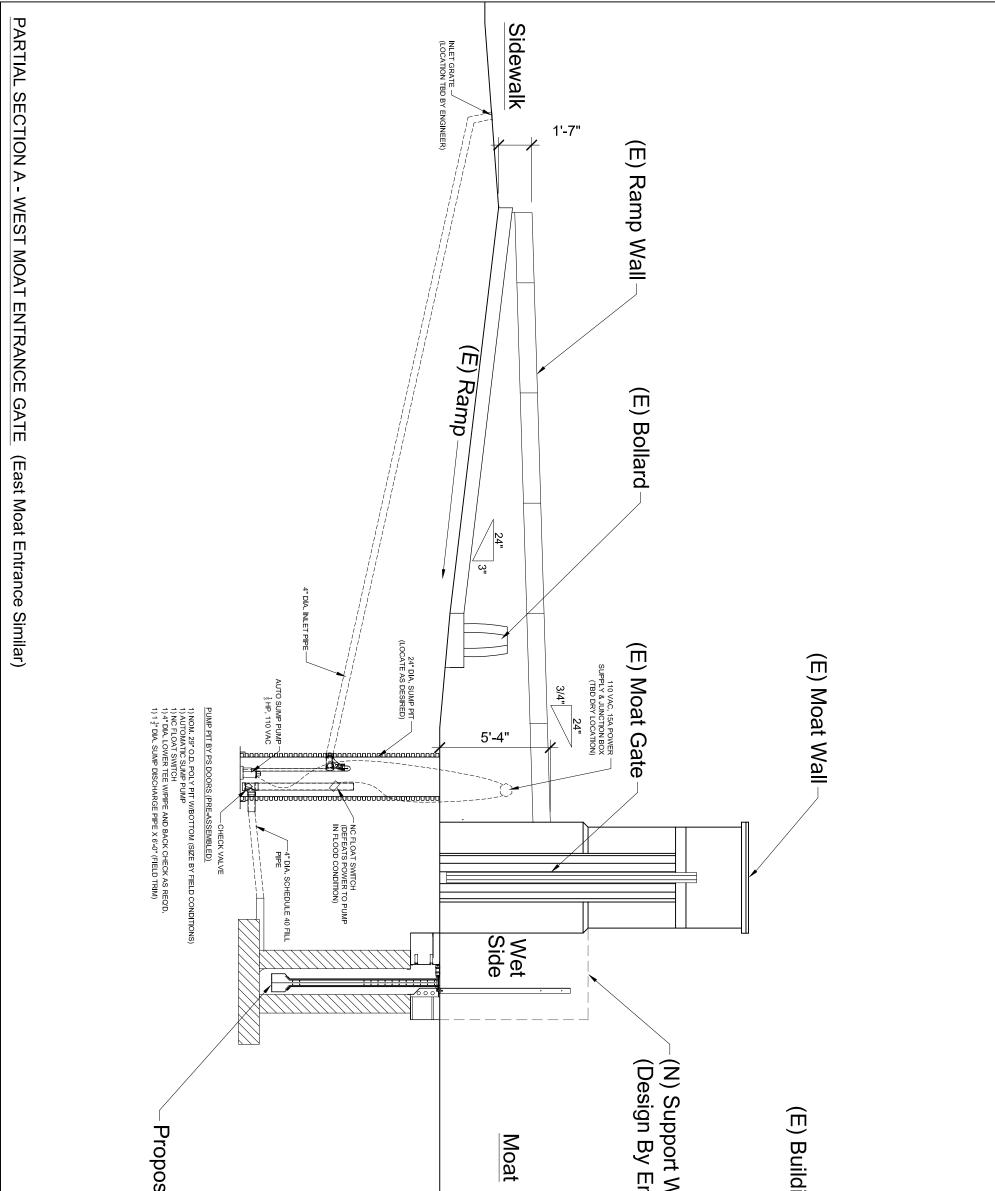
/S/

C. Andrew Lewis Senior Historic Preservation Specialist DC State Historic Preservation Office

08-290



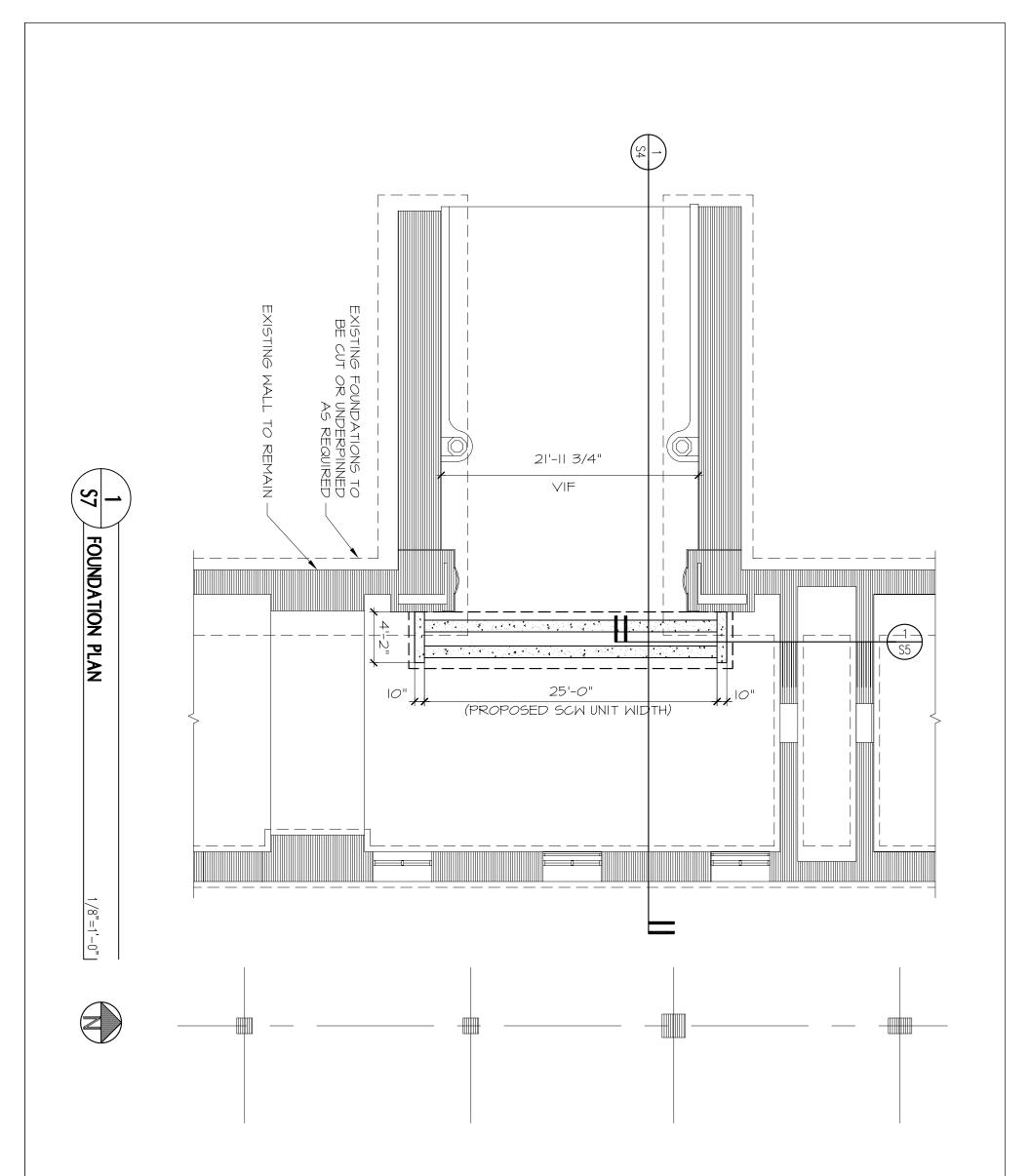




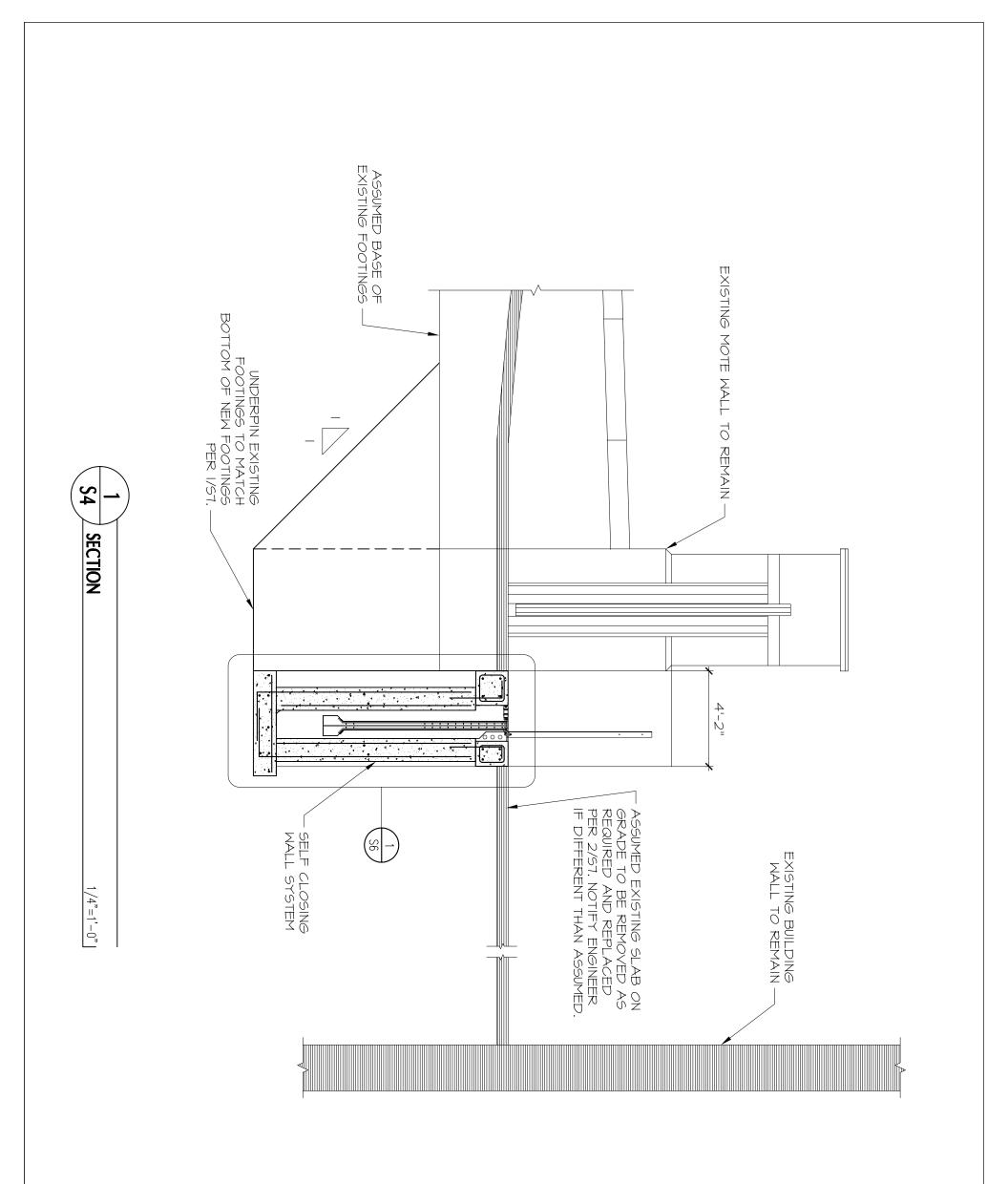
sed Flood Control Wall Unit		ding Wall Wall Ingineer)		
SCALE : NTS NEPROVAL: Proposed Moat Entry Flood (Self-Closing Wall SCW-57	RECO	IONAL ARCHIVES AND ORDS ADMINISTRATION	THE NATIONAL ARCHIVES.GOV	ARCHITECT HEERY INTERNATIONAL NC 1099 14IN STREET, NW SUITE 101 WASHINGTON DC 2000

MA PROJECT #: 8022		
DATE : JULY 23, 2008		
COMMISSION 04130-33		VERIFIED DURING CONSTRUCTION BY A QUALIFIED GEOTECHNICAL ENGINEER.
S-1		SOIL OR SHALL BE FOUNDED IN APPROVED STRUCTURAL FILL. CONTRACTOR SHALL VERIFY SIZE OF EXISTING FOUNDATIONS AT NEW FOUNDATIONS. SOIL
SIGNATURE DATE		ALL SPREAD FOOTINGS SHALL EXTEND A MINIMUM 6" INTO UNDISTURBED
SIGNATURE DATE	SUBMIT CONCRETE MIX DESIGNS TO DESIGN ENGINEER FOR APPROVAL BEFORE PROCEEDING.	ASSUMED SOIL BEARING VALUE: 2000 PSF ASSUMED LATERAL EARTH PRESSURES AT BUILDING WALLS: 45 PSF
APPROVAL:	ETE SUBMITTALS	FOUNDATIONS
MESEN ASSOCIATES, P.C. CONSULTING STRUCTURAL ENGINEERS SHA TRAGED CAS JUNE TO A SUPERIOR OF THE ACTION OF THE ACTI	#6 BAR AND LARGER: 2 in. #5 BAR AND SMALLER: 1 1/2 in.	PROMPTLY REPAIR ALL DAMAGES CAUSED BY THE DEMOLITION TO ADJACENT FACILITIES, MATERIALS OR EMBANKMENTS AT NO COST TO THE OWNER.
	CONCRETE EXPOSED TO EARTH OR WEATHER:	CONTRACTOR SHALL REMOVE ALL FINISHES, SUCH AS PLASTER, STUCCO, ETC. SO THAT SHORING WILL BE IN DIRECT CONTACT WITH STRUCTURAL MEMBERS.
	CONCRETE CAST AGAINST AND PERMANENTLY EXPOSED TO EARTH: 3 in.	TROTESSIONAL ENGINEER TRIOR TO BEGINNING WORN.
	THE FOLLOWING MINIMUM CONCRETE COVER SHALL BE PROVIDED FOR REINFORCEMENT UNLESS DETAILED OTHERWISE:	MOVEMENT, SETTLEMENT, COLLAPSE OR DAMAGE TO EXISTING MATERIALS, FACILITIES OR EMBANKMENTS WHICH ARE TO REMAIN. CONTRACTOR SHALL SUBMIT COMPLETE DETAILS OF SHORING PROCEDURES SIGNED BY A REGISTERED
-	REINFORCING STEEL SHALL CONFORM TO ASTM 615, GRADE 60, INCLUDING SUPPLEMENTAL REQUIREMENTS S-1. WELDED WIRE FABRIC SHALL CONFORM TO ASTM A185. ALL LAP SPLICES ARE MIN 36ϕ .	IN PLACE. PROVIDE ADEQUATE SHORING, BRACING, AND PROTECTION TO PREVENT
	3500 PSI - 0.50	DEMOLITION SHALL BE PERFORMED IN SECTIONS SMALL ENOUGH SO AS NOT TO
Control \ 570 Custo	DESIGN COMPRESSIVE STRENGTH AT 28 DAYS SHALL BE 3,500 PSI FOR ALL CONCRETE. ALL CONCRETE TO HAVE REGULAR WEIGHT AGGREGATE. MAINTAIN THE FOLLOWING MAXIMUM WATER TO CEMENT RATIO:	DEMOLITION INCLUDES CONTROLLED DESTRUCTION OF STRUCTURES AND THE REMOVAL AND DISPOSAL OF DEMOLISHED MATERIALS AS SHOWN ON THE DRAWINGS AND/OR AS INCLUDED IN THESE NOTES.
	EMPLOY AN ACCEPTABLE TESTING LABORATORY TO PERFORM MATERIALS EVALUATION, TESTING AND DESIGN OF CONCRETE MIXES.	DEMOLITION
	SHOP DRAMINGS SHOWING REINFORCING DETAILS, INCLUDING STEEL SIZES, SPACING AND PLACEMENT, SHALL BE SUBMITTED TO THE ARCHITECT FOR REVIEW PRIOR TO FABRICATION.	CONTRACTOR TO EXPOSE AND VERIFY SIZES OF ALL STRUCTURAL MEMBERS INDICATED ON THE STRUCTURAL CONSTRUCTION DOCUMENTS AND SUBMIT AS-BUILT SHOP DRAMINGS PROVIDING LOCATION AND SIZE OF ALL STEEL OR
ONAL ARCHIV RDS ADMINIS		FROM WHAT IS ASSUMED. THE CONTRACTOR SHALL VERIFY ALL THE INFORMATION AND INFORM THE ENGINEERS OF ALL VARIATIONS. EXTREME CARE & SAFETY MEASURES MUST BE TAKEN BY THE GENERAL CONTRACTOR SO AS NOT TO DAMAGE THE EXISTING STRUCTURE IN ANY WAY. ANY DAMAGE TO THE EXISTING STRUCTURE RESULTING FROM CONSTRUCTION WORK SHALL BE THE SOLE RESPONSIBILITY OF THE GENERAL CONTRACTOR.
ES AND	6" CONCRETE SLAB REINFORCED WITH 6X6-W4XW4 WELDED WIRE MESH ON VAPOR BARRIER OVER 6" CRUSHED STONE OR WASHED GRAVEL. EARTH FILL COMPACTED IN 8" LAYERS TO AT LEAST 95% OF THE MAXIMUM DRY DENSITY AS DETERMINED BY ASTM D-698, STANDARD PROCTOR.	<u>EXISTING BUILDING</u> ALL INFORMATION ON THE EXISTING BUILDING, SHOWN IN THESE PLANS, IS OBTAINED FROM THE BEST AVAILABLE SOURCES. SOME OF THIS INFORMATION IS NOT AS-BUILT DATA. AND THE ACTUAL AS-BUILT CONSTRUCTIONS WILL DIFFER
Democracy Starts Here.	SLABS ON GRADE	THE 2000 INTERNATIONAL BUILDING CODE (IBC)
THE NATIONAL ARCHIVES ARCHIVES.00V	THE CONTRACTOR SHALL TAKE ALL NECESSARY PRECAUTIONS TO BRACE FOUNDATION WALLS WHEN BACKFILLING. BACKFILLING AGAINST WALLS SHALL NOT BE PERMITTED UNTIL WALLS ARE ADEQUATELY BRACED. WALLS RECEIVING BACK FILL ON BOTH SIDES SHALL HAVE BOTH FACES BACK FILLED SIMULTANEOUSLY.	THIS DRAMING IS LIMITED TO STRUCTURAL DESIGN OF THE SELF CLOSING FLOOD WALL STRUCTURE AND REQUIRED UNDERPINNING OF EXISTING STRUCTURE. BUILDING CODE
202 463 8264 FAX	BACKFILL	SCOPE
ARCHITECT HEERY INTERNATIONAL, INC 1099 14th STREET, NW SUITE 101 WASHINGTON, IC 20005 2024 458 800 PHONE		STRUCTURAL NOTES

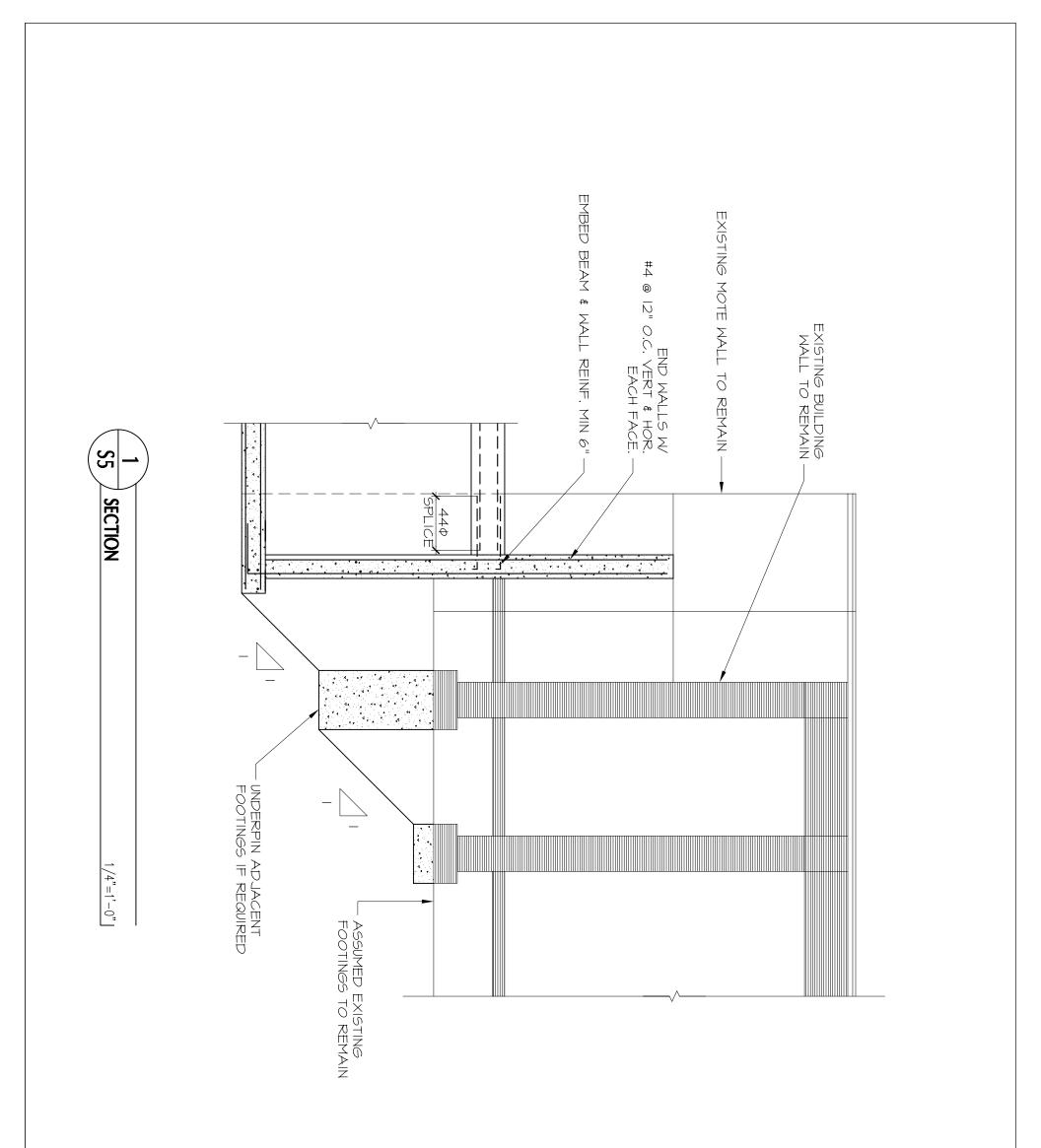
	INSPECTION OF FABRICATORS (1704.2) . IMPLEMENTATION PROCEDURES (1704.2.1) . APPROVAL (1704.2.2) CONCRETE CONSTRUCTION (1704.4) . MATERIALS (1704.4.1) SOILS (1704.7) . SITE PREPARTION (1704.7.1) . DURING FILL PLACEMENT (1704.7.2) . EVALUATION OF IN-PLACE DENSITY (1704.7.3)	CONCRETE SAMPLES, I SAMPLE AT T DAYS, 2 AT 28 DAYS AND I TO HOLD. 2. SUMP TESTING: COMPLY WITH ASTM C 143. 3. WATER CONTENT TESTING: COMPLY WITH AASHTO T318 CONCRETE SLAB REPAIR REPAIR ALL CRACKS IN CONCRETE SLABS ON GRADE WHERE CRACK WIDTH EXCEEDS 1/16" AS FOLLOWS: ROUT OUT CRACK IN SLAB WITH CRACK CHASER OR SAW CUT TO A MINIMUM WIDTH OF 1/2" AND I" DEEP. FILL VOID WITH EUCO TOO OR PLASTISEAL JOINT FILLERS PER MANUFACTURER'S SPECIFICATIONS.	SLUMP, AIR CONTENT, WATER CONTENT AND TEMPERATURE TESTS MUST BE PERFORMED WITH EACH SET OF COMPRESSION TEST CYLINDERS. I. COMPRESSIVE STRENGTH TESTING. COMPLY WITH ASTM C3I, ASTM CI72-99, ASTM C39, AND AS FOLLOWS: A. PROVIDE 4 CYLINDERS MINIMUM FROM EACH DAY'S POUR. B. PROVIDE 4 CYLINDERS FOR EACH FIFTY- (50) CUBIC YARDS OR FRACTION THEREOF POURED ON EACH DATE. C. SAMPLES SHALL BE TESTED AND REPORTS PROVIDED FOR	<u>CONCRETE TESTING</u> EMPLOY A TESTING LABORATORY TO PERFORM THE FOLLOWING TESTING.
KEY PLAN	DRAWING EACH END EACH END ELEVATION ELEVATION ELEVATOR ENGINEER	,, <u> </u>	AL TERNATE AMERICAN INSTITUTE OF STEEL CONSTRUCTION AMERICAN SOCIETY OF TESTING AND MATERIALS APPROVED ARCHITECT AT BRIDGING	ABBREVIATIONS
AND SITE		 KIPS PER SQUARE INCH MANHOLE ON CENTER POUNDS PER CUBIC FOOT POUNDS PER SQUARE FOOT REQUIRED SECTION SIMILAR STANDARD STEEL STRUCTURAL STMMETRICAL TOP OF SLAB 		
	osed Moat Entry Flood Control Walls elf-Closing Wall SCW-570 Custom	NATIONAL ARCHIVES AND RECORDS ADMINISTRATION	THE NATIONAL ARCHIVES.00V ARCHIVES.00V Democracy Starts Here.	ARCHITECT HEERV INTERNATIONAL, NC 1099 14N BTREET, NW SUITE 101 WASHINGTON, DC 2006 202 443 8200 PHONE 202 443 8244 FAX



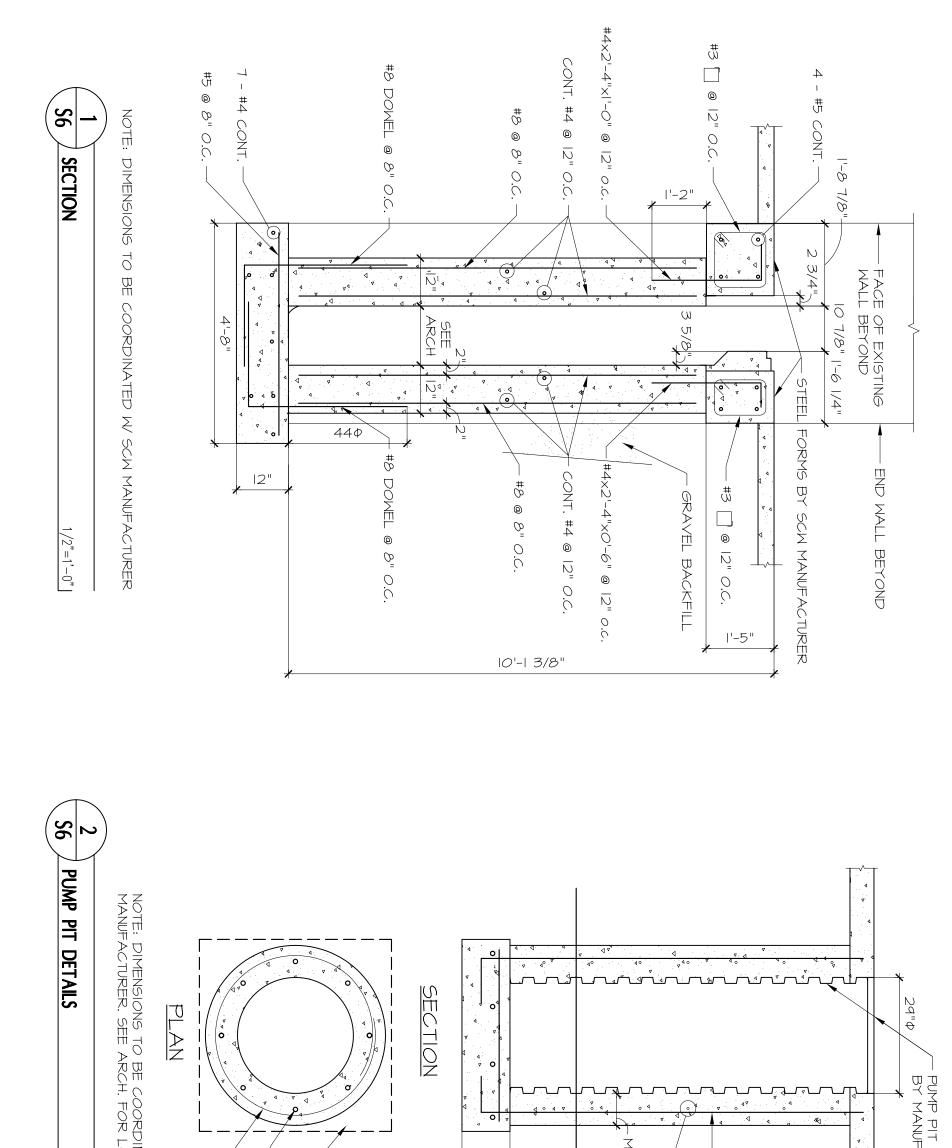
COMMISSION 04130-33 DRAWN GTM CHECKED BY UAM DATE : JULY 23, 2008 MA PROJECT #: 8022	မ က က	SIGNATURE DATE SIGNATURE DATE SIGNATURE DATE	MESEN ASSOCIATES, P.C. CONSULTING STRUCTURAL ENGINEERS BADDE DRIVER OF THE ACTIVITY OF THE ACT	Proposed Moat Entry Flood Control Walls Self-Closing Wall SCW-570 Custom	NATIONAL ARCHIVES AND RECORDS ADMINISTRATION	ARCHITECT HEERY INTERNATIONAL INC 1009 14th STREET, NW SUITE 101 WASHINGTON, DC 2006 202 463 8200 PHONE 202 463 8264 FAX
--	-------------	--	--	---	---	---



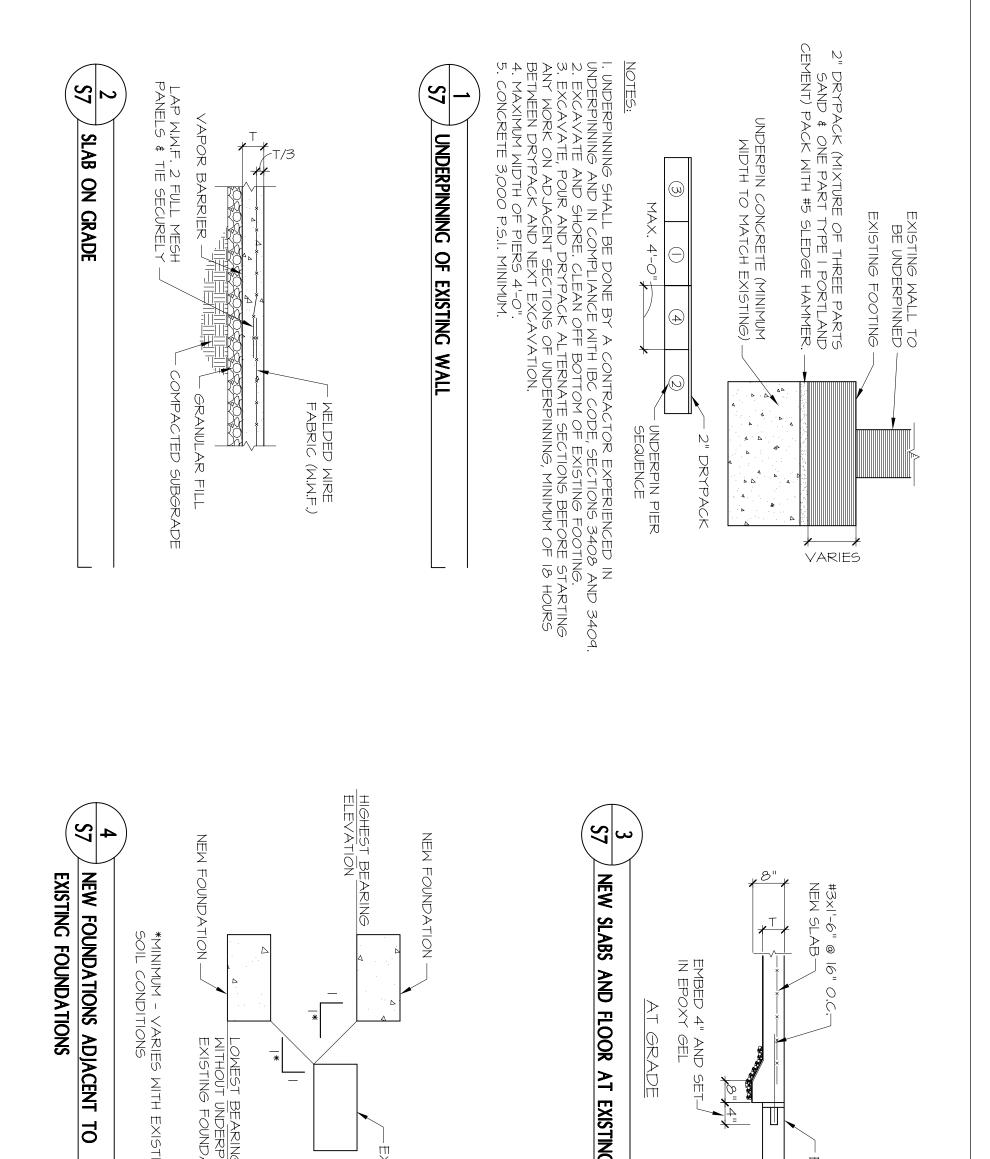
COMMISSION 04130-33 DRAWN GTM CHECKED BY UAM DATE : JULY 23, 2008 MA PROJECT #: 8022	MESEN ASSOCIATES, P.C. CONSULTING STRUCTURAL ENGINEERS Bar TRADE LARGE STRUCTURAL ENGINEERS Bar TRADE TO AN A TRADE SAFATOR DATE SIGNATURE DATE SIGNATURE DATE SIGNATURE DATE SIGNATURE DATE SIGNATURE DATE	Proposed Moat Entry Flood Control Walls Self-Closing Wall SCW-570 Custom	NATIONAL ARCHIVES AND RECORDS ADMINISTRATION	ARCHITECT HEERY INTERNATIONAL, INC 1099 14th STREET, NW SUITE 101 WASHINGTON, DC 20005 202 463 8200 PHONE 202 463 8264 FAX
--	--	---	---	---



	ATIONAL ARCHIVES AND CORDS ADMINISTRATION	ACHITECT HERY INTERNATIONAL NC 109 14th STREEF, INW SUITE 101 WASHINGTON, DC 20005 202 438 3220 PHONE 202 438 3220 PHONE 202 438 3220 FAX
--	--	---



MA PROJECT #: 8022	DATE: JULY 23, 2008	DRAWN GTM CHECKED BY UAM	SION 04	ဟု	SIGNATURE DATE		SIGNATURE DATE	MESEN ASSOCIATES, P.C. CONSULTING STRUCTURAL ENGINEERS S40 FR4000 LNR SUFF 10659806FFL2 N 2715 FR400E (703) 886-777+FAC (703) 886-778		osed Moat E If-Closing W	-	Control Walls 0 Custom			VES AND STRATION	THE NATIONAL ARCHIVES ARCHIVES.GOV	ARCHITECT HEERV NITEMATIONAL, INC 1091 44h STREET, NW SUITE 101 WASHINGTON, DC 2005 202 463 8200 PHONE 202 463 8200 PHONE
				1/2"=1'-0"		INATED W/ SCW		TU Q	- #5 VERT.	← 4'-0"×4'-0"×1'-0" FTG W/ 4 - #4 E.M.		, '-O" ,	11N. &"	~ #3 TIES @ 12" O.C.	— 8 - #5 VERT.	4 4 4	≰ COVER =ACTURER



MA PROJECT #: 8022	23, 2008	DRAWN GTM CHECKED BY UAM	SION 04	S-7	SIGNATURE DATE	SIGNATURE DATE	SIGNATURE DATE	APPROVAL:	MESEN ASSOCIATES, P.C. CONSULTING STRUCTURAL ENGINEERS BASE TRADEMES. SURF INFORMATION PHONE (PRO) BEFTY FAX (PRO) BEFTY	Proposed Moat Entry Flood Control Walls Self-Closing Wall SCW-570 Custom	NATIONAL ARCHIVES AND RECORDS ADMINISTRATION	Democracy Starts Here.	THE NATIONAL ARCHIVES ARCHIVES.GOV	ARCHITECT HEERY INTERNATIONAL, INC 1039 14th STREET, INV SUITE 101 WASHINGTON, DC 2005 202 463 8200 PHONE 202 463 8204 FAX
					-				ATIONS	S ELEVATION	CONST.		EXISTING SLAB	

APPENDIX D

CREDENTIALS

William Thomas

Project Scientist

Years experience with other firms: 3 Year started with PSI: 2004

Education

Bachelor of Science in Exercise Science and Health Promotion

Certifications/Registrations/Technical Training

VA Licensed Lead Inspector/Risk Assessor, 2004 DC Licensed Lead Inspector/Risk Assessor, 2004 MD Licensed Lead Inspector/Risk Assessor, 2004 VA Licensed Asbestos Inspector, 2004 DC Licensed Asbestos Inspector, 2004 MD Licensed Asbestos Inspector, 2004 40- Hour HAZWOPER

Affiliations/Memberships

Professional Experience

Mr. Thomas has over 4 years experience in the field of Environmental Science. Mr. Thomas has successfully performed various environmental investigations, including asbestos surveys, lead based paint surveys, Phase I ESAs, mold/indoor air quality and HUD 4128s. He has provided technical oversight during lead based paint remediation and asbestos remediation projects. Mr. Thomas has a diverse project background, having worked on large agricultural projects, commercial and residential properties, and large industrial facilities. Mr. Thomas also has experience in the public health department field. Mr. Thomas has knowledge of Virginia and BOCA building codes and extensive experience in the public setting.

Representative Environmental Assessment Experience

- <u>Tribeca Surplus Property, Suitland, Maryland</u> Project Manager for performance of Phase I Environmental Site Assessment of property in Suitland, Maryland
- <u>Sterling Jewelers, Annapolis, Maryland</u> Project Manager for performance of Phase I Environmental Site Assessment of property in Annapolis, Maryland
- <u>2021 L. Street, Washington, DC</u> Project Manager for performance of two Phase I Environmental Site Assessments of properties in Washington, DC
- <u>Spectrum Foods</u>, <u>Hyattsville</u>, <u>Maryland</u> Project Manager for performance of a Phase I Environmental Site Assessment of a property in Hyattsville, Maryland.
- 5900 & 5902 Seminary Road Alexandria, Virginia Assisted in Phase II and Phase III site assessment of a property in Alexandria, Virginia.

Representative Asbestos and Lead Based Paint Project Experience

- <u>CarMax #7661 Falls Church, Virginia</u> Project manager for asbestos containing materials (ACM) and lead based paint (LBP) surveys for an existing hotel facility in Falls Church, Virginia. Work included assisting with proposal preparation, development of a sampling plan, technical oversight of sampling activities and final report preparation.
- Former Allen Morris Plant Building 1 & 7 Lynchburg, Virginia Project Manager for asbestos containing materials (ACM), polychlorinated biphenyl (PCB) containing items, and mercury containing items at a vacant warehoused facility. Work included proposal preparation, development of a sampling plan, technical oversight of sampling activities, final report preparation.
- <u>Landover Mall Landover, Maryaland</u> Project Manager for asbestos containing materials (ACM), polychlorinated biphenyl (PCB) containing items, and mercury containing items at a vacant warehoused facility. Work included proposal preparation, development of a sampling plan, technical oversight of sampling activities, final report preparation.

Thomas Résumé-Page 2

- <u>Hart Senate Building Washington, DC</u> Project Manager for asbestos containing materials (ACM), and lead based paint (LBP) survey and construction specifications for ACM for a senate building located in Washington, DC. Work included, proposal preparation, development of a sampling plan, technical oversight of sampling activities, final report preparation and ACM specification preparation.
- <u>Various Single Family Homes throughout Virginia, Washington, DC and Maryland</u> Conducted Lead Based Paint Inspections for single family homes throughout the Virginia, Washington, DC and Maryland area. Work included proposal preparation, development of testing plan and final report preparation.
- <u>Various Lead Based Paint Inspections Following HUD Guidelines</u>.- Conducted Lead Based Paint Inspections in Virginia, Washington, DC and Maryland on multifamily dwellings following HUD Guidelines. Work included proposal preparation, development of testing plan and final report preparation following local guidelines along with HUD guidelines.

Representative Indoor Air Quality (IAQ) Project Experience

- <u>Marriot Suites Hotel, Rockville, Maryland</u> Project manager in mold/IAQ investigation, using a moisture meter, visual survey and collection of samples.
- <u>Bealls Grant Apartments Rockville, Maryland</u> Assisted in mold/IAQ investigation, using a moisture meter, particulate meter and a humidity meter and assisted in the collected of samples.