Washington, DC Air Defense Identification Zone Rulemaking

Presented to The Office of Management and Budget

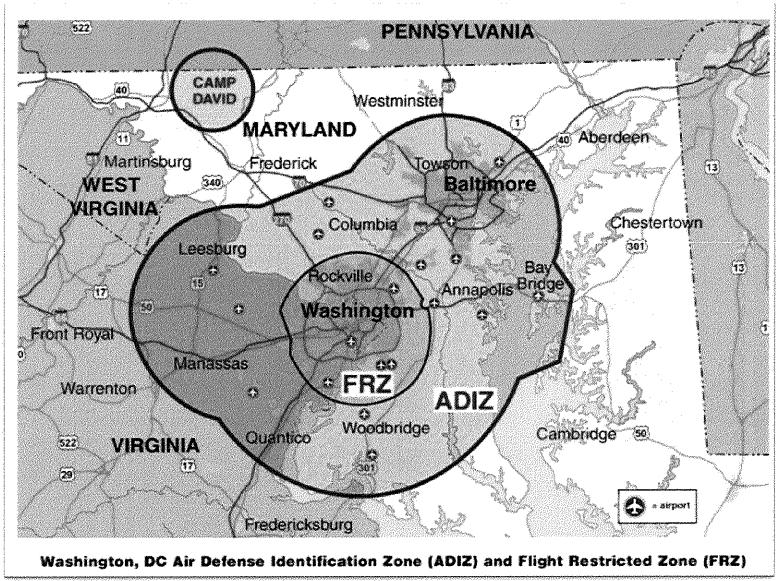
November 10, 2008

Aircraft Owners and Pilots Association (www.aopa.org)

The Issue: ADIZ Established

- → Hastily Imposed Rule via Notice to Airman (NOTAM), restricting access around Washington, DC
 - ➔ Initially established as *temporary* emergency action 2/03
 - → New York initially too, but quickly rescinded
 - → No coordination with airspace users before establishment

Original Size & Shape



Washington ADIZ Rulemaking

- → FAA Published NPRM August 4, 2005
 - → Make the temporary restrictions permanent:
 - → File flight plan, Transmit discrete code, Talk to ATC
 - → More than 22,000 comments opposing
 - → Four Public Meetings hosting 600 pilots, Airport & Business Owners attended

ADIZ Facts

- → ADIZ has imposed significant economic costs on general aviation and has increased the administrative burden on the FAA.
- → Government has never provided a specific, intelligencebased threat assessment to justify the design and specific procedures of the ADIZ.
- → Government has provided no evidence or analysis demonstrating that the ADIZ results in any measurable increase in security.

Most Frequently Used Airports

Maryland:

→ Montgomery County (GAI)

→238 based aircraft and 104,813 operations

→ Martin State (MTN)

+255 based aircraft and 90,136 operations

→ Tipton (FME)

→113 based aircraft and 48,000 operations
Virginia:

→ Manassas (HEF)

→371 based aircraft and 150,000 operations

→ Leesburg (JYO)

→228 based aircraft and 94,350 operations

Aircraft Owners and Pilots Association (www.aopa.org)

The Impact...

- → Operational Requirements Discourage Flying
 - → 16% of ADIZ Stopped Flying
 - ✤ Top Concern Potential Violation of Procedures
- → \$43 Million Annual Loss at ADIZ Airports
- → Pressure on airports to close

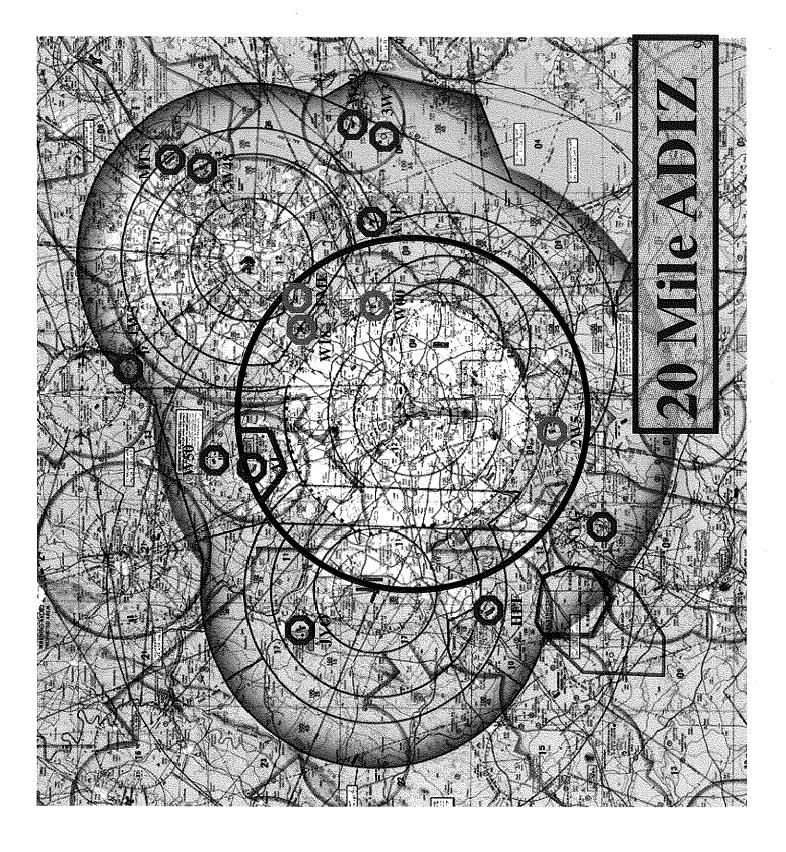
Aircraft Owners and Pilots Association (www.aopa.org)

AOPA Member Recommendations

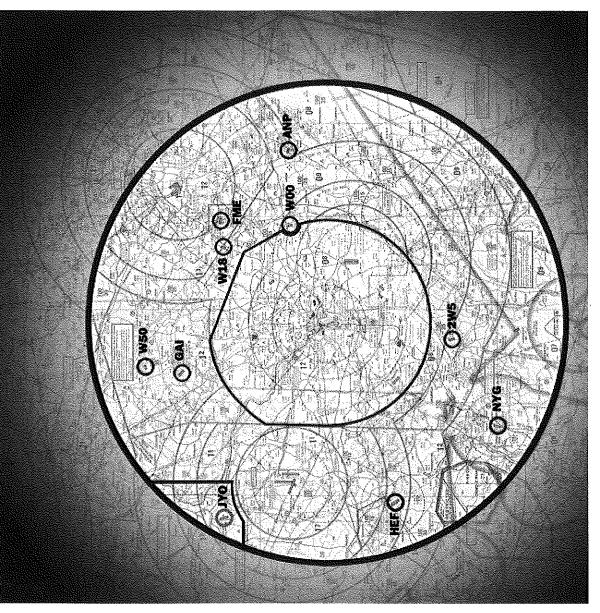
- → Replace ADIZ with National Security Area (NSA)
 - → Maintain 15-nm Flight Restricted Zone around Capitol
 - Activate ADIZ only for High or Severe Threat level

OR

- → Reduce Size of covered area to 20 miles
 - → Eliminates number of airports impacted
- → Eliminate the flight plan requirement
- → ATC procedures and new control tower for Montgomery County Airpark



Current Size & Shape Still **Creates Problems**



Leesburg (JYO) Procedures

- Leesburg code (1227) arriving/departing ADIZ
- Hust comply with published speed limit
- Announce Intentions via radio
- Inter-ADIZ operations require full compliance
- Reduce pilot & controller workload
- → Increases safety



Aircraft Owners and Pilots 11 Association (www.aopa.org)