APPENDIX A

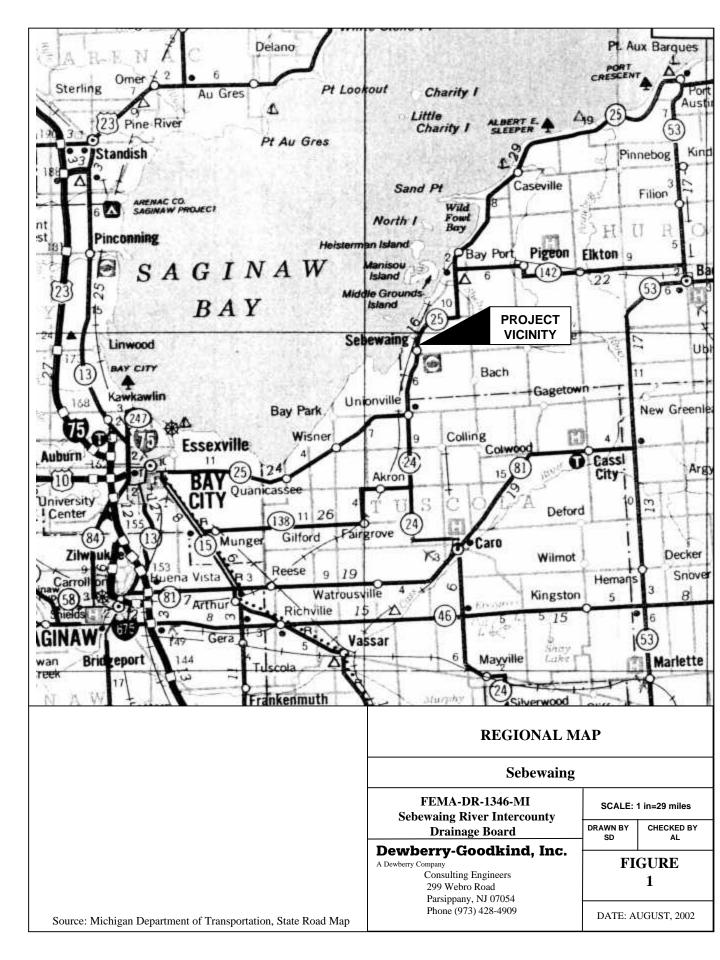
LIST OF FIGURES

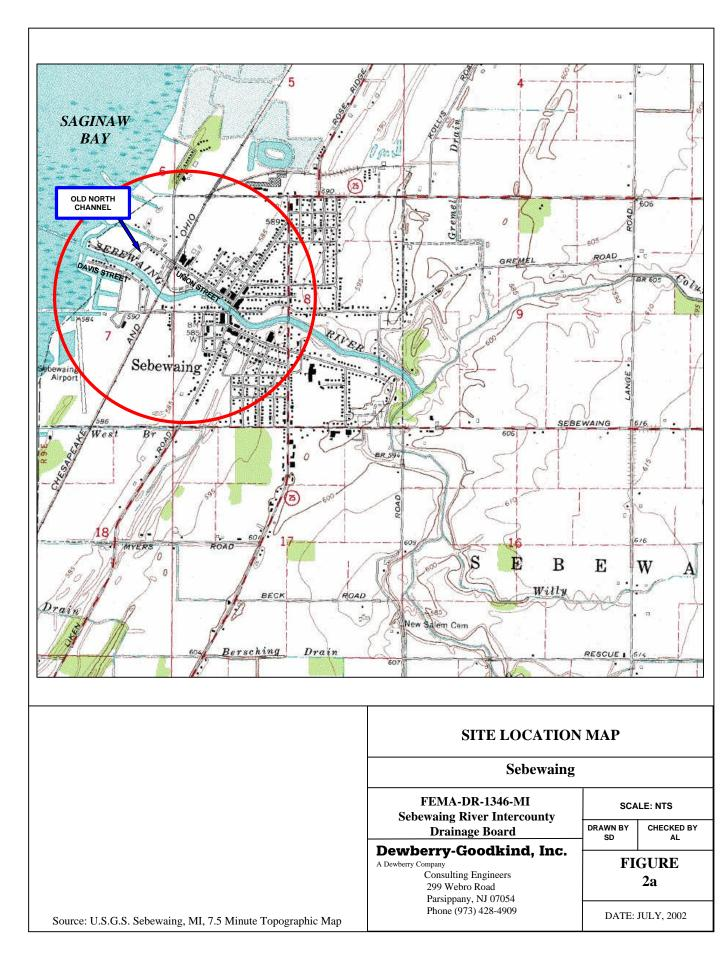
Figure 1	Regional Map
Figure 2a	Site Location Map
Figure 2b	1997 Flooding Limits
Figure 3a	Preliminary Site Plan
Figure 3b	Union Street Bridge Plan
Figure 4	Soil Survey
Figure 5	Flood Insurance Rate Map
Figure 6	National Wetland Inventory Map

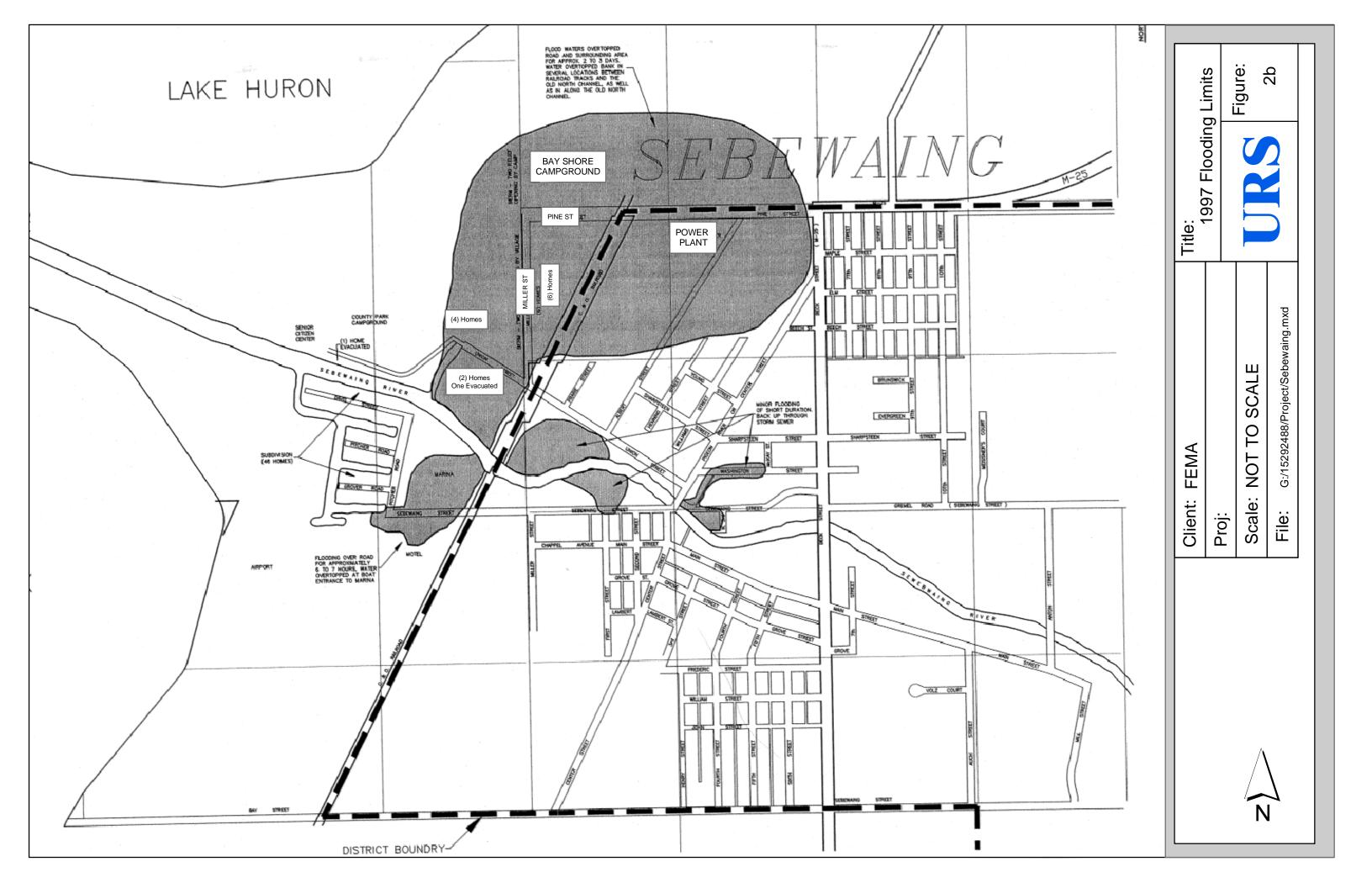


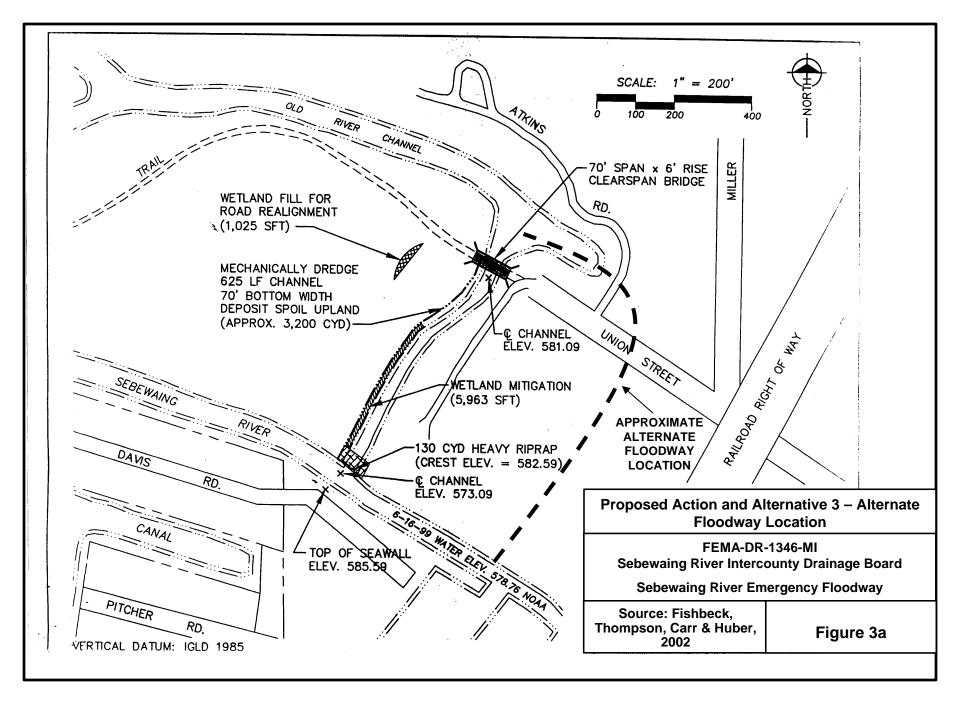
Dewberry-Goodkind, Inc.

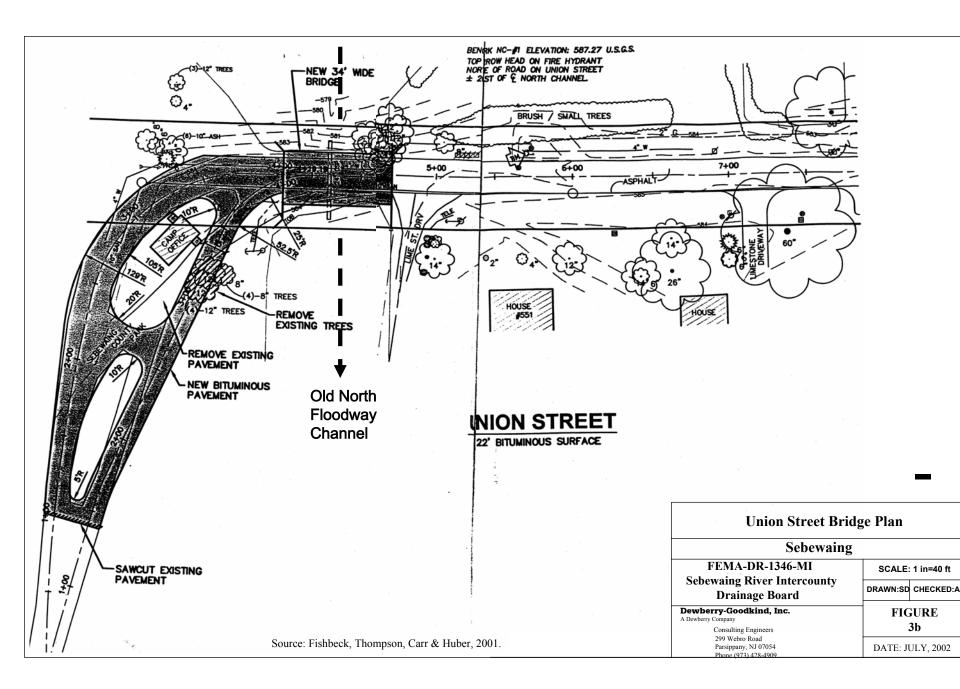
A Dewberry Company

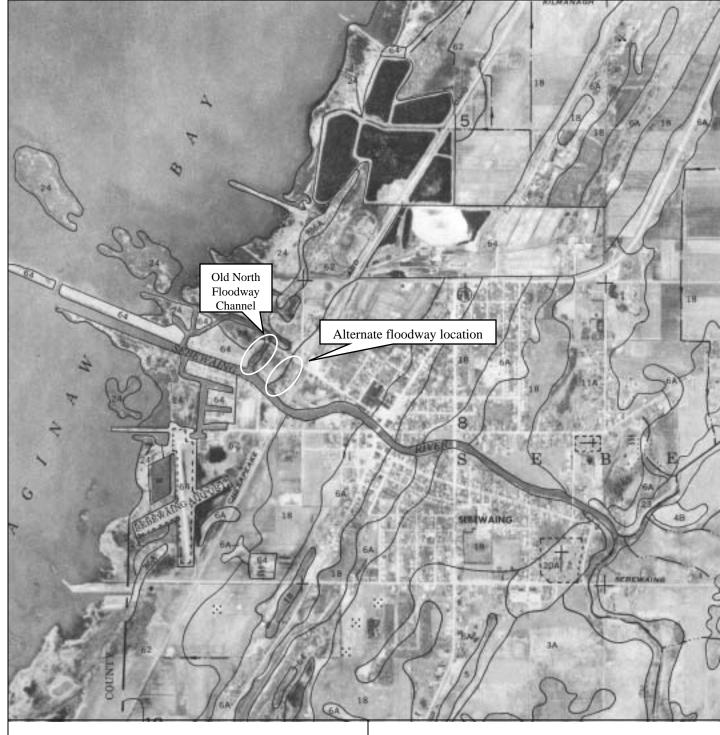












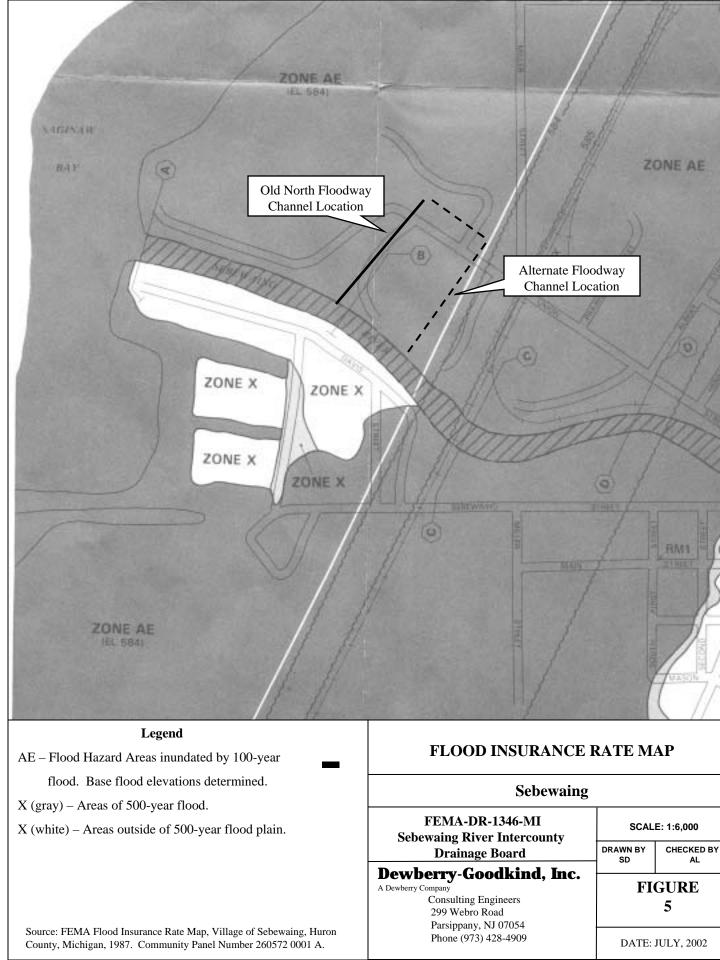
Legend

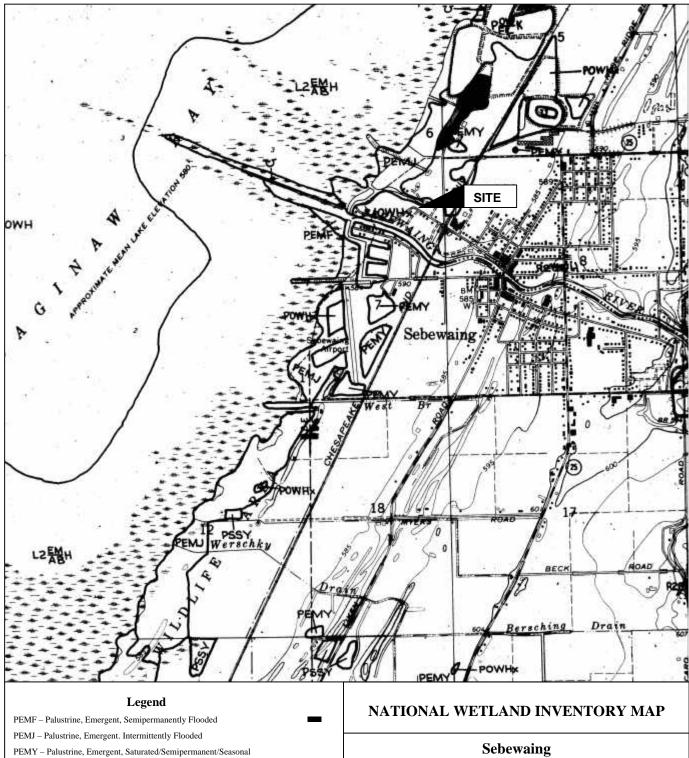
- 18 Tappan Loam
- 24 Aquents and Histosols, ponded
- 62 Essexville loamy sand
- 64 Udipsamments, nearly level

SOIL SURVEY

Sebewaing

FEMA-DR-1346-MI Sebewaing River Intercounty	SCALE: 1:20,000	
Drainage Board	DRAWN BY SD	CHECKED BY AL
Dewberry-Goodkind, Inc. A Dewberry Company Consulting Engineers 299 Webro Road	FIGURE 4	
Parsippany, NJ 07054 Phone (973) 428-4909	DATE:	JULY, 2002





PEMY - Palustrine, Emergent, Saturated/Semipermanent/Seasonal	Sebewaing		
POWHx - Palustrine, Open Water, Permanently Flooded, Excavated	EENAA DD 1247 MI		
PSSY - Palustrine, Scrub-Shrub, Saturated/Semipermanent/Seasonal	FEMA-DR-1346-MI	SCALE: 1:24,000	
L2(EM/AB)H - Lacustrine, Littoral, Emergent and Aquatic Bed, Permanently Flooded	Sebewaing River Intercounty Drainage Board	DRAWN BY SD	CHECKED BY AL
Dewberry-Goodkind, Inc.			
	A Dewberry Company Consulting Engineers 299 Webro Road Parsippany, NJ 07054 Phone (973) 428-4909	FIGURE 6	
Source: National Wetland Inventory Map, Sebewaing, Michigan, 1978.		DATE: AUGUST, 2002	

LIST OF PHOTOGRAPHS

Photograph 1	Residential home near the subject site.
Photograph 2	View of the vacant forested land north of the subject site.
Photograph 3	Existing drainage channel facing south.
Photograph 4	Marsh with Saginaw Bay in the background.
Photograph 5	Site location for Alternative 3 – Alternative Floodway Location, looking south.
Photograph 6	View east from the Union Street Bridge.
Photograph 7	Looking west from the Union Street Bridge.





Photograph 1: Residential home near the subject site.



Photograph 2: View of the vacant forested land north of the subject site.



Photograph 3: Existing drainage channel facing south.





Photograph 4: Marsh with Saginaw Bay in the background.



Photograph 5: Site location for Alternative 3 – Alternative Floodway Location, looking south.



Photograph 6: View east from the Union Street Bridge.





Photograph 7: Looking west from the Union Street Bridge.



To obtain copies of Agency Correspondence, please contact:

Janet Frey URS Group, Inc. 200 Orchard Ridge Drive, Suite 101 Gaithersburg, MD 20878 (301) 258-9780



Federal Emergency Management Agency PUBLIC NOTICE Notice of Availability of the Draft Environmental Assessment for the Sebewaing River Emergency Floodway, Sebewaing River Intercounty Drainage Board, Huron and Tuscola Counties, MI. FEMA-DR-1346-MI.

Interested persons are hereby notified that the Federal Emergency Management Agency (FEMA) is proposing to assist in the funding of flood mitigation measures in the Village of Sebewaing, Michigan. In accordance with the National Environmental Policy Act (NEPA) of 1969 and the implementing regulations of FEMA, an Environmental Assessment (EA) is being prepared to assess the potential impacts of the proposed action on the human and natural environment. This also provides public notice to invite public comments on the proposed project in accordance with Executive Order 11988, Floodplain Management, and Executive Order 11990, Protection of Wetlands. In addition, this notice and the draft EA provide information to the public on potential impacts to historic and cultural resources from the proposed undertaking, as outlined in the National Historic Preservation Act of 1966.

The EA evaluates alternatives that provide for compliance with applicable environmental laws. The alternatives to be evaluated include (1) No Action; (2) Old North Floodway Channel Improvements which would include reestablishment of the Old North Floodway Chanel north of the Sebewaing River, construction of a weir at the channel entrance, and replacement of a culvert at the Union Street channel crossing with a steel truss bridge (Proposed Action), and (3) constructing a new floodway channel to eht east of the Old North Floodway channel.

The draft Environmental Assessment is available for review between October 1 and October 31, 2003, at the locations and times indicated below:

Huron County Road Commission South Hanselman St. Bad Axe, MI 48413 7:00 a.m. to 3:30 p.m., M-F 989-269-6405 ext.103 Village of Sebewaing 108 West Main St. Sebewaing, MI 48759 8:00 a.m. to 5:00 p.m., M-F 989-883-2150

Tuscola County Drain Commissioner's Office 440 N. State Street Caro, MI 48723 8:00 a.m. to 12:00 & 1:00 pm to 4:30 p.m. M-F 989-672-3820

The draft Environmental Assessment is also available for review online at the FEMA website <u>http://www.fema.gov/ehp/docs.shtm</u>. Written comments regarding this environmental action should be received no later than 5 p.m. on October 31, 2003, by Jeanne Millin, Regional Environmental Officer, 536 South Clark, 6th Floor, Chicago, IL 60605-1521, or at Jeanne.Millin@dhs.gov. If no comments are received by the above deadline, the draft EA will be considered final and a Finding of No Significant Impact will be published by FEMA.

The public may request a copy of the final environmental documents from Jeanne Millin, Regional Environmental Officer, 536 South Clark, 6th Floor, Chicago, IL 60605-1521.



E-1

No public comments were received during the public review period.

