

Migratory Bird Conservation Commission



The Migratory Bird Conservation Commission

Sections 2 of the Migratory Bird Conservation Act of February 18, 1929 (Act), as amended, established the Migratory Bird Conservation Commission.

Section 2. A Commission to be known as the Migratory Bird Conservation Commission, consisting of the Secretary of the Interior, as Chairman; the Administrator of the Environmental Protection Agency; the Secretary of Agriculture; two Members of the Senate, to be selected by the President of the Senate; and two Members of the House of Representatives, to be selected by the Speaker, is created and authorized to consider and pass upon any area of land, water, or land and water that may be recommended by the Secretary of the Interior for purchase or rental under this Act and to fix the price or prices at which such area may be purchased or rented; and no purchase or rental shall be made

of any such area until it has been duly approved for purchase or rental by said Commission. Any Member of the House of Representatives who is a member of the Commission, if reelected to the succeeding Congress, may serve on the Commission notwithstanding the expiration of a Congress. Any vacancy on the Commission shall be filled in the same manner as the original appointment. The ranking officer of the branch or department of a State to which is committed the administration of its game laws, or his authorized representative, shall be a member ex officio of said Commission for the purpose of considering and voting on all questions relating to the acquisition, under said sections, of areas in his State. For purposes of said sections, the purchase or rental of any area of land, water, or land and water includes the purchase or rental of any interest in any such area of land, water, or land and water.

Membership

Hon. Gale Norton Secretary of the Interior, Chairman

Hon. Ann M. Veneman Secretary of Agriculture

Hon. Christine Todd-Whitman

Administrator, Environmental

Protection Agency

 $\begin{array}{c} \text{Hon. John B. Breaux} \\ \textit{Senator from Louisiana} \end{array}$

Hon. Thad Cochran Senator from Mississippi

Hon. John D. Dingell
Representative from Michigan

Hon. Curt Weldon
Representative from Pennsylvania

Jeffery M. Donahoe Secretary to the Commission (October, 2001 through June, 2002)

A. Eric Alvarez Acting Secretary to the Commission (July through September 2002)

Telephone: 703/358 1716

Report of the Migratory Bird Conservation Commission for the Fiscal Year 2002

Approvals During Fiscal Year 2002	1
Migratory Bird Conservation Fund	3
Summary of Fiscal Year 2002 MBCF Land Acquisitions	4
New National Wildlife Refuge Boundary Approvals	6
Membership of the Migratory Bird Conservation Commission	12
Map Showing National Migratory Bird Refuge Areas	13
Map Showing Waterfowl Production Areas By County	14
Notes on Tables One and Two	15
Table One—National Migratory Bird Refuge Areas	16
Table Two—Waterfowl Production Areas by State and County	28
North American Wetlands Conservation Fund	33
Table Three—U.S. Wetland Conservation Proposals Approved by the Migratory Bird Conservation Commission for FY 2002	34
Table Four—Canadian Wetlands Conservation Proposals Approved by the Migratory Bird Conservation Commission for FY 2002	36
Table Five—Mexican Conservation Proposals Approved by the Migratory Bird Conservation Commission for FY 2002	37

Front Cover: 2001-2002 Duck Stamp Artwork—Pintail (Painting by Robert Hautman)

Approvals During Fiscal Year 2002

In Fiscal Year 2002, the Migratory Bird Conservation Commission approved the acquisition boundary at one national wildlife refuge. This refuge, totaling 16,437 acres, is the Red River National Wildlife Refuge in Caddo, Desoto, Red River and Natchitoches Parishes, Louisiana. It is authorized by Public Law 106-300 and was established on August 22, 2002, with the acquisition of 3,857 acres. The Commission approved boundary additions, totaling 5,629 acres, to two refuges that were previously approved by the Commission. The Commission also approved the purchase price of 16,228 acres at 16 refuges and reapproved the price for fee lands at one refuge and leases at two refuges totaling 93,459 acres.

Area Approvals—Ne	ew Areas	
State	Area	NewAreaAcres
Louisiana	Red River NWR	16,437
Total		16,437
Area Approvals—Ad	Iditions	
State	Area	Addition Acres
Maryland	Blackwater NWR	500
Texas	Trinity River NWR	5,129
Total		5,629

Approvals During Fiscal Year 2002 (Cont.)

Dries Annyovele		
Price Approvals		
State	Area	Price Approval Acres
Arkansas	Bald Knob NWR	50
Arkansas	Cache River NWR	4,362
California	Lower Klamath NWR	329
California	North Central Valley WMA	119
Georgia	Savannah NWR	126
Louisiana	Red River	1,377
Maryland	Blackwater NWR	500
Mississippi	Tallahatchie NWR	120
New Jersey/New York	Wallkill River NWR	78
North Carolina/Virginia	Mackay Island NWR	20
North Carolina	Roanoke River NWR	3,063
Tennessee	Lower Hatchie NWR	161
Texas	Trinity River NWR	5,179
Virginia	Back Bay NWR	93
Washington	Conboy Lake NWR	331
Wyoming	Cokeville Meadows NWR (lease)	320
Total		16,228
Price Reapprovals		
State	Area	PriceApprovalAcres
Arkansas	Cache River NWR	92,179
Louisiana	Lacassine NWR (lease)	640
Mississippi	Panther Swamp NWR (lease)	640
Total		93,459

The Migratory Bird Conservation Fund

The Migratory Bird Conservation Fund provides the Department of the Interior with monies to acquire migratory bird habitat. There are four major sources of money for the Fund. The most wellknown source is the revenue received from the sale of Migratory Bird Hunting and Conservation Stamps, commonly known as Duck Stamps, as provided for under the Migratory Bird Hunting and Conservation Stamp Act of March 18, 1934, as amended. The other three major sources include appropriations authorized by the Wetlands Loan Act of October 4, 1961, as amended; import duties collected on arms and ammunition; and receipts from the sale of refuge admission permits as provided for in the Emergency Wetlands Resources Act of 1986. The Fund is further supplemented by receipts from the sale of products from refuge lands and rights-of-ways across national wildlife refuges, the disposal of refuge lands, and reverted Federal Aid funds.

Two land acquisition programs are financed from the Migratory Bird Conservation Fund. The first purchases major areas for migratory birds under the authority of the Migratory Bird Conservation Act. Lands acquired through this program are considered and approved by the Migratory Bird

Conservation Commission. The second program acquires small natural wetlands and associated uplands located mainly in the Prairie Pothole Region of the upper Midwest. These lands, known as Waterfowl Production Areas, are acquired under the authority of the Migratory Bird Hunting and Conservation Stamp Act and do not require approval from the Commission.

During Fiscal Year 2002, the Department of the Interior obligated a total of \$19,514,319 for the acquisition of land and interests in land totaling 34,129 acres in major migratory bird conservation areas. An additional \$15,617,007 was obligated for projects in Waterfowl Production Areas totaling 58,156 acres.

A total of \$46,930,082 was available for obligation from the Migratory Bird Conservation Fund during Fiscal Year 2002. Obligations for all Migratory Bird Conservation Fund land acquisition functions during the fiscal year totaled \$46,531,702 (\$715,842 of which were from prior year recoveries). The total obligations equal 99 percent of the available funds.

Summary of FY 2002 MBCF Land Acquisitions

Land Contracted for Purchase or Lease

National Wildlife Refuges:	Purchase	
State	Area	Acres
Arkansas	Bald Knob	50
Arkansas	Cache River	1,677
Arkansas	Overflow	80
California	Grasslands WMA (easements)	580
California	Humbolt Bay	30
California/Oregon	Lower Klamath	329
California	North Central Valley WMA	119
California	North Central Valley WMA (easements)	181
Georgia	Savannah	145
Louisiana	Red River	1,377
Louisiana	Upper Ouachita	1,174
New York	Montezuma	50
Maine	Moosehorn	2,036
Maryland	Blackwater	2,229
Massachusetts	Great Meadows	2
Mississippi	Coldwater River	307
New Jersey	Cape May	119
New Jersey	Edwin B. Forsythe	224
New York/New Jersey	Wallkill River	75
Oklahoma	Little River	460
Tennessee	Lower Hatchie	161
Texas	Laguna Atascosa	6,407
Texas	Trinity River	4,276
Washington	Conboy Lake	331
Total		22,419

State		
	Area	Acres
Colorado	Browns Park	636
Louisiana	Lacassine	640
Louisiana	Upper Ouachita	3,217
Mississippi	Dahomey	260
Mississippi	Panther Swamp	640
Mississippi	St. Catherine Creek	502
Montana	Half Breed Lake	640
Montana	Lost Trail	1,022
Utah	Ouray	3,833
Wyoming	Cokeville Meadows	320
Total		11,710
Waterfowl Production Areas	3	
State	$Types\ of\ Acquisition$	Acres
Iowa	Fee	1,055
Minnesota	Fee	2,379
Minnesota	Easement	4,696
Montana	Fee	881
Montana	Easement	5,172
Nebraska	Fee	163
North Dakota	Fee	639
North Dakota	Easement	6,314
South Dakota	Fee	1,637
South Dakota	Easement	34,867
Wisconsin	Fee	353
Total		58,156
Grand Total		92,285

New National Wildlife Refuge Boundary Approvals

In Fiscal Year 2002, the Migratory Bird Conservation Commission approved the acquisition boundary of one new refuge, the Red River National Wildlife Refuge in Caddo, Bossier, Desoto, Red River and Natchitoches Parishes, Louisiana. The Commission also approved the acquisition boundary of two national wildlife refuges that were previously established: the Blackwater National Wildlife Refuge in Dorchester County, Maryland; and the Trinity River National Wildlife Refuge in Liberty County, Texas.

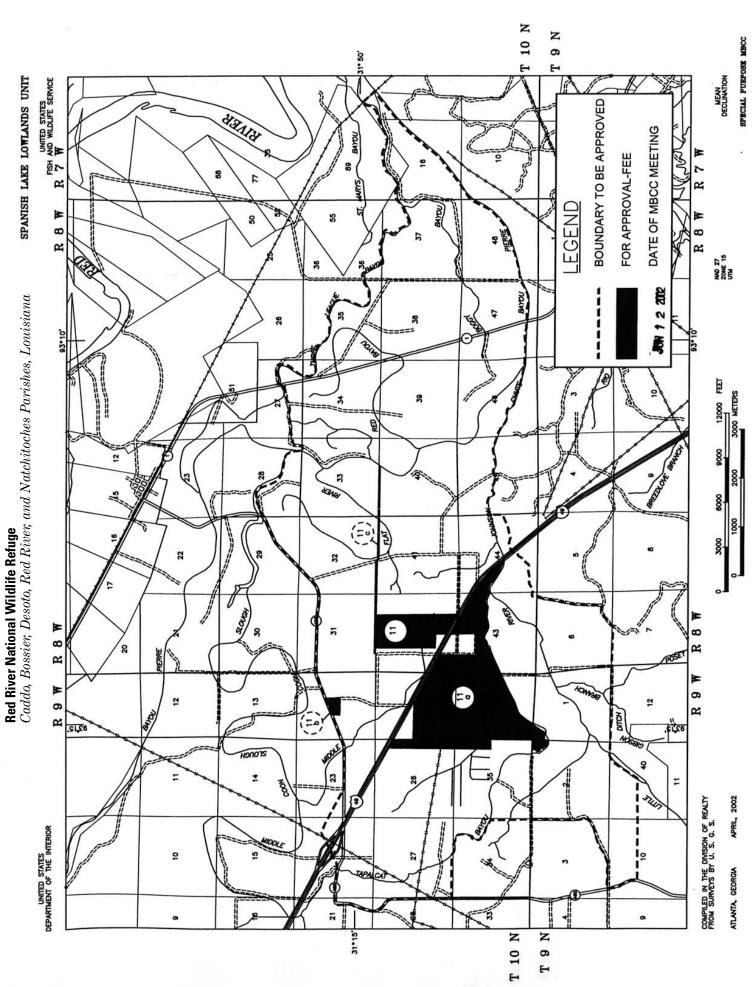
Red River National Wildlife Refuge

Caddo, Bossier, Desoto, Red River, and Natchitoches Parishes, Louisiana

The Red River National Wildlife Refuge was authorized by Public Law 106-300 on October 13, 2000, and was established on August 22, 2002, under the Migratory Bird Conservation Act. The Secretary is authorized to acquire up to 50,000 acres in the project area which is located in northwest Louisiana along a 280-mile stretch of the Red River.

The Red River NWR will provide wintering habitat for mallards, pintails and wood ducks and contribute to the goals of the North American Waterfowl Management Plan. The bottomland hardwood forests of the Red River Valley have been almost totally cleared. Reforestation and restoration of native habitat will benefit a wide array of species. The Red River Valley is part of a major continental migration corridor for migratory birds funneling through the mid continent. The Red River NWR offers recreational, research and education opportunities for students, scientists, bird watchers, hunters and anglers.

The Commission approved the 16,437-acre boundary on June 12, 2002.



New National Wildlife Refuge Boundary Approvals (Cont.)

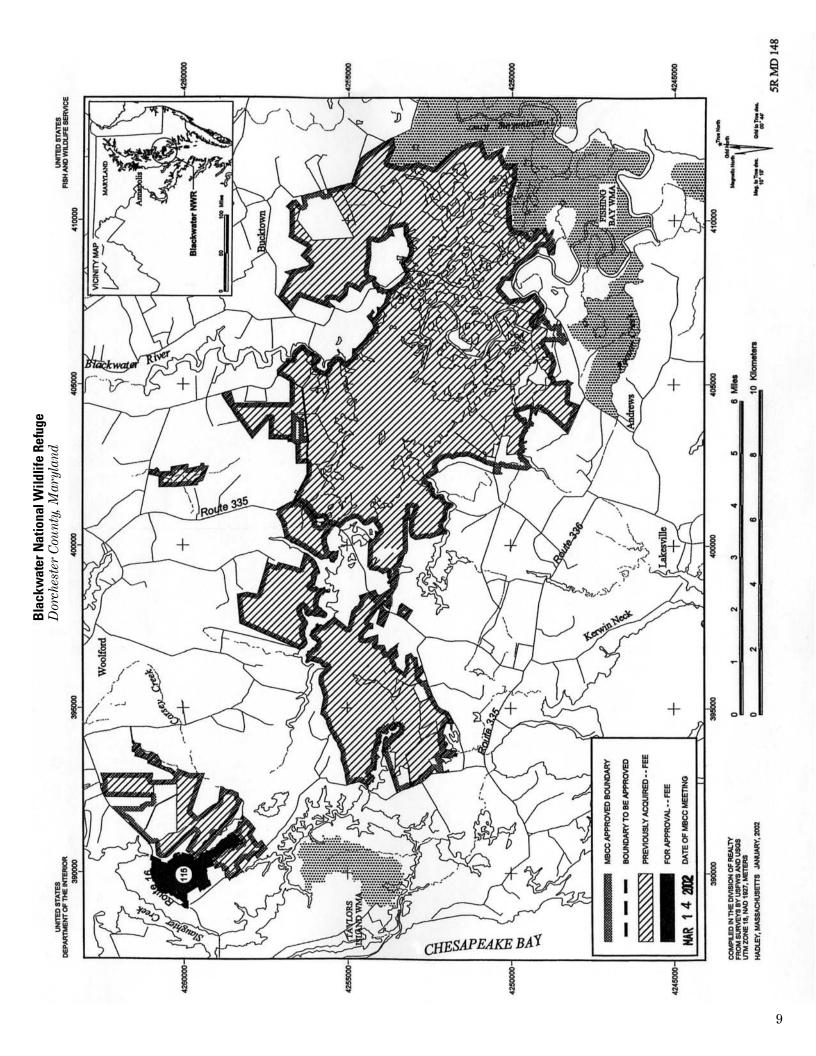
Blackwater National Wildlife Refuge

 $Dorchester\ County,\ Maryland$

The Blackwater National Wildlife Refuge was established in 1932 as a waterfowl sanctuary. Lands were subsequently added through purchases and donations. The area around the Blackwater National Wildlife Refuge is undergoing major land use changes. Timber harvesting and land clearing for agricultural use are reducing the available habitat and degrading preservation of the refuge. The boundary expansion will aid in the preservation of the refuge and protect the highly productive and ecologically diverse wetlands from major environmental alternation and degradation associated with the saltwater intrusion.

The refuge is located approximately 14 miles south of Cambridge, Maryland, in south central Dorchester County. The addition includes approximately 500 acres located just south of Taylors Island Road and has over 500 feet of frontage on Parsons Creek. The area consists mostly of forested wetlands, interspersed with tidal waters, ponds and marsh. It provides nesting habitat for various waterfowl species, including black duck, mallard, blue-winged teal, gadwall and Canada geese. It also provides migration and wintering habitat for other waterfowl, such as pintail, green-winged teal, shovelers, mergansers, and tundra swans. Numerous species of other migratory birds, including the federally threatened bald eagle, songbirds, and webless waterbirds also utilize this area for nesting, roosting and foraging.

The Commission approved the 500 acre refuge boundary on March 14, 2002.



New National Wildlife Refuge Boundary Approvals (Cont.)

Trinity River National Wildlife Refuge Liberty County, Texas

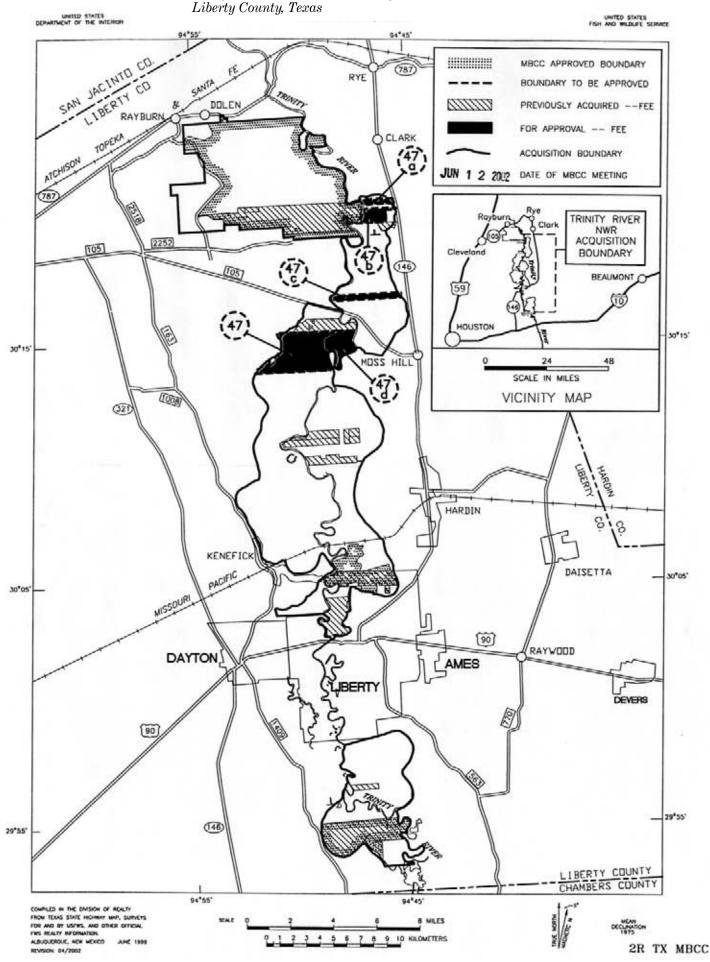
The Trinity River National Wildlife Refuge was established on January 3, 1994, with the purchase of 4,400 acres of bottomland hardwood and associated habitats using Land and Water Conservation Fund appropriations. On June 14, 1994, the Migratory Bird Conservation Commission approved the initial MBCC boundary for the refuge, encompassing 20,110 acres. Since 1994, the MBCC boundary was expanded to include another 4,325 acres.

The refuge is located in Liberty County, Texas, about 45 miles northeast of Houston. It was created to protect remnant bottomland hardwood forests and associated wetland habitats for migrating, wintering, and breeding waterfowl. It currently represents one of the few remaining high-quality areas for

waterfowl in east Texas. The high variety of wetlands on the project area provide important foraging and/or roosting habitat for the wood duck, mallard, gadwall, widgeon, green and blue-winged teal, lesser scaup and mottled ducks. The mature cavity trees dispersed throughout the area also provide important nesting habitat for wood ducks and black-bellied whistling ducks. Large colonial waterbird rookeries are abundant in the many swamps, sloughs and oxbow lakes found here. The expanded boundary allows for the acquisition of tracts in the Tanner Bayou and Capers Ridge Focus Areas of the Lower Trinity River Floodplain Stewardship Program as well as the Texas Bottomland Hardwood Initiative, a component of the Lower Mississippi Valley Joint Venture.

The Commission approved the 5,129-acre addition to the refuge boundary on June 12, 2002.

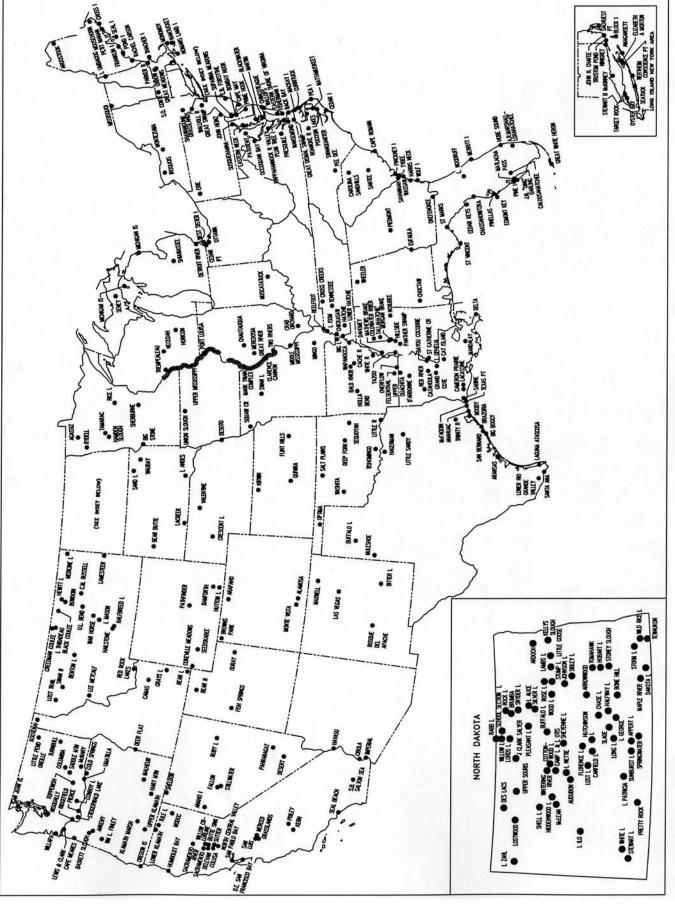
Trinity River National Wildlife Refuge

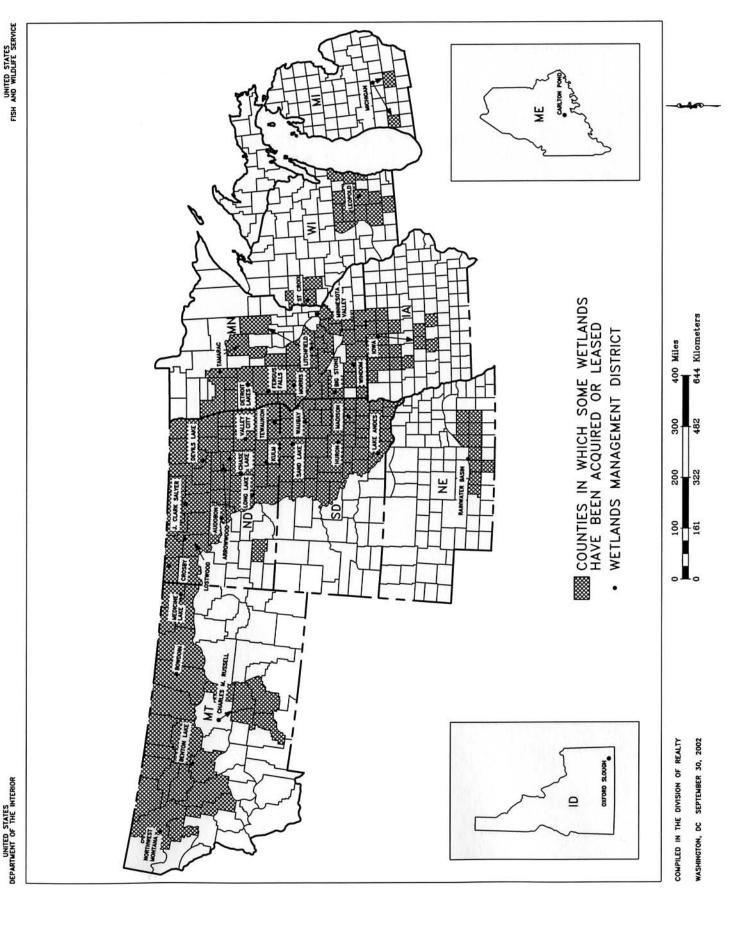


of the interior	Agriculture2	Commerce	Transportations	Protection Agency3		Senate			House		Come	to the Commission
Ray L. Wilbur	Arthur M. Hyde	Robert P. Lamont			Horry B. Howes	Peter	Peter Norbeck	Sam D. McRe	ynolds Ern	Sam D. McReynolds Ernest R. Ackerman	n Rudolph Dieffenbach	ieffenbach
		Roy D. Chapin										
L. Ickes	Henry A. Wallace	Daniel C. Roper			Key Pittman			•	₹.~	Roy O. Woodruff	_	
	•	•						• •	ō	nester C. Bolton		
		• •				Charles	Charles McNare	٠.	3	. Molfandan		
	• •	Horry Honkins							•			
		- C			•			John J. Coc	Cochran	•0		
	Claude R. Wickard	Jessie H. Jones			George L. Radcliffe			• • •		• •		
	•					>	cont		•	Wolfer F Brahm		
Julius A. Krud	Clinton P. Anderson	Henry A. Wallace					C. Wayland Brooks	٠.				
		W. Averell Harriman			A. Willis Robertson			Frank M. Karsten	rsten	•		
	Chanes r. Brannan	Charles W. Sawyer				Rowmond	F Boldwin				Arthur 1	Arthur A. Riemer
Oscar L. Chapman						>	Vacant					
	• !	•				HUOP	. Bricker	•	Ā	August H. Andresen	-	
Douglas McKay	Ezra Taft Benson	Sinclair Weeks								• •		
Frad & Santon				-	Thomas C. Hennings, Jr.	Ę.		• •				
. 3601001		•									Albert J.	Rissman
		I ewie 1 Strauge					•	٠.		Leon H. Gavin		
		Frederick H. Meuller				Roman	L. Hruska	•		•		
Stewart L. Udall	Orville L. Freeman	Luther H. Hodges			Lee Metcalf			٠.				
		• •								• :		
	• •	John T. Connor						•	3	George A. Goodling Silvio O. Conte		F. G. Spoden, Jr.
		Alexander R. Trowbridge								٠.		
Walter J. Hickel	Cifford M. Hordin		Alan S. Boyd			7			-	٠.		
					Joseph D. Tydings		- Delimon	John D. Ungel	ilabi	•		
Rogers C. B. Morton	Earl L. Butz		•		Lee Metcalf						Walter R.	Walter R. McAllester
			Claude S. Brinegar							• •		
Hathaway			William T. Coleman		Quentin N. Burdick					•		
Cecil D. Andrus	Bob Bergland		Brook Adams		Flovd K. Hoskell							
			Neil Colldachmidt									
	•		ייים מוספרווים וופני		DONIG T. LINO			•		•		
James G. Watt	James R. Block		Drew Lewis			Thod	Thad Cochran					
. 0			Elizabeth H. Dole									
Donald P. Hodel	•		•		•			•		•		
	Richard Lyng										William	William F. Hartwig
· I	· · ·		James Burnley IV		•							
יייייייייייייייייייייייייייייייייייייי	מוסאנסוו בחוופו		Samuel A. Skinner	William K. Reilly	•			•				
	Edward R. Madigan								ž	Richard T. Schulze		
Bruce Bobbitt	Mike Espy			Carol M. Browner				•)		Curt Weldon		Geoffrey L. Haskett
	Daniel R. Glickman										Laffan, V	Donohos
					John B. Bredux					•	Nellely N	veriety m. condition
				• :	•							
								٠.				
Gale Norton	Ann M. Veneman		5	Christine Todd-Whitman				. 1				201
					-							

UNITED STATES FISH AND WILDLIFE SERVICE

UNITED STATES
DEPARTMENT OF THE INTERIOR





Notes on Tables One and Two

The information contained in this report includes those acquisitions and dispositions of land and interests therein that are purchased with Migratory Bird Conservation Fund monies or acquired under the authority of the Migratory Bird Conservation Act. It also includes other migratory bird areas such as those that are transferred to the Fish and Wildlife Service under the authority of Public Law 80-537 to carry out a migratory bird management program (these will appear on Table 1).

In an ongoing effort to improve data quality, the figures in Tables One and Two may show minor changes from previous annual reports. Lands in which the Service previously acquired a less-thanfee interest (leases and easements) may be purchased in fee during the year, and the number of easement or lease acres will show a decrease and the number of purchased acres an increase. The acreage appearing in the Approvals and Summary of Land Acquisitions sections of this report will not appear in Tables One or Two until after the tracts are acquired and the funds are actually expended. Also, a newly approved refuge will not appear on Table One until the tracts are acquired.

For information on all lands and interests under U.S. Fish and Wildlife Service control, refer to the "Annual Report of Lands Under Control of the U.S. Fish and Wildlife Service." This report can be obtained from the U.S. Fish and Wildlife Service Division of Realty at http://realty.fws.gov or by calling 703/358 1713.

ANNUAL REPORT OF THE REGRATORY BLIFD CONSERVATION CONSESSION

TABLE DE

MITICINAL RECONTORY BERG AREAS IN THE CONTERNENCIA UNITED STATES

	8	-	FISCAL YEAR HE	or management			HBC	TIVE TOTALS AT EN		F-2007-2-00-0-7-1	T
STATE AND UNIT		PURC	ASED	EASEMENT	OR LEASE	PURCH		EASDIENT (TO I FASE	ALL OTHER	TOTAL
		ACRES	COST	ACRES	COST	ACRES	COST	ACRES	COST	ACRES	ACRES
WARNIN .											
CHOCKAN		0.00	0.00	0.00	0.00	0.00	0.00	0.00	0.00	4,218.00	4,218.0
DEALA	m	0.00	0.00	0.00	0.00	0.00	0.00	0.00	0.00	7,953.19	7,958.1
FSA INTEREST AL		0.00	0.00	0.00	0.00	0.00	0.00	0.00	0.00	742.69	742.6
WELD		0.00	0.00	0.00	0.00	50.70	0.00	0.00	0.00	34,379.96	34,430.6
TOTAL	3	0.00	0.00	0.00	0.00	50.70	0.00	0.00	0.00	47,285.84	47,344.5
W125W											
CIROLA	(Z)	0.00	0.00	0.00	0.00	0.00	0.00	0.00	0.00	8,606.04	8,606.0
HAWASU	(2)	0.00	0.00	0.00	0.00	0.00	0.00	0.00	0.00	30,279.62	30,279.8
DPRIAL	(5)	0.00	0.00	0.00	0.00	0.00	0.00	0.00	0.00	17,809.76	17,809.7
TOTAL	3	0.00	0.00	0.00	0.00	0.00	0.00	0.00	0.00	56,695.62	56,695.6
MEMISAS											
BALD IDEB		0.00	0.00	0.00	0.00	4,486.00	2,954,000.00	0.00	0.00	10,273.95	14,759.9
BIG LAKE		0.00	0.00	0.00	0.00	467.20	25,654.69	.5	2.00	10,568.65	11,056.1
CACHE RIVER		860.00	1,144,000.00	0.00	0.00	40,870.36	32,453,101.92	0.00	0.00	16,088.87	56,959.2
FELSENTIAL.		0.00	0.00	0.00	0.00	0.00	0.00	0.00	0.00	64,902.14	64,902.14
FSA IMTEREST AR		0.00	0.00	0.00	0.00	0.00	0.00	0.00	0.00	3,458.67	3,458.6
HOLLA BEND	- 1	0.00	0.00	0.00	0.00	690.45	336,905.00	0.00	5,175.00	5,608.58	6,299.0
OVERFLOW		0.00	0.00	0.00	0.00	12,962.89	10,300,520.50	0.00	0.00	0.00	12,962.8
WANGCA	- 1	0.00	0.00	0.00	0.00	5,484.17	1,351,416.00	0.00	0.00	0.00	5,484.17
WHITE RIVER		47.48	750,000.00	0.00	0.00	10,145.68	5,284,645.37	413.22	22.00	147,895.87	158,414.77
TOTAL	8	1,352.43	1,894,000.00	0.00	0.00	75,106.70	52,656,241.48	413.47	5,199.00	258,756.73	334,276.9
DALIFORNIA	- 1				1						
BUTTE SINK	- 1	0.00	0.00	0.00	0.00	514.98	1,650,700.00	10,310.64	12,816,903.00	217.86	11,043.50
CIBOLA	(3) ·	0.00	0.00	0.00	0.00	0.00	0.00	0.00	0.00	4,246.52	4,246.5
COLUSA		0.00	0.00	0.00	0.00	2,384.74	107,313.30	0.00	0.00	1,655.24	4,059.9
DELEVAN		0.00	0.00	0.00	0.00	5,7%.54	2,345,739.00	0.00	175,000.00	0.00	5,796.5
DON EDWARDS SAN FRAM. BAY		0.00	0.00	0.00	0.00	0.00	0.00	0.00	0.00	22,599.74	22,389.7
FSA INTEREST CA		0.00	0.00	0.00	0.00	0.00	0.00	0.00	0.00	80.00	80.00
GHSSLANDS	200.00	0.00	0.00	189.00	132,300.00	5,172.88	5,396,896.00	07,479.07	29,321,666.00	7,891.97	80,543.90
HAWASU	(5) •	0.00	0.00	0.00	0.00	0.00	0.00	0.00	0.00	7,255.34	7,25.3
HUMBOLDT BAY		0.00	0.00	0.00	0.00	2,425.40	5,099,410.00	0.00	0.00	486.32	2,911.77
IPPRIAL	(3) •	0.00	0.00	0.00	0.00	0.00	0.00	0.00	0.00	7,958.19	7,958.19
KERN	- 1	0.00	0.00	0.00	0.00	10,543.86	579,912.00	0.00	0.00	74.31	10,618.17
KINNTH FEMALE	(4)	329.00	395,000.00	0.00	0.00	4,530.53	3,390,125.00	0.00	0.00	39,763.61	44,294.14
MERCED		0.00	0.00	0.00	0.00	3,803.82	2,180,000.00	0.00	0.00	1.76	3,805.5
HOOOC		0.00	0.00	0.00	0.00	5,399.58	1,077,684.19	0.00	0.00	1,661.65	7,021.2
HORTH CENTRAL VALLEY		119.30	417,500.00	0.00	0.00	586.63	1,565,531.00	6,430.45	9,426,390.00	113.31	7,130.3
PEXLEY		0.00	0.00	0.00	0.00	0.00	0.00	0.00	0.00	6,389.15	6,389.1
SACHAHOITO		0.00	0.00	0.00	0.00	10,775.61	150,498.00	0.00	0.00	7.75	10,788.3
SACHWENTO RIVER		0.00	0.00	0.00	0.00	0.00	0.00	0.00	0.00	17,530.30	17,530.30
SAN LUITS	- 1	0.00	0.00	0.00	0.00	7,422.41	2,171,055.00	708.00	2,254,000.00	14,768.00	22,895.41
SAN PABLO BAY		0.00	0.00	0.00	0.00	248.00	243,400.00	0.00	0.00	12,941.72	13,189.7
SEAL BEACH	- 1	0.00	0.00	0.00	0.00	0.00	0.00	0.00	0.00	910.71	910.7
SOMY BOND SALTON SEA		0.00	0.00	0.00	0.00	9,342.14	294,461.80	657.00	1,089.27	27,679.75	37,658.8
SUTTER		0.00	0.00	0.00	0.00	2,590.16	291,281.80	0.00	3,850.00	0.00	2,590.16
TULE LAKE	- 1	0.00	0.00	0.00	0.00	0.00	0.00	0.00	0.00	39,116.58	39,116.5

Annual report of the highatory biro conservation consission highatory biro conservation fund acquisitions

TABLE ONE

MATIONAL KIGRATORY BIRD AREAS IN THE CONTERMINOUS UNITED STATES

	ŀ		FISCAL YEAR HE				HEC	f .			
STATE AND UNIT	- 1	PURO	ASED	EASSHORT	OR LEASE	PURGV		EASEMENT C	R LEASE	ALL OTHER	TOTAL
	- 1	ACRES	COST	ACRES	COST	ACRES	COST	ACRES	COST	ACRES	ACRES
ALIFORNIA											
VILLOV CREEK-LURLINE		0.00	0.00	0.00	0.00	0.00	0.00	5,467.50	6,686,653.00	0.00	5,467.5
TOTAL	21	448.30	812,500.00	189.00	132,300.00	71,495.28	26,543,955.09	91,027.66	60,715,581.27	213,121.74	375,644.6
0109400					C-01/47/5000						
		611.29	191,000.00	-611.29	0.00	10,266.42	1 500 /47 14	0.00	24,055.90	902.69	11,169.1
ALAKSA	- 1		2000		7233		1,990,463.16	4331	300 3000 331	25,000,0	
ARANO		0.00	0.00	0.00	0.00	17,811.33	4,798,286.00	0.00	35,359.66	5,432.54	25,243.6
BROAK PARK		0.00	0.00	0.00	1,690.70	5,275.68	614,976.00	1,305.42	63,046.66	6,874.25	13,455.3
FSA INTEREST CO HONTE VISTA	•	0.00	0.00	0.00	0.00	0.00 13,950.66	0.00 2,241,750.00	0.00	0.00	296.00 865.33	296.0 14,833.9
							20 30 11				
TOTAL	4	611.29	191,000.00	(611.29)	1,690.70	47,304.04	9,245,475.16	1,305.42	122,442.22	14,386.81	62,998.2
DHECTION	- 1		N N				1				
STBART B. HOXIMEY		0.00	0.00	0.00	0.00	361.24	2,263,560.00	0.00	0.00	511.10	872.3
TOTAL	1	0.00	0.00	0.00	0.00	361.24	2,263,560.00	0.00	0.00	511.10	872.3
ELAME											
BOHEAY HOOK		0.00	0.00	0.00	0.00	15,278.48	1,619,266.60	80.00	2.00	699.28	16,057.7
FSA INTEREST DE		0.00	0.00	0.00	0.00	0.00	0.00	0.00	0.00	2.60	2.0
PRIHE HOOK	00000	0.00	0.00	0.00	0.00	8,276.67	3,620,268.16	95.49	5,346.20	1,695.95	10,066.0
TOTAL	2	0.00	0.00	0.00	0.00	25,555.15	5,289,556.76	175.49	5,348.20	2,395.81	26,126.4
FLORIDA											
ARTHUR R. HARSHALL		0.00	0.00	0.00	0.00	2,549.77	118,511.97	0.00	0.00	143,257.60	145,787.3
CALOOSAVATOREE		0.00	0.00	0.00	0.00	0.00	0.00	0.00	0.00	40.00	40.0
CEDAR KEYS		0.00	0.00	0.00	0.00	0.00	0.00	0.00	0.00	891.15	891.1
OWSSAHOUTTZKA		0.00	0.00	0.00	0.00	22,556.82	267,529.26	0.00	0.00	8,286.09	30,842.9
EGPONT KEY	6000	0.00	0.00	0.00	0.00	0.00	0.00	0.00	0.00	328.30	328.3
FSA INTEREST FL		0.00	0.00	0.00	0.00	0.00	0.00	0.00	0.00	3,125.55	3,125.
CREAT WHITE HERON		0.00	0.00	0.00	0.00	1,326.54	906, 195.00	0.00	0.00	191,461.09	192,787.6
HORE SONO	- 1	0.00	0.00	0.00	0.00	0.00	0.00	0.00	0.00	1,055.72	1,055.7
J. N. DING DARLING	- 1	0.00	0.00	0.00	0.00	541.98	372,370.00	0.00	0.00	5,846.30	6,388.
LAKE WOODRUFF		0.00	0.00	0.00	0.00	18,413.39	1,340,310.75	0.00	0.00	3,145.63	21,559.0
HATLACIA PASS		0.00	0.00	0.00	0.00	0.00	0.00	0.00	0.00	392.64	392.6
HERRITT ISLAND	- 1	0.00	0.00	0.00	0.00	0.00	0.00	0.00	0.00	139, 189.40	139, 189.
OKEFBOKEE	(1)	0.00	0.00	0.00	0.00	0.00	0.00	0.00	0.00	3,724.48	3,724.
PINE ISLAND		0.00	0.00	0.00	0.00	0.00	0.00	0.00	0.00	602.24	602.
PINELLAS		0.00	0.00	0.00	0.00	0.00	0.00	0.00	0.00	394.35	394.3
ST. MARS		0.00	0.00	0.00	0.00	30,985.17	102,311.61	116.72	0.00	31,246.29	62,348.
ST. VINCENT		0.00	0.00	0.00	0.00	12,358.20	2,035,000.00	0.00	0.00	131.73	12,489.5
TOTAL	16	0.00	0.00	0.00	0.00	88,731.87	5,142,228.59	116.72	0.00	583,074.54	621,925.
REPREIA											
BFALA	(5) •	0.00	0.00	0.00	0.00	0.00	0.00	0.00	0.00	3,251.00	3,281.0
FSA INTEREST GA		0.00	0.00	0.00	0.00	0.00	0.00	0.00	0.00	4,795.57	4,795.
HARLIS NECK		0.00	0.00	0.00	0.00	0.00	0.00	0.00	0.00	2,825.92	2,825.
OZFBOXE	(6) •	0.00	0.00	0.00	0.00	345,208.94	867,518.12	0.00	0.00	46,195.05	391,401.
PIEDONT	***	0.00	0.00	0.00	0.00	473.97	4,000.00	0.00	0.00	34,495.01	34,966.
SAVANNAI	m	0.00	0.00	0.00	0.00	8,027.84	1,705,352.40	0.00	0.00	5,295.64	13,325.
	- 100 C	9.7000									

ANNUAL REPORT OF THE HIGHATORY BIRD CONSERVATION CONSISSION HIGHATORY BIRD CONSERVATION FUND ACQUISITIONS

TABLE ONE

NATIONAL HIGHATORY BIRD AREAS IN THE CONTERMINOUS UNITED STATES

	- 1		FISCAL YEAR HEX	F ACQUISITION			CHLATT	IVE TOTALS AT END	OF FISCAL YEAR	- 20	
STATE AND UNIT		PURCH	ASED	EASEMENT O	R LEASE		HECF	•		ALL OTHER	TOTAL
			0.000	- NAVETER	WEEDS .	PUROV		EASEMENT O		ACRES	ACRES
	_	ACRES	COST	ACRES	COST	ACHES	COST	ACRES	COST	92/(27.17	100000
GEORGIA											
VOLF ISLAND		0.00	0.00	0.00	0.00	4,587.82	120,813.52	0.00	0.00	588.00	5,125.8
TOTAL	5	0.00	0.00	0.00	0.00	558, 298. 57	2,757,484.04	0.00	0.00	107,440.06	465,738.6
IDMO											
BEAR LAKE		0.00	0.00	0.00	0.00	626.57	212,279.30	00	1.00	17,459.01	18,085.5
CNMS		0.00	0.00	0.00	0.00	10,438.46	202,700.84	0.00	0.00	139.88	10,578.3
DEER FLAT	(4)	0.00	0.00	0.00	0.00	242.89	26,415.50	0.00	0.00	11,022.50	11,265.3
FSA INTEREST ID		0.00	0.00	0.00	0.00	0.00	0.00	0.00	0.00	1,110.60	1,110.6
GNAYS LAKE		148.90	205,000.00	0.00	0.00	3,485.18	1,539,000.00	32.49	4,518.30	16,049.41	19,565.0
ECLENT.		0.00	0.00	0.00	0.00	2,774.15	708,100.00	0.00	0.00	.14	2,774.2
TOTAL.	5	148.90	205,000.00	0.00	0.00	17,565.25	2,488,495.64	32.49	4,519.30	45,781.54	63,379.2
ILLINOIS											
OHUTALDIA		0.00	0.00	0.00	0.00	4.54	2,525.38	0.00	0.00	6,401.05	6,445.5
CHAS CROWNO		0.00	0.00	0.00	0.00	227.76	402,780.00	0.00	0.00	43,660.76	43,886.5
FSA IMTEREST IL		0.00	0.00	0.00	0.00	0.00	0.00	0.00	0.00	535.40	335.4
GREAT RIVER	(8)	0.00	0.00	0.00	0.00	1,559.87	353,202.72	0.00	0.00	5,550.76	7,110.6
MEREDOSTA	_	0.00	0.00	0.00	0.00	0.00	0.00	0.00	0.00	3,400.80	3,400.8
NECOLE HISSISSIPPI RIVER	(8)	0.00	0.00	0.00	0.00	0.00	0.00	0.00	0.00	2,287.58	2,257.5
PORT LOUISA	(19)	0.00	0.00	0.00	0.00	0.00	0.00	0.00	0.00	1,470.89	1,470.8
TAO RIVERS	(8)	0.00	0.00	0.00	0.00	796.17	346,943.75	0.00	0.00	7,257.05	8,055.2
TOTAL	7	0.00	0.00	0.00	0.00	2,628.34	1,105,451.85	0.00	0.00	70,294.20	72,922.5
INCLAVA											
FSA INTEREST IN		0.00	0.00	0.00	0.00	0.00	0.00	0.00	0.00	219.05	219.0
HUBOATATUCK		0.00	0.00	0.00	0.00	7,713.55	3,582,887.72	0.00	0.00	86.69	7,802.2
TOTAL	,	0.00	0.00	0.00	0.00	7,713.53	3,562,667.72	0.00	0.00	307.72	8,021.2
IOA.											
DESOTO	(10)	0.00	0.00	0.00	0.00	3,444.79	639,117.53	0.00	0.00	57.98	3,502.77
PORT LOUISA	(11)*	0.00	0.00	0.00	0.00	47.50	16,000.00	0.00	0.00	22,575.87	22,625.5
UNION SLOUGH		0.00	0.00	0.00	0.00	2,845.24	210,407.69	70.70	606.00	0.00	2,915.9
TOTAL	2	0.00	0.00	0.00	0.00	6,337.58	865,525.22	70.70	608.00	22,633.85	29,042.0
KANSAS											
FLINT HILLS		0.00	0.00	0.00	0.00	0.00	0.00	0.00	0.00	18,465.36	18,463.3
PSA IMPREST IS		0.00	0.00	0.00	0.00	0.00	0.00	0.00	0.00	116.50	116.9
KIRMIN		0.00	0.00	0.00	0.00	0.00	0.00	0.00	0.00	10,778.00	10,778.00
QUIVINA		0.00	0.00	0.00	0.00	21,820.10	2,099,258.00	0.00	0.00	199.20	22,019.3
TOTAL	3	0.00	0.00	0.00	0.00	21,820.10	2,059,258.00	0.00	0.00	29,557.06	51,377.10
KENTUCKY											
REEL FOOT	(14)	0.00	0.00	0.00	0.00	2,039.64	418,450.15	0.00	0.00	0.00	2,039.6
TOTAL	1	0.00	0.00	0.00	0.00	2,039.64	418,450.15	0.00	0.00	0.00	2,039.6
LOUISIANA											
BAYOU COCCOCREE		0.00	0.00	0.00	0.00	3,368.60	2,016,578.00	0.00	0.00	9,804.91	13,168.5
CAMERON PRAIRIE		0.00	0.00	0.00	0.00	9,621.30	5,090,650.00	0.00	0.00	0.00	9,621.3
	- 1	0.00	0.00	0.00	9666	632.00		1000	1907	19-20-000	2,354.9

ANNUAL REPORT OF THE HIGHATORY BIRD CONSERVATION CONFISSION HIGHATORY BIRD CONSERVATION FUND ACQUISITIONS

TABLE ONE

MATIONAL HIGHATORY BIRD AREAS IN THE CONTENDINGS UNITED STATES

	\neg		FISCAL YEAR HEX	F ACQUESITION			CHUAT	TVE TOTALS AT EXC	OF FISCAL YEAR		
STATE AND UNIT		PURCH	USED.	EASEMENT O	OR LEASE		ж			ALL OTHER	TOTAL
	-	ACRES	COST	ACRES	COST	ACRES	03ED 00GT	EASEMENT C	R LEASE COST	ACRES	ADES
	-	NAS	USI	AJES	U.Si	AUC .	usi	N.E.	usi		
CUISTANA	- 1)		
CATAHOLLA	- 1	0.00	0.00	0.00	0.00	14,789.86	2,130,082.25	0.00	0.00	119.75	14,909.61
D'ARONE	- 1	0.00	0.00	0.00	0.00	0.00	0.00	0.00	0.00	17,419.63	17,419.63
DELTA		0.00	0.00	0.00	0.00	34,462.73	25,534.17	0.00	0.00	14,336.37	48,799.10
FSA INTEREST LA		0.00	0.00	0.00	0.00	0.00	0.00	0.00	0.00	14,025.95	14,025.95
GRAND COLE	- 1	0.00	0.00	0.00	0.00	0.00	479,173.00	0.00	0.00	6,077.00	6,077.00
LACASSINE	- 1	0.00	0.00	0.00	12,800.00	9,886.29	999,156.48	652.51	147,900.00	25,899.97	34,378.77
LAKE OPHELIA	- 1	29.60	107,500.00	0.00	0.00	3,058.60	1,429,930.00	0.00	0.00	14,496.56	17,555.16
HNONAY	- 1	0.00	0.00	0.00	0.00	0.00	0.00	0.00	0.00	4,619.00	4,619.00
RED RIVER	- 1	1,377.14	1,000,000.00	0.00	0.00	1,377.14	1,000,000.00	0.00	0.00	2,480.00	3,857.14
SABINE	- 1	0.00	0.00	0.00	0.00	566.66	14,000.51	0.00	0.00	140,150.15	140,716.81
UPPER QUACHITA		1,552.95	2,849,525.00	0.00	0.00	41,955.98	20,596,956.00	3,265.88	525,760.00	641.00	45,860.81
TOTAL	13	2,759.69	3,956,825.00	0.00	12,800.00	119,712.16	34,489,880.36	3,918.34	673,660.00	249,733.20	373,363.70
MINE									7		
A4005TOOK		0.00	0.00	0.00	0.00	0.00	0.00	0.00	0.00	4,655.07	4,455.07
CROSS ISLAND	- 1	0.00	0.00	0.00	0.00	0.00	0.00	0.00	0.00	1,705.10	1,705.10
FRANKLIN ISLAND	- 1	0.00	0.00	0.00	0.00	0.00	0.00	0.00	0.00	11.94	11.94
FSA INTEREST NE		0.00	0.00	0.00	0.00	0.00	0.00	0.00	0.00	622.08	622.08
LAKE UHBAGOG	(36)*	622.00	192,820.00	0.00	0.00	1,519.40	426,970.00	0.00	0.00	2,846.47	4,365.87
HOOSEHORN		2,699.00	1,137,416.35	0.00	0.00	18,682.40	1,706,874.19	6.49	2.00	8,991.56	27,680.45
PETIT HAWA	- 1	0.00	0.00	0.00	0.00	1,472.50	350,000.00	0.00	0.00	4,184.56	5,656.86
ROND ISLAND	- 1	0.00	0.00	0.00	0.00	0.00	0.00	0.00	0.00	10.00	10.00
RACHEL CARSON	- 1	0.00	0.00	0.00	0.00	2,848.79	1,513,346.75	2.97	3,100.00	2,255.92	5,067.68
SEAL ISLAND		0.00	0.00	0.00	0.00	0.00	0.00	0.00	0.00	65.00	65.00
TOTAL	8	3,521.00	1,550,256.55	0.00	0.00	24,522.89	3,997,190.94	9.46	3,102.00	25,325.70	49,858.05
WYYUND											
BLACHATER		199.06	611,396.62	0.00	0.00	19,398.16	9,314,262.86	0.00	1.00	5,591.71	24,969.87
	(16)*	0.00	0.00	0.00	0.00	417.81	15,780.42	0.00	0.00	0.00	417.81
EASTERN NECK	1997	0.00	0.00	0.00	0.00	2,286.27	1,606,145.09	0.00	0.00	0.00	2,286.27
FSA INTEREST HD		0.00	0.00	0.00	0.00	0.00	0.00	0.00	0.00	67.94	67.94
HARTIN	(16)	0.00	0.00	0.00	0.00	1,885.97	61,027.00	0.00	0.00	2,569.86	4,428.42
PATUKENT	1.54	0.00	0.00	0.00	0.00	431.95	7,69.57	0.00	0.00	12,409.27	12,841.20
SEGEWA	- 1	0.00	0.00	0.00	0.00	0.00	0.00	0.00	0.00	3.79	3.75
TOTAL	5	199.06	611,396.62	0.00	0.00	24,387.74	11,002,882.94	0.00	1.00	20,642.57	45,050.31
					7117		4.33				
MSSAOLUSETTS		0.00	0.00		8.60					,,,,,,	2 200 2
ASSABET RIVER	- 1	0.00	0.00	0.00	0.00	0.00	0.00	0.00	0.00	2,229.20	2,229.20
CREAT HEACOLE		2.40	9,600.00	0.00	0.00	2,819.54	1,864,518.90	0.00	0.00	892.05	5,711.99 2,701.99
KOOOY		0.00	0.00	0.00	0.00	2,665.71	18,339.00	0.00	0.00	36.14	2,701.85
HWITUCKET		0.00	0.00	0.00	0.00	0.00	0.00	0.00	0.00	24.00	24.00
HOWE LAND ISLAND		0.00	0.00	0.00	0.00	0.00	0.00	0.00	0.00	628.00	628.00
0804		0.00	0.00	0.00	0.00	0.00	0.00	0.00	0.00	1,677.02	1,677.0
HAKER REVER		0.00	0.00	0.00	0.00	4,638.29	107,740.84	0.00	0.00	14.22	4,652.5
SILVIO O. CONTE	(42)*	0.00	0.00	0.00	0.00	0.00	0.00	0.00	0.00	185.69	185.6
THACKER ISLAND		0.00	0.00	0.00	0.00	0.00	0.00	0.00	0.00	22.00	22.0
TOTAL	8	2.40	9,600.00	0.00	0.00	10,125.54	1,990,998.74	0.00	0.00	5,708.32	15,881.8

ANNUAL REPORT OF THE HIGHATORY BIRD CONSERVATION CONFISSION HIGHATORY BIRD CONSERVATION FUND ACQUISITIONS

TABLE ONE

HATIONAL HIGHATORY BIRD AREAS IN THE CONTERMINOUS UNITED STATES

	-		FISCAL YEAR HEX	F ACQUISITION				VE TOTALS AT END	OF FISCAL TEAK		
STATE AND UNIT		PUROW	(SED	EASOIDIT O	r Lease	PURDW	HECF		15105	ALL OTHER	TOTAL
		ACRES	COST	ACRES	COST	ACRES	00ST	ACRES OF	COST	ACRES	ACRES
COUGAN											
DETROIT RIVER		0.00	0.00	0.00	0.00	0.00	0.00	0.00	0.00	35.62	325.6
FSA INTEREST KI		0.00	0.00	0.00	0.00	0.00	0.00	0.00	0.00	94.00	94.0
NEORIGAN 15LANCS	PARCE	0.00	0.00	0.00	0.00	0.00	0.00	0.00	0.00	597.39	997.3
SDEY	- 1	0.00	0.00	0.00	0.00	74,914.90	127,726.66	0.00	0.00	20,329.91	95,244.8
SHIMASSEE		-468.05	0.00	0.00	0.00	8,576.46	1,401,015.67	0.00	0.00	966.29	9,362.7
TOTAL	4	(468.03)	0.00	0.00	0.00	85,291.36	1,526,742.33	0.00	0.00	22,533.21	105,624.
INNESOTA											
AGASSIZ	- 1	0.00	0.00	0.00	0.00	822.11	40,226.04	0.00	0.00	60,678.82	61,500.
BIG STORE		0.00	0.00	0.00	0.00	0.00	0.00	0.00	0.00	11,520.13	11,520.
FSA INTEREST HN		0.00	0.00	0.00	0.00	0.00	0.00	0.00	0.00	1,785.80	1,785.
HWOEN SLOUGH		0.00	0.00	0.00	0.00	3,111.29	1,787,872.00	73.40	0.00	9.16	3,195.
RICE LAKE		0.00	0.00	0.00	0.00	6,435.60	197,329.77	0.00	0.00	10,056.68	16,472
RYDELL		0.00	0.00	0.00	0.00	0.00	0.00	0.00	0.00	2,070.00	2,070.
SIGRANE		4.69	0.00	0.00	0.00	29,601.20	5,275,341.05	0.00	0.00	6.24	29,607.
TAWARC		0.00	0.00	0.00	0.00	35,151.38	612,159.95	0.00	0.00	40.00	35,191.
TOTAL	7	(4.69)	0.00	0.00	0.00	75,121.58	5,910,928.79	73.40	0.00	86,144.88	161,539.
1551551991											
COLD-ATER RIVER		306.60	368,000.00	0.00	0.00	2,574.10	1,430,450.00	0.00	0.00	94.26	2,468.
OMOVEY		0.00	0.00	0.00	2,600.00	0.00	0.00	260.00	20,800.00	8,906.80	9,166
FSA INTEREST NS		0.00	0.00	0.00	0.00	0.00	0.00	0.00	0.00	28,696.09	28,696
HILLSIDE		373.27	522,600.00	0.00	0.00	3,644.02	2,877,600.00	0.00	0.00	15,407.37	19,051.
MATHES BOWE		0.00	0.00	0.00	0.00	2,418.74	1,691,446.00	0.00	0.00	0.00	2,418.
KORGAN BRAKE		0.00	0.00	0.00	0.00	7,241.28	4,517,482.20	0.00	0.00	131.63	7,373
HORBEE		0.00	0.00	0.00	0.00	1,412.34	145,413.05	0.00	0.00	45,636.85	47,049.
PANTHER SAMP	- 1	0.00	0.00	0.00	16,032.00	27,556.19	14,990,725.00	640.00	60,582.00	7,075.66	35,271.
ST. CATHERINE CREEK		0.00	0.00	0.00	5,525.10	24,429.29	12,925,167.00	502.10	28,639.82	0.00	24,951.
TALLAMATCHIE		0.00	0.00	0.00	0.00	2,207.00	1,171,000.00	0.00	0.00	470.00	2,677.
YA200		80.34	68,300.00	0.00	0.00	13,020.77	2,760,803.78	0.00	0.00	2.21	13,022.
TOTAL	10	760.21	958,900.00	0.00	24,155.10	84,305.73	42,510,085.05	1,402.10	110,021.62	106,421.07	192,126.
assoura											
CLARBICE CHINON	- 1	0.00	0.00	0.00	0.00	3,736.04	1,163,649.25	0.00	0.00	13.94	3,749.
FSA INTEREST NO		0.00	0.00	0.00	0.00	0.00	0.00	0.00	0.00	1,784.68	1,784.
GREAT RIVER	(11)*	0.00	0.00	0.00	0.00	1,119.78	460,000.00	0.00	0.00	988.15	2,107.
HIDDLE HISSISSIPPI RIVER	(11)*	0.00	0.00	0.00	0.00	0.00	0.00	0.00	0.00	1,704.17	1,704.
KENGO		0.00	0.00	0.00	0.00	21,620.76	298,615.82	11.86	27.00	113.24	21,745
SQUAL CREEK		0.00	0.00	0.00	0.00	801.32	38,275.46	1.00	0.00	6,612.57	7,414
SAN LAKE		0.00	0.00	0.00	0.00	5,399.32	355,194.19	0.00	0.00	6,095.65	11,492
TNO REVERS	(11)*	0.00	0.00	0.00	0.00	0.00	0.00	0.00	0.00	252.00	252
TOTAL	4	0.00	0.00	0.00	0.00	32,677.22	2,315,734.72	12.86	27.00	17,542.40	50,252
ОНТАНА										(-)	
BENTON LAKE		0.00	0.00	0.00	0.00	107.64	5,315.00	68.69	8,763.00	12,243.11	12,459
BLACK COLLEE		0.00	0.00	0.00	0.00	0.00	0.00	0.00	0.00	1,306.86	1,308
BO-COIN		0.00	0.00	0.00	0.00	0.00	0.00	0.00	0.00	15,551.97	15,551
OWALES IN RUSSELL		0.00	0.00	0.00	0.00	0.00	0.00	0.00	0.00	912,348.32	912,348
CHEEDWW COLLEE	ı	0.00	0.00	0.00	0.00	0.00	0.00	0.00	0.00	2,728.00	2,728

awalia. Report of the Highatory bero conservation compassion magnatory bero conservation fund acquisitions

TABLE OVE

NATIONAL HIGHATORY BLIKD AREAS IN THE CONTENENDUS UNITED STATES

	PURO	ASED	EASEMENT	OD LEASE		HECT			ALL OTHER	-
		V03000	0000	UN LUNCE	PURCH	680	EASEMENT OF	R LEASE		TOTAL
	ACRES	COST	ACRES	COST	ACRES	COST	ACRES	COST	ACRES	ACRES
	0.00	0.00	0.00	0.00	0.00	0.00	0.00	0.00	510.62	510.6
	0.00	0.00	0.00	0.00	0.00	0.00	0.00	0.00	920.00	920.0
- 1	0.00	0.00	0.00	1,048.80	3,279.02	291,000.00	1,059.22	25,405.90	0.00	4,318.2
- 1	0.00	0.00	0.00	0.00	0.00	0.00	0.00	0.00	1,360.92	1,360.9
- 1	0.00	0.00	0.00	0.00	4,100.45	0.00	0.00	0.00	12,714.07	16,814.5
- 1	0.00	0.00	0.00	0.00	0.00	0.00	0.00	0.00	3,848.48	3,868.4
- 1	0.00	0.00	0.00	0.00	0.00	0.00	0.00	0.00	800.00	800.0
- 1	0.00	0.00	0.00	0.00	2,696.29	799,680.00	0.00	0.00	%.25	2,792.5
- 1	0.00	0.00	0.00	869.52	4,695.20	1,728,205.00	1,029.04	2,447.70	3,112.00	8,884.2
- 1	0.00	0.00	0.00	0.00	2,513.26	25,460.00	0.00	0.00	26,970.75	31,484.0
- 1	0.00	0.00	0.00	0.00	1,024.75	70,109.00	0.00	0.00	50,719.66	51,744.4
- 1	0.00	0.00	0.00	0.00	1,568.81	901,645.00	0.00	0.00	0.00	1,568.8
- 1	0.00	0.00	0.00	0.00	9,686.19	577,250.00	0.00	0.00	46,561.57	56,049.5
- 1	0.00	0.00	0.00	0.00	0.00	0.00	0.00	0.00	3,192.24	3,192.2
18	0.00	0.00	0.00	1,918.32	29,711.61	4,398,694.00	2,136.95	34,614.20	1,096,806.62	1,128,655.1
- 1	0.00	0.00	0.00	0.00	4,94.95	31,048.00	31.49	3,189.00	39,389.31	45,995.3
(19)*	0.00	0.00	0.00	0.00	3,660.52	591,507.20	0.00	0.00	663.88	4,534.2
	0.00	0.00	0.00	0.00	0.00	0.00	0.00	0.00	2,092.72	2,092.7
	0.00	0.00	0.00	0.00	5,078.54	62,747.00	0.00	0.00	67,999.75	73,058.0
2	0.00	0.00	0.00	0.00	15,313.21	685,302.20	31.49	3,189.00	110,105.66	125,450.3
	0.00	0.00	0.00	0.00	0.00	0.00	0.00	0.00	247.73	247.7
- 1	0.00	0.00	0.00	0.00	320.00	5,600.00	0.00	0.00	1,588,498.55	1,586,818.5
- 1	0.00	0.00	0.00	0.00	0.00	0.00	0.00	0.00	17,901.94	17,901.9
- 1	0.00	0.00	0.00	0.00	3,915.60	500,000.00	.75	0.00	1,446.39	5,382.7
- 1	0.00	0.00	0.00	0.00	29,945.73	208,437.25	0.00	0.00	9,340.37	39, 266.1
(4)	0.00	0.00	0.00	0.00	25,143.67	2,002.00	0.00	0.00	549,732.48	572,676.1
3250	0.00	0.00	0.00	0.00	0.00	0.00	0.00	0.00	86,894.94	86,894.5
7	0.00	0.00	0.00	0.00	97,325.00	716,039.25	.75	0.00	2,254,082.40	2,311,408.1
(37)	2,926.63	1,526,275.00	0.00	0.00	4,400.59	2,126,275.00	0.00	0.00	7,785.38	12,185.5
(43)*	0.00	0.00	0.00	0.00	0.00	0.00	0.00	0.00	670.82	67 0.6
1	2,928.63	1,526,275.00	0.00	0.00	4,400.59	2,128,275.00	0.00	0.00	8,454.20	12,854,7
	118.18	161,400.00	0.00	0.00	4,551.22	4,928,843.00	0.00	0.00	6,359.16	10,910.3
					(E)	18 11			36	45, 191.
	500000							0740000	200	7,580.5
	18/24	9.00		360	100000000			100	어디었습니	2,894.
(39)*	0.00	0.00	0.00	0.00	1,138.89	2,254,665.00	0.00	0.00	3,530.72	4,669.
4	159.95	205,400.00	0.00	0.00	49,867.46	27,185,958.88	1.27	1,301.00	21,308.09	71,196.
	, marketine a	A							A-0.5 (17/00/0	0.00
	0.00	0.00	0.00	0.00	10.9% 44	52.504.00	0.00	0.00	15.4%.98	24,608.
- 1		10000	3330	1 5725		120,000		100,000		57,191.
	(4) 7 (45)*	0.00 0.00 0.00 0.00 0.00 0.00 0.00 0.0	0.00	0.00	0.00	0.00	0.00 0.00 0.00 0.00 0.00 0.00 0.00 0.0	0.00	0.00	0.00

ANNUAL REPORT OF THE HIGRATORY BIRD CONSERVATION CON-ISSION HIGRATORY BIRD CONSERVATION FUND ACQUISITIONS

TABLE ONE

NATIONAL HIGHATORY BIRD AREAS IN THE CONTERMINOUS UNITED STATES

			FISCAL YEAR HE	F ACCUISITION				IVE TOTALS AT END	OF FISCAL YEAR		
STATE AND UNIT	- 1	PURON	ASED	EASONENT O	R LEASE		HBC			ALL OTHER	TOTAL
	1	0.0000	(40)		(2000)	PURDA	200	EASEMENT O		ACRES	ACRES
		ACRES	COST	ACRES	COST	ACRES	COST	ACRES	COST	7 7.10.50	10000000
EN HEXICO											
LAS VEGAS		0.00	0.00	0.00	0.00	8,672.08	2,121,150.00	0.00	0.00	0.00	8,672.00
HAMELL		0.00	0.00	0.00	0.00	2,791.69	425,570.79	0.00	0.00	906.90	3,698.9
TOTAL	4	0.00	0.00	0.00	0.00	79,267.74	2,722,135.79	0.00	0.00	14,902.67	94,170.4
BY YORK											
ANGANGETT .		0.00	0.00	0.00	0.00	0.00	0.00	0.00	0.00	35.84	35.8
CONSCIENCE POINT		0.00	0.00	0.00	0.00	0.00	0.00	0.00	0.00	60.40	60.4
ELIZABETH A. HORTON		0.00	0.00	0.00	0.00	0.00	0.00	0.00	0.00	187,19	187.19
FSA INTEREST NY		0.00	0.00	0.00	0.00	0.00	0.00	0.00	0.00	2,714.10	2,714,10
IROQUOIS		0.00	0.00	0.00	0.00	10,757.81	1,279,615.46	0.00	0.00	70.25	10,828.0
HONTEZUHA		50.00	25,000.00	0.00	0.00	7,510.72	2,014,906.56	13.15	4.00	953.17	8,457.0
OYSTER BAY		0.00	0.00	0.00	0.00	0.00	0.00	0.00	0.00	3,204.08	3,204.0
SEATUCK		0.00	0.00	0.00	0.00	0.00	0.00	0.00	0.00	209.25	209.2
SWANGUK GRASSLANDS		0.00	0.00	0.00	0.00	0.00	0.00	0.00	0.00	566.58	566.5
TARGET ROOK		0.00	0.00	0.00	0.00	0.00	0.00	0.00	0.00	80.09	80.0
WILKILL RIVER	(40)	0.00	0.00	0.00	0.00	0.00	0.00	0.00	0.00	147.09	147.0
MERTHEIM		0.00	0.00	0.00	0.00	188.70	195,217.80	0.00	0.00	2,380.66	2,569.3
TOTAL	11	50.00	25,000.00	0.00	0.00	18,457.25	3,487,739.82	13.15	4.00	10,588.63	29,059.0
	3000										
ORTH CAROLINA			0.00	0.00	0.00	12,484.77	347,171.21	0.00	0.00	1,997.55	14,482.3
CEDAR ISLAND		0.00	1835	933							8,029.6
O.PRITUCK	1000	0.00	0.00	0.00	0.00	3,479.79	6,362,096.00	225.76	120,000.00	4,324.09	11/6/19
ISA INTEREST NC		0.00	0.00	0.00	0.00	0.00	0.00	0.00	0.00	6,434.04	6,434.0
CREAT DISHAL SAMP	(16)	1,297.90	1,112,180.00	0.00	0.00	1,297.90	1,112,180.00	0.00	0.00	24,811.80	26,109.7
MOWY ISLAND	(16)	0.00	0.00	0.00	0.00	6,328.15	865,906.95	0.00	0.00	935.19	7,265.5
MITANUSKEET		0.00	0.00	0.00	0.00	252.04	1,295.35	0.00	0.00	49,928.14	50,180.1
PEA ISLAND		0.00	0.00	0.00	0.00	5,787.97	40,401.86	0.00	0.00	46.25	5,834.2
PEE DEE		0.00	0.00	0.00	0.00	8,438.94	2,561,851.76	0.00	0.00	0.00	8,438.9
POODSIN LAKES		0.00	0.00	0.00	0.00	12,350.35	1,682,157.99	0.00	0.00	97,756.19	110,106.5
ROMOKE RIVER		0.00	0.00	0.00	0.00	13,106.63	6,345,258.00	0.00	0,00	4,870.00	17,976.6
9-MOUNTER		0.00	0.00	0.00	0.00	15,492.76	60,920.95	0.00	0.00	918.33	16,411.0
TOTAL	10	1,297.90	1,112,180.00	0.00	0.00	79,019.30	19,379,252.05	ZZ5.76	120,000.00	192,021.56	271,266.6
CRITH DAKUTA			4457.50								
APPERT LAKE		0.00	0.00	0.00	0.00	0.00	0.00	0.00	0.00	907.75	907.7
ARCOCH		0.00	0.00	0.00	0.00	266.13	2,739.00	0.00	0.00	2,408.00	2,696.1
AFFOLLOOD		0.00	0.00	0.00	0.00	2,097.51	46,906.58	0.00	0.00	13,845.35	15,942.8
ALDUBON		0.00	0.00	0.00	0.00	0.00	0.00	0.00	0.00	14,739.19	14,739.1
BONE HILL		0.00	0.00	0.00	0.00	0.00	0.00	0.00	0.00	640.00	640.0
BRUGA		0.00	0.00	0.00	0.00	0.00	0.00	0.00	0.00	1,977.48	1,977.4
BUFFALD LAKE	- 1	0.00	0.00	0.00	0.00	0.00	0.00	0.00	0.00	1,563.72	1,563.7
CAP LAKE		0.00	0.00	0.00	0.00	0.00	0.00	0.00	0.00	584.70	584.7
OWFIELD LAKE		0.00	0.00	0.00	0.00	3,10	100.00	0.00	0.00	310.13	313.2
OWSE LAKE		0.00	0.00	0.00	0.00	4,449.47	25,611.00	0.00	0.00	0.00	4,449.4
COTTON-COO LAKE		0.00	0.00	0.00	0.00	0.00	0.00	0.00	0.00	1,013.47	1,013.4
DAVETA LAKE		0.00	0.00	0.00	0.00	0.00	0.00	0.00	0.00	2,799.78	2,799.7
DES LACS		0.00	0.00	0.00	0.00	701.82	6,895.60	2.70	0.00	18,842.62	19,507.1
FLORENCE LAKE		0.00	0.00	0.00	0.00	1,468.40	31,485.00	0.00	0.00	419.80	1,868.2
FSA INTEREST NO		0.00	0.00	0.00	0.00	0.00	0.00	0.00	0.00	6,591.40	6,591.4

Annual report of the Highatory Biro Conservation Concession Highatory Biro Conservation fund Acquisitions

TABLE ONE

NATIONAL KIGRATORY BIRD AREAS IN THE CONTENEIOUS UNITED STATES

		FISCAL YEAR NO	OF ACQUISITION			CUMULAT	IVE TOTALS AT BO	OF FISCAL YEAR		
STATE AND UNIT	PURON	usen l	EASEMENT	OR LEASE		нес	7		ALL OTHER	TOTAL
					PUROV		EASEMENT O	R LEASE	ACRES	ACRES
	ACRES	COST	ACRES	COST	ACRES	COST	ACRES	COST		
ORTH DWIZTA	1 1									
HALF-LIKY LAKE	0.00	0.00	0.00	0.00	0.00	0.00	160.00	0.00	0.00	160.0
HECCOS+CCCO	0.00	0.00	0.00	0.00	0.00	0.00	568.35	0.00	0.00	568.3
HOBART LAKE	0.00	0.00	0.00	0.00	256.49	5,165.00	1,681.21	6.00	9.40	2,077.1
HUTOHINGON LAKE	0.00	0.00	0.00	0.00	0.00	0.00	478.90	2.00	0.00	478.9
J. CLARK SALYER	0.00	0.00	0.00	0.00	21,650.66	306,352.60	130.52	1.00	37,995.95	59,375.1
JONSON LAKE	0.00	0.00	0.00	0.00	0.00	0.00	0.00	0.00	2,007.91	2,007.9
KELLYS SLOUGH	0.00	0.00	0.00	0.00	0.00	0.00	0.00	0.00	1,269.50	1,269.5
LNG ALICE	0.00	0.00	0.00	0.00	8,027.86	2,067,184.00	8.00	0.00	4,059.68	12,095.5
LAKE GEORGE	0.00	0.00	0.00	0.00	0.00	0.00	0.00	0.00	3,118.81	3,118.8
LAKE ILD	0.00	0.00	0.00	0.00	3,178.30	78,582.98	0.00	0.00	854.82	4,053.1
LAKE METTIE	0.00	0.00	0.00	0.00	2,420.60	148,245.00	0.00	0.00	684.30	3,054.9
LAKE OTIS	0.00	0.00	0.00	0.00	0.00	0.00	0.00	0.00	320.00	320.0
LAKE PATRICIA	0.00	0.00	0.00	0.00	0.00	0.00	0.00	0.00	800.25	800.2
LAKE ZAHL	0.00	0.00	0.00	0.00	3,178.98	55,275.00	0.00	0.00	644.21	3,825.1
LAMBS LAKE	0.00	0.00	0.00	0.00	0.00	0.00	0.00	0.00	1,206.67	1,206.6
LITTLE GOOSE	0.00	0.00	0.00	0.00	0.00	0.00	0.00	0.00	208.41	200.4
LONG LAKE	0.00	0.00	0.00	0.00	12,578.82	77,180.00	217.35	10.00	9,702.55	22,498.5
LOROS LAKE	0.00	0.00	0.00	0.00	0.00	0.00	0.00	0.00	1,915.29	1,915.2
LOST LAKE	0.00	0.00	0.00	0.00	0.00	0.00	0.00	0.00	960.21	960.2
LOSTINODO	0.00	0.00	0.00	0.00	3,148.01	24,995.00	0.00	0.00	25,795.98	26,908.9
WALE RIVER	0.00	0.00	0.00	0.00	0.00	0.00	27.000	200		
HOLEAN	0.00	0.00	0.00	0.00	344.00	12,516.00	0.00	0.00	712.00 416.00	712.0 760.0
PLEASANT LAKE								0.00		
	0.00	0.00	0.00	0.00	0.00	0.00	0.00	0.00	897.80	897.8
PRETTY ROOK	0.00	0.00	0.00	0.00	0.00	0.00	0.00	0.00	800.00	800.0
RABB LAKE	0.00	0.00	0.00	0.00	0.00	0.00	0.00	0.00	260.80	260.8
ROCK LAKE	0.00	0.00	0.00	0.00	0.00	0.00	0.00	0.00	5,505.96	5,505.9
ROSE LAKE	0.00	0.00	0.00	0.00	0.00	0.00	0.00	0.00	886.30	836.3
SOIOUL SECTION LAKE	0.00	0.00	0.00	0.00	0.00	0.00	0.00	0.00	297.30	297.3
SHETT THESE	0.00	0.00	0.00	0.00	710.20	17,902.00	0.00	0.00	1,199.90	1,910.1
SIEYBNE LAKE	0.00	0.00	0.00	0.00	0.00	0.00	0.00	0.00	797.30	797.3
STOLEY LAKE	0.00	0.00	0.00	0.00	0.00	0.00	0.00	0.00	1,077.40	1,077.4
SILVER LAKE	0.00	0.00	0.00	0.00	0.00	0.00	0.00	0.00	3,347.64	3,347.6
SACE	0.00	0.00	0.00	0.00	0.00	0.00	0.00	0.00	3,000.20	3,000.2
SHYDER LAKE	0.00	0.00	0.00	0.00	0.00	0.00	0.00	0.00	1,550.18	1,550.1
SPRINGLATER	0.00	0.00	0.00	0.00	0.00	0.00	0.00	0.00	640.00	640.0
STBART LAKE	0.00	0.00	0.00	0.00	0.00	0.00	0.00	0.00	2,250.40	2,250.4
STONEY SLOUGH	0.00	0.00	0.00	0.00	0.00	0.00	0.00	0.00	860.00	880.0
STORK LAKE	0.00	0.00	0.00	0.00	0.00	0.00	0.00	0.00	685.90	685.5
STUMP LAKE	0.00	0.00	0.00	0.00	0.00	0.00	0.00	0.00	27.39	27.3
SUBURST LAKE	0.00	0.00	0.00	0.00	0.00	0.00	0.00	0.00	327.51	527.5
TBAJKON	0.00	0.00	0.00	0.00	6,856.65	460,124.00	147.00	3.00	1,359.97	8,363.6
TOHWALK	0.00	0.00	0.00	0.00	0.00	0.00	0.00	0.00	440.00	440.0
UPPER SOURIS	0.00	0.00	0.00	0.00	3,121.45	41,220.00	0.00	0.00	29,180.80	32,302.2
WITE LACE	0.00	0.00	0.00	0.00	1,040.00	28,800.00	0.00	0.00	0.00	1,040.0
VILD RICE LAKE	0.00	0.00	0.00	0.00	0.00	0.00	0.00	0.00	778.80	778.6
VILLOV LAKE	0.00	0.00	0.00	0.00	0.00	0.00	0.00	0.00	2,620.58	2,620.5
VINTERING RIVER	0.00	0.00	0.00	0.00	0.00	0.00	0.00	0.00	259.26	259.2
WOOD LAKE	0.00	0.00	0.00	0.00	0.00	0.00	0.00	0.00	260.00	280.0

ANNUAL REPORT OF THE HIGHATORY BIRD CONSERVATION CONCISSION HIGHATORY BIRD CONSERVATION FUND ACQUISITIONS

TABLE ONE

NATIONAL HIGHATORY BIRD AREAS IN THE CONTERMINOUS UNITED STATES

	-		FISCAL YEAR HEC	7 76661311161	_			VE TOTALS AT END	1		
STATE AND UNIT		PURDW	SED	EASEMENT O	R LEASE		HECF			ALL OTHER	TOTAL
	-	ACRES	COST	ACRES	COST	PURCHA ACRES	SED COST	EASEMENT OR ACRES	COST	ACRES	ACRES
ORTH DADTA	\dashv										
TOTAL	62	0.00	0.00	0.00	0.00	75,500.45	3,434,634.76	3,544.03	22.00	216,174.26	295,218.7
		1078120	1-000-00				-	254000000			
HIO				1						2,449.77	2,449.7
CEDAR POINT		0.00	0.00	0.00	0.00	0.00	0.00	0.00	0.00	582.08	6,344.5
OTTAA	- 1	0.00	0.00	0.00	0.00	5,172.11	2,572,895.55	990.80	0.00	80.13	80.
MEST SISTER ISLAND											
TOTAL	3	0.00	0.00	0.00	0.00	5,172.11	2,572,895.55	590.80	2.00	3,111.98	8,874.
STAHONA											
DELP FORK		0.00	0.00	0.00	0.00	1,571.50	421,000.00	0.00	0.00	6,815.01	8,386.
LITTLE RIVER		460.00	621,000.00	0.00	0.00	12,262.16	9,881,540.94	0.00	0.00	1,557.88	13,600.0
OPTIMA		0.00	0.00	0.00	0.00	0.00	0.00	0.00	0.00	4,332.81	4,332.4
SALT PLAINS		0.00	0.00	0.00	0.00	1,117.39	50,887.00	0.00	0.00	30,939.73	32,057.
SEDLOYAH		0.00	0.00	0.00	0.00	0.00	0.00	0.00	0.00	20,800.00	20,800.
тізюкіко		0.00	0.00	0.00	0.00	0.00	0.00	0.00	0.00	16,464.18	16,464.
WASHITA		0.00	0.00	0.00	0.00	0.00	0.00	0.00	1.00	8,075.37	8,075.3
TOTAL	7	460.00	621,000.00	0.00	0.00	14,951.05	10,353,377.94	0.00	1.00	88,764.98	105,716.0
RECON						1 9					
ANKENY		0.00	0.00	0.00	0.00	2,796.33	895,600.00	0.00	0.00	0.00	2,7%.
BASKETT SLOUGH		0.00	0.00	0.00	0.00	2,492.33	941,985.00	0.00	0.00	0.00	2,492.
CAPE HEARES		0.00	0.00	0.00	0.00	0.00	0.00	0.00	0.00	138.51	138.
COLD SPRINGS		0.00	0.00	0.00	0.00	386.88	2,760.00	0.00	0.00	2,729.95	3,116.
DEER FLAT	(21)*	0.00	0.00	0.00	0.00	0.00	0.00	0.00	0.00	162.44	162.
FSA INTEREST OR		0.00	0.00	0.00	0.00	0.00	0.00	0.00	0.00	607.05	607.
HART HOUNTAIN		0.00	0.00	0.00	0.00	51,254.21	215,776.58	0.00	1.00	218,689.37	269,925.
KLAWATH WARSH		0.00	0.00	0.00	0.00	18,266.66	2,070,694.00	0.00	0.00	22,596.12	40,884.
LIBATS AND CLARK	- 1	0.00	0.00	0.00	0.00	2,850.63	469,250.00	0.00	0.00	4,781.22	7,631.
	(2) *	0.00	0.00	0.00	0.00	0.00	0.00	0.00	0.00	6,618.13	6,618.
HALHER		0.00	0.00	0.00	0.00	47,981.90	2,461,939.35	0.00	0.00	139,070.79	187,052.
OREGON ISLANDS		0.00	0.00	0.00	0.00	0.00	0.00	0.00	0.00	1,079.61	1,079.
SHELDON	(15)*	0.00	0.00	0.00	0.00	627.48	4,079.00	0.00	0.00	0.00	627.
UMITILIA	(26)	0.00	0.00	0.00	0.00	0.00	0.00	0.00	0.00	8,907.37	8,907.
UPPER KLANATH	2000	0.00	0.00	0.00	0.00	4,146.10	125,476.00	0.00	0.00	10,820.06	14,966.
WILLIAM L. FINLEY		0.00	0.00	0.00	0.00	5,665.96	2,480,800.00	7.15	0.00	0.00	5,673.
TOTAL	12	0.00	0.00	0.00	0.00	136,470.68	9,664,359.95	7.15	1.00	416,200.62	552,678.
PENSYLVANIA			1,4500								
BRIE		0.00	0.00	0.00	0.00	7,962.81	911,480.12	0.00	0.00	814.40	8,777
JOHN HEINZ		0.00	0.00	0.00	0.00	80.33	20,966.00	0.00	0.00	912.84	995.
	-					8,048.14				1,727.24	9,770.
TOTAL	2	0.00	0.00	0.00	0.00	0,043.14	982,446.12	0.00	0.00	1,14.8	9,770.
RHODE ISLAND								1176-156-1	The Later of		
BLOCK ISLAND		0.00	0.00	0.00	0.00	0.00	0.00	0.00	0.00	128.92	128
JOHN H. OWFEE		0.00	0.00	0.00	0.00	0.00	0.00	0.00	0.00	332.20	332
HINIGRET		0.00	0.00	0.00	0.00	0.00	0.00	0.00	0.00	698.89	698
SACHUEST POINT		0.00	0.00	0.00	0.00	0.00	0.00	0.00	0.00	241.90	241
TRUSTON POND		0.00	0.00	0.00	0.00	0.00	0.00	0.00	0.00	777.30	777

ANNUAL REPORT OF THE HIGHATORY BIRD CONSERVATION COMMISSION HIGHATORY BIRD CONSERVATION FUND ACQUISITIONS

TABLE ONE

MATICINAL HIGHATORY BIRD AREAS IN THE CONTERMINOUS UNITED STATES

	1		FISCAL YEAR HEC	- research titel			HBCI	VE TOTALS AT END			49-50
STATE AND UNIT	- 1	PUROW	CED	EASEMENT (OR LEASE	PLROW		EASEMENT O	D 1 FASE	ALL OTHER	TOTAL
	-	ACRES	COST	ACRES	COST	ACRES	COST	ACRES	COST	ACRES	ACRES
RODE ISLAND											
TOTAL	5	0.00	0.00	0.00	0.00	0.00	0.00	0.00	0.00	2,179.21	2,179.2
2000 E.C. 124											
SOUTH CAROLINA	- 1			0.00	0.00	22,297.29	17,218.18	0.00	0.00	42,987.65	65,224.5
CAPOLINA SAVOHILLS	- 1	0.00	0.00	0.00	0.00	580.20	38,352.75	0.00	0.00	4,768.25	45,348.4
Harris Harris Harris		0.00	0.00	0.00	0.00	0.00	0.00	0.00	0.00	1,430.04	1,430.0
FSA INTEREST SC	570.00	0.00	0.00	0.00	0.00	0.00	0.00	0.00	0.00	4,052.70	4,052.
PINONEY ISLAND SANTEE	- 1	0.00	0.00	0.00	0.00	4,322.43	549,955.57	0.00	0.00	8,160.85	12,485.
SAVANNA	m·	0.00	0.00	0.00	0.00	7,401.37	1,350,490.30	0.00	0.00	7,471.08	14,872.
TYBEE	(1)	0.00	0.00	0.00	0.00	0.00	0.00	0.00	0.00	100.00	100.0
11000		0.00									
TOTAL	5	0.00	0.00	0.00	0.00	34,541.29	1,956,014.80	0.00	0.00	108,970.55	143,511.8
SOUTH DAKETA											
BEAR BUTTE		0.00	0.00	0.00	0.00	0.00	0.00	0.00	0.00	374.20	574.
FSA INTEREST SO		0.00	0.00	0.00	0.00	0.00	0.00	0.00	0.00	151.20	151.
LACREDA	- 1	0.00	0.00	0.00	0.00	9,379.75	786,491.00	445.00	15,958.00	7,030.58	16,855.
LAKE ANDES		0.00	0.00	0.00	0.00	617.64	92,322.00	0.00	0.00	5,021.79	5,639.
SAND LAKE	- 1	0.00	0.00	0.00	0.00	3,917.39	90,622.00	520.57	3.00	17,582.43	21,820.
WALBAY		0,00	0.00	0.00	0.00	685.77	25,858.00	90.55	0.00	3,965.92	4,740.
TOTAL	5	0,00	0.00	0.00	0.00	14,598.55	995, 273.00	855.90	15,941.00	34,126.12	49,580.
TENESSEE	- 1										
OLIOVASAN	- 1	273.66	270,000.00	0.00	0.00	14,331.24	15,504,764.00	0.00	0.00	9,008.47	25,339.
CHOSS CREEKS	- 1	0.00	0.00	0.00	0.00	87.64	26,200.00	0.00	0.00	8,773.85	8,861.
FSA INTEREST TN		0.00	0.00	0.00	0.00	0.00	0.00	0.00	0.00	685.39	685.
HATCHIE	- 1	0.00	0.00	0.00	0.00	11,220.73	1,862,329.25	0.00	0.00	335.37	11,556.
LAKE 1904	- 1	0.00	0.00	0.00	0.00	344.65	27,290.72	0.00	0.00	1,501.31	1,845.
LO-ER HATCHIE	- 1	161.33	306,500.00	0.00	0.00	8,492.48	11,163,126.00	0.00	0.00	2,543.89	10,836.
REELFOOT	(22)*	0.00	0.00	0.00	0.00	496.58	109,531.78	0.00	0.00	7,914.21	8,410.
TONESSEE		0.00	0.00	0.00	0.00	430.45	72,151.10	0.00	0.00	50,929.01	51,359.
TOTAL	6	434.99	576,500.00	0.00	0.00	35,403.72	28,765,392.86	0.00	0.00	81,491.50	116,895
TEXAS											
AWKIAC		0.00	0.00	0.00	0.00	29,924.39	12,440,193.40	63.09	0.00	4,308.75	34,2%
ARANGAS		0.00	0.00	0.00	0.00	49,255.68	1,883,531.80	24,893.00	0.00	40,268.40	114,412
BIG BOGGY		0.00	0.00	0.00	0.00	4,113.41	2,574,594.19	256.25	58,112.00	154.53	4,526.
BRAZORIA		0.00	0.00	0.00	0.00	42,641.25	15,822,482.26	0.00	0.00	1,772.65	44,413.
BUFFALD LAKE	- 4	0.00	0.00	0.00	0.00	0.00	0.00	0.00	0.00	7,664.16	7,664
FSA INTEREST TX		0.00	0.00	0.00	0.00	0.00	0.00	0.00	0.00	1,878.13	1,878.
HAGERHAN		0.00	0.00	0.00	0.00	0.00	0.00	0.00	0.00	11,319.84	11,319
LAGUNA ATASCOSA		0.00	0.00	0.00	0.00	56,497.13	6,206,915.89	0.00	0.00	8,599.10	65,096
LITTLE SWOY		0.00	0.00	0.00	0.00	0.00	0.00	3,802.00	0.00	0.00	3,802
HCFACOIN		0.00	0.00	0.00	0.00	48,431.82	10,219,300.00	7,748.88	1,394,170.00	0.00	56,180
HOODY		0.00	0.00	0.00	0.00	0.00	0.00	3,516.87	0,00	0.00	3,516
HLESIGE	- 1	0.00	0.00	0.00	0.00	2,154.80	25,740.00	0.00	0.00	3,654.30	5,809
SAN BERNAID		0.00	0.00	0.00	0.00	27,527.91	7,708,314.94	0.00	0.00	6,128.63	33,656
SANTA ANA		0.00	0.00	0.00	0.00	1,980.50	25,766.00	.52	0.00	106.48	2,087
TEXAS POINT	- 0	0.00	0.00	0.00	0.00	8,952.02	1,719,000.00	0.00	0.00	0.00	8,952
TRINITY RIVER	- 0	1,295.06	660,570.00	0.00	0.00	4,325.75	2,199,070.00	0.00	0.00	8,594.33	12,920

ANNUAL REPORT OF THE HIGHATORY BIRD CONSERVATION CONFISSION MIGRATORY BIRD CONSERVATION FUND ACQUISITIONS

TABLE ONE

MATIONAL HIGHATORY BIRD AREAS IN THE CONTENENDLE UNITED STATES

	-		FISCAL YEAR HEC	F ACCURSITION			0.5000,000	VE TOTALS AT END	OF FISCAL YEAR		
STATE AND UNIT		PUROV	USED SEED	EASEMENT O	R LEASE		HBC	EASEMENT O		ALL OTHER	TOTAL
	-	ACRES	COST	ACRES	COST	ACRES	00ST	ACRES	COST	ACRES	ADES
TEAS											
TOTAL	15	1,295.06	660,570.00	0.00	0.00	275,784.64	98, 572, 868. 48	40,282.59	1,452,282.00	94,464.30	410,581.58
JTAH											
BEAR RIVER		0.00	0.00	0.00	5.00	25,772.64	2,884,119.47	46.64	740.00	47,826.10	73,645.38
FISK SPRINGS		0.00	0.00	0.00	0.00	3,774.82	95,525.00	0.00	73.00	14,217.42	17,992.24
FSA INTEREST UT		0.00	0.00	0.00	0.00	0.00	0.00	0.00	0.00	280.84	280.84
CLEAY		0.00	0.00	0.00	13,891.00	5,014.98	487,064.25	3,964.68	300,227.92	3,278.58	12,258.24
TOTAL	3	0.00	0.00	0.00	13,896.00	34,562.44	3,464,528.72	4,011.52	301,040.92	65,602.94	104,176.70
УБНОНТ											
FSA INTEREST VT		0.00	0.00	0.00	0.00	0.00	0.00	0.00	0.00	71.00	71.00
MI35130U0I		0.00	0.00	0.00	0.00	6,155.14	291,154.27	0.00	0.00	366.34	6,521.48
SILVIO O. CONTE	(41)	244.31	61,500.00	0.00	0.00	17,112.31	4,278,574.00	0.00	0.00	9421.80	26,554.11
TOTAL	1	244.31	61,500.00	0.00	0.00	25,267.45	4,569,708.27	0.00	0.00	9,859.14	33,126.5
VIRGINIA							1				
BACK BAY		0.00	0.00	0.00	0.00	7,389.62	4,868,182.00	0.00	0.00	1,413.30	8,802.92
CHINCOTEAGLE	(25)	0.00	0.00	0.00	0.00	9,513.02	685,405.91	0.00	0.00	4,101.48	13,614.45
EASTERN SHORE OF VIRGINIA	5354.515	575.ao	1,058,000.00	0.00	0.00	575.80	1,058,000.00	0.00	0.00	79.9	1,125.2
FISHERWA ISLAND	- 1	0.00	0.00	0.00	0.00	825.00	1,600,000.00	0.00	0.00	1,124.50	1,949.50
FSA INTEREST VA		0.00	0.00	0.00	0.00	0.00	0.00	0.00	0.00	133.70	155.70
GREAT DISHAL SAMP	(24)*	0.00	0.00	0.00	0.00	2,896.42	2,824,762.98	0.00	0.00	82,196.69	85,095.11
MOXAY ISLAND	(24)*	0.00	0.00	0.00	0.00	874.40	26,855.75	0.00	0.00	0.00	874.40
MARTIN	(25)*	0.00	0.00	0.00	0.00	0.00	0.00	0.00	0.00	145.62	145.62
HWSBCHD		0.00	0.00	0.00	0.00	0.00	0.00	0.00	0.00	422.99	422.9
OCCODUMN BAY		0.00	0.00	0.00	0.00	0.00	0.00	0.00	0.00	642.07	642.07
PLUN TREE ISLAND		0.00	0.00	0.00	0.00	0.00	0.00	0.00	0.00	3,501.68	3,501.6
PRESQUILE		0.00	0.00	0.00	0.00	0.00	0.00	0.00	0.00	1,328.92	1,328.9
RAPPANAMOOK REVER		0.00	0.00	0.00	0.00	260.00	672,000.00	0.00	0.00	4,456.31	4,736.3
WALLOPS ISLAND		0.00	0.00	0.00	0.00	0.00	0.00	0.00	0.00	3,373.00	3,573.00
TOTAL	10	575.80	1,058,000.00	0.00	0.00	22,154.26	11,685,204.64	0.00	0.00	103,567.68	125,741.9
MASHENGTON											
COLLHEIA		0.00	0.00	0.00	0.00	11,361.77	426,346.04	0.00	0.00	18,254.50	29,596.2
COMBOY LAKE		331.00	1,088,500.00	0.00	0.00	5,904.96	2,019,100.00	718.29	400,000.00	281.60	6,904.85
FSA INTEREST WA		0.00	0.00	0.00	0.00	0.00	0.00	0.00	0.00	958.98	958.9
LITTLE PEND OREILLE	- 1	0.00	0.00	0.00	0.00	4,216.65	27,414.00	0.00	0.00	38, 376.92	42,595.5
HOWRY	- 1	0.00	0.00	0.00	0.00	185.16	865.00	0.00	0.00	15,340.54	15,525.70
MISQUALLY		0.00	0.00	0.00	0.00	2,461.26	3,647,447.37	.95	3,000.00	1,258.02	3,719.8
PIERCE		0.00	0.00	0.00	0.00	0.00	0.00	0.00	0.00	329.38	329.3
RIDGEFIELD		0.00	0.00	0.00	0.00	4,670.16	4,033,600.00	1.74	21.00	545.80	5,217.70
SACOLE HOUNTAIN		0.00	0.00	0.00	0.00	0.00	0.00	0.00	0.00	161,485.95	161,485.9
SAH JUAN ISLANCIS	- 1	0.00	0.00	0.00	0.00	0.00	0.00	0.00	0.00	448.53	448.5
торренден		0.00	0.00	0.00	0.00	1,762.80	599, 137.00	1.29	0.00	214.75	1,978.8
TURNOULL		0.00	0.00	0.00	0.00	13,829.32	355,411.38	0.00	0.00	5,982.75	17,812.0
UMTILLA	(4) -	0.00	0.00	0.00	0.00	0.00	0.00	0.00	0.00	14,875.88	14,875.8
VILLAPA		0.00	0.00	0.00	0.00	8,616.42	5,122,010.74	.12	0.00	6,897.71	15,514.2
TOTAL	12	331.00	1,086,500.00	0.00	0.00	53,008.50	16,251,351.55	721.99	405,021.00	263,211.24	316,941.7

ANNUAL REPORT OF THE KIGRATORY BIRD CONSERVATION CONCESSION HIGHATORY BIRD CONSERVATION FUND ACQUISITIONS

TABLE ONE

MATICINAL HIGRATORY BIRD AREAS IN THE CONTESMINOUS UNITED STATES

	Т		FISCAL YEAR HBC	F ACQUISITION			CUMULATT	VE TOTALS AT END	OF FISCAL YEAR		
120000000000000000000000000000000000000	T	12.20		THOUSE OF			HBCF	8		ALL OTHER	TOTAL
STATE AND UNIT	1	PURO	KSED	EASEMENT O	r LDASE	PUROV	S80	EASEMENT O	r Lease	ACRES	ACRES
in the second	_	ACRES	COST	ACRES	COST	ACRES	0051	ACRES	COST		nones
EST VIRGINIA	1										
FSA INTEREST W	••	0.00	0.00	0.00	0.00	0.00	0.00	0.00	0.00	6.37	8.37
TOTAL	0	0.00	0.00	0.00	0.00	0.00	0.00	0.00	0.00	8.57	8.57
MISCONSIN											
FSA INTEREST WI	• •	0.00	0.00	0.00	0.00	0.00	0.00	0.00	0.00	920.00	920.00
HORICON	- 1	0.00	0.00	0.00	0.00	20,874.90	473,257.42	29.00	356.00	277.95	21,181.85
NECEDANI		0.00	0.00	0.00	0.00	244.92	3,194.26	0.00	0.00	43,450.94	43,695.86
TREMPEALEAU		0.00	0.00	0.00	0.00	0.00	0.00	0.00	0.00	6,198.65	6,198.83
TOTAL	3	0.00	0.00	0.00	0.00	21,119.82	476,431.68	29.00	356.00	50,847.72	71,996.54
MOHENG											
BANFORTH		0.00	0.00	0.00	0.00	964.80	6,368.00	0.00	0.00	201.25	1,166.03
CONEVILLE NEACOLS	1	0.00	0.00	320.00	4,167.68	4,758.89	2,101,412.61	320.00	4,167.68	3,528.43	8,587.32
FSA INTEREST WY	• •	0.00	0.00	0.00	0.00	0.00	0.00	0.00	0.00	3,132.75	5,132.75
HUTTON LAKE		0.00	0.00	0.00	0.00	1,815.49	7,943.00	0.00	0.00	152.85	1,968.34
PATHFINDER		0.00	0.00	0.00	0.00	0.00	0.00	0.00	0.00	16,806.90	16,806.90
SEEDSKADEE		0.00	0.00	0.00	0.00	0.00	0.00	0.00	0.00	27,250.22	27,250.22
TOTAL	5	0.00	0.00	320.00	4,167.68	7,519.18	2,115,728.61	320.00	4,167.68	51,052.38	58,891.56
GRAND TOTAL	84	16,760.20	16,902,382.97	(102.29)	190,927.80	2,272,627.58	434,586,260.40	151,330.26	63,976,402.61	7,256,191.32	9,659,711.82

(1) Also in Gergia
(2) * California
(3) * Arizona
(4) * Orezon
(5) * Alabama
(6) * Florida
(6) * Florida
(7) * South Carolina
(8) * Missouri
(9) * Ioaa, Minnesotra and Visconsin
(10) * Nebrasca
(11) * Illinois
(12) * Texas
(13) * Texas
(13) * Texas
(15) * Texas
(15) * Texas
(15) * Texas
(15) * Texas
(16) * Virginia
(16) * Virginia
(16) * Virginia
(17) * Neb Mexico
(18) * Illinois, Ioaa and Visconsin
(19) * Ioaa
(20) * South Dadita
(20) * South Dadita
(20) * South Dadita
(20) * South Carolina
(20) * South Carolina
(22) * Mexican
(23) * Mexican
(24) * North Carolina
(25) * Illinois, Ioaa and Minnesota
(26) * Mexican
(27) * Mississippi
(28) * Louislana
(29) * Sestington
(27) * Mississippi
(28) * Louislana
(29) * Mexican
(29) * Mexican
(29) * Mexican
(20) * Mexican
(20) * Mexican
(21) * Mexican
(22) * Mexican
(23) * Mexican
(24) * Mexican
(25) * Mississippi
(26) * Mexican
(27) * Mississippi
(28) * Louislana
(29) * Mexican
(29) * Mexican
(20) * Mexican
(20)

ANNUAL REPORT OF THE MIGRATORY BLIPD CONSERVATION COMMISSION MIGRATORY BLIPD CONSERVATION FUND ACQUISITIONS

CARLE THO

NATIONAL NATESFOR PRODUCTION AREAS

		FISCAL YEAR HEX	F ACCUISITION			CUMULAT	IVE TOTALS AT ENC	OF FISCAL YEAR		
STATE AND UNIT	PURC	ASED	EASEMENT (OR LEASE		нес			ALL OTHER	TOTAL
					PUROV		EASDERT C		ACRES	ADES
	ACRES	COST	ACRES	COST	ACRES	COST	ACNES	COST		
1040										
OKFORD SLOUGH	0.00	0.00	0.00	0.00	1,878.41	580,000.00	0.00	0.00	0.00	1,878.41
TOTAL 1	0.00	0.00	0.00	0.00	1,678.41	530,000.00	0.00	0.00	0.00	1,878.41
IO.A.										
ecoe	0.00	0.00	0.00	0.00	391.53	599,600.00	0.00	0.00	0.00	391.33
BUENA VISTA	0.00	0.00	0.00	0.00	69.09	169,000.00	0.00	0.00	0.00	69.09
CSHO CORCO	0.00	0.00	0.00	0.00	2,494.25	2,882,677.82	5.70	10,200.00	0.00	2,499.95
CLAY	0.00	0.00	0.00	0.00	709.19	852,206.85	0.00	0.00	0.00	709.19
DICCINSON	210.00	286,650.00	0.00	0.00	4,261.13	5,030,516.00	98.00	57,725.00	655.34	4,994.47
BHET	199.53	507,000.00	0.00	0.00	1,445.85	1,895,075.00	16.00	40,000.00	249.99	1,711.54
GEDE	155.00	420,000.00	0.00	0.00	669.05	1,260,700.00	0.00	0.00	0.00	669.05
CATHRIE	0.00	0.00	0.00	0.00	185,53	295,840.00	0.00	0.00	0.00	185.58
HWKCOCK	0.00	0.00	0.00	0.00	802.70	545,480.26	7.00	2,250.00	0.00	809.70
RESSURE	400.00	942,000.00	0.00	0.00	1,876.15	3,169,738.25	25.00	28,775.00	137.50	2,036.65
OSCIDLA	0.00	0.00	0.00	0.00	0.00	0.00	37.00	17,250.00	4.00	41.00
PALO ALTO	0.00	0.00	0.00	0.00	627.56	844,092.65	224.00	222,850.00	58.00	909.54
POCAVENTAS	0.00	0.00	0.00	0.00	225.76	455,000.00	0.00	0.00	0.00	225.76
FOLK	0.00	0.00	0.00	0.00	110.00	241,500.00	0.00	0.00	0.00	110.00
sic	0.00	0.00	0.00	0.00	296.52	363,880.00	0.00	0.00	0.00	296.52
VINNEBAGO	200.00	400,000.00	0.00	0.00	1,025.15	1,138,300.31	105.00	54,025.00	0.00	1,128.19
WORTH	0.00	0.00	0.00	0.00	1,491.84	1,086,329.87	18.00	9,250.00	0.00	1,509.84
WIGHT	292.94	625,000.00	0.00	0.00	1,528.09	2, 228,025.00	0.00	0.00	0.00	1,528.09
TOTAL 18	1,417.47	2,980,650.00	0.00	0.00	18, 205. 19	25,007,961.99	533.70	422,325.00	1,064.85	19,825.72
MINE) ji		
CARLTON POND	0.00	0.00	0.00	0.00	1,068.21	18, 276.08	0.00	0.00	0.00	1,068.21
TOTAL 1	0.00	0.00	0.00	0.00	1,068.21	18,276.08	0.00	0.00	0.00	1,068.21
KLOKIGAN					50.00					
MOSON	0.00	0.00	0.00	0.00	160.00	170,000.00	0.00	0.00	0.00	160.00
VAN BLREN	0.00	0.00	0.00	0.00	77.08	43,600.00	0.00	0.00	0.00	77.05
TOTAL 2	0.00	0.00	0.00	0.00	257.08	213,600.00	0.00	0.00	0.00	257.06
KINESOTA										
ATIKIN	0.00	0.00	0.00	0.00	69.86	28,000.00	0.00	0.00	0.00	69.86
MOUR	0.00	0.00	226.73	137,300.00	11,756.70	3,162,020.56	2,012.14	533,335.10	10.81	13,779.65
BIG STONE	9%.25	146,275.00	379.34	175,159.60	11,502.69	2,294,645.88	8,065.43	1,516,201.16	0.00	19,568.12
BLUE EARTH	0.00	0.00	0.00	0.00	868.45	1,222,900.00	78.70	141,575.00	98.48	1,025.62
CARVER	0.00	0.00	0.00	0.00	0.00	0.00	4.9	68,976.50	219.00	266.57
CASS	0.00	0.00	0.00	0.00	0.00	0.00	0.00	0.00	43.00	43.00
DIIPPBA	0.00	0.00	17.40	12,100.00	244.10	127,050.00	57.00	32,900.00	0.00	301.10
CAY	0.00	0.00	10.00	7,900.00	10,385.89	2,979,545.18	3,338.42	772,797.15	0.00	15,724.51
CLEARATER	0.00	0.00	0.00	0.00	0.00	0.00	864.00	129,075.00	0.00	864.00
оптоносо	0.00	0.00	.54	1,000.00	2,945.14	1,380,053.85	192.85	107,375.00	0.00	3,137.9
DARDITA	0.00	0.00	0.00	0.00	73.90	201,747.00	0.00	0.00	.05	73.95
DUGAS	******	377,278	99.00	41,300.00	9,125.07	1,763,515.20	6,128.24	999,880.98	480.00	15,733.3
	0.00	0.00		10.4					77333	1000
FARIBAULT PREMION	20.66	25,000.00	0.00	0.00	830.06	800,991.80	129.37	110,775.00	0.00	959.4
				0.00	1,631.99	1,833,367.25		145,625.00	0.00	1,775.2
GWIT	0.00	0.00	66.00	59,900.00	9,885.77	2,609,508.12	3,607.10	1,313,004.00	165.06	13,657.9

Annual report of the Higratory BIRD congeniation compassion Higratory BIRD congeniation fund acquisitions

TABLE TAD

MITIONAL VATERFOAL PRODUCTION AREAS

1		FISCAL YEAR HEX	a made serior			HECE	VE TOTALS AT ENO			
STATE AND UNIT	PURON	ASED	EASEMENT O	R LEASE	PURDW		EASEMENT OF	LEASE	ALL OTHER	TOTAL
	ACRES	COST	ACRES	cost	ACRES	0051	ACRES	COST	ACRES	ACRES
INVESTIA	0.00	0.00	122.80	221,500.00	4,169.56	2,835,810.28	385.09	547,400.00	0.00	4,552.6
JACSON	1.30	1,600.00	0.00	0.00	13,224.88	4,980,725.93	4,264.65	562,451.60	1.68	17,491.3
ANDIYOKI NC QUI PARLE	0.00	0.00	100.70	51,950.00	3,728.79	905,439.73	1,657.07	652,741.00	278.63	5,664.4
	0.00	0.00	0.00	0.00	350.91	438,754.50	209.15	126,728.50	62.88	622.5
ES.ER	0.00	0.00	124.45	41,794.00	754.26	425,650.00	517.37	202,396.04	0.00	1,271.6
LINCOLN	0.00	0.00	0.00	0.00	1,553.56	1,269,720.00	280.80	134,455.00	0.00	1,854.1
LYON	0.00	0.00	0.00	0.00	5,399.33	853,558.90	4,947.00	161,511.00	0.00	10,346.
HANNEN	0.00	0.00	0.00	0.00	70.89	45,369.60	271.65	287,184.39	0.00	342.
KITSAN	0.00	0.00	0.00	0.00	951.66	1,136,795.00	739.27	456,944.90	0.00	1,690.
CLEDO	59.52	74,400.00	2.25	3,000.00	4,708.99	3,972,224.10	2,258.14	928,342.00	0.00	6,967.
EDER	73333	0.00	0.00	0.00	1,281.18	1,305,977.00	21.00	44,300.00	640.00	1,942.
CRAY	0.00	0.00	0.00	0.00	521.65	580,802.00	26.00	15,600.00	0.00	507.
COLES		0.00	0.00	0.00	1,120.00	400,000.00	0.00	0.00	0.00	1,120.
CRWN	0.00	12,375.00	295.50	121,900,00	20,814.38	6,879,052.26	14,026.43	3,032,455.25	92.29	34,933.
OTTER TAIL	0.00	0.00	0.00	0.00	11,537.35	2,169,752.86	1,743.80	263,925.00	0.00	13,281.
POLK	0.00	0.00	138.00	64,650.00	12,755.79	2,396,245.07	8,913.08	1,055,152.20	208.32	21,877.
POPE	40.00	66,300.00	0.00	0.00	1,153.05	1,396,340.00	0.00	0.00	0.00	1,133.
REWILLE	0.00	0.00	0.00	0.00	315.60	438,999.35	570.74	469,441.25	96,50	782.
RICE	0.00	0.00	0.00	0.00	0.00	0.00	11.00	9,350.00	0.00	11.
eox	3000	0.00	0.00	0.00	40.00	109,200.00	164.21	248,001.00	0.00	204.
SCOTT	0.00		0.00	0.00	795.52	1,007,681.32	25.25	173,190.00	112.36	1,159.
SIBLEY	156.31	276,981.32	0.00	0.00	9,069.71	2,710,733.87	1,312.33	506, 926.70	204.00	10,586.
STEARS	170.00	60,000.00	0.00	0.00	630.11	653,244.00	0.00	0.00	0.00	630.
STEELE		0.00	27.00	17,650.00	9,561.71	3,447,001.64	1,206.00	538,615.00	35.22	10,802.
STEVENS	-7.00	10000	0.00	0.00	7,601.12	1,804,930.17	1,844.87	694,819.40	0.00	9,445.
9477	0.00	0.00	0.00	0.00	802.85	385,672.20	16.00	7,680.00	0.00	818.
1000	0.00	0.00	DESCRIPTION OF THE PROPERTY OF	0.00	4, 105, 55	1,469,588.63	1,284.45	193,305.00	0.00	5,390.
TRAVERSE	0.00	0.00	0.00	200		408,000.00	0.00	0.00	0.00	248.
MASECA	248.78	408,000.00	0.00	0.00	248,78 56.65	31,157.50	168.42	112,209.80	0.00	225.
MATONAN	0.00	0.00		0.00	2,196.43	702,564.35	309.00	93,750.00	0.00	2,505.
MUKIN	0.00	0.00	0.00			2,527,820.90	437.50	225,575.00	0.00	2,958.
WIGHT	0.00	0.00	0.00	0.00	2,500.92 959.58	703,685.30	25.09	96,027.40	0.00	1,194
YELLOW MEDICINE	0.00	0.00	0.00	0.00						
TOTAL 47	1,292.07	1,068,951.32	1,609.71	957,103.60	182, 298.36	66,791,857.25	72,535.62	17,471,997.52	2,708.28	257,542
ONTAVA										
BLAINE	0.00	0.00	0.00	0.00	2,435.26	167,340.00	2,604.20	179,350.00	0.00	5,039.
CASCAGE	0.00	0.00	0.00	0.00	727.46	299,606.00	78.00	15,550.00	0.00	805.
OOJEAU	0.00	0.00	0.00	1,541.00	2,136.13	538,543.00	501.00	19,326.00	0.00	2,637
OWIES	0.00	0.00	0.00	0.00	1,080.58	97,669.00	472.65	41,125.00	546.52	2,099
FLATHEAD	0.00	0.00	0.00	0.00	4,410.31	2,246,518.00	0.00	0.00	807.92	5,218
GLACIER	0.00	0.00	0.00	0.00	94.20	17,898.00	9,721.83	919,045.00	96.50	9,912
COLDEN VALLEY	0.00	0.00	0.00	187.68	760.27	76,427.00	160,00	4,974.61	0.00	920
KILL	0.00	0.00	0.00	851.00	0.00	0.00	918.00	80,021.00	578.95	1,296
LAKE	110.00	297,000.00	12.00	0.00	1,480.86	1,460,555.00	4,146.05	3,103,430.00	1,787.14	7,414
LBAIS AND CLARK	0.00	0.00	0.00	0.00	0.00	0.00	1,525.50	424,100.00	320.00	1,845
LIBERTY	0.00	0.00	0.00	0.00	0.00	0.00	428.00	14,100.00	0.00	426
MISSELSHELL	0.00	0.00	0.00	720.00	532.45	163,001.00	160.00	5,915.00	0.00	692
PETROLEIM	0.00	0.00	0.00	0.00	40.00	25,800.00	0.00	0.00	0.00	40
PHILLIPS	0.00	0.00	550.64	130,458.16	6,328.63	1,206,863.00	25,813.05	1,606,412.12	559.50	30,701

ANNUAL REPORT OF THE HIGHATORY BIRD CONSERVATION COM-ISSION MIGHATORY BIRD CONSERVATION FUND ACQUISITIONS

TABLE THO

NATIONAL WATERFOAL PRODUCTION AREAS

	1		FISCAL YEAR HE				HEC	IVE TOTALS AT EN	1011		
STATE AND UNIT		PURCH	.SED	EASEMENT	OR LEASE	PUROV		EASDIENT (10 1 E16E	ALL OTHER	TOTAL
	- 1	ACRES	0051	ACRES	COST	ACRES	COST	ACRES	COST	ACRES	ACRES
OITANA											
PONDERA	- 1	0.00	0.00	4,956.28	1,186,600.00	640.00	95,000.00	8,487.01	1,760,000.00	0.00	9,127.
POMELL	- 1	0.00	0.00	0.00	0.00	1,419.60	458,084.00	22,444.06	6,205,685.00	3,191.42	27,055.
ROOSEVELT	- 1	0.00	0.00	0.00	0.00	179.20	14,000.00	7,402.42	392,500.00	0.00	7,581.
SHERIDAN	- 1	0.00	0.00	0.00	0.00	9,348.01	950,442.25	9,703.70	679,255.00	1,710.15	20,761.
STILLATER	- 1	0.00	0.00	0.00	0.00	1,828.10	207,625.00	0.00	0.00	.38	1,828
TETON	2	0.00	0.00	0.00	0.00	1,486.05	376,253.00	4,964.42	78,500.00	136.04	6,586
TOOLE	- 1	0.00	0.00	0.00	0.00	4,329.18	985,964.00	12,161.09	916, 245.00	5.28	16,495
VALLEY	- 1	0.00	0.00	0.00	0.00	0.00	0.00	201.00	28,160.00	0.00	201
YELLO.STONE		0.00	0.00	0.00	0.00	486.42	55,600.00	0.00	0.00	0.00	486
TOTAL	25	110.00	297,000.00	5,498.92	1,320,357.84	39,742.91	9,437,186.25	109,891.98	16,473,643.73	9,539.76	159,174
				2,	1,222,221.01	27,1 42.51	,,,,,,,,,,,,,,,,,,,,,,,,,,,,,,,,,,,,,,,	107,071.20	10,43,00.73	7,207.10	1,0,114.
EBRASIA				22		7/2 W/W/	120000000000	2222	00000000	(1250)	2-210
NOMES		0.00	0.00	0.00	1,788.98	160.00	110,000.00	160.00	11,316.89	254.56	554
CLAY		0.00	0.00	0.00	0.00	4,496.27	1,622,444.00	0.00	0,00	1,868.31	6,364
TLUCKE		0,00	0.00	0.00	0.00	2,957.60	1,142,453.00	6.60	24.00	400.00	3,344
FRANKLIN	- 1	0.00	0.00	0.00	0.00	1,625.96	402,698.00	0.00	0.00	157.34	1,785
DOSPER .	35	0.00	0.00	0.00	0.00	1,451.50	23,925.00	0.00	0.00	0.00	1,451
MIL	•	0.00	0.00	0.00	0.00	326.77	433,000.00	0.00	0.00	320.70	649
HAMELTON	- 1	0.00	0.00	0.00	0.00	400.00	407,450.00	0.00	5,899.02	726.00	1,126
KEARNEY	•	0.00	0.00	0.00	0.00	2,874.43	657,681.00	0.00	0.00	175.50	3,049
PHELPS		0.00	0.00	0.00	0.00	4,195.14	3,052,111.00	0.00	0.00	400.00	4,595.
POUX FSA		0.00	0.00	0.00	0.00	0.00	0.00	0.00	0.00	140.78	140.
SALINE FSA		0.00	0.00	0.00	0.00	0.00	0.00	0.00	0.00	104.35	104.
SBJARD		0.00	0.00	0.00	0.00	263.38	101,746.45	0.00	0.00	187.76	471.
TORK	•	0.00	0.00	0.00	0.00	679.20	194,429.00	0.00	0.00	241.00	920.
TOTAL	11	0.00	0.00	0.00	1,786.98	19,482.25	8,357,955.45	166.60	17,259.91	4,956.32	24,555.
DRITH DARDITA											
IMMES	•	0.00	0.00	0.00	0.00	6,661.68	958,087.00	17,296.00	770,735.00	2,059.20	26,016.
BENSON		0.00	0.00	0.00	0.00	7,322.66	607,908.00	35,530.00	987,455.00	4,857.67	47,690.
BOTTINEAU	-	0.00	0.00	329.00	77,075.00	2,334.06	200,763.00	28,796.84	1,265,506.00	864.41	31,997.
BURKE	- 1	0.00	0.00	184.00	42,725.00	3,544.19	180,068.00	26,028.00	598,630.00	15,259.58	44,881
BURLETCH		0.00	0.00	0.00	0.00	9,451.44	1,899,164.00	25,087.00	513,700.00	7,246.75	41,785.
CASS	- 1	0.00	0.00	0.00	0.00	3,424.81	625,044.00	1,709.00	133,825.00	50.90	5,184
CAVALIER	.	0.00	0.00	0.00	0.00	10,129.12	1,354,471.00	13,550.00	250,540.00	1,063.71	24,762
OLOGEA		0.00	0.00	0.00	0.00	9,735.40	1,150,816.00	26,208.80	914,776.00	12,070.29	48,014.
DIVIDE	- 1	0.00	0.00	0.00	0.00	9,444.62	474,790.00	34,574.09	646,785.00	1,317.65	45,336
EDOY	- 1	0.00	0.00	0.00	0.00	4,627.21	498,001.00	11,810.63	314,995.00	446.34	16,884
9406		0.00	0.00	0.00	0.00	3, 135.29	174,321.75	11,492.00	262,790.00	786.60	15,415
FOSTER		0.00	0.00	0.00	0.00	1,487.07	96,568.00	6,828.00	200,465.00	0.00	8,315
OWO FORKS		625.02	536,760.00	0.00	0.00	5,981.98	1,213,522.05	1,118.00	46,485.00	641.26	7,741
RIGIS		0.00	0.00	0.00	0.00	3,069.46	573,990.00	16,677.00	556,830.00	23.05	19,969
HETTINGER	- 1	0.00	0.00	0.00	0.00	0.00	0.00	0.00	0.00	1,202.60	1,202
KIDDER		0.00	0.00	0.00	0.00	5,633.88	438,439.00	63,229.00	964,580.00	5,875.80	74,738
IA HOURE		0.00	0.00	0.00	0.00	4,799.96	505,095.00	13,121.40	509,949.00	1,590.19	19,511
LOGAN		0.00	0.00	272.00	21,600.00	11,226.24	1,006,598.00	36,111.60	695,186.00	5,170.54	52,508
HOIENRY		0.00	0.00	1,743.00	108,275.00	4,888.80	374,404.50	27,796.00	805,170.00	16,319.49	49,006
CINTOSH		0.00	0.00	58.00	2,700.00	17,373.48	1,368,865.00	29,761.00	709,000.00	570.08	47,704
					7		7.5				-,

ANNUAL REPORT OF THE HIGHATORY BIRD CONSERVATION CON-HISSION HIGHATORY BIRD CONSERVATION FUND ACQUISITIONS

TABLE TWO

NATIONAL WATERFOLL PRODUCTION AREAS

	t				10/0/2004		HEC			200, 200, 200	27,2372,24
STATE AND UNIT		PURDW	SED	EASEMENT	OR LEASE	PURDV	GED	EASEMENT O	R LEASE	ALL OTHER	TOTAL
		ACRES	COST	ACRES	COST	ACRES	COST	ACRES	cost	ACRES	ACRES
ORTH DAVIOTA											
OUNTRAIL		0.00	0.00	728.00	102,125.00	10,155.10	940,661.00	29,619.40	765,550.00	14,326.22	54,100.7
ELSON		0.00	0.00	0.00	0.00	3,203.25	174,341.00	37,863.20	1,336,446.00	779.91	41,866.3
PORINA		0.00	0.00	0.00	0.00	2,258.56	218,678.00	139.00	1,900.00	252.30	2,649.8
PLENCE	.	0.00	0.00	0.00	0.00	8,407.74	922,055.00	36,246.00	1,162,285.00	9,716.37	54,570.1
WEEY		0.00	0.00	0.00	0.00	8,225.00	1,144,252.00	28,730.00	821,835.00	1,637.55	38,992.5
WGOI	- 1	0.00	0.00	0.00	0.00	4,315.02	617,357.00	20,111.00	1,455,675.00	3,085.06	27,509.0
EMILLE		0.00	0.00	358.00	124,875.00	311.09	25,525.00	15,381.00	1,352,266.00	22.60	15,714.6
RICHAND		0.00	0.00	68.00	20,265.00	5,992.25	958,052.00	1,927.80	349,220.00	4,029.00	11,949.0
KOLETTE	- 1	0.00	0.00	0.00	0.00	5,694.05	759,347.00	19,893.01	429,420.00	722.96	26,310.0
SARCENT		0.00	0.00	107.00	32,500.00	3,537.46	305,439.00	14,219.00	846,036.00	7,191.79	24,948.2
SHERIDAN	.	0.00	0.00	951.00	100,325.00	7,661.50	468,427.00	30,164.39	962,795.00	15,418.88	53,244.7
STEELE		0.00	0.00	0.00	0.00	3,249.25	558,345.00	4,045.00	274,320.00	338.30	7,632.5
STUTSHAN	.	0.00	0.00	15.00	1,350.00	25,447.91	1,308,016.00	41,555.70	958,542.00	15,448.80	80,452.4
TOMER	.	0.00	0.00	0.00	0.00	3,857.02	494,146.00	24,338.00	485,990.00	2,310.94	30,485.5
TRATUL	1.5	0.00	0.00	0.00	0.00	719.25	75,109.00	254.00	4,880.00	0.00	953.2
ALSH	.	0.00	0.00	0.00	0.00	1,395.19	98,128.00	8,758.40	118,801.00	731.25	10,882.8
MAD	1	0.00	0.00	742.00	96,050.00	5,868.09	489,211.00	38,728.61	1,388,964.00	4,673.37	49,270.0
eus	.	0.00	0.00	101.00	9,800.00	7,471.61	1,153,059.00	13,242.00	606,952.00	3,473.62	24,187.
ALLING		0.00	0.00	0.00	0.00	4,163.17	278,057.00	8,298.00	214,100.00	606.00	13,067.
		0,00									
TOTAL.	40	625.02	336,760.00	5,837.00	757,140.00	258,250.11	24,865,352.30	821,395.87	25,921,459.00	174,445.99	1,234,089.5
OUTH DAYDTA											
AURORA		0.00	0.00	1,144.00	258,095.00	4,716,08	622,316.00	29,500.48	2,952,655.00	495.90	34,512.4
BEADLE		620.65	378,596.50	1,979.00	498, 215.00	7,256.45	1,651,212.69	33,095.15	3,228,810.00	1,635.70	41,987.3
DON HOME	.	0.00	0.00	0.00	0.00	1,174.17	325,624.90	159.00	4,305.00	95.73	1,426.5
BROOKINGS		0.00	0.00	44.00	9,375.00	6,051.85	1,430,276.70	6,256.28	1,182,876.00	1,285.50	13,543.4
BRO-N		0.00	0.00	2,048.88	459,365.00	4,094.95	819, 225.80	47,711.90	5,784,811.00	1,295.39	53,102.
BRULE		0.00	0.00	1,952.84	414,530.00	1,074.13	89,404.00	16,727.26	1,104,465.00	889.43	18,640.0
BLFFALD		0.00	0.00	0.00	0.00	0.00	0.00	1,525.61	48,000.00	0.00	1,525.0
CAMPBELL		0.00	0.00	529.00	59,380.00	1,919.71	185,541.00	21,117.71	1,462,480.00	395.00	25,432.4
OWRLES HIX		0.00	0.00	539.56	112,410.00	4,098.15	1,142,147.00	6,499.19	509,835.00	1,167.81	11,765.1
CLARK		0.00	0.00	827.60	92,175.00	5,873.11	614,503.90	43,928.52	2,507,475.00	1,013.25	50,814.6
CLAY		0.00	0.00	0.00	0.00	40.00	8,000.00	7.00	200.00	52.50	99.5
CODINGTON		0.00	0.00	42.00	10,755.00	5,089.31	862,857.70	9,816.45	633, 275.00	1,456.65	16,362.
CORSON FSA		0.00	0.00	0.00	0.00	0.00	0.00	0.00	0.00	1,105.90	1,105.
OW/ISON		5.40	1,620.00	0.00	0.00	229.92	24,540.00	179.00	14,365.00	175.10	584.4
DAT		0.00	0.00	725.36	66,900.00	6,332.63	457,107.00	43,497.81	2,855,470.00	1,599.32	51,429.
DELUEL		75.58	84,250.00	243.00	36,400.00	3,186.37	459,022.00	20,702.35	1,555,800.00	1,605.48	25,492.
DBJEY FSA		0.00	0.00	0.00	0.00	0.00	0.00	0.00	0.00	956.80	956.
DUGLAS		0.00	0.00	0.00	0.00	3,852.05	647,691.00	3,187.17	181,965.00	713.17	7,752.
EDIUCS		0.00	0.00	3,742.87	406,000.00	8,965.76	1,717,201.00	113,336.69	7,666,700.00	983.80	125,266.
FALLK		0.00	0.00	3,464.06	337,725.00	2,566.88	480,995.00	125,511.22	7,282,357.00	1,425.40	127,503.
CRANT		0.00	0.00	863.78	106,800.00	5,362.99	1,005,000.00	15,254.87	878,090.00	0.00	20,617.
HARDN FSA		0.00	0.00	0.00	0.00	0.00	0.00	0.00	0.00	1,806.10	1,806.
HANTIN LOV		0.00	0.00	131.80	14,810.00	3,375.89	943,958.00	6,020.24	1,006,305.00	323.90	9,720
HWO HWELK		0.00	0.00	4,295.06	622,250.00	3,671.31	580,260.35	45,286.35	2,929,010.00	1,730.30	50,687
				2.00				2,680.48	136,150.00	132,80	3,868
HANSON	- 1	240.00	198,000.00		1,000.00	1,075.60	281,853.00	744.50	100000000000000000000000000000000000000	(S)	1000000
HUGHES	· ·	0.00	0.00	297.50	27,500.00	455.99	82,800.00		48,825.00	0.00	1,200.
HUTCHENSON		0.00	0.00	0.00	0.00	789.51	227,646.25	1,013.00	125,725.00	172.50	1,975.

ANNUAL REPORT OF THE HIGHATORY BIRD CONGERNATION COMMISSION HIGHATORY BIRD CONGERNATION FUND ACQUISITIONS

TABLE THO

NATIONAL MATERFOLAL PRODUCTION AREAS

	-		FISCAL YEAR HEC	ACCURSITION				IVE TOTALS AT ENO	OF FISCAL YEAR		
STATE AND UNIT		PURCH	ASED	EASEMENT	OR LEASE		нес	F		ALL OTHER	TOTAL
	-				9222	PURDY		EASEMENT O	2000	ACRES	ACRES
		ACRES	COST	ACRES	cost	ACRES	COST	ACRES	COST		NEW W
ATURA HTUC											
HYDE	•	0.00	0.00	2,362.53	280,710.00	0.00	0.00	24,616.37	1,579,255.00	3,213.26	27,529.6
JENALO	•	0.00	0.00	89.00	13,510.00	1,430.40	217,041.00	20,755.95	1,662,490.00	73.40	22,911.7
JONES FSA		0.00	0.00	0.00	0.00	0.00	0.00	0.00	0.00	252.00	252.0
KINGSBURY	-	0.00	0.00	1,068.11	274,445.00	5,256.36	1,28,25.50	22,722.99	2,157,303.00	2,751.67	30,730.8
LAKE	*	0.00	0.00	1,008.58	547,370.00	5,584.50	1,199,017.75	5,511.85	1,110,820.00	852.74	11,949.0
LINCOLN		0.00	0.00	0.00	0.00	177.22	39,925.00	300.50	112,645.00	0.00	47.7
HASHILL		0.00	0.00	1,062.55	126,670.00	10,364.79	1,925,929.00	55,499.52	3,659,508.00	654.88	66,519.1
HCCCCCK		0.00	0.00	576.80	200,070.00	3,362.96	680,845.60	6,294.00	884,280.00	885.37	10,492.3
HOTHERSON		0.00	0.00	1,770.86	118, 285.00	19,242.61	3,573,536.80	126,887.36	6,089,490.00	9,280.24	155,410.2
KENER		0.00	0.00	1,382.12	454,035.00	1,537.04	151,040.00	18, 274.12	2,615,390.00	1,299.80	21,110.9
HIMBWA		0.00	0.00	0.00	0.00	4,488.84	1,096,786.00	1,640.96	351,295.00	10.00	6,139.8
HOODY		0.00	0.00	2.00	950.00	2,905.78	927,478.85	775.00	177,655.00	705.89	4,384.6
POTTER		0.00	0.00	10.00	3,100.00	652.63	71,179.00	22,786.25	1,268,545.00	415.10	25,853.9
ROBERTS		0.00	0.00	334.00	32,750.00	5,032.73	625,710.80	48,506.78	2,739,803.00	2,255.70	55,795.2
SWEDIN		0.00	0.00	429.62	100,510.00	95.00	5,250.00	35,418.85	2,872,195.00	535.40	36,007.
SPIK .		0.00	0.00	320.00	31,300.00	2,226.43	386,680.00	24,961.65	2,631,961.00	992.90	28,180.5
STANLEY FSA		0.00	0.00	0.00	0.00	0.00	0.00	0.00	0.00	1,404.80	1,404.6
SALLY		0.00	0.00	2,784.81	292,060.00	266.48	9,995.00	3,474.81	384,840.00	554.70	4,075.
TRIPP FSA	** *	0.00	0.00	0.00	0.00	0.00	0.00	0.00	0.00	5.90	5.1
TURNER	.	0.00	0.00	0.00	0.00	850.09	430,044.90	355.00	106,090.00	126.90	1,329.
UNION		0.00	0.00	0.00	0.00	96.02	22,531.00	0.00	0.00	0.00	96.0
WALKERTH		0.00	0.00	38.00	3,320.00	1,524.54	191,800.00	16,795.12	1,168,590.00	553.30	18,870.
YANKTON	-	0.00	0.00	0.00	0.00	294.63	128,562.00	125.00	5,375.00	225.50	641.
		20000-000		0.00		10000000		3030000			7.8330
TOTAL	4	941.63	622,466.50	36,087.24	5,994,750.00	146,637.84	27,618,547.49	1,027,251.87	75,657,459.00	49,819.06	1,225,708.7
ASCONSTN.											
ADARS	- 1	0.00	0.00	0.00	0.00	344.00	172,500.00	0.00	0.00	0.00	344.0
COLUMBIA	- 1	76.92	244,000.00	0.00	0.00	2,922.43	2,336,666.45	0.00	0.00	0,00	2,922.
DAVE	- 1	38.90	72,000.00	0.00	0.00	1,536.58	1,984,875.65	0.00	0.00	55.50	1,592.
000002	- 1	9.00	44,000.00	0.00	0.00	762.45	647,371.16	.43	1,000.00	92.96	855.
DUN	- 1	0.00	0.00	0.00	0.00	471.18	502,200.00	0.00	0.00	150.80	621.
FOND OU LAC	- 1	1.50	2,250.00	0.00	0.00	578.18	661,767.00	0.00	0.00	255.77	833.
JEFFERSON	- 1	0.00	0.00	0.00	0.00	249.79	241,259.00	0.00	0.00	0.00	249.
HWETOACC	- 1	0.00	0.00	0.00	0.00	120.00	88,000.00	0.00	0.00	0.00	120.
WADLETTE	- 1	0.00	0.00	0.00	0.00	259.97	119,480.00	0.00	0.00	0.00	259.
CZALKZE	- 1	0.00	0.00	0.00	0.00	536.30	679,413.40	0.00	0.00	0.00	586.
POLK	- 1	0.00	0.00	0.00	0.00	845.09	417,424.00	0.00	0.00	199.98	1,045.
ROCK	- 1	52.72	81,000.00	0.00	0.00	349.32	302,358.71	0.00	0.00	0.00	349.
SHEBOYGAN	- 1	213.67	669,636.94	0.00	0.00	329.38	788,636.94	0.00	0.00	206.60	597.
ST. CROIX	- 1	32.71	182,150.00	0.00	0.00	4,872.49	4,995,404.56	0.00	0.00	ZZ0.41	5,092.
WUSHA		0.00	0.00	0.00	0.00	252.50	243,000.00	0.00	6,000.00	0.00	252.
VIDNEBACO		0.00	0.00	0.00	0.00	1,642.33	1,272,300.00	0.00	0.00	75.94	1,918.
TOTAL	16	425.42	1,295,056.94	0.00	0.00	16,251.79	15,452,636.87	.43	7,000.00	1,259.96	17,512.
GRAND TOTAL	203	4,811.61	6,600,844.76	49,032.87	9,031,140.42	664,002.15	176, 295, 535.66	2,051,774.07	135,971,124.16	243,814.20	2,959,590.

These counties inclide interest transferred by the FSA
 Obdites interests transferred by the FSA
 FSA - FARM SERVICE AGENCY (FORMERLY FARMERS NOME ACHINISTRATION, DEPARTMENT OF ACRICULTURE)

North American Wetlands Conservation Fund (Summary) Fiscal Year 2002

The Migratory Bird Conservation Commission approved 101 standard wetland conservation project proposals for funding in Fiscal Year 2002 under the North American Wetlands Conservation Act. A total of \$74,531,874 from the North

American Wetlands Conservation Fund, together with \$261,153,404 in partner funds, are supporting 52 projects in the United States, 31 in Canada, and 18 in Mexico. The following tables provide summary and detailed allocation information.

Fiscal Year 2002

Projects Approved by the Migratory Bird Conservation Commission and Active Under the North American Wetlands Conservation Act

Country	Number of Projects	Act Funds	Partner Funds	Acres Affected
U.S.	52	\$44,525,147	\$216,950,404	634,590
Canada	31	\$27,008,153	\$ 37,460,453	7,292,747
Mexico	18	\$ 2,998,574	\$ 6,742,547	19,035
Total	101	\$74,531,874	\$261,153,404	7,946,372

UNITED STATES WETLANDS CONSERVATION STANDARD GRANT PROPOSALS APPROVED BY THE MIGRATORY BIRD CONSERVATION COMMISSION FOR FISCAL YEAR 2002 TABLE THREE

		NAWCA	Non-Fed	Non-Fed	Other Federal	Total	Total	Total	MRCC
Title	State	Grant (\$)	Match (\$)	Non-Match	Funds (\$)	Partners	Cost (\$)	1	Approval
B.K. Leach Memorial Conservation Area Addition	WO	866,666	2,577,845	0	3,085,000	5,662,845	6,662,843	2,909	37,155
Centennial Pothole Venture	Z	1,000,000	2,314,424	0	3,869,291	6,183,715	7,183,715		37,329
Channeled Scablands Focus Area I	WA	978,641	2,109,488	0	3,161,102	5,270,590	6,249,231	12,370	37,155
Chase Lake Area Wetland Project V	2	1,000,000	1,000,000	0	297,380	1,297,380	2,297,380	34,295	37,155
Chenier Plain Coastal Wetlands Restoration	4	999,364	2,145,723	0	10,580	2,156,303	3,155,667	29,237	37,329
Chesapeake Bay Initiative II	DE,MD,PA,VA,WV	533,000	1,532,628	0	0	1,532,628	2,065,628	9,811	37,419
Chickasawhatchee Swamp Habitat Conservation Project	ВA	1,000,000	22,315,000	0	0	22,315,000	23,315,000	19,700	37,329
Choctaw Island	AR	300,000	3,165,195	1,348,002	2,867,383	7,380,580	7,680,580	8,300	37,155
Columbia River Estuary Project	OR,WA	000'266	997,119	4,625,000	2,031,434	7,653,553	8,650,553	5,936	37,329
Comprehensive Bird Conservation, Red River Of The North	WN	798,335	2,236,593	4,280	0	2,240,873	3,039,208	3,594	37,329
Connecticut River: Northern Valley Conservation Project	NH,VI	914,000	9,257,000	0	3,500,000	12,757,000	13,671,000	82,829	37,329
East Bay Habitat Protection Project II	₩.	1,000,000	3,130,425	0	210,000	3,340,425	4,340,425	204	37,155
East Grand Traverse Bay Wetlands Initiative	W	1,000,000	3,050,000	0	0	3,050,000	4,050,000	1,104	37,155
Glacial Habitat Restoration Area IV	M	1,000,000	2,133,280	0	0	2,133,280	3,133,280	3,494	37,329
Grand Bay National Wildlife Refuge	MS	533,000	3,800,000	0	0	3,800,000	4,333,000	2,700	37,419
Green River State Forest	Κ	800,000	1,655,150	0	0	1,655,150	2,455,150	1,980	37,329
Heart Of The Chesapeake I	MD	1,000,000	10,653,000	0	0	10,653,000	11,653,000	19,318	37,155
Heart Of The Chesapeake II	W	991,000	10,650,000	0	0	10,650,000	11,641,000	19,359	37,329
High Plains Wetland Project	SD	890,000	1,873,679	0	250,000	2,123,679	3,013,679	1,932	37,155
Iowa Glaciated Wetlands Initiative	¥	700,000	1,114,717	0	1,016,400	2,131,117	2,831,117	2,789	37,155
Izembek NWR Complex I	AK	1,000,000	2,000,000	0	0	2,000,000	3,000,000	21,565	37,155
Lake St. Clair / Western Lake Erie Watershed Project	M	1,000,000	2,006,745	317,975	186,952	2,511,672	3,511,672	4,196	37,155
Lewis & Clark Floodplain Heritage Partnership I	MO	970,000	1,888,270	0	3,932,625	5,820,895	6,790,895	11,848	37,329
Lower Mississippi Valley Ecosystem III	AR,LA,MS	299,666	3,274,666	17,120	300,790	3,592,576	4,592,243	44,973	37,155
Lower Obion River I	N	1,000,000	2,853,994	0	1,833,000	4,686,994	5,686,994	5,807	37,329
Mcpherson Valley Wetlands IV	KS	557,135	1,398,172	0	30,000	1,428,172	1,985,307	1,537	37,155
Michigan Upper Peninsula Coastal Wetland II	MI	833,817	1,895,060	0	1,363,632	3,258,692	4,092,509	3,309	37,155
Mid - Mississippi Alluvial Valley Bird Conservation Area I	N	1,000,000	3,075,900	0	2,243,751	5,319,651	6,319,651	14,033	37,155
Middle Rio Grande Wetlands Project	NM	1,000,000	2,075,660	0	125,427	2,201,087	3,201,087	2,637	37,155
Middle Willamette Valley Floodplain Protection Project	OR	901,400	1,660,000	244,275	349,300	2,253,575	3,154,975	1,990	37,155
Missouri Coteau Habitat Conservation Project III	ND	800,000	839,247	0	0	839,247	1,639,247	43,329	37,329
Mobile - Tensaw Delta III	AL	1,000,000	4,068,200	1,845,000	0	5,913,200	6,913,200	12,682	37,329
Montana Hi-Line Prairie Wetland Project	MT	1,000,000	1,947,685	0	799,375	2,747,060	3,747,060	59,770	37,155
N. Delaware Wetlands Rehab Program - Old Wilmington Marsh		891,000	1,877,500	0	0	1,877,500	2,768,500	202	37,155
North Dakota Great Plains III	2	200,000	202,184	0	166,587	368,771	568,771	348	37,329
Northwest Ohio Wetlands Initiative	ы	1,000,000	4,241,348	0	1,135,000	5,376,348	6,376,348	3,052	37,329
Port Bolivar Wetlands Protection	¥	450,000	475,500	2,000	36,000	516,500	966,500	1,365	37,329
Poso Creek Flood Plain Wetland Habitat Project	S.	1,000,000	1,665,557	0	4,901,183	6,566,740	7,566,740	908'6	37,329
Rainwater Basin (East) Partnership Project	NE NE	724,610	984,610	0	1,678,327	2,662,937	3,387,547	5,683	37,155
Rocky Mountain Front Protection Project I	M	1,000,000	2,906,206	13,000	1,726,411	4,645,617	5,645,617	24,897	37,329
Skagit / Samish Priority Wetlands Habitat Prot. & Rest. II	WA	952,068	1,900,844	0	126,000	2,026,844	2,948,912	1,945	37,329
South Park Valley Premier Wetlands & Mountain Plover Habitat CO	8	1,000,000	1,566,000	1,200,000	0	2,766,000	3,766,000	10,217	37,329
South Shore Grays Harbor Project	WA	955,000	1,948,800	0	100,000	2,048,800	3,003,800	1,001	37,155

UNITED STATES WETLANDS CONSERVATION STANDARD GRANT PROPOSALS APPROVED BY THE MIGRATORY BIRD CONSERVATION COMMISSION FOR FISCAL YEAR 2002 TABLE THREE

Southeast Virginia Watersheds Project II	۸۸	502,974	1,059,165	0	1,352,363	2,411,528			37,155
Southeast Wisconsin Coastal Habitat Initiative III	×	869'966	1	0	0	2,112,949	3,108,587		37,155
Steptoe Valley Wetlands	2	200,000	1		2,000	1,036,372	1,536,372		37,155
The Port Susan Bay All Bird Initiative	WA	955,000		40,000	0	995,000	1,950,000		37,155
Threatened Habitats Project	SD	905,000	000'066	0	5,400,000	6,390,000	7,295,000	969'29	37,155
West Eugene - Long Tom Target Area	SO.	1,000,000		91,760	8,669,900	11,383,819	100		37,329
Wetlands Restoration Within The West Gulf Coastal Plain	¥	467,500		0	426,800	1,380,640	1,848,140	7	37,155
Whitehurst Marsh Acquisition II	*	1,000,000	4	0	0	4,368,079		CONT.	37,329
Wood River Roost Wetland	밀	260,000	901,711	499,070	55,240		2,016,021	648	37,329
Fiscal Year 2002 Totals Number of Projects 52	2	44,525,147	44,525,147 149,440,989	10,267,182	57,242,233	57,242,233 216,950,404 261,475,551	261,475,551	634,590	
U.S. SMALL GRANTS									
Fiscal Year 2002 Totals Number of Projects 42	2	1,931,799	8,955,538	1,958,634	2,222,519	2,222,519 13,136,691 15,068,490 11,708	15,068,490	11,708	

CANADIAN WETLANDS CONSERVATION PROPOSALS APPROVED BY THE MIGRATORY BIRD CONSERVATION COMMISSION FOR FISCAL YEAR 2002 TABLE FOUR

	Z.	MAWCA	9=	Consider	Total	Total	Total	COGN
	Conjugat	(a)	Motob (6)	Dodinariani	יייי ומום	Toron Contract	Ora	200
and a second sec		Grant (*)	Match (*)	Farmers (*)	Partners (*)	(\$) 1SOO	Acres	Approval
Alberta - Critical Wetland & Upland Habitat	AB	632,306	632,306	421,537	1,053,843	1,686,149	9,500	37,419
Alberta Habitat Program	AB,BC	2,949,750	2,949,750	464,400	3,414,150	6,363,900	33,800	37,419
Alberta Habitat Program	AB,BC	3,191,250	3,191,250	579,600	3,770,850	6,962,100	28,987	37,155
Bay Of Fundy Habitat Securement Project	NB,NS	199,800	199,800	132,975	332,775	532,575	900	37,419
Coastal & Intermountain British Columbia	BC	690,916	690,916	675,000	1,365,916	2,056,832	950	37,419
Cons Of Wetlands & Assoc Upland Habitats Coastal & Intermoun	BC	621,690	621,690	207,000	828,690	1,450,380	515	37,155
Critical British Columbia Coastal & Intermountain Wetland Habitats	BC	912,241	912,241	675,000	1,587,241	2,499,482	3,375	37,419
Manitoba - Critical Upland & Wetland Habitat	MB	658,125	658,125	438,750	1,096,875	1,755,000	8,960	37,419
Manitoba Prairie Parkland Program	MB	1,251,450	1,251,450	36,450	1,287,900	2,539,350	9,337	37,419
Manitoba Prairie Parkland Program	MB	1,595,280	1,595,280	41,400	1,636,680	3,231,960	9,111	37,155
New Brunswick Wetlands	NB	175,950	175,950	124,200	300,150	476,100	1,496	37,155
New Brunswick Wetlands Conservation	NB	172,125	172,125	128,925	301,050	473,175	1,127	37,419
Newfoundland & Labrador Coastal & Inland Freshwater Wetlands	NF	51,300	51,300	45,225	96,525	147,825	610	37,419
Newfoundland & Labrador Coastal & Inland Freshwater Wetlands	N.	56,580	56,580	37,950	94,530	151,110	790	37,155
Nova Scotia Coastal & Inland Wetlands	NS	120,825	120,825	100,575	221,400	342,225	722	37,419
Nova Scotia Coastal & Inland Wetlands	NS	127,650	127,650	84,870	212,520	340,170	1,221	37,155
Ontario Regional Project	NO	742,440	742,440	494,730	1,237,170	1,979,610	1,215	37,155
Ontario Regional Project	NO	899,775	899,775	614,250	1,514,025	2,413,800	1,490	37,419
Ontario Wetland Habitat Conservation Project	NO	337,500	337,500	224,842	562,342	899,842	1,000	37,419
Ontario Wetland Habitat Fund Program	NO	138,000	138,000	333,891	471,891	609,891	4,000	37,155
Potholes Plus Project	MB	425,925	425,925	192,375	618,300	1,044,225	6,350	37,419
Prince Edward Island Wetlands In The Agricultural Landscape	PE	88,320	88,320	155,250	243,570	331,890	1,371	37,155
Prince Edward Island Wetlands In The Agricultural Landscape	PE	105,975	105,975	98,550	204,525	310,500	1,028	37,419
Quebec / St. Lawrence & Adjoining Landscapes	oc	440,220	440,220	370,530	810,750	1,250,970	7,000	37,155
Quebec / St. Lawrence & Adjoining Landscapes	ac	449,550	449,550	309,825	759,375	1,208,925	2,500	37,419
Saskatchewan Critical Wetland & Upland Habitat	SK	632,800	632,800	421,900	1,054,700	1,687,500	12,800	37,419
Saskatchewan Habitat Program	SK	2,949,750	2,949,750	216,000	3,165,750	6,115,500	38,650	37,419
Saskatchewan Habitat Program	SK	3,121,560	3,121,560	224,250	3,345,810	6,467,370	36,142	37,155
Saskatchewan Prairie Shores Project	SK	000'69	000'69	138,000	207,000	276,000	17,800	37,155
South Okanagan Key Program Areas	BC	200,100	200,100	138,000	338,100	538,200	300	37,155
Western Boreal Forest Program	AB,BC,MB,NT,NU,SK,YT	3,000,000	3,000,000	2,326,050	5,326,050	8,326,050	7,050,000	37,419
Fiscal Year 2002 Totals Number of Projects 31		27.008.153	27.008.153	10.452.300	37.460.453	64.468.606 7.292.747	7 292 747	

MEXICAN WETLANDS CONSERVATION PROPOSALS APPROVED BY THE MIGRATORY BIRD CONSERVATION COMMISSION FOR FISCAL YEAR 2002 TABLE FIVE

		NAWCA	Non-Fed	Non-Fed	Other Federal	Total	Total	Total	MBCC
Title	State	Grant (\$)	Match (\$)	Non-Match	Funds (\$)	Partners(\$)	Cost (\$)	Acres	Approval
A Community Partnership - Rio Hardy - Colorado River Delta	BCN	63,800	63,850	0	0	63,850	127.650	20	37.419
Conservation & Mgmt Of The Wetlands Of Alvarado	VER	339,180	430,960	0	0	430,960	770.140	0	37,419
Development Of A Model For Citizen Participation, Mgt / Rest	VER	119,100	187,367	0	0	187,367	306,467	0	37,155
Durangueno Wetlands	DGO	226,100	474,235	4,200	0	478,435	704.535	1.272	37,419
Ensenada De Pabellones	SIN	136,522	269,350	0	0	269.350	405,872	0	37 329
Envir. Status Eval, Playas De Catazaja II	CHIS,TAB	89,868	105,978	0	0	105,978	195,846	0	37,329
Estab. Of Res. Mgt, Monitoring, Visitor Ctr, Acq Of Pez Maya	Q.R00	400,000	2,746,000	0	0	2,746,000	3.146,000	64	37,155
Estab. Of An Environmental Mgt. Unit, Alvarado Wetland	VER	192,668	712,348	0	0	712.348	905.016	0	37 419
Planning, Municipal Ecol Policies & Resource Devel, Tuxpan	VER	49,650	51,091	0	0	51,091	100,741	0	37,155
Purchase Of Land Rights, Bird & Wildlife Habitat, N. Yucatan	YUC	249,300	258,006	0	0	258,006	507,306	4.940	37,155
Rancho El Hermalbo	TAMPS	26,707	74,026	0	0	74.026	130,733	140	37,329
Regionalization Of The PIE, Coastal Wetlands In Nw Mexico	BCN, BCS, NAY, SIN	149,132	236,800	0	0	236,800	385 932		37 155
Restauracion De Cobertura Vegetal, El Palmar, II	YUC	153,543	155,000	0	0	155,000	308,543	12 500	37 155
Restoration Of Cienega De San Bernardino Watershed	SON	369,574	500,000	0	0	500,000	869,574	0	37 329
San Crisanto, A Sustainable Development Project	YUC	68,208	68,411	0	0	68,411	136,619	66	37,329
The 2002 Veracruz Model	CHIS	65,000	112,675	0	2,000	-	179,675	0	37,329
Wetl Cons Corridor, Pacific Coastal Plain Of Chiapas - Oaxaca	CHIS,OAX	192,392	199,537	0	0		391,929	0	37,155
Wetlands Of Importance For The Arctic Goose In Mexico II	CHIH, COAH, DGO, NL, TAMPS, ZAC	77,830	87,713	0	3,000		168,543	0	37,329
Fiscal Year 2002 Totals Number of Projects 18		2,998,574	6,733,347	4,200	2,000	6,742,547	9,741,121	19,035	

