LOWER COLUMBIA RIVER AQUATIC NONINDIGENOUS SPECIES SURVEY 2001-2004

Final Technical Report

Mark D. Sytsma Center for Lakes and Reservoirs Portland State University

Portland OR 97207

Jeffery R. Cordell Wetland Ecosystem Team University of Washington Seattle WA 98195

John W. Chapman Hatfield Marine Science Center Oregon State University Newport OR 97365

Robyn C. Draheim Center for Lakes and Reservoirs Portland State University Portland OR 97207

Prepared for the UNITED STATES COAST GUARD and the UNITED STATES FISH AND WILDLIFE SERVICE

October 2004

Executive Summary

The National Invasive Species Act of 1996 identified the need to conduct an ecological survey of aquatic nonindigenous species (ANS) in the Columbia River and authorized funding for this purpose. The Lower Columbia River Aquatic Nonindigenous Species Survey (LCRANS) was initiated to provide comprehensive information about the nonnative species present in the lower Columbia River. A comprehensive list of nonnative species distribution is the first step to understanding invasions, assessing impacts, and developing effective management actions. This investigation provides a baseline for evaluating the rate of species introductions to the river that will allow assessment of the efficacy of ballast water management regulations and contribute important new information to ongoing regional aquatic nonindigenous species (ANS) studies. Despite the considerable volume of shipping received by the five major freshwater and brackish ports on the lower Columbia River it had not been previously surveyed explicitly for nonnative species.

The objective of the LCRANS was to provide a comprehensive survey and analysis of all ANS present in the tidally influenced, 234-kilometer reach of the lower Columbia River from Bonneville Dam to the Pacific Ocean and the tidal portions of the major tributaries. The project included a review of literature, conducted in 2001-2002, and field surveys, conducted in 2002-2003.

Due to the size and diversity of habitats the taxonomic scope of the LCRANS, field surveys were limited to free-living plants and animals. The geographic area surveyed encompassed brackish and freshwater marshes, low salinity mudflats, polyhaline beaches, rocky shorelines, protected embayments, large river habitats, tidally influenced agricultural drainages, and urban sloughs.

We sampled at 134 stations and documented 269 aquatic species (and 55 other distinct organisms that we were unable to identify at the species level) in the lower Columbia River. Of the 269 species identified, 54 (21%) were introduced, 92 (34%) were native, and 123 (45%) were cryptogenic.

The literature review and field survey revealed that at least 81 organisms have been introduced into the lower Columbia River since the mid 1800s. The majority of these species were fish (28%), aquatic plants (23%) and crustacea (15%). The remaining 18% was a combination of mollusks, annelids, bryozoans, cnidaria, amphibians, reptiles and an aquatic mammal. Due to the limitations of this survey, inadequate taxonomic resolution in prior studies, and the abundance of unresolved and cryptogenic taxa, our results are likely a conservative estimate of the ANS invasion of the lower Columbia River.

From the 1880s to the 1970s a new introduced species was discovered in the lower Columbia about every five years. The frequency of new discoveries ANS is increasing worldwide (OTA 1993, Ruiz et al. 2000), however, and the rate of discovery of introduced invertebrates in the lower Columbia River mirrors this trend. Over the past ten years a new invertebrate species was discovered about every five months. The increasing rate of new discovery is due to increasing frequency of introductions and to the number and type of surveys conducted. It is not possible to separate these effects from the available data.

In contrast to the increasing rate of invertebrate discovery, the rate of fish discovery peaked in the 1950s. This trend was likely due to a decline in intentional fish introductions by both individuals and fish and game agencies to increase the diversity of food and game fishes.

The majority of introduced species in the lower Columbia originated in North America. Introduced fish accounted for most of the species with North American origin, while Asia was the native region of 34 percent of the invertebrates introduced via shipping mechanisms in the Columbia River. The high proportion of Asian invertebrates in the Columbia River fauna may be related to shipping patterns. Asian ports are the last port of call for most arrivals to the Columbia River from outside the Exclusive Economic Zone (EEZ). These patterns, however, are based on estimates of both origin and vectors of dispersal. For many species precise vectors and origins remain uncertain.

The Columbia River receives more port calls from vessels from domestic ports (59 percent) than it does from international ports (Flynn and Sytsma 2004). About 25 percent

of coastal vessel traffic entering Oregon estuaries originated in the highly invaded San Francisco Bay/Sacramento/San Joaquin Delta (Flynn and Sytsma 2004). Short transit times, established populations of introduced invertebrates possibly selected for dispersal by shipping vectors in several domestic ports on the West Coast, and abundant shipping traffic suggests that domestic shipping is a highly important vector for ANS introduction to the Columbia River.

This report establishes a baseline on ANS in lower Columbia River. Additional monitoring and sampling is necessary to detect new invasions and to document invasion rate, impacts, and efficacy of management efforts. We recommend a multiple-purpose sampling approach to maximize the potential of detecting additional species and new arrivals. Sampling should target habitats and taxa that are likely to contain new invaders every year; a synoptic survey of the lower Columbia River should be conducted every five years; and additional sampling should target data gaps and survey limitations of this project.

Acknowledgements

Funding of this project by the U.S. Coast Guard and U.S. Fish and Wildlife Service was stimulated by the Columbia River Aquatic Nuisance Species Initiative, a joint effort by the Ports of Portland and Astoria and the Columbia River Steamship Operators Association. Rich Everett, Denny Lassuy, Paul Heimowitz, and Stephen Phillips facilitated the project. The Technical Advisory Committee assisted with the literature review, reviewed draft reports, and provided sampling and analysis advice when needed. The project could not have been completed without the assistance of consulting taxonomists: Leslie Harris, Terry Frest, Jennifer Parsons, Jin Hwan Lee and Steve Fend. Selene O'Dell, April Fong, Laura Johnson, Mary Pfauth, Jeff Adams, Bruce Sutherland, Dennis Issacson, Chris Kodadek's summer 2002 aquatic science class, Christy McDonough, Dr. and Mrs. Richard Peterson, Diane Kightlinger, and Kurt Getsinger provided valuable volunteer assistance in the field.

Table of Contents:

Executive Summary	i
Acknowledgements	iv
List of Figures	vi
List of Tables	vii
List of Abbreviations and Acronyms	viii
List of Abbreviations and Acronyms	viii
Chapter 1: Introduction	1
Overview	1
Structure and Scope	3
Chapter 2: The Lower Columbia River	4
The Lower Columbia River Basin	
The Changing Nature of Invasions	8
Introductions	11
Vectors	12
Pathways	18
Chapter 3: Literature Review	19
Methods	19
Results	20
Database	20
Literature Review	20
Chapter 4: Field Sampling	25
Methods	25
Locations	25
Techniques	
Classification of species	30
Chapter 5: Results and Discussion	
Field Survey Results	33
Literature Review and Field Survey Results	35
Patterns of Introduction	42
Rates of Invasion	45
Vectors and Pathways	46
Chapter 6: Conclusions and Recommendations	50
Additional surveys	51
Targeted sampling	51
Discrete sampling	52
Synoptic surveys	53
Research Needs	53
Management Needs	54
References	56

Appendices [Bound Separately] Appendix A: Technical Advisory Committee Participants Appendix B: Species Descriptions

List of Figures

Figure 1. The LCRANS study area – the tidally influenced portions of the lower	
Columbia and Willamette Rivers.	4
Figure 2. Habitat alteration along the Columbia River estuary	7
Figure 3. Past and present flow data for the lower Columbia River collected at the	
Bonneville Dam	7
Figure 4. LCRANS sampling locations 2002, 2003	. 28
Figure 5. Distribution of LCRANS sample types 2002-2003	. 29
Figure 6. LCRANS field survey species collections broken down by major taxonomic	
group and origin	. 33
Figure 7. LCRANS field survey species collections broken down by minor taxonomic	
group and origin	. 34
Figure 8. Number of introduced species in various taxa in the lower Columbia River from	om
the literature review and field survey	. 36
Figure 9. Comparison of invasive species in several North American systems	. 44
Figure 10. Accumulation of non-indigenous species in the lower Columbia by year of	
discovery	. 45
Figure 11 Changes in invertebrate introduction vectors over time	47

List of Tables

Table 1. Principal biological surveys of the lower Columbia River consulted by the	
literature review.	22
Table 2. Summary of nonindigenous and cryptogenic species compiled during the	
literature review, listed by major taxonomic category	23
Table 3. Criteria for introduced species	31
Table 4. Invasion dates and mechanisms of introduction for all introduced species in	the
lower Columbia River	37
Table 5. West Coast distributions of all introduced invertebrates found in the lower	
Columbia River	43
Table 6. Suggested sampling locations proposed for targeted sampling	52

List of Abbreviations and Acronyms

ANS	Aquatic Nonindigenous Species		
BSWQP	Bi-State Water Quality Program		
CREDDP	Columbia River Estuary Data Development Project		
CREST	Columbia River Estuary Studies Taskforce		
IUCN	The World Conservation Union also known as the International Union		
	For Conservation of Nature and Natural Resources		
LCRANS	Lower Columbia River Aquatic Nonindigenous Species Survey		
LCREP	Lower Columbia River Estuary Project		
NAISA	National Aquatic Invasive Species Act, 1996		
NMFS	National Marine Fisheries Service, also known as NOAA Fisheries		
NOAA	National Oceanic and Atmospheric Administration		
ODEQ	Oregon Department of Environmental Quality		
ODFW	Oregon Department of Fish and Wildlife		
OSU	Oregon State University		
OTA	Office of Technology and Assessment		
SERC	Smithsonian Environmental Research Center		
TAC	Technical Advisory Committee (part of LCRANS) (see Appendix A)		
USACE	United States Army Corps of Engineers		
USFC	United States Fish Commission (predecessor to USFWS and NOAA		
	Fisheries) also known as United States Commission of Fish and Fisheries		
USFWS	United States Fish and Wildlife Service		
WEMAP	West Coast Environmental Monitoring and Assessment Program		
WDE	Washington State Department of Ecology		
WDFW	Washington Department of Fish and Wildlife		

Chapter 1: Introduction

Overview

Rates of aquatic nonindigenous species (ANS) introductions and their social, economic, and ecological impacts are increasing (OTA 1993, Ruiz et al. 2000). Introductions of nonnative marine organisms have increased exponentially over the last two centuries and expenditures on outreach, control, and research exceed millions of dollars per species for several invaders of particular concern to the United States (Carlton 2001)¹. These trends suggest that major changes are occurring in the freshwater, estuarine, and marine ecosystems of North America (OTA 1993, Cohen and Carlton 1995), but their magnitude is probably underestimated. For every well-documented impact of notorious invaders, such as intake-pipe fouling by the zebra mussel,*Dreissena polymorpha* (OTA 1993), water quality decline caused by hydrilla, *Hydrilla verticillata* (Langeland 1996), and mudflat conversion by the smooth cord grass, *Spartina alterniflora* (Daehler and Strong 1996), there are unknown numbers (likely thousands) of nonnative species with undocumented ecological and economic impacts.

Basic information on species presence is necessary for ecosystem management. A comprehensive list of nonnative species distribution is the first step to understanding invasions, assessing impacts, and developing effective management actions. Several estuaries, bays and other protected coastal habitats of the northeast Pacific have been the subject of rapid assessment surveys (Cohen and Carlton 1995, Cohen et al. 1998, Mills et al. 2000 and Cohen et. al. 2001). Studies of ANS and ballast water release on the West Coast of North America have focused on ports in higher salinity estuaries and bays such as San Francisco Bay and Coos Bay. Freshwater-dominated estuaries and large river systems have received little attention. Discharge of ballast water into marine and aquatic systems has become a significant pathway for ANS introductions worldwide as a result of a substantial increase in the speed and volume of global trade over the past century

¹ Recent estimates place the cost of the introduction of *Driessna polymorpha* between \$750 million and \$1 billion from 1989 and 2000 (Carlton 2001); state and federal funding for understanding impacts and eradicating *Spartina alterniflora* in the Pacific Northwest total over \$4.5 million in the past 5 years; \$1 million of federal funding went to *Eriocheir sinensis* control and research efforts in California in 2000-2001; and control and monitoring of *Caulerpa taxifolia* in southern California cost \$2.33 million.

(Cohen & Carlton 1995, Cohen 1998). Despite the considerable volume of shipping received by the five major freshwater and brackish ports on the lower Columbia River (LCR), it has never been surveyed explicitly for nonnative species.

The United States Congress remedied this disparity in 1996 when they re-authorized the Nonindigenous Aquatic Nuisance Prevention and Control Act of 1990, renamed the National Invasive Species Act (NISA). The authors of NISA specifically identified the need to conduct an ecological survey of ANS in the Columbia River and authorized funding for this purpose. In the fall of 2001, the Lower Columbia River Aquatic Nonindigenous Species Survey (LCRANS) was initiated.

LCRANS was undertaken to provide comprehensive information about the ANS present in the lower Columbia River. The results of this investigation will serve as a baseline for evaluating the rate of species introductions to the river and the efficacy of ballast water management regulations, and contribute important new information to ongoing regional ANS studies. In addition, the data may be useful for determining where the lower Columbia River is vulnerable to invasion and for evaluating effects of introductions on important ecological processes.

The project was implemented in consultation with the LCRANS Technical Advisory Committee (TAC). The TAC consisted of local, regional, and national experts on biological invasions of aquatic systems, taxonomy, and regional resource management (see Appendix A for a complete list of TAC participants). The role of the TAC was not supervisory; rather the TAC reviewed, evaluated, and assisted LCRANS in achieving the following goals:

- Develop a database for relevant information including timeframe of introduction, native and source regions of introduced species, modes of introduction, etc.
- Review existing literature on ANS in the lower Columbia River.
- Perform field surveys for ANS to complete and/or extend existing records –i.e. focusing on habitats and taxa not well represented in literature.
- Design and implement replicable monitoring protocols for detecting new or expanding invasions.
- Complete a written report including at minimum 1) an examination of the attributes and patterns of invasions of ANS in the LCR, and 2) a discussion of the effectiveness of ballast water management in abating ANS invasions in LCR.

Structure and Scope

The objective of the LCRANS was to provide a comprehensive survey and analysis of all ANS present in the lower Columbia River - the tidally influenced 234-kilometer reach from Bonneville Dam to the Pacific Ocean, and the tidal portions of the major tributaries. This geographic area encompassed brackish and freshwater marshes, low salinity mudflats, polyhaline beaches, rocky shorelines, protected embayments, large river habitats, tidally influenced agricultural drainages, and urban sloughs. Due to the size and diversity of habitats the taxonomic scope of the LCRANS project was limited to freeliving macrophytes and animals. The project included three components:

- A literature review of Columbia River ANS,
- Field surveys to characterize the ANS present
- A comprehensive analysis and summary of the results of the previous components.

The field survey focused on species and habitats that were not well studied previously. For example, nonnative fish were recorded when captured in the course of sampling but were not specifically targeted during the field surveys. Much of the information in this report about nonnative fishes comes from the initial literature review that, unlike many of the invertebrate taxa, have been well studied.²

This report summarizes the work performed by the LCRANS team between October 2000 and July 2004. Some sections reference previously released LCRANS reports. These reports are available upon request from the corresponding author or in Adobe PDF format from the website <u>http://www.clr.pdx.edu</u> under the link "LCRANS." In order to further understand the ANS present in the lower Columbia River in a regional context, this report also describes the timeframe, source, vector, distribution, and impacts of invasion where possible. In the Conclusion, we discuss our major findings and their implications for regional ANS management, and identify data gaps and further research needs.

² There are several types of fish such as gobies and blennies that have been documented as introduced unintentionally and are associated with habitats (such as rocky cervices) that are not typically targeted during routine fish sampling. These habitats may need to be specifically targeted in future ANS surveys (Andy Cohen, personal communication).

Chapter 2: The Lower Columbia River

The Columbia River is the largest river in the Pacific Northwest and the second largest in the United States (in terms of volume discharged). Its drainage basin covers 671,000 km² in seven states and one Canadian province. Tidal influence of the Pacific Ocean is evident 234 km upriver to Bonneville Dam, the lowest of many impoundments on the river (Figure 1). The tidal influence also extends 207 km from the Pacific Ocean to Willamette Falls on the Willamette River, the largest tributary entering the lower river. The lower Columbia, from Bonneville dam to the mouth, drains approximately 46,600 km². Although it represents only seven percent of the entire Columbia Basin, it is the most developed and urbanized portion of the watershed.

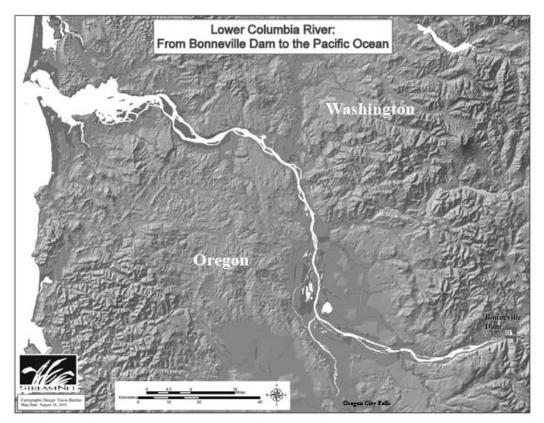


Figure 1. The LCRANS study area – the tidally influenced portions of the lower Columbia and Willamette Rivers (map created by StreamNet)

The Lower Columbia River Basin

For thousands of years the Columbia River has been central to the existence and cultures of numerous Native American tribes. Lewis and Clark's exploration of the Columbia

River in the early 1800s ushered in two centuries of transformation. In 1825, the British Hudson's Bay Company established a post at Fort Vancouver. With the arrival of the first European American settlers in the 1840s, who reached the lower Columbia and Willamette river valleys via the Oregon Trail, the shape and character of Columbia River began to change. Like many other bays and estuaries along the West Coast, the lower Columbia River became a busy port, with ships arriving daily bearing supplies and immigrants, and leaving with timber, furs and fish. Since then, the population of the lower Columbia River basin has continued to grow, accompanied by increased demands on the river.

The lower Columbia River delineates the boundary between Oregon and Washington. Three major tributaries enter the Columbia River downstream of Bonneville Dam; the Willamette River on the Oregon side, and the Lewis and Cowlitz rivers from Washington. There are five major ports along the lower Columbia River: Astoria, Longview/Kelso, Kalama, Vancouver, and Portland. In 1998, the US Department of Commerce reported that these five deep-water ports support a shipping industry responsible for transporting 30 million tons of foreign trade worth \$13 billion each year (LCREP 1999).

According to the Lower Columbia River Estuary Project (LCREP 1999) "historical evidence indicates that since 1870, more than half of estuarine wetlands have been lost as a result of diking, draining, filling, dredging, and flow regulation." (Figure 2). In 1932, construction began on the first of many dams that altered the flow regime of the Columbia. In 1938, Bonneville Dam was completed. Located 233 kilometers from the mouth, Bonneville Dam marked the new upper boundary of tidal influence on the river. By the mid 1970s, 18 dams had been erected on the main stem of the Columbia and its main tributary, the Snake River. Today, the river supports numerous commercial and recreational activities including fishing, hydroelectric power generation, irrigation, aquaculture, shipping, and boating.

From the mouth to Skamokawa, WA (~ river km 56) the lower Columbia River is a coastal plain estuary³. Sand deposition in the middle reach of the estuary has formed vast areas of sand flats and shoals. Dredge disposal has built up some of these areas into islands. There are four large, shallow embayments in the estuary (Grays, Baker, Youngs and Cathlamet bays) (Holton 1984). Upstream of Skamokawa, from Puget Island to Longview, WA and the confluence of the Cowlitz River, the Columbia is primarily a single channel bordered by steep valley walls (Holton 1984). Further upstream, from Longview to the start of the Columbia River Gorge below Bonneville Dam, the river valley widens into a low-elevation flood plain.

The volume of water discharged by the Columbia River varies seasonally according to runoff, snowmelt, and hydropower demands. Mean annual discharge is estimated to be 7,500 m³/s, but may range from lows of 2,000-3,000 m³/s to highs of 15,000 m³/s (Hamilton 1990; Prahl *et al.* 1998; NOAA 1998; USACE 1999). Naturally occurring maximum flows on the river occur in May, June and July as a result of snowmelt in the headwater regions. Minimum flows occur from September to March with periodic peaks due to heavy winter rains (Holton 1984). The discharge during May-June has been reduced by more than 50 percent since impoundment for water storage, hydropower generation, and irrigation diversion in the middle and upper basin⁴ (Ebel et al. 1989) (Figure 3).

³ This delineation of the estuary is a simplification. The boundaries of the Columbia River estuary can be viewed as fluctuating daily, seasonally, and annually. Further complicating any generalization is ongoing dredging for navigation, which creates a narrow, deep channel that restricts salt water penetration into the estuary. Simenstad et al. (1990) give a more detailed discussion of the physical and chemical characteristics of the Columbia River estuary.

⁴ There are over 250 dams and reservoirs and 150 hydroelectric projects in the Columbia River watershed, including 18 main-stem dams on the Columbia and Snake rivers (USACE 2001). Extensive development has turned the main stem of the Columbia River into a series of slow-moving reservoirs impounded by 11 large dams, the lowest of which is Bonneville Dam (Sherwood et al. 1990, Prahl et al. 1998, USACE 1999).

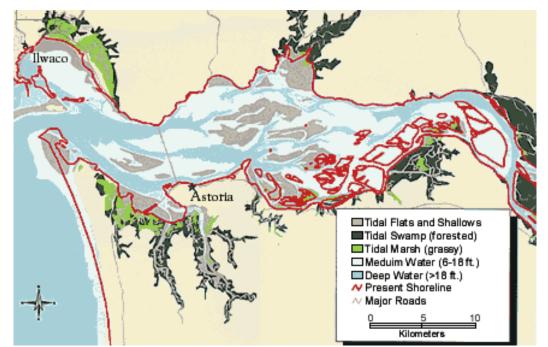


Figure 2. Habitat alteration along the Columbia River estuary contrasting the shoreline position in 1868-1875 with the present shoreline shown in outline. (Source: Lower Columbia River Bi-State Water Quality program http://www.ecotrust.org)

Interannual variability in stream flow is strongly correlated with two recurrent climate phenomena, the El Niño/Southern Oscillation (ENSO) and the Pacific Decadal Oscillation (USGS 2003). Historically, flooding has occurred primarily during the cool phase of ENSO. A major exception was the devastating 1948 Vanport flood that occurred when ENSO was in its neutral phase. Droughts have usually occurred during the warm phase of ENSO.

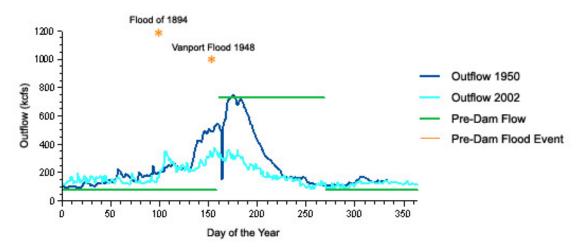


Figure 3. Past and present flow data for the lower Columbia River collected at the Bonneville Dam. (The straight line demonstrates average estimated flow of the Columbia River prior to the

construction of dams and other impoundments. Two extreme flood events are starred. Data from the Columbia Basin Research team at the University of Washington <u>http://www.cbr.washington.edu/dart/riverclimate.html</u> with additional pre-dam data from Pruter and Alverson (1972)).

Salinity intrusion is flow dependent but typically extends to around 50 km from the mouth and is largely confined to the two main channels; the southern one is the dredged shipping channel that extends from the mouth to Portland, OR (Hamilton 1990). Vertical stratification varies from fully mixed to salt wedge conditions depending on both the volume of flow and tidal heights (Hamilton 1990). At the river mouth the estuary is considered partially mixed except at extreme low flows when it can become vertically homogeneous at high tide (Neal 1972, Hamilton 1990). Further upstream at river kilometer 30 the estuary behaves as a partially mixed estuary except during high flows at low tide when it can become vertically stratified or completely freshwater (Neal 1972).

Historically the free-flowing Columbia River may have supported an "average to rich bottom fauna in which caddis fly and chironomid larvae, mayfly nymphs and mollusks predominated" (Roebeck et al. 1954 in Ebel et al 1989). Aside from catch data of commercially important species, however, few biological records exist for the lower Columbia Basin that pre-date the construction of the dams (Weitkamp 1994). Today the main stem of the lower Columbia River is considered depauperate in species (Ebel et al 1989). The biological integrity of the river may be further degraded by pollution, destruction of wetlands, and other impacts related to industrialization, navigation improvement, and urbanization. While many adjustments to the impoundment of a river happen very quickly (Petts 1984), geophysical changes may require more than 100 years to adjust to major alterations of flow (Sherwood and Creager 1990). The strong linkage between biological communities and the physical characteristics of riverine systems may mean that the lower Columbia River biota is still adjusting to anthropogenic changes. This adjustment period may have benefited ANS (Weitkamp 1994).

The Changing Nature of Invasions

Human beings, unlike other species, often bring their favorite food, sport, and ornamental species with them when they colonize new locations (Minns and Cooley 1999). This pattern held true for the new arrivals to the Columbia River Basin. It is ironic to note that,

while the early settlers rapidly took advantage of the abundance of salmon in the region and made it the basis of a multi-mullion dollar industry, they soon "tired" of its pink flesh and yearned for the game fishes of their childhoods (Lampman 1946). Today, the region faces the rapid decline of native salmon stocks.

"They could catch a salmon whenever they wanted it. They measured their cutthroat trout, *Salmo clarkii*, by the bushel... [but], by Godfrey, what they really wanted was a big mess of catfish." (Lampman 1946)

In the late 1800s, the United States Fish Commission (the precursor to the US Fish and Wildlife Service) became active in the transport and stocking of Atlantic/Eastern fish species on the West Coast to "increase the quality and variety of food and game fishes" and supplement the "worthless and unpalatable fish" (Smith 1896). Today, more than 20 species of non-native, popular, game fish have been successfully introduced to the lower Willamette and Columbia rivers.

One early fish introduction to the lower Columbia River Basin was the carp, *Cyprinus carpio* (Smith 1896, Lampman 1946). Lauded as a European delicacy as easy to raise as "pigs in your back yard" – the first shipments of carp arrived in the Willamette Valley in 1879 and 1880. A great number of the carp thrived and reproduced in the pond of Captain John Harlow and, with the arrival of a vigorous spring freshet that swelled the waters of the Sandy River and freed the fish, they made their way into the lower Columbia River system in May 1881 (Lampman 1946). The US Fisheries Commission supplied additional shipments of carp to the Pacific Northwest from stock raised in California (Smith 1896) and by 1892 the populations of carp had grown so vast and become such a nuisance that the Oregonian newspaper reported that fishermen were "offering to supply farmers with any desired quantity [for use as fertilizer] at \$5 a ton" (Lampman 1946).

American shad, *Alosa sapidissima*, were released in California in 1871. They rapidly dispersed along the Pacific Coast and were caught in the Columbia River as early as 1876 (Smith 1896), ten years prior to the intentional stocking of shad fry in the Columbia Basin. Recently, measures were enacted by the National Marine Fisheries Service (NMFS) to reduce American shad populations in the Columbia River because they are believed to prey on, and compete with, juvenile salmon (Rishi Sharma, personal

communication 2002; NMFS 1995). American shad appear to have benefited from the construction of dams and impoundments that threaten many native fish (Weitkamp 1994).

In 1914, the Oregon Fish and Game Commission granted permission to a private individual to introduce bullfrogs, *Rana catesbeiana*, into the mid-Columbia River basin below John Day (Lampman 1946). In 1924 or 1925 bullfrogs resulting from the above planting were shipped to Portland for further distribution (Lampman 1946). Today, mature bullfrogs are responsible for significant levels of predation on native aquatic species, particularly the Western pond turtle and the spotted frog (Crayon 2002).

While many of the earliest non-native species introductions to the lower Columbia River were the result of intentional plantings, more recent arrivals appear to be the result of unintentional introductions⁵. It has been hypothesized that the physical and biological changes to the lower Columbia River promote the establishment of new ANS (Cordell et al 1992, Weitkamp 1994).

Three of the most recent ANS that have become established in the lower Columbia River the New Zealand mudsnail, *Potamopyrgus antipodarum*, a Siberian freshwater prawn, *Exopalaemon modestus*, and an Asian calanoid copepod, *Pseudodiaptomus inopinus*, differ from earlier invaders in that they are invertebrates with little or no food or recreational value. As such, none of these species were likely to have been intentionally introduced and no clear documentation of the dates and vectors of introduction exists. *P. inopinus* is believed to have been introduced between 1980 and 1990 via ballast water released from ships arriving from Asia (Cordell et al. 1992). When first captured in 1995, *E. modestus* was immediately recognized as an invasive species because there are no true freshwater shrimp native to the Columbia River (Emmett et al. 2002). This prawn may also have arrived in ballast water (Emmett et al. 2002). The arrival of *P*.

⁵ This does not exclude the possibility that several species now present in the lower Columbia River were the result of early unintentional introductions facilitated by shipping traffic. These early wooden sailing ships transported numerous wood boring and fouling organisms (see Carlton and Hodder 1995 for a discussion of wooden ships and the dispersal potential of fouling organisms), and at least one species, the barnacle *Balanus improvisus*, is thought to have arrived in the Columbia via this vector. Cohen and Carlton (1995) estimate that 26% of introductions into San Francisco Bay are the result of hull fouling. In addition, throughout the 1800s many vessels carried solid ballast made up of sand or rock dredged from the nearby shoreline, and solid ballast has been implicated in the introduction of several marine species on the West Coast, e.g. Cohen and Carlton (1995) link 3% of invasions into San Francisco Bay to this vector.

*antipodarum*⁶, was initially misidentified as the native snail *Fluminicola virens* in benthic surveys. When its abundance increased significantly it was correctly identified as an invasive species (Rod Litton personal communication). It is not known how this snail arrived in the lower Columbia River, but the lower Columbia population has the same genotype as those in the Snake River and other western aquatic systems (Mark Dybdahl personal communication).

Introductions

Part of the global trend of increasing rates of introductions (see Ruiz et al. 2001, Cohen 2002) may be the result of increasing awareness of, and efforts to find and report, introductions, particularly among the lesser-studied taxa. The trend may also reflect increasing opportunities for, and success of, introductions. For example the increasing speed and geographic range of global trade may facilitate the survival of species being transported (intentionally or unintentionally) as well as the volume and variety of potential colonists. It has yet to be determined whether changes in vector management (such as the US ballast water guidelines for international shipping) have had an effect on the rate of introductions.

While management regulations aimed at reducing the threat of ANS invasions in the United States have improved, the Pacific Northwest is nevertheless an at-risk region for further introductions. Many long-established pathways and vectors are unregulated or remain open due to a lack of enforcement of existing rules. Also, increased efficiency of trade and transportation, new trade opportunities, and new trade dimensions (e.g. internet trade) may have opened new pathways for ANS introduction. As the region experiences ecological alterations from global climate change, increased use of natural resources such as water and timber, and urbanization, modifications in the aquatic biological communities are likely. Effects of these changes on ANS introductions in the region are unknown but probably significant.

⁶ Recorded in the benthic sampling reports of the Clatsop Economic Development Council's salmon net pen operation in Youngs Bay (See Litton 2000).

Vectors

A vector is the vehicle or activity by which a nonnative species is transported (intentionally or unintentionally) and introduced to a new habitat. A fundamental understanding of the diversity and patterns of vectors operating in a region is essential to reducing new introductions.

There may be a wide range of vectors operating at many spatial scales (i.e., between watersheds, estuaries, oceans, etc.) that impact a given system and result in substantial transfer of biological material. Tens of thousands of species are in transit globally on a daily basis (Carlton 2001). Some introductions may be the result of numerous vectors while others may be limited to one specific mechanism or action. The success of some vectors may be limited by environmental factors like climate or seasonality. The wide diversity of potential vectors makes them a complex management issue, and identifying them is an essential step in managing invasions. It is important to note that the vectors listed for each species should be considered merely best estimates of the means of dispersal. For many species the precise vectors of dispersal are unknown. Facing a lack of unequivocal evidence regarding which species came in via which vector, the vectors assigned to each species. In the following section we detail several categories of vectors that may play a significant role in the introduction of aquatic nonindigenous species into the lower Columbia River.

Commercial Shipping and Maritime Vessels

The introduction of nonnative organisms into the lower Columbia River by sailing vessels has been possible since the European discovery of the river by Capt. Robert Gray in 1792 - the first known arrival of a foreign sailing ship, but the imposing bar at the mouth of the Columbia River deterred numerous large vessels from entering the river. In 1875, however, the U.S. Army Corps of Engineers began construction of a jetty that, along with dredging, turned the lower Columbia River into a major port system.

In the early 1800s sailing ships entering the lower river arrived bearing supplies and immigrants and leaving with timber, furs, and fish. These ships may have introduced new species in the form of fouling and wood boring invertebrate and plants. Other

organisms may have been introduced from anchor chains, sea chests, solid ballast, and later, water ballast. With the advent of metal-hulled ships wood boring aquatic invertebrates were no longer transported on the hulls of commercial vessels. The introduction of anti-fouling paint and other hull-coating efforts has further reduced hull-fouling communities but the contribution of hull-fouling communities to nonnative species introductions is not well known.⁷

Although numerous aspects of commercial shipping have been implicated in the introduction of ANS, ballast water, because of its sheer volume, remains the primary method by which ANS are believed to be transported globally (Carlton 2001)⁸. As ships continue to get bigger and faster the total volume of ballast transported will continue to increase as travel times decrease, thus increasing the probability that potential invaders will survive their journey.

In addition to trans-oceanic ballast transport, transport of organisms in ballast water from domestic, coastal ports is also a threat. Ships in-ballast from heavily invaded locations, such as San Francisco Bay, may spread nonnative species along the West Coast. These introductions may have a high probability of establishment because transit times are short and they have already been challenged by transport in ballast tanks and local factors such as climate and competition.

The commercial shipping industry is an important component of the Oregon economy. Exports from Oregon to Asian-Pacific markets alone amounted to \$5.1 billion in 2001 (Oregon Bluebook Website 2004). Major exports include wheat and cereal, vehicles, soda ash and pot ash, (Oregon Economic and Community Development Department 2004, Port of Portland 2004). The Portland metro region is the leader in export sales for the

⁷ On January 1, 2003 the International Convention Convention on the Control of Harmful Anti-Fouling Systems went into effect prohibiting the use of harmful organo-tins (which act as biocides and over time leach into surrounding water) in anti-fouling paints used on ships. It also established a mechanism to prevent the future use of other harmful substances and pollutants in anti-fouling systems. By January 1, 2008 all organo-tin anti-fouling compounds must be removed from vessels and platforms or coated with an approved sealant to prevent further leaching. (see http://www.imo.org for more information).

⁸ Detailed investigation throughout the US has shown that ballast water transfer has acted as a major vector of ANS but, by comparison, much less research has been conducted on ships' hulls and their potential to act as vectors of ANS in coastal waterways. On going research at SERC and elsewhere is beginning to suggest that the threat of ANS dispersal posed by ships hulls could be greater than previously attributed.

state, and ranks 11th of 253 in sales for U.S. metropolitan regions (U.S. Department of Commerce 2001). In 2000, the shipping industry produced a total earnings and consumption impact in Oregon of about \$1.7 billion (Port of Portland 2004).

A sustainable economy requires effective and efficient management of pathways of invasive species introduction that are associated with shipping. To protect Oregon water resources from the risk of ballast water-related introductions the legislature enacted SB 895 during the 2001 session., revising it with HB 3620 in 2003. The bills regulate ballast water discharge into Oregon waters, prohibiting all transoceanic and coastal vessels from discharging unexchanged ballast water with a few exceptions. Oregon law allows discharges of unexchanged ballast water from vessels traveling within defined common waters. Common waters are defined as waters between the parallel 40 degrees north latitude and the parallel 50 degrees north latitude (ORS 783.630). Currently, Oregon law only allows the discharge of ballast water treated in a manner approved of by the U.S. Coast Guard, which creates potential problems for vessels with Washington-approved treatment technology that visit both Washington and Oregon ports on the Columbia River. Ballast water regulatory changes have occurred at international, federal, and regional levels and necessitate changes in Oregon regulations to ensure compatibility with new federal regulations, proposed regulations in California, and existing Washington regulations.

Vessels entering the Columbia River discharge ballast water in three locations (Monaca Noble personal communication). Some might dump a portion of their ballast while at anchorage outside of Astoria, Oregon to adjust their draft before coming upriver. This anchorage area runs approximately three km alongside the main shipping channel. Vessels sometimes dump ballast while traveling up the lower river to port, again to adjust their draft as necessary. The majority of vessels, however, appear to dump their ballast while in port (Monaca Noble personal communication). Ballast water release sites likely differ by both vessel type and draft requirements. Ballast water uptake for vessels off loading cargo at ports along the Columbia River likely mirrors this pattern in reverse.

Fishery Enhancement

Intentional legal and illegal introductions of nonnative species to enhance local fishing opportunities have occurred in the lower Columbia River for nearly 150 years. In addition, several fishery enhancement actions may have led to unintentional species introductions in the region. The late 1800s and early 1900s were characterized by many intentional plantings by the USFC, local fishery managers, and private citizens to improve commercial, recreational and sustenance fishing in the region (see Lampman 1946). Legal and illegal releases of sport fish into public and private ponds (and their subsequent escape) still occur, but the state wildlife agencies are becoming more reluctant to stock nonnative species in the region (Dailey 2003). Fish stocking activities in the middle and upper Columbia River also may have contributed species to the system that subsequently spread down-stream.

Mariculture, especially of oysters, is associated with numerous detrimental ANS introductions on the West Coast⁹ (Cohen and Carlton 1995). However, there are no records of shellfish mariculture in the lower Columbia River. The low salinity of the estuary is unsuitable for most commercially desirable shellfish, with the exception of the soft-shell clam *Mya arenaria*. This species rapidly spread up the West Coast from San Francisco Bay (1874) to Puget Sound (by 1889). The arrival of *M. arenaria* to the lower Columbia may have been the result of intentional introduction or it may have spread unintentionally in hull fouling communities (see Cohen and Carlton 1995).

Other fishery enhancement activities associated with ANS introductions include freshwater aquaculture and hatchery stocking both on the lower river and upstream of the Bonneville Dam. There are no aquaculture activities on the lower Columbia River that involve nonnative species.

Fishing and Recreational Water Use

Recreational anglers and other water users may unintentionally transport ANS (primarily aquatic weeds, snails and other small invertebrate species) as they move from watershed to watershed. Some organisms may move as "hitchhikers", in damp gear or boat wells,

⁹ It has been proposed that the arrival of the Asian clam *Corbicula fluminea* may have been the result of an intentional introduction to establish a food source in the Columbia River but McMahon (1982) argues that this species spread naturally down the coast from Vancouver Island.

others may be transported as fouling organisms on boat hulls or as weeds trapped in boat propellers. The spread of zebra mussel, *Driessenia polymorpha*, throughout much of the United States has been attributed to movement by recreational boaters, etc. Although the practice of dumping left-over live bait has not been implicated in ANS introductions in the lower Columbia River, it is a potential vector for ANS introductions. The bait itself may be an ANS, as could be its packing material or other associated "hitchhiking" organisms (see live aquatics industry below). The risk of bait as ANS may increase with the availability of exotic bait species available for purchase on the internet (e.g. the Vietnamese "nuclear" worm)¹⁰.

Live Aquatics Industry

The commercial transport of live aquatic species (for aquaculture, mariculture, bait, aquaria trade, water gardens, fisheries, scientific supply, etc.) is a vector for both intentional and accidental introductions of aquatic organisms. Plant and animal shipments may also include "hitchhikers", species that are accidentally included with the shipment as parasites or pathogens and in shipping water and packaging (Olson and Linen 1997). Organisms in the live aquatics industry have the potential to be dispersed across broad geographical areas and thus can be released or escape to many different habitats (Chapman et al. 2003). In spite of this risk, the live aquatics industry (especially trade in live seafood) receives less attention than other activities that introduce nonindigenous species, such as ballast water (Chapman et al 2003).

Ornamentals – the Nursery and Aquarium Trades

Within the live aquatics trade ornamental species, defined here as those species sold for use in ponds and aquariums, pose additional risks. Numerous nonnative aquatic plants, fish, and aquatic invertebrates are offered by nurseries and aquarium stores for use in indoor and outdoor displays. Intentional introductions into the wild may be the result of releases by individuals to "enhance" a natural area, to develop a harvestable population for resale, to humanely dispose of/or "free" species, or to conveniently dispose of unwanted organisms. According to the Southwest Florida Watershed Council, aquarium

¹⁰ The 2004 Oregon Fishing Regulations ban the import and transport of live bait fish 1) It is unlawful to transport live (fish) bait between bodies of water, 2) Live fish may not be used or held for use as bait, except live nongame fish may be used in the ocean, bays and tidewaters when taken from the waterbody in which they will be used. <u>http://www.dfw.state.or.us/ODFWhtml/Regulations/2004_fishregs.pdf</u>

dumping is the leading cause of ANS introductions into the state of Florida. While many ornamental species may be unable to overwinter in the lower Columbia River (such as fish in the family Characidae – including piranhas – which have been repeatedly released into the system, see Farr and Ward 1993) there are several established species that are the result of intentional releases. These include popular aquarium and pond species such as oriental weatherfish *Misgurnus anguillacaudatus*, and goldfish *Carassius auratus*, aquatic plants like *Cabomba caroliniana* and *Egeria densa*, and the Chinese mystery snail *Cipangopaludina chinensis malleatus*. Unintentional introductions also result from flooding or other escapes from outdoor ponds, failure of commercial rearing operations, or improper disposal of species (especially via flow-through drainage system sometimes found in research labs, hatcheries, etc.). One examples of an accidental introductions into the lower Columbia River is the escape of nutria, *Myocaster coypus* from a fur farm in Tillamook, Oregon during a flood (ODFW 2001).

Biological Control

There is little information on early efforts at biological control but the practice likely originated with the observation that predation by some animals and/or insects led to the reduction of unwanted species. Certainly the domestication of small felines by the Egyptians to reduce the presence of small rodents is such an example. By 900 AD the Chinese had begun successfully introducing predatory ants into their citrus groves to protect against worm-infested oranges. Official attempts at biological control in North American aquatic systems range from the failed introduction of muskellunge, *Esox masquinongy*, into a drinking water reservoir in San Francisco in the 1880s to rid the lake of introduced carp, *Cyprinus carpio* (which were later successfully removed after the introduction of sea lions, Smith 1896), to the release of nutria in Louisiana in the late 1930s by state and federal agencies to control unwanted nonnative aquatic plants such as water hyacinth, *Eichhornia crassipes*, and alligator weed, *Alternanthera philoxeroides* (USGS 2000).

Grass carp, *Ctenopharygodon idella*, and mosquito fish, *Gambusia affinis*, are still in use as aquatic biological control organisms and are found throughout the lower Columbia River. Purple loosestrife, *Lythrum salicari*, is currently the target of a biological control

in the lower Columbia using insects (see <u>http://www.oda.state.or.us</u> for more information on this project).

Pathways

A pathway is the geographic pattern of an invasion. Some pathways may be more successful than others (Chapman 2000). Due to climate compatibility and life history ranges of potential invaders the temperate shorelines of continents are more likely to be invaded by species from less temperate climates. Pathway analysis may also reflect long-established trade routes or patterns of repeated, high-volume inoculations from particular locations. Such information could be vital to making management decisions about which vectors presented the greatest risks to a region. For example, if introduced species populations are dominated by species transported by a particular vector from a particular location, management actions could be taken to target that pathway rather than the entire vector.

The lower Columbia River is part of an established trade route between eastern Asia and western North America. Commercial shipping traffic routinely arrives at the five major deep-water ports in the lower river from destinations such as Korea, China, Taiwan and Japan. This pathway encompasses the high-risk transport of species from less temperate climates to the temperate western coast of North America.

Occasional events may increase risk of transportation of nonindigenous species. One example that is relevant to the lower Columbia River is the observance of the bicentennial of the Lewis and Clark Expedition. As part of the observance boaters are encouraged and expected to re-create the journey of Lewis and Clark from the Midwest to the Pacific Ocean. This activity is a potential conduit for transporting zebra mussels, *Dreissena polymorpha*, and other ANS from infested waters to the Columbia. More frequently occurring events such as conventions and fairs where live aquatics may be displayed, sold or bartered, etc. may also be events that sporadically increase the risk of introductions.

Chapter 3: Literature Review

Methods

Publications, reports, and collection records referring to projects conducted on the lower Columbia River were reviewed to compile a list of nonnative species reported in the study area and to identify gaps in the taxa and/or habitats studied. The goals of the literature review were to: 1) compile a list of non-native species already reported from the Columbia River, 2) identify taxa that have been poorly studied or represented in previous studies, and 3) identify areas of potential ANS hot-spots such as habitats associated with previously reported ANS and cryptogenic species, as well as habitats that have been under studied. All results were entered into a database.

Due to a dearth of information on ANS in the lower Columbia River the literature review was expanded to include all species collections in the study area. The expansion of the review encompassed many reports that do not discern between native and nonnative species. The compiled species list was distributed to the TAC and other taxonomic experts for review.

Personal contacts and electronic database searches were conducted for information on ANS in the lower Columbia. Two electronic databases were searched for journal articles: BIOSIS Previews and ASFA (Aquatic Science and Fisheries Abstracts). The online catalog ORBIS (Orbis Cascade Alliance) allowed a search of participating Pacific Northwest academic libraries including but not limited to Portland State University, Oregon State University and the University of Washington. In addition the libraries and references published by the following organizations were searched: Columbia River Estuary Studies Task Force (CREST), Lower Columbia River Estuary Project (LCREP), Portland General Electric, National Marine Fisheries Service (NMFS), Army Corps of Engineers, and the Oregon Department of Fish and Wildlife (ODFW). Informal interviews of natural resource personnel were conducted at many of the above organizations. Other reports were retrieved from a variety of sources using the Interlibrary Loan Program at Portland State University.

Results

The complete results of the LCRANS Literature Review were published previously and are available at the Center for Lakes and Reservoirs website (<u>http://clr/pdx/edu</u>). Copies of the LCRANS database are available upon request from the authors.

Database

The format of the database was developed in coordination with SERC. The LCRANS database includes all of the relevant categories proposed by SERC including: timeframe of introductions, native and source regions, modes of introduction, taxonomy and synonymy, etc. The LCRANS database differs from the SERC database in two major ways - the database includes fields for information collected on native species in the lower Columbia River and several fields that appear in the SERC database were omitted or renamed because they were not applicable to the freshwater ANS present in the LCRANS survey (e.g. biogeographic ocean provinces). All data entered into the database is cross-referenced with a full list of bibliographic sources.

Literature Review

With the exception of fishes, there is little historical information available on the flora and fauna of the Columbia River. Many of the invertebrate taxa, such as oligochaetes and epibenthic meiofauna were poorly studied. Information on species present in the literature was complicated by potential misidentifications (Leslie Harris personal communication). Such errors can result in false conclusions on their origins (e.g., Carlton 1979, Rotramel 1972, Chapman 1988, Chapman and Carlton 1991, 1994). The nonindigenous status of a species occurring in the Columbia River or elsewhere in northeast Pacific may not be apparent until the organism is discovered and described as indigenous in its native habitat, or until the synonymies of the local species with populations in other parts of the world are resolved (a time consuming undertaking that is outside the scope of most parochial biological surveys)¹¹.

¹¹ Published information associated with a species is only accessible under the scientific name of that species. The names of species change as errors in taxonomy are corrected. Few species that have been recognized for long periods or are widely distributed have been static in their nomenclature; most species bear many epithets. Widely distributed species are often misidentified as new species when they are found far away from the localities where they were originally described. Tracking the synonymies and name changes is complicated but necessary to allow for searches for information on a species under its previous

Three projects have comprehensively surveyed the fauna of the lower Columbia River. In 1984 the results of the Columbia River Estuary Data Development Program (CREDDP) were published to augment the Atlas of Physical and Biological Characteristics of the Columbia River Estuary. In the early 1990s the Bi-State Water Quality Program published its findings on the state of the lower Columbia River. Lastly, in 1999, the Environmental Protection Agency conducted a two-year sampling effort in the lower Columbia River as part of its Environmental Monitoring and Assessment Program West Coast Project (EMAP).

Using these three comprehensive surveys and several site-specific studies (Table 1), we compiled an inventory of the flora and fauna of the lower Columbia River. Many of the previous studies were limited in taxonomic and geographic scope.

names. Each error in the taxonomy of a species prevents access to information under the correct names. Without continuous revisions, local taxonomic literature does not include information on new discoveries elsewhere in the world. The taxonomy of ANS therefore requires continuous reevaluation, based on the world taxonomic developments.

Sampling Period	Organisms Targeted	Sites	Agency or Program (Published References)
1962-1963	Fish	Lower Willamette	(Hutchinson and Aney 1964)
1963-1964	Fish	freshwater tributaries of the lower Columbia	(Reimers 1964, Reimers and Bond 1967)
1963-65	fish, benthic invertebrates, zooplankton	sites on the mainstem to Harrington Point	(Osterberg 165, Haertel & Osterberg 1967, Haertel 1970)
1971-1972	Zooplankton	Columbia River estuary	NMFS (Misitano 1974)
1973	fish, benthic invertebrates, zooplankton	Lower Columbia River	NMFS & USACE (McConnell <i>et al.</i> 1973; Durkin 1973; Durkin & McConnell 1973; McConnell et al. 1973; Misitano 1973; Sanborn 1973)
1973-75	fish, benthic infauna	Youngs Bay and tributaries	OSU (Higley & Holton 1975; CREDDP 1980a,b)
1975-1977	fish, benthic invertebrates, plants	Miller Sands	USACE (Clairain et al. 1977)
1975-77?	fish, benthic invertebrates	Estuarine beaches of Columbia River	NMFS (Durkin et al. 1977)
1975-78	Benthos	Alder Creek in Youngs Bay	(Montagne & Assoc. 1977, in CREDDP 1980a)
1975-78	benthos	lower estuary	OSU (Higley <i>et al.</i> 1976; Higley & Holton 1978); CREDDP 1980a)
1978-80	tidal marsh plants	Columbia River estuary	CREDDP (MacDonald & Winfield 1984)
1980-81	Fish	primarily in the main stem of the Columbia River estuary	CREDDP, NMFS & ODFW (Bottom <i>et al.</i> 1984, Bottom and Jones 1990)
1980s	Mammals	lower Columbia River	CREDDP (Howerton 1984)
1978-80	benthic infauna	lower Columbia River	CREDDP (Holton 1984)
1978-80	epibenthic organisms	lower Columbia River	CREDDP (Simenstad 1984)
1980-81	benthic invertebrates	Baker Bay near Ilwaco	NMFS (Furota & Emmett 1993)
1980s	benthic invertebrates	Cathlamet Bay	NMFS & USFWS (Emmett et al. 1986; Durkin et al. 1982)
1987-1992	benthic invertebrates, demersal fishes	freshwater mainstem of the lower Columbia River	NMFS (McCabe and Hinton 1990, McCabe et al. 1990, McCabe and Hinton 1993, McCabe et al. 1993, McCabe et al. 1997)
1990-92	benthic invertebrates	mouth to Bonneville Dam	BSWQP (Ellis & DeGasperi 1994)
1991-1994	fish, benthic invertebrates	Rice Island, Miller Sands	NMFS (Hinton et al. 1992a, Hinton et al. 1992b, McCabe et al. 1993, McCabe et al. 1996)
1990-1992	Fish	lower Willamette River	ODFW (Ward and Nigro 1992)
1995	fish, benthic invertebrates	Trestle Bay	USACE (Hinton & Emmett 2000)
1998	freshwater bryozoans	Willamette River	(Marsh and Wood 2002)
1999-2000	benthic invertebrates	mouth to Bonneville Dam	WEMAP ¹² , WDE & ODEQ
2001-2002	fish, benthic invertebrates	lower Willamette River	ODFW, City of Portland (North et al. 2002)
2002	Plants	lower Columbia River	LCREP
2003	Plants	Astoria shoreline	CREST (CREST 2003)

Table 1. Principal biological surveys of the lower Columbia River consulted by the literature review.

¹² Portions of the 1999-2000 WEMAP Survey data from the did not become available until the literature review was completed and are not reflected in the previous LCRANS Literature Review release.

The literature review revealed uneven coverage of taxa. Nonnative fishes and aquatic plants (submersed, floating, emergent and marsh) were the most abundant introduced taxa of the lower Columbia (Table 2). Native and non-native fishes of the lower Columbia River and its tributaries have been well described (Hutchinson and Aney 1964, Reimers and Bond 1967, McConnell et al. 1973, Bottom et al. 1984, Ward and Nigro 1992, North et al. 2002, but there was little information on nonnative and cryptogenic invertebrates. These species were poorly-studied and rarely identified as introduced or potentially introduced species. A complete species list is available in Appendix B.

Intentionally and unintentionally introduced species are present in the lower Columbia River. The non-native fishes were dominated by intentionally introduced species. The invertebrates were considered primarily unintentional introductions.

Taxon	Nonindigenous	Cryptogenic			
	Species	Species			
-	* Indicates species counts that include introductions that failed or are thought to have failed to				
become established, for example: <i>Homerus americanus</i> has been introduced intentionally with no known surviving populations. # May include native species that were misidentified.					
Plants	23				
	23	5			
Mammals	1	0			
Herptiles	3	0			
Fishes	36*	1			
Annelids	6	37#			
Amphipods	1	3			
Copepods	6	12#			
Decapods	4*	0			
Isopods	1	1			
Bivalves	2	0			
Gastropods	2	0			

Table 2. Summary of nonindigenous and cryptogenic species compiled during the literature review,listed by major taxonomic category.

The cryptogenic species list compiled during the literature review includes species, that have been identified as non-native, but for which the validity of the identifications is uncertain and unverifiable. This is principally suspected of species in poorly studied taxonomic groups (e.g., polychaete worms, aquatic insects, oligochaetes). Consulting taxonomists concluded that many of these species were not correctly identified in the papers and reports surveyed. Mis-identifications could have resulted from the use of inaccurate local keys, inexperienced taxonomists, or attempts to fit unrecognized non native species into local species keys.

From the literature review we concluded that there are biological communities and habitats within the lower Columbia River that are poorly studied. Patchy habitats and poorly characterized areas exist in the estuary as well as further upriver. Several ANS such as the anthozoa, *Nematostella vectensis*, and Japanese eelgrass, *Zostera japonica*, have been reported from the two relatively high salinity bays at the mouth of the Columbia; Trestle Bay and Baker Bay (Furota and Emmett 1993, Hinton and Emmett 2000, EMAP unpublished data) but no follow up information exists on these populations. Although common along the main-stem, tidal freshwater sloughs are also poorly characterized and many exist adjacent to major deep-water ports, features that made them of special interest to this survey. We hypothesized that such areas may provide protection from strong flushing events and could therefore provide non-native aquatic macrophytes, insects and epibenthic invertebrates opportunities to establish. Other sites of interest to us had records where a variety of poorly characterized organisms, i.e. oligochaetes, were collected but not identified to species.

Chapter 4: Field Sampling

Methods

The 2002 and 2003 field surveys were guided by sampling plans built on prior knowledge and reviewed by the TAC. The literature review was integral to the development of a stratified and adaptive sampling plan. Limited resources and the relatively large area required that we identify areas of interest such as locations closely associated with ballast water release, habitats with previously reported ANS and cryptogenic species, and areas that have been understudied previously. It was also deemed important to avoid duplication of new and ongoing projects, (i.e. the EMAP survey conducted by the EPA, ODEQ and WDOE); we wanted to conduct sampling complementary to these efforts.

The 2002 survey focused on taxa and habitats that were poorly represented in the literature, sites that could be re-sampled at regular intervals in a long-term monitoring program, and/or sites that had a reliable historical record to permit evaluation of invasion rates. In 2003, we re-sampled those stations identified as potential long-term monitoring stations, and some additional new stations. Whenever appropriate, members of the TAC were asked to comment on the targeted sampling efforts, species identifications, and regional ANS information. When sampling was limited by access and weather we either arranged to return to those stations or attempted to sample as near to those locations as possible.

The taxonomic scope of the LCRANS project was limited to free-living macrophytes and animals, except in unmistakable cases of disease causing organisms and parasites, which were noted when they were observed. Taxa that have not been well studied by previous investigators were the primary focus of these surveys. We did not conduct surveys of the fishes, which are the most studied fauna of the lower Columbia River, or the insects, which we could not identify to species reliably.

Locations

Seventy-two stations were sampled from the Bonneville Dam to the Pacific Ocean between April 2002 and October 2002 (Figure 4). Fifty-three sites were sampled by invertebrate and aquatic macrophyte experts. The remaining nineteen stations were sampled specifically for nonindigenous aquatic macrophytes (although the presence of nonnative mollusks was also noted when apparent at these sites). In 2003, 62 stations were sampled (Figure 4). Invertebrate communities were sampled at 36 stations and plant surveys conducted at more than 30 stations between May and September. In 2003, phytoplankton surveys were conducted at seven stations in the lower river. Gaps in the spatial distribution of 2002 sampling were also addressed, including the Willamette River and parts of the mainstem of the lower Columbia that had not been adequately sampled in 2002. In 2003 we devoted more sampling effort to the mainstem of the Columbia in the estuary, between Portland and Bonneville Dam, and on the Willamette River. In addition, special effort was made to sample and identify soft-bodied benthic organisms such as polychaete worms. A more thorough aquatic macrophyte survey was also conducted that noted macroinvertebrate communities associated with both native and nonnative aquatic plants (Figure 5). At some locations only nonnative species of aquatic plants were noted.

Techniques

The major substrates and microhabitats sampled included intertidal and subtidal mud, sand, gravel, cobbles, rocks, banks, artificial substrates such as floats and pilings, and aquatic plants. Every accessible habitat at each sampling station was sampled. Sampling was conducted at various lengths of time at each location, depending on the number of habitats present; sampling usually occurred during low tide. Estuary sampling was scheduled to coincide with negative low tides during daylight hours to increase access to hard substrates. Tidal amplitudes in the freshwater reach of Columbia River above Longview did not affect access to substrates. A variety of sampling methods were employed including collection by hand, scraping substrata using a 2-mm mesh stainless steel mesh sieve attached to a long pole developed specifically for sampling vertical fouling communities, a 0.0225-m2 Petite Ponar grab sampler, 700-µm epibenthic sled, a 250-µm mesh zooplankton net, a 80-µm mesh phytoplankton net, a plant rake, several types of kick and dip nets. Sampling was conducted to obtain the best qualitative coverage possible. Quantitative sampling protocols and precise species counts were not deemed necessary in order to develop a comprehensive list of species present.

Benthic organisms were collected by vigorously agitating mud, sand, gravel and rock samples in water to suspend organic material and small invertebrates. The suspensions were decanted through a series of mesh sieves (2-mm, 1-mm mesh, and 0.5-mm) to retain suspended organisms. The washing and decanting procedure was repeated until the majority of organisms in the samples were removed. Sub-samples were made only when the total volume of organisms retained on the sieves exceeded the volume of the largest sample containers.

In 2003 many samples were collected specifically for oligochaete analysis by Steve Fend. Depending on field conditions these samples were either picked live and un-sieved or preserved un-sieved for later sorting with 200-µm sieves. Live specimens were preserved by first anaesthetizing the sample in dilute alcohol for 10 minutes, then fixing by slowly adding a formalin-alcohol-acetic acid (FAA) solution.

Bulky samples of aquatic plants, peat, rocks or gravel or other similarly course substratums, were washed on a 4-mm or 2-mm mesh sieve in a 20-liter dishpan. Large organisms and unique organisms were removed directly to sample containers. Smaller organisms were captured by decanting the wash water through 0.5-mm and 1-mm mesh sieves. This procedure was repeated until most of the invertebrates in the sample were acquired

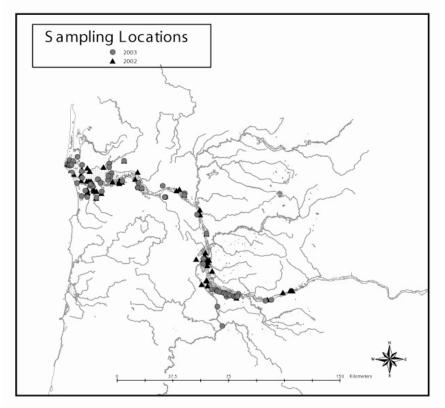


Figure 4. LCRANS sampling locations 2002, 2003

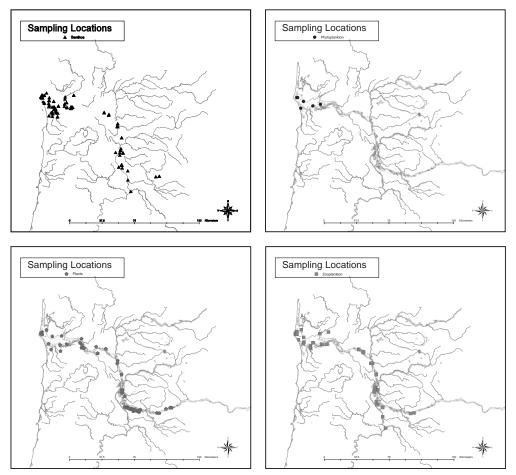


Figure 5. Distribution of LCRANS sample types 2002-2003

Organisms retained on the sieves or picked out of samples were placed into plastic bags or jars of water from the sample location for later examination and sorting in the laboratory. Live samples were kept on ice and processed on the same day they were collected. These collection methods usually produced large numbers of undamaged invertebrates suitable for taxonomic identifications.

Zooplankton and phytoplankton were collected with water column plankton hauls made either off a dock or from a boat with a 0.25-m diameter, 250-µm mesh plankton net (zooplankton) and an 80-µm mesh plankton net (phytoplankton). The net was lowered to the bottom, and after several minutes was slowly pulled to the surface. In the laboratory, each plankton sample was examined under a dissecting microscope, and representatives of each species were removed. If necessary for identification, diagnostic parts (e.g., fifth legs of copepods) were removed and examined under a compound microscope. Sorting thousands of specimens collected in some of the fouling and benthic samples was impractical and unnecessary for the purposes of the survey. Therefore, in the final sorting, abundant and highly visible species were collected only during the first 40-60 minutes and then an additional 40-60 minutes of sorting was performed under a stereomicroscope to collect rarer or inconspicuous species. Live sorting of the samples allowed identification of species that were unique in behavior or coloration, and that might have been overlooked in fixed samples. The large size of the benthic samples greatly increased the probabilities of collecting all species present.

Classification of species

Distinctions between nonindigenous, cryptogenic and native species were based on criteria for introduced species developed by Lindroth (1957), Carlton (1979), Webb (1985), Chapman (1988), and Chapman and Carlton (1991, 1994) (Table 3). Application of these criteria to each species required detailed information on their taxonomy, biogeography, ecology, and life histories. Therefore, taxa for which this information did not exist (e.g., non-commercial species, poorly known groups) were difficult to assess.

Species were considered native when most of the criteria were not met and introduced when most of the criteria were met. The degree of certainty of the classification of each species was assessed from the number of criteria that applied, and the quality of the data used to assess the criteria. Satisfaction of a single criterion was rarely sufficient evidence that a species is introduced. Satisfaction of multiple criteria, however, was considered definitive for the nonindigenous or native origins of species even though the criteria are largely subjective. Species for which evidence of these criteria was mixed or unclear were defined as cryptogenic (Carlton 1996). All specimens that were identified to species level were classified according to the native vs. nonnative criteria. Species that could not be identified to species were classified as cryptogenic. Application of the criteria relied on the quality of associated systematic, ecological, and historical data. Pertinent information was often lacking, and species were included in these analyses only when they were confidently identified.

Table 3. Criteria for introduced species modified from Chapman and Carlton (1991, 1994) and Lindroth (1957), Carlton (1979), Webb (1985), Chapman (1988).

(1) Historical records of introduction. (Game, aquaculture, agriculture or otherwise intentionally introduced species are commonly recorded upon entry.)

(2) Association with human mechanisms of introduction. (Species are associated with particular mechanisms of introduction by timing and location of arrival and direct observations of association such as organisms that occur in the fouling communities on the hulls of ships or oysters or in ballast water discharged from ships, aquarium pets.)

(3) The absence from fossil deposits or from Native American shell middens in regions where the species is present. (Species with hard parts, such as angiosperms, diatoms, sponges, mollusks, bryozoans, echinoderms, and vertebrates leave fossil remains that can be of sufficient quality for species identifications. Their presence in prehuman fossil deposits is evidence of native origins. Therefore, their absence in fossil assemblages of communities in where they presently occur is evidence of their recent appearance. Fossils are not as useful for species of genera such as the bivalves *Mytilus* and *Ennucula* that are extremely difficult to distinguish by morphologically and peracaridan fossils are all but unknown.)

(4) Insufficient natural dispersal mechanisms to create the entire global distribution of a species. (Many species do not have specialized adult or larval dispersal stages or associations with natural dispersal mechanisms that could transport them across major geographic barriers. The occurrence on both sides of dispersal barriers by such species is evidence of their nonindigenous status.)

(5) Appearance in regions where not found previously. (Recent appearances of conspicuous species such as the green crab and the Chinese mitten crab in the northeast Pacific or a charismatic species such as the cholera bacterium, *Vibrio cholerae* in the southeast Pacific where they would not be overlooked previously are evidence that they were introduced by human activities.)

(6) Discontinuous or otherwise incomplete local distributions relative to those of ecologically similar endemic species. (Incomplete dispersal by the mechanism of introduction, poor adaptation to the range of local conditions, and early stages of invasion within new geographic ranges create disjunct distributions that are uncommon among native species.)

(7) Recent spread from one or a few locations to broad geographical areas. (Introductions invariably begin in isolated areas due to the uneven occurrences of the mechanisms of dispersal. Thus, ballast water introductions spread from shipping ports and aquaculture introductions spread from areas where aquaculture activities occur.)

(8) Close associations with other introduced species. (Spatial associations of introduced species result, in small part, from their common mechanisms of dispersal and possibly in greater part from the patchy, aggregated distributions of introductions due to poorly understood ecological and biological factors. The fouling communities of floats in San Francisco Bay are dominated by ANS that are identified by other criteria. Additionally, the specialization of some parasites and predators on a single introduced species can reveal their nonindigenous origins.)

(9) Restriction to new or artificial environments. (Introduced aquatic species commonly are restricted to substratums or habitats, such as cement or styrofoam floats, pilings, rip-rap over mudflats, and boat hulls, that were absent, uncommon or ephemeral before European settlement. A complete dependence on such artificial substratums is unlikely among native species.)

(10) Conspecific with geographically isolated populations. (All recent introductions are geographically isolated from their native populations and therefore, all recently introduced species are conspecific with geographically isolated native populations.)

(11) Non-endemic evolutionary origins apparent from membership in a non-indigenous taxonomic group. (Introduced species are often morphologically or genetically most similar to geographically isolated taxonomic groups rather than local groups.)

(12) Non-endemic evolutionary origins apparent from ecological or physiological adaptations. (Many introduced species are from climates were temperature ranges exceed those in the new location or where they escape parasites or diseases. Some introduced species tolerate temperatures, for instance, that do no exist in the new locations. Other ANS are vulnerable to nonindigenous parasites, such as the green crab to the parasitic barnacle *Sacculina carcini*, to which the native northeast Pacific species are not vulnerable.

Transportation vectors, dates of discovery and the definition of native range relied heavily on available ecological and historical data and may not represent the definitive pattern of introduction (i.e. when it arrived, how it arrived, and where it came directly from), information which remains unknown for many species. When more than one vector was found in the literature or determined from species' life history characteristics all of them were included in the results. The following vectors were assigned to each introduced species where appropriate.

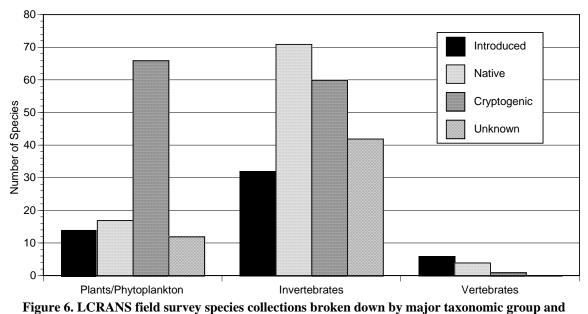
- Aquarium intentional aquarium disposal by an individual into waters of the basin
- Ornamental ornamental species escape (e.g. flooding of a private pond), release, or improper disposal by an individual
- Release by individual other types of release by individuals (i.e. does not include aquarium or ornamental species or actions taken by state or federal agencies) release my be intentional or accidental (e.g. dumping of bait or bait packing material into water, unintentional transport of species in recreational gear, release of live food species for religious or humane purposes, etc.
- Accidental accidental introduction accompanying intentional introduction of a different species by a state or federal agency (does not include introductions associated with oyster planting;
- Escape escape from commercial cultivation
- Fishery enhancement intentionally introduced for fishery or wildlife enhancement by an agency rather than an individual
- Solid ballast entrained with solid ballast used by ships in the 1800s before ballast water became prevalent
- Ballast water collected and transported in ballast water taken on to stabilize commercial, military and other vessels
- Ship fouling transported as part of the fouling community on the hulls of ships, anchor chains, etc.
- Gradual spread species arrived via natural mechanisms of spread from introduced populations outside of the lower Columbia River (i.e. transported by birds, wind, water, etc.) often associated with Japanese or Atlantic Oyster introductions in other estuaries
- Biological control species introduced intentionally by an agency or an individual for biological control purposes

Chapter 5: Results and Discussion

Field Survey Results

Samples were collected from the field at the 134 sampling stations. We documented 269 aquatic species (and 55 other distinct organisms that we were unable to identify at the species level and are labeled as "unknown" in the following figures) in the lower Columbia River. Of the 269 species identified, 54 (21%) were introduced, 92 (34%) were native, and 123 (45%) were cryptogenic. It is important to note that vertebrates were not intentionally targeted in our sampling and not all native plants (especially emergent and marsh species) were recorded during plant surveys.

The introduced, native, and unknown species collected from the lower Columbia River were mostly invertebrates (Figure 6). There were slightly more cryptogenic phytoplankton than cryptogenic invertebrates. The cryptogenic phytoplankton and invertebrates accounted for nearly half of all the species collected. The low number of vertebrates collected can be attributed to sampling methods and does not reflect the actual number of vertebrates (especially fish) present in the lower river. In addition, these data do not reflect all of the native plants present (primarily emergent and marsh species) because those species were not recorded during plant surveys.



origin.

Crustaceans were the most abundant introduced invertebrates (42%) followed by annelids (30%) (Figure 7). The introduced invertebrates were dominated by benthic organisms. Benthic invertebrates accounted for 61% of all introduced invertebrates collected and 36% of the total number of introduced species. Fouling organisms (organisms capable of attaching to surfaces like stone, concrete, wood, piers, docks, and boat hulls) comprised 23% of the introduced invertebrates. Pelagic organisms accounted for the remaining invertebrates.

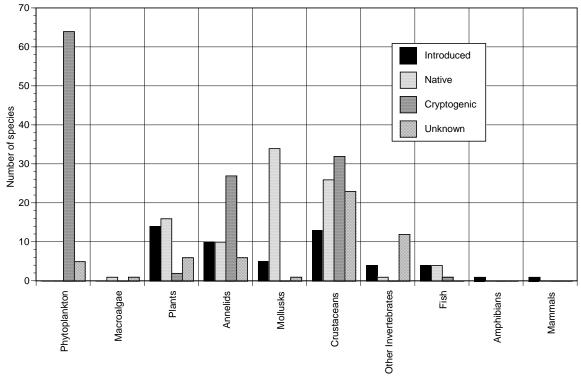


Figure 7. LCRANS field survey species collections broken down by minor taxonomic group and origin

Although vertebrates were not specifically targeted by this effort five introduced fishes and one mammal were documented (Figure 7). The single introduced mammal was the nutria, *Myocaster coypus*, a semi-aquatic rodent that was seen at numerous stations along the Willamette River.

Cryptogenic species numbers were dominated by phytoplankton, oligochaetes and many types of zooplankton (Figure 7) for which little information is available on native range. All of diatoms, dinoflagellates, and other phytoplankton collected were classified as cryptogenic in this study. In addition, several of the species collected, such as *Gasterosteus aculeatus* or *Branchiura sowerbyi*, are subject to changing expert opinions on origin.

Eight of the 54 introduced species collected were new records for the lower Columbia River. One of these species, the oligochaete *Eukerria saltensis*, appears to be a new record for the West Coast. The other seven species, the oligochaetes *Branchiura sowerbyi, Chaetogaster diaphanous, Paranais frici,* and *Stylodrilus heringianus*, the purple varnish clam, *Nuttallia obscurata*, the Chinese mystery snail, *Cipangopaludina chinensis malleatus*, and the crustaceans *Limnoithona tetraspina* and *Melita cf. nitida* have been reported previously at other West Coast locations.

Literature Review and Field Survey Results

Combing the results from both the field surveys conducted in 2002 and 2003 with the results of the earlier literature review (complete literature review results available at http://www.clr.pdx.edu/) we determined that at least 81 new organisms have been introduced into the lower Columbia River since the mid 1800s (Figure 8, Table 4).¹³ The majority of these species were fish (28%), aquatic plants (23%) and crustacea (15%). The remaining 18% was a combination of mollusks, annelids, bryozoans, cnidaria, amphibians, reptiles and an aquatic mammal.

¹³ Those species not collected by LCRANS in 2002 or 2003 are species collected either by WEMAP in the lower Columbia in 1999 and 2000 and validated by the same team of taxonomists as used by LCRANS, or species noted in the LCRANS literature review and confirmed by regional taxonomists or our team of experts.

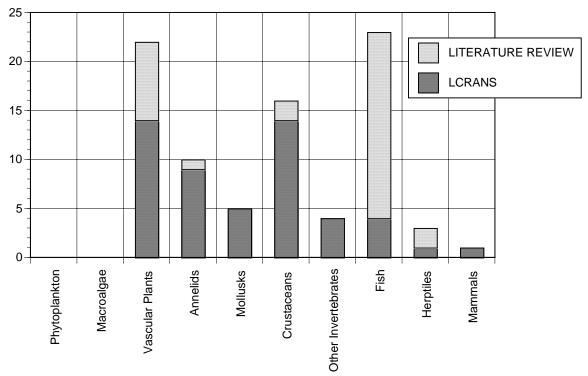


Figure 8. Number of introduced species in various taxa in the lower Columbia River from the literature review and field survey.

Table 4. Invasion dates and mechanisms of introduction for all introduced species present in the lower Columbia River. This table does not include one-time unsuccessful introductions or seasonally limited introductions such as piranha, lobster, etc. reported from the literature review. All species included on this list as a result of the literature review appear without bold lettering and were reviewed for inclusion on this list by field and taxonomic experts before labeling them as present in the lower Columbia River basin.

species nor	Species abbreviations: AQ = aquarium disposal, r released by a state or federal agency), nhancement, intentional by a state or fed	AX = accidental introduction acco	ompanying intentional 3W = ballast water, SF	introduction, ES = estimation = ship fouling, GS =	scape from cor	nmercial cultivation, FS	S = fisheries
PLANTS							
Vascular							
	Cabomba caroliniana	Carolina fanwort	NA, SA		?	AQ	LCRANS
	Callitriche stagnalis	pondwater starwort	EUR-ASIA	1871, 1902	?	BW,SB	LCRANS
	Cotula coronopifolia	brass buttons	AF	1878	?	SB	LCRANS
	Egeria densa	elodea	SA	?	1944	OR	LCRANS
	lris pseudocorus	yellow flag iris	EUR	1860s	?	OR	LCRANS
	Lythrum salicaria	purple loosestrife	EUR	1880s	?	OR, GS, SB	LCRANS
	Myriophyllum aquaticum	parrot's feather	SA	<1957	?	OR	LCRANS
	Myriophyllum spicatum	Eurasian milfoil	EUR, AF	1976	?	AQ	LCRANS
	Mentha aquatica	water mint	EUR	?	?	GS, OR, RI	LIT REV
	Mentha aquatica x spicata	peppermint	EUR	?	?	GS, RI	LIT REV
	Ludwigia uruguayensis	water primrose	SA	?	1956	OR	LIT REV
	Nymphaea odorata	fragrant water lily	NA	?	?	OR, RI	LCRANS
	Phalaris arundinacea	reed canary grass	NA	?	?	GS	LCRANS
	Phragmites australis	common reed	NA	?	?	GS	LCRANS
	Potamogeton crispus	curly leaf pondweed	EUR-ASIA	?	1947	RI, OR, AX, ES	LCRANS
	Sagittaria subulata	awl-leaf arrowhead	NA	?	?	AQ	LCRANS
	Typha angustifolia	narrow-leaf cattail	EUR-ASIA	1951	?	OR	LCRANS
	Vallisneria Americana	water celery	NA	1900s	?	FS	LCRANS
	Zostera japonica	Japanese eelgrass	NW Pacific	?	?	GS	LCRANS

Table 4. cont.

1 abie 4. Co				1st Western	1st LCR	Mechanism of	
	Species	Common Name	Native Range	Collection	Collection	Introduction	Record
Mechanisr	n abbreviations: AQ = aquarium disposal, O						
species nor	released by a state or federal agency), AX	= accidental introduction accom	panying intentional intr	oduction, ES = eso	cape from comme	rcial cultivation, FS =	fisheries or
wildlife enhar	ncement, intentional by a state or federal ag	ency, SB = solid ballast, BW = b of the river, and BC =			ual spread from c	other introduction locat	tions outside
INVERTEBR	ATES		biological control organ	1511			
	ATES						
Bryozoa	Fredericella indica		NA	?	1999	GS, AX, RI	LCRANS
	Pectinatella magnifica		NA	?	1999	GS, AX, RI GS, AX, RI	LCRANS
	r connatena magninoa		NA	ſ	1999	GS, AA, RI	LCRANS
Anthozoa							
Anthozoa	Nematostella vectensis		NW Atlantic	1946	1994	SB, BW	LCRANS
	Nemalosiena vectensis		NW Allantic	1940	1994	3D, DVV	LUKANS
Hudrozoo							
Hydrozoa	Cordylophora lacustris		EUR	ca 1920	1965	BW, SF	LCRANS
			LOK	Ca 1920	1905	DVV, SF	LUKANS
Oligochaeta							
Oligochaeta			Black-Caspian				
	Branchiura sowerbyi		Sea	1950	2002	SB, BW, RI	LCRANS
	Chaetogaster diaphanous		not known	2002	2003	SB, BW, RI	LCRANS
	Eukerria saltensis		SA	?	2003	SB, ?	LCRANS
	Paranais frici		EUR	1961	2003	SB, BW, RI	LCRANS
	Stylodrilus heringianus		EUR	?	2003	SB, BW, RI	LCRANS
Polychaeta							
	Hobsonia florida		NA	1940	1975	BW, AX	LCRANS
	Manayunkia aesturina		NA	?	1981	BW	LCRANS
	Manayunkia speciosa		NA	1961	1999	AX, BW	LCRANS
	Polydora cornuta		N. Atlantic	1932	1981	BW, SF, GS	LCRANS
	Pseudopolydora kempi		NW Pacific	1951	1991	BW, SF, GS	LIT REV
	Streblospio benedicti		N Atlantic	1932	1999	BW, SF, GS	LCRANS
				1002	1000	577, 61, 60	2010/110
Gastropoda							
Cashopoda	Cipangopaludina chinesis						
	malleatus	Chinese mystery snail	ASIA	1950s	2002*	OR, AQ	LCRANS

Table 4. cont.

1 able 4. co	ill.			1st Western	1st LCR	Mechanism of	
species no	Species m abbreviations: AQ = aquarium disposal, O r released by a state or federal agency), AX ncement, intentional by a state or federal age	= accidental introduction accor ency, SB = solid ballast, BW =	npanying intentional intr	Collection I = release by individuction, ES = esc fouling, GS = grad	Collection ridual (not consider cape from comme	Introduction ered an aquarium or o ercial cultivation, FS =	fisheries or
	Potamopyrgus antipodarum	New Zealand mudsnail	AUS-NZ	1980s	<1995	AX, GS	LCRANS
Bivalvia							
	Corbicula fluminea	Asian clam	ASIA	1924	1932	RI	LCRANS
	Mya arenaria	soft-shell clam	NA, EUR	1874	<1900	SB, BW, GS	LCRANS
	Nuttallia obscurata	purple varnish clam	ASIA	1990	2003	BW, RI	LCRANS
Crustacea							
	Balanus improvisus	bay barnacle	NA, EUR	1853	<1900	SF, SB, BW	LCRANS
	Acartiella sinensis		ASIA	1979	1997	BW	LIT REV
	Limnoithona sinensis		ASIA	?	1979	BW	LIT REV
	Limnoithona tetraspina		ASIA	1993	2003	BW	LCRANS
	Pseudodiaptomus forbesi		ASIA	?	1999	BW	LCRANS
	Pseudodiaptomus inopinus		ASIA	?	1990	BW	LCRANS
	Sinocalanus doerri		ASIA	1978	1999	BW	LCRANS
	Tachidius (Neotachidius) triangula	ri	ASIA	?	1990s	BW	LCRANS
	Nippoleucon hinumensis		ASIA	1979	1999	BW	LCRANS
	Caecidotea racovitzai racovitzai		EUR	1972	1999	BW	LCRANS
	Crangonyx pseudogracilis		EUR	1998	1999	BW	LCRANS
	Grandidierella japonica Exopalaemon modestus	01	ASIA	1966	1999	BW, SF	LCRANS
	•	Siberian prawn	EUR-ASIA	1995	1995	BW, RI	
	Sinelobus cf. stanfordi Melita cf. nitida		not known NA	1943	1943 2003	BW, SF	LCRANS LCRANS
			INA	1941	2003	BW, SF	LORANS

Table 4. cont.

1 able 4. co		.		1st Western	1st LCR	Mechanism of	_ .
Mashari	Species	Common Name	Native Range	Collection	Collection	Introduction	Record
species nor i	a abbreviations: AQ = aquarium disposal released by a state or federal agency), hancement, intentional by a state or fed	AX = accidental introduction acc	ompanying intentional BW = ballast water, SF	introduction, ES = = ship fouling, GS	escape from comr	mercial cultivation, FS	= fisheries or
VERTEBRA	ATES						
Fish							
	Lepomis gibbosus	pumpkinseed	NA	?	1893	FS	LIT REV
	Lepomis gulosus	warmouth	NA	?	1893	FS	LIT REV
	Lepomis macrochirus	bluegill	NA	?	1893	FS	LIT REV
	Micropterus dolomieu	smallmouth bass	NA	1874	1923	FS	LIT REV
	Micropterus salmoides	largemouth bass	NA	?	1888	FS	LIT REV
	Pomoxis annularis	white crappie	NA	?	1893	FS	LCRANS
	Pomoxis nigromaculatus	black crappie	NA	?	1893	FS	LIT REV
	Alosa sapidissima	American shad	NA	1871	1880s	FS	LIT REV
	Misgurnus anguillicaudatus	Oriental weatherfish	ASIA	?	1980s	AQ	LIT REV
	Carassius auratus	goldfish	ASIA	?	1933	AQ, RI, OR	LCRANS
	Ctenopharygodon idella	grass carp	ASIA	1960s	1960s	BC	LIT REV
	Cyprinus carpio	common carp	EUR-ASIA	1872	1880	ES, FS	LIT REV
	Fundulus diaphanous	banded killifish	NA	?	1971	RI, AQ	LIT REV
	Ameiurus catus	white catfish	NA	1874	1880s	FS, RI	LIT REV
	Ameiurus melas	black bullhead	NA	1874	1894	RI	LIT REV
	Ameiurus natalis	yellow bullheard	NA	1874	1905	FS	LIT REV
	Ameiurus nebulosus	brown bullhead	NA	1874	1880s	RI	LIT REV
	lctalurus punctatus	channel cat	NA	?	1920s	RI, FS	LIT REV
	Morone chrysops	white bass	NA	1895	?	RI	LIT REV
	Morone saxatilis	stripped bass	NA	1879	1900s	FS,RI	LIT REV
	Perca flavescens	yellow perch	NA	?	1894, 1905	FS	LCRANS
	Sander vitreus	walleye	NA	1874	1940s	FS	LIT REV
	Gambusia affinis	mosquitofish	NA		1960s	BC, OR	LCRANS
Herptiles						-, -	
	Chelydra serpentina serpentina	Eastern snapping turtle	NA	?	?	RI, AQ, OR	LIT REV
	Rana catesbeiana	bullfrog	NA	?	1914, 1924	RI	LCRANS
	Trachemys scripta elegans	red eared slider	NA	?	?	RI, AQ, OR	LIT REV
Mammals				•	·	,,	
	Myocaster coypus	nutria	SA	?	1937	ES	LCRANS

Due to the limitations of this survey, inadequate taxonomic resolution in prior studies, and the abundance of unresolved or cryptogenic taxa, our results are likely to represent a conservative estimate of the ANS invasion. Some areas or habitat types in the lower Columbia were not well-sampled previously or in this study. Because our surveys were shore-based or conducted using small boats, the deep, main channel of the river and the salt wedge at the mouth of the estuary were not sampled. We sampled riverbanks, sandy islands, and the benthos adjacent to industrial and port facilities, but these areas should be subjected to more intensive sampling to better characterize these habitats.

Some taxa were either under-sampled or were not identified to species. The Nemertea, Porifera, Ostracoda, Acarina, Kamptozoa, and aquatic insects were collected but not identified to species in most cases. Other data gaps were revealed during analysis of the results. We concluded that oligochaetes were under-sampled because 46% (18 of the 39) (including native, cryptogenic and introduced species) were collected at only one of the 134 sampling locations visited over two years. Such a large number of rare species suggests that we undersampled a patchy oligochaete habitat (Steve Fend, personal communication). In addition, several native oligochaete species reported in our literature survey (including one described from the lower Columbia River) were not found in any of our samples.

Other species previously reported in the Columbia but not recorded in our surveys included the mysid *Alienacanthomysis macropsis* (McCabe et al. 1993); a copepod, *Hansenulus trebax*, which is parasitic in the brood chamber of the native mysid *Neomysis mercedis* and described from the Columbia River by Daly and Damkaer (1986); and several endemic mollusk species (Appendix B). Experts who evaluated our species lists also concluded that some taxa lists may be incomplete because they included few mesohaline and marine species, particularly phytoplankton and polychaetes, which should be found near the mouth of the river. Our survey results are supplemented by the results of the literature review, but some poorly resolved taxa (such as the oligochaetes) are still not well-documented in the lower Columbia River.

The large percentage of cryptogenic species (45%) complicates evaluation of the magnitude of aquatic bioinvasion of the lower Columbia River, but it is a consequence of

our strict adherence to precise protocols for assigning organisms to classes. The majority of the cryptogenic species were found to belong to taxa that are poorly resolved in the Columbia River and elsewhere. The distribution of many species is reported as widespread or cosmopolitan without discussion of the possibility that these species were spread by human activity. Clarifying the status of cryptogenic species in the Columbia River will be difficult until their worldwide distributions are known and evaluations are made about where they are native and where they are introduced. For example, prior to the publication of Kathman and Brinkhurst (1998) that first described a distribution throughout North America, the oligochaete, *Amphichaeta sannio*, was considered by some to be a European estuarine species. In addition, its taxonomy remains in doubt (some consider *A. sannio*, to be synonymous with *A. raptisae*), which further complicates resolution of the classification of this species. As a species with unknown origin and a holarctic distribution, we considered it cryptogenic.

Patterns of Introduction

Most invertebrates reported from the Columbia River also occur in San Francisco Bay but not all of these species are distributed throughout other major West Coast estuaries (Table 5)¹⁴. San Francisco Bay has the highest recorded number of nonindigenous species in the region (Cohen and Carlton 1995) and nearly all ANS reported elsewhere in the eastern Pacific occur in San Francisco Bay (Chapman 2000); however, the importance of dispersal of introduced species from San Francisco Bay to other West Coast estuaries is unclear (Wasson et al. 2001). Twenty-eight of the 35 introduced invertebrates in the lower Columbia River have not been reported in other major bays and estuaries on the West Coast. This distinctive assemblage could be the result of unique hydrological and physical characteristics of the lower Columbia River. Alternatively, it could be a result of differences in sampling effort. For example, rapid assessments surveys – those surveys that are conducted over a limited period of time (usually less than a week) by a team of species experts to identify both native and introduced species found

¹⁴ These data were assembled from several major introduced species surveys undertaken in the past 10 years but may not reflect the current, largely unpublished, state of knowledge on species distributions.

at selected sites - have produced much of the information on introduced species in other

estuaries, and oligochaetes are rarely identified during rapid assessment surveys.

Table 5. West Coast distributions of all introduced invertebrates found in the lower Columbia River. (Additional data compiled from Cohen and Carlton 1995, Cohen et al. 1998, Ruiz et al. 2000, Cohen et al. 2001, CDFG 2004, and NAS 2004.)

Invertebrate Species	SFB	СВ	LCR	WB	PS
Location abbreviations	: SFB = San Francisco				
LCR = Lower Columbia R Table abbreviations: L	it = in literature review				
1 = Found in Humboldt Bay and San Diego Northwest freshwater sites, Bold spec					
Fredericella indica ³			Х		
Pectinatella magnifica ³			Х		
Nematostella vectensis	Х	Х	Х		Х
Cordylophora lacustris	Х	Х	х	Х	Х
Branchiura sowerbyi	Х		Х		
Chaetogaster diaphanus	Х		Х		
Eukerria saltensis			Х		
Paranais frici	Х		Х		
Stylodrilus heringianus	Х		х		
Hobsonia florida			Х	Х	Х
Manayunkia aestuarina			Х		Х
Manayunkia speciosa	Х		Х		
Polydora cornuta	Х		Х	Х	
Pseudopolydora kempi	Х	Х	Lit	Х	х
Streblospio benedicti	Х	Х	Х	Х	Х
Cipangopaludina chinesis malleatus	Х		Х		
Potamopyrgus antipodarum	(drainage)		Х		
Corbicula fluminea	Х	Х	Х		Х
Mya arenaria	Х	Х	Х	Х	Х
Nuttallia obscurata		Х	Х		Х
Balanus improvisus	Х	Х	Х	Х	
Acartiella sinensis	Х		Lit		
Limnoithona sinensis	Х		Lit		
Limnoithona tetraspina	Х		Х		
Pseudodiaptomus forbesi	Х		Х		
Pseudodiaptomus inopinus		Х	Х		
Sinocalanus doerri	Х		Х		
Tachidius (Neotachidius) triangulari			Х		
Nippoleucon hinumensis	Х	Х	Х	Х	Х
Caecidotea racovitzai racovitzai ¹			Х		
Crangonyx pseudogracilis			Х		
Grandidierella japonica	Х	Х	Х	Х	Х
Exopalaemon modestus	Х		Х		
Sinelobus stanfordi ²			Х		х
Melita nitida	Х	Х	Х	Х	Х

Comparisons between the Columbia River, San Francisco Bay and other invaded aquatic systems are difficult but inevitable. While they have similar habitat types, it is problematic to compare these systems because they differ considerably in their physical, chemical, and biological characteristics. Depending upon the taxonomic group considered, the lower Columbia River is more invaded than some systems and less than others (Figure 9). Unlike the lower Columbia, the Hudson River is dominated by introduced plants and mollusks. Except for a smaller number of introduced mollusks, the Columbia River appears to be "more invaded" than Puget Sound. These differences could result from differences in sampling methods, introduction vectors, invasion pressure, habitat types, climates, disturbance regimes, etc. For example, the comparatively large number of introduced vascular plants in the Great Lakes and Hudson River systems may be a result of longer histories of solid ballast discharge; the success of introduced invertebrates in San Francisco Bay could be facilitated by the temperate waters of the Eastern Pacific in (Chapman 1997); and the bathymetry of Puget Sound could decrease the success of benthic invertebrate establishment.

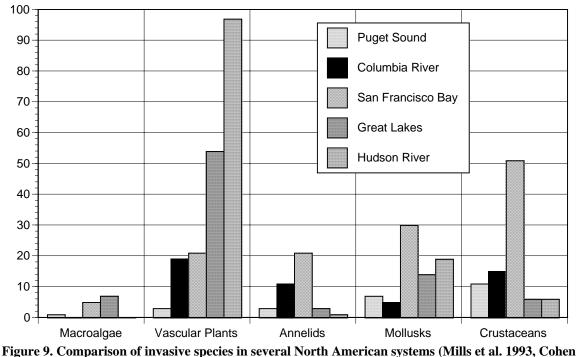


Figure 9. Comparison of invasive species in several North American systems (Mills et al. 1993, Cohen and Carlton 1995, Mills et al. 1995, Cohen et al. 1998, and Cohen at al. 2001).

Rates of Invasion

The number of introduced species found in the lower Columbia River is increasing (Figure 12), and mirrors similar trends observed elsewhere (Ruiz et al. 2001); however, the rate of introduced invertebrate discovery and reporting probably does not represent the actual introduction rates. The lower Columbia invertebrate community was poorly studied in the past and the presence of nonnative species may have been overlooked. Furthermore, some of the introduced species found in our survey were undoubtedly in the Columbia River for several years prior to recent reports. For example, the New Zealand mudsnail, *Potamopyrgus antipodarum*, was present in the Snake River since the mid 1980s and was almost certainly transported downstream from the Snake River at some earlier date than its first discovery near Astoria in 1995 (Wonham and Carlton unpublished). The Chinese mystery snail, *Cipangopaludina chinesis malletus*, has been a popular aquarium/pet species for well over 50 years (Cohen and Carlton 1995) and anecdotal evidence supports a presence in protected waters of the Columbia River basin long before our sighting in 2002. It is also probable that the invertebrate curve reflects sampling effort, in part, which has increased in the last 20 years.

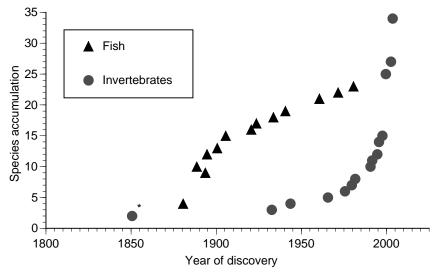


Figure 10. Accumulation of non-indigenous species in the lower Columbia by year of discovery.

In contrast to the rate of nonative invertebrate discovery, the rate of nonnative fish introductions in the river may approximate the actual in introduction rate. Prior to 1955, the majority of fish introductions were intentional, often conducted by the U.S. Fish

Commission, and well-documented (Smith 1896, Lampman 1946). After 1955, intentional sport fish introductions declined but new introductions for biological control, e.g., the mosquito fish, *Gambusia affinis* (Bond 1994), or illegal aquarium disposal, e.g., the oriental weather loach, *Misgurnus anguillicaudatus* (Logan et al 1996), continue to be reported. Furthermore, new and unusual species (e.g. piranha which cannot survive over winter in cold water and are not considered successful introductions) caught by anglers often receive media attention and are reported as novelties (Quinn 2002).

Vectors and Pathways

Nonnative species have been introduced into the lower Columbia River intentionally and unintentionally through a variety of vectors (Figure 10). Although vector determination is not precise, shipping-related vectors accounted for the largest number of introduced species. Ballast water alone was considered to be a possible mechanism of introduction for 29 out of 35 invertebrate species and one plant into the Columbia River. All shipping mechanisms together (fouling, solid ballast, and ballast water) accounted for 30 invertebrates and two aquatic plants. Intentional releases for wildlife enhancement by individuals and fisheries agencies accounted for 19 out of 23 fish introductions to the lower Columbia River. Similarly, many aquatic plant introductions could be attributed to intentional introduction but could also have escaped from ornamental cultivation (Figure 11, Table 4). Many species are associated with multiple mechanisms. For example, the population of the common goldfish, *Carassius auratus*, in the lower Columbia River may be the result of aquarium dumping, escape from ornamental ponds, and/or release by an individual for wildlife enhancement. Intentional introduction and escape from culture ponds were documented for the common carp, *Cyprinus carpio* (Lampman 1949).

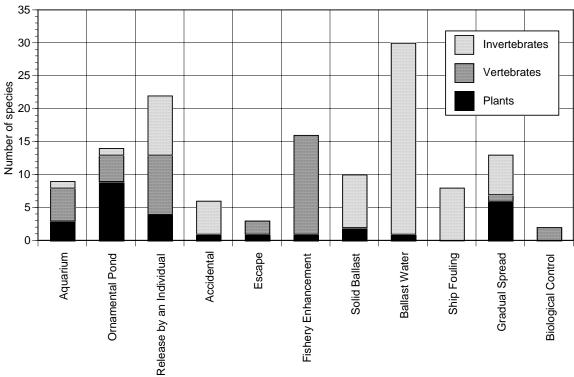
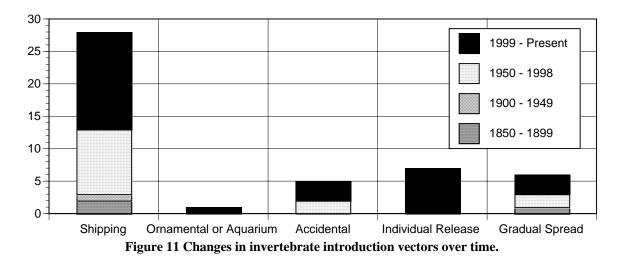


Figure 10. Invasions by type of introduction mechanism.

The importance of various vectors for introduction of invertebrates has changed over time (Figure 11). Shipping-related vectors have increased in importance since 1950. The increase in introductions associated with shipping corresponds with an increase in the volume and speed of shipping in the Columbia. Invertebrate introductions that could be attributed to aquarium dumping and individual release occurred only after 1999, although anecdotal evidence suggests that this vector was active earlier as well.



The majority of introduced species in the lower Columbia originated in North America (Figure 12). Introduced fish accounted for most of the species with North American origin. Europe, Asia, and South America supplied similar numbers of plants as North America. Europe and Asia provided similar numbers of invertebrates as North America. No fish or invertebrates originated in Africa, and no fish or plants originated in New Zealand/Australia.

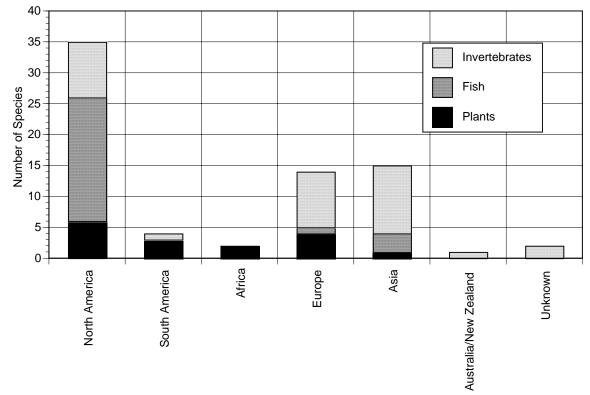


Figure 12. Invasions by region. This figure contains species collected by LCRANS as well as those species from the WEMAP study and the literature review that are considered valid.

Asia was the native region of 34% of the invertebrates introduced via shipping vectors in the Columbia River (Figure 13). The role of shipping in these introductions was supported by data on shipping traffic in the Columbia River. Ninety-four percent of all transoceanic voyages to Oregon ports originate in Asia, i.e., Japan, Korea, China and Taiwan (Flynn and Sytsma 2004).

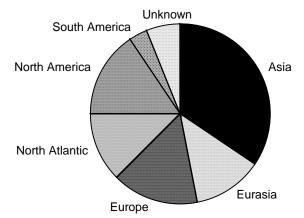


Figure 13. Origins of ballast water introduced invertebrate species in the lower Columbia River.

Despite an apparent correlation between volume of shipping from Asia and the preponderance of Asian species in the invertebrate community in the lower Columbia River, the source of these populations may not be their native ranges in Asia. Many recent ballast water introductions were previously established elsewhere on the West Coast (Table 5). The Columbia River receives more port calls from vessels from these domestic ports (59%) than it does from international ports (Flynn and Sytsma 2004). About 25 percent of coastal vessel traffic coming into Oregon estuaries originated in the highly invaded San Francisco Bay/Sacramento/San Joaquin Delta (Flynn and Sytsma 2004). Short transit times, established populations of introduced invertebrates possibly selected for dispersal by shipping vectors in several domestic ports on the West Coast, and abundant shipping traffic suggests that domestic shipping is a highly important vector for ANS introduction to the Columbia River. According to the dates of first discovery, most ANS in the lower Columbia River were reported earlier from other locations on the West Coast. Discovery dates, however, represent detection rather than arrival and are heavily influenced by sampling effort and regional ANS awareness.

The Columbia River is probably a net importer of ballast water and associated organisms. Columbia River ports are primarily bulk shipping ports, bulkers contain more ballast water than other ship types, and bulkers typically enter the Columbia River without cargo and in-ballast (Flynn and Sytsma 2004). Still, ships do take on ballast water in the Columbia. The role of the Columbia River in regional and global dispersal of ANS requires further investigation.

Chapter 6: Conclusions and Recommendations

We determined that 81 aquatic species were introduced into the lower Columbia River since the 1880s. The majority of these species were fish (28%), aquatic plants (23%) and crustacea (15%). The remaining 18% was a combination of mollusks, annelids, bryozoans, cnidaria, amphibians, reptiles and an aquatic mammal. These results were likely a conservative estimate of the number of ANS in the river because of limitations of the survey, inadequate taxonomic resolution in prior studies, and the abundance of unresolved and cryptogenic taxa.

Over the course of our field survey we documented 269 aquatic species (and 55 other distinct organisms that we were unable to identify at the species level) in the lower Columbia River. Of the 269 species identified, 54 (21%) were introduced, 92 (34%) were native, and 123 (45%) were cryptogenic. From the 1880s to the 1970s a new introduced species was discovered in the lower Columbia about every five years. The frequency of new discoveries ANS is increasing worldwide (OTA 1993, Ruiz et al. 2000), however, and the rate of discovery of introduced invertebrates in the lower Columbia River mirrors this trend. Over the past ten years a new invertebrate species was discovered about every five months. The increasing rate of new discovery is due to increasing frequency of introductions and to the number and type of surveys conducted. It is not possible to separate these effects from the available data

In contrast to the invertebrates, the rate of fish discoveries in the lower Columbia declined after the 1950s. For fish, the rate of discovery may parallel introduction rates because many introductions were well-documented. The reduction in fish introductions was likely due to a decline in intentional fish stocking by individuals and fish and game agencies to increase the diversity of food and game fishes.

The majority of introduced species in the lower Columbia originated in North America. Introduced fish accounted for most of the species with North American origin, while Asia was the native region of 34 percent of the invertebrates introduced via shipping vectors.

Ballast water was the probable vector responsible for introducing 29 of 35 nonnative invertebrates. Most invertebrates reported from the Columbia River also occur in San Francisco Bay. Seven of the 35 invertebrates introduced into the lower Columbia River

are widespread in major bays and estuaries of the West Coast. Additional surveys may increase this number.

The Columbia River receives more port calls from vessels from domestic ports (59 percent) than it does from international ports (Flynn and Sytsma 2004). About 25 percent of coastal vessel traffic coming into Oregon estuaries originated in the highly invaded San Francisco Bay/Sacramento/San Joaquin Delta (Flynn and Sytsma 2004). Short transit times, established populations of introduced invertebrates possibly selected for dispersal by shipping vectors in several domestic ports on the West Coast, and abundant shipping traffic suggests that domestic shipping is a highly important vector for ANS introduction to the Columbia River.

Additional surveys

This report establishes a baseline on ANS in lower Columbia River. Additional monitoring and sampling is necessary to detect new invasions and to document invasion rate, impacts, and efficacy of management efforts. We recommend a multiple purpose sampling approach to maximize the potential of detecting additional species and new arrivals. Sampling should target habitats and taxa that are likely to contain new invaders every year; a synoptic survey of the lower Columbia River should be conducted every five years; and additional sampling should target data gaps and survey limitations of this project. Regular comprehensive sampling of incoming ballast water is also needed to evaluate the probability of new introductions deriving from this vector.

Targeted sampling

Targeted sampling should focus on tracking changes in habitats that are highly invaded and are considered hot spots for detecting new arrivals. Targeted taxa include benthic crustaceans, mollusks, polychaetes, hydroids, zooplankton, and aquatic vascular plants. Sampling should replicate the protocols followed by in this survey. The locations in Table 9 are hot spots of invasion and/or have good, long-term records of species composition. These locations are recommended for targeted sampling.

Location	Sites	Prior Research	Comments
Youngs Bay	CEDC Net Pens	CREDDP, benthic	Brackish water, benthic surveys
		surveys by CEDC,	demonstrate interactions between
		LCRANS, nearby	mudsnail invaders and native
		surveys by NMFS,	crustacean community.
		EMAP	
	Youngs River Mouth	CREDDP, LCRANS,	Changes in freshwater and low salinity
		EMAP, Cordell et al.	zooplankton community
Trestle Bay	Interior	NMFS, LCRANS	Protected embayment with soft
			sediment, salt marsh and rocky
			intertidal community along jetty.
Baker Bay	Sand Island	LCRANS	High salinity site, close to mouth but
			partially protected, several ANS found
			in island pools
	Eastern mud flats	LCRANS, EMAP	Extensive exposed meso-polyhaline
			mud flats, unique benthic invertebrate
			community vs. other mud flats in
	.		estuary
Miller Sands	Interior	NMFS, ACE,	Artificially established freshwater sand
		LCRANS	habitat, interior is shallow, protected
			and adjacent to main shipping channel
Cathlamet Bay	Russian Island	NMFS, EMAP, LCRANS	Protected tidally influenced freshwater
		LUKANS	mudflats upstream of primary
Dont of Longrigue			anchorage site for commercial vessels. Potential site for ANS introductions via
Port of Longview			ballast water
Port of Portland			Potential site for ANS introductions via
r oft of r oftiallu			ballast water
Sloughs	Wallace, Westport,	LCRANS	Slow, protected waters in the transition
biougns	Skamania, Fisher	Leiding	zone between the Willamette
	Island etc.		confluence and the estuary may retain
	isiana etc.		species released at the Ports of Portand,
			Vancouver and Longview/Kelso
Sauvie Island	Multnomah Channel	LCRANS	Potential hot spot for aquarium and
	Side		ornamental plant disposal, warm water
			area
Columbia Slough		ODFW, LCRANS	Potential hot spot for aquarium and
Ũ			ornamental plant disposal, high
			nutrient, warm water area with limited
			seasonal flushing, hot spot for
			Exopalaemon modestus, etc.

Table 6. Suggested sampling locations proposed for targeted sampling.

Discrete sampling

The goal of the discrete sampling should be to use intensive surveys resolve the data gaps and sampling limitations encountered in this survey. Sampling should focus on undersampled taxa and areas such as the mouth and main channel of the estuary where LCRANS was unable to sample. Discrete sampling results should be used to modify targeted sampling if new hot spots or species are discovered.

Synoptic surveys

A repeat of the synoptic survey reported on here, should be conducted every five years. The goals of the survey should be to investigate potential new hotspots of invasion and to update the database on ANS developed through review of the literature. The synoptic survey should be used to fine-tune sampling methods and protocols to ensure complete coverage of taxa and habitats in the river.

Research Needs

Understanding the ecology, biology, dispersal of ANS is critical to management of invasions and protection of native plant and animal communities. Some research recommendations include investigation of:

- Facilitation Major anthropogenic alteration of the physical, chemical, and hydrological characteristics of the lower Columbia River have occurred in the last century. Additional changes in these characteristics, as well as climate change, can be anticipated. The importance of various vectors of dispersal, human and natural, may also vary. Do these changes enhance establishment of ANS?
- Impacts While economic and ecological impacts of ANS that are ecological engineers, like zebra mussels, are readily apparent, impacts of other species may be less obvious but still have significant ecological consequences. What are the economic and ecological effects of ANS? Do invaders at some trophic levels or in specific guilds have greater impacts than others?
- Taxonomy and biogeography– Taxonomic resolution of many species is poor, which limits conclusions about the number and rate of introduction of ANS. Biogeography of many species is also poorly documented. Taxonomic expertise on many taxa is limited. Are the large numbers of cryptogenic species found in the lower Columbia introduced or native? What is the number and importance of introduced disease organisms, parasites (plant and animal) and aquatic insects in the lower Columbia?
- Disperal of ANS Movement of ANS in ballast water transferred between domestic ports is a particular threat to the Columbia River. Other vectors may be equally important, but are not well documented. What is the role of coastal shipping in dispersal of ANS on the West Coast? What is the role of shipping-related vectors other than ballast water, e.g., hull fouling, in dispersal of ANS?
- Management of ANS Prevention of new invasions requires interdiction of pathways through regulation of vectors. What methods can be used to manage populations of potential ANS in ballast water, hull fouling, live aquatics, ornamental and aquarium, and other vectors?

Management Needs

Invasive species management targets introduction, establishment, further spread and impacts of ANS. While the tools to control populations at the latter three stages include chemical, biological, and mechanical options – preventing introductions is the best and most cost effective way to limit the negative impacts of invasive species Eradication and often control of ANS in open systems has proved nearly impossible and many ANS management options are simply aimed at lessening the impacts of these species, usually by buffering the affected resource, without reducing overall population densities (i.e. retrofitting water-intake pipes to diminish zebra mussel fouling). In order to better focus ANS management of the lower Columbia River we have identified the following needs:

- Evaluation of vectors and pathways While ballast water and other shipping activities appear to dominate recent ANS introductions into the lower Columbia River, other vectors, especially intentional releases, remain poorly quantified. New ballast water regulations (Flynn and Sytsma 2004) should reduce the frequency of ballast water introductions, which will lead to an increase in the relative importance of escape, release, and disposal of ANS by individuals will increase. We also need policies or guidelines that that address those individual behaviors that contribute to both intentional and unintentional introductions of ANS.
- Compliance data Without compliance numbers it is difficult to estimate the current effectiveness of ballast water management and other vessel management guidelines. Our study demonstrates the prominent role ballast water has played recently in the introduction of ANS into the lower Columbia River but because this represents the first comprehensive survey of ANS in the area it is difficult to determine if federal guidelines or state ballast water management legislation has had an effect on ANS introductions.
- Export risk evaluation It is important that we view the lower Columbia River as a source of invaders and develop management actions aimed at preventing export as well as import. This includes not only native species that may be exported to other continents, but also nonnative species established in the lower Columbia River that may be transported to other nearby coastal waters
- Facilitation activity evaluation As part of a comprehensive ANS management plan for the lower Columbia River it is vital that future and ongoing environmental modifications of the region be evaluated as actions that may enhance existing or facilitate new ANS invasions. This includes projects such as dredging, diking, flow alteration, water impoundment and removal, and even habitat restoration activities. Along with dramatic habitat disturbance, restoration, dredging and other ventures may require bringing in equipment and personnel that act as transportation vectors for hitchhiking ANS. In other instances the removal of pest species such as emergent aquatic

plants may just open up new habitat for other invasive species. An important step in the management of ANS is the evaluation of such projects in light of potential ANS impacts. This may require incorporating ANS into impact statements as well as monitoring plans. The more we know about how modifications to the Columbia River effect existing ANS populations the more tools we will have to manage future introductions.

References

Abbott, I.A. and G.J. Hollenberg. 1976. Marine Algae of California. Stanford University Press, Sanford, California. 826pp.

Aleksoff, Keith C. 1999. *Achillea millefolium*. In: Fire Effects Information System, [Online]. U.S. Department of Agriculture, Forest Service, Rocky Mountain Research Station, Fire Sciences Laboratory (Producer). Available: http://www.fs.fed.us/database/feis/

Altman, B. C.M. Henson and I.R. Waite. 1997. Summary of Information on Aquatic Biota and Their Habitats in the Willamette Basin, Oregon, through 1995. U.S. Geological Survey, Water-Resources Investigations Report 97–4023. 188pp.

Böggemann, M. 2002. Revision of the Glyceridae Grube 1850 (Annelida:Polychaeta). Abh. Senckenberg. naturforsch. Ges. 555. 1-249.

Bond, C.E. 1994. Keys to Oregon Freshwater Fishes. Department of Fish and Wildlife, Oregon State University, Corvallis, OR. 53pp.

Bottom, D.L. K.K. Jones, and M. J. Herring. 1984. Fishes of the Columbia River Estuary. CREDDP, Astoria, Oregon. 113pp.

Brinkhurst, R.O. 1986. Guide to the Freshwater Aquatic Microdrile Oligochaetes of North America. 259pp.

Brinkhurst. R.O. 1996. On the role of tubificid oligochaetes in relation to fish disease with special reference to the Myxozoan. Annual Review of Fish Diseases 6:29-40.

Brinkhurst, R.O. and R.J. Diaz. 1985. *Isochaetes columbiensis*, new species (oligochaeta: Tubificidae) from the Columbia River, Oregon. Proceedings of the Biological Society of Washington 98:949-953.

Brinkhurst, R.O. and S.R. Gelder. 2001. Annelida: Oligochaeta, including Branchiobdellidae. In Thorp and Covich (eds). Ecology and Classification of North American Freshwater Invertebrates. Academic Press. 1056 pp.

Britton, J.C. and B. Morton. 1979. Corbicula in North America: the evidence reviewed and evaluated. Pages 249-287 in: Britton, J.C. (ed.), Proc. 1st Int'l Corbicula Symposium. Texas Christian Univ. Fort Worth TX, Oct 13-15, 1977.

Carlton, J.T. 1979. History, Biogeography, and Ecology of the Introduced Marine and Estuarine Invertebrates of the Pacific Coast of North America. PhD Thesis, University of California, Davis. 904pp.

Carlton, J.T. 2001. Introduced Species in U.S. Coastal Waters: Environmental Impacts and Management Priorities. Pew Oceans Commission. 28pp.

Carlton, J.T. and J. Hodder. 1995. Biogeography and dispersal of coastal marine organisms: experimental studies on a replica of a 16th century sailing vessel. Marine Biology 121:721-730.

Carty, S. 2003. Dinoflagellates. pp 685-714 in (Wehr and Sheath eds.) Freshwater Algae of North America: Ecology and Classification. 918 pp.

Chapman, W.M. 1942. Alien fishes in the waters of the Pacific Northwest. California Fish and Game 28:9-15.

Chapman, W.M. and A.C. DeLancy. 1933. Notes on the fishes of the State of Washington. Copeia 2: 102-103.

Chapman, J.W. 1988. Invasions of the northeast Pacific by Asian and Atlantic gammaridean amphipod crustaceans, including a new species of Corophium. Journal of Crustacean Biology. 8(3)366-382.

Chapman, J. W. 2000. Climate effects on nonindigenous peracaridan crustacean introductions in estuaries, pp. 66-80, In J. Pederson (eds.) Marine Bioinvasions: Proceedings of a Conference, January 24-27, 1999 Massachusetts Institute of Technology Sea Grant College Program, Cambridge, MA

Chapman, J.W., and J.T. Carlton. 1991. A test of criteria for introduced species: the global invasion by the isopod *Synidotea laevidorsalis* (Miers, 1881). Journal of Crustacean Biology. 11(3)386-400.

Chapman, J.W., and J.T. Carlton. 1994. Predicted discoveries of the introduced isopod *Synidotea laevidorsalis* (Miers, 1881). Journal of Crustacean Biology. 14(4)700-714.

Chapman, J.W., T.W. Miller and E.V. Coan. 2003. Live seafood species as recipes for invasion. Conservation Biology 17:1386-1395.

Cohen, A. N. 1998. Ship's ballast water and the introduction of exotic organisms into the San Francisco Estuary: Current status of the problem and options for management, Report funded by CALFED Category III Steering Committee, administered by California Urban Water Agencies, October 1998, San Francisco Bay Institute, Richmond, California, 81 pp.

Cohen, A.N., and J.T. Carlton. 1995. Nonindigenous Aquatic Species in a United States Estuary: A Case Study of the Biological Invasions of the San Francisco Bay and Delta. United States Fish and Wildlife Service. 246pp.

Cohen, A., C. Mills, H. Berry, M. Wonham, B. Bingham, B. Bookheim, J. Carton, J, Chapman, J. Cordell, L. Harris, T. Klinger, A. Kohn, C. Lambert, G. Lambert, K. Li, D. Secord and J. Toft. 1998. A Rapid Assessment Survey of Nonindigenous Species in the Shallow Waters of Puget Sound. Washington State Department of Natural Resources, Olympia, Washington. 37pp.

Cohen, A.N. H. Berry, C.E. Mills, D. Milne, K. Britton-Simmons, M.J. Wonham, D.L. Secord, J.A. Barkas, Brian Bingham, Betty E. Bookheim, J.E. Byers, J.W. Chapman, J.R. Cordell, B. Dumbauld, Allan Fukuyama, L.H. Harris, A.J. Kohn, K. Li, T.F. Mumford Jr., V. Radashevsky, A.T. Sewell and K. Welch. 2001. Washington State Exotics Expedition 2000: A rapid survey of exotic species in the shallow waters of Elliot Bay, Totten and Eld Inlets, and Willapa Bay. For the Washington State Department of Natural Resources, Olympia, WA. 47pp.

Coots, M. 1966. Yellow perch. In A. Calhoun (ed). Inland Fisheries Management. California Department of Fish and Game. pp426-430.

Cordell, J.R. and S.M. Morrison. 1996. The invasive Asian copepod *Pseudodiaptomus inopinus* in Oregon, Washington, and British Columbia estuaries. Estuaries, 19 (3): 629-638.

Cordell, J.R., C.A. Morgan, and C.A. Simenstad. 1992. Occurrence of the Asian calanoid copepod *Pseudodiaptomus inopinus* in the zooplankton of the Columbia River estuary. J. Crust. Biol. 12(2): 260-269.

Courtenay, W.R., Jr. and D.A. Hensley, 1980. Special problems associated with monitoring exotic species. p. 281-307. In C.H. Hocutt and J.R. Stauffer, Jr. Biological monitoring of fish. Lexington Books, Lexington, Massachusetts.

Courtenay, W.R. Jr., D.A. Hensley, J.N. Taylor and J.A. McCann, 1984. Distribution of exotic fishes in the continental United States.. p. 41-77. In W.R. Courtenay, Jr. and J.R. Stauffer, Jr. (eds.) Distribution, biology and management of exotic fishes. Johns Hopkins University Press, Baltimore, USA.

Courtenay, W. R., Jr., and G. K. Meffe. 1989. Small fishes in strange places: a review of introduced poeciliids. Pages 319-331 *in* G. K. Meffe, and F. F. Snelson, Jr., editors. Ecology and evolution of livebearing fishes (Poeciliidae). Prentice Hall, Englewood Cliffs, NJ.

CREST (Columbia River Estuary Studies Taskforce) 2003. City of Astoria Urban Waterfront Shoreline Inventory. CREST Astoria, OR. 130pp. available online at http://www.columbiaestuary.org/channel/401comments_2003.htm

Daehler, C.C. and D.R. Strong. 1996. Status, prediction and prevention of introduced cordgrass *Spartina* spp. invasions in Pacific estuaries, USA. Biological Conservation 78:1-58

Dentler, J. L. 1993. Noah's farce: The regulation and control of exotic fish and wildlife. University of Puget Sound Law Review 17:191-242.

Dill, W. A. and A. J. Cordone. 1997. History and status of introduced fishes in California, 1871-1996. Fish bulletin. Volume 178. California Department of Fish and Game, Sacramento.

Durkin, J.T. 1973. A list of crustacean shellfish of the lower Columbia River between the mouth and river mile 108 July to October 1973. Northwest Fisheries Science Center, National Marine Fisheries Service, Seattle, WA. 4pp.

Durkin, J.T. and R.J. McConnell. 1973. A list of fishes of the lower Columbia and Willamette rivers. Northwest Fisheries Science Center, National Marine Fisheries Service, Seattle, WA. 13pp.

Durkin, J.T. 1975. An investigation of fish and decapod shellfish found at four dredge material disposal sites and two dredge sites adjacent to the mouth of the Columbia River. For the United States Army Corps of Engineers and National Marine Fisheries Service.

Durkin, J.T., S.J. Lipovksy, G.R. Snyder and M.E. Tuttle. 1977. Environmental studies of three Columbia River Estuarine Beaches. Final Report to Columbia River Program Office. Environmental Conservation Division NOAA-NMFS. 78pp.

Durkin, J.T., R.L Emmett, K. Verner, T.C. Coley, W. Muir, G.T. McCabe, Jr. and R.J. McConell. 1982. Benthic macroinvertebrates and substrate of Cathlamet Bay, Oregon. Final Rep. to US Fish and Wildlife Service by the US National Marine Fisheries Service, Seattle, WA. 87pp.

Ecology, Washington State Department of. 2001. <u>An Aquatic Plant Identification</u> <u>Manual</u>. Washington State Department of Ecology. Olympia, Washington. 195pp.

Edgar, G.J., N.S. Barrett and D.J. Graddon. 1999. A Classification of Tasmanian Estuaries and Assessment of their Conservation Significance using Ecological Physical Attributes, Population and Land Use. Marine Research Laboratories - Tasmanian Aquaculture and Fisheries Institute, University of Tasmania. 235 pp.

Ellis, S.G. and C.L. DeGasperi. 1994. The Lower Columbia River Bi-State Program 1991 reconnaissance survey. Lake and Reservoir Management.

Emmett, R.L., G.T. McCabe, Jr., T.C. Coley, R.J. McConnell, and W.D. Muir. 1986. Benthic sampling in Cathlamet Bay, Oregon, 1984. Final Report to U.S. Army Corps of Engineers by U.S. National Marine Fisheries Service, Seattle, Washington. 11pp plus appendices. Emmett, R.L., S.A. Hinton, D.J. Logan, and G.T. McCabe Jr. 2002. Introduction of a Siberian freshwater shrimp to western North America. Biological Invasions. 4(4)447-450

Farr, R.A. and D.L. Ward. 1993. Fishes of the lower Willamette River, near Portland, Oregon. Northwest Science 67:16-22.

Fields, W. C. and C. Messer. 1999. Life on the bottom: trends in species composition of the IEP-DWR benthic monitoring program. Interagency Ecological Program for the Sacramento-San Joaquin Estuary Newsletter. 12(4):38-41.

Flynn, K. and M. Sytsma. 2004. Report on the Oregon Ballast Water Management Program in 2004 Produced for the Oregon State Legislature by The Oregon Ballast Water Task Force Prepared by Kiirsten Flynn and Mark Sytsma Center for Lakes and Reservoirs Portland State University September 2004.

Froese, R. and D. Pauly. Editors. 2003. FishBase. World Wide Web electronic publication. <u>http://www.fishbase.org</u> , version 17 January 2004

Fox, D.S., S. Bell, W. Nehlsen and J. Damron. 1984 The Columbia River Estuary: Atlas of Physical and Biological Characteristics. Columbia River Estuary Data Development Program, Astoria, OR.

Frest, T. J., & E. J. Johannes. 1993. Mollusc Species of Special Concern Within the Range of the Northern Spotted Owl. Final Report to Forest Ecosystem Management Working Group, USDA Forest Service. Deixis Consultants, Seattle, Washington. 98 pp.

Frest, T.J. and E.J. Johannes. 1995. Interior Columbia Basin Mollusk Species of Special Concern. Report prepared for Interior Columbia Basin Ecosystem Management Project, Walla Walla, WA.

Frest, T.J. and E.J. Johannes. 1996. Freshwater Mollusks of the Upper Klamath Drainage, Oregon. Yearly Report prepared by Deixis Consultants for the Oregon Natural Heritage Program, Portland, OR. Contract # ORFO 092094. v +72 pp, appendices. Furota, T. and R.L. Emmett. 1993. Seasonal changes in the intertidal and subtidal macrobenthic invertebrate community structure in Baker Bay, lower Columbia River estuary. U.S. Dept. Commerce NOAA Tech. Memo. NMFS-NWFSC-5. 68pp.

Good, J.W. 1977a. Plankton. In M.H. Seaman (ed.) Columbia River Estuary Inventory of Physical, Biological and Cultural Characteristics. CREST, Astoria OR. 304.1-304.11.

Good, J.W. 1977b. Benthic Invertebrates. In M.H. Seaman (ed.) Columbia River Estuary Inventory of Physical, Biological and Cultural Characteristics. CREST, Astoria OR. 305.1-305.16. Haertel, L. and C. Osterberg. 1967. Ecology of zooplankton, benthos and fishes in the lower Columbia River Estuary. Ecology. 48:459-472.

Hamilton, P. 1990. Modelling salinity and circulation for the Columbia River Estuary. Progress in Oceanography 25:113-156.

Hancock, D. R., J. E. McCauley, J. M. Stander and P. T. Tester. 1977. Distribution of benthic infauna in Coos Bay. In: Environmental Impacts of Dredging in Estuaries. Prepared under NSF Grant No. ENV71-01908-Ao3 by Schools of Engineering and Oceanography, Oregon State University, Corvallis, OR. p. 508-579.

Harrison, Paul Garth., Bigley, Richard E. 1982. The recent introduction of the seagrass *Zostera japonica* to the Pacific Coast of North America. Canadian Journal of Fisheries and Aquatic Science 39: 1642-1648

Higley, D.L. and R.L Holton. 1975. Biological baseline data Youngs Bay, Oregon, 1974. School of Oceanography, Oregon State University. 91pp.

Higley, D.L., R.L. Holton, and P.D. Komar. 1976. Analysis of benthic infauna communities and sedimentation patters of a proposed fill site and nearby regions on the Columbia River estuary. Final Report to Port of Astoria, Astoria, Oregon.

Hines, A.H. and G.M. Ruiz (eds). 2000. Biological invasions of cold-water ecosystems: ballast-mediated introductions in Port Valdez/Prince William Sound, Alaska. Final report to Regional Citizen's Advisory Council of Prince William Sound, 313 p

Hines, A.H. and G.M. Ruiz. 2000. Fouling community surveys. In A.H. Hines and G.M. Ruiz. Biological Invasions Of Cold-Water Coastal Ecosystems: Ballast-Mediated Introductions In Port Valdez / Prince William Sound, Alaska Final Project Report, 15 March 2000.

Hinton, S.A., R.L. Emmett and G.T. McCabe Jr. 1992a. Benthic invertebrates and sediment characteristics in subtidal habitat at Rice Island, Columbia River estuary, December 1991 and March 1992. Coastal Zone and Estuarine Studies, NMFS, Seattle WA. 22pp.

Hinton, S.A., R.L. Emmett and G.T. McCabe Jr. 1992b. Fishes, shrimp, benthic invertebrates and sediment characteristics in intertidal and subtidal habitat at Rice Island, and Miller Sands, Columbia River estuary 1991. Coastal Zone and Estuarine Studies, NMFS, Seattle WA. 53pp.

Hinton, S.A. and R.L. Emmett. 2000. Biological surveys of the Trestle Bay enhancement project 1994, 1996-1997. U.S. Dept. Commerce NOAA Tech. Memo. NMFS-NWFSC-39. 72pp.

Hjort, RC., P.L. Hulett, L.D. LaBolle and H.W. Li. 1984. Fish and invertebrates of revetments and other habitats in the Willamette River, Oregon. Report to the Army Corps of Engineers, Vicksburg MS.

Holton, R.L. and D.L. Higley. 1976. Gammaridean amphipods in the Columbia River Estuary. Proceedings of the 5th Technical Conference: Estuaries of the Pacific Northwest, April 1976. Oregon State University, Engineering Experiment Station Circular. p 9-12.

Holton, R.L. 1984. Benthic Infauna of the Columbia River Estuary. CREDDP, Astoria, Oregon. 179pp.

Hutchinson, J.M. and W.W. Aney. 1964. The fish and wildlife resources of the lower Willamette basin, Oregon, and their water use requirements. A report with recommendations to the Oregon State Water Resources Board. Federal Aid to Fish Restoration Progress Report. Fisheries Stream Flow Requirements Project F-69-R-1, Job Number 2, Portland, OR, June 1964.

Jenkins, R. E., and N. M. Burkhead. 1994. Freshwater fishes of Virginia. American Fisheries Society, Bethesda, MD.

Johnson, Megan R., Williams, Susan L., Lieberman, Carolyn H., Solbak, Arne. 2003. Changes in the abundance of the seagrass *Zostera marina* L. and *Ruppia maritima* L. in San Diego, California, following an El Nino event. Estuaries 26: 106-115

Jordan, D.S. 1916. The first shad taken in the Columbia River. California Fish and Game 2:152.

Kask, B.A., J.R. Sibert, and B. Windecker. 1982. A check list of marine and brackish water harpacticoid copepods from the Nanaimo estuary, southwestern British Columbia. Syesis, 15: 25-38.

Komarek, J. 2003. Coccoid and colonial cyanobacteria. pp 59-116 in (Wehr and Sheath eds.) Freshwater Algae of North America: Ecology and Classification. 918 pp.

Krebs, C. J. 1989. Ecological Methodology. Harper Collins Publishers, New York, 654 pp.

Laird, C. A., and L. M. Page. 1996. Non-native fishes inhabiting the streams and lakes of Illinois. Illinois Natural History Survey Bulletin 35(1):1-51.

Lampman, B.H. 1946. The Coming of the Pond Fishes; an Account of the Introduction of Certain Spiny-Rated Fishes, and Other Exotic Species, into the Waters of the Lower Columbia River Region and the Pacific Coast States. Binfords and Mort, Portland, Oregon. 177pp. Langeland, K. A. 1996. Hydrilla verticillata (L.f.) Royle (Hydrocharitaceae), the perfect aquatic weed. Castanea 61(3):293-304.

Lee, D. S., C. R. Gilbert, C. H. Hocutt, R. E. Jenkins, D. E. McAllister, and J. R. Stauffer, Jr. 1980 et seq. Atlas of North American freshwater fishes. North Carolina State Museum of Natural History, Raleigh, NC.

Les, Donald H., and Mehrhoff, Leslie J. 1999. Introduction of nonindigenous aquatic vascular plants in Southern New England: a historical perspective. Biological Invasions 1:281-300

Lewin, J. and Norris, R.E. 1970. Surf-zone diatoms of the coasts of Washington and New Zealand (*Chaetoceros armatum* T. West and *Asterionella* spp.). *Phycol.* 9: 143-149.

Lewin, J. and Rao, V.N.R. 1975. Blooms of surf-zone diatoms along the coast of the Olympic Peninsula, Washington. VI. Daily periodicity phenomena associated with *Chaetoceros armatum* in its natural habitat. *J. Phycol.* 11: 330-338.

Lewin, J. and Schaefer, C.T. 1983. The role of phytoplankton in surf ecosystems. *In* McLachlan, A. and Erasmus, T. (eds.) *Sandy Beaches as Ecosystems*. Dr W. Junk Publishers, The Hague. pp. 381-389.

Li, H.W., C.B. Schreck, R.A. Tubb, and H.F. Horton. 1979. Habitat requirements for resident fishes in the reservoirs of the lower Columbia River. First Quarterly Report. Oregon Cooperative Fisheries Research Unit and Oregon Department of Fish and Wildlife (as cited in Farr and Ward 1993).

Linder, A. D. 1963. Idaho's alien fishes. Tebiwa 6(2):12-15. As cited by http://nas.er.usgs.gov

Lindholm, T. 1985. *Mesodinium rubrum* - a unique photosynthetic ciliate. Adv. Aquat. Microbiol., 3: 1-48.

Litton, R.K. Unpublished data from the Clatsop Economic Development Council Fisheries Project, Astoria, OR.

Litton, R.K. 2000. Youngs Bay Benthic Invertebrate Studies. Report by Clatsop Economic Development Council Fisheries Project, Astoria, OR for Oregon Department of Environmental Quality. 20 pp.

Loch, J.J., and S.A. Bonar. 1999. Occurrence of Grass Carp in the Lower Columbia and Snake Rivers. Transactions of the American Fisheries Society. 2: 374-379

Logan, D.J., E.L. Bibles and D. F. Markle. 1996 Recent collections of exotic aquarium fishes in the freshwaters of Oregon and thermal tolerance of oriental weatherfish and pirapatinga. California Fish and Game 82(2)66-80.

Lovrich, G. A., D. Roccatagliata, L. Peresan 2004. Hyperparasitism of the cryptoniscid isopod *Liriopsis pygmaea* on the lithodid *Paralomis granulosa* from the Beagle Channel, Argentina, Diseases of Aquatic Organisms 58:71-77.

Lower Columbia River Estuary Program (LCREP). 1999. Lower Columbia River Estuary Plan: Comprehensive Conservation and Management Plan, Vol. 1., June 1999. The Lower Columbia River Estuary Program, Portland, Oregon. 222pp.

MacDonald, K.B. and Winfield. 1984. Tidal Marsh Plant Production in the Columbia River Estuary. CREDDP, Astoria, Oregon. 108pp.

Markiw, M.E. and K. Wolf. 1983. *Myxosoma cerebralis* (Myxozoa:Myxosporea), etiological agent of salmonid whirling disease requires tubificid worm (Annelida: Oligochaeta) in its life cycle. Journal of Protozoology 30:561-564.

Marsh, P. C., and M. E. Douglas. 1997. Predation by introduced fishes on endangered humpback chub and other native species in the Little Colorado RIver, Arizona. Transactions of the American Fisheries Society 126:343-346.

Mason, H.L. 1957. <u>Flora of the Marshes of California</u>. University of California Press, Berkeley, 878pp.

McCabe G.T. Jr., S.A. Hinton, R.L. Emmett and R.J. McConnell. 1990. Benthic invertebrates, sediment characteristics, and demersal fishes off Cottonwood Island, Columbia River, before and after rock groin construction, 1987-1988. Coastal Zone and Estuarine Studies, NMFS. Seattle, WA. 17pp.

McCabe G.T. Jr., S.A. Hinton, R.L. Emmett, and B.P. Sanford. 1997. Benthic invertebrates and sediment characteristics in main channel habitats in the lower Columbia River. Northwest Science. 71(1)45-55.

McCabe G.T. Jr., S.A. Hinton and R.L. Emmett. 1998. Benthic invertebrates and sediment characteristics in a shallow navigation channel of the lower Columbia River, before and after dredging. Northwest Science. 72(2)116-126.

McCartney, K. 1993. Silicoflagellates. pp. 143-154 in: Lipps, J.H., ed. Fossil Prokaryotes and Protists. Blackwell Scientific, Boston.

McMahon, T. E., and D. H. Bennett. 1996. Walleye and northern pike: boost or bane to northwest fisheries? Fisheries 21(8):6-13.

Merritt, R.W., V.H. Resh and K.W. Cummins. 1996 Design of aquatic insect studies: collecting sampling and rearing processes. p. 12-28. In Merritt, R.W and K.W. Cummings (ed.) Introduction to the aquatic insects of North America. 3rd Edition. Kendall Hunt Publishing Company, Dubuqe, IO. 862 pp.

Miller, A.I., and L. G. Beckman. 1996. First record of predation on white sturgeon eggs by sympatric fishes. Transactions of the American Fisheries Society 125:338-340.

Mills, C.E., A. N. Cohen, H. K. Berry, M. J. Wonham, B. Bingham, B. Bookheim, J. T. Carlton, J. W. Chapman, L. H. Harris, T. Klinger, A. Kohn, C. Lambert, G. Lambert, K. Li, D. Secord and J. Toft. 2000. The 1998 Puget Sound Expedition: a rapid assessment survey for nonindigenous species in the shallow waters of Puget Sound. Pages 130-138 in: Proc. First Nat'l Conf. on Marine Bioinvasions, Jan. 24-27, 1999, Cambridge MA.

Minckley, W. L. 1973. Fishes of Arizona. Arizona Fish and Game Department. Sims Printing Company, Inc., Phoenix, AZ. As cited by http://www.nas.gov

Misitano, D.A. 1973. A checklist of zooplankton in the lower Columbia and Willamette rivers. July to October 1973. Northwest Fisheries Science Center, National Marine Fisheries Service, Seattle, WA.

Montagne and Associates. 1976. Natural resource base and physical characteristics of the proposed offshore oil platform fabrication site. For Pacific Fabricators Inc., Warrenton, OR. 91pp. As cited in Columbia River Estuary Data Development Program (CREDDP). 1980.

Morgan, A. R., and A. R. Gerlach. 1950. Striped bass studies on Coos Bay in 1949 and 1950. Report to the Forty-sixth Legislature, Oregon Fish Commission and Oregon Game Commission. Pp. 1-31.

Moyle, P. B. 1976a. Inland fishes of California. University of California Press, Berkeley, CA.

Moyle, P. B. 1976b. Fish introduction in California: history and impact on native fishes. Biological Conservation 9:101-118.

Moyle P.B. and L.H. Davis. 2000. A list of freshwater, anadromous, and euryhaline fishes of California. California Fish and Game 86(4)244-258.

NAS 2003, 2004 USGS Nonindigenous Aquatic Species Database, Gainesville, FL. http://nas.er.usgs.gov

National Marine Fisheries Service (NMFS). 1995. Proposed Recovery Plan for Snake River Salmon. NOAA, NMFS, Northwest Region, 7600 Sand Point Way N.E. BIN C15700, Building 1, Seattle, Washington. March 1995.

Neal, V.T. 1972. Physical aspects pf the Columbia River and its estuary. p 14-40 In: A.T. Pruter and D.L. Alberson (eds.), The Columbia River Estuary and Adjacent Ocean Waters, Bioenvironmental Studies. University of Washington Press. Seattle, WA.

Nigro, A.A. 1988. Status and habitat requirements of white sturgeon populations in the Columbia River downstream from McNary Dam. Annual Progress Report, July 1987 – March 1988. For Bonneville Power Administration, Division of Fisha nd Wildlife, Project Number 86-50, Portland, OR.

North, J.A. L.C. Burner, B. S. Cunningham, R. A. Farr, T.A. Friesen, J. C. Harrington, H. K. Takata and D. L. Ward. 2002. Relationships between bank treatment, nearshore development and anadromous and resident fish in the lower Willamette River, Annual Report May 2000-June 2001. Report to the City of Portland-Bureau of Environmental Services Endangered Species Act Program. 130pp.

ODFW 2001 Backgrounder, issue 11/06/01 Nonnative wildlife in Oregon. Available online http://www.dfw.state.or.us/ODFWhtml/Nonnative_1.pdf

Orsi, J.J., and S. Ohtsuka. 1999. Introduction of the Asian copepods *Acartiella sinensis*, *Tortanus dextrilobatus* (Copepoda: Calanoida), and *Limnoithona tetraspina* (Copepoda: Cyclopoida) to the San Francisco estuary, California, USA. Plankton Biol. Ecol. 46(2) :128-131.

Orsi, J. J. and T. C. Walter. 1991. *Pseudodiaptomus forbesi* and *P. marinus* (Copepoda: Calanoida), the latest copepod immigrants to California's Sacramento-San-Joaquin estuary. <u>In</u>: S. -i. Uye, S. Nishida, and J. -S. Ho, eds., Proceedings of the Fourth International Conference on Copepoda. Pp. 553-562. Bull. of the Plankton Soc. Japan, special volume: i-xi, 1-645.

Orsi, J. J., T. E. Bowman, D. C. Marelli, and A. Hutchinson. 1983. Recent introduction of the planktonic calanoid copepod *Sinocalanus doerri* (Centropagidae) from mainland China to the Sacramento-San Joaquin Estuary of California. J. Plankton Res. 5(3): 357-375.

Orsi, J. J. 1995. Radical changes in the estuary's zooplankton caused by introductions from ballast water. Interagency Ecological Studies Program for the Sacramento-San Joaquin Estuary, Newsletter, Summer 1995: 16-17.

OTA. 1993. Harmful nonindigenous species in the United States, Office of Techology Assessment, U.S. Congress, Washington, DC. 391pp.

Page, L.M. and B.M. Burr. 1991. A field guide to freshwater fishes of North America north of Mexico. Houghton Mifflin Company, Boston. 432 p.

Pachut, J. 1998. List Of Fresh Water Bryozoans. Web publication. Available at http://www.geology.iupui.edu/research/PaleoLab/ Projects/BryoLists/Phylacto.htm

Petersen, J.H., R.A. Hinrichsen, D.M. Gadomski, D.H. Feil, and D.W. Rondorf. 2003. American shad in the Columbia River. Web publication. Available at http://www.cbfwa.org Petts, G.E. 1984. Impounded Rivers: Perspectives for Ecological Management. John Wiley and Sons, New York, NY. 326pp.

Philbrick CT, Aakjar RA, Stuckey RL.1998. Invasion and spread of *Callitriche stagnalis* (Callitrichaceae) in North America. Rhodora 100: 25-38

Quinn, T. (Oregonian 18/16/03 Tom Quinn) In Piranha, boy's fish tale gets new bite

Rosen, P. C., C. R. Schwalbe, D. A. Parizek, Jr., P. A. Holm, and C. H. Lowe. 1995. Introduced aquatic vertebrates in the Chiricahua region: effects on declining native ranid frogs. Pages 251-261 in Biodiversity and Management of the Madrean Archipelago: the sky island of the southwestern United States and northwestern Mexico. USDA Forest Service General Technical Report RM-GTR-264.

Ruiz, G.M., P.W. Fofonoff, J.T. Carlton, M.J. Wonham, and A.H. Hines. 2000. Invasion of coastal marine communities in North America: apparent patterns, processes and biases. Annual Review of Ecology and Systematics 31:481-531.

Sanborn, H.R. 1973. A list of benthic animals in the lower Willamette and Columbia Rivers August to October 1973. Northwest Fisheries Science Center, National Marine Fisheries Service, Seattle, WA. 6pp.

Sanborn, H.R. 1975a. An investigation of the benthic infauna at two dredge and four dredge disposal sites adjacent to the mouth of the Columbia River. Environmental Conservation Division NMFS-NWFSC. 19pp.

Sanborn, H.R. 1975b. Benthic infauna observed at five sites in the Columbia River from August 1973 to July 1974. Environmental Conservation Division NMFS-NWFSC. 19pp.

SCAMIT. 2002. Newsletter of the Southern California Association of Marine Invertebrate Taxonomists. November, 2002 Vol. 21, No. 7

Scheerer, P. 2000. Oregon Chub Research In The Willamette Valley 1991- 1999. Oregon Department of Fish and Wildlife, Corvallis, OR. 24 pp.

Scott, W.B. and E.J. Crossman, 1973. Freshwater fishes of Canada. Bulletin of the Fisheries Research Board of Canada. 184:1-966.

Sheath, R.G. and J.D. Wehr. 2003. Introduction to freshwater algae, pp 1-10 in (Wehr and Sheath eds.) Freshwater Algae of North America: Ecology and Classification. 918 pp.

Sherwood C.R. and J.S. Creager. 1990. Sedimentary geology of the Columbia River Estuary. Progress In Oceanography. 25: 15-80.

Shubert, L.E. 2003. Nonmotile coccoid and colonial green algae. pp 253-310 in (Wehr and Sheath eds.) Freshwater Algae of North America: Ecology and Classification. 918 pp.

Sigler, W. F., and R. R. Miller. 1963. Fishes of Utah. Utah Department of Fish and Game, Salt Lake City, UT. 203 pp.

Simenstad, C.A. L.F. Small, C.D. McIntire, D.A. Jay and C. Sherwood. 1990. Columbia River Estuary studies: an introduction to the estuary, a brief history, and prior studies. Progress In Oceanography. 25:1-13.

Smith, D. G. 2001. Pennak's Freshwater Invertebrates of the United States, 4th Edition. John Wiley & Sons, Inc., New York, NY. 638 pp.

Smith, H.M. 1896. A review of the history and results of the attempts to acclimatize fish and other water animals in the Pacific States. Bulletin of the United States Fish Commission. 15: 379-472.

Stuckey, Ronald L. 1979. Distributional history of *Potamogeton crispus* (curly pondweed) in North America. Bartonia 46: 22-42

Taylor, J. N., W. R. Courtenay, Jr., and J. A. McCann. 1984. Known impact of exotic fishes in the continental United States. Pages 322-373 *in* W. R. Courtenay, Jr., and J. R. Stauffer, editors. Distribution, biology, and management of exotic fish. Johns Hopkins Press, Baltimore, MD.

Tetra Tech. 1993. Lower Columbia River Bi-State Program Task 6: Reconnaissance Report. May 1993. Vol. 1. The Lower Columbia River Bi-State Water Quality Program.

Toft, Jason. 2000. Community Effects of the Non-Indigenous Aquatic Plant Water Hyacinth (Eichhornia crassipes) in the Sacramento/San Joaquin Delta, California. M.S. thesis. University of Washington, Seattle WA.

Ueda, H. and J.W. Reid. 2003. Guides to the Identification of the Microinvertebrates of the Continental Waters Throughout the World, 20. Copepoda: Cyclopoida, Genera *Mesocyclops* and *Thermocylops*. Backhuys publishers, Leiden. 318 pp.

USDA, NRCS. 2004. The PLANTS Database, Version 3.5 (http://plants.usda.gov). National Plant Data Center, Baton Rouge, LA 70874-4490 USA.

U.S. Fish and Wildlife Service. 1993. Lost River (*Deltistes luxatus*) and shortnose (*Chamistes brevirostris*) sucker recovery plan. U.S. Fish and Wildlife Service, Portland, OR. 108 pp.

U.S. Geological Survey. 2000. Fact Sheet: Nutria, Eating Lousiana's Coast. FS-020-00. U.S. Geological Survey, National Wetlands Research Center. Lafayette, LA. 2pp.

Ward, D.L. and A.A. Nigro. 1992. Differences in fish assemblages among habitats found in the lower Willamette River, Oregon: application of and problems with multivariate analysis. Fisheries Research. 13:119-132.

Watling, L. 1991. Rediagnosis and revision of some Nannastacidae (Crustacea: Cumacea). Proceedings of the Biological Society of Washington 104(4): 751-757.

Webb, D. A. 1985. What are the criteria for presuming native status? Watsonia 15:231-236.

Weitkamp, L. 1994. A review of the effects of dams on the Columbia River estuarine environment, with special reference to salmonids. Northwest Fisheries Science Center, National Oceanic and Atmospheric Administration. 148pp.

Welcomme, R.L., 1988. International introductions of inland aquatic species.. FAO Fish. Tech. Pap. No. 294. 318 p.

WEMAP unpublished. West Coast Environmental Monitoring and Assessment Program 1999-2000

Williamson, G.R. and O. Tabeta. 1991. Search for Anguilla eels on the West Coast of North America and on the Aleutian and Hawaiian Islands. Japanese Journal of Ichthyology. 33(3)315-317.

Wonham and Carlton in press Cool-temperate marine invasions at local and regional scales: The Northeast Pacific Ocean as a model system. M. Wonham and J. Carlton. Biological Invasions, in press.

Wydoski, R.S. and R.R. Whitney. 1979. Inland Fishes of Washington. University of Washington Press, Seattle, WA. 220pp.