



Intersection of Taxiway B and Runway 6/24.



Location where Taxiway B intersects with Taxiway C.



Intersection of Taxiway A and Runway 12/30.

Airport Operations: (319) 291-4483

Air Traffic Control: (319) 233-7230

Hours of Operation: Airport - 24 hours

Tower - 0600L-2300L

Latitude: N42° 33.43'

Longitude: W92° 24.02'

Elevation: 873 ft.

Variation: 2.1° E

From City: 4 miles NW

Sectional Chart: Chicago

Control Tower: Yes

ARTCC: Chicago

FSS: FOD 1-800-992-7433

NOTAM Facility: Fort Dodge (FOD)

Wind Indicator: Yes

Beacon: Yes

Fire and Rescue: Yes

Airline Operations: Yes

Customs: No

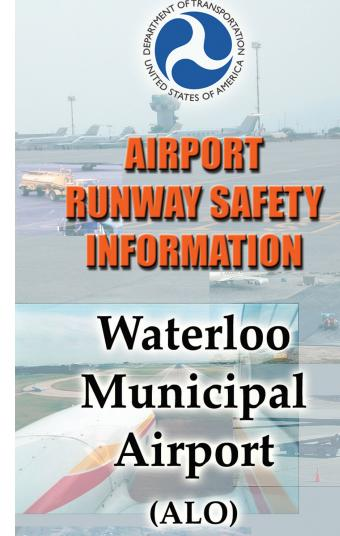
UNICOM: 122.95

CTAF: 118.1

ATIS: 120.65

ALO Ground: 121.9

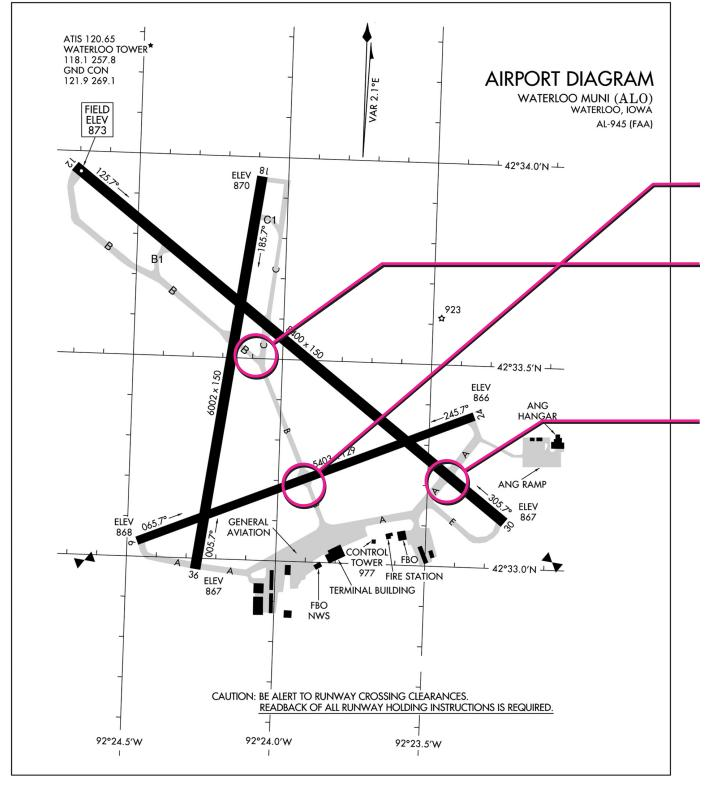
ALO Tower: 118.1



December 2002

RUNWAY SAFETY Everyone's Responsibility STAY ALERT!

FEDERAL AVIATION ADMINISTRATION Central Region Runway Safety Program http://www.faa.gov/runwaysafety



HOT SPOTS

- **1**. Exercise caution when crossing Runway 6/24 inbound and/or outbound on Taxiway B.
- **2.** Exercise extreme caution when approaching the "Y" intersection on Taxiway B outbound. Hold short lines for Runways 12/30 on Taxiway C and 18/36 on Taxiway B are only a short distance following the turn onto either Taxiway B or C.
- **3**. Use caution when crossing Runway 12/30 inbound and/or outbound on Taxiway A.