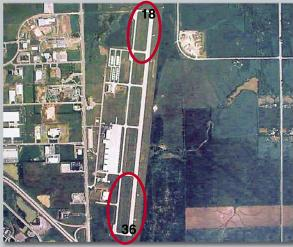
CAUTION



Due to the differential in runway gradient and approach end elevations, aircraft located in the highlighted areas may not be able to see or be seen by other aircraft on some taxiways and the opposing runway end.

Airport Operations: (FBO) (316) 636-9700

Air Traffic Control: N/A

Hours of Operation: 24 hours, .

Latitude: N37° 44.71 Longitude: W97° 35.03 Elevation: 1420 feet.

Elevation. 1420 feet.

Variation: 6 Degrees East

From City: 9 Miles NE of city

G 1.T

Wichita FSS

Control Tower:

Sectional Chart:

No

ARTCC:

FSS: ICT 1-800-WX-BRIEF

NOTAM Facility: Wichita FSS

Wind Indicator: Yes
Beacon: Yes
Fire and Rescue: No
Airline Operations: No
Customs: No

UNICOM: 122.7

CTAF: 122.7

ATIS:
Ground:
Tower:

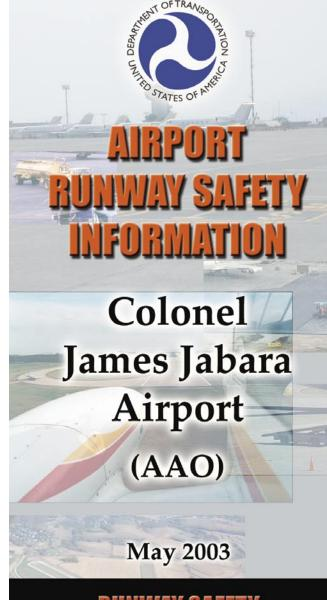
Clearance Delivery: 125.0 Approach Control: 134.8

ASOS: 134.025

VOR: 113.8 (17.3 NM to field)

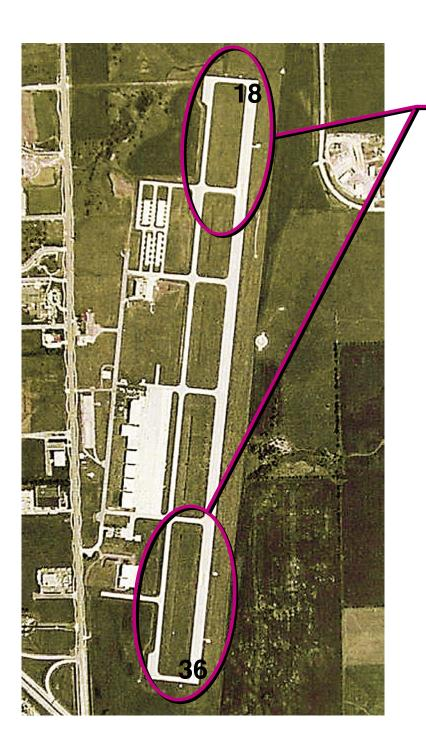
RCO:

Emergency: 121.5



RUNWAY SAFETY Everyone's Responsibility STAY ALERT!

FEDERAL AVIATION ADMINISTRATION Great Lakes Region Runway Safety Program http://www.faa.gov/runwaysafety



CAUTION

Due to the differential in runway gradient and approach end elevations, aircraft located in the highlighted areas may not be able to see or be seen by other aircraft on some taxiways and the opposing runway end.