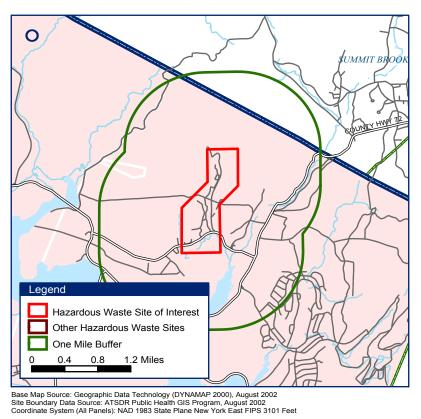
## Ringwood Mines/Landfill Ringwood Borough, NJ

Ringwood Borough, NJ EPA Facility ID: NJD980529739



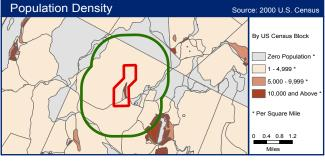


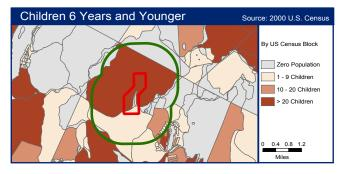


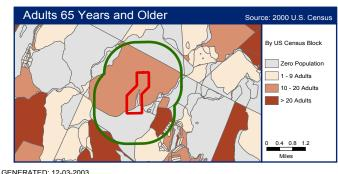
Demographic Statistics Within One Mile of Site*	
T. (15 ) (1)	000
Total Population	866
White Alone	553
Black Alone	88
Am. Indian & Alaska Native Alone	149
Asian Alone	11
Native Hawaiian &	
Other Pacific Islander Alone	0
Some Other Race Alone	18
Two or More Races	47
Hispanic or Latino**	68
Children Aged 6 and Vounger	87
Children Aged 6 and Younger Adults Aged 65 and Older	103
Females Aged 15 to 44	168
remaies Ageu 15 to 44	108
Total Housing Units	209

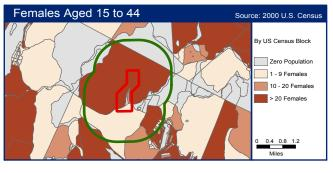
Demographics Statistics Source: 2000 U.S. Census

\*\* People who identify their origin as Hispanic or Latino may be of any race.











FOR INTERNAL AND EXTERNAL RELEASE

CENTERS FOR DISEASE CONTROL AND PREVENTION | UNITED STATES DEPARTMENT OF HEALTH AND HUMAN SERVICES

Figure 2: Ringwood Mines/Landfill Demographic Information

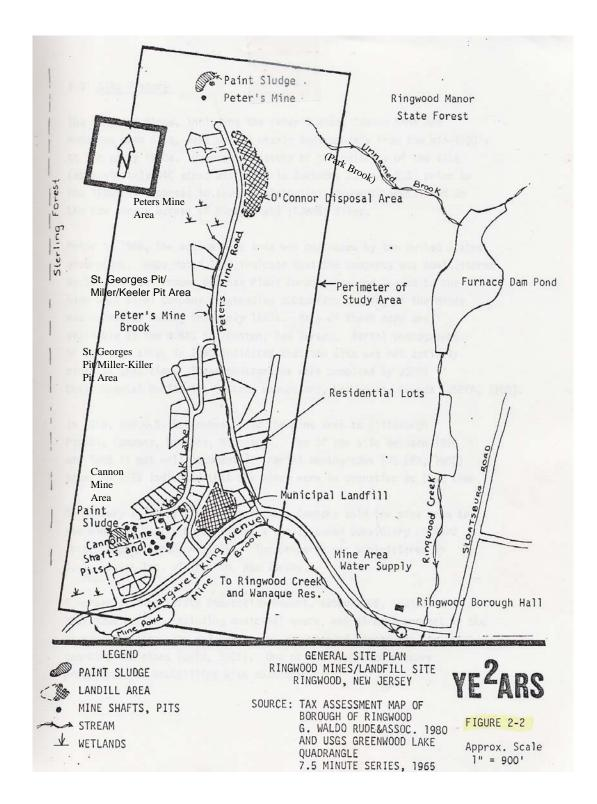


Figure 3: General Site Plan, Ringwood Mines/Landfill site

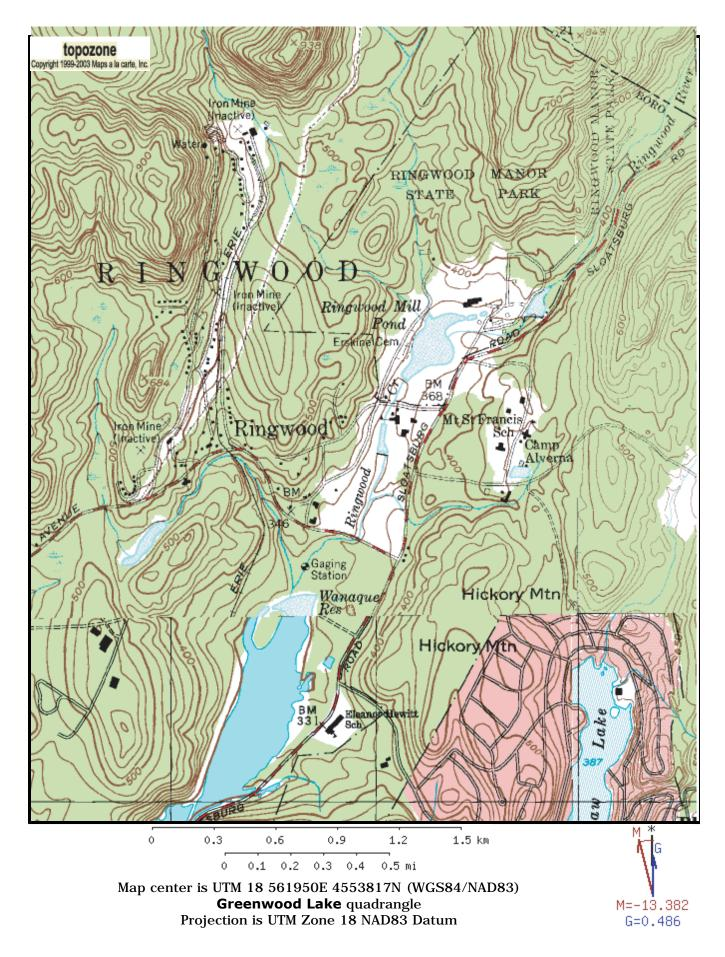


Figure 4: Topographic features of Ringwood Mines/Landfill stie and adjacent areas

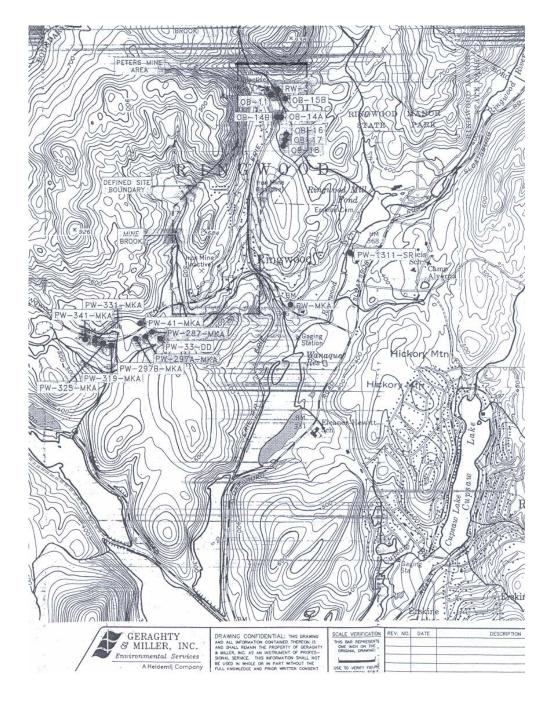


Figure 5: Location of Potables and Monitoring Wells sampled during Environmental Monitoring Program

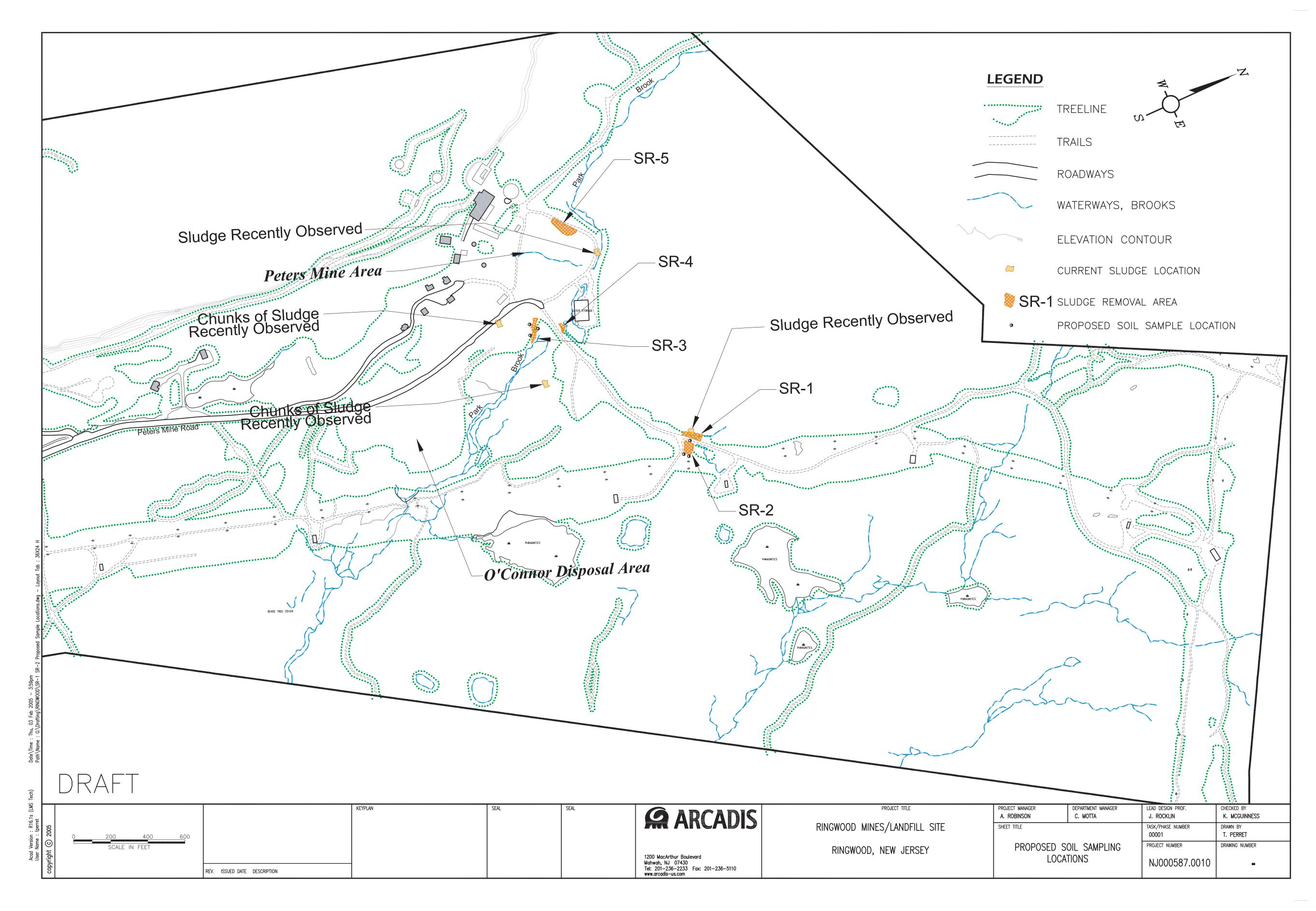


Figure 6: Proposed Soil Sampling Locations and Sludge Removal Areas

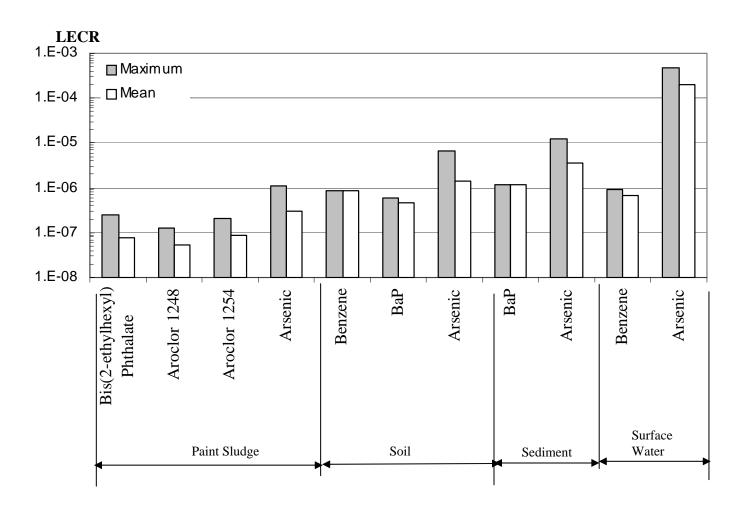


Figure 7: Calculated LECR from Exposures to Contaminants detected in paint sludge, Soil, Sediment and Surface Water

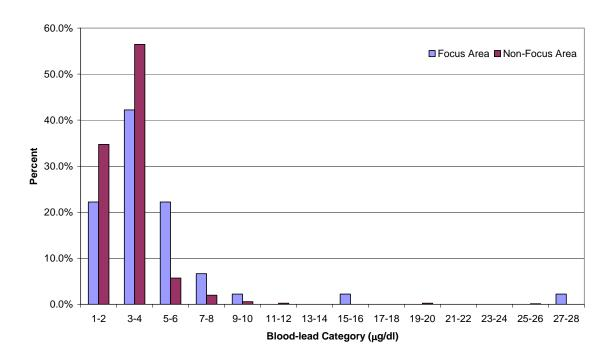


Figure 8: Blood-leads in Ringwood by Area (highest test per child only)