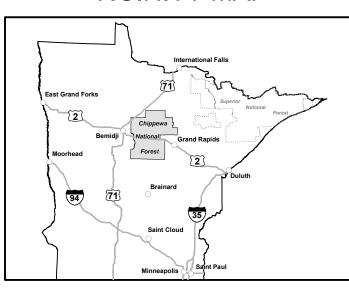


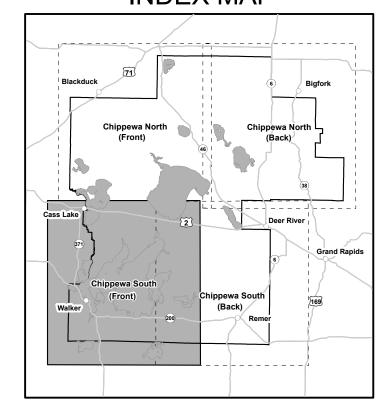
United States Department of Agriculture

Chippewa National Forest Use Map Motor Vehicle

VICINITY MAP



INDEX MAP





INFORMATION SOURCES

Forest Supervisor's Office Chippewa National Forest 200 Ash Avenue NW Cass Lake, MN 56633 (218)335-8600 Blackduck Ranger District

417 Forestry Drive Blackduck, MN 56630 (218)835-4291 Deer River Ranger District

1037 Division Street, Box 308 Deer River, MN 56636 (218)246-2123 Walker Ranger District

201 Minnesota Avenue E Walker, MN 56484 (218)547-1044

www.fs.fed.us/r9/forest/chippewa

IN CASE OF EMERGENCY

DIAL 911

| | LEGEND |
|----------|---|
| | Roads Open to Highway Legal Vehicles Only |
| | Roads Open to All Vehicles |
| | Trails Open to Vehicles 50" or Less in Width |
| 00000000 | Special Vehicle Designation (See Table) |
| | Seasonal Designation (See Table) {Use along with road and trail symbols listed above} |
| | Other Public Roads |
| Ĭ. | Motorized Trail Access |
| | Forest or Unit Boundary |
| | Non-National Forest System Lands within this National Forest |
| | Lakes |
| 0 | 0.5 1 2 3 4 Miles |

Seasonal and Special Vehicle Designations

OHV ONLY 08/16 03/15 0.000 1.100

OHV ONLY 05/1 03/15 0.000 1.190

OHV ONLY 05/1 11/30 0.000 0.400

HLV ONLY 04/1 11/30 0.000 0.300

HLV ONLY 04/1 11/30 0.000 1.800

OHV ONLY 05/1 11/30 0.000 1.800

HLV ONLY 04/1 11/30 0.000 0.300

04/1 11/30 0.000 0.500

PURPOSE AND CONTENTS OF THIS MAP

This map dated 03/01/2008 shows the National Forest System roads, National Forest System trails, and the areas on National Forest System lands in the Chippewa National Forest that are designated for motor vehicle use pursuant to 36 CFR 212.51. The map also contains a list of those designated roads, trails, and areas that enumerates the types of vehicles that are allowed on each route and in each area and any seasonal restrictions that apply on those routes and in those areas.

Designation of a road, trail, or area for motor vehicle use by a particular class of vehicle under 36 CFR 212.51 should not be interpreted as encouraging or inviting use, or to imply that the road, trail or area is passable, actively maintained, or safe for travel. Motor vehicle designations include parking along designated routes and at facilities associated with designated routes when it is safe to do so and when not causing damage to National Forest System resources. Seasonal weather conditions and natural events may render designated routes and trails impassable for extended periods. Designated areas may contain dangerous or impassable terrain. Many designated roads and trails may be passable only by high-clearance vehicles or four-wheel drive vehicles. Maintenance of designated roads and trails will depend on available

resources, and many may receive little maintenance.

This motor vehicle use map identifies those roads, trails, and areas designated for the motor vehicle use under 36 CFR 212.51 for the purpose of enforcing the prohibition at 36 CFR 261.13. This is a limited purpose. The other public roads are shown for information and navigation purposes only and are not subject to designation under the Forest Service travel management regulation.

These designations apply only to National Forest System roads, National Forest System trails, and areas on National Forest System lands.

PROHIBITIONS

It Is prohibited to possess or operate a motor vehicle on National Forest System lands on the Chippewa National Forest other than in accordance with these designations (36 CFR 261.13)

Violations of 36 CFR 261.13 are subject to a fine of up to \$5,000 or imprisonment for up to 6 months or both (18 U.S.C. 3571(e)). This prohibition applies regardless of the presence or absence of signs.

This map does not display nonmotorized uses, oversnow uses, or other facilities and attractions on the Chippewa National Forest. Obtain a forest visitor map for more complete information.

Designated roads, trails and areas may also be subject to temporary, emergency closures, and visitors must comply with signs notifying them of such restrictions. A national forest may issue an order to close a road, trail or area on a temporary basis to protect the life, health, or safety of forest visitors or the natural or cultural resources in these areas. Such a temporary and/or emergency closures are consistent with the Travel Management Rule (36 CFR 212.52(b); 36 CFR 261 subpart B).

The designation "road or trail open to all motor vehicles" does not supersede vehicle size or weight limits imposed through State traffic law.

EXPLANATION OF LEGEND ITEMS

Roads Open to Highway Legal Vehicles Only: These roads are open only to motor vehicles licensed under State law for general operation on all public roads within the

Roads Open to All Vehicles: These roads are open to all motor vehicles, including smaller off highway vehicles that may not be licensed for highway use (but not to oversize or overweight vehicles under State traffic 3051

Trails Open to Vehicles 50" or Less in Width: These trails are open only to motor vehicles less than 50 inches in width at the widest point on the vehicle.

Special Vehicle Designation:

This symbol indicates that the road or trail is open to classes of vehicles other than those listed above. Refer to the Seasonal and Special Designation Table for further instructions.

Seasonal Designation:

her instructions.

This symbol, used in conjunction with one of the other road or trail symbols, indicates that the road or trail is open only during certain portions of the year. Refer to the Seasonal and Special Designation Table for further instructions. Motorized Trail Access:

This symbol indicates a trail head for access to a motorized route. Not all motorized routes have trail heads and those that do may range from primitive to developed.

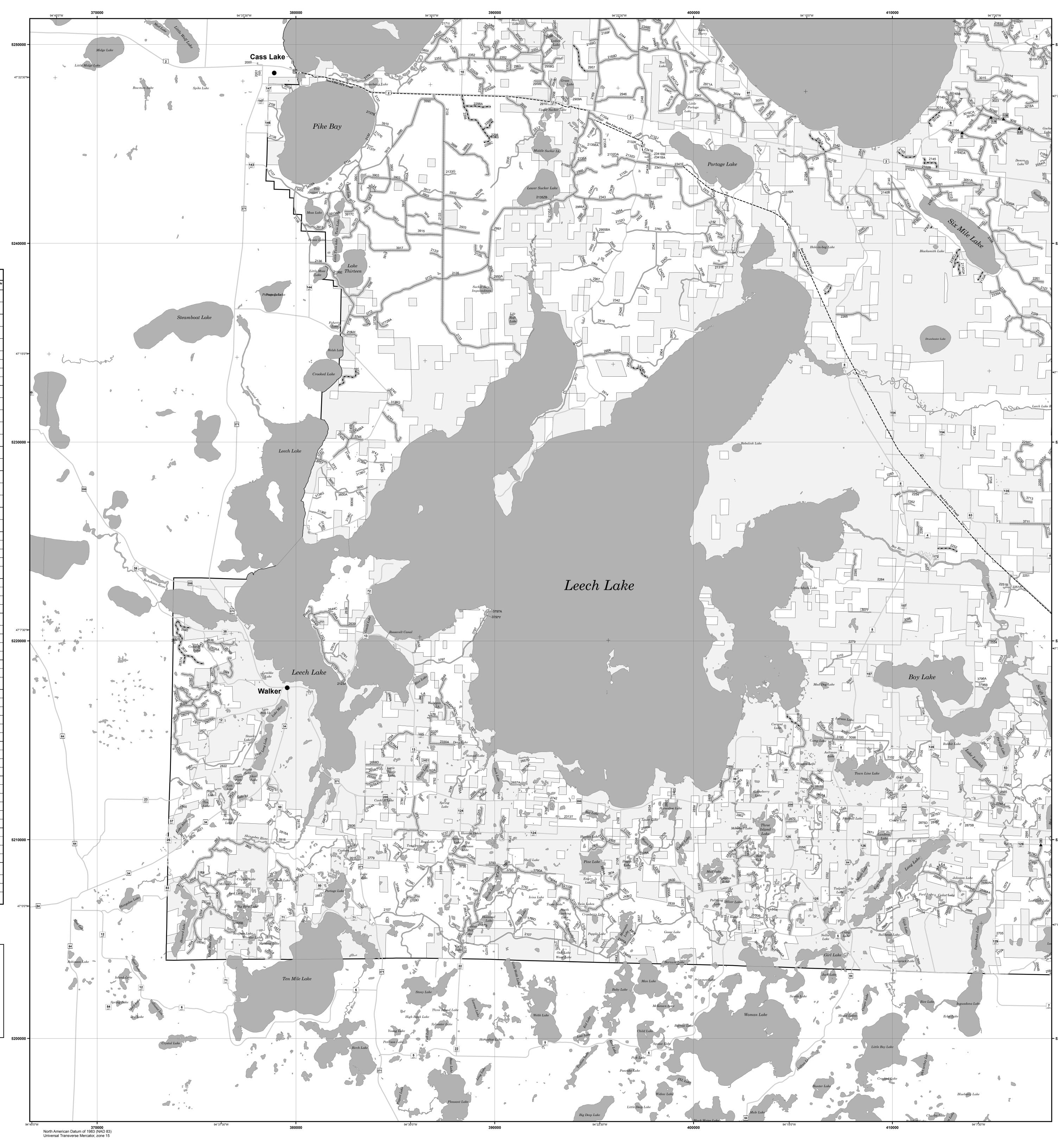
BLANKET STATEMENTS do may range from primitive to developed.

| Seasonal and Special Vehicle Designations | | | | | | | | |
|---|---------|------------------------|-----------|----------------|------------------------|---------------------|--|--|
| Route Number | Legend | Vehicle Designation | Date Open | Date Closed | Beginning Mile Post | Ending Mile Post | | |
| 2000 to 2128, 2128B to 2130, 2130D, 2131 to 2133H, 2133K to | | HLV ONLY | 01/1 | 12/31 | 0.000 | end of Route | | |
| 2140A, 2141 to 2142, 2142B to | 0000000 | | 05/4 | 00/45 | 0.000 | | | |
| 2144, 2146 to 2164K, 2167 to | | OHV ONLY | 05/1 | 03/15 | 0.000 | end of Route | | |
| 2251B, 2254 to 2297, 2299 to 2636B, 2638, 2639, 2643 to 2867, | | | | | | | | |
| 2868A to 2868C, 2869 to 2904B, | | | | | | | | |
| 2904C to 2930D, 2932A to 2955C, 2957A to 3010B, 3010D | | | | | | | | |

FOR TRAVEL MANAGEMENT.

National Definition of OHV (Off-highway vehicle) Any motor vehicle designed for or capable of crosscountry travel on or immediately over land, water, sand, snow, ice, marsh, swampland, or other natural terrain. (36CFR 212.1)

HLV - Highway Licensed Vehicle



FS-873-0903

to 3014, 3014B to 3015, 3016C, 3016CA, 3016E, 3017, 3019 to 3050B, 3051A to 3100, 3100AA, 3100B, 3101A to 3579, 3579B to 3733, 3734A to 3999