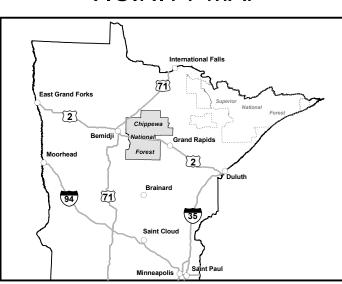


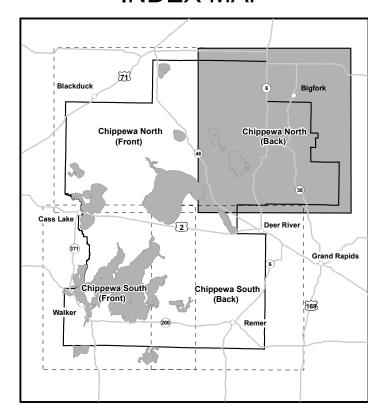
United States Department of Agriculture

National Forest Chippewa Use Map Motor Vehicle





INDEX MAP







Travel and recreate with minimum impact. Respect the environment and the rights of others. Educate yourself, plan, and prepare before you go.

Allow for future use of the outdoors by leaving it

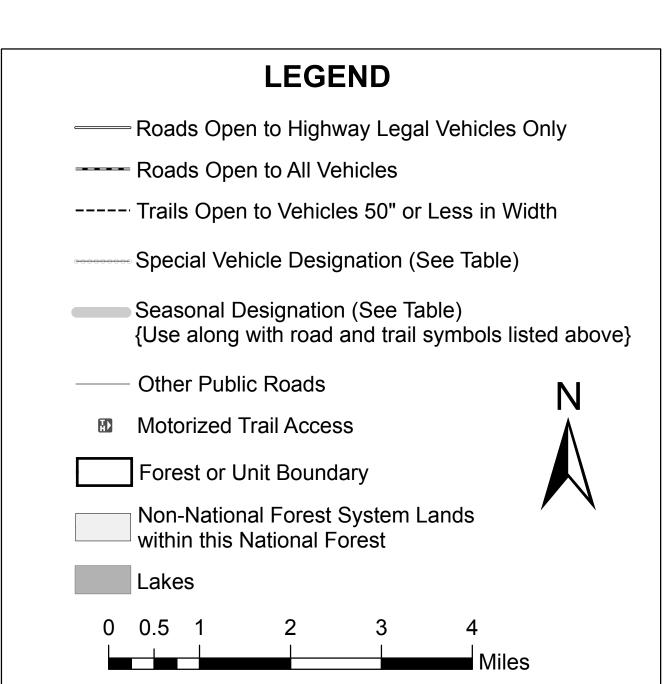
Discover the rewards of responsible recreation.

For more information on Tread Lightly!, go to www.treadlightly.org or call 1-800-966-9900.

better than you found it.

The U.S. Department of Agriculture (USDA) prohibits discrimination in all its programs and activities on the basis of race, color, national origin, age, disability, and where applicable, sex, marital status, familial status, parental status, religion, sexual orientation, genetic information, political beliefs, reprisal, or because all or part of an individual's income is derived from any public assistance program. (Not all prohibited bases apply to all programs.) Persons with disabilities who require alternative means for communication of program information (Braille, large print, audiotape, etc.) should contact USDA's TARGET Center at (202) 720-2600 (voice and TDD). To file a compliant of discrimination, write to USDA, Director, Office of Civil Rights, 1400 Independence Avenue, S.W., Washington, D.C. 20250-9410, or call (800) 795-3272 (voice) or (202) 720-6382 (TDD).

USDA is an equal opportunity provider and



EXPLANATION OF LEGEND ITEMS

	Ocasonal and Opecial Vehicle Designations								
ITEMS	Route Number	Legend	Vehicle Designation	Date open	Date Closed	Beginning Mile Post	Ending Mile Post		
	2035C		All Vehicles	10/2	02/13	0.000	0.200		
pads Open to Highway Legal Vehicles Only:	2090		HLV ONLY	01/1	12/31	0.000	0.620		
nese roads are open only to motor vehicles licensed under ate law for general operation on all public roads within the) 	OHV ONLY	05/1	03/15	0.000	0.620		
ate.	2090	••••	All Vehicles	07/2	02/29	0.620	1.900		
pads Open to All Vehicles:	2090A		All Vehicles	08/31	02/29	0.000	1.500		
nese roads are open to all motor vehicles, including smaller f highway vehicles that may not be licensed for highway use ut not to oversize or overweight vehicles under State traffic	2090C		All Vehicles	07/2	02/29	0.000	0.200		
N).	2090D		All Vehicles	07/2	02/29	0.000	0.500		
ails Open to Vehicles 50" or Less in Width:	2159		HLV ONLY	01/1	12/31	0.000	0.460		
nese trails are open only to motor vehicles less than 50 ches in width at the widest point on the vehicle.	2159	900000	OHV ONLY	05/1	03/15	0.000	0.460		
pecial Vehicle Designation:		******	All Vehicles	-		0.460	0.920		
nis symbol indicates that the road or trail is open to classes	2162L	******	All Vehicles	10/2	02/13	0.000	0.950		
vehicles other than those listed above. Refer to the easonal and Special Designation Table for further structions.	2187J		All Vehicles	10/2	02/13	0.000	0.200		
	2282		HLV ONLY	04/1	11/30	0.000	0.500		
easonal Designation:		, , , , , , , , , , , , , , , , , , , 	OHV ONLY	05/1	11/30	0.000	0.500		
his symbol, used in conjunction with one of the other road or hill symbols, indicates that the road or trail is open only	2289A		All Vehicles	08/31	02/29	0.000	0.800		
ring certain portions of the year. Refer to the Seasonal and pecial Designation Table for further instructions.	2289AA		All Vehicles	08/31	02/29	0.000	0.100		
otorized Trail Access:	2289AB		All Vehicles	08/31	02/29	0.000	0.200		

Seasonal and Special Vehicle Designations

OPERATOR RESPONSIBILITIES

do may range from primitive to developed.

her instructions.

This symbol indicates a trail head for access to a motorized

route. Not all motorized routes have trail heads and those that

Operating a motor vehicle on National Forest System roads, National Forest System trails, and in areas on National Forest System lands carries a greater responsibility than operating that vehicle in a city or other developed setting. Not only must the motor vehicle operators know and follow all applicable traffic laws, but they need to show concern for the environment as well as other forest users. The misuse of motor vehicles can lead to the temporary or permanent closure of any designated road, trail, or area. Operators of motor vehicles are subject to State traffic law, including State requirements for licensing, registration, and operation of the vehicle in

Motor vehicle use, especially off-highway vehicle use, involves inherent risks that may cause property damage, serious injury, and possibly death to participants. Riders should drive cautiously and anticipate rough surfaces and features, such as snow, mud, vegetation, and water crossings common to remote driving conditions. Participants voluntarily assume full responsibility for these damages, risks, and dangers. Motor vehicle operators should take care at all times to protect themselves and those under their responsibility.

Much of the Chippewa National Forest is remote, and medical assistance may not be readily available. Cellular telephones do not work in many areas of the Chippewa National Forest. Operators should take adequate food, water, first aid supplies, and other equipment appropriate for the conditions and expected weather.

ALWAYS REMEMBER TO RESPECT PRIVATE LAND! PROTECT YOUR PRIVILEGE. STAY ON DESIGNATED ROADS AND TRAILS AND IN DESIGNATED AREAS.

Read and understand this map in its entirety. If you have questions, please contact the Chippewa National Forest for clarification.

Road, trail, and area users must comply with this map, as well as all Federal, State, and local laws and regulations. Compliance with these rules is the responsibility of the user.

Copoi	ioioiiity Oi	tile doci.											
) 	OHV ONLY	05/1	11/30	0.000	0.400
	Seasona	I and Spec	ial Vehic	le Desi	gnations		2664		HLV ONLY	04/1	11/30	0.000	1.500
Route lumber	Legend	Vehicle Designation	Date open	Date Closed	Beginning Mile Post	Ending Mile Post) 	OHV ONLY	05/1	11/30	0.000	1.500
3363		HLV ONLY	01/1	12/31	0.000	0.850	2691B		All Vehicles	10/2	02/13	0.000	0.400
	000000	OHV ONLY	05/1	03/15	0.000	0.850	2710		All Vehicles	10/2	02/13	0.000	0.700
3363		All Vehicles	10/2	02/13	0.850	1.560							
3363		HLV ONLY	01/1	12/31	1.560	2.000	3004		All Vehicles	10/2	02/13	0.000	0.600
	000000	OHV ONLY	05/1	03/15	1.560	2.000	3107A		All Vehicles	10/2	02/13	0.000	1.500
3363C		All Vehicles	10/2	02/13	0.000	0.700	3128		All Vehicles	10/2	02/13	0.000	0.600
3588		HLV ONLY	01/1	12/31	0.000	0.180	3128A		All Vehicles	10/2	02/13	0.000	0.250
3300	000000						3126A		All Verlicles	10/2	02/13	0.000	0.230
		OHV ONLY	05/1	03/15	0.000	0.180	3204A		HLV ONLY	04/1	11/30	0.000	0.400
3588	200000	HLV ONLY	04/1	11/30	0.180	1.040		30000C	OHV ONLY	05/1	11/30	0.000	0.400
Ĭ		OHV ONLY	05/1	11/30	0.180	1.040	3205		HLV ONLY	04/1	11/30	0.000	0.600
3677		HLV ONLY	04/1	11/30	0.000	0.300		000000	OHV ONLY	05/1	11/30	0.000	0.600
	,000000	OHV ONLY	05/1	11/30	0.000	0.300	3216		All Vehicles	10/2	02/13	0.000	1.500
3678		HLV ONLY	01/1	12/31	0.000	0.340	3233		HLV ONLY	04/1	11/30	0.000	0.500
	000000	OHV ONLY	05/1	03/15	0.000	0.340	3233) 	OHV ONLY	05/1	11/30	0.000	0.500
3678		All Vehicles	10/2	02/13	0.340	1.100							
3685		All Vehicles	10/2	02/13	0.000	0.600	3246) 	HLV ONLY	04/1	11/30	0.000	0.269
3808		HLV ONLY	01/1	12/31	0.000	0.210			OHV ONLY	05/1	11/30	0.000	0.269
-	000000	OHV ONLY	05/1	03/15	0.000	0.210							
2000													
3808) 	HLV ONLY	04/1	11/30	0.210	0.770							
		ICHV ONLY	1 (15/1	11/30	1 0.210	0.770							

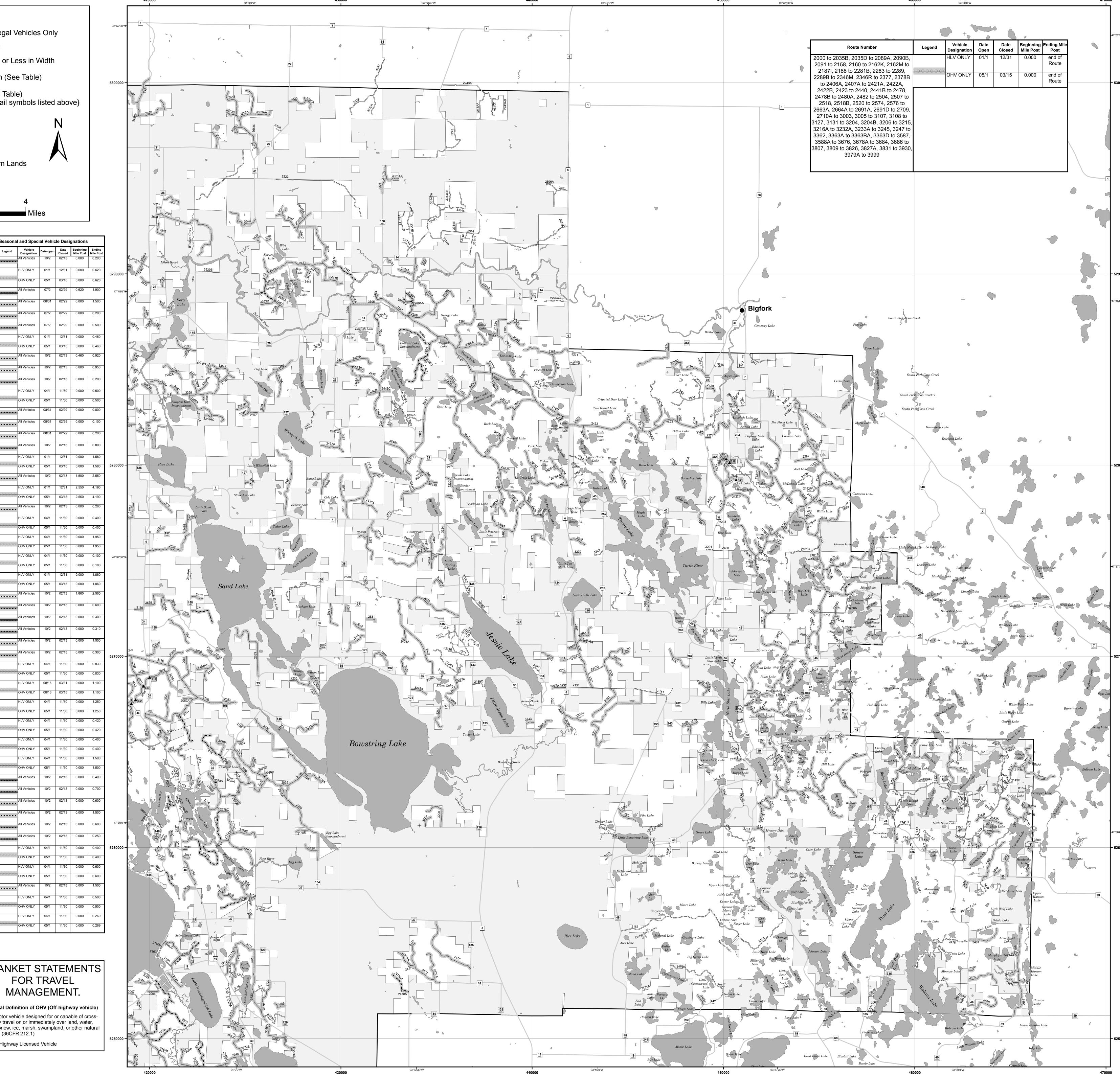
BLANKET STATEMENTS FOR TRAVEL MANAGEMENT.

National Definition of OHV (Off-highway vehicle) Any motor vehicle designed for or capable of crosscountry travel on or immediately over land, water, sand, snow, ice, marsh, swampland, or other natural terrain. (36CFR 212.1)

North American Datum of 1983 (NAD 83)

Universal Transverse Mercator, zone 15

HLV - Highway Licensed Vehicle



FS-873-0903