

# Daniel Boone National Forest

# Cumberland Ranger District

America's Great Outdoors Kentucky • January 2009



United States Department of Agriculture

Forest Service

Southern Region

#### THE PURPOSE AND CONTENTS OF THIS MAP

The designations shown on this map are effective as of the date stamped or printed on the front cover. This map shows the National Forest System roads, National Forest System trails, and the areas on National Forest System lands in the Cumberland Ranger District that are designated for motor vehicle use pursuant to 36 Code of Federal Regulations (CFR) 212.51. This map contains a list of those designated roads, trails, and areas; the types of vehicles allowed on each route and in each area; and any seasonal restrictions that apply on those routes and in those areas.

Designation of a road, trail, or area for motor vehicle use by a particular class of vehicle under 36 CFR 212.51 should not be interpreted as encouraging or inviting use, or implying that the road, trail, or area is passable, actively maintained, or safe for travel. Motor vehicle designations include parking along designated routes and at facilities associated with designated routes when it is safe to do so and when not causing damage to National Forest System resources. Seasonal weather conditions and natural events may render designated roads and trails impassable for extended periods. Designated areas may contain dangerous or impassable terrain. Many designated roads and trails may be passable only by high-clearance vehicles or four-wheel-drive vehicles. Maintenance of designated roads and trails will depend on available resources, and many may receive little maintenance.

This motor vehicle use map identifies those roads, trails, and areas designated for motor vehicle use under 36 CFR 212.51 for the purpose of enforcing the prohibition 36 CFR 261.13. This is a limited purpose. The other public roads are shown for information and navigation purposes only and are not subject to designation under the Forest Service travel management regulation.

These designations apply only to National Forest System roads, National Forest System trails, and areas on National Forest System lands.

#### PROHIBITIONS

<u>It is prohibited to possess or operate a motor</u> <u>vehicle on National Forest System lands on</u> the <u>Cumberland Ranger District other than in</u> <u>accordance with these designations (36 C</u>FR <u>261.13).</u>

Violators of 36 CFR 261.13 are subject to a fine of up to \$5,000, imprisonment for up to 6 months or both (18 U.S.C. 3571(e)). This prohibition applies regardless of the presence or absence of signs.

This map does not display nonmotorized uses, over-snow uses, or other facilities and attractions on the Cumberland Ranger District. Obtain forest visitor information from the local national forest office.

Designated roads, trails, and areas may also be subject to temporary, emergency closures. As a visitor, you must comply with signs notifying you of such restrictions. A national forest may issue an order to close a road, trail, or area on a temporary basis to protect the life, health, or safety of forest visitors or the natural or cultural resources in these areas. Such temporary and/or emergency closures are consistent with the Travel Management Rule (36 CFR 212.52 (b), 36 CFR 261 subpart B).

The designation "road or trail open to all motor vehicles" does not supersede vehicle size or weight limits imposed through State traffic law.

#### SEASONAL DESIGNATION

All roads within the Twin Knobs Campground are open to highway legal vehicles only from 03/15 to 10/15.

All roads within the Zilpo Campground are open to highway legal vehicles only from 04/15 to 10/15.



#### **OPERATOR RESPONSIBILITIES**

Operating a motor vehicle on National Forest System roads, National Forest System trails, and in areas on National Forest System lands carries a greater responsibility than operating that vehicle in a city or other developed setting. Not only must you know and follow all applicable traffic laws, you need to show concern for the environment as well as other forest users. The misuse of motor vehicles can lead to the temporary or permanent closure of any designated road, trail, or area. As a motor vehicle operator, you are also subject to State traffic law, including State requirements for licensing, registration, and operation of the vehicle in guestion.

Motor vehicle use, especially off-highway vehicle use, involves inherent risks that may cause property damage, serious injury, and possibly death to participants. Drive cautiously and anticipate rough surfaces and features such as snow, mud, vegetation, and water crossings common to remote driving conditions. By your Participation, you voluntarily assume full responsibility for these damages, risks, and dangers. Take care at all times to protect yourself and those under your responsibility.

Much of the Cumberland Ranger District is remote. Medical assistance may not be readily available. Cellular telephones do not work in many areas of the Cumberland Ranger District. Operators should take adequate food, water, first-aid supplies, and other equipment appropriate for the conditions and expected weather.

ALWAYS REMEMBER TO RESPECT PRIVATE LAND! PROTECT YOUR PRIVILEGE. STAY ON DESIGNATED ROADS, TRAILS, AND IN DESIGNATED AREAS.

Read and understand this map in its entirety. If you have questions, please contact the Cumberland Ranger District for clarification.

As a motor vehicle operator on a National Forest System road, trail, or area, you must comply with this map, as well as all Federal, State, and local laws and regulations. Compliance with these rules is your responsibility.



The U.S. Department of Agriculture (USDA) prohibits discrimination in all its programs and activities on the basis of race, color, national origin, age, disability, and where applicable, sex, marital status, familial status, parental status, religion, sexual orientation, genetic information, political beliefs, reprisal, or because all or part of an individual's income is derived from any public assistance program. (Not all prohibited bases apply to all programs.) Persons with disabilities who require alternative means for communication of program information (Braille, large print, audiotape, etc.) should contact USDA's TARGET Center at (202) 720-2600 (voice and TDD). To file a complaint of discrimination, write to USDA, Director, Office of Civil Rights, 1400 Independence Avenue, S.W., Washington, D.C. 20250-9410, or call (800) 795-3272 (voice) or (202) 720-6382 (TDD). USDA is an equal opportunity provider and employer.

#### **EXPLANATION OF LEGEND ITEMS**

Roads Open to Highway Legal Vehicles Only:

These roads are open only to motor vehicles licensed under State law for general operation on all public roads within the State.

Trails Open to Wheeled Vehicles 50 inches or Less in Width:

These trails are open only to wheeled, motor vehicles less than 50 inches in width at the widest point on the vehicle.

#### Seasonal Designation:

This symbol, used in conjunction with one of the other road or trail symbols, indicates that the road or trail is open only during certain portions of the year. Refer to Seasonal and Special Designation Table for further instructions.

Other Public Roads:

Interstate Highways, U.S., State Other Public Roads

These symbols are used to show routes the Forest Service does not have jurisdiction over and has not designated for motorized use. These symbols are part of the reference layers showing connections to towns and cities outside the forest boundary.

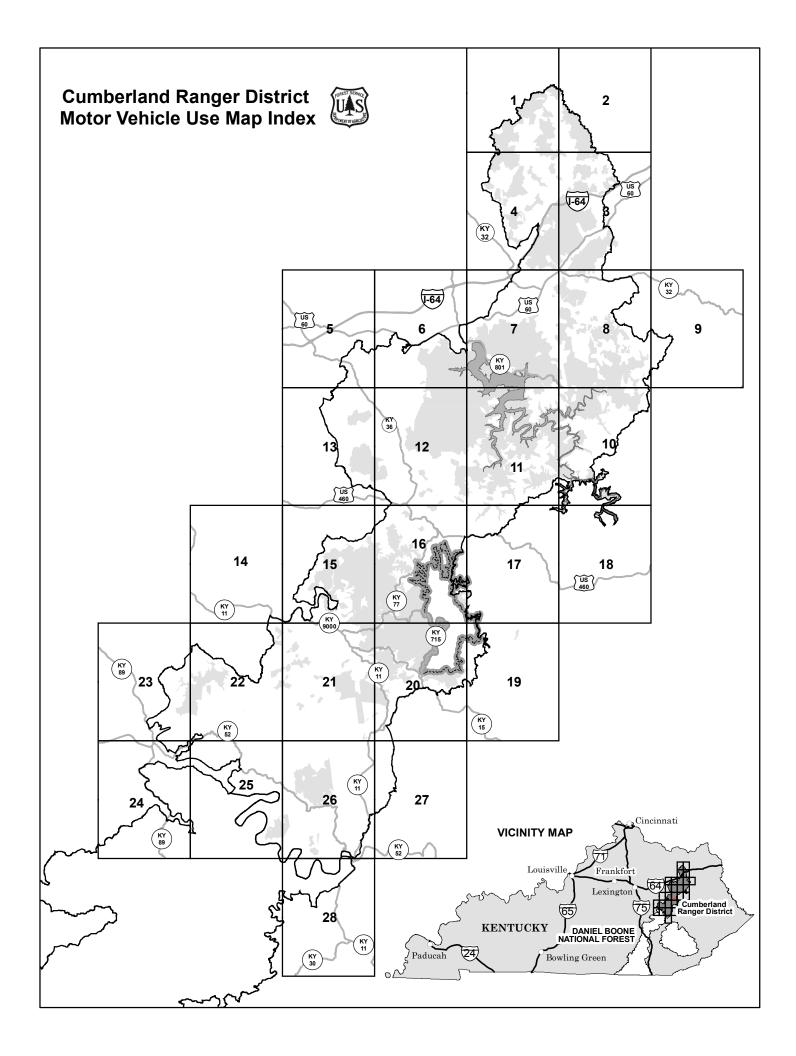
Motorized Trail Access:



This symbol indicates a trailhead for access to a motorized route. Not all motorized routes have trailheads and those that do may range from primitive to developed.

#### **INFORMATION SOURCES**





Ş	Seasonal and S	Special Vehicle De	esignation	S	
Route Number	Legend	Special Vehicle Designation	Dates Allowed	Beginning Mile Post	Ending Mile Post
1017	Roads open to highway legal vehicles only, with Seasonal Designation	Seasonal Designation	03/15-10/31	0.593	2.210
1017D	Roads open to highway legal vehicles only, with Seasonal Designation	Seasonal Designation	03/15-10/31	0.000	0.100
1017E	Roads open to highway legal vehicles only, with Seasonal Designation	Seasonal Designation	03/15-10/31	0.000	0.330
1017F	Roads open to highway legal vehicles only, with Seasonal Designation	Seasonal Designation	03/15-10/31	0.000	0.220
1017G	Roads open to highway legal vehicles only, with Seasonal Designation	Seasonal Designation	03/15-10/31	0.000	0.400
1017H	Roads open to highway legal vehicles only, with Seasonal Designation	Seasonal Designation	03/15-10/31	0.000	0.300
10171	Roads open to highway legal vehicles only, with Seasonal Designation	Seasonal Designation	03/15-10/31	0.000	0.300
1017J	Roads open to highway legal vehicles only, with Seasonal Designation	Seasonal Designation	03/15-10/31	0.000	0.400
1017K	Roads open to highway legal vehicles only, with Seasonal Designation	Seasonal Designation	03/15-10/31	0.000	0.400
1017R	Roads open to highway legal vehicles only, with Seasonal Designation	Seasonal Designation	03/15-10/31	0.000	0.100

Route Number	Legend	Special Vehicle Designation	Dates Allowed	Beginning Mile Post	Ending Mile Post
1019	Roads open to	Seasonal Designation	03/15-10/31	0.191	0.550
	highway legal				
	vehicles only, with				
	Seasonal				
	Designation				
1019A	Roads open to	Seasonal Designation	03/15-10/31	0.000	0.300
	highway legal				
	vehicles only, with				
	Seasonal				
	Designation				
1019B	Roads open to	Seasonal Designation	03/15-10/31	0.000	0.160
	highway legal				
	vehicles only, with				
	Seasonal				
4000	Designation	Casa and Designation	02/45 40/24	0.000	0.400
1020	Roads open to	Seasonal Designation	03/15-10/31	0.000	0.400
	highway legal v ehicles only, with				
	Seasonal				
1020A	Designation Roads open to	Seasonal Designation	03/15-10/31	0.000	0.210
	highway legal	Seasonal Designation	03/13-10/31	0.000	0.210
	vehicles only, with				
	Seasonal				
	Designation				
1020B	Roads open to	Seasonal Designation	03/15-10/31	0.000	0.200
	highway legal			0.000	0.200
	vehicles only, with				
	Seasonal				
	Designation				
1021	Roads open to	Seasonal Designation	03/15-10/31	0.000	0.400
	highway legal	Ť			
	vehicles only, with				
	Seasonal				
	Designation				
1021A	Roads open to	Seasonal Designation	03/15-10/31	0.000	0.140
	highway legal				
	vehicles only, with				
	Seasonal				
	Designation				
1022	Roads open to	Seasonal Designation	03/15-10/31	0.000	0.300
	highway legal				
	vehicles only, with				
	Seasonal				
	Designation				
1058	Roads open to	Seasonal Designation	10/10-12/15	0.000	0.541
	highway legal				
	vehicles only, with				
	Seasonal				
	Designation				

Г

:	Seasonal and S	Special Vehicle De	esignation	S	
Route Number	Legend	Special Vehicle Designation	Dates Allowed	Beginning Mile Post	Ending Mile Post
1074	Roads open to highway legal vehicles only, with Seasonal Designation	Seasonal Designation	03/15-10/31	0.990	3.770
1074	Roads open to highway legal vehicles only, with Seasonal Designation	Seasonal Designation	03/15-10/31	3.770	4.520
1093	Roads open to highway legal vehicles only, with Seasonal Designation	Seasonal Designation	10/10-12/15	0.000	1.160
1093	Roads open to highway legal vehicles only, with Seasonal Designation	Seasonal Designation	10/10-12/15	1.160	1.700
1100	Roads open to highway legal vehicles only, with Seasonal Designation	Seasonal Designation	03/15-10/31	0.000	0.160
1102	Roads open to highway legal vehicles only, with Seasonal Designation	Seasonal Designation	03/15-10/31	0.000	0.200
1104	Roads open to highway legal vehicles only, with Seasonal Designation	Seasonal Designation	03/15-10/31	0.000	0.220
1105	Roads open to highway legal vehicles only, with Seasonal Designation	Seasonal Designation	03/15-10/31	0.000	0.200
1107	Roads open to highway legal vehicles only, with Seasonal Designation	Seasonal Designation	03/15-10/31	0.000	0.100
1225	Roads open to highway legal vehicles only, with Seasonal Designation	Seasonal Designation	10/10-12/15	0.000	1.125

	Seasonal and S	Special Vehicle De	esignation	S	
Route Number	Legend	Special Vehicle Designation	Dates Allowed	Beginning Mile Post	Ending Mile Post
124	Trails open to Wheeled Vehicles 50" or less in width, with Seasonal Designation	Seasonal Designation	05/01-11/30	0.000	7.655
124A	Trails open to Wheeled Vehicles 50" or less in width, with Seasonal Designation	Seasonal Designation	05/01-11/30	0.000	3.420
124AA	Trails open to Wheeled Vehicles 50" or less in width, with Seasonal Designation	Seasonal Designation	05/01-11/30	0.000	0.070
124B	Trails open to Wheeled Vehicles 50" or less in width, with Seasonal Designation	Seasonal Designation	05/01-11/30	0.000	1.520
124C	Trails open to Wheeled Vehicles 50" or less in width, with Seasonal Designation	Seasonal Designation	05/01-11/30	0.000	1.390
124D	Trails open to Wheeled Vehicles 50" or less in width, with Seasonal Designation	Seasonal Designation	05/01-11/30	0.000	0.670
124E	Trails open to Wheeled Vehicles 50" or less in width, with Seasonal Designation	Seasonal Designation	05/01-11/30	0.000	0.280
124F	Trails open to Wheeled Vehicles 50" or less in width, with Seasonal Designation	Seasonal Designation	05/01-11/30	0.000	0.700
124G	Trails open to Wheeled Vehicles 50" or less in width, with Seasonal Designation	Seasonal Designation	05/01-11/30	0.000	1.040
124H	Trails open to Wheeled Vehicles 50" or less in width, with Seasonal Designation	Seasonal Designation	05/01-11/30	0.000	0.190

	Seasonal and Special Vehicle Designations					
Route Number	Legend	Special Vehicle Designation	Dates Allowed	Beginning Mile Post	Ending Mile Post	
1241	Trails open to Wheeled Vehicles 50" or less in width, with Seasonal Designation	Seasonal Designation	05/01-11/30	0.000	0.690	
124J	Trails open to Wheeled Vehicles 50" or less in width, with Seasonal Designation	Seasonal Designation	05/01-11/30	0.000	0.210	
129A	Roads open to highway legal v ehicles only, with Seasonal Designation	Seasonal Designation	04/15-10/31	0.000	0.190	
129B	Roads open to highway legal v ehicles only, with Seasonal Designation	Seasonal Designation	04/15-12/15	0.000	0.200	
129C	Roads open to highway legal vehicles only, with Seasonal Designation	Seasonal Designation	04/15-12/15	0.000	0.270	
165	Roads open to highway legal vehicles only, with Seasonal Designation	Seasonal Designation	10/10-12/15	2.500	6.200	
167	Roads open to highway legal v ehicles only, with Seasonal Designation	Seasonal Designation	10/10-12/15	1.303	4.700	
168	Roads open to highway legal vehicles only, with Seasonal Designation	Seasonal Designation	10/10-12/15	0.000	2.500	
634	Roads open to highway legal v ehicles only, with Seasonal Designation	Seasonal Designation	04/15-10/15	0.426	0.850	
906	Roads open to highway legal v ehicles only, with Seasonal Designation	Seasonal Designation	10/10-12/15	0.000	1.867	

	Seasonal and Special Vehicle Designations						
Route Number	Legend	Special Vehicle Designation	Dates Allowed	Beginning Mile Post	Ending Mile Post		
908	Roads open to highway legal vehicles only, with Seasonal Designation	Seasonal Designation	10/10-12/15	0.000	0.877		
909	Roads open to highway legal vehicles only, with Seasonal Designation	Seasonal Designation	10/10-12/15	0.381	0.400		
909	Roads open to highway legal vehicles only, with Seasonal Designation	Seasonal Designation	10/10-12/15	0.400	4.067		
918	Roads open to highway legal vehicles only, with Seasonal Designation	Seasonal Designation	04/15-10/15	7.667	9.900		
918D	Roads open to highway legal vehicles only, with Seasonal Designation	Seasonal Designation	04/15-10/15	0.000	0.070		
918F	Roads open to highway legal vehicles only, with Seasonal Designation	Seasonal Designation	04/15-10/15	0.000	0.070		
961	Roads open to highway legal vehicles only, with Seasonal Designation	Seasonal Designation	10/10-12/15	0.000	1.236		
962	Roads open to highway legal vehicles only, with Seasonal Designation	Seasonal Designation	04/01-10/31	0.000	0.366		
977	Roads open to highway legal vehicles only, with Seasonal Designation	Seasonal Designation	10/10-12/15	3.997	4.200		
977	Roads open to highway legal v ehicles only, with Seasonal Designation	Seasonal Designation	10/10-12/15	4.200	5.869		

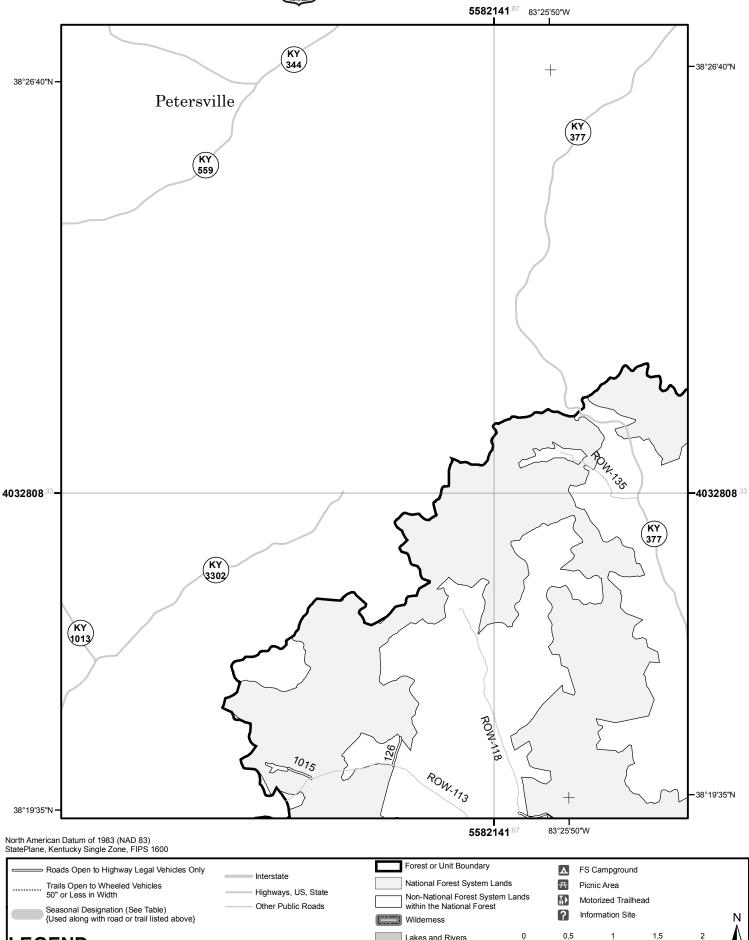
Seasonal and Special Vehicle Designations						
Route Number	Legend	Special Vehicle Designation	Dates Allowed	Beginning Mile Post	Ending Mile Post	
985	Roads open to highway legal vehicles only, with Seasonal Designation	Seasonal Designation	04/15-10/15	0.000	0.330	
985A	Roads open to highway legal v ehicles only, with Seasonal Designation	Seasonal Designation	04/15-10/15	0.000	0.200	
985B	Roads open to highway legal vehicles only, with Seasonal Designation	Seasonal Designation	04/15-10/15	0.000	0.220	
985C	Roads open to highway legal vehicles only, with Seasonal Designation	Seasonal Designation	04/15-10/15	0.000	0.190	
986	Roads open to highway legal vehicles only, with Seasonal Designation	Seasonal Designation	04/15-10/15	0.000	0.150	
986A	Roads open to highway legal vehicles only, with Seasonal Designation	Seasonal Designation	04/15-10/15	0.000	0.050	
987	Roads open to highway legal vehicles only, with Seasonal Designation	Seasonal Designation	04/15-10/15	0.000	0.060	
987A	Roads open to highway legal vehicles only, with Seasonal Designation	Seasonal Designation	04/15-10/15	0.000	0.300	
987B	Roads open to highway legal vehicles only, with Seasonal Designation	Seasonal Designation	04/15-10/15	0.000	0.300	
988	Roads open to highway legal vehicles only, with Seasonal Designation	Seasonal Designation	04/15-10/15	0.000	0.300	

	Seasonal and Special Vehicle Designations						
Route Number	Legend	Special Vehicle Designation	Dates Allowed	Beginning Mile Post	Ending Mile Post		
989	Roads open to highway legal v ehicles only, with Seasonal Designation	Seasonal Designation	04/15-10/15	0.000	0.060		
990	Roads open to highway legal vehicles only, with Seasonal Designation	Seasonal Designation	04/15-10/15	0.000	0.500		
990A	Roads open to highway legal vehicles only, with Seasonal Designation	Seasonal Designation	04/15-10/15	0.000	0.150		
991	Roads open to highway legal vehicles only, with Seasonal Designation	Seasonal Designation	04/15-10/15	0.000	0.190		
991A	Roads open to highway legal v ehicles only, with Seasonal Designation	Seasonal Designation	04/15-10/15	0.000	0.160		
992	Roads open to highway legal v ehicles only, with Seasonal Designation	Seasonal Designation	04/15-10/15	0.000	0.710		

MAP INDEX 1

LEGEND



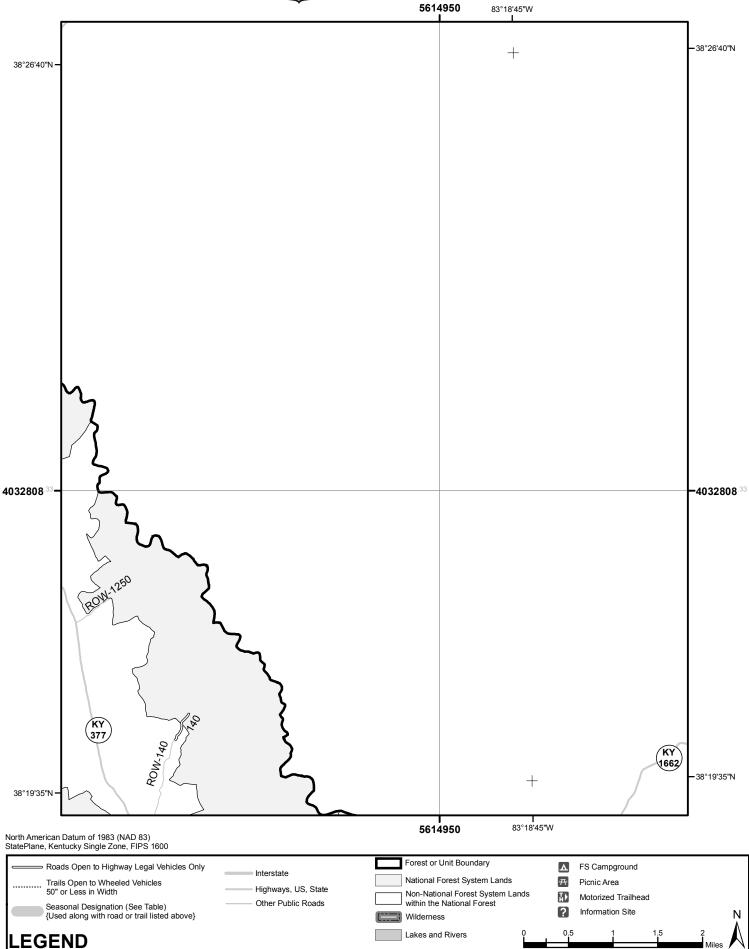


Lakes and Rivers

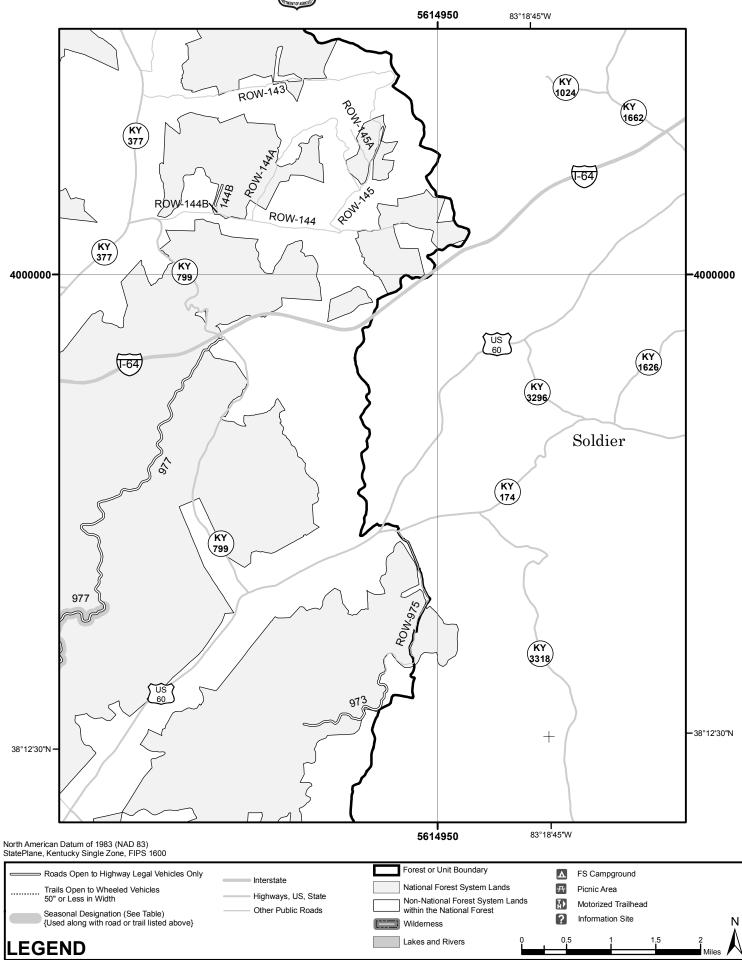
# Motor Vehicle Use Map 2009



# 83°18'45"W



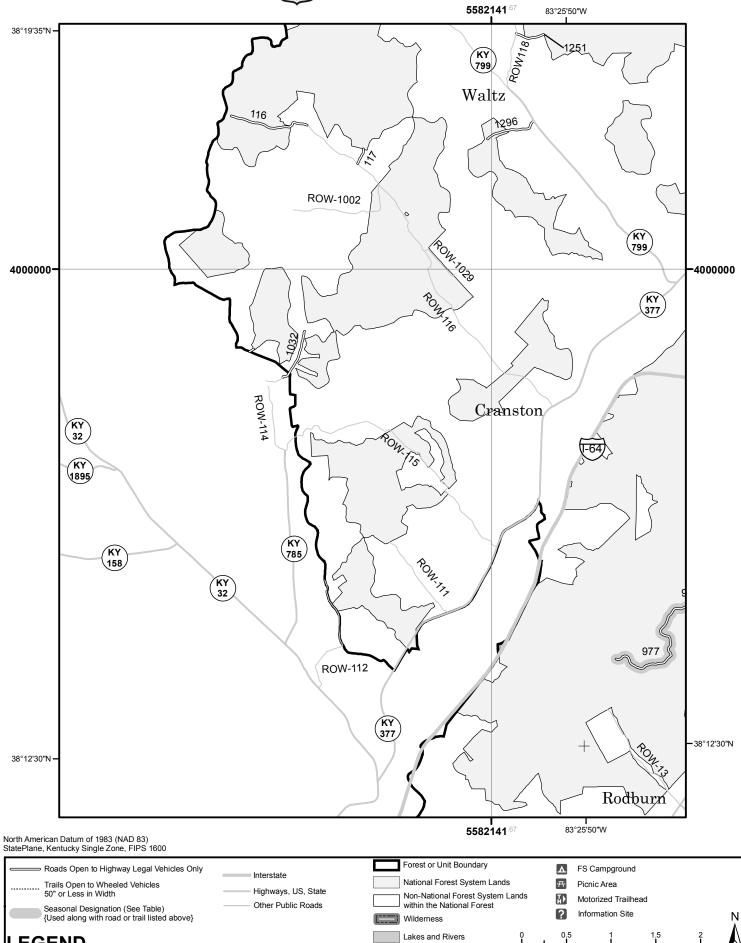




# Motor Vehicle Use Map 2009

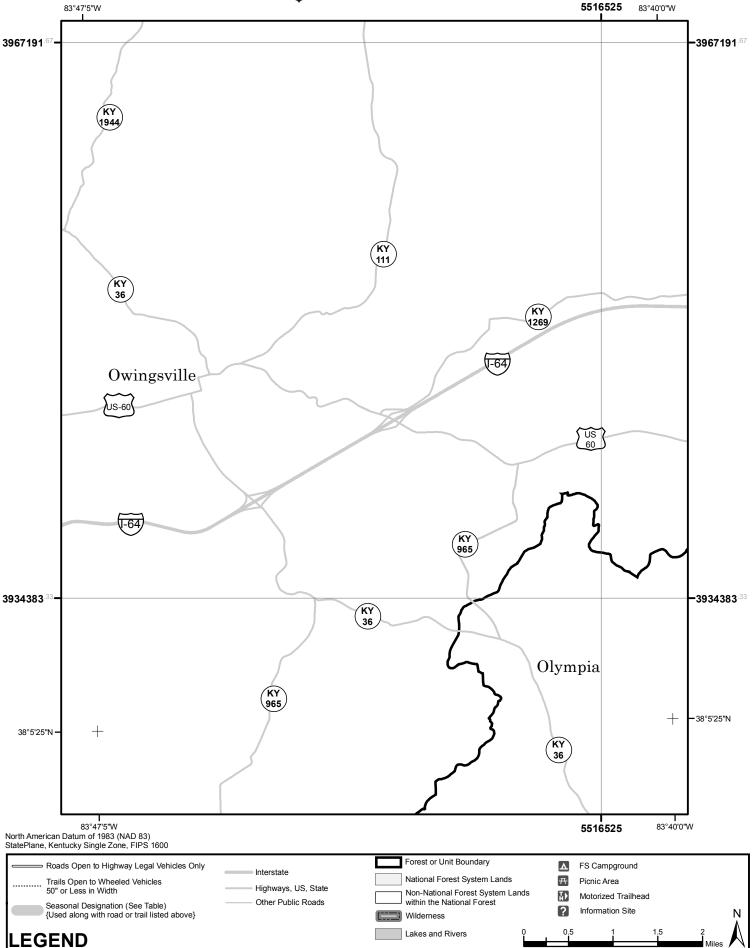
LEGEND





# Motor Vehicle Use Map 2009

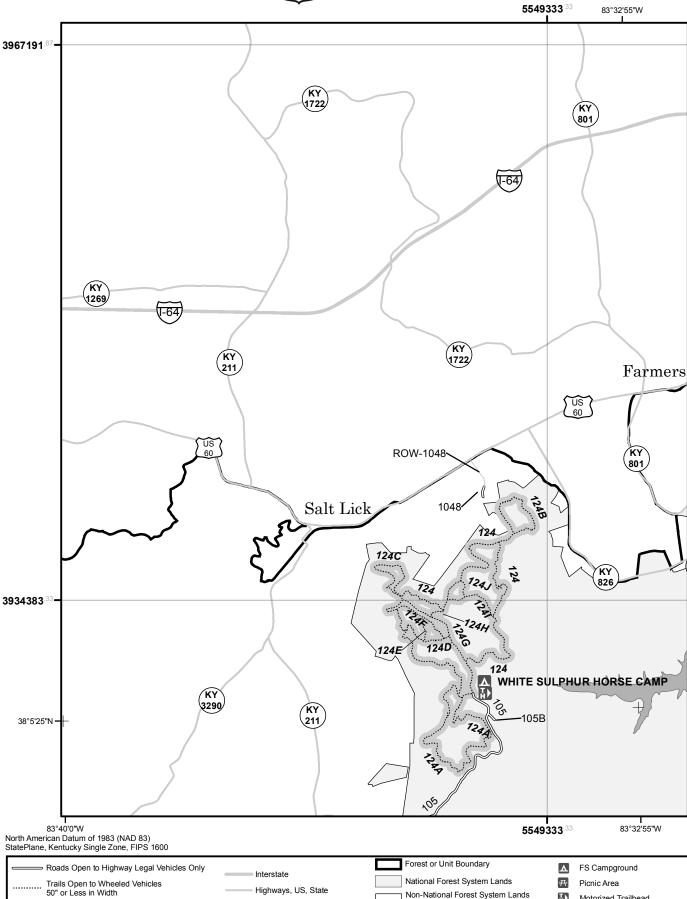




**-3967191**.67

## Motor Vehicle Use Map 2009





Other Public Roads

Seasonal Designation (See Table) {Used along with road or trail listed above}

LEGEND

Ν

Ŧ

?

0,5

within the National Forest

Wilderness

Lakes and Rivers

Motorized Trailhead

Information Site

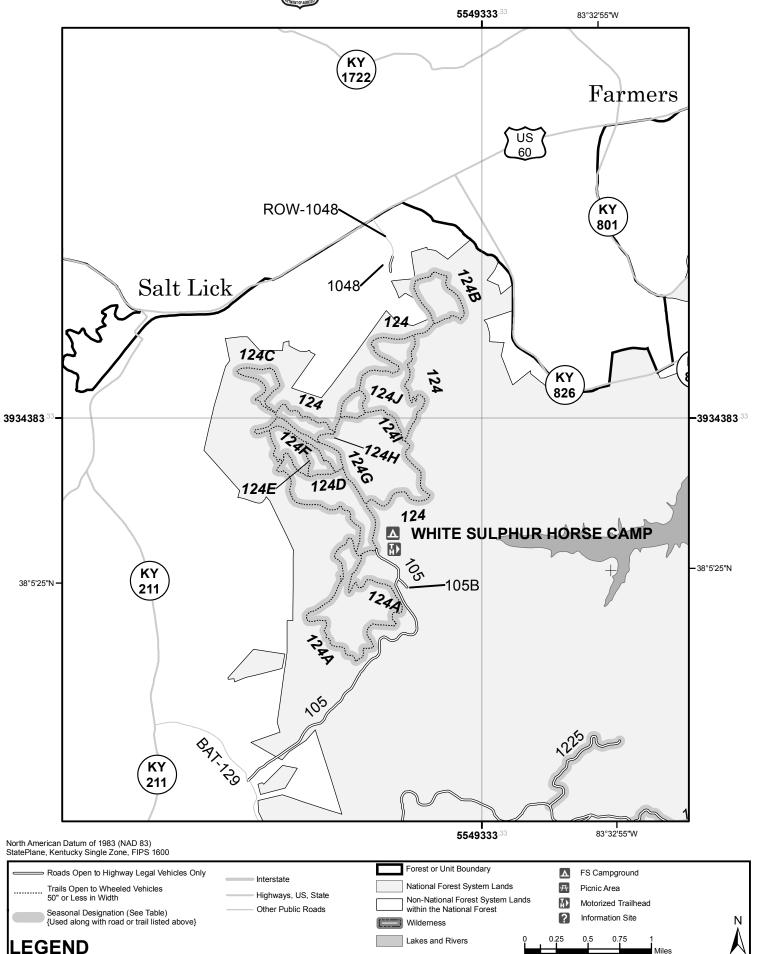
•3934383<sup>.33</sup>

-38°5'25"N

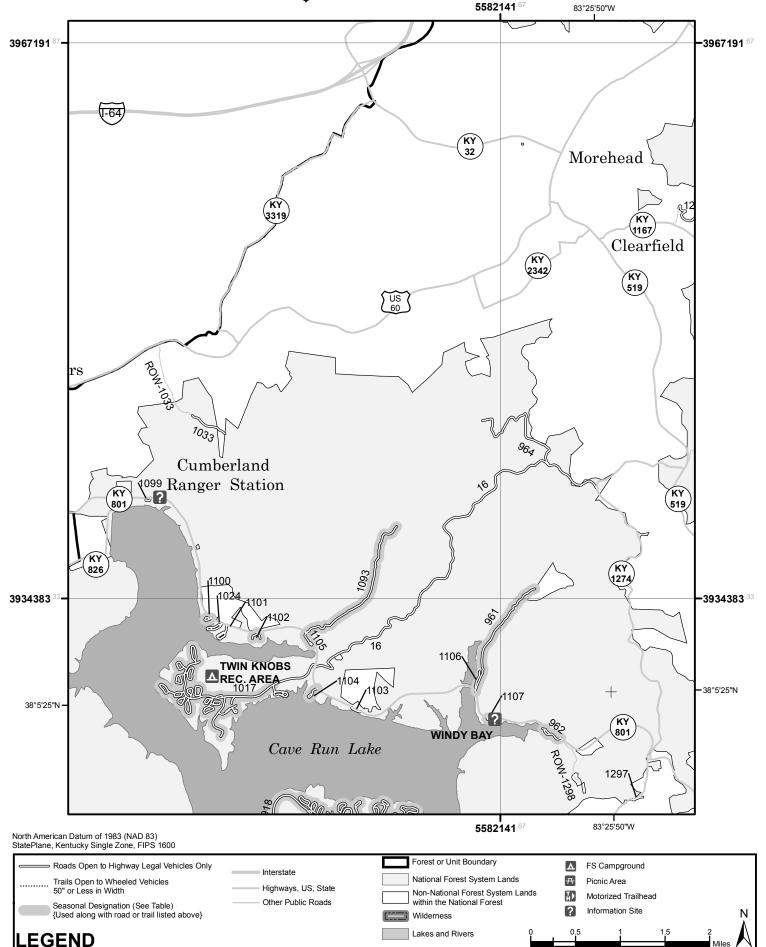
#### INSERT MAP INDEX 6

## Motor Vehicle Use Map 2009



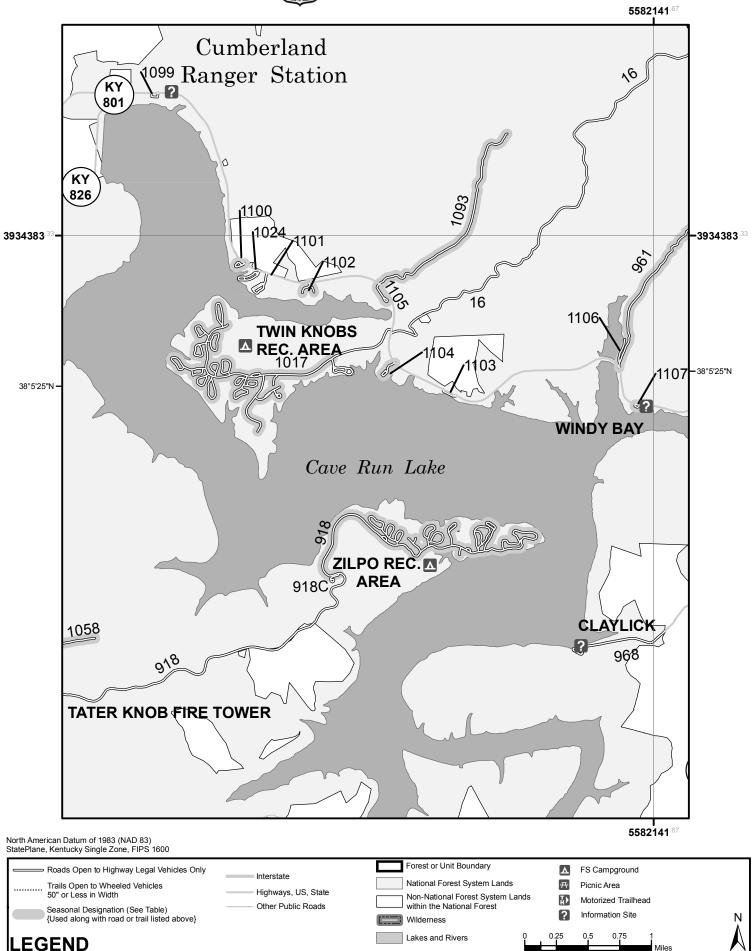






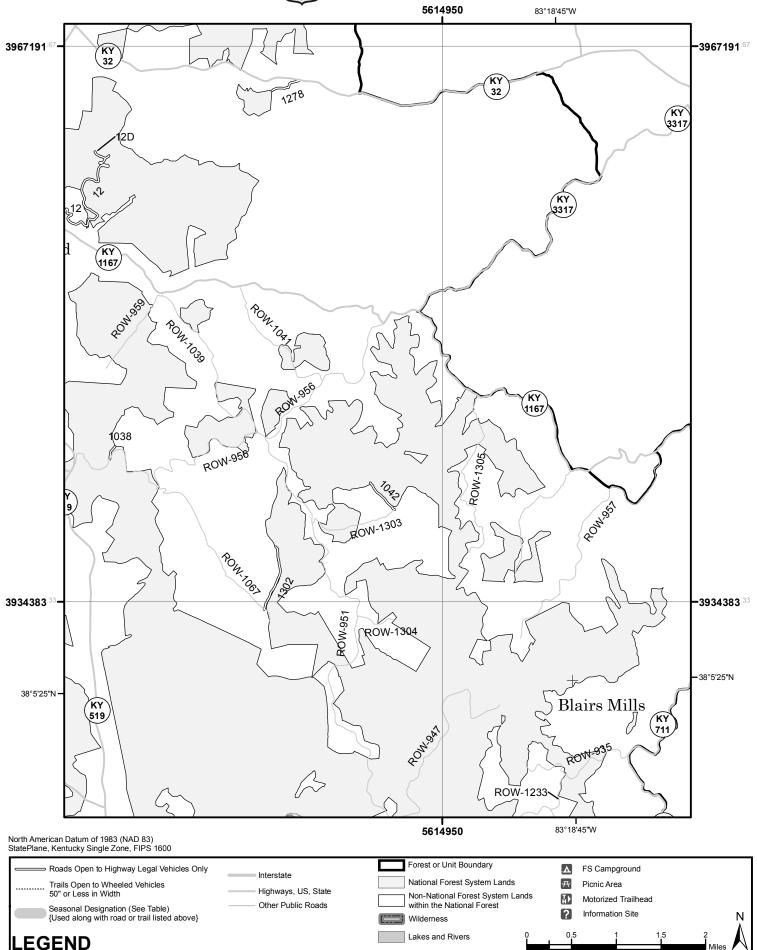
## INSERT MAP INDEX 7





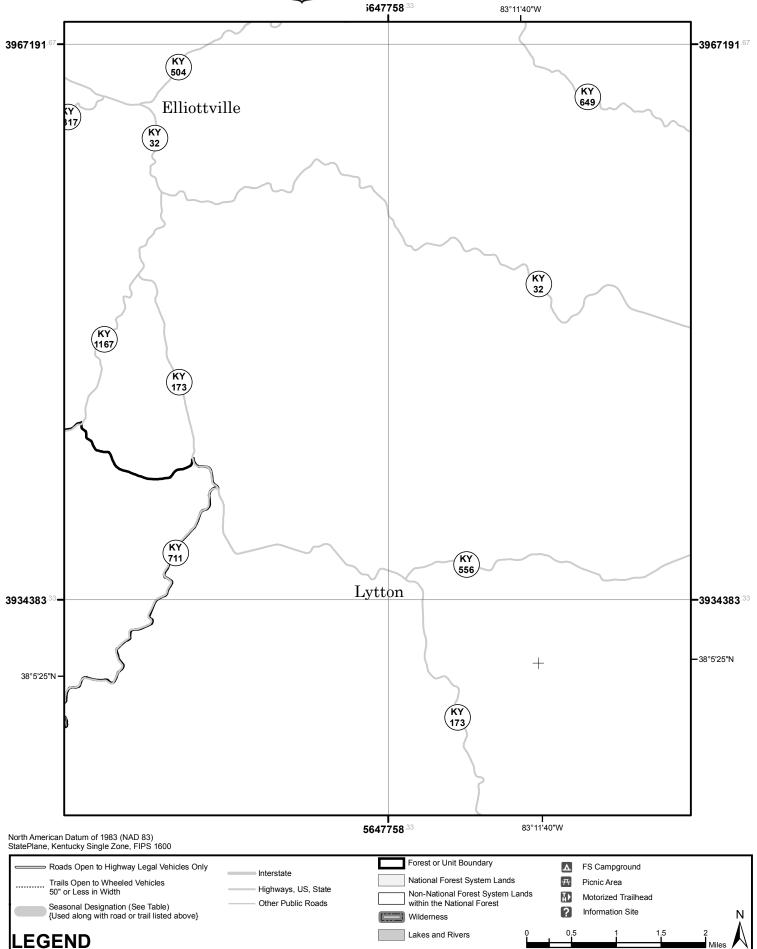
# Motor Vehicle Use Map 2009



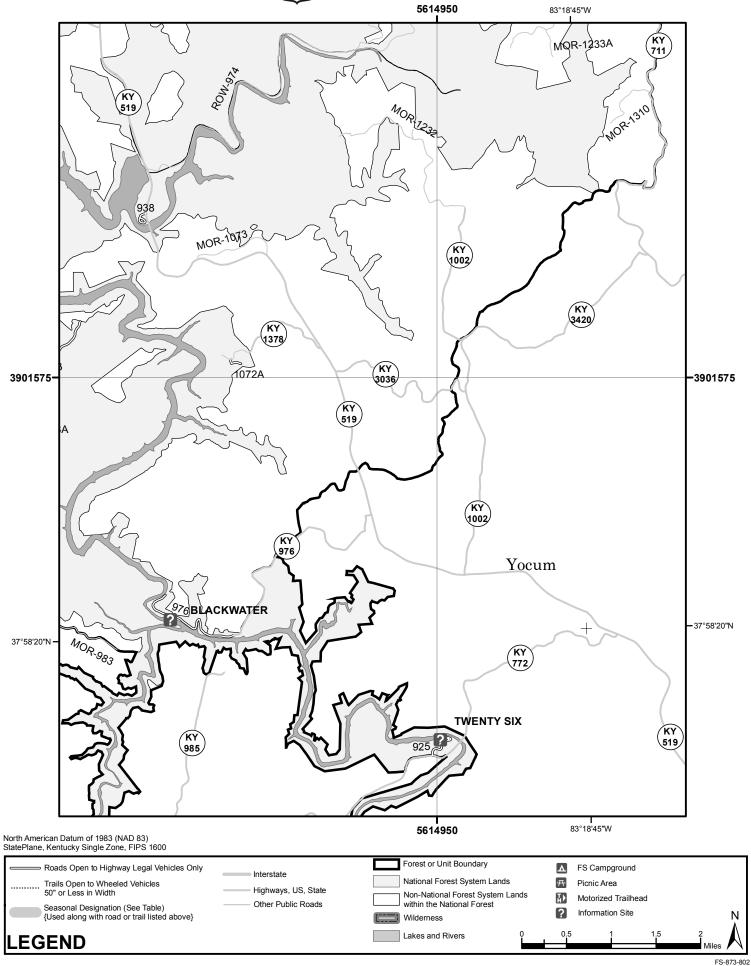


# Motor Vehicle Use Map 2009

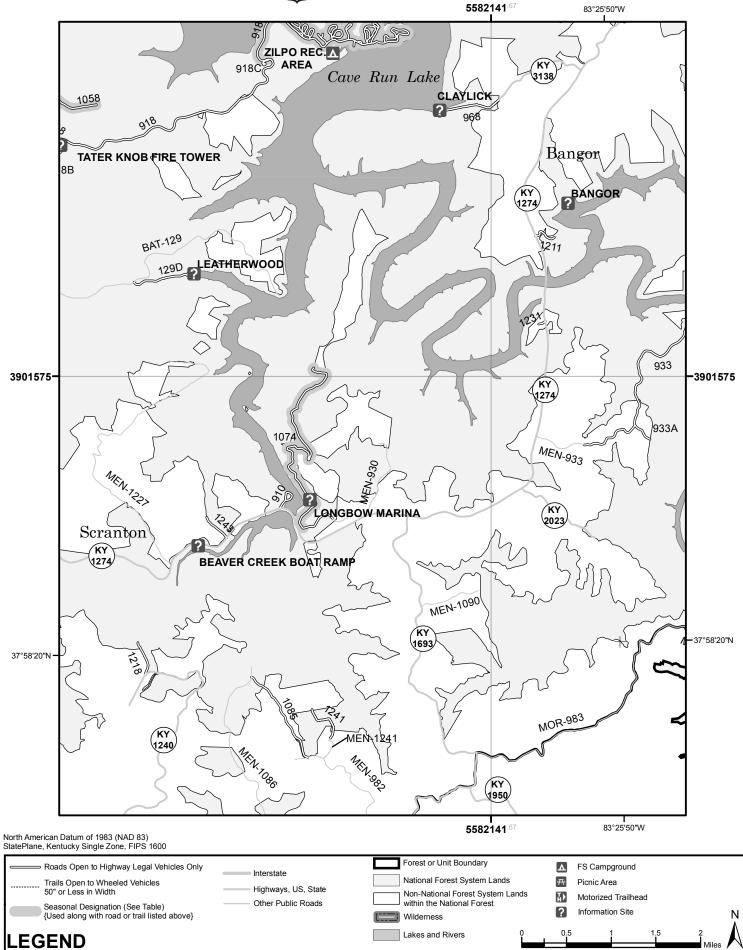






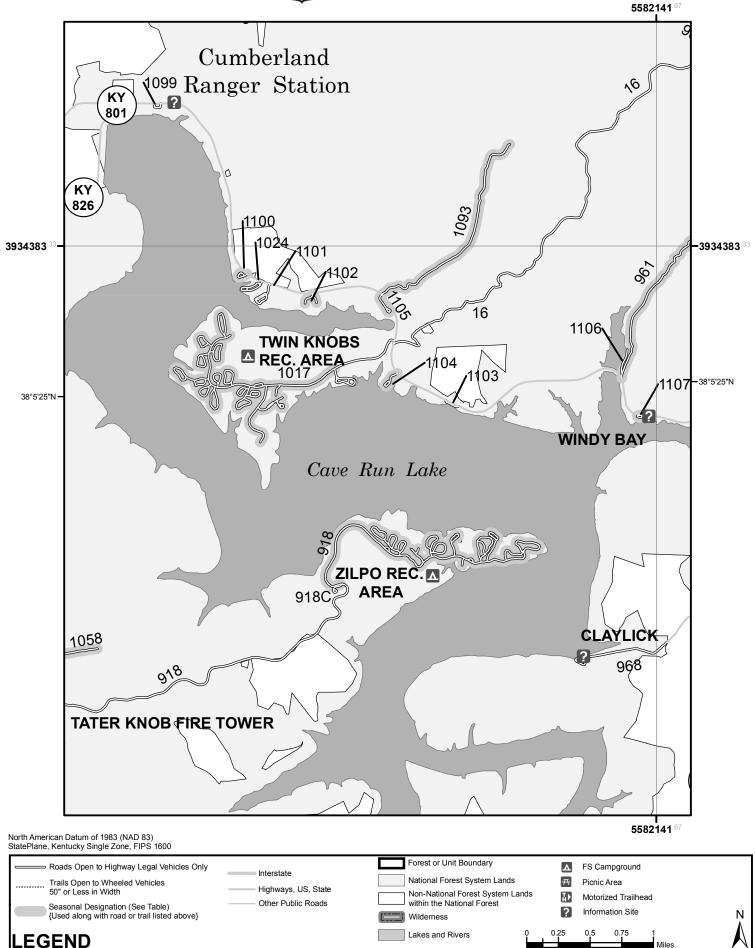






#### INSERT MAP INDEX 11

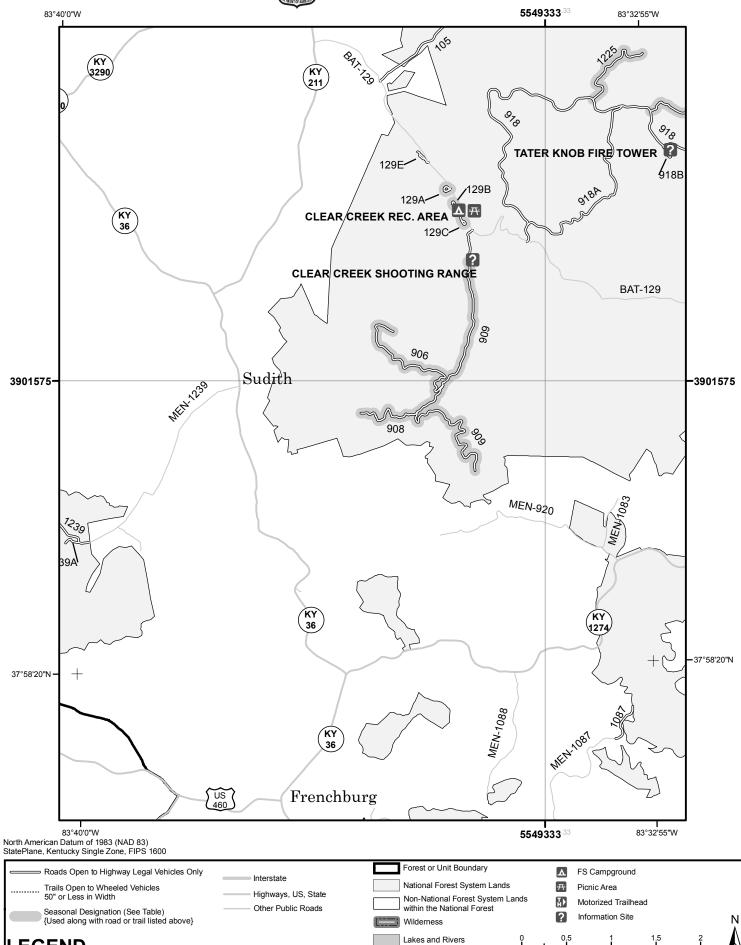




# Motor Vehicle Use Map 2009

LEGEND

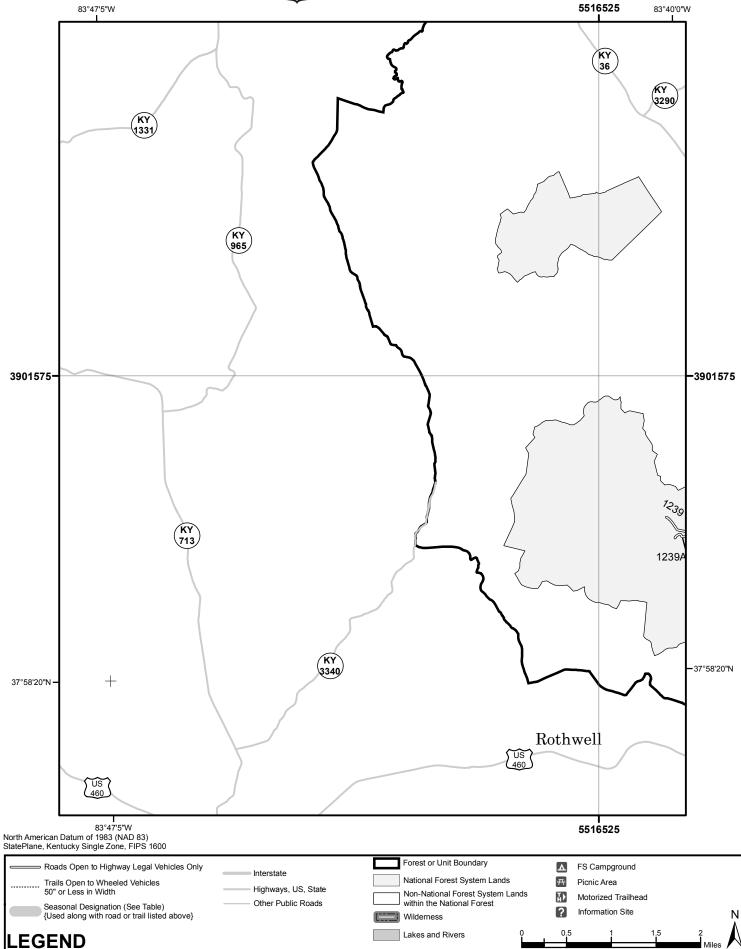




FS-873-802

## Motor Vehicle Use Map 2009

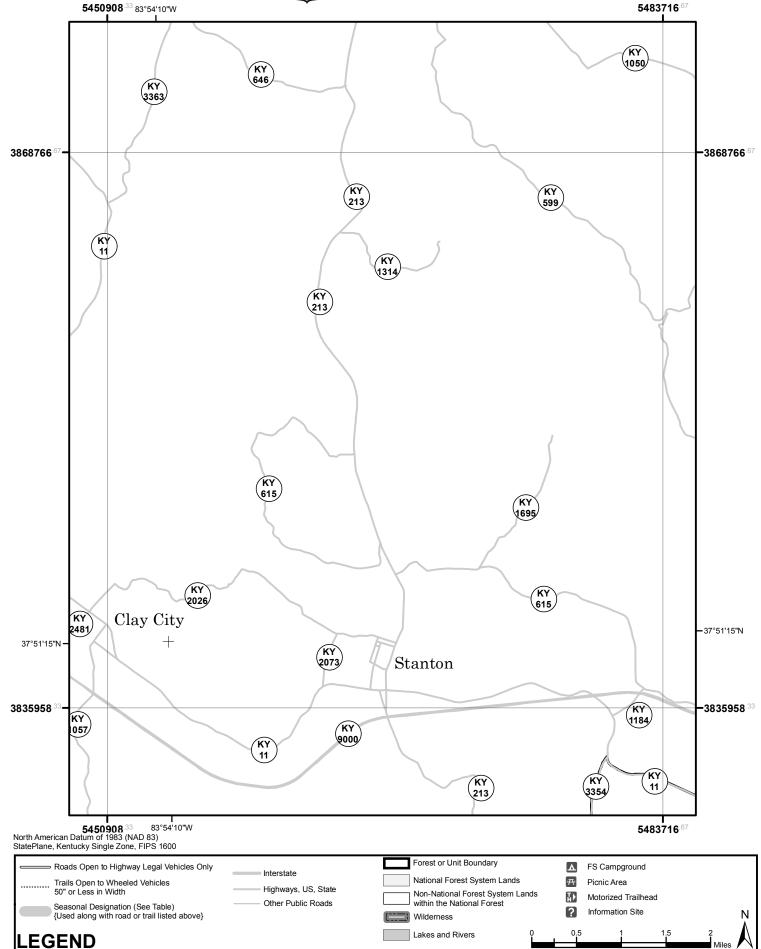




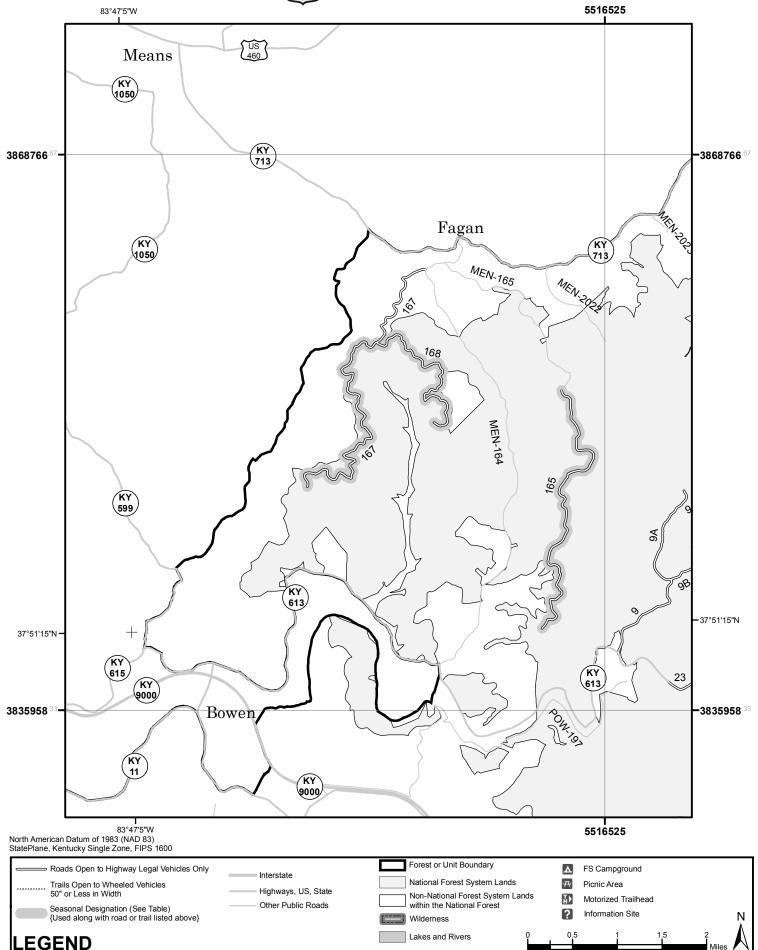
FS-873-802



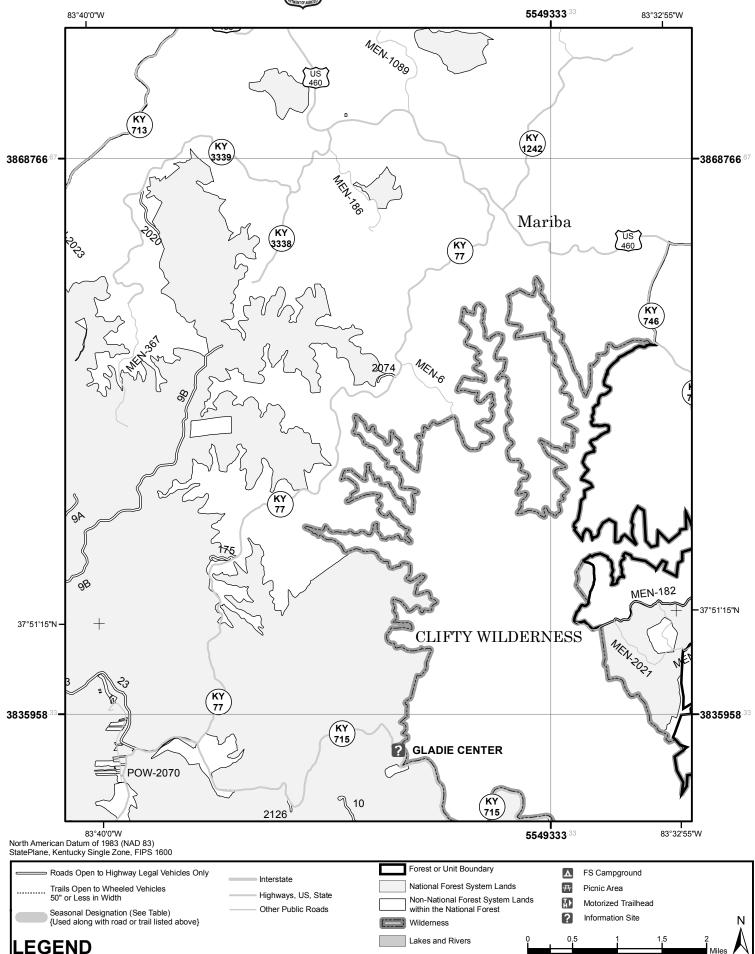




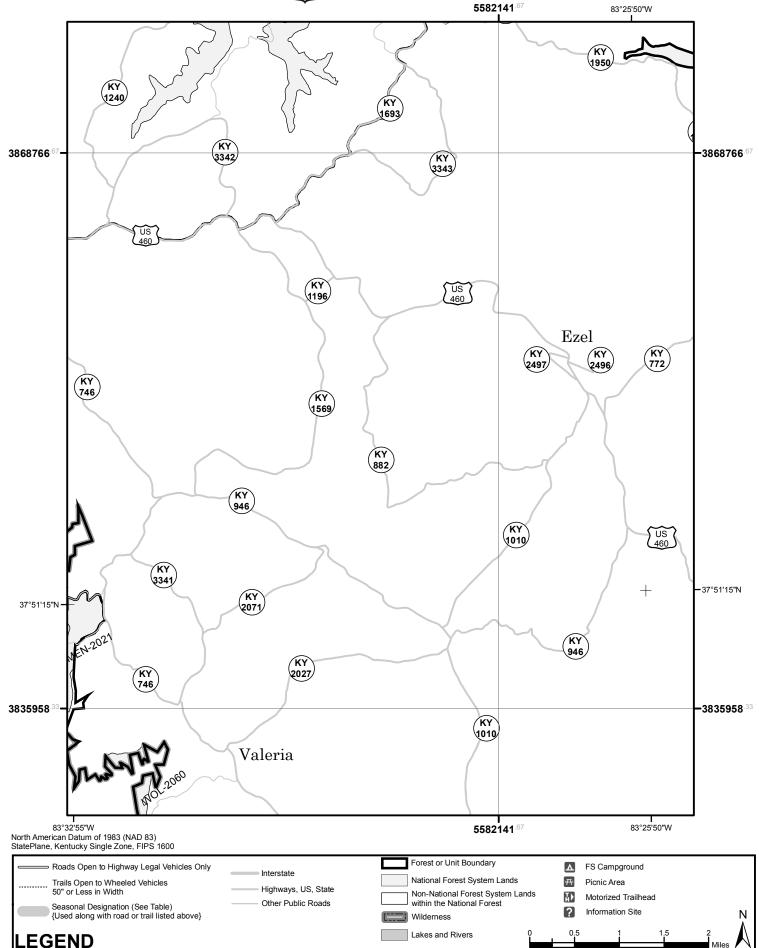




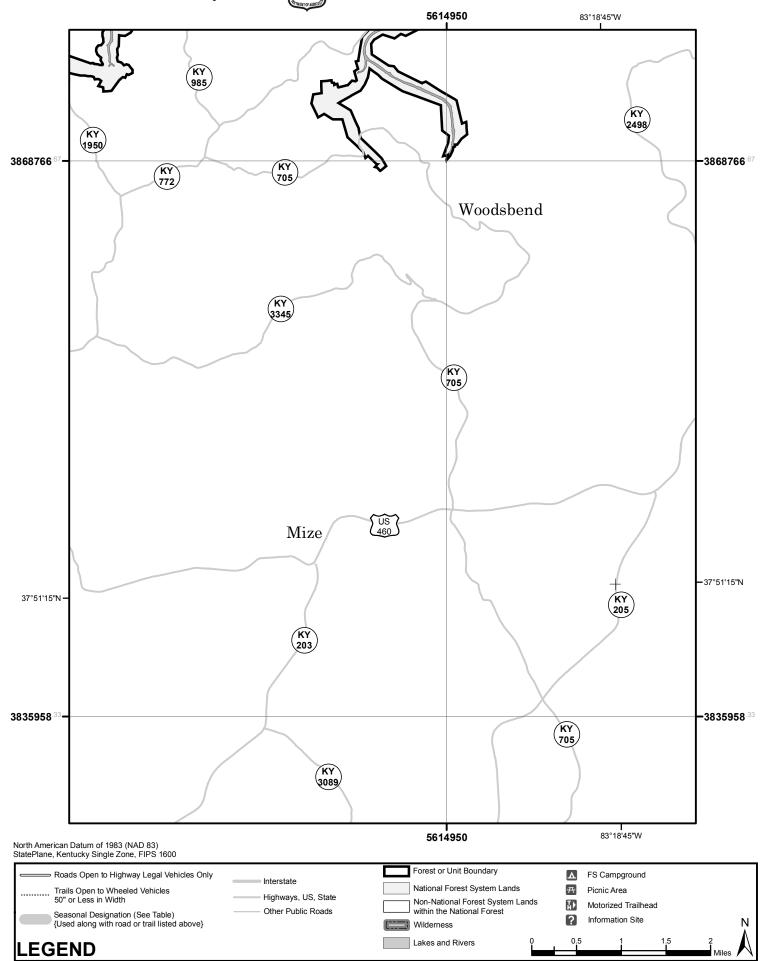






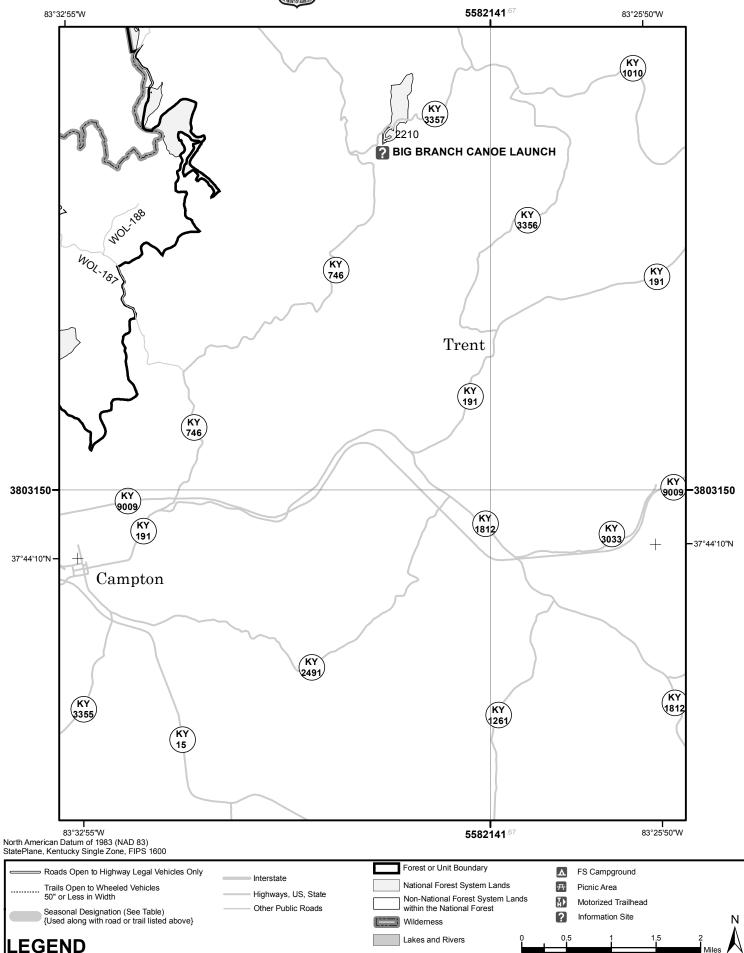






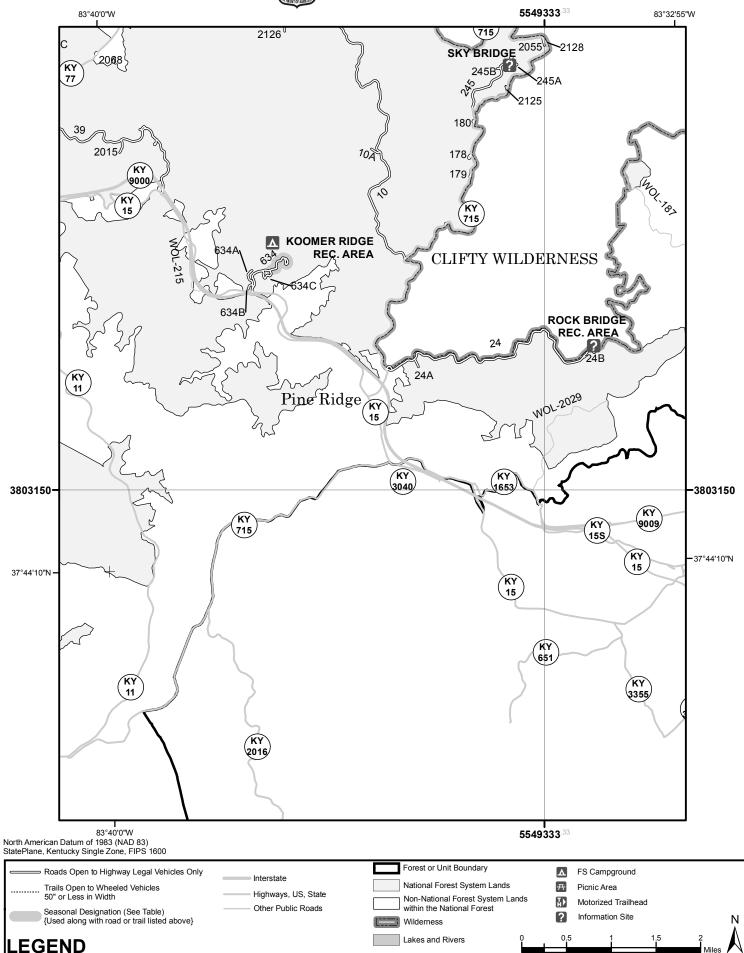
## Motor Vehicle Use Map 2009





FS-873-802

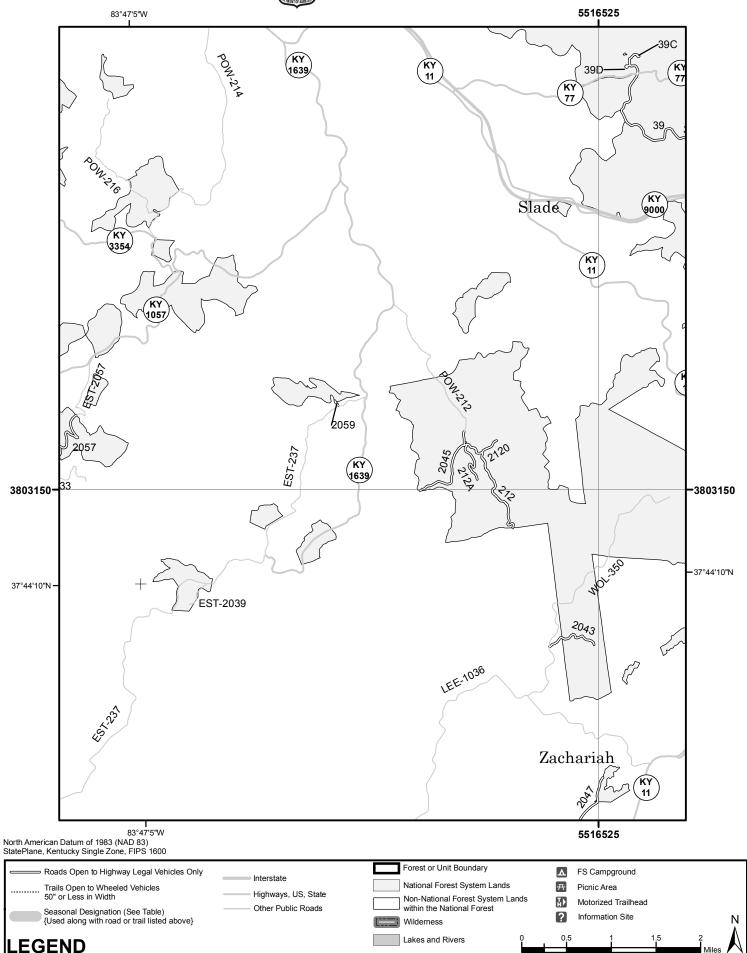




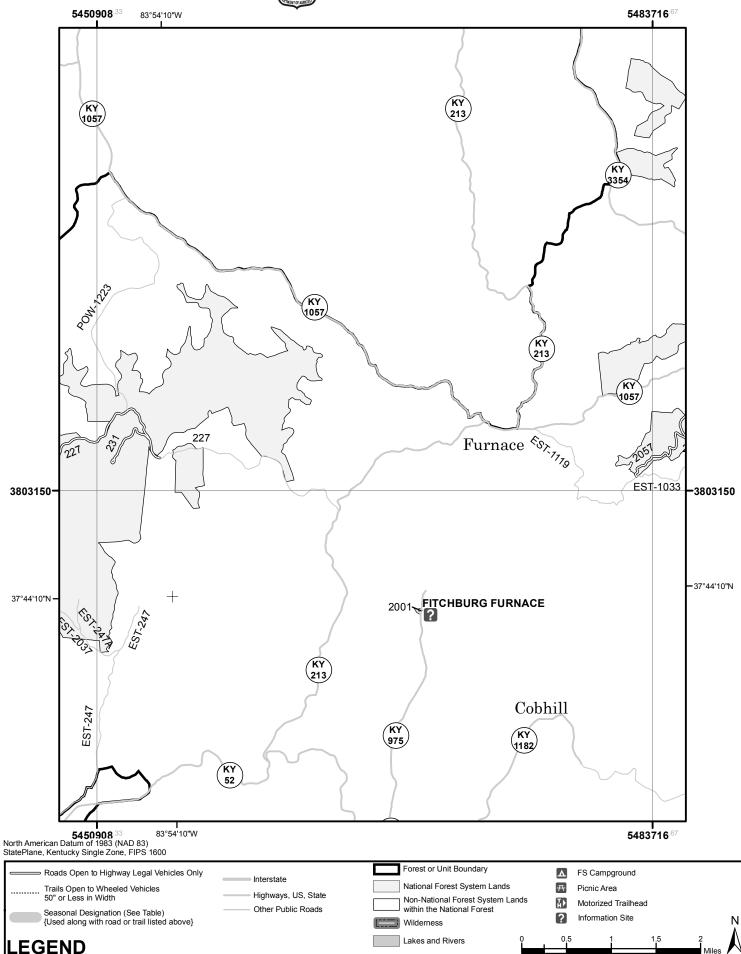
FS-873-802

## Motor Vehicle Use Map 2009









FS-873-802

2

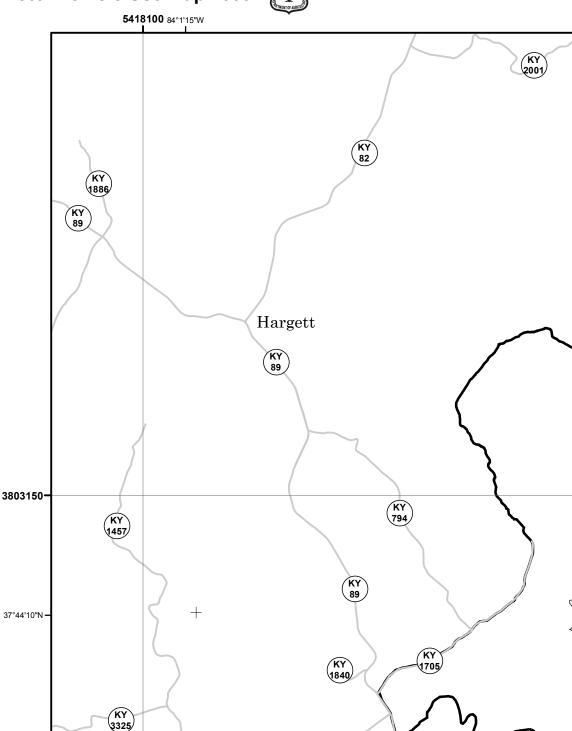
EST-2037

-3803150

-37°44'10"N

## Motor Vehicle Use Map 2009





КҮ 499

(KY 3326)

КҮ 52

West Irvine

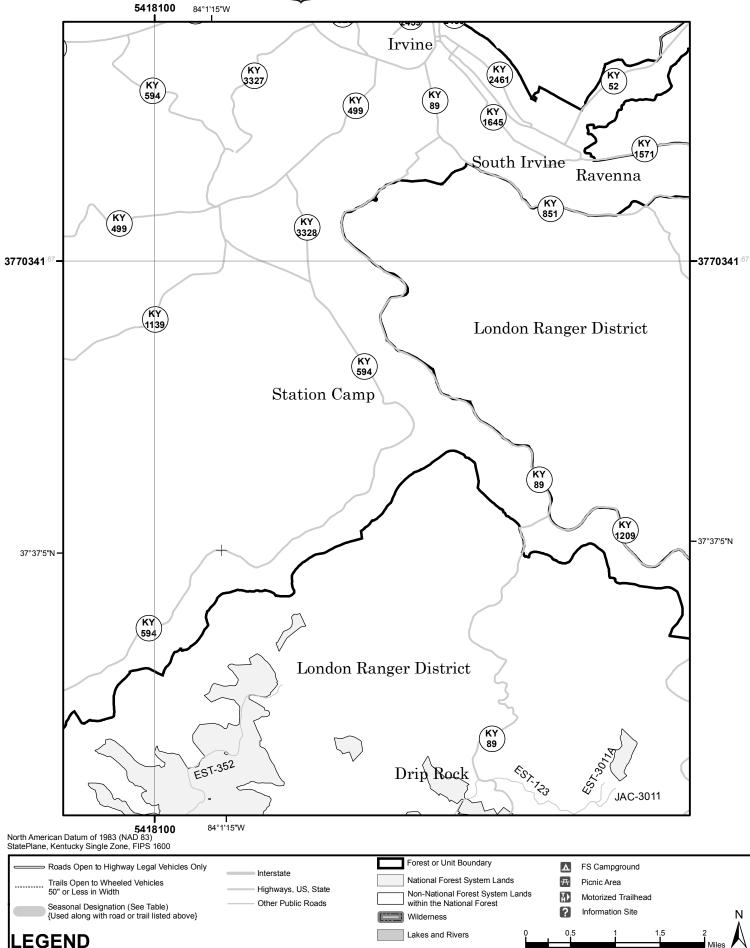
KY 2455

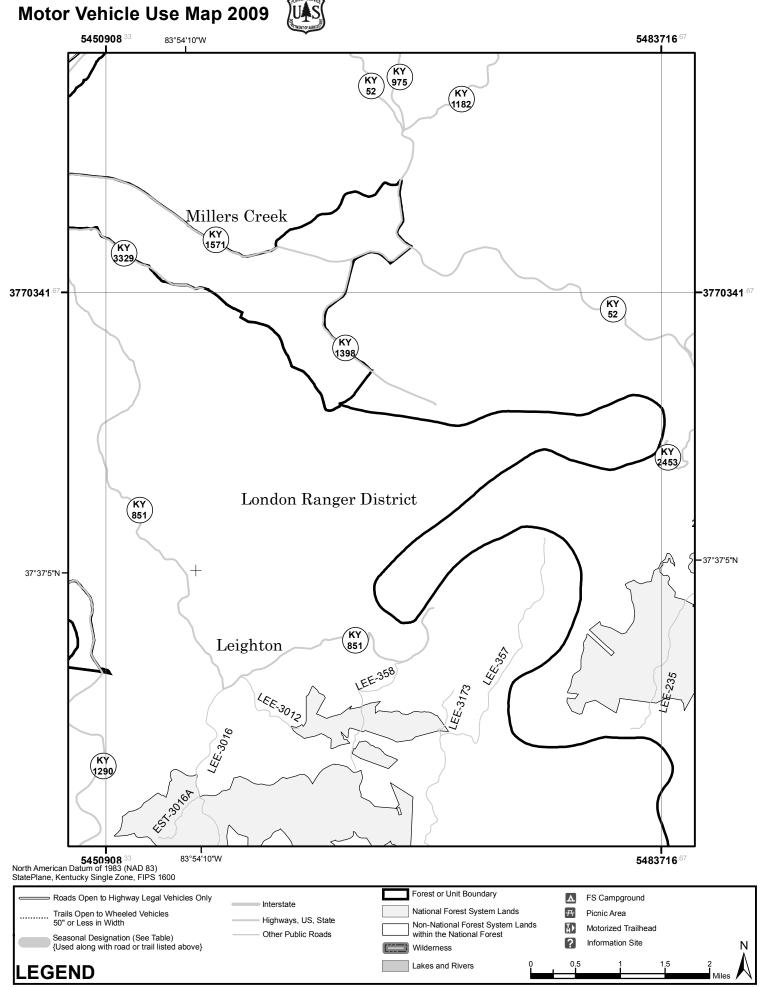
KY

2460

KY 2459







Motor Vehicle Use Map 2009



