

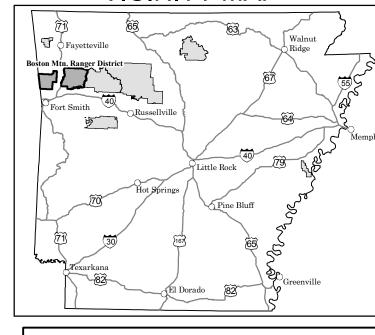
Forest Service

Boston Mtn. Ranger District

National Forests Ozark - St. Francis

Use Map Motor Vehicle





INFORMATION


SOURCES Ozark - St. Francis National Forests

605 West Main Street Russellville, AR 72801 479-964-7200 Boston Mtn. Ranger District

P.O. Box 76, 1803 N. 18th St. Ozark, AR 72949 (479) 667-2191 Ozark-St. Francis NF's website: www.aokforest.com

IN CASE OF EMERGENCY, CONTACT: Franklin County Sheriff's Department 479-667-4127 Crawford County Sheriff's Department 479-474-2261 Washington County Sheriff's Department 479-444-1850

Madison County Sheriff's Department 479-738-2320 Dial 911



LEGEND — Roads Open to Highway Legal Vehicles Only

---- Roads Open to All Vehicles Special Vehicle Designation (See Table)

Forest or Unit Boundary

□ Non-National Forest System Lands within this National Forest



PURPOSE AND CONTENTS OF THIS MAP

This map dated 06/01/2007 shows the National Forest System roads, National Forest System trails, and the areas on National Forest System lands in the Ozark-St. Francis National Forests that are designated for motor vehicle use pursuant to 36 CFR 212.51. The map also contains a list of those designated roads, trails, and areas that enumerates the types of vehicles that are allowed on each route and in each

Designation of a road, trail, or area for motor vehicle use by a particular class of vehicle under 36 CFR 212.51 should not be interpreted as encouraging or inviting use, or to imply that the road, trail or area is passable, actively maintained, or safe for travel. Motor vehicle designations include parking along designated routes and at facilities associated with designated routes when it is safe to do so and when not causing damage to National Forest System resources.

This motor vehicle use map identifies those roads, trails,

management regulation. These designations apply only to National Forest

Operating a motor vehicle on National Forest System motor vehicles can lead to the temporary or permanent

vehicle in question. Motor vehicle use, especially off-highway vehicle use,

should take care at all times to protect themselves and those under their responsibility. Much of the Ozark-St. Francis National Forests are

available. Cellular telephones do not work in many areas of the Ozark-St. Francis National Forests. Operators should take adequate food, water, first aid supplies, and other equipment appropriate for the conditions and expected

ROADS AND TRAILS AND IN DESIGNATED AREAS. Read and understand this map in its entirety. If you have

Road, trail, and area users must comply with this map, as well as all Federal, State, and local laws and regulations. Compliance with these rules is the responsibility of the user.

EXPLANATION OF LEGEND ITEMS

Roads Open to Highway Legal Vehicle Only: These roads are open only to motor vehicles licensed under State law for general operation on all public roads

Roads Open to All Vehicles:

These roads are open to all motor vehicles, including smaller off highway vehicles that may not be licensed for highway use (but not to oversize or overweight vehicles under State traffic law).

Special Vehicle Designation:

This symbol indicates that the road or trail is open to classes of vehicles other than those listed above. Refer to the Seasonal and Special Designation Table for further instructions. Seasonal Designation:

This symbol, used in conjunction with one of the other road or trail symbols, indicates that the road or trail is open only during certain portions of the year. Refer to the Seasonal and Special Designation Table for further

PROHIBITIONS

It is prohibited to possess or operate a motor vehicle on National Forest System lands on the Ozark-St. Francis National Forests other than in accordance with these designations (CFR 261.13)

Violations of 36 CFR 261.13 are subject to a fine of up to \$5,000 or imprisonment for up to 6 months or both (U.S.C. 3571(e)). This prohibition applies regardless of the presence

This map does not display nonmotorized uses, over-snow uses, or other facilities and attractions on the Ozark-St. roads, National Forest System trails, and in areas on National Francis National Forests. Obtain a forest visitor map for more complete information. Designated roads, trails and areas may also be subject to

temporary, emergency closures, and visitors must comply with signs notifying them of such restrictions. A national forest may issue an order to close a road, trail or area on a temporary basis to protect the life, health, or safety of forest visitors or the natural or cultural resources in these areas. Such a temporary and/or emergency closures are consistent with the Travel Management Rule (36 CFR 212.52(b); 36 CFR 261 subpart B).

The designation "road or trail open to all motor vehicles" does not supersede vehicle size or weight limits imposed through State traffic law.

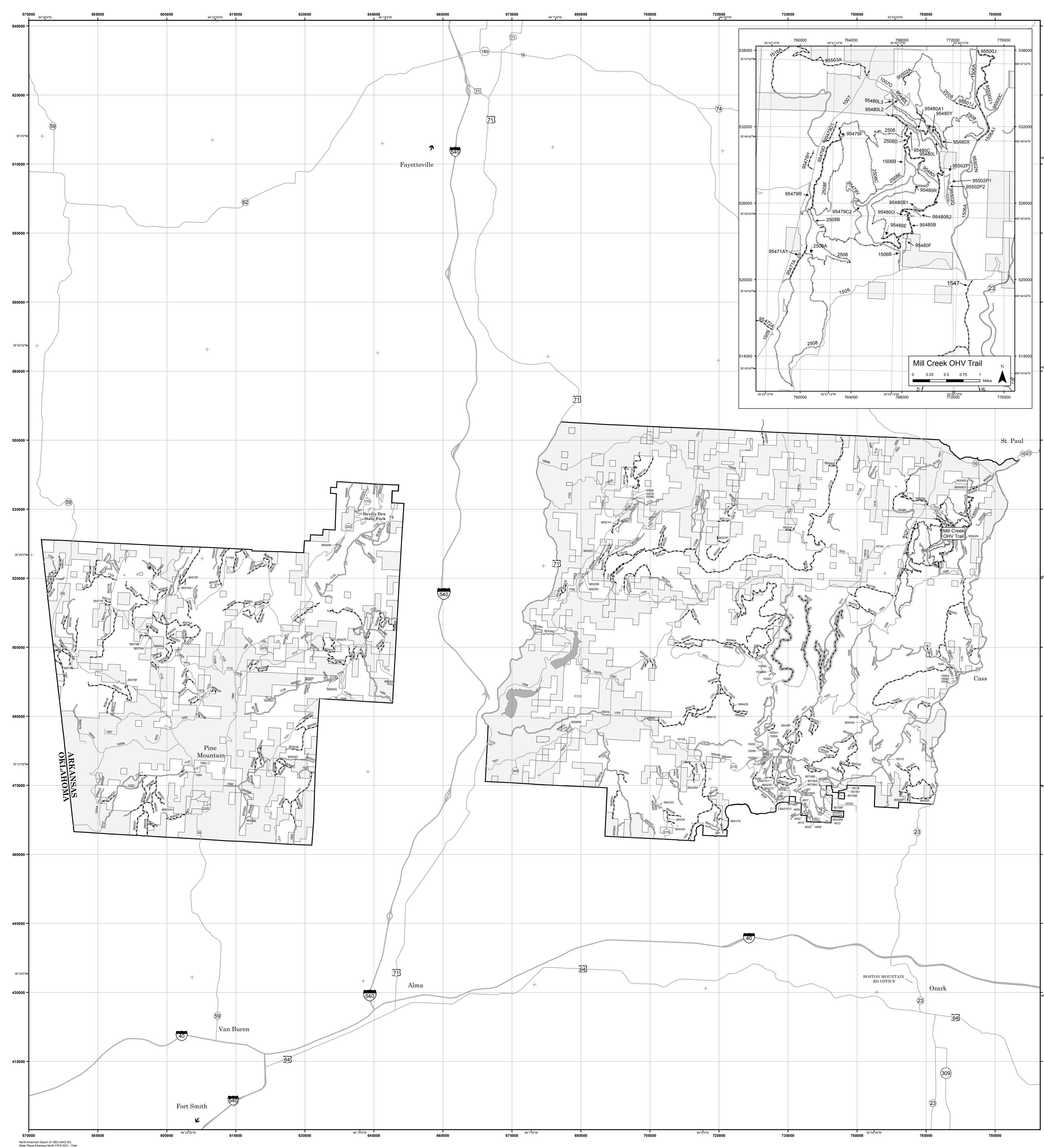




Travel and recreate with minimum impact. Respect the environment and the rights of Educate yourself plan and prepare before you Allow for future use of the outdoors by leaving it better than you found it. Discover the rewards of responsible recreation. For more information on Tread Lightly!, go to www.treadlightly.org or call 1-800-966-9900.

The U.S. Department of Agriculture (USDA) prohibits discrimination in all its programs and activities on the basis of race, color, national origin, age, disability, and where applicable, sex, marital status, familial status, parental status, religion, sexual orientation, genetic information, political beliefs, reprisal, or because all or part of an individual's income is derived from any public assistance program. (Not all prohibited bases apply to all programs.) Persons with disabilities who require alternative means for communication of program information (Braille, large print, audiotape, etc.) should contact USDA's TARGET Center at (202) 720-2600 (voice and TDD). To file a compliant of discrimination, write to USDA, Director, Office of Civil Rights, 1400 Independence Avenue, S.W., Washington, D.C. 20250-9410, or call (800) 795-3272 (voice) or (202) 720-6382 (TDD). USDA is an equal opportunity provider and

ute Number	Legend	Special Vehicle Designation	Dates Allowed
1505A	Roads open to highway legal vehicles only, with Seasonal Designation	Seasonal Designation	04/01-11/30
1505A1	Roads open to highway legal vehicles only, with Seasonal Designation	Seasonal Designation	04/01-11/30
95435B	Roads open to all Vehicles, with Seasonal Designation	Seasonal Designation	06/ 01- 03/ 31
95436A	Roads open to all Vehicles, with Seasonal Designation	Seasonal Designation	06/ 01- 03/ 31
95436C	Roads open to all Vehicles, with Seasonal Designation	Seasonal Designation	06/ 01- 03/ 31
95437B	Roads open to all Vehicles, with Seasonal Designation	Seasonal Designation	06/ 01- 03/ 31
95473A	Roads open to all Vehicles, with Seasonal Designation	Seasonal Designation	06/ 01- 03/ 31
954731	Roads open to all Vehicles, with Seasonal Designation	Seasonal Designation	06/ 01- 03/ 31
95435A	Roads open to all Vehicles, with Seasonal Designation	Seasonal Designation	06/01-03/31
1776	Roads open to all Vehicles, with Seasonal Designation	All Highway Legal Vehicles	06/01-03/31
2508	Special Vehicle Designation	ATV 50 Inches Wide or Less	Year-round
2508A	Special Vehicle Designation	ATV 50 Inches Wide or Less	Year-round
2508B	Special Vehicle Designation	ATV 50 Inches Wide or Less	Year-round
2508C	Special Vehicle Designation	ATV 50 Inches Wide or Less	Year-round
2508D	Special Vehicle Designation	ATV 50 Inches Wide or Less	Year-round
2508E	Special Vehicle Designation	ATV 50 Inches Wide or Less	Year-round
2508F	Special Vehicle Designation	ATV 50 Inches Wide or Less	Year-round
95502A	Special Vehicle Designation	Passenger Vehicles, All Non- Highway Legal Vehicles	Year-round





Seasonal Designation (See Table) {Use along with road and trail symbols listed above}

Interstate Other Public Roads

Lakes

within the State. area and any seasonal restrictions that apply on those routes and in those areas.

Seasonal weather conditions and natural events may render designated routes and trails impassable for extended periods. Designated areas may contain dangerous or impassable terrain. Many designated roads and trails may be passable only by high-clearance vehicles or four-wheel drive vehicles. Maintenance of designated roads and trails will depend on available resources, and many may receive little maintenance.

and areas designated for the motor vehicle use under 36 CFR 212.51 for the purpose of enforcing the prohibition at 36 CFR 261.13. This is a limited purpose. The other public roads are shown for information and navigation purposes only and are

not subject to designation under the Forest Service travel System roads, National Forest System trails, and areas

on National Forest System lands. **OPERATOR RESPONSIBILITIES**

Forest System lands carries a greater responsibility than operating that vehicle in a city or other developed setting. Not only must the motor vehicle operators know and follow all applicable traffic laws, but they need to show concern for the environment as well as other forest users. The misuse of closure of any designated road, trail, or area. Operators of motor vehicles are subject to State traffic law, including State requirements for licensing, registration, and operation of the

involves inherent risks that may cause property damage, serious injury, and possibly death to participants. Riders should drive cautiously and anticipate rough surfaces and features, such as snow, mud, vegetation, and water crossings common to remote driving conditions. Participants voluntarily assume full responsibility for these damages, risks, and dangers. Motor vehicle operators

remote, and medical assistance may not be readily

ALWAYS REMEMBER TO RESPECT PRIVATE LAND! PROTECT YOUR PRIVILEGE. STAY ON DESIGNATED

questions, please contact the Ozark-St. Francis National Forests for clarification.