Summary of Water Supply Conditions as of 01/31/07

(Click on hyperlinks to view information graphically.)

Precipitation averages 8.98 inches for January on the Northern Sierra Eight Station Index. This month, 1.55 inches were recorded, which is approximately 17 percent of the monthly average. The Snow Pack in the Northern and Central Sierra is 30 and 25 percent of the April 1st average, but 48 and 40 percent of the average to date, respectively.

Reservoir Storage is above the 15-year averages for all facilities, except for San Luis, which is at 96 percent and Folsom at 93 percent.

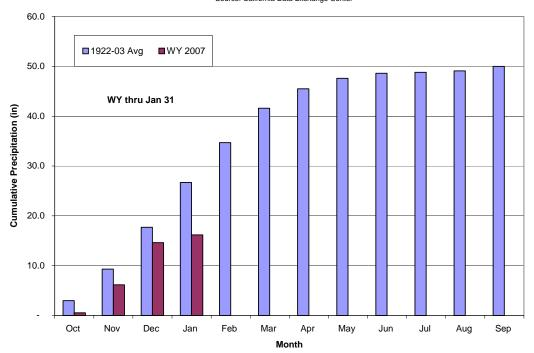
River Releases are above their 15-year medians for the Trinity and Stanislaus Rivers, equal for the Sacramento and below for the American.

Water Supply Forecasts for the Sacramento River Index, Water Year 2007 were updated January 9th based upon January 1st conditions. For the 50 percent exceedence or most likely scenario, the forecast was 15.8, corresponding to an "Above Normal" year while the 90 percent exceedence or "Dry" forecast was for 10.6 corresponding to "Dry."

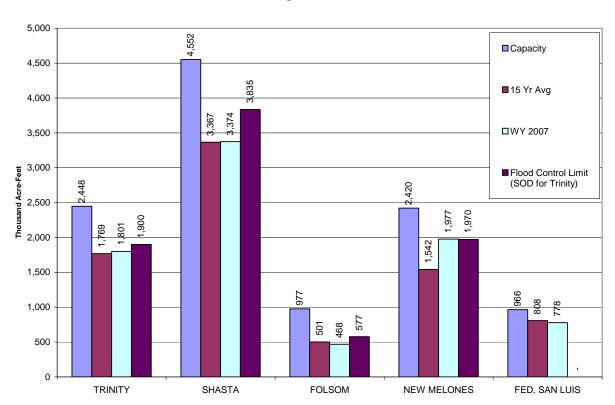
			01/31/07	12/31/06	Change
8 Station Index	(% of WY Avg to Date)		32%	29%	3%
Snow Pack -		North	30%	26%	4%
(Percent of April 1 Average) Central		25%	21%	4%	
			01/31/07	12/31/06	Change
River Releases -	Trinity		301	309	(8)
(Mean Daily cfs)	Sacramento		4,983	5,564	(581)
	American		1,674	1,993	(319)
	Stanislaus		876	1,213	(337)
			01/31/07	12/31/06	Change
Reservoir Storage -	Trinity		1,801	1,786	15
(Thousand AF)	Shasta		3,374	3,335	39
	Folsom		468	482	(14)
	New Melones		1,977	1,992	(15)
	Federal San Luis		778	669	109
			01/31/07	12/31/06	Change
Reservoir Inflow -	Trinity		193	136	57
(WY to Date in TAF)	Shasta		1,354	1,038	316
	Folsom		383	270	113
	New Melones		197	144	53
			01/31/07	12/31/06	Change
Precipitation	Trinity at Fish Hatchery		13.03	12.25	0.78
(accumulated in.)	Sacramento at Shasta Da	am	20.04	18.89	1.15
	American at Blue Canyon	1	23.50	20.66	2.84
	Stanislaus at New Melone	es	8.26	6.86	1.40

Northern Sierra Eight Station Index Mt Shasta City, Shasta Dam, Mineral, Brush Creek RS Quincy, Sierraville RS, Pacific House, Blue Canyon

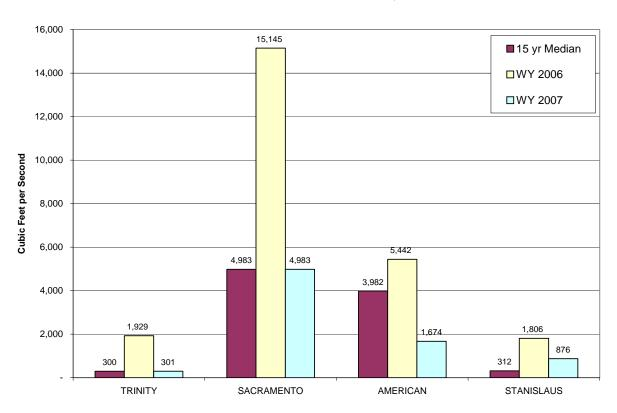
Source: California Data Exchange Center



Reservoir Storage as of JANUARY 31, 2007



River Releases as of JANUARY 31, 2007



WY 2007
SACRAMENTO RIVER UNIMPAIRED RUNOFF
(SACRAMENTO RIVER INDEX)

