Summary of Water Supply Conditions as of 12/31/06

(Click on hyperlinks to view information graphically.)

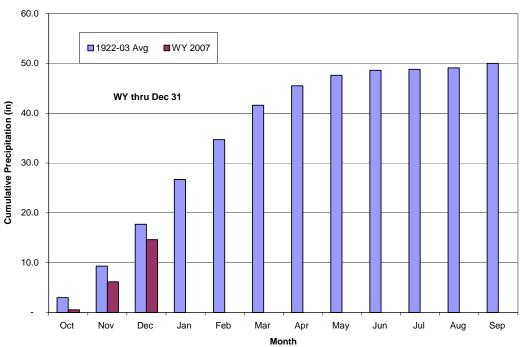
Precipitation averages 8.84 inches for December on the Northern Sierra Eight Station Index. This month, 8.49 inches were recorded, which is approximately 96 percent of the monthly average. The Snow Pack in the Northern and Central Sierra is 26 and 21 percent of the April 1st average, but 72 and 58 percent of the average to date, respectively.

Reservoir Storage is above the 15-year averages for all facilities, except for San Luis, which is at 96 percent.

<u>River_Releases</u> are above their 15-year medians for all four rivers.

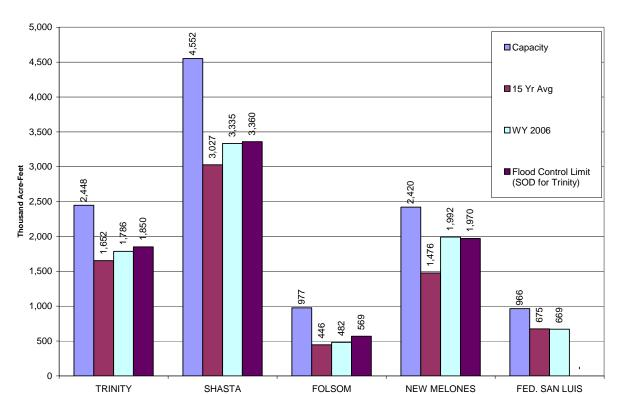
Water Supply Forecasts for the Sacramento River Index, Water Year 2007 were updated December 8th based upon December 1st conditions. For the 50 percent exceedence or most likely scenario, the forecast was 16.0, corresponding to an "Above Normal" year while the 90 percent exceedence or "Dry" forecast was for 9.6 corresponding to "Critical."

| | | [| 12/31/06 | 11/30/06 | Change |
|------------------------|--------------------------|---------|----------|----------|--------|
| 8 Station Index | (% of WY Avg to Date) | | 29% | 12% | 17% |
| Snow Pack - | | North | 26% | 0% | 26% |
| (Percent of April 1 Av | verage) | Central | 21% | 0% | 21% |
| | | | 12/31/06 | 11/30/06 | Change |
| River Releases - | Trinity | | 309 | 312 | (3) |
| (Mean Daily cfs) | Sacramento | | 5,564 | 5,493 | 71 |
| | American | | 1,993 | 1,998 | (5) |
| | Stanislaus | | 1,213 | 610 | 603 |
| | | | 12/31/06 | 11/30/06 | Change |
| Reservoir Storage - | Trinity | | 1,786 | 1,749 | 37 |
| (Thousand AF) | Shasta | | 3,335 | 3,127 | 208 |
| | Folsom | | 482 | 488 | (6) |
| | New Melones | | 1,992 | 1,994 | (2) |
| | Federal San Luis | | 669 | 564 | 105 |
| | | | 12/31/06 | 11/30/06 | Change |
| Reservoir Inflow - | Trinity | | 136 | 42 | 94 |
| (WY to Date in TAF) | Shasta | | 1,038 | 552 | 486 |
| | Folsom | | 270 | 138 | 132 |
| | New Melones | | 144 | 88 | 56 |
| | | | 12/31/06 | 11/30/06 | Change |
| Precipitation | Trinity at Fish Hatchery | | 12.25 | 5.73 | 6.52 |
| (accumulated in.) | Sacramento at Shasta D | Dam | 18.89 | 7.37 | 11.52 |
| | American at Blue Canyo | n | 20.66 | 9.42 | 11.24 |
| | Stanislaus at New Melor | nes | 6.86 | 2.31 | 4.55 |



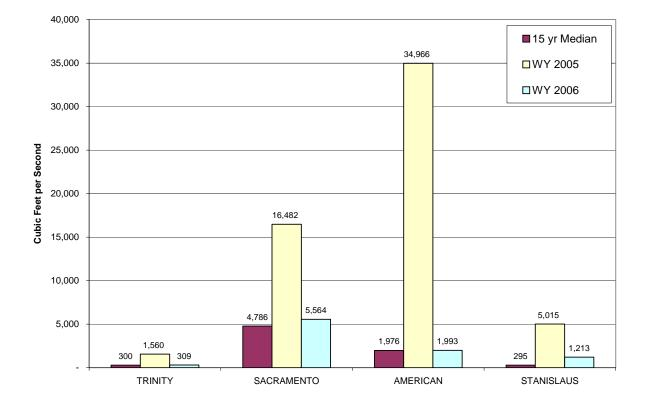
Northern Sierra Eight Station Index Mt Shasta City, Shasta Dam, Mineral, Brush Creek RS Quincy, Sierraville RS, Pacific House, Blue Canyon

Source: California Data Exchange Center

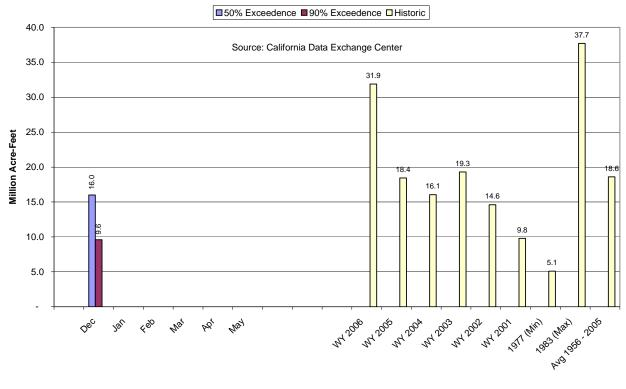


Reservoir Storage as of DECEMBER 31, 2006

Return to Summary



River Releases as of DECEMBER 31, 2006



WY 2007 SACRAMENTO RIVER UNIMPAIRED RUNOFF (SACRAMENTO RIVER INDEX)