
United States Department of Agriculture COLORADO Service Forest

America's Great Outdoors



Ranger District San Carlos **National Forest** San Isabel

Motor Vehicle Use Map

PURPOSE AND CONTENTS OF THIS MAP

This map dated 09/16/2008 shows the National Forest System roads, National Forest System trails, and the areas on National Forest System lands in the San Carlos Ranger District that are designated for motor vehicle use pursuant to 36 CFR 212.51. The map also contains a list of those designated roads, trails, and areas that enumerates the types of vehicles that are allowed on each route and in each area and any seasonal restrictions that apply on those routes and in those areas.

Designation of a road, trail, or area for motor vehicle use by a particular class of vehicle under 36 CFR 212.51 should not be interpreted as encouraging or inviting use, or to imply that the road, trail or area is passable, actively maintained, or safe for travel. Motor vehicle designations include parking along designated routes and at facilities associated with designated routes when it is safe to do so and when not causing damage to National Forest System resources. Seasonal weather conditions and natural events may render designated routes and trails impassable for extended periods. Designated areas may contain dangerous or impassable terrain. Many designated roads and trails may be passable only by highclearance vehicles or four-wheel drive vehicles. Maintenance of designated roads and trails will depend on available resources, and many may receive little

This motor vehicle use map identifies those roads, trails, and areas designated for the motor vehicle use under 36 CFR 212.51 for the purpose of enforcing the prohibition at 36 CFR 261.13. This is a limited purpose. The other public roads are shown for information and navigation purposes only and are not subject to designation under the Forest Service travel

These designations apply only to National Forest System roads, National Forest System trails, and areas on National Forest System lands.

management regulation.

OPERATOR RESPONSIBILITIES

Operating a motor vehicle on National Forest System roads, National Forest System trails, and in areas on National Forest System lands carries a greater responsibility than operating that vehicle in a city or other developed setting. Not only must the motor vehicle operators know and follow all applicable traffic laws, but they need to show concern for the environment as well as other forest users. The misuse of motor vehicles can lead to the temporary or permanent closure of any designated road, trail, or area. Operators of motor vehicles are subject to State traffic law, including State requirements for licensing, registration, and operation of the vehicle in

Motor vehicle use, especially off-highway vehicle use, involves inherent risks that may cause property damage, serious injury, and possibly death to participants. Riders should drive cautiously and anticipate rough surfaces and features, such as snow, mud, vegetation, and water crossings common to remote driving conditions. Participants voluntarily assume full responsibility for these damages, risks, and dangers. Motor vehicle operators should take care at all times to protect themselves and those under their responsibility.

Much of the San Carlos Ranger District is remote, and medical assistance may not be readily available. Cellular telephones do not work in many areas of the San Carlos Ranger District. Operators should take adequate food, water, first aid supplies, and other equipment appropriate for the conditions and expected

ALWAYS REMEMBER TO RESPECT PRIVATE LAND! PROTECT YOUR PRIVILEGE. STAY ON DESIGNATED ROADS AND TRAILS AND IN DESIGNATED AREAS.

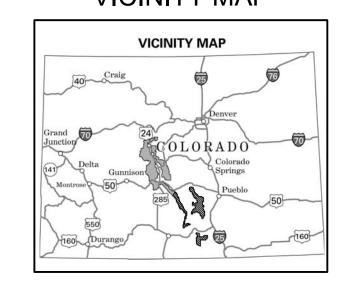
Read and understand this map in its entirety. If you have questions, please contact the San Carlos Ranger District for clarification.

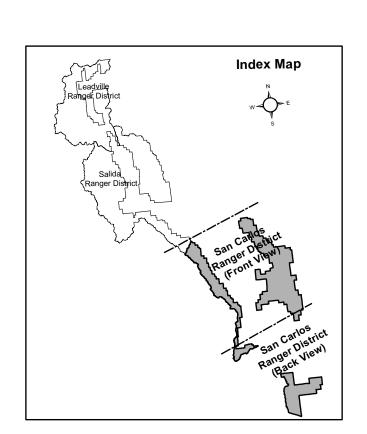
Road, trail, and area users must comply with this

map, as well as all Federal, State, and local laws and

regulations. Compliance with these rules is the

VICINITY MAP





LEGEND ——Roads Open to Highway Legal Vehicles Only Roads Open to All Vehicles ---- Trails Open to Vehicles 50" or Less in Width ······ Trails Open to Motorcycles Only Seasonal Designation (See Table) Other Public Roads Motorized Trail Access Forest or Unit Boundary Non-National Forest System Lands within this National Forest Wilderness

Information Sources

San Carlos Ranger District 3028 East Main Street Canon City, CO 81212 (719) 269-8500

Forest Supervisor Pike and San Isable National Forests Cimarron and Comanche National Grasslands 2840 Kachina Drive Pueblo, CO 81008 (719) 553-1400

In case of Emergency: Dial 911 San Carlos Ranger District Website www.fs.fed.us/r2/psicc/sanc/

Travel and recreate with minimum Respect the environment and the rights of others. Educate yourself plan and prepare before you go. Allow for future use of the outdoors by

leaving it better than you found it.

recreation.

800-966-9900.

Discover the rewards of responsible

For more information on Tread Lightly!, go to www.treadlightly.org or call 1-

The U.S. Department of Agriculture (USDA) prohibits discrimination in all its programs and activities on the basis of race, color, national origin, age, disability, and where applicable, sex, marital status, familial status, parental status, religion, sexual orientation, genetic information, political beliefs, reprisal, or because all or part of an individual's income is derived from any public assistance program. (Not all prohibited bases apply to all programs.) Persons with disabilities who require alternative means for communication of program information (Braille, large print, audiotape, etc.) should contact USDA's TARGET Center at (202) 720-2600 (voice and TDD). To file a compliant of discrimination, write to USDA, Director, Office of Civil Rights, 1400

Independence Avenue, S.W.,

6382 (TDD). USDA is an equal

opportunity provider and employer.

Washington, D.C. 20250-9410, or call

(800) 795-3272 (voice) or (202) 720-

It is prohibited to possess or operate a motor vehicle on National Forest System lands on the San Carlos

Violations of 36 CFR 261.13 are subject to a fine of up to \$5,000 or imprisonment for up to 6 months or both (18 U.S.C. 3571(e)). This prohibition applies regardless of the presence or absence of signs.

This map does not display nonmotorized uses, oversnow uses, or other facilities and attractions on the San Carlos Ranger District. Obtain a forest visitor map for more complete information.

Designated roads, trails and areas may also be subject to temporary, emergency closures, and visitors must comply with signs notifying them of such restrictions. A national forest may issue an order to close a road, trail or area on a temporary basis to protect the life, health, or safety of forest visitors or the natural or cultural resources in these areas. Such a temporary and/or emergency closures are consistent with the Travel Management Rule (36 CFR 212.52(b); 36 CFR 261

The designation "road or trail open to all motor

responsibility of the user.

EXPLANATION OF LEGEND

Roads Open to Highway Legal Vehicles Only: These roads are open only to motor vehicles licensed under State law for general operation on all public roads within the

Roads Open to All Vehicles: ____ These roads are open to all motor vehicles, including smaller off highway vehicles that may not be licensed for highway use (but not to oversize or overweight vehicles under State

Trails Open to Vehicles 50" or Less in Width: _____ These trails are open only to motor vehicles less than 50 inches in width at the widest point on the vehicle.

Trails Open to Motorcycles Only: These trails are open only to motorcycles. Sidecars are not

Seasonal Designation: This symbol, used in conjunction with one of the other

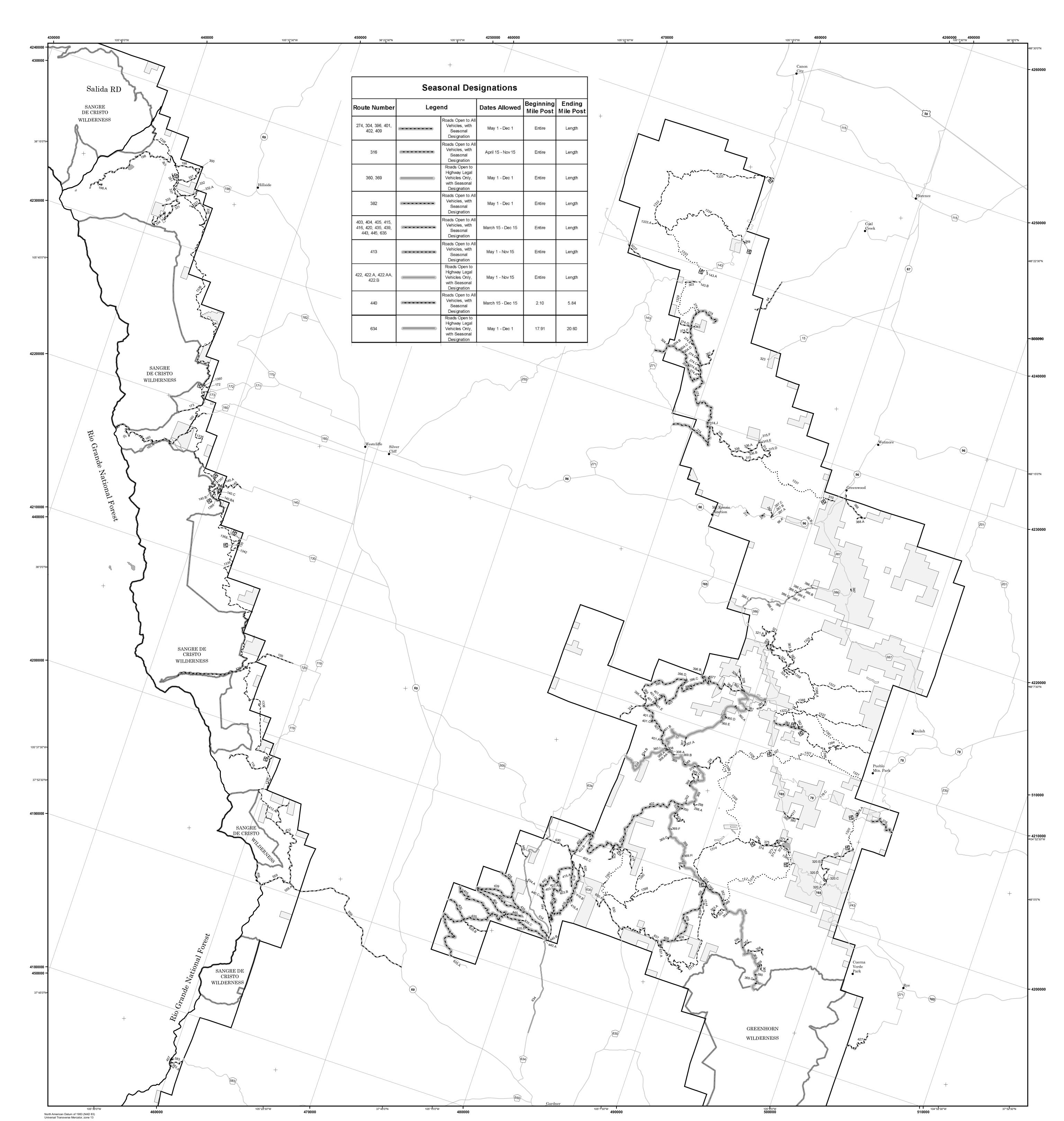
road or trail symbols, indicates that the road or trail is open only during certain portions of the year. Refer to the Seasonal Designation Table for further instructions.

Motorized Trail Access:

This symbol indicates a trail head for access to a motorized route. Not all motorized routes have trail heads and those that do may range from primitive to developed.

PROHIBITIONS

Ranger District other than in accordance with these designations (36 CFR 261.13)



subpart B).