
United States Department of Agriculture Forest Ms Service

America's Great Outdoors

COLORADO



Leadville **National Forest** San Isabel Use Map |Motor Vehicle

Ranger District

PURPOSE AND CONTENTS OF THIS MAP

This map dated 09/16/2008 shows the National Forest System roads, National Forest System trails, and the areas on National Forest System lands in the Leadville Ranger District that are designated for motor vehicle use pursuant to 36 CFR 212.51. The map also contains a list of those designated roads, trails, and areas that enumerates the types of vehicles that are allowed on each route and in each area and any seasonal restrictions that apply on those routes and in those areas.

Designation of a road, trail, or area for motor vehicle use by a particular class of vehicle under 36 CFR 212.51 should not be interpreted as encouraging or inviting use, or to imply that the road, trail or area is passable, actively maintained, or safe for travel. Motor vehicle designations include parking along designated routes and at facilities associated with designated routes when it is safe to do so and when not causing damage to National Forest System resources. Seasonal weather conditions and natural events may render designated routes and trails impassable for extended periods. Designated areas may contain dangerous or impassable terrain. Many designated roads and trails may be passable only by highclearance vehicles or four-wheel drive vehicles. Maintenance of designated roads and trails will depend on available resources, and many may receive little maintenance.

This motor vehicle use map identifies those roads, trails, and areas designated for the motor vehicle use under 36 CFR 212.51 for the purpose of enforcing the prohibition at 36 CFR 261.13. This is a limited purpose. The other public roads are shown for information and navigation purposes only and are not subject to designation under the Forest Service travel management regulation.

These designations apply only to National Forest System roads, National Forest System trails, and areas on National Forest System lands.

OPERATOR RESPONSIBILITIES

Operating a motor vehicle on National Forest System roads, National Forest System trails, and in areas on National Forest System lands carries a greater responsibility than operating that vehicle in a city or other developed setting. Not only must the motor vehicle operators know and follow all applicable traffic laws, but they need to show concern for the environment as well as other forest users. The misuse of motor vehicles can lead to the temporary or permanent closure of any designated road, trail, or area. Operators of motor vehicles are subject to State traffic law, including State requirements for licensing, registration, and operation of the vehicle in

Motor vehicle use, especially off-highway vehicle use, involves inherent risks that may cause property damage, serious injury, and possibly death to participants. Riders should drive cautiously and anticipate rough surfaces and features, such as snow, mud, vegetation, and water crossings common to remote driving conditions. Participants voluntarily assume full responsibility for these damages, risks, and dangers. Motor vehicle operators should take care at all times to protect themselves and those under their responsibility.

question.

Much of the Leadville Ranger District is remote, and medical assistance may not be readily available. Cellular telephones do not work in many areas of the Leadville Ranger District. Operators should take adequate food, water, first aid supplies, and other equipment

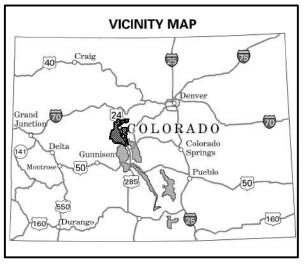
ALWAYS REMEMBER TO RESPECT PRIVATE LAND! PROTECT YOUR PRIVILEGE. STAY ON DESIGNATED ROADS AND TRAILS AND IN DESIGNATED AREAS.

appropriate for the conditions and expected weather.

Read and understand this map in its entirety. If you have questions, please contact the Leadville Ranger District for clarification.

Road, trail, and area users must comply with this map, as well as all Federal, State, and local laws and regulations. Compliance with these rules is the responsibility of the user.

VICINITY MAP



Information Sources

Leadville Ranger District 810 Front Street Leadville, CO 80461 (719) 486-0749

Forest Supervisor Pike and San Isabel National **Forests** Cimarron and Comanche National Grasslands 2840 Kachina Drive Pueblo, CO 81008

In case of Emergency: Dial 911

(719) 553-1400

Leadville Ranger District Website: www.fs.fed.us/r2/psicc/leadville/

LEGEND	
Roads Open to All Vehicles	
Seasonal Designation (See Table)	
—— Other Public Roads	
Forest or Unit Boundary	
Non-National Forest System Lands within this National Forest	N
Wilderness	

PROHIBITIONS

It is prohibited to possess or operate a motor vehicle on National Forest System lands on the Leadville designations (36 CFR 261.13)

Violations of 36 CFR 261.13 are subject to a fine of up to \$5,000 or imprisonment for up to 6 months or both (18 U.S.C. 3571(e)). This prohibition applies regardless of the presence

This map does not display nonmotorized uses, over-snow uses, or other facilities and attractions on the Leadville Ranger District. Obtain a forest visitor map for more complete

or absence of signs.

information.

Designated roads, trails and areas may also be subject to temporary, emergency closures, and visitors must comply with signs notifying them of such restrictions. A national forest may issue an order to close a road, trail or area on a temporary basis to protect the life, health, or safety of forest visitors or the natural or cultural resources in these areas. Such a temporary and/or emergency closures are consistent with the Travel Management Rule (36 CFR 212.52(b); 36 CFR 261 subpart B).

The designation "road or trail open to all motor vehicles" does not supersede vehicle size or weight limits imposed through State traffic law.

EXPLANATION OF LEGEND ITEMS

Lakes

Roads Open to All Vehicles:

These roads are open to all motor vehicles, including smaller off highway vehicles that may not be licensed for highway use (but not to oversize or overweight vehicles under State traffic

Seasonal Designation:

Table for further instructions.

This symbol, used in conjunction with one of the other road or trail symbols, indicates that the road or trail is open only during certain portions of the year. Refer to the Seasonal Designation





Travel and recreate with minimum impact. Respect the environment and the rights of others.

Educate yourself plan and prepare before Allow for future use of the outdoors by leaving it better than you found it. Discover the rewards of responsible

recreation. For more information on Tread Lightly!, go to www.treadlightly.org or call 1-800-

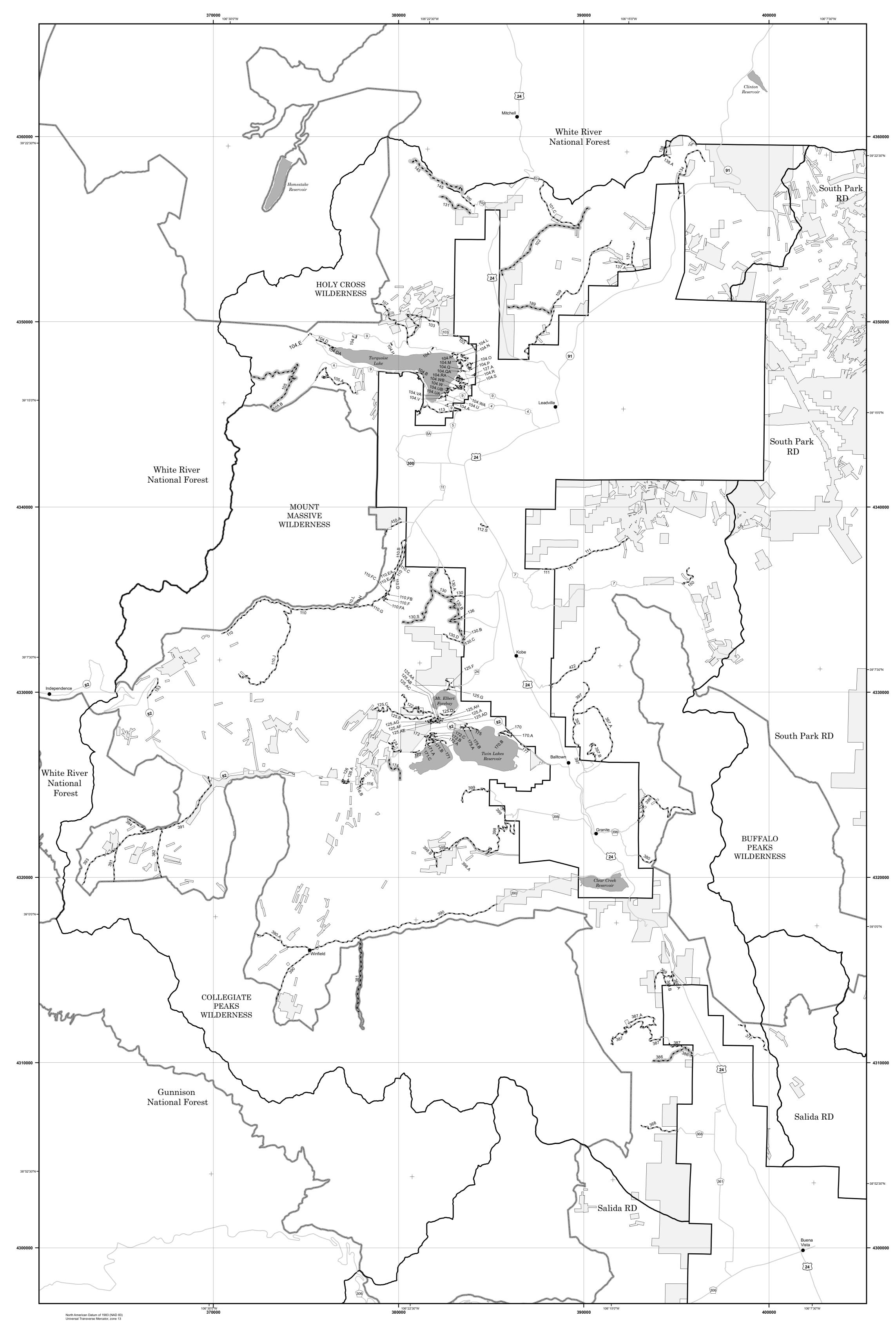
The U.S. Department of Agriculture
(USDA) prohibits discrimination in all
its programs and activities on the
basis of race, color, national origin,
age, disability, and where applicable,
sex, marital status, familial status,
parental status, religion, sexual
orientation, genetic information,
political beliefs, reprisal, or because
all or part of an individual's income is
derived from any public assistance

derived from any public assistance program. (Not all prohibited bases apply to all programs.) Persons with

disabilities who require alternative means for communication of program information (Braille, large print, audiotape, etc.) should contact USDA's TARGET Center at (202) 720-2600 (voice and TDD). To file a compliant of discrimination, write to USDA, Director, Office of Civil Rights, 1400 Independence Avenue, S.W., Washington, D.C. 20250-9410, or call

(800) 795-3272 (voice) or (202) 720-6382 (TDD). USDA is an equal opportunity provider and employer.

Seasonal Designations Dates Allowed Beginning Ending Mile Post Mile Post Route Number All Vehicles, 102 with Seasonal Designation All Vehicles, ____ All Vehicles, ____ 1.65 with Seasonal All Vehicles, 130.B June 1 - December 1 Entire Length with Seasonal Designation Roads Open to 130.C 0.00 0.17 ----Designation Roads Open to All Vehicles, 0.00 130.S ----with Seasonal Designation Roads Open to All Vehicles, 131 with Seasonal 1.16 _____ June 1 - December 1 with Seasonal All Vehicles, ____ July 2 - March 31 **Entire** Length with Seasonal Designation Roads Open to All Vehicles, 0.00 June 1 - December 1 ____ with Seasonal Designation All Vehicles, 174 Entire Length ~~~~ with Seasonal Designation Roads Open to All Vehicles, **Entire** Length ----with Seasonal All Vehicles, 0.80 3.75 June 15 - March 15 ____ with Seasonal



FS-873-0212