

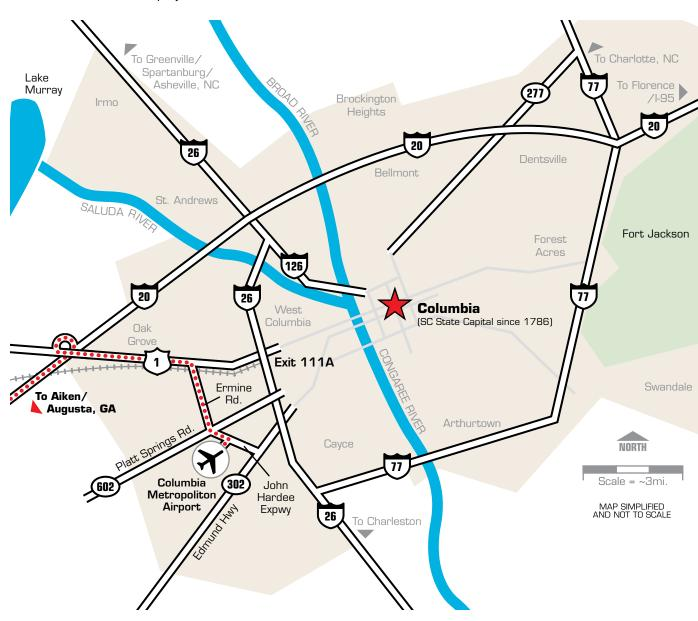


## **Directions and Maps**

#### From Columbia to SRS/SRNL

- From Columbia, take I-20 West to Aiken Exit 22 (see Aiken map and directions).
- From Columbia Metropolitan Airport to SRS/SRNL
- Exiting Columbia Metropolitan Airport, turn left onto John Hardee Expwy., following signs to Lexington and I-20.
- After the traffic light at Platt Springs Rd./Hwy. 602, John Hardee Expwy. becomes Ermine Rd.

- Continue north on Ermine Rd for about 1.5 miles.
- Ermine Rd. dead ends into Hwy 1/Augusta Rd. just after a railroad crossing.
- Make a left onto Hwy 1/Augusta Rd. and follow west to I-20 West, about 3.5 miles.
- Cross over I-20, make a right onto the I-20 West on-ramp, following the signs for Augusta and Aiken.
- Continue west on I-20 for approximately 35 miles.
- Take the first Aiken exit, Exit 22 (see Aiken map and directions).



08N00024-03







### **Directions and Maps**

#### From I-20 West to: SRS, SRNL, the Center for Hydrogen Research (CHR), and the Aiken County Technology Laboratory (ACTL)

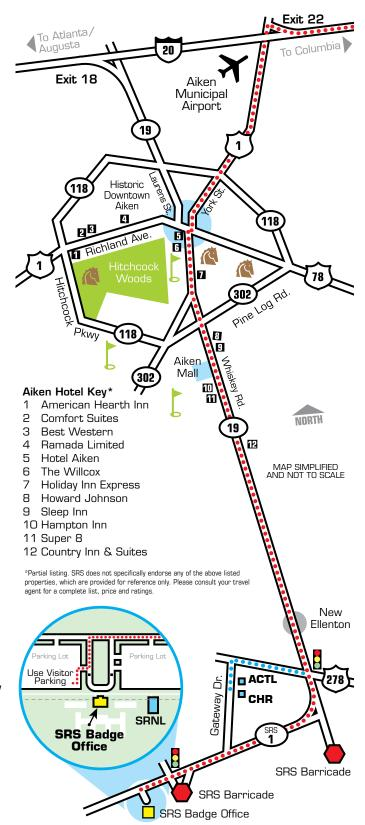
- After exiting I-20 West (Exit 22), make a left onto Hwy. 1 South and follow about 8 miles. Once in Aiken, Hwy. 1 becomes York St.
- At the intersection of Richland Ave. and York St., make a right onto Richland Ave. and then a left at the next light onto Chesterfield St. Use caution, the parkways in this area can be confusing. This area is also downtown historic Aiken - shops, restaurants, and hotels are available throughout this area.
- Follow Chesterfield St. south (3 blocks).
- Just past Colleton Ave., keep to the left. This road becomes Whiskey Rd./Hwy 19 near the intersection of South Boundary.
- Continue south on Whiskey Rd., Applebee's and Holiday Inn Express will be to your left in about 3.5 miles.
- Continuing south for another 1.5 miles will put you at the intersection of Whiskey Rd. and Pine Log Rd. You are now on the south side of Aiken; hotels and restaurants are available throughout this area.
- Continue south for an additional 10 miles, through New Ellenton, to the intersection of Whiskey Rd./ Hwy 19 and Hwy 278.

For CHR and ACTL; make a right turn onto Hwy 278 at the light and travel approximately 2 miles.

- Turn left onto Gateway Drive, which will be marked with a sign for the Savannah River Research Campus.
- ACTL is on the left in 0.3 miles, CHR in 0.4 miles.
- In most cases, you must make arrangements with your SRS/SRNL host for access to either ACTL or CHR.

For SRS/SRNL; continue south on Whiskey Rd./Hwy 19, crossing the Hwy 278. Get into the right lane and bear right onto SRS Road 1 for 5 miles.

- SRS/SRNL parking lots are on the left side of SRS Road 1, shortly after the traffic signal at Green Pond Rd.
- In most cases, you must make arrangements with your host in advance and visit the Badge Office for access to SRS or SRNL.

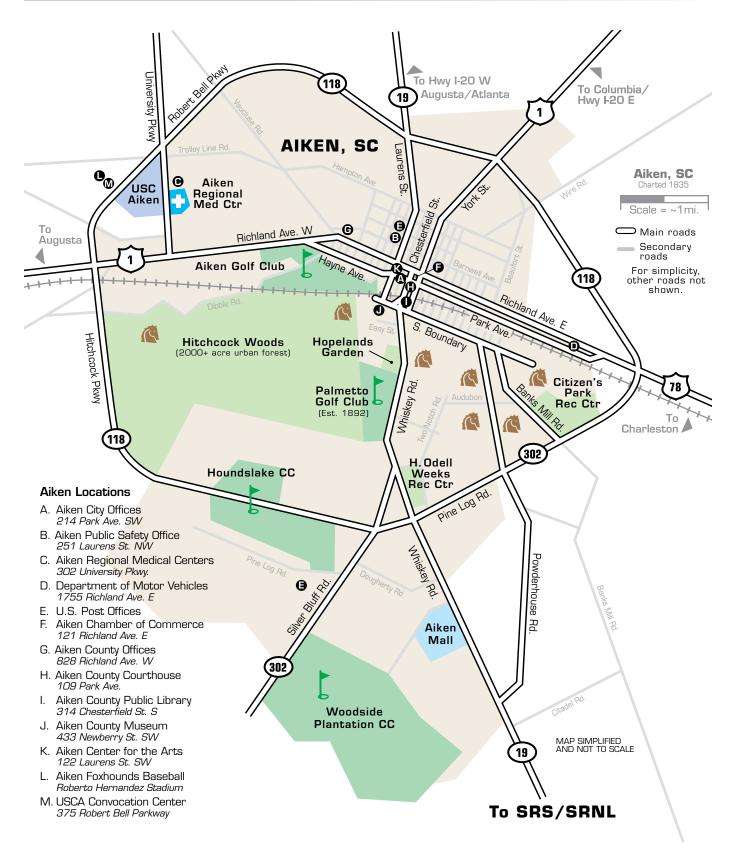








# **Directions and Maps**



08N00024-03