

Ohio Coastal Management Program

Ohio Department of Natural Resources
Office of Coastal Management

2008 Great Lakes Regional Meeting
Ohio Program Update
September 23, 2008

105 W. Shoreline Drive Sandusky, Ohio 44870 Phone: 419-626-7980

coastal@dnr.state.oh.us
www.ohiodnr.com/coastal



Lake Erie is the...

shallowest

warmest

most biologically diverse

most productive

southernmost

... of the five Great Lakes

Lake Erie is the ...

...smallest Great Lake by volume.



Lake Erie has...


...the shortest retention time of the Great Lakes -- 2.6 years.

...an average depth of only 62 feet, allowing the lake to warm rapidly in the spring and summer and frequently freeze in winter.





... 312 miles long, extending from Toledo in the Western Basin to Conneaut in the Central Basin.





Working with local governments to make effective land use decisions

Watershed Planning

Hazard Planning

Community and Recreational Access Planning



Coastal Management Grants

Grant Recipients

All grants awarded by the Ohio Coastal Management Program are featured in:

- Ohio Costal Management Program Grants 98-07
- Select "Grants" at <u>www.ohiodnr.com/coastal</u> then download the grants booklet.
- Total Dollars Awarded: \$34,846,493 in eight categories:

Category Distribution of Grant Award Dollars 1998-2007

•Acquisition	\$ 4,485,108	13 %
•Construction	\$ 558,07	41.6 %
•Education	\$ 1,777,87	15.1 %
•Planning	\$ 3,752,766	11 %
•Watershed Plans	\$ 2,330,140	6.7 %
•Research/Monitoring	\$ 1,224,614	3.5 %
•Restoration	\$ 551,182	1.6 %
•CELCP	\$20,166,738	58 %





2008 Coastal Management Assistant Grants

- Old Woman Creek and Huron River Watershed Investigation
 \$42,957 of \$87,329- Erie County Health Department
- Nautical Archaeology Workshop and Shipwreck Survey
 \$20,000 of \$41,625- Great Lakes Historical Society
- Elyria Greenway and Train Comprehensive Plan
 \$19,000 of \$38,000- City of Elyria
- Chagrin River's Anchor Island Protection Project
 \$110,000 of \$220,000- City of Eastlake Port Authority
- Meadowbrook Marsh Public Access Trail and Boardwalk
 \$50,000 of \$103,000- Danbury Township Board of Trustees

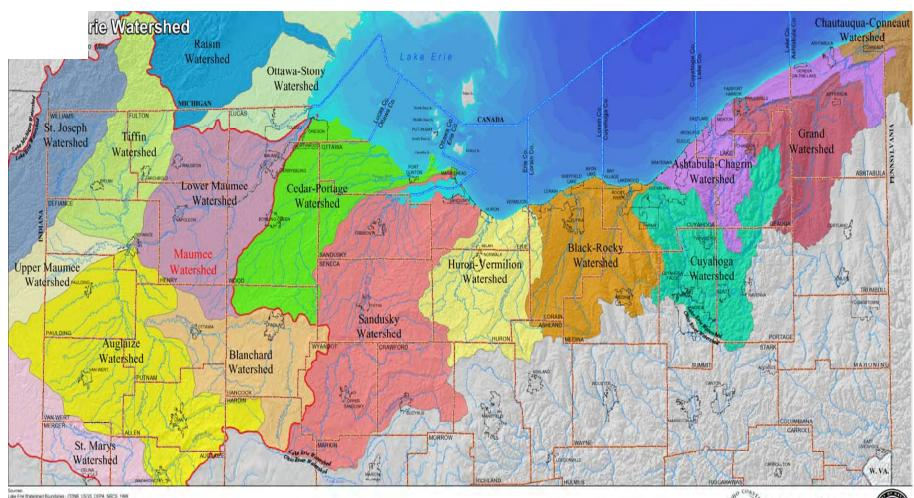


Watershed Planning

- Ohio Lake Erie Balanced Growth Program
- Coastal Non-Point Program
- Ohio Watershed Coordinator program
- Watershed Action Planning
- Wild and Scenic River Planning

Ohio Coastal Management Area





Sources

State For Witerando Blundsiele (CDR USGS, CEPA, RCC). 1989

Clast For Witerando Blundsiele (CDR USGS, CEPA, RCC). 1989

Clast I was Waster of Sourcesie - USGS, Cauchins (Chestals, 1980).

Blummelly and Chrysology-CDAR Discource of Geosgoal Burve, 2004

Couchy and Chry Sourcesiele. 1000 CDC 2000

Tomba Microglan Mourait - CDRP Christ of Credital Menaporters 20th

State Sourcesiele (CDRP USGS). 1000 CDRP Christian Chrysley

Physiology 1 (LDC) Capital Resea (cylinders in credit and in the Capital Christian Chrysley). 1000 CDRP Resear (cylinders in credit christian Chr







Coastal Nonpoint Pollution Control Pgrm.

- Focusing public resources on the most achievable solutions to address the unique nonpoint pollution concerns within the Lake Erie basin.
 - Conditional approval from NOAA in 2000
- Final Goal Every Ohio LE watershed implementing a state endorsed watershed plan.
 - Plans for areas of 100 sq. miles or less
 - Plans are developed for more than half watersheds
 - Size varies from entire Sandusky River Watershed to the 10 square mile Duck and Otter Creek (Lucas County).
- Under the "Programs and Projects" link at www.ohiodnr.com/soilandwater



Watershed Planning



- Coastal Non-Point Program
 - Ohio WatershedCoordinator program
 - Watershed ActionPlanning



Coastal Hazard Planning

Coastal Erosion Area (re) mapping

Lake Erie Shore Erosion Management Plan

Coastal Hazards Technical Assistance


Local Lakefront Protection Studies

Coastal Hazards



 Coastal Erosion Area (re) mapping

 Lake Erie Shore Erosion Management Plan



Questions?

Office of Coastal Management 105 West Shoreline Drive Sandusky OH 44870

Tel: 419-626-7980 Fax:419-626-7983

Web: ohiodnr.com/coastal