OPERATOR RESPONSIBILITIES

Operating a motor vehicle on National Forest System roads, National Forest System trails, and in areas on National Forest System lands carries a greater responsibility than operating that vehicle in a city or other developed setting. Not only must the motor vehicle operators know and follow all applicable traffic laws, but they need to show concern for the environment as well as other forest users. The misuse of motor vehicles can lead to the temporary or permanent closure of any designated road, trail, or area. Operators of motor vehicles are subject to State traffic law, including State requirements for licensing, registration, and operation of the vehicle in question.

Motor vehicle use, especially off-highway vehicle use, involves inherent risks that may cause property damage, serious injury, and possibly death to participants. Riders should drive cautiously and anticipate rough surfaces and features, such as snow, mud, vegetation, and water crossings common to remote driving conditions. Participants voluntarily assume full responsibility for these damages, risks, and dangers. Motor vehicle operators should take care at all times to protect themselves and those under their responsibility.

Much of the Mendocino National Forest is remote, and medical assistance may not be readily available. Cellular telephones do not work in many areas of the Mendocino National Forest. Operators should take adequate food, water, first aid supplies, and other equipment appropriate for the conditions and expected weather.

ALWAYS REMEMBER TO RESPECT PRIVATE LAND! PROTECT YOUR PRIVILEGE. STAY ON DESIGNATED ROADS AND TRAILS AND IN DESIGNATED AREAS. Read and understand this map in its entirety. If you have questions please contact the Mendocino National Forest for

well as all Federal, State, and local laws and regulations. Compliance with these rules is the responsibility of the user.

It is prohibited to possess or operate a motor vehicle on National Forest System lands on the Mendocino National Forest other than in accordance with these designations (36 CFR 261.13).

Violations of 36 CFR 261.13 are subject to a fine of up to \$5,000 or imprisonment for up to 6 months or both (18 U.S.C. 3571(e)). This prohibition applies regardless of the presence

This map does not display nonmotorized uses, over-snow uses, or other facilities and attractions on the Mendocino National Forest. Obtain a forest visitor map for more complete information.

Designated roads, trails, and areas may also be subject to temporary, emergency closures, and visitors must comply with signs notifying them of such restrictions. A national forest may issue an order to close a road, trail, or area on a temporary basis to protect the life, health or safety of forest visitors or the natural or cultural resources in these areas. Such a temporary and/or emergency closures are consistent with the Travel Management Rule (36 CFR 212.52 (b); 36 CFR 261 subpart B).

The designation "road or trail open to all motor vehicles" does not supersede vehicle size or weight limits imposed through State traffic law.

Road, trail, and area users must comply with this map, as **PROHIBITIONS VICINITY MAP**



Motor Vehicle Use Map Mendocino **National Forest**

SOUTH MAP and INSETS

California

Forest Service

2008

United States Department of Agriculture

Forest Supervisor's Office

INFORMATION SOURCES

Mendocino National Forest 825 North Humboldt Avenue Willows, CA 95988 (530) 934-3316 TDD number: (530) 934-7724 http://www.fs.fed.us/r5/mendocino 24-Hour RECORDED INFORMATION (530) 934-2350

Grindstone Ranger District (co-located with Supervisor's Office) 825 North Humboldt Avenue Willows, CA 95988

(530) 934-3316 TDD number: (530) 934-7724 Upper Lake Ranger District

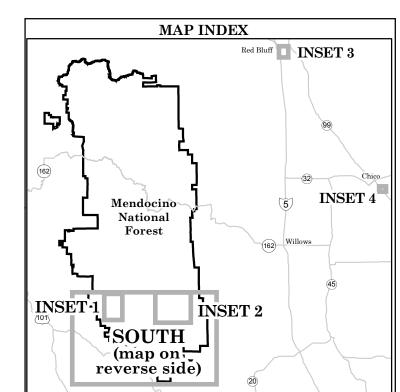
10025 Elk Mountain Road Upper Lake, CA 95495 (707) 275-2361 TDD number: (707) 275-9524

Covelo Ranger District Covelo, CA 95428 (707) 983-6118 TDD number: (707) 983-6123

In Case of Emergency In case of medical or law enforcement emergencies, dial 911. Please be advised that many areas of the forest are not covered by regular cell phone service.



The U.S. Department of Agriculture (USDA) prohibits discrimination in all its programs and activities on the basis of race, color, national origin, age, disability, and where applicable, sex, marital status, familial status, parental status, religion, sexual orientation, genetic information, political beliefs, reprisal, or because all or part of an individual's income is derived from any public assistance program. (Not all prohibited bases apply to all programs.) Persons with disabilities who require alternative means for communication of program information (Braille, large print, audiotape, etc.) should contact USDA's TARGET Center at (202) 720-2600 (voice and TDD). To file a complaint of discrimination, write to USDA, Director, Office of Civil Rights, 1400 Independence Avenue, S.W., Washington, .C. 20250-9410, or call (800) 795-3272 (voice) or (202) 720-6382 (TDD). USDA is an equal opportunity provider and employer.



PURPOSE AND CONTENTS OF THIS MAP

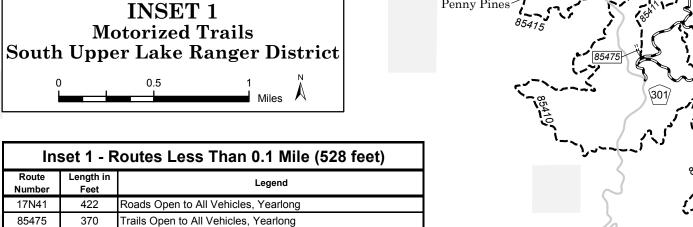
This map dated 06/01/2008 shows the National Forest System roads, National Forest System trails, and the areas on National Forest System lands in the Mendocino National Forest that are designated for motor vehicle use pursuant to 36 CFR 212.51. The map also contains a list of those designated roads, trails, and areas that enumerate the types of vehicles that are allowed on each route and in each area and any seasonal restrictions that apply on those routes and

Designation of a road, trail, or area for motor vehicle use by a particular class of vehicle under 36 CFR 212.51 should not be interpreted as encouraging or inviting use, or to imply that the road, trail, or area is passable, actively maintained, or safe for travel. Motor vehicle designations include parking along designated routes and at facilities associated with designated routes when it is safe to do so and when not causing damage to National Forest System resources. Seasonal weather conditions and natural events may render designated roads and trails impassable for extended periods. Designated areas may contain dangerous or impassable terrain. Many designated roads and trails may be passable only by high-clearance vehicles or four-wheel drive vehicles. Maintenance of designated roads and trails will depend on available resources, and many may receive little maintenance.

This motor vehicle use map identifies those roads, trails. and areas designated for the motor vehicle use under 36 CFR 212.51 for the purpose of enforcing the prohibition at 36 CFR 261.13. This is a limited purpose. The other public roads are shown for information and navigation purposes only and are not subject to designation under the Forest Service travel management regulation.

These designations apply only to National Forest System roads, National Forest System trails, and areas on National Forest System lands.





127 Trails Open to All Vehicles, Yearlong

North American Datum of 1983 (NAD 83)

Universal Transverse Mercator, zone 10

EXPLANATION OF LEGEND ITEMS

INSET 2

Motorized Trails

Grindstone Ranger District

legal vehicles only, with

Vehicles, with Seasonal Designation

Vehicles, with Seasonal Designation

85320A 135 Trails Open to All Vehicles, Yearlong

85322F 385 Trails Open to All Vehicles, Yearlong

85381 475 Trails Open to All Vehicles, Yearlong

17N10 Roads open to all

18N03 Roads open to all

Inset 2 - Seasonal and Special Vehicle Designations

Inset 2 - Routes Less Than 0.1 Mile (528 feet)

7N100A 264 Roads Open to Highway Legal Vehicles Only, Yearlong

Snow Mountain

Wilderness

Roads Open to Highway Legal Vehicles Only:

These roads are open only to motor vehicles licensed under State law for general operation on all public roads within the

Roads Open to All Vehicles:

_____ These roads are open to all motor vehicles, including smaller off highway vehicles that may not be licensed for highway use (but not to oversize or overweight vehicles under State traffic

Trails Open to All Vehicles:

These trails are open to all motor vehicles, including both highway legal and non highway legal vehicles.

These trails are open only to motor vehicles less than 50

Trails Open to Vehicles 50" or Less in Width:

inches in width at the widest point on the vehicle.

Roads Open to Highway Legal Vehicles Only

---- Trails Open to Vehicles 50" or Less in Width

{Use along with road and trail symbols above}

17N41 Roads or Trails Less Than 0.1 Mile (528 feet) - See Table

Roads Open to All Vehicles

==== Trails Open to All Vehicles

•••••• Trails Open to Motorcycles Only

Seasonal Designation - See Table

Other Public Roads

Motorized Trail Access

Forest or Unit Boundary

Non-National Forest System Lands within this National Forest

Trails Open to Motorcycles Only:

These trails are open only to motorcycles. Sidecars are not

Seasonal Designation:

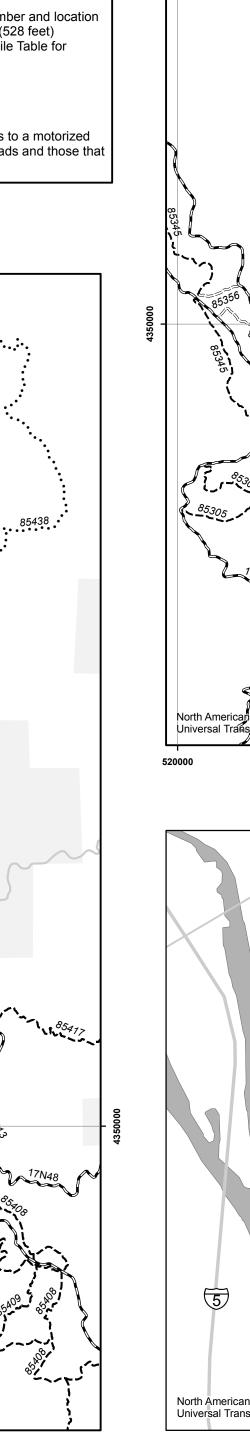
This symbol, used in conjunction with one of the other road or trail symbols, indicates that the road or trail is open only during certain portions of the year. Refer to the Seasonal and Special Designation Table for further instructions.

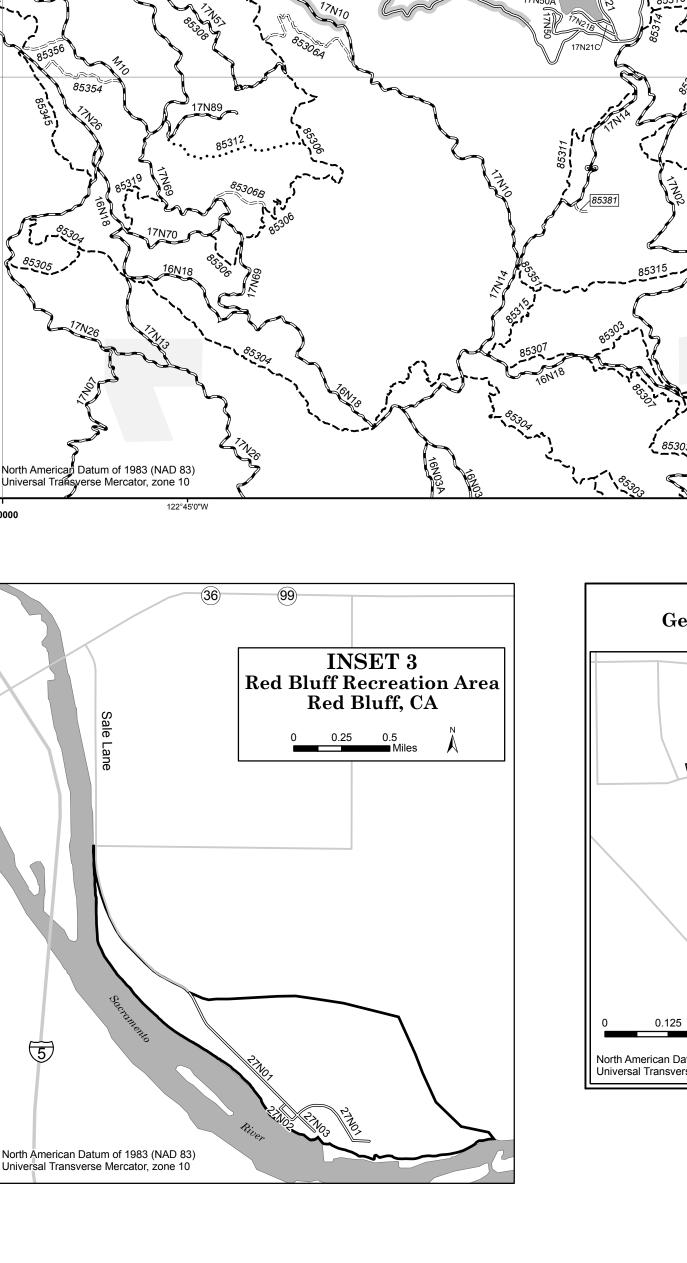
Roads or Trails Less Than 0.1 Mile (528 feet):

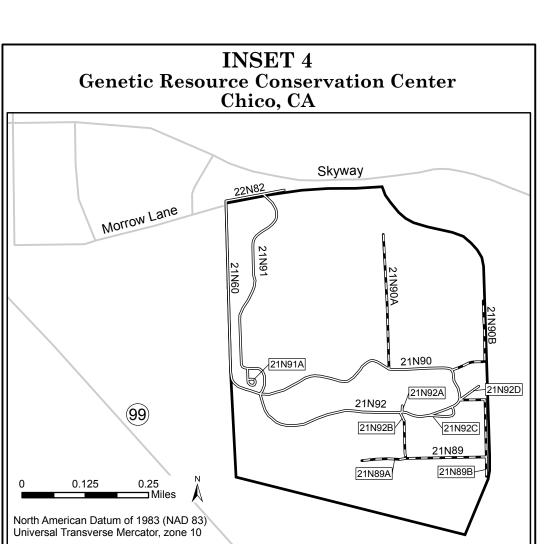
This symbol is used to identify the route number and location of roads or trails that are less than 0.1 mile (528 feet) in length. Refer to Routes Less Than 0.1 Mile Table for route numbers and actual lengths.

Motorized Trail Access:

This symbol indicates a trail head for access to a motorized route. Not all motorized routes have trail heads and those that do may range from primitive to developed.







Route Number	Length in Feet	Legend
21N89A	502	Roads Open to All Vehicles, Yearlong
21N89B	264	Roads Open to All Vehicles, Yearlong
21N91A	370	Roads Open to Highway Legal Vehicles Only, Yearlong
21N92A	290	Roads Open to Highway Legal Vehicles Only, Yearlong
21N92B	106	Roads Open to Highway Legal Vehicles Only, Yearlong
21N92C	106	Roads Open to Highway Legal Vehicles Only, Yearlong
21N92D	317	Roads Open to Highway Legal Vehicles Only, Yearlong

Davis Flat/

Fouts Springs

FS-873-0508