

Operating a motor vehicle on National Forest System roads, National Forest System trails, and in areas on National Forest System lands carries a greater responsibility than operating that vehicle in a city or other developed setting. Not only must the motor vehicle operators know and follow all applicable traffic laws, but they need to show concern for the environment as well as other forest users. The misuse of motor vehicles can lead to the temporary or permanent closure of any designated road, trail, or area. Operators of motor vehicles are subject to State traffic law, including State requirements for licensing, registration, and operation of the vehicle in question.

Motor vehicle use, especially off-highway vehicle use, involves inherent risks that may cause property damage, serious injury, and possibly death to participants. Riders should drive cautiously and anticipate rough surfaces and features, such as snow, mud, vegetation, and water crossings common to remote driving conditions. Participants voluntarily assume full responsibility for these damages, risks, and dangers. Motor vehicle operators should take care at all times to protect themselves and those under their responsibility.

Much of the Mendocino National Forest is remote, and medical assistance may not be readily available. Cellular telephones do not work in many areas of the Mendocino National Forest. Operators should take adequate food, water, first aid supplies, and other equipment appropriate for the conditions and expected weather.

ALWAYS REMEMBER TO RESPECT PRIVATE LAND! PROTECT YOUR PRIVILEGE. STAY ON DESIGNATED ROADS AND TRAILS AND IN DESIGNATED AREAS. Read and understand this map in its entirety. If you have questions please contact the Mendocino National Forest for

Road, trail, and area users must comply with this map, as well as all Federal, State, and local laws and regulations. Compliance with these rules is the responsibility of the user.

PROHIBITIONS

It is prohibited to possess or operate a motor vehicle on National Forest System lands on the Mendocino National Forest other than in accordance with these designations (36 CFR 261.13).

Violations of 36 CFR 261.13 are subject to a fine of up to \$5,000 or imprisonment for up to 6 months or both (18 U.S.C. 3571(e)). This prohibition applies regardless of the presence

This map does not display nonmotorized uses, over-snow uses, or other facilities and attractions on the Mendocino National Forest. Obtain a forest visitor map for more complete information.

Designated roads, trails, and areas may also be subject to temporary, emergency closures, and visitors must comply with signs notifying them of such restrictions. A national forest may issue an order to close a road, trail, or area on a temporary basis to protect the life, health or safety of forest visitors or the natural or cultural resources in these areas. Such a temporary and/or emergency closures are consistent with the Travel Management Rule (36 CFR 212.52 (b); 36 CFR 261 subpart B).

The designation "road or trail open to all motor vehicles" does not supersede vehicle size or weight limits imposed through State traffic law.

Motor Vehicle Use Map

Mendocino **National Forest** NORTH and

NORTH CENTRAL MAPS California

Forest Service

United States Department of Agriculture

Forest Supervisor's Office

INFORMATION SOURCES

Mendocino National Forest 825 North Humboldt Avenue Willows, CA 95988 (530) 934-3316 TDD number: (530) 934-7724 http://www.fs.fed.us/r5/mendocino 24-Hour RECORDED INFORMATION (530) 934-2350


Grindstone Ranger District (co-located with Supervisor's Office) 825 North Humboldt Avenue Willows, CA 95988 (530) 934-3316 TDD number: (530) 934-7724


Upper Lake Ranger District 10025 Elk Mountain Road Upper Lake, CA 95495 (707) 275-2361 TDD number: (707) 275-9524

Covelo Ranger District Covelo, CA 95428 (707) 983-6118 TDD number: (707) 983-6123

In Case of Emergency In case of medical or law enforcement emergencies, dial 911. Please be advised that many areas of the forest are not covered by regular cell phone service.









These roads are open only to motor vehicles licensed under State law for general operation on all public roads within the

Roads Open to All Vehicles:

These roads are open to all motor vehicles, including smaller off highway vehicles that may not be licensed for highway use (but not to oversize or overweight vehicles under State traffic

Trails Open to All Vehicles:

Roads Open to Highway Legal Vehicles Only

---- Trails Open to Vehicles 50" or Less in Width

{Use along with road and trail symbols above}

Roads Open to All Vehicles

=== Trails Open to All Vehicles

••••• Trails Open to Motorcycles

Seasonal Designation - See Table

These trails are open to all motor vehicles, including both

highway legal and non highway legal vehicles. Trails Open to Vehicles 50" or Less in Width:

These trails are open only to motor vehicles less than 50 inches in width at the widest point on the vehicle.

Trails Open to Motorcycles Only: These trails are open only to motorcycles. Sidecars are not

Seasonal Designation:

permitted.

This symbol, used in conjunction with one of the other road or trail symbols, indicates that the road or trail is open only during certain portions of the year. Refer to the Seasonal and Special Designation Table for further instructions.

MAP INDEX NORTH

NORTH CENTRAL (map on —reverse side) Mendocino National Forest

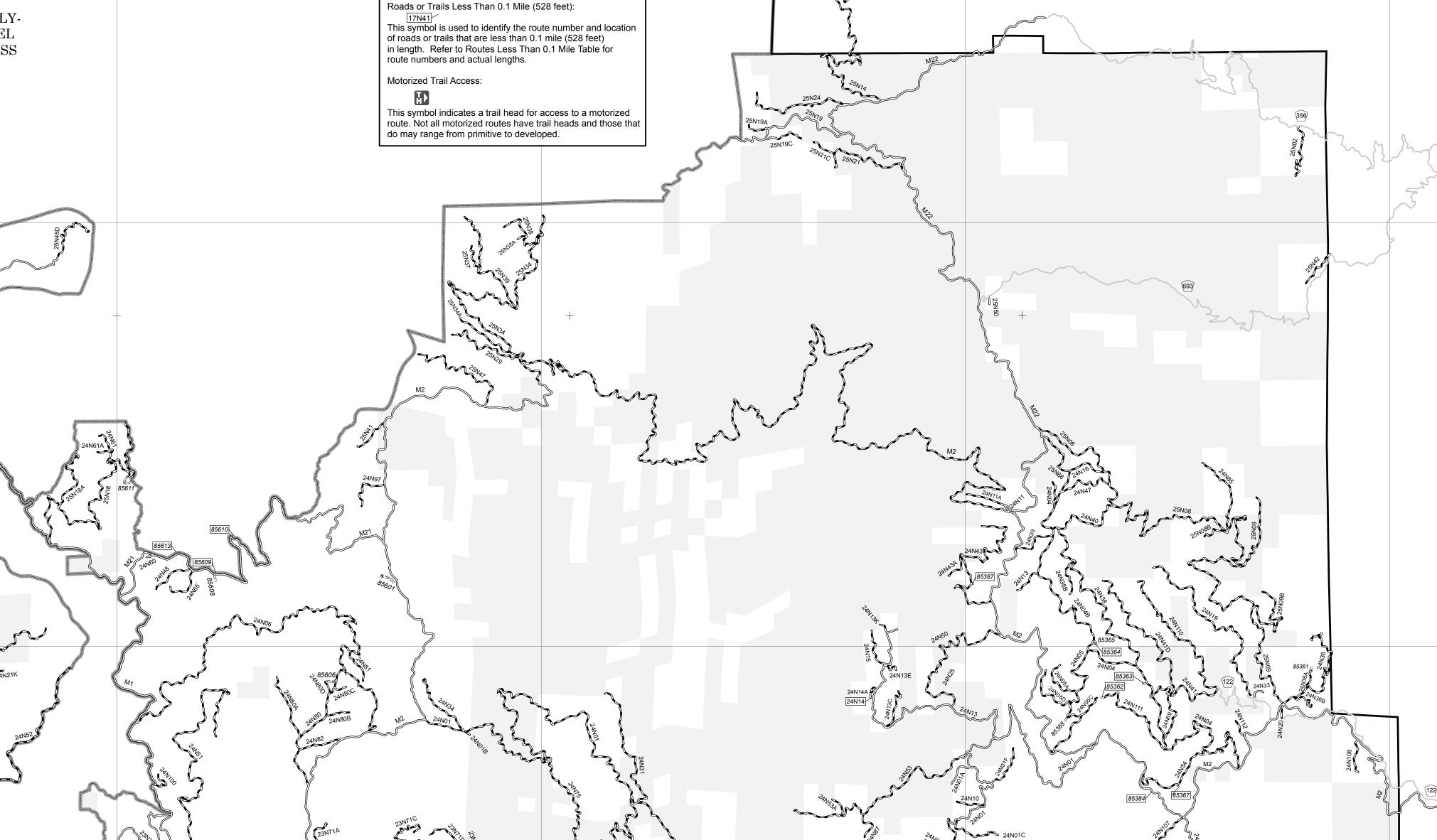
PURPOSE AND CONTENTS OF THIS MAP

This map dated 06/01/2008 shows the National Forest System roads, National Forest System trails, and the areas on National Forest System lands in the Mendocino National Forest that are designated for motor vehicle use pursuant to 36 CFR 212.51. The map also contains a list of those designated roads, trails, and areas that enumerate the types of vehicles that are allowed on each route and in each area and any seasonal restrictions that apply on those routes and

Designation of a road, trail, or area for motor vehicle use by a particular class of vehicle under 36 CFR 212.51 should not be interpreted as encouraging or inviting use, or to imply that the road, trail, or area is passable, actively maintained, or safe for travel. Motor vehicle designations include parking along designated routes and at facilities associated with designated routes when it is safe to do so and when not causing damage to National Forest System resources. Seasonal weather conditions and natural events may render designated roads and trails impassable for extended periods. Designated areas may contain dangerous or impassable terrain. Many designated roads and trails may be passable only by high-clearance vehicles or four-wheel drive vehicles. Maintenance of designated roads and trails will depend on available resources, and many may receive little maintenance.

This motor vehicle use map identifies those roads, trails, and areas designated for the motor vehicle use under 36 CFR 212.51 for the purpose of enforcing the prohibition at 36 CFR 261.13. This is a limited purpose. The other public roads are shown for information and navigation purposes only and are not subject to designation under the Forest Service travel management regulation.

These designations apply only to National Forest System roads, National Forest System trails, and areas on National Forest System lands.



NORTH MAP

Legend

North American Datum of 1983 (NAD 83) Universal Transverse Mercator, zone 10

North Map - Routes Less Than 0.1 Mile (528 feet)

24N14 201 Roads Open to All Vehicles, Yearlong

85386 161 Trails Open to All Vehicles, Yearlong

85613 100 Trails Open to All Vehicles, Yearlong

85616 205 Trails Open to All Vehicles, Yearlong

391 Roads Open to All Vehicles, Yearlong

523 Roads Open to All Vehicles, Yearlong

370 Trails Open to All Vehicles, Yearlong

422 Trails Open to All Vehicles, Yearlong

422 Trails Open to All Vehicles, Yearlong

211 Trails Open to All Vehicles, Yearlong

160 Trails Open to All Vehicles, Yearlong

205 Trails Open to All Vehicles, Yearlong

370 Trails Open to All Vehicles, Yearlong

106 Trails Open to All Vehicles, Yearlong

127 Trails Open to All Vehicles, Yearlong

FS-873-0508