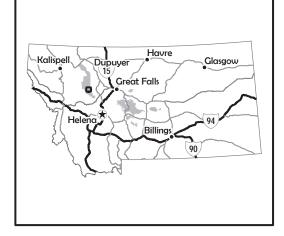


Benchmark and Sun Canyon Rocky Mtn Ranger District Vational Forest Lewis and Clark qsM 9sU Motor Vehicle

VICINITY MAP



PROHIBITIONS

It is prohibited to possess or operate a motor vehicle on National Forest System lands on the Lewis and Clark National Forest other than in accordance with these designations (36 CFR 261.13).

Violations of 36 CFR 261.13 are subject to a fine of up to \$5,000 or imprisonment for up to 6 months or both (18 U.S.C. 3571(e)). This prohibition applies regardless of the presence or absence of signs.

This map does not display nonmotorized uses, over-snow uses, or other facilities and attractions on the Rocky Mountain Ranger District. Obtain a forest visitor map for more complete information.

Designated roads, trails, and areas may also be subject to temporary, emergency closures, and visitors must comply with signs notifying them of such restrictions. A national forest may issue an order to close a road, trail, or area on a temporary basis to protect the life, health, or safety of forest visitors or the natural or cultural resources in these areas. Such temporary and/or emergency closures are consistent with the Travel Management Rule (36 CFR 212.52(b); 36 CFR 261 subpart B).

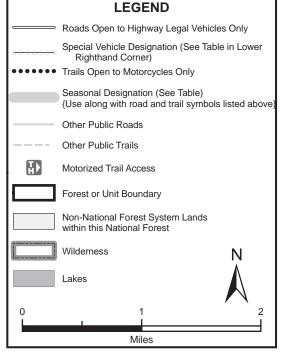
The designation "road or trail open to all motor vehicles" does not supersede vehicle size or weight limits imposed through State traffic law.

Special Vehicle Definitions

ATV - Motorized trail vehicles less than or equal to 50" in width with three or more lowpressure tires, handle-bar steering and a seat designed to be straddled by the operator.

Motorcycle - Motorized trail vehicle with two wheels (one behind the other) with a seat designed to be straddled by the operator, 40-inches or less in width, capable of being operated on a single-track trail with a maximum tread width of 18-inches.

The U.S. Department of Agriculture (USDA) prohibits discrimination in all its programs and activities on the basi of race, color, national origin, age, disability, and where applicable, sex, marital status, familial status, parental status, religion, sexual orientation, genetic information. political beliefs, reprisal, or because all or part of an individual's income is derived from any public assistance program. (Not all prohibited bases apply to all programs.) Persons with disabilities who require alternative means for communication of program information (Braille, large print, audiotape, etc.) should contact USDA's TARGET Center at (202) 720-2600 (voice and TDD). To file a complaint of discrimination, write to USDA, Director, Office of Civil Rights 1400 Independence Avenue, S.W. Washington D.C. 20250-9410, or call (800) 795-3272 (voice) or (202) 720-6382 (TDD). USDA is an equal opportunity provider and employer.



PURPOSE AND CONTENTS OF THIS MAP

This map dated 05/01/2008 shows the National Forest System roads, National Forest System trails, and the areas on National Forest System lands in the Rocky Mountain Ranger District Benchmark and Sun Canyon Areas that are designated for motor vehicle use pursuant to 36 CFR 212.51. The map also contains a list of those designated roads, trails, and areas that enumerate the types of vehicles allowed on each route and in each area and any seasonal restrictions that apply on those routes and in those areas.

Designation of a road, trail, or area for motor vehicle use by a particular class of vehicle under 36 CFR 212.51 should not be interpreted as encouraging or inviting use, or to imply that the road, trail, or area is passable, actively maintained, or safe for travel. Motor vehicle designations include parking along designated routes and at facilities associated with designated routes when it is safe to do so and when not causing damage to National Forest System resources. Seasonal weather conditions and natural events may render designated roads and trails impassable for extended periods. Designated areas may contain dangerous or impassable terrain. Many designated roads and trails may be passable only by high-clearance vehicles or four-wheel drive vehicles. Maintenance of designated roads and trails will depend on available resources, and many may receive little maintenance.

This motor vehicle use map identifies those roads, trails, and areas designated for the motor vehicle use under 36 CFR 212.51 for the purpose of enforcing the prohibition at 36 CFR 261.13. This is a limited purpose. The other public roads are shown for information and navigation purposes only and are not subject to designation under the Forest Service travel management regulation

These designations apply only to National Forest System roads, National Forest System trails, and areas on National Forest System lands.

OPERATOR RESPONSIBILITIES

Operating a motor vehicle on National Forest System roads, National Forest System trails, and in areas on National Forest System lands carries a greater responsibility than operating that vehicle in a city or other developed setting. Not only must the motor vehicle operators know and follow all applicable traffic laws, but they need to show concern for the environment as well as other forest users. The misuse of motor vehicles can lead to the temporary or permanent closure of any designated road, trail, or area. Operators of motor vehicles are subject to State traffic law, including State requirements for licensing, registration, and operation of the vehicle in question.

Motor vehicle use, especially off-highway vehicle use, involves inherent risks that may cause property damage, serious injury, and possibly death to participants. Riders should drive cautiously and anticipate rough surfaces and features, such as snow, mud, vegetation, and water crossings common to remote driving conditions. Participants voluntarily assume full responsibility for these damages, risks, and dangers. Motor vehicle operators should take care at all times to protec themselves and those under their responsibility.

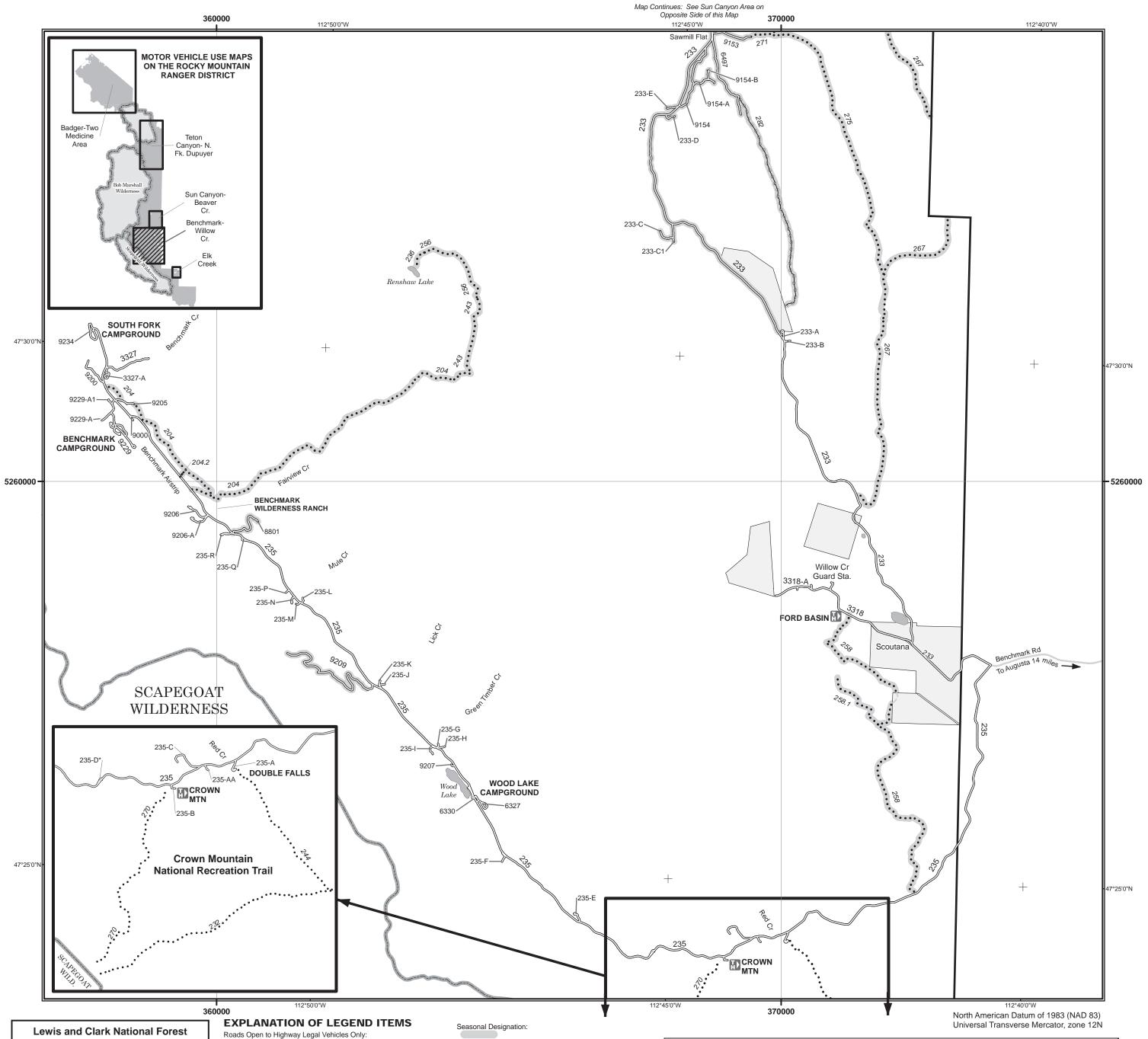
Much of the Rocky Mountain Ranger District is remote, and medical assistance may not be readily available. Cellular telephones do not work in many areas of the Rocky Mountain Ranger District. Operators should take adequate food, water, first aid supplies, and other equipment appropriate for the conditions and expected weather.

ALWAYS REMEMBER TO RESPECT PRIVATE LAND! PROTECT YOUR PRIVILEGE. STAY ON DESIGNATED ROADS, TRAILS AND IN DESIGNATED AREAS.

Read and understand this map in its entirety. If you have questions, please contact the Rocky Mountain Ranger District for clarification.

Road, trail, and area users must comply with this map, as well as all Federal, State, and local laws and regulations. Compliance with these rules is the responsibility of the user.





Lewis and Clark National Forest

Rocky Mountain Ranger District 1102 Main Ave. N Choteau. Montana 59422 (406) 466-5341

> Supervisor's Office 1101 15th Street N Great Falls, MT 59401 (406) 791-7700

These roads are open only to motor vehicles licenced under State law for general operation on all public roads within the State.

Special Vehicle Designation:

This symbol indicates that the road or trail is open to classes of vehicles other than those listed above. Refer to the Seasonal and Special Designation Table for further instructions.

Trails Open to Motorcycles Only:

••••• These trails are open only to motorcycles. Sidecars are not permitted.

Ŧ

This symbol, used in conjunction with one of the other road or trail symbols, indicates that the road or trail is open only during certain portions of the year. Refer to Seasonal and Special Designation Table for further instructions. Motorized Trail Access:

This symbol indicates a trail head for access to a motorized route Not all motorized routes have trailheads and those that do may range from primitive to developed.

Route Numbers Marked With

These routes are too short to be accurately seen on this map. Their seasons of open use are listed on the Seasonal and Special Vehicle Designation Table.

Seasonal and Special Vehicle Designations

| Note: This table does not contain data for routes that are open year-long to vehicles specifically described in the map legend. | | | | |
|---|---|---|---------------|---------------------|
| Route Number | Legend | | Dates Allowed | Route Segments |
| 204, 204.2, 236, 243, 256, 258, 258.1, 267, 271, 275 | ••••• | Trails open to motorcycles seasonally | 07/01-10/14 | As shown on map |
| 282 | 000000000000000000000000000000000000000 | Open to ATV and Motorcycle, seasonally | 12/01-10/14 | As show n on map |
| 233, 233-C, 233-C1, 233-D, 233-E, 6497, 9153 | | Roads open to highw ay legal vehicles only, seasonally | 12/01-10/14 | As show n on map |
| 8801, 9209 | | Roads open to highw ay legal vehicles only, seasonally | 07/01-10/14 | As shown on map |
| 235-D* | | Roads open to highw ay legal vehicles only, Yearlong | 1/01-12/31 | Full length of road |