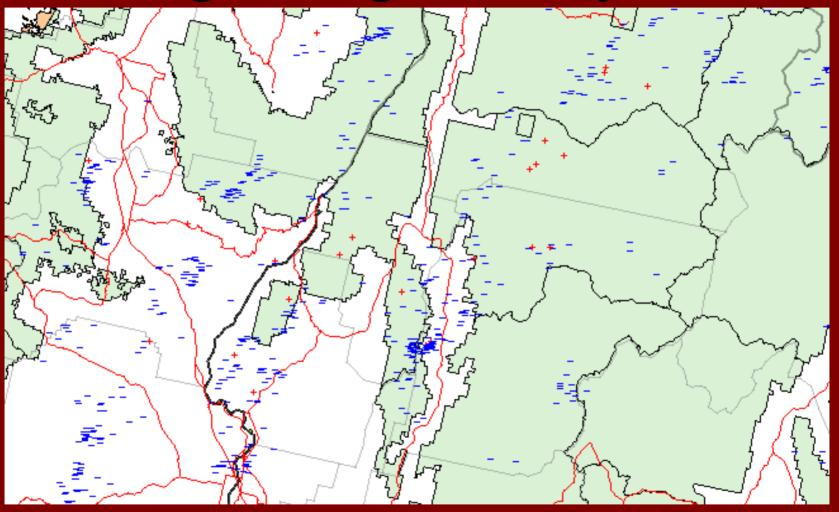
2007 Fire Season Zena near Krassel Helibase

4/27 - 7/5

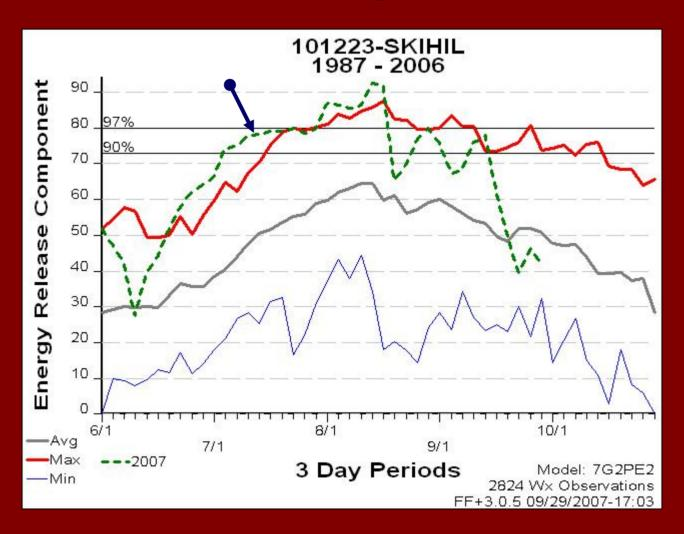
- 4/27/07 brings the first fire of the season, *Mill Creek*.
- 4/27 to 6/27 brings four fires: Stoney Point, Boy Hootie, Bear, and Kat.
- 6/17 Tag WFU fire is discovered.
- 6/30 *Brownlee* fire is first Type 3 fire of season.
- 7/1 through 7/5 three new fires on the Payette: Lakey, Indian Ridge, and Pinehurst.

Lightning Activity 7/6



Payette receives lightning Forest-wide.

ERCs on 7/6 were record highs and near the 97th percentile.



7/6 - 7/8

Over a 72 hour period, 18 new fires emerged.

Warm Springs led the pack resulting in the first IMT2

(Heintz) on the Payette for the 2007 fire season.

- Warm Springs
- Springs
- Peck Mountain
- Lost Fork
- Cottonwood
- Zena
- Williams
- Washpan
- Blue Springs

- Poison
- Mica
- Corral
- Keithley
- Monroe
- Raines
- McCalla Creek WFU
- Buckhorn WFU
- Chimney Rock

7/9 - 7/11

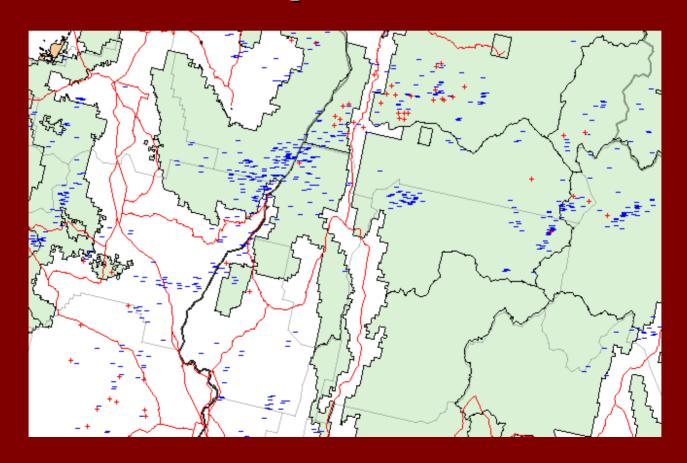
- Raines and Zena fires are intensifying and all others are reaching containment.
- Initial attack resources prepare themselves for another round of lightning.



- Moderate lightning results in three new fires
 - Slider
 - China
 - Chinook
- Heintz' T2 team
 transitions from Warm
 Springs to East Zone
 Complex.



- Forest receives heavy lightning.
- Krassel WFU Complex orders Perkins FUMT.



Lightning activity continues and ignites 16 new fires.

- Loon Complex-6 fires
- Schoolmarm
- Indian
- Sawpit
- Log

- Steamboat
- Smith
- Oxbow
- Pita
- Deep Creek
- Goat WFU

N9374Z Accident 7/14/07





No serious injuries.

7/15 - 21

- Forest continues to support fires from 7/14.
- 7/16 -7/17 Brings 6 new fires: *Pole, Loader, Sater, Miller, Big Lebowski, and Teapot.*
- Indian Valley fire ignites on 7/20.
- 7/18- 7/21 A break from lightning, but existing fires are intensifying.
- 7/21 Cottonwood WFU starts.

Indian Valley-A catch 7/20/07

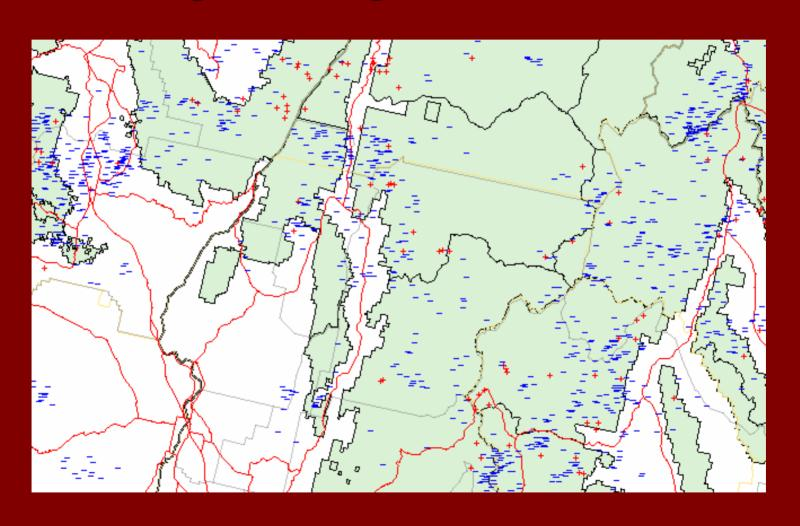


- East Zone Complex orders a Type 1 team (Pincha-Tulley).
 - Zena 12,600 acres: 18 structures threatened
 - Loon 5,500 acres: 300 structures threatened
 - Raines 6,540 acres: 12 Structures lost
- Fisher fire discovered.

Copenhaver Ranch 7/22/07



Lightning 7/22-7/30



7/22 - 7/30

Forest receives lightning resulting in 11 new fires.

- Camp
- Fisher
- Wet
- Krassel
- Grass Mountain
- Aspen

- Patridge
- Green Mountain
- Round Indian
- County Line
- Teepee Springs
- Sheephorn WFU

4HT Accident 7/25





No serious injuries.

8/1-8/8

Three new fires: Pearl, Little French and Horton.



8/9 - 8/29 6 new fires on the Forest.

- Pine
- Iron Mountain
- Bearpile
- *Number 179*
- Little Weiser
- Wimstick WFU

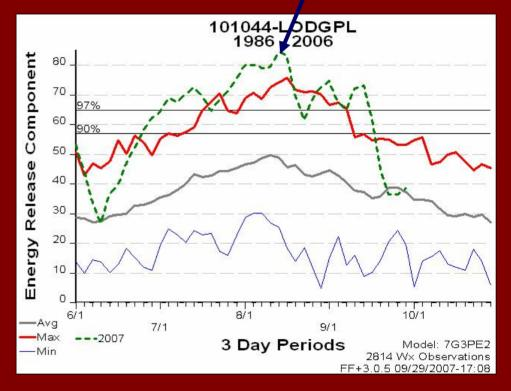


8/10 Fuels and Fire Behavior Conditions Historical record

Conditions

istorical record high for Lodgepole ERC

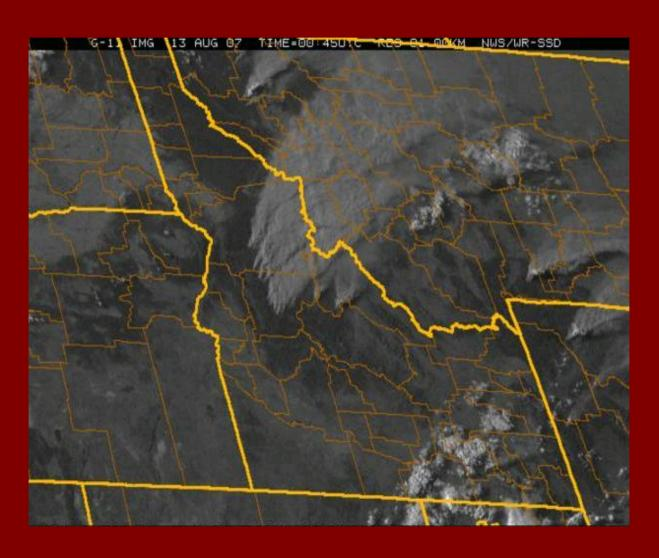
- Highest indices ever recorded.
- Burning conditions peaked during this time with plumedominated fires.



Williams Peak Lookout Threatened.



Large fires in Central Idaho viewed from satellite.



8/13 from Space Shuttle



8/30-9/3 Brings 7 new fires

- Gray's Creek
- 44
- Fork
- Transformer
- Helena
- Klineschmidt
- Cuprum
- Cave WFU



9/4 - 9/16 7 more fires

- Lockwood Point
- Mouse
- 2 Snag
- Weasel
- Northspot
- Profile
- Citizen's Tree



When the rains came...

- 9/18: McCall station reports .26" precip
- 9/19: McCall station reports .07" precip
- 9/22: McCall station reports .01" precip
- 9/23: McCall station reports .85" precip
- 9/29: McCall station reports .45" precip
- 9/30: McCall station reports .01" precip
- 10/1: McCall station reports .85" precip Last Team was released on 9/24/07.

Season Statistics

- 86 = total number of statistical fires.
- 470,529 acres burned (384,236 suppression acres and 86,293 WFU acres).
- 17% of total acres protected by the Payette NF burned.
- On 9/23, the Payette's 86,293 WFU acres made up 92% of the total WFU acres reported for Region 4 and exceeded reported acres for Region 1.

Payette Team Summary

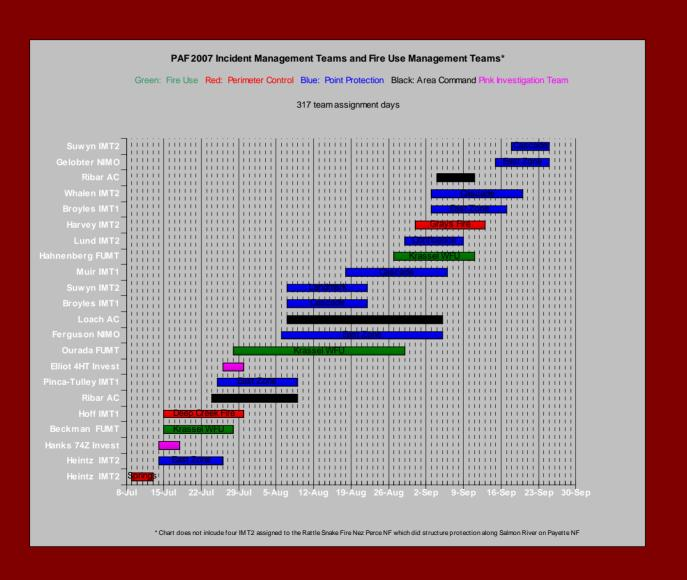
- 3 Area Command Teams
- 2 Type 1 IMT
- 2 NIMO teams
- 4 Type 2 IMT
- 3 FUMT
- 7 Buying teams
- 1 Aviation Safety & Assistance team
- 1 Fire & Aviation Safety & Assistance team
- 2 Accident Investigation teams

Type III Incidents

- Brownlee
- Peck Mountain
- Oxbow
- Indian Valley
- Horton

- Green Mountain
- Fisher
- Teepee Springs
- Sater Meadows
- China Mountain

Team Glide Path



Aviation Summary

McCall Airport

- McCall was the second busiest airport in Idaho.
- 332 take-offs and landings on 7/28.

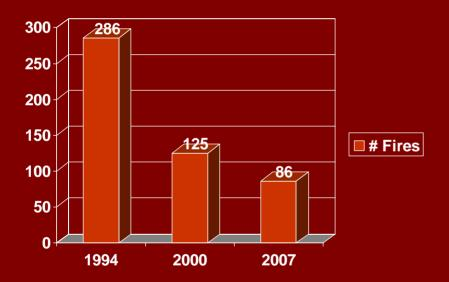
Air Tanker Base

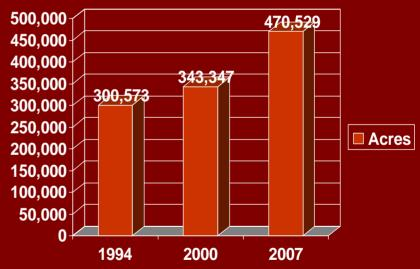
- 847,094 Gallons of retardant
- 766 Missions
- 484.72 Flight hours

Payette Aviation Dispatch Summary

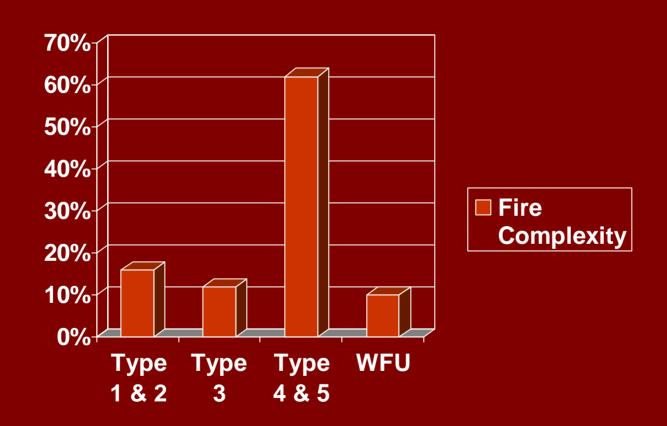
- 130 contract fixed-wing flights
- 222 smokejumper flights
- 133 Price Valley missions
- 95 Krassel missions
- Total of 1052 scheduled and completed flights.

Acres / # Fires Comparison





2007 Fires by Complexity



Thanks for a good, safe year and for all of your hard work.