

## Bucharest: Population dispersion and air polution

**B**ucharest lies in the southeastern part of Romania, halfway between the Danube River and the Southern Carpathian Mountains on the banks of the Dîmbovita River. As the country's principal political, cultural and economic centre, it is at least five times larger than any other Romanian city.

Urban Bucharest has more than doubled in population and land area since 1948 as a result of natural population growth, industrialisation and political centralisation. This has caused the city to become increasingly built up and congested.

Today, 16 years after the fall of the Communist Party and re-privatisation of land, Bucharest faces the problems of population growth and dispersion from the centre to suburban areas. The city's dispersed population and rising levels of car ownership have resulted in more traffic congestion together with air and

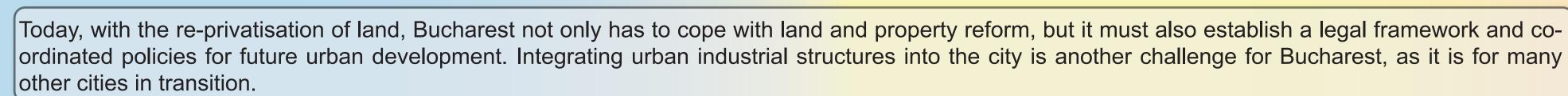
noise pollution. The growth of industry in the suburbs also contributes to air pollution.

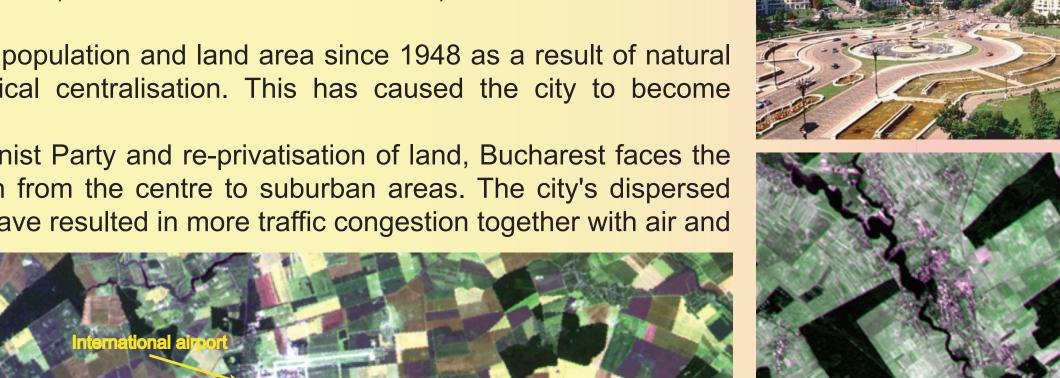


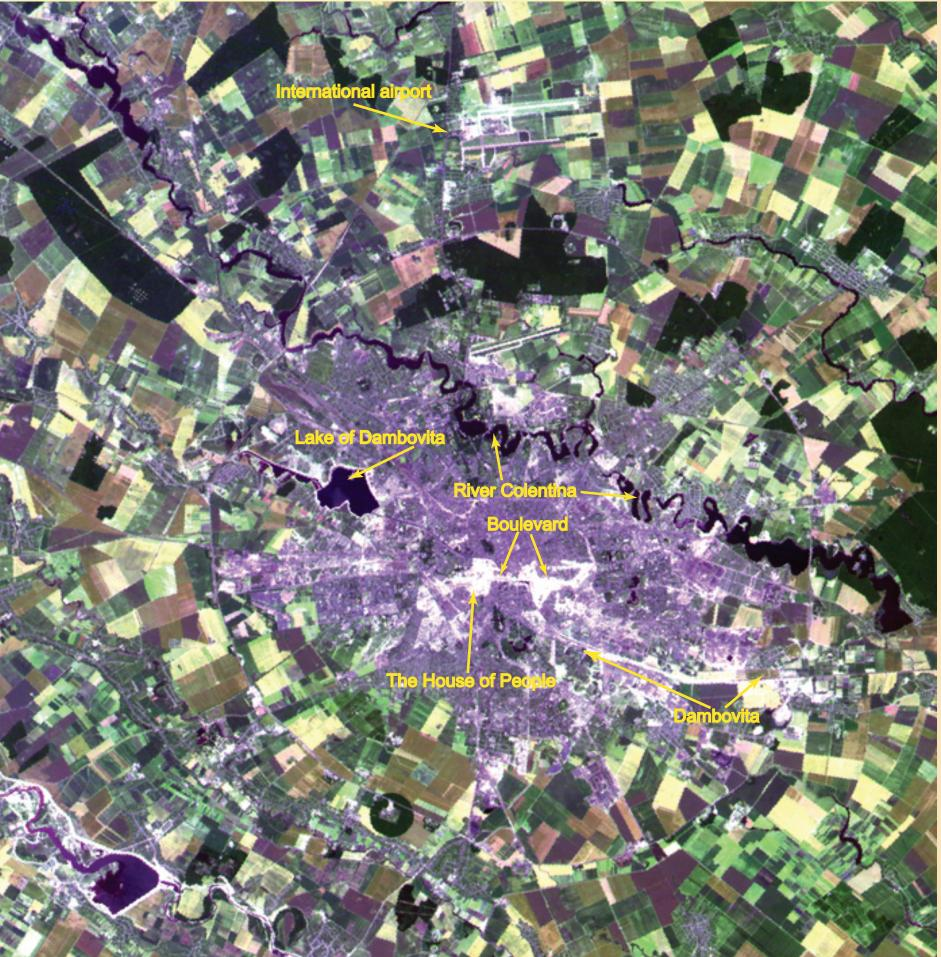
1988 A quick glance at Bucharest in this image reveals that the road and beyond the city boundaries to the west, and inside it townscape was dramatically restructured and transformed during the on the northern side. presidency of Nicolae Ceaucescu. Until this time, modern development did not upset the traditional urban fabric.

But between 1980 and 1989, a number of villages on the outskirts of Bucharest were dismantled. Their citizens were forced to move into Bucharest to make way for projects such as the expansion of the airport and the building of the Bucharest-Danube Canal (Dîmbovita), which now divides the city into two sections.

Meanwhile, about a quarter of the old city was demolished to construct massive new state buildings, such as "The House of People", the world's second largest building after the Pentagon, and to clear a path for the Victory of Socialism Boulevard.







**2001** This image illustrates that the city has become denser in the west, east and southeast. Urban growth is occurring both inside and outside the ring road. The city is expanding outside the ring











Prepared with the support of the Swiss Agency for the Environment, Forests and Landscape For more information, please contact: Saman Salari Sharif, UNEP/DEWA~GRID-Europe, International Environment House, 11 Chemin des Anémones, 1219 Châtelaine, Switzerland Tel +41 22 917-8294 Fax +41 22 917-8029

08.02.1979 Landsat MSS true colour composite RGB, bands (1,4,3)

1979 Extensive agricultural areas exist both within and outside of the

city limits and the surrounding ring road. Large forests spread to the north

and west of the city. As revealed by the differing colours of the agricultural

Bucharest remains relatively compact, with the high-density area

lands, the following images were taken during different seasons of the year.

concentrated within a seven-kilometre radius of the city centre.

E-mail infogrid@grid.unep.ch