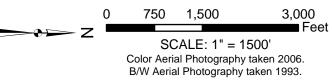




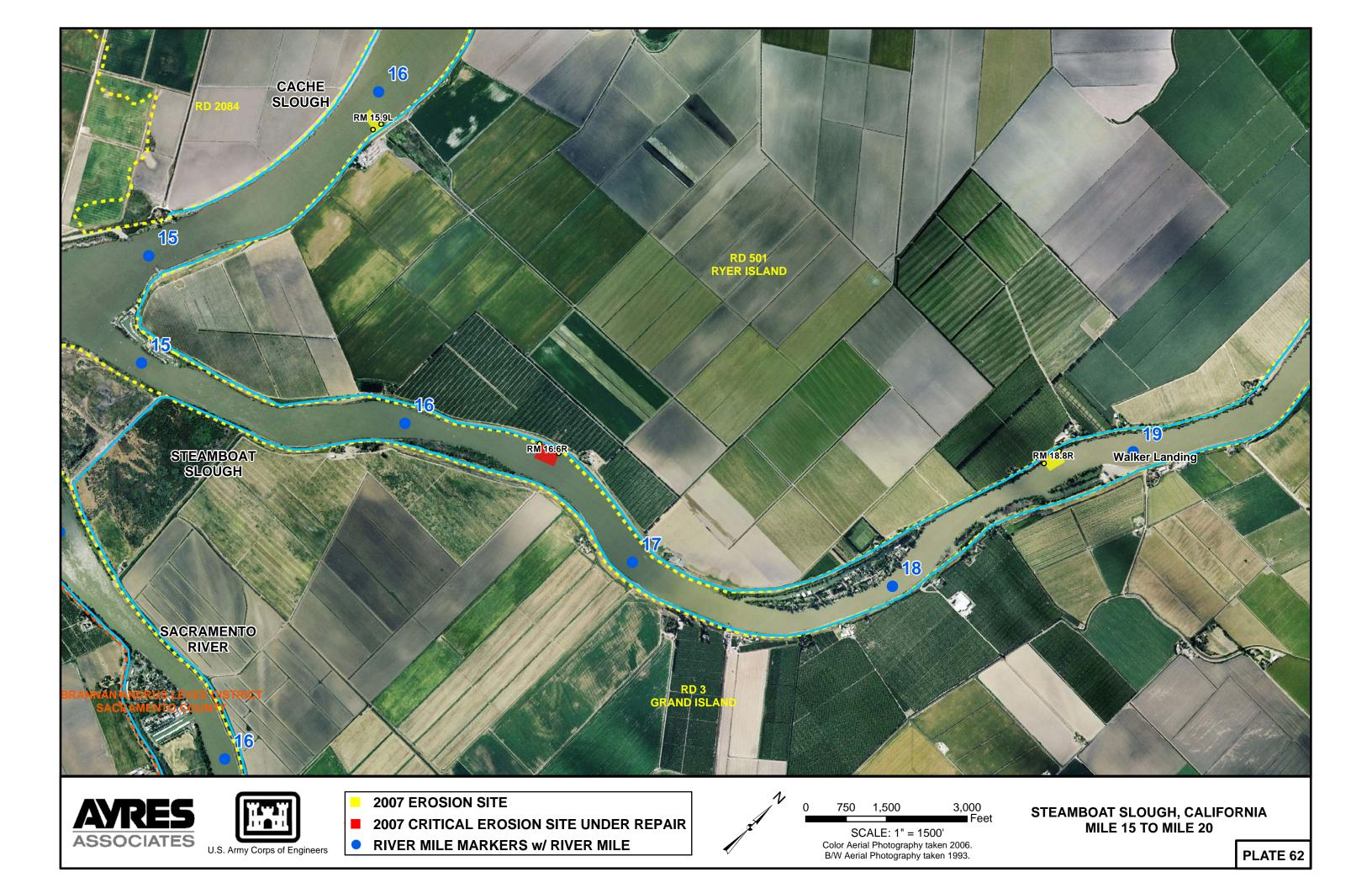


■ 2007 CRITICAL EROSION SITE UNDER REPAIR

RIVER MILE MARKERS w/ RIVER MILE



STEAMBOAT SLOUGH, CALIFORNIA MILE 19 TO MILE 23









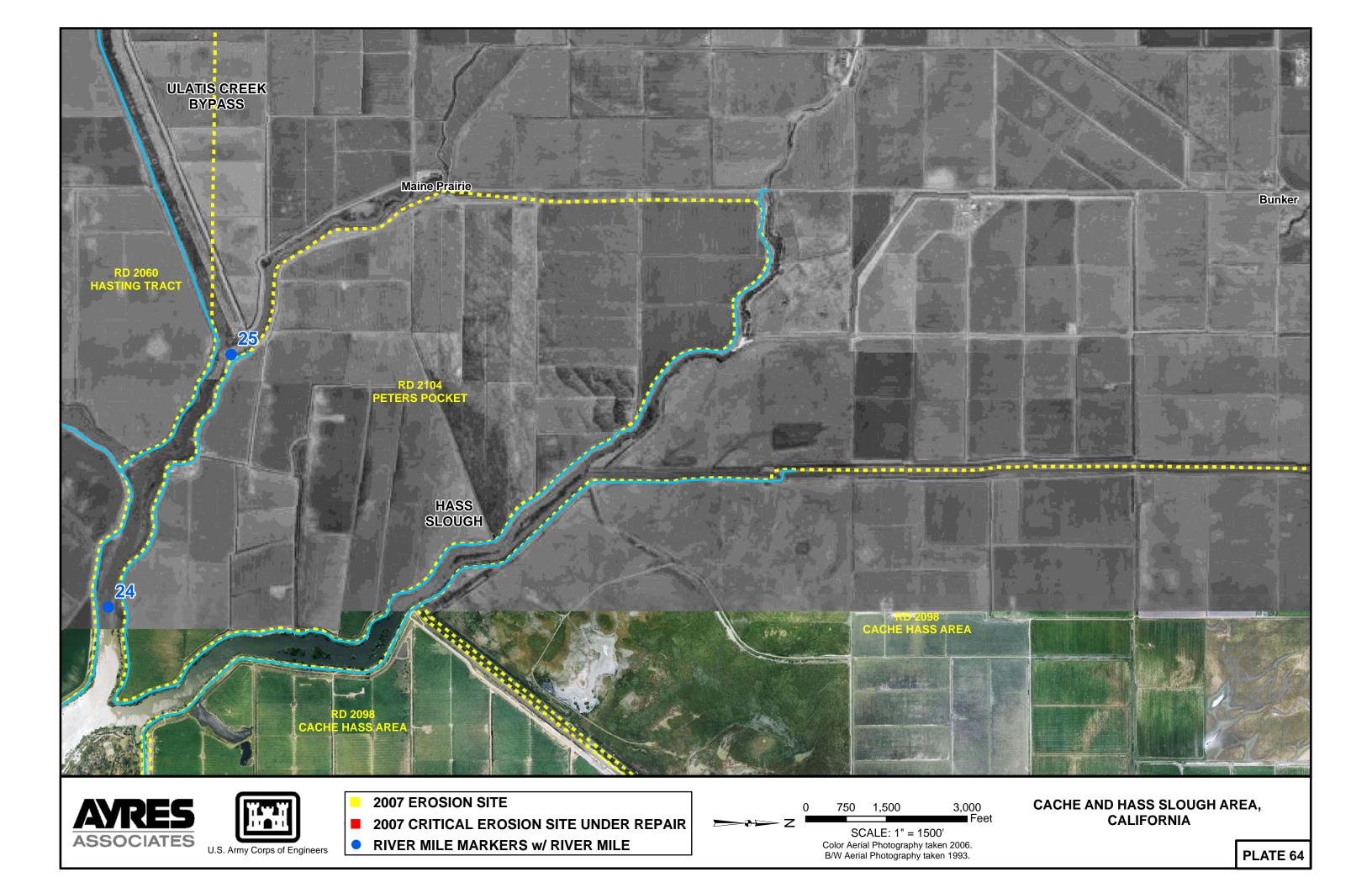
■ 2007 CRITICAL EROSION SITE UNDER REPAIR

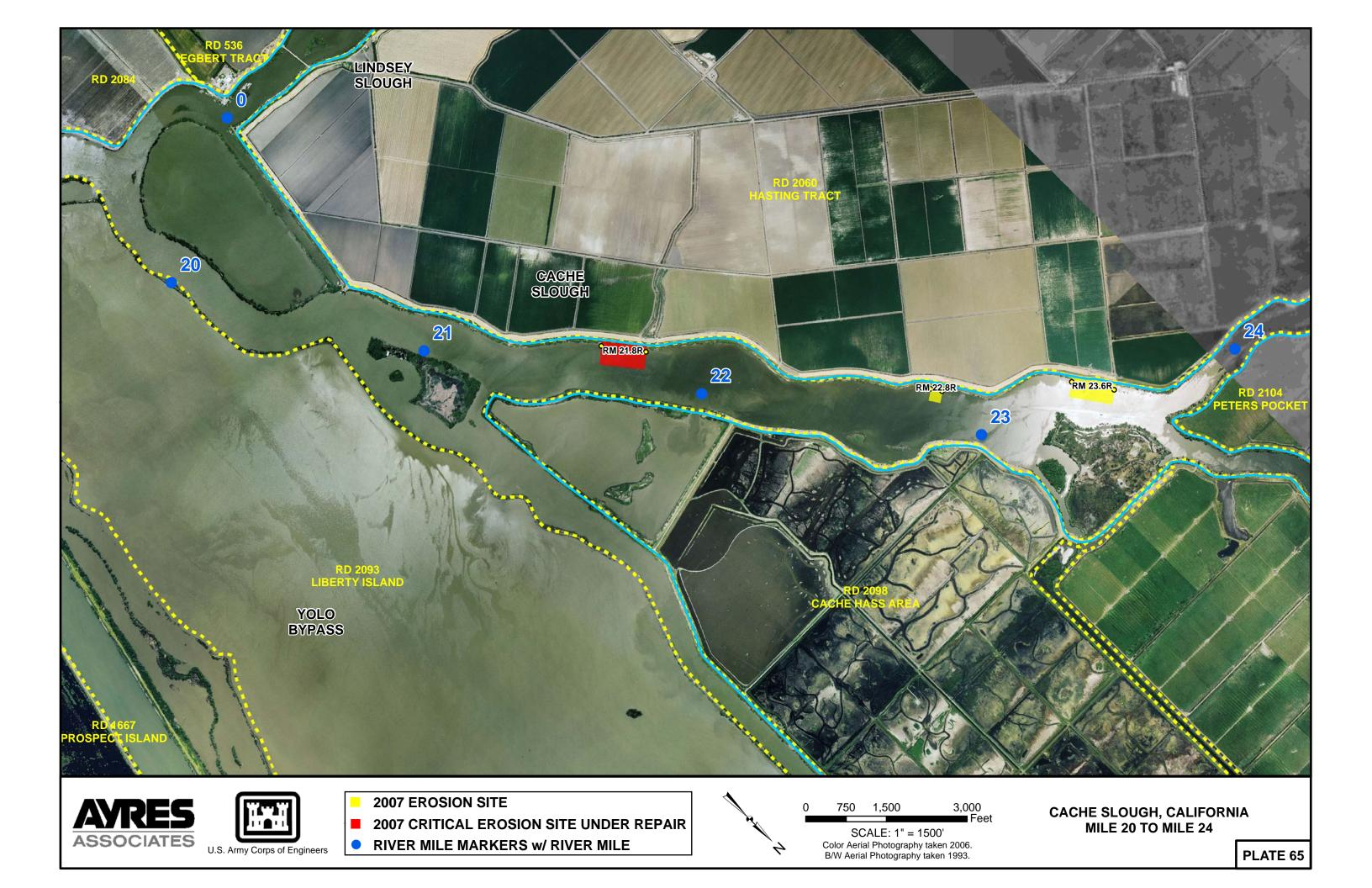
RIVER MILE MARKERS w/ RIVER MILE

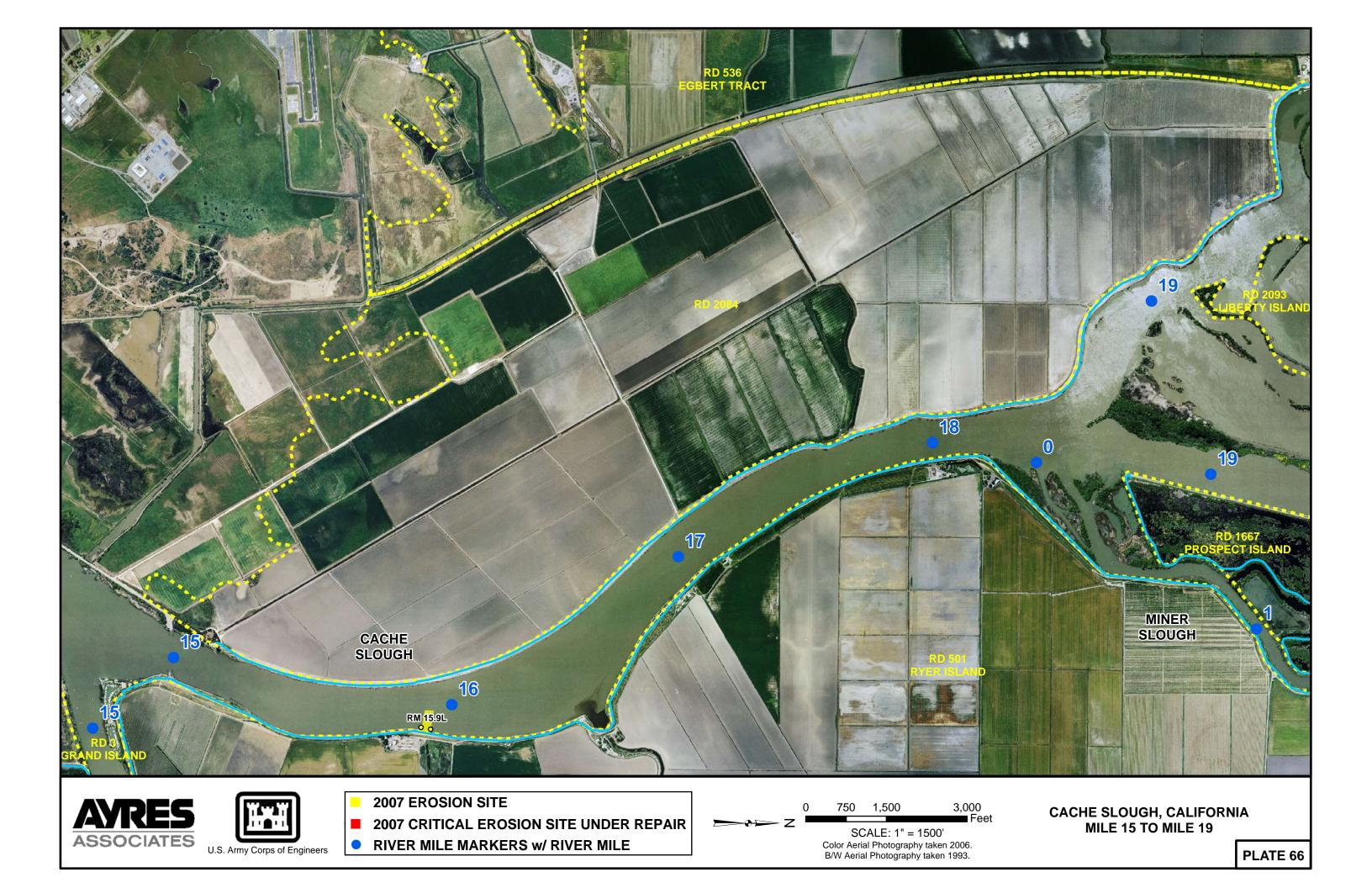


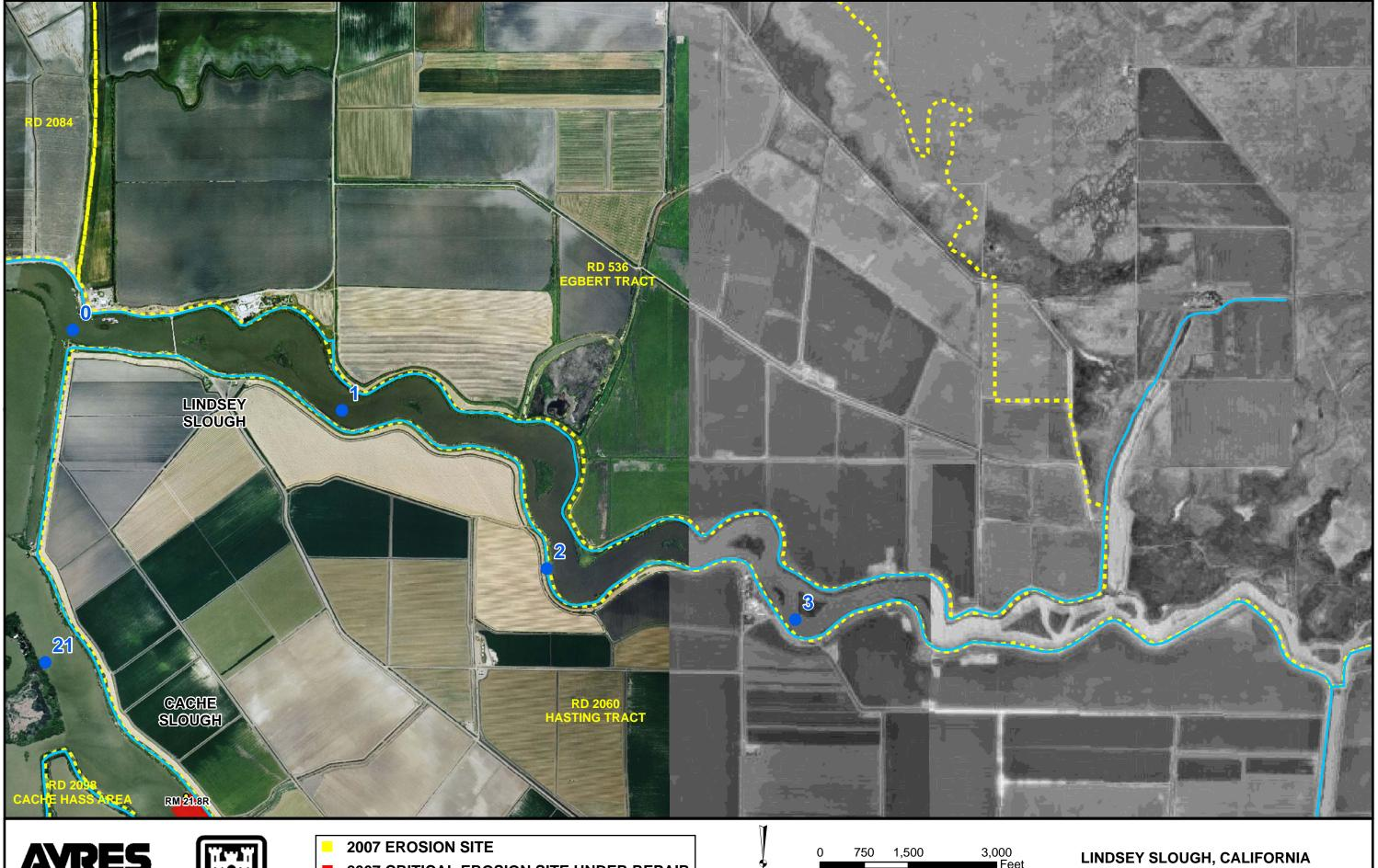
750 1,500 3,000 Feet

SCALE: 1" = 1500' Color Aerial Photography taken 2006. B/W Aerial Photography taken 1993. CACHE AND HASS SLOUGH AREA, CALIFORNIA









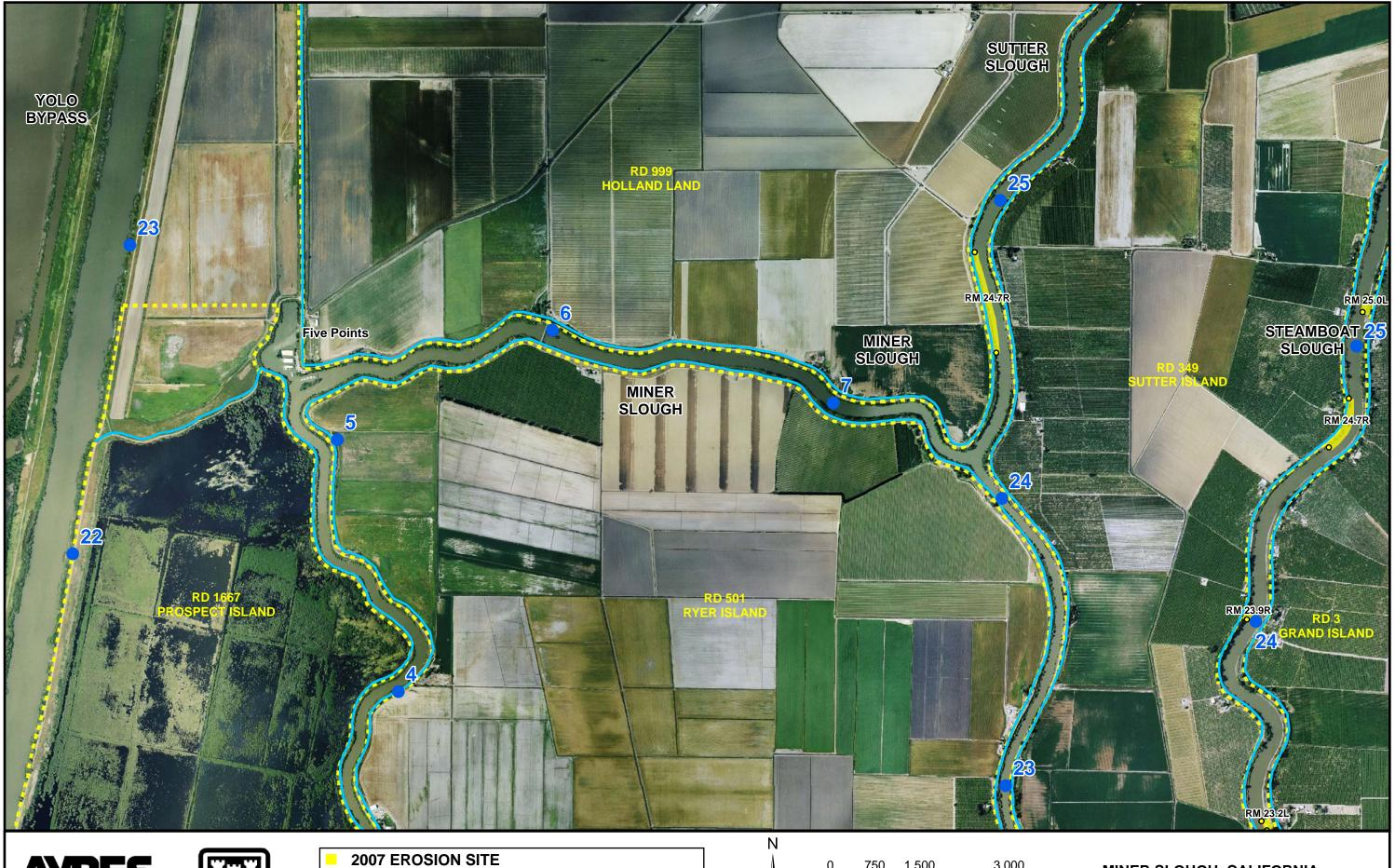




RIVER MILE MARKERS w/ RIVER MILE

3,000 Feet SCALE: 1" = 1500' Color Aerial Photography taken 2006. B/W Aerial Photography taken 1993.

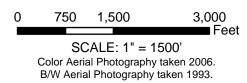
MILE 0 TO MILE 5







RIVER MILE MARKERS w/ RIVER MILE



MINER SLOUGH, CALIFORNIA MILE 4 TO MILE 7







■ 2007 CRITICAL EROSION SITE UNDER REPAIR RIVER MILE MARKERS w/ RIVER MILE

3,000 Feet 750 1,500 SCALE: 1" = 1500' Color Aerial Photography taken 2006. B/W Aerial Photography taken 1993.

MINER SLOUGH, CALIFORNIA MILE 0 TO MILE 5

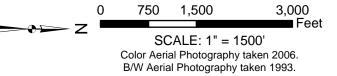




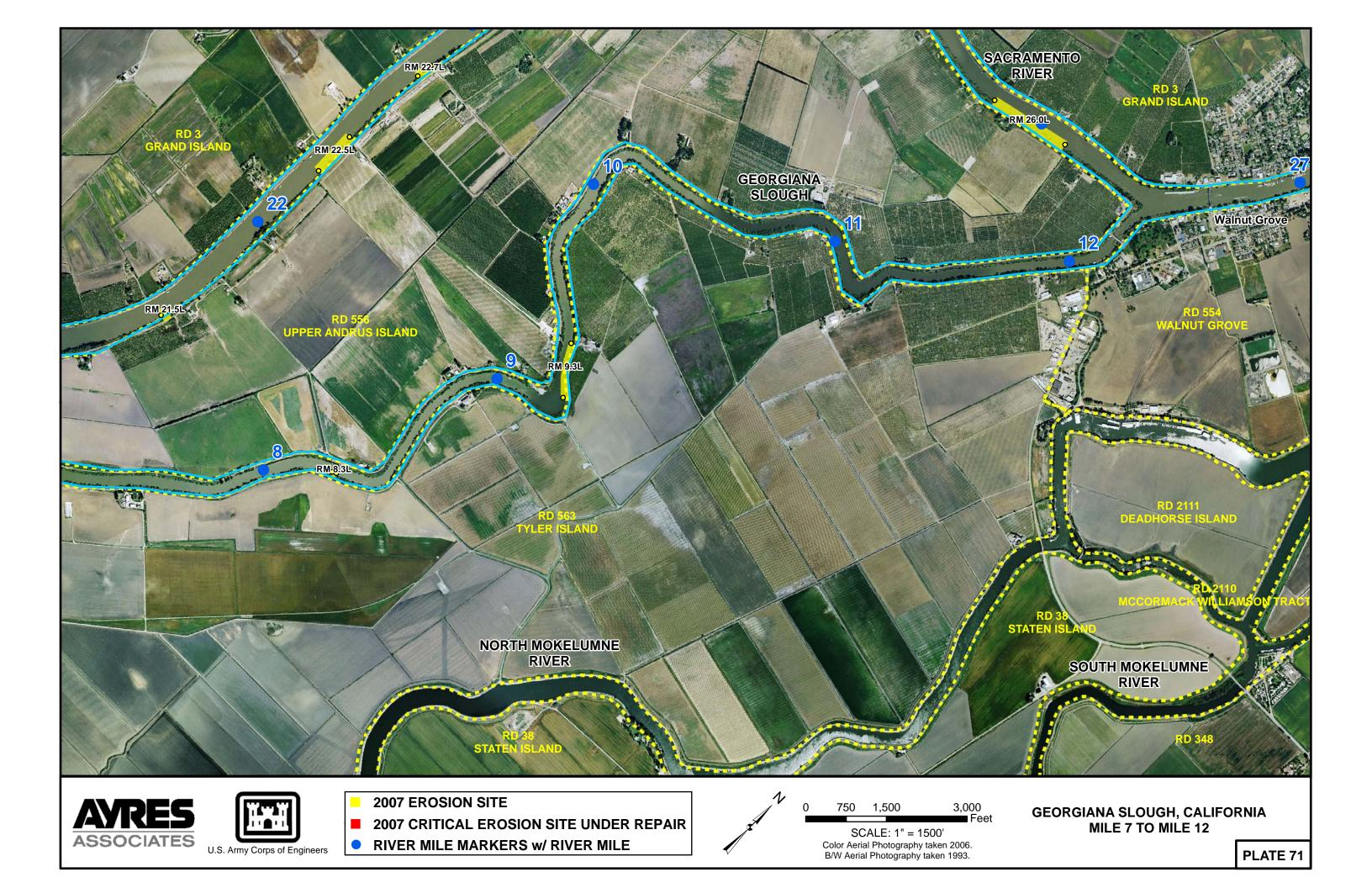



■ 2007 CRITICAL EROSION SITE UNDER REPAIR

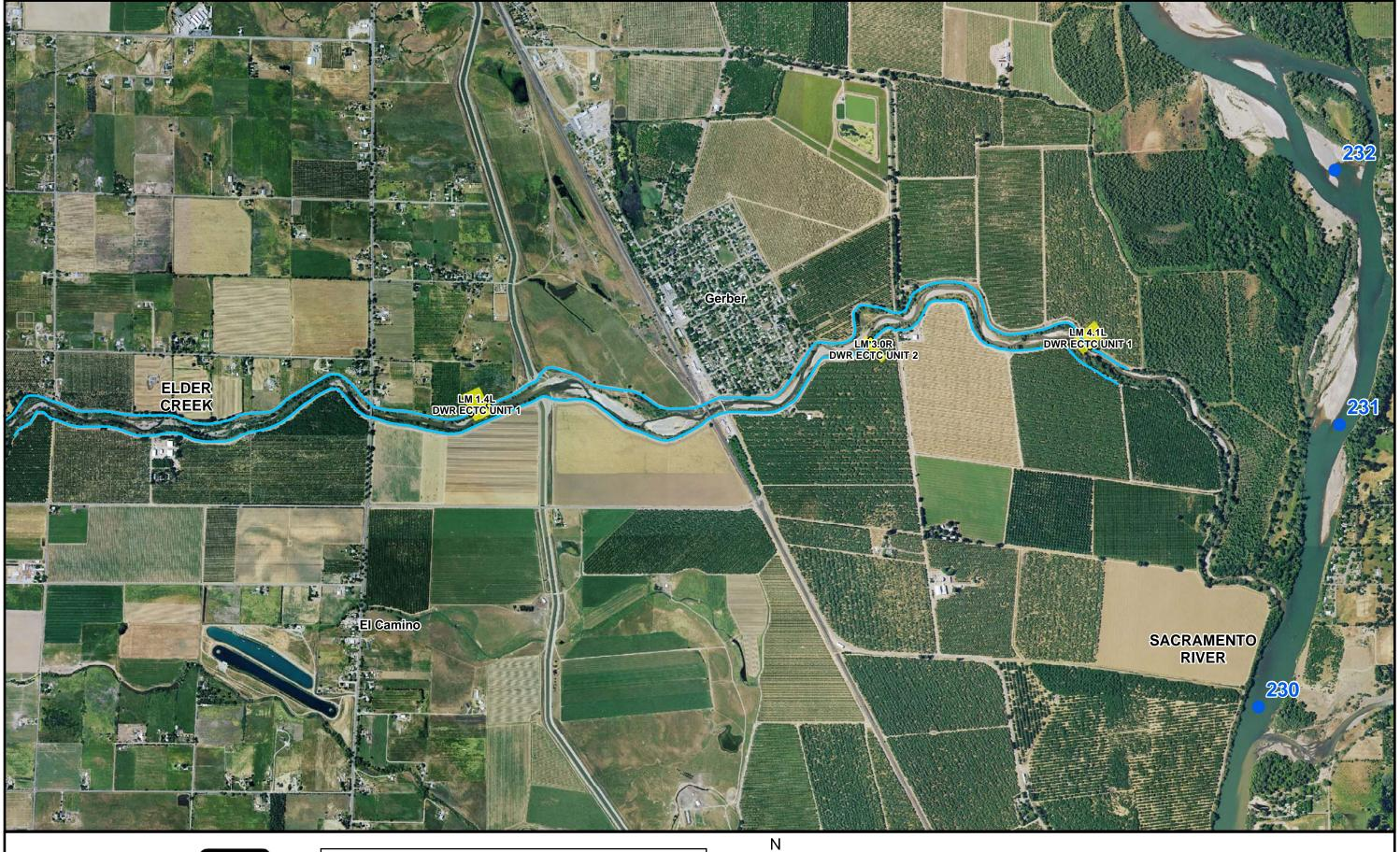
RIVER MILE MARKERS w/ RIVER MILE



THREE MILE SLOUGH, CALIFORNIA MILE 0 TO MILE 3



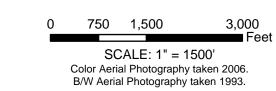




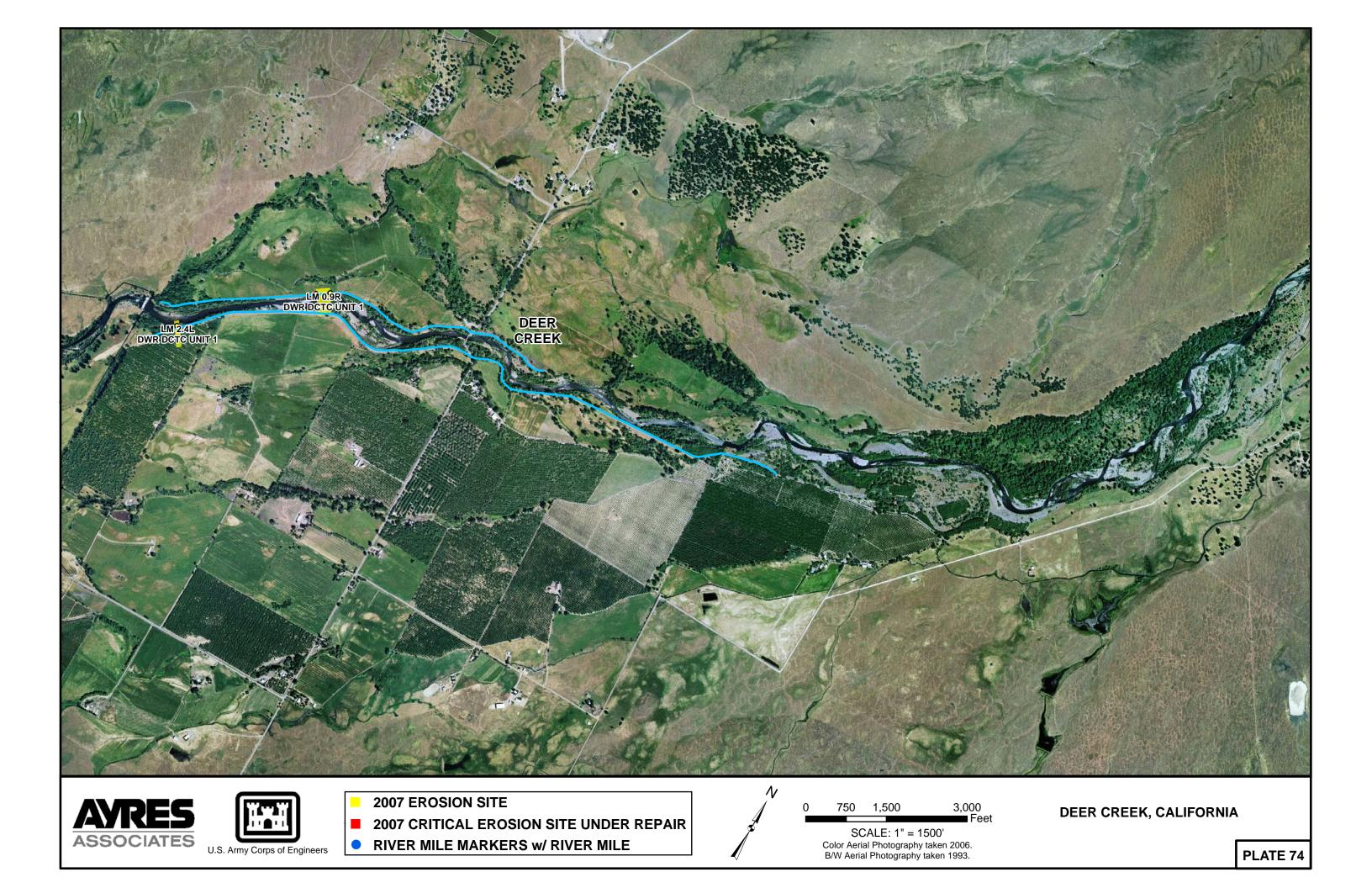




- 2007 EROSION SITE
- 2007 CRITICAL EROSION SITE UNDER REPAIR
- RIVER MILE MARKERS w/ RIVER MILE



ELDER CREEK, CALIFORNIA






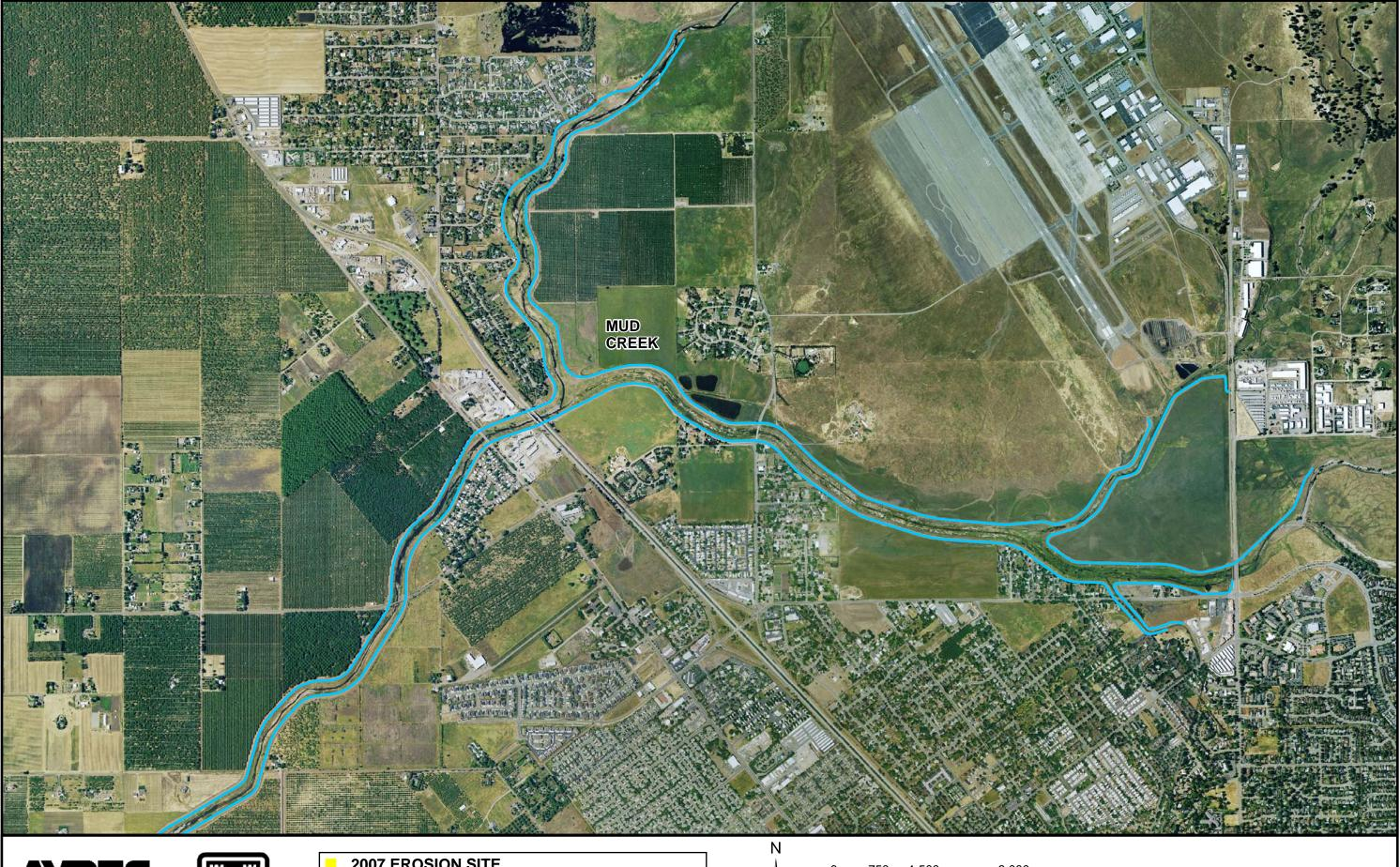




- 2007 CRITICAL EROSION SITE UNDER REPAIR
- RIVER MILE MARKERS w/ RIVER MILE



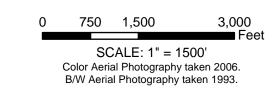
DEER CREEK, CALIFORNIA



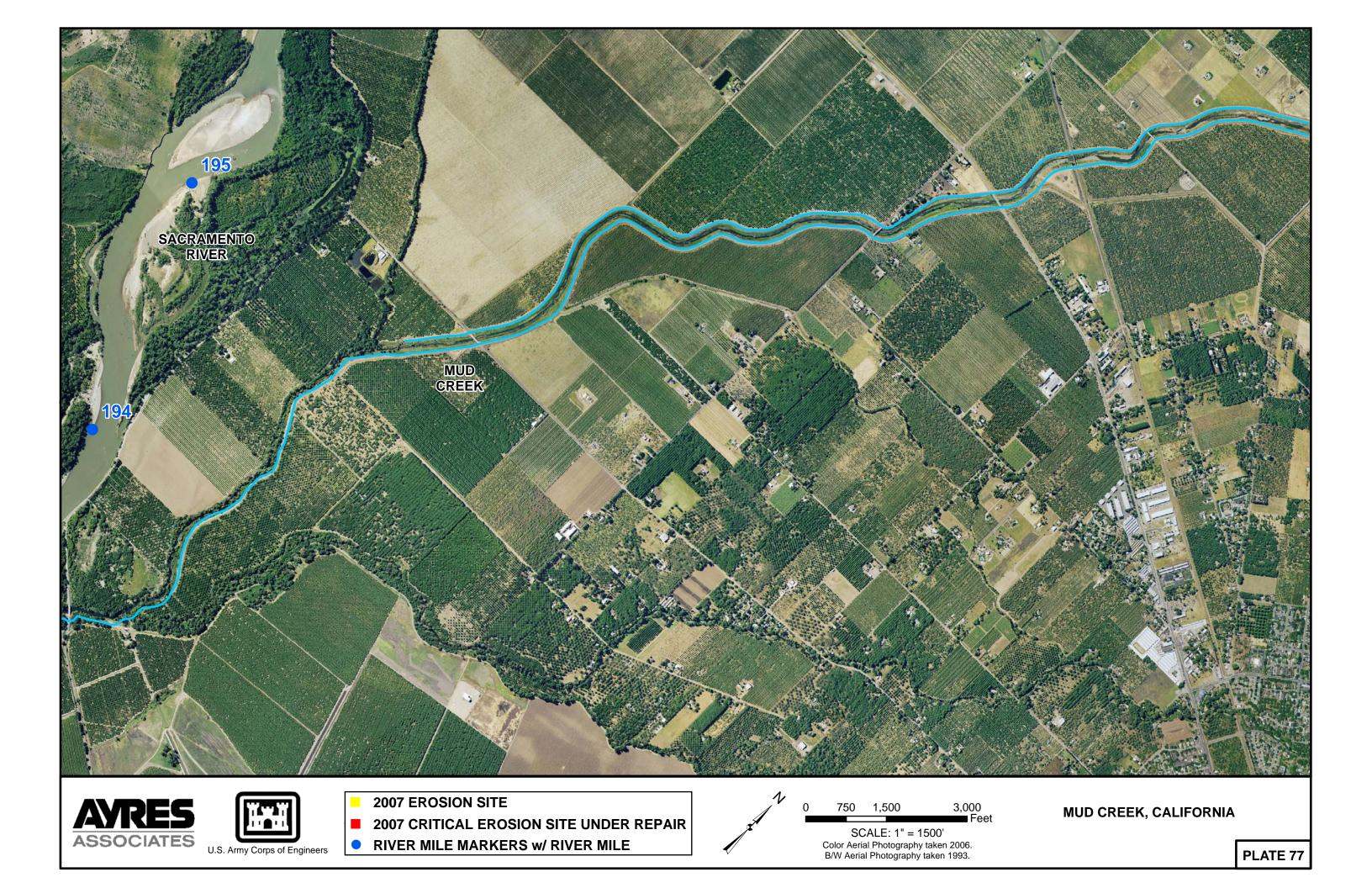


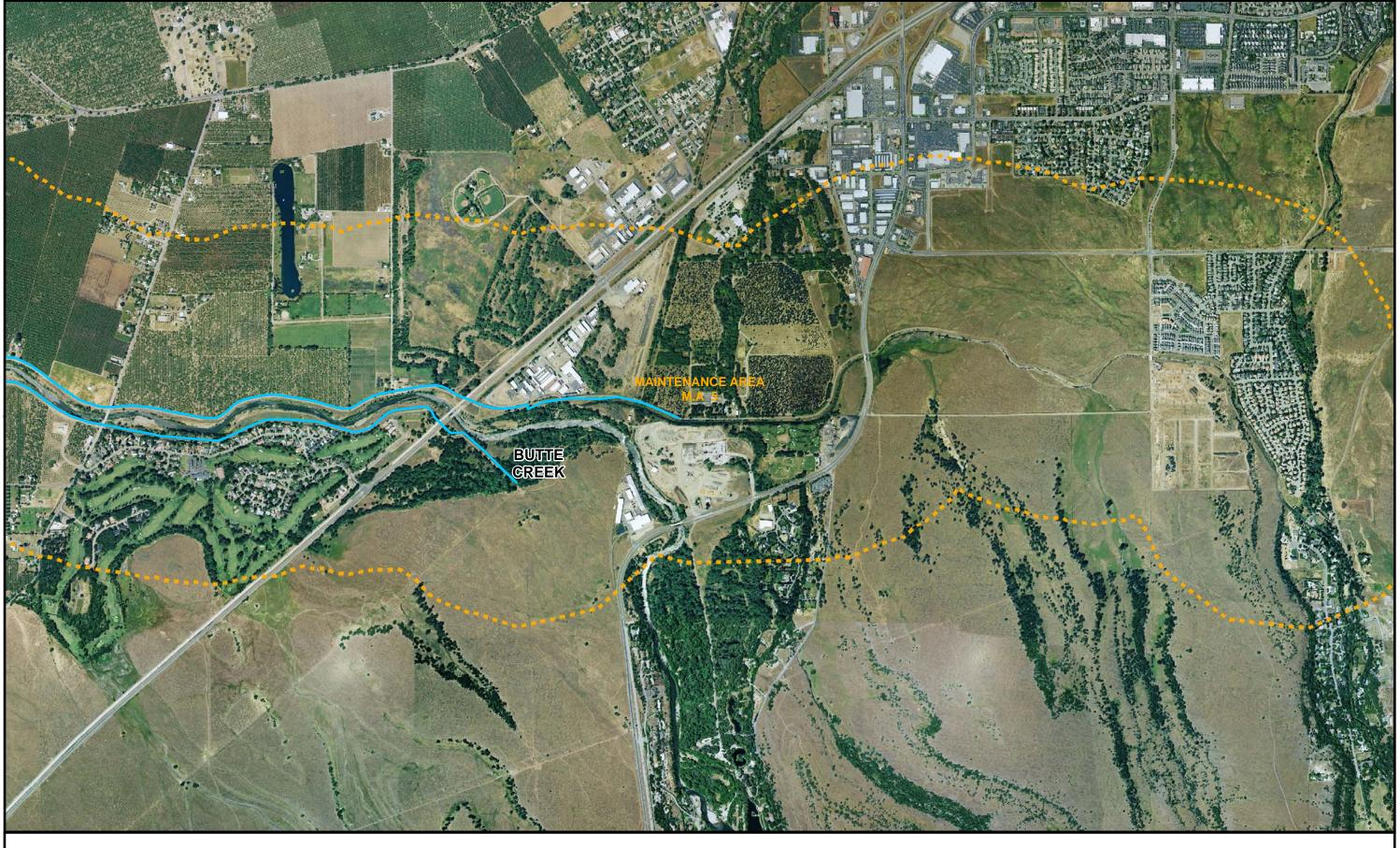


- 2007 EROSION SITE
- 2007 CRITICAL EROSION SITE UNDER REPAIR
- RIVER MILE MARKERS w/ RIVER MILE



MUD CREEK, CALIFORNIA



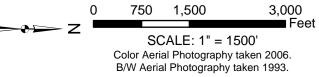




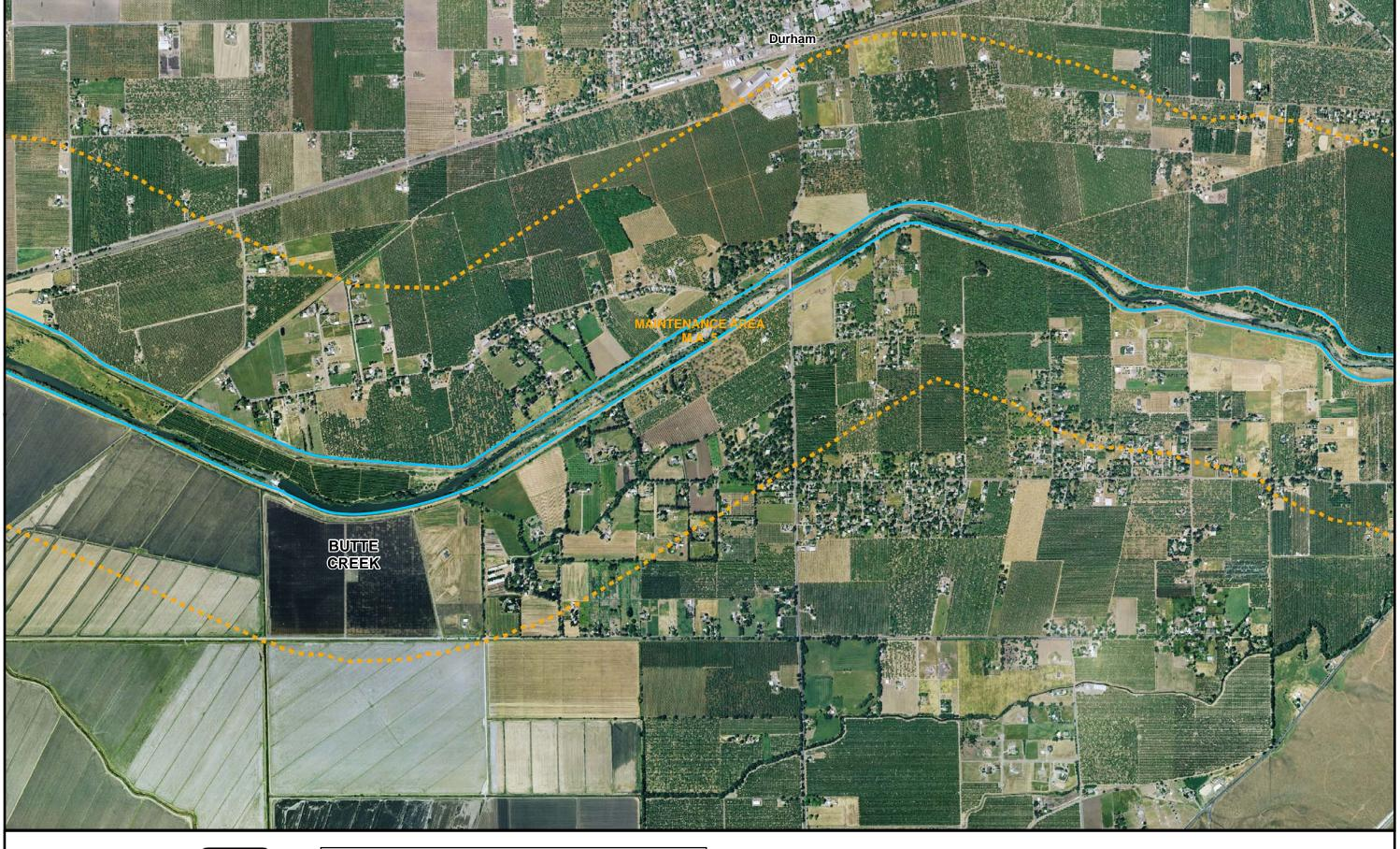


■ 2007 CRITICAL EROSION SITE UNDER REPAIR

RIVER MILE MARKERS w/ RIVER MILE



BUTTE CREEK, CALIFORNIA

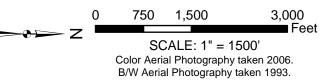






2007 CRITICAL EROSION SITE UNDER REPAIR

RIVER MILE MARKERS w/ RIVER MILE



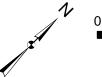
3,000 BUTTE CREEK, CALIFORNIA



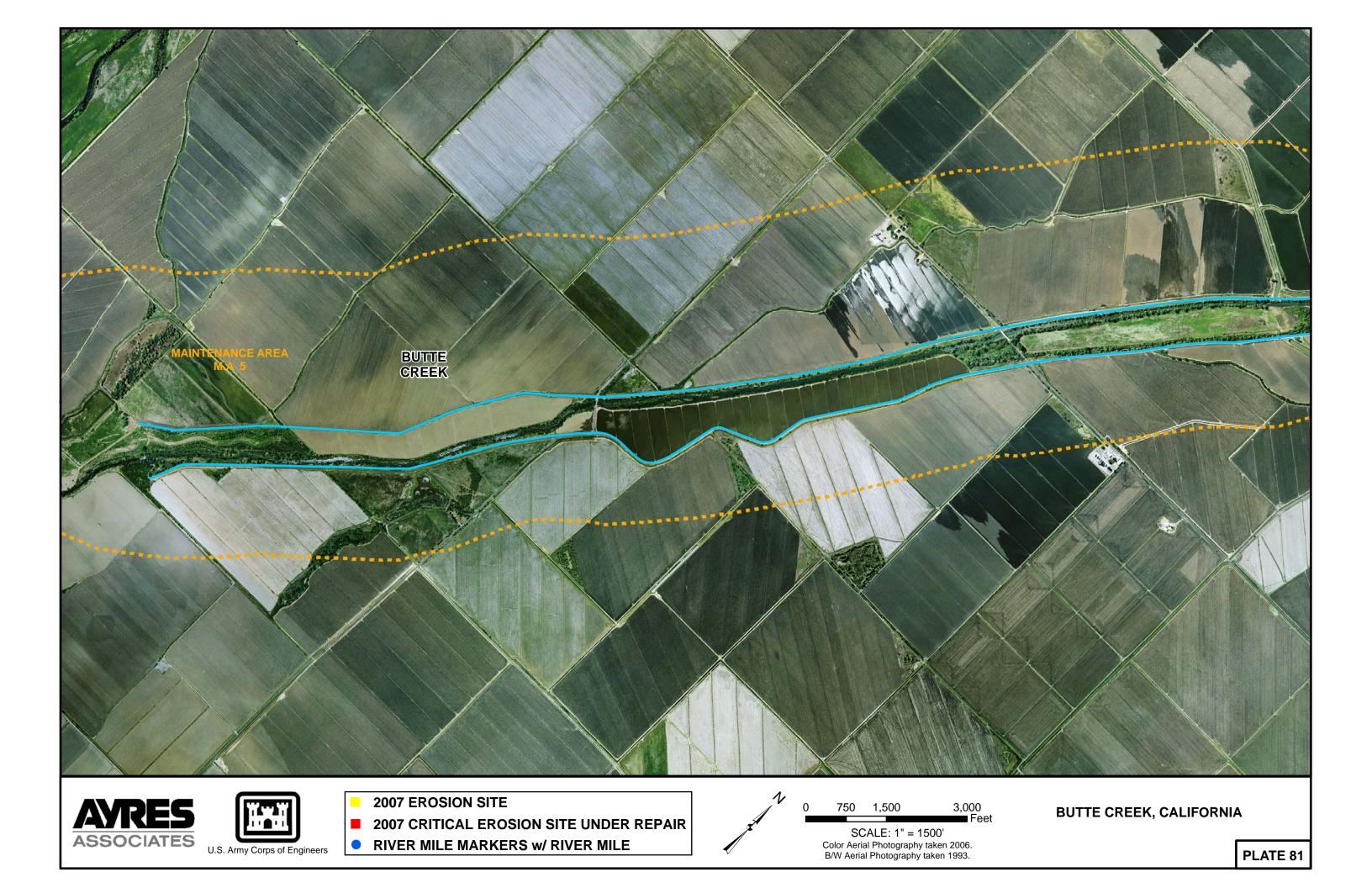


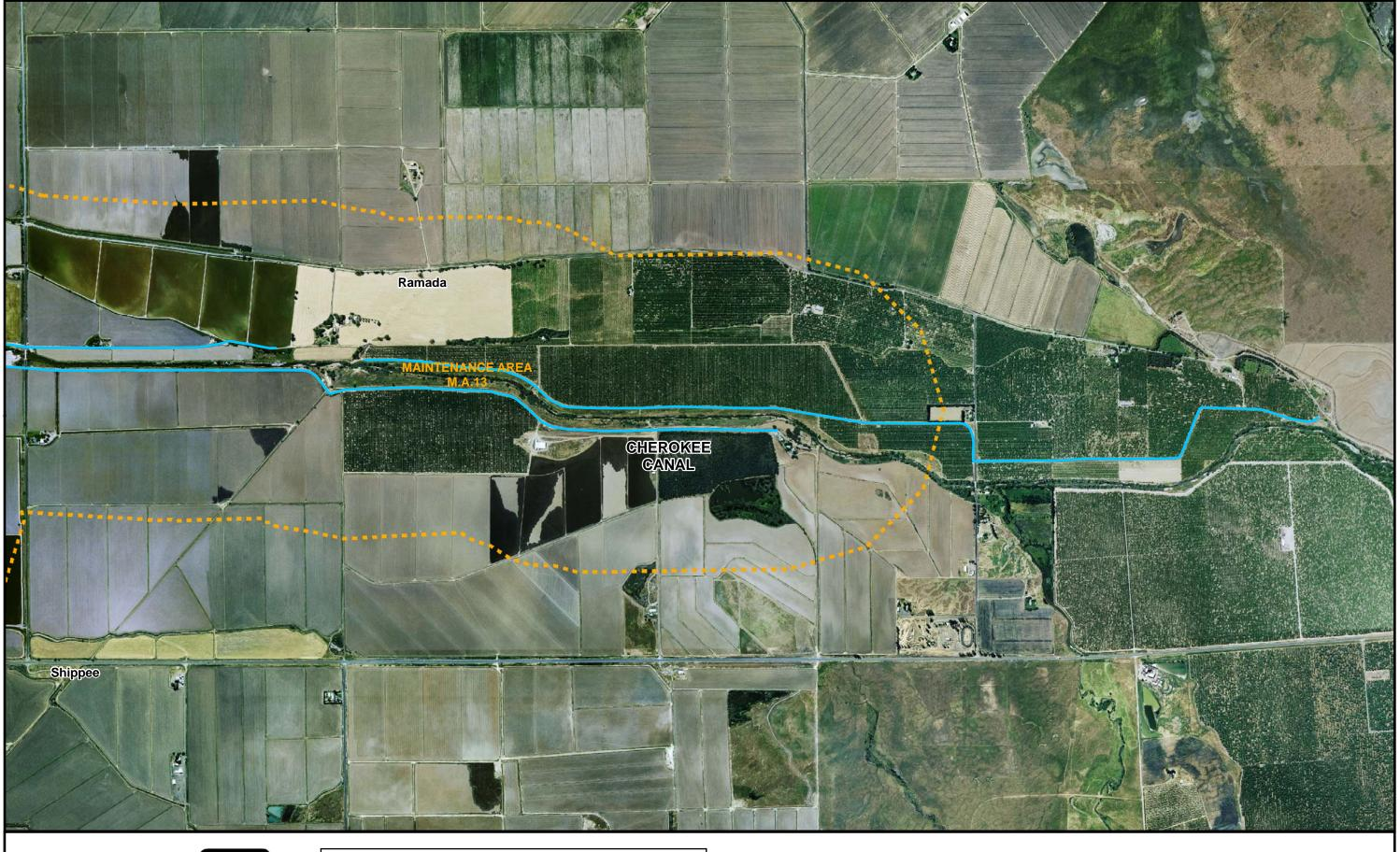


RIVER MILE MARKERS w/ RIVER MILE



3,000 Feet SCALE: 1" = 1500' Color Aerial Photography taken 2006. B/W Aerial Photography taken 1993.



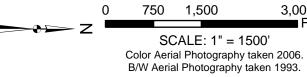






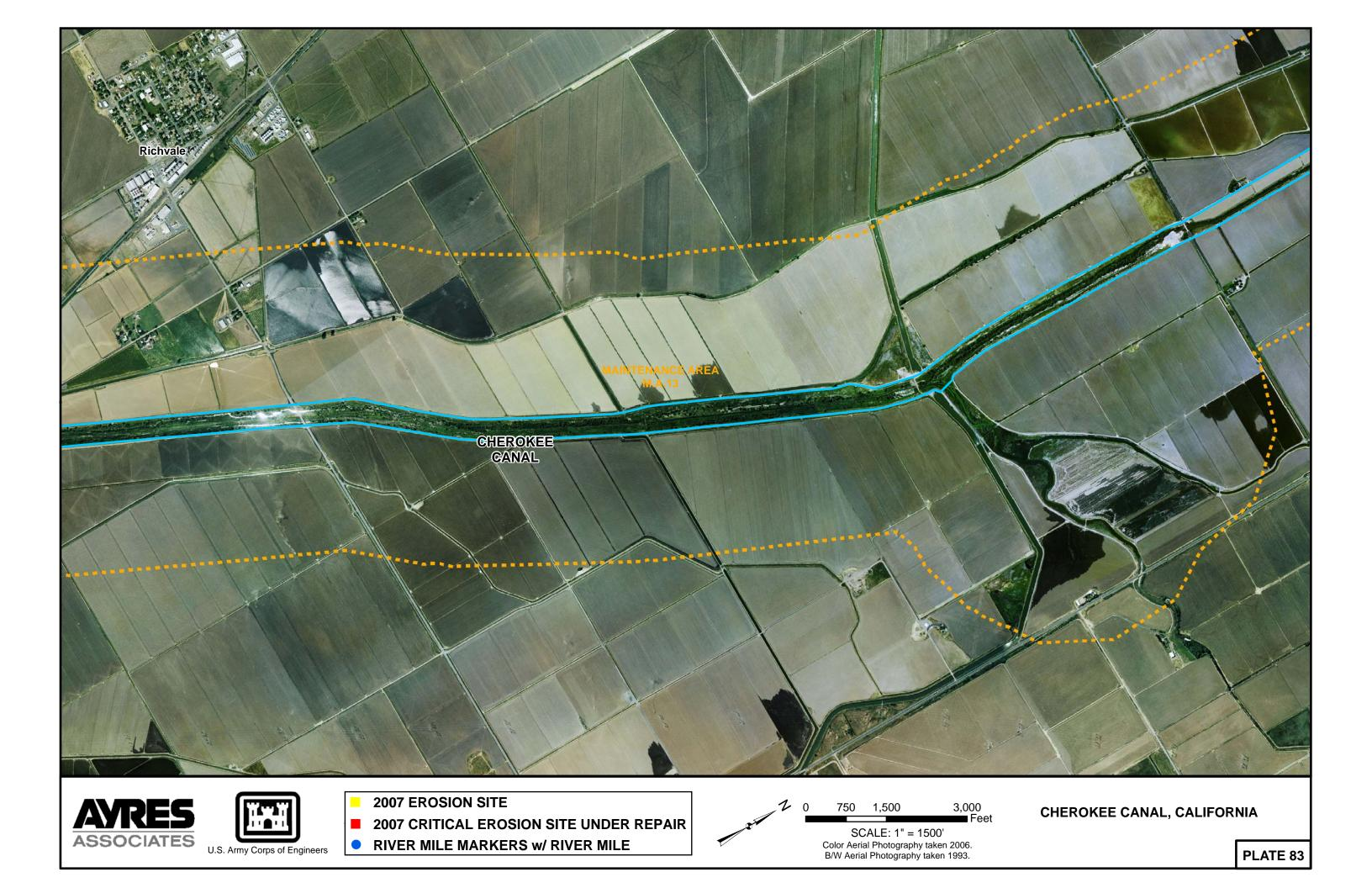
■ 2007 CRITICAL EROSION SITE UNDER REPAIR


RIVER MILE MARKERS w/ RIVER MILE



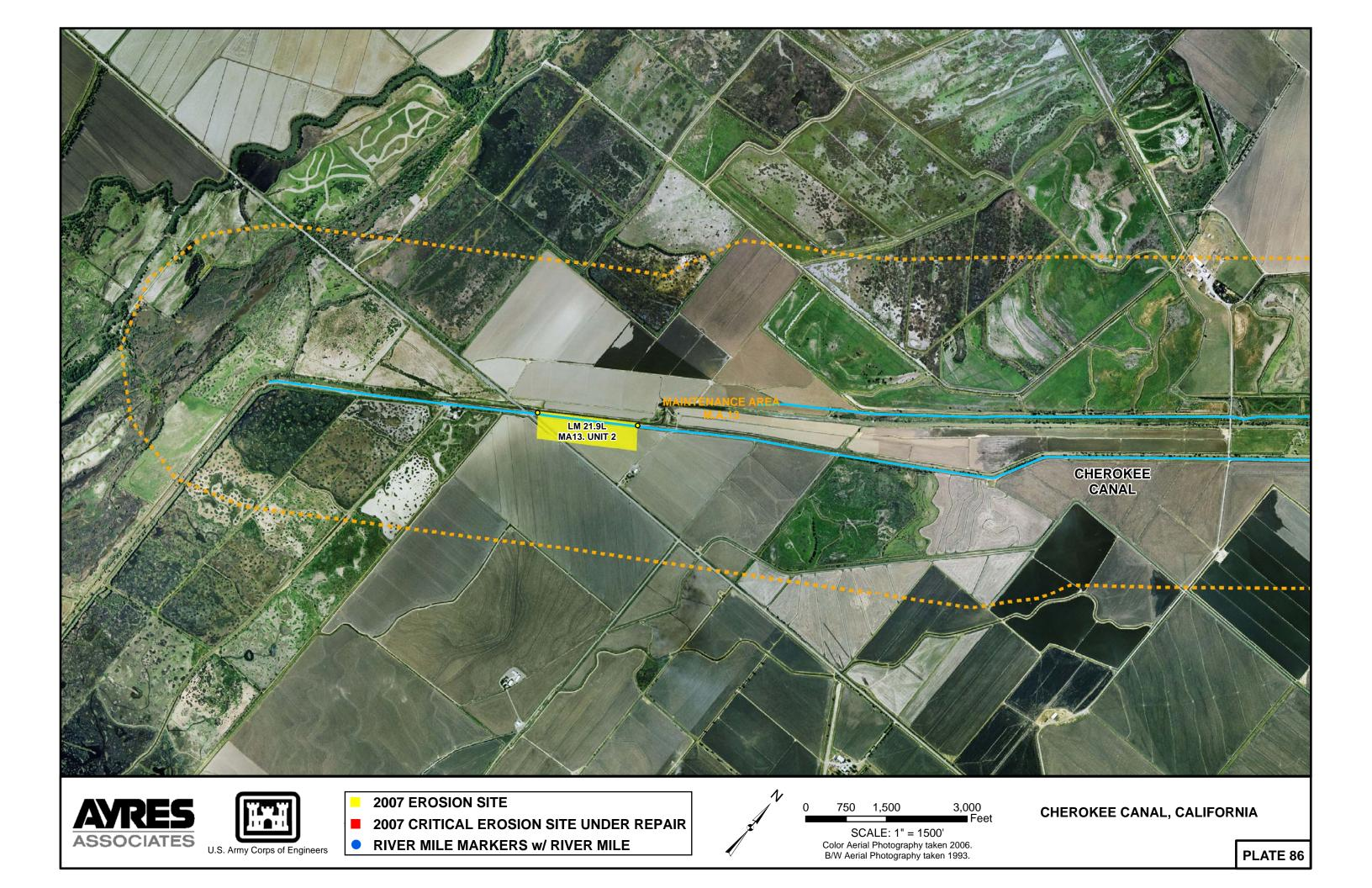
3,000 Feet

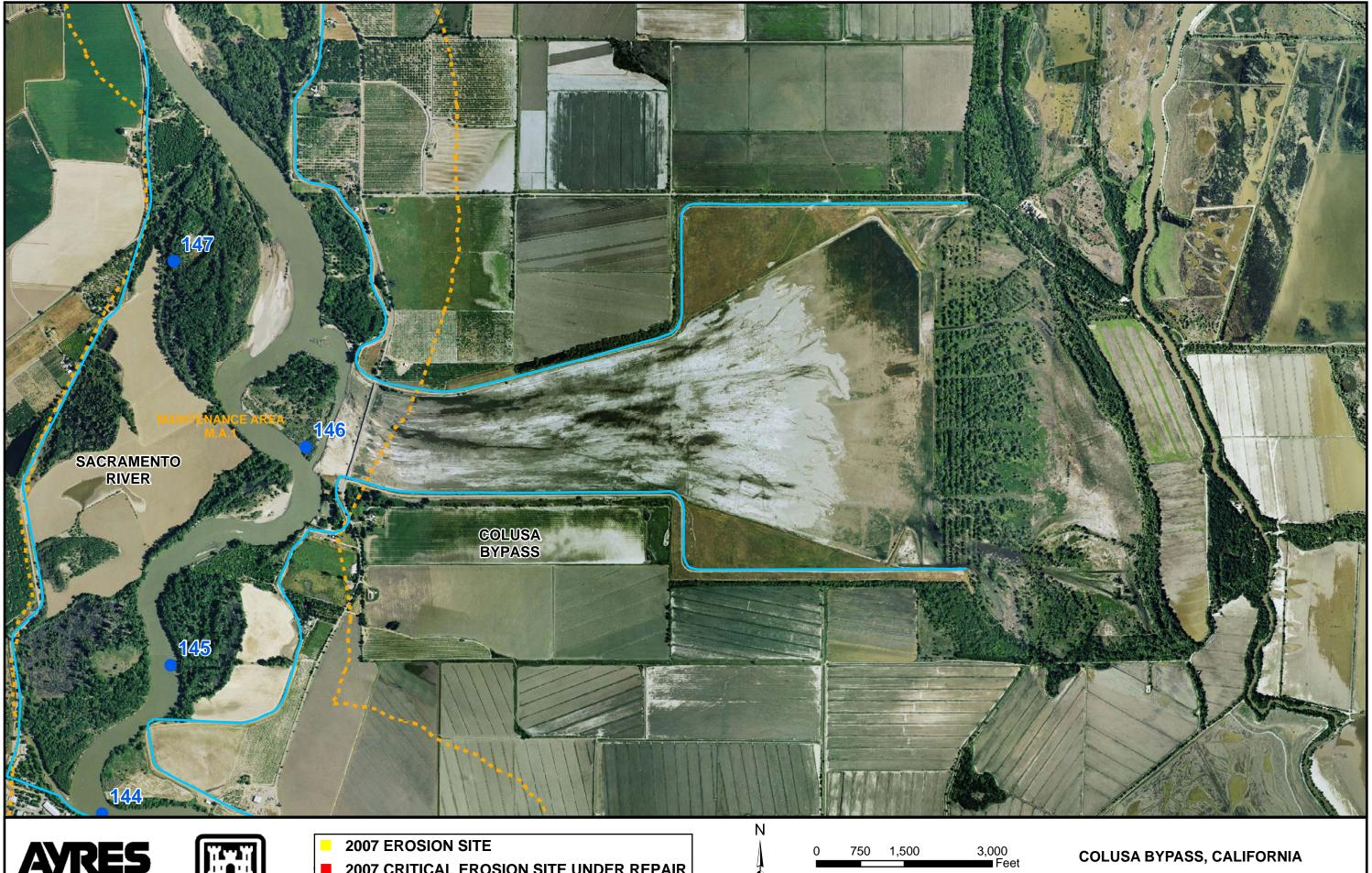
CHEROKEE CANAL, CALIFORNIA









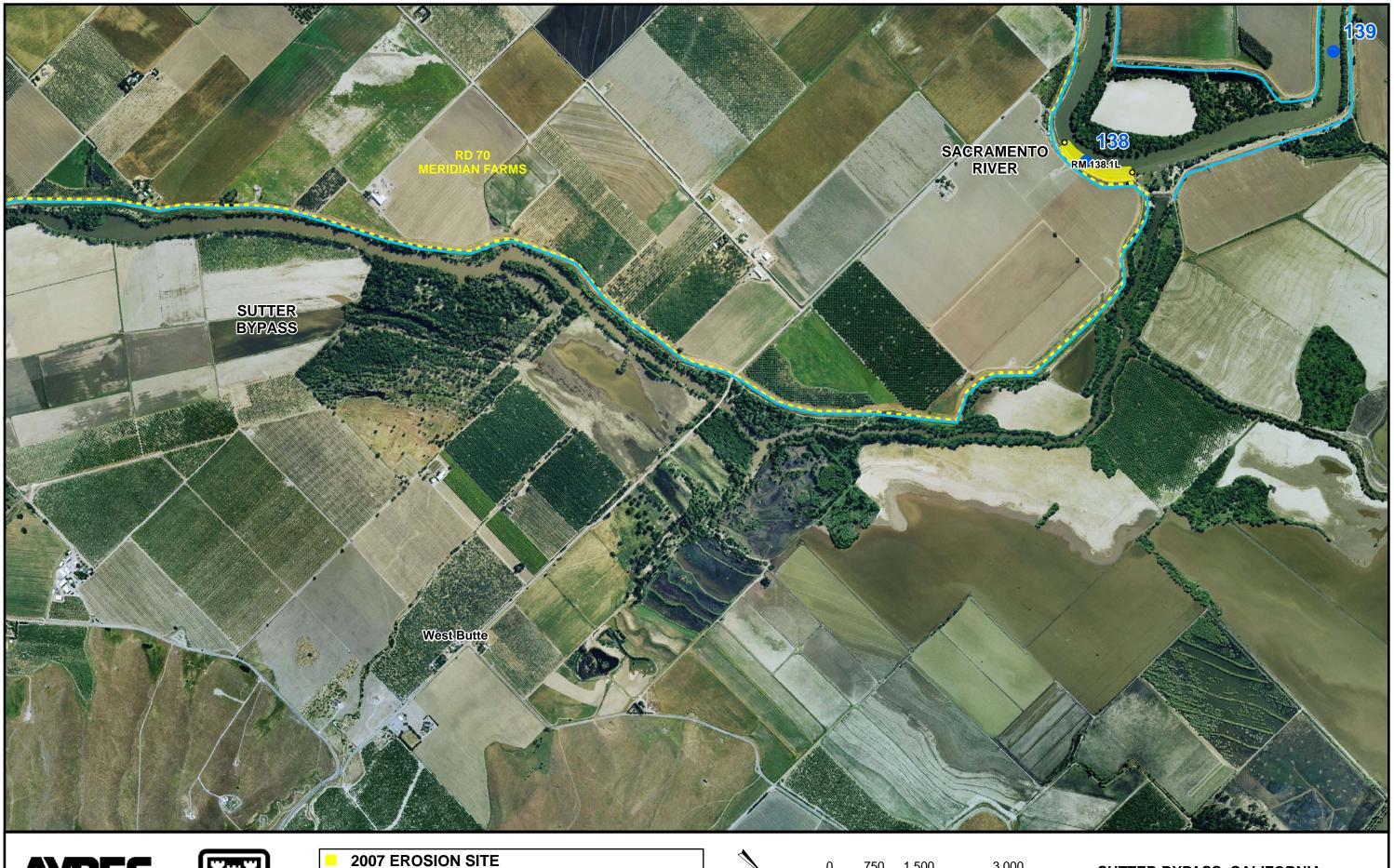






RIVER MILE MARKERS w/ RIVER MILE

SCALE: 1" = 1500' Color Aerial Photography taken 2006. B/W Aerial Photography taken 1993.







RIVER MILE MARKERS w/ RIVER MILE



3,000 Feet SCALE: 1" = 1500' Color Aerial Photography taken 2006. B/W Aerial Photography taken 1993.

SUTTER BYPASS, CALIFORNIA







■ 2007 CRITICAL EROSION SITE UNDER REPAIR

RIVER MILE MARKERS w/ RIVER MILE



3,000 Feet 1,500 SCALE: 1" = 1500' Color Aerial Photography taken 2006. B/W Aerial Photography taken 1993.

SUTTER BYPASS, CALIFORNIA







RIVER MILE MARKERS w/ RIVER MILE



SCALE: 1" = 1500' Color Aerial Photography taken 2006. B/W Aerial Photography taken 1993.

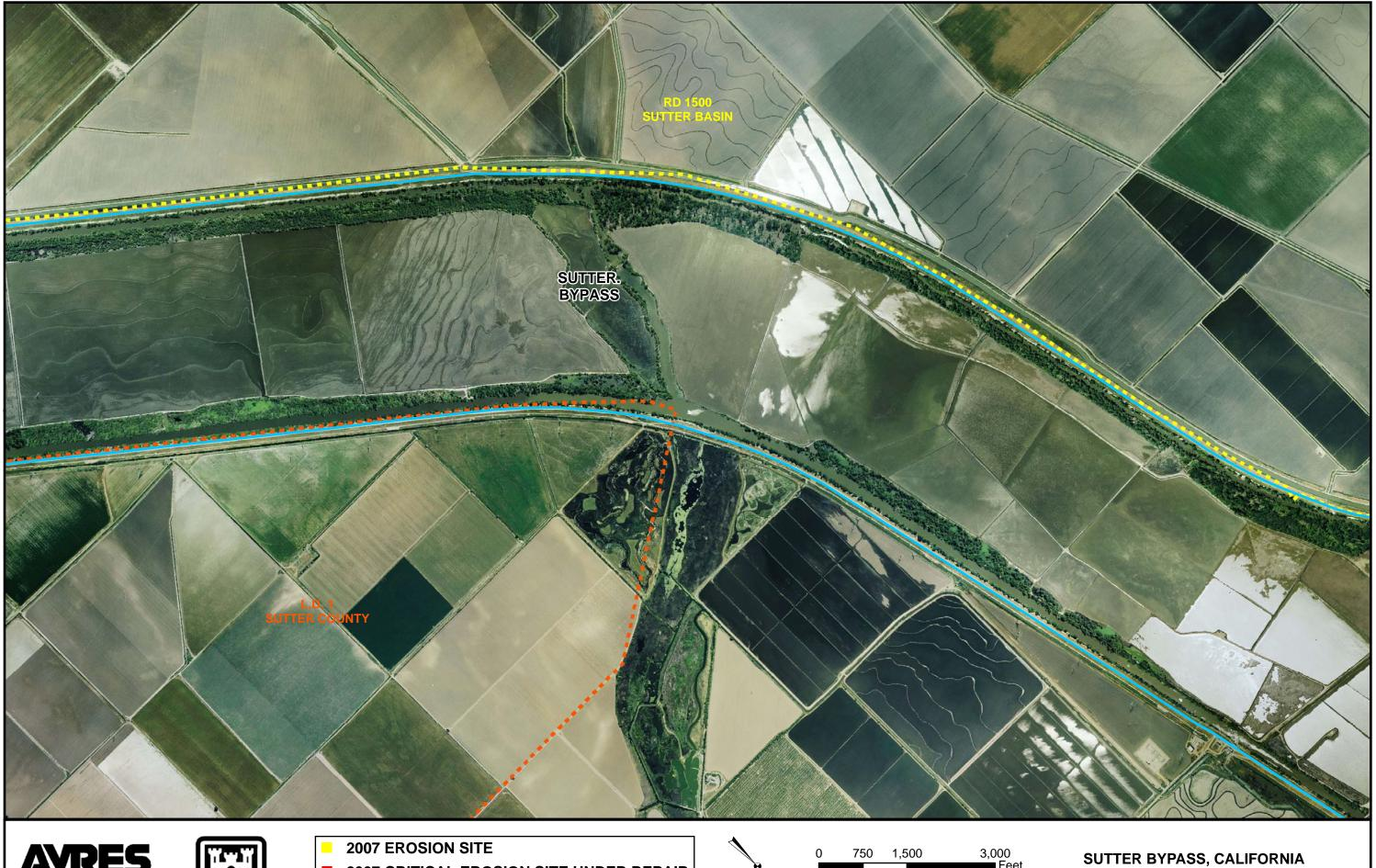






RIVER MILE MARKERS w/ RIVER MILE

SCALE: 1" = 1500' Color Aerial Photography taken 2006. B/W Aerial Photography taken 1993.





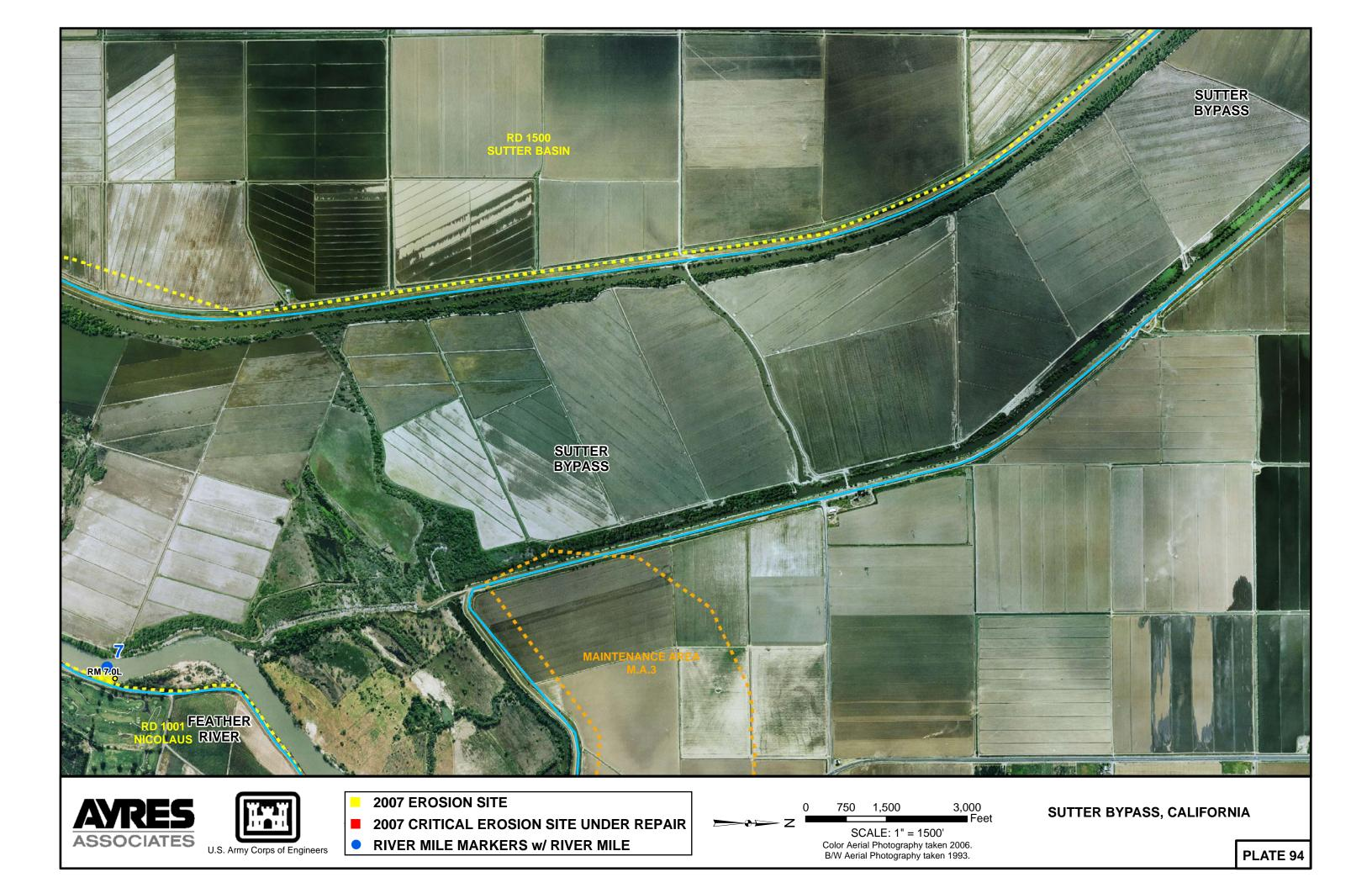


RIVER MILE MARKERS w/ RIVER MILE



3,000 Feet SCALE: 1" = 1500' Color Aerial Photography taken 2006. B/W Aerial Photography taken 1993.











2007 CRITICAL EROSION SITE UNDER REPAIR
 RIVER MILE MARKERS w/ RIVER MILE

→

SCALE: 1" = 1500'
Color Aerial Photography taken 2006.
B/W Aerial Photography taken 1993.

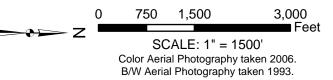
SUTTER BYPASS, CALIFORNIA








RIVER MILE MARKERS w/ RIVER MILE



SUTTER BYPASS, CALIFORNIA







■ 2007 CRITICAL EROSION SITE UNDER REPAIR

RIVER MILE MARKERS w/ RIVER MILE

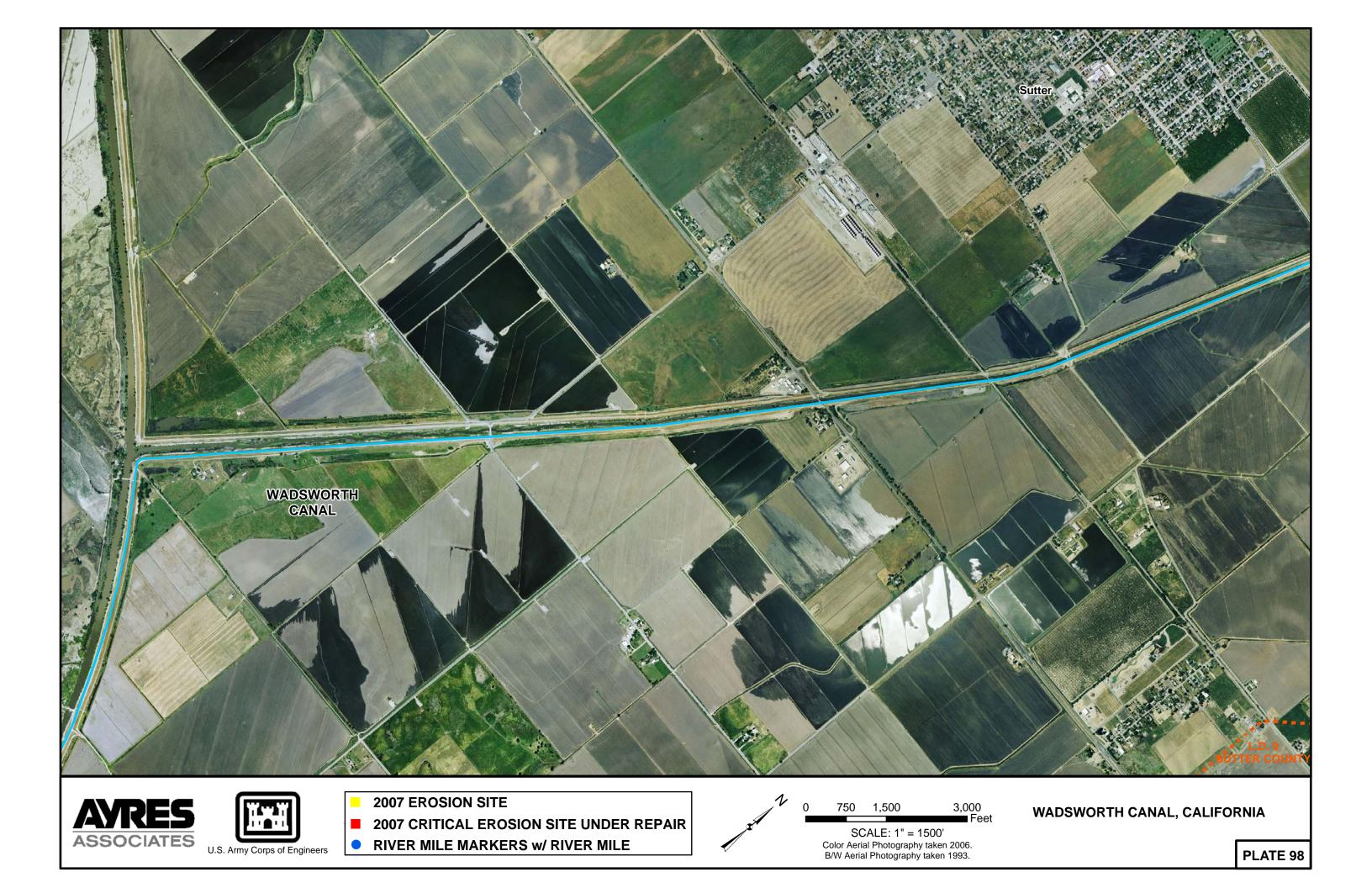
0 750 1,500 3,000

SCALE: 1" = 1500'

Color Aerial Photography taken 2006.

B/W Aerial Photography taken 1993.

WADSWORTH CANAL, CALIFORNIA



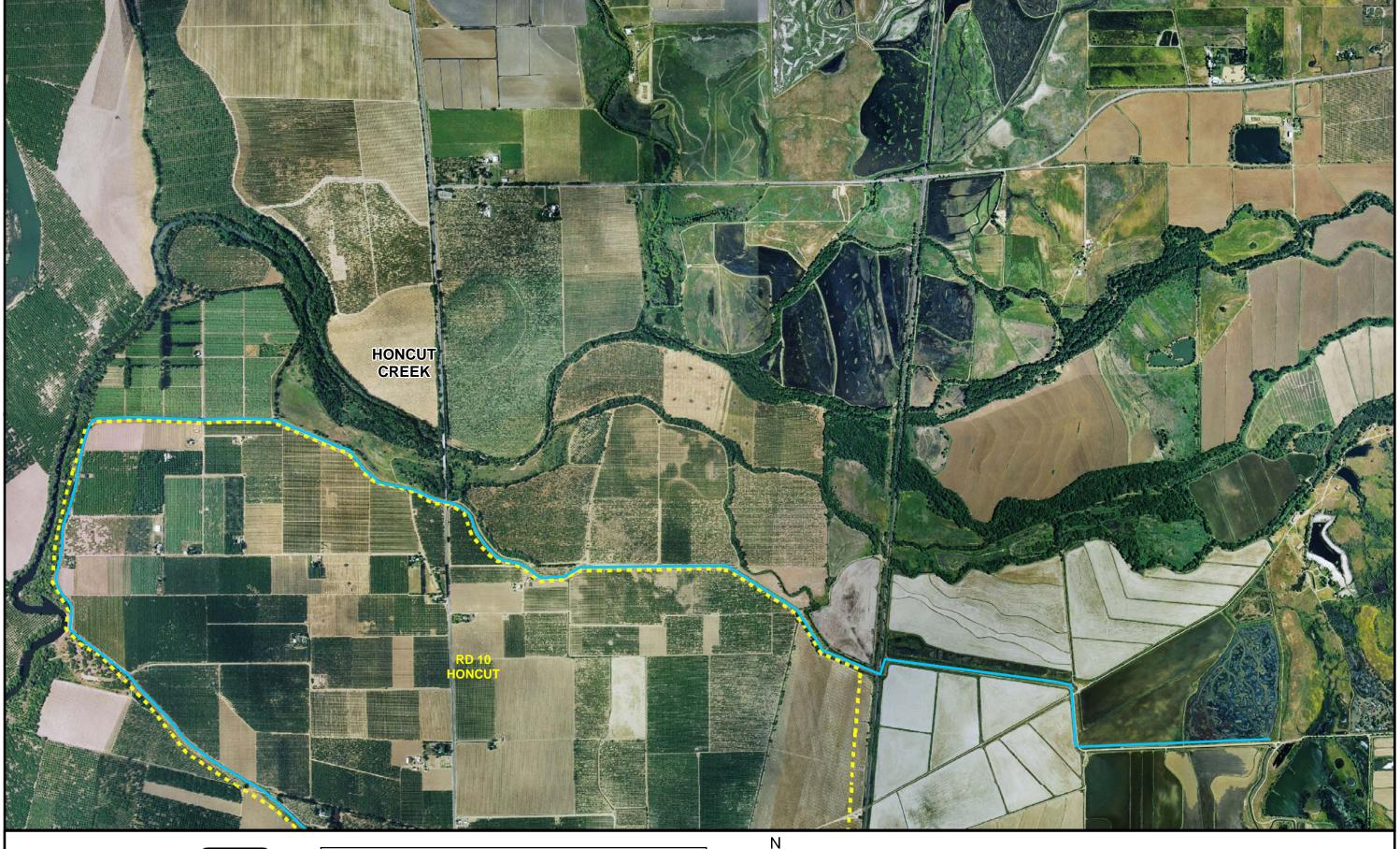






RIVER MILE MARKERS w/ RIVER MILE

3,000 Feet SCALE: 1" = 1500' Color Aerial Photography taken 2006. B/W Aerial Photography taken 1993.







■ 2007 CRITICAL EROSION SITE UNDER REPAIR

RIVER MILE MARKERS w/ RIVER MILE

0 750 1,500 3,000

SCALE: 1" = 1500'

Color Aerial Photography taken 2006.

B/W Aerial Photography taken 1993.

HONCUT CREEK, CALIFORNIA