



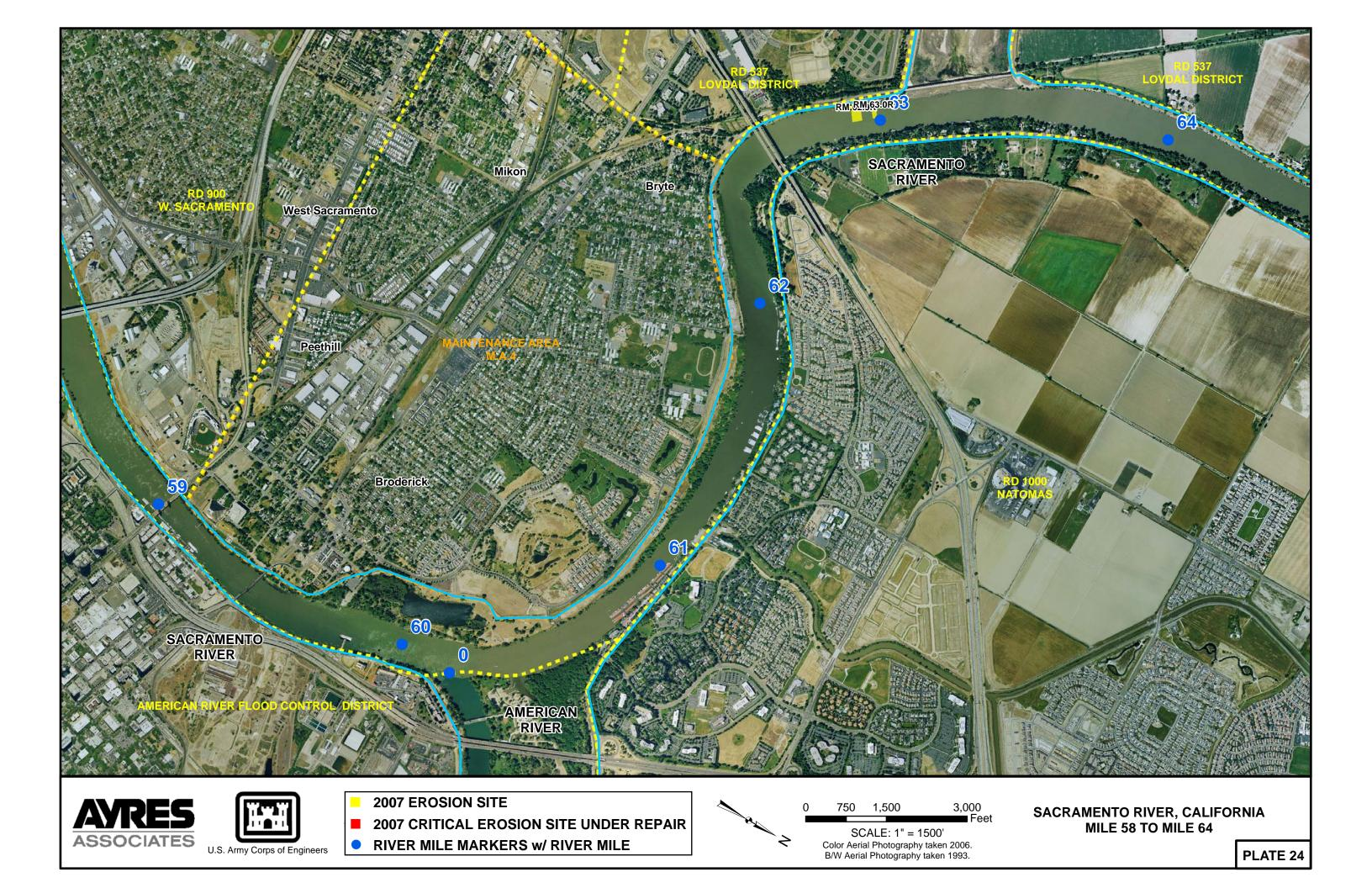


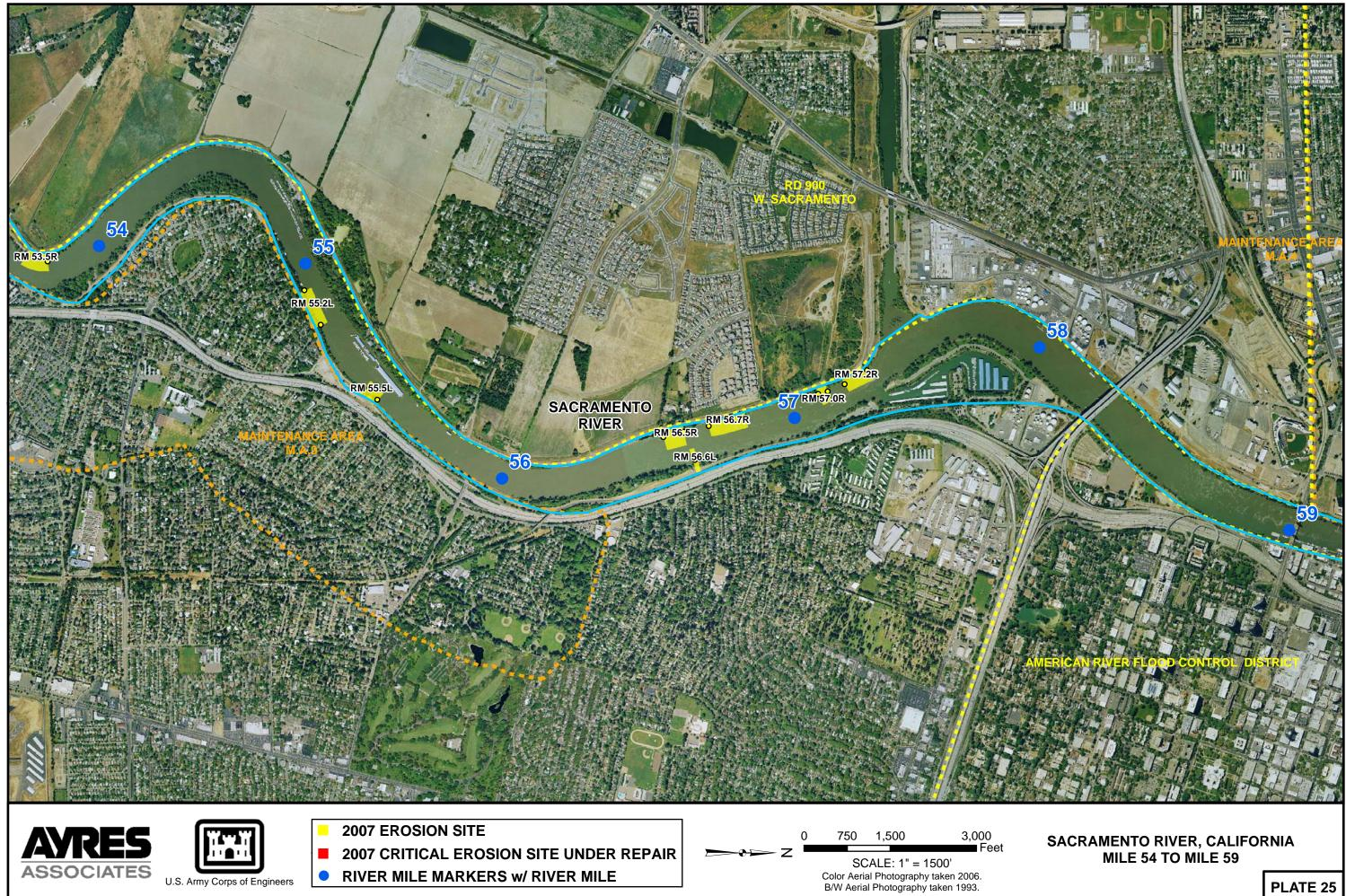


RIVER MILE MARKERS w/ RIVER MILE

# SACRAMENTO RIVER, CALIFORNIA MILE 65 TO MILE 70

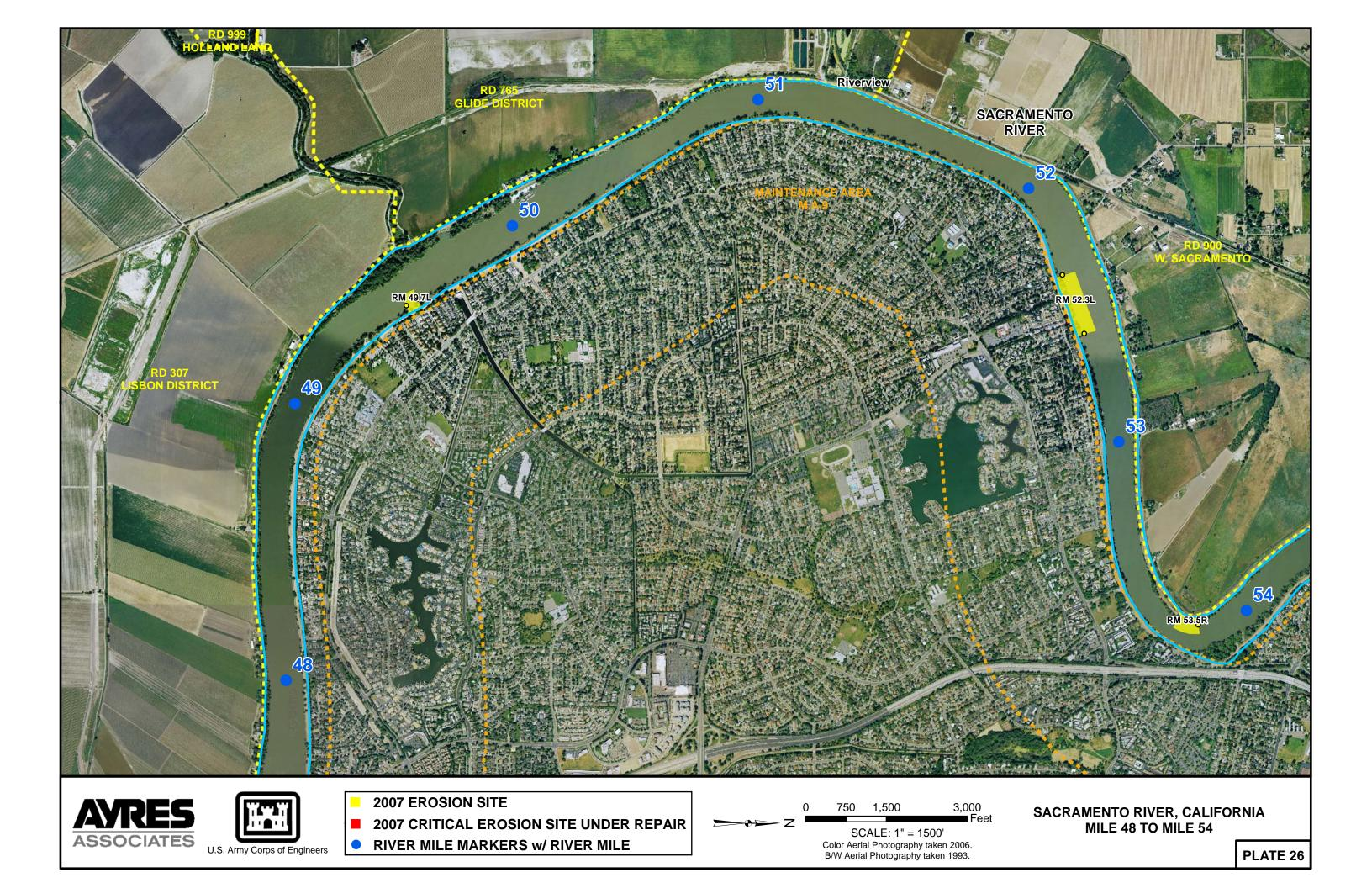
SCALE: 1" = 1500' Color Aerial Photography taken 2006. B/W Aerial Photography taken 1993.

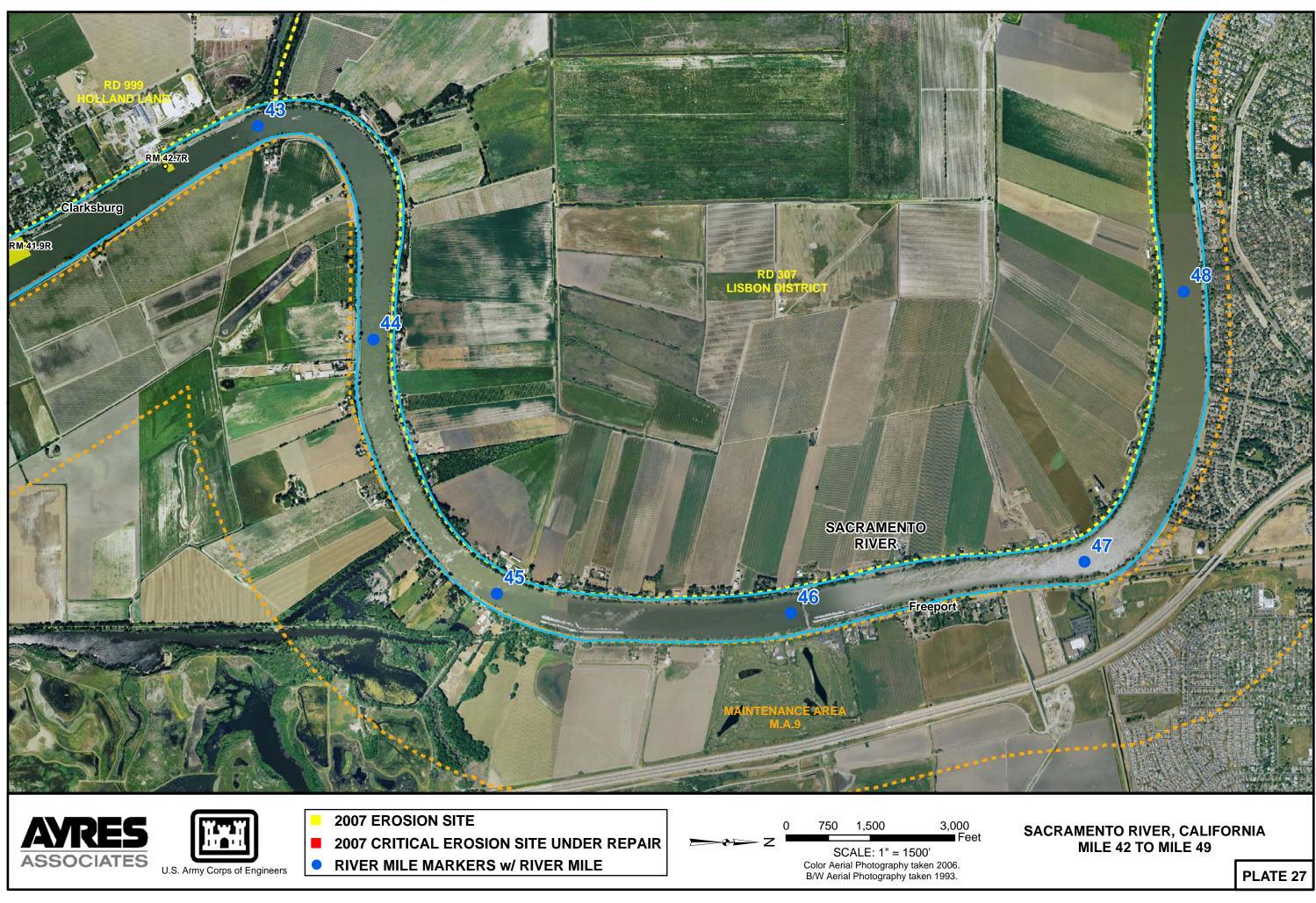


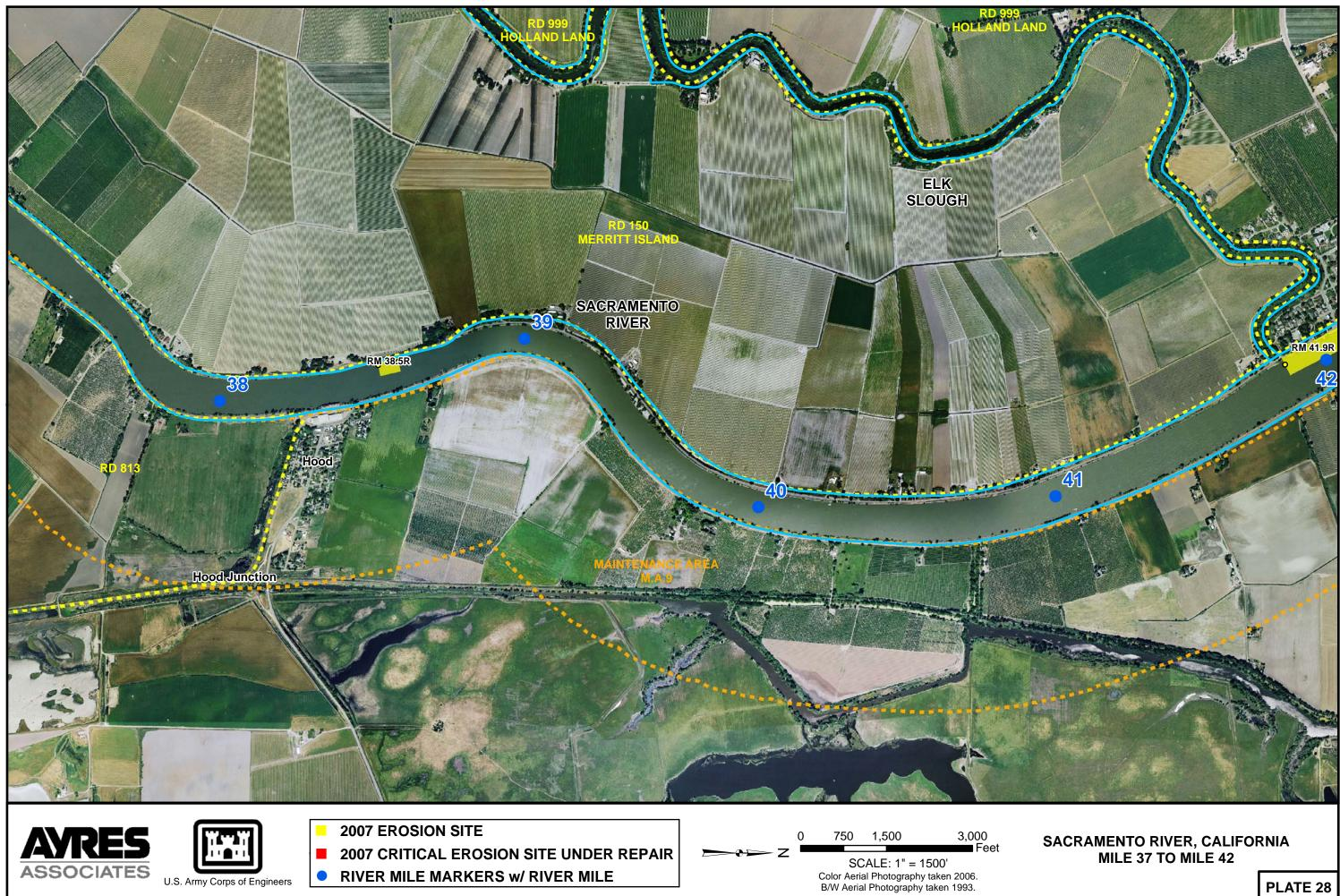


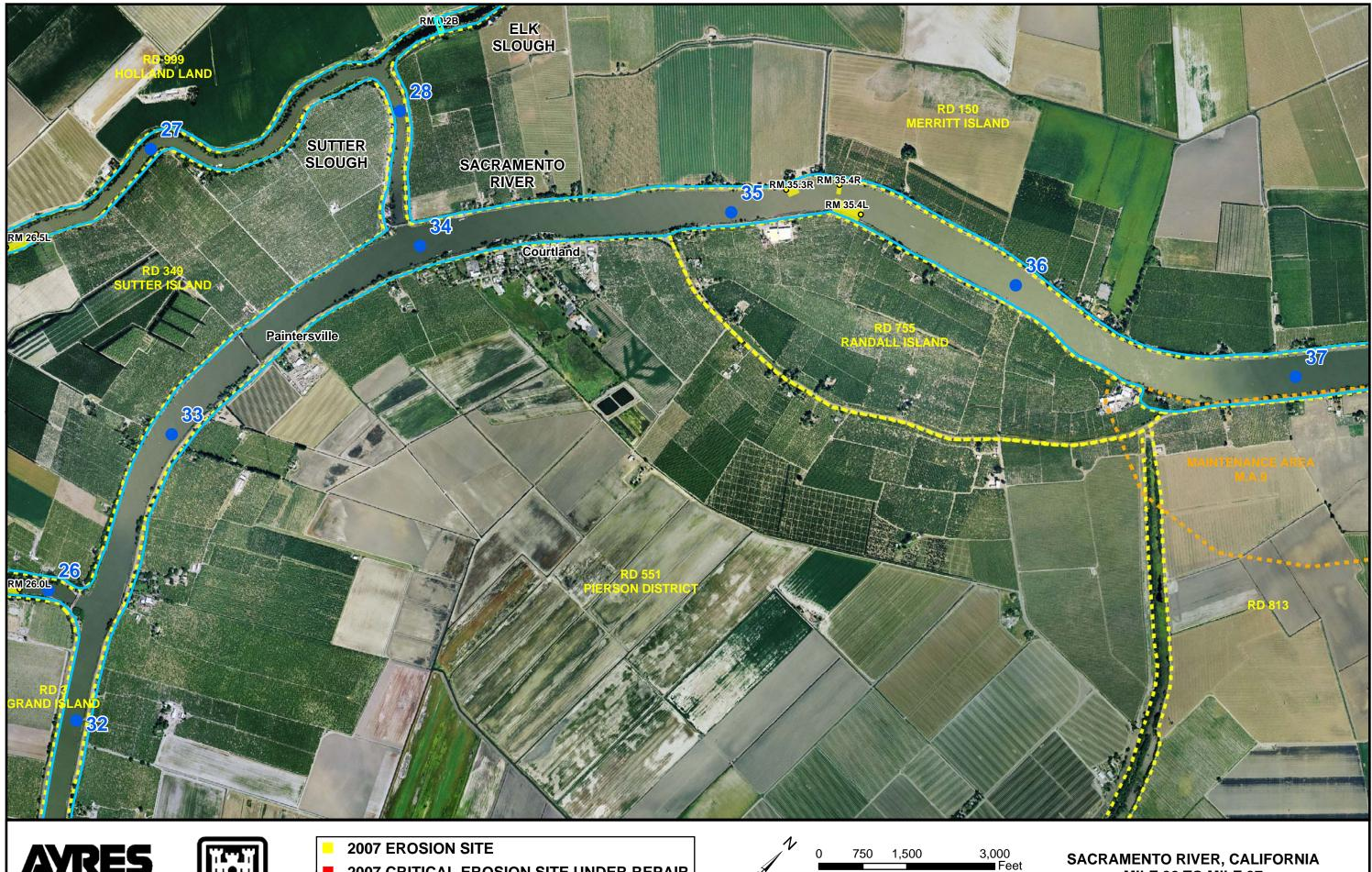
RIVER MILE MARKERS w/ RIVER MILE

SCALE: 1" = 1500' Color Aerial Photography taken 2006. B/W Aerial Photography taken 1993.







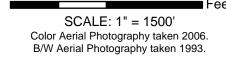






**2007 CRITICAL EROSION SITE UNDER REPAIR** 

RIVER MILE MARKERS w/ RIVER MILE



SACRAMENTO RIVER, CALIFORNIA MILE 32 TO MILE 37







RIVER MILE MARKERS w/ RIVER MILE

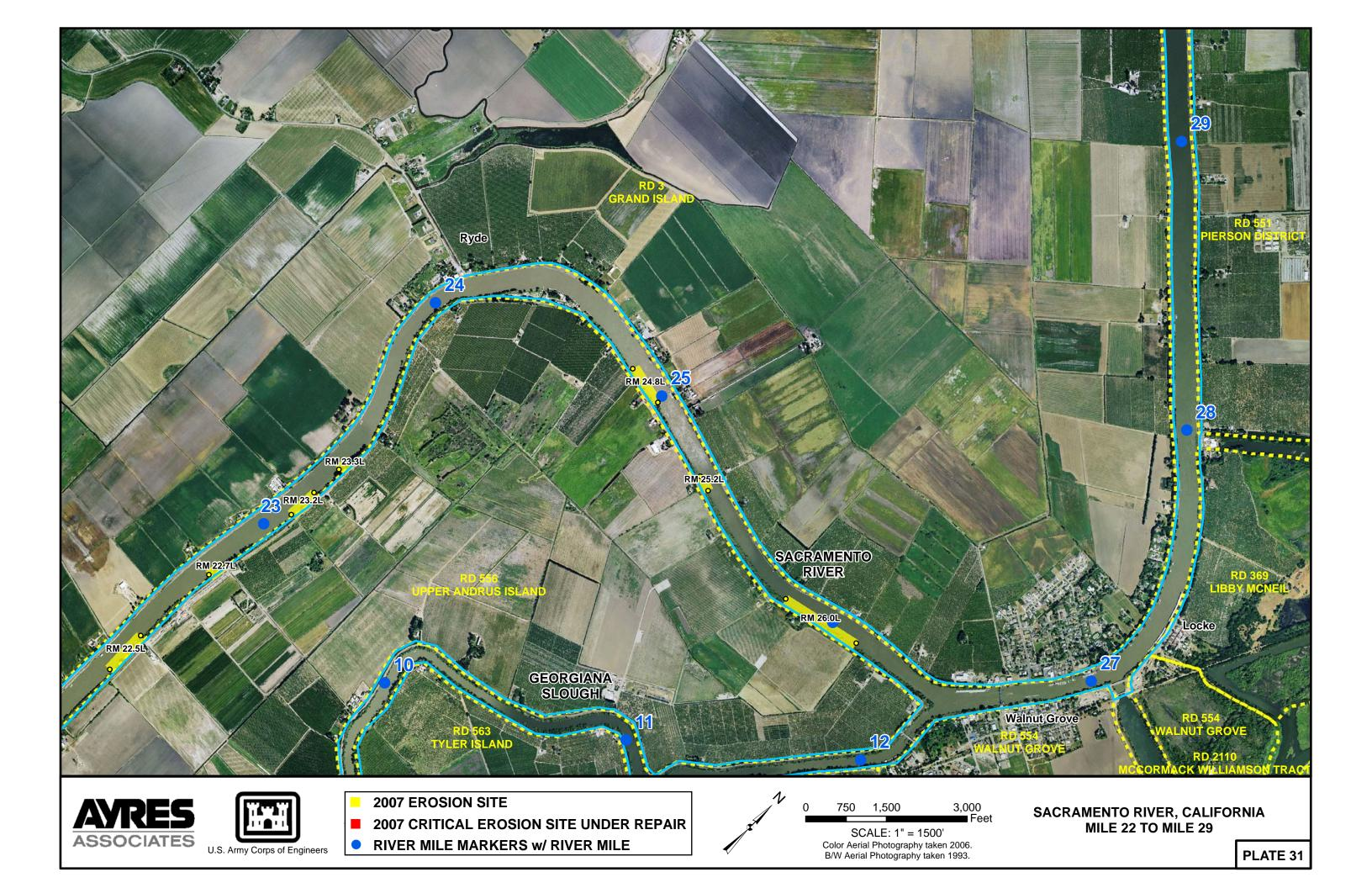
3,000 Feet SCALE: 1" = 1500' Color Aerial Photography taken 2006. B/W Aerial Photography taken 1993.

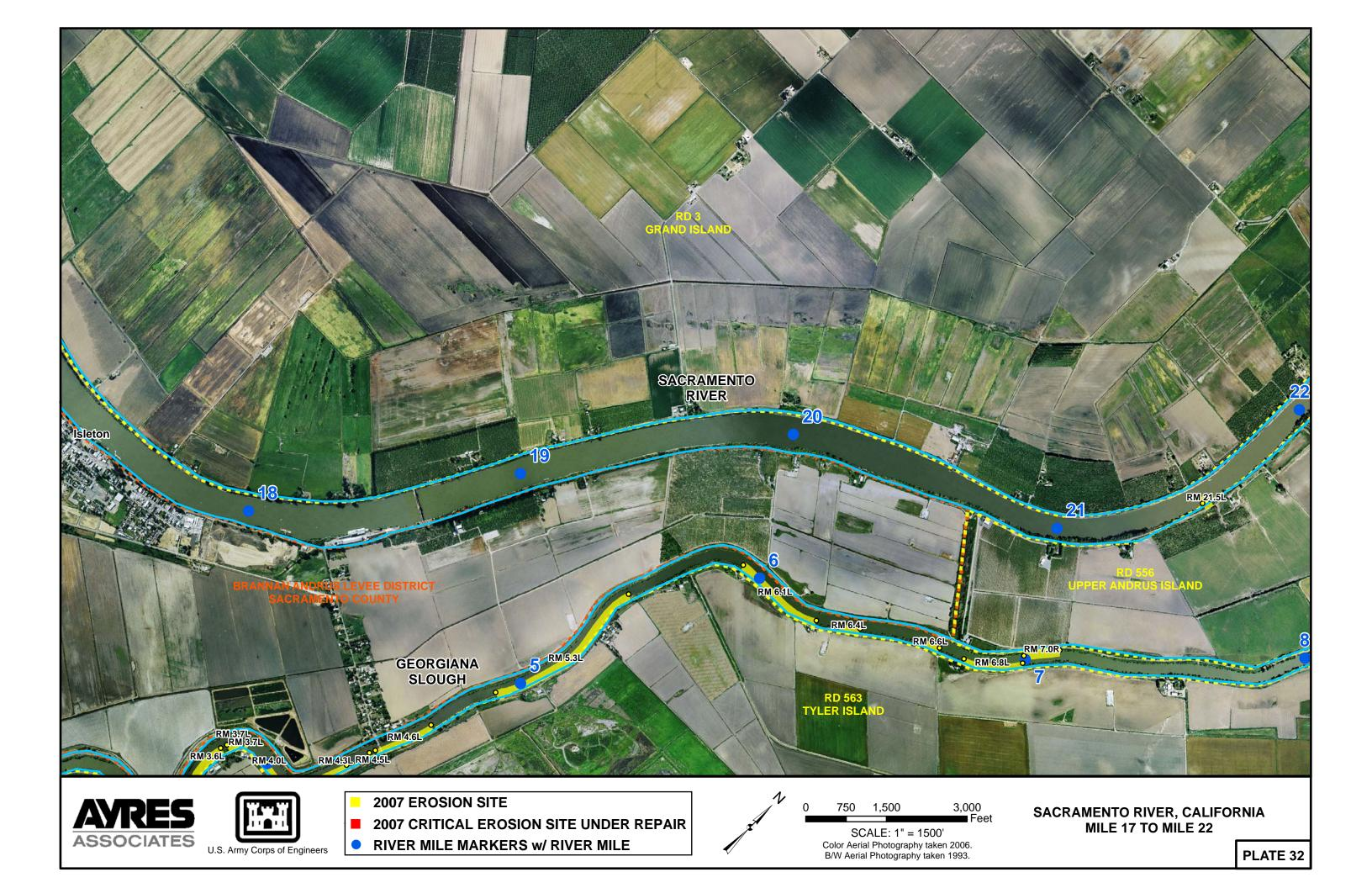
750

1,500

## SACRAMENTO RIVER, CALIFORNIA MILE 28 TO MILE 32





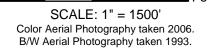






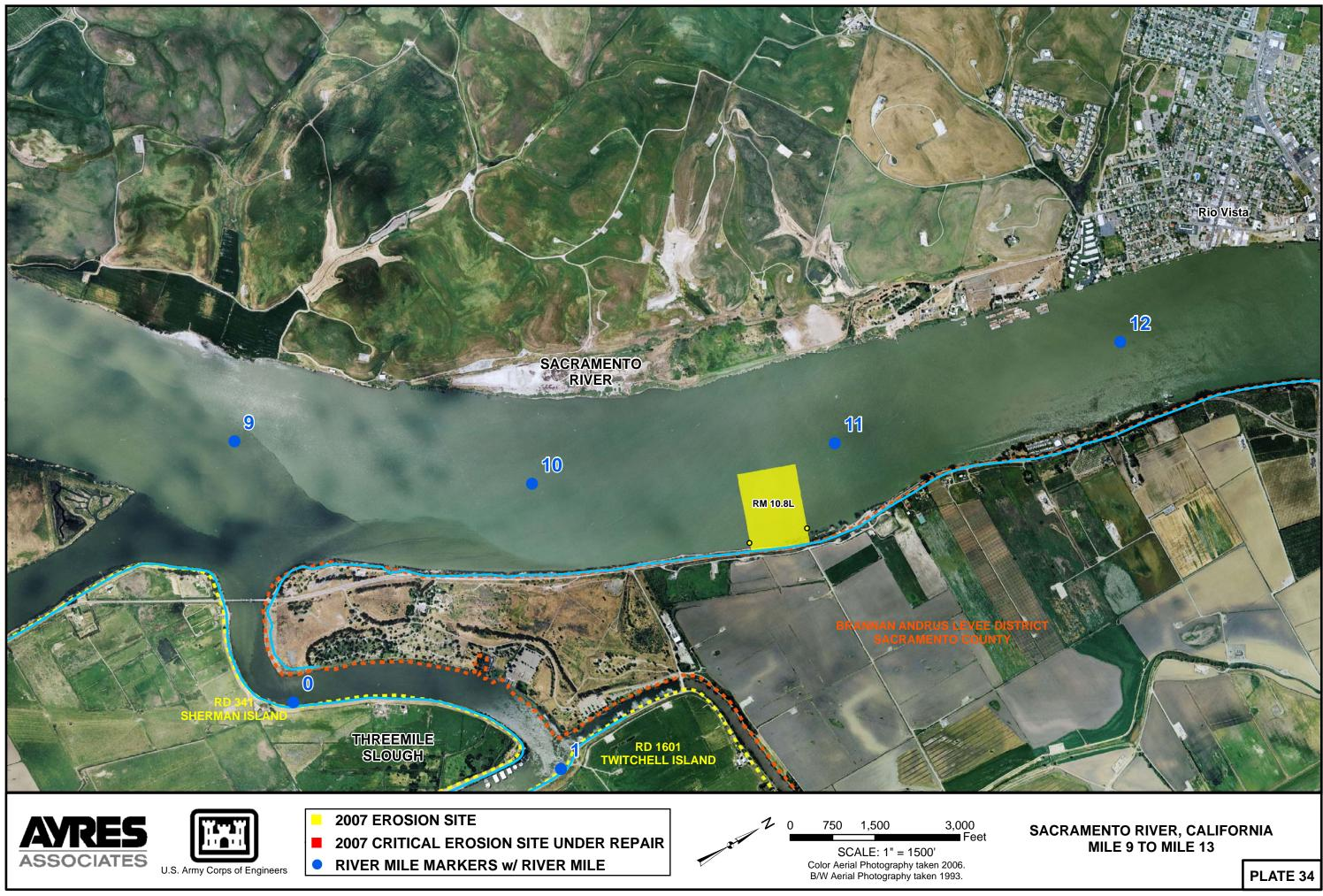


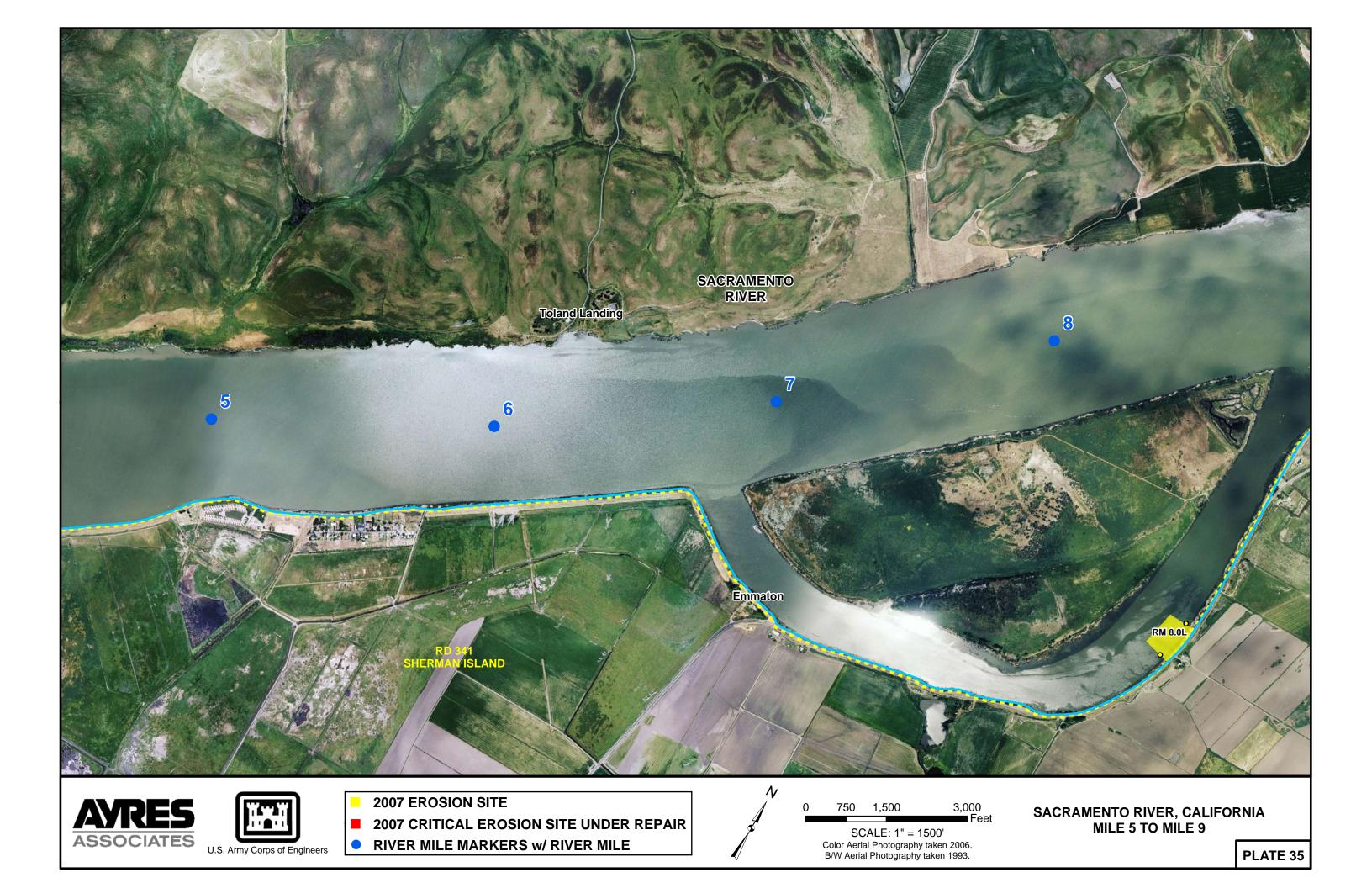
RIVER MILE MARKERS w/ RIVER MILE

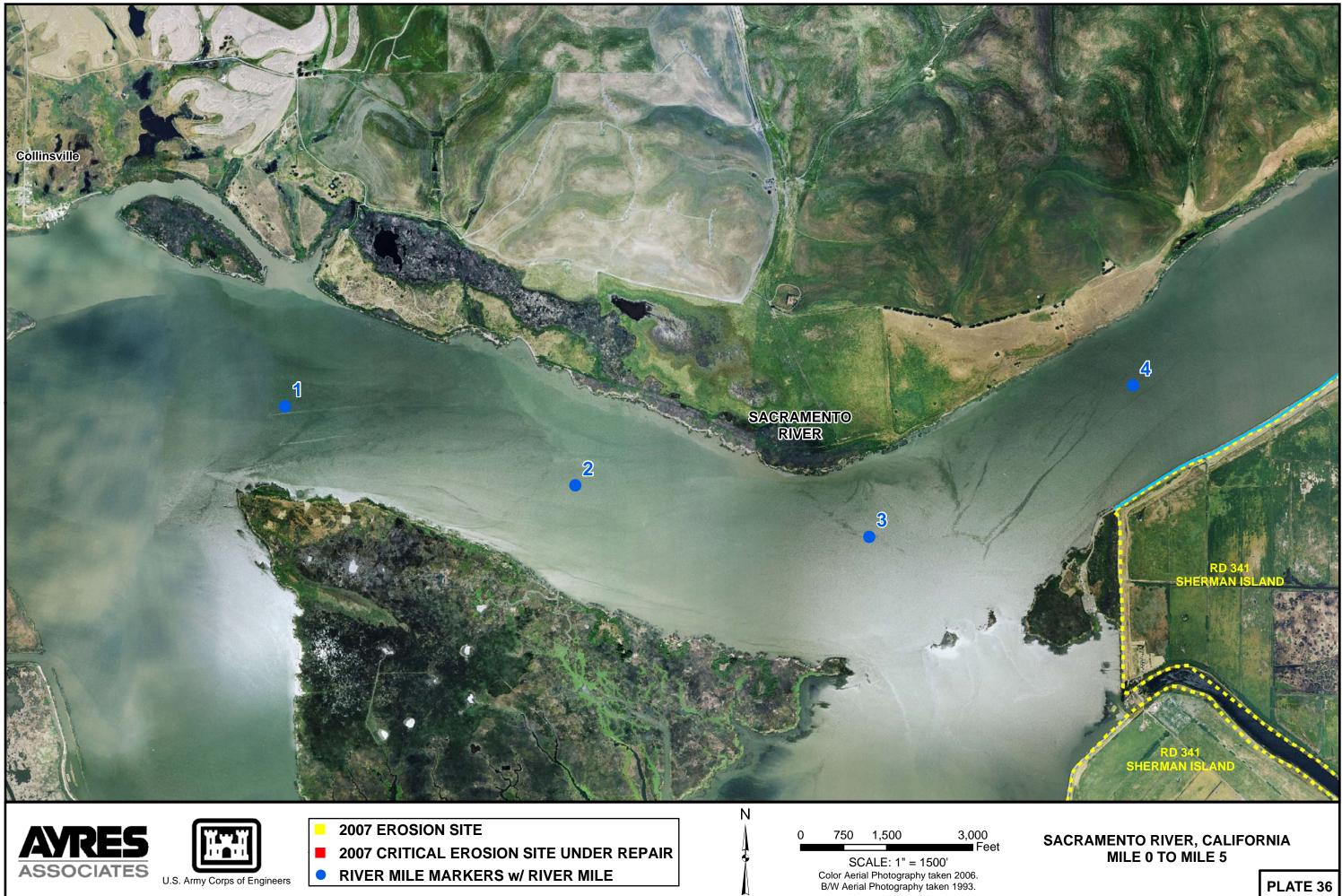


## SACRAMENTO RIVER, CALIFORNIA MILE 13 TO MILE 17



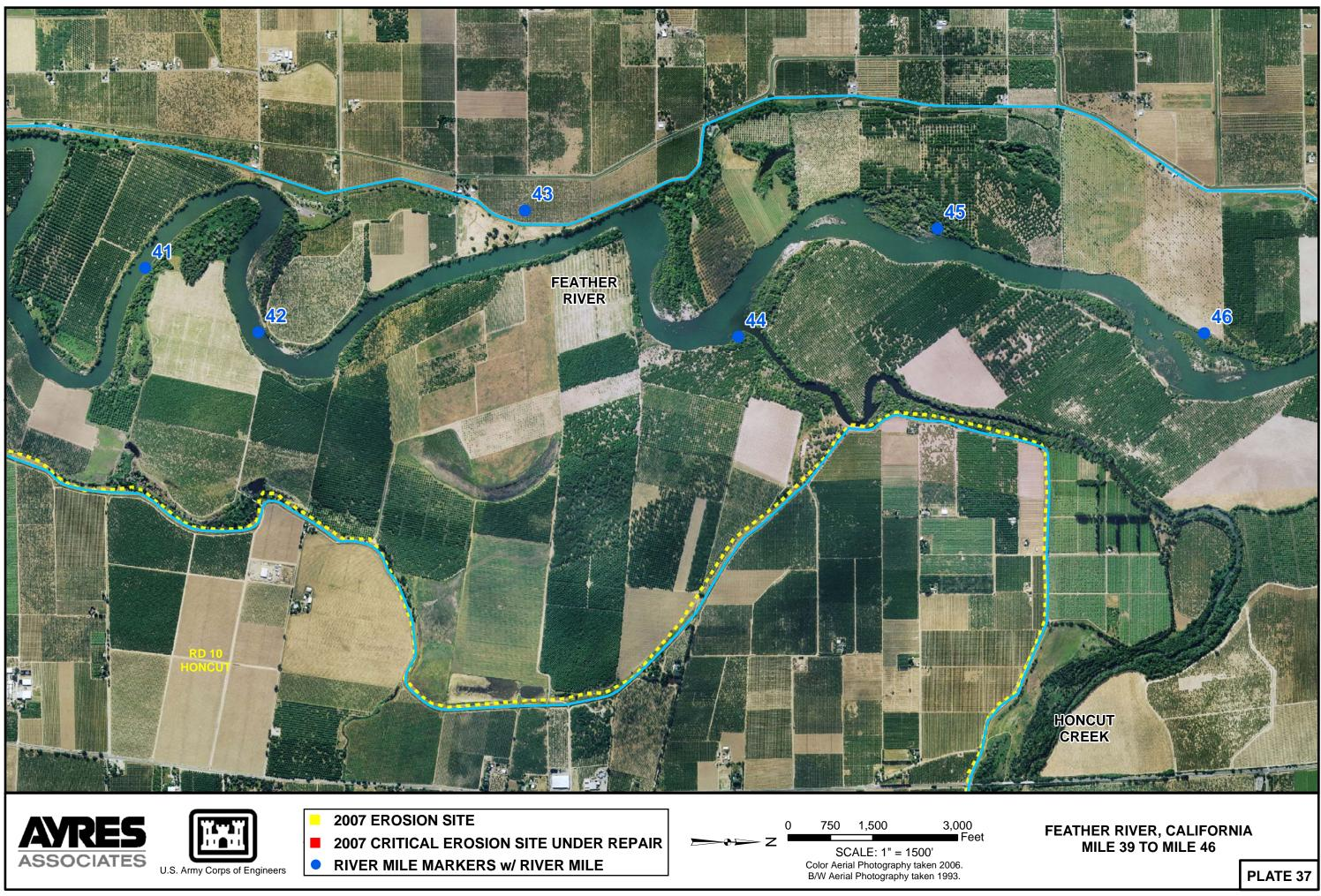


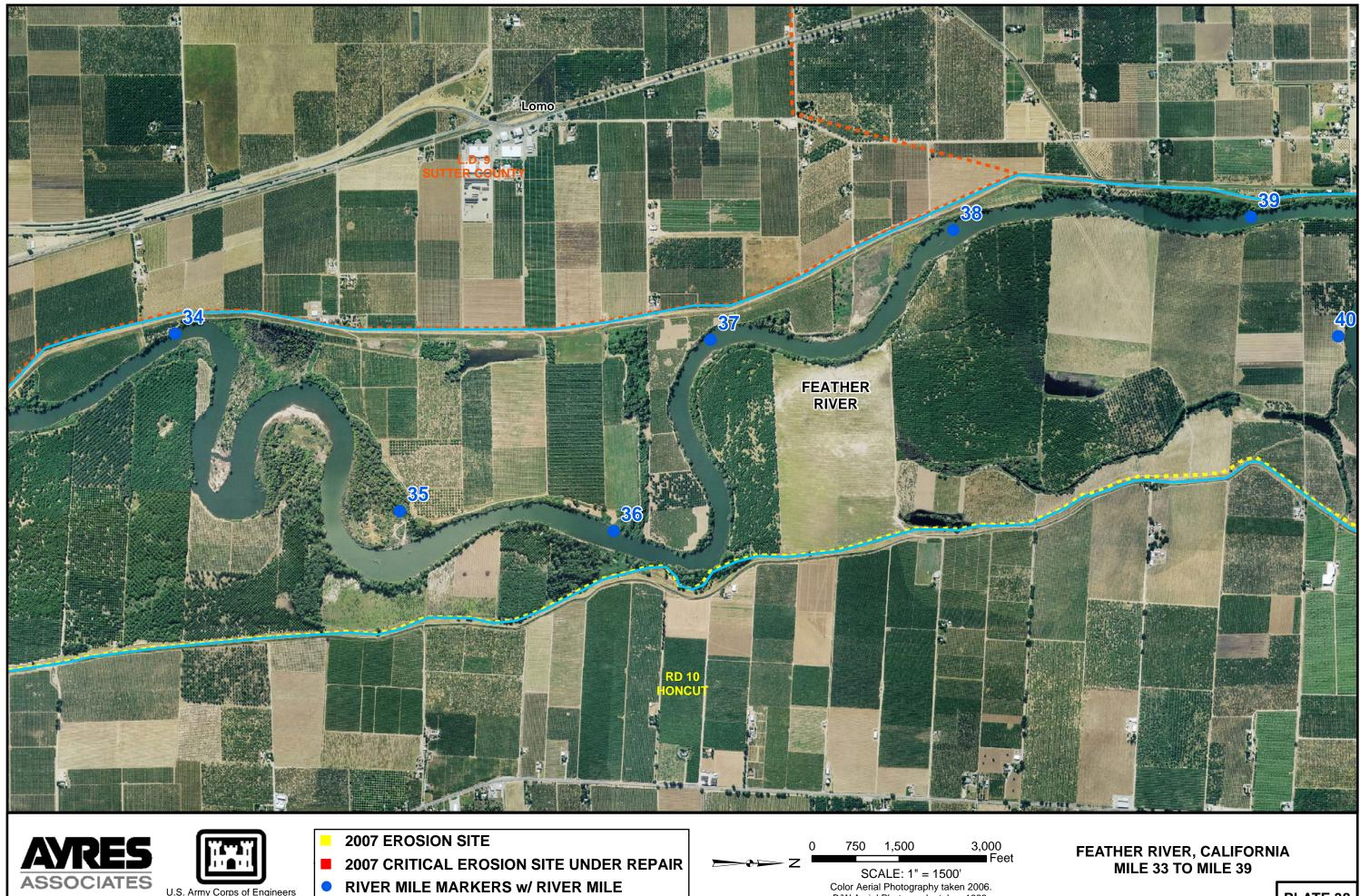








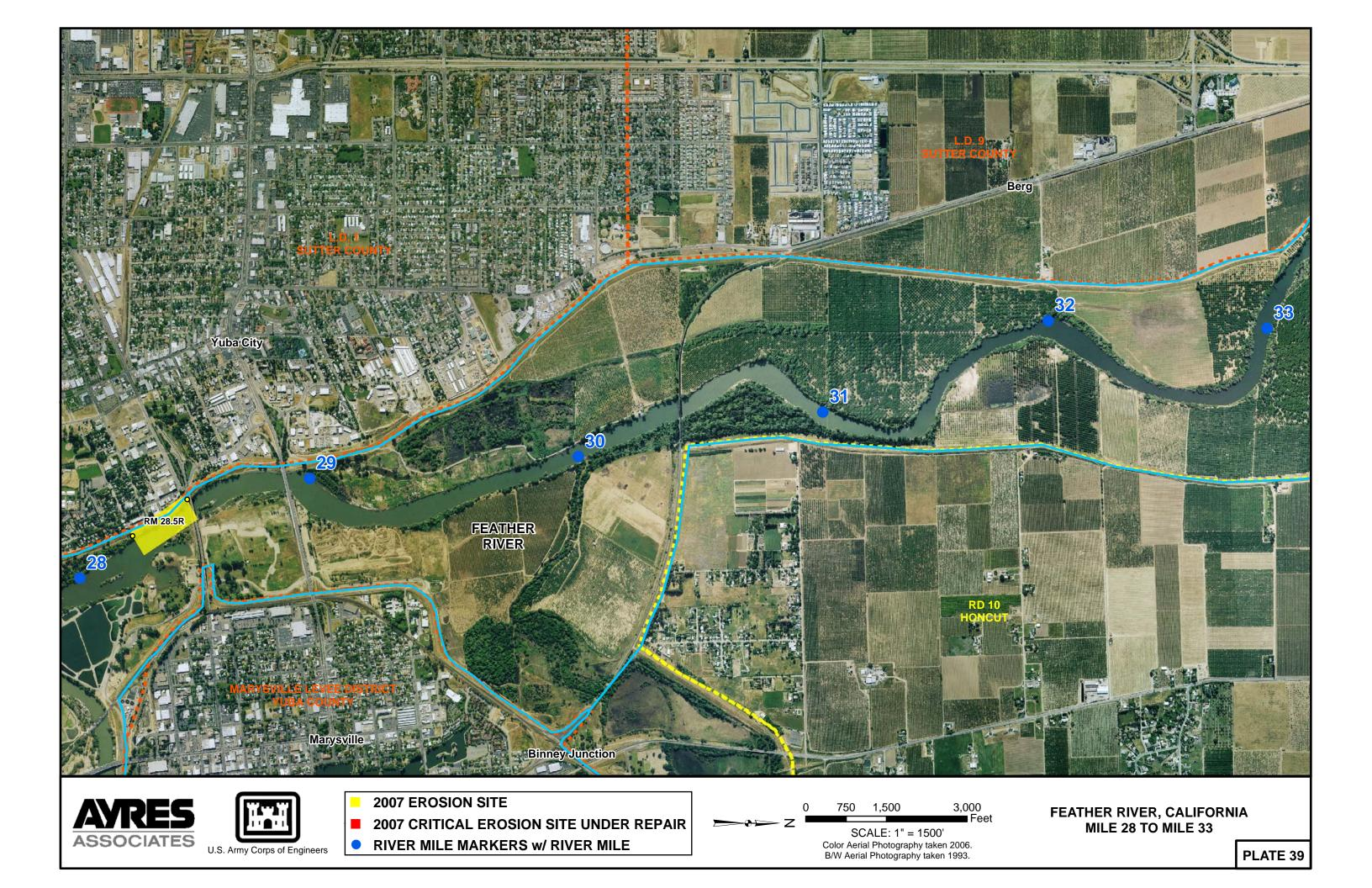


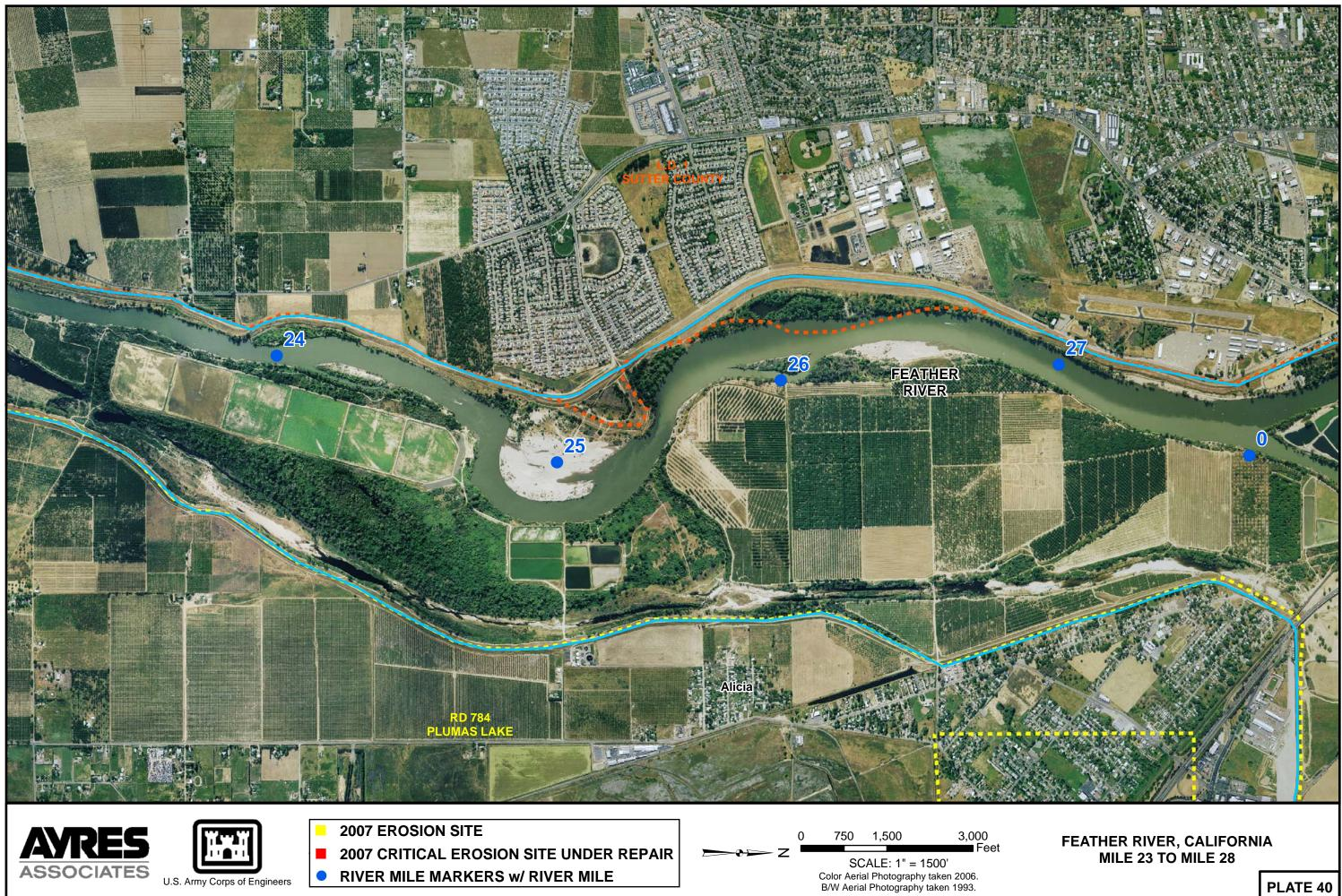


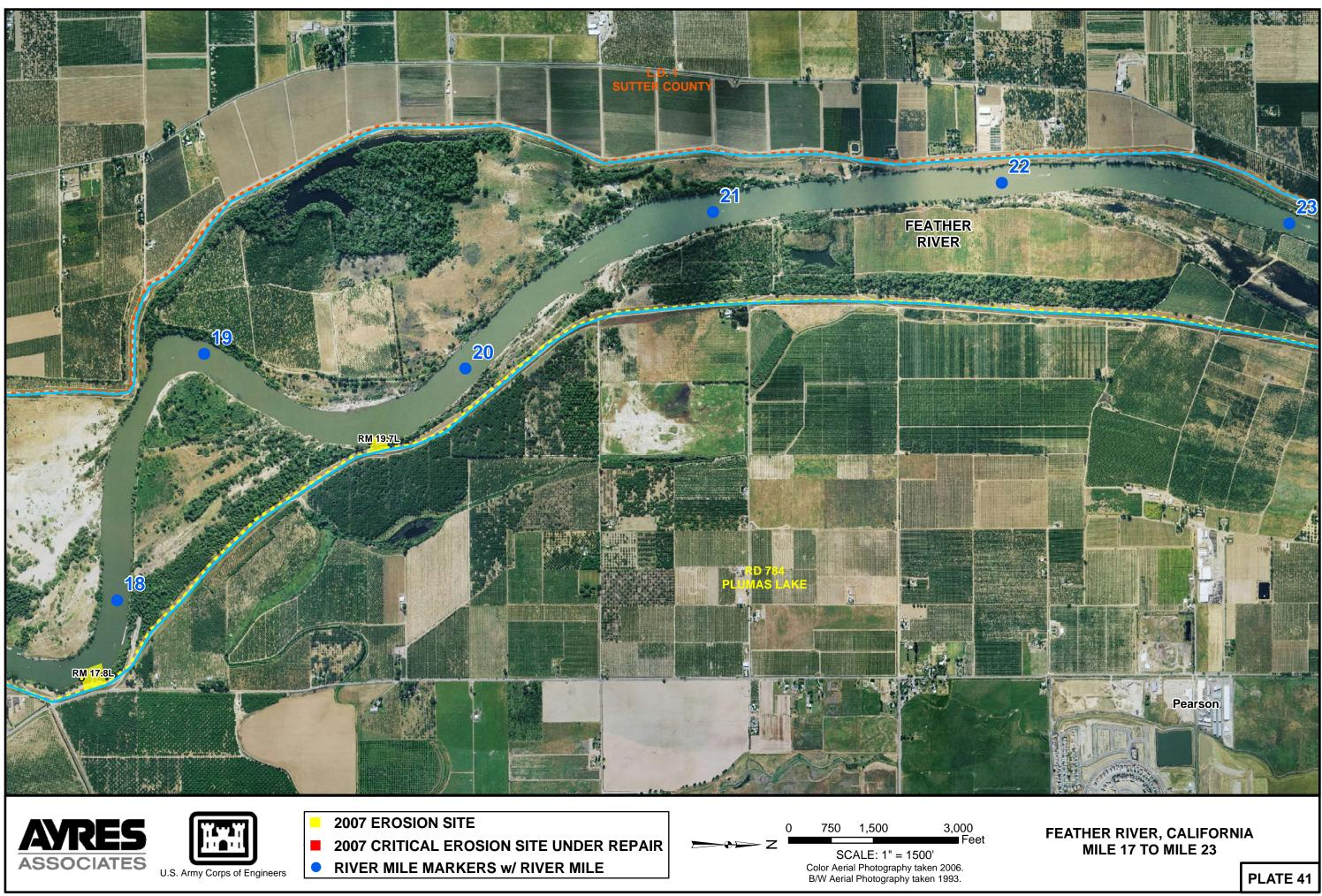
U.S. Army Corps of Engineers

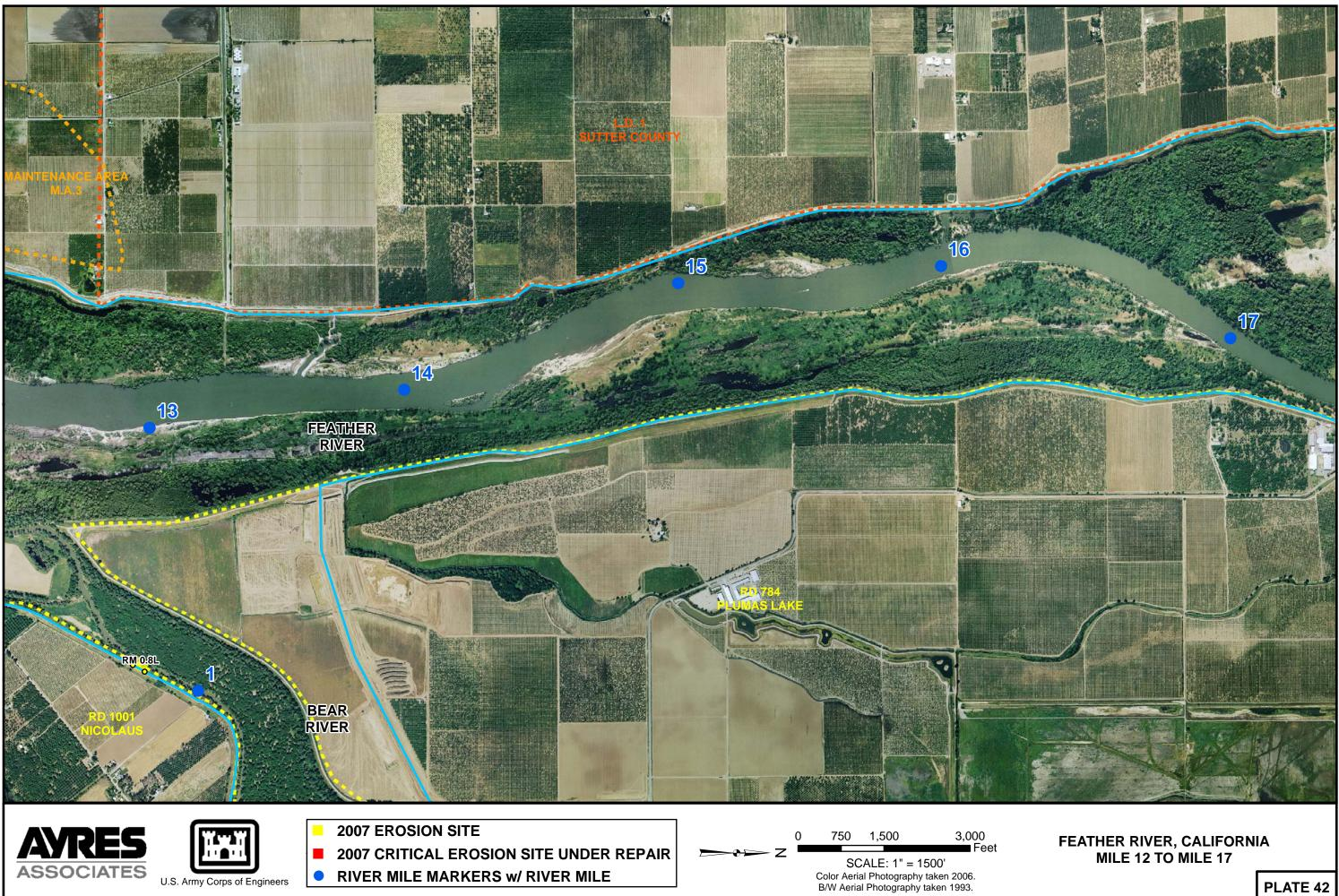
RIVER MILE MARKERS w/ RIVER MILE

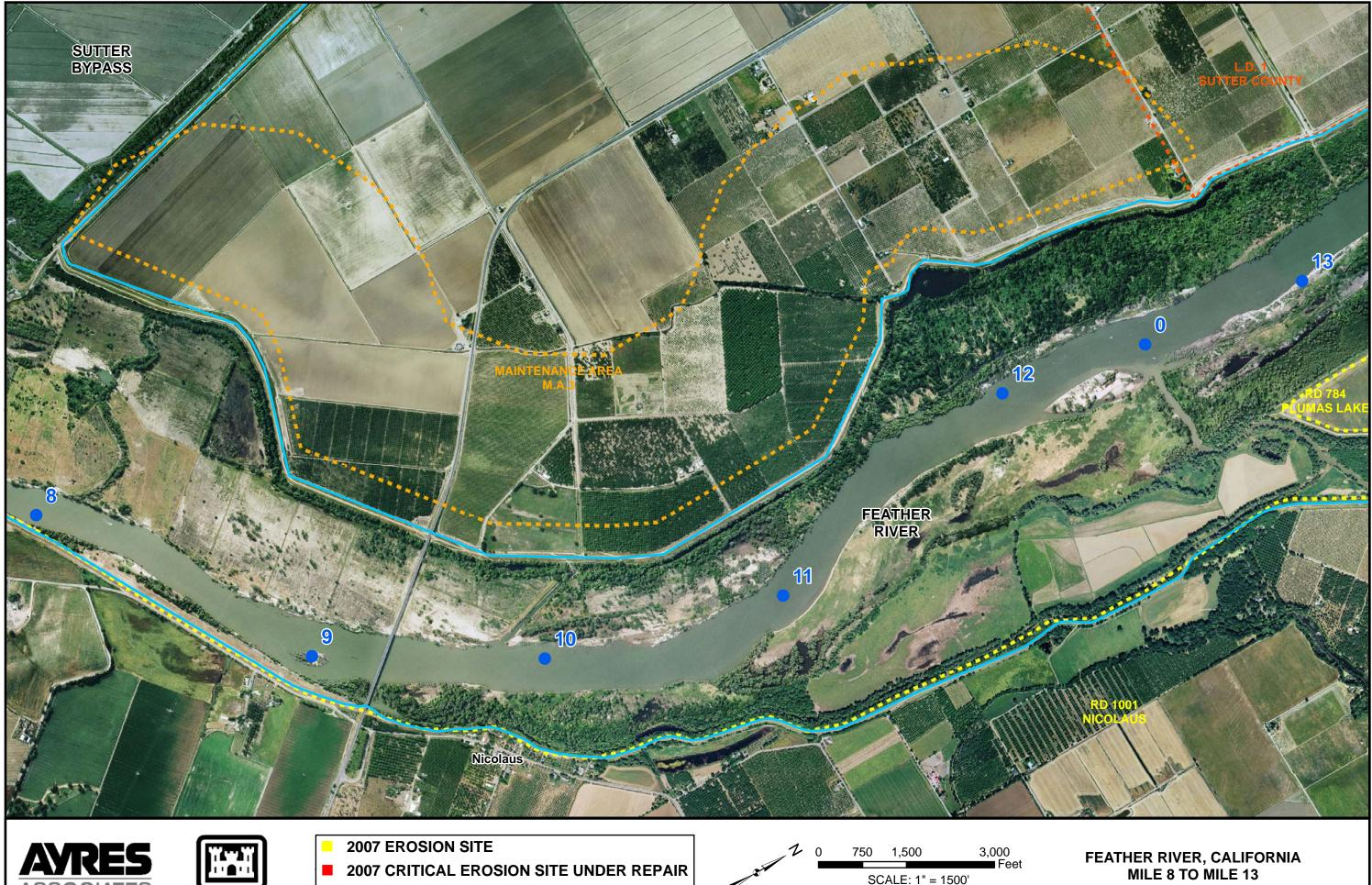
SCALE: 1" = 1500' Color Aerial Photography taken 2006. B/W Aerial Photography taken 1993.







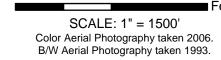


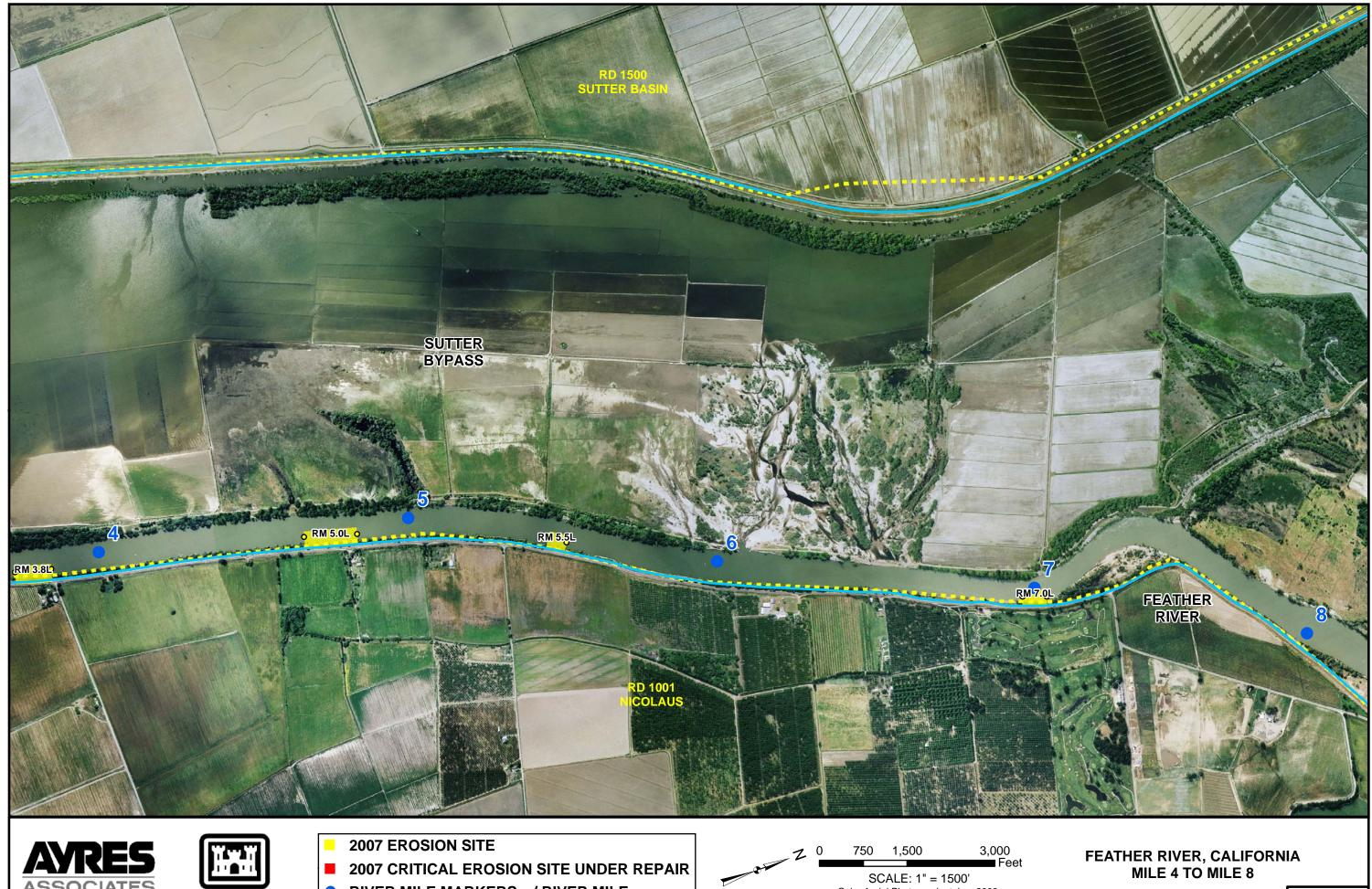






**2007 CRITICAL EROSION SITE UNDER REPAIR** RIVER MILE MARKERS w/ RIVER MILE

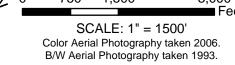


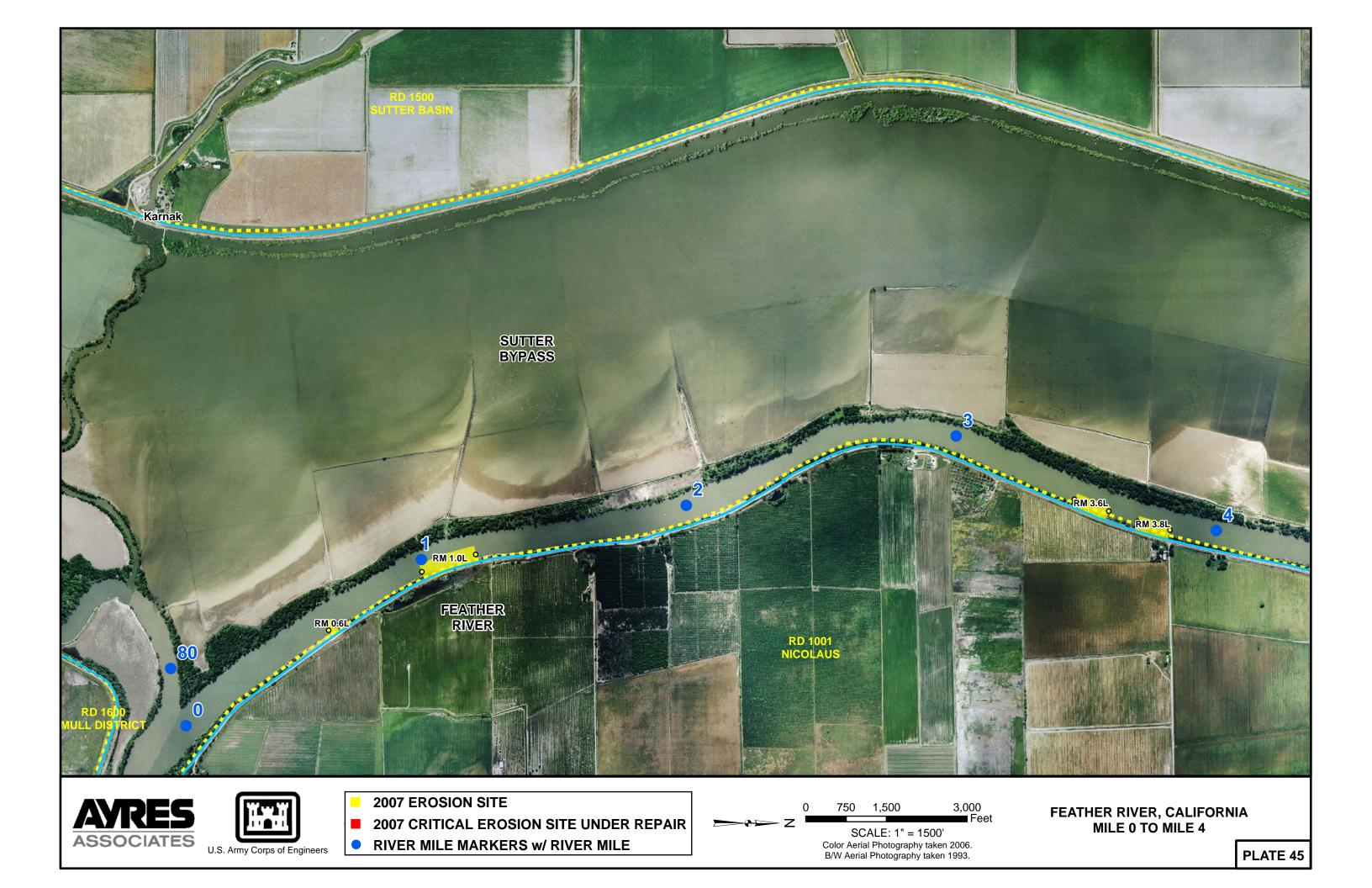


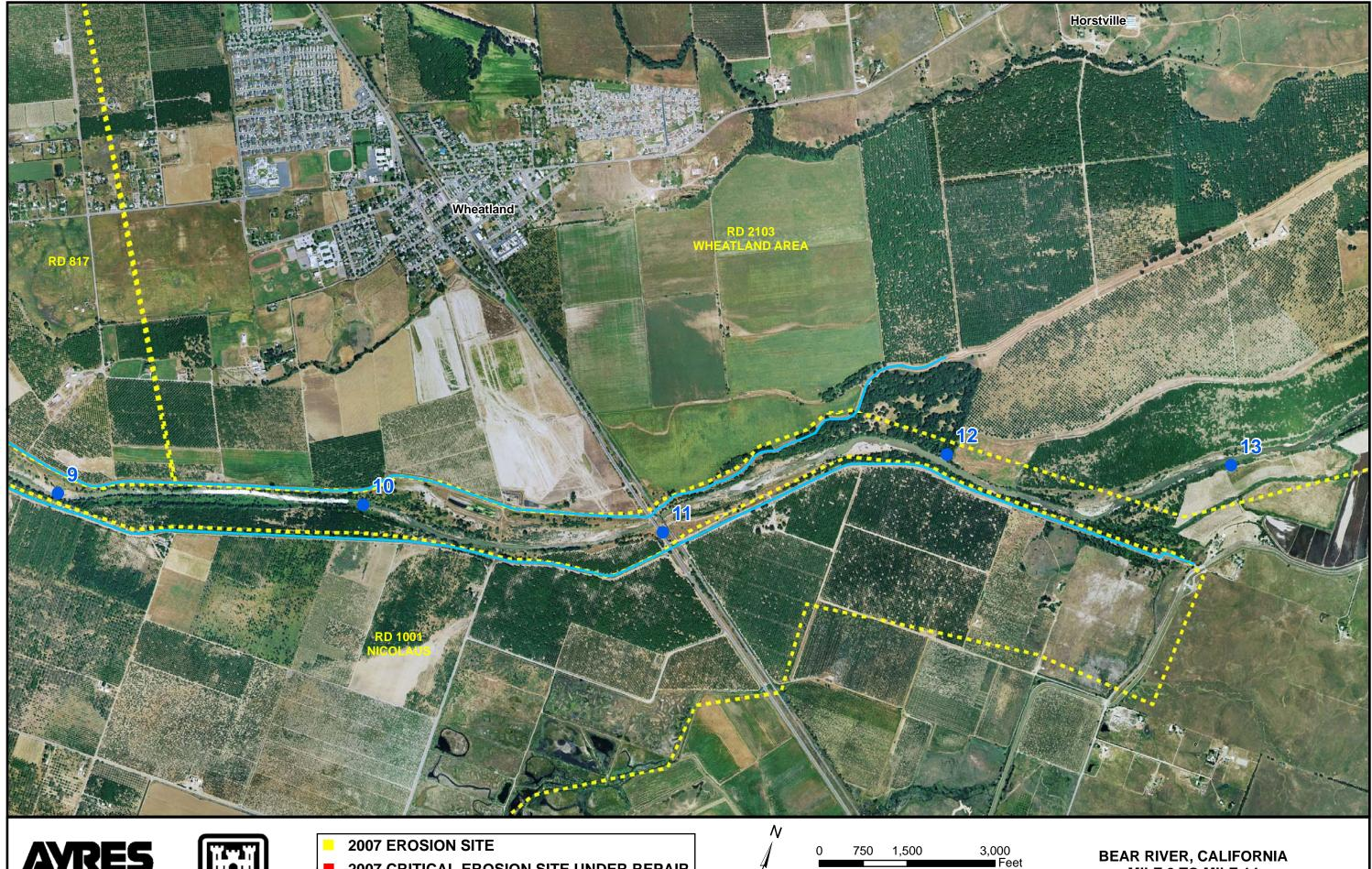




RIVER MILE MARKERS w/ RIVER MILE







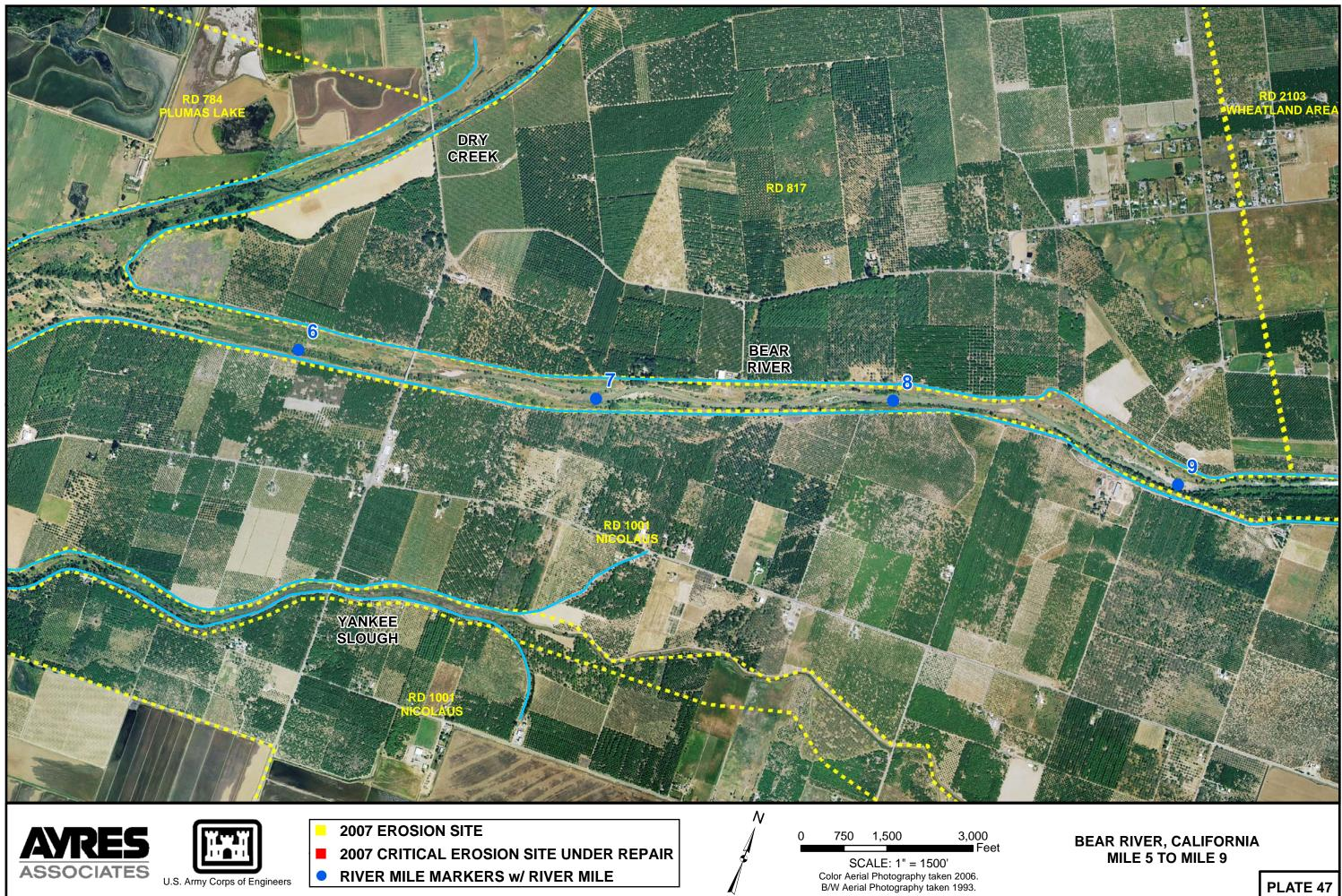


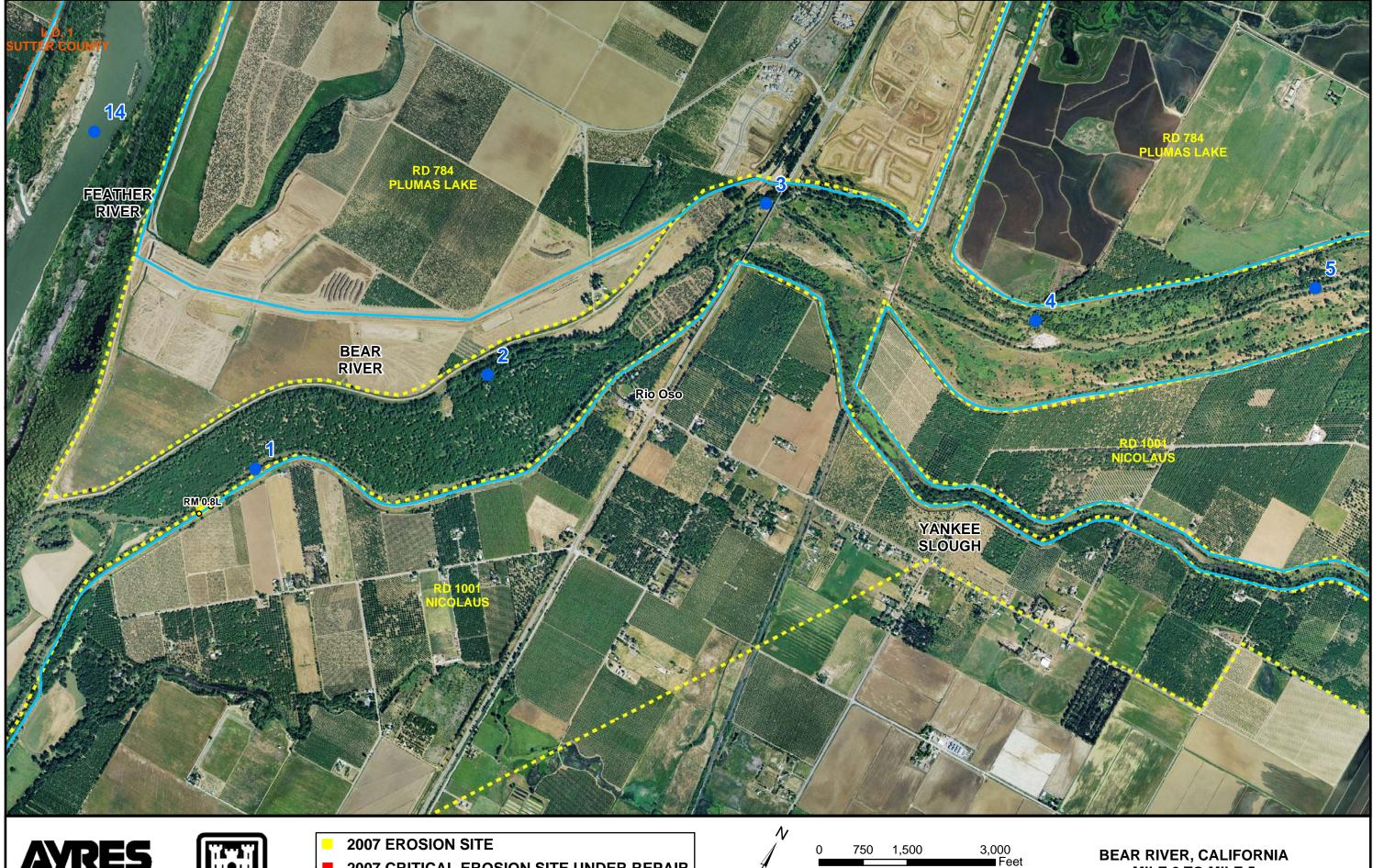


RIVER MILE MARKERS w/ RIVER MILE

# BEAR RIVER, CALIFORNIA MILE 9 TO MILE 14

SCALE: 1" = 1500' Color Aerial Photography taken 2006. B/W Aerial Photography taken 1993.





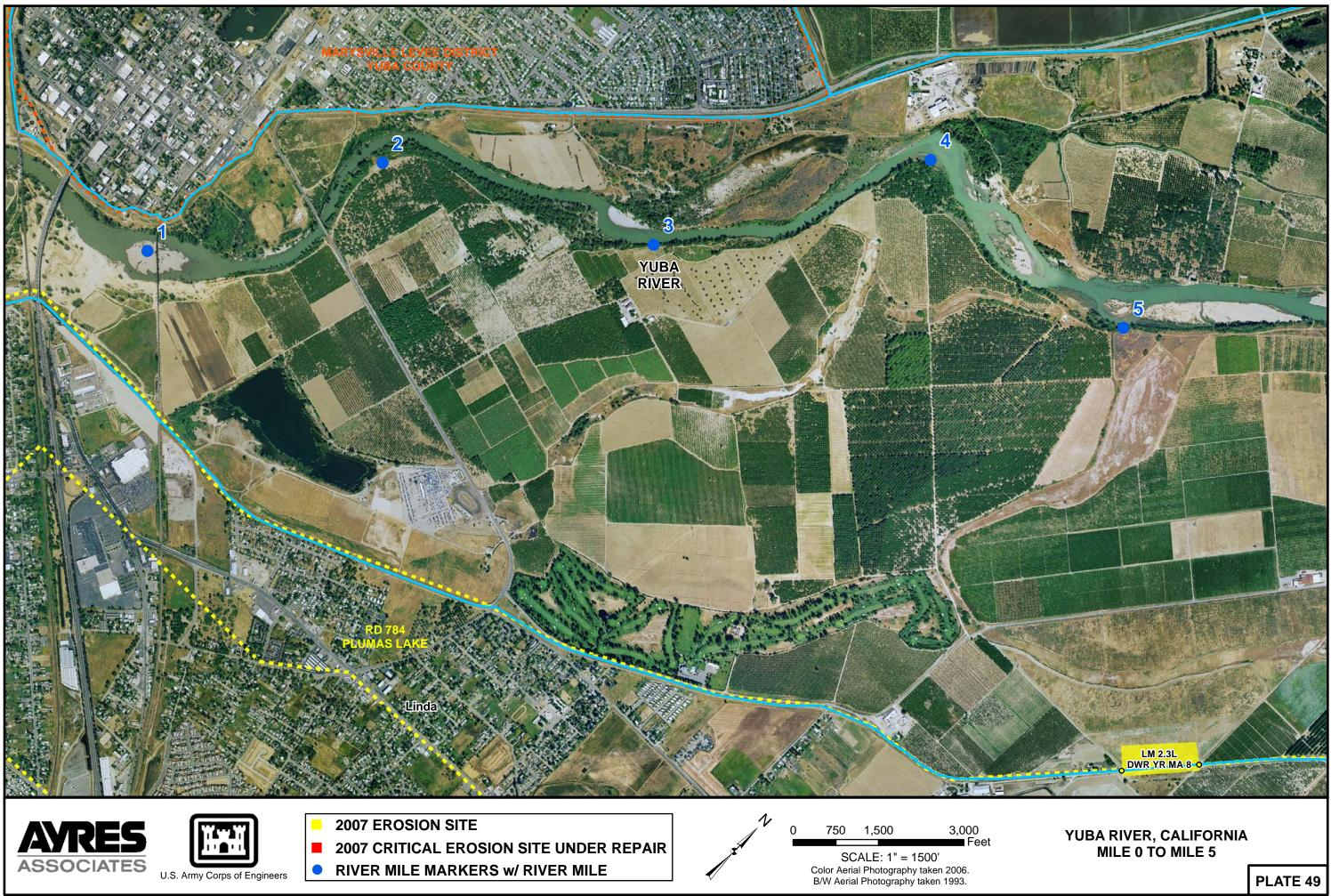


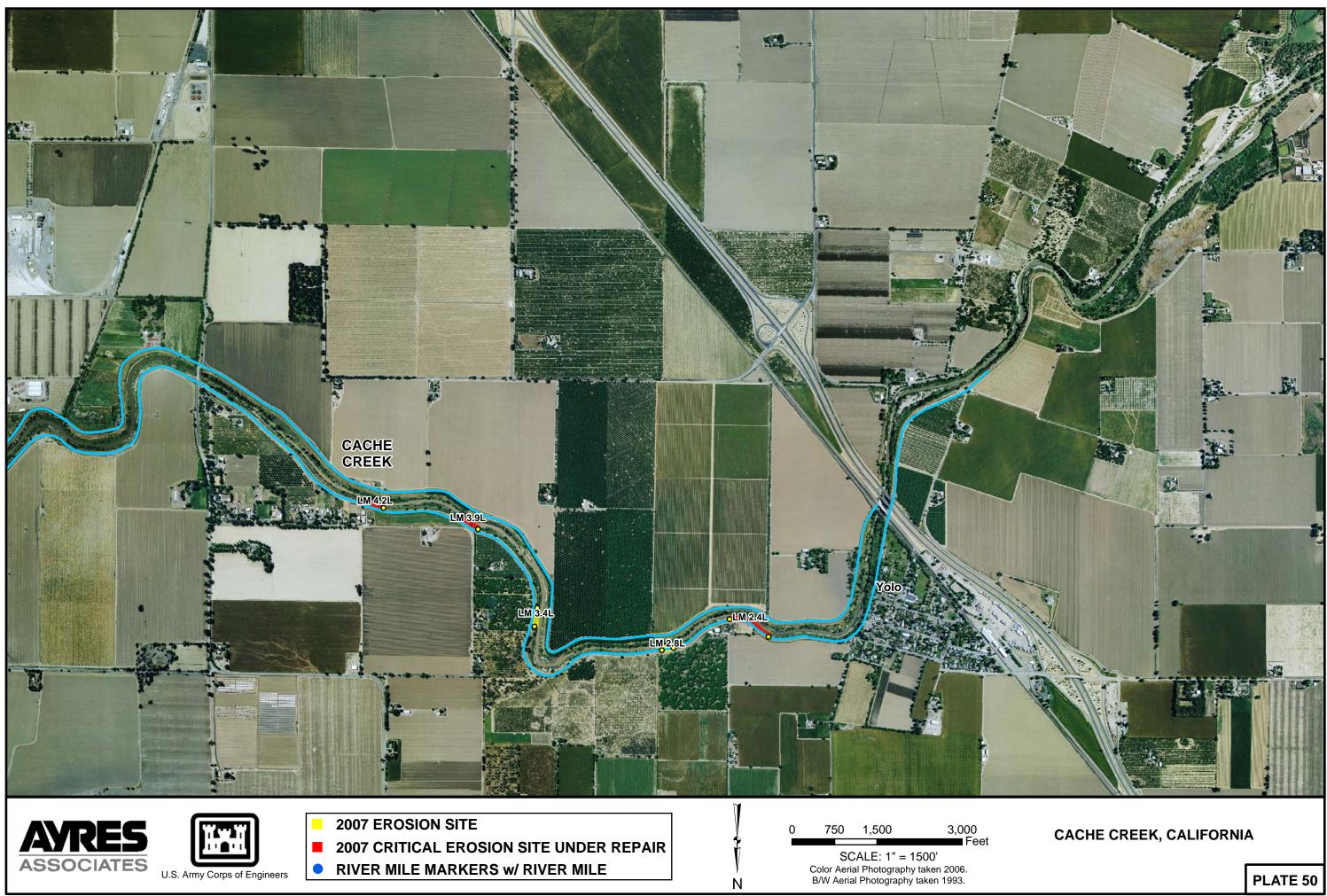


RIVER MILE MARKERS w/ RIVER MILE

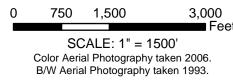
### **BEAR RIVER, CALIFORNIA** MILE 0 TO MILE 5

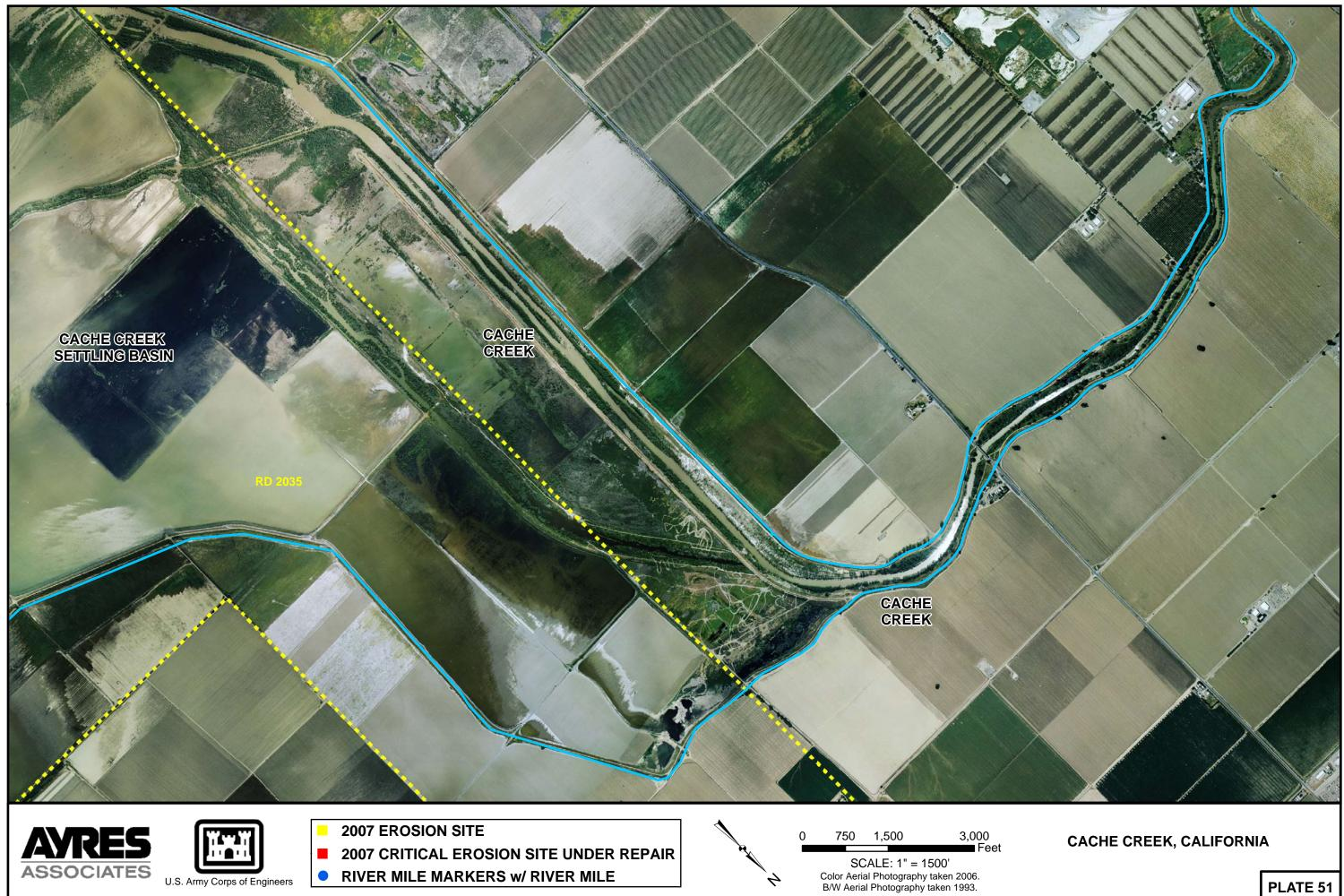
SCALE: 1" = 1500' Color Aerial Photography taken 2006. B/W Aerial Photography taken 1993.





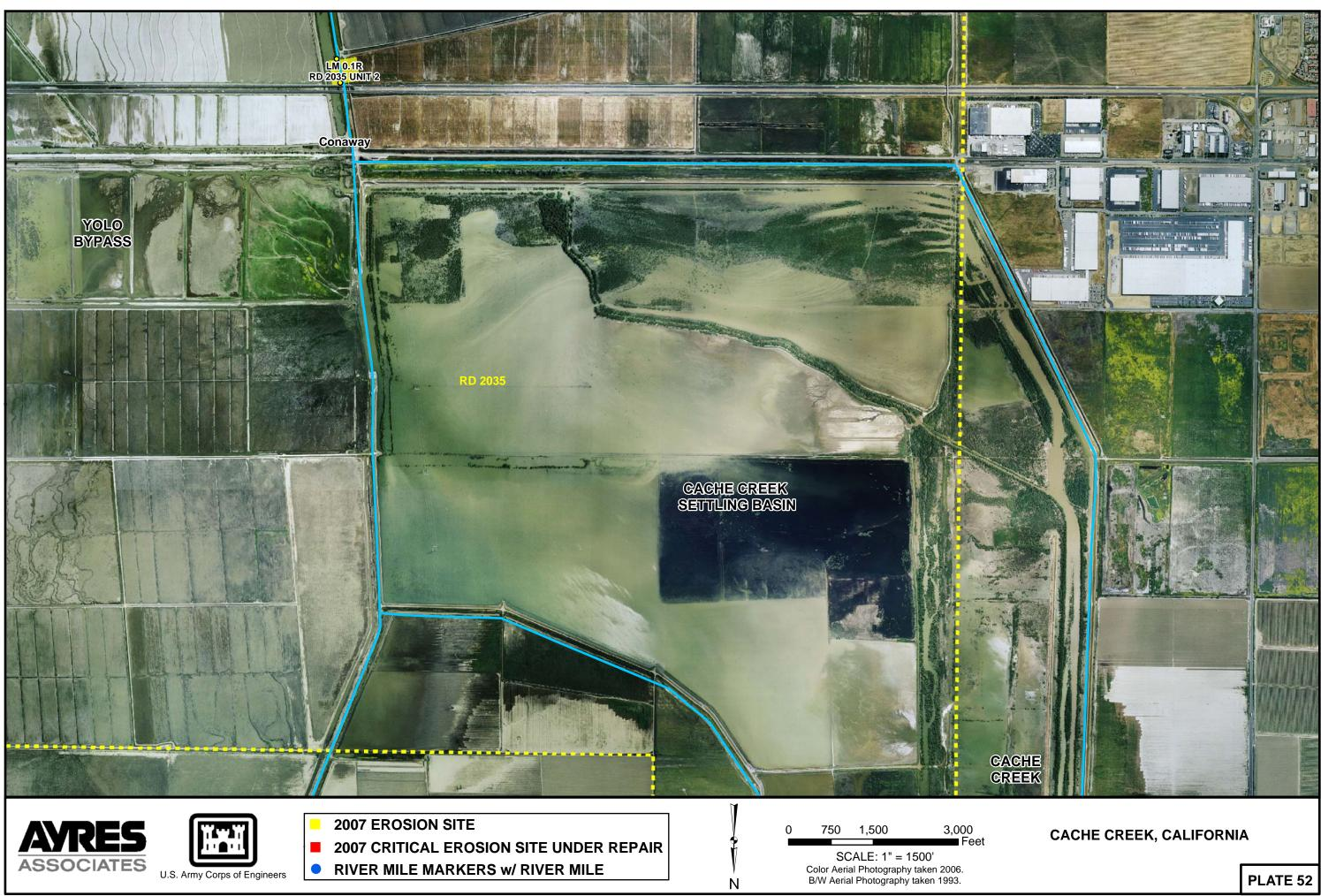




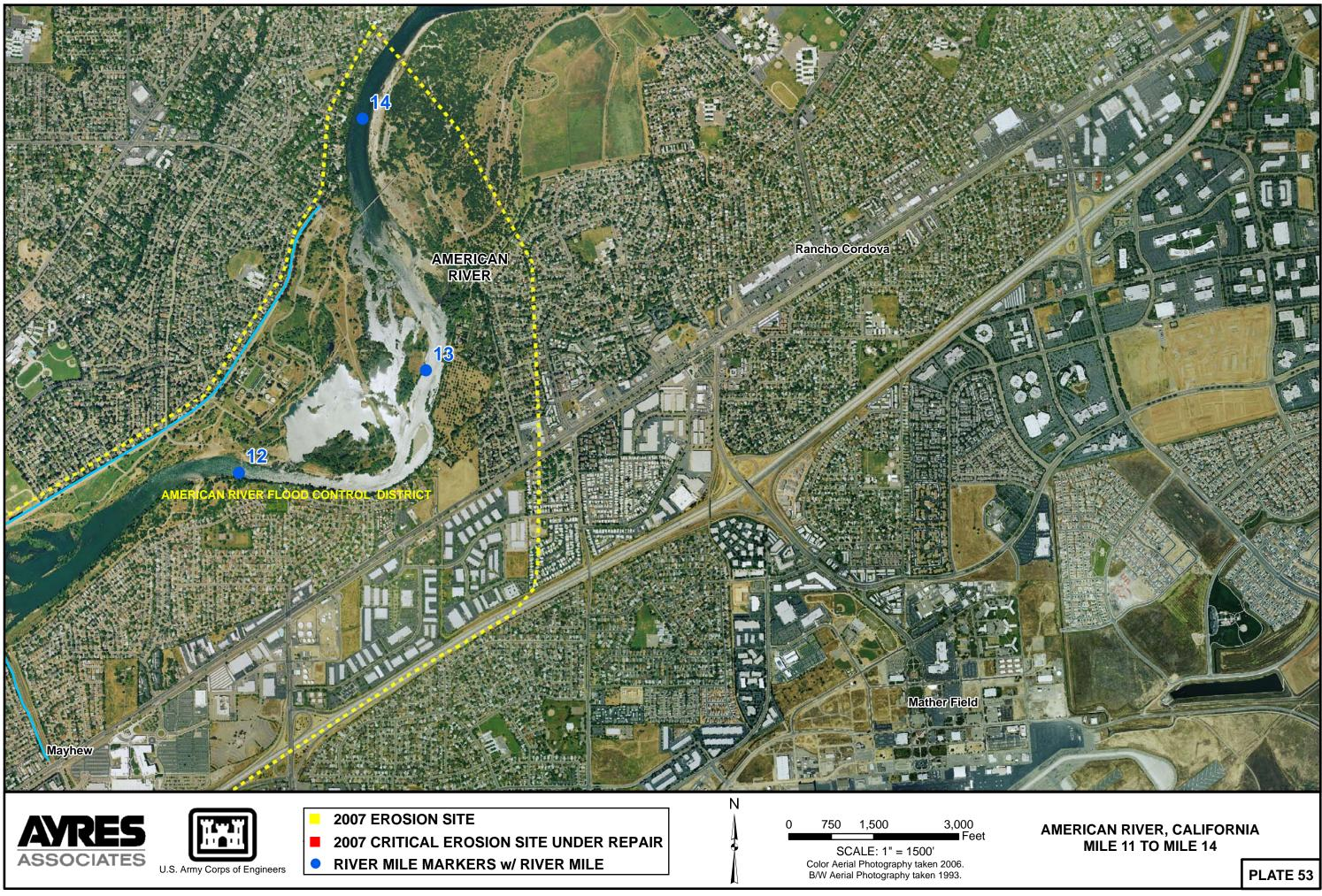


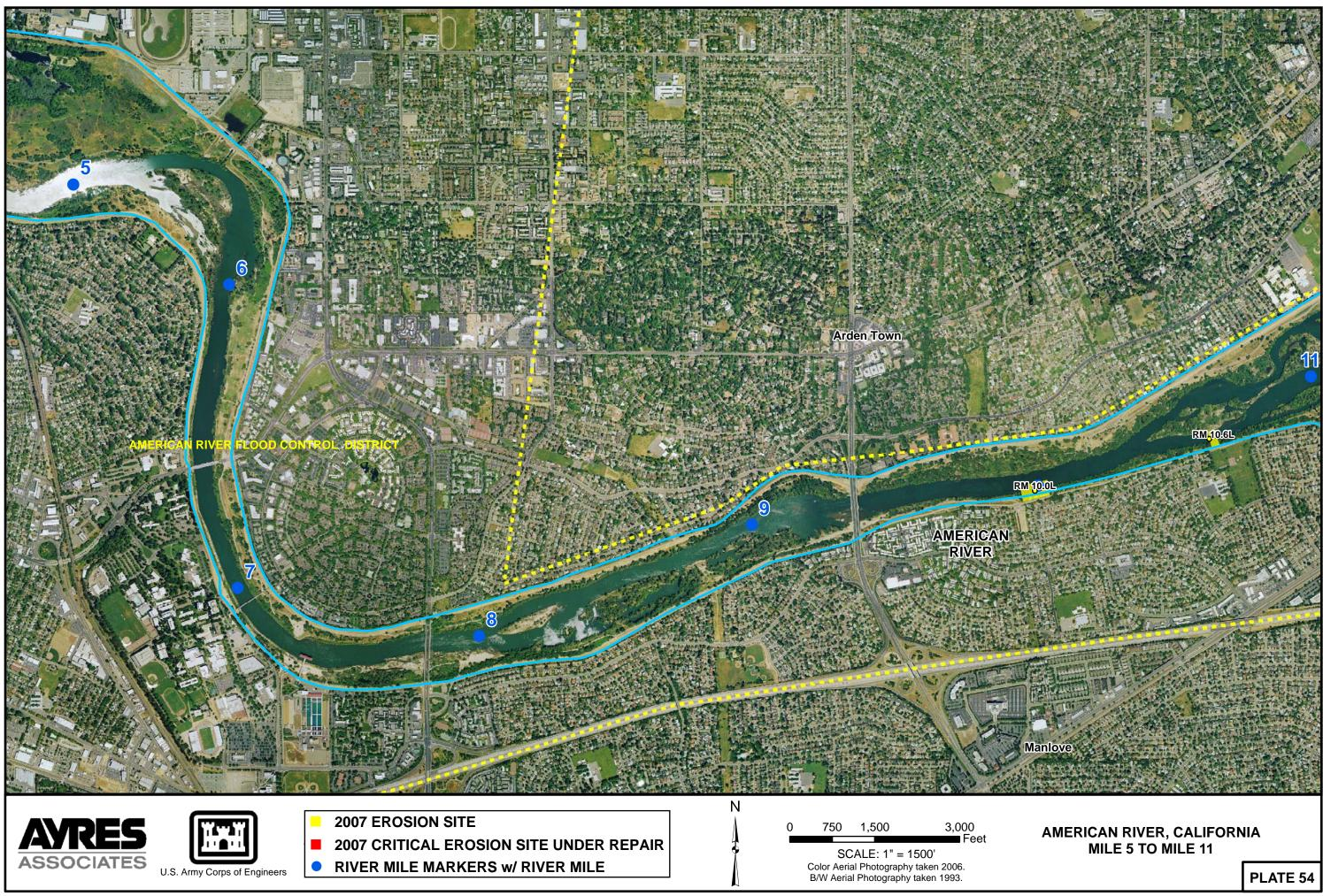


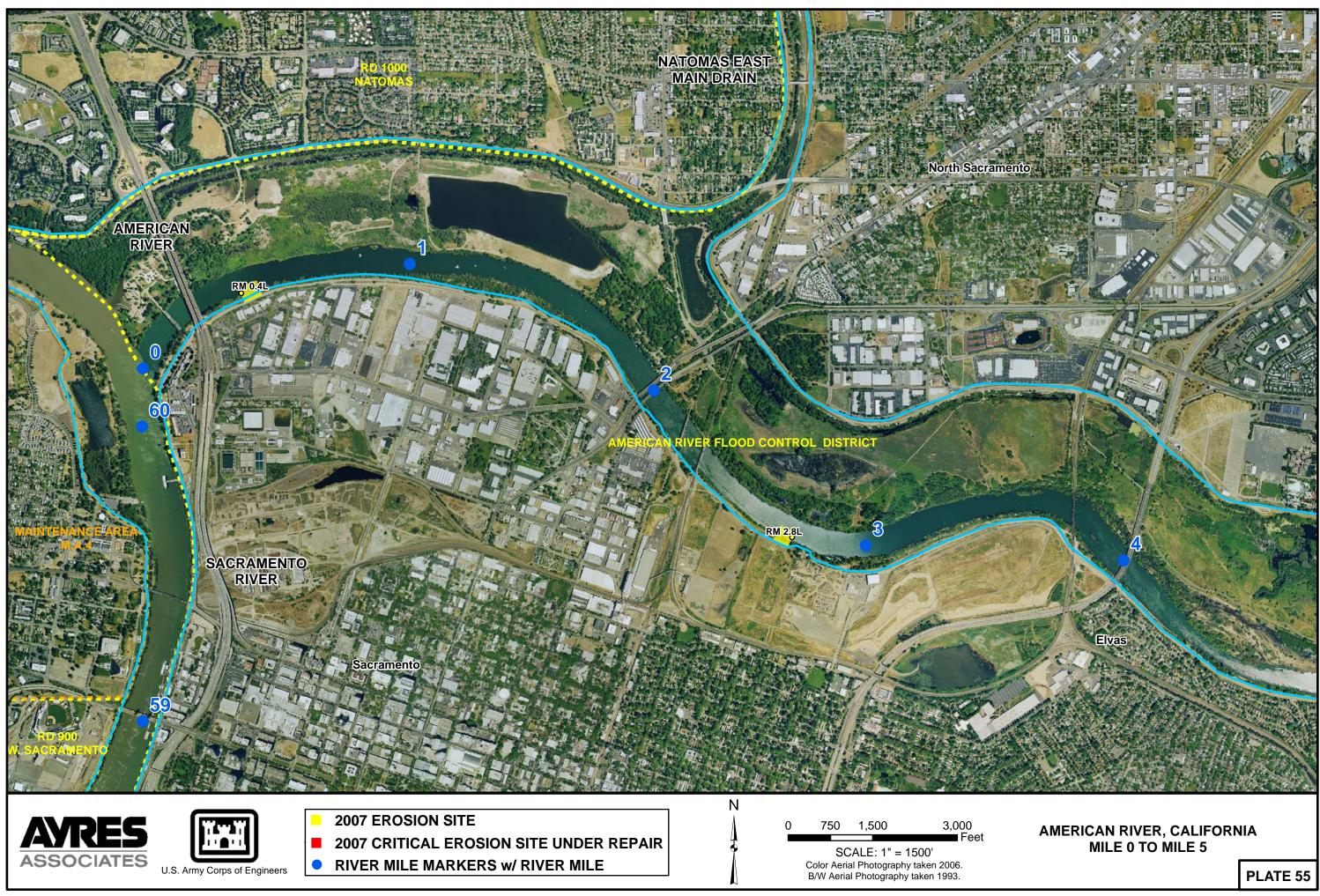






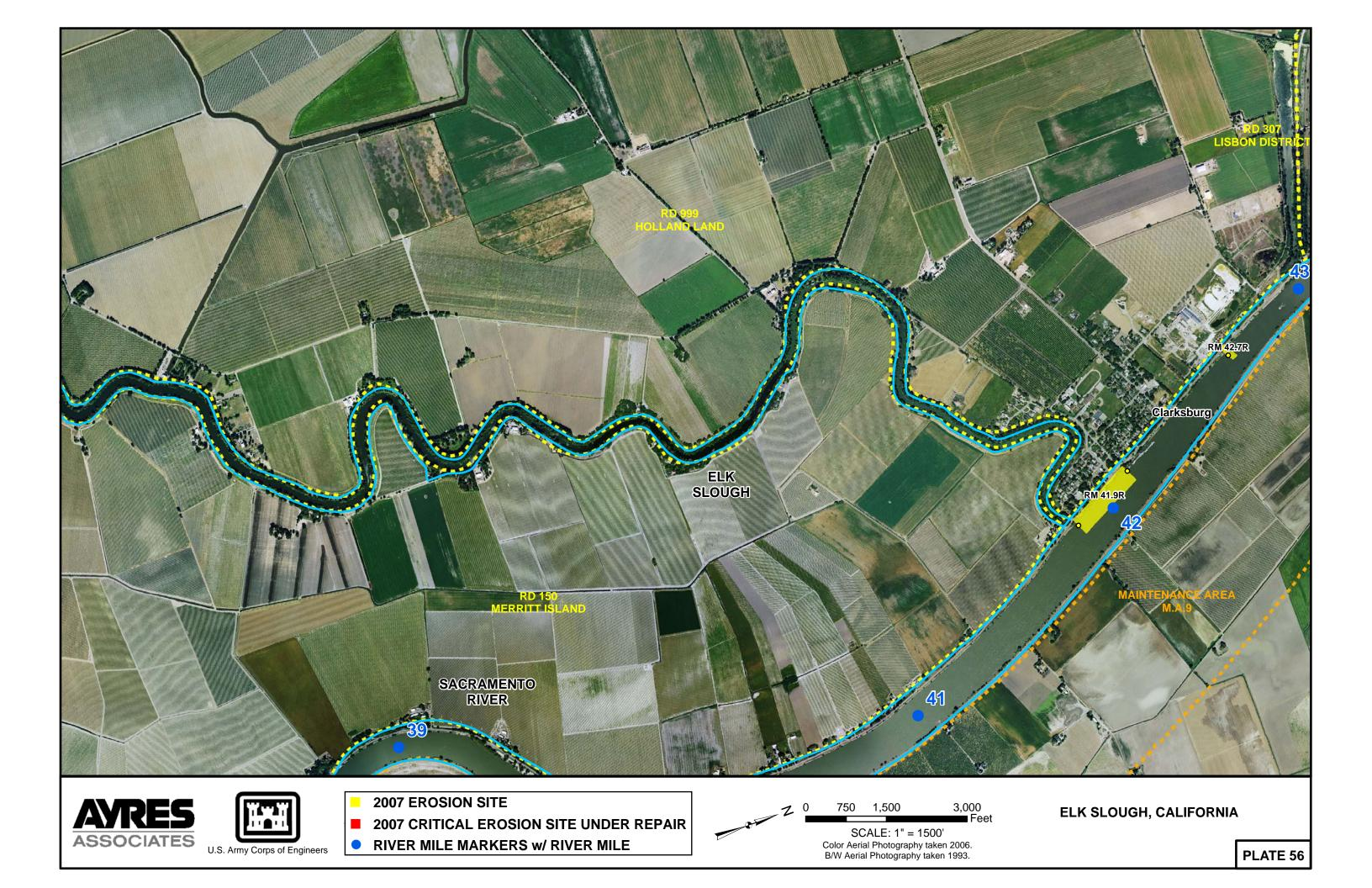


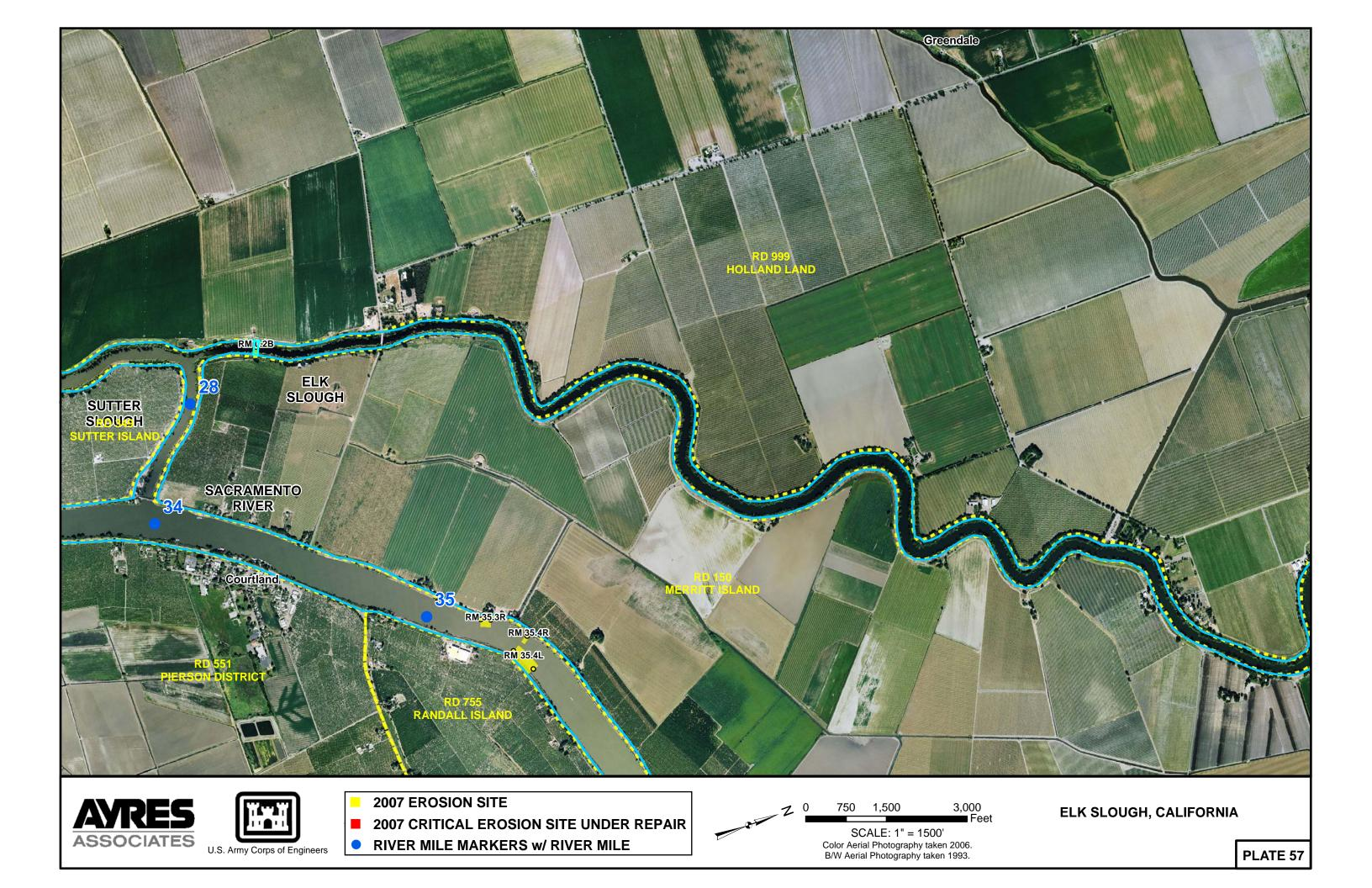


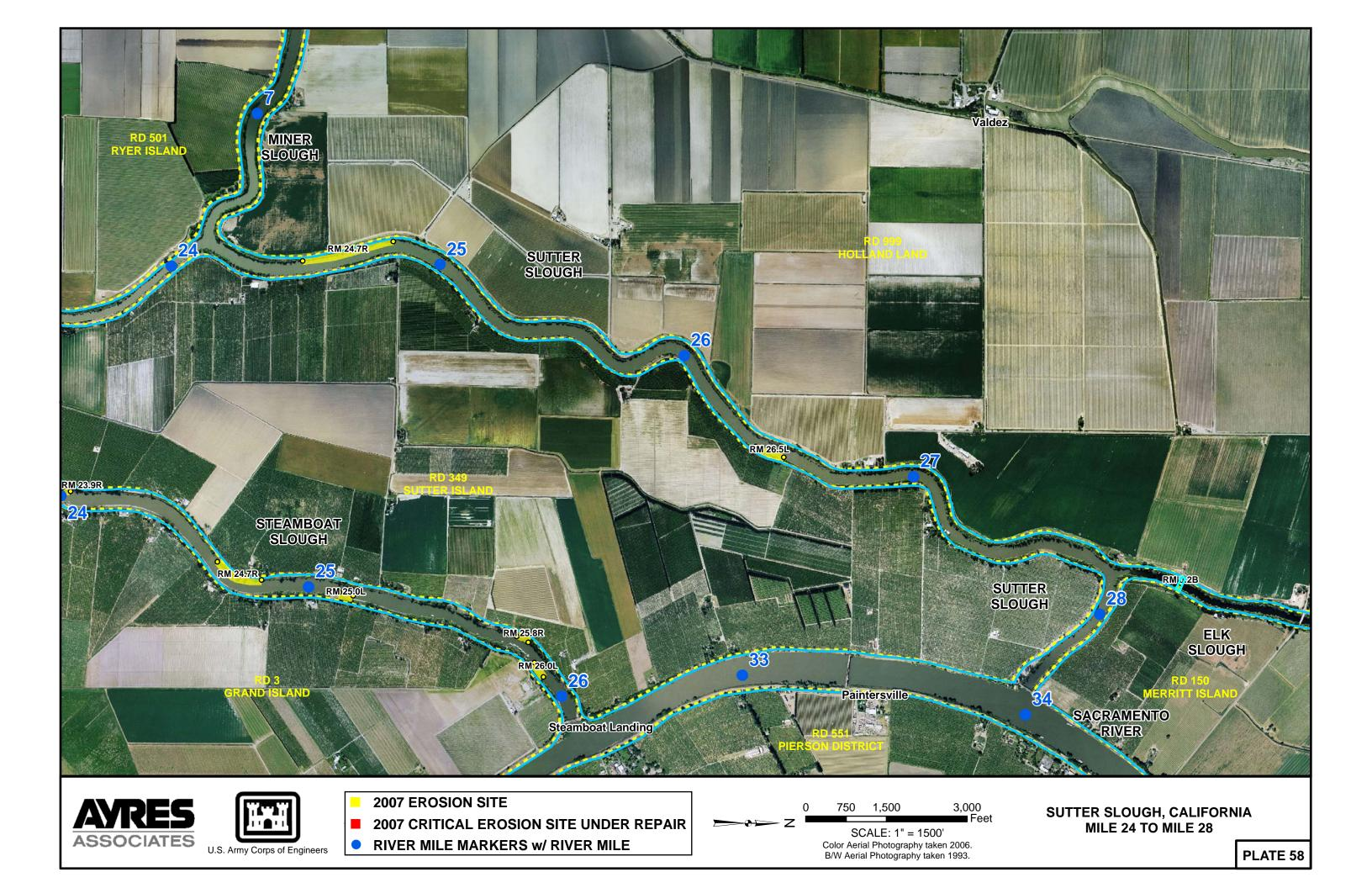


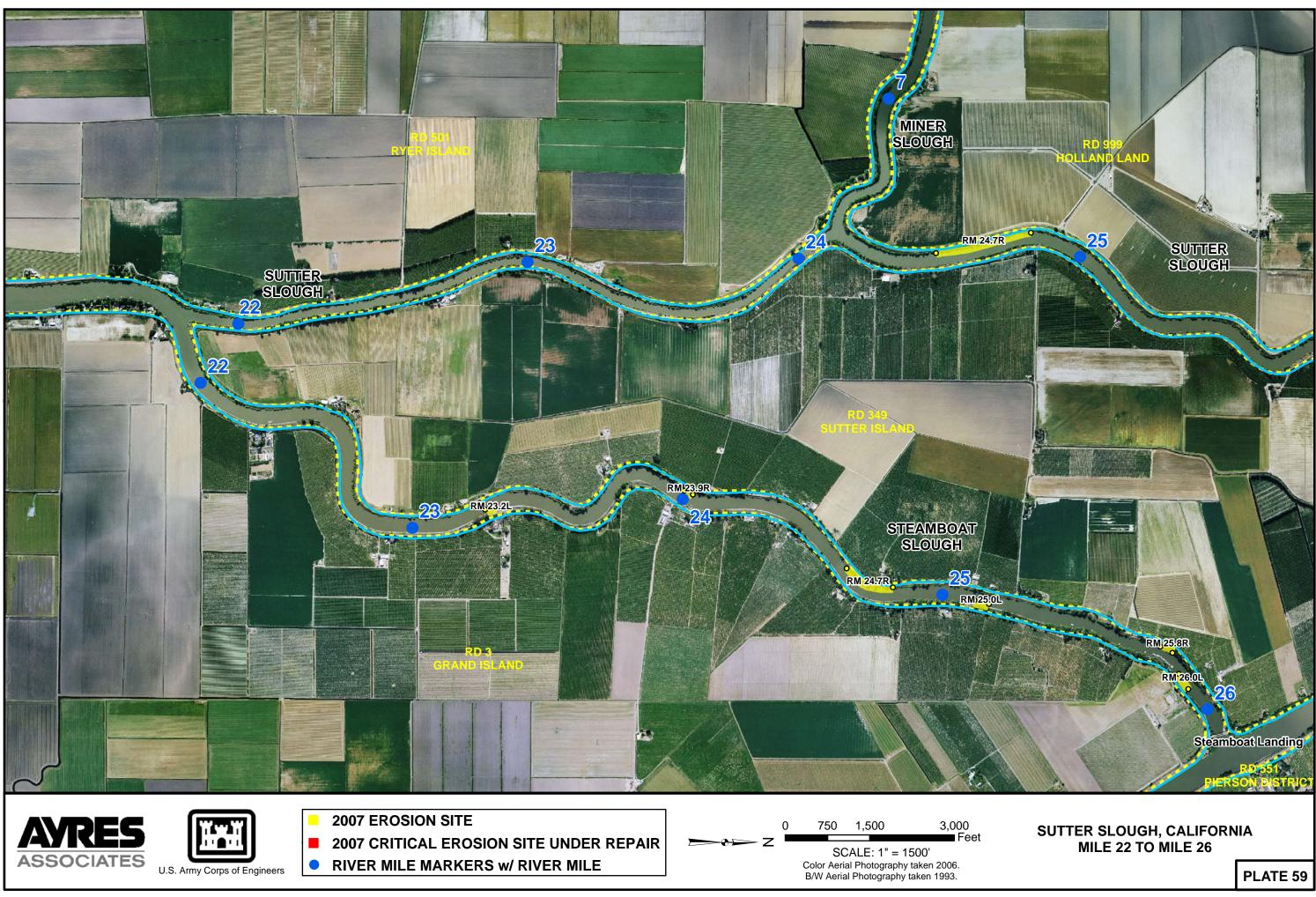


















■ 2007 CRITICAL EROSION SITE UNDER REPAIR RIVER MILE MARKERS w/ RIVER MILE

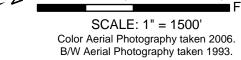


PLATE 60

MILE 22 TO MILE 26