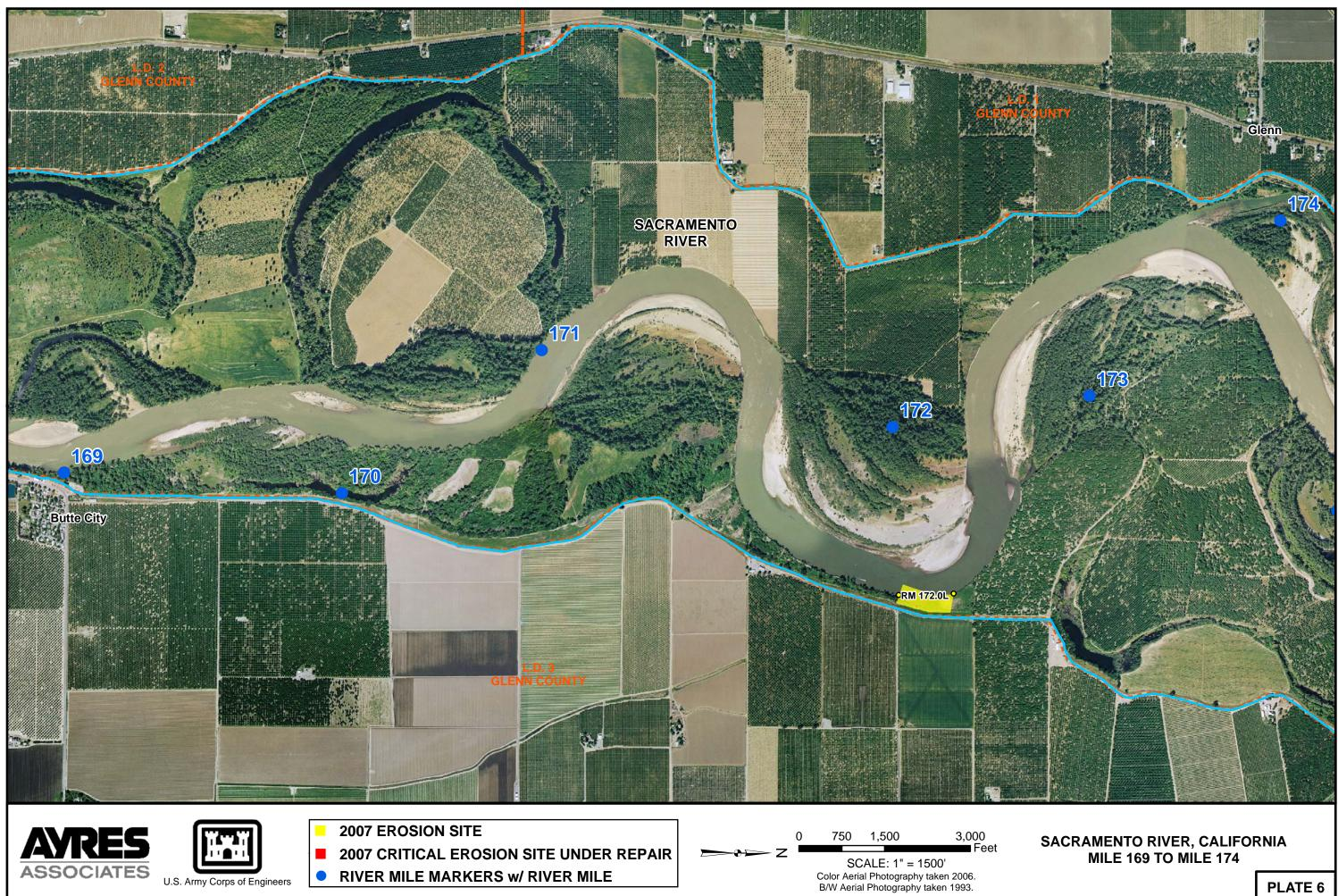





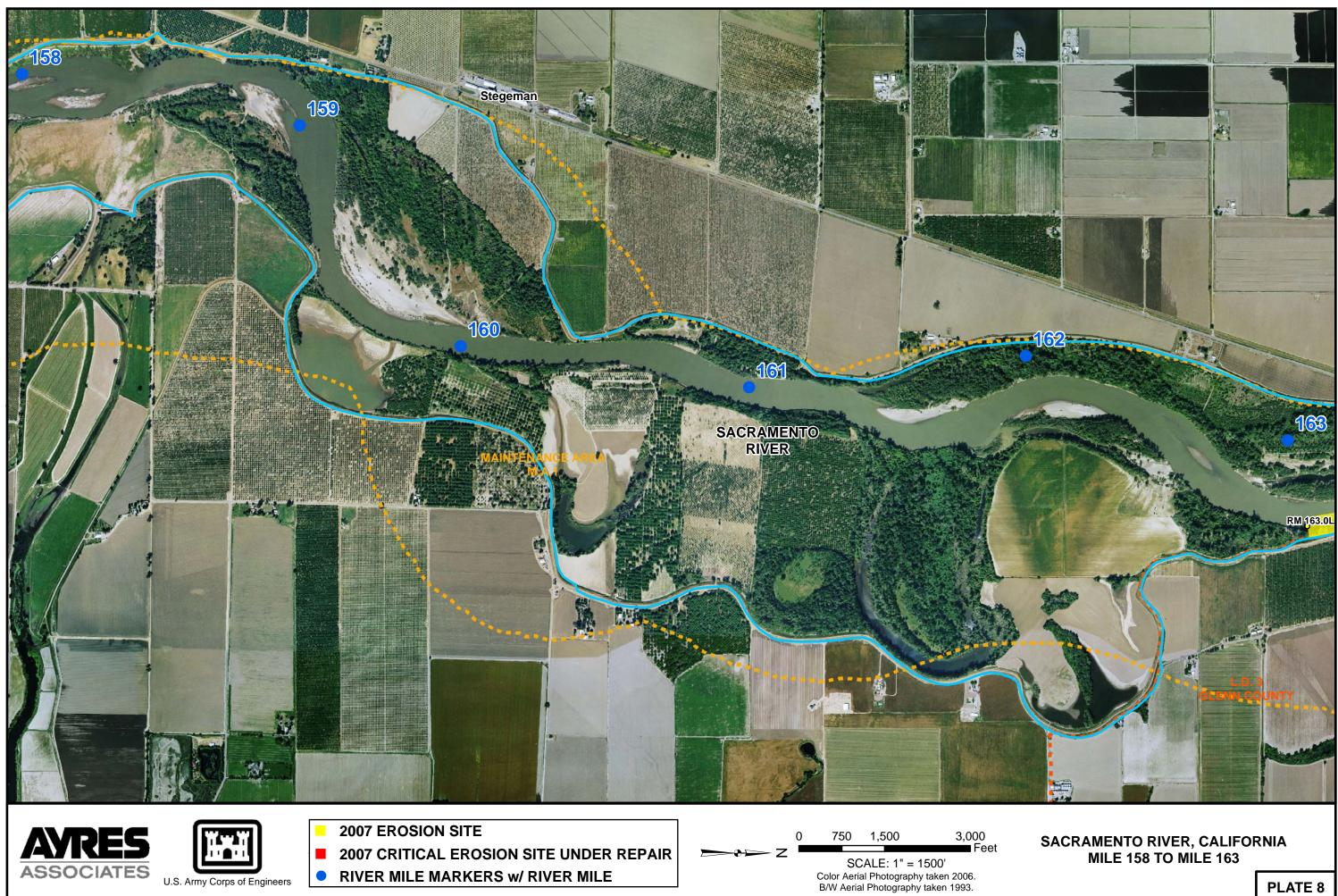


RIVER MILE MARKERS w/ RIVER MILE

SCALE: 1" = 1500' Color Aerial Photography taken 2006. B/W Aerial Photography taken 1993.

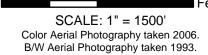










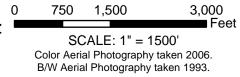








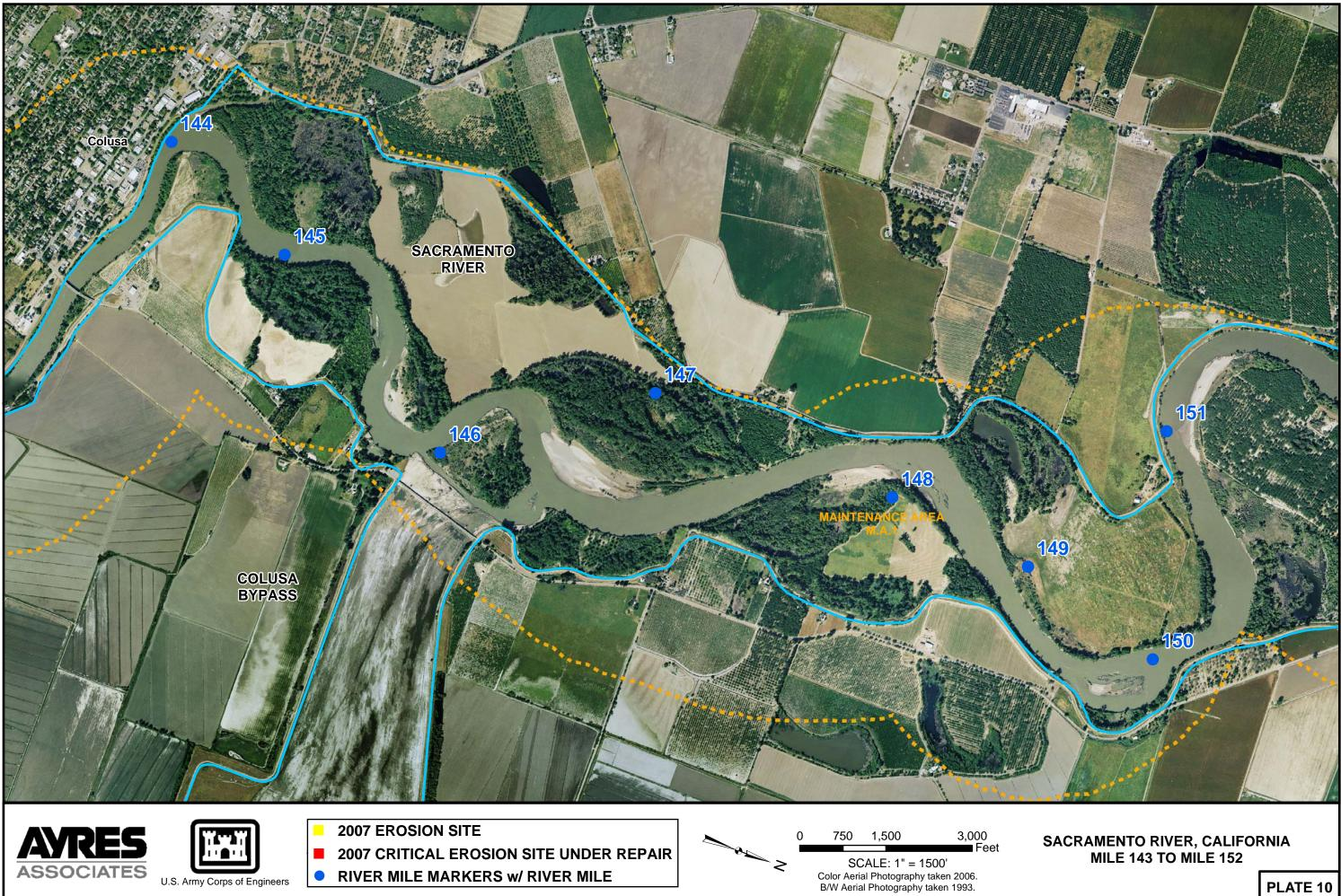
2007 EROSION SITE 2007 CRITICAL EROSION SITE UNDER REPAIR RIVER MILE MARKERS w/ RIVER MILE



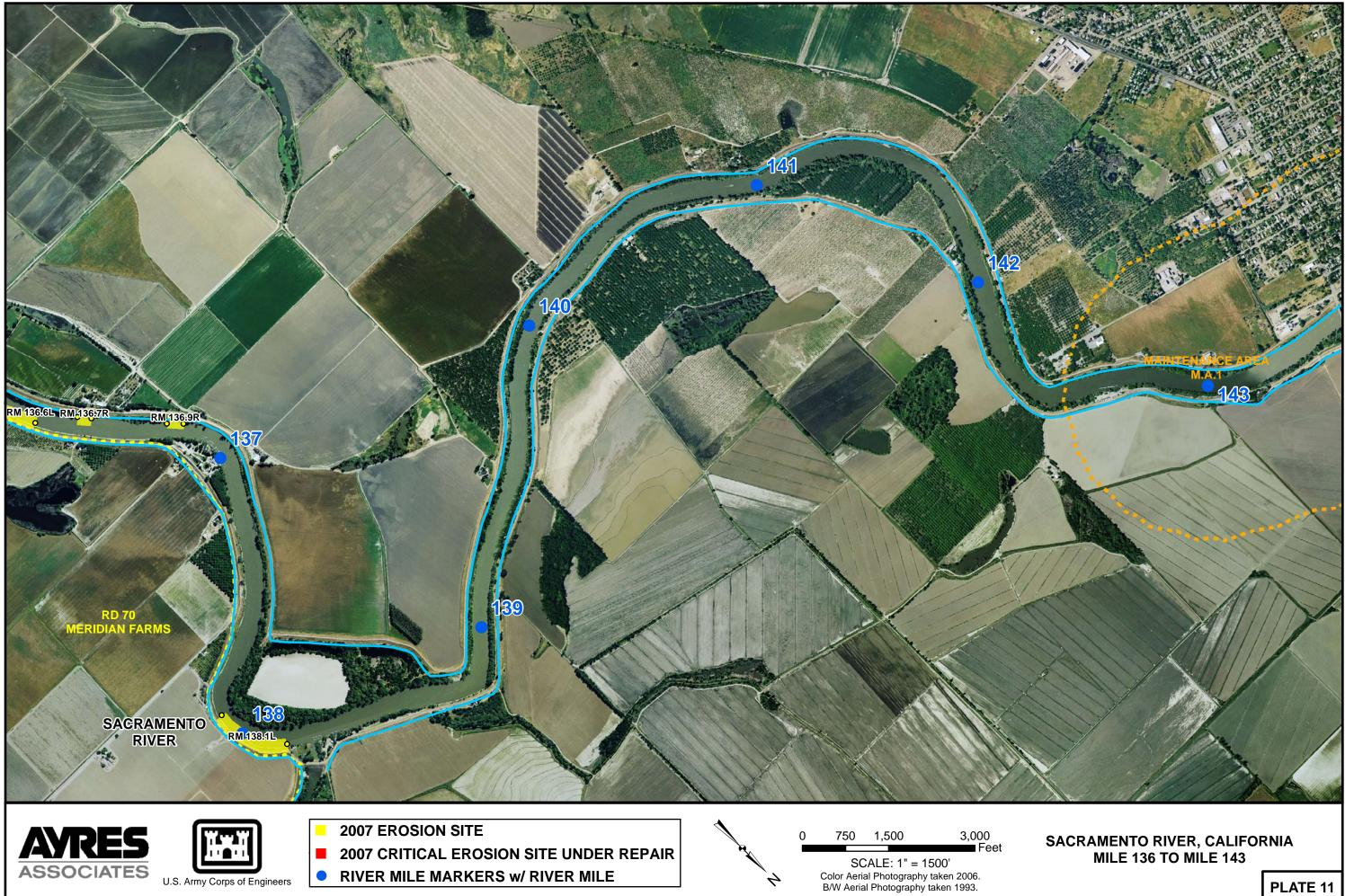
750

SACRAMENTO RIVER, CALIFORNIA MILE 151 TO MILE 158





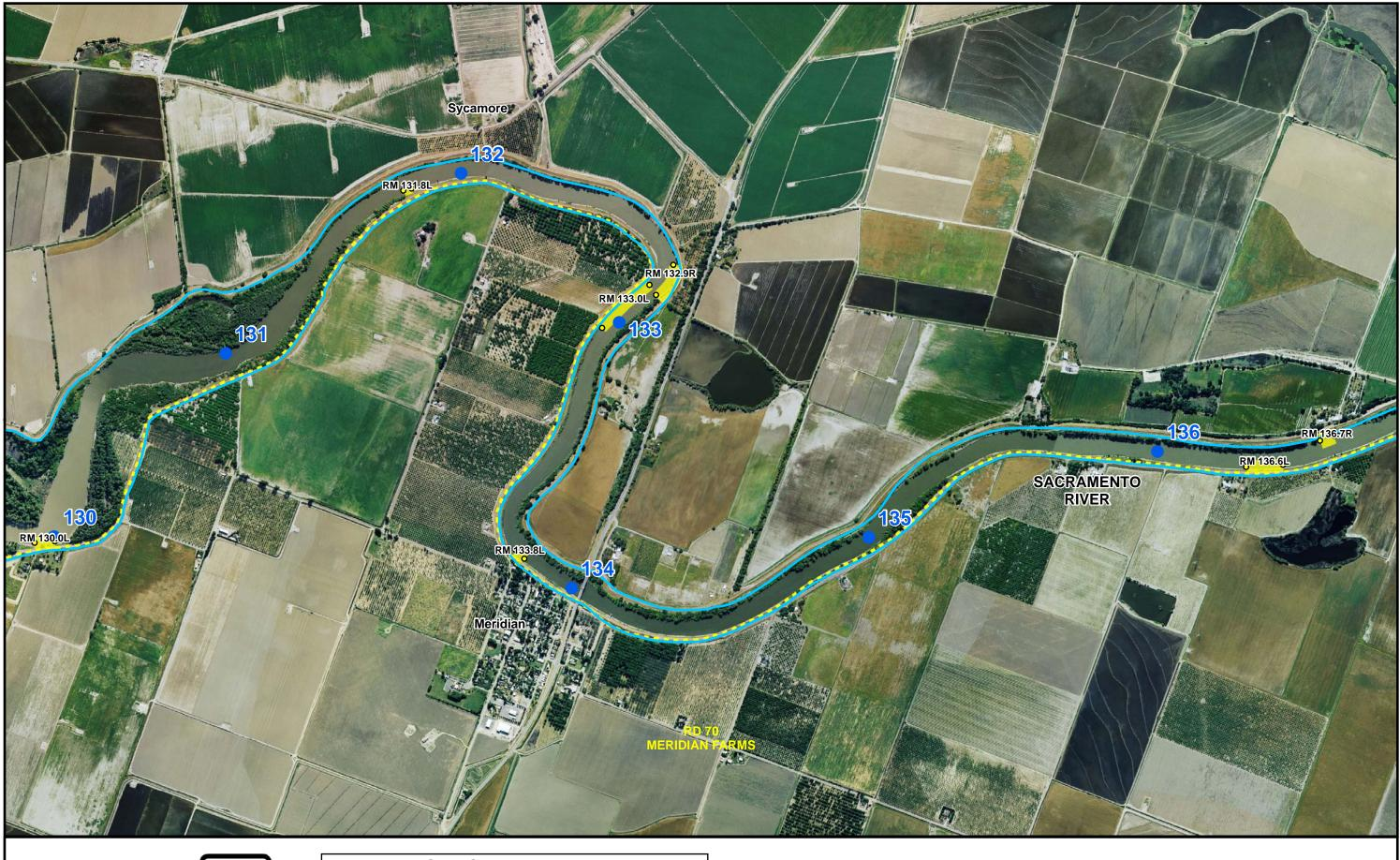




RIVER MILE MARKERS w/ RIVER MILE

SACRAMENTO RIVER, CALIFORNIA MILE 136 TO MILE 143









2007 EROSION SITE

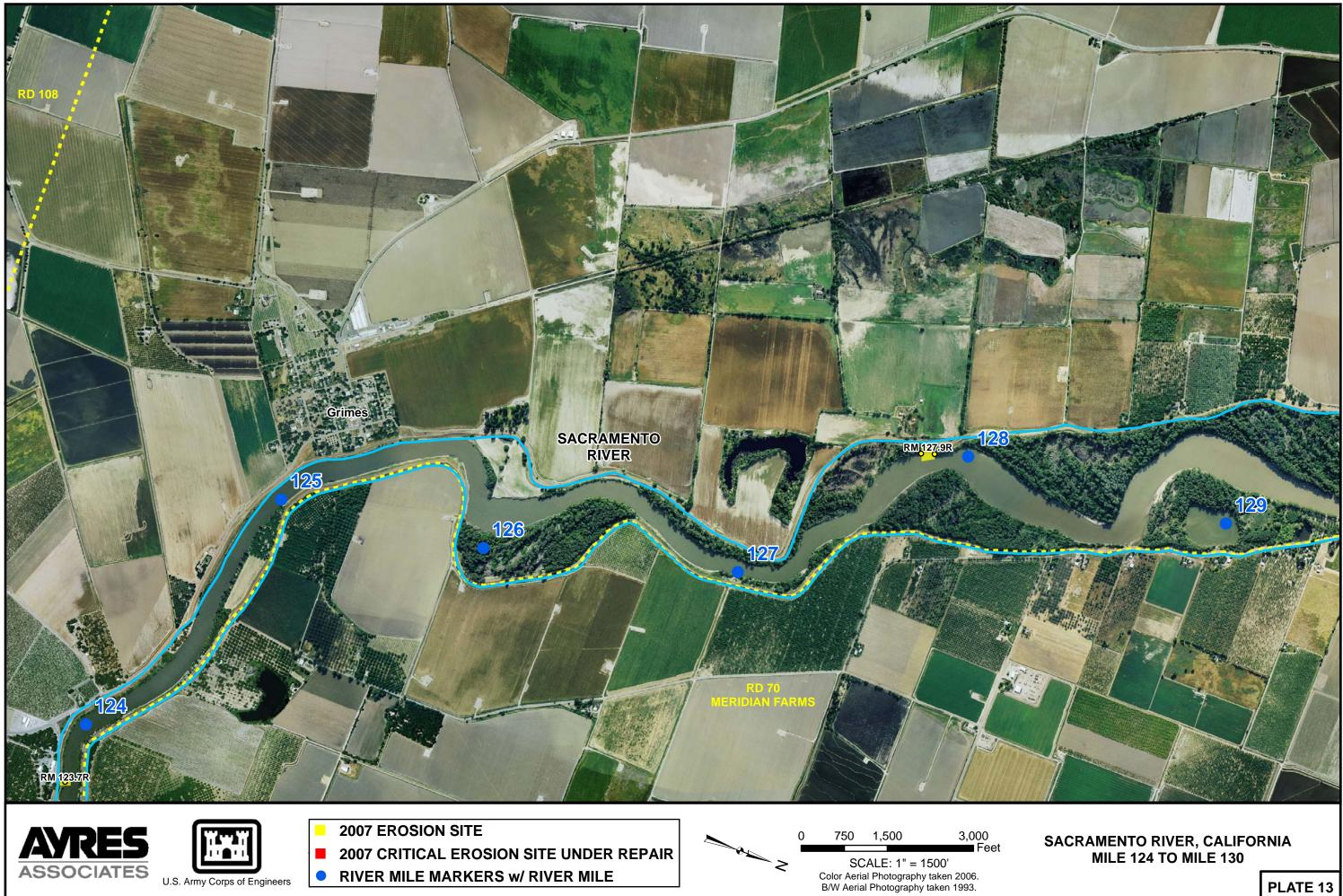
- **2007 CRITICAL EROSION SITE UNDER REPAIR**
- RIVER MILE MARKERS w/ RIVER MILE

3,000 Feet SCALE: 1" = 1500' Color Aerial Photography taken 2006. B/W Aerial Photography taken 1993.

1,500

750

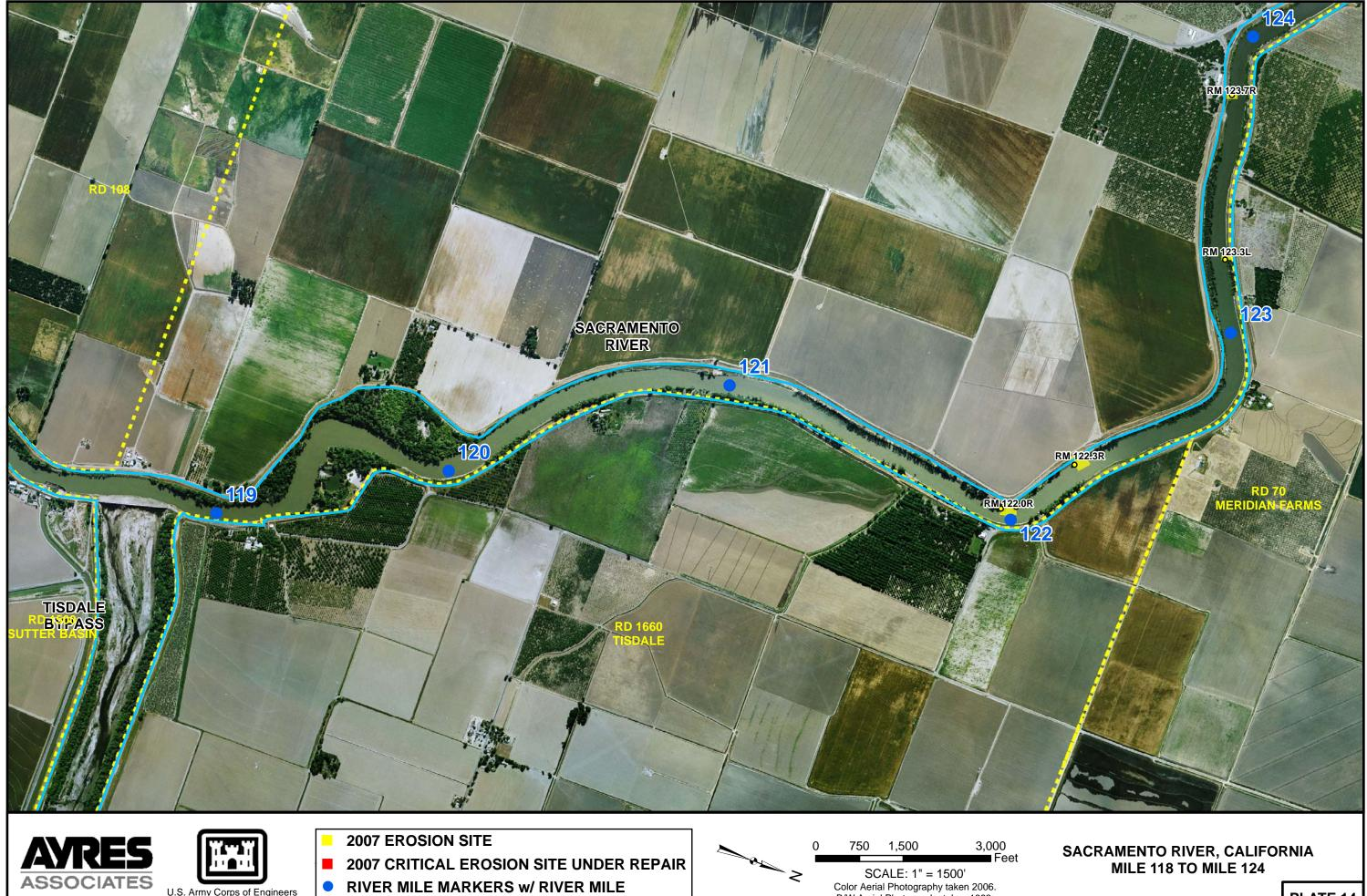
SACRAMENTO RIVER, CALIFORNIA MILE 130 TO MILE 137







- RIVER MILE MARKERS w/ RIVER MILE

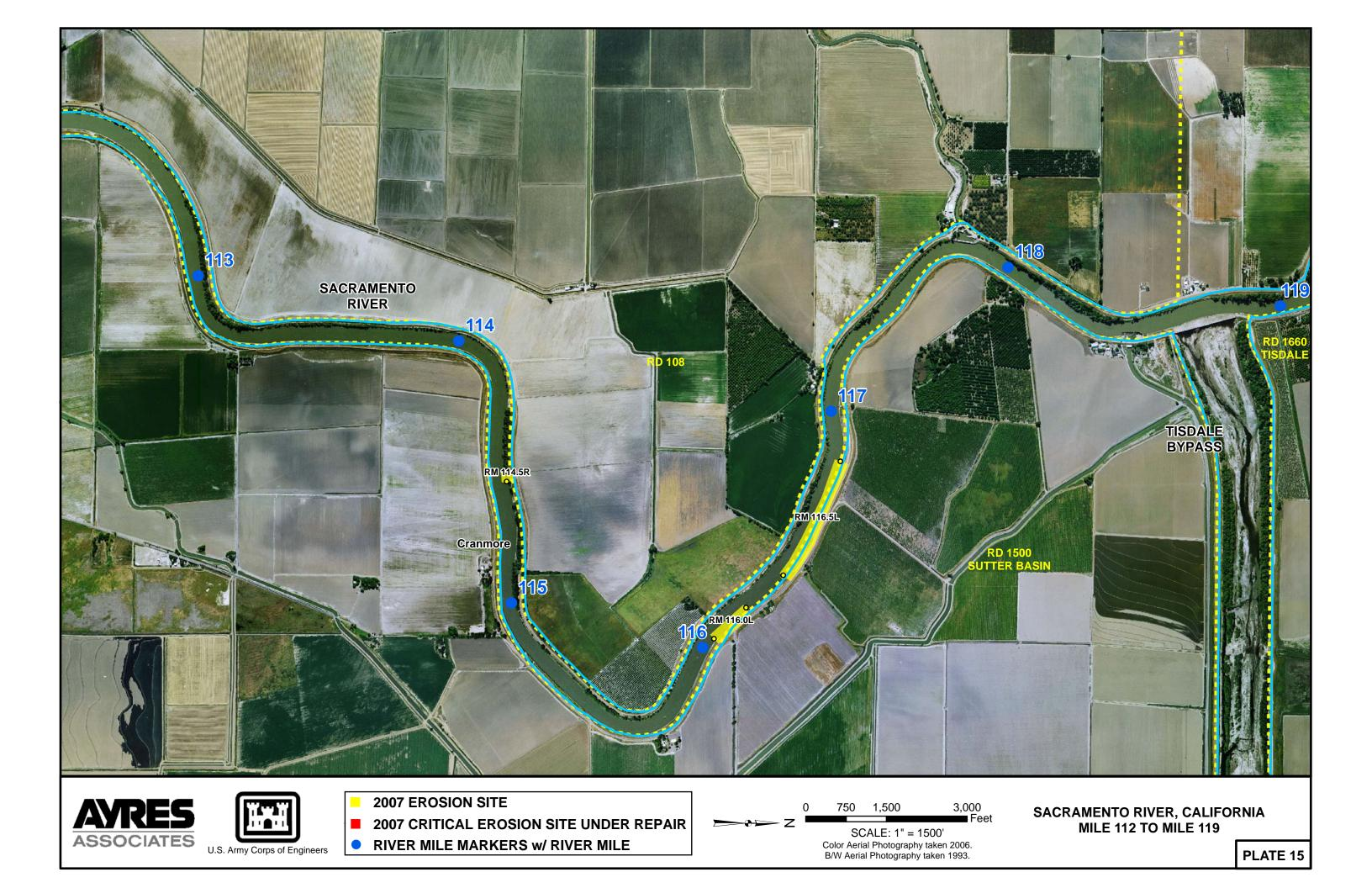


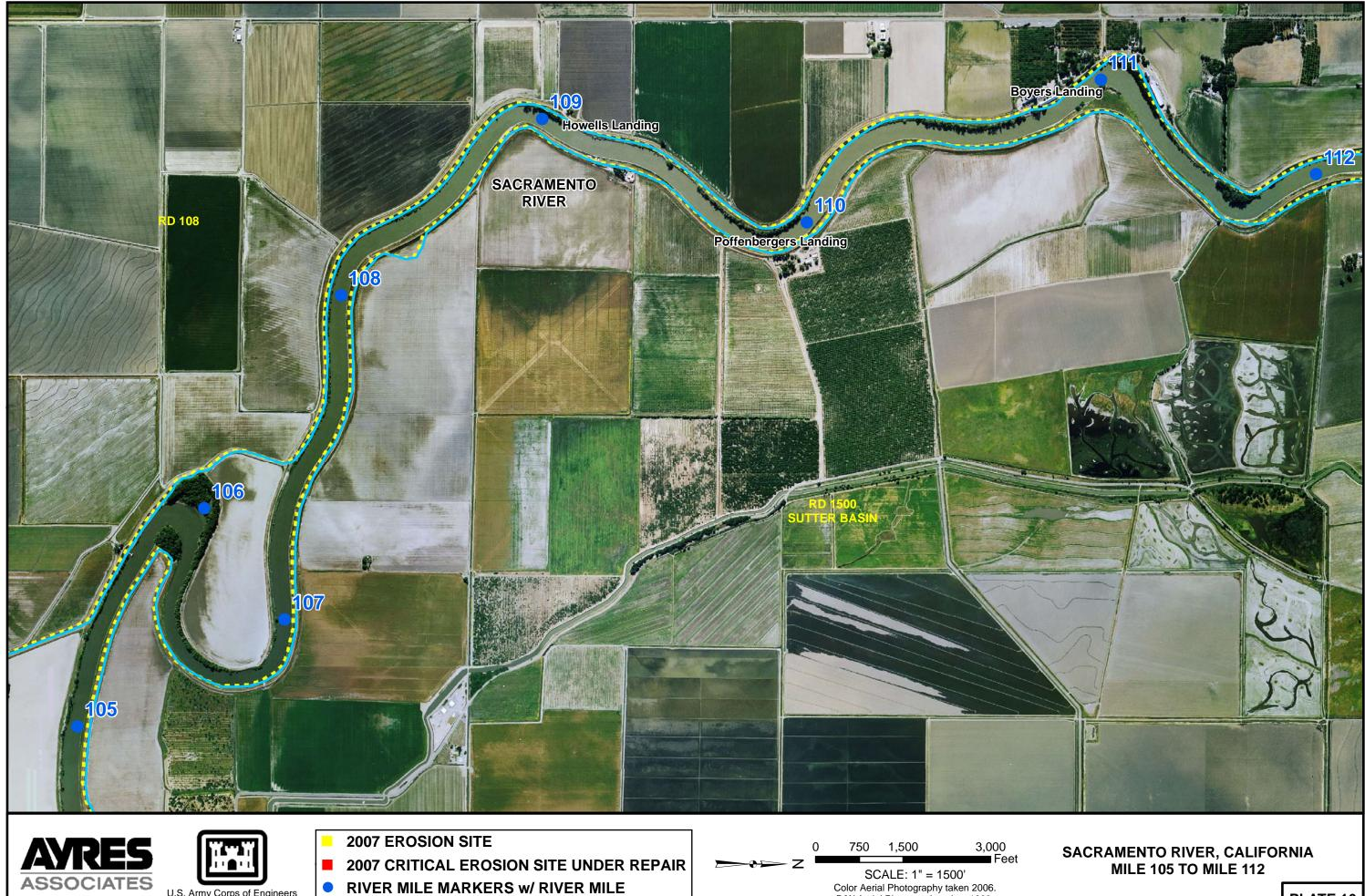
2007 CRITICAL EROSION SITE UNDER REPAIR

RIVER MILE MARKERS w/ RIVER MILE

SCALE: 1" = 1500' Color Aerial Photography taken 2006. B/W Aerial Photography taken 1993.

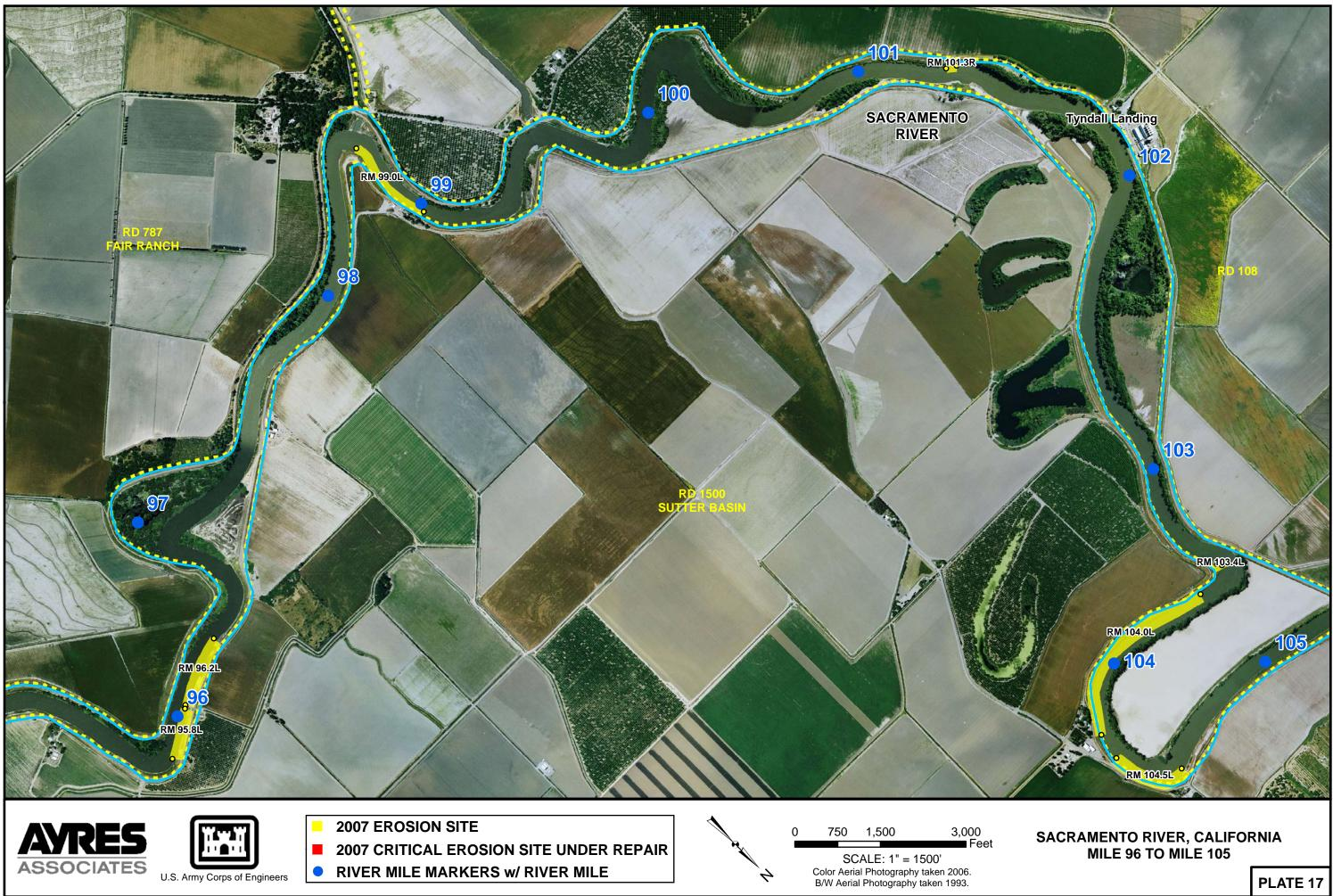
SACRAMENTO RIVER, CALIFORNIA MILE 118 TO MILE 124





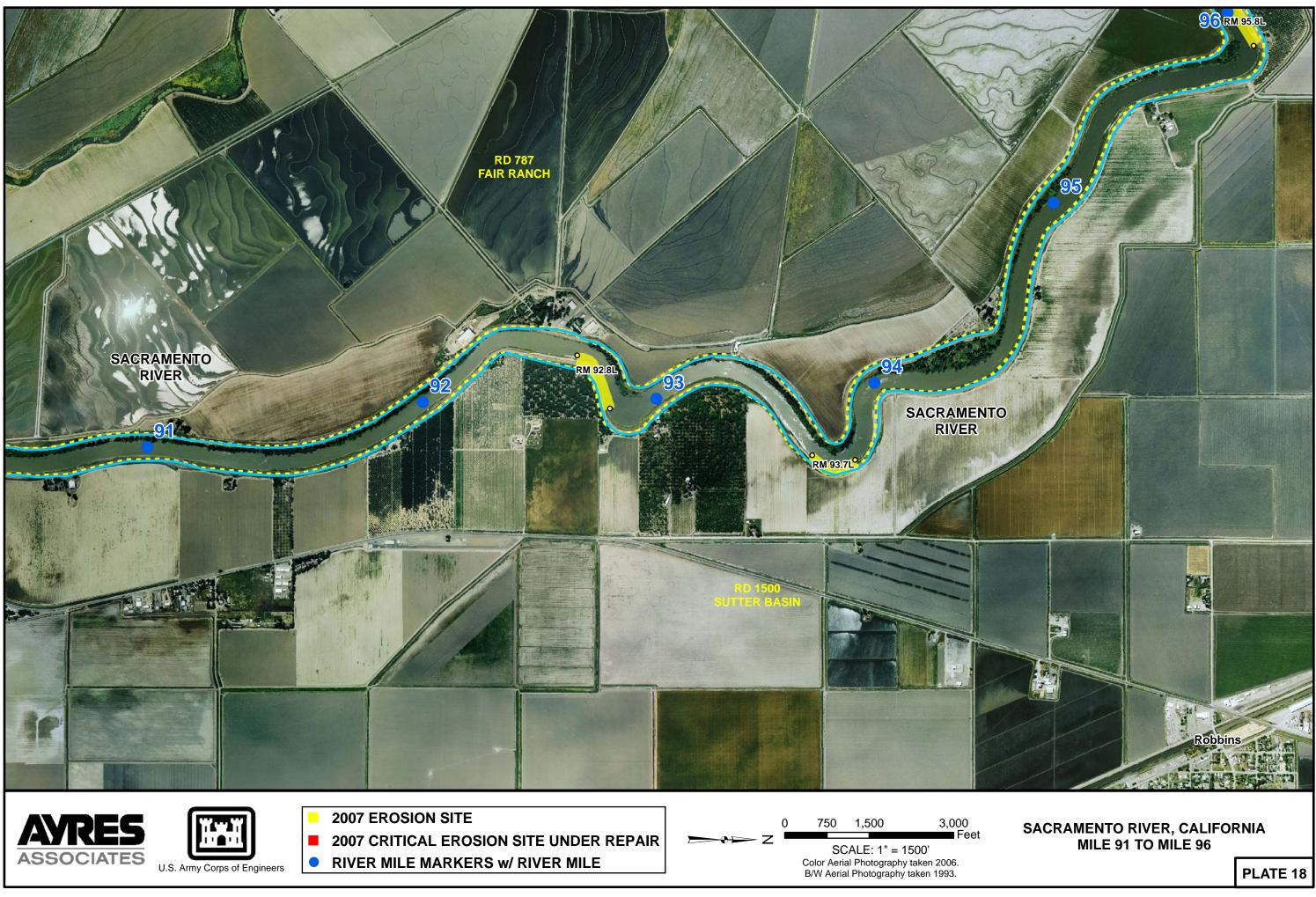
RIVER MILE MARKERS w/ RIVER MILE

SCALE: 1" = 1500' Color Aerial Photography taken 2006. B/W Aerial Photography taken 1993.

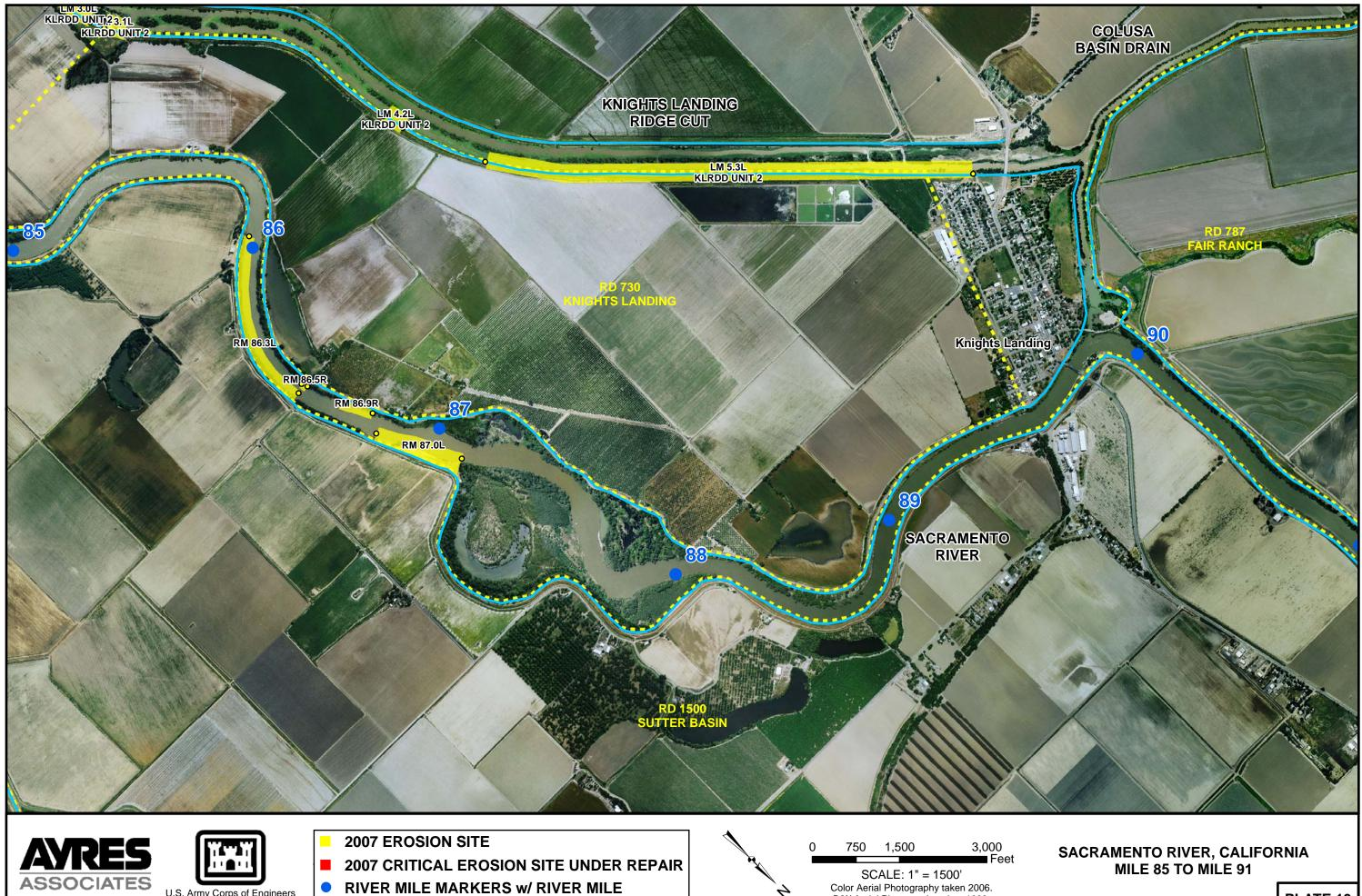












RIVER MILE MARKERS w/ RIVER MILE U.S. Army Corps of Engineers

SCALE: 1" = 1500' Color Aerial Photography taken 2006. B/W Aerial Photography taken 1993.

MILE 85 TO MILE 91



