

DEPARTMENT OF THE ARMY LITTLE ROCK DISTRICT, CORPS OF ENGINEERS POST OFFICE BOX 867 LITTLE ROCK, ARKANSAS 72203-0867

REPLY TO ATTENTION OF

CESWL-RO April 29, 2008

APPLICATION NO. 2008-00116

JOINT PUBLIC NOTICE
CORPS OF ENGINEERS - STATE OF ARKANSAS
(25-Day Comment Period)
(Comment Expiration Date – May 23, 2008)

TO WHOM IT MAY CONCERN: Comments are invited on the work described below. Please see the <u>Public Involvement</u> section for details on submitting comments.

<u>Point of Contact</u>. If additional information is desired, please contact the project manager, Rod Kelley, telephone number: (501) 324-5296, mailing address: Little Rock District Corps of Engineers, Regulatory Office, PO Box 867, Little Rock, Arkansas 72203-0867, e-mail address: mailto:rodney.kelley@usace.army.mil

<u>Project Information.</u> Pursuant to Section 404 of the Clean Water Act (33 U.S. Code 1344), notice is hereby given that

Mr. Rod Blake Blake Construction, Inc. P. O. Box 6777 Fort Smith, Arkansas 72906

has requested authorization for the placement of dredged and fill material in waters of the United States associated with channelizing a reach of Massard Creek for the purpose of improving onsite drainage and to facilitate development of a site plan to provide for a business park. Development of the project will involve (1) channelizing a 1,250-foot reach of Massard Creek, (2) filling and relocating a 935-foot reach of an unnamed tributary of Massard Creek, and (3) filling approximately 2.27 acres of low quality early successional wetlands. These wetlands are described as scrub-shrub to early successional forested wetlands. The proposed project is located in an unnamed tributary of Massard Creek, in section 30, T. 8 N., R. 31 W., in Fort Smith, Sebastian County, Arkansas.

The purpose of the project is to improve onsite drainage and to facilitate development of an optimal site plan for a business park. In addition, the straightened channel will facilitate a subsequent City of Fort Smith project, which involves installation of infrastructure

improvements to an existing sewer system on the east side of and parallel to the proposed straightened channel of Massard Creek. The channelized reach of Massard Creek will be established within a 100-foot-wide drainage easement, and the improved infrastructure to the sewer system will be installed within a 30-foot-wide sewer easement on the east side of the improved channel.

The applicant proposes to conduct compensatory mitigation at an offsite location for impacts to wetlands resulting from project activities. The applicant proposes to conduct compensatory mitigation for stream impacts through utilization of a combination of onsite and offsite locations.

The location and general plan for the proposed work are shown on the enclosed sheets.

<u>Water Quality Certification</u>. By copy of this public notice, the applicant is requesting water quality certification from the Arkansas Department of Environmental Quality (ADEQ) in accordance with Section 401(a)(1) of the Clean Water Act. Upon completion of the comment period and a public hearing, if held, a determination relative to water quality certification will be made. Evidence of this water quality certification or waiver of the right to certify must be submitted prior to the issuance of a Corps of Engineers permit.

<u>Cultural Resources</u>. The National Register of Historic Places has been consulted; and it has been determined that there are no properties currently listed in the Register, or eligible for inclusion therein, which would be affected by the proposed work. A Corps staff archeologist also will review topographic maps and data on reported sites in the area. If it is determined that further review is not warranted, these reviews will constitute the full extent of cultural resources investigation by this office unless we are made aware, as a result of comments received in response to this notice or by other means, of the existence of specific structures or sites which might be affected by the proposed work.

<u>Endangered Species</u>. Our preliminary determination is that the proposed activity will not affect listed Endangered Species or their critical habitat. A copy of this notice is being furnished to the U.S. Fish and Wildlife Service and appropriate state agencies and constitutes a request to those agencies for information on whether any listed or proposed-to-be-listed endangered or threatened species may be present in the area which would be affected by the proposed activity.

<u>Flood Plain</u>. We are providing copies of this notice to appropriate flood plain officials in accordance with 44 CFR Part 60 (Flood Plain Management Regulations Criteria for Land Management and Use) and Executive Order 11988 on Flood Plain Management.

<u>Section 404(b)(1) Guidelines</u>. The evaluation of activities to be authorized under this permit which involves the discharge of dredged or fill material will include application of guidelines promulgated by the Administrator, Environmental Protection Agency, under authority of Section

404(b) of the Clean Water Act. These guidelines are contained in 40 Code of Federal Regulations (CFR) 230.

Public Involvement. Any interested party is invited to submit to the above-listed POC written comments or objections relative to the proposed work on or before May 23, 2008. Substantive comments, both favorable and unfavorable, will be accepted and made a part of the record and will receive full consideration in determining whether this work would be in the public interest. The decision whether to issue a permit will be based on an evaluation of the probable impact including cumulative impacts of the proposed activity on the public interest. That decision will reflect the national concern for both protection and utilization of important resources. The benefit which reasonably may be expected to accrue from the proposal must be balanced against its reasonably foreseeable detriments. All factors which may be relevant to the proposal will be considered including the cumulative effects thereof; among those are conservation, economics, aesthetics, general environmental concerns, wetlands, historic properties, fish and wildlife values, flood hazards, flood plain values, land use, navigation, shoreline erosion and accretion, recreation, water supply and conservation, water quality, energy needs, safety, food and fiber production, mineral needs, considerations of property ownership and, in general, the needs and welfare of the people.

The Corps of Engineers is soliciting comments from the public; Federal, state, and local agencies and officials; Indian Tribes; and other interested parties in order to consider and evaluate the impacts of this proposed activity. Any comments received will be considered by the Corps of Engineers to determine whether to issue, modify, condition or deny a permit for this proposal. To make this decision, comments are used to assess impacts on endangered species, historic properties, water quality, general environmental effects, and the other public interest factors listed above. Comments are used in the preparation of an Environmental Assessment and/or an Environmental Impact Statement pursuant to the National Environmental Policy Act. Comments are also used to determine the need for a public hearing and to determine the overall public interest of the proposed activity.

Any person may request in writing within the comment period specified in this notice that a public hearing be held to consider this application. Requests for public hearings shall state, with particularity, the reasons for holding a public hearing. The District Engineer will determine if the issues raised are substantial and whether a hearing is needed for making a decision.

NOTE: The mailing list for this Public Notice is arranged by state and county(s) where the project is located, and also includes any addressees who have asked to receive copies of all public notices. Please discard notices that are not of interest to you. If you have no need for any of these notices, please advise us so that your name can be removed from the mailing list.

Enclosures

CESWL-RO

Approximate Coordinates of Project Center

Latitude: **35.326263** Longitude: **-94.34421**

UTM Zone: 15 North: 3910053 East: 377824

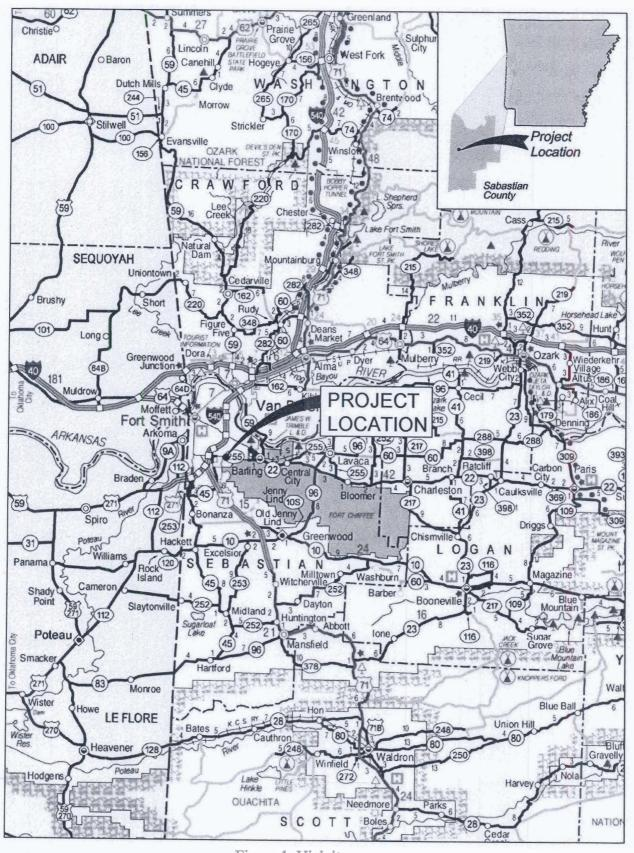


Figure 1. Vicinity map.

ACTION NO. 2008-00116 Rod Blake Massard South Business Park Sec 30, T. 8 N., R. 31 W. April 24, 2008, Sheet 1 of 4

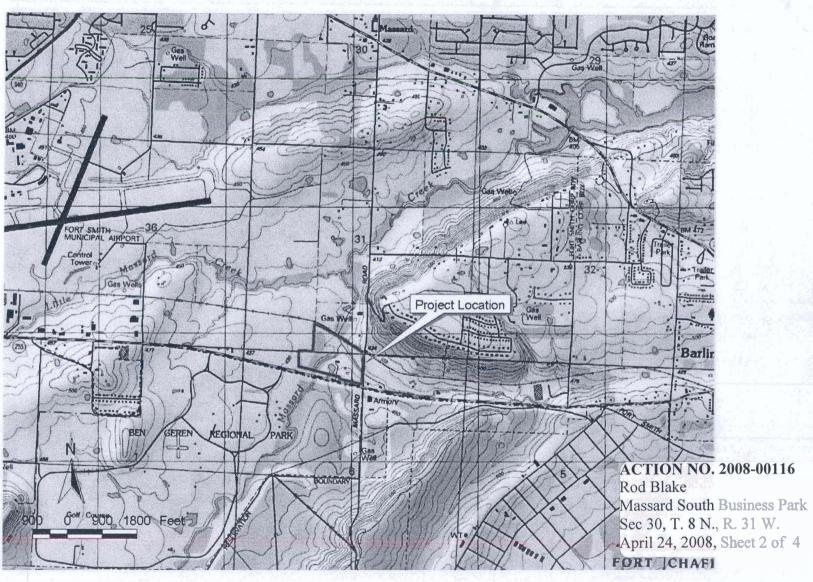


Figure 2. Map showing an overview of the project area, (parts of Section 6, Township 7 North, Range 31 West and Section 31, Township 8 North, Range 31 West), based on USGS topographic quadrangle map Barling, ARK (7.5-minute series).

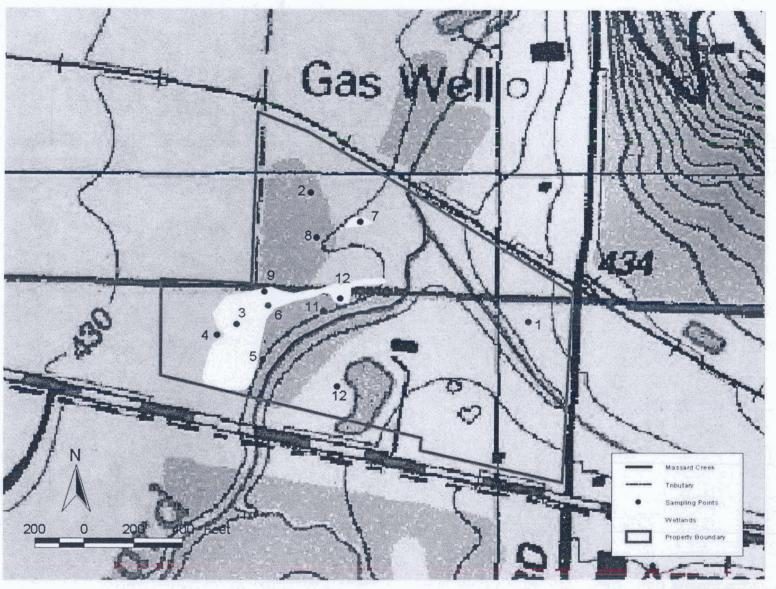


Figure 3. Map showing sampling site locations, wetlands, and other waters of the US, based on USGS topographic quadrangle map, Barling ARK (7.5 minute series).

ACTION NO. 2008-00116
Rod Blake
Massard South Business Park
Sec 30, T. 8 N., R. 31 W.

April 24, 2008, Sheet 3 of 4




Figure 4. Aerial photograph showing sampling site locations and other waters of the US, based on Sebastian DOQQ IR.