# Appendix 3 Federal Land Status Preparation

### A3.1 Sources of Data

Federal lands mapping for the Inventory was completed based upon detailed research of multiple sources of information that describe the nature and extent of Federal surface and mineral interests. Spatial data themes were created that define various ownership characteristics and categories for lands within the study area boundaries. The final data sets were rendered to delineate both surface and subsurface U.S. rights. Ownership cases were extracted from the BLM's LR-2000 Database, processed, and used to create polygon themes for the project. The primary digital datasets processed and mapped include LR-2000 Status, Case Recordation, Legal Land Description, and various competitive oil and gas lease sales. In the Alaska study areas, data from the Alaska Land Information System (ALIS) were obtained from the State of Alaska web site and supplemented by other records from Federal and state governments. Digital land title records were supplemented with paper maps, land ownership ledgers, resource management plans and other miscellaneous real property records. The primary BLM land record databases are shown on the following schematic in Figure A3-1.1

In the Public Land Survey System (PLSS) states, the BLM's Geographic Coordinate

Data Base (GCDB), where available, was utilized as the survey framework to create Federal land ownership and parcel boundaries. In areas where GCDB was not available, alternate sources were used to establish the positions of PLSS corners and subdivisions. In the Eastern states where only non-rectangular surveys exist, the best data available from Federal, state and county sources were used. Geographic coordinates were not available in all cases and therefore may be somewhat generalized.

## A3.2 Data Preparation

Polygon themes were created for over 390,000 individual ownership cases within the study areas that were extracted from the BLM's LR-2000 Database.

The Surface Management Agency (SMA) and ownership polygon boundaries reflect parcel geometry as described by the legal land description maintained in the electronic records. All land descriptions were processed, including minor subdivisions where available down to and including 2.5 acres or smaller. Lands described by lot, tract or special surveys where GCDB was not available were processed against the BLM Legal Land Description (LLD) file to convert the lot references to nominal aliquot descriptions. Depending on the actual survey type and special survey geometry, the resulting polygon may contain a degree of generalization. Additionally, the BLM record systems do not contain individual records for public domain lands. The location of these lands was determined

<sup>&</sup>lt;sup>1</sup> Information is available at http://www.geocommunicator.gov which provides searching, accessing and dynamic mapping of data for Federal land stewardship, land and mineral use records, and land survey information. It also provides spatial display for land and mineral cases from BLM's LR2000 system.

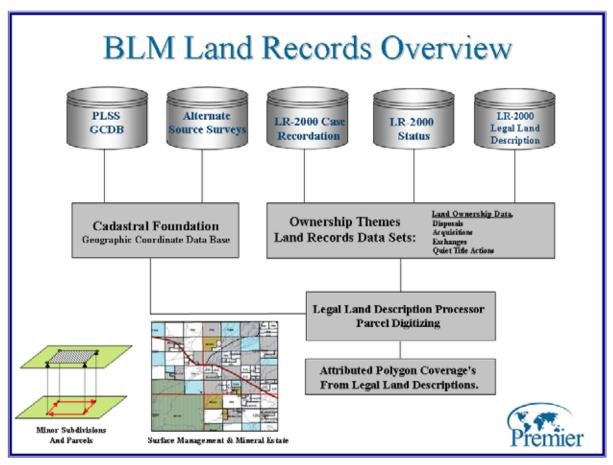


Figure A3-1. Schematic of BLM's Primary Land Records Databases

through various subtractive polygon-processing steps.

The primary information that defines U.S. ownership is data elements associated with various title transactions and business events recorded and maintained within the LR-2000 Database. Case records that fall within the following four general categories were extracted and mapped.

- Land Disposals including patents, grants, deeds, land sales and all other transactions that conveyed ownership rights in lands from the Federal government.
- 2. Acquired Lands including lands that were re-acquired by the United States under various legal authorities.

- 3. Land Exchanges including lands exchanged between the Federal government and other parties.
- 4. Quiet Title Cases including all records established to cure title and quiet adverse claims.

These four major categories formed the basis to extract the desired records from the BLM's databases. The four queries were processed against both the Status and Case Recordation datasets. Due to formatting differences between the two databases, the resulting polygon attributes contained in the GIS shape files varied slightly. Additionally, in some records extracted from the Case Recordation system, U.S. Rights were not readily available but were determined as accurately as possible through interpretation

from land records obtained at BLM state and field offices.

The following attribute fields shown in Table A3-1 lists the data elements contained in the shape files produced from each of the LR-2000 datasets:

In the Western study areas, the data simplification process was completed through numerous steps that combined data associated with each of the four broad record categories described above.

A general discussion of the processing steps is described below:

- 1. The GCDB or alternate source PLSS data was used as the cadastral reference framework. The PLSS grid contains data elements and coordinates that define both townships, sections, and 1/16 subdivisions. Where legal descriptions described parcels less than 40 acres, CartéView<sup>2</sup> software was used to map the minor aliquot parts down to 2.5 acres or smaller.
- 2. After the PLSS base was loaded, a master polygon (Figure A3-2) was created to represent the original U.S. land purchases and annexations. For example, lands that fall within the geographic extent of the Denver Basin study area were acquired in 1803 through the Louisiana Purchase. All surface and subsurface rights were claimed by the United States of America.
- 3. The next step involved processing textual legal land descriptions against the PLSS framework file by subdividing according to the survey rules embedded in the CartéView software. The data

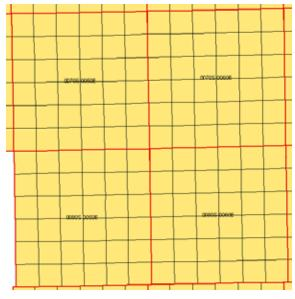


Figure A3-2. Master Polygon

Table A3-1. Polygon Attributes from the LR-2000 Datasets

Status At	tributes	Case Recordation Attributes		
Shape Meridian Township Range Section Survey Type Aliquot Adminagenc County State Serialnumb Docid Patent_num Case_type Usright1 Usright2 Usright3 Usright4 Patentissu (m Patentiss 1 (ye Acres Patentee Id		Meridian Township Range Section Surveytype Aliquot Serialnumb Surveynumb Name Percentint Price Acres Dispositio Casetype Commodity Expiredate Expireyear Effectdate Royaltyrt Geoname Hbp Or Id	Note: Data fields will be populated in the Case Recordation dataset. If US Rights are entered, they will be included in the Commodity field.	

<sup>&</sup>lt;sup>2</sup> CartéView is proprietary software of Premier Data Services, Englewood, CO.

- shown in Table A3-2 shows a typical input file.
- 4. After the records from the Status and Case Recordation datasets were processed, the resulting polygon themes were re-attributed to facilitate merging them together. These polygons were then overlaid on the Master Polygon to establish the location of lands where ownership left the Federal government by virtue of patent, grant or other title transfer authority. The result is represented in the following graphic, Figure A3-3.

The yellow polygons shown on the above map represent lands in the public domain where surface and subsurface rights are managed by the BLM.

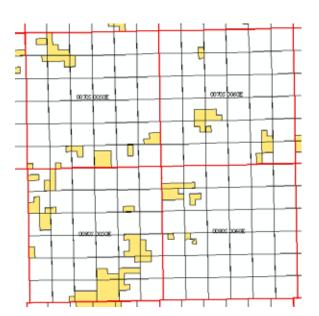


Figure A3-3. Public Domain Lands

Table A3-2. Typical CarteView Input File

5. The next step involved constructing a series of queries of the U.S. rights data associated with lands that were disposed through various title transfers. This query process, (Figure A3-4) involved a very complex analysis against the attribute tables in the spatial datasets. The results of these processes delineate all lands where subsurface oil and gas mineral rights are owned by the United States.

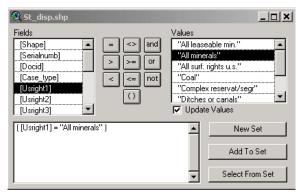


Figure A3-4. Query of U.S. Rights Data

Figure A3-5 illustrates the distribution of split-estate mineral ownership within a four township area. The parcels shaded gray represent patented lands where the United States retained rights to the oil and gas mineral estate.

6. The last step in the spatial query and overlay process was to define any other Federal management agencies or state surface ownership. These determinations were made by completing a series of queries against the ownership fields in the parcel base. The results of this query are shown in Figure A3-6.

	A	B	C	D	E	F	G	н	1	J	K	L
1	Status	Generic	USRight1	SerialNur	nber							
2	Meridian	Township	Range	Section	SurveyTy	Aliquot	County	State	SerialNumber	DocID	Case_Type	USRight1
1348		8 0180N	0920W	28	T	NWNW,NWSW,SWNW;		7 WY	WYC 0001269	185770	HE ORIGINAL	Cosl
1349		6.0180N	0920W	29	T	NENE NESE NAME NAME SENE, SW		7 WY	WYC 0001269	185770	HE ORIGINAL	Cost
1350		5 0180N	0920W	20	T	NESE,NWSE,SESE,SWSE,		7 WY	WYC 0001270	163248	HE ORIGINAL	Coul
1351		6 0160N	0920W	21	T	NWSW,SWSW;		7 WY	WYC 0001270	153248	HE ORIGINAL	Coal
1352		6 0160N	0920W	28	T	NWNW;		7 WY	WYC 0001270	163248	HE ORIGINAL	Coal
1353	(	5 0150N	0920W	29	T	NENE.NWNE;		7 WY	WYC 0001270	153248	HE ORIGINAL	Coal

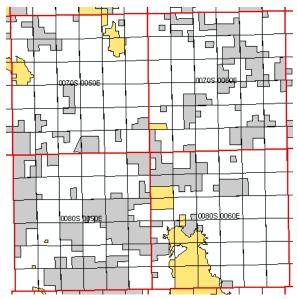


Figure A3-5. Federal Split Estate Oil and Gas Ownership

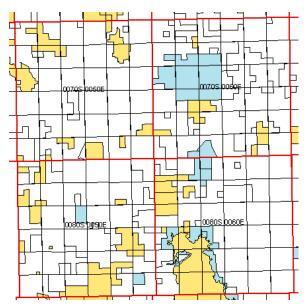


Figure A3-6. Defining Ownership

The parcels shaded blue represent lands that were granted to the State of South Dakota.

7. The final processing step was to dissolve the individual parcels into ownership categories that define the surface and mineral estates. The view in Figure A3-7 shows the surface management agencies and how land

ownership is distributed within an area of the Denver Basin in South Dakota.

In contrast to the surface management view, the mineral estate in the view shown in Figure A3-8 covers the same area and yields a much different picture. The yellow areas represent lands where the Federal government manages oil and gas rights.

#### A3.3 Data Limitations

The data sets created from the processes described above reflect the legal land descriptions contained in the BLM databases. There was no attempt to analyze and review all of the error logs that were generated from the parcel generation process. If legal land descriptions were not properly entered and formatted according to BLM's published LR-2000 standards, an error log was generated.

#### Other limitations:

- The BLM Case Recordation System is not consistently populated with U.S. Rights data. The split-estate ownership generated from LR-2000 was verified by contacting BLM state and field offices. These data may carry a minor degree of generalization.
- The Interagency Steering Committee advised against processing certain withdrawal cases from the BLM's Status and Case Recordation datasets. This decision made it necessary to integrate Surface Management Agency information from GIS data obtained from multiple sources. During the spatial processing and merging of this data, sliver polygons were created. These sliver polygons were not edited and may be present in certain ownership themes.

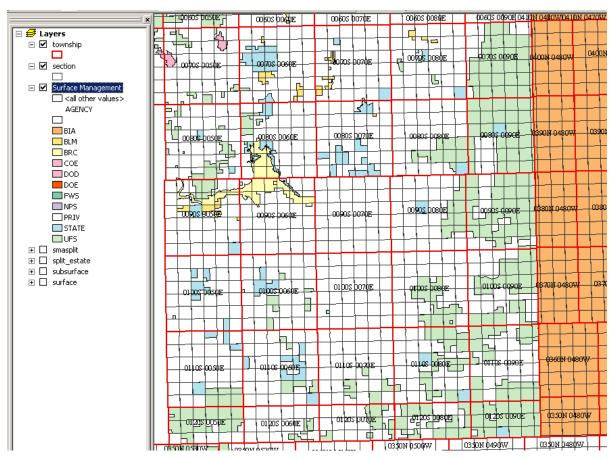


Figure A3-7. Surface Management View

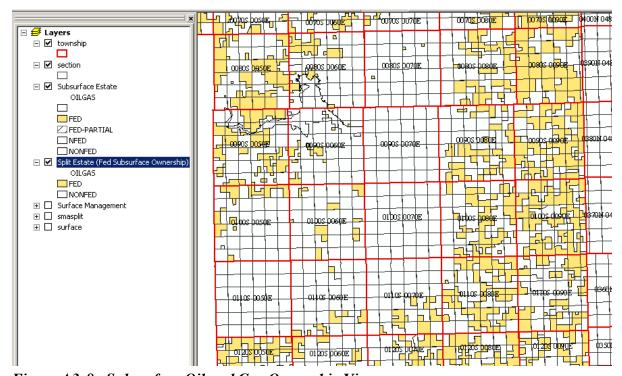


Figure A3-8. Subsurface Oil and Gas Ownership View

• The PLSS data were not edge matched across state boundaries.

## A3.4 Data Source by Agency

Data were provided by agencies as described below:

- Bureau of Land Management: Digital land records, hard copy maps and GIS shapefiles of Federal mineral ownership.
- USDA-Forest Service: Hard copy maps and digital polygon files showing surface and subsurface ownership. Verbal confirmation for individual polygons overlapping other agency datasets.
- U. S. Fish and Wildlife Service: Hard copy maps and digital shapefiles.
- National Park Service: Digital shapefiles.
- U. S. Army Corps of Engineers: Hard copy maps, aerial photos, digital shapefiles of ownership polygons, county and municipal parcel datasets.
- Department of Defense: Hard copy maps and digital shapefiles of ownership polygons. State, county and local datasets provided boundaries, verbally confirmed by direct contact with installation.
- Department of Energy: Hard copy maps from the BLM and digital data provided by county and municipal datasets.
- Department of Homeland Security: Digital shapefiles of ownership polygons, local county and municipal parcel datasets.

- Department of Justice: Local tax GIS datasets. Federal prisons were verified by phone and digitized from hard copy maps.
- Department of Labor: Local tax GIS datasets.
- Department of Veterans Affairs: Hard copy maps from the BLM and digital polygons provided by county and municipality datasets.
- Federal Aviation Administration: County and municipal parcel datasets.
- General Services Administration: Local tax GIS datasets.
- National Aeronautics and Space Administration: Hard copy maps from the BLM
- Tennessee Valley Authority: Digital shapefiles provided by the primary administrative and local agency offices.
- United States Department of Agriculture (other): Local tax GIS datasets.

Merging of datasets for Federal surface and subsurface ownership followed three basic rules in order of priority:

- Data extrapolated from deed records were considered to have the highest confidence level.
- Newer data and map publication dates were used over older sources.
- Verbal verification by agency was obtained.