
PLANTS: Distribution Update

- Users filling in the knowledge gaps on plant distribution
 - Focusing on weeds
 - Encompassing all plants



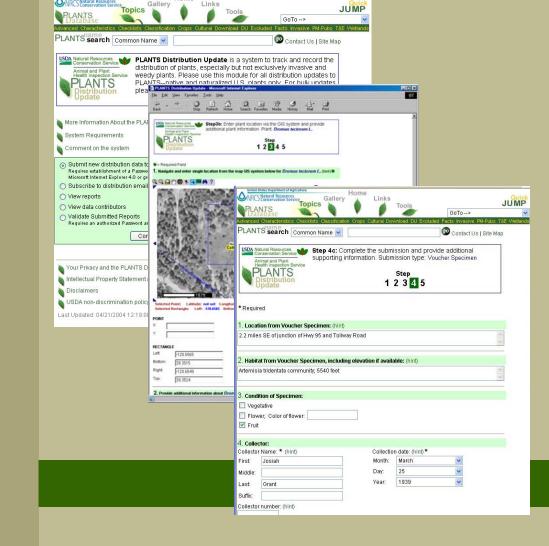
An NRCS-APHIS Partnership



PLANTS: Distribution Update (DU)

- For submitting new state and county records to PLANTS
- Accepts voucher,
 observation, & literature
 documentation
- GIS Input
- Validation process
- Subscription alert for new state & county records--Early Warning Rapid Response

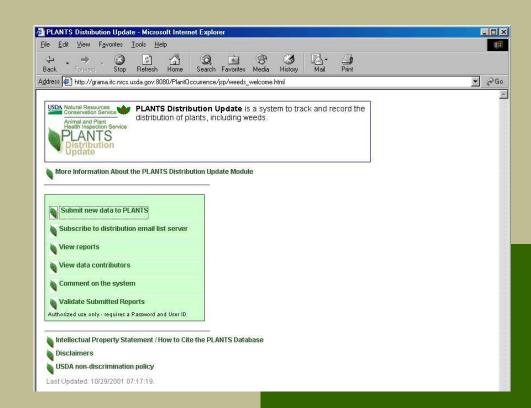




An NRCS-APHIS Partnership

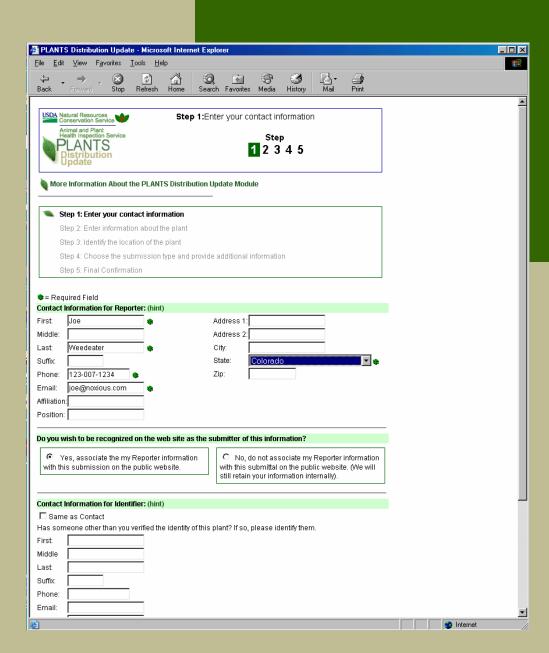
How to Contribute Distribution Data

- Go to PLANTS Web Site
 - http://plants.usda.gov
- Click-Distribution Update
- Voucher specimens & literature citations can be validated in a timely manner.
- Create an ID & Password that you can use to expedite future submissions



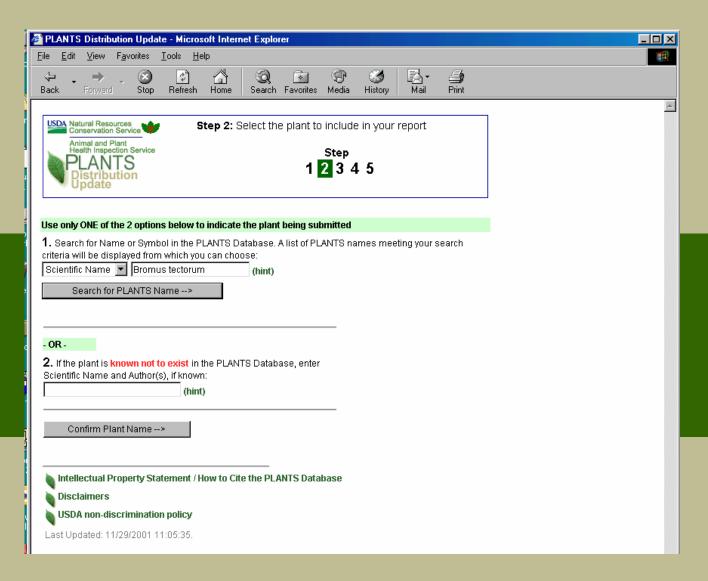
Step 1

- Contact Information
- Minimal data input required
- Aimed at single or few submissions per logon



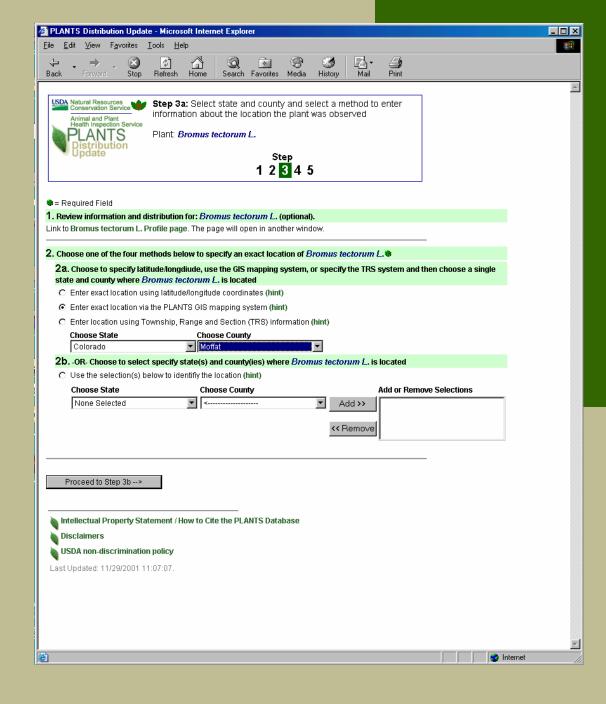
Step 2

Select species



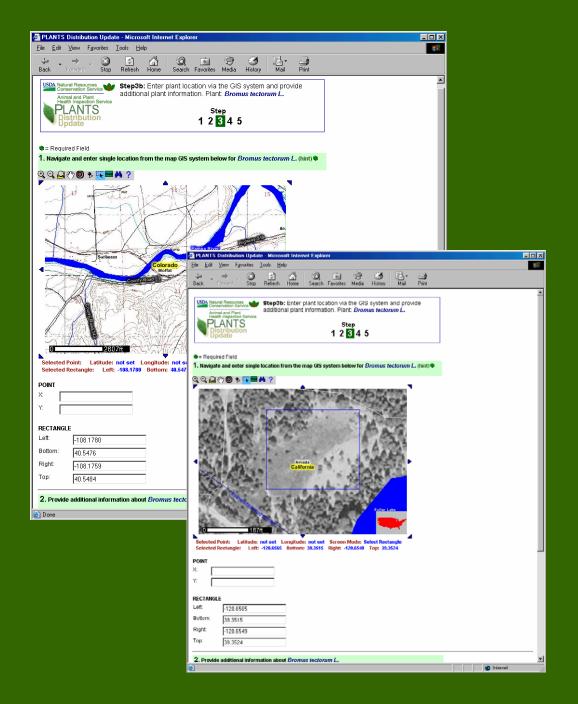
Step 3a

- Location selection
- Submit by:
 - Lat-Long
 - On-line GIS
 - TRS
 - Only State/County



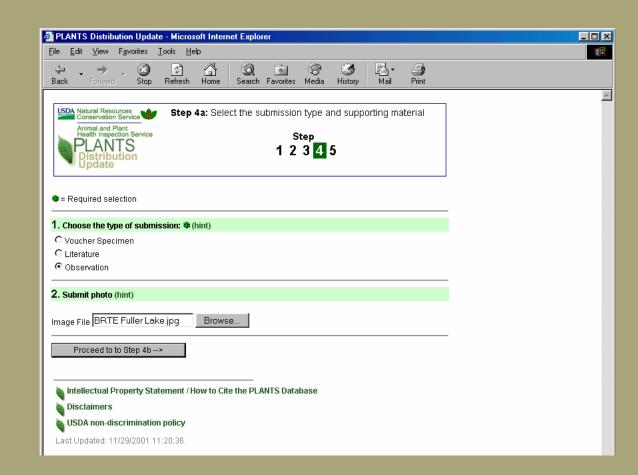
Step 3b-GIS

- If you select the GIS submission route
- National coverage
 - orthophoto quad
 - Quadrangle
- Occurrence located by
 - Point
 - Rectangle



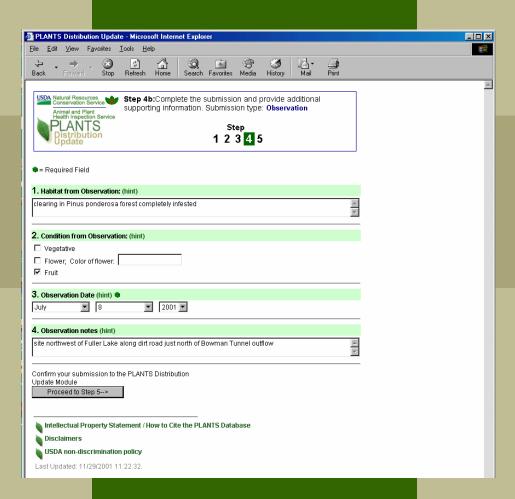
Step 4a

- Submission type
- Voucher
- Literature
- Observation
 - Photo submission
- Note: Voucher & literature are more easily validated



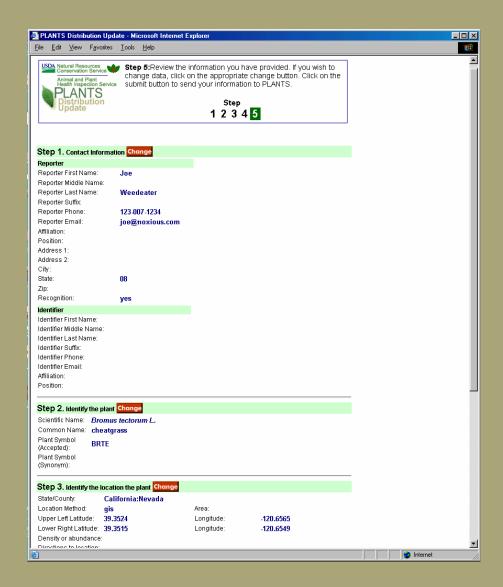
Step 4b

Submission comments

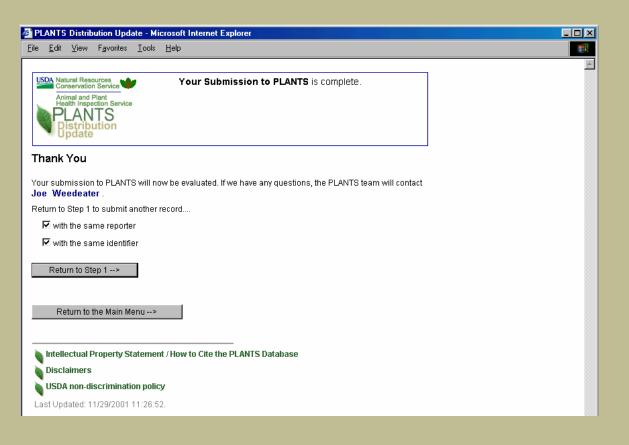


Step 5

Opportunity to check and revise input



Submit



- Opportunity to add another at Step 2
- Bulk loads handled on a case by case basis



NRCS: A Global Plant Information Leader

USDA NRCS
 National Plant Data Center
 Baton Rouge
 Louisiana
 USA



http://npdc.usda.gov